* For Fiscal Year 01/01/2014 to 12/31/2014

* Warrant Date 12/11/2013

Bill No. Sequence No.

000002

Page No.

1 1 of 1

MAKE CHECKS PAYABLE TO:

Patricia R Dashnaw, Tax Coll PO Box 306

West Valley, NY 14171

716-942-6016 ext 8

TO PAY IN PERSON

Ashford Community Center 9377 Route 240 West Valley Jan Tu/Th 8-5 W 5-7 Sat 9-11

Feb Tu 8-2 Th 12-5 Mar Tu 8-2 Th 12-5

A & D Engels Inc 5349 School St PO Box 206 West Valley, NY 14171 SWIS S/B/L ADDRESS & LEGAL DESCRIPTION & CK DIGIT

29.011-2-6 042200 Address: 5341 Depot St Town of: Ashford

School: West Valley Central

NYS Tax & Finance School District Code:

23,300

62.00

37.581

449 - Other Storag Roll Sect. 1 **Parcel Dimensions:** 70.00 X 245.00

Account No.

Bank Code

Estimated State Aid:

CNTY 19,991,024

TOWN 144,476

PROPERTY TAXPAYER'S BILL OF RIGHTS

The Total Assessed Value of this property is:

The Uniform Percentage of Value used to establish assessments in your municipality was: The assessor estimates the Full Market Value of this property as of July 1, 2012 was:

If you feel your assessment is too high, you have the right to seek a reduction in the future. For further information, please talk to your assessor or go to www.cattco.org/real_property. Please note that the period for filing complaints on the above assessment has passed.

Value Tax Purpose Full Value Estimate Value Exemption Exemption Tax Purpose Full Value Estimate

PROPERTY TAXES <u>Taxing Purpose</u>	Total Tax Levy	% Change From <u>Prior Year</u>	Taxable Assessed Value or Units	Rates per \$1000 or per Unit	Tax Amount	
County Tax - 2014	1,022,579	5.0	23,300.00	13.406789	312.38	
Medicaid	600,078	-2.0	23,300.00	7.867488	183.31	
Town Tax - 2014	414,872	36.5	23,300.00	5.419489	126.27	
West Valley Fire TOTAL	167,093	0.0	23,300.00	2.094571	48.80	
West Valley Light TOTAL	9,239	0.0	23,300.00	.743235	17.32	
If 65 or over, and this is your primary residence, you may be						

eligible for a Sr. Citizen exemption. You must apply by 3/1. For more information, call your assessor at 716/942-6016 Town Clerk/Tax Collector Office has been moved to the Front of the building. Please use front door.

Property description(s): 14 06 05

Penalty/Interest	<u>Amount</u>	Total Due
0.00	688.08	688.08
6.88	688.08	694.96
13.76	688.08	701.84
	0.00 6.88	0.00 688.08 6.88 688.08

TOTAL TAXES DUE

\$688.08

000002

\$688.08

29.011-2-6

Apply For Third Party Notification By: 11/30/2014

Bill No.

Bank Code

042200

TOTAL TAXES DUE

CHECK BOX [] AND RETURN ENTIRE BILL FOR RECEIPT

2014 TOWN & COUNTY TAXES RECEIVER'S STUB Ashford Town of: Pay By: 01/31/2014 0.00 School: West Valley Central Property Address: 5341 Depot St

688.08 688.08 02/28/2014 6.88 688.08 694.96 03/31/2014 13.76 688.08 701.84

A & D Engels Inc 5349 School St PO Box 206 West Valley, NY 14171



* For Fiscal Year 01/01/2014 to 12/31/2014

* Warrant Date 12/11/2013

Bill No. Sequence No.

000003

Page No.

2 1 of 1

MAKE CHECKS PAYABLE TO:

Patricia R Dashnaw, Tax Coll PO Box 306

716-942-6016 ext 8

West Valley, NY 14171

TO PAY IN PERSON

Ashford Community Center 9377 Route 240 West Valley Jan Tu/Th 8-5 W 5-7 Sat 9-11 Feb Tu 8-2 Th 12-5 Mar Tu 8-2 Th 12-5

A & D Engels Inc 5349 School St PO Box 206 West Valley, NY 14171

SWIS S/B/L ADDRESS & LEGAL DESCRIPTION & CK DIGIT

042200 29.011-2-7 Address: School St **Town of:** Ashford

School: West Valley Central

NYS Tax & Finance School District Code:

447 - Truck termnl **Roll Sect.** 1 **Parcel Dimensions:** 80.00 X 125.00

Account No. 0201

Value

Bank Code

Estimated State Aid: CNTY 19,991,024

57,300

Tax Purpose

TOWN 144,476

Full Value Estimate

PROPERTY TAXPAYER'S BILL OF RIGHTS

The Total Assessed Value of this property is:

The **Uniform Percentage of Value** used to establish assessments in your municipality was:

62.00
The assessor estimates the **Full Market Value** of this property **as of July 1, 2012 was:**92,419

Full Value Estimate

If you feel your assessment is too high, you have the right to seek a reduction in the future. For further information, please talk to your assessor or go to www.cattco.org/real_property. Please note that the period for filing complaints on the above assessment has passed.

Exemption Value Tax Purpose

For more information, call your assessor at 716/942-6016 Town Clerk/Tax Collector Office has been moved to the

Exemption

PROPERTY TAXES Taxing Purpose		Total Tax Levy	% Change From Prior Year	Taxable Assessed Value or Units	Rates per \$1000 or per Unit	Tax Amount	
County Tax - 2014		1,022,579	5.0	57,300.00	13.406789	768.21	
Medicaid		600,078	-2.0	57,300.00	7.867488	450.81	
Town Tax - 2014		414,872	36.5	57,300.00	5.419489	310.54	
West Valley Fire To	OTAL	167,093	0.0	57,300.00	2.094571	120.02	
West Valley Light To	OTAL	9,239	0.0	57,300.00	.743235	42.59	
If 65 or over, and this is your primary residence, you may be							
eligible for a Sr. Citizen exemption. You must apply by 3/1.							

Property description(s): 14 06 05

Front of the building. Please use front door.

PENALTY SCHEDULE	Penalty/Interest	Amount	Total Due	TOTAL TAXES DUE
Due By: 01/31/2014	0.00	1,692.17	1,692.17	TOTAL TAXES DUE
02/28/2014	16.92	1,692.17	1,709.09	
03/31/2014	33.84	1,692.17	1,726.01	

\$1,692.17

Apply For Third Party Notification By: 11/30/2014

Taxes paid by _____CA CH

CHECK BOX [] AND RETURN ENTIRE BILL FOR RECEIPT

Bill No. 000003 2014 TOWN & COUNTY TAXES 042200 RECEIVER'S STUB 29.011-2-7 Ashford Town of: Pay By: 01/31/2014 **Bank Code** 0.00 1,692,17 1.692.17 School: West Valley Central 02/28/2014 16.92 1,692.17 1,709.09 Property Address: TOTAL TAXES DUE School St 03/31/2014 1,692.17 1,726.01 33.84 \$1,692.17

A & D Engels Inc 5349 School St PO Box 206 West Valley, NY 14171



* For Fiscal Year 01/01/2014 to 12/31/2014

* Warrant Date 12/11/2013

Bill No. Sequence No.

000004 3

Page No.

1 of 1

MAKE CHECKS PAYABLE TO:

Patricia R Dashnaw, Tax Coll PO Box 306

West Valley, NY 14171

716-942-6016 ext 8

TO PAY IN PERSON

Ashford Community Center 9377 Route 240 West Valley Jan Tu/Th 8-5 W 5-7 Sat 9-11

Feb Tu 8-2 Th 12-5 Mar Tu 8-2 Th 12-5

A & D Engels Inc 5349 School St PO Box 206

West Valley, NY 14171

SWIS S/B/L ADDRESS & LEGAL DESCRIPTION & CK DIGIT

29.011-2-8.2 042200 Address: School St Town of: Ashford

West Valley Central School:

NYS Tax & Finance School District Code:

314 - Rural vac<10 Roll Sect. 1 **Parcel Dimensions:** 85.50 X 182.30

Account No.

Bank Code

CNTY 19,991,024 **Estimated State Aid:** 1.800

62.00

2,903

TOWN 144,476

PROPERTY TAXPAYER'S BILL OF RIGHTS

The Total Assessed Value of this property is:

The Uniform Percentage of Value used to establish assessments in your municipality was:

The assessor estimates the Full Market Value of this property as of July 1, 2012 was:

If you feel your assessment is too high, you have the right to seek a reduction in the future. For further information, please talk to your assessor or go to www.cattco.org/real_property. Please note that the period for filing complaints on the above assessment has passed.

Value Tax Purpose Full Value Estimate Value Exemption Exemption Tax Purpose Full Value Estimate

PROPERTY TAXES <u>Taxing Purpose</u>	Total Tax Levy	% Change From <u>Prior Year</u>	Taxable Assessed Value or Units	Rates per \$1000 or per Unit	Tax Amount
County Tax - 2014	1,022,579	5.0	1,800.00	13.406789	24.13
Medicaid	600,078	-2.0	1,800.00	7.867488	14.16
Town Tax - 2014	414,872	36.5	1,800.00	5.419489	9.76
West Valley Fire TOTAL	167,093	0.0	1,800.00	2.094571	3.77
West Valley Light TOTAL	9,239	0.0	1,800.00	.743235	1.34
If 65 or over, and this is your prima	ry residence, you may be				

eligible for a Sr. Citizen exemption. You must apply by 3/1. For more information, call your assessor at 716/942-6016 Town Clerk/Tax Collector Office has been moved to the Front of the building. Please use front door.

Property description(s): 14 05 06

PENALTY SCHEDULE	Penalty/Interest	Amount	Total Due	TOTAL TAVECDUE
Due By: 01/31/2014	0.00	53.16	53.16	TOTAL TAXES DUE
02/28/2014	0.53	53.16	53.69	
03/31/2014	1.06	53.16	54.22	

\$53.16

Apply For Third Party Notification By: 11/30/2014

CHECK BOX [] AND RETURN ENTIRE BILL FOR RECEIPT

Bill No. 000004 2014 TOWN & COUNTY TAXES 042200 29.011-2-8.2 RECEIVER'S STUB Ashford Town of: 53.16 Bank Code Pay By: 01/31/2014 0.00 53.16 School: West Valley Central 02/28/2014 0.53 53.16 53.69 Property Address: TOTAL TAXES DUE School St 03/31/2014 1.06 53.16 54.22 \$53.16

A & D Engels Inc 5349 School St PO Box 206 West Valley, NY 14171



* For Fiscal Year 01/01/2014 to 12/31/2014

* Warrant Date 12/11/2013

Bill No. Sequence No.

000006 4

Page No.

1 of 1

MAKE CHECKS PAYABLE TO:

Patricia R Dashnaw, Tax Coll PO Box 306

West Valley, NY 14171

716-942-6016 ext 8

TO PAY IN PERSON

Ashford Community Center 9377 Route 240 West Valley Jan Tu/Th 8-5 W 5-7 Sat 9-11 Feb Tu 8-2 Th 12-5

Mar Tu 8-2 Th 12-5

Abbott James D 9297 NYS Rte 240 PO Box 93 West Valley, NY 14171

SWIS S/B/L ADDRESS & LEGAL DESCRIPTION & CK DIGIT

042200 29.011-1-16

Address: 9297 Nys Rte 240

Town of: Ashford

School: West Valley Central

NYS Tax & Finance School District Code:

75,000

62.00

120,968

230 - 3 Family Res Roll Sect. 1 **Parcel Dimensions:** 250.00 X 350.00

Account No.

Bank Code

Estimated State Aid:

CNTY 19,991,024

TOWN 144,476

PROPERTY TAXPAYER'S BILL OF RIGHTS

The Total Assessed Value of this property is:

The Uniform Percentage of Value used to establish assessments in your municipality was:

The assessor estimates the Full Market Value of this property as of July 1, 2012 was:

If you feel your assessment is too high, you have the right to seek a reduction in the future. For further information, please talk to your assessor or go to www.cattco.org/real_property. Please note that the period for filing complaints on the above assessment has passed.

Value Tax Purpose Full Value Estimate Value Exemption Exemption Tax Purpose Full Value Estimate Cvet C/t 12,400 COUNTY/TOWN 20,000

PROPERTY TAXE	<u>S</u>		% Change From	Taxable Assessed Value or Units	Rates per \$1000	
Taxing Purpose		Total Tax Levy	Prior Year		or per Unit	Tax Amount
County Tax - 2014		1,022,579	5.0	62,600.00	13.406789	839.26
Medicaid		600,078	-2.0	62,600.00	7.867488	492.50
Town Tax - 2014		414,872	36.5	62,600.00	5.419489	339.26
School Relevy						1,596.80
West Valley Fire	TOTAL	167,093	0.0	75,000.00	2.094571	157.09
West Valley Light	TOTAL	9,239	0.0	75,000.00	.743235	55.74
If 65 or over, and this is your primary residence, you may be						

eligible for a Sr. Citizen exemption. You must apply by 3/1. For more information, call your assessor at 716/942-6016 Town Clerk/Tax Collector Office has been moved to the

Front of the building. Please use front door.

Property description(s): 22 05 06

PENALTY SCHEDULE	Penalty/Interest	Amount	Total Due	TOTAL TAVECDIE
Due By: 01/31/2014	0.00	3,480.65	3,480.65	TOTAL TAXES DUE
02/28/2014	34.81	3,480.65	3,515.46	
03/31/2014	69.61	3,480.65	3,550.26	

\$3,480.65

Apply For Third Party Notification By: 11/30/2014

CHECK BOX [] AND RETURN ENTIRE BILL FOR RECEIPT

Bill No. 000006 2014 TOWN & COUNTY TAXES 042200 RECEIVER'S STUB 29.011-1-16 Ashford Town of: Pay By: 01/31/2014 **Bank Code** 0.00 3,480.65 3,480.65 School: West Valley Central 02/28/2014 34.81 3,480.65 3,515.46 Property Address: 9297 Nys Rte 240 TOTAL TAXES DUE 03/31/2014 69.61 3,480.65 3,550.26 \$3,480.65

Abbott James D 9297 NYS Rte 240 PO Box 93 West Valley, NY 14171



* For Fiscal Year 01/01/2014 to 12/31/2014

* Warrant Date 12/11/2013

Bill No. Sequence No.

000007 5

1 of 1

Page No.

MAKE CHECKS PAYABLE TO:

Patricia R Dashnaw, Tax Coll PO Box 306

West Valley, NY 14171

716-942-6016 ext 8

TO PAY IN PERSON

Ashford Community Center 9377 Route 240 West Valley Jan Tu/Th 8-5 W 5-7 Sat 9-11 Feb Tu 8-2 Th 12-5

Mar Tu 8-2 Th 12-5

Abbott Jovce 11161 Bolton Rd Springville, NY 14141

SWIS S/B/L ADDRESS & LEGAL DESCRIPTION & CK DIGIT

11.002-2-11.1 042200 Address: 11161 Bolton Rd

Town of: Ashford

Griffith Institute School:

NYS Tax & Finance School District Code:

240 - Rural res Roll Sect. 1

32.80

Parcel Acreage:

Account No. 0178

Bank Code

CNTY 19,991,024 **Estimated State Aid:**

100,900

162,742

62.00

TOWN 144,476

PROPERTY TAXPAYER'S BILL OF RIGHTS

The Total Assessed Value of this property is:

The Uniform Percentage of Value used to establish assessments in your municipality was:

The assessor estimates the Full Market Value of this property as of July 1, 2012 was:

If you feel your assessment is too high, you have the right to seek a reduction in the future. For further information, please talk to your assessor or go to www.cattco.org/real_property. Please note that the period for filing complaints on the above assessment has passed.

Exemption	<u>Value</u>	Tax Purpose	Full Value Estimate	Exemption	<u>Value</u>	Tax Purpose	Full Value Estimate
-----------	--------------	-------------	---------------------	------------------	--------------	-------------	---------------------

PROPERTY TAXES <u>Taxing Purpose</u>	Total Tax Levy	% Change From <u>Prior Year</u>	Taxable Assessed Value or Units	Rates per \$1000 or per Unit	Tax Amount	
County Tax - 2014	1,022,579	5.0	100,900.00	13.406789	1,352.75	
Medicaid	600,078	-2.0	100,900.00	7.867488	793.83	
Town Tax - 2014	414,872	36.5	100,900.00	5.419489	546.83	
West Valley Fire TOTA	AL 167,093	0.0	100,900.00	2.094571	211.34	
If 65 or over, and this is your	primary residence, you may be					
eligible for a Sr. Citizen exemption. You must apply by 3/1.						
For more information, call your assessor at 716/942-6016						
Town Clerk/Tax Collector O	ffice has been moved to the					

Property description(s): 40 06 06

Front of the building. Please use front door.

Penaity/Interest	<u>Amount</u>	<u> 1 otai Due</u>
0.00	2,904.75	2,904.75
29.05	2,904.75	2,933.80
58.10	2,904.75	2,962.85
	0.00 29.05	0.00 2,904.75 29.05 2,904.75

TOTAL TAXES DUE

58.10

\$2,904.75

000007

\$2,904.75

Apply For Third Party Notification By: 11/30/2014

2,962.85

CHECK BOX [] AND RETURN ENTIRE BILL FOR RECEIPT

Bill No. 2014 TOWN & COUNTY TAXES 042200 11.002-2-11.1 RECEIVER'S STUB Ashford Town of: Pay By: 01/31/2014 **Bank Code** 0.00 2,904.75 2,904.75 School: Griffith Institute 02/28/2014 29.05 2,904.75 2,933.80 Property Address: 11161 Bolton Rd TOTAL TAXES DUE

03/31/2014

Abbott Joyce 11161 Bolton Rd Springville, NY 14141

2,904.75

* For Fiscal Year 01/01/2014 to 12/31/2014

* Warrant Date 12/11/2013

Bill No. Sequence No.

800000 6

Page No.

1 of 1

MAKE CHECKS PAYABLE TO:

Patricia R Dashnaw, Tax Coll PO Box 306

West Valley, NY 14171

716-942-6016 ext 8

TO PAY IN PERSON Ashford Community Center 9377 Route 240 West Valley Jan Tu/Th 8-5 W 5-7 Sat 9-11

Feb Tu 8-2 Th 12-5 Mar Tu 8-2 Th 12-5

Acquistions IV LLC Global Sign

PMB 331

4017 Washington Rd McMurray, PA 15317 SWIS S/B/L ADDRESS & LEGAL DESCRIPTION & CK DIGIT

28.004-2-27.4 042200 Address: Rohr Hill Rd Town of: Ashford

West Valley Central School:

NYS Tax & Finance School District Code:

438,600

62.00

837 - Cell Tower Roll Sect. 1 **Parcel Dimensions:** 120.00 X 120.00

Account No. **Bank Code**

Estimated State Aid:

CNTY 19,991,024

TOWN 144,476

PROPERTY TAXPAYER'S BILL OF RIGHTS

The Total Assessed Value of this property is:

The Uniform Percentage of Value used to establish assessments in your municipality was: The assessor estimates the Full Market Value of this property as of July 1, 2012 was:

707,419 If you feel your assessment is too high, you have the right to seek a reduction in the future. For further information, please talk to your assessor or go to www.cattco.org/real_property. Please note that the period for filing complaints

on the above assessment has passed.

Value Tax Purpose Full Value Estimate Value Exemption Exemption Tax Purpose Full Value Estimate

PROPERTY TAXES		% Change From	Taxable Assessed Value or Units	Rates per \$1000		
Taxing Purpose	Total Tax Levy	Prior Year		or per Unit	Tax Amount	
County Tax - 2014	1,022,579	5.0	438,600.00	13.406789	5,880.22	
Medicaid	600,078	-2.0	438,600.00	7.867488	3,450.68	
Town Tax - 2014	414,872	36.5	438,600.00	5.419489	2,376.99	
West Valley Fire TOTAL	167,093	0.0	438,600.00	2.094571	918.68	
If 65 or over, and this is your primary residence, you may be						
11 11 1 0 0 01.1	77 . 1 1 0/1					

eligible for a Sr. Citizen exemption. You must apply by 3/1. For more information, call your assessor at 716/942-6016 Town Clerk/Tax Collector Office has been moved to the Front of the building. Please use front door.

Property description(s): 52-5-6

PENALTY SCHEDULE	Penalty/Interest	Amount	Total Due	TOTAL
Due By: 01/31/2014	0.00	12,626.57	12,626.57	TOTAL 7
02/28/2014	126.27	12,626.57	12,752.84	
03/31/2014	252.53	12,626.57	12,879.10	

TAXES DUE

\$12,626.57

Apply For Third Party Notification By: 11/30/2014

CHECK BOX [] AND RETURN ENTIRE BILL FOR RECEIPT

2014 TOWN & COUNTY TAXES RECEIVER'S STUB

03/31/2014

Pay By: 01/31/2014 0.00 12,626.57 02/28/2014 126.27 12,626.57 252.53

12,626,57 12,752.84 12,879.10

042200 28.004-2-27.4 **Bank Code**

000008

Bill No.

TOTAL TAXES DUE \$12,626.57

Acquistions IV LLC Global Sign PMB 331

Ashford

West Valley Central

Rohr Hill Rd

4017 Washington Rd McMurray, PA 15317

Town of:

School:

Property Address:



12,626.57

* For Fiscal Year 01/01/2014 to 12/31/2014

* Warrant Date 12/11/2013

Bill No. Sequence No.

000010

Page No. 1 of 1

MAKE CHECKS PAYABLE TO:

Patricia R Dashnaw, Tax Coll PO Box 306

West Valley, NY 14171 716-942-6016 ext 8

TO PAY IN PERSON

Ashford Community Center 9377 Route 240 West Valley Jan Tu/Th 8-5 W 5-7 Sat 9-11 Feb Tu 8-2 Th 12-5

Mar Tu 8-2 Th 12-5

Addevue Allahe Universal Arabic Assoc PO Box 165

West Valley, NY 14171

SWIS S/B/L ADDRESS & LEGAL DESCRIPTION & CK DIGIT

11.004-2-5 042200

Address: Bigelow Rd & Fritz Rd Rds

Town of: Ashford

School: West Valley Central

NYS Tax & Finance School District Code:

280 - Res Multiple Roll Sect. 1

299.24

Parcel Acreage:

Account No. 0005

154,400

249,032

62.00

Bank Code

CNTY 19,991,024 **Estimated State Aid:**

TOWN 144,476

PROPERTY TAXPAYER'S BILL OF RIGHTS

The Total Assessed Value of this property is:

The Uniform Percentage of Value used to establish assessments in your municipality was: The assessor estimates the Full Market Value of this property as of July 1, 2012 was:

If you feel your assessment is too high, you have the right to seek a reduction in the future. For further information,

please talk to your assessor or go to www.cattco.org/real_property. Please note that the period for filing complaints on the above assessment has passed.

Value Tax Purpose Full Value Estimate Value Exemption Exemption Tax Purpose Full Value Estimate

PROPERTY TAXES Taxing Purpose	Total Tax Levy	% Change From <u>Prior Year</u>	Taxable Assessed Value or Units	Rates per \$1000 or per Unit	Tax Amount
County Tax - 2014	1,022,579	5.0	154,400.00	13.406789	2,070.01
Medicaid	600,078	-2.0	154,400.00	7.867488	1,214.74
Town Tax - 2014	414,872	36.5	154,400.00	5.419489	836.77
School Relevy					6,540.81
West Valley Fire TOTAL	167,093	0.0	154,400.00	2.094571	323.40
If 65 or over, and this is your pri	mary residence, you may be				
eligible for a Sr. Citizen exempt	ion. You must apply by 3/1.				
For more information, call your	assessor at 716/942-6016				

Front of the building. Please use front door. Taxes from one or more prior levies remain due and owing as of 12/10/12. For payment information contact the County Treasurers Office at 716/701-3296 or 716/938-2290.

Town Clerk/Tax Collector Office has been moved to the

Property description(s): 37/38 06 06

PENALTY SCHEDULE	Penalty/Interest	Amount	Total Due
Due By: 01/31/2014	0.00	10,985.73	10,985.73
02/28/2014	109.86	10,985.73	11,095.59
03/31/2014	219.71	10,985.73	11,205.44

TOTAL TAXES DUE

\$10,985.73

000010

11.004-2-5

Apply For Third Party Notification By: 11/30/2014

CHECK BOX [] AND RETURN ENTIRE BILL FOR RECEIPT

2014 TOWN & COUNTY TAXES RECEIVER'S STUB

Pay By: 01/31/2014 0.00 10,985.73 10,985.73 02/28/2014 109.86 10,985.73 11,095.59 03/31/2014 219.71 10,985.73 11,205.44

TOTAL TAXES DUE \$10.985.73

Bill No.

042200

Bank Code

** Prior Taxes Due **

Addeyue Allahe Universal Arabic Assoc PO Box 165 West Valley, NY 14171

Town of:

School:

Property Address:

Ashford

West Valley Central

Bigelow Rd & Fritz Rd Rds



* For Fiscal Year 01/01/2014 to 12/31/2014

* Warrant Date 12/11/2013

Bill No. Sequence No.

000011 8

Page No.

1 of 1

MAKE CHECKS PAYABLE TO:

Patricia R Dashnaw, Tax Coll PO Box 306

West Valley, NY 14171

716-942-6016 ext 8

TO PAY IN PERSON

Ashford Community Center 9377 Route 240 West Valley Jan Tu/Th 8-5 W 5-7 Sat 9-11

Feb Tu 8-2 Th 12-5 Mar Tu 8-2 Th 12-5

Addeyue Allahe Universal Arabic Assoc T.r.i.a.d.s. Federation Othman Rafeek PO Box 165

West Valley, NY 14171

SWIS S/B/L ADDRESS & LEGAL DESCRIPTION & CK DIGIT

11.004-2-18 042200 Address: Bigelow Rd Town of: Ashford

School: West Valley Central

NYS Tax & Finance School District Code:

11.100

62.00

17,903

321 - Abandoned ag Roll Sect. 1

26.20

Parcel Acreage: Account No.

Bank Code

CNTY 19,991,024 **Estimated State Aid:**

TOWN 144,476

PROPERTY TAXPAYER'S BILL OF RIGHTS The Total Assessed Value of this property is:

The Uniform Percentage of Value used to establish assessments in your municipality was: The assessor estimates the Full Market Value of this property as of July 1, 2012 was:

If you feel your assessment is too high, you have the right to seek a reduction in the future. For further information, please talk to your assessor or go to www.cattco.org/real_property. Please note that the period for filing complaints

on the above assessment has passed.

For more information, call your assessor at 716/942-6016 Town Clerk/Tax Collector Office has been moved to the

Value Tax Purpose Full Value Estimate Value Exemption Exemption Tax Purpose Full Value Estimate

PROPERTY TAXES Taxing Purpose	Total Tax Levy	% Change From <u>Prior Year</u>	Taxable Assessed Value or Units	Rates per \$1000 or per Unit	Tax Amount		
County Tax - 2014	1,022,579	5.0	11,100.00	13.406789	148.82		
Medicaid	600,078	-2.0	11,100.00	7.867488	87.33		
Town Tax - 2014	414,872	36.5	11,100.00	5.419489	60.16		
School Relevy					470.22		
West Valley Fire TOTA	AL 167,093	0.0	11,100.00	2.094571	23.25		
If 65 or over, and this is your	primary residence, you may be						
eligible for a Sr. Citizen exemption. You must apply by 3/1.							

Property description(s): 44 06 06

Front of the building. Please use front door.

Penaity/Interest	<u>Amount</u>	<u> 1 otai Due</u>
0.00	789.78	789.78
7.90	789.78	797.68
15.80	789.78	805.58
	0.00 7.90	0.00 789.78 7.90 789.78

TOTAL TAXES DUE

\$789.78

Apply For Third Party Notification By: 11/30/2014

CHECK BOX [] AND RETURN ENTIRE BILL FOR RECEIPT

Bill No. 000011 2014 TOWN & COUNTY TAXES 042200 11.004-2-18 RECEIVER'S STUB Ashford Town of: Pay By: 01/31/2014 **Bank Code** 0.00 789.78 789.78 School: West Valley Central 02/28/2014 7.90 789.78 797.68 Property Address: TOTAL TAXES DUE Bigelow Rd 03/31/2014 789.78 805.58 15.80 \$789.78

Addeyue Allahe Universal Arabic Assoc T.r.i.a.d.s. Federation Othman Rafeek PO Box 165 West Valley, NY 14171



* For Fiscal Year 01/01/2014 to 12/31/2014

* Warrant Date 12/11/2013

Bill No. Sequence No.

7.75

000014

Page No.

1 of 1

MAKE CHECKS PAYABLE TO:

Patricia R Dashnaw, Tax Coll PO Box 306

West Valley, NY 14171

716-942-6016 ext 8

TO PAY IN PERSON

Ashford Community Center 9377 Route 240 West Valley Jan Tu/Th 8-5 W 5-7 Sat 9-11

Feb Tu 8-2 Th 12-5 Mar Tu 8-2 Th 12-5

Ahles David A Ahles Elaine M 9511 Rte 240

West Valley, NY 14171

SWIS S/B/L ADDRESS & LEGAL DESCRIPTION & CK DIGIT

29.001-1-10 042200

Address: 9511 Nys Rte 240

Town of: Ashford

School: West Valley Central

NYS Tax & Finance School District Code:

210 - 1 Family Res Roll Sect. 1 Parcel Acreage:

Account No.

Bank Code

CNTY 19,991,024 **Estimated State Aid:**

85,300

62.00

137.581

TOWN 144,476

PROPERTY TAXPAYER'S BILL OF RIGHTS

The Total Assessed Value of this property is:

The Uniform Percentage of Value used to establish assessments in your municipality was:

The assessor estimates the Full Market Value of this property as of July 1, 2012 was:

If you feel your assessment is too high, you have the right to seek a reduction in the future. For further information, please talk to your assessor or go to www.cattco.org/real_property. Please note that the period for filing complaints on the above assessment has passed.

Value Tax Purpose Full Value Estimate Value Exemption Exemption Tax Purpose Full Value Estimate

PROPERTY TAXE	<u>S</u>		% Change From	Taxable Assessed Value or Units	Rates per \$1000	
Taxing Purpose		Total Tax Levy	Prior Year		<u>or per Unit</u>	Tax Amount
County Tax - 2014		1,022,579	5.0	85,300.00	13.406789	1,143.60
Medicaid		600,078	-2.0	85,300.00	7.867488	671.10
Town Tax - 2014		414,872	36.5	85,300.00	5.419489	462.28
West Valley Fire	TOTAL	167,093	0.0	85,300.00	2.094571	178.67
West Valley Light	TOTAL	9,239	0.0	85,300.00	.743235	63.40
If 65 or over, and this is your primary residence, you may be						

eligible for a Sr. Citizen exemption. You must apply by 3/1. For more information, call your assessor at 716/942-6016 Town Clerk/Tax Collector Office has been moved to the Front of the building. Please use front door.

Property description(s): 22 05 06

Penalty/Interest	<u>Amount</u>	Total Due
0.00	2,519.05	2,519.05
25.19	2,519.05	2,544.24
50.38	2,519.05	2,569.43
	0.00 25.19	0.00 2,519.05 25.19 2,519.05

TOTAL TAXES DUE

\$2,519.05

Apply For Third Party Notification By: 11/30/2014

CHECK BOX [] AND RETURN ENTIRE BILL FOR RECEIPT

2014 TOWN & COUNTY TAXES RECEIVER'S STUB

Pay By: 01/31/2014 0.00 2.519.05 2,519.05 02/28/2014 25.19 2,519.05 03/31/2014 50.38 2,519.05

2,544.24 2,569.43

042200 29.001-1-10 **Bank Code**

TOTAL TAXES DUE

Bill No.

\$2,519.05

000014

Ahles David A Ahles Elaine M 9511 Rte 240 West Valley, NY 14171

Town of:

School:

Property Address:

Ashford

West Valley Central

9511 Nys Rte 240



* For Fiscal Year 01/01/2014 to 12/31/2014

* Warrant Date 12/11/2013

Bill No. Sequence No.

000015

Page No. 1 of 1

10

MAKE CHECKS PAYABLE TO:

Patricia R Dashnaw, Tax Coll PO Box 306

West Valley, NY 14171

716-942-6016 ext 8

Ashford Community Center 9377 Route 240 West Valley Jan Tu/Th 8-5 W 5-7 Sat 9-11

TO PAY IN PERSON

Feb Tu 8-2 Th 12-5 Mar Tu 8-2 Th 12-5

Ahles David A Ahles Elaine M 9511 Nys Rte 240 West Valley, NY 14171

SWIS S/B/L ADDRESS & LEGAL DESCRIPTION & CK DIGIT

042200 29.007-1-37

Address: 9507 Nys Rte 240

Town of: Ashford

School: West Valley Central

NYS Tax & Finance School District Code:

7,300

62.00

11,774

270 - Mfg housing Roll Sect. 1

Parcel Acreage: Account No.

Bank Code

CNTY 19,991,024 **Estimated State Aid:**

1.24

TOWN 144,476

PROPERTY TAXPAYER'S BILL OF RIGHTS

The Total Assessed Value of this property is:

The Uniform Percentage of Value used to establish assessments in your municipality was: The assessor estimates the Full Market Value of this property as of July 1, 2012 was:

If you feel your assessment is too high, you have the right to seek a reduction in the future. For further information, please talk to your assessor or go to www.cattco.org/real_property. Please note that the period for filing complaints

on the above assessment has passed.

Town Clerk/Tax Collector Office has been moved to the

Front of the building. Please use front door.

Exemption	<u>Value</u>	Tax Purpose	Full Value Estimate	Exemption	<u>Value</u>	Tax Purpose	Full Value Estimate
-----------	--------------	-------------	---------------------	------------------	--------------	-------------	---------------------

PROPERTY TAXES Taxing Purpose	<u>_</u>	Total Tax Levy	% Change From <u>Prior Year</u>	Taxable Assessed Value or Units	Rates per \$1000 or per Unit	Tax Amount
County Tax - 2014		1,022,579	5.0	7,300.00	13.406789	97.87
Medicaid		600,078	-2.0	7,300.00	7.867488	57.43
Town Tax - 2014		414,872	36.5	7,300.00	5.419489	39.56
West Valley Fire	TOTAL	167,093	0.0	7,300.00	2.094571	15.29
West Valley Light	TOTAL	9,239	0.0	7,300.00	.743235	5.43
If 65 or over, and this is your primary residence, you may be						
eligible for a Sr. Citize	en exemption	. You must apply by 3/1.				
For more information,	call your ass	essor at 716/942-6016				

Property description(s): 22 05 06

PENALTY SCHEDULE	Penalty/Interest	Amount	Total Due	ТОТ
Due By: 01/31/2014	0.00	215.58	215.58	TOT
02/28/2014	2.16	215.58	217.74	
03/31/2014	4.31	215.58	219.89	

TAL TAXES DUE

\$215.58

Apply For Third Party Notification By: 11/30/2014

CHECK BOX [] AND RETURN ENTIRE BILL FOR RECEIPT

Bill No. 000015 2014 TOWN & COUNTY TAXES 042200 RECEIVER'S STUB 29.007-1-37 Ashford Town of: 215.58 Bank Code Pay By: 01/31/2014 0.00 215.58 School: West Valley Central 02/28/2014 2.16 215.58 217.74 Property Address: 9507 Nys Rte 240 TOTAL TAXES DUE 03/31/2014 215.58 219.89 4.31 \$215.58

Ahles David A Ahles Elaine M 9511 Nys Rte 240 West Valley, NY 14171



* For Fiscal Year 01/01/2014 to 12/31/2014

* Warrant Date 12/11/2013

Bill No. Sequence No.

000016 11

Page No.

1 of 1

MAKE CHECKS PAYABLE TO:

TO PAY IN PERSON

Ashford Community Center

9377 Route 240 West Valley

Jan Tu/Th 8-5 W 5-7 Sat 9-11

Patricia R Dashnaw, Tax Coll PO Box 306

West Valley, NY 14171

Feb Tu 8-2 Th 12-5 716-942-6016 ext 8 Mar Tu 8-2 Th 12-5

Ahrens Edward I 5470 Ashford Hollow Rd West Valley, NY 14171

SWIS S/B/L ADDRESS & LEGAL DESCRIPTION & CK DIGIT

29.001-2-6 042200

Address: Ashford Hollow Rd

Town of: Ashford

West Valley Central School:

NYS Tax & Finance School District Code:

1,700

314 - Rural vac<10 Roll Sect. 1 **Parcel Dimensions:**

Account No.

120.00 X 175.00

Bank Code

Estimated State Aid:

CNTY 19,991,024

TOWN 144,476

PROPERTY TAXPAYER'S BILL OF RIGHTS

The Total Assessed Value of this property is:

The Uniform Percentage of Value used to establish assessments in your municipality was:

The assessor estimates the Full Market Value of this property as of July 1, 2012 was:

62.00 2,742

If you feel your assessment is too high, you have the right to seek a reduction in the future. For further information, please talk to your assessor or go to www.cattco.org/real_property. Please note that the period for filing complaints on the above assessment has passed.

Value Tax Purpose Full Value Estimate Value Exemption Exemption Tax Purpose Full Value Estimate

PROPERTY TAXES <u>Taxing Purpose</u>	Total Tax Levy	% Change From <u>Prior Year</u>	Taxable Assessed Value or Units	Rates per \$1000 or per Unit	Tax Amount
County Tax - 2014	1,022,579	5.0	1,700.00	13.406789	22.79
Medicaid	600,078	-2.0	1,700.00	7.867488	13.37
Town Tax - 2014	414,872	36.5	1,700.00	5.419489	9.21
West Valley Fire TOTAL	167,093	0.0	1,700.00	2.094571	3.56
If 65 or over, and this is your prim	ary residence, you may be				
eligible for a Sr. Citizen exemption	1. You must apply by 3/1.				

For more information, call your assessor at 716/942-6016 Town Clerk/Tax Collector Office has been moved to the Front of the building. Please use front door.

Property description(s): 21 05 06

PENALTY SCHEDULE	Penalty/Interest	Amount	Total Due	T
Due By: 01/31/2014	0.00	48.93	48.93	TO
02/28/2014	0.49	48.93	49.42	
03/31/2014	0.98	48.93	49.91	

OTAL TAXES DUE

0.98

\$48.93

000016

\$48.93

29.001-2-6

Apply For Third Party Notification By: 11/30/2014

49.91

CHECK BOX [] AND RETURN ENTIRE BILL FOR RECEIPT

Bill No. 2014 TOWN & COUNTY TAXES RECEIVER'S STUB 042200 Ashford Town of: Pay By: 01/31/2014 **Bank Code** 0.00 48.93 48.93 School: West Valley Central 02/28/2014 0.49 48.93 49.42 Property Address: Ashford Hollow Rd TOTAL TAXES DUE

03/31/2014

Ahrens Edward I 5470 Ashford Hollow Rd West Valley, NY 14171

48.93

* For Fiscal Year 01/01/2014 to 12/31/2014

* Warrant Date 12/11/2013

Bill No. Sequence No.

000017 12 1 of 1

Page No.

MAKE CHECKS PAYABLE TO:

Patricia R Dashnaw, Tax Coll

PO Box 306

716-942-6016 ext 8

West Valley, NY 14171

TO PAY IN PERSON

Ashford Community Center 9377 Route 240 West Valley Jan Tu/Th 8-5 W 5-7 Sat 9-11

Feb Tu 8-2 Th 12-5 Mar Tu 8-2 Th 12-5

Ahrens Edward I 5470 Ashford Hollow Rd West Valley, NY 14171 SWIS S/B/L ADDRESS & LEGAL DESCRIPTION & CK DIGIT

042200 29.001-2-7

Address: 5470 Ashford Hollow Rd

Town of: Ashford

School: West Valley Central

NYS Tax & Finance School District Code:

74,600

62.00

120,323

210 - 1 Family Res **Roll Sect.** 1

Parcel Dimensions: 150.00 X 310.00

Account No. 0010

Bank Code

Estimated State Aid:

CNTY 19,991,024

TOWN 144,476

PROPERTY TAXPAYER'S BILL OF RIGHTS

The Total Assessed Value of this property is:

The Uniform Percentage of Value used to establish assessments in your municipality was:

The assessor estimates the Full Market Value of this property as of July 1, 2012 was:

If you feel your assessment is too high, you have the right to seek a reduction in the future. For further information, please talk to your assessor or go to www.cattco.org/real_property. Please note that the period for filing complaints

on the above assessment has passed.

Exemption Value Tax Purpose Full Value Estimate **Exemption** Value Tax Purpose Full Value Estimate

PROPERTY TAXES Taxing Purpose	Total Tax Levy	% Change From <u>Prior Year</u>	Taxable Assessed Value or Units	Rates per \$1000 or per Unit	Tax Amount
County Tax - 2014	1,022,579	5.0	74,600.00	13.406789	1,000.15
Medicaid	600,078	-2.0	74,600.00	7.867488	586.91
Town Tax - 2014	414,872	36.5	74,600.00	5.419489	404.29
West Valley Fire TOTA	AL 167,093	0.0	74,600.00	2.094571	156.25
West Valley Light TOTA	AL 9,239	0.0	74,600.00	.743235	55.45
If 65 or over, and this is your	primary residence, you may be				

eligible for a Sr. Citizen exemption. You must apply by 3/1. For more information, call your assessor at 716/942-6016 Town Clerk/Tax Collector Office has been moved to the Front of the building. Please use front door.

Property description(s): 21 05 06

PENALTY SCHEDULE	Penalty/Interest	Amount	Total Due	ТОТАТ
Due By: 01/31/2014	0.00	2,203.05	2,203.05	TOTAI
02/28/2014	22.03	2,203.05	2,225.08	
03/31/2014	44.06	2,203.05	2,247.11	

TOTAL TAXES DUE

\$2,203.05

Apply For Third Party Notification By: 11/30/2014

Taxes paid by _____CA CI

CHECK BOX [] AND RETURN ENTIRE BILL FOR RECEIPT

2014 TOWN & COUNTY TAXES

22.03

44.06

RECEIVER'S STUB
y: 01/31/2014 0.00

Pay By: 01/31/2014 02/28/2014 03/31/2014 **2,203.05** 2,203.05 2.203.05

2,203.05 2,225.08 2,247.11

Bill No. 000017 042200 29.001-2-7

Bank Code

TOTAL TAXES DUE

\$2,203.05

Ahrens Edward I 5470 Ashford Hollow Rd West Valley, NY 14171

Town of:

School:

Property Address:

Ashford

West Valley Central

5470 Ashford Hollow Rd



* For Fiscal Year 01/01/2014 to 12/31/2014

* Warrant Date 12/11/2013

Bill No. Sequence No.

000018 13 1 of 1

Page No.

MAKE CHECKS PAYABLE TO:

Patricia R Dashnaw, Tax Coll

PO Box 306

West Valley, NY 14171

716-942-6016 ext 8

TO PAY IN PERSON

Ashford Community Center 9377 Route 240 West Valley Jan Tu/Th 8-5 W 5-7 Sat 9-11

Feb Tu 8-2 Th 12-5 Mar Tu 8-2 Th 12-5

Ahrens Edward I 5470 Ashford Hollow Rd West Valley, NY 14171

SWIS S/B/L ADDRESS & LEGAL DESCRIPTION & CK DIGIT

29.007-3-16 042200

Address: 9381 Nys Rte 240

Town of: Ashford

School: West Valley Central

NYS Tax & Finance School District Code:

45,600

62.00

73.548

210 - 1 Family Res Roll Sect. 1

Parcel Dimensions: 66.00 X 305.00

Account No.

Bank Code

Estimated State Aid:

CNTY 19,991,024

TOWN 144,476

PROPERTY TAXPAYER'S BILL OF RIGHTS

The Total Assessed Value of this property is:

The Uniform Percentage of Value used to establish assessments in your municipality was:

The assessor estimates the Full Market Value of this property as of July 1, 2012 was:

If you feel your assessment is too high, you have the right to seek a reduction in the future. For further information, please talk to your assessor or go to www.cattco.org/real_property. Please note that the period for filing complaints

on the above assessment has passed.

Value Tax Purpose Full Value Estimate Value Exemption Exemption Tax Purpose Full Value Estimate

PROPERTY TAXES <u>Taxing Purpose</u>	Total Tax Levy	% Change From <u>Prior Year</u>	Taxable Assessed Value or Units	Rates per \$1000 or per Unit	Tax Amount	
County Tax - 2014	1,022,579	5.0	45,600.00	13.406789	611.35	
Medicaid	600,078	-2.0	45,600.00	7.867488	358.76	
Town Tax - 2014	414,872	36.5	45,600.00	5.419489	247.13	
West Valley Fire TOTAL	167,093	0.0	45,600.00	2.094571	95.51	
West Valley Light TOTAL	9,239	0.0	45,600.00	.743235	33.89	
If 65 or over, and this is your primary residence, you may be						

eligible for a Sr. Citizen exemption. You must apply by 3/1. For more information, call your assessor at 716/942-6016 Town Clerk/Tax Collector Office has been moved to the Front of the building. Please use front door.

Property description(s): 22 05 06

F,F(-). ==					
PENALTY SCHEDULE	Penalty/Interest	Amount	Total Due	TOTAL TAVES DIE	¢1 216 61
Due By: 01/31/2014	0.00	1,346.64	1,346.64	TOTAL TAXES DUE	\$1,346.64
02/28/2014	13.47	1,346.64	1,360.11		
03/31/2014	26.93	1 346 64	1 373 57		

Apply For Third Party Notification By: 11/30/2014

CHECK BOX [] AND RETURN ENTIRE BILL FOR RECEIPT

Bill No. 000018 2014 TOWN & COUNTY TAXES 042200 RECEIVER'S STUB 29.007-3-16 Ashford Town of: Pay By: 01/31/2014 Bank Code 0.00 1,346.64 1,346.64 School: West Valley Central 02/28/2014 13.47 1,346.64 1,360.11 Property Address: 9381 Nys Rte 240 TOTAL TAXES DUE 03/31/2014 26.93 1,346.64 1,373.57 \$1,346.64

Ahrens Edward I 5470 Ashford Hollow Rd West Valley, NY 14171



* For Fiscal Year 01/01/2014 to 12/31/2014

* Warrant Date 12/11/2013

Bill No. Sequence No.

000019 14 1 of 1

Page No.

MAKE CHECKS PAYABLE TO:

Patricia R Dashnaw, Tax Coll

PO Box 306 West Valley, NY 14171

716-942-6016 ext 8

TO PAY IN PERSON

Ashford Community Center 9377 Route 240 West Valley Jan Tu/Th 8-5 W 5-7 Sat 9-11 Feb Tu 8-2 Th 12-5

Mar Tu 8-2 Th 12-5

Ahrens Michael E 528 Banks Rd East Fayetteville, GA 30214

SWIS S/B/L ADDRESS & LEGAL DESCRIPTION & CK DIGIT

19.004-1-7.1 042200 Address: Dutch Hill Rd Town of: Ashford

West Valley Central School:

NYS Tax & Finance School District Code:

40,400

62.00

65.161

322 - Rural vac>10 Roll Sect. 1 **Parcel Dimensions:** 173.60 X 0.00

Account No.

Bank Code

Estimated State Aid:

CNTY 19,991,024

TOWN 144,476

PROPERTY TAXPAYER'S BILL OF RIGHTS

The Total Assessed Value of this property is:

The Uniform Percentage of Value used to establish assessments in your municipality was: The assessor estimates the Full Market Value of this property as of July 1, 2012 was:

If you feel your assessment is too high, you have the right to seek a reduction in the future. For further information, please talk to your assessor or go to www.cattco.org/real_property. Please note that the period for filing complaints

on the above assessment has passed.

Exemption	Value	Tax Purpose	Full Value Estimate	Exemption	Value	Tax Purpose	Full Value Estimate

PROPERTY TAXES		% Change From	Taxable Assessed Value or Units	Rates per \$1000		
Taxing Purpose	Total Tax Levy	Prior Year		or per Unit	Tax Amount	
County Tax - 2014	1,022,579	5.0	40,400.00	13.406789	541.63	
Medicaid	600,078	-2.0	40,400.00	7.867488	317.85	
Town Tax - 2014	414,872	36.5	40,400.00	5.419489	218.95	
West Valley Fire TOTA	L 167,093	0.0	40,400.00	2.094571	84.62	
If 65 or over, and this is your	primary residence, you may be					
eligible for a Sr. Citizen exemption. You must apply by 3/1.						
For more information, call your assessor at 716/942-6016						
Town Clerk/Tax Collector Of	fice has been moved to the					

Property description(s): 56 05 06

Front of the building. Please use front door.

PENALTY SCHEDULE	Penalty/Interest	<u>Amount</u>	Total Due	
Due By: 01/31/2014	0.00	1,163.05	1,163.05	
02/28/2014	11.63	1,163.05	1,174.68	
03/31/2014	23.26	1,163.05	1,186.31	

TOTAL TAXES DUE

\$1,163.05

Apply For Third Party Notification By: 11/30/2014

CHECK BOX [] AND RETURN ENTIRE BILL FOR RECEIPT

Bill No. 000019 2014 TOWN & COUNTY TAXES 042200 19.004-1-7.1 RECEIVER'S STUB Town of: Ashford Pay By: 01/31/2014 **Bank Code** 0.00 1.163.05 1.163.05 School: West Valley Central 02/28/2014 11.63 1,163.05 1,174.68 Property Address: Dutch Hill Rd TOTAL TAXES DUE 03/31/2014 1,163.05 23.26 1,186.31 \$1,163.05

Ahrens Michael E 528 Banks Rd East Fayetteville, GA 30214



* For Fiscal Year 01/01/2014 to 12/31/2014

* Warrant Date 12/11/2013

Bill No. Sequence No.

000020

Page No.

15 1 of 1

MAKE CHECKS PAYABLE TO:

Patricia R Dashnaw, Tax Coll PO Box 306

West Valley, NY 14171

716-942-6016 ext 8

TO PAY IN PERSON

Ashford Community Center 9377 Route 240 West Valley Jan Tu/Th 8-5 W 5-7 Sat 9-11

Feb Tu 8-2 Th 12-5 Mar Tu 8-2 Th 12-5

Aldrow-Boberg Kathryn Boberg Eric L

5321 Depot St West Valley, NY 14171 SWIS S/B/L ADDRESS & LEGAL DESCRIPTION & CK DIGIT

29.011-2-13 042200 Address: 5321 Depot St

Town of: Ashford

School: West Valley Central

NYS Tax & Finance School District Code:

220 - 2 Family Res Roll Sect. 1 **Parcel Dimensions:** 109.00 X 390.00

Account No.

Bank Code

CNTY 19,991,024

TOWN 144,476

PROPERTY TAXPAYER'S BILL OF RIGHTS

The Total Assessed Value of this property is:

The Uniform Percentage of Value used to establish assessments in your municipality was:

The assessor estimates the Full Market Value of this property as of July 1, 2012 was:

If you feel your assessment is too high, you have the right to seek a reduction in the future. For further information,

please talk to your assessor or go to www.cattco.org/real_property. Please note that the period for filing complaints on the above assessment has passed.

For more information, call your assessor at 716/942-6016 Town Clerk/Tax Collector Office has been moved to the

62,600

100.968

Estimated State Aid:

62.00

Value Tax Purpose Full Value Estimate Value Exemption Exemption Tax Purpose Full Value Estimate

PROPERTY TAXES		% Change From	Taxable Assessed Value or Units	Rates per \$1000			
Taxing Purpose	Total Tax Levy	Prior Year		or per Unit	Tax Amount		
County Tax - 2014	1,022,579	5.0	62,600.00	13.406789	839.26		
Medicaid	600,078	-2.0	62,600.00	7.867488	492.50		
Town Tax - 2014	414,872	36.5	62,600.00	5.419489	339.26		
West Valley Fire TOTA	L 167,093	0.0	62,600.00	2.094571	131.12		
West Valley Light TOTA	L 9,239	0.0	62,600.00	.743235	46.53		
If 65 or over, and this is your	orimary residence, you may be						
eligible for a Sr. Citizen exemption. You must apply by 3/1.							

Property description(s): 14 05 06

Front of the building. Please use front door.

Penaity/Interest	Amount	<u> 1 otal Due</u>
0.00	1,848.67	1,848.67
18.49	1,848.67	1,867.16
36.97	1,848.67	1,885.64
	0.00 18.49	0.00 1,848.67 18.49 1,848.67

TOTAL TAXES DUE

\$1,848.67

Apply For Third Party Notification By: 11/30/2014

CHECK BOX [] AND RETURN ENTIRE BILL FOR RECEIPT

Bill No. 000020 2014 TOWN & COUNTY TAXES 042200 RECEIVER'S STUB 29.011-2-13 Ashford Town of: Pay By: 01/31/2014 **Bank Code** 0.00 1.848.67 1.848.67 School: West Valley Central 02/28/2014 18.49 1,848.67 1,867.16 Property Address: 5321 Depot St TOTAL TAXES DUE 03/31/2014 1,848.67 1,885.64 36.97 \$1,848.67

Aldrow-Boberg Kathryn Boberg Eric L 5321 Depot St West Valley, NY 14171



* For Fiscal Year 01/01/2014 to 12/31/2014

* Warrant Date 12/11/2013

Bill No. Sequence No.

000021 16

Page No.

1 of 1

MAKE CHECKS PAYABLE TO:

TO PAY IN PERSON

Patricia R Dashnaw, Tax Coll PO Box 306

West Valley, NY 14171

Ashford Community Center 9377 Route 240 West Valley Jan Tu/Th 8-5 W 5-7 Sat 9-11 Feb Tu 8-2 Th 12-5 Mar Tu 8-2 Th 12-5

716-942-6016 ext 8

Alexander Lisa Marcell Alexander Douglas W 3164 Longmeadow Rd **Burlington Ontario** Canada L7M2X6, Canada L7M2X6

SWIS S/B/L ADDRESS & LEGAL DESCRIPTION & CK DIGIT

042200 28.004-2-1.7 Address: Prill Rd Town of: Ashford

West Valley Central School:

NYS Tax & Finance School District Code:

Roll Sect. 1 314 - Rural vac<10

Parcel Acreage: 4.30 Account No.

Bank Code

CNTY 19,991,024 **Estimated State Aid:**

6,000

62.00

TOWN 144,476

PROPERTY TAXPAYER'S BILL OF RIGHTS The Total Assessed Value of this property is:

The Uniform Percentage of Value used to establish assessments in your municipality was:

The assessor estimates the Full Market Value of this property as of July 1, 2012 was: 9,677 If you feel your assessment is too high, you have the right to seek a reduction in the future. For further information,

please talk to your assessor or go to www.cattco.org/real_property. Please note that the period for filing complaints on the above assessment has passed.

Value Tax Purpose Full Value Estimate Value Exemption Exemption Tax Purpose Full Value Estimate

PROPERTY TAXES <u>Taxing Purpose</u>	Total Tax Levy	% Change From <u>Prior Year</u>	Taxable Assessed Value or Units	Rates per \$1000 or per Unit	Tax Amount
County Tax - 2014	1,022,579	5.0	6,000.00	13.406789	80.44
Medicaid	600,078	-2.0	6,000.00	7.867488	47.20
Town Tax - 2014	414,872	36.5	6,000.00	5.419489	32.52
West Valley Fire TOTAL	167,093	0.0	6,000.00	2.094571	12.57
If 65 or over, and this is your prima	ry residence, you may be				
eligible for a Sr. Citizen exemption	You must apply by 3/1				

eligible for a Sr. Citizen exemption. You must apply by 3/1. For more information, call your assessor at 716/942-6016 Town Clerk/Tax Collector Office has been moved to the Front of the building. Please use front door.

Property description(s): 60,61/5/6

PENALTY SCHEDULE	Penalty/Interest	Amount	Total Due	TOTAL TAVES DUE
Due By: 01/31/2014	0.00	172.73	172.73	TOTAL TAXES DUE
02/28/2014	1.73	172.73	174.46	
03/31/2014	3.45	172.73	176.18	

\$172.73

Apply For Third Party Notification By: 11/30/2014

CHECK BOX [] AND RETURN ENTIRE BILL FOR RECEIPT

		2014 TOWN & 0	COUNTY TA	XES		Bill No. 000021
Town of:	Ashford	RECEIVER'S	S STUB			042200 28.004-2-1.7
School:	West Valley Central	Pay By: 01/31/2014	0.00	172.73	172.73	Bank Code
Property Address:	Prill Rd	02/28/2014	1.73	172.73	174.46	TOTAL TAXES DUE
	11111110	03/31/2014	3.45	172.73	176.18	\$172.73

Alexander Lisa Marcell Alexander Douglas W 3164 Longmeadow Rd **Burlington Ontario** Canada L7M2X6, Canada L7M2X6



* For Fiscal Year 01/01/2014 to 12/31/2014

* Warrant Date 12/11/2013

Bill No. Sequence No.

SWIS S/B/L ADDRESS & LEGAL DESCRIPTION & CK DIGIT

West Valley Central

1665

NYS Tax & Finance School District Code:

28.004-2-1.10

Prill Rd

Ashford

314 - Rural vac<10

Parcel Acreage:

000022

Roll Sect. 1

Page No.

17 1 of 1

MAKE CHECKS PAYABLE TO:

Patricia R Dashnaw, Tax Coll PO Box 306

West Valley, NY 14171

716-942-6016 ext 8

TO PAY IN PERSON

Ashford Community Center 9377 Route 240 West Valley Jan Tu/Th 8-5 W 5-7 Sat 9-11

Feb Tu 8-2 Th 12-5 Mar Tu 8-2 Th 12-5

Alexander Lisa Marcelle Alexander Douglas W 3164 Longmeadow Rd Burlington Ontario Canada L7M2X6, Canada L7M2X6

PROPERTY TAXPAYER'S BILL OF RIGHTS

For more information, call your assessor at 716/942-6016 Town Clerk/Tax Collector Office has been moved to the

Front of the building. Please use front door.

Estimated State Aid:

Account No.

Bank Code

042200

Address:

Town of:

School:

CNTY 19,991,024

4.25

TOWN 144,476 6,000

The Total Assessed Value of this property is: The Uniform Percentage of Value used to establish assessments in your municipality was:

62.00 The assessor estimates the Full Market Value of this property as of July 1, 2012 was: 9,677

If you feel your assessment is too high, you have the right to seek a reduction in the future. For further information, please talk to your assessor or go to www.cattco.org/real_property. Please note that the period for filing complaints on the above assessment has passed.

Value Tax Purpose Full Value Estimate Value Exemption Exemption Tax Purpose Full Value Estimate

PROPERTY TAXES <u>Taxing Purpose</u>	Total Tax Levy	% Change From <u>Prior Year</u>	Taxable Assessed Value or Units	Rates per \$1000 or per Unit	Tax Amount
County Tax - 2014	1,022,579	5.0	6,000.00	13.406789	80.44
Medicaid	600,078	-2.0	6,000.00	7.867488	47.20
Town Tax - 2014	414,872	36.5	6,000.00	5.419489	32.52
West Valley Fire TOTAL	167,093	0.0	6,000.00	2.094571	12.57
If 65 or over, and this is your p	rimary residence, you may be				
eligible for a Sr. Citizen exemp	otion. You must apply by 3/1.				

Property description(s): 60-5-6

PENALTY SCHEDULE	Penaity/Interest	Amount	<u> 1 otai Due</u>	TOTAL TAVECDIE
Due By: 01/31/2014	0.00	172.73	172.73	TOTAL TAXES DUE
02/28/2014	1.73	172.73	174.46	
03/31/2014	3.45	172.73	176.18	

\$172.73

Apply For Third Party Notification By: 11/30/2014

CHECK BOX [] AND RETURN ENTIRE BILL FOR RECEIPT

Bill No. 000022 2014 TOWN & COUNTY TAXES 042200 28.004-2-1.10 RECEIVER'S STUB Town of: Ashford 172.73 Bank Code Pay By: 01/31/2014 0.00 172.73 School: West Valley Central 02/28/2014 1.73 172.73 174.46 Property Address: Prill Rd TOTAL TAXES DUE 03/31/2014 176.18 3.45 172.73 \$172.73

Alexander Lisa Marcelle Alexander Douglas W 3164 Longmeadow Rd Burlington Ontario Canada L7M2X6, Canada L7M2X6



* For Fiscal Year 01/01/2014 to 12/31/2014

* Warrant Date 12/11/2013

Bill No. Sequence No.

000023

Page No. 1 of 1

18

MAKE CHECKS PAYABLE TO:

Patricia R Dashnaw, Tax Coll PO Box 306

West Valley, NY 14171

716-942-6016 ext 8

TO PAY IN PERSON

Ashford Community Center 9377 Route 240 West Valley Jan Tu/Th 8-5 W 5-7 Sat 9-11 Feb Tu 8-2 Th 12-5

Mar Tu 8-2 Th 12-5

Ambrose Jeffrey J 10400 Beech Tree Rd West Valley, NY 14171

SWIS S/B/L ADDRESS & LEGAL DESCRIPTION & CK DIGIT

20.002-3-10.6 042200

Address: 10400 Beech Tree Rd

Town of: Ashford

West Valley Central School:

NYS Tax & Finance School District Code:

66,800

62.00

107,742

210 - 1 Family Res Roll Sect. 1 Parcel Acreage: 5.20

Account No.

Bank Code

Estimated State Aid:

CNTY 19,991,024

TOWN 144,476

PROPERTY TAXPAYER'S BILL OF RIGHTS

The Total Assessed Value of this property is:

For more information, call your assessor at 716/942-6016 Town Clerk/Tax Collector Office has been moved to the

The Uniform Percentage of Value used to establish assessments in your municipality was: The assessor estimates the Full Market Value of this property as of July 1, 2012 was:

If you feel your assessment is too high, you have the right to seek a reduction in the future. For further information, please talk to your assessor or go to www.cattco.org/real_property. Please note that the period for filing complaints on the above assessment has passed.

Value Tax Purpose Full Value Estimate Value Exemption Exemption Tax Purpose Full Value Estimate

PROPERTY TAXES Taxing Purpose	Total Tax Levy	% Change From <u>Prior Year</u>	Taxable Assessed Value or Units	Rates per \$1000 or per Unit	Tax Amount
County Tax - 2014	1,022,579	5.0	66,800.00	13.406789	895.57
Medicaid	600,078	-2.0	66,800.00	7.867488	525.55
Town Tax - 2014	414,872	36.5	66,800.00	5.419489	362.02
West Valley Fire TOTAL	167,093	0.0	66,800.00	2.094571	139.92
If 65 or over, and this is your primary residence, you may be					
eligible for a Sr. Citizen exemption.	You must apply by 3/1.				

Property description(s): 43 06 06

Front of the building. Please use front door.

Penalty/Interest	<u>Amount</u>	Total Due
0.00	1,923.06	1,923.06
19.23	1,923.06	1,942.29
38.46	1,923.06	1,961.52
	0.00 19.23	0.00 1,923.06 19.23 1,923.06

TOTAL TAXES DUE

38.46

\$1,923.06

\$1,923.06

Apply For Third Party Notification By: 11/30/2014

1,961.52

CHECK BOX [] AND RETURN ENTIRE BILL FOR RECEIPT

Bill No. 000023 2014 TOWN & COUNTY TAXES 042200 20.002-3-10.6 RECEIVER'S STUB Ashford Town of: Pay By: 01/31/2014 **Bank Code** 0.00 1.923.06 1.923.06 School: West Valley Central 02/28/2014 19.23 1,923.06 1,942.29 Property Address: 10400 Beech Tree Rd TOTAL TAXES DUE

03/31/2014

Ambrose Jeffrey J 10400 Beech Tree Rd West Valley, NY 14171



1,923.06

* For Fiscal Year 01/01/2014 to 12/31/2014

* Warrant Date 12/11/2013

Bill No. Sequence No.

000024

Page No.

19 1 of 1

MAKE CHECKS PAYABLE TO:

Patricia R Dashnaw, Tax Coll

West Valley, NY 14171

716-942-6016 ext 8

PO Box 306

SWIS S/B/L ADDRESS & LEGAL DESCRIPTION & CK DIGIT

20.002-3-10.7 042200 Address: Beech Tree Rd

Town of: Ashford

West Valley Central School:

NYS Tax & Finance School District Code:

314 - Rural vac<10 Roll Sect. 1 Parcel Acreage: 5.20

Account No.

Bank Code

CNTY 19,991,024 **Estimated State Aid:**

TOWN 144,476 4,200

The Total Assessed Value of this property is:

Ambrose Jeffrey J

PROPERTY TAXPAYER'S BILL OF RIGHTS

10400 Beech Tree Rd West Valley, NY 14171

The Uniform Percentage of Value used to establish assessments in your municipality was: 62.00 The assessor estimates the Full Market Value of this property as of July 1, 2012 was: 6,774

TO PAY IN PERSON

Ashford Community Center

9377 Route 240 West Valley

Feb Tu 8-2 Th 12-5

Mar Tu 8-2 Th 12-5

Jan Tu/Th 8-5 W 5-7 Sat 9-11

If you feel your assessment is too high, you have the right to seek a reduction in the future. For further information, please talk to your assessor or go to www.cattco.org/real_property. Please note that the period for filing complaints on the above assessment has passed.

Value Tax Purpose Full Value Estimate Value Exemption Exemption Tax Purpose Full Value Estimate

PROPERTY TAXES Taxing Purpose	Total Tax Levy	% Change From <u>Prior Year</u>	Taxable Assessed Value or Units	Rates per \$1000 or per Unit	Tax Amount
County Tax - 2014	1,022,579	5.0	4,200.00	13.406789	56.31
Medicaid	600,078	-2.0	4,200.00	7.867488	33.04
Town Tax - 2014	414,872	36.5	4,200.00	5.419489	22.76
West Valley Fire TOTA	L 167,093	0.0	4,200.00	2.094571	8.80
If 65 or over, and this is your	primary residence, you may be				
eligible for a Sr. Citizen exemption. You must apply by 3/1.					
For more information, call yo	ur assessor at 716/942-6016				
Town Clerk/Tax Collector Of	fice has been moved to the				

Property description(s): 43 06 06

Front of the building. Please use front door.

PENALTY SCHEDULE	Penalty/Interest	Amount	Total Due	TOTAL TAXES DUE	\$130
Due By: 01/31/2014	0.00	120.91	120.91	TOTAL TAXES DUE	\$12 0
02/28/2014	1.21	120.91	122.12		
03/31/2014	2.42	120.91	123.33		

0.91

Apply For Third Party Notification By: 11/30/2014

CHECK BOX [] AND RETURN ENTIRE BILL FOR RECEIPT

		2014 TOWN & C	COUNTY TA	XES		BIII NO.	000024
Town of:	Ashford	RECEIVER'S	S STUB			042200	20.002-3-10.7
School:	West Valley Central	Pay By: 01/31/2014	0.00	120.91	120.91	Bank Coo	de
Property Address:	Beech Tree Rd	02/28/2014	1.21	120.91	122.12	TOTAL	TAXES DUE
1 ,		03/31/2014	2.42	120.91	123.33	101112	\$120.91

Ambrose Jeffrey J 10400 Beech Tree Rd West Valley, NY 14171



* For Fiscal Year 01/01/2014 to 12/31/2014

* Warrant Date 12/11/2013

Bill No. Sequence No.

000025 20

Page No. 1 of 1

MAKE CHECKS PAYABLE TO:

Patricia R Dashnaw, Tax Coll PO Box 306

West Valley, NY 14171

716-942-6016 ext 8

TO PAY IN PERSON

Ashford Community Center 9377 Route 240 West Valley Jan Tu/Th 8-5 W 5-7 Sat 9-11

Feb Tu 8-2 Th 12-5 Mar Tu 8-2 Th 12-5

Ambrose Richard D 10338 Beech Tree Rd West Valley, NY 14171 SWIS S/B/L ADDRESS & LEGAL DESCRIPTION & CK DIGIT

20.002-3-10.1 042200 Address: Beech Tree Rd

Town of: Ashford

West Valley Central School:

NYS Tax & Finance School District Code:

314 - Rural vac<10 Roll Sect. 1

4.65

Parcel Acreage: Account No.

Bank Code

CNTY 19,991,024 **Estimated State Aid:**

3,800

62.00

6.129

TOWN 144,476

PROPERTY TAXPAYER'S BILL OF RIGHTS

The Total Assessed Value of this property is:

The Uniform Percentage of Value used to establish assessments in your municipality was: The assessor estimates the Full Market Value of this property as of July 1, 2012 was:

If you feel your assessment is too high, you have the right to seek a reduction in the future. For further information, please talk to your assessor or go to www.cattco.org/real_property. Please note that the period for filing complaints

on the above assessment has passed.

Exemption	Value	Tax Purpose	Full Value Estimate	Exemption	Value	Tax Purpose	Full Value Estimate
Exchiption	v aruc	Tux Turpose	I dii value Estillate	Excliption	v aruc	Tax Turpose	Tull value Estillate

PROPERTY TAXES Taxing Purpose	Total Tax Levy	% Change From <u>Prior Year</u>	Taxable Assessed Value or Units	Rates per \$1000 or per Unit	Tax Amount
County Tax - 2014	1,022,579	5.0	3,800.00	13.406789	50.95
Medicaid	600,078	-2.0	3,800.00	7.867488	29.90
Town Tax - 2014	414,872	36.5	3,800.00	5.419489	20.59
West Valley Fire TO	TAL 167,093	0.0	3,800.00	2.094571	7.96
If 65 or over, and this is yo	ur primary residence, you may be				
eligible for a Sr. Citizen exemption. You must apply by 3/1.					
For more information, call	your assessor at 716/942-6016				
Town Clerk/Tax Collector	Office has been moved to the				

Property description(s): 43 06 06

Front of the building. Please use front door.

PENALTY SCHEDULE	renaity/interest	Amount	10tai Due
Due By: 01/31/2014	0.00	109.40	109.40
02/28/2014	1.09	109.40	110.49
03/31/2014	2.19	109.40	111.59

TOTAL TAXES DUE

\$109.40

Apply For Third Party Notification By: 11/30/2014

CHECK BOX [] AND RETURN ENTIRE BILL FOR RECEIPT

Bill No. 000025 2014 TOWN & COUNTY TAXES 042200 20.002-3-10.1 RECEIVER'S STUB Ashford Town of: 109.40 Bank Code Pay By: 01/31/2014 0.00 109.40 West Valley Central School: 02/28/2014 1.09 109.40 110.49 Property Address: Beech Tree Rd TOTAL TAXES DUE 2.19 03/31/2014 109.40 111.59 \$109.40

Ambrose Richard D 10338 Beech Tree Rd West Valley, NY 14171



* For Fiscal Year 01/01/2014 to 12/31/2014

* Warrant Date 12/11/2013

Bill No. Sequence No.

000026 21

Page No. 1 of 1

MAKE CHECKS PAYABLE TO:

Patricia R Dashnaw, Tax Coll PO Box 306

West Valley, NY 14171

716-942-6016 ext 8

TO PAY IN PERSON

Ashford Community Center 9377 Route 240 West Valley Jan Tu/Th 8-5 W 5-7 Sat 9-11 Feb Tu 8-2 Th 12-5

Mar Tu 8-2 Th 12-5

Ambrose Richard D 10338 Beech Tree Rd West Valley, NY 14171

SWIS S/B/L ADDRESS & LEGAL DESCRIPTION & CK DIGIT

20.002-3-10.10 042200 Address: 10338 Beech Tree Rd

Town of: Ashford

West Valley Central School:

NYS Tax & Finance School District Code:

210 - 1 Family Res Roll Sect. 1 4.70

Parcel Acreage: Account No.

Bank Code

CNTY 19,991,024 **Estimated State Aid:**

59,600

62.00

96,129

TOWN 144,476

PROPERTY TAXPAYER'S BILL OF RIGHTS

The Total Assessed Value of this property is:

The Uniform Percentage of Value used to establish assessments in your municipality was: The assessor estimates the Full Market Value of this property as of July 1, 2012 was:

If you feel your assessment is too high, you have the right to seek a reduction in the future. For further information, please talk to your assessor or go to www.cattco.org/real_property. Please note that the period for filing complaints on the above assessment has passed.

For more information, call your assessor at 716/942-6016 Town Clerk/Tax Collector Office has been moved to the

Front of the building. Please use front door.

Value Tax Purpose Full Value Estimate Value Exemption Exemption Tax Purpose Full Value Estimate Cvet C/t 12,400 COUNTY/TOWN 20,000

PROPERTY TAXES <u>Taxing Purpose</u>	Total Tax Levy	% Change From <u>Prior Year</u>	Taxable Assessed Value or Units	Rates per \$1000 or per Unit	Tax Amount	
County Tax - 2014	1,022,579	5.0	47,200.00	13.406789	632.80	
Medicaid	600,078	-2.0	47,200.00	7.867488	371.35	
Town Tax - 2014	414,872	36.5	47,200.00	5.419489	255.80	
West Valley Fire TOTAL	167,093	0.0	59,600.00	2.094571	124.84	
If 65 or over, and this is your primary residence, you may be						
eligible for a Sr. Citizen exemption	. You must apply by 3/1.					

Property description(s): 43 06 06

PENALTY SCHEDULE	Penaity/Interest	<u>Amount</u>	Total Due
Due By: 01/31/2014	0.00	1,384.79	1,384.79
02/28/2014	13.85	1,384.79	1,398.64
03/31/2014	27.70	1,384.79	1,412.49

TOTAL TAXES DUE

\$1,384.79

Apply For Third Party Notification By: 11/30/2014

CHECK BOX [] AND RETURN ENTIRE BILL FOR RECEIPT

Bill No. 000026 2014 TOWN & COUNTY TAXES 042200 20.002-3-10.10 RECEIVER'S STUB Ashford Town of: Pay By: 01/31/2014 **Bank Code** 0.00 1.384.79 1.384.79 School: West Valley Central 02/28/2014 13.85 1,384.79 1,398.64 Property Address: 10338 Beech Tree Rd TOTAL TAXES DUE 03/31/2014 27.70 1,384.79 1,412.49 \$1,384.79

Ambrose Richard D 10338 Beech Tree Rd West Valley, NY 14171



* For Fiscal Year 01/01/2014 to 12/31/2014

* Warrant Date 12/11/2013

Bill No. Sequence No.

Page No.

3.21

000027

22 1 of 1

MAKE CHECKS PAYABLE TO:

Patricia R Dashnaw, Tax Coll PO Box 306

West Valley, NY 14171

716-942-6016 ext 8

TO PAY IN PERSON

Ashford Community Center 9377 Route 240 West Valley Jan Tu/Th 8-5 W 5-7 Sat 9-11

Feb Tu 8-2 Th 12-5 Mar Tu 8-2 Th 12-5

Ames Gabriele 2080 River Rd

Niagara Falls, NY 14304

SWIS S/B/L ADDRESS & LEGAL DESCRIPTION & CK DIGIT

20.004-1-21 042200

Address: 5110 Felton Hill Rd

Town of: Ashford

West Valley Central School:

NYS Tax & Finance School District Code:

27,300

62.00

44.032

260 - Seasonal res Roll Sect. 1

Account No. 1060

Bank Code

Parcel Acreage:

Estimated State Aid:

CNTY 19,991,024

TOWN 144,476

PROPERTY TAXPAYER'S BILL OF RIGHTS

The Total Assessed Value of this property is:

The Uniform Percentage of Value used to establish assessments in your municipality was: The assessor estimates the Full Market Value of this property as of July 1, 2012 was:

If you feel your assessment is too high, you have the right to seek a reduction in the future. For further information, please talk to your assessor or go to www.cattco.org/real_property. Please note that the period for filing complaints on the above assessment has passed.

Exemption	<u>Value</u>	Tax Purpose	Full Value Estimate	<u>Exemption</u>	<u>Value</u>	Tax Purpose	Full Value Estimate

PROPERTY TAXES Taxing Purpose	Total Tax Levy	% Change From <u>Prior Year</u>	Taxable Assessed Value or Units	Rates per \$1000 or per Unit	Tax Amount
County Tax - 2014	1,022,579	5.0	27,300.00	13.406789	366.01
Medicaid	600,078	-2.0	27,300.00	7.867488	214.78
Town Tax - 2014	414,872	36.5	27,300.00	5.419489	147.95
School Relevy					1,156.50
West Valley Fire TOTA	L 167,093	0.0	27,300.00	2.094571	57.18
If 65 or over, and this is your	primary residence, you may be				
eligible for a Sr. Citizen exem	ption. You must apply by 3/1.				
For more information, call yo	ur assessor at 716/942-6016				
Town Clerk/Tax Collector Of	fice has been moved to the				
Front of the building. Please	ise front door.				

Property description(s): 07 05 06 SUB LOT 15 HIGH PINES DR

E renaity/interest	Amount	1 otai Due
0.00	1,942.42	1,942.42
19.42	1,942.42	1,961.84
38.85	1,942.42	1,981.27
	0.00 19.42	0.00 1,942.42 19.42 1,942.42

TOTAL TAXES DUE

\$1,942.42

Apply For Third Party Notification By: 11/30/2014

CHECK BOX [] AND RETURN ENTIRE BILL FOR RECEIPT

2014 TOWN & COUNTY TAXES RECEIVER'S STUB

Pay By: 01/31/2014 0.00 1,942,42 1.942.42 02/28/2014 19.42 1,942.42 1,961.84 03/31/2014 38.85 1,942.42 1,981.27

TOTAL TAXES DUE

042200

Bank Code

Bill No.

\$1,942.42

20.004-1-21

000027

Ames Gabriele 2080 River Rd Niagara Falls, NY 14304

Town of:

School:

Property Address:

Ashford

West Valley Central

5110 Felton Hill Rd



* For Fiscal Year 01/01/2014 to 12/31/2014

* Warrant Date 12/11/2013

Bill No. Sequence No.

000028 23

Page No. 1 of 1

MAKE CHECKS PAYABLE TO:

Patricia R Dashnaw, Tax Coll

PO Box 306 West Valley, NY 14171

716-942-6016 ext 8

TO PAY IN PERSON

Ashford Community Center 9377 Route 240 West Valley Jan Tu/Th 8-5 W 5-7 Sat 9-11 Feb Tu 8-2 Th 12-5

Mar Tu 8-2 Th 12-5

Anderson Patricia L 9090 Nys Rte 240 West Valley, NY 14171

SWIS S/B/L ADDRESS & LEGAL DESCRIPTION & CK DIGIT

29.002-1-16.9 042200

Address: 9090 Nys Rte 240

Town of: Ashford

School: West Valley Central

NYS Tax & Finance School District Code:

57,700

62.00

93.065

210 - 1 Family Res Roll Sect. 1 **Parcel Dimensions:** 165.00 X 225.00

Account No.

Bank Code

Estimated State Aid:

CNTY 19,991,024

TOWN 144,476

PROPERTY TAXPAYER'S BILL OF RIGHTS

The Total Assessed Value of this property is:

The Uniform Percentage of Value used to establish assessments in your municipality was:

The assessor estimates the Full Market Value of this property as of July 1, 2012 was:

If you feel your assessment is too high, you have the right to seek a reduction in the future. For further information, please talk to your assessor or go to www.cattco.org/real_property. Please note that the period for filing complaints

on the above assessment has passed.

Value Tax Purpose Full Value Estimate Value Exemption Exemption Tax Purpose Full Value Estimate

PROPERTY TAXE	<u>S</u>		% Change From	Taxable Assessed Value or Units	Rates per \$1000	
Taxing Purpose		Total Tax Levy	Prior Year		<u>or per Unit</u>	Tax Amount
County Tax - 2014		1,022,579	5.0	57,700.00	13.406789	773.57
Medicaid		600,078	-2.0	57,700.00	7.867488	453.95
Town Tax - 2014		414,872	36.5	57,700.00	5.419489	312.70
West Valley Fire	TOTAL	167,093	0.0	57,700.00	2.094571	120.86
West Valley Light	TOTAL	9,239	0.0	34,620.00	.743235	25.73
If 65 or over and this	s is vour nrima	ry residence, you may be				

If 65 or over, and this is your primary residence, you may be eligible for a Sr. Citizen exemption. You must apply by 3/1. For more information, call your assessor at 716/942-6016 Town Clerk/Tax Collector Office has been moved to the Front of the building. Please use front door.

Property description(s): 13 05 06

PENALTY SCHEDULE	Penalty/Interest	Amount	Total Due	$T \cap T$
Due By: 01/31/2014	0.00	1,686.81	1,686.81	TOT
02/28/2014	16.87	1,686.81	1,703.68	
03/31/2014	33.74	1,686.81	1,720.55	

TAL TAXES DUE

\$1,686.81

000028

Apply For Third Party Notification By: 11/30/2014

CHECK BOX [] AND RETURN ENTIRE BILL FOR RECEIPT

2014 TOWN & COUNTY TAXES RECEIVER'S STUB

Pay By: 01/31/2014 0.00 1.686.81 1.686.81 02/28/2014 16.87 1,686.81 1,703.68 03/31/2014 33.74 1,686.81 1,720.55

Bank Code TOTAL TAXES DUE

Bill No.

\$1,686.81

042200 29.002-1-16.9

Anderson Patricia L 9090 Nys Rte 240 West Valley, NY 14171

Town of:

School:

Property Address:

Ashford

West Valley Central

9090 Nys Rte 240



* For Fiscal Year 01/01/2014 to 12/31/2014

* Warrant Date 12/11/2013

Bill No. Sequence No.

7.65

000029

Roll Sect. 1

Page No.

24

1 of 1

MAKE CHECKS PAYABLE TO:

Patricia R Dashnaw, Tax Coll PO Box 306

West Valley, NY 14171

716-942-6016 ext 8

TO PAY IN PERSON

Ashford Community Center 9377 Route 240 West Valley Jan Tu/Th 8-5 W 5-7 Sat 9-11

Feb Tu 8-2 Th 12-5 Mar Tu 8-2 Th 12-5

Anstett Michelle 6800 Schwartz Rd West Valley, NY 14171 SWIS S/B/L ADDRESS & LEGAL DESCRIPTION & CK DIGIT

10.004-1-1.3 042200

Address: 6800 Schwartz Rd

Town of: Ashford

Griffith Institute School:

NYS Tax & Finance School District Code:

270 - Mfg housing

Parcel Acreage: Account No.

Bank Code

CNTY 19,991,024 **Estimated State Aid:**

48,300

62.00

77.903

TOWN 144,476

PROPERTY TAXPAYER'S BILL OF RIGHTS

The Total Assessed Value of this property is:

For more information, call your assessor at 716/942-6016 Town Clerk/Tax Collector Office has been moved to the

Front of the building. Please use front door.

The Uniform Percentage of Value used to establish assessments in your municipality was: The assessor estimates the Full Market Value of this property as of July 1, 2012 was:

If you feel your assessment is too high, you have the right to seek a reduction in the future. For further information, please talk to your assessor or go to www.cattco.org/real_property. Please note that the period for filing complaints on the above assessment has passed.

Value Tax Purpose Full Value Estimate Value Exemption Exemption Tax Purpose Full Value Estimate

PROPERTY TAXES <u>Taxing Purpose</u>	<u>Total Tax Levy</u>	% Change From <u>Prior Year</u>	Taxable Assessed Value or Units	Rates per \$1000 or per Unit	Tax Amount		
County Tax - 2014	1,022,579	5.0	48,300.00	13.406789	647.55		
Medicaid	600,078	-2.0	48,300.00	7.867488	380.00		
Town Tax - 2014	414,872	36.5	48,300.00	5.419489	261.76		
West Valley Fire TOTAL	167,093	0.0	48,300.00	2.094571	101.17		
If 65 or over, and this is your primary residence, you may be							
eligible for a Sr. Citizen exemption	. You must apply by 3/1.						

Property description(s): 78,6,6

PENALTY SCHEDULE	Penalty/Interest	Amount	Total Due	TOTAL TAYED DIE
Due By: 01/31/2014	0.00	1,390.48	1,390.48	TOTAL TAXES DUE
02/28/2014	13.90	1,390.48	1,404.38	
03/31/2014	27.81	1,390.48	1,418.29	

\$1,390.48

Apply For Third Party Notification By: 11/30/2014

CHECK BOX [] AND RETURN ENTIRE BILL FOR RECEIPT

Bill No. 000029 2014 TOWN & COUNTY TAXES 042200 10.004-1-1.3 RECEIVER'S STUB Ashford Town of: **Bank Code** Pay By: 01/31/2014 0.00 1.390.48 1,390.48 School: Griffith Institute 02/28/2014 13.90 1,390.48 1,404.38 Property Address: TOTAL TAXES DUE 6800 Schwartz Rd 03/31/2014 27.81 1,390.48 1,418.29 \$1,390.48

Anstett Michelle 6800 Schwartz Rd West Valley, NY 14171



* For Fiscal Year 01/01/2014 to 12/31/2014

* Warrant Date 12/11/2013

Bill No. Sequence No.

000030

Page No.

25 1 of 1

MAKE CHECKS PAYABLE TO:

Patricia R Dashnaw, Tax Coll PO Box 306

West Valley, NY 14171

716-942-6016 ext 8

TO PAY IN PERSON

Ashford Community Center 9377 Route 240 West Valley Jan Tu/Th 8-5 W 5-7 Sat 9-11

Feb Tu 8-2 Th 12-5 Mar Tu 8-2 Th 12-5

Armknecht Neil Schweickert Michelle 5800 Cole Rd West Valley, NY 14171 SWIS S/B/L ADDRESS & LEGAL DESCRIPTION & CK DIGIT

11.003-1-19.5 042200

Address: Cole Rd Town of: Ashford

Griffith Institute School:

NYS Tax & Finance School District Code:

314 - Rural vac<10 Roll Sect. 1 5.85

Parcel Acreage:

Account No.

Bank Code

CNTY 19,991,024 **Estimated State Aid:**

10,300

62.00

16.613

TOWN 144,476

PROPERTY TAXPAYER'S BILL OF RIGHTS

The Total Assessed Value of this property is:

The Uniform Percentage of Value used to establish assessments in your municipality was: The assessor estimates the Full Market Value of this property as of July 1, 2012 was:

If you feel your assessment is too high, you have the right to seek a reduction in the future. For further information, please talk to your assessor or go to www.cattco.org/real_property. Please note that the period for filing complaints

on the above assessment has passed.

Value Tax Purpose Full Value Estimate Value Exemption Exemption Tax Purpose Full Value Estimate

PROPERTY TAXES <u>Taxing Purpose</u>	Total Tax Levy	% Change From <u>Prior Year</u>	Taxable Assessed Value or Units	Rates per \$1000 or per Unit	Tax Amount
County Tax - 2014	1,022,579	5.0	10,300.00	13.406789	138.09
Medicaid	600,078	-2.0	10,300.00	7.867488	81.04
Town Tax - 2014	414,872	36.5	10,300.00	5.419489	55.82
West Valley Fire TOT	AL 167,093	0.0	10,300.00	2.094571	21.57
If 65 or over, and this is you	r primary residence, you may be				

eligible for a Sr. Citizen exemption. You must apply by 3/1. For more information, call your assessor at 716/942-6016 Town Clerk/Tax Collector Office has been moved to the Front of the building. Please use front door.

Property description(s): 53 06 06

PENALTY SCHEDULE	Penalty/Interest	Amount	Total Due	TOTAL TAYED DIE
Due By: 01/31/2014	0.00	296.52	296.52	TOTAL TAXES DUE
02/28/2014	2.97	296.52	299.49	
03/31/2014	5.93	296.52	302.45	

\$296.52

Apply For Third Party Notification By: 11/30/2014

CHECK BOX [] AND RETURN ENTIRE BILL FOR RECEIPT

Bill No. 000030 2014 TOWN & COUNTY TAXES 042200 11.003-1-19.5 RECEIVER'S STUB Ashford Town of: Pay By: 01/31/2014 **Bank Code** 0.00 296.52 296.52 School: Griffith Institute 02/28/2014 2.97 296.52 299.49 Property Address: TOTAL TAXES DUE Cole Rd 03/31/2014 5.93 296.52 302.45 \$296.52

Armknecht Neil Schweickert Michelle 5800 Cole Rd West Valley, NY 14171



* For Fiscal Year 01/01/2014 to 12/31/2014

* Warrant Date 12/11/2013

Bill No. Sequence No.

000031

Roll Sect. 1

26

Page No. 1 of 1

MAKE CHECKS PAYABLE TO:

Patricia R Dashnaw, Tax Coll PO Box 306

West Valley, NY 14171

716-942-6016 ext 8

TO PAY IN PERSON

Ashford Community Center 9377 Route 240 West Valley Jan Tu/Th 8-5 W 5-7 Sat 9-11 Feb Tu 8-2 Th 12-5

Mar Tu 8-2 Th 12-5

Arnone Anthony J 10860 Nys Rte 240 West Valley, NY 14171

SWIS S/B/L ADDRESS & LEGAL DESCRIPTION & CK DIGIT

11.003-1-21.1 042200

Address: 10860 Nys Rte 240

Town of: Ashford

Griffith Institute School:

NYS Tax & Finance School District Code:

210 - 1 Family Res 7.90

Parcel Acreage: Account No. 0112

Bank Code

CNTY 19,991,024 **Estimated State Aid:** 80,900

62.00

130,484

TOWN 144,476

PROPERTY TAXPAYER'S BILL OF RIGHTS

The Total Assessed Value of this property is:

The Uniform Percentage of Value used to establish assessments in your municipality was:

The assessor estimates the Full Market Value of this property as of July 1, 2012 was:

If you feel your assessment is too high, you have the right to seek a reduction in the future. For further information, please talk to your assessor or go to www.cattco.org/real_property. Please note that the period for filing complaints on the above assessment has passed.

Exemption	<u>Value</u>	Tax Purpose	Full Value Estimate	Exemption	Value	Tax Purpose	Full Value Estimate
------------------	--------------	-------------	---------------------	------------------	-------	-------------	---------------------

PROPERTY TAXES <u>Taxing Purpose</u>	Total Tax Levy	% Change From <u>Prior Year</u>	Taxable Assessed Value or Units	Rates per \$1000 or per Unit	Tax Amount	
County Tax - 2014	1,022,579	5.0	80,900.00	13.406789	1,084.61	
Medicaid	600,078	-2.0	80,900.00	7.867488	636.48	
Town Tax - 2014	414,872	36.5	80,900.00	5.419489	438.44	
West Valley Fire TOTAL	167,093	0.0	80,900.00	2.094571	169.45	
If 65 or over, and this is your pri	mary residence, you may be					
eligible for a Sr. Citizen exemption. You must apply by 3/1.						
For more information, call your assessor at 716/942-6016						
Town Clerk/Tax Collector Office	e has been moved to the					

Property description(s): 58 06 06

Front of the building. Please use front door.

Penalty/Interest	<u>Amount</u>	Total Due
0.00	2,328.98	2,328.98
23.29	2,328.98	2,352.27
46.58	2,328.98	2,375.56
	0.00 23.29	0.00 2,328.98 23.29 2,328.98

TOTAL TAXES DUE

\$2,328.98

Apply For Third Party Notification By: 11/30/2014

Griffith Institute

10860 Nys Rte 240

CHECK BOX [] AND RETURN ENTIRE BILL FOR RECEIPT

2014 TOWN & COUNTY TAXES RECEIVER'S STUB Ashford Town of:

Pay By: 01/31/2014 0.00 02/28/2014

03/31/2014

2,328,98 23.29 2,328.98 46.58 2,328.98

2,328.98 2,352.27 2,375.56

Bill No. 000031 042200 11.003-1-21.1

Bank Code

TOTAL TAXES DUE

\$2,328.98

Arnone Anthony J 10860 Nys Rte 240 West Valley, NY 14171

School:

Property Address:



* For Fiscal Year 01/01/2014 to 12/31/2014

* Warrant Date 12/11/2013

Bill No. Sequence No.

6.89

000032 27

Page No.

1 of 1

MAKE CHECKS PAYABLE TO:

Patricia R Dashnaw, Tax Coll PO Box 306

West Valley, NY 14171

716-942-6016 ext 8

TO PAY IN PERSON

Ashford Community Center 9377 Route 240 West Valley Jan Tu/Th 8-5 W 5-7 Sat 9-11 Feb Tu 8-2 Th 12-5

Mar Tu 8-2 Th 12-5

Aronson Jeffrev S 10927 Bond Rd West Valley, NY 14171

SWIS S/B/L ADDRESS & LEGAL DESCRIPTION & CK DIGIT

11.003-1-1 042200 Address: 10922 Bond Rd

Town of: Ashford Griffith Institute School:

NYS Tax & Finance School District Code:

80,200

62.00

129,355

210 - 1 Family Res Roll Sect. 1

Parcel Acreage:

Account No.

Bank Code

Estimated State Aid:

CNTY 19,991,024

TOWN 144,476

PROPERTY TAXPAYER'S BILL OF RIGHTS

The Total Assessed Value of this property is:

The Uniform Percentage of Value used to establish assessments in your municipality was:

The assessor estimates the Full Market Value of this property as of July 1, 2012 was:

If you feel your assessment is too high, you have the right to seek a reduction in the future. For further information, please talk to your assessor or go to www.cattco.org/real_property. Please note that the period for filing complaints on the above assessment has passed.

Exemption	<u>Value</u>	Tax Purpose	Full Value Estimate	Exemption	Value	Tax Purpose	Full Value Estimate
------------------	--------------	-------------	---------------------	------------------	-------	-------------	---------------------

PROPERTY TAXES		% Change From	Taxable Assessed Value or Units	Rates per \$1000		
Taxing Purpose	Total Tax Levy	Prior Year		or per Unit	Tax Amount	
County Tax - 2014	1,022,579	5.0	80,200.00	13.406789	1,075.22	
Medicaid	600,078	-2.0	80,200.00	7.867488	630.97	
Town Tax - 2014	414,872	36.5	80,200.00	5.419489	434.64	
School Relevy					2,185.64	
West Valley Fire TO	ΓAL 167,093	0.0	80,200.00	2.094571	167.98	
If 65 or over, and this is you	ur primary residence, you may be					
eligible for a Sr. Citizen exe	emption. You must apply by 3/1.					
For more information, call your assessor at 716/942-6016						
Town Clerk/Tax Collector Office has been moved to the						
Front of the building. Pleas	e use front door.					

Property description(s): 64/69 06 06

Penalty/Interest	<u>Amount</u>	Total Due
0.00	4,494.45	4,494.45
44.94	4,494.45	4,539.39
89.89	4,494.45	4,584.34
	0.00 44.94	0.00 4,494.45 44.94 4,494.45

TOTAL TAXES DUE

89.89

\$4,494.45

000032

\$4,494.45

11.003-1-1

Apply For Third Party Notification By: 11/30/2014

4,584.34

CHECK BOX [] AND RETURN ENTIRE BILL FOR RECEIPT

Bill No. 2014 TOWN & COUNTY TAXES 042200 RECEIVER'S STUB Ashford Town of: Pay By: 01/31/2014 **Bank Code** 0.00 4,494,45 4,494,45 School: Griffith Institute 02/28/2014 44.94 4,494.45 4,539.39 Property Address: 10922 Bond Rd TOTAL TAXES DUE

03/31/2014

Aronson Jeffrey S 10927 Bond Rd West Valley, NY 14171



4,494.45

* For Fiscal Year 01/01/2014 to 12/31/2014

* Warrant Date 12/11/2013

Bill No. Sequence No.

Page No.

MAKE CHECKS PAYABLE TO:

Patricia R Dashnaw, Tax Coll PO Box 306

West Valley, NY 14171

716-942-6016 ext 8

Ash Michael A Ash William R 5685 Michener Rd Sherkston, Ontario, Canada

L3C6L4

SWIS S/B/L ADDRESS & LEGAL DESCRIPTION & CK DIGIT

20.002-3-29 042200

Address: 5418 Gooseneck Rd

Town of: Ashford

West Valley Central School:

NYS Tax & Finance School District Code:

5,300

62.00

8,548

312 - Vac w/imprv Roll Sect. 1 **Parcel Dimensions:** 50.00 X 130.00

Account No.

Bank Code

Estimated State Aid:

CNTY 19,991,024

TOWN 144,476

TO PAY IN PERSON

Ashford Community Center

9377 Route 240 West Valley

Feb Tu 8-2 Th 12-5

Mar Tu 8-2 Th 12-5

Jan Tu/Th 8-5 W 5-7 Sat 9-11

PROPERTY TAXPAYER'S BILL OF RIGHTS

The Total Assessed Value of this property is:

For more information, call your assessor at 716/942-6016 Town Clerk/Tax Collector Office has been moved to the

The Uniform Percentage of Value used to establish assessments in your municipality was:

The assessor estimates the Full Market Value of this property as of July 1, 2012 was:

If you feel your assessment is too high, you have the right to seek a reduction in the future. For further information, please talk to your assessor or go to www.cattco.org/real_property. Please note that the period for filing complaints on the above assessment has passed.

Value Tax Purpose Full Value Estimate Value Exemption Exemption Tax Purpose Full Value Estimate

PROPERTY TAXES Taxing Purpose	Total Tax Levy	% Change From <u>Prior Year</u>	Taxable Assessed Value or Units	Rates per \$1000 or per Unit	Tax Amount
County Tax - 2014	1,022,579	5.0	5,300.00	13.406789	71.06
Medicaid	600,078	-2.0	5,300.00	7.867488	41.70
Town Tax - 2014	414,872	36.5	5,300.00	5.419489	28.72
School Relevy					224.52
West Valley Fire TOT	TAL 167,093	0.0	5,300.00	2.094571	11.10
If 65 or over, and this is you	ir primary residence, you may be				
eligible for a Sr. Citizen exe	emption. You must apply by 3/1.				

Property description(s): 42 06 06

Front of the building. Please use front door.

PENALTY SCHEDULE	renaity/interest	Amount	1 otal Due
Due By: 01/31/2014	0.00	377.10	377.10
02/28/2014	3.77	377.10	380.87
03/31/2014	7.54	377.10	384.64

TOTAL TAXES DUE

\$377.10

Apply For Third Party Notification By: 11/30/2014

CHECK BOX [] AND RETURN ENTIRE BILL FOR RECEIPT

Bill No. 2014 TOWN & COUNTY TAXES 000033 042200 RECEIVER'S STUB 20.002-3-29 Ashford Town of: Pay By: 01/31/2014 Bank Code 0.00 377.10 377.10 School: West Valley Central 02/28/2014 3.77 377.10 380.87 Property Address: 5418 Gooseneck Rd TOTAL TAXES DUE 03/31/2014 7.54 377.10 384.64 \$377.10

Ash Michael A Ash William R 5685 Michener Rd Sherkston, Ontario, Canada L3C6L4



* For Fiscal Year 01/01/2014 to 12/31/2014

* Warrant Date 12/11/2013

Bill No. Sequence No.

000034

Page No.

29

1 of 1

MAKE CHECKS PAYABLE TO:

Patricia R Dashnaw, Tax Coll

PO Box 306

West Valley, NY 14171

716-942-6016 ext 8

TO PAY IN PERSON

Ashford Community Center 9377 Route 240 West Valley Jan Tu/Th 8-5 W 5-7 Sat 9-11

Feb Tu 8-2 Th 12-5 Mar Tu 8-2 Th 12-5

Ashford Properties LLC 4455 Genesee St Cheektowaga, NY 14225

SWIS S/B/L ADDRESS & LEGAL DESCRIPTION & CK DIGIT

3.004-2-1 042200

Address: 11701 Watson Rd

Town of: Ashford

Griffith Institute School:

NYS Tax & Finance School District Code:

710 - Manufacture Roll Sect. 1

Parcel Acreage: 589.36

Account No. 0128

Bank Code

CNTY 19,991,024 **Estimated State Aid:**

624,900

62.00 1,007,903 TOWN 144,476

PROPERTY TAXPAYER'S BILL OF RIGHTS

The Total Assessed Value of this property is:

The Uniform Percentage of Value used to establish assessments in your municipality was:

The assessor estimates the Full Market Value of this property as of July 1, 2012 was:

If you feel your assessment is too high, you have the right to seek a reduction in the future. For further information, please talk to your assessor or go to www.cattco.org/real_property. Please note that the period for filing complaints on the above assessment has passed.

Exemption	Value	Tax Purpose	Full Value Estimate	Exemption	Value	Tax Purpose	Full Value Estimate
Exchiption	v aruc	Tux Turpose	I dii value Estillate	Excliption	v aruc	Tax Turpose	Tull value Estillate

PROPERTY TAXES Taxing Purpose	<u>S</u>	Total Tax Levy	% Change From <u>Prior Year</u>	Taxable Assessed Value or Units	Rates per \$1000 or per Unit	Tax Amount
County Tax - 2014		1,022,579	5.0	624,900.00	13.406789	8,377.90
Medicaid		600,078	-2.0	624,900.00	7.867488	4,916.39
Town Tax - 2014		414,872	36.5	624,900.00	5.419489	3,386.64
West Valley Fire	TOTAL	167,093	0.0	624,900.00	2.094571	1,308.90
If 65 or over, and this	is your prima	ary residence, you may be				
eligible for a Sr. Citiz	en exemption	You must apply by 3/1.				
For more information, call your assessor at 716/942-6016						
Town Clerk/Tax Collector Office has been moved to the						
Front of the building.	Please use fro	ont door.				

Property description(s): 47/48/54 06 06

LE <u>Penaity/Interest</u>	Amount	<u> 1 otai Due</u>
0.00	17,989.83	17,989.83
179.90	17,989.83	18,169.73
359.80	17,989.83	18,349.63
	0.00 179.90	0.00 17,989.83 179.90 17,989.83

TOTAL TAXES DUE

\$17,989.83

Apply For Third Party Notification By: 11/30/2014

Griffith Institute

11701 Watson Rd

CHECK BOX [] AND RETURN ENTIRE BILL FOR RECEIPT

2014 TOWN & COUNTY TAXES RECEIVER'S STUB Ashford Town of:

Pay By: 01/31/2014 0.00 17,989.83 17,989.83 02/28/2014 179.90 17,989.83 03/31/2014 359.80 17,989.83

18,169.73 18,349.63

Bill No.

Bank Code

042200

TOTAL TAXES DUE

\$17,989.83

000034

3.004-2-1

Ashford Properties LLC 4455 Genesee St Cheektowaga, NY 14225

School:

Property Address:



* For Fiscal Year 01/01/2014 to 12/31/2014

* Warrant Date 12/11/2013

Bill No. Sequence No.

Page No.

000035

1 of 1

30

MAKE CHECKS PAYABLE TO:

Patricia R Dashnaw, Tax Coll PO Box 306

West Valley, NY 14171

716-942-6016 ext 8

TO PAY IN PERSON

Ashford Community Center 9377 Route 240 West Valley Jan Tu/Th 8-5 W 5-7 Sat 9-11

Feb Tu 8-2 Th 12-5 Mar Tu 8-2 Th 12-5

Atkinson Judith 3553 Westview Ct East Aurora, NY 14052 SWIS S/B/L ADDRESS & LEGAL DESCRIPTION & CK DIGIT

29.004-1-11.1 042200

Address: Canada Hill Rd

Town of: Ashford

West Valley Central School:

NYS Tax & Finance School District Code:

22,700

62.00

36,613

322 - Rural vac>10 Roll Sect. 1

46.29

Parcel Acreage:

Estimated State Aid:

Account No. 0686

Bank Code

CNTY 19,991,024

TOWN 144,476

PROPERTY TAXPAYER'S BILL OF RIGHTS

The Total Assessed Value of this property is:

The Uniform Percentage of Value used to establish assessments in your municipality was:

The assessor estimates the Full Market Value of this property as of July 1, 2012 was:

If you feel your assessment is too high, you have the right to seek a reduction in the future. For further information, please talk to your assessor or go to www.cattco.org/real_property. Please note that the period for filing complaints on the above assessment has passed.

Value Tax Purpose Full Value Estimate Value Exemption Exemption Tax Purpose Full Value Estimate

PROPERTY TAXES		% Change From	Taxable Assessed Value or Units	Rates per \$1000	
Taxing Purpose	Total Tax Levy	Prior Year		or per Unit	Tax Amount
County Tax - 2014	1,022,579	5.0	22,700.00	13.406789	304.33
Medicaid	600,078	-2.0	22,700.00	7.867488	178.59
Town Tax - 2014	414,872	36.5	22,700.00	5.419489	123.02
If 65 or over, and this is your prin	nary residence, you may be				
eligible for a Sr. Citizen exemption	on. You must apply by 3/1.				
For more information, call your as	ssessor at 716/942-6016				
Town Clerk/Tax Collector Office has been moved to the					
Front of the building. Please use f	front door.				

Property description(s): 04 -05

PENALTY SCHEDULE	Penalty/Interest	<u>Amount</u>	Total Due
Due By: 01/31/2014	0.00	605.94	605.94
02/28/2014	6.06	605.94	612.00
03/31/2014	12.12	605.94	618.06

TOTAL TAXES DUE

CHECK BOX [] AND RETURN ENTIRE BILL FOR RECEIPT

2014 TOWN & COUNTY TAXES RECEIVER'S STUB

03/31/2014

Pay By: 01/31/2014 0.00 02/28/2014 6.06

12.12

605.94 605.94 605.94 612.00 605.94 618.06

Apply For Third Party Notification By: 11/30/2014

Bill No. 000035 042200 29.004-1-11.1

\$605.94

Bank Code

TOTAL TAXES DUE

\$605.94

Atkinson Judith 3553 Westview Ct East Aurora, NY 14052

Town of:

School:

Property Address:

Ashford

West Valley Central

Canada Hill Rd



* For Fiscal Year 01/01/2014 to 12/31/2014

* Warrant Date 12/11/2013

Bill No. Sequence No.

000036

Page No.

MAKE CHECKS PAYABLE TO:

Patricia R Dashnaw, Tax Coll PO Box 306

West Valley, NY 14171

716-942-6016 ext 8

Exemption

TO PAY IN PERSON

Ashford Community Center 9377 Route 240 West Valley Jan Tu/Th 8-5 W 5-7 Sat 9-11

Feb Tu 8-2 Th 12-5 Mar Tu 8-2 Th 12-5

Full Value Estimate

Atkinson Roger D Atkinson Cathy E PO Box 78

West Valley, NY 14171

SWIS S/B/L ADDRESS & LEGAL DESCRIPTION & CK DIGIT

20.004-1-18 042200 Address: Felton Hill Rd Town of: Ashford

School:

West Valley Central NYS Tax & Finance School District Code:

> 312 - Vac w/imprv Roll Sect. 1

Parcel Acreage: 2.62

Account No. 1063

Bank Code

Estimated State Aid:

CNTY 19,991,024

TOWN 144,476

PROPERTY TAXPAYER'S BILL OF RIGHTS

The Total Assessed Value of this property is:

The Uniform Percentage of Value used to establish assessments in your municipality was:

Value

Tax Purpose

The assessor estimates the Full Market Value of this property as of July 1, 2012 was:

If you feel your assessment is too high, you have the right to seek a reduction in the future. For further information,

please talk to your assessor or go to www.cattco.org/real_property. Please note that the period for filing complaints on the above assessment has passed.

For more information, call your assessor at 716/942-6016 Town Clerk/Tax Collector Office has been moved to the

Front of the building. Please use front door.

6,900 62.00

Value Exemption Tax Purpose Full Value Estimate

11.129

PROPERTY TAXES Taxing Purpose	<u>S</u>	Total Tax Levy	% Change From <u>Prior Year</u>	Taxable Assessed Value or Units	Rates per \$1000 or per Unit	Tax Amount	
County Tax - 2014		1,022,579	5.0	6,900.00	13.406789	92.51	
Medicaid		600,078	-2.0	6,900.00	7.867488	54.29	
Town Tax - 2014		414,872	36.5	6,900.00	5.419489	37.39	
West Valley Fire	TOTAL	167,093	0.0	6,900.00	2.094571	14.45	
If 65 or over, and this is your primary residence, you may be eligible for a Sr. Citizen exemption. You must apply by 3/1.							

LAND CONTRACT SUB LOT 9 HIGH PINES DR Property description(s): 07 05 06 PENALTY SCHEDULE Penalty/Interest Amount **Total Due** TOTAL TAXES DUE Due By: 01/31/2014 0.00 198.64 198.64 02/28/2014 1.99 198.64 200.63 03/31/2014 3.97 198.64 202.61

\$198.64

Apply For Third Party Notification By: 11/30/2014

CHECK BOX [] AND RETURN ENTIRE BILL FOR RECEIPT

2014 TOWN & COUNTY TAXES RECEIVER'S STUB Ashford Town of: Pay By: 01/31/2014 School: West Valley Central 02/28/2014 Property Address: Felton Hill Rd

03/31/2014

0.00 1.99 3.97

198.64 198.64 198.64 200.63 198.64 202.61

Bill No. 000036 042200 20.004-1-18

Bank Code

TOTAL TAXES DUE

\$198.64

Atkinson Roger D Atkinson Cathy E PO Box 78 West Valley, NY 14171



* For Fiscal Year 01/01/2014 to 12/31/2014

* Warrant Date 12/11/2013

Bill No. Sequence No.

000037 32

Page No.

1 of 1

MAKE CHECKS PAYABLE TO:

Patricia R Dashnaw, Tax Coll PO Box 306

West Valley, NY 14171

716-942-6016 ext 8

TO PAY IN PERSON

Ashford Community Center 9377 Route 240 West Valley Jan Tu/Th 8-5 W 5-7 Sat 9-11

Feb Tu 8-2 Th 12-5 Mar Tu 8-2 Th 12-5

Atkinson Roger D Atkinson Cathie E

PO Box 78

West Valley, NY 14171-0078

SWIS S/B/L ADDRESS & LEGAL DESCRIPTION & CK DIGIT

20.004-1-19 042200

Address: 5158 Felton Hill Rd

Town of: Ashford

West Valley Central School:

NYS Tax & Finance School District Code:

210 - 1 Family Res Roll Sect. 1 2.54

Parcel Acreage: Account No.

Bank Code

Estimated State Aid:

CNTY 19,991,024

TOWN 144,476

PROPERTY TAXPAYER'S BILL OF RIGHTS

The Total Assessed Value of this property is:

The Uniform Percentage of Value used to establish assessments in your municipality was:

The assessor estimates the Full Market Value of this property as of July 1, 2012 was:

65,300

62.00

If you feel your assessment is too high, you have the right to seek a reduction in the future. For further information, please talk to your assessor or go to www.cattco.org/real_property. Please note that the period for filing complaints on the above assessment has passed.

For more information, call your assessor at 716/942-6016 Town Clerk/Tax Collector Office has been moved to the

Front of the building. Please use front door.

Value Tax Purpose Full Value Estimate Exemption Wvet C/t 7,440 COUNTY/TOWN 12,000

Value Exemption Tax Purpose Full Value Estimate

105.323

PROPERTY TAXES		% Change From	Taxable Assessed Value or Units	Rates per \$1000	
Taxing Purpose	Total Tax Levy	Prior Year		or per Unit	Tax Amount
County Tax - 2014	1,022,579	5.0	57,860.00	13.406789	775.72
Medicaid	600,078	-2.0	57,860.00	7.867488	455.21
Town Tax - 2014	414,872	36.5	57,860.00	5.419489	313.57
West Valley Fire TOTA	L 167,093	0.0	65,300.00	2.094571	136.78
If 65 or over, and this is your	primary residence, you may be				
eligible for a Sr. Citizen exem	ption. You must apply by 3/1.				

Property description(s): 07 05 06 SUB LOT 10 HIGH PINES DR

PENALTY SCHEDULE	Penalty/Interest	<u>Amount</u>	Total Due
Due By: 01/31/2014	0.00	1,681.28	1,681.28
02/28/2014	16.81	1,681.28	1,698.09
03/31/2014	33.63	1,681.28	1,714.91
		,	,

TOTAL TAXES DUE

\$1,681.28

Apply For Third Party Notification By: 11/30/2014

CHECK BOX [] AND RETURN ENTIRE BILL FOR RECEIPT

2014 TOWN & COUNTY TAXES RECEIVER'S STUB

03/31/2014

Pay By: 01/31/2014 0.00 1.681.28 02/28/2014 16.81 1,681.28

33.63

1.681.28 1,698.09 1,681.28 1,714.91

Bill No. 000037 042200 20.004-1-19

Bank Code

TOTAL TAXES DUE

\$1,681.28

Atkinson Roger D Atkinson Cathie E PO Box 78 West Valley, NY 14171-0078

Ashford

West Valley Central

5158 Felton Hill Rd

Town of:

School:

Property Address:



* For Fiscal Year 01/01/2014 to 12/31/2014

* Warrant Date 12/11/2013

Bill No. Sequence No.

35.28

Page No.

33

MAKE CHECKS PAYABLE TO:

Patricia R Dashnaw, Tax Coll PO Box 306

West Valley, NY 14171

716-942-6016 ext 8

TO PAY IN PERSON

Ashford Community Center 9377 Route 240 West Valley Jan Tu/Th 8-5 W 5-7 Sat 9-11

Feb Tu 8-2 Th 12-5 Mar Tu 8-2 Th 12-5

Atkinson Scott W 3107 Holly St

Alexanderia, VA 22305-1820

SWIS S/B/L ADDRESS & LEGAL DESCRIPTION & CK DIGIT

19.004-1-4.1 042200

Address: 9886 Us Rte 219

Town of: Ashford

West Valley Central School:

NYS Tax & Finance School District Code:

28,400

62.00

45.806

322 - Rural vac>10 Roll Sect. 1

Parcel Acreage:

Account No. 0026

Bank Code

Estimated State Aid:

CNTY 19,991,024

TOWN 144,476

PROPERTY TAXPAYER'S BILL OF RIGHTS

The Total Assessed Value of this property is:

The Uniform Percentage of Value used to establish assessments in your municipality was:

The assessor estimates the Full Market Value of this property as of July 1, 2012 was:

If you feel your assessment is too high, you have the right to seek a reduction in the future. For further information, please talk to your assessor or go to www.cattco.org/real_property. Please note that the period for filing complaints

on the above assessment has passed.

Value Tax Purpose Full Value Estimate Value Exemption Exemption Tax Purpose Full Value Estimate

PROPERTY TAXES <u>Taxing Purpose</u>	Total Tax Levy	% Change From <u>Prior Year</u>	Taxable Assessed Value or Units	Rates per \$1000 or per Unit	Tax Amount
County Tax - 2014	1,022,579	5.0	28,400.00	13.406789	380.75
Medicaid	600,078	-2.0	28,400.00	7.867488	223.44
Town Tax - 2014	414,872	36.5	28,400.00	5.419489	153.91
School Relevy					1,203.11
If 65 or over and this is your prim	ary residence, you may be				

If 65 or over, and this is your primary residence, you may be eligible for a Sr. Citizen exemption. You must apply by 3/1. For more information, call your assessor at 716/942-6016 Town Clerk/Tax Collector Office has been moved to the Front of the building. Please use front door.

Property description(s): 64 05 06

Penaity/Interest	Amount	<u> 1 otal Due</u>
0.00	1,961.21	1,961.21
19.61	1,961.21	1,980.82
39.22	1,961.21	2,000.43
	0.00 19.61	0.00 1,961.21 19.61 1,961.21

TOTAL TAXES DUE

\$1,961.21

Apply For Third Party Notification By: 11/30/2014

CHECK BOX [] AND RETURN ENTIRE BILL FOR RECEIPT

2014 TOWN & COUNTY TAXES RECEIVER'S STUB

03/31/2014

Pay By: 01/31/2014 0.00 1.961.21 02/28/2014 19.61

1.961.21 1,961.21 1,980.82 39.22 1,961.21 2,000.43

Bill No. 000038 042200 19.004-1-4.1

Bank Code

TOTAL TAXES DUE

\$1,961.21

Atkinson Scott W 3107 Holly St Alexanderia, VA 22305-1820

Town of:

School:

Property Address:

Ashford

West Valley Central

9886 Us Rte 219



* For Fiscal Year 01/01/2014 to 12/31/2014

* Warrant Date 12/11/2013

Bill No. Sequence No.

000039 34

Page No.

1 of 1

MAKE CHECKS PAYABLE TO:

Patricia R Dashnaw, Tax Coll PO Box 306

West Valley, NY 14171

716-942-6016 ext 8

TO PAY IN PERSON

Ashford Community Center 9377 Route 240 West Valley Jan Tu/Th 8-5 W 5-7 Sat 9-11

Feb Tu 8-2 Th 12-5 Mar Tu 8-2 Th 12-5

Audrey B. Gundlach Revocable T

Gundlach Allen D PO Box 125 Thetford, VT 05074 SWIS S/B/L ADDRESS & LEGAL DESCRIPTION & CK DIGIT

28.002-2-12 042200 Address: Dutch Hill Rd Town of: Ashford

West Valley Central School:

NYS Tax & Finance School District Code:

65,800

62.00

260 - Seasonal res Roll Sect. 1

Parcel Acreage: 126.65

Account No.

Bank Code

Estimated State Aid:

CNTY 19,991,024

TOWN 144,476

PROPERTY TAXPAYER'S BILL OF RIGHTS

The Total Assessed Value of this property is:

The Uniform Percentage of Value used to establish assessments in your municipality was: The assessor estimates the Full Market Value of this property as of July 1, 2012 was:

106,129 If you feel your assessment is too high, you have the right to seek a reduction in the future. For further information, please talk to your assessor or go to www.cattco.org/real_property. Please note that the period for filing complaints

on the above assessment has passed.

Value Tax Purpose Full Value Estimate Value Exemption Exemption Tax Purpose Full Value Estimate

PROPERTY TAXES		% Change From	Taxable Assessed Value or Units	Rates per \$1000	
Taxing Purpose	Total Tax Levy	Prior Year		or per Unit	Tax Amount
County Tax - 2014	1,022,579	5.0	65,800.00	13.406789	882.17
Medicaid	600,078	-2.0	65,800.00	7.867488	517.68
Town Tax - 2014	414,872	36.5	65,800.00	5.419489	356.60
West Valley Fire TOTAL	167,093	0.0	65,800.00	2.094571	137.82
If 65 or over, and this is your primar	y residence, you may be				
eligible for a Sr. Citizen exemption	Vou must apply by 3/1				

eligible for a Sr. Citizen exemption. You must apply by 3/1. For more information, call your assessor at 716/942-6016 Town Clerk/Tax Collector Office has been moved to the Front of the building. Please use front door.

Property description(s): 37/38/45 05 06

PENALTY SCHEDULE	Penalty/Interest	Amount	Total Due	TOTAL TAVECDUE
Due By: 01/31/2014	0.00	1,894.27	1,894.27	TOTAL TAXES DUE
02/28/2014	18.94	1,894.27	1,913.21	
03/31/2014	37.89	1,894.27	1,932.16	

\$1,894.27

Apply For Third Party Notification By: 11/30/2014

CHECK BOX [] AND RETURN ENTIRE BILL FOR RECEIPT

Bill No. 000039 2014 TOWN & COUNTY TAXES 042200 RECEIVER'S STUB 28.002-2-12 Ashford Town of: Pay By: 01/31/2014 **Bank Code** 0.00 1.894.27 1.894.27 School: West Valley Central 02/28/2014 18.94 1,894.27 1,913.21 Property Address: Dutch Hill Rd TOTAL TAXES DUE 03/31/2014 37.89 1,894.27 1,932.16 \$1,894.27

Audrey B. Gundlach Revocable T Gundlach Allen D PO Box 125 Thetford, VT 05074



* For Fiscal Year 01/01/2014 to 12/31/2014

* Warrant Date 12/11/2013

Bill No. Sequence No.

3.96

000041

35

Page No. 1 of 1

MAKE CHECKS PAYABLE TO:

TO PAY IN PERSON

Patricia R Dashnaw, Tax Coll

PO Box 306

West Valley, NY 14171

716-942-6016 ext 8

Ashford Community Center 9377 Route 240 West Valley Jan Tu/Th 8-5 W 5-7 Sat 9-11 Feb Tu 8-2 Th 12-5

Mar Tu 8-2 Th 12-5

Avler Marcia G

10503 Rte 219 Springville, NY 14141 SWIS S/B/L ADDRESS & LEGAL DESCRIPTION & CK DIGIT

19.001-2-6 042200

Address: 10503 Us Rte 219

Town of: Ashford

Griffith Institute School:

NYS Tax & Finance School District Code:

210 - 1 Family Res Roll Sect. 1

Parcel Acreage:

Account No.

Bank Code

CNTY 19,991,024 **Estimated State Aid:**

77,700

62.00

125.323

TOWN 144,476

PROPERTY TAXPAYER'S BILL OF RIGHTS

The Total Assessed Value of this property is:

The Uniform Percentage of Value used to establish assessments in your municipality was:

The assessor estimates the Full Market Value of this property as of July 1, 2012 was:

If you feel your assessment is too high, you have the right to seek a reduction in the future. For further information, please talk to your assessor or go to www.cattco.org/real_property. Please note that the period for filing complaints

on the above assessment has passed.

Value Tax Purpose Full Value Estimate Value Exemption Exemption Tax Purpose Full Value Estimate

PROPERTY TAXE	<u>s</u>		% Change From	Taxable Assessed Value or Units	Rates per \$1000	
Taxing Purpose		Total Tax Levy	Prior Year		or per Unit	Tax Amount
County Tax - 2014		1,022,579	5.0	77,700.00	13.406789	1,041.71
Medicaid		600,078	-2.0	77,700.00	7.867488	611.30
Town Tax - 2014		414,872	36.5	77,700.00	5.419489	421.09
West Valley Fire	TOTAL	167,093	0.0	77,700.00	2.094571	162.75
If 65 or over, and this is your primary residence, you may be						

eligible for a Sr. Citizen exemption. You must apply by 3/1. For more information, call your assessor at 716/942-6016 Town Clerk/Tax Collector Office has been moved to the Front of the building. Please use front door.

Property description(s): 25 06 07

PENALTY SCHEDULE	Penalty/Interest	Amount	Total Due	TOTAL TAVECDIE
Due By: 01/31/2014	0.00	2,236.85	2,236.85	TOTAL TAXES DUE
02/28/2014	22.37	2,236.85	2,259.22	
03/31/2014	44.74	2,236.85	2,281.59	

\$2,236.85

000041

19.001-2-6

Apply For Third Party Notification By: 11/30/2014

10503 Us Rte 219

CHECK BOX [] AND RETURN ENTIRE BILL FOR RECEIPT

2014 TOWN & COUNTY TAXES RECEIVER'S STUB Ashford Town of: School: Griffith Institute

Pay By: 01/31/2014 0.00 2,236.85 2,236,85 02/28/2014 22.37 2,236.85 2,259.22 03/31/2014 44.74 2.236.85

TOTAL TAXES DUE 2,281.59 \$2,236.85

042200

Bank Code

Bill No.

Ayler Marcia G 10503 Rte 219 Springville, NY 14141

Property Address:



* For Fiscal Year 01/01/2014 to 12/31/2014

* Warrant Date 12/11/2013

Bill No. Sequence No.

000042

36

Page No. 1 of 1

MAKE CHECKS PAYABLE TO:

Patricia R Dashnaw, Tax Coll PO Box 306

West Valley, NY 14171 716-942-6016 ext 8

TO PAY IN PERSON

Ashford Community Center 9377 Route 240 West Valley Jan Tu/Th 8-5 W 5-7 Sat 9-11 Feb Tu 8-2 Th 12-5 Mar Tu 8-2 Th 12-5

Babcock E Arlene 5096 Roszyk Hill Rd Machias, NY 14101

SWIS S/B/L ADDRESS & LEGAL DESCRIPTION & CK DIGIT

042200 29.002-1-12

Address: 5096 Roszyk Hill Rd

Town of: Ashford

School: West Valley Central

NYS Tax & Finance School District Code:

210 - 1 Family Res Roll Sect. 1 2.63

51.900

62.00

83,710

Parcel Acreage:

Account No.

Estimated State Aid:

Bank Code

CNTY 19,991,024

TOWN 144,476

PROPERTY TAXPAYER'S BILL OF RIGHTS

The Total Assessed Value of this property is:

The Uniform Percentage of Value used to establish assessments in your municipality was:

The assessor estimates the Full Market Value of this property as of July 1, 2012 was:

If you feel your assessment is too high, you have the right to seek a reduction in the future. For further information, please talk to your assessor or go to www.cattco.org/real_property. Please note that the period for filing complaints

on the above assessment has passed.

Exemption	Value Tax Purpose	Full Value Estimate	<u>Exemption</u>	Value <u>Tax Purpose</u>	Full Value Estimate
Aged C/t/s	25,950 COUNTY	41,855	Aged C/t/s	25,950 TOWN	41,855

PROPERTY TAXES Taxing Purpose	<u>Total T</u>	'ax Levy	% Change From <u>Prior Year</u>	Taxable Assessed Value or Units	Rates per \$1000 or per Unit	Tax Amount
County Tax - 2014	1	,022,579	5.0	25,950.00	13.406789	347.91
Medicaid		600,078	-2.0	25,950.00	7.867488	204.16
Town Tax - 2014		414,872	36.5	25,950.00	5.419489	140.64
West Valley Fire T	TOTAL	167,093	0.0	51,900.00	2.094571	108.71
If 65 or over, and this is your primary residence, you may be						
eligible for a Sr. Citizen exemption. You must apply by 3/1.						
For more information, call your assessor at 716/942-6016						
Town Clerk/Tax Collecte	or Office has been mov	red to the				

Property description(s): 05 05 06

Front of the building. Please use front door.

Penaity/Interest	Amount	<u> 1 otal Due</u>
0.00	801.42	801.42
8.01	801.42	809.43
16.03	801.42	817.45
	0.00 8.01	8.01 801.42

TOTAL TAXES DUE

\$801.42

Apply For Third Party Notification By: 11/30/2014

CHECK BOX [] AND RETURN ENTIRE BILL FOR RECEIPT

Bill No. 000042 2014 TOWN & COUNTY TAXES 042200 RECEIVER'S STUB 29.002-1-12 Ashford Town of: 801.42 Bank Code Pay By: 01/31/2014 0.00 801.42 School: West Valley Central 02/28/2014 8.01 801.42 809.43 Property Address: 5096 Roszyk Hill Rd TOTAL TAXES DUE 03/31/2014 801.42 817.45 16.03 \$801.42

Babcock E Arlene 5096 Roszyk Hill Rd Machias, NY 14101



* For Fiscal Year 01/01/2014 to 12/31/2014

* Warrant Date 12/11/2013

Bill No. Sequence No.

000043

37 1 of 1

Page No.

MAKE CHECKS PAYABLE TO:

Patricia R Dashnaw, Tax Coll PO Box 306

West Valley, NY 14171

716-942-6016 ext 8

TO PAY IN PERSON

Ashford Community Center 9377 Route 240 West Valley Jan Tu/Th 8-5 W 5-7 Sat 9-11

Feb Tu 8-2 Th 12-5 Mar Tu 8-2 Th 12-5

Bailev Brvan E Bailey Joanne E 5060 Roszyk Hill Rd Machias, NY 14101

SWIS S/B/L ADDRESS & LEGAL DESCRIPTION & CK DIGIT

29.002-1-10.2 042200

Address: 5060 Roszyk Hill Rd

Town of: Ashford

School: West Valley Central

NYS Tax & Finance School District Code:

78,400

62.00

126,452

210 - 1 Family Res Roll Sect. 1 **Parcel Dimensions:** 50.00 X 0.00

Account No.

Bank Code

Estimated State Aid:

CNTY 19,991,024

TOWN 144,476

PROPERTY TAXPAYER'S BILL OF RIGHTS

The Total Assessed Value of this property is:

The Uniform Percentage of Value used to establish assessments in your municipality was: The assessor estimates the Full Market Value of this property as of July 1, 2012 was:

If you feel your assessment is too high, you have the right to seek a reduction in the future. For further information, please talk to your assessor or go to www.cattco.org/real_property. Please note that the period for filing complaints

on the above assessment has passed.

Exemption	Value	Tax Purpose	Full Value Estimate	Exemption	Value	Tax Purpose	Full Value Estimate
Exchiption	v aruc	Tux Turpose	I dii value Estillate	Excliption	v aruc	Tax Turpose	Tull value Estillate

PROPERTY TAXES <u>Taxing Purpose</u>	Total Tax Levy	% Change From <u>Prior Year</u>	Taxable Assessed Value or Units	Rates per \$1000 or per Unit	Tax Amount	
County Tax - 2014	1,022,579	5.0	78,400.00	13.406789	1,051.09	
Medicaid	600,078	-2.0	78,400.00	7.867488	616.81	
Town Tax - 2014	414,872	36.5	78,400.00	5.419489	424.89	
School Relevy					2,534.35	
West Valley Fire TOTAL	167,093	0.0	78,400.00	2.094571	164.21	
If 65 or over, and this is your prim	nary residence, you may be					
eligible for a Sr. Citizen exemption	n. You must apply by 3/1.					
For more information, call your assessor at 716/942-6016						
Town Clerk/Tax Collector Office has been moved to the						
Front of the building. Please use fr	ront door.					

Property description(s): 05 05 06

Penaity/Interest	Amount	<u> 1 otai Due</u>
0.00	4,791.35	4,791.35
47.91	4,791.35	4,839.26
95.83	4,791.35	4,887.18
	0.00 47.91	0.00 4,791.35 47.91 4,791.35

TOTAL TAXES DUE

95.83

\$4,791.35

\$4,791.35

Apply For Third Party Notification By: 11/30/2014

4,887.18

CHECK BOX [] AND RETURN ENTIRE BILL FOR RECEIPT

Bill No. 000043 2014 TOWN & COUNTY TAXES 042200 29.002-1-10.2 RECEIVER'S STUB Ashford Town of: 4,791.35 Bank Code Pay By: 01/31/2014 0.00 4.791.35 School: West Valley Central 02/28/2014 47.91 4,791.35 4,839.26 Property Address: 5060 Roszyk Hill Rd TOTAL TAXES DUE

03/31/2014

Bailey Bryan E Bailey Joanne E 5060 Roszyk Hill Rd Machias, NY 14101



4,791.35

* For Fiscal Year 01/01/2014 to 12/31/2014

* Warrant Date 12/11/2013

Bill No. Sequence No.

000044 38

Page No. 1 of 1

MAKE CHECKS PAYABLE TO:

Patricia R Dashnaw, Tax Coll PO Box 306

West Valley, NY 14171

716-942-6016 ext 8

TO PAY IN PERSON

Ashford Community Center 9377 Route 240 West Valley Jan Tu/Th 8-5 W 5-7 Sat 9-11

Feb Tu 8-2 Th 12-5 Mar Tu 8-2 Th 12-5

Baker Edwin W Baker Doris M PO Box 36

West Valley, NY 14171

SWIS S/B/L ADDRESS & LEGAL DESCRIPTION & CK DIGIT

042200 29.011-1-11

Address: 9325 Nys Rte 240

Town of: Ashford

School: West Valley Central

NYS Tax & Finance School District Code:

49,700

62.00

80.161

210 - 1 Family Res Roll Sect. 1 **Parcel Dimensions:** 88.50 X 326.00

Account No.

Estimated State Aid:

Bank Code

CNTY 19,991,024

TOWN 144,476

PROPERTY TAXPAYER'S BILL OF RIGHTS

The Total Assessed Value of this property is:

The Uniform Percentage of Value used to establish assessments in your municipality was:

The assessor estimates the Full Market Value of this property as of July 1, 2012 was:

If you feel your assessment is too high, you have the right to seek a reduction in the future. For further information, please talk to your assessor or go to www.cattco.org/real_property. Please note that the period for filing complaints

on the above assessment has passed.

Value Tax Purpose Full Value Estimate Value Exemption Exemption Tax Purpose Full Value Estimate

PROPERTY TAXES <u>Taxing Purpose</u>	<u>i</u>	Total Tax Levy	% Change From <u>Prior Year</u>	Taxable Assessed Value or Units	Rates per \$1000 or per Unit	Tax Amount	
County Tax - 2014		1,022,579	5.0	49,700.00	13.406789	666.32	
Medicaid		600,078	-2.0	49,700.00	7.867488	391.01	
Town Tax - 2014		414,872	36.5	49,700.00	5.419489	269.35	
West Valley Fire	TOTAL	167,093	0.0	49,700.00	2.094571	104.10	
West Valley Light	TOTAL	9,239	0.0	49,700.00	.743235	36.94	
If 65 or over, and this is your primary residence, you may be							

eligible for a Sr. Citizen exemption. You must apply by 3/1. For more information, call your assessor at 716/942-6016 Town Clerk/Tax Collector Office has been moved to the Front of the building. Please use front door.

Property description(s): 22 05 06

PENALTY SCHEDULE	Penalty/Interest	Amount	Total Due	TOTAL TAXES DIE
Due By: 01/31/2014	0.00	1,467.72	1,467.72	TOTAL TAXES DUE
02/28/2014	14.68	1,467.72	1,482.40	
03/31/2014	29.35	1.467.72	1,497.07	

\$1,467.72

Apply For Third Party Notification By: 11/30/2014

CHECK BOX [] AND RETURN ENTIRE BILL FOR RECEIPT

Bill No. 000044 2014 TOWN & COUNTY TAXES 042200 RECEIVER'S STUB 29.011-1-11 Ashford Town of: Pay By: 01/31/2014 **Bank Code** 0.00 1,467,72 1,467.72 School: West Valley Central 02/28/2014 14.68 1,467.72 1,482.40 Property Address: 9325 Nys Rte 240 TOTAL TAXES DUE 03/31/2014 29.35 1,467.72 1,497.07 \$1,467.72

Baker Edwin W Baker Doris M PO Box 36 West Valley, NY 14171



* For Fiscal Year 01/01/2014 to 12/31/2014

* Warrant Date 12/11/2013

Bill No. Sequence No.

000045

Page No.

39 1 of 1

MAKE CHECKS PAYABLE TO:

Patricia R Dashnaw, Tax Coll PO Box 306

West Valley, NY 14171

716-942-6016 ext 8

TO PAY IN PERSON

Ashford Community Center 9377 Route 240 West Valley Jan Tu/Th 8-5 W 5-7 Sat 9-11

Feb Tu 8-2 Th 12-5 Mar Tu 8-2 Th 12-5

Baker James **Baker Holly** 44 Melrose Rd

Williamsville, NY 14221

SWIS S/B/L ADDRESS & LEGAL DESCRIPTION & CK DIGIT

20.001-1-11.4 042200 Address: Nys Rte 240

Town of: Ashford School: West Valley Central

NYS Tax & Finance School District Code:

6,300

62.00

10,161

314 - Rural vac<10 Roll Sect. 1

Parcel Acreage: 5.95

Account No.

Bank Code

Estimated State Aid:

CNTY 19,991,024

TOWN 144,476

PROPERTY TAXPAYER'S BILL OF RIGHTS

The Total Assessed Value of this property is:

The Uniform Percentage of Value used to establish assessments in your municipality was:

The assessor estimates the Full Market Value of this property as of July 1, 2012 was:

If you feel your assessment is too high, you have the right to seek a reduction in the future. For further information, please talk to your assessor or go to www.cattco.org/real_property. Please note that the period for filing complaints on the above assessment has passed.

Value Tax Purpose Full Value Estimate Value Exemption Exemption Tax Purpose Full Value Estimate

PROPERTY TAXES			% Change From	Taxable Assessed Value or Units	Rates per \$1000		
Taxing Purpose	<u>Tota</u>	al Tax Levy	Prior Year		<u>or per Unit</u>	Tax Amount	
County Tax - 2014		1,022,579	5.0	6,300.00	13.406789	84.46	
Medicaid		600,078	-2.0	6,300.00	7.867488	49.57	
Town Tax - 2014		414,872	36.5	6,300.00	5.419489	34.14	
West Valley Fire TO	OTAL	167,093	0.0	6,300.00	2.094571	13.20	
If 65 or over, and this is your primary residence, you may be							
eligible for a Sr. Citizen ex	xemption. You m	ust apply by 3/1.					

For more information, call your assessor at 716/942-6016 Town Clerk/Tax Collector Office has been moved to the Front of the building. Please use front door.

Property description(s): 43,50,6,6

PENALTY SCHEDULE	Penalty/Interest	Amount	Total Due	TOTAL TAVECDUE
Due By: 01/31/2014	0.00	181.37	181.37	TOTAL TAXES DUE
02/28/2014	1.81	181.37	183.18	
03/31/2014	3.63	181.37	185.00	

\$181.37

Apply For Third Party Notification By: 11/30/2014

CHECK BOX [] AND RETURN ENTIRE BILL FOR RECEIPT

Bill No. 000045 2014 TOWN & COUNTY TAXES 042200 20.001-1-11.4 RECEIVER'S STUB Ashford Town of: Pay By: 01/31/2014 **Bank Code** 0.00 181.37 181.37 School: West Valley Central 02/28/2014 1.81 181.37 183.18 Property Address: Nys Rte 240 TOTAL TAXES DUE 03/31/2014 181.37 185.00 3.63 \$181.37

Baker James Baker Holly 44 Melrose Rd Williamsville, NY 14221



* For Fiscal Year 01/01/2014 to 12/31/2014

* Warrant Date 12/11/2013

Bill No. Sequence No.

2.50

000047

Page No.

40 1 of 1

MAKE CHECKS PAYABLE TO:

Patricia R Dashnaw, Tax Coll PO Box 306

West Valley, NY 14171

716-942-6016 ext 8

TO PAY IN PERSON

Ashford Community Center 9377 Route 240 West Valley Jan Tu/Th 8-5 W 5-7 Sat 9-11

Feb Tu 8-2 Th 12-5

Mar Tu 8-2 Th 12-5

Baker James J Baker Jane E 9894 Rte 240

West Valley, NY 14171

SWIS S/B/L ADDRESS & LEGAL DESCRIPTION & CK DIGIT

20.004-1-1 042200

Address: 9894 Nys Rte 240

Town of: Ashford

School: West Valley Central

NYS Tax & Finance School District Code:

210 - 1 Family Res Roll Sect. 1

Parcel Acreage: Account No.

Bank Code

CNTY 19,991,024 **Estimated State Aid:** 80,400

62.00

129,677

TOWN 144,476

PROPERTY TAXPAYER'S BILL OF RIGHTS

The Total Assessed Value of this property is:

The Uniform Percentage of Value used to establish assessments in your municipality was: The assessor estimates the Full Market Value of this property as of July 1, 2012 was:

If you feel your assessment is too high, you have the right to seek a reduction in the future. For further information,

please talk to your assessor or go to www.cattco.org/real_property. Please note that the period for filing complaints on the above assessment has passed.

Value Tax Purpose Full Value Estimate Value Exemption Exemption Tax Purpose Full Value Estimate

PROPERTY TAXES	<u>S</u>		% Change From	Taxable Assessed Value or Units	Rates per \$1000		
Taxing Purpose		Total Tax Levy	Prior Year		<u>or per Unit</u>	Tax Amount	
County Tax - 2014		1,022,579	5.0	80,400.00	13.406789	1,077.91	
Medicaid		600,078	-2.0	80,400.00	7.867488	632.55	
Town Tax - 2014		414,872	36.5	80,400.00	5.419489	435.73	
West Valley Fire	TOTAL	167,093	0.0	80,400.00	2.094571	168.40	
If 65 or over, and this is your primary residence, you may be							
eligible for a Sr. Citizen exemption. You must apply by 3/1.							
For more information.	, call your ass	sessor at 716/942-6016					

Property description(s): 16/24 05 06

Front of the building. Please use front door.

Town Clerk/Tax Collector Office has been moved to the

PENALTY SCHEDULE	Penalty/Interest	<u>Amount</u>	Total Due	TO
Due By: 01/31/2014	0.00	2,314.59	2,314.59	TO
02/28/2014	23.15	2,314.59	2,337.74	
03/31/2014	46.29	2,314.59	2,360.88	
		,	,	

TAL TAXES DUE

46.29

\$2,314.59

000047

20.004-1-1

\$2,314.59

Apply For Third Party Notification By: 11/30/2014

2,360.88

CHECK BOX [] AND RETURN ENTIRE BILL FOR RECEIPT

Bill No. 2014 TOWN & COUNTY TAXES 042200 RECEIVER'S STUB Ashford Town of: Pay By: 01/31/2014 **Bank Code** 0.00 2.314.59 2.314.59 School: West Valley Central 02/28/2014 23.15 2,314.59 2,337.74 Property Address: 9894 Nys Rte 240 TOTAL TAXES DUE

03/31/2014

Baker James J Baker Jane E 9894 Rte 240 West Valley, NY 14171



2,314.59

* For Fiscal Year 01/01/2014 to 12/31/2014

* Warrant Date 12/11/2013

Bill No. Sequence No.

000048

Page No.

41 1 of 1

MAKE CHECKS PAYABLE TO:

Patricia R Dashnaw, Tax Coll

PO Box 306

716-942-6016 ext 8

West Valley, NY 14171

TO PAY IN PERSON

Ashford Community Center 9377 Route 240 West Valley Jan Tu/Th 8-5 W 5-7 Sat 9-11

Feb Tu 8-2 Th 12-5 Mar Tu 8-2 Th 12-5

Baker James J Baker Jane E 9894 Rte 240

West Valley, NY 14171

SWIS S/B/L ADDRESS & LEGAL DESCRIPTION & CK DIGIT

20.004-1-2.2 042200 Address: Nys Rte 240 Town of: Ashford

School: West Valley Central

NYS Tax & Finance School District Code:

3,800

62.00

6.129

312 - Vac w/imprv Roll Sect. 1 **Parcel Dimensions:** 190.00 X 140.00

Account No.

Bank Code

Estimated State Aid:

CNTY 19,991,024

TOWN 144,476

PROPERTY TAXPAYER'S BILL OF RIGHTS

The Total Assessed Value of this property is:

The Uniform Percentage of Value used to establish assessments in your municipality was: The assessor estimates the Full Market Value of this property as of July 1, 2012 was:

If you feel your assessment is too high, you have the right to seek a reduction in the future. For further information, please talk to your assessor or go to www.cattco.org/real_property. Please note that the period for filing complaints on the above assessment has passed.

Town Clerk/Tax Collector Office has been moved to the

Exemption	Value Tax Purpose	Full Value Estimate	Exemption	<u>Value</u> <u>Tax Purpose</u>	Full Value Estimate
-----------	-------------------	---------------------	------------------	---------------------------------	---------------------

PROPERTY TAXES	<u>S</u>		% Change From	Taxable Assessed Value or Units	Rates per \$1000		
Taxing Purpose		Total Tax Levy	Prior Year		or per Unit	Tax Amount	
County Tax - 2014		1,022,579	5.0	3,800.00	13.406789	50.95	
Medicaid		600,078	-2.0	3,800.00	7.867488	29.90	
Town Tax - 2014		414,872	36.5	3,800.00	5.419489	20.59	
West Valley Fire	TOTAL	167,093	0.0	3,800.00	2.094571	7.96	
If 65 or over, and this is your primary residence, you may be							
eligible for a Sr. Citizen exemption. You must apply by 3/1.							
For more information	, call your ass	sessor at 716/942-6016					

Property description(s): 16/24 05 06

Front of the building. Please use front door.

PENALTY SCHEDULE	Penalty/Interest	Amount	Total Due	TOTAL TAXES DIE
Due By: 01/31/2014	0.00	109.40	109.40	TOTAL TAXES DUE
02/28/2014	1.09	109.40	110.49	
03/31/2014	2.19	109.40	111.59	

\$109.40

Apply For Third Party Notification By: 11/30/2014

CHECK BOX [] AND RETURN ENTIRE BILL FOR RECEIPT

Bill No. 000048 2014 TOWN & COUNTY TAXES 042200 20.004-1-2.2 RECEIVER'S STUB Ashford Town of: 109.40 Bank Code Pay By: 01/31/2014 0.00 109.40 School: West Valley Central 02/28/2014 1.09 109.40 110.49 Property Address: Nys Rte 240 TOTAL TAXES DUE 2.19 03/31/2014 109.40 111.59 \$109.40

Baker James J Baker Jane E 9894 Rte 240 West Valley, NY 14171



* For Fiscal Year 01/01/2014 to 12/31/2014

* Warrant Date 12/11/2013

Bill No. Sequence No.

000049

Roll Sect. 1

42

Page No. 1 of 1

MAKE CHECKS PAYABLE TO:

Patricia R Dashnaw, Tax Coll PO Box 306

West Valley, NY 14171

716-942-6016 ext 8

TO PAY IN PERSON

Ashford Community Center 9377 Route 240 West Valley Jan Tu/Th 8-5 W 5-7 Sat 9-11

Feb Tu 8-2 Th 12-5 Mar Tu 8-2 Th 12-5

Baker Stanley A Baker Linda M 6512 Boberg Rd West Valley, NY 14171 SWIS S/B/L ADDRESS & LEGAL DESCRIPTION & CK DIGIT

10.004-1-18.1 042200

Address: 6512 Boberg Rd

Town of: Ashford

Griffith Institute School:

NYS Tax & Finance School District Code:

280 - Res Multiple Parcel Acreage: 2.65

80,400

62.00

129,677

Account No.

Estimated State Aid:

Bank Code

CNTY 19,991,024

TOWN 144,476

PROPERTY TAXPAYER'S BILL OF RIGHTS

The Total Assessed Value of this property is:

The Uniform Percentage of Value used to establish assessments in your municipality was:

The assessor estimates the Full Market Value of this property as of July 1, 2012 was:

If you feel your assessment is too high, you have the right to seek a reduction in the future. For further information, please talk to your assessor or go to www.cattco.org/real_property. Please note that the period for filing complaints on the above assessment has passed.

Value Tax Purpose Full Value Estimate Value Exemption Exemption Tax Purpose Full Value Estimate

PROPERTY TAXES Taxing Purpose	Total Tax Levy	% Change From <u>Prior Year</u>	Taxable Assessed Value or Units	Rates per \$1000 or per Unit	Tax Amount
County Tax - 2014	1,022,579	5.0	80,400.00	13.406789	1,077.91
Medicaid	600,078	-2.0	80,400.00	7.867488	632.55
Town Tax - 2014	414,872	36.5	80,400.00	5.419489	435.73
West Valley Fire TOTAL	167,093	0.0	80,400.00	2.094571	168.40
If 65 or over, and this is your prima	ary residence, you may be				
eligible for a Sr. Citizen exemption	You must apply by 3/1				

eligible for a Sr. Citizen exemption. You must apply by 3/1. For more information, call your assessor at 716/942-6016 Town Clerk/Tax Collector Office has been moved to the Front of the building. Please use front door.

Property description(s): 68 06 06

PENALTY SCHEDULE	Penalty/Interest	Amount	Total Due	TOTAL TAYED DIE
Due By: 01/31/2014	0.00	2,314.59	2,314.59	TOTAL TAXES DUE
02/28/2014	23.15	2,314.59	2,337.74	
03/31/2014	46.29	2,314.59	2,360.88	

\$2,314.59

Apply For Third Party Notification By: 11/30/2014

CHECK BOX [] AND RETURN ENTIRE BILL FOR RECEIPT

Bill No. 000049 2014 TOWN & COUNTY TAXES 042200 10.004-1-18.1 RECEIVER'S STUB Ashford Town of: Pay By: 01/31/2014 **Bank Code** 0.00 2.314.59 2.314.59 School: Griffith Institute 02/28/2014 23.15 2,314.59 2,337.74 Property Address: TOTAL TAXES DUE 6512 Boberg Rd 03/31/2014 46.29 2,314.59 2,360.88 \$2,314.59

Baker Stanley A Baker Linda M 6512 Boberg Rd West Valley, NY 14171



* For Fiscal Year 01/01/2014 to 12/31/2014

* Warrant Date 12/11/2013

Bill No. Sequence No.

2.65

000050 43

Page No. 1 of 1

MAKE CHECKS PAYABLE TO:

Patricia R Dashnaw, Tax Coll PO Box 306

West Valley, NY 14171

716-942-6016 ext 8

Feb Tu 8-2 Th 12-5

Ballachino Vincent A 6375 Ashford Hollow Rd

West Valley, NY 14171

Ashford Community Center 9377 Route 240 West Valley Jan Tu/Th 8-5 W 5-7 Sat 9-11

TO PAY IN PERSON

Mar Tu 8-2 Th 12-5

SWIS S/B/L ADDRESS & LEGAL DESCRIPTION & CK DIGIT

28.002-2-14 042200

Address: 6375 Ashford Hollow Rd

Town of: Ashford

West Valley Central School:

NYS Tax & Finance School District Code:

210 - 1 Family Res Roll Sect. 1

Parcel Acreage:

Account No.

Bank Code

CNTY 19,991,024 **Estimated State Aid:**

49,300

62.00

79.516

TOWN 144,476

PROPERTY TAXPAYER'S BILL OF RIGHTS

The Total Assessed Value of this property is:

Town Clerk/Tax Collector Office has been moved to the

Front of the building. Please use front door.

The Uniform Percentage of Value used to establish assessments in your municipality was:

The assessor estimates the Full Market Value of this property as of July 1, 2012 was:

If you feel your assessment is too high, you have the right to seek a reduction in the future. For further information, please talk to your assessor or go to www.cattco.org/real_property. Please note that the period for filing complaints on the above assessment has passed.

Value Tax Purpose Full Value Estimate Value Exemption Exemption Tax Purpose Full Value Estimate

PROPERTY TAXES Taxing Purpose	<u>S</u>	Total Tax Levy	% Change From Prior Year	Taxable Assessed Value or Units	Rates per \$1000 or per Unit	Tax Amount
Taxing Turposc		Total Tax Ecvy	11101 Ital		or per cint	1 ax Amount
County Tax - 2014		1,022,579	5.0	49,300.00	13.406789	660.95
Medicaid		600,078	-2.0	49,300.00	7.867488	387.87
Town Tax - 2014		414,872	36.5	49,300.00	5.419489	267.18
West Valley Fire	TOTAL	167,093	0.0	49,300.00	2.094571	103.26
If 65 or over, and this is your primary residence, you may be						
eligible for a Sr. Citiz	en exemption	You must apply by 3/1.				
For more information	, call your ass	essor at 716/942-6016				

Property description(s): 45 05 06

PENALTY SCHEDULE	Penaity/Interest	<u>Amount</u>	Total Due
Due By: 01/31/2014	0.00	1,419.26	1,419.26
02/28/2014	14.19	1,419.26	1,433.45
03/31/2014	28.39	1,419.26	1,447.65

TOTAL TAXES DUE

\$1,419.26

Apply For Third Party Notification By: 11/30/2014

CHECK BOX [] AND RETURN ENTIRE BILL FOR RECEIPT

Bill No. 000050 2014 TOWN & COUNTY TAXES 042200 RECEIVER'S STUB 28.002-2-14 Ashford Town of: Pay By: 01/31/2014 **Bank Code** 0.00 1.419.26 1,419.26 School: West Valley Central 02/28/2014 14.19 1,419.26 1,433.45 Property Address: 6375 Ashford Hollow Rd TOTAL TAXES DUE 03/31/2014 28.39 1,419.26 1,447.65 \$1,419.26

Ballachino Vincent A 6375 Ashford Hollow Rd West Valley, NY 14171



* For Fiscal Year 01/01/2014 to 12/31/2014

* Warrant Date 12/11/2013

Bill No. Sequence No.

2.64

000051

Page No.

44 1 of 1

MAKE CHECKS PAYABLE TO:

Patricia R Dashnaw, Tax Coll PO Box 306

West Valley, NY 14171

716-942-6016 ext 8

TO PAY IN PERSON

Ashford Community Center 9377 Route 240 West Valley Jan Tu/Th 8-5 W 5-7 Sat 9-11

Feb Tu 8-2 Th 12-5 Mar Tu 8-2 Th 12-5

Ballard David 58 Glenbriar Dr Rochester, NY 14616 SWIS S/B/L ADDRESS & LEGAL DESCRIPTION & CK DIGIT

20.004-1-34 042200

Address: 5106 Felton Hill Rd

Town of: Ashford

West Valley Central School:

NYS Tax & Finance School District Code:

30,000

62.00

48,387

270 - Mfg housing Roll Sect. 1

Parcel Acreage: Account No.

Bank Code

Estimated State Aid:

CNTY 19,991,024

TOWN 144,476

PROPERTY TAXPAYER'S BILL OF RIGHTS

The Total Assessed Value of this property is:

The Uniform Percentage of Value used to establish assessments in your municipality was:

The assessor estimates the Full Market Value of this property as of July 1, 2012 was:

If you feel your assessment is too high, you have the right to seek a reduction in the future. For further information, please talk to your assessor or go to www.cattco.org/real_property. Please note that the period for filing complaints

on the above assessment has passed.

Value Tax Purpose Full Value Estimate Value Exemption Exemption Tax Purpose Full Value Estimate

PROPERTY TAXES <u>Taxing Purpose</u>	Total Tax Levy	% Change From <u>Prior Year</u>	Taxable Assessed Value or Units	Rates per \$1000 or per Unit	Tax Amount
County Tax - 2014	1,022,579	5.0	30,000.00	13.406789	402.20
Medicaid	600,078	-2.0	30,000.00	7.867488	236.02
Town Tax - 2014	414,872	36.5	30,000.00	5.419489	162.58
West Valley Fire TOTAL	167,093	0.0	30,000.00	2.094571	62.84
If 65 or over, and this is your primary residence, you may be					
eligible for a Sr. Citizen exemption.	You must apply by 3/1.				

For more information, call your assessor at 716/942-6016 Town Clerk/Tax Collector Office has been moved to the Front of the building. Please use front door.

Property description(s): 07	05 06 SUE	B LOT 20	BAR 02
PENALTY SCHEDULE	Penalty/Interest	Amount	Total Due
Due By: 01/31/2014	0.00	863.64	863.64
02/28/2014	8.64	863.64	872.28
03/31/2014	17.27	863.64	880.91

TOTAL TAXES DUE

\$863.64

000051

20.004-1-34

Apply For Third Party Notification By: 11/30/2014

CHECK BOX [] AND RETURN ENTIRE BILL FOR RECEIPT

2014 TOWN & COUNTY TAXES RECEIVER'S STUB

Pay By: 01/31/2014 0.00 863.64

02/28/2014 8.64 863.64 872.28 03/31/2014 17.27 863.64 880.91

Bank Code 863.64

042200

Bill No.

TOTAL TAXES DUE \$863.64

Ballard David 58 Glenbriar Dr Rochester, NY 14616

Town of:

School:

Property Address:

Ashford

West Valley Central

5106 Felton Hill Rd



* For Fiscal Year 01/01/2014 to 12/31/2014

* Warrant Date 12/11/2013

Bill No. Sequence No.

000052 45

Page No.

1 of 1

MAKE CHECKS PAYABLE TO:

Patricia R Dashnaw, Tax Coll

PO Box 306

716-942-6016 ext 8

West Valley, NY 14171

TO PAY IN PERSON

Ashford Community Center 9377 Route 240 West Valley Jan Tu/Th 8-5 W 5-7 Sat 9-11

Feb Tu 8-2 Th 12-5 Mar Tu 8-2 Th 12-5

Balling Kenneth W Balling MaryAnn H 8126 Bear Lake Rd Stockton, NY 14784

SWIS S/B/L ADDRESS & LEGAL DESCRIPTION & CK DIGIT

29.002-1-7 042200 Address: 9401 White Rd Town of: Ashford

West Valley Central School:

NYS Tax & Finance School District Code:

240 - Rural res Roll Sect. 1

Parcel Acreage: 329.03

Account No. 0807

Bank Code

CNTY 19,991,024 **Estimated State Aid:** 180,800

62.00

291.613

TOWN 144,476

PROPERTY TAXPAYER'S BILL OF RIGHTS

The Total Assessed Value of this property is:

The Uniform Percentage of Value used to establish assessments in your municipality was:

The assessor estimates the Full Market Value of this property as of July 1, 2012 was:

If you feel your assessment is too high, you have the right to seek a reduction in the future. For further information, please talk to your assessor or go to www.cattco.org/real_property. Please note that the period for filing complaints on the above assessment has passed.

Value Tax Purpose Full Value Estimate Value Exemption Exemption Tax Purpose Full Value Estimate Ag Dist 7,967 CO/TOWN/SCH 12,850

PROPERTY TAXES Taxing Purpose	Total Tax Levy	% Change From <u>Prior Year</u>	Taxable Assessed Value or Units	Rates per \$1000 or per Unit	Tax Amount
County Tax - 2014	1,022,579	5.0	172,833.00	13.406789	2,317.14
Medicaid	600,078	-2.0	172,833.00	7.867488	1,359.76
Town Tax - 2014	414,872	36.5	172,833.00	5.419489	936.67
West Valley Fire TOTAL	167,093	0.0	180,800.00	2.094571	378.70
If 65 or over, and this is your primary residence, you may be					
eligible for a Sr. Citizen exemption.	You must apply by 3/1.				

Town Clerk/Tax Collector Office has been moved to the Front of the building. Please use front door.

For more information, call your assessor at 716/942-6016

MAY BE SUBJECT TO PAYMENT UNDER AG DIST LAW UNTIL 2017

Property description(s): 06 05 06

PENALTY SCHEDULE	Penalty/Interest	Amount	Total Due	TOTAL TAYED DIE
Due By: 01/31/2014	0.00	4,992.27	4,992.27	TOTAL TAXES DUE
02/28/2014	49.92	4,992.27	5,042.19	
03/31/2014	99.85	4,992.27	5,092.12	

\$4,992.27

Apply For Third Party Notification By: 11/30/2014

CHECK BOX [] AND RETURN ENTIRE BILL FOR RECEIPT

Bill No. 000052 2014 TOWN & COUNTY TAXES 042200 RECEIVER'S STUB 29.002-1-7 Ashford Town of: Pay By: 01/31/2014 **Bank Code** 0.00 4,992,27 4.992.27 School: West Valley Central 02/28/2014 49.92 4,992.27 5,042.19 Property Address: 9401 White Rd TOTAL TAXES DUE 03/31/2014 99.85 4,992.27 5,092.12 \$4,992.27

Balling Kenneth W Balling MaryAnn H 8126 Bear Lake Rd Stockton, NY 14784



* For Fiscal Year 01/01/2014 to 12/31/2014

* Warrant Date 12/11/2013

Bill No. Sequence No.

Page No.

000053

46 1 of 1

MAKE CHECKS PAYABLE TO:

Patricia R Dashnaw, Tax Coll PO Box 306

West Valley, NY 14171

716-942-6016 ext 8

TO PAY IN PERSON

Ashford Community Center 9377 Route 240 West Valley Jan Tu/Th 8-5 W 5-7 Sat 9-11

Feb Tu 8-2 Th 12-5 Mar Tu 8-2 Th 12-5

Balus Mark 13389 Route 39 Chaffee, NY 14030

SWIS S/B/L ADDRESS & LEGAL DESCRIPTION & CK DIGIT

19.001-2-11.1 042200 Address: Us Rte 219 Town of: Ashford

West Valley Central School:

NYS Tax & Finance School District Code:

30,100

62.00

48.548

331 - Com vac w/im Roll Sect. 1

19.22

Parcel Acreage:

Account No.

Bank Code

Estimated State Aid:

CNTY 19,991,024

TOWN 144,476

PROPERTY TAXPAYER'S BILL OF RIGHTS

The Total Assessed Value of this property is:

The Uniform Percentage of Value used to establish assessments in your municipality was: The assessor estimates the Full Market Value of this property as of July 1, 2012 was:

If you feel your assessment is too high, you have the right to seek a reduction in the future. For further information, please talk to your assessor or go to www.cattco.org/real_property. Please note that the period for filing complaints

on the above assessment has passed.

Exemption	Value	Tax Purpose	Full Value Estimate	Exemption	Value	Tax Purpose	Full Value Estimate
Exchiption	v aruc	Tux Turpose	I dii value Estillate	Excliption	v aruc	Tax Turpose	Tull value Estillate

PROPERTY TAXES Taxing Purpose	Total Tax Levy	% Change From <u>Prior Year</u>	Taxable Assessed Value or Units	Rates per \$1000 or per Unit	Tax Amount
County Tax - 2014	1,022,579	5.0	30,100.00	13.406789	403.54
Medicaid	600,078	-2.0	30,100.00	7.867488	236.81
Town Tax - 2014	414,872	36.5	30,100.00	5.419489	163.13
West Valley Fire TO	TAL 167,093	0.0	30,100.00	2.094571	63.05
If 65 or over, and this is your primary residence, you may be					
eligible for a Sr. Citizen exemption. You must apply by 3/1.					
For more information, call your assessor at 716/942-6016					
Town Clerk/Tax Collector	Office has been moved to the				

Property description(s): 10 06 07

Front of the building. Please use front door.

PENALTY SCHEDULE	Penalty/Interest	Amount	Total Due
Due By: 01/31/2014	0.00	866.53	866.53
02/28/2014	8.67	866.53	875.20
03/31/2014	17.33	866.53	883.86

TOTAL TAXES DUE

17.33

\$866.53

Apply For Third Party Notification By: 11/30/2014

883.86

CHECK BOX [] AND RETURN ENTIRE BILL FOR RECEIPT

2014 TOWN & COUNTY TAXES 042200 19.001-2-11.1 RECEIVER'S STUB Ashford Town of: Pay By: 01/31/2014 0.00 866.53 866.53 School: West Valley Central 02/28/2014 8.67 866.53 875.20 Property Address: Us Rte 219

03/31/2014

Balus Mark 13389 Route 39 Chaffee, NY 14030

866.53

Bill No.

000053

Bank Code

TOTAL TAXES DUE

\$866.53

* For Fiscal Year 01/01/2014 to 12/31/2014

* Warrant Date 12/11/2013

Bill No. Sequence No.

000054 47

Page No. 1 of 1

MAKE CHECKS PAYABLE TO:

Patricia R Dashnaw, Tax Coll

West Valley, NY 14171

716-942-6016 ext 8

PO Box 306

TO PAY IN PERSON

Ashford Community Center 9377 Route 240 West Valley Jan Tu/Th 8-5 W 5-7 Sat 9-11

Feb Tu 8-2 Th 12-5

Mar Tu 8-2 Th 12-5

Barney Paul M Barney Susan L 2339 Énfield Ct Orlando, FL 32837 SWIS S/B/L ADDRESS & LEGAL DESCRIPTION & CK DIGIT

10.004-1-29.11 042200

Address: Edies Rd Town of: Ashford

Griffith Institute School:

Parcel Acreage:

NYS Tax & Finance School District Code:

322 - Rural vac>10 Roll Sect. 1

Account No.

Bank Code

Estimated State Aid:

CNTY 19,991,024

TOWN 144,476 14,700

10.00

The Total Assessed Value of this property is: The Uniform Percentage of Value used to establish assessments in your municipality was: 62.00

The assessor estimates the Full Market Value of this property as of July 1, 2012 was: 23,710 If you feel your assessment is too high, you have the right to seek a reduction in the future. For further information,

please talk to your assessor or go to www.cattco.org/real_property. Please note that the period for filing complaints

on the above assessment has passed.

PROPERTY TAXPAYER'S BILL OF RIGHTS

Value Tax Purpose Full Value Estimate Value Exemption Exemption Tax Purpose Full Value Estimate

PROPERTY TAXES		% Change From	Taxable Assessed Value or Units	Rates per \$1000	
Taxing Purpose	Total Tax Levy	Prior Year		or per Unit	Tax Amount
County Tax - 2014	1,022,579	5.0	14,700.00	13.406789	197.08
Medicaid	600,078	-2.0	14,700.00	7.867488	115.65
Town Tax - 2014	414,872	36.5	14,700.00	5.419489	79.67
West Valley Fire TOTAL	167,093	0.0	14,700.00	2.094571	30.79
If 65 or over, and this is your prin	nary residence, you may be				
11 11 1 0 0 01.1	37 . 1 1 0/1				

eligible for a Sr. Citizen exemption. You must apply by 3/1. For more information, call your assessor at 716/942-6016 Town Clerk/Tax Collector Office has been moved to the Front of the building. Please use front door.

Property description(s): 74 06 06

PENALTY SCHEDULE	Penalty/Interest	Amount	Total Due	TOTAL TAVECDIE
Due By: 01/31/2014	0.00	423.19	423.19	TOTAL TAXES DUE
02/28/2014	4.23	423.19	427.42	
03/31/2014	8.46	423.19	431.65	

\$423.19

Apply For Third Party Notification By: 11/30/2014

CHECK BOX [] AND RETURN ENTIRE BILL FOR RECEIPT

Bill No. 000054 2014 TOWN & COUNTY TAXES 042200 10.004-1-29.11 RECEIVER'S STUB Ashford Town of: Pay By: 01/31/2014 **Bank Code** 0.00 423.19 423.19 Griffith Institute School: 02/28/2014 4.23 423.19 427.42 Property Address: Edies Rd TOTAL TAXES DUE 03/31/2014 423.19 431.65 8.46 \$423.19

Barney Paul M Barney Susan L 2339 Enfield Ct Orlando, FL 32837



* For Fiscal Year 01/01/2014 to 12/31/2014

* Warrant Date 12/11/2013

Bill No. Sequence No.

000056

Page No.

MAKE CHECKS PAYABLE TO:

Patricia R Dashnaw, Tax Coll PO Box 306

West Valley, NY 14171

716-942-6016 ext 8

TO PAY IN PERSON

Ashford Community Center 9377 Route 240 West Valley Jan Tu/Th 8-5 W 5-7 Sat 9-11

Feb Tu 8-2 Th 12-5 Mar Tu 8-2 Th 12-5

Beardsley Donald A Beardsley Carol 5385 Williams St West Valley, NY 14171 SWIS S/B/L ADDRESS & LEGAL DESCRIPTION & CK DIGIT

29.007-1-16 042200

Address: 5385 Williams St

Town of: Ashford

West Valley Central School:

NYS Tax & Finance School District Code:

62,700

62.00

210 - 1 Family Res Roll Sect. 1 **Parcel Dimensions:** 100.00 X 159.00

Account No.

Bank Code

Estimated State Aid:

CNTY 19,991,024

TOWN 144,476

PROPERTY TAXPAYER'S BILL OF RIGHTS

The Total Assessed Value of this property is:

The Uniform Percentage of Value used to establish assessments in your municipality was:

The assessor estimates the Full Market Value of this property as of July 1, 2012 was:

101.129 If you feel your assessment is too high, you have the right to seek a reduction in the future. For further information, please talk to your assessor or go to www.cattco.org/real_property. Please note that the period for filing complaints

on the above assessment has passed.

Value Tax Purpose Full Value Estimate Value Exemption Exemption Tax Purpose Full Value Estimate Wvet C/t 7,440 COUNTY/TOWN 12,000

PROPERTY TAXES		% Change From	% Change From Taxable Assessed Value or Units			
Taxing Purpose		Total Tax Levy	Prior Year		Rates per \$1000 or per Unit	Tax Amount
County Tax - 2014		1,022,579	5.0	55,260.00	13.406789	740.86
Medicaid		600,078	-2.0	55,260.00	7.867488	434.76
Town Tax - 2014		414,872	36.5	55,260.00	5.419489	299.48
West Valley Fire	TOTAL	167,093	0.0	62,700.00	2.094571	131.33
West Valley Light	TOTAL	9,239	0.0	62,700.00	.743235	46.60
If 65 or over and this	is your prima	ry residence, you may be				

If 65 or over, and this is your primary residence, you may be eligible for a Sr. Citizen exemption. You must apply by 3/1. For more information, call your assessor at 716/942-6016 Town Clerk/Tax Collector Office has been moved to the Front of the building. Please use front door.

Property description(s): 15 05 06

PENALTY SCHEDULE	Penalty/Interest	<u>Amount</u>	Total Due	TOTAL TAVES DUE
Due By: 01/31/2014	0.00	1,653.03	1,653.03	TOTAL TAXES DUE
02/28/2014	16.53	1,653.03	1,669.56	
03/31/2014	33.06	1.653.03	1.686.09	

\$1,653.03

000056

29.007-1-16

Apply For Third Party Notification By: 11/30/2014

CHECK BOX [] AND RETURN ENTIRE BILL FOR RECEIPT

2014 TOWN & COUNTY TAXES RECEIVER'S STUB

Pay By: 01/31/2014 0.00 1,653.03

1,653.03 02/28/2014 16.53 1,653.03 1,669.56 03/31/2014 1,653.03 1,686.09 33.06

TOTAL TAXES DUE \$1,653.03

Bill No.

042200

Bank Code

Beardsley Donald A Beardsley Carol 5385 Williams St West Valley, NY 14171

Town of:

School:

Property Address:

Ashford

West Valley Central

5385 Williams St



* For Fiscal Year 01/01/2014 to 12/31/2014

* Warrant Date 12/11/2013

Bill No. Sequence No.

000057

Page No. 1 of 1

49

MAKE CHECKS PAYABLE TO:

Patricia R Dashnaw, Tax Coll PO Box 306

West Valley, NY 14171

716-942-6016 ext 8

TO PAY IN PERSON

Ashford Community Center 9377 Route 240 West Valley Jan Tu/Th 8-5 W 5-7 Sat 9-11

Feb Tu 8-2 Th 12-5 Mar Tu 8-2 Th 12-5

Beardsley Donald A Beardsley Carol J 5382 Williams St West Valley, NY 14171 SWIS S/B/L ADDRESS & LEGAL DESCRIPTION & CK DIGIT

29.007-1-19.4 042200 Address: NYS Rte 240 Town of: Ashford

West Valley Central School:

NYS Tax & Finance School District Code:

6,400

62.00

10,323

314 - Rural vac<10 Roll Sect. 1 2.90

Parcel Acreage: Account No.

Bank Code

Estimated State Aid:

CNTY 19,991,024

TOWN 144,476

PROPERTY TAXPAYER'S BILL OF RIGHTS

The Total Assessed Value of this property is:

The Uniform Percentage of Value used to establish assessments in your municipality was: The assessor estimates the Full Market Value of this property as of July 1, 2012 was:

If you feel your assessment is too high, you have the right to seek a reduction in the future. For further information, please talk to your assessor or go to www.cattco.org/real_property. Please note that the period for filing complaints

on the above assessment has passed.

Town Clerk/Tax Collector Office has been moved to the

Front of the building. Please use front door.

Exemption	Value	Tax Purpose	Full Value Estimate	Exemption	Value	Tax Purpose	Full Value Estimate
Exchiption	v aruc	Tux Turpose	I dii value Estillate	Excliption	v aruc	Tax Turpose	Tull value Estillate

PROPERTY TAXES Taxing Purpose		Total Tax Levy	% Change From Prior Year	Taxable Assessed Value or Units	Rates per \$1000 or per Unit	Tax Amount
Tuning Turpose		Total Tax Devy	THOI TOUT		or per cine	Tux minount
County Tax - 2014		1,022,579	5.0	6,400.00	13.406789	85.80
Medicaid		600,078	-2.0	6,400.00	7.867488	50.35
Town Tax - 2014		414,872	36.5	6,400.00	5.419489	34.68
West Valley Fire	TOTAL	167,093	0.0	6,400.00	2.094571	13.41
West Valley Light	TOTAL	9,239	0.0	6,400.00	.743235	4.76
If 65 or over, and this is your primary residence, you may be						
eligible for a Sr. Citizer	n exemption	. You must apply by 3/1.				
For more information, o	call your ass	sessor at 716/942-6016				

Property description(s): 15-5-6

PENALTY SCHEDULE	Penalty/Interest	Amount	Total Due	TOTAL T
Due By: 01/31/2014	0.00	189.00	189.00	TOTAL T
02/28/2014	1.89	189.00	190.89	
03/31/2014	3.78	189.00	192.78	

CAXES DUE \$189.00

Apply For Third Party Notification By: 11/30/2014

CHECK BOX [] AND RETURN ENTIRE BILL FOR RECEIPT

Bill No. 000057 2014 TOWN & COUNTY TAXES 042200 29.007-1-19.4 RECEIVER'S STUB Ashford Town of: Pay By: 01/31/2014 **Bank Code** 0.00 189.00 189.00 School: West Valley Central 02/28/2014 1.89 189.00 190.89 Property Address: NYS Rte 240 TOTAL TAXES DUE 03/31/2014 3.78 189.00 192.78 \$189.00

Beardsley Donald A Beardsley Carol J 5382 Williams St West Valley, NY 14171



* For Fiscal Year 01/01/2014 to 12/31/2014

MAKE CHECKS PAYABLE TO:

* Warrant Date 12/11/2013

Bill No. Sequence No.

000058 50 1 of 1

Page No.

TO PAY IN PERSON

Patricia R Dashnaw, Tax Coll PO Box 306

West Valley, NY 14171

716-942-6016 ext 8

Ashford Community Center 9377 Route 240 West Valley Jan Tu/Th 8-5 W 5-7 Sat 9-11 Feb Tu 8-2 Th 12-5 Mar Tu 8-2 Th 12-5

Griffith Institute NYS Tax & Finance School District Code: 314 - Rural vac<10 Roll Sect. 1

7197 Peters Rd

19.001-2-2

Ashford

SWIS S/B/L ADDRESS & LEGAL DESCRIPTION & CK DIGIT

Parcel Dimensions: 165.00 X 175.00

5,300

62.00

Account No.

Bank Code

042200

Address:

Town of:

School:

Estimated State Aid:

CNTY 19,991,024

TOWN 144,476

PROPERTY TAXPAYER'S BILL OF RIGHTS

Becker David C

Springville, NY 14141

Becker Jane A 7185 Peters Rd

The Total Assessed Value of this property is:

The Uniform Percentage of Value used to establish assessments in your municipality was: The assessor estimates the Full Market Value of this property as of July 1, 2012 was:

8,548 If you feel your assessment is too high, you have the right to seek a reduction in the future. For further information, please talk to your assessor or go to www.cattco.org/real_property. Please note that the period for filing complaints

on the above assessment has passed.

For more information, call your assessor at 716/942-6016 Town Clerk/Tax Collector Office has been moved to the

Value Tax Purpose Full Value Estimate Value Exemption Exemption Tax Purpose Full Value Estimate

PROPERTY TAXES <u>Taxing Purpose</u>	Total Tax Levy	% Change From <u>Prior Year</u>	Taxable Assessed Value or Units	Rates per \$1000 or per Unit	Tax Amount
County Tax - 2014	1,022,579	5.0	5,300.00	13.406789	71.06
Medicaid	600,078	-2.0	5,300.00	7.867488	41.70
Town Tax - 2014	414,872	36.5	5,300.00	5.419489	28.72
West Valley Fire TOTAL	167,093	0.0	5,300.00	2.094571	11.10
If 65 or over, and this is your prima	ry residence, you may be				
eligible for a Sr. Citizen exemption	. You must apply by 3/1.				

Property description(s): 25 06 07

Front of the building. Please use front door.

PENALTY SCHEDULE	Penalty/Interest	Amount	Total Due	TOTAL TAVECDIE
Due By: 01/31/2014	0.00	152.58	152.58	TOTAL TAXES DUE
02/28/2014	1.53	152.58	154.11	
03/31/2014	3.05	152.58	155.63	

\$152.58

Apply For Third Party Notification By: 11/30/2014

CHECK BOX [] AND RETURN ENTIRE BILL FOR RECEIPT

		2014 TOWN & 0	COUNTY TA	XES		Bill No.	000058
Town of:	Ashford	RECEIVER'S	S STUB			042200	19.001-2-2
School:	Griffith Institute	Pay By: 01/31/2014	0.00	152.58	152.58	Bank Code	
Property Address:	7197 Peters Rd	02/28/2014	1.53	152.58	154.11	TOTAL T	AXES DUE
	/15/ Tetels Ru	03/31/2014	3.05	152.58	155.63	TOTAL	\$152.58

Becker David C Becker Jane A 7185 Peters Rd Springville, NY 14141



* For Fiscal Year 01/01/2014 to 12/31/2014

* Warrant Date 12/11/2013

Bill No. Sequence No.

000059

51 Page No. 1 of 1

MAKE CHECKS PAYABLE TO:

Patricia R Dashnaw, Tax Coll PO Box 306

West Valley, NY 14171

716-942-6016 ext 8

TO PAY IN PERSON

Ashford Community Center 9377 Route 240 West Valley Jan Tu/Th 8-5 W 5-7 Sat 9-11

Feb Tu 8-2 Th 12-5 Mar Tu 8-2 Th 12-5

Becker David C Becker Jane Ann 7185 Peters Rd Springville, NY 14141 SWIS S/B/L ADDRESS & LEGAL DESCRIPTION & CK DIGIT

19.001-2-3 042200 Address: 7185 Peters Rd

Town of: Ashford

Griffith Institute School:

NYS Tax & Finance School District Code:

63,300

62.00

210 - 1 Family Res Roll Sect. 1 **Parcel Dimensions:** 165.00 X 175.00

Account No.

Bank Code

Estimated State Aid:

CNTY 19,991,024

TOWN 144,476

PROPERTY TAXPAYER'S BILL OF RIGHTS

The Total Assessed Value of this property is:

The Uniform Percentage of Value used to establish assessments in your municipality was:

The assessor estimates the Full Market Value of this property as of July 1, 2012 was:

102.097 If you feel your assessment is too high, you have the right to seek a reduction in the future. For further information, please talk to your assessor or go to www.cattco.org/real_property. Please note that the period for filing complaints

on the above assessment has passed.

Value Tax Purpose Full Value Estimate Value Exemption Exemption Tax Purpose Full Value Estimate

PROPERTY TAXES <u>Taxing Purpose</u>		Total Tax Levy	% Change From <u>Prior Year</u>	Taxable Assessed Value or Units	Rates per \$1000 or per Unit	Tax Amount
County Tax - 2014		1,022,579	5.0	63,300.00	13.406789	848.65
Medicaid		600,078	-2.0	63,300.00	7.867488	498.01
Town Tax - 2014		414,872	36.5	63,300.00	5.419489	343.05
West Valley Fire	TOTAL	167,093	0.0	63,300.00	2.094571	132.59
If 65 or over, and this i	is your primar	y residence, you may be				

eligible for a Sr. Citizen exemption. You must apply by 3/1. For more information, call your assessor at 716/942-6016 Town Clerk/Tax Collector Office has been moved to the Front of the building. Please use front door.

Property description(s): 25 06 07

PENALTY SCHEDULI	E <u>Penaity/Interest</u>	Amount	Total Due
Due By: 01/31/2014	0.00	1,822.30	1,822.30
02/28/2014	18.22	1,822.30	1,840.52
03/31/2014	36.45	1,822.30	1,858.75

TOTAL TAXES DUE

\$1,822.30

000059

19.001-2-3

\$1,822.30

Bill No.

042200

TOTAL TAXES DUE

Bank Code

Apply For Third Party Notification By: 11/30/2014

CHECK BOX [] AND RETURN ENTIRE BILL FOR RECEIPT

2014 TOWN & COUNTY TAXES RECEIVER'S STUB

Pay By: 01/31/2014 0.00 1.822.30 1.822.30 02/28/2014 18.22 1,822.30 1,840.52 03/31/2014 36.45 1,822.30 1,858.75

Becker David C Becker Jane Ann 7185 Peters Rd Springville, NY 14141

Town of:

School:

Property Address:

Ashford

Griffith Institute

7185 Peters Rd



* For Fiscal Year 01/01/2014 to 12/31/2014

* Warrant Date 12/11/2013

Bill No. Sequence No.

2.50

000060 52

Page No.

1 of 1

MAKE CHECKS PAYABLE TO:

Patricia R Dashnaw, Tax Coll

West Valley, NY 14171

716-942-6016 ext 8

PO Box 306

TO PAY IN PERSON

Ashford Community Center 9377 Route 240 West Valley

Jan Tu/Th 8-5 W 5-7 Sat 9-11

Feb Tu 8-2 Th 12-5

Mar Tu 8-2 Th 12-5

Bedford Geoff Bedford Lori 3207 Tania Crescent

Burlington Ontario

Canada L7M 3N3, Canada

SWIS S/B/L ADDRESS & LEGAL DESCRIPTION & CK DIGIT

19.002-1-25 042200

Address: 9971 Dutch Hill Rd

Town of: Ashford

West Valley Central School:

NYS Tax & Finance School District Code:

210 - 1 Family Res Roll Sect. 1

Account No.

Parcel Acreage:

Bank Code

CNTY 19,991,024 **Estimated State Aid:**

78,500

62.00

TOWN 144,476

PROPERTY TAXPAYER'S BILL OF RIGHTS The Total Assessed Value of this property is:

The Uniform Percentage of Value used to establish assessments in your municipality was:

The assessor estimates the Full Market Value of this property as of July 1, 2012 was: 126,613 If you feel your assessment is too high, you have the right to seek a reduction in the future. For further information, please talk to your assessor or go to www.cattco.org/real_property. Please note that the period for filing complaints

on the above assessment has passed.

Value Tax Purpose Full Value Estimate Value Exemption Exemption Tax Purpose Full Value Estimate

PROPERTY TAXES <u>Taxing Purpose</u>	Total Tax Levy	% Change From <u>Prior Year</u>	Taxable Assessed Value or Units	Rates per \$1000 or per Unit	Tax Amount
County Tax - 2014	1,022,579	5.0	78,500.00	13.406789	1,052.43
Medicaid	600,078	-2.0	78,500.00	7.867488	617.60
Town Tax - 2014	414,872	36.5	78,500.00	5.419489	425.43
West Valley Fire TOTAL	167,093	0.0	78,500.00	2.094571	164.42
If 65 or over, and this is your prima	ry residence, you may be				

eligible for a Sr. Citizen exemption. You must apply by 3/1. For more information, call your assessor at 716/942-6016 Town Clerk/Tax Collector Office has been moved to the Front of the building. Please use front door.

Property description(s): 66 06 06

PENALTY SCHEDULE	Penalty/Interest	Amount	Total Due	тот
Due By: 01/31/2014	0.00	2,259.88	2,259.88	TOT
02/28/2014	22.60	2,259.88	2,282.48	
03/31/2014	45.20	2,259.88	2,305.08	

TAL TAXES DUE

\$2,259.88

Apply For Third Party Notification By: 11/30/2014

CHECK BOX [] AND RETURN ENTIRE BILL FOR RECEIPT

2014 TOWN & COUNTY TAXES

RECEIVER'S STUB Pay By: 01/31/2014 0.00 2,259.88

2,259.88 02/28/2014 22.60 2,259.88 2,282.48 03/31/2014 45.20 2,259.88 2,305.08

042200 19.002-1-25 **Bank Code**

TOTAL TAXES DUE

Bill No.

\$2,259.88

000060

Bedford Geoff Bedford Lori 3207 Tania Crescent **Burlington Ontario** Canada L7M 3N3, Canada

Town of:

School:

Property Address:

Ashford

West Valley Central

9971 Dutch Hill Rd



* For Fiscal Year 01/01/2014 to 12/31/2014

* Warrant Date 12/11/2013

Bill No. Sequence No.

000061 53 1 of 1

Page No.

MAKE CHECKS PAYABLE TO:

Patricia R Dashnaw, Tax Coll

West Valley, NY 14171

716-942-6016 ext 8

PO Box 306

TO PAY IN PERSON

Ashford Community Center

9377 Route 240 West Valley

Feb Tu 8-2 Th 12-5

Mar Tu 8-2 Th 12-5

Jan Tu/Th 8-5 W 5-7 Sat 9-11

SWIS S/B/L ADDRESS & LEGAL DESCRIPTION & CK DIGIT

11.004-2-2 042200

Address: 10925 Beech Tree Rd

Town of: Ashford

West Valley Central School:

NYS Tax & Finance School District Code:

240 - Rural res Roll Sect. 1

Parcel Acreage:

31.06

Account No. 0041

Bank Code

CNTY 19,991,024 **Estimated State Aid:** 67,100

62.00

108,226

TOWN 144,476

PROPERTY TAXPAYER'S BILL OF RIGHTS The Total Assessed Value of this property is:

Bednarek Arthur J Sr

10925 Beech Tree Rd

West Valley, NY 14171

Bednarek Bednarek Arthur J. Jr

The Uniform Percentage of Value used to establish assessments in your municipality was:

The assessor estimates the Full Market Value of this property as of July 1, 2012 was:

If you feel your assessment is too high, you have the right to seek a reduction in the future. For further information, please talk to your assessor or go to www.cattco.org/real_property. Please note that the period for filing complaints on the above assessment has passed.

Value Tax Purpose Full Value Estimate Value Exemption Exemption Tax Purpose Full Value Estimate

PROPERTY TAXES Taxing Purpose	Total Tax Levy	% Change From <u>Prior Year</u>	Taxable Assessed Value or Units	Rates per \$1000 or per Unit	Tax Amount
County Tax - 2014	1,022,579	5.0	67,100.00	13.406789	899.60
Medicaid	600,078	-2.0	67,100.00	7.867488	527.91
Town Tax - 2014	414,872	36.5	67,100.00	5.419489	363.65
School Relevy					2,055.64
West Valley Fire TOT.	AL 167,093	0.0	67,100.00	2.094571	140.55
If 65 or over, and this is your	r primary residence, you may be				

eligible for a Sr. Citizen exemption. You must apply by 3/1. For more information, call your assessor at 716/942-6016 Town Clerk/Tax Collector Office has been moved to the

Front of the building. Please use front door.

Taxes from one or more prior levies remain due and owing as of 12/10/12. For payment information contact the County Treasurers Office at 716/701-3296 or 716/938-2290.

Property description(s): 45 -06 -06

PENALTY SCHEDULE	Penalty/Interest	<u>Amount</u>	Total Due
Due By: 01/31/2014	0.00	3,987.35	3,987.35
02/28/2014	39.87	3,987.35	4,027.22
03/31/2014	79.75	3,987.35	4,067.10

TOTAL TAXES DUE

\$3,987.35

000061

11.004-2-2

Apply For Third Party Notification By: 11/30/2014

10925 Beech Tree Rd

CHECK BOX [] AND RETURN ENTIRE BILL FOR RECEIPT

2014 TOWN & COUNTY TAXES RECEIVER'S STUB Ashford Town of: Pay By: 01/31/2014 School: West Valley Central

0.00 3.987.35 3.987.35 02/28/2014 39.87 3,987.35 4,027.22 3,987.35 03/31/2014 79.75 4,067.10

TOTAL TAXES DUE \$3,987.35

** Prior Taxes Due **

Bill No.

Bank Code

042200

Bednarek Arthur J Sr Bednarek Bednarek Arthur J. Jr 10925 Beech Tree Rd West Valley, NY 14171

Property Address:



* For Fiscal Year 01/01/2014 to 12/31/2014

* Warrant Date 12/11/2013

Bill No. Sequence No.

2.05

000062 54

Page No.

1 of 1

MAKE CHECKS PAYABLE TO:

Patricia R Dashnaw, Tax Coll

PO Box 306

West Valley, NY 14171

716-942-6016 ext 8

TO PAY IN PERSON

Ashford Community Center 9377 Route 240 West Valley Jan Tu/Th 8-5 W 5-7 Sat 9-11

Feb Tu 8-2 Th 12-5

Mar Tu 8-2 Th 12-5

Beeny John L Sr Beeny Louella K

10727 Autumn View Trl West Valley, NY 14171

SWIS S/B/L ADDRESS & LEGAL DESCRIPTION & CK DIGIT

10.004-1-70 042200

Address: 10727 Autumn View Trl

Town of: Ashford

Griffith Institute School:

NYS Tax & Finance School District Code:

47,400

62.00

76,452

210 - 1 Family Res Roll Sect. 1

Parcel Acreage: Account No.

Estimated State Aid:

Bank Code

CNTY 19,991,024

TOWN 144,476

Full Value Estimate

PROPERTY TAXPAYER'S BILL OF RIGHTS

The Total Assessed Value of this property is:

The Uniform Percentage of Value used to establish assessments in your municipality was:

The assessor estimates the Full Market Value of this property as of July 1, 2012 was:

If you feel your assessment is too high, you have the right to seek a reduction in the future. For further information, please talk to your assessor or go to www.cattco.org/real_property. Please note that the period for filing complaints

on the above assessment has passed.

Value Tax Purpose Value Exemption Full Value Estimate Exemption Tax Purpose Wvet C/t 7,110 COUNTY/TOWN 11,468

PROPERTY TAXES Taxable Assessed Value or Units % Change From Rates per \$1000 Total Tax Levy **Taxing Purpose Prior Year** or per Unit Tax Amount County Tax - 2014 1,022,579 5.0 40,290.00 13.406789 540.16 Medicaid 600,078 -2.0 40,290.00 7 867488 316.98 Town Tax - 2014 414,872 36.5 40,290.00 5.419489 218.35 West Valley Fire TOTAL 167,093 0.0 47,400.00 2.094571 99.28

If 65 or over, and this is your primary residence, you may be eligible for a Sr. Citizen exemption. You must apply by 3/1. For more information, call your assessor at 716/942-6016 Town Clerk/Tax Collector Office has been moved to the Front of the building. Please use front door.

Property description(s): 69 06 06 AUTUMN VIEW SUB LOT 21

renaity/interest	Amount	Total Due
0.00	1,174.77	1,174.77
11.75	1,174.77	1,186.52
23.50	1,174.77	1,198.27
	0.00 11.75	0.00 1,174.77 11.75 1,174.77

TOTAL TAXES DUE

\$1,174.77

Apply For Third Party Notification By: 11/30/2014

CHECK BOX [] AND RETURN ENTIRE BILL FOR RECEIPT

2014 TOWN & COUNTY TAXES

RECEIVER'S STUB

Pay By: 01/31/2014 0.00 02/28/2014 11.75 03/31/2014 23.50

1.174.77 1.174.77 1,174.77 1,186.52 1,174.77 1,198.27

Bill No. 000062 042200 10.004-1-70

Bank Code

TOTAL TAXES DUE \$1,174.77

Beeny John L Sr Beeny Louella K 10727 Autumn View Trl West Valley, NY 14171

Town of:

School:

Property Address:

Ashford

Griffith Institute

10727 Autumn View Trl



* For Fiscal Year 01/01/2014 to 12/31/2014

* Warrant Date 12/11/2013

Bill No. Sequence No.

000064 55

Page No.

1 of 1

MAKE CHECKS PAYABLE TO:

Patricia R Dashnaw, Tax Coll PO Box 306

West Valley, NY 14171

716-942-6016 ext 8

TO PAY IN PERSON

Ashford Community Center 9377 Route 240 West Valley Jan Tu/Th 8-5 W 5-7 Sat 9-11

Feb Tu 8-2 Th 12-5 Mar Tu 8-2 Th 12-5

Belling Timothy K Belling Cynthia A 5400 Town Line Rd West Valley, NY 14171 SWIS S/B/L ADDRESS & LEGAL DESCRIPTION & CK DIGIT

29.004-1-13.10 042200

Address: Town Line Rd Town of: Ashford

West Valley Central School:

NYS Tax & Finance School District Code:

314 - Rural vac<10 Roll Sect. 1

7,300

62.00

11,774

Parcel Acreage: 5.85

Account No.

Bank Code

Estimated State Aid:

CNTY 19,991,024

TOWN 144,476

PROPERTY TAXPAYER'S BILL OF RIGHTS

The Total Assessed Value of this property is:

The Uniform Percentage of Value used to establish assessments in your municipality was: The assessor estimates the Full Market Value of this property as of July 1, 2012 was:

If you feel your assessment is too high, you have the right to seek a reduction in the future. For further information, please talk to your assessor or go to www.cattco.org/real_property. Please note that the period for filing complaints

on the above assessment has passed.

Value Tax Purpose Full Value Estimate Value Exemption Exemption Tax Purpose Full Value Estimate

PROPERTY TAXES <u>Taxing Purpose</u>	Total Tax Levy	% Change From <u>Prior Year</u>	Taxable Assessed Value or Units	Rates per \$1000 or per Unit	Tax Amount
County Tax - 2014	1,022,579	5.0	7,300.00	13.406789	97.87
Medicaid	600,078	-2.0	7,300.00	7.867488	57.43
Town Tax - 2014	414,872	36.5	7,300.00	5.419489	39.56
West Valley Fire TOTAL	167,093	0.0	7,300.00	2.094571	15.29
If 65 or over, and this is your prima	ry residence, you may be				
eligible for a Sr Citizen evemption	You must apply by 3/1				

eligible for a Sr. Citizen exemption. You must apply by 3/1. For more information, call your assessor at 716/942-6016 Town Clerk/Tax Collector Office has been moved to the Front of the building. Please use front door.

Property description(s): 12-5-6

PENALTY SCHEDULE	Penalty/Interest	Amount	Total Due	TOTAL TAVECDUE
Due By: 01/31/2014	0.00	210.15	210.15	TOTAL TAXES DUE
02/28/2014	2.10	210.15	212.25	
03/31/2014	4.20	210.15	214.35	

\$210.15

Apply For Third Party Notification By: 11/30/2014

CHECK BOX [] AND RETURN ENTIRE BILL FOR RECEIPT

Bill No. 000064 2014 TOWN & COUNTY TAXES 042200 29.004-1-13.10 RECEIVER'S STUB Ashford Town of: Pay By: 01/31/2014 **Bank Code** 0.00 210.15 210.15 School: West Valley Central 02/28/2014 2.10 210.15 212.25 Property Address: Town Line Rd TOTAL TAXES DUE 03/31/2014 210.15 214.35 4.20 \$210.15

Belling Timothy K Belling Cynthia A 5400 Town Line Rd West Valley, NY 14171



* For Fiscal Year 01/01/2014 to 12/31/2014

* Warrant Date 12/11/2013

Bill No. Sequence No.

000065 56 1 of 1

Page No.

MAKE CHECKS PAYABLE TO:

Patricia R Dashnaw, Tax Coll PO Box 306

West Valley, NY 14171

716-942-6016 ext 8

TO PAY IN PERSON

Ashford Community Center 9377 Route 240 West Valley Jan Tu/Th 8-5 W 5-7 Sat 9-11

Feb Tu 8-2 Th 12-5 Mar Tu 8-2 Th 12-5

Belscher Joseph Perkins Barbara J 9299 Stady Rd West Valley, NY 14171 SWIS S/B/L ADDRESS & LEGAL DESCRIPTION & CK DIGIT

29.001-1-16.2 042200

Address: Stady Rd Town of: Ashford

School: West Valley Central

NYS Tax & Finance School District Code:

322 - Rural vac>10 Roll Sect. 1

Parcel Acreage:

16.25

Account No.

Bank Code

CNTY 19,991,024 **Estimated State Aid:**

TOWN 144,476

9,100

The Uniform Percentage of Value used to establish assessments in your municipality was: 62.00 The assessor estimates the Full Market Value of this property as of July 1, 2012 was: 14,677

If you feel your assessment is too high, you have the right to seek a reduction in the future. For further information, please talk to your assessor or go to www.cattco.org/real_property. Please note that the period for filing complaints

on the above assessment has passed.

PROPERTY TAXPAYER'S BILL OF RIGHTS

The Total Assessed Value of this property is:

Value Tax Purpose Full Value Estimate Value Exemption Exemption Tax Purpose Full Value Estimate

PROPERTY TAXES			% Change From	Taxable Assessed Value or Units	Rates per \$1000	
Taxing Purpose		Total Tax Levy	Prior Year		or per Unit	Tax Amount
County Tax - 2014		1,022,579	5.0	9,100.00	13.406789	122.00
Medicaid		600,078	-2.0	9,100.00	7.867488	71.59
Town Tax - 2014		414,872	36.5	9,100.00	5.419489	49.32
West Valley Fire	TOTAL	167,093	0.0	9,100.00	2.094571	19.06
If 65 or over, and this is	your primar	y residence, you may be				
eligible for a Sr. Citizen	exemption	You must apply by 3/1.				

For more information, call your assessor at 716/942-6016 Town Clerk/Tax Collector Office has been moved to the Front of the building. Please use front door.

Property description(s): 30 -05 -06

PENALTY SCHEDULE	Penaity/Interest	Amount	<u> 1 otal Due</u>	TO
Due By: 01/31/2014	0.00	261.97	261.97	TO
02/28/2014	2.62	261.97	264.59	
03/31/2014	5.24	261.97	267.21	

TAL TAXES DUE

\$261.97

Apply For Third Party Notification By: 11/30/2014

CHECK BOX [] AND RETURN ENTIRE BILL FOR RECEIPT

2014 TOWN & COUNTY TAXES RECEIVER'S STUB

> Pay By: 01/31/2014 0.00 261.97 261.97 02/28/2014 2.62 261.97 264.59 03/31/2014 261.97 267.21 5.24

Bank Code TOTAL TAXES DUE

042200 29.001-1-16.2

Bill No.

\$261.97

000065

Belscher Joseph Perkins Barbara J 9299 Stady Rd West Valley, NY 14171

Town of:

School:

Property Address:

Ashford

Stady Rd

West Valley Central



* For Fiscal Year 01/01/2014 to 12/31/2014

* Warrant Date 12/11/2013

Bill No. Sequence No.

Page No.

000066

57 1 of 1

MAKE CHECKS PAYABLE TO: TO PAY IN PERSON

Patricia R Dashnaw, Tax Coll

PO Box 306 West Valley, NY 14171

716-942-6016 ext 8

Ashford Community Center 9377 Route 240 West Valley Jan Tu/Th 8-5 W 5-7 Sat 9-11

Feb Tu 8-2 Th 12-5 Mar Tu 8-2 Th 12-5

Belscher Joseph Perkins Barbara J 9299 Stady Rd

West Valley, NY 14171

SWIS S/B/L ADDRESS & LEGAL DESCRIPTION & CK DIGIT

29.001-1-16.4 042200 Address: 9299 Stady Rd Town of: Ashford

School: West Valley Central

NYS Tax & Finance School District Code:

68,200

62.00

110,000

240 - Rural res Roll Sect. 1 Parcel Acreage: 16.25

Account No. 1568

Bank Code

Estimated State Aid:

CNTY 19,991,024

TOWN 144,476

PROPERTY TAXPAYER'S BILL OF RIGHTS

The Total Assessed Value of this property is:

The Uniform Percentage of Value used to establish assessments in your municipality was: The assessor estimates the Full Market Value of this property as of July 1, 2012 was:

If you feel your assessment is too high, you have the right to seek a reduction in the future. For further information, please talk to your assessor or go to www.cattco.org/real_property. Please note that the period for filing complaints

on the above assessment has passed.

Value Tax Purpose Full Value Estimate Value Exemption Exemption Tax Purpose Full Value Estimate

PROPERTY TAXES		% Change From	Taxable Assessed Value or Units	Rates per \$1000	
Taxing Purpose	Total Tax Levy	Prior Year		or per Unit	Tax Amount
County Tax - 2014	1,022,579	5.0	68,200.00	13.406789	914.34
Medicaid	600,078	-2.0	68,200.00	7.867488	536.56
Town Tax - 2014	414,872	36.5	68,200.00	5.419489	369.61
West Valley Fire TOTAL	167,093	0.0	68,200.00	2.094571	142.85
If 65 or over, and this is your prin	mary residence, you may be				
11 11 1 0 0 011	** 1 1 2/1				

eligible for a Sr. Citizen exemption. You must apply by 3/1. For more information, call your assessor at 716/942-6016 Town Clerk/Tax Collector Office has been moved to the Front of the building. Please use front door.

Property description(s): 30/5/6

PENALTY SCHEDULE	Penalty/Interest	Amount	Total Due	TOTAL TAYES DIE
Due By: 01/31/2014	0.00	1,963.36	1,963.36	TOTAL TAXES DUE
02/28/2014	19.63	1,963.36	1,982.99	
03/31/2014	39.27	1,963.36	2,002.63	

\$1,963.36

Apply For Third Party Notification By: 11/30/2014

CHECK BOX [] AND RETURN ENTIRE BILL FOR RECEIPT

Bill No. 000066 2014 TOWN & COUNTY TAXES 042200 29.001-1-16.4 RECEIVER'S STUB Ashford Town of: Pay By: 01/31/2014 **Bank Code** 0.00 1.963.36 1.963.36 School: West Valley Central 02/28/2014 19.63 1,963.36 1,982.99 Property Address: 9299 Stady Rd TOTAL TAXES DUE 03/31/2014 39.27 1,963.36 2,002.63 \$1,963.36

Belscher Joseph Perkins Barbara J 9299 Stady Rd West Valley, NY 14171



* For Fiscal Year 01/01/2014 to 12/31/2014

* Warrant Date 12/11/2013

Bill No. Sequence No.

Page No.

MAKE CHECKS PAYABLE TO:

Patricia R Dashnaw, Tax Coll PO Box 306

West Valley, NY 14171

716-942-6016 ext 8

TO PAY IN PERSON

Ashford Community Center 9377 Route 240 West Valley Jan Tu/Th 8-5 W 5-7 Sat 9-11

Feb Tu 8-2 Th 12-5 Mar Tu 8-2 Th 12-5

Belscher Kenneth Belscher Patricia

5868 Cole Rd West Valley, NY 14171 SWIS S/B/L ADDRESS & LEGAL DESCRIPTION & CK DIGIT

11.003-1-13 042200 Address: 5868 Cole Rd Town of: Ashford

Griffith Institute School:

NYS Tax & Finance School District Code:

210 - 1 Family Res Roll Sect. 1 Parcel Acreage: 1.08

52,700

62.00

85,000

Account No.

Bank Code

CNTY 19,991,024 **Estimated State Aid:**

TOWN 144,476

PROPERTY TAXPAYER'S BILL OF RIGHTS

The Total Assessed Value of this property is:

The Uniform Percentage of Value used to establish assessments in your municipality was: The assessor estimates the Full Market Value of this property as of July 1, 2012 was:

If you feel your assessment is too high, you have the right to seek a reduction in the future. For further information, please talk to your assessor or go to www.cattco.org/real_property. Please note that the period for filing complaints

on the above assessment has passed.

Value Tax Purpose Full Value Estimate Value Exemption Exemption Tax Purpose Full Value Estimate

PROPERTY TAXES <u>Taxing Purpose</u>	<u>Total Tax Levy</u>	% Change From <u>Prior Year</u>	Taxable Assessed Value or Units	Rates per \$1000 or per Unit	Tax Amount
County Tax - 2014	1,022,579	5.0	52,700.00	13.406789	706.54
Medicaid	600,078	-2.0	52,700.00	7.867488	414.62
Town Tax - 2014	414,872	36.5	52,700.00	5.419489	285.61
West Valley Fire TOTAL	167,093	0.0	52,700.00	2.094571	110.38
If 65 or over, and this is your p	rimary residence, you may be				
aliaible for a Cr. Citizen avenue	stion Vou must apply by 2/1				

eligible for a Sr. Citizen exemption. You must apply by 3/1. For more information, call your assessor at 716/942-6016 Town Clerk/Tax Collector Office has been moved to the Front of the building. Please use front door.

Property description(s): 59 06 06

PENALTY SCHEDULE	Penaity/Interest	<u>Amount</u>	<u> 1 otai Due</u>
Due By: 01/31/2014	0.00	1,517.15	1,517.15
02/28/2014	15.17	1,517.15	1,532.32
03/31/2014	30.34	1,517.15	1,547.49

TOTAL TAXES DUE

\$1,517.15

\$1,517.15

Apply For Third Party Notification By: 11/30/2014

CHECK BOX [] AND RETURN ENTIRE BILL FOR RECEIPT

Bill No. 000067 2014 TOWN & COUNTY TAXES 042200 RECEIVER'S STUB 11.003-1-13 Ashford Town of: Pay By: 01/31/2014 **Bank Code** 0.00 1.517.15 1.517.15 School: Griffith Institute 02/28/2014 15.17 1,517.15 1,532.32 Property Address: TOTAL TAXES DUE 5868 Cole Rd 03/31/2014 30.34 1,517.15 1,547.49

Belscher Kenneth Belscher Patricia 5868 Cole Rd West Valley, NY 14171



* For Fiscal Year 01/01/2014 to 12/31/2014

* Warrant Date 12/11/2013

Bill No. Sequence No.

Page No.

MAKE CHECKS PAYABLE TO:

TO PAY IN PERSON

Ashford Community Center

9377 Route 240 West Valley

Jan Tu/Th 8-5 W 5-7 Sat 9-11

Patricia R Dashnaw, Tax Coll PO Box 306

West Valley, NY 14171

716-942-6016 ext 8

Feb Tu 8-2 Th 12-5 Mar Tu 8-2 Th 12-5

Belscher Kenneth J Belscher Patricia L 5868 Cole Rd West Valley, NY 14171 SWIS S/B/L ADDRESS & LEGAL DESCRIPTION & CK DIGIT

11.003-1-18.5 042200 Address: 5868 Cole Rd Town of: Ashford

Griffith Institute School:

NYS Tax & Finance School District Code:

314 - Rural vac<10 Roll Sect. 1 Parcel Acreage: 4.00

6,500

62.00

10,484

Account No.

Bank Code

CNTY 19,991,024 **Estimated State Aid:**

TOWN 144,476

PROPERTY TAXPAYER'S BILL OF RIGHTS

The Total Assessed Value of this property is:

The Uniform Percentage of Value used to establish assessments in your municipality was: The assessor estimates the Full Market Value of this property as of July 1, 2012 was:

If you feel your assessment is too high, you have the right to seek a reduction in the future. For further information, please talk to your assessor or go to www.cattco.org/real_property. Please note that the period for filing complaints

on the above assessment has passed.

Exemption	<u>Value</u>	Tax Purpose	Full Value Estimate	Exemption	Value	Tax Purpose	Full Value Estimate
------------------	--------------	-------------	---------------------	------------------	-------	-------------	---------------------

PROPERTY TAXES		% Change From	Taxable Assessed Value or Units	Rates per \$1000	
Taxing Purpose	Total Tax Levy	Prior Year	Tunuse Tablessed Value of Chills	or per Unit	Tax Amount
County Tax - 2014	1,022,579	5.0	6,500.00	13.406789	87.14
Medicaid	600,078	-2.0	6,500.00	7.867488	51.14
Town Tax - 2014	414,872	36.5	6,500.00	5.419489	35.23
West Valley Fire TOTAL	167,093	0.0	6,500.00	2.094571	13.61
If 65 or over, and this is your primary residence, you may be					
eligible for a Sr. Citizen exemption. You must apply by 3/1.					
For more information, call your assessor at 716/942-6016					
Town Clerk/Tax Collector Office has been moved to the					

Property description(s): 59/6/6

Front of the building. Please use front door.

PENALTY SCHEDULE	Penalty/Interest	Amount	Total Due	TOTAL TAVECDIE
Due By: 01/31/2014	0.00	187.12	187.12	TOTAL TAXES DUE
02/28/2014	1.87	187.12	188.99	
03/31/2014	3.74	187.12	190.86	

\$187.12

Apply For Third Party Notification By: 11/30/2014

CHECK BOX [] AND RETURN ENTIRE BILL FOR RECEIPT

Bill No. 000068 2014 TOWN & COUNTY TAXES 042200 11.003-1-18.5 RECEIVER'S STUB Ashford Town of: 187.12 Bank Code Pay By: 01/31/2014 0.00 187.12 School: Griffith Institute 02/28/2014 1.87 187.12 188.99 Property Address: 5868 Cole Rd TOTAL TAXES DUE 03/31/2014 3.74 187.12 190.86 \$187.12

Belscher Kenneth J Belscher Patricia L 5868 Cole Rd West Valley, NY 14171



* For Fiscal Year 01/01/2014 to 12/31/2014

* Warrant Date 12/11/2013

Bill No. Sequence No.

000070 60

Page No. 1 of 1

MAKE CHECKS PAYABLE TO:

Patricia R Dashnaw, Tax Coll PO Box 306

West Valley, NY 14171 716-942-6016 ext 8

TO PAY IN PERSON

Ashford Community Center 9377 Route 240 West Valley Jan Tu/Th 8-5 W 5-7 Sat 9-11 Feb Tu 8-2 Th 12-5 Mar Tu 8-2 Th 12-5

Bennett Thomas H 1699 W River Pkwy Grand Island, NY 14072

SWIS S/B/L ADDRESS & LEGAL DESCRIPTION & CK DIGIT

28.007-1-20 042200 Address: Us Rte 219 Town of: Ashford

West Valley Central School:

NYS Tax & Finance School District Code:

210 - 1 Family Res Roll Sect. 1 **Parcel Dimensions:** 66.00 X 137.00

Account No.

Bank Code

CNTY 19,991,024 **Estimated State Aid:**

34,400

62.00

55,484

TOWN 144,476

PROPERTY TAXPAYER'S BILL OF RIGHTS

The Total Assessed Value of this property is:

For more information, call your assessor at 716/942-6016 Town Clerk/Tax Collector Office has been moved to the

The Uniform Percentage of Value used to establish assessments in your municipality was: The assessor estimates the Full Market Value of this property as of July 1, 2012 was:

If you feel your assessment is too high, you have the right to seek a reduction in the future. For further information, please talk to your assessor or go to www.cattco.org/real_property. Please note that the period for filing complaints on the above assessment has passed.

Value Tax Purpose Full Value Estimate Value Exemption Exemption Tax Purpose Full Value Estimate

PROPERTY TAXE	<u> </u>	T-4-1 T I	% Change From	Taxable Assessed Value or Units	Rates per \$1000	T A4
Taxing Purpose		Total Tax Levy	Prior Year		<u>or per Unit</u>	Tax Amount
County Tax - 2014		1,022,579	5.0	34,400.00	13.406789	461.19
Medicaid		600,078	-2.0	34,400.00	7.867488	270.64
Town Tax - 2014		414,872	36.5	34,400.00	5.419489	186.43
West Valley Fire	TOTAL	167,093	0.0	34,400.00	2.094571	72.05
Ashford Light	TOTAL	2,311	0.0	34,400.00	.560332	19.28
If 65 or over, and this is your primary residence, you may be						
eligible for a Sr. Citizen exemption. You must apply by 3/1.						

Property description(s): 62 05 06

Front of the building. Please use front door.

PENALTY SCHEDULE	Penalty/Interest	<u>Amount</u>	Total Due
Due By: 01/31/2014	0.00	1,009.59	1,009.59
02/28/2014	10.10	1,009.59	1,019.69
03/31/2014	20.19	1,009.59	1,029.78

TOTAL TAXES DUE

\$1,009.59

000070

\$1,009.59

28.007-1-20

TOTAL TAXES DUE

Bill No.

042200

Bank Code

Apply For Third Party Notification By: 11/30/2014

CHECK BOX [] AND RETURN ENTIRE BILL FOR RECEIPT

2014 TOWN & COUNTY TAXES RECEIVER'S STUB Ashford Town of: Pay By: 01/31/2014 School: West Valley Central

0.00 1.009.59 1.009.59 02/28/2014 10.10 1,009.59 1,019.69 1,009.59 20.19 03/31/2014 1,029.78

Bennett Thomas H 1699 W River Pkwy Grand Island, NY 14072

Us Rte 219

Property Address:

* For Fiscal Year 01/01/2014 to 12/31/2014

* Warrant Date 12/11/2013

Bill No. Sequence No.

000072

1 of 1 Page No.

61

MAKE CHECKS PAYABLE TO:

Patricia R Dashnaw, Tax Coll PO Box 306

West Valley, NY 14171

716-942-6016 ext 8

TO PAY IN PERSON

Ashford Community Center 9377 Route 240 West Valley Jan Tu/Th 8-5 W 5-7 Sat 9-11

Feb Tu 8-2 Th 12-5 Mar Tu 8-2 Th 12-5

Benz Lucv A

250 Goodnight Farm Rd Salisbury, NC 28147

SWIS S/B/L ADDRESS & LEGAL DESCRIPTION & CK DIGIT

19.004-2-3 042200

Address: Rock Springs Rd

Town of: Ashford

School: West Valley Central

NYS Tax & Finance School District Code:

8,400

62.00

13.548

314 - Rural vac<10 Roll Sect. 1

5.24

Parcel Acreage:

Account No.

Bank Code

Estimated State Aid:

CNTY 19,991,024

TOWN 144,476

PROPERTY TAXPAYER'S BILL OF RIGHTS

The Total Assessed Value of this property is:

The Uniform Percentage of Value used to establish assessments in your municipality was:

The assessor estimates the Full Market Value of this property as of July 1, 2012 was:

If you feel your assessment is too high, you have the right to seek a reduction in the future. For further information, please talk to your assessor or go to www.cattco.org/real_property. Please note that the period for filing complaints

on the above assessment has passed.

Town Clerk/Tax Collector Office has been moved to the

Front of the building. Please use front door.

Value Tax Purpose Full Value Estimate Value Exemption Exemption Tax Purpose Full Value Estimate

PROPERTY TAXES Taxing Purpose	<u>Total Tax Levy</u>	% Change From <u>Prior Year</u>	Taxable Assessed Value or Units	Rates per \$1000 or per Unit	Tax Amount	
County Tax - 2014	1,022,579	5.0	8,400.00	13.406789	112.62	
Medicaid	600,078	-2.0	8,400.00	7.867488	66.09	
Town Tax - 2014	414,872	36.5	8,400.00	5.419489	45.52	
School Relevy					355.85	
West Valley Fire TOTAL	167,093	0.0	8,400.00	2.094571	17.59	
If 65 or over, and this is your primary residence, you may be						
eligible for a Sr. Citizen exemption. You must apply by 3/1.						
For more information, call your assessor at 716/942-6016						

Property description(s): 48 05 06

renaity/interest	Amount	1 otai Due
0.00	597.67	597.67
5.98	597.67	603.65
11.95	597.67	609.62
	5.98	0.00 597.67 5.98 597.67

TOTAL TAXES DUE

\$597.67

Apply For Third Party Notification By: 11/30/2014

CHECK BOX [] AND RETURN ENTIRE BILL FOR RECEIPT

Bill No. 2014 TOWN & COUNTY TAXES 000072 042200 RECEIVER'S STUB 19.004-2-3 Ashford Town of: Pay By: 01/31/2014 **Bank Code** 0.00 597.67 597.67 School: West Valley Central 02/28/2014 5.98 597.67 603.65 Property Address: Rock Springs Rd TOTAL TAXES DUE 03/31/2014 11.95 597.67 609.62 \$597.67

Benz Lucy A 250 Goodnight Farm Rd Salisbury, NC 28147



* For Fiscal Year 01/01/2014 to 12/31/2014

* Warrant Date 12/11/2013

Bill No. Sequence No.

000073 62 1 of 1

Page No.

MAKE CHECKS PAYABLE TO:

Patricia R Dashnaw, Tax Coll PO Box 306

West Valley, NY 14171

716-942-6016 ext 8

TO PAY IN PERSON

Ashford Community Center 9377 Route 240 West Valley Jan Tu/Th 8-5 W 5-7 Sat 9-11

Feb Tu 8-2 Th 12-5 Mar Tu 8-2 Th 12-5

Bernhoft Chervl M PO Box 244

West Valley, NY 14171

SWIS S/B/L ADDRESS & LEGAL DESCRIPTION & CK DIGIT

20.003-1-10.6 042200

Address: Fox Valley Rd

Town of: Ashford

School: West Valley Central

NYS Tax & Finance School District Code:

105 - Vac farmland Roll Sect. 1 Parcel Acreage: 45.75

Account No. 1648

Bank Code

CNTY 19,991,024 **Estimated State Aid:**

29,800

62.00

48.065

TOWN 144,476

PROPERTY TAXPAYER'S BILL OF RIGHTS

The Total Assessed Value of this property is:

The Uniform Percentage of Value used to establish assessments in your municipality was:

The assessor estimates the Full Market Value of this property as of July 1, 2012 was:

If you feel your assessment is too high, you have the right to seek a reduction in the future. For further information, please talk to your assessor or go to www.cattco.org/real_property. Please note that the period for filing complaints on the above assessment has passed.

Value Tax Purpose Full Value Estimate Value Exemption Exemption Tax Purpose Full Value Estimate Ag Dist 17,712 CO/TOWN/SCH 28,568

PROPERTY TAXES <u>Taxing Purpose</u>		Total Tax Levy	% Change From <u>Prior Year</u>	Taxable Assessed Value or Units	Rates per \$1000 or per Unit	Tax Amount
County Tax - 2014		1,022,579	5.0	12,088.00	13.406789	162.06
Medicaid		600,078	-2.0	12,088.00	7.867488	95.10
Town Tax - 2014		414,872	36.5	12,088.00	5.419489	65.51
West Valley Fire	TOTAL	167,093	0.0	29,800.00	2.094571	62.42
If 65 or over, and this is	s your primar	y residence, you may be				

eligible for a Sr. Citizen exemption. You must apply by 3/1. For more information, call your assessor at 716/942-6016 Town Clerk/Tax Collector Office has been moved to the Front of the building. Please use front door.

MAY BE SUBJECT TO PAYMENT UNDER AG DIST LAW UNTIL 2017

Property description(s): 31-5-6

al Due
385.09
388.94
392.79

TOTAL TAXES DUE

\$385.09

Apply For Third Party Notification By: 11/30/2014

CHECK BOX [] AND RETURN ENTIRE BILL FOR RECEIPT

2014 TOWN & COUNTY TAXES RECEIVER'S STUB

Pay By: 01/31/2014 0.00 385.09 02/28/2014 3.85 385.09 03/31/2014 7.70 385.09

385.09 388.94 392.79

042200 20.003-1-10.6

Bank Code

Bill No.

TOTAL TAXES DUE \$385.09

000073

Bernhoft Cheryl M PO Box 244 West Valley, NY 14171

Town of:

School:

Property Address:

Ashford

West Valley Central

Fox Valley Rd



* For Fiscal Year 01/01/2014 to 12/31/2014

* Warrant Date 12/11/2013

Bill No. Sequence No.

000074 63

Page No. 1 of 1

MAKE CHECKS PAYABLE TO:

Patricia R Dashnaw, Tax Coll

PO Box 306 West Valley, NY 14171

716-942-6016 ext 8

TO PAY IN PERSON

Ashford Community Center 9377 Route 240 West Valley Jan Tu/Th 8-5 W 5-7 Sat 9-11

Feb Tu 8-2 Th 12-5 Mar Tu 8-2 Th 12-5

Bernhoft Chervl M 9269 Nys Rte 240 West Valley, NY 14171 SWIS S/B/L ADDRESS & LEGAL DESCRIPTION & CK DIGIT

29.011-2-30 042200

Address: 9269 Nys Rte 240

Town of: Ashford

School: West Valley Central

NYS Tax & Finance School District Code:

23,300

62.00

37.581

210 - 1 Family Res Roll Sect. 1 **Parcel Dimensions:** 275.00 X 55.00

Account No.

Estimated State Aid:

Bank Code

CNTY 19,991,024

TOWN 144,476

PROPERTY TAXPAYER'S BILL OF RIGHTS

The Total Assessed Value of this property is:

The Uniform Percentage of Value used to establish assessments in your municipality was:

The assessor estimates the Full Market Value of this property as of July 1, 2012 was:

If you feel your assessment is too high, you have the right to seek a reduction in the future. For further information, please talk to your assessor or go to www.cattco.org/real_property. Please note that the period for filing complaints

on the above assessment has passed.

Value Tax Purpose Full Value Estimate Value Exemption Exemption Tax Purpose Full Value Estimate

PROPERTY TAXES <u>Taxing Purpose</u>	Total Tax Levy	% Change From <u>Prior Year</u>	Taxable Assessed Value or Units	Rates per \$1000 or per Unit	Tax Amount
County Tax - 2014	1,022,579	5.0	23,300.00	13.406789	312.38
Medicaid	600,078	-2.0	23,300.00	7.867488	183.31
Town Tax - 2014	414,872	36.5	23,300.00	5.419489	126.27
West Valley Fire TOTAL	167,093	0.0	23,300.00	2.094571	48.80
West Valley Light TOTAL	9,239	0.0	23,300.00	.743235	17.32
If 65 or over, and this is your prim	ary residence, you may be				

eligible for a Sr. Citizen exemption. You must apply by 3/1. For more information, call your assessor at 716/942-6016 Town Clerk/Tax Collector Office has been moved to the Front of the building. Please use front door.

Property description(s): 14 05 06

PENALT	Y SCHEDULE	Penalty/Interest	Amount	Total Due
Due By:	01/31/2014	0.00	688.08	688.08
	02/28/2014	6.88	688.08	694.96
	03/31/2014	13.76	688.08	701.84

TOTAL TAXES DUE

\$688.08

Apply For Third Party Notification By: 11/30/2014

CHECK BOX [] AND RETURN ENTIRE BILL FOR RECEIPT

2014 TOWN & COUNTY TAXES

RECEIVER'S STUB Pay By: 01/31/2014 0.00

02/28/2014 6.88 03/31/2014 13.76 688.08 688.08 688.08 688.08 694.96 701.84

Bill No. 000074 042200 29.011-2-30

Bank Code

TOTAL TAXES DUE

\$688.08

Bernhoft Cheryl M 9269 Nys Rte 240 West Valley, NY 14171

Town of:

School:

Property Address:

Ashford

West Valley Central

9269 Nys Rte 240



* For Fiscal Year 01/01/2014 to 12/31/2014

* Warrant Date 12/11/2013

Bill No. Sequence No.

Page No.

MAKE CHECKS PAYABLE TO:

Patricia R Dashnaw, Tax Coll PO Box 306

West Valley, NY 14171

716-942-6016 ext 8

TO PAY IN PERSON

Ashford Community Center 9377 Route 240 West Valley Jan Tu/Th 8-5 W 5-7 Sat 9-11

Feb Tu 8-2 Th 12-5 Mar Tu 8-2 Th 12-5

Bernhoft Douglas 9553 Rte 240

West Valley, NY 14171

SWIS S/B/L ADDRESS & LEGAL DESCRIPTION & CK DIGIT

29.002-1-24 042200

Address: 9162 Nys Rte 240

Town of: Ashford

School: West Valley Central

NYS Tax & Finance School District Code:

63,800

62.00

102,903

210 - 1 Family Res Roll Sect. 1

Parcel Dimensions: 165.00 X 170.00

Account No.

Bank Code

Estimated State Aid:

CNTY 19,991,024

TOWN 144,476

PROPERTY TAXPAYER'S BILL OF RIGHTS

The Total Assessed Value of this property is:

The Uniform Percentage of Value used to establish assessments in your municipality was: The assessor estimates the Full Market Value of this property as of July 1, 2012 was:

If you feel your assessment is too high, you have the right to seek a reduction in the future. For further information, please talk to your assessor or go to www.cattco.org/real_property. Please note that the period for filing complaints

on the above assessment has passed.

Value Tax Purpose Full Value Estimate Value Exemption Exemption Tax Purpose Full Value Estimate

PROPERTY TAXES <u>Taxing Purpose</u>	Total Tax Levy	% Change From <u>Prior Year</u>	Taxable Assessed Value or Units	Rates per \$1000 or per Unit	Tax Amount
County Tax - 2014	1,022,579	5.0	63,800.00	13.406789	855.35
Medicaid	600,078	-2.0	63,800.00	7.867488	501.95
Town Tax - 2014	414,872	36.5	63,800.00	5.419489	345.76
West Valley Fire TOTAL	167,093	0.0	63,800.00	2.094571	133.63
West Valley Light TOTAL	9,239	0.0	63,800.00	.743235	47.42
If 65 or over, and this is your primary	residence, you may be				

eligible for a Sr. Citizen exemption. You must apply by 3/1. For more information, call your assessor at 716/942-6016 Town Clerk/Tax Collector Office has been moved to the Front of the building. Please use front door.

Property description(s): 13 05 06

PENALTY SCHEDULE	renaity/interest	Amount	1 otal Due
Due By: 01/31/2014	0.00	1,884.11	1,884.11
02/28/2014	18.84	1,884.11	1,902.95
03/31/2014	37.68	1,884.11	1,921.79

TOTAL TAXES DUE

\$1,884.11

Apply For Third Party Notification By: 11/30/2014

CHECK BOX [] AND RETURN ENTIRE BILL FOR RECEIPT

2014 TOWN & COUNTY TAXES RECEIVER'S STUB

Pay By: 01/31/2014 0.00 1.884.11 1.884.11 02/28/2014 18.84 1,884.11 03/31/2014 37.68

1,902.95 1,884.11 1,921.79 Bill No. 000075 042200 29.002-1-24

Bank Code

TOTAL TAXES DUE

\$1,884.11

Bernhoft Douglas 9553 Rte 240 West Valley, NY 14171

Town of:

School:

Property Address:

Ashford

West Valley Central

9162 Nys Rte 240



* For Fiscal Year 01/01/2014 to 12/31/2014

* Warrant Date 12/11/2013

Bill No. Sequence No.

000076

Page No.

65 1 of 1

MAKE CHECKS PAYABLE TO:

Patricia R Dashnaw, Tax Coll PO Box 306

West Valley, NY 14171

716-942-6016 ext 8

TO PAY IN PERSON

Ashford Community Center 9377 Route 240 West Valley Jan Tu/Th 8-5 W 5-7 Sat 9-11

Feb Tu 8-2 Th 12-5 Mar Tu 8-2 Th 12-5

Bernhoft Douglas F Bernhoft Karen

9553 Rte 240 West Valley, NY 14171 SWIS S/B/L ADDRESS & LEGAL DESCRIPTION & CK DIGIT

29.001-1-9.1 042200

Address: 9553 Nys Rte 240

Town of: Ashford

School: West Valley Central

NYS Tax & Finance School District Code:

118,000

190.323

62.00

240 - Rural res Roll Sect. 1

45.00

Account No. 0179

Parcel Acreage:

Bank Code

Estimated State Aid:

CNTY 19,991,024

TOWN 144,476

PROPERTY TAXPAYER'S BILL OF RIGHTS

The Total Assessed Value of this property is:

The Uniform Percentage of Value used to establish assessments in your municipality was: The assessor estimates the Full Market Value of this property as of July 1, 2012 was:

If you feel your assessment is too high, you have the right to seek a reduction in the future. For further information, please talk to your assessor or go to www.cattco.org/real_property. Please note that the period for filing complaints

on the above assessment has passed.

Value Tax Purpose Full Value Estimate Value Exemption Exemption Tax Purpose Full Value Estimate

PROPERTY TAXES <u>Taxing Purpose</u>	Total Tax Levy	% Change From <u>Prior Year</u>	Taxable Assessed Value or Units	Rates per \$1000 or per Unit	Tax Amount
County Tax - 2014	1,022,579	5.0	118,000.00	13.406789	1,582.00
Medicaid	600,078	-2.0	118,000.00	7.867488	928.36
Town Tax - 2014	414,872	36.5	118,000.00	5.419489	639.50
West Valley Fire TOTAL	167,093	0.0	118,000.00	2.094571	247.16
West Valley Light TOTAL	9,239	0.0	11,800.00	.743235	8.77
If 65 or over, and this is your primary	residence, vou may be				

eligible for a Sr. Citizen exemption. You must apply by 3/1. For more information, call your assessor at 716/942-6016 Town Clerk/Tax Collector Office has been moved to the Front of the building. Please use front door.

Property description(s): 22 05 06

PENALTY SCHEDULE	Penalty/Interest	Amount	Total Due
Due By: 01/31/2014	0.00	3,405.79	3,405.79
02/28/2014	34.06	3,405.79	3,439.85
03/31/2014	68.12	3,405,79	3,473,91

TOTAL TAXES DUE

\$3,405.79

Apply For Third Party Notification By: 11/30/2014

CHECK BOX [] AND RETURN ENTIRE BILL FOR RECEIPT

2014 TOWN & COUNTY TAXES

03/31/2014

RECEIVER'S STUB Pay By: 01/31/2014 0.00 3,405.79 02/28/2014 34.06 3,405.79

68.12

3,405.79 3,439.85 3,473.91

Bill No. 000076 042200 29.001-1-9.1

Bank Code

TOTAL TAXES DUE

\$3,405.79

Bernhoft Douglas F Bernhoft Karen 9553 Rte 240 West Valley, NY 14171

Town of:

School:

Property Address:

Ashford

West Valley Central

9553 Nys Rte 240



3,405.79

* For Fiscal Year 01/01/2014 to 12/31/2014

* Warrant Date 12/11/2013

Bill No. Sequence No.

000077

Page No. 1 of 1

66

MAKE CHECKS PAYABLE TO:

Patricia R Dashnaw, Tax Coll

PO Box 306 West Valley, NY 14171

716-942-6016 ext 8

TO PAY IN PERSON

Ashford Community Center 9377 Route 240 West Valley Jan Tu/Th 8-5 W 5-7 Sat 9-11 Feb Tu 8-2 Th 12-5

Mar Tu 8-2 Th 12-5

Bernhoft Douglas F Bernhoft Karen 9553 Nys Rte 240 West Valley, NY 14171

SWIS S/B/L ADDRESS & LEGAL DESCRIPTION & CK DIGIT

29.001-2-14.1 042200

Address: 5651 Ashford Hollow Rd

Town of: Ashford

West Valley Central School:

NYS Tax & Finance School District Code:

52,300

62.00

84.355

210 - 1 Family Res Roll Sect. 1

Parcel Acreage: Account No.

8.43

Bank Code

Estimated State Aid:

CNTY 19,991,024

TOWN 144,476

PROPERTY TAXPAYER'S BILL OF RIGHTS

The Total Assessed Value of this property is:

The Uniform Percentage of Value used to establish assessments in your municipality was:

The assessor estimates the Full Market Value of this property as of July 1, 2012 was:

If you feel your assessment is too high, you have the right to seek a reduction in the future. For further information, please talk to your assessor or go to www.cattco.org/real_property. Please note that the period for filing complaints on the above assessment has passed.

Value Tax Purpose Full Value Estimate Value Exemption Exemption Tax Purpose Full Value Estimate

PROPERTY TAXES		% Change From	Taxable Assessed Value or Units	Rates per \$1000		
Taxing Purpose	Total Tax Levy	Prior Year		or per Unit	Tax Amount	
County Tax - 2014	1,022,579	5.0	52,300.00	13.406789	701.18	
Medicaid	600,078	-2.0	52,300.00	7.867488	411.47	
Town Tax - 2014	414,872	36.5	52,300.00	5.419489	283.44	
West Valley Fire TOTAL	167,093	0.0	52,300.00	2.094571	109.55	
If 65 or over, and this is your primary residence, you may be						
11 11 1 0 0 0111	37 . 1 1 0/1					

eligible for a Sr. Citizen exemption. You must apply by 3/1. For more information, call your assessor at 716/942-6016 Town Clerk/Tax Collector Office has been moved to the Front of the building. Please use front door.

Property description(s): 21 05 06 FF 433.80

Ashford

West Valley Central

5651 Ashford Hollow Rd

PENALTY SCHEDULE	Penalty/Interest	<u>Amount</u>	Total Due
Due By: 01/31/2014	0.00	1,505.64	1,505.64
02/28/2014	15.06	1,505.64	1,520.70
03/31/2014	30.11	1,505.64	1,535.75

TOTAL TAXES DUE

\$1,505.64

000077

\$1,505.64

042200 29.001-2-14.1

TOTAL TAXES DUE

Bill No.

Bank Code

Apply For Third Party Notification By: 11/30/2014

CHECK BOX [] AND RETURN ENTIRE BILL FOR RECEIPT

2014 TOWN & COUNTY TAXES RECEIVER'S STUB

Pay By: 01/31/2014 0.00 1,505.64 1,505.64 02/28/2014 15.06 1,505.64 1,520.70 03/31/2014 30.11 1,505.64 1,535.75

Bernhoft Douglas F Bernhoft Karen 9553 Nys Rte 240 West Valley, NY 14171

Town of:

School:

Property Address:



* For Fiscal Year 01/01/2014 to 12/31/2014

* Warrant Date 12/11/2013

TO PAY IN PERSON

Ashford Community Center

9377 Route 240 West Valley

Feb Tu 8-2 Th 12-5

Mar Tu 8-2 Th 12-5

Jan Tu/Th 8-5 W 5-7 Sat 9-11

Bill No. Sequence No.

000078 67

Page No.

1 of 1

MAKE CHECKS PAYABLE TO:

Patricia R Dashnaw, Tax Coll PO Box 306

West Valley, NY 14171

716-942-6016 ext 8

Bernhoft Sandra

9431 NYS Rte 240 PO Box 305

West Valley, NY 14171

SWIS S/B/L ADDRESS & LEGAL DESCRIPTION & CK DIGIT

29.007-3-7 042200 Address: 9431 Nys Rte 240

Town of: Ashford

School: West Valley Central

NYS Tax & Finance School District Code:

69,800

62.00

112.581

210 - 1 Family Res Roll Sect. 1

Parcel Dimensions: 102.00 X 120.00 Account No.

Bank Code

Estimated State Aid:

CNTY 19,991,024

TOWN 144,476

PROPERTY TAXPAYER'S BILL OF RIGHTS

The Total Assessed Value of this property is:

The Uniform Percentage of Value used to establish assessments in your municipality was:

The assessor estimates the Full Market Value of this property as of July 1, 2012 was:

If you feel your assessment is too high, you have the right to seek a reduction in the future. For further information, please talk to your assessor or go to www.cattco.org/real_property. Please note that the period for filing complaints on the above assessment has passed.

Value Tax Purpose Full Value Estimate Value Exemption Exemption Tax Purpose Full Value Estimate

PROPERTY TAXE	<u>S</u>		% Change From	Taxable Assessed Value or Units	Rates per \$1000	
Taxing Purpose		Total Tax Levy	Prior Year	Tunuse Tablessed Value of Chills	or per Unit	Tax Amount
County Tax - 2014		1,022,579	5.0	69,800.00	13.406789	935.79
Medicaid		600,078	-2.0	69,800.00	7.867488	549.15
Town Tax - 2014		414,872	36.5	69,800.00	5.419489	378.28
West Valley Fire	TOTAL	167,093	0.0	69,800.00	2.094571	146.20
West Valley Light	TOTAL	9,239	0.0	69,800.00	.743235	51.88
If 65 or over, and this is your primary residence, you may be						

eligible for a Sr. Citizen exemption. You must apply by 3/1. For more information, call your assessor at 716/942-6016 Town Clerk/Tax Collector Office has been moved to the Front of the building. Please use front door.

Property description(s): 22 05 06

PENALTY SCHEDULE	Penalty/Interest	Amount	Total Due	7
Due By: 01/31/2014	0.00	2,061.30	2,061.30	I
02/28/2014	20.61	2,061.30	2,081.91	
03/31/2014	41.23	2,061.30	2,102.53	

TOTAL TAXES DUE

\$2,061.30

Apply For Third Party Notification By: 11/30/2014

CHECK BOX [] AND RETURN ENTIRE BILL FOR RECEIPT

2014 TOWN & COUNTY TAXES RECEIVER'S STUB

Pay By: 01/31/2014 0.00

02/28/2014 03/31/2014 2.061.30 2,061.30 2,061.30

20.61

41.23

2.061.30 2,081.91 2,102.53

Bill No. 000078 042200 29.007-3-7

Bank Code

TOTAL TAXES DUE

\$2,061.30

Bernhoft Sandra 9431 NYS Rte 240 PO Box 305 West Valley, NY 14171

Town of:

School:

Property Address:

Ashford

West Valley Central

9431 Nys Rte 240



* For Fiscal Year 01/01/2014 to 12/31/2014

* Warrant Date 12/11/2013

Bill No. Sequence No.

000079

\$2,003.70

Page No.

68 1 of 1

MAKE CHECKS PAYABLE TO:

Patricia R Dashnaw, Tax Coll

PO Box 306

West Valley, NY 14171

716-942-6016 ext 8

TO PAY IN PERSON

Ashford Community Center 9377 Route 240 West Valley Jan Tu/Th 8-5 W 5-7 Sat 9-11

Feb Tu 8-2 Th 12-5 Mar Tu 8-2 Th 12-5

Bernhoft Virginia Irene

PO Box 215

West Valley, NY 14171

SWIS S/B/L ADDRESS & LEGAL DESCRIPTION & CK DIGIT

29.001-2-1.1 042200

Address: 6188 Ashford Hollow Rd

Town of: Ashford

School: West Valley Central

NYS Tax & Finance School District Code:

240 - Rural res Roll Sect. 1

Parcel Acreage: 46.40

Account No. 0184

Bank Code

CNTY 19,991,024 **Estimated State Aid:** 76,500

62.00

123,387

TOWN 144,476

PROPERTY TAXPAYER'S BILL OF RIGHTS

The Total Assessed Value of this property is:

The Uniform Percentage of Value used to establish assessments in your municipality was: The assessor estimates the Full Market Value of this property as of July 1, 2012 was:

If you feel your assessment is too high, you have the right to seek a reduction in the future. For further information,

please talk to your assessor or go to www.cattco.org/real_property. Please note that the period for filing complaints on the above assessment has passed.

Value Exemption Value Tax Purpose Full Value Estimate Exemption Tax Purpose Full Value Estimate Wvet C/t 7,440 COUNTY/TOWN 12,000

PROPERTY TAXES Taxing Purpose		Total Tax Levy	% Change From <u>Prior Year</u>	Taxable Assessed Value or Units	Rates per \$1000 or per Unit	Tax Amount
County Tax - 2014		1,022,579	5.0	69,060.00	13.406789	925.87
Medicaid		600,078	-2.0	69,060.00	7.867488	543.33
Town Tax - 2014		414,872	36.5	69,060.00	5.419489	374.27
West Valley Fire	TOTAL	167,093	0.0	76,500.00	2.094571	160.23
If 65 or over, and this is	s your primar	y residence, you may be				

eligible for a Sr. Citizen exemption. You must apply by 3/1. For more information, call your assessor at 716/942-6016 Town Clerk/Tax Collector Office has been moved to the Front of the building. Please use front door.

Property description(s): 37 05 06

PENALTY SCHEDULE	Penalty/Interest	Amount	Total Due	TOTAL TAYES DUE	\$2,002.70
Due By: 01/31/2014	0.00	2,003.70	2,003.70	TOTAL TAXES DUE	\$2,003.70
02/28/2014	20.04	2,003.70	2,023.74		
03/31/2014	40.07	2 003 70	2 043 77		

Apply For Third Party Notification By: 11/30/2014

CHECK BOX [] AND RETURN ENTIRE BILL FOR RECEIPT

Bill No. 000079 2014 TOWN & COUNTY TAXES 042200 29.001-2-1.1 RECEIVER'S STUB Ashford Town of: **Bank Code** Pay By: 01/31/2014 0.00 2,003.70 2,003.70 School: West Valley Central 02/28/2014 20.04 2,003.70 2,023.74 Property Address: 6188 Ashford Hollow Rd TOTAL TAXES DUE 03/31/2014 40.07 2,003.70 2,043.77

Bernhoft Virginia Irene PO Box 215 West Valley, NY 14171



* For Fiscal Year 01/01/2014 to 12/31/2014

* Warrant Date 12/11/2013

Bill No. Sequence No.

5.15

000080 69 1 of 1

Page No.

MAKE CHECKS PAYABLE TO:

Patricia R Dashnaw, Tax Coll PO Box 306

West Valley, NY 14171

716-942-6016 ext 8

TO PAY IN PERSON

Ashford Community Center 9377 Route 240 West Valley Jan Tu/Th 8-5 W 5-7 Sat 9-11

Feb Tu 8-2 Th 12-5 Mar Tu 8-2 Th 12-5

Bernstein Richard Bernstein Deborah 9700 Nys Rte 240 West Valley, NY 14171 SWIS S/B/L ADDRESS & LEGAL DESCRIPTION & CK DIGIT

20.004-1-59.6 042200

Address: 9700 Nys Rte 240

Town of: Ashford

School: West Valley Central

NYS Tax & Finance School District Code:

93,000

62.00

210 - 1 Family Res Roll Sect. 1

Parcel Acreage: Account No.

Bank Code

Estimated State Aid:

CNTY 19,991,024

TOWN 144,476

PROPERTY TAXPAYER'S BILL OF RIGHTS

The Total Assessed Value of this property is:

The Uniform Percentage of Value used to establish assessments in your municipality was: The assessor estimates the Full Market Value of this property as of July 1, 2012 was:

150,000 If you feel your assessment is too high, you have the right to seek a reduction in the future. For further information, please talk to your assessor or go to www.cattco.org/real_property. Please note that the period for filing complaints

on the above assessment has passed.

Value Tax Purpose Full Value Estimate Value Exemption Exemption Tax Purpose Full Value Estimate

PROPERTY TAXES Taxing Purpose	<u>1</u>	Total Tax Levy	% Change From <u>Prior Year</u>	Taxable Assessed Value or Units	Rates per \$1000 or per Unit	Tax Amount
County Tax - 2014		1,022,579	5.0	93,000.00	13.406789	1,246.83
Medicaid		600,078	-2.0	93,000.00	7.867488	731.68
Town Tax - 2014		414,872	36.5	93,000.00	5.419489	504.01
West Valley Fire TO	OTAL	167,093	0.0	93,000.00	2.094571	194.80
West Valley Light TO	OTAL	9,239	0.0	93,000.00	.743235	69.12
If 65 or over, and this is yo	our primary res	sidence, you may be				

eligible for a Sr. Citizen exemption. You must apply by 3/1. For more information, call your assessor at 716/942-6016 Town Clerk/Tax Collector Office has been moved to the Front of the building. Please use front door.

Property description(s): 15/5/6

BAR 2010

NALTY SCHEDULE	LE <u>Penalty/Intere</u>	<u>st Amount</u>	Total Due
e By: 01/31/2014	0.00	2,746.44	2,746.44
02/28/2014	27.46	2,746.44	2,773.90
03/31/2014	54.93	2,746.44	2,801.37
02/28/2014	27.46	2,746.44	2,773

TOTAL TAXES DUE

\$2,746.44

Apply For Third Party Notification By: 11/30/2014

CHECK BOX [] AND RETURN ENTIRE BILL FOR RECEIPT

2014 TOWN & COUNTY TAXES RECEIVER'S STUB

Pay By: 01/31/2014 0.00 2,746,44

2,746,44 02/28/2014 27.46 2,746.44 2,773.90 03/31/2014 54.93 2,746.44 2,801.37

TOTAL TAXES DUE

042200 20.004-1-59.6

Bill No.

Bank Code

\$2,746.44

000080

Bernstein Richard Bernstein Deborah 9700 Nys Rte 240 West Valley, NY 14171

Town of:

School:

Property Address:

Ashford

West Valley Central

9700 Nys Rte 240



* For Fiscal Year 01/01/2014 to 12/31/2014

* Warrant Date 12/11/2013

Bill No. Sequence No.

000082

Page No.

70 1 of 1

MAKE CHECKS PAYABLE TO:

Patricia R Dashnaw, Tax Coll PO Box 306

West Valley, NY 14171

716-942-6016 ext 8

TO PAY IN PERSON

Ashford Community Center 9377 Route 240 West Valley Jan Tu/Th 8-5 W 5-7 Sat 9-11

Feb Tu 8-2 Th 12-5 Mar Tu 8-2 Th 12-5

Bewley Adele Geraldyne Hobika 3368 Lutts Rd Youngstown, NY 14174 SWIS S/B/L ADDRESS & LEGAL DESCRIPTION & CK DIGIT

28.002-2-28 042200

Address: Ashford Hollow Rd

Town of: Ashford

West Valley Central School:

NYS Tax & Finance School District Code:

314 - Rural vac<10 Roll Sect. 1 3.15

4,200

62.00

6,774

Parcel Acreage: Account No.

Bank Code

CNTY 19,991,024 **Estimated State Aid:**

TOWN 144,476

PROPERTY TAXPAYER'S BILL OF RIGHTS

The Total Assessed Value of this property is:

The Uniform Percentage of Value used to establish assessments in your municipality was:

The assessor estimates the Full Market Value of this property as of July 1, 2012 was:

If you feel your assessment is too high, you have the right to seek a reduction in the future. For further information, please talk to your assessor or go to www.cattco.org/real_property. Please note that the period for filing complaints on the above assessment has passed.

Value Tax Purpose Full Value Estimate Value Exemption Exemption Tax Purpose Full Value Estimate

PROPERTY TAXES		% Change From	Taxable Assessed Value or Units	Rates per \$1000	
Taxing Purpose	Total Tax Levy	Prior Year	Tunusic rissessed value of Chies	or per Unit	Tax Amount
County Tax - 2014	1,022,579	5.0	4,200.00	13.406789	56.31
Medicaid	600,078	-2.0	4,200.00	7.867488	33.04
Town Tax - 2014	414,872	36.5	4,200.00	5.419489	22.76
School Relevy					177.92
West Valley Fire TOTAL	L 167,093	0.0	4,200.00	2.094571	8.80
If 65 or over, and this is your p	orimary residence, you may be				
eligible for a Sr. Citizen exemption. You must apply by 3/1.					
For more information, call your assessor at 716/942-6016					
Town Clerk/Tax Collector Off	ice has been moved to the				

Taxes from one or more prior levies remain due and owing as of 12/10/12. For payment information contact the County Treasurers Office at 716/701-3296 or 716/938-2290.

Property description(s): 53 05 06

Front of the building. Please use front door.

PENALTY SCHEDULE	Penalty/Interest	Amount	Total Due	r
Due By: 01/31/2014	0.00	298.83	298.83	-
02/28/2014	2.99	298.83	301.82	
03/31/2014	5.98	298.83	304.81	

TOTAL TAXES DUE

\$298.83

Apply For Third Party Notification By: 11/30/2014

Ashford Hollow Rd

CHECK BOX [] AND RETURN ENTIRE BILL FOR RECEIPT

2014 TOWN & COUNTY TAXES RECEIVER'S STUB Ashford Town of: 0.00 School: West Valley Central

Pay By: 01/31/2014 02/28/2014 03/31/2014

298.83 2.99 298.83 5.98 298.83

042200 298.83 301.82

304.81

Bill No.

000082 28.002-2-28

Bank Code

TOTAL TAXES DUE \$298.83

** Prior Taxes Due **

Bewley Adele Geraldyne Hobika 3368 Lutts Rd Youngstown, NY 14174

Property Address:



* For Fiscal Year 01/01/2014 to 12/31/2014

* Warrant Date 12/11/2013

Bill No. Sequence No.

000083 71

Page No.

1 of 1

MAKE CHECKS PAYABLE TO:

Patricia R Dashnaw, Tax Coll PO Box 306

West Valley, NY 14171 716-942-6016 ext 8

TO PAY IN PERSON

Ashford Community Center 9377 Route 240 West Valley Jan Tu/Th 8-5 W 5-7 Sat 9-11

Feb Tu 8-2 Th 12-5 Mar Tu 8-2 Th 12-5

Bialecki Michael 5411 Riley Rd

West Valley, NY 14171

SWIS S/B/L ADDRESS & LEGAL DESCRIPTION & CK DIGIT

20.001-1-11.3 042200 5411 Riley Rd Address: Town of: Ashford

School: West Valley Central

NYS Tax & Finance School District Code:

38,900

62.00

62,742

210 - 1 Family Res Roll Sect. 1

5.01

Parcel Acreage: Account No.

Bank Code

Estimated State Aid:

CNTY 19,991,024

TOWN 144,476

PROPERTY TAXPAYER'S BILL OF RIGHTS

The Total Assessed Value of this property is:

The Uniform Percentage of Value used to establish assessments in your municipality was:

The assessor estimates the Full Market Value of this property as of July 1, 2012 was:

If you feel your assessment is too high, you have the right to seek a reduction in the future. For further information, please talk to your assessor or go to www.cattco.org/real_property. Please note that the period for filing complaints on the above assessment has passed.

Value Tax Purpose Full Value Estimate Value Exemption Exemption Tax Purpose Full Value Estimate

PROPERTY TAXES Taxing Purpose	Total Tax Levy	% Change From <u>Prior Year</u>	Taxable Assessed Value or Units	Rates per \$1000 or per Unit	Tax Amount
County Tax - 2014	1,022,579	5.0	38,900.00	13.406789	521.52
Medicaid	600,078	-2.0	38,900.00	7.867488	306.05
Town Tax - 2014	414,872	36.5	38,900.00	5.419489	210.82
West Valley Fire TOTAL	167,093	0.0	38,900.00	2.094571	81.48
If 65 or over, and this is your primar	ry residence, you may be				

eligible for a Sr. Citizen exemption. You must apply by 3/1. For more information, call your assessor at 716/942-6016 Town Clerk/Tax Collector Office has been moved to the Front of the building. Please use front door.

Property description(s): 43,50-6-6 **BAR 2009**

Ashford

West Valley Central

5411 Riley Rd

PENALTY SCHEDULE	Penalty/Interest	<u>Amount</u>	Total Due	TOTAL TAYES DIE
Due By: 01/31/2014	0.00	1,119.87	1,119.87	TOTAL TAXES DUE
02/28/2014	11.20	1,119.87	1,131.07	
03/31/2014	22.40	1.119.87	1.142.27	

\$1,119.87

000083

Apply For Third Party Notification By: 11/30/2014

CHECK BOX [] AND RETURN ENTIRE BILL FOR RECEIPT

2014 TOWN & COUNTY TAXES RECEIVER'S STUB

Pay By: 01/31/2014 0.00 1.119.87 1.119.87 02/28/2014 11.20 1,119.87 1,131.07 03/31/2014 22.40 1,119.87

TOTAL TAXES DUE 1,142.27 \$1,119.87

042200 20.001-1-11.3

Bill No.

Bank Code

Bialecki Michael 5411 Rilev Rd West Valley, NY 14171

Town of:

School:

Property Address:



* For Fiscal Year 01/01/2014 to 12/31/2014

* Warrant Date 12/11/2013

Bill No. Sequence No.

000084

Page No.

72 1 of 1

MAKE CHECKS PAYABLE TO:

Patricia R Dashnaw, Tax Coll PO Box 306

West Valley, NY 14171

716-942-6016 ext 8

TO PAY IN PERSON

Ashford Community Center 9377 Route 240 West Valley Jan Tu/Th 8-5 W 5-7 Sat 9-11

Feb Tu 8-2 Th 12-5

Mar Tu 8-2 Th 12-5

Biehl Tammy A

2272 George Urban Blvd Apt 12

Depew, NY 14043-1922

SWIS S/B/L ADDRESS & LEGAL DESCRIPTION & CK DIGIT

11.002-2-3.1 042200

Address: Bolton Rd Town of: Ashford

Griffith Institute School:

NYS Tax & Finance School District Code:

10,100

62.00

16,290

314 - Rural vac<10 Roll Sect. 1

Parcel Acreage:

Estimated State Aid:

Account No.

Bank Code

CNTY 19,991,024

6.90

TOWN 144,476

PROPERTY TAXPAYER'S BILL OF RIGHTS

The Total Assessed Value of this property is:

The Uniform Percentage of Value used to establish assessments in your municipality was:

The assessor estimates the Full Market Value of this property as of July 1, 2012 was:

If you feel your assessment is too high, you have the right to seek a reduction in the future. For further information, please talk to your assessor or go to www.cattco.org/real_property. Please note that the period for filing complaints

on the above assessment has passed.

Value Tax Purpose Full Value Estimate Value Exemption Exemption Tax Purpose Full Value Estimate

PROPERTY TAXES Taxing Purpose	Total Tax Levy	% Change From <u>Prior Year</u>	Taxable Assessed Value or Units	Rates per \$1000 or per Unit	Tax Amount
County Tax - 2014	1,022,579	5.0	10,100.00	13.406789	135.41
Medicaid	600,078	-2.0	10,100.00	7.867488	79.46
Town Tax - 2014	414,872	36.5	10,100.00	5.419489	54.74
School Relevy					358.35
West Valley Fire TOTAL	167,093	0.0	10,100.00	2.094571	21.16
If 65 or over and this is your n	rimary racidanca vou may ba				

If 65 or over, and this is your primary residence, you may be eligible for a Sr. Citizen exemption. You must apply by 3/1. For more information, call your assessor at 716/942-6016

Town Clerk/Tax Collector Office has been moved to the

Front of the building. Please use front door.

Taxes from one or more prior levies remain due and owing as of 12/10/12. For payment information contact the County Treasurers

Office at 716/701-3296 or 716/938-2290.

Property description(s): 40 06 06

PENALTY SCHEDUI	LE Penalty/Interest	Amount	Total Due
Due By: 01/31/2014	0.00	649.12	649.12
02/28/2014	6.49	649.12	655.61
03/31/2014	12.98	649.12	662.10

TOTAL TAXES DUE

\$649.12

000084

Apply For Third Party Notification By: 11/30/2014

CHECK BOX [] AND RETURN ENTIRE BILL FOR RECEIPT

2014 TOWN & COUNTY TAXES RECEIVER'S STUB Ashford Town of:

649.12 Bank Code Pay By: 01/31/2014 0.00 649.12 02/28/2014 6.49 649.12 655.61 649.12 03/31/2014 12.98 662.10

TOTAL TAXES DUE \$649.12

042200 11.002-2-3.1

** Prior Taxes Due **

Bill No.

Biehl Tammy A 2272 George Urban Blvd Apt 12 Depew, NY 14043-1922

School:

Property Address:

Griffith Institute

Bolton Rd



* For Fiscal Year 01/01/2014 to 12/31/2014

* Warrant Date 12/11/2013

Bill No. Sequence No.

50.00

Page No.

MAKE CHECKS PAYABLE TO:

Patricia R Dashnaw, Tax Coll

PO Box 306 West Valley, NY 14171

716-942-6016 ext 8

TO PAY IN PERSON

Ashford Community Center 9377 Route 240 West Valley Jan Tu/Th 8-5 W 5-7 Sat 9-11

Feb Tu 8-2 Th 12-5 Mar Tu 8-2 Th 12-5

Big Spread LLC 459 East Main St Springville, NY 14141 SWIS S/B/L ADDRESS & LEGAL DESCRIPTION & CK DIGIT

11.001-1-30.4 042200 Address: NYS Rte 240 Town of: Ashford

Griffith Institute School:

NYS Tax & Finance School District Code:

34,400

62.00

55,484

312 - Vac w/imprv Roll Sect. 1

Parcel Acreage: Account No.

Bank Code

Estimated State Aid:

CNTY 19,991,024

TOWN 144,476

PROPERTY TAXPAYER'S BILL OF RIGHTS

The Total Assessed Value of this property is:

The Uniform Percentage of Value used to establish assessments in your municipality was: The assessor estimates the Full Market Value of this property as of July 1, 2012 was:

If you feel your assessment is too high, you have the right to seek a reduction in the future. For further information, please talk to your assessor or go to www.cattco.org/real_property. Please note that the period for filing complaints on the above assessment has passed.

Value Tax Purpose Full Value Estimate Value Exemption Exemption Tax Purpose Full Value Estimate

PROPERTY TAXES Taxing Purpose	Total Tax Levy	% Change From <u>Prior Year</u>	Taxable Assessed Value or Units	Rates per \$1000 or per Unit	Tax Amount
County Tax - 2014	1,022,579	5.0	34,400.00	13.406789	461.19
Medicaid	600,078	-2.0	34,400.00	7.867488	270.64
Town Tax - 2014	414,872	36.5	34,400.00	5.419489	186.43
West Valley Fire TOTAL	167,093	0.0	34,400.00	2.094571	72.05
If 65 or over, and this is your prima	ry residence, you may be				
eligible for a Sr. Citizen exemption	You must apply by 3/1				

eligible for a Sr. Citizen exemption. You must apply by 3/1. For more information, call your assessor at 716/942-6016 Town Clerk/Tax Collector Office has been moved to the Front of the building. Please use front door.

Property description(s): 60-6-6

PENALTY SCHEDULE	Penaity/Interest	Amount	Total Due	TO
Due By: 01/31/2014	0.00	990.31	990.31	TO
02/28/2014	9.90	990.31	1,000.21	
03/31/2014	19.81	990.31	1,010.12	

TAL TAXES DUE

\$990.31

000085

Apply For Third Party Notification By: 11/30/2014

NYS Rte 240

CHECK BOX [] AND RETURN ENTIRE BILL FOR RECEIPT

2014 TOWN & COUNTY TAXES RECEIVER'S STUB Ashford Town of: Pay By: 01/31/2014 0.00 990.31 School: Griffith Institute

990.31 02/28/2014 9.90 990.31 1,000.21 03/31/2014 19.81 990.31 1,010.12

TOTAL TAXES DUE \$990.31

042200 11.001-1-30.4

Bill No.

Bank Code

Big Spread LLC 459 East Main St Springville, NY 14141



* For Fiscal Year 01/01/2014 to 12/31/2014

* Warrant Date 12/11/2013

Bill No. Sequence No.

1.49

000086

Page No.

74 1 of 1

MAKE CHECKS PAYABLE TO:

Patricia R Dashnaw, Tax Coll PO Box 306

West Valley, NY 14171

716-942-6016 ext 8

Ashford Community Center 9377 Route 240 West Valley Jan Tu/Th 8-5 W 5-7 Sat 9-11 Feb Tu 8-2 Th 12-5

Mar Tu 8-2 Th 12-5

TO PAY IN PERSON

Bigelow Kenneth R 5506 Twichell Rd West Valley, NY 14171 SWIS S/B/L ADDRESS & LEGAL DESCRIPTION & CK DIGIT

11.003-2-9.1 042200

Address: 5506 Twichell Rd

Town of: Ashford

West Valley Central School:

NYS Tax & Finance School District Code:

210 - 1 Family Res Roll Sect. 1

Parcel Acreage:

Account No.

Bank Code

CNTY 19,991,024 **Estimated State Aid:**

49,400

62.00

79,677

TOWN 144,476

PROPERTY TAXPAYER'S BILL OF RIGHTS

The Total Assessed Value of this property is:

For more information, call your assessor at 716/942-6016 Town Clerk/Tax Collector Office has been moved to the

The Uniform Percentage of Value used to establish assessments in your municipality was:

The assessor estimates the Full Market Value of this property as of July 1, 2012 was:

If you feel your assessment is too high, you have the right to seek a reduction in the future. For further information, please talk to your assessor or go to www.cattco.org/real_property. Please note that the period for filing complaints on the above assessment has passed.

Value Tax Purpose Full Value Estimate Value Exemption Exemption Tax Purpose Full Value Estimate

PROPERTY TAXES			% Change From	Taxable Assessed Value or Units	Rates per \$1000	
Taxing Purpose		Total Tax Levy	Prior Year		or per Unit	Tax Amount
County Tax - 2014		1,022,579	5.0	49,400.00	13.406789	662.30
Medicaid		600,078	-2.0	49,400.00	7.867488	388.65
Town Tax - 2014		414,872	36.5	49,400.00	5.419489	267.72
West Valley Fire	TOTAL	167,093	0.0	49,400.00	2.094571	103.47
If 65 or over, and this is your primary residence, you may be						
eligible for a Sr. Citize	en exemption.	You must apply by 3/1.				

Property description(s): 51 06 06

Front of the building. Please use front door.

PENALTY SCHEDULE	Penalty/Interest	Amount	Total Due	,	
Due By: 01/31/2014	0.00	1,422.14	1,422.14		
02/28/2014	14.22	1,422.14	1,436.36		
03/31/2014	28.44	1,422.14	1,450.58		

TOTAL TAXES DUE

\$1,422.14

Apply For Third Party Notification By: 11/30/2014

CHECK BOX [] AND RETURN ENTIRE BILL FOR RECEIPT

Bill No. 000086 2014 TOWN & COUNTY TAXES 042200 11.003-2-9.1 RECEIVER'S STUB Ashford Town of: Pay By: 01/31/2014 **Bank Code** 0.00 1,422,14 1,422,14 School: West Valley Central 02/28/2014 14.22 1,422.14 1,436.36 Property Address: 5506 Twichell Rd TOTAL TAXES DUE 1,422.14 03/31/2014 28.44 1,450.58 \$1,422.14

Bigelow Kenneth R 5506 Twichell Rd West Valley, NY 14171



* For Fiscal Year 01/01/2014 to 12/31/2014

* Warrant Date 12/11/2013

Bill No. Sequence No.

000087 75

Page No.

1 of 1

MAKE CHECKS PAYABLE TO:

Patricia R Dashnaw, Tax Coll PO Box 306

West Valley, NY 14171

716-942-6016 ext 8

Exemption

TO PAY IN PERSON

Ashford Community Center 9377 Route 240 West Valley Jan Tu/Th 8-5 W 5-7 Sat 9-11 Feb Tu 8-2 Th 12-5 Mar Tu 8-2 Th 12-5

Bigelow Kenneth R 5506 Twichell Rd West Valley, NY 14171

Value

SWIS S/B/L ADDRESS & LEGAL DESCRIPTION & CK DIGIT

11.003-2-9.4 042200

Address: 5496 Twichell Rd

Town of: Ashford

West Valley Central School:

NYS Tax & Finance School District Code:

312 - Vac w/imprv Roll Sect. 1

0.66

Parcel Acreage: Account No.

Value

11.500

62.00

18.548

Bank Code

CNTY 19,991,024

TOWN 144,476

PROPERTY TAXPAYER'S BILL OF RIGHTS

The Total Assessed Value of this property is:

The Uniform Percentage of Value used to establish assessments in your municipality was:

For more information, call your assessor at 716/942-6016 Town Clerk/Tax Collector Office has been moved to the

Front of the building. Please use front door.

The assessor estimates the Full Market Value of this property as of July 1, 2012 was:

If you feel your assessment is too high, you have the right to seek a reduction in the future. For further information,

Full Value Estimate

please talk to your assessor or go to www.cattco.org/real_property. Please note that the period for filing complaints on the above assessment has passed.

Tax Purpose

Estimated State Aid:

Tax Purpose

Full Value Estimate

PROPERTY TAXES		% Change From	Taxable Assessed Value or Units	Rates per \$1000	
Taxing Purpose	Total Tax Levy	Prior Year	Tunus Tabbesseu Vunue of China	or per Unit	Tax Amount
County Tax - 2014	1,022,579	5.0	11,500.00	13.406789	154.18
Medicaid	600,078	-2.0	11,500.00	7.867488	90.48
Town Tax - 2014	414,872	36.5	11,500.00	5.419489	62.32
School Relevy					487.17
West Valley Fire TOTAL	167,093	0.0	11,500.00	2.094571	24.09
If 65 or over, and this is your primary residence, you may be					
eligible for a Sr. Citizen exemption.	You must apply by 3/1.				

Property description(s): 51-06-06

Penaity/Interest	Amount	<u> 1 otai Due</u>
0.00	818.24	818.24
8.18	818.24	826.42
16.36	818.24	834.60
	0.00 8.18	0.00 818.24 8.18 818.24

TOTAL TAXES DUE

Exemption

\$818.24

000087

\$818.24

Apply For Third Party Notification By: 11/30/2014

CHECK BOX [] AND RETURN ENTIRE BILL FOR RECEIPT

Bill No. 2014 TOWN & COUNTY TAXES 042200 11.003-2-9.4 RECEIVER'S STUB Ashford Town of: Pay By: 01/31/2014 **Bank Code** 0.00 818.24 818.24 School: West Valley Central 02/28/2014 8.18 818.24 826.42 Property Address: 5496 Twichell Rd TOTAL TAXES DUE 03/31/2014 818.24 834.60 16.36

Bigelow Kenneth R 5506 Twichell Rd West Valley, NY 14171



* For Fiscal Year 01/01/2014 to 12/31/2014

* Warrant Date 12/11/2013

Bill No. Sequence No.

1.10

000088

Roll Sect. 1

Page No.

76

1 of 1

MAKE CHECKS PAYABLE TO:

Patricia R Dashnaw, Tax Coll PO Box 306

West Valley, NY 14171

716-942-6016 ext 8

TO PAY IN PERSON

Ashford Community Center 9377 Route 240 West Valley Jan Tu/Th 8-5 W 5-7 Sat 9-11 Feb Tu 8-2 Th 12-5

Mar Tu 8-2 Th 12-5

Bingenheimer Harry Bingenheimer Alice 9238 Nys Route 240 West Valley, NY 14171

SWIS S/B/L ADDRESS & LEGAL DESCRIPTION & CK DIGIT

29.011-2-27 042200

Address: 9238 Nys Rte 240

Town of: Ashford

School: West Valley Central

NYS Tax & Finance School District Code:

59,700

62.00

96,290

210 - 1 Family Res

Parcel Acreage:

Account No.

Estimated State Aid:

Bank Code

CNTY 19,991,024

TOWN 144,476

PROPERTY TAXPAYER'S BILL OF RIGHTS

The Total Assessed Value of this property is:

The Uniform Percentage of Value used to establish assessments in your municipality was:

The assessor estimates the Full Market Value of this property as of July 1, 2012 was:

If you feel your assessment is too high, you have the right to seek a reduction in the future. For further information, please talk to your assessor or go to www.cattco.org/real_property. Please note that the period for filing complaints

on the above assessment has passed.

Value Tax Purpose Full Value Estimate Value Exemption Exemption Tax Purpose Full Value Estimate

PROPERTY TAXES		% Change From	Taxable Assessed Value or Units	Rates per \$1000	
Taxing Purpose	Total Tax Levy	Prior Year		or per Unit	Tax Amount
County Tax - 2014	1,022,579	5.0	59,700.00	13.406789	800.39
Medicaid	600,078	-2.0	59,700.00	7.867488	469.69
Town Tax - 2014	414,872	36.5	59,700.00	5.419489	323.54
West Valley Fire TOTAL	167,093	0.0	59,700.00	2.094571	125.05
West Valley Light TOTAL	9,239	0.0	59,700.00	.743235	44.37
If 65 or over, and this is your p	rimary residence, you may be				

eligible for a Sr. Citizen exemption. You must apply by 3/1. For more information, call your assessor at 716/942-6016 Town Clerk/Tax Collector Office has been moved to the Front of the building. Please use front door.

Property description(s): 14 05 06

PENALTY SCHEDULE	Penalty/Interest	<u>Amount</u>	Total Due
Due By: 01/31/2014	0.00	1,763.04	1,763.04
02/28/2014	17.63	1,763.04	1,780.67
03/31/2014	35.26	1,763.04	1,798.30

TOTAL TAXES DUE

\$1,763.04

Apply For Third Party Notification By: 11/30/2014

West Valley Central

9238 Nys Rte 240

CHECK BOX [] AND RETURN ENTIRE BILL FOR RECEIPT

2014 TOWN & COUNTY TAXES RECEIVER'S STUB Ashford

> Pay By: 01/31/2014 0.00 1,763.04 1.763.04 02/28/2014 17.63 1,763.04 03/31/2014 35.26 1,763.04

Bank Code 1,780.67 1,798.30

Bill No.

042200

TOTAL TAXES DUE

\$1,763.04

000088

29.011-2-27

Bingenheimer Harry Bingenheimer Alice 9238 Nys Route 240 West Valley, NY 14171

Town of:

School:



* For Fiscal Year 01/01/2014 to 12/31/2014

* Warrant Date 12/11/2013

Bill No. Sequence No.

000092

Page No.

77 1 of 1

MAKE CHECKS PAYABLE TO:

Patricia R Dashnaw, Tax Coll PO Box 306

West Valley, NY 14171

716-942-6016 ext 8

TO PAY IN PERSON

Ashford Community Center 9377 Route 240 West Valley Jan Tu/Th 8-5 W 5-7 Sat 9-11

Feb Tu 8-2 Th 12-5 Mar Tu 8-2 Th 12-5

Bishop Glen H PO Box 314 West Valley, NY 14171

SWIS S/B/L ADDRESS & LEGAL DESCRIPTION & CK DIGIT

29.001-2-13 042200

Address: 5593 Ashford Hollow Rd

Town of: Ashford

West Valley Central School:

NYS Tax & Finance School District Code:

210 - 1 Family Res Roll Sect. 1 **Parcel Dimensions:** 135.00 X 220.00

Account No.

Bank Code

Estimated State Aid:

CNTY 19,991,024

TOWN 144,476

PROPERTY TAXPAYER'S BILL OF RIGHTS

The Total Assessed Value of this property is:

The Uniform Percentage of Value used to establish assessments in your municipality was:

The assessor estimates the Full Market Value of this property as of July 1, 2012 was:

If you feel your assessment is too high, you have the right to seek a reduction in the future. For further information,

on the above assessment has passed.

Town Clerk/Tax Collector Office has been moved to the

Front of the building. Please use front door.

97,903

60,700 62.00

please talk to your assessor or go to www.cattco.org/real_property. Please note that the period for filing complaints

	<u>*</u>					
Exemption	<u>Value</u> <u>Tax Purpose</u>	Full Value Estimate	Exemption	Value	Tax Purpose	Full Value Estimate
Wvet C/t	7,440 COUNTY/TOV	VN 12,000				

PROPERTY TAXES		% Change From	Taxable Assessed Value or Units	Rates per \$1000	
Taxing Purpose	Total Tax Levy	Prior Year		or per Unit	Tax Amount
County Tax - 2014	1,022,579	5.0	53,260.00	13.406789	714.05
Medicaid	600,078	-2.0	53,260.00	7.867488	419.02
Town Tax - 2014	414,872	36.5	53,260.00	5.419489	288.64
West Valley Fire TOT	AL 167,093	0.0	60,700.00	2.094571	127.14
If 65 or over, and this is your primary residence, you may be					
eligible for a Sr. Citizen exemption. You must apply by 3/1.					
For more information, call your assessor at 716/942-6016					

Property description(s): 21 05 06

Penalty/Interest	<u>Amount</u>	Total Due
0.00	1,548.85	1,548.85
15.49	1,548.85	1,564.34
30.98	1,548.85	1,579.83
	0.00 15.49	0.00 1,548.85 15.49 1,548.85

TOTAL TAXES DUE

30.98

\$1,548.85

000092

\$1,548.85

29.001-2-13

Apply For Third Party Notification By: 11/30/2014

1,579.83

CHECK BOX [] AND RETURN ENTIRE BILL FOR RECEIPT

Bill No. 2014 TOWN & COUNTY TAXES 042200 RECEIVER'S STUB Ashford Town of: Pay By: 01/31/2014 **Bank Code** 0.00 1.548.85 1,548.85 School: West Valley Central 02/28/2014 15.49 1,548.85 1,564.34 Property Address: 5593 Ashford Hollow Rd TOTAL TAXES DUE

03/31/2014

Bishop Glen H PO Box 314 West Valley, NY 14171



1,548.85

* For Fiscal Year 01/01/2014 to 12/31/2014

* Warrant Date 12/11/2013

Bill No. Sequence No.

000093 78

Page No. 1 of 1

MAKE CHECKS PAYABLE TO:

Patricia R Dashnaw, Tax Coll PO Box 306

West Valley, NY 14171

716-942-6016 ext 8

TO PAY IN PERSON

Ashford Community Center 9377 Route 240 West Valley Jan Tu/Th 8-5 W 5-7 Sat 9-11

Feb Tu 8-2 Th 12-5 Mar Tu 8-2 Th 12-5

Bishop Richard A Bishop Gail A 5379 Felton Hill Rd West Valley, NY 14171 SWIS S/B/L ADDRESS & LEGAL DESCRIPTION & CK DIGIT

29.007-1-30 042200

Address: 5379 Felton Hill Rd

Town of: Ashford

West Valley Central School:

NYS Tax & Finance School District Code:

63,700

62.00

102,742

210 - 1 Family Res Roll Sect. 1 **Parcel Dimensions:** 120.00 X 170.00

Account No.

Bank Code

Estimated State Aid:

CNTY 19,991,024

TOWN 144,476

PROPERTY TAXPAYER'S BILL OF RIGHTS

The Total Assessed Value of this property is:

eligible for a Sr. Citizen exemption. You must apply by 3/1. For more information, call your assessor at 716/942-6016 Town Clerk/Tax Collector Office has been moved to the

The Uniform Percentage of Value used to establish assessments in your municipality was: The assessor estimates the Full Market Value of this property as of July 1, 2012 was:

If you feel your assessment is too high, you have the right to seek a reduction in the future. For further information, please talk to your assessor or go to www.cattco.org/real_property. Please note that the period for filing complaints on the above assessment has passed.

Value Tax Purpose Full Value Estimate Value Exemption Exemption Tax Purpose Full Value Estimate

Total Tax Levy	% Change From <u>Prior Year</u>	Taxable Assessed Value or Units	Rates per \$1000 or per Unit	Tax Amount
1,022,579	5.0	63,700.00	13.406789	854.01
600,078	-2.0	63,700.00	7.867488	501.16
414,872	36.5	63,700.00	5.419489	345.22
167,093	0.0	63,700.00	2.094571	133.42
9,239	0.0	63,700.00	.743235	47.34
y residence, you may be				
	1,022,579 600,078 414,872 167,093	Total Tax Levy Prior Year 1,022,579 5.0 600,078 -2.0 414,872 36.5 167,093 0.0 9,239 0.0	Total Tax Levy Prior Year 1,022,579 5.0 63,700.00 600,078 -2.0 63,700.00 414,872 36.5 63,700.00 167,093 0.0 63,700.00 9,239 0.0 63,700.00	Total Tax Levy Prior Year or per Unit 1,022,579 5.0 63,700.00 13.406789 600,078 -2.0 63,700.00 7.867488 414,872 36.5 63,700.00 5.419489 167,093 0.0 63,700.00 2.094571 9,239 0.0 63,700.00 .743235

Property description(s): 14 05 06

Front of the building. Please use front door.

PENALTY SCHEDULE		Penalty/Interest	Amount	Total Due
Due By:	01/31/2014	0.00	1,881.15	1,881.15
	02/28/2014	18.81	1,881.15	1,899.96
	03/31/2014	37.62	1,881.15	1,918.77

TOTAL TAXES DUE

\$1,881.15

Apply For Third Party Notification By: 11/30/2014

CHECK BOX [] AND RETURN ENTIRE BILL FOR RECEIPT

Bill No. 000093 2014 TOWN & COUNTY TAXES 042200 RECEIVER'S STUB 29.007-1-30 Ashford Town of: Pay By: 01/31/2014 **Bank Code** 0.00 1.881.15 1.881.15 School: West Valley Central 02/28/2014 18.81 1,881.15 1,899.96 Property Address: 5379 Felton Hill Rd TOTAL TAXES DUE 03/31/2014 37.62 1,881.15 1,918.77 \$1,881.15

Bishop Richard A Bishop Gail A 5379 Felton Hill Rd West Valley, NY 14171



* For Fiscal Year 01/01/2014 to 12/31/2014

* Warrant Date 12/11/2013

Bill No. Sequence No.

3.00

000094

Page No.

79 1 of 1

MAKE CHECKS PAYABLE TO:

Patricia R Dashnaw, Tax Coll PO Box 306

716-942-6016 ext 8

West Valley, NY 14171

TO PAY IN PERSON

Ashford Community Center 9377 Route 240 West Valley Jan Tu/Th 8-5 W 5-7 Sat 9-11 Feb Tu 8-2 Th 12-5 Mar Tu 8-2 Th 12-5

Bishop Ronald Bishop Lynn 26 School St Lancaster, NY 14086

SWIS S/B/L ADDRESS & LEGAL DESCRIPTION & CK DIGIT

19.002-1-33.5 042200 Address: 10008 US Rte 219

Town of: Ashford

West Valley Central School:

NYS Tax & Finance School District Code:

210 - 1 Family Res Roll Sect. 1

Parcel Acreage: Account No.

Value

Bank Code

CNTY 19,991,024 **Estimated State Aid:**

Tax Purpose

TOWN 144,476

Full Value Estimate

PROPERTY TAXPAYER'S BILL OF RIGHTS The Total Assessed Value of this property is:

25,000 The Uniform Percentage of Value used to establish assessments in your municipality was: 62.00 The assessor estimates the Full Market Value of this property as of July 1, 2012 was: 40,323

Full Value Estimate

If you feel your assessment is too high, you have the right to seek a reduction in the future. For further information, please talk to your assessor or go to www.cattco.org/real_property. Please note that the period for filing complaints on the above assessment has passed.

Value Tax Purpose Exemption

PROPERTY TAXES			% Change From	Taxable Assessed Value or Units	Rates per \$1000	
Taxing Purpose		Total Tax Levy	Prior Year	Tunus Tissessed (und of cinis	or per Unit	Tax Amount
County Tax - 2014		1,022,579	5.0	25,000.00	13.406789	335.17
Medicaid		600,078	-2.0	25,000.00	7.867488	196.69
Town Tax - 2014		414,872	36.5	25,000.00	5.419489	135.49
Ashford Light	TOTAL	2,311	0.0	25,000.00	.560332	14.01
If 65 or over, and this	is your prima	ry residence, you may be				
eligible for a Sr. Citizen exemption. You must apply by 3/1.						
For more information, call your assessor at 716/942-6016						
Town Clerk/Tax Colle	ctor Office ha	as been moved to the				

Property description(s): 1,75-6-6

Front of the building. Please use front door.

PENALTY SCHEDULE	Penaity/Interest	Amount	<u> 1 otal Due</u>	T
Due By: 01/31/2014	0.00	681.36	681.36	T(
02/28/2014	6.81	681.36	688.17	
03/31/2014	13.63	681.36	694.99	

OTAL TAXES DUE

Exemption

\$681.36

Apply For Third Party Notification By: 11/30/2014

CHECK BOX [] AND RETURN ENTIRE BILL FOR RECEIPT

Bill No. 000094 2014 TOWN & COUNTY TAXES 042200 19.002-1-33.5 RECEIVER'S STUB Town of: Ashford Pay By: 01/31/2014 **Bank Code** 0.00 681.36 681.36 School: West Valley Central 02/28/2014 6.81 681.36 688.17 Property Address: 10008 US Rte 219 TOTAL TAXES DUE 03/31/2014 681.36 694.99 13.63 \$681.36

Bishop Ronald Bishop Lynn 26 School St Lancaster, NY 14086



* For Fiscal Year 01/01/2014 to 12/31/2014

* Warrant Date 12/11/2013

Bill No. Sequence No.

000095 80 1 of 1

Page No.

MAKE CHECKS PAYABLE TO:

Patricia R Dashnaw, Tax Coll PO Box 306

West Valley, NY 14171

716-942-6016 ext 8

TO PAY IN PERSON

Ashford Community Center 9377 Route 240 West Valley Jan Tu/Th 8-5 W 5-7 Sat 9-11 Feb Tu 8-2 Th 12-5

Mar Tu 8-2 Th 12-5

Bissell Stephen Bissell William J 5109 Francis Dr Pearland, TX 77581

SWIS S/B/L ADDRESS & LEGAL DESCRIPTION & CK DIGIT

28.004-2-27.3 042200 Address: Rohr Hill Rd Town of: Ashford

West Valley Central School:

NYS Tax & Finance School District Code:

2,000

62.00

3,226

314 - Rural vac<10 Roll Sect. 1 Parcel Acreage: 7.95

Account No.

Bank Code

Estimated State Aid:

CNTY 19,991,024

TOWN 144,476

PROPERTY TAXPAYER'S BILL OF RIGHTS

The Total Assessed Value of this property is:

The Uniform Percentage of Value used to establish assessments in your municipality was:

The assessor estimates the Full Market Value of this property as of July 1, 2012 was:

If you feel your assessment is too high, you have the right to seek a reduction in the future. For further information, please talk to your assessor or go to www.cattco.org/real_property. Please note that the period for filing complaints on the above assessment has passed.

Value Tax Purpose Full Value Estimate Value Exemption Exemption Tax Purpose Full Value Estimate

PROPERTY TAXES		% Change From	Taxable Assessed Value or Units	Rates per \$1000	
Taxing Purpose	Total Tax Levy	Prior Year	Tunus Tabbesseu Vunue of Chins	or per Unit	Tax Amount
County Tax - 2014	1,022,579	5.0	2,000.00	13.406789	26.81
Medicaid	600,078	-2.0	2,000.00	7.867488	15.73
Town Tax - 2014	414,872	36.5	2,000.00	5.419489	10.84
School Relevy					84.73
West Valley Fire TOTAL	167,093	0.0	2,000.00	2.094571	4.19
If 65 or over, and this is your primar	ry residence, you may be				
eligible for a Sr. Citizen exemption.	You must apply by 3/1.				

For more information, call your assessor at 716/942-6016 Town Clerk/Tax Collector Office has been moved to the Front of the building. Please use front door.

Taxes from one or more prior levies remain due and owing as of 12/10/12. For payment information contact the County Treasurers

Office at 716/701-3296 or 716/938-2290.

Property description(s): 52-5-6

PENALTY SCHEDULE	Penalty/Interest	Amount	Total Due	TOTAL TAYED DIE
Due By: 01/31/2014	0.00	142.30	142.30	TOTAL TAXES DUE
02/28/2014	1.42	142.30	143.72	
03/31/2014	2.85	142.30	145.15	

\$142.30

** Prior Taxes Due **

Apply For Third Party Notification By: 11/30/2014

CHECK BOX [] AND RETURN ENTIRE BILL FOR RECEIPT

Bill No. 000095 2014 TOWN & COUNTY TAXES 042200 28.004-2-27.3 RECEIVER'S STUB Ashford Town of: Pay By: 01/31/2014 **Bank Code** 0.00 142.30 142.30 School: West Valley Central 02/28/2014 1.42 142.30 143.72 Property Address: Rohr Hill Rd TOTAL TAXES DUE 03/31/2014 142.30 145.15 2.85 \$142.30

Bissell Stephen Bissell William J 5109 Francis Dr Pearland, TX 77581



* For Fiscal Year 01/01/2014 to 12/31/2014

* Warrant Date 12/11/2013

Bill No. Sequence No.

3.55

000096 81 1 of 1

Page No.

MAKE CHECKS PAYABLE TO:

Patricia R Dashnaw, Tax Coll PO Box 306

West Valley, NY 14171

716-942-6016 ext 8

TO PAY IN PERSON

Ashford Community Center 9377 Route 240 West Valley Jan Tu/Th 8-5 W 5-7 Sat 9-11

Feb Tu 8-2 Th 12-5 Mar Tu 8-2 Th 12-5

Blakely Jean E Blakely Donald G 10704 Dutch Hill Rd West Valley, NY 14171 SWIS S/B/L ADDRESS & LEGAL DESCRIPTION & CK DIGIT

10.004-1-57 042200

Address: 10704 Dutch Hill Rd

Town of: Ashford

Griffith Institute School:

NYS Tax & Finance School District Code:

210 - 1 Family Res Roll Sect. 1

Parcel Acreage:

Account No.

Bank Code

Estimated State Aid:

CNTY 19,991,024 TOWN 144,476

77,100

The Uniform Percentage of Value used to establish assessments in your municipality was: 62.00 The assessor estimates the Full Market Value of this property as of July 1, 2012 was: 124.355

If you feel your assessment is too high, you have the right to seek a reduction in the future. For further information, please talk to your assessor or go to www.cattco.org/real_property. Please note that the period for filing complaints

on the above assessment has passed.

For more information, call your assessor at 716/942-6016 Town Clerk/Tax Collector Office has been moved to the

Front of the building. Please use front door.

PROPERTY TAXPAYER'S BILL OF RIGHTS

The Total Assessed Value of this property is:

Value Tax Purpose Full Value Estimate Value Exemption Exemption Tax Purpose Full Value Estimate Vet C/t 5,000 COUNTY/TOWN 8,065

PROPERTY TAXES Taxing Purpose	Total Tax Levy	% Change From <u>Prior Year</u>	Taxable Assessed Value or Units	Rates per \$1000 or per Unit	Tax Amount	
County Tax - 2014	1,022,579	5.0	72,100.00	13.406789	966.63	
Medicaid	600,078	-2.0	72,100.00	7.867488	567.25	
Town Tax - 2014	414,872	36.5	72,100.00	5.419489	390.75	
West Valley Fire TOTAL	167,093	0.0	77,100.00	2.094571	161.49	
If 65 or over, and this is your primary residence, you may be						
eligible for a Sr. Citizen exemption.	You must apply by 3/1.					

Property description(s): 74 06 06 AUTUMN VIEW SUB LOT 13

PENALTY SCHEDULE	renaity/interest	Amount	Total Due
Due By: 01/31/2014	0.00	2,086.12	2,086.12
02/28/2014	20.86	2,086.12	2,106.98
03/31/2014	41.72	2,086.12	2,127.84
	11.72	2,000.12	2,127

TOTAL TAXES DUE

\$2,086.12

000096

\$2,086.12

10.004-1-57

TOTAL TAXES DUE

Bill No.

042200

Bank Code

Apply For Third Party Notification By: 11/30/2014

10704 Dutch Hill Rd

CHECK BOX [] AND RETURN ENTIRE BILL FOR RECEIPT

2014 TOWN & COUNTY TAXES RECEIVER'S STUB Ashford Pay By: 01/31/2014 0.00 2.086.12 2,086.12 Griffith Institute

02/28/2014 20.86 2,086.12 2,106.98 03/31/2014 41.72 2,086.12 2,127.84

Blakely Jean E Blakely Donald G 10704 Dutch Hill Rd West Valley, NY 14171

Town of:

School:



* For Fiscal Year 01/01/2014 to 12/31/2014

* Warrant Date 12/11/2013

Bill No. Sequence No.

000097 82

Page No. 1 of 1

MAKE CHECKS PAYABLE TO:

Patricia R Dashnaw, Tax Coll PO Box 306

West Valley, NY 14171

716-942-6016 ext 8

TO PAY IN PERSON

Ashford Community Center 9377 Route 240 West Valley Jan Tu/Th 8-5 W 5-7 Sat 9-11 Feb Tu 8-2 Th 12-5

Mar Tu 8-2 Th 12-5

Blesv Farms, Llc 7129 Henrietta Rd Springville, NY 14141

SWIS S/B/L ADDRESS & LEGAL DESCRIPTION & CK DIGIT

10.003-2-11.2 042200 Address: 7236 Henrietta Rd

Town of: Ashford

Griffith Institute School:

NYS Tax & Finance School District Code:

240 - Rural res Roll Sect. 1

Parcel Acreage: 33.60 1273

Account No.

Bank Code

CNTY 19,991,024 **Estimated State Aid:** 77,200

62.00

124,516

TOWN 144,476

PROPERTY TAXPAYER'S BILL OF RIGHTS

The Total Assessed Value of this property is:

The Uniform Percentage of Value used to establish assessments in your municipality was: The assessor estimates the Full Market Value of this property as of July 1, 2012 was:

If you feel your assessment is too high, you have the right to seek a reduction in the future. For further information, please talk to your assessor or go to www.cattco.org/real_property. Please note that the period for filing complaints

on the above assessment has passed.

Value Tax Purpose Full Value Estimate Value Exemption Exemption Tax Purpose Full Value Estimate

PROPERTY TAXES <u>Taxing Purpose</u>	Total Tax Levy	% Change From <u>Prior Year</u>	Taxable Assessed Value or Units	Rates per \$1000 or per Unit	Tax Amount
County Tax - 2014	1,022,579	5.0	77,200.00	13.406789	1,035.00
Medicaid	600,078	-2.0	77,200.00	7.867488	607.37
Town Tax - 2014	414,872	36.5	77,200.00	5.419489	418.38
West Valley Fire TOTAL	167,093	0.0	77,200.00	2.094571	161.70
If 65 or over, and this is your prima	ry residence, you may be				
-1: -: 1-1 - f C - C: t:	V				

eligible for a Sr. Citizen exemption. You must apply by 3/1. For more information, call your assessor at 716/942-6016 Town Clerk/Tax Collector Office has been moved to the Front of the building. Please use front door.

Property description(s): 53/54 06 07

PENALTY SCHEDULE	Penaity/Interest	Amount	<u> 1 otai Due</u>	T
Due By: 01/31/2014	0.00	2,222.45	2,222.45	TO
02/28/2014	22.22	2,222.45	2,244.67	
03/31/2014	44.45	2,222.45	2,266.90	

OTAL TAXES DUE

\$2,222.45

000097

\$2,222.45

042200 10.003-2-11.2

TOTAL TAXES DUE

Bill No.

Bank Code

Apply For Third Party Notification By: 11/30/2014

Griffith Institute

7236 Henrietta Rd

CHECK BOX [] AND RETURN ENTIRE BILL FOR RECEIPT

2014 TOWN & COUNTY TAXES RECEIVER'S STUB Ashford

Pay By: 01/31/2014 0.00 2,222,45 2,222,45 02/28/2014 22.22 2,222.45 2,244.67 03/31/2014 44.45 2,222.45 2,266.90

Blesy Farms, Llc 7129 Henrietta Rd Springville, NY 14141

Town of:

School:



* For Fiscal Year 01/01/2014 to 12/31/2014

* Warrant Date 12/11/2013

Bill No. Sequence No.

000098 83

Page No.

1 of 1

MAKE CHECKS PAYABLE TO:

Patricia R Dashnaw, Tax Coll PO Box 306

716-942-6016 ext 8

West Valley, NY 14171

TO PAY IN PERSON

Ashford Community Center 9377 Route 240 West Valley Jan Tu/Th 8-5 W 5-7 Sat 9-11

Feb Tu 8-2 Th 12-5 Mar Tu 8-2 Th 12-5

Blesy Harold Blesy Linda 7129 Henrietta Rd Springville, NY 14141 SWIS S/B/L ADDRESS & LEGAL DESCRIPTION & CK DIGIT

10.003-2-3 042200

Address: 7129 Henrietta Rd

Town of: Ashford

Griffith Institute School:

NYS Tax & Finance School District Code:

112 - Dairy farm Roll Sect. 1

Parcel Acreage: 201.00

Account No. 0063

Bank Code

Estimated State Aid:

257,100

414,677

62.00

CNTY 19,991,024 TOWN 144,476

The Total Assessed Value of this property is: The Uniform Percentage of Value used to establish assessments in your municipality was:

The assessor estimates the Full Market Value of this property as of July 1, 2012 was:

If you feel your assessment is too high, you have the right to seek a reduction in the future. For further information,

please talk to your assessor or go to www.cattco.org/real_property. Please note that the period for filing complaints on the above assessment has passed.

PROPERTY TAXPAYER'S BILL OF RIGHTS

Exemption	<u>Value</u> <u>Tax Purpose</u>	Full Value Estimate	<u>Exemption</u>	Value	Tax Purpose	Full Value Estimate
Ag Dist	53,435 CO/TOWN/SCH	86,185	Silo T/c/s	8,50	0 CO/TOWN/SCH	H 13,710

PROPERTY TAXES Taxing Purpose	Т	otal Tax Levy	% Change From Prior Year	Taxable Assessed Value or Units	Rates per \$1000 or per Unit	Tax Amount	
County Tax - 2014		1,022,579	5.0	195,165.00	13.406789	2,616.54	
Medicaid		600,078	-2.0	195,165.00	7.867488	1,535.46	
Town Tax - 2014		414,872	36.5	195,165.00	5.419489	1,057.69	
West Valley Fire 7	ΓΟΤΑL	167,093	0.0	257,100.00	2.094571	538.51	
If 65 or over, and this is	your primary resi	dence, you may be					
eligible for a Sr. Citizen	eligible for a Sr. Citizen exemption. You must apply by 3/1.						
For more information, call your assessor at 716/942-6016							
Town Clerk/Tax Collecte	or Office has been	n moved to the					

MAY BE SUBJECT TO PAYMENT UNDER AG DIST LAW UNTIL 2017

Property description(s): 41/42/43 06 07

Front of the building. Please use front door.

PENALTY SCHEDULE	Penaity/Interest	Amount	<u> 1 otal Due</u>	TO
Due By: 01/31/2014	0.00	5,748.20	5,748.20	TO
02/28/2014	57.48	5,748.20	5,805.68	
03/31/2014	114.96	5,748.20	5,863.16	

OTAL TAXES DUE

\$5,748.20

Apply For Third Party Notification By: 11/30/2014

CHECK BOX [] AND RETURN ENTIRE BILL FOR RECEIPT

Bill No. 000098 2014 TOWN & COUNTY TAXES RECEIVER'S STUB 042200 10.003-2-3 Ashford Town of: Pay By: 01/31/2014 **Bank Code** 0.00 5,748.20 5,748.20 School: Griffith Institute 02/28/2014 57.48 5,748.20 5,805.68 Property Address: TOTAL TAXES DUE 7129 Henrietta Rd 03/31/2014 114.96 5.748.20 5,863.16 \$5,748.20

Blesy Harold Blesy Linda 7129 Henrietta Rd Springville, NY 14141



* For Fiscal Year 01/01/2014 to 12/31/2014

* Warrant Date 12/11/2013

Bill No. Sequence No.

Page No.

MAKE CHECKS PAYABLE TO:

Patricia R Dashnaw, Tax Coll

PO Box 306 West Valley, NY 14171

716-942-6016 ext 8

TO PAY IN PERSON

Ashford Community Center 9377 Route 240 West Valley Jan Tu/Th 8-5 W 5-7 Sat 9-11

Feb Tu 8-2 Th 12-5 Mar Tu 8-2 Th 12-5

Blesy Harold Blesy Linda 7129 Henrietta Rd Springville, NY 14141 SWIS S/B/L ADDRESS & LEGAL DESCRIPTION & CK DIGIT

10.003-2-4.2 042200 Address: Henrietta Rd Town of: Ashford Griffith Institute School:

NYS Tax & Finance School District Code:

120 - Field crops Roll Sect. 1

Parcel Acreage: 129.80

Account No. 1290

Bank Code

Estimated State Aid:

81.900

62.00

132.097

CNTY 19,991,024

TOWN 144,476

PROPERTY TAXPAYER'S BILL OF RIGHTS

The Total Assessed Value of this property is:

The Uniform Percentage of Value used to establish assessments in your municipality was: The assessor estimates the Full Market Value of this property as of July 1, 2012 was:

If you feel your assessment is too high, you have the right to seek a reduction in the future. For further information,

please talk to your assessor or go to www.cattco.org/real_property. Please note that the period for filing complaints on the above assessment has passed.

Town Clerk/Tax Collector Office has been moved to the

Exemption	<u>Value</u> <u>Tax Purpose</u>	Full Value Estimate	<u>Exemption</u>	Value	Tax Purpose	Full Value Estimate
Ag Dist	34.646 CO/TOWN/SCH	55.881				

PROPERTY TAXES		% Change From	Taxable Assessed Value or Units	Rates per \$1000	
Taxing Purpose	Total Tax Levy	Prior Year		or per Unit	Tax Amount
County Tax - 2014	1,022,579	5.0	47,254.00	13.406789	633.52
Medicaid	600,078	-2.0	47,254.00	7.867488	371.77
Town Tax - 2014	414,872	36.5	47,254.00	5.419489	256.09
West Valley Fire TOTAL	167,093	0.0	81,900.00	2.094571	171.55
If 65 or over, and this is your pri	mary residence, you may be				
eligible for a Sr. Citizen exempt	ion. You must apply by 3/1.				
For more information, call your	assessor at 716/942-6016				

MAY BE SUBJECT TO PAYMENT UNDER AG DIST LAW UNTIL 2017

Property description(s): 40/41/55 06 07

Front of the building. Please use front door.

PENALTY SCHEDULE	renaity/interest	Amount	Total Due	Т
Due By: 01/31/2014	0.00	1,432.93	1,432.93	T
02/28/2014	14.33	1,432.93	1,447.26	
03/31/2014	28.66	1,432.93	1,461.59	
03/31/2014	28.66	1,432.93	1,461.59	

TOTAL TAXES DUE

\$1,432.93

Apply For Third Party Notification By: 11/30/2014

CHECK BOX [] AND RETURN ENTIRE BILL FOR RECEIPT

Bill No. 000099 2014 TOWN & COUNTY TAXES 042200 10.003-2-4.2 RECEIVER'S STUB Ashford Town of: Pay By: 01/31/2014 **Bank Code** 0.00 1,432,93 1,432,93 School: Griffith Institute 02/28/2014 14.33 1,432.93 1,447.26 Property Address: Henrietta Rd TOTAL TAXES DUE 03/31/2014 1,432.93 1,461.59 28.66 \$1,432.93

Blesy Harold Blesy Linda 7129 Henrietta Rd Springville, NY 14141



* For Fiscal Year 01/01/2014 to 12/31/2014

* Warrant Date 12/11/2013

Bill No. Sequence No.

000100 85 1 of 1

Page No.

MAKE CHECKS PAYABLE TO:

Patricia R Dashnaw, Tax Coll PO Box 306

West Valley, NY 14171

716-942-6016 ext 8

TO PAY IN PERSON

Ashford Community Center 9377 Route 240 West Valley Jan Tu/Th 8-5 W 5-7 Sat 9-11 Feb Tu 8-2 Th 12-5

Mar Tu 8-2 Th 12-5

Blesv Harold Blesy Linda M 7129 Henrietta Rd Springville, NY 14141

SWIS S/B/L ADDRESS & LEGAL DESCRIPTION & CK DIGIT

10.003-2-5.1 042200

Address: 7306 Henrietta Rd

Town of: Ashford

Griffith Institute School:

NYS Tax & Finance School District Code:

120,700

62.00

120 - Field crops Roll Sect. 1

Parcel Acreage: 207.20 Account No. 0276

Bank Code

Estimated State Aid:

CNTY 19,991,024

TOWN 144,476

PROPERTY TAXPAYER'S BILL OF RIGHTS

The Total Assessed Value of this property is:

The Uniform Percentage of Value used to establish assessments in your municipality was:

The assessor estimates the Full Market Value of this property as of July 1, 2012 was:

194,677 If you feel your assessment is too high, you have the right to seek a reduction in the future. For further information, please talk to your assessor or go to www.cattco.org/real_property. Please note that the period for filing complaints

on the above assessment has passed.

Value Tax Purpose Full Value Estimate Value Exemption Exemption Tax Purpose Full Value Estimate Ag Dist 20,510 CO/TOWN/SCH 33,081

PROPERTY TAXE	<u>S</u>		% Change From	Taxable Assessed Value or Units	Rates per \$1000	
Taxing Purpose		Total Tax Levy	Prior Year		or per Unit	Tax Amount
County Tax - 2014		1,022,579	5.0	100,190.00	13.406789	1,343.23
Medicaid		600,078	-2.0	100,190.00	7.867488	788.24
Town Tax - 2014		414,872	36.5	100,190.00	5.419489	542.98
West Valley Fire	TOTAL	167,093	0.0	120,700.00	2.094571	252.81
If 65 or over, and this	s is your prima	ry residence, you may be				

eligible for a Sr. Citizen exemption. You must apply by 3/1. For more information, call your assessor at 716/942-6016 Town Clerk/Tax Collector Office has been moved to the Front of the building. Please use front door.

MAY BE SUBJECT TO PAYMENT UNDER AG DIST LAW UNTIL 2017

Property description(s): 54/55 06 07

PENALTY SCHEDULE	Penalty/Interest	Amount	Total Due	тот
Due By: 01/31/2014	0.00	2,927.26	2,927.26	TOT
02/28/2014	29.27	2,927.26	2,956.53	
03/31/2014	58.55	2,927.26	2,985.81	

ΓAL TAXES DUE

\$2,927.26

Apply For Third Party Notification By: 11/30/2014

Griffith Institute

7306 Henrietta Rd

CHECK BOX [] AND RETURN ENTIRE BILL FOR RECEIPT

2014 TOWN & COUNTY TAXES RECEIVER'S STUB Ashford

Pay By: 01/31/2014 0.00 2,927,26 2,927.26 02/28/2014 29.27 2,927.26 03/31/2014 58.55 2,927.26

2,956.53 2,985.81 Bill No. 000100 042200 10.003-2-5.1

Bank Code

TOTAL TAXES DUE

\$2,927.26

Blesy Harold Blesy Linda M 7129 Henrietta Rd Springville, NY 14141

Town of:

School:



* For Fiscal Year 01/01/2014 to 12/31/2014

* Warrant Date 12/11/2013

Bill No. Sequence No.

000101

Page No.

86 1 of 1

MAKE CHECKS PAYABLE TO:

Patricia R Dashnaw, Tax Coll PO Box 306

West Valley, NY 14171

716-942-6016 ext 8

TO PAY IN PERSON

Ashford Community Center 9377 Route 240 West Valley Jan Tu/Th 8-5 W 5-7 Sat 9-11

Feb Tu 8-2 Th 12-5 Mar Tu 8-2 Th 12-5

Blesy Harold Blesy Linda 7129 Henrietta Rd Springville, NY 14141 SWIS S/B/L ADDRESS & LEGAL DESCRIPTION & CK DIGIT

10.003-2-10 042200 Address: Henrietta Rd Town of: Ashford

Griffith Institute School:

NYS Tax & Finance School District Code:

120 - Field crops Roll Sect. 1 136.15

84,100

62.00

135.645

Parcel Acreage: Account No.

Bank Code

Estimated State Aid:

CNTY 19,991,024

TOWN 144,476

PROPERTY TAXPAYER'S BILL OF RIGHTS

The Total Assessed Value of this property is:

The Uniform Percentage of Value used to establish assessments in your municipality was:

The assessor estimates the Full Market Value of this property as of July 1, 2012 was:

If you feel your assessment is too high, you have the right to seek a reduction in the future. For further information, please talk to your assessor or go to www.cattco.org/real_property. Please note that the period for filing complaints on the above assessment has passed.

Value Tax Purpose Full Value Estimate Value Exemption Exemption Tax Purpose Full Value Estimate Ag Dist 41,876 CO/TOWN/SCH 67,542

PROPERTY TAXES <u>Taxing Purpose</u>	Total Tax Levy	% Change From <u>Prior Year</u>	Taxable Assessed Value or Units	Rates per \$1000 or per Unit	Tax Amount
County Tax - 2014	1,022,579	5.0	42,224.00	13.406789	566.09
Medicaid	600,078	-2.0	42,224.00	7.867488	332.20
Town Tax - 2014	414,872	36.5	42,224.00	5.419489	228.83
West Valley Fire TOTAL	167,093	0.0	84,100.00	2.094571	176.15
If 65 or over, and this is your primar	ry residence, you may be				
1' '11 C C C'.'	37 4 1 1 2/1				

eligible for a Sr. Citizen exemption. You must apply by 3/1. For more information, call your assessor at 716/942-6016 Town Clerk/Tax Collector Office has been moved to the Front of the building. Please use front door.

MAY BE SUBJECT TO PAYMENT UNDER AG DIST LAW UNTIL 2017

Property description(s): 40/54 06 07

Ashford

Griffith Institute

Henrietta Rd

Penalty/Interest	<u>Amount</u>	<u> 1 otai Due</u>
0.00	1,303.27	1,303.27
13.03	1,303.27	1,316.30
26.07	1,303.27	1,329.34
	0.00 13.03	0.00 1,303.27 13.03 1,303.27

TOTAL TAXES DUE

\$1,303.27

Apply For Third Party Notification By: 11/30/2014

CHECK BOX [] AND RETURN ENTIRE BILL FOR RECEIPT

2014 TOWN & COUNTY TAXES RECEIVER'S STUB

Pay By: 01/31/2014 0.00 02/28/2014

13.03 1,303.27 Bill No. 042200

000101 10.003-2-10

Bank Code 1.303.27 1,303,27

1,316.30 03/31/2014 1,303.27 1,329.34 26.07

TOTAL TAXES DUE \$1,303.27

Blesy Harold Blesy Linda 7129 Henrietta Rd Springville, NY 14141

Town of:

School:



* For Fiscal Year 01/01/2014 to 12/31/2014

* Warrant Date 12/11/2013

Bill No. Sequence No.

000102

87

Page No. 1 of 1

MAKE CHECKS PAYABLE TO:

Patricia R Dashnaw, Tax Coll PO Box 306

West Valley, NY 14171

716-942-6016 ext 8

Exemption Ag Dist

Ashford Community Center

9377 Route 240 West Valley Jan Tu/Th 8-5 W 5-7 Sat 9-11

TO PAY IN PERSON

Feb Tu 8-2 Th 12-5 Mar Tu 8-2 Th 12-5

Blesy Harold Blesy Linda 7129 Henrietta Rd Springville, NY 14141

SWIS S/B/L ADDRESS & LEGAL DESCRIPTION & CK DIGIT

10.003-2-24 042200

Address: 7359 Henrietta Rd

Town of: Ashford

Griffith Institute School:

NYS Tax & Finance School District Code:

112 - Dairy farm Roll Sect. 1

Parcel Acreage: 111.40

Account No.

Bank Code

CNTY 19,991,024 **Estimated State Aid:**

174,100

280,806

62.00

TOWN 144,476

PROPERTY TAXPAYER'S BILL OF RIGHTS

The Total Assessed Value of this property is:

The Uniform Percentage of Value used to establish assessments in your municipality was: The assessor estimates the Full Market Value of this property as of July 1, 2012 was:

If you feel your assessment is too high, you have the right to seek a reduction in the future. For further information, please talk to your assessor or go to www.cattco.org/real_property. Please note that the period for filing complaints

on the above

ve assessment has pass	eu.				
<u>Value</u> <u>Tax P</u>	rpose Full Value Estimate	Exemption	Value	Tax Purpose	Full Value Estimate
28,567 CO/TO	OWN/SCH 46,076	Silo T/c/s	2.800	CO/TOWN/SCH	H 4,516

PROPERTY TAXES			% Change From	Taxable Assessed Value or Units	Rates per \$1000	
Taxing Purpose	<u>Tota</u>	l Tax Levy	Prior Year	Tuning 1155 essective variation of entire	or per Unit	Tax Amount
County Tax - 2014		1,022,579	5.0	142,733.00	13.406789	1,913.59
Medicaid		600,078	-2.0	142,733.00	7.867488	1,122.95
Town Tax - 2014		414,872	36.5	142,733.00	5.419489	773.54
West Valley Fire TO	TAL	167,093	0.0	174,100.00	2.094571	364.66
If 65 or over, and this is yo	our primary resider	nce, you may be				
eligible for a Sr. Citizen ex	emption. You mu	ist apply by 3/1.				

For more information, call your assessor at 716/942-6016 Town Clerk/Tax Collector Office has been moved to the Front of the building. Please use front door.

MAY BE SUBJECT TO PAYMENT UNDER AG DIST LAW UNTIL 2017

Property description(s): 26/40/55 06 07

Ashford

Griffith Institute

7359 Henrietta Rd

PENALTY SCHEDULE	Penaity/Interest	<u>Amount</u>	Total Due
Due By: 01/31/2014	0.00	4,174.74	4,174.74
02/28/2014	41.75	4,174.74	4,216.49
03/31/2014	83.49	4,174.74	4,258.23

TOTAL TAXES DUE

\$4,174.74

Apply For Third Party Notification By: 11/30/2014

CHECK BOX [] AND RETURN ENTIRE BILL FOR RECEIPT

2014 TOWN & COUNTY TAXES RECEIVER'S STUB

Pay By: 01/31/2014

02/28/2014

03/31/2014

0.00 4.174.74 41.75 4,174.74 4,174.74 83.49

4.174.74

4,216.49

4,258.23

000102 042200 10.003-2-24

Bank Code

Bill No.

TOTAL TAXES DUE

\$4,174.74

Blesy Harold Blesy Linda 7129 Henrietta Rd Springville, NY 14141

Town of:

School:



* For Fiscal Year 01/01/2014 to 12/31/2014

* Warrant Date 12/11/2013

Bill No. Sequence No.

000103 88

Page No.

1 of 1

MAKE CHECKS PAYABLE TO:

Patricia R Dashnaw, Tax Coll PO Box 306

716-942-6016 ext 8

West Valley, NY 14171

TO PAY IN PERSON

Ashford Community Center 9377 Route 240 West Valley Jan Tu/Th 8-5 W 5-7 Sat 9-11 Feb Tu 8-2 Th 12-5 Mar Tu 8-2 Th 12-5

Blesv Linda 7129 Henrietta Rd Springville, NY 14141

SWIS S/B/L ADDRESS & LEGAL DESCRIPTION & CK DIGIT

10.003-2-15.1 042200 Address: Henrietta Rd Town of: Ashford Griffith Institute School:

NYS Tax & Finance School District Code:

255,600

62.00

412,258

112 - Dairy farm Roll Sect. 1

Parcel Acreage: 314.75 Account No. 0062

Bank Code

Estimated State Aid:

CNTY 19,991,024

TOWN 144,476

PROPERTY TAXPAYER'S BILL OF RIGHTS

The Total Assessed Value of this property is:

The Uniform Percentage of Value used to establish assessments in your municipality was: The assessor estimates the Full Market Value of this property as of July 1, 2012 was:

If you feel your assessment is too high, you have the right to seek a reduction in the future. For further information, please talk to your assessor or go to www.cattco.org/real_property. Please note that the period for filing complaints on the above assessment has passed.

Exemption	<u>Value</u> <u>Tax Purpose</u>	Full Value Estimate	<u>Exemption</u>	Value	Tax Purpose	Full Value Estimate
Ag Dist	53,474 CO/TOWN/SCH	86,248	Silo T/c/s	70	O CO/TOWN/SCH	H 1,129

PROPERTY TAXES			% Change From	Taxable Assessed Value or Units	Rates per \$1000	
Taxing Purpose		Total Tax Levy	Prior Year		or per Unit	Tax Amount
County Tax - 2014		1,022,579	5.0	201,426.00	13.406789	2,700.48
Medicaid		600,078	-2.0	201,426.00	7.867488	1,584.72
Town Tax - 2014		414,872	36.5	201,426.00	5.419489	1,091.63
West Valley Fire	TOTAL	167,093	0.0	255,600.00	2.094571	535.37
If 65 or over, and this	is your primar	y residence, you may be				
eligible for a Sr. Citize	en exemption.	You must apply by 3/1.				
For more information.	call your asses	ssor at 716/942-6016				

MAY BE SUBJECT TO PAYMENT UNDER AG DIST LAW UNTIL 2017

Town Clerk/Tax Collector Office has been moved to the

Property description(s): 39/53 06 07

Front of the building. Please use front door.

PENALTY SCHEDULE	Penalty/Interest	Amount	Total Due	TOTAL TAYED DIE
Due By: 01/31/2014	0.00	5,912.20	5,912.20	TOTAL TAXES DUE
02/28/2014	59.12	5,912.20	5,971.32	
03/31/2014	118.24	5,912.20	6,030.44	

\$5,912.20

Apply For Third Party Notification By: 11/30/2014

CHECK BOX [] AND RETURN ENTIRE BILL FOR RECEIPT

		2014 TOWN &	COUNTY T	AXES		Bill No.	000103
Town of:	Ashford	RECEIVER'	'S STUB			042200	10.003-2-15.1
School:	Griffith Institute	Pay By: 01/31/2014	0.00	5,912.20	5,912.20	Bank Co	de
Property Address:	Henrietta Rd	02/28/2014	59.12	5,912.20	5,971.32	TOTAL	TAXES DUE
		03/31/2014	118.24	5,912.20	6,030.44		\$5 012 20

Blesy Linda 7129 Henrietta Rd Springville, NY 14141



* For Fiscal Year 01/01/2014 to 12/31/2014

* Warrant Date 12/11/2013

Bill No. Sequence No.

000104 89

Page No.

1 of 1

MAKE CHECKS PAYABLE TO:

Patricia R Dashnaw, Tax Coll PO Box 306

West Valley, NY 14171

716-942-6016 ext 8

TO PAY IN PERSON

Ashford Community Center 9377 Route 240 West Valley Jan Tu/Th 8-5 W 5-7 Sat 9-11

Feb Tu 8-2 Th 12-5 Mar Tu 8-2 Th 12-5

Bly Steven C Bly Alison W 8976 Simmons Rd West Valley, NY 14171 SWIS S/B/L ADDRESS & LEGAL DESCRIPTION & CK DIGIT

29.001-2-18 042200

Address: 8976 Simmons Rd

Town of: Ashford

West Valley Central School:

NYS Tax & Finance School District Code:

28,000

62.00

45.161

210 - 1 Family Res Roll Sect. 1 Parcel Acreage: 0.80

Account No.

Bank Code

Estimated State Aid:

CNTY 19,991,024

TOWN 144,476

PROPERTY TAXPAYER'S BILL OF RIGHTS

The Total Assessed Value of this property is:

The Uniform Percentage of Value used to establish assessments in your municipality was: The assessor estimates the Full Market Value of this property as of July 1, 2012 was:

If you feel your assessment is too high, you have the right to seek a reduction in the future. For further information, please talk to your assessor or go to www.cattco.org/real_property. Please note that the period for filing complaints on the above assessment has passed.

Value Tax Purpose Full Value Estimate Value Exemption Exemption Tax Purpose Full Value Estimate

PROPERTY TAXES Taxing Purpose	Total Tax Levy	% Change From <u>Prior Year</u>	Taxable Assessed Value or Units	Rates per \$1000 or per Unit	Tax Amount	
County Tax - 2014	1,022,579	5.0	28,000.00	13.406789	375.39	
Medicaid	600,078	-2.0	28,000.00	7.867488	220.29	
Town Tax - 2014	414,872	36.5	28,000.00	5.419489	151.75	
West Valley Fire TOTAL	167,093	0.0	28,000.00	2.094571	58.65	
If 65 or over, and this is your primary	y residence, you may be					
eligible for a Sr. Citizen exemption. You must apply by 3/1.						

For more information, call your assessor at 716/942-6016 Town Clerk/Tax Collector Office has been moved to the Front of the building. Please use front door.

Property description(s): 29 05 06

PENALTY SCHEDULE	Penalty/Interest	Amount	nt <u>Total Due</u>		
Due By: 01/31/2014	0.00	806.08	806.08	J	
02/28/2014	8.06	806.08	814.14		
03/31/2014	16.12	806.08	822.20		

TOTAL TAXES DUE

\$806.08

Apply For Third Party Notification By: 11/30/2014

806.08

814.14

822.20

CHECK BOX [] AND RETURN ENTIRE BILL FOR RECEIPT

2014 TOWN & COUNTY TAXES RECEIVER'S STUB

Pay By: 01/31/2014 0.00

02/28/2014 8.06 03/31/2014 16.12

806.08 806.08 806.08 Bill No. 000104 042200 29.001-2-18

Bank Code

TOTAL TAXES DUE

\$806.08

Bly Steven C Bly Alison W 8976 Simmons Rd West Valley, NY 14171

Town of:

School:

Property Address:

Ashford

West Valley Central

8976 Simmons Rd



* For Fiscal Year 01/01/2014 to 12/31/2014

* Warrant Date 12/11/2013

Bill No. Sequence No.

000105 90 1 of 1

Page No.

MAKE CHECKS PAYABLE TO:

Patricia R Dashnaw, Tax Coll PO Box 306

West Valley, NY 14171

716-942-6016 ext 8

TO PAY IN PERSON

Ashford Community Center 9377 Route 240 West Valley Jan Tu/Th 8-5 W 5-7 Sat 9-11

Feb Tu 8-2 Th 12-5 Mar Tu 8-2 Th 12-5

Board Stanley M Board Patricia E 9218 Us Rte 219 West Valley, NY 14171 SWIS S/B/L ADDRESS & LEGAL DESCRIPTION & CK DIGIT

042200 28.007-1-4 Address: 9218 Us Rte 219

Town of: Ashford

School: West Valley Central

NYS Tax & Finance School District Code:

53,900

62.00

86,935

210 - 1 Family Res **Roll Sect.** 1 **Parcel Acreage:** 6.85

Account No. 0530

Bank Code

Estimated State Aid:

CNTY 19,991,024

TOWN 144,476

PROPERTY TAXPAYER'S BILL OF RIGHTS

The Total Assessed Value of this property is:

The **Uniform Percentage of Value** used to establish assessments in your municipality was:

The assessor estimates the **Full Market Value** of this property **as of July 1, 2012 was:**

If you feel your assessment is too high, you have the right to seek a reduction in the future. For further information, please talk to your assessor or go to www.cattco.org/real_property. Please note that the period for filing complaints

on the above assessment has passed.

Town Clerk/Tax Collector Office has been moved to the

Exemption	Value	Tax Purpose	Full Value Estimate	Exemption	Value	Tax Purpose	Full Value Estimate
Exchiption	v aruc	Tux Turpose	I dii value Estillate	Excliption	v aruc	Tax Turpose	Tull value Estillate

PROPERTY TAXE	<u>S</u>		% Change From	Taxable Assessed Value or Units	Rates per \$1000	
Taxing Purpose		Total Tax Levy	Prior Year	Tunus Tissessed (und of chills	or per Unit	Tax Amount
County Tax - 2014		1,022,579	5.0	53,900.00	13.406789	722.63
Medicaid		600,078	-2.0	53,900.00	7.867488	424.06
Town Tax - 2014		414,872	36.5	53,900.00	5.419489	292.11
West Valley Fire	TOTAL	167,093	0.0	53,900.00	2.094571	112.90
Ashford Light	TOTAL	2,311	0.0	1,500.00	.560332	0.84
If 65 or over, and this is your primary residence, you may be						
eligible for a Sr. Citi	zen exemptior	You must apply by 3/1.				
For more information	n, call your ass	sessor at 716/942-6016				

Property description(s): 54/62 05 06

Front of the building. Please use front door.

PENALTY SCHEDULE	Penalty/Interest	Amount	Total Due	TOTAL TAVECDIE
Due By: 01/31/2014	0.00	1,552.54	1,552.54	TOTAL TAXES DUE
02/28/2014	15.53	1,552.54	1,568.07	
03/31/2014	31.05	1,552.54	1,583.59	

\$1,552.54

Apply For Third Party Notification By: 11/30/2014

Taxes paid by _____CA CH

CHECK BOX [] AND RETURN ENTIRE BILL FOR RECEIPT

		2014 TOWN & 0	COUNTY TA	AXES		Bill No.	000105
Town of:	Ashford	RECEIVER'S	S STUB			042200	28.007-1-4
School:	West Valley Central	Pay By: 01/31/2014	0.00	1,552.54	1,552.54	Bank Code	
Property Address:	9218 Us Rte 219	02/28/2014	15.53	1,552.54	1,568.07	TOTAL T	AXES DUE
		03/31/2014	31.05	1,552.54	1,583.59		\$1,552.54

Board Stanley M Board Patricia E 9218 Us Rte 219 West Valley, NY 14171



* For Fiscal Year 01/01/2014 to 12/31/2014

* Warrant Date 12/11/2013

Bill No. Sequence No.

000106 91 1 of 1

Page No.

MAKE CHECKS PAYABLE TO:

Patricia R Dashnaw, Tax Coll PO Box 306

West Valley, NY 14171

716-942-6016 ext 8

TO PAY IN PERSON

Ashford Community Center 9377 Route 240 West Valley Jan Tu/Th 8-5 W 5-7 Sat 9-11

Feb Tu 8-2 Th 12-5 Mar Tu 8-2 Th 12-5

Boberg David E Boberg Diane F L/U Vanberkel 10921 Rte 240 West Valley, NY 14171 SWIS S/B/L ADDRESS & LEGAL DESCRIPTION & CK DIGIT

11.003-1-23 042200

Address: 10921 Nys Rte 240

Town of: Ashford

Griffith Institute School:

NYS Tax & Finance School District Code:

69,900

62.00

112,742

210 - 1 Family Res Roll Sect. 1 **Parcel Dimensions:** 150.00 X 225.00

Account No. 0214

Bank Code

Estimated State Aid:

CNTY 19,991,024

TOWN 144,476

PROPERTY TAXPAYER'S BILL OF RIGHTS

The Total Assessed Value of this property is:

The Uniform Percentage of Value used to establish assessments in your municipality was:

The assessor estimates the Full Market Value of this property as of July 1, 2012 was:

If you feel your assessment is too high, you have the right to seek a reduction in the future. For further information, please talk to your assessor or go to www.cattco.org/real_property. Please note that the period for filing complaints

on the above assessment has passed.

Value Tax Purpose Full Value Estimate Value Exemption Exemption Tax Purpose Full Value Estimate

PROPERTY TAXES		% Change From	Taxable Assessed Value or Units	Rates per \$1000	
Taxing Purpose	Total Tax Levy	Prior Year		or per Unit	Tax Amount
County Tax - 2014	1,022,579	5.0	69,900.00	13.406789	937.13
Medicaid	600,078	-2.0	69,900.00	7.867488	549.94
Town Tax - 2014	414,872	36.5	69,900.00	5.419489	378.82
West Valley Fire TOTAL	167,093	0.0	69,900.00	2.094571	146.41
If 65 or over, and this is your primary	y residence, you may be				
11 11 1 0 0 01.1	1 1 2/1				

eligible for a Sr. Citizen exemption. You must apply by 3/1. For more information, call your assessor at 716/942-6016 Town Clerk/Tax Collector Office has been moved to the Front of the building. Please use front door.

Property description(s): 58 06 06

PENALTY SCHEDULE	Penalty/Interest	Amount	Total Due	TOTAL TAXES
Due By: 01/31/2014	0.00	2,012.30	2,012.30	TOTAL TAXES
02/28/2014	20.12	2,012.30	2,032.42	
03/31/2014	40.25	2,012.30	2,052.55	

\$2,012.30

Apply For Third Party Notification By: 11/30/2014

DUE

2,032.42

2,052.55

CHECK BOX [] AND RETURN ENTIRE BILL FOR RECEIPT

2014 TOWN & COUNTY TAXES

RECEIVER'S STUB

Pay By: 01/31/2014 02/28/2014

03/31/2014

20.12 2,012.30 40.25 2,012.30 Bill No. 042200

000106 11.003-1-23

Bank Code 0.00 2.012.30 2.012.30

> TOTAL TAXES DUE \$2,012.30

Boberg David E Boberg Diane F L/U Vanberkel 10921 Rte 240 West Valley, NY 14171

Town of:

School:

Property Address:

Ashford

Griffith Institute

10921 Nys Rte 240



* For Fiscal Year 01/01/2014 to 12/31/2014

* Warrant Date 12/11/2013

Bill No. Sequence No. Page No.

000107

92 1 of 1

MAKE CHECKS PAYABLE TO:

Patricia R Dashnaw, Tax Coll PO Box 306

West Valley, NY 14171

716-942-6016 ext 8

TO PAY IN PERSON

Ashford Community Center 9377 Route 240 West Valley Jan Tu/Th 8-5 W 5-7 Sat 9-11

Feb Tu 8-2 Th 12-5 Mar Tu 8-2 Th 12-5

Boberg Elton L Boberg Ruth E 9972 Burns Hill Rd West Valley, NY 14171 SWIS S/B/L ADDRESS & LEGAL DESCRIPTION & CK DIGIT

20.004-1-3.2 042200 Address: Burns Hill Rd Town of: Ashford

West Valley Central School:

NYS Tax & Finance School District Code:

2,100

62.00

3,387

314 - Rural vac<10 Roll Sect. 1

2.65

Parcel Acreage: Account No.

Estimated State Aid:

Bank Code

CNTY 19,991,024

TOWN 144,476

PROPERTY TAXPAYER'S BILL OF RIGHTS

The Total Assessed Value of this property is:

The Uniform Percentage of Value used to establish assessments in your municipality was:

The assessor estimates the Full Market Value of this property as of July 1, 2012 was:

If you feel your assessment is too high, you have the right to seek a reduction in the future. For further information, please talk to your assessor or go to www.cattco.org/real_property. Please note that the period for filing complaints

on the above assessment has passed.

Town Clerk/Tax Collector Office has been moved to the

Front of the building. Please use front door.

Value Tax Purpose Full Value Estimate Value Exemption Exemption Tax Purpose Full Value Estimate

PROPERTY TAXES		% Change From	Taxable Assessed Value or Units	Rates per \$1000	
Taxing Purpose	Total Tax Levy	Prior Year		or per Unit	Tax Amount
County Tax - 2014	1,022,579	5.0	2,100.00	13.406789	28.15
Medicaid	600,078	-2.0	2,100.00	7.867488	16.52
Town Tax - 2014	414,872	36.5	2,100.00	5.419489	11.38
West Valley Fire TOTAL	167,093	0.0	2,100.00	2.094571	4.40
If 65 or over, and this is your primary residence, you may be					
eligible for a Sr. Citizen exemp	otion. You must apply by 3/1.				
For more information, call you	r assessor at 716/942-6016				

Property description(s): 16 05 06

PENALTY SCHEDULE	Penalty/Interest	Amount	Total Due
Due By: 01/31/2014	0.00	60.45	60.45
02/28/2014	0.60	60.45	61.05
03/31/2014	1.21	60.45	61.66

TOTAL TAXES DUE

1.21

\$60.45

000107

\$60.45

042200 20.004-1-3.2

TOTAL TAXES DUE

Apply For Third Party Notification By: 11/30/2014

Bill No.

Bank Code

61.66

CHECK BOX [] AND RETURN ENTIRE BILL FOR RECEIPT

2014 TOWN & COUNTY TAXES RECEIVER'S STUB Ashford Town of: Pay By: 01/31/2014 0.00 60.45 60.45 School: West Valley Central 02/28/2014 0.60 60.45 61.05 Property Address: Burns Hill Rd

03/31/2014

Boberg Elton L Boberg Ruth E 9972 Burns Hill Rd West Valley, NY 14171



60.45

* For Fiscal Year 01/01/2014 to 12/31/2014

Bill No. Sequence No.

20.75

Page No.

MAKE CHECKS PAYABLE TO:

* Warrant Date 12/11/2013

Patricia R Dashnaw, Tax Coll PO Box 306

West Valley, NY 14171

716-942-6016 ext 8

TO PAY IN PERSON

Ashford Community Center 9377 Route 240 West Valley Jan Tu/Th 8-5 W 5-7 Sat 9-11

Feb Tu 8-2 Th 12-5 Mar Tu 8-2 Th 12-5

Boberg Elton L Boberg Ruth E 9972 Burns Hill Rd West Valley, NY 14171 SWIS S/B/L ADDRESS & LEGAL DESCRIPTION & CK DIGIT

20.004-1-10.2 042200

Address: 9972 Burns Hill Rd

Town of: Ashford

West Valley Central School:

NYS Tax & Finance School District Code:

110,100

177.581

62.00

240 - Rural res Roll Sect. 1

Parcel Acreage:

Estimated State Aid:

Account No. 0931

Bank Code

CNTY 19,991,024

TOWN 144,476

Full Value Estimate

PROPERTY TAXPAYER'S BILL OF RIGHTS

The Total Assessed Value of this property is:

Town Clerk/Tax Collector Office has been moved to the

Front of the building. Please use front door.

The Uniform Percentage of Value used to establish assessments in your municipality was:

The assessor estimates the Full Market Value of this property as of July 1, 2012 was:

If you feel your assessment is too high, you have the right to seek a reduction in the future. For further information, please talk to your assessor or go to www.cattco.org/real_property. Please note that the period for filing complaints on the above assessment has passed.

Value Tax Purpose Full Value Estimate Value Exemption Exemption Tax Purpose

7,440 COUNTY/TOWN Wvet C/t 12,000

PROPERTY TAXES Taxing Purpose	Total Tax Levy	% Change From <u>Prior Year</u>	Taxable Assessed Value or Units	Rates per \$1000 or per Unit	Tax Amount
County Tax - 2014	1,022,579	5.0	102,660.00	13.406789	1,376.34
Medicaid	600,078	-2.0	102,660.00	7.867488	807.68
Town Tax - 2014	414,872	36.5	102,660.00	5.419489	556.36
West Valley Fire TOTAL	167,093	0.0	110,100.00	2.094571	230.61
If 65 or over, and this is your primary residence, you may be					
eligible for a Sr. Citizen exemption. You must apply by 3/1.					
For more information, call your asse	essor at 716/942-6016				

Property description(s): 16 05 06

PENALTY SCHEDULE	Penalty/Interest	Amount	Total Due
Due By: 01/31/2014	0.00	2,970.99	2,970.99
02/28/2014	29.71	2,970.99	3,000.70
03/31/2014	59.42	2,970.99	3.030.41

TOTAL TAXES DUE

\$2,970.99

Apply For Third Party Notification By: 11/30/2014

CHECK BOX [] AND RETURN ENTIRE BILL FOR RECEIPT

Bill No. 000108 2014 TOWN & COUNTY TAXES 042200 20.004-1-10.2 RECEIVER'S STUB Ashford Town of: Pay By: 01/31/2014 **Bank Code** 0.00 2,970.99 2,970,99 School: West Valley Central 02/28/2014 29.71 2,970.99 3,000.70 Property Address: 9972 Burns Hill Rd TOTAL TAXES DUE 03/31/2014 59.42 2,970.99 3,030.41 \$2,970.99

Boberg Elton L Boberg Ruth E 9972 Burns Hill Rd West Valley, NY 14171



* For Fiscal Year 01/01/2014 to 12/31/2014

* Warrant Date 12/11/2013

Bill No. Sequence No.

000109 94

Page No.

1 of 1

MAKE CHECKS PAYABLE TO:

Patricia R Dashnaw, Tax Coll PO Box 306

West Valley, NY 14171

716-942-6016 ext 8

TO PAY IN PERSON

Ashford Community Center 9377 Route 240 West Valley Jan Tu/Th 8-5 W 5-7 Sat 9-11 Feb Tu 8-2 Th 12-5

Mar Tu 8-2 Th 12-5

Boberg Elton L Boberg Ruth E 9972 Burns Hill Rd West Valley, NY 14171

SWIS S/B/L ADDRESS & LEGAL DESCRIPTION & CK DIGIT

20.004-1-10.11 042200 Address: Burns Hill Rd Town of: Ashford

West Valley Central School:

NYS Tax & Finance School District Code:

7,800

62.00

12.581

321 - Abandoned ag Roll Sect. 1

15.80

Parcel Acreage:

Account No.

Estimated State Aid:

Bank Code

CNTY 19,991,024

TOWN 144,476

PROPERTY TAXPAYER'S BILL OF RIGHTS

The Total Assessed Value of this property is:

Town Clerk/Tax Collector Office has been moved to the

Front of the building. Please use front door.

The Uniform Percentage of Value used to establish assessments in your municipality was: The assessor estimates the Full Market Value of this property as of July 1, 2012 was:

If you feel your assessment is too high, you have the right to seek a reduction in the future. For further information, please talk to your assessor or go to www.cattco.org/real_property. Please note that the period for filing complaints on the above assessment has passed.

Value Tax Purpose Full Value Estimate Value Exemption Exemption Tax Purpose Full Value Estimate

PROPERTY TAXES		% Change From	Taxable Assessed Value or Units	Rates per \$1000	
Taxing Purpose	Total Tax Levy	Prior Year	Tunus Tabbesseu Vunue of Chins	or per Unit	Tax Amount
County Tax - 2014	1,022,579	5.0	7,800.00	13.406789	104.57
Medicaid	600,078	-2.0	7,800.00	7.867488	61.37
Town Tax - 2014	414,872	36.5	7,800.00	5.419489	42.27
West Valley Fire TOTA	AL 167,093	0.0	7,800.00	2.094571	16.34
If 65 or over, and this is your primary residence, you may be					
eligible for a Sr. Citizen exer	nption. You must apply by 3/1.				
For more information, call yo	our assessor at 716/942-6016				

Property description(s): 97 BOR

PENALTY SCHEDULE	renaity/interest	Amount	Total Due
Due By: 01/31/2014	0.00	224.55	224.55
02/28/2014	2.25	224.55	226.80
03/31/2014	4.49	224.55	229.04

TOTAL TAXES DUE

\$224.55

Apply For Third Party Notification By: 11/30/2014

CHECK BOX [] AND RETURN ENTIRE BILL FOR RECEIPT

Bill No. 000109 2014 TOWN & COUNTY TAXES 042200 20.004-1-10.11 RECEIVER'S STUB Ashford Town of: Pay By: 01/31/2014 **Bank Code** 0.00 224.55 224.55 School: West Valley Central 02/28/2014 2.25 224.55 226.80 Property Address: Burns Hill Rd TOTAL TAXES DUE 03/31/2014 4.49 224.55 229.04 \$224.55

Boberg Elton L Boberg Ruth E 9972 Burns Hill Rd West Valley, NY 14171



* For Fiscal Year 01/01/2014 to 12/31/2014

* Warrant Date 12/11/2013

Bill No. Sequence No.

000110 95 1 of 1

Page No.

MAKE CHECKS PAYABLE TO:

Patricia R Dashnaw, Tax Coll

PO Box 306 West Valley, NY 14171

716-942-6016 ext 8

TO PAY IN PERSON

Ashford Community Center 9377 Route 240 West Valley Jan Tu/Th 8-5 W 5-7 Sat 9-11

Feb Tu 8-2 Th 12-5 Mar Tu 8-2 Th 12-5

Boberg Eric L Boberg Kathryn A 5321 Depot St West Valley, NY 14171 SWIS S/B/L ADDRESS & LEGAL DESCRIPTION & CK DIGIT

20.004-1-4 042200 Address: Burns Hill Rd Town of: Ashford

West Valley Central School:

NYS Tax & Finance School District Code: 322 - Rural vac>10 Roll Sect. 1

Parcel Acreage: 18.05

18,800

62.00

30.323

Account No.

Bank Code

Estimated State Aid:

CNTY 19,991,024

TOWN 144,476

PROPERTY TAXPAYER'S BILL OF RIGHTS

The Total Assessed Value of this property is:

The Uniform Percentage of Value used to establish assessments in your municipality was: The assessor estimates the Full Market Value of this property as of July 1, 2012 was:

If you feel your assessment is too high, you have the right to seek a reduction in the future. For further information, please talk to your assessor or go to www.cattco.org/real_property. Please note that the period for filing complaints on the above assessment has passed.

Value Tax Purpose Full Value Estimate Value Exemption Exemption Tax Purpose Full Value Estimate

PROPERTY TAXES Taxing Purpose	<u>s</u>	<u>Total Tax Levy</u>	% Change From <u>Prior Year</u>	Taxable Assessed Value or Units	Rates per \$1000 or per Unit	Tax Amount
County Tax - 2014		1,022,579	5.0	18,800.00	13.406789	252.05
Medicaid		600,078	-2.0	18,800.00	7.867488	147.91
Town Tax - 2014		414,872	36.5	18,800.00	5.419489	101.89
West Valley Fire	TOTAL	167,093	0.0	18,800.00	2.094571	39.38
If 65 or over, and this is your primary residence, you may be						
eligible for a Sr. Citizen exemption. You must apply by 3/1.						
For more information	, call your ass	sessor at 716/942-6016				

Property description(s): 16

Front of the building. Please use front door.

Town Clerk/Tax Collector Office has been moved to the

PENALTY SCHEDULE	Penaity/Interest	<u>Amount</u>	Total Due
Due By: 01/31/2014	0.00	541.23	541.23
02/28/2014	5.41	541.23	546.64
03/31/2014	10.82	541.23	552.05

TOTAL TAXES DUE

\$541.23

Apply For Third Party Notification By: 11/30/2014

CHECK BOX [] AND RETURN ENTIRE BILL FOR RECEIPT

Bill No. 000110 2014 TOWN & COUNTY TAXES 042200 RECEIVER'S STUB 20.004-1-4 Ashford Town of: Pay By: 01/31/2014 **Bank Code** 0.00 541.23 541.23 School: West Valley Central 02/28/2014 5.41 541.23 546.64 Property Address: Burns Hill Rd TOTAL TAXES DUE 03/31/2014 10.82 541.23 552.05 \$541.23

Boberg Eric L Boberg Kathryn A 5321 Depot St West Valley, NY 14171



* For Fiscal Year 01/01/2014 to 12/31/2014

* Warrant Date 12/11/2013

Bill No. Sequence No.

3.90

000111 96

Page No.

1 of 1

MAKE CHECKS PAYABLE TO:

Patricia R Dashnaw, Tax Coll PO Box 306

West Valley, NY 14171

716-942-6016 ext 8

TO PAY IN PERSON

Ashford Community Center 9377 Route 240 West Valley Jan Tu/Th 8-5 W 5-7 Sat 9-11 Feb Tu 8-2 Th 12-5

Mar Tu 8-2 Th 12-5

Boberg Gregory E 9906 Burns Hill Rd West Valley, NY 14171

SWIS S/B/L ADDRESS & LEGAL DESCRIPTION & CK DIGIT

20.004-1-10.1 042200

Address: 9906 Burns Hill Rd

Town of: Ashford

West Valley Central School:

NYS Tax & Finance School District Code:

210 - 1 Family Res Roll Sect. 1

Parcel Acreage: Account No.

Bank Code

CNTY 19,991,024 **Estimated State Aid:**

78,700

62.00

126,935

TOWN 144,476

PROPERTY TAXPAYER'S BILL OF RIGHTS

The Total Assessed Value of this property is:

The Uniform Percentage of Value used to establish assessments in your municipality was: The assessor estimates the Full Market Value of this property as of July 1, 2012 was:

If you feel your assessment is too high, you have the right to seek a reduction in the future. For further information, please talk to your assessor or go to www.cattco.org/real_property. Please note that the period for filing complaints on the above assessment has passed.

Value Tax Purpose Full Value Estimate Value Exemption Exemption Tax Purpose Full Value Estimate

PROPERTY TAXES Taxing Purpose	<u>Total Tax Levy</u>	% Change From <u>Prior Year</u>	Taxable Assessed Value or Units	Rates per \$1000 or per Unit	Tax Amount
County Tax - 2014	1,022,579	5.0	78,700.00	13.406789	1,055.11
Medicaid	600,078	-2.0	78,700.00	7.867488	619.17
Town Tax - 2014	414,872	36.5	78,700.00	5.419489	426.51
West Valley Fire TOT	AL 167,093	0.0	78,700.00	2.094571	164.84
If 65 or over, and this is your primary residence, you may be					
eligible for a Sr. Citizen exemption. You must apply by 3/1.					
For more information, call y	our assessor at 716/942-6016				

Property description(s): 16 05 06 BAR 2007

Town Clerk/Tax Collector Office has been moved to the

Front of the building. Please use front door.

Penalty/Interest	<u>Amount</u>	Total Due
0.00	2,265.63	2,265.63
22.66	2,265.63	2,288.29
45.31	2,265.63	2,310.94
	22.66	0.00 2,265.63 22.66 2,265.63

TOTAL TAXES DUE

\$2,265.63

Apply For Third Party Notification By: 11/30/2014

CHECK BOX [] AND RETURN ENTIRE BILL FOR RECEIPT

Bill No. 000111 2014 TOWN & COUNTY TAXES 042200 20.004-1-10.1 RECEIVER'S STUB Town of: Ashford Pay By: 01/31/2014 **Bank Code** 0.00 2,265,63 2,265,63 School: West Valley Central 02/28/2014 22.66 2,265.63 2,288.29 Property Address: 9906 Burns Hill Rd TOTAL TAXES DUE 03/31/2014 45.31 2,265.63 2,310.94 \$2,265.63

Boberg Gregory E 9906 Burns Hill Rd West Valley, NY 14171



* For Fiscal Year 01/01/2014 to 12/31/2014

* Warrant Date 12/11/2013

Bill No. Sequence No. Page No.

000112 97

1 of 1

SWIS S/B/L ADDRESS & LEGAL DESCRIPTION & CK DIGIT

MAKE CHECKS PAYABLE TO: Patricia R Dashnaw, Tax Coll

PO Box 306 West Valley, NY 14171

716-942-6016 ext 8

Ashford Community Center 9377 Route 240 West Valley Jan Tu/Th 8-5 W 5-7 Sat 9-11 Feb Tu 8-2 Th 12-5

TO PAY IN PERSON

Mar Tu 8-2 Th 12-5

Boberg James P Boberg Carolyn J 5687 Heinz Rd West Valley, NY 14171

20.001-1-3.5 042200 Address: 5687 Heinz Rd Town of: Ashford

West Valley Central School:

NYS Tax & Finance School District Code: 240 - Rural res Roll Sect. 1

120,000

62.00

Parcel Acreage: 50.20

Account No.

Bank Code

Estimated State Aid:

CNTY 19,991,024

TOWN 144,476

PROPERTY TAXPAYER'S BILL OF RIGHTS

The Total Assessed Value of this property is:

The Uniform Percentage of Value used to establish assessments in your municipality was: The assessor estimates the Full Market Value of this property as of July 1, 2012 was:

193.548 If you feel your assessment is too high, you have the right to seek a reduction in the future. For further information, please talk to your assessor or go to www.cattco.org/real_property. Please note that the period for filing complaints

on the above assessment has passed.

Value Tax Purpose Full Value Estimate Value Exemption Exemption Tax Purpose Full Value Estimate Cw_15_vet/ 7,440 COUNTY/TOWN 12,000

PROPERTY TAXES <u>Taxing Purpose</u>	Total Tax Levy	% Change From <u>Prior Year</u>	Taxable Assessed Value or Units	Rates per \$1000 or per Unit	Tax Amount
County Tax - 2014	1,022,579	5.0	112,560.00	13.406789	1,509.07
Medicaid	600,078	-2.0	112,560.00	7.867488	885.56
Town Tax - 2014	414,872	36.5	112,560.00	5.419489	610.02
West Valley Fire TOTAL	167,093	0.0	120,000.00	2.094571	251.35
If 65 or over, and this is your primar	ry residence, you may be				
1: 11.1 C C C'.: .:	37 4 1 1 2/1				

eligible for a Sr. Citizen exemption. You must apply by 3/1. For more information, call your assessor at 716/942-6016 Town Clerk/Tax Collector Office has been moved to the Front of the building. Please use front door.

Property description(s): 50 06 06

PENALTY SCHEDULE	Penalty/Interest	<u>Amount</u>	Total Due	n
Due By: 01/31/2014	0.00	3,256.00	3,256.00	J
02/28/2014	32.56	3,256.00	3,288.56	
03/31/2014	65.12	3,256.00	3,321.12	

TOTAL TAXES DUE

\$3,256.00

Apply For Third Party Notification By: 11/30/2014

CHECK BOX [] AND RETURN ENTIRE BILL FOR RECEIPT

2014 TOWN & COUNTY TAXES RECEIVER'S STUB

Pay By: 01/31/2014 0.00 3,256.00 3.256.00 02/28/2014 32.56 3,256.00 3,288.56 03/31/2014 65.12 3,321.12 3,256.00

Bill No. 000112 042200 20.001-1-3.5

Bank Code

TOTAL TAXES DUE \$3,256.00

Boberg James P Boberg Carolyn J 5687 Heinz Rd West Valley, NY 14171

Town of:

School:

Property Address:

Ashford

West Valley Central

5687 Heinz Rd



* For Fiscal Year 01/01/2014 to 12/31/2014

* Warrant Date 12/11/2013

Bill No. Sequence No.

2.95

000113 98

Page No.

1 of 1

MAKE CHECKS PAYABLE TO:

Patricia R Dashnaw, Tax Coll PO Box 306

West Valley, NY 14171 716-942-6016 ext 8

TO PAY IN PERSON

Ashford Community Center 9377 Route 240 West Valley Jan Tu/Th 8-5 W 5-7 Sat 9-11

Feb Tu 8-2 Th 12-5 Mar Tu 8-2 Th 12-5

Boccolucci Paul 10155 Us Rte 219 West Valley, NY 14171 SWIS S/B/L ADDRESS & LEGAL DESCRIPTION & CK DIGIT

19.002-1-4.16 042200 Address: 10155 Us Rte 219

Town of: Ashford

West Valley Central School:

NYS Tax & Finance School District Code:

86,600

62.00

139,677

482 - Det row bldg Roll Sect. 1

Parcel Acreage:

Account No.

Estimated State Aid:

Bank Code

CNTY 19,991,024

TOWN 144,476

Tax Amount 1,161.03 681.32 469.33 2,881.71 181.39

** Prior Taxes Due **

PROPERTY TAXPAYER'S BILL OF RIGHTS

The Total Assessed Value of this property is:

The Uniform Percentage of Value used to establish assessments in your municipality was:

12/10/12. For payment information contact the County Treasurers

Office at 716/701-3296 or 716/938-2290.

The assessor estimates the Full Market Value of this property as of July 1, 2012 was:

If you feel your assessment is too high, you have the right to seek a reduction in the future. For further information, please talk to your assessor or go to www.cattco.org/real_property. Please note that the period for filing complaints on the above assessment has passed.

Value Tax Purpose Full Value Estimate Value Exemption Exemption Tax Purpose Full Value Estimate

PROPERTY TAXES <u>Taxing Purpose</u>	Total Tax Levy	% Change From <u>Prior Year</u>	Taxable Assessed Value or Units	Rates per \$1000 or per Unit	
County Tax - 2014	1,022,579	5.0	86,600.00	13.406789	
Medicaid	600,078	-2.0	86,600.00	7.867488	
Town Tax - 2014	414,872	36.5	86,600.00	5.419489	
School Relevy					
West Valley Fire TOTA	L 167,093	0.0	86,600.00	2.094571	
If 65 or over, and this is your	primary residence, you may be				
eligible for a Sr. Citizen exem	nption. You must apply by 3/1.				
For more information, call yo	For more information, call your assessor at 716/942-6016				
Town Clerk/Tax Collector Office has been moved to the					
Front of the building. Please u	use front door.				
Taxes from one or more prior	levies remain due and owing as of	f			

PENALTY SCHEDULE	Penalty/Interest	Amount	Total Due	TOTAL TAXES DUE	\$5,374.78
Due By: 01/31/2014	0.00	5,374.78	5,374.78	IUIAL IAAES DUE	\$5,574.70
02/28/2014	53.75	5,374.78	5,428.53		
03/31/2014	107.50	5.374.78	5.482.28		

Apply For Third Party Notification By: 11/30/2014

CHECK BOX [] AND RETURN ENTIRE BILL FOR RECEIPT

Bill No. 000113 2014 TOWN & COUNTY TAXES 042200 19.002-1-4.16 RECEIVER'S STUB Ashford Town of: Pay By: 01/31/2014 **Bank Code** 0.00 5,374,78 5,374.78 School: West Valley Central 02/28/2014 53.75 5,374.78 5,428.53 Property Address: 10155 Us Rte 219 TOTAL TAXES DUE 03/31/2014 107.50 5,374.78 5,482.28 \$5,374.78

Boccolucci Paul 10155 Us Rte 219 West Valley, NY 14171



* For Fiscal Year 01/01/2014 to 12/31/2014

* Warrant Date 12/11/2013

Bill No. Sequence No.

000114

Page No.

99 1 of 1

MAKE CHECKS PAYABLE TO:

Patricia R Dashnaw, Tax Coll PO Box 306

West Valley, NY 14171

716-942-6016 ext 8

TO PAY IN PERSON

Ashford Community Center 9377 Route 240 West Valley Jan Tu/Th 8-5 W 5-7 Sat 9-11

Feb Tu 8-2 Th 12-5 Mar Tu 8-2 Th 12-5

Bock Gregory M Bock Beth Ann 10574 Nys Rte 240 West Valley, NY 14171 SWIS S/B/L ADDRESS & LEGAL DESCRIPTION & CK DIGIT

11.003-2-13.1 042200 Address: Nys Rte 240

Town of: Ashford

School: West Valley Central

NYS Tax & Finance School District Code: Roll Sect. 1

314 - Rural vac<10 Parcel Acreage: 2.60

5,300

62.00

8.548

Account No.

Bank Code

Estimated State Aid:

CNTY 19,991,024

TOWN 144,476

PROPERTY TAXPAYER'S BILL OF RIGHTS

The Total Assessed Value of this property is:

Town Clerk/Tax Collector Office has been moved to the

Front of the building. Please use front door.

The Uniform Percentage of Value used to establish assessments in your municipality was:

The assessor estimates the Full Market Value of this property as of July 1, 2012 was:

If you feel your assessment is too high, you have the right to seek a reduction in the future. For further information, please talk to your assessor or go to www.cattco.org/real_property. Please note that the period for filing complaints on the above assessment has passed.

Value Tax Purpose Full Value Estimate Value Exemption Exemption Tax Purpose Full Value Estimate

PROPERTY TAXES		% Change From	Taxable Assessed Value or Units	Rates per \$1000		
Taxing Purpose	Total Tax Levy	Prior Year		or per Unit	Tax Amount	
County Tax - 2014	1,022,579	5.0	5,300.00	13.406789	71.06	
Medicaid	600,078	-2.0	5,300.00	7.867488	41.70	
Town Tax - 2014	414,872	36.5	5,300.00	5.419489	28.72	
West Valley Fire TOT	TAL 167,093	0.0	5,300.00	2.094571	11.10	
If 65 or over, and this is your primary residence, you may be						
eligible for a Sr. Citizen exemption. You must apply by 3/1.						
For more information, call y	your assessor at 716/942-6016					

Property description(s): 57 06 06

PENALTY SCHEDULE	Penalty/Interest	Amount	Total Due
Due By: 01/31/2014	0.00	152.58	152.58
02/28/2014	1.53	152.58	154.11
03/31/2014	3.05	152.58	155.63

TOTAL TAXES DUE

\$152.58

Apply For Third Party Notification By: 11/30/2014

CHECK BOX [] AND RETURN ENTIRE BILL FOR RECEIPT

Bill No. 000114 2014 TOWN & COUNTY TAXES 042200 11.003-2-13.1 RECEIVER'S STUB Ashford Town of: Pay By: 01/31/2014 **Bank Code** 0.00 152.58 152.58 School: West Valley Central 02/28/2014 1.53 152.58 154.11 Property Address: Nys Rte 240 TOTAL TAXES DUE 03/31/2014 3.05 152.58 155.63 \$152.58

Bock Gregory M Bock Beth Ann 10574 Nvs Rte 240 West Valley, NY 14171



* For Fiscal Year 01/01/2014 to 12/31/2014

* Warrant Date 12/11/2013

Bill No. Sequence No.

51.60

000115

Page No.

100 1 of 1

MAKE CHECKS PAYABLE TO:

Patricia R Dashnaw, Tax Coll PO Box 306

716-942-6016 ext 8

West Valley, NY 14171

TO PAY IN PERSON Ashford Community Center

9377 Route 240 West Valley Jan Tu/Th 8-5 W 5-7 Sat 9-11

Feb Tu 8-2 Th 12-5

Mar Tu 8-2 Th 12-5

Bock Gregory M Bock Beth Ann 10574 Rte 240

West Valley, NY 14171

SWIS S/B/L ADDRESS & LEGAL DESCRIPTION & CK DIGIT

11.003-2-13.2 042200

Address: 10574 Nys Rte 240

Town of: Ashford

School: West Valley Central

NYS Tax & Finance School District Code:

240 - Rural res Roll Sect. 1

Parcel Acreage: 1162

Account No.

Bank Code

CNTY 19,991,024 **Estimated State Aid:** 97,500

62.00

TOWN 144,476

PROPERTY TAXPAYER'S BILL OF RIGHTS

The Total Assessed Value of this property is:

The Uniform Percentage of Value used to establish assessments in your municipality was:

The assessor estimates the Full Market Value of this property as of July 1, 2012 was:

157.258 If you feel your assessment is too high, you have the right to seek a reduction in the future. For further information, please talk to your assessor or go to www.cattco.org/real_property. Please note that the period for filing complaints

on the above assessment has passed.

Value Tax Purpose Full Value Estimate Value Exemption Exemption Tax Purpose Full Value Estimate

PROPERTY TAXE Taxing Purpose	<u> </u>	Total Tax Levy	% Change From <u>Prior Year</u>	Taxable Assessed Value or Units	Rates per \$1000 or per Unit	Tax Amount	
County Tax - 2014		1,022,579	5.0	97,500.00	13.406789	1,307.16	
Medicaid		600,078	-2.0	97,500.00	7.867488	767.08	
Town Tax - 2014		414,872	36.5	97,500.00	5.419489	528.40	
West Valley Fire	TOTAL	167,093	0.0	97,500.00	2.094571	204.22	
If 65 or over, and this is your primary residence, you may be							

eligible for a Sr. Citizen exemption. You must apply by 3/1. For more information, call your assessor at 716/942-6016 Town Clerk/Tax Collector Office has been moved to the Front of the building. Please use front door.

Property description(s): 57 06 06

Penaity/Interest	Amount	1 otai Due
0.00	2,806.86	2,806.86
28.07	2,806.86	2,834.93
56.14	2,806.86	2,863.00
	0.00 28.07	0.00 2,806.86 28.07 2,806.86

TOTAL TAXES DUE

\$2,806.86

000115

\$2,806.86

042200 11.003-2-13.2

TOTAL TAXES DUE

Bill No.

Bank Code

Apply For Third Party Notification By: 11/30/2014

CHECK BOX [] AND RETURN ENTIRE BILL FOR RECEIPT

2014 TOWN & COUNTY TAXES RECEIVER'S STUB

Pay By: 01/31/2014 0.00 2,806.86

2,806.86 02/28/2014 28.07 2,806.86 2,834.93 03/31/2014 2,806.86 2,863.00 56.14

Bock Gregory M Bock Beth Ann 10574 Rte 240 West Valley, NY 14171

Town of:

School:

Property Address:

Ashford

West Valley Central

10574 Nys Rte 240



* For Fiscal Year 01/01/2014 to 12/31/2014

* Warrant Date 12/11/2013

Bill No. Sequence No.

000116 101

Page No.

1 of 1

MAKE CHECKS PAYABLE TO:

Patricia R Dashnaw, Tax Coll PO Box 306

716-942-6016 ext 8

West Valley, NY 14171

TO PAY IN PERSON

Ashford Community Center 9377 Route 240 West Valley Jan Tu/Th 8-5 W 5-7 Sat 9-11 Feb Tu 8-2 Th 12-5 Mar Tu 8-2 Th 12-5

Boehm Carl H Boehm Mary L 6807 Woodside Pl Niagara Falls, NY 14304

SWIS S/B/L ADDRESS & LEGAL DESCRIPTION & CK DIGIT

29.003-1-22.2 042200 Address: Hebdon Rd Town of: Ashford

West Valley Central School:

NYS Tax & Finance School District Code:

210 - 1 Family Res Roll Sect. 1 7.00

Parcel Acreage: Account No.

Bank Code

CNTY 19,991,024 **Estimated State Aid:** 63,600

62.00

102,581

TOWN 144,476

PROPERTY TAXPAYER'S BILL OF RIGHTS

The Total Assessed Value of this property is:

Town Clerk/Tax Collector Office has been moved to the

Front of the building. Please use front door.

The Uniform Percentage of Value used to establish assessments in your municipality was: The assessor estimates the Full Market Value of this property as of July 1, 2012 was:

If you feel your assessment is too high, you have the right to seek a reduction in the future. For further information, please talk to your assessor or go to www.cattco.org/real_property. Please note that the period for filing complaints on the above assessment has passed.

Value Tax Purpose Full Value Estimate Value Exemption Exemption Tax Purpose Full Value Estimate

PROPERTY TAXES		% Change From	Taxable Assessed Value or Units	Rates per \$1000		
Taxing Purpose	Total Tax Levy	Prior Year		or per Unit	Tax Amount	
County Tax - 2014	1,022,579	5.0	63,600.00	13.406789	852.67	
Medicaid	600,078	-2.0	63,600.00	7.867488	500.37	
Town Tax - 2014	414,872	36.5	63,600.00	5.419489	344.68	
West Valley Fire TOTA	L 167,093	0.0	63,600.00	2.094571	133.21	
If 65 or over, and this is your primary residence, you may be						
eligible for a Sr. Citizen exemption. You must apply by 3/1.						
For more information, call you	r assessor at 716/942-6016					

Property description(s): 36 05 06

PENALI	Y SCHEDULE	Penaity/Interest	<u>Amount</u>	Total Due
Due By:	01/31/2014	0.00	1,830.93	1,830.93
	02/28/2014	18.31	1,830.93	1,849.24
	03/31/2014	36.62	1,830.93	1,867.55

TOTAL TAXES DUE

36.62

\$1,830.93

Apply For Third Party Notification By: 11/30/2014

1,867.55

CHECK BOX [] AND RETURN ENTIRE BILL FOR RECEIPT

2014 TOWN & COUNTY TAXES RECEIVER'S STUB Ashford Town of: Pay By: 01/31/2014 0.00 1.830.93 1.830.93 School: West Valley Central 02/28/2014 18.31 1,830.93 1,849.24 Property Address: Hebdon Rd

03/31/2014

Boehm Carl H Boehm Mary L 6807 Woodside Pl Niagara Falls, NY 14304



1,830.93

Bill No. 000116 042200 29.003-1-22.2

Bank Code

TOTAL TAXES DUE

\$1,830.93

* For Fiscal Year 01/01/2014 to 12/31/2014

* Warrant Date 12/11/2013

Bill No. Sequence No.

000117 102

Roll Sect. 1

Page No.

1 of 1

MAKE CHECKS PAYABLE TO:

Patricia R Dashnaw, Tax Coll PO Box 306

West Valley, NY 14171

716-942-6016 ext 8

TO PAY IN PERSON

Ashford Community Center 9377 Route 240 West Valley Jan Tu/Th 8-5 W 5-7 Sat 9-11 Feb Tu 8-2 Th 12-5 Mar Tu 8-2 Th 12-5

Bojarski Tadeusz Bojarski Leontyna 4597 Drnyton Park Hamburg, NY 14075

SWIS S/B/L ADDRESS & LEGAL DESCRIPTION & CK DIGIT

3.004-2-6.7 042200 Address: Bolton Rd Town of: Ashford

Griffith Institute School:

NYS Tax & Finance School District Code:

321 - Abandoned ag Parcel Acreage: 13.39

14,100

62.00

Account No.

Bank Code

CNTY 19,991,024 **Estimated State Aid:**

TOWN 144,476

PROPERTY TAXPAYER'S BILL OF RIGHTS

The Total Assessed Value of this property is:

The Uniform Percentage of Value used to establish assessments in your municipality was:

The assessor estimates the Full Market Value of this property as of July 1, 2012 was:

22,742 If you feel your assessment is too high, you have the right to seek a reduction in the future. For further information, please talk to your assessor or go to www.cattco.org/real_property. Please note that the period for filing complaints

on the above assessment has passed.

Value Tax Purpose Full Value Estimate Value Exemption Exemption Tax Purpose Full Value Estimate

PROPERTY TAXES		% Change From	Taxable Assessed Value or Units	Rates per \$1000		
Taxing Purpose	Total Tax Levy	Prior Year		or per Unit	Tax Amount	
County Tax - 2014	1,022,579	5.0	14,100.00	13.406789	189.04	
Medicaid	600,078	-2.0	14,100.00	7.867488	110.93	
Town Tax - 2014	414,872	36.5	14,100.00	5.419489	76.41	
West Valley Fire TOTAL	167,093	0.0	14,100.00	2.094571	29.53	
If 65 or over, and this is your primary residence, you may be						
eligible for a Sr. Citizen exemption	You must apply by 3/1.					

For more information, call your assessor at 716/942-6016 Town Clerk/Tax Collector Office has been moved to the Front of the building. Please use front door.

Property description(s): 41 06 06

PENALTY SCHEDULE	Penalty/Interest	Amount	Total Due	TOTAL TAX
Due By: 01/31/2014	0.00	405.91	405.91	TOTAL TAX
02/28/2014	4.06	405.91	409.97	
03/31/2014	8.12	405.91	414.03	

XES DUE \$405.91

Apply For Third Party Notification By: 11/30/2014

CHECK BOX [] AND RETURN ENTIRE BILL FOR RECEIPT

Bill No. 000117 2014 TOWN & COUNTY TAXES 042200 RECEIVER'S STUB 3.004-2-6.7 Ashford Town of: Pay By: 01/31/2014 **Bank Code** 0.00 405.91 405.91 School: Griffith Institute 02/28/2014 4.06 405.91 409.97 Property Address: Bolton Rd TOTAL TAXES DUE 03/31/2014 405.91 414.03 8.12 \$405.91

Bojarski Tadeusz Bojarski Leontyna 4597 Drnyton Park Hamburg, NY 14075



* For Fiscal Year 01/01/2014 to 12/31/2014

* Warrant Date 12/11/2013

Bill No. Sequence No.

000118

Page No.

103 1 of 1

MAKE CHECKS PAYABLE TO:

Patricia R Dashnaw, Tax Coll

PO Box 306

West Valley, NY 14171

716-942-6016 ext 8

TO PAY IN PERSON

Ashford Community Center 9377 Route 240 West Valley Jan Tu/Th 8-5 W 5-7 Sat 9-11

Feb Tu 8-2 Th 12-5 Mar Tu 8-2 Th 12-5

Bolvin Wavne A 5972 Ashford Hollow Rd West Valley, NY 14171

SWIS S/B/L ADDRESS & LEGAL DESCRIPTION & CK DIGIT

29.001-2-3.4 042200

Address: 5972 Ashford Hollow Rd

Town of: Ashford

School: West Valley Central

NYS Tax & Finance School District Code:

226,300

62.00

365,000

240 - Rural res Roll Sect. 1

Parcel Acreage: 121.00

Account No. 1688

Bank Code

CNTY 19,991,024 **Estimated State Aid:**

TOWN 144,476

PROPERTY TAXPAYER'S BILL OF RIGHTS

The Total Assessed Value of this property is:

The Uniform Percentage of Value used to establish assessments in your municipality was: The assessor estimates the Full Market Value of this property as of July 1, 2012 was:

If you feel your assessment is too high, you have the right to seek a reduction in the future. For further information, please talk to your assessor or go to www.cattco.org/real_property. Please note that the period for filing complaints

on the above assessment has passed.

Exemption	Value	Tax Purpose	Full Value Estimate	Exemption	<u>Value</u>	Tax Purpose	Full Value Estimate

PROPERTY TAXES <u>Taxing Purpose</u>	_	Total Tax Levy	% Change From <u>Prior Year</u>	Taxable Assessed Value or Units	Rates per \$1000 or per Unit	Tax Amount
County Tax - 2014		1,022,579	5.0	226,300.00	13.406789	3,033.96
Medicaid		600,078	-2.0	226,300.00	7.867488	1,780.41
Town Tax - 2014		414,872	36.5	226,300.00	5.419489	1,226.43
School Relevy						9,586.70
West Valley Fire	TOTAL	167,093	0.0	226,300.00	2.094571	474.00
If 65 or over, and this	is your primar	y residence, you may be				
eligible for a Sr. Citize	en exemption.	You must apply by 3/1.				
For more information, call your assessor at 716/942-6016						
Town Clerk/Tax Collector Office has been moved to the						
Front of the building.	Please use fror	nt door.				

Property description(s): 29-5-6

PENALTY SCHEDULE	Penalty/Interest	Amount	Total Due	TOTAL TAVECDIE	¢17 101 50
Due By: 01/31/2014	0.00	16,101.50	16,101.50	TOTAL TAXES DUE	\$16,101.50
02/28/2014	161.02	16,101.50	16,262.52		
03/31/2014	322.03	16,101.50	16,423.53		

Apply For Third Party Notification By: 11/30/2014

CHECK BOX [] AND RETURN ENTIRE BILL FOR RECEIPT

Bill No. 000118 2014 TOWN & COUNTY TAXES 042200 29.001-2-3.4 RECEIVER'S STUB Town of: Ashford Pay By: 01/31/2014 **Bank Code** 0.00 16,101.50 16,101.50 School: West Valley Central 02/28/2014 161.02 16,101.50 16,262.52 Property Address: 5972 Ashford Hollow Rd TOTAL TAXES DUE 322.03 16,101.50 03/31/2014 16,423.53 \$16,101.50

Bolvin Wayne A 5972 Ashford Hollow Rd West Valley, NY 14171



* For Fiscal Year 01/01/2014 to 12/31/2014

* Warrant Date 12/11/2013

Bill No. Sequence No.

000120 104 1 of 1

Page No.

MAKE CHECKS PAYABLE TO:

Patricia R Dashnaw, Tax Coll

PO Box 306 West Valley, NY 14171

716-942-6016 ext 8

TO PAY IN PERSON

Ashford Community Center 9377 Route 240 West Valley Jan Tu/Th 8-5 W 5-7 Sat 9-11

Feb Tu 8-2 Th 12-5 Mar Tu 8-2 Th 12-5

Bond Brian E **Bond Mary** 9283 Neff Rd

West Valley, NY 14171

SWIS S/B/L ADDRESS & LEGAL DESCRIPTION & CK DIGIT

28.002-1-37.1 042200 Address: 9153 Ahrens Rd

Town of: Ashford

West Valley Central School:

NYS Tax & Finance School District Code:

322 - Rural vac>10 Roll Sect. 1

70.65

Parcel Acreage:

Account No. 0069

Bank Code

CNTY 19,991,024 **Estimated State Aid:** 24,000

62.00

38,710

TOWN 144,476

PROPERTY TAXPAYER'S BILL OF RIGHTS

The Total Assessed Value of this property is: The Uniform Percentage of Value used to establish assessments in your municipality was:

The assessor estimates the Full Market Value of this property as of July 1, 2012 was:

If you feel your assessment is too high, you have the right to seek a reduction in the future. For further information, please talk to your assessor or go to www.cattco.org/real_property. Please note that the period for filing complaints on the above assessment has passed.

Town Clerk/Tax Collector Office has been moved to the

Front of the building. Please use front door.

on the above assessment has passed.							
Exemption	Value	Tax Purpose	Full Value Estimate	Exemption	<u>Value</u>	Tax Purpose	Full Value Estimate

PROPERTY TAXES <u>Taxing Purpose</u>	<u>S</u>	Total Tax Levy	% Change From <u>Prior Year</u>	Taxable Assessed Value or Units	Rates per \$1000 or per Unit	Tax Amount
County Tax - 2014		1,022,579	5.0	24,000.00	13.406789	321.76
Medicaid		600,078	-2.0	24,000.00	7.867488	188.82
Town Tax - 2014		414,872	36.5	24,000.00	5.419489	130.07
West Valley Fire	TOTAL	167,093	0.0	24,000.00	2.094571	50.27
If 65 or over, and this is your primary residence, you may be						
eligible for a Sr. Citizen exemption. You must apply by 3/1.						
For more information	. call vour ass	essor at 716/942-6016				

Property description(s): 61 05 06

PENALTY SCHEDULE	Penaity/Interest	<u>Amount</u>	Total Due
Due By: 01/31/2014	0.00	690.92	690.92
02/28/2014	6.91	690.92	697.83
03/31/2014	13.82	690.92	704.74

TOTAL TAXES DUE

\$690.92

Apply For Third Party Notification By: 11/30/2014

CHECK BOX [] AND RETURN ENTIRE BILL FOR RECEIPT

Bill No. 000120 2014 TOWN & COUNTY TAXES 042200 28.002-1-37.1 RECEIVER'S STUB Ashford Town of: 690.92 Bank Code Pay By: 01/31/2014 0.00 690.92 School: West Valley Central 02/28/2014 6.91 690.92 697.83 Property Address: 9153 Ahrens Rd TOTAL TAXES DUE 690.92 03/31/2014 704.74 13.82 \$690.92

Bond Brian E **Bond Mary** 9283 Neff Rd West Valley, NY 14171



* For Fiscal Year 01/01/2014 to 12/31/2014

* Warrant Date 12/11/2013

Bill No. Sequence No.

1.35

Page No.

000121 105

1 of 1

MAKE CHECKS PAYABLE TO:

Patricia R Dashnaw, Tax Coll PO Box 306

West Valley, NY 14171

716-942-6016 ext 8

TO PAY IN PERSON

Ashford Community Center 9377 Route 240 West Valley Jan Tu/Th 8-5 W 5-7 Sat 9-11

Feb Tu 8-2 Th 12-5 Mar Tu 8-2 Th 12-5

Bond Frederick W Jr Bond Penny 6062 Bond Rd West Valley, NY 14171 School:

042200

Address:

Town of:

Griffith Institute NYS Tax & Finance School District Code:

21,900

62.00

35.323

SWIS S/B/L ADDRESS & LEGAL DESCRIPTION & CK DIGIT

270 - Mfg housing

11.001-1-5

Bond Rd

Ashford

Roll Sect. 1

Parcel Acreage:

Estimated State Aid:

Account No.

Bank Code

CNTY 19,991,024

TOWN 144,476

PROPERTY TAXPAYER'S BILL OF RIGHTS

The Total Assessed Value of this property is:

The Uniform Percentage of Value used to establish assessments in your municipality was:

The assessor estimates the Full Market Value of this property as of July 1, 2012 was:

If you feel your assessment is too high, you have the right to seek a reduction in the future. For further information, please talk to your assessor or go to www.cattco.org/real_property. Please note that the period for filing complaints on the above assessment has passed.

Value Tax Purpose Full Value Estimate Value Exemption Exemption Tax Purpose Full Value Estimate

PROPERTY TAXES <u>Taxing Purpose</u>	Total Tax Levy	% Change From <u>Prior Year</u>	Taxable Assessed Value or Units	Rates per \$1000 or per Unit	Tax Amount
County Tax - 2014	1,022,579	5.0	21,900.00	13.406789	293.61
Medicaid	600,078	-2.0	21,900.00	7.867488	172.30
Town Tax - 2014	414,872	36.5	21,900.00	5.419489	118.69
West Valley Fire TOTAL	167,093	0.0	21,900.00	2.094571	45.87
If 65 or over, and this is your prima	ry residence, you may be				
-1: -: 1-1 - f C - C: t:	V2/1				

eligible for a Sr. Citizen exemption. You must apply by 3/1. For more information, call your assessor at 716/942-6016 Town Clerk/Tax Collector Office has been moved to the Front of the building. Please use front door.

Property description(s): 65 06 06

PENALTY SCHEDULE	Penalty/Interest	Amount	Total Due
Due By: 01/31/2014	0.00	630.47	630.47
02/28/2014	6.30	630.47	636.77
03/31/2014	12.61	630.47	643.08

TOTAL TAXES DUE

\$630.47

Apply For Third Party Notification By: 11/30/2014

Ashford

Bond Rd

Griffith Institute

CHECK BOX [] AND RETURN ENTIRE BILL FOR RECEIPT

2014 TOWN & COUNTY TAXES

RECEIVER'S STUB Pay By: 01/31/2014 0.00

630.47 02/28/2014 6.30 630.47 03/31/2014 630.47 12.61

630.47 636.77 643.08

042200 11.001-1-5 **Bank Code**

TOTAL TAXES DUE

Bill No.

\$630.47

000121

Bond Frederick W Jr Bond Penny 6062 Bond Rd West Valley, NY 14171

Town of:

School:



* For Fiscal Year 01/01/2014 to 12/31/2014

* Warrant Date 12/11/2013

Bill No. Sequence No. Page No.

000122

1 of 1

106

MAKE CHECKS PAYABLE TO:

Patricia R Dashnaw, Tax Coll PO Box 306

West Valley, NY 14171

716-942-6016 ext 8

TO PAY IN PERSON

Ashford Community Center 9377 Route 240 West Valley Jan Tu/Th 8-5 W 5-7 Sat 9-11 Feb Tu 8-2 Th 12-5 Mar Tu 8-2 Th 12-5

Bond Frederick W Jr Bond Penny 6089 Bond Rd West Valley, NY 14171

SWIS S/B/L ADDRESS & LEGAL DESCRIPTION & CK DIGIT

11.001-1-6 042200 Address: 6089 Bond Rd Town of: Ashford Griffith Institute School:

NYS Tax & Finance School District Code:

75,300

62.00

210 - 1 Family Res Roll Sect. 1 Parcel Acreage: 1.55

Account No.

Bank Code

Estimated State Aid:

CNTY 19,991,024

TOWN 144,476

PROPERTY TAXPAYER'S BILL OF RIGHTS The Total Assessed Value of this property is:

The Uniform Percentage of Value used to establish assessments in your municipality was: The assessor estimates the Full Market Value of this property as of July 1, 2012 was: 121,452

If you feel your assessment is too high, you have the right to seek a reduction in the future. For further information, please talk to your assessor or go to www.cattco.org/real_property. Please note that the period for filing complaints

on the above assessment has passed.

on the above assessment has passed.							
Exemption	<u>Value</u>	Tax Purpose	Full Value Estimate	<u>Exemption</u>	<u>Value</u>	Tax Purpose	Full Value Estimate

PROPERTY TAXES		% Change From	Taxable Assessed Value or Units	Rates per \$1000		
Taxing Purpose	Total Tax Levy	Prior Year		<u>or per Unit</u>	Tax Amount	
County Tax - 2014	1,022,579	5.0	75,300.00	13.406789	1,009.53	
Medicaid	600,078	-2.0	75,300.00	7.867488	592.42	
Town Tax - 2014	414,872	36.5	75,300.00	5.419489	408.09	
West Valley Fire TOTAL	167,093	0.0	75,300.00	2.094571	157.72	
If 65 or over, and this is your pr	imary residence, you may be					
eligible for a Sr. Citizen exemption. You must apply by 3/1.						
For more information, call your assessor at 716/942-6016						
Town Clerk/Tax Collector Office	e has been moved to the					

Property description(s): 65 06 06

Front of the building. Please use front door.

PENALTY SCHEDULE	Penalty/Interest	Amount	Total Due	TOTAL TAVECDIE
Due By: 01/31/2014	0.00	2,167.76	2,167.76	TOTAL TAXES DUE
02/28/2014	21.68	2,167.76	2,189.44	
03/31/2014	43.36	2,167.76	2,211.12	

\$2,167.76

Apply For Third Party Notification By: 11/30/2014

CHECK BOX [] AND RETURN ENTIRE BILL FOR RECEIPT

Bill No. 000122 2014 TOWN & COUNTY TAXES 042200 RECEIVER'S STUB 11.001-1-6 Ashford Town of: Pay By: 01/31/2014 **Bank Code** 0.00 2.167.76 2.167.76 School: Griffith Institute 02/28/2014 21.68 2,167.76 2,189.44 6089 Bond Rd Property Address: TOTAL TAXES DUE 03/31/2014 2,167.76 2,211.12 43.36 \$2,167.76

Bond Frederick W Jr Bond Penny 6089 Bond Rd West Valley, NY 14171



* For Fiscal Year 01/01/2014 to 12/31/2014

* Warrant Date 12/11/2013

Bill No. Sequence No.

000123 107 1 of 1

Page No.

MAKE CHECKS PAYABLE TO:

Patricia R Dashnaw, Tax Coll PO Box 306

West Valley, NY 14171

716-942-6016 ext 8

TO PAY IN PERSON

Mar Tu 8-2 Th 12-5

Ashford Community Center 9377 Route 240 West Valley Jan Tu/Th 8-5 W 5-7 Sat 9-11 Feb Tu 8-2 Th 12-5

Bond Frederick W Jr Bond John W 6089 Bond Rd

West Valley, NY 14171

SWIS S/B/L ADDRESS & LEGAL DESCRIPTION & CK DIGIT

11.001-1-8.1 042200 Address: 6016 Bond Rd Town of: Ashford Griffith Institute School:

NYS Tax & Finance School District Code:

240 - Rural res Roll Sect. 1 170.80

123,600

199,355

62.00

Parcel Acreage: 0282

Account No.

Bank Code

Estimated State Aid:

CNTY 19,991,024

TOWN 144,476

PROPERTY TAXPAYER'S BILL OF RIGHTS

The Total Assessed Value of this property is:

The Uniform Percentage of Value used to establish assessments in your municipality was:

The assessor estimates the Full Market Value of this property as of July 1, 2012 was:

If you feel your assessment is too high, you have the right to seek a reduction in the future. For further information, please talk to your assessor or go to www.cattco.org/real_property. Please note that the period for filing complaints on the above assessment has passed.

Value Tax Purpose Full Value Estimate Value Exemption Exemption Tax Purpose Full Value Estimate Ag Dist 30,979 CO/TOWN/SCH 49,966

PROPERTY TAXES <u>Taxing Purpose</u>	Total Tax Levy	% Change From <u>Prior Year</u>	Taxable Assessed Value or Units	Rates per \$1000 or per Unit	Tax Amount	
County Tax - 2014	1,022,579	5.0	92,621.00	13.406789	1,241.75	
Medicaid	600,078	-2.0	92,621.00	7.867488	728.69	
Town Tax - 2014	414,872	36.5	92,621.00	5.419489	501.96	
West Valley Fire TOTAL	167,093	0.0	123,600.00	2.094571	258.89	
If 65 or over, and this is your primary residence, you may be						
-1:-:1-1- f C C:+:+:	V2/1					

eligible for a Sr. Citizen exemption. You must apply by 3/1. For more information, call your assessor at 716/942-6016 Town Clerk/Tax Collector Office has been moved to the Front of the building. Please use front door.

MAY BE SUBJECT TO PAYMENT UNDER AG DIST LAW UNTIL 2017

Property description(s): 60/65 06 06 LIFE USE

Ashford

Griffith Institute

6016 Bond Rd

PENALTY SCHEDULE	Penalty/Interest	<u>Amount</u>	Total Due
Due By: 01/31/2014	0.00	2,731.29	2,731.29
02/28/2014	27.31	2,731.29	2,758.60
03/31/2014	54.63	2,731.29	2,785.92

TOTAL TAXES DUE

\$2,731.29

Apply For Third Party Notification By: 11/30/2014

CHECK BOX [] AND RETURN ENTIRE BILL FOR RECEIPT

2014 TOWN & COUNTY TAXES RECEIVER'S STUB

Pay By: 01/31/2014 0.00

2,731.29 02/28/2014 27.31 2,731.29 03/31/2014 54.63 2.731.29

2,731.29 2,758.60 2,785.92

042200 11.001-1-8.1

Bank Code

Bill No.

TOTAL TAXES DUE

\$2,731.29

000123

Bond Frederick W Jr Bond John W 6089 Bond Rd West Valley, NY 14171

Town of:

School:



* For Fiscal Year 01/01/2014 to 12/31/2014

* Warrant Date 12/11/2013

Bill No. Sequence No.

74.75

000124 108

Page No.

1 of 1

MAKE CHECKS PAYABLE TO:

Patricia R Dashnaw, Tax Coll PO Box 306

West Valley, NY 14171

716-942-6016 ext 8

TO PAY IN PERSON

Ashford Community Center 9377 Route 240 West Valley Jan Tu/Th 8-5 W 5-7 Sat 9-11 Feb Tu 8-2 Th 12-5

Mar Tu 8-2 Th 12-5

Bond Frederick W Jr Bond Penny 6089 Bond Rd West Valley, NY 14171

SWIS S/B/L ADDRESS & LEGAL DESCRIPTION & CK DIGIT

11.003-1-3.1 042200

Address: Thomas Corners Rd

Town of: Ashford

Griffith Institute School:

NYS Tax & Finance School District Code:

38,600

62.00

62,258

105 - Vac farmland Roll Sect. 1

Parcel Acreage: Account No. 0188

Bank Code

Estimated State Aid:

CNTY 19,991,024

TOWN 144,476

PROPERTY TAXPAYER'S BILL OF RIGHTS

The Total Assessed Value of this property is:

The Uniform Percentage of Value used to establish assessments in your municipality was:

The assessor estimates the Full Market Value of this property as of July 1, 2012 was:

If you feel your assessment is too high, you have the right to seek a reduction in the future. For further information, please talk to your assessor or go to www.cattco.org/real_property. Please note that the period for filing complaints on the above assessment has passed.

Value Tax Purpose Full Value Estimate Value Exemption Exemption Tax Purpose Full Value Estimate Ag Dist 6,614 CO/TOWN/SCH 10,668

PROPERTY TAXES	<u>S</u>		% Change From	Taxable Assessed Value or Units	Rates per \$1000	
Taxing Purpose		Total Tax Levy	Prior Year		or per Unit	Tax Amount
County Tax - 2014		1,022,579	5.0	31,986.00	13.406789	428.83
Medicaid		600,078	-2.0	31,986.00	7.867488	251.65
Town Tax - 2014		414,872	36.5	31,986.00	5.419489	173.35
West Valley Fire	TOTAL	167,093	0.0	38,600.00	2.094571	80.85
If 65 or over, and this is your primary residence, you may be						

eligible for a Sr. Citizen exemption. You must apply by 3/1. For more information, call your assessor at 716/942-6016 Town Clerk/Tax Collector Office has been moved to the Front of the building. Please use front door.

MAY BE SUBJECT TO PAYMENT UNDER AG DIST LAW UNTIL 2017

Property description(s): 64/65 06 06

Penalty/Interest	<u>Amount</u>	Total Due
0.00	934.68	934.68
9.35	934.68	944.03
18.69	934.68	953.37
	0.00 9.35	0.00 934.68 9.35 934.68

TOTAL TAXES DUE

\$934.68

000124

042200 11.003-1-3.1

Apply For Third Party Notification By: 11/30/2014

Griffith Institute

Thomas Corners Rd

CHECK BOX [] AND RETURN ENTIRE BILL FOR RECEIPT

2014 TOWN & COUNTY TAXES RECEIVER'S STUB Ashford Town of:

Pay By: 01/31/2014 0.00 934.68 934.68 02/28/2014 9.35 934.68 944.03 03/31/2014

Bank Code TOTAL TAXES DUE

Bill No.

18.69 934.68 953.37 \$934.68

Bond Frederick W Jr Bond Penny 6089 Bond Rd West Valley, NY 14171

School:



* For Fiscal Year 01/01/2014 to 12/31/2014

* Warrant Date 12/11/2013

Bill No. Sequence No.

000125

Page No.

109

1 of 1

MAKE CHECKS PAYABLE TO:

Patricia R Dashnaw, Tax Coll PO Box 306

West Valley, NY 14171

716-942-6016 ext 8

TO PAY IN PERSON

Ashford Community Center 9377 Route 240 West Valley Jan Tu/Th 8-5 W 5-7 Sat 9-11

Feb Tu 8-2 Th 12-5 Mar Tu 8-2 Th 12-5

Bond Frederick W Sr Bond Frederick W Jr 6089 Bond Rd West Valley, NY 14171

SWIS S/B/L ADDRESS & LEGAL DESCRIPTION & CK DIGIT

11.001-1-7 042200 Address: 6062 Bond Rd Town of: Ashford Griffith Institute School:

NYS Tax & Finance School District Code:

136,000

219.355

62.00

110 - Livestock Roll Sect. 1

Parcel Acreage: 103.90 Account No. 0073

Bank Code

Estimated State Aid:

CNTY 19,991,024

TOWN 144,476

PROPERTY TAXPAYER'S BILL OF RIGHTS

The Total Assessed Value of this property is:

The Uniform Percentage of Value used to establish assessments in your municipality was:

The assessor estimates the Full Market Value of this property as of July 1, 2012 was:

If you feel your assessment is too high, you have the right to seek a reduction in the future. For further information, please talk to your assessor or go to www.cattco.org/real_property. Please note that the period for filing complaints on the above assessment has passed.

Value Tax Purpose Full Value Estimate Value Exemption Exemption Tax Purpose Full Value Estimate Ag Dist 11,990 CO/TOWN/SCH 19,339

PROPERTY TAXES <u>Taxing Purpose</u>	Total Tax Levy	% Change From <u>Prior Year</u>	Taxable Assessed Value or Units	Rates per \$1000 or per Unit	Tax Amount	
County Tax - 2014	1,022,579	5.0	124,010.00	13.406789	1,662.58	
Medicaid	600,078	-2.0	124,010.00	7.867488	975.65	
Town Tax - 2014	414,872	36.5	124,010.00	5.419489	672.07	
West Valley Fire TOTAL	167,093	0.0	136,000.00	2.094571	284.86	
If 65 or over, and this is your primary residence, you may be						

eligible for a Sr. Citizen exemption. You must apply by 3/1. For more information, call your assessor at 716/942-6016 Town Clerk/Tax Collector Office has been moved to the Front of the building. Please use front door.

MAY BE SUBJECT TO PAYMENT UNDER AG DIST LAW UNTIL 2017

Property description(s): 65 06 06 LIFE USE

Ashford

Griffith Institute

6062 Bond Rd

Penalty/Interest	<u>Amount</u>	Total Due
0.00	3,595.16	3,595.16
35.95	3,595.16	3,631.11
71.90	3,595.16	3,667.06
	0.00 35.95	0.00 3,595.16 35.95 3,595.16

TOTAL TAXES DUE

\$3,595.16

Apply For Third Party Notification By: 11/30/2014

CHECK BOX [] AND RETURN ENTIRE BILL FOR RECEIPT

2014 TOWN & COUNTY TAXES RECEIVER'S STUB

Pay By: 01/31/2014 0.00

3,595.16 3,595.16 02/28/2014 35.95 3,595.16 3,631.11 03/31/2014 71.90 3,595.16 3,667.06

Bill No. 000125 042200 11.001-1-7

Bank Code

TOTAL TAXES DUE \$3,595.16

Bond Frederick W Sr Bond Frederick W Jr 6089 Bond Rd West Valley, NY 14171

Town of:

School:



* For Fiscal Year 01/01/2014 to 12/31/2014

* Warrant Date 12/11/2013

Bill No. Sequence No.

000126 110

nence No. 110 Page No. 1 of 1

MAKE CHECKS PAYABLE TO:

Patricia R Dashnaw, Tax Coll PO Box 306

West Valley, NY 14171

716-942-6016 ext 8

TO PAY IN PERSON

Ashford Community Center 9377 Route 240 West Valley Jan Tu/Th 8-5 W 5-7 Sat 9-11

Feb Tu 8-2 Th 12-5 Mar Tu 8-2 Th 12-5

Bond Frederick W Sr Bond Bond Frederick Jr 6062 Bond Rd

West Valley, NY 14171

SWIS S/B/L ADDRESS & LEGAL DESCRIPTION & CK DIGIT

042200 11.003-1-7 Address: Nys Rte 240 **Town of:** Ashford **School:** Griffith Institute

NYS Tax & Finance School District Code:

30,900

62.00

49.839

270 - Mfg housing Roll Sect. 1

25.87

Parcel Acreage: Account No. 0072

Account No. 00/2

Bank Code

Estimated State Aid:

CNTY 19,991,024

TOWN 144,476

PROPERTY TAXPAYER'S BILL OF RIGHTS

The Total Assessed Value of this property is:

The **Uniform Percentage of Value** used to establish assessments in your municipality was:

The assessor estimates the **Full Market Value** of this property **as of July 1, 2012 was:**

If you feel your assessment is too high, you have the right to seek a reduction in the future. For further information, please talk to your assessor or go to www.cattco.org/real_property. Please note that the period for filing complaints

on the above assessment has passed.

Exemption Value Tax Purpose Full Value Estimate **Exemption** Value Tax Purpose Full Value Estimate

PROPERTY TAXES Taxing Purpose	Total Tax Levy	% Change From <u>Prior Year</u>	Taxable Assessed Value or Units	Rates per \$1000 or per Unit	Tax Amount	
County Tax - 2014	1,022,579	5.0	30,900.00	13.406789	414.27	
Medicaid	600,078	-2.0	30,900.00	7.867488	243.11	
Town Tax - 2014	414,872	36.5	30,900.00	5.419489	167.46	
West Valley Fire TOTAL	167,093	0.0	30,900.00	2.094571	64.72	
If 65 or over, and this is your primary residence, you may be						
eligible for a Sr. Citizen exemption. You must apply by 3/1.						

Property description(s): 59 06 06 LIFE USE

For more information, call your assessor at 716/942-6016 Town Clerk/Tax Collector Office has been moved to the

Front of the building. Please use front door.

Penalty/Interest	<u>Amount</u>	Total Due
0.00	889.56	889.56
8.90	889.56	898.46
17.79	889.56	907.35
	0.00 8.90	0.00 889.56 8.90 889.56

TOTAL TAXES DUE

\$889.56

Apply For Third Party Notification By: 11/30/2014

Taxes paid by _____CA CH

CHECK BOX [] AND RETURN ENTIRE BILL FOR RECEIPT

Bill No. 000126 2014 TOWN & COUNTY TAXES 042200 RECEIVER'S STUB 11.003-1-7 Ashford Town of: Pay By: 01/31/2014 **Bank Code** 0.00 889.56 889.56 School: Griffith Institute 02/28/2014 8.90 889.56 898.46 Property Address: TOTAL TAXES DUE Nys Rte 240 03/31/2014 17.79 889.56 907.35 \$889.56

Bond Frederick W Sr Bond Bond Frederick Jr 6062 Bond Rd West Valley, NY 14171



* For Fiscal Year 01/01/2014 to 12/31/2014

* Warrant Date 12/11/2013

Bill No. Sequence No.

000127 111

Page No.

1 of 1

MAKE CHECKS PAYABLE TO:

Patricia R Dashnaw, Tax Coll PO Box 306

West Valley, NY 14171

716-942-6016 ext 8

TO PAY IN PERSON Ashford Community Center

9377 Route 240 West Valley Jan Tu/Th 8-5 W 5-7 Sat 9-11

Feb Tu 8-2 Th 12-5 Mar Tu 8-2 Th 12-5

Bond James D 5454 Pine Cliff Dr West Valley, NY 14171

SWIS S/B/L ADDRESS & LEGAL DESCRIPTION & CK DIGIT

29.007-2-19.3 042200

Address: Depot St Town of: Ashford

School: West Valley Central

NYS Tax & Finance School District Code:

1.900

62.00

3,065

330 - Vacant comm Roll Sect. 1 **Parcel Dimensions:** 39.00 X 105.00

Account No.

Bank Code

Estimated State Aid:

CNTY 19,991,024

TOWN 144,476

PROPERTY TAXPAYER'S BILL OF RIGHTS

The Total Assessed Value of this property is:

The Uniform Percentage of Value used to establish assessments in your municipality was:

The assessor estimates the Full Market Value of this property as of July 1, 2012 was:

If you feel your assessment is too high, you have the right to seek a reduction in the future. For further information,

please talk to your assessor or go to www.cattco.org/real_property. Please note that the period for filing complaints on the above assessment has passed.

Town Clerk/Tax Collector Office has been moved to the

Front of the building. Please use front door.

Exemption	Value	Tax Purpose	Full Value Estimate	Exemption	Value	Tax Purpose	Full Value Estimate
Exchiption	v aruc	Tux Turpose	I dii value Estillate	Excliption	v aruc	Tax Turpose	Tull value Estillate

PROPERTY TAXES Taxing Purpose	Total Tax Levy	% Change From <u>Prior Year</u>	Taxable Assessed Value or Units	Rates per \$1000 or per Unit	Tax Amount		
County Tax - 2014	1,022,579	5.0	1,900.00	13.406789	25.47		
Medicaid	600,078	-2.0	1,900.00	7.867488	14.95		
Town Tax - 2014	414,872	36.5	1,900.00	5.419489	10.30		
West Valley Fire TOT	AL 167,093	0.0	1,900.00	2.094571	3.98		
West Valley Light TOT	AL 9,239	0.0	1,900.00	.743235	1.41		
If 65 or over, and this is your primary residence, you may be							
eligible for a Sr. Citizen exemption. You must apply by 3/1.							
For more information, call ye	For more information, call your assessor at 716/942-6016						

Property description(s): 14-5-6

PENALTY SCHEDULE	Penaity/Interest	Amount	Total Due	TOTAL TAN
Due By: 01/31/2014	0.00	56.11	56.11	TOTAL TAX
02/28/2014	0.56	56.11	56.67	
03/31/2014	1.12	56.11	57.23	

XES DUE

\$56.11

Apply For Third Party Notification By: 11/30/2014

CHECK BOX [] AND RETURN ENTIRE BILL FOR RECEIPT

Bill No. 000127 2014 TOWN & COUNTY TAXES 042200 29.007-2-19.3 RECEIVER'S STUB Ashford Town of: Pay By: 01/31/2014 **Bank Code** 0.00 56.11 56.11 School: West Valley Central 02/28/2014 0.56 56.11 56.67 Property Address: TOTAL TAXES DUE Depot St 03/31/2014 56.11 57.23 1.12 \$56.11

Bond James D 5454 Pine Cliff Dr West Valley, NY 14171



* For Fiscal Year 01/01/2014 to 12/31/2014

* Warrant Date 12/11/2013

Bill No. Sequence No. Page No.

000128 112

1 of 1

MAKE CHECKS PAYABLE TO:

Patricia R Dashnaw, Tax Coll PO Box 306

West Valley, NY 14171

716-942-6016 ext 8

TO PAY IN PERSON

Ashford Community Center 9377 Route 240 West Valley Jan Tu/Th 8-5 W 5-7 Sat 9-11

Feb Tu 8-2 Th 12-5 Mar Tu 8-2 Th 12-5

Bond Jean M Morgan **Bond James** 5454 Pinecliff Dr West Valley, NY 14171 SWIS S/B/L ADDRESS & LEGAL DESCRIPTION & CK DIGIT

29.007-3-26 042200

Address: 5454 Pinecliff Dr

Town of: Ashford

West Valley Central School:

NYS Tax & Finance School District Code:

210 - 1 Family Res Roll Sect. 1

Parcel Dimensions: 180.00 X 100.00 Account No.

74,700

62.00

120,484

Bank Code

Estimated State Aid:

CNTY 19,991,024

TOWN 144,476

PROPERTY TAXPAYER'S BILL OF RIGHTS

The Total Assessed Value of this property is:

The Uniform Percentage of Value used to establish assessments in your municipality was: The assessor estimates the Full Market Value of this property as of July 1, 2012 was:

If you feel your assessment is too high, you have the right to seek a reduction in the future. For further information, please talk to your assessor or go to www.cattco.org/real_property. Please note that the period for filing complaints

on the above assessment has passed.

Value Tax Purpose Full Value Estimate Value Exemption Exemption Tax Purpose Full Value Estimate

PROPERTY TAXES <u>Taxing Purpose</u>	Total Tax Levy	% Change From <u>Prior Year</u>	Taxable Assessed Value or Units	Rates per \$1000 or per Unit	Tax Amount
County Tax - 2014	1,022,579	5.0	74,700.00	13.406789	1,001.49
Medicaid	600,078	-2.0	74,700.00	7.867488	587.70
Town Tax - 2014	414,872	36.5	74,700.00	5.419489	404.84
West Valley Fire TOTAL	167,093	0.0	74,700.00	2.094571	156.46
West Valley Light TOTAL	9,239	0.0	74,700.00	.743235	55.52
If 65 or over, and this is your primary	residence, you may be				

eligible for a Sr. Citizen exemption. You must apply by 3/1. For more information, call your assessor at 716/942-6016 Town Clerk/Tax Collector Office has been moved to the Front of the building. Please use front door.

Property description(s): 22 05 06

PENALTY SCHEDULE	Penalty/Interest	Amount	Total Due	ТОТАТ
Due By: 01/31/2014	0.00	2,206.01	2,206.01	TOTAL
02/28/2014	22.06	2,206.01	2,228.07	
03/31/2014	44.12	2,206.01	2,250.13	

L TAXES DUE

\$2,206.01

Apply For Third Party Notification By: 11/30/2014

CHECK BOX [] AND RETURN ENTIRE BILL FOR RECEIPT

2014 TOWN & COUNTY TAXES RECEIVER'S STUB

Pay By: 01/31/2014 0.00 2,206.01 2,206.01 02/28/2014 22.06 2,206.01 2,228.07 03/31/2014 44.12 2,206.01 2,250.13

TOTAL TAXES DUE

Bill No.

042200

Bank Code

\$2,206.01

000128

29.007-3-26

Bond Jean M Morgan **Bond James** 5454 Pinecliff Dr West Valley, NY 14171

Town of:

School:

Property Address:

Ashford

West Valley Central

5454 Pinecliff Dr



* For Fiscal Year 01/01/2014 to 12/31/2014

* Warrant Date 12/11/2013

Bill No. Sequence No.

000129

Page No. 1 of 1

113

MAKE CHECKS PAYABLE TO:

Patricia R Dashnaw, Tax Coll PO Box 306

716-942-6016 ext 8

West Valley, NY 14171

TO PAY IN PERSON

Ashford Community Center 9377 Route 240 West Valley Jan Tu/Th 8-5 W 5-7 Sat 9-11 Feb Tu 8-2 Th 12-5 Mar Tu 8-2 Th 12-5

Bond John W 5365 Hillview Ave West Valley, NY 14171

SWIS S/B/L ADDRESS & LEGAL DESCRIPTION & CK DIGIT

20.004-1-52 042200 Address: 5365 Hillview Dr

Town of: Ashford

West Valley Central School:

NYS Tax & Finance School District Code:

210 - 1 Family Res Roll Sect. 1 **Parcel Dimensions:** 256.00 X 212.00

Account No.

77,000

62.00

124,194

Bank Code

Estimated State Aid:

CNTY 19,991,024

TOWN 144,476

PROPERTY TAXPAYER'S BILL OF RIGHTS

The Total Assessed Value of this property is:

The Uniform Percentage of Value used to establish assessments in your municipality was:

The assessor estimates the Full Market Value of this property as of July 1, 2012 was:

If you feel your assessment is too high, you have the right to seek a reduction in the future. For further information, please talk to your assessor or go to www.cattco.org/real_property. Please note that the period for filing complaints

on the above assessment has passed.

Value Tax Purpose Full Value Estimate Value Exemption Exemption Tax Purpose Full Value Estimate

PROPERTY TAXES <u>Taxing Purpose</u>	Total Tax Levy	% Change From <u>Prior Year</u>	Taxable Assessed Value or Units	Rates per \$1000 or per Unit	Tax Amount		
County Tax - 2014	1,022,579	5.0	77,000.00	13.406789	1,032.32		
Medicaid	600,078	-2.0	77,000.00	7.867488	605.80		
Town Tax - 2014	414,872	36.5	77,000.00	5.419489	417.30		
West Valley Fire TOTAL	167,093	0.0	77,000.00	2.094571	161.28		
West Valley Light TOTAL	9,239	0.0	77,000.00	.743235	57.23		
If 65 or over, and this is your primary residence, you may be							

eligible for a Sr. Citizen exemption. You must apply by 3/1. For more information, call your assessor at 716/942-6016 Town Clerk/Tax Collector Office has been moved to the Front of the building. Please use front door.

Property description(s): 15 05 06

PENALTY SCHEDULE	Penalty/Interest	Amount	Total Due	TOTAL
Due By: 01/31/2014	0.00	2,273.93	2,273.93	TOTAL
02/28/2014	22.74	2,273.93	2,296.67	
03/31/2014	45.48	2.273.93	2.319.41	

\$2,273.93

Apply For Third Party Notification By: 11/30/2014

TAXES DUE

West Valley Central

5365 Hillview Dr

CHECK BOX [] AND RETURN ENTIRE BILL FOR RECEIPT

2014 TOWN & COUNTY TAXES RECEIVER'S STUB Ashford Town of:

Pay By: 01/31/2014 02/28/2014 03/31/2014

0.00 2,273,93 22.74 2,273.93 45.48 2,273.93 2,273,93 2,296.67 2,319.41

Bill No. 000129 042200 20.004-1-52

Bank Code

TOTAL TAXES DUE

\$2,273.93

Bond John W 5365 Hillview Ave West Valley, NY 14171

School:



* For Fiscal Year 01/01/2014 to 12/31/2014

* Warrant Date 12/11/2013

Bill No. Sequence No.

000130

Page No. 1 of 1

114

MAKE CHECKS PAYABLE TO:

Patricia R Dashnaw, Tax Coll PO Box 306

West Valley, NY 14171

716-942-6016 ext 8

TO PAY IN PERSON

Ashford Community Center 9377 Route 240 West Valley Jan Tu/Th 8-5 W 5-7 Sat 9-11 Feb Tu 8-2 Th 12-5

Mar Tu 8-2 Th 12-5

Bond Jr Frederick 6089 Bond Rd West Valley, NY 14171

SWIS S/B/L ADDRESS & LEGAL DESCRIPTION & CK DIGIT

11.003-1-3.8 042200

Address: 6129 Thomas Corners Rd

Town of: Ashford

Griffith Institute School:

NYS Tax & Finance School District Code:

314 - Rural vac<10 Roll Sect. 1

Parcel Dimensions: 248.90 X 150.00

Account No.

Bank Code

Estimated State Aid:

CNTY 19,991,024

TOWN 144,476

PROPERTY TAXPAYER'S BILL OF RIGHTS

The Total Assessed Value of this property is:

The Uniform Percentage of Value used to establish assessments in your municipality was: The assessor estimates the Full Market Value of this property as of July 1, 2012 was:

If you feel your assessment is too high, you have the right to seek a reduction in the future. For further information, please talk to your assessor or go to www.cattco.org/real_property. Please note that the period for filing complaints

on the above assessment has passed.

Town Clerk/Tax Collector Office has been moved to the

Front of the building. Please use front door.

4,700 62.00

7.581

Value Tax Purpose Full Value Estimate Value Exemption Exemption Tax Purpose Full Value Estimate

PROPERTY TAXES		% Change From	Taxable Assessed Value or Units	Rates per \$1000		
Taxing Purpose	Total Tax Levy	Prior Year	Tunus Tabbesseu Vuide 62 Cinus	or per Unit	Tax Amount	
County Tax - 2014	1,022,579	5.0	4,700.00	13.406789	63.01	
Medicaid	600,078	-2.0	4,700.00	7.867488	36.98	
Town Tax - 2014	414,872	36.5	4,700.00	5.419489	25.47	
West Valley Fire TOTAL	167,093	0.0	4,700.00	2.094571	9.84	
If 65 or over, and this is your primary residence, you may be						
eligible for a Sr. Citizen exemption. You must apply by 3/1.						
For more information, call your assessor at 716/942-6016						

Property description(s): 65 06 06

renaity/interest	Amount	Total Due
0.00	135.30	135.30
1.35	135.30	136.65
2.71	135.30	138.01
	0.00 1.35	0.00 135.30 1.35 135.30

TOTAL TAXES DUE

\$135.30

Apply For Third Party Notification By: 11/30/2014

CHECK BOX [] AND RETURN ENTIRE BILL FOR RECEIPT

Bill No. 000130 2014 TOWN & COUNTY TAXES 042200 11.003-1-3.8 RECEIVER'S STUB Ashford Town of: Pay By: 01/31/2014 **Bank Code** 0.00 135.30 135.30 School: Griffith Institute 02/28/2014 1.35 135.30 136.65 Property Address: 6129 Thomas Corners Rd TOTAL TAXES DUE 03/31/2014 2.71 135.30 138.01 \$135.30

Bond Jr Frederick 6089 Bond Rd West Valley, NY 14171



* For Fiscal Year 01/01/2014 to 12/31/2014

* Warrant Date 12/11/2013

Bill No. Sequence No.

3.42

000131 115

Page No. 1 of 1

MAKE CHECKS PAYABLE TO:

Patricia R Dashnaw, Tax Coll PO Box 306

West Valley, NY 14171

716-942-6016 ext 8

TO PAY IN PERSON

Ashford Community Center 9377 Route 240 West Valley Jan Tu/Th 8-5 W 5-7 Sat 9-11

Feb Tu 8-2 Th 12-5 Mar Tu 8-2 Th 12-5

Boshart James J 10599 Nys Rte 240 West Valley, NY 14171 SWIS S/B/L ADDRESS & LEGAL DESCRIPTION & CK DIGIT

11.003-2-14 042200

Address: 10599 Nys Rte 240

Town of: Ashford

School: West Valley Central

NYS Tax & Finance School District Code:

109,500

176,613

62.00

210 - 1 Family Res Roll Sect. 1

Parcel Acreage:

Account No.

Estimated State Aid:

Bank Code

CNTY 19,991,024

TOWN 144,476

PROPERTY TAXPAYER'S BILL OF RIGHTS

The Total Assessed Value of this property is:

The Uniform Percentage of Value used to establish assessments in your municipality was:

The assessor estimates the Full Market Value of this property as of July 1, 2012 was:

If you feel your assessment is too high, you have the right to seek a reduction in the future. For further information, please talk to your assessor or go to www.cattco.org/real_property. Please note that the period for filing complaints on the above assessment has passed.

Value Tax Purpose Full Value Estimate Value Exemption Exemption Tax Purpose Full Value Estimate

PROPERTY TAXES		% Change From	Taxable Assessed Value or Units	Rates per \$1000	
Taxing Purpose	Total Tax Levy	Prior Year		or per Unit	Tax Amount
County Tax - 2014	1,022,579	5.0	109,500.00	13.406789	1,468.04
Medicaid	600,078	-2.0	109,500.00	7.867488	861.49
Town Tax - 2014	414,872	36.5	109,500.00	5.419489	593.43
West Valley Fire TOTAL	167,093	0.0	109,500.00	2.094571	229.36
If 65 or over, and this is your primary residence, you may be					
1. 11 0 0 0.0	37 4 1 1 2/1				

eligible for a Sr. Citizen exemption. You must apply by 3/1. For more information, call your assessor at 716/942-6016 Town Clerk/Tax Collector Office has been moved to the Front of the building. Please use front door.

Property description(s): 57 06 06

PENALTY SCHEDULE	Penalty/Interest	Amount	Total Due	
Due By: 01/31/2014	0.00	3,152.32	3,152.32	T
02/28/2014	31.52	3,152.32	3,183.84	
03/31/2014	63.05	3,152.32	3,215.37	

OTAL TAXES DUE

\$3,152.32

Apply For Third Party Notification By: 11/30/2014

CHECK BOX [] AND RETURN ENTIRE BILL FOR RECEIPT

2014 TOWN & COUNTY TAXES RECEIVER'S STUB

Pay By: 01/31/2014 0.00 3.152.32 3.152.32 02/28/2014 31.52 3,152.32 3,183.84 63.05 03/31/2014 3,152.32 3,215.37

Bank Code TOTAL TAXES DUE

042200

Bill No.

\$3,152.32

000131

11.003-2-14

Boshart James J 10599 Nys Rte 240 West Valley, NY 14171

Town of:

School:

Property Address:

Ashford

West Valley Central

10599 Nys Rte 240



* For Fiscal Year 01/01/2014 to 12/31/2014

* Warrant Date 12/11/2013

Bill No. Sequence No.

000132 116

Page No.

1 of 1

MAKE CHECKS PAYABLE TO:

Patricia R Dashnaw, Tax Coll PO Box 306

716-942-6016 ext 8

West Valley, NY 14171

TO PAY IN PERSON

Ashford Community Center 9377 Route 240 West Valley Jan Tu/Th 8-5 W 5-7 Sat 9-11 Feb Tu 8-2 Th 12-5 Mar Tu 8-2 Th 12-5

Bowen Diane A 9846 E Otto Rd West Valley, NY 14171

SWIS S/B/L ADDRESS & LEGAL DESCRIPTION & CK DIGIT

19.004-1-29 042200

Address: 9846 E E Otto Rd E

Town of: Ashford

West Valley Central School:

NYS Tax & Finance School District Code:

45,700

62.00

73,710

210 - 1 Family Res Roll Sect. 1 **Parcel Dimensions:** 240.00 X 196.00

Account No.

Bank Code

Estimated State Aid:

CNTY 19,991,024

TOWN 144,476

PROPERTY TAXPAYER'S BILL OF RIGHTS

The Total Assessed Value of this property is:

The Uniform Percentage of Value used to establish assessments in your municipality was:

The assessor estimates the Full Market Value of this property as of July 1, 2012 was:

If you feel your assessment is too high, you have the right to seek a reduction in the future. For further information, please talk to your assessor or go to www.cattco.org/real_property. Please note that the period for filing complaints on the above assessment has passed.

Value Tax Purpose Full Value Estimate Value Exemption Exemption Tax Purpose Full Value Estimate

PROPERTY TAXES <u>Taxing Purpose</u>	Total Tax Levy	% Change From <u>Prior Year</u>	Taxable Assessed Value or Units	Rates per \$1000 or per Unit	Tax Amount
County Tax - 2014	1,022,579	5.0	45,700.00	13.406789	612.69
Medicaid	600,078	-2.0	45,700.00	7.867488	359.54
Town Tax - 2014	414,872	36.5	45,700.00	5.419489	247.67
West Valley Fire TOTAL	167,093	0.0	45,700.00	2.094571	95.72
If 65 or over, and this is your primar	ry residence, you may be				
1: 11.1 C C C'.: .:	37 4 1 1 2/1				

eligible for a Sr. Citizen exemption. You must apply by 3/1. For more information, call your assessor at 716/942-6016 Town Clerk/Tax Collector Office has been moved to the Front of the building. Please use front door.

Property description(s): 08 05 06/07

Penalty/Interest	<u>Amount</u>	Total Due
0.00	1,315.62	1,315.62
13.16	1,315.62	1,328.78
26.31	1,315.62	1,341.93
	0.00 13.16	13.16 1,315.62

TOTAL TAXES DUE

\$1,315.62

Apply For Third Party Notification By: 11/30/2014

West Valley Central

9846 E E Otto Rd E

CHECK BOX [] AND RETURN ENTIRE BILL FOR RECEIPT

2014 TOWN & COUNTY TAXES RECEIVER'S STUB Ashford Town of:

Pay By: 01/31/2014 0.00 1.315.62 02/28/2014 13.16 1,315.62 03/31/2014 26.31 1,315.62

1.315.62 1,328.78 1,341.93

Bill No. 000132 042200 19.004-1-29

Bank Code

TOTAL TAXES DUE

\$1,315.62

Bowen Diane A 9846 E Otto Rd West Valley, NY 14171

School:



* For Fiscal Year 01/01/2014 to 12/31/2014

* Warrant Date 12/11/2013

Bill No. Sequence No.

2.60

000133

Page No.

117 1 of 1

MAKE CHECKS PAYABLE TO:

Patricia R Dashnaw, Tax Coll PO Box 306

West Valley, NY 14171

716-942-6016 ext 8

TO PAY IN PERSON

Ashford Community Center 9377 Route 240 West Valley Jan Tu/Th 8-5 W 5-7 Sat 9-11 Feb Tu 8-2 Th 12-5

Mar Tu 8-2 Th 12-5

Boyd David C Boyd Joan J 11455 NYS Rte 240 Springville, NY 14141

SWIS S/B/L ADDRESS & LEGAL DESCRIPTION & CK DIGIT

11.001-1-8.2 042200

Address: 11455 Nys Rte 240

Town of: Ashford

Griffith Institute School:

NYS Tax & Finance School District Code:

210 - 1 Family Res

Roll Sect. 1

Parcel Acreage:

Account No.

Bank Code

Estimated State Aid:

CNTY 19,991,024

TOWN 144,476

PROPERTY TAXPAYER'S BILL OF RIGHTS

The Total Assessed Value of this property is:

The Uniform Percentage of Value used to establish assessments in your municipality was:

The assessor estimates the Full Market Value of this property as of July 1, 2012 was:

If you feel your assessment is too high, you have the right to seek a reduction in the future. For further information, please talk to your assessor or go to www.cattco.org/real_property. Please note that the period for filing complaints

on the above assessment has passed.

Value Tax Purpose Full Value Estimate Exemption Wvet C/t 7,440 COUNTY/TOWN 12,000

Value Exemption Tax Purpose Full Value Estimate

73,300

62.00

118,226

PROPERTY TAXES <u>Taxing Purpose</u>	Total Tax Levy	% Change From <u>Prior Year</u>	Taxable Assessed Value or Units	Rates per \$1000 or per Unit	Tax Amount
County Tax - 2014	1,022,579	5.0	65,860.00	13.406789	882.97
Medicaid	600,078	-2.0	65,860.00	7.867488	518.15
Town Tax - 2014	414,872	36.5	65,860.00	5.419489	356.93
West Valley Fire TOTAL	167,093	0.0	73,300.00	2.094571	153.53
If 65 or over, and this is your pr	imary residence, you may be				

eligible for a Sr. Citizen exemption. You must apply by 3/1. For more information, call your assessor at 716/942-6016 Town Clerk/Tax Collector Office has been moved to the Front of the building. Please use front door.

Property description(s): 60/65 06 06

Ashford

Griffith Institute

11455 Nys Rte 240

PENALTY SCHEDULE	Penaity/Interest	<u>Amount</u>	Total Due
Due By: 01/31/2014	0.00	1,911.58	1,911.58
02/28/2014	19.12	1,911.58	1,930.70
03/31/2014	38.23	1,911.58	1,949.81

TOTAL TAXES DUE

\$1,911.58

000133

Apply For Third Party Notification By: 11/30/2014

CHECK BOX [] AND RETURN ENTIRE BILL FOR RECEIPT

2014 TOWN & COUNTY TAXES RECEIVER'S STUB

Pay By: 01/31/2014 0.00 1.911.58 1.911.58 02/28/2014 19.12 1,911.58 1,930.70 03/31/2014 38.23 1,911.58 1,949.81

Bank Code

Bill No.

TOTAL TAXES DUE \$1,911.58

042200 11.001-1-8.2

Boyd David C Boyd Joan J 11455 NYS Rte 240 Springville, NY 14141

Town of:

School:



* For Fiscal Year 01/01/2014 to 12/31/2014

* Warrant Date 12/11/2013

Bill No. Sequence No.

000136

Page No.

118 1 of 1

MAKE CHECKS PAYABLE TO:

Patricia R Dashnaw, Tax Coll PO Box 306

West Valley, NY 14171

716-942-6016 ext 8

TO PAY IN PERSON

Ashford Community Center 9377 Route 240 West Valley Jan Tu/Th 8-5 W 5-7 Sat 9-11

Feb Tu 8-2 Th 12-5 Mar Tu 8-2 Th 12-5

Bradt John Leonard Hayes-Bradt Pinky Lee 5112 Felton Hill Řd West Valley, NY 14071

SWIS S/B/L ADDRESS & LEGAL DESCRIPTION & CK DIGIT

042200 20.004-1-23

Address: 5112 Felton Hill Rd

Town of: Ashford

West Valley Central School:

NYS Tax & Finance School District Code:

68,200

62.00

110,000

210 - 1 Family Res Roll Sect. 1 2.66

Parcel Acreage: Account No.

Bank Code

CNTY 19,991,024 **Estimated State Aid:**

TOWN 144,476

PROPERTY TAXPAYER'S BILL OF RIGHTS

The Total Assessed Value of this property is:

The Uniform Percentage of Value used to establish assessments in your municipality was: The assessor estimates the Full Market Value of this property as of July 1, 2012 was:

If you feel your assessment is too high, you have the right to seek a reduction in the future. For further information, please talk to your assessor or go to www.cattco.org/real_property. Please note that the period for filing complaints on the above assessment has passed.

Exemption	Value Tax Purpose Full Value Estimate	Exemption	<u>Value Tax Purpose</u> <u>Full Value Estimate</u>
Cvet C/t	12,400 COUNTY/TOWN 20,000	Dvet C/t	23,870 COUNTY/TOWN 38,500

PROPERTY TAXES <u>Taxing Purpose</u>		Total Tax Levy	% Change From <u>Prior Year</u>	Taxable Assessed Value or Units	Rates per \$1000 or per Unit	Tax Amount
County Tax - 2014		1,022,579	5.0	31,930.00	13.406789	428.08
Medicaid		600,078	-2.0	31,930.00	7.867488	251.21
Town Tax - 2014		414,872	36.5	31,930.00	5.419489	173.04
School Relevy						2,102.24
West Valley Fire 7	ΓΟΤΑL	167,093	0.0	68,200.00	2.094571	142.85
If 65 or over, and this is	your primary	residence, you may be				
eligible for a Sr. Citizen exemption. You must apply by 3/1.						

For more information, call your assessor at 716/942-6016 Town Clerk/Tax Collector Office has been moved to the Front of the building. Please use front door.

Taxes from one or more prior levies remain due and owing as of 12/10/12. For payment information contact the County Treasurers

Office at 716/701-3296 or 716/938-2290.

Property description(s): 07 05 06 SUB LOT 18 HIGH PINES DR

PENALTY	SCHEDULE	Penaity/Interest	Amount	Total Due
Due By: 0	1/31/2014	0.00	3,097.42	3,097.42
02	2/28/2014	30.97	3,097.42	3,128.39
03	3/31/2014	61.95	3,097.42	3,159.37

TOTAL TAXES DUE

\$3,097.42

Apply For Third Party Notification By: 11/30/2014

5112 Felton Hill Rd

CHECK BOX [] AND RETURN ENTIRE BILL FOR RECEIPT

2014 TOWN & COUNTY TAXES RECEIVER'S STUB Town of: Ashford Pay By: 01/31/2014 0.00 School: West Valley Central

3,097.42 Bank Code 3.097.42 02/28/2014 30.97 3,097.42 3,128.39 03/31/2014 61.95 3,097.42 3,159.37

TOTAL TAXES DUE \$3,097.42

000136

20.004-1-23

** Prior Taxes Due **

Bill No.

042200

Bradt John Leonard Hayes-Bradt Pinky Lee 5112 Felton Hill Rd West Valley, NY 14071



* For Fiscal Year 01/01/2014 to 12/31/2014

* Warrant Date 12/11/2013

Bill No. Sequence No.

000137

Page No.

119 1 of 1

MAKE CHECKS PAYABLE TO:

Patricia R Dashnaw, Tax Coll PO Box 306

West Valley, NY 14171

716-942-6016 ext 8

TO PAY IN PERSON

Ashford Community Center 9377 Route 240 West Valley Jan Tu/Th 8-5 W 5-7 Sat 9-11

Feb Tu 8-2 Th 12-5 Mar Tu 8-2 Th 12-5

Bragg Deane D Bragg Linda L 9470 Rock Springs Rd West Valley, NY 14171 SWIS S/B/L ADDRESS & LEGAL DESCRIPTION & CK DIGIT

19.004-2-8.3 042200

Address: 9470 Rock Springs Rd

Town of: Ashford

School: West Valley Central

NYS Tax & Finance School District Code:

270 - Mfg housing Roll Sect. 1 6.03

Parcel Acreage: Account No.

Bank Code

CNTY 19,991,024 **Estimated State Aid:**

53,000

62.00

85,484

TOWN 144,476

PROPERTY TAXPAYER'S BILL OF RIGHTS

The Total Assessed Value of this property is:

The Uniform Percentage of Value used to establish assessments in your municipality was:

The assessor estimates the Full Market Value of this property as of July 1, 2012 was: If you feel your assessment is too high, you have the right to seek a reduction in the future. For further information, please talk to your assessor or go to www.cattco.org/real_property. Please note that the period for filing complaints

on the above assessment has passed.

Value Tax Purpose Full Value Estimate Value Exemption Exemption Tax Purpose Full Value Estimate

PROPERTY TAXES <u>Taxing Purpose</u>	Total Tax Levy	% Change From <u>Prior Year</u>	Taxable Assessed Value or Units	Rates per \$1000 or per Unit	Tax Amount
County Tax - 2014	1,022,579	5.0	53,000.00	13.406789	710.56
Medicaid	600,078	-2.0	53,000.00	7.867488	416.98
Town Tax - 2014	414,872	36.5	53,000.00	5.419489	287.23
West Valley Fire TOTAL	167,093	0.0	53,000.00	2.094571	111.01
If 65 or over, and this is your primar	y residence, you may be				
eligible for a Sr. Citizen exemption	You must apply by 3/1				

eligible for a Sr. Citizen exemption. You must apply by 3/1. For more information, call your assessor at 716/942-6016 Town Clerk/Tax Collector Office has been moved to the Front of the building. Please use front door.

Property description(s): 47 05 06

PENALTY SCHEDULE	Penalty/Interest	Amount	Total Due	
Due By: 01/31/2014	0.00	1,525.78	1,525.78	TOTAL T
02/28/2014	15.26	1,525.78	1,541.04	
03/31/2014	30.52	1.525.78	1.556.30	

TAXES DUE \$1,525.78

Apply For Third Party Notification By: 11/30/2014

CHECK BOX [] AND RETURN ENTIRE BILL FOR RECEIPT

Bill No. 000137 2014 TOWN & COUNTY TAXES 042200 19.004-2-8.3 RECEIVER'S STUB Ashford Town of: Pay By: 01/31/2014 **Bank Code** 0.00 1.525.78 1,525.78 School: West Valley Central 02/28/2014 15.26 1,525.78 1,541.04 Property Address: 9470 Rock Springs Rd TOTAL TAXES DUE 03/31/2014 30.52 1,525.78 1,556.30 \$1,525.78

Bragg Deane D Bragg Linda L 9470 Rock Springs Rd West Valley, NY 14171



* For Fiscal Year 01/01/2014 to 12/31/2014

* Warrant Date 12/11/2013

Bill No. Sequence No.

000138

Page No.

120 1 of 1

MAKE CHECKS PAYABLE TO:

Patricia R Dashnaw, Tax Coll PO Box 306

West Valley, NY 14171

716-942-6016 ext 8

TO PAY IN PERSON

Ashford Community Center 9377 Route 240 West Valley Jan Tu/Th 8-5 W 5-7 Sat 9-11

Feb Tu 8-2 Th 12-5 Mar Tu 8-2 Th 12-5

Bramer Cynthia 11 Cayadutta St

Johnstsown, NY 12095-2021

SWIS S/B/L ADDRESS & LEGAL DESCRIPTION & CK DIGIT

10.004-1-65 042200

Address: 10591 Rock Springs Rd

Town of: Ashford

Griffith Institute School:

NYS Tax & Finance School District Code:

26,400

62.00

42.581

270 - Mfg housing Roll Sect. 1 Parcel Acreage: 4.37

Account No.

Estimated State Aid:

Bank Code

CNTY 19,991,024

TOWN 144,476

PROPERTY TAXPAYER'S BILL OF RIGHTS

The Total Assessed Value of this property is:

The Uniform Percentage of Value used to establish assessments in your municipality was:

The assessor estimates the Full Market Value of this property as of July 1, 2012 was:

If you feel your assessment is too high, you have the right to seek a reduction in the future. For further information, please talk to your assessor or go to www.cattco.org/real_property. Please note that the period for filing complaints

on the above assessment has passed.

Value Tax Purpose Full Value Estimate Value Exemption Exemption Tax Purpose Full Value Estimate

PROPERTY TAXES Taxing Purpose	Total Tax Levy	% Change From <u>Prior Year</u>	Taxable Assessed Value or Units	Rates per \$1000 or per Unit	Tax Amount
County Tax - 2014	1,022,579	5.0	26,400.00	13.406789	353.94
Medicaid	600,078	-2.0	26,400.00	7.867488	207.70
Town Tax - 2014	414,872	36.5	26,400.00	5.419489	143.07
School Relevy					936.70
West Valley Fire TO	TAL 167,093	0.0	26,400.00	2.094571	55.30
If 65 or over and this is yo	ur primary residence, you may be				

If 65 or over, and this is your primary residence, you may be eligible for a Sr. Citizen exemption. You must apply by 3/1. For more information, call your assessor at 716/942-6016

Town Clerk/Tax Collector Office has been moved to the

Front of the building. Please use front door.

Taxes from one or more prior levies remain due and owing as of 12/10/12. For payment information contact the County Treasurers

Office at 716/701-3296 or 716/938-2290.

Property description(s): 69 06 06 AUTUMN VIEW SUB LOT 1

PENALTY SCHEDULE	Penaity/Interest	<u>Amount</u>	Total Due
Due By: 01/31/2014	0.00	1,696.71	1,696.71
02/28/2014	16.97	1,696.71	1,713.68
03/31/2014	33.93	1,696.71	1,730.64

TOTAL TAXES DUE

\$1,696.71

000138

10.004-1-65

Apply For Third Party Notification By: 11/30/2014

CHECK BOX [] AND RETURN ENTIRE BILL FOR RECEIPT

2014 TOWN & COUNTY TAXES RECEIVER'S STUB

Pay By: 01/31/2014 0.00 1,696,71 1.696.71 02/28/2014 16.97 1,696.71 1,713.68 03/31/2014 33.93 1,696.71 1.730.64

\$1,696.71

Bill No.

042200

Bank Code

** Prior Taxes Due **

TOTAL TAXES DUE

Bramer Cynthia 11 Cayadutta St Johnstsown, NY 12095-2021

Town of:

School:

Property Address:

Ashford

Griffith Institute

10591 Rock Springs Rd



* For Fiscal Year 01/01/2014 to 12/31/2014

* Warrant Date 12/11/2013

Bill No. Sequence No.

14.85

000139

121 1 of 1

Page No.

MAKE CHECKS PAYABLE TO:

Patricia R Dashnaw, Tax Coll PO Box 306

West Valley, NY 14171

716-942-6016 ext 8

TO PAY IN PERSON

Ashford Community Center 9377 Route 240 West Valley Jan Tu/Th 8-5 W 5-7 Sat 9-11

Feb Tu 8-2 Th 12-5

Mar Tu 8-2 Th 12-5

Branco Daniel S Pensa-Branco Paula M 1872 Stone Path Crescent Mississauga, ON, L4XCanada

SWIS S/B/L ADDRESS & LEGAL DESCRIPTION & CK DIGIT

11.002-2-7 042200

Address: 11339 Bolton Rd

Town of: Ashford

Griffith Institute School: NYS Tax & Finance School District Code:

> 240 - Rural res Roll Sect. 1

> > 75,000

62.00

120,968

Parcel Acreage:

Account No. 0894

Bank Code

Estimated State Aid:

CNTY 19,991,024

TOWN 144,476

PROPERTY TAXPAYER'S BILL OF RIGHTS

The Total Assessed Value of this property is:

The Uniform Percentage of Value used to establish assessments in your municipality was:

The assessor estimates the Full Market Value of this property as of July 1, 2012 was:

If you feel your assessment is too high, you have the right to seek a reduction in the future. For further information, please talk to your assessor or go to www.cattco.org/real_property. Please note that the period for filing complaints on the above assessment has passed.

Value Tax Purpose Full Value Estimate Value Exemption Exemption Tax Purpose Full Value Estimate

PROPERTY TAXES Taxing Purpose	<u>S</u>	Total Tax Levy	% Change From <u>Prior Year</u>	Taxable Assessed Value or Units	Rates per \$1000 or per Unit	Tax Amount
County Tax - 2014		1,022,579	5.0	75,000.00	13.406789	1,005.51
Medicaid		600,078	-2.0	75,000.00	7.867488	590.06
Town Tax - 2014		414,872	36.5	75,000.00	5.419489	406.46
West Valley Fire	TOTAL	167,093	0.0	75,000.00	2.094571	157.09
If 65 or over, and this	is vour prima	rv residence, vou may be				

eligible for a Sr. Citizen exemption. You must apply by 3/1. For more information, call your assessor at 716/942-6016

Town Clerk/Tax Collector Office has been moved to the

Front of the building. Please use front door.

Taxes from one or more prior levies remain due and owing as of 12/10/12. For payment information contact the County Treasurers

Office at 716/701-3296 or 716/938-2290.

CONTINUED FAILURE TO PAY ALL OF THE TAXES LEVIED AGAINST THE

Property description(s): 40 06 06

PENALTY SCHEDULE	Penalty/Interest	Amount	Total Due	TOTAL TAXES DIE
Due By: 01/31/2014	0.00	2,159.12	2,159.12	TOTAL TAXES DUE
02/28/2014	21.59	2,159.12	2,180.71	
03/31/2014	43.18	2,159.12	2,202.30	

\$2,159.12

** Prior Taxes Due **

Apply For Third Party Notification By: 11/30/2014

CHECK BOX [] AND RETURN ENTIRE BILL FOR RECEIPT

Bill No. 000139 2014 TOWN & COUNTY TAXES RECEIVER'S STUB 042200 11.002-2-7 Ashford Town of: Pay By: 01/31/2014 **Bank Code** 0.00 2.159.12 2.159.12 School: Griffith Institute 02/28/2014 21.59 2,159.12 2,180.71 Property Address: TOTAL TAXES DUE 11339 Bolton Rd 03/31/2014 2,159.12 2,202.30 43.18 \$2,159.12

Branco Daniel S Pensa-Branco Paula M 1872 Stone Path Crescent Mississauga, ON, L4XCanada



* For Fiscal Year 01/01/2014 to 12/31/2014

* Warrant Date 12/11/2013

Bill No. Sequence No.

83.20

000140

Page No.

122 1 of 1

MAKE CHECKS PAYABLE TO:

Patricia R Dashnaw, Tax Coll PO Box 306

West Valley, NY 14171

716-942-6016 ext 8

TO PAY IN PERSON

Ashford Community Center 9377 Route 240 West Valley Jan Tu/Th 8-5 W 5-7 Sat 9-11 Feb Tu 8-2 Th 12-5 Mar Tu 8-2 Th 12-5

Brautlacht Raymond 11095 Sharp Št

East Concord, NY 14055

SWIS S/B/L ADDRESS & LEGAL DESCRIPTION & CK DIGIT

11.004-2-35.1 042200 Address: Beech Tree Rd

Town of: Ashford

West Valley Central School:

NYS Tax & Finance School District Code:

40,700

62.00

65.645

260 - Seasonal res Roll Sect. 1

Parcel Acreage:

Account No.

Bank Code

Estimated State Aid:

CNTY 19,991,024

TOWN 144,476

PROPERTY TAXPAYER'S BILL OF RIGHTS

The Total Assessed Value of this property is:

The Uniform Percentage of Value used to establish assessments in your municipality was:

The assessor estimates the Full Market Value of this property as of July 1, 2012 was: If you feel your assessment is too high, you have the right to seek a reduction in the future. For further information,

please talk to your assessor or go to www.cattco.org/real_property. Please note that the period for filing complaints on the above assessment has passed.

Value Tax Purpose Full Value Estimate Value Exemption Exemption Tax Purpose Full Value Estimate

PROPERTY TAXES		% Change From	Taxable Assessed Value or Units	Rates per \$1000	
Taxing Purpose	Total Tax Levy	Prior Year		or per Unit	Tax Amount
County Tax - 2014	1,022,579	5.0	40,700.00	13.406789	545.66
Medicaid	600,078	-2.0	40,700.00	7.867488	320.21
Town Tax - 2014	414,872	36.5	40,700.00	5.419489	220.57
West Valley Fire TOTAL	167,093	0.0	40,700.00	2.094571	85.25
If 65 or over, and this is your prima	ry residence, you may be				
eligible for a Sr. Citizen exemption.	You must apply by 3/1.				

For more information, call your assessor at 716/942-6016 Town Clerk/Tax Collector Office has been moved to the Front of the building. Please use front door.

Property description(s): 44/45 06 06

PENALTY SCHEDULE	Penalty/Interest	Amount	Total Due	TOTAL TAVECDIE
Due By: 01/31/2014	0.00	1,171.69	1,171.69	TOTAL TAXES DUE
02/28/2014	11.72	1,171.69	1,183.41	
03/31/2014	23.43	1,171.69	1,195.12	

\$1,171.69

Apply For Third Party Notification By: 11/30/2014

CHECK BOX [] AND RETURN ENTIRE BILL FOR RECEIPT

Bill No. 000140 2014 TOWN & COUNTY TAXES 042200 11.004-2-35.1 RECEIVER'S STUB Ashford Town of: Pay By: 01/31/2014 **Bank Code** 0.00 1.171.69 1.171.69 West Valley Central School: 02/28/2014 11.72 1,171.69 1,183.41 Property Address: Beech Tree Rd TOTAL TAXES DUE 03/31/2014 1,171.69 1,195.12 23.43 \$1,171.69

Brautlacht Raymond 11095 Sharp Št East Concord, NY 14055



* For Fiscal Year 01/01/2014 to 12/31/2014

* Warrant Date 12/11/2013

Bill No. Sequence No.

000141 123 1 of 1

Page No.

MAKE CHECKS PAYABLE TO:

Patricia R Dashnaw, Tax Coll PO Box 306

West Valley, NY 14171

716-942-6016 ext 8

TO PAY IN PERSON

Ashford Community Center 9377 Route 240 West Valley Jan Tu/Th 8-5 W 5-7 Sat 9-11

Feb Tu 8-2 Th 12-5 Mar Tu 8-2 Th 12-5

Brautlacht William 18 Parkdale Dr Lancaster, NY 14086 SWIS S/B/L ADDRESS & LEGAL DESCRIPTION & CK DIGIT

11.004-2-35.3 042200

Address: Beech Tree Rd

Town of: Ashford

West Valley Central School:

NYS Tax & Finance School District Code:

323 - Vacant rural Roll Sect. 1 78.00

20,000

62.00

32,258

Parcel Acreage: Account No.

Bank Code

Estimated State Aid:

CNTY 19,991,024

TOWN 144,476

PROPERTY TAXPAYER'S BILL OF RIGHTS

The Total Assessed Value of this property is:

The Uniform Percentage of Value used to establish assessments in your municipality was: The assessor estimates the Full Market Value of this property as of July 1, 2012 was:

If you feel your assessment is too high, you have the right to seek a reduction in the future. For further information, please talk to your assessor or go to www.cattco.org/real_property. Please note that the period for filing complaints

on the above assessment has passed.

Value Tax Purpose Full Value Estimate Value Exemption Exemption Tax Purpose Full Value Estimate

PROPERTY TAXES <u>Taxing Purpose</u>	Total Tax Levy	% Change From <u>Prior Year</u>	Taxable Assessed Value or Units	Rates per \$1000 or per Unit	Tax Amount
County Tax - 2014	1,022,579	5.0	20,000.00	13.406789	268.14
Medicaid	600,078	-2.0	20,000.00	7.867488	157.35
Town Tax - 2014	414,872	36.5	20,000.00	5.419489	108.39
West Valley Fire TOTAL	167,093	0.0	20,000.00	2.094571	41.89
If 65 or over, and this is your primar	ry residence, you may be				
1' '11 C C C'.'	37 4 1 1 2/1				

eligible for a Sr. Citizen exemption. You must apply by 3/1. For more information, call your assessor at 716/942-6016 Town Clerk/Tax Collector Office has been moved to the Front of the building. Please use front door.

Property description(s): 44-6-6

PENALTY SCHEDULE	Penalty/Interest	Amount	Total Due	TOTAL TAXES DIE
Due By: 01/31/2014	0.00	575.77	575.77	TOTAL TAXES DUE
02/28/2014	5.76	575.77	581.53	
03/31/2014	11.52	575.77	587.29	

\$575.77

Apply For Third Party Notification By: 11/30/2014

CHECK BOX [] AND RETURN ENTIRE BILL FOR RECEIPT

Bill No. 000141 2014 TOWN & COUNTY TAXES 042200 11.004-2-35.3 RECEIVER'S STUB Ashford Town of: Pay By: 01/31/2014 **Bank Code** 0.00 575.77 575.77 West Valley Central School: 02/28/2014 5.76 575.77 581.53 Property Address: Beech Tree Rd TOTAL TAXES DUE 03/31/2014 11.52 575.77 587.29 \$575.77

Brautlacht William 18 Parkdale Dr Lancaster, NY 14086



* For Fiscal Year 01/01/2014 to 12/31/2014

* Warrant Date 12/11/2013

Bill No. Sequence No.

4.02

000142

1 of 1

124 Page No.

MAKE CHECKS PAYABLE TO:

Patricia R Dashnaw, Tax Coll PO Box 306

West Valley, NY 14171

716-942-6016 ext 8

TO PAY IN PERSON

Ashford Community Center 9377 Route 240 West Valley Jan Tu/Th 8-5 W 5-7 Sat 9-11

Feb Tu 8-2 Th 12-5 Mar Tu 8-2 Th 12-5

Breindel Daniel J Breindel Lisa A 4987 Creek Rd

Springville, NY 14141-9515

SWIS S/B/L ADDRESS & LEGAL DESCRIPTION & CK DIGIT

3.004-2-4 042200 Address: Bolton Rd

Town of: Ashford

Griffith Institute School:

NYS Tax & Finance School District Code:

314 - Rural vac<10 Roll Sect. 1

800

62.00

1.290

Parcel Acreage:

Account No.

Bank Code

Estimated State Aid:

CNTY 19,991,024

TOWN 144,476

PROPERTY TAXPAYER'S BILL OF RIGHTS

The Total Assessed Value of this property is:

The Uniform Percentage of Value used to establish assessments in your municipality was:

The assessor estimates the Full Market Value of this property as of July 1, 2012 was:

If you feel your assessment is too high, you have the right to seek a reduction in the future. For further information, please talk to your assessor or go to www.cattco.org/real_property. Please note that the period for filing complaints

on the above assessment has passed.

Value Tax Purpose Full Value Estimate Value Exemption Exemption Tax Purpose Full Value Estimate

PROPERTY TAXES Taxing Purpose	Total Tax Levy	% Change From Prior Year	Taxable Assessed Value or Units	Rates per \$1000 or per Unit	Tax Amount
Taxing I til post	Total Tax Levy	THUI Tear		or per cint	Tax Amount
County Tax - 2014	1,022,579	5.0	800.00	13.406789	10.73
Medicaid	600,078	-2.0	800.00	7.867488	6.29
Town Tax - 2014	414,872	36.5	800.00	5.419489	4.34
West Valley Fire TOTAL	167,093	0.0	800.00	2.094571	1.68
If 65 or over, and this is your prin	nary residence, you may be				
eligible for a Sr. Citizen exemption	n You must apply by 3/1				

eligible for a Sr. Citizen exemption. You must apply by 3/1. For more information, call your assessor at 716/942-6016 Town Clerk/Tax Collector Office has been moved to the Front of the building. Please use front door.

Property description(s): 41 06 06

PENALTY SCHEDULE	Penalty/Interest	Amount	Total Due	TOTAL TAVECDUE
Due By: 01/31/2014	0.00	23.04	23.04	TOTAL TAXES DUE
02/28/2014	0.23	23.04	23.27	
03/31/2014	0.46	23.04	23.50	

\$23.04

Apply For Third Party Notification By: 11/30/2014

CHECK BOX [] AND RETURN ENTIRE BILL FOR RECEIPT

Bill No. 000142 2014 TOWN & COUNTY TAXES RECEIVER'S STUB 042200 3.004-2-4 Ashford Town of: Pay By: 01/31/2014 **Bank Code** 0.00 23.04 23.04 School: Griffith Institute 02/28/2014 0.23 23.04 23.27 Property Address: TOTAL TAXES DUE Bolton Rd 03/31/2014 23.04 23.50 0.46 \$23.04

Breindel Daniel J Breindel Lisa A 4987 Creek Rd Springville, NY 14141-9515



* For Fiscal Year 01/01/2014 to 12/31/2014

* Warrant Date 12/11/2013

Bill No. Sequence No.

000143

Page No.

125 1 of 1

MAKE CHECKS PAYABLE TO:

Patricia R Dashnaw, Tax Coll PO Box 306

West Valley, NY 14171

716-942-6016 ext 8

TO PAY IN PERSON

Ashford Community Center 9377 Route 240 West Valley Jan Tu/Th 8-5 W 5-7 Sat 9-11

Feb Tu 8-2 Th 12-5 Mar Tu 8-2 Th 12-5

Bricken Buford Powell Heirs Of B P Bricken 317 Sharondale Dr Tullahoma, TN 27288

SWIS S/B/L ADDRESS & LEGAL DESCRIPTION & CK DIGIT

20.002-3-10.4 042200 Address: Beech Tree Rd

Town of: Ashford

West Valley Central School:

NYS Tax & Finance School District Code:

314 - Rural vac<10 Roll Sect. 1 Parcel Acreage: 5.20

Account No.

Bank Code

CNTY 19,991,024 **Estimated State Aid:** 4,700

62.00

7.581

TOWN 144,476

PROPERTY TAXPAYER'S BILL OF RIGHTS

The Total Assessed Value of this property is:

The Uniform Percentage of Value used to establish assessments in your municipality was: The assessor estimates the Full Market Value of this property as of July 1, 2012 was:

If you feel your assessment is too high, you have the right to seek a reduction in the future. For further information, please talk to your assessor or go to www.cattco.org/real_property. Please note that the period for filing complaints

on the above assessment has passed.

Value Tax Purpose Full Value Estimate Value Exemption Exemption Tax Purpose Full Value Estimate

PROPERTY TAXES Taxing Purpose	<u>S</u>	Total Tax Levy	% Change From <u>Prior Year</u>	Taxable Assessed Value or Units	Rates per \$1000 or per Unit	Tax Amount
County Tax - 2014		1,022,579	5.0	4,700.00	13.406789	63.01
Medicaid		600,078	-2.0	4,700.00	7.867488	36.98
Town Tax - 2014		414,872	36.5	4,700.00	5.419489	25.47
West Valley Fire	TOTAL	167,093	0.0	4,700.00	2.094571	9.84
If 65 or over and this	ic vour prima	ry racidanca, you may ba				

If 65 or over, and this is your primary residence, you may be eligible for a Sr. Citizen exemption. You must apply by 3/1. For more information, call your assessor at 716/942-6016 Town Clerk/Tax Collector Office has been moved to the Front of the building. Please use front door.

Property description(s): 43 06 06

PENALTY SCHEDULE	Penalty/Interest	Amount	Total Due	TOTAL TAVECDIE
Due By: 01/31/2014	0.00	135.30	135.30	TOTAL TAXES DUE
02/28/2014	1.35	135.30	136.65	
03/31/2014	2.71	135.30	138.01	

\$135.30

Apply For Third Party Notification By: 11/30/2014

CHECK BOX [] AND RETURN ENTIRE BILL FOR RECEIPT

Bill No. 000143 2014 TOWN & COUNTY TAXES 042200 20.002-3-10.4 RECEIVER'S STUB Ashford Town of: Pay By: 01/31/2014 **Bank Code** 0.00 135.30 135.30 School: West Valley Central 02/28/2014 1.35 135.30 136.65 Property Address: Beech Tree Rd TOTAL TAXES DUE 03/31/2014 2.71 135.30 138.01 \$135.30

Bricken Buford Powell Heirs Of B P Bricken 317 Sharondale Dr Tullahoma, TN 27288



* For Fiscal Year 01/01/2014 to 12/31/2014

* Warrant Date 12/11/2013

Bill No. Sequence No.

000146

Page No.

126 1 of 1

MAKE CHECKS PAYABLE TO:

Patricia R Dashnaw, Tax Coll PO Box 306

West Valley, NY 14171

716-942-6016 ext 8

TO PAY IN PERSON

Ashford Community Center 9377 Route 240 West Valley Jan Tu/Th 8-5 W 5-7 Sat 9-11

Feb Tu 8-2 Th 12-5 Mar Tu 8-2 Th 12-5

Brooks Edward W Brooks Jean M L/U 10740 Edies Rd Springville, NY 14141 SWIS S/B/L ADDRESS & LEGAL DESCRIPTION & CK DIGIT

10.004-1-55 042200 Address: 10740 Edies Rd

Town of: Ashford Griffith Institute School:

NYS Tax & Finance School District Code:

62,600

62.00

210 - 1 Family Res Roll Sect. 1

Parcel Acreage: 3.21

Account No.

Bank Code

Estimated State Aid:

CNTY 19,991,024

TOWN 144,476

PROPERTY TAXPAYER'S BILL OF RIGHTS

The Total Assessed Value of this property is:

The Uniform Percentage of Value used to establish assessments in your municipality was: The assessor estimates the Full Market Value of this property as of July 1, 2012 was:

100.968 If you feel your assessment is too high, you have the right to seek a reduction in the future. For further information, please talk to your assessor or go to www.cattco.org/real_property. Please note that the period for filing complaints

on the above assessment has passed.

For more information, call your assessor at 716/942-6016 Town Clerk/Tax Collector Office has been moved to the

Front of the building. Please use front door.

Value Tax Purpose Full Value Estimate Value Exemption Exemption Tax Purpose Full Value Estimate

PROPERTY TAXES Taxing Purpose	Total Tax Levy	% Change From <u>Prior Year</u>	Taxable Assessed Value or Units	Rates per \$1000 or per Unit	Tax Amount
County Tax - 2014	1,022,579	5.0	62,600.00	13.406789	839.26
Medicaid	600,078	-2.0	62,600.00	7.867488	492.50
Town Tax - 2014	414,872	36.5	62,600.00	5.419489	339.26
West Valley Fire TOTAL	167,093	0.0	62,600.00	2.094571	131.12
If 65 or over, and this is your primar	y residence, you may be				
eligible for a Sr. Citizen exemption.	You must apply by 3/1.				

Property description(s): 74 06 06 AUTUMN VIEW SUB LOT 16

I charty/Interest	Amount	Total Due
0.00	1,802.14	1,802.14
18.02	1,802.14	1,820.16
36.04	1,802.14	1,838.18
	0.00 18.02	18.02 1,802.14

TOTAL TAXES DUE

\$1,802.14

\$1,802.14

Apply For Third Party Notification By: 11/30/2014

CHECK BOX [] AND RETURN ENTIRE BILL FOR RECEIPT

Bill No. 000146 2014 TOWN & COUNTY TAXES 042200 RECEIVER'S STUB 10.004-1-55 Ashford Town of: Pay By: 01/31/2014 **Bank Code** 0.00 1.802.14 1.802.14 School: Griffith Institute 02/28/2014 18.02 1,802.14 1,820.16 Property Address: 10740 Edies Rd TOTAL TAXES DUE 03/31/2014 1,802.14 1,838.18 36.04

Brooks Edward W Brooks Jean M L/U 10740 Edies Rd Springville, NY 14141



* For Fiscal Year 01/01/2014 to 12/31/2014

* Warrant Date 12/11/2013

Bill No. Sequence No.

1.72

000147 127

Page No. 1 of 1

MAKE CHECKS PAYABLE TO:

Patricia R Dashnaw, Tax Coll PO Box 306

West Valley, NY 14171

716-942-6016 ext 8

TO PAY IN PERSON

Ashford Community Center 9377 Route 240 West Valley Jan Tu/Th 8-5 W 5-7 Sat 9-11 Feb Tu 8-2 Th 12-5

Mar Tu 8-2 Th 12-5

Broomfield James W Broomfield Rae A 6140 Emerson Rd West Valley, NY 14171 SWIS S/B/L ADDRESS & LEGAL DESCRIPTION & CK DIGIT

11.003-1-3.6 042200

Address: 6140 Emerson Rd

Town of: Ashford

Griffith Institute School:

NYS Tax & Finance School District Code:

94,200

62.00

151.935

210 - 1 Family Res Roll Sect. 1

Parcel Acreage: Account No.

Bank Code

Estimated State Aid:

CNTY 19,991,024

TOWN 144,476

PROPERTY TAXPAYER'S BILL OF RIGHTS

The Total Assessed Value of this property is:

The Uniform Percentage of Value used to establish assessments in your municipality was:

The assessor estimates the Full Market Value of this property as of July 1, 2012 was:

If you feel your assessment is too high, you have the right to seek a reduction in the future. For further information, please talk to your assessor or go to www.cattco.org/real_property. Please note that the period for filing complaints

on the above assessment has passed.

Value Tax Purpose Full Value Estimate Exemption Exemption

Value Tax Purpose Full Value Estimate

PROPERTY TAXES Taxing Purpose	Total Tax Levy	% Change From <u>Prior Year</u>	Taxable Assessed Value or Units	Rates per \$1000 or per Unit	Tax Amount
County Tax - 2014	1,022,579	5.0	94,200.00	13.406789	1,262.92
Medicaid	600,078	-2.0	94,200.00	7.867488	741.12
Town Tax - 2014	414,872	36.5	94,200.00	5.419489	510.52
School Relevy					2,682.37
West Valley Fire TOTA	AL 167,093	0.0	94,200.00	2.094571	197.31
If 65 or over, and this is your	primary residence, you may be				
eligible for a Sr. Citizen ever	nntion Vou must apply by 3/1				

eligible for a Sr. Citizen exemption. You must apply by 3/1. For more information, call your assessor at 716/942-6016 Town Clerk/Tax Collector Office has been moved to the Front of the building. Please use front door.

Property description(s): 64 06 06

PENALTY SCHEDULE	Penalty/Interest	<u>Amount</u>	Total Due	,
Due By: 01/31/2014	0.00	5,394.24	5,394.24	
02/28/2014	53.94	5,394.24	5,448.18	
03/31/2014	107.88	5,394.24	5,502.12	

TOTAL TAXES DUE

\$5,394.24

\$5,394.24

Apply For Third Party Notification By: 11/30/2014

CHECK BOX [] AND RETURN ENTIRE BILL FOR RECEIPT

Bill No. 000147 2014 TOWN & COUNTY TAXES 042200 11.003-1-3.6 RECEIVER'S STUB Ashford Town of: Pay By: 01/31/2014 **Bank Code** 0.00 5,394,24 5,394,24 School: Griffith Institute 02/28/2014 53.94 5,394.24 5,448.18 Property Address: TOTAL TAXES DUE 6140 Emerson Rd 107.88 03/31/2014 5,394.24 5,502.12

Broomfield James W Broomfield Rae A 6140 Emerson Rd West Valley, NY 14171



* For Fiscal Year 01/01/2014 to 12/31/2014

* Warrant Date 12/11/2013

Bill No. Sequence No.

000148

1 of 1

Page No.

128

MAKE CHECKS PAYABLE TO:

Patricia R Dashnaw, Tax Coll PO Box 306

West Valley, NY 14171

716-942-6016 ext 8

TO PAY IN PERSON

Ashford Community Center 9377 Route 240 West Valley Jan Tu/Th 8-5 W 5-7 Sat 9-11

Feb Tu 8-2 Th 12-5 Mar Tu 8-2 Th 12-5

Brown Judson C Brown Deborah S 9969 Burns Hill Rd West Valley, NY 14171 SWIS S/B/L ADDRESS & LEGAL DESCRIPTION & CK DIGIT

20.004-1-3.1 042200

Address: 9969 Burns Hill Rd

Town of: Ashford

School: West Valley Central

NYS Tax & Finance School District Code:

144,800

233.548

62.00

240 - Rural res Roll Sect. 1

Parcel Acreage: 1041

Account No.

Bank Code

CNTY 19,991,024 **Estimated State Aid:**

13.15

TOWN 144,476

PROPERTY TAXPAYER'S BILL OF RIGHTS

The Total Assessed Value of this property is:

The Uniform Percentage of Value used to establish assessments in your municipality was: The assessor estimates the Full Market Value of this property as of July 1, 2012 was:

If you feel your assessment is too high, you have the right to seek a reduction in the future. For further information, please talk to your assessor or go to www.cattco.org/real_property. Please note that the period for filing complaints

on the above assessment has passed.

Exemption	<u>Value</u>	Tax Purpose	Full Value Estimate	Exemption	Value	Tax Purpose	Full Value Estimate
------------------	--------------	-------------	---------------------	------------------	-------	-------------	---------------------

PROPERTY TAXES		% Change From	Taxable Assessed Value or Units	Rates per \$1000			
Taxing Purpose	Total Tax Levy	Prior Year	14.14.0 12.55.55.0 V 4.14.0 02 01.14.5	or per Unit	Tax Amount		
County Tax - 2014	1,022,579	5.0	144,800.00	13.406789	1,941.30		
Medicaid	600,078	-2.0	144,800.00	7.867488	1,139.21		
Town Tax - 2014	414,872	36.5	144,800.00	5.419489	784.74		
West Valley Fire TO	TAL 167,093	0.0	144,800.00	2.094571	303.29		
If 65 or over, and this is yo	our primary residence, you may be						
eligible for a Sr. Citizen ex							
For more information, call your assessor at 716/942-6016							
Town Clerk/Tax Collector	Office has been moved to the						

Property description(s): 16-05-06

Front of the building. Please use front door.

PENALTY SCHEDULE	Penalty/Interest	Amount	Total Due	TOTAL TAVECDUE
Due By: 01/31/2014	0.00	4,168.54	4,168.54	TOTAL TAXES DUE
02/28/2014	41.69	4,168.54	4,210.23	
03/31/2014	83.37	4.168.54	4.251.91	

\$4,168.54

Apply For Third Party Notification By: 11/30/2014

CHECK BOX [] AND RETURN ENTIRE BILL FOR RECEIPT

Bill No. 000148 2014 TOWN & COUNTY TAXES 042200 20.004-1-3.1 RECEIVER'S STUB Ashford Town of: Pay By: 01/31/2014 **Bank Code** 0.00 4.168.54 4.168.54 School: West Valley Central 02/28/2014 41.69 4,168.54 4,210.23 Property Address: 9969 Burns Hill Rd TOTAL TAXES DUE 03/31/2014 4,168.54 4,251.91 83.37 \$4,168.54

Brown Judson C Brown Deborah S 9969 Burns Hill Rd West Valley, NY 14171



* For Fiscal Year 01/01/2014 to 12/31/2014

* Warrant Date 12/11/2013

Bill No. Sequence No.

000149 129

Page No.

129 1 of 1

MAKE CHECKS PAYABLE TO:

Patricia R Dashnaw, Tax Coll

PO Box 306 West Valley, NY 14171

716-942-6016 ext 8

TO PAY IN PERSON

Ashford Community Center 9377 Route 240 West Valley Jan Tu/Th 8-5 W 5-7 Sat 9-11

Feb Tu 8-2 Th 12-5 Mar Tu 8-2 Th 12-5

Brown Wilfred J Jr 7112 Townline Rd Derby, NY 14047

SWIS S/B/L ADDRESS & LEGAL DESCRIPTION & CK DIGIT

042200 20.001-1-30 Address: Fox Valley Rd

Town of: Ashford

School: West Valley Central

NYS Tax & Finance School District Code:

8,800

62.00

14,194

323 - Vacant rural Roll Sect. 1

Parcel Acreage:

10.93

Account No. 010

Bank Code

Estimated State Aid: CNTY 19,991,024

TOWN 144,476

PROPERTY TAXPAYER'S BILL OF RIGHTS

The Total Assessed Value of this property is:

The Uniform Percentage of Value used to establish assessments in your municipality was:

The assessor estimates the Full Market Value of this property as of July 1, 2012 was:

If you feel your assessment is too high, you have the right to seek a reduction in the future. For further information, please talk to your assessor or go to www.cattco.org/real_property. Please note that the period for filing complaints

on the above assessment has passed.

Town Clerk/Tax Collector Office has been moved to the

Front of the building. Please use front door.

Exemption Value Tax Purpose Full Value Estimate Exemption Value Tax Purpose Full Value Estimate

PROPERTY TAXES Taxing Purpose	Total Tax Levy	% Change From Prior Year	Taxable Assessed Value or Units	Rates per \$1000 or per Unit	Tax Amount		
Taxing Turpose	Total Tax Ecvy	11101 Icai		or per cint	1 ax Amount		
County Tax - 2014	1,022,579	5.0	8,800.00	13.406789	117.98		
Medicaid	600,078	-2.0	8,800.00	7.867488	69.23		
Town Tax - 2014	414,872	36.5	8,800.00	5.419489	47.69		
West Valley Fire TOTAL	167,093	0.0	8,800.00	2.094571	18.43		
If 65 or over, and this is your p	rimary residence, you may be						
eligible for a Sr. Citizen exemp	otion. You must apply by 3/1.						
For more information, call your assessor at 716/942-6016							

Property description(s): 49-06-06

renaity/interest	Amount	1 otal Due	<u>е</u> т	
0.00	253.33	253.33	I	
2.53	253.33	255.86		
5.07	253.33	258.40		
	0.00 2.53	0.00 253.33 2.53 253.33	0.00 253.33 253.33 2.53 253.33 255.86	

ΓΟΤΑL TAXES DUE

\$253.33

Apply For Third Party Notification By: 11/30/2014

Taxes paid by _____CA CH

CHECK BOX [] AND RETURN ENTIRE BILL FOR RECEIPT

Bill No. 2014 TOWN & COUNTY TAXES 000149 042200 RECEIVER'S STUB 20.001-1-30 Ashford Town of: Pay By: 01/31/2014 **Bank Code** 0.00 253.33 253.33 School: West Valley Central 02/28/2014 2.53 253.33 255.86 Property Address: Fox Valley Rd TOTAL TAXES DUE 03/31/2014 5.07 253.33 258.40 \$253.33

Brown Wilfred J Jr 7112 Townline Rd Derby, NY 14047



* For Fiscal Year 01/01/2014 to 12/31/2014

* Warrant Date 12/11/2013

Bill No. Sequence No.

35.68

000151 130

Page No.

1 of 1

MAKE CHECKS PAYABLE TO:

Patricia R Dashnaw, Tax Coll PO Box 306

West Valley, NY 14171

716-942-6016 ext 8

TO PAY IN PERSON

Ashford Community Center 9377 Route 240 West Valley Jan Tu/Th 8-5 W 5-7 Sat 9-11 Feb Tu 8-2 Th 12-5

Mar Tu 8-2 Th 12-5

Bryce Charles Nancy 148 Tennyson Ter Williamsville, NY 14221

SWIS S/B/L ADDRESS & LEGAL DESCRIPTION & CK DIGIT

19.001-2-29 042200

Address: Us Rte 219 (Off)

Town of: Ashford

West Valley Central School:

NYS Tax & Finance School District Code:

27,100

62.00

43,710

260 - Seasonal res Roll Sect. 1

Parcel Acreage:

0399 Account No.

Bank Code

Estimated State Aid:

CNTY 19,991,024

TOWN 144,476

PROPERTY TAXPAYER'S BILL OF RIGHTS

The Total Assessed Value of this property is:

The Uniform Percentage of Value used to establish assessments in your municipality was: The assessor estimates the Full Market Value of this property as of July 1, 2012 was:

If you feel your assessment is too high, you have the right to seek a reduction in the future. For further information, please talk to your assessor or go to www.cattco.org/real_property. Please note that the period for filing complaints

on the above assessment has passed.

Exemption	Value	Tax Purpose	Full Value Estimate	Exemption	Value	Tax Purpose	Full Value Estimate
Exchiption	v aruc	Tux Turpose	I dii value Estillate	Excliption	v aruc	Tax Turpose	Tull value Estillate

PROPERTY TAXES Taxing Purpose	<u>Total Tax Levy</u>	% Change From <u>Prior Year</u>	Taxable Assessed Value or Units	Rates per \$1000 or per Unit	Tax Amount				
County Tax - 2014	1,022,579	5.0	27,100.00	13.406789	363.32				
Medicaid	600,078	-2.0	27,100.00	7.867488	213.21				
Town Tax - 2014	414,872	36.5	27,100.00	5.419489	146.87				
West Valley Fire TOT	TAL 167,093	0.0	27,100.00	2.094571	56.76				
If 65 or over, and this is you	ır primary residence, you may be								
eligible for a Sr. Citizen exemption. You must apply by 3/1.									
For more information, call y	For more information, call your assessor at 716/942-6016								
Town Clerk/Tax Collector C	Office has been moved to the								

Property description(s): 10/11 06 07

Front of the building. Please use front door.

PENALTY SCHEDULE <u>Penalty/Interest</u> <u>Amount</u> <u>Total</u>	
Due By: 01/31/2014 0.00 780.16	80.16
02/28/2014 7.80 780.16	87.96
03/31/2014 15.60 780.16	95.76

TOTAL TAXES DUE

\$780.16

Apply For Third Party Notification By: 11/30/2014

CHECK BOX [] AND RETURN ENTIRE BILL FOR RECEIPT

Bill No. 000151 2014 TOWN & COUNTY TAXES 042200 19.001-2-29 RECEIVER'S STUB Ashford Town of: 780.16 Bank Code Pay By: 01/31/2014 0.00 780.16 School: West Valley Central 02/28/2014 7.80 780.16 787.96 Property Address: Us Rte 219 (Off) TOTAL TAXES DUE 03/31/2014 780.16 795.76 15.60 \$780.16

Bryce Charles Nancy 148 Tennyson Ter Williamsville, NY 14221



* For Fiscal Year 01/01/2014 to 12/31/2014

* Warrant Date 12/11/2013

Bill No. Sequence No.

000152 131

Page No.

1 of 1

MAKE CHECKS PAYABLE TO:

Patricia R Dashnaw, Tax Coll PO Box 306

West Valley, NY 14171

716-942-6016 ext 8

TO PAY IN PERSON

Ashford Community Center 9377 Route 240 West Valley Jan Tu/Th 8-5 W 5-7 Sat 9-11

Feb Tu 8-2 Th 12-5 Mar Tu 8-2 Th 12-5

Buckley David A 6478 Ashford Hollow Rd West Valley, NY 14171

SWIS S/B/L ADDRESS & LEGAL DESCRIPTION & CK DIGIT

28.002-2-7 042200

Address: 6478 Ashford Hollow Rd

Town of: Ashford

West Valley Central School:

NYS Tax & Finance School District Code:

112,100

180,806

62.00

240 - Rural res Roll Sect. 1

Parcel Acreage: 83.74

Account No. 0080

Bank Code

CNTY 19,991,024 **Estimated State Aid:**

TOWN 144,476

PROPERTY TAXPAYER'S BILL OF RIGHTS

The Total Assessed Value of this property is:

The Uniform Percentage of Value used to establish assessments in your municipality was:

The assessor estimates the Full Market Value of this property as of July 1, 2012 was:

If you feel your assessment is too high, you have the right to seek a reduction in the future. For further information, please talk to your assessor or go to www.cattco.org/real_property. Please note that the period for filing complaints

on the above assessment has passed.

Value Tax Purpose Full Value Estimate Value Exemption Exemption Tax Purpose Full Value Estimate

PROPERTY TAXES		% Change From	Taxable Assessed Value or Units	Rates per \$1000	
Taxing Purpose	Total Tax Levy	Prior Year		or per Unit	Tax Amount
County Tax - 2014	1,022,579	5.0	112,100.00	13.406789	1,502.90
Medicaid	600,078	-2.0	112,100.00	7.867488	881.95
Town Tax - 2014	414,872	36.5	112,100.00	5.419489	607.52
West Valley Fire TOTAL	167,093	0.0	112,100.00	2.094571	234.80
If 65 or over, and this is your primary residence, you may be					
1: 11.1 6 0 00:	37 . 1 1 0/1				

eligible for a Sr. Citizen exemption. You must apply by 3/1. For more information, call your assessor at 716/942-6016 Town Clerk/Tax Collector Office has been moved to the Front of the building. Please use front door.

Property description(s): 45/46 05 06

Penalty/Interest	<u>Amount</u>	<u> 1 otai Due</u>
0.00	3,227.17	3,227.17
32.27	3,227.17	3,259.44
64.54	3,227.17	3,291.71
	0.00 32.27	0.00 3,227.17 32.27 3,227.17

TOTAL TAXES DUE

\$3,227.17

Apply For Third Party Notification By: 11/30/2014

CHECK BOX [] AND RETURN ENTIRE BILL FOR RECEIPT

2014 TOWN & COUNTY TAXES RECEIVER'S STUB

Pay By: 01/31/2014 0.00 3,227,17 3,227,17 02/28/2014 32.27 3,227.17

3,259.44 03/31/2014 64.54 3,227.17 3,291.71

TOTAL TAXES DUE

Bill No.

042200

Bank Code

\$3,227.17

000152

28.002-2-7

Buckley David A 6478 Ashford Hollow Rd West Valley, NY 14171

Town of:

School:

Property Address:

Ashford

West Valley Central

6478 Ashford Hollow Rd



* For Fiscal Year 01/01/2014 to 12/31/2014

* Warrant Date 12/11/2013

Bill No. Sequence No.

000153

Page No. 1 of 1

132

MAKE CHECKS PAYABLE TO:

Patricia R Dashnaw, Tax Coll PO Box 306

West Valley, NY 14171 716-942-6016 ext 8

TO PAY IN PERSON

Ashford Community Center 9377 Route 240 West Valley Jan Tu/Th 8-5 W 5-7 Sat 9-11

Feb Tu 8-2 Th 12-5 Mar Tu 8-2 Th 12-5

Buckley David A 6478 Ashford Hollow Rd West Valley, NY 14171

SWIS S/B/L ADDRESS & LEGAL DESCRIPTION & CK DIGIT

28.002-2-9 042200

Address: Ashford Hollow Rd

Town of: Ashford

West Valley Central School:

NYS Tax & Finance School District Code:

312 - Vac w/imprv Roll Sect. 1

4.39

Parcel Acreage: Account No.

Bank Code

CNTY 19,991,024 **Estimated State Aid:** 7,000

62.00

11.290

TOWN 144,476

PROPERTY TAXPAYER'S BILL OF RIGHTS

The Total Assessed Value of this property is:

Town Clerk/Tax Collector Office has been moved to the

Front of the building. Please use front door.

The Uniform Percentage of Value used to establish assessments in your municipality was: The assessor estimates the Full Market Value of this property as of July 1, 2012 was:

If you feel your assessment is too high, you have the right to seek a reduction in the future. For further information,

please talk to your assessor or go to www.cattco.org/real_property. Please note that the period for filing complaints on the above assessment has passed.

Value Tax Purpose Full Value Estimate Value Exemption Exemption Tax Purpose Full Value Estimate

PROPERTY TAXES	<u>S</u>		% Change From	Taxable Assessed Value or Units	Rates per \$1000	
Taxing Purpose		Total Tax Levy	Prior Year	Tunus Tabbesseu Vuide 62 Cinus	or per Unit	Tax Amount
County Tax - 2014		1,022,579	5.0	7,000.00	13.406789	93.85
Medicaid		600,078	-2.0	7,000.00	7.867488	55.07
Town Tax - 2014		414,872	36.5	7,000.00	5.419489	37.94
West Valley Fire	TOTAL	167,093	0.0	7,000.00	2.094571	14.66
If 65 or over, and this is your primary residence, you may be						
eligible for a Sr. Citizen exemption. You must apply by 3/1.						
For more information, call your assessor at 716/942-6016						

Property description(s): 45 05 06

PENALTY SCHEDULE	Penalty/Interest	Amount	Total Due	TO
Due By: 01/31/2014	0.00	201.52	201.52	TO
02/28/2014	2.02	201.52	203.54	
03/31/2014	4.03	201.52	205.55	

DTAL TAXES DUE

\$201.52

Apply For Third Party Notification By: 11/30/2014

CHECK BOX [] AND RETURN ENTIRE BILL FOR RECEIPT

Bill No. 000153 2014 TOWN & COUNTY TAXES 042200 RECEIVER'S STUB 28.002-2-9 Ashford Town of: Pay By: 01/31/2014 **Bank Code** 0.00 201.52 201.52 School: West Valley Central 02/28/2014 2.02 201.52 203.54 Property Address: Ashford Hollow Rd TOTAL TAXES DUE 03/31/2014 4.03 201.52 205.55 \$201.52

Buckley David A 6478 Ashford Hollow Rd West Valley, NY 14171



* For Fiscal Year 01/01/2014 to 12/31/2014

* Warrant Date 12/11/2013

Bill No. Sequence No.

000154 133

Page No.

1 of 1

MAKE CHECKS PAYABLE TO:

Patricia R Dashnaw, Tax Coll PO Box 306

West Valley, NY 14171

716-942-6016 ext 8

TO PAY IN PERSON

Ashford Community Center 9377 Route 240 West Valley Jan Tu/Th 8-5 W 5-7 Sat 9-11 Feb Tu 8-2 Th 12-5

Mar Tu 8-2 Th 12-5

Buckley David A 6478 Ashford Hollow Rd West Valley, NY 14171

SWIS S/B/L ADDRESS & LEGAL DESCRIPTION & CK DIGIT

28.002-2-10 042200

Address: Ashford Hollow Rd

Town of: Ashford

West Valley Central School:

NYS Tax & Finance School District Code:

314 - Rural vac<10 Roll Sect. 1

3.62

Parcel Acreage:

Account No.

Bank Code

CNTY 19,991,024 **Estimated State Aid:** 5,200

62.00

8,387

TOWN 144,476

PROPERTY TAXPAYER'S BILL OF RIGHTS

The Total Assessed Value of this property is:

The Uniform Percentage of Value used to establish assessments in your municipality was:

The assessor estimates the Full Market Value of this property as of July 1, 2012 was:

If you feel your assessment is too high, you have the right to seek a reduction in the future. For further information, please talk to your assessor or go to www.cattco.org/real_property. Please note that the period for filing complaints

on the above assessment has passed.

For more information, call your assessor at 716/942-6016 Town Clerk/Tax Collector Office has been moved to the

Value Tax Purpose Full Value Estimate Value Exemption Exemption Tax Purpose Full Value Estimate

PROPERTY TAXE	<u>S</u>		% Change From	Taxable Assessed Value or Units	Rates per \$1000	
Taxing Purpose		Total Tax Levy	Prior Year		or per Unit	Tax Amount
County Tax - 2014		1,022,579	5.0	5,200.00	13.406789	69.72
Medicaid		600,078	-2.0	5,200.00	7.867488	40.91
Town Tax - 2014		414,872	36.5	5,200.00	5.419489	28.18
West Valley Fire	TOTAL	167,093	0.0	5,200.00	2.094571	10.89
If 65 or over, and this is your primary residence, you may be						
eligible for a Sr. Citizen exemption. You must apply by 3/1.						

Property description(s): 45 05 06

Front of the building. Please use front door.

PENALTY SCHEDULE	Penalty/Interest	<u>Amount</u>	<u> 1 otal Due</u>	TO
Due By: 01/31/2014	0.00	149.70	149.70	TOT
02/28/2014	1.50	149.70	151.20	
03/31/2014	2.99	149.70	152.69	

TAL TAXES DUE

\$149.70

Apply For Third Party Notification By: 11/30/2014

CHECK BOX [] AND RETURN ENTIRE BILL FOR RECEIPT

Bill No. 000154 2014 TOWN & COUNTY TAXES 042200 RECEIVER'S STUB 28.002-2-10 Ashford Town of: Pay By: 01/31/2014 Bank Code 0.00 149.70 149.70 School: West Valley Central 02/28/2014 1.50 149.70 151.20 Property Address: Ashford Hollow Rd TOTAL TAXES DUE 03/31/2014 2.99 149.70 152.69 \$149.70

Buckley David A 6478 Ashford Hollow Rd West Valley, NY 14171



* For Fiscal Year 01/01/2014 to 12/31/2014

* Warrant Date 12/11/2013

Bill No. Sequence No.

000155

Page No.

134 1 of 1

MAKE CHECKS PAYABLE TO:

Patricia R Dashnaw, Tax Coll PO Box 306

West Valley, NY 14171

716-942-6016 ext 8

TO PAY IN PERSON

Ashford Community Center 9377 Route 240 West Valley Jan Tu/Th 8-5 W 5-7 Sat 9-11 Feb Tu 8-2 Th 12-5

Mar Tu 8-2 Th 12-5

Buckley David A 6478 Ashford Hollow Rd West Valley, NY 14171

SWIS S/B/L ADDRESS & LEGAL DESCRIPTION & CK DIGIT

28.002-2-11.2 042200

Address: Ashford Hollow Rd

Town of: Ashford

West Valley Central School:

NYS Tax & Finance School District Code:

323 - Vacant rural Roll Sect. 1

9,200

62.00

14.839

Parcel Acreage: Account No.

10.63

Bank Code

Estimated State Aid:

CNTY 19,991,024

TOWN 144,476

PROPERTY TAXPAYER'S BILL OF RIGHTS

The Total Assessed Value of this property is:

The Uniform Percentage of Value used to establish assessments in your municipality was:

The assessor estimates the Full Market Value of this property as of July 1, 2012 was:

If you feel your assessment is too high, you have the right to seek a reduction in the future. For further information, please talk to your assessor or go to www.cattco.org/real_property. Please note that the period for filing complaints

on the above assessment has passed.

Value Tax Purpose Full Value Estimate Value Exemption Exemption Tax Purpose Full Value Estimate

PROPERTY TAXES		% Change From	Taxable Assessed Value or Units	Rates per \$1000	
Taxing Purpose	Total Tax Levy	Prior Year		or per Unit	Tax Amount
County Tax - 2014	1,022,579	5.0	9,200.00	13.406789	123.34
Medicaid	600,078	-2.0	9,200.00	7.867488	72.38
Town Tax - 2014	414,872	36.5	9,200.00	5.419489	49.86
West Valley Fire TOTAL	167,093	0.0	9,200.00	2.094571	19.27
If 65 or over, and this is your primary residence, you may be					
11 11 1 0 0 01.11	37 . 1.1.0/1				

eligible for a Sr. Citizen exemption. You must apply by 3/1. For more information, call your assessor at 716/942-6016 Town Clerk/Tax Collector Office has been moved to the Front of the building. Please use front door.

Property description(s): 45 05 06

PENALTY SCHEDULE	Penalty/Interest	Amount	Total Due
Due By: 01/31/2014	0.00	264.85	264.85
02/28/2014	2.65	264.85	267.50
03/31/2014	5.30	264.85	270.15

TOTAL TAXES DUE

\$264.85

000155

\$264.85

042200 28.002-2-11.2

TOTAL TAXES DUE

Bill No.

Bank Code

Apply For Third Party Notification By: 11/30/2014

CHECK BOX [] AND RETURN ENTIRE BILL FOR RECEIPT

2014 TOWN & COUNTY TAXES RECEIVER'S STUB

Pay By: 01/31/2014 0.00 264.85 264.85 02/28/2014 2.65 264.85 267.50 03/31/2014 5.30 264.85 270.15

Buckley David A 6478 Ashford Hollow Rd West Valley, NY 14171

Town of:

School:

Property Address:

Ashford

West Valley Central

Ashford Hollow Rd



* For Fiscal Year 01/01/2014 to 12/31/2014

* Warrant Date 12/11/2013

Bill No. Sequence No.

Page No.

000156

1 of 1

135

MAKE CHECKS PAYABLE TO:

Patricia R Dashnaw, Tax Coll PO Box 306

West Valley, NY 14171

716-942-6016 ext 8

TO PAY IN PERSON

Ashford Community Center 9377 Route 240 West Valley Jan Tu/Th 8-5 W 5-7 Sat 9-11

Feb Tu 8-2 Th 12-5 Mar Tu 8-2 Th 12-5

Buczek David 5391 Hillview Dr West Valley, NY 14171

SWIS S/B/L ADDRESS & LEGAL DESCRIPTION & CK DIGIT

20.004-1-48 042200

Address: 5391 Hillview Dr

Town of: Ashford

West Valley Central School:

NYS Tax & Finance School District Code:

270 - Mfg housing Roll Sect. 1 **Parcel Dimensions:** 150.00 X 175.00

Account No.

Bank Code

Estimated State Aid:

CNTY 19,991,024

TOWN 144,476

PROPERTY TAXPAYER'S BILL OF RIGHTS

The Total Assessed Value of this property is:

The Uniform Percentage of Value used to establish assessments in your municipality was:

The assessor estimates the Full Market Value of this property as of July 1, 2012 was:

If you feel your assessment is too high, you have the right to seek a reduction in the future. For further information,

on the above assessment has passed.

Town Clerk/Tax Collector Office has been moved to the

Front of the building. Please use front door.

17,400 62.00

28,065

please talk to your assessor or go to www.cattco.org/real_property. Please note that the period for filing complaints

Exemption	Value Tax Purpose	Full Value Estimate	Exemption	<u>Value</u> <u>Tax Purpose</u>	Full Value Estimate
-----------	-------------------	---------------------	------------------	---------------------------------	---------------------

PROPERTY TAXES Taxing Purpose	Total Tax Levy	% Change From <u>Prior Year</u>	Taxable Assessed Value or Units	Rates per \$1000 or per Unit	Tax Amount	
County Tax - 2014	1,022,579	5.0	17,400.00	13.406789	233.28	
Medicaid	600,078	-2.0	17,400.00	7.867488	136.89	
Town Tax - 2014	414,872	36.5	17,400.00	5.419489	94.30	
West Valley Fire TO	ΓAL 167,093	0.0	17,400.00	2.094571	36.45	
West Valley Light TO	ΓAL 9,239	0.0	17,400.00	.743235	12.93	
If 65 or over, and this is your primary residence, you may be						
eligible for a Sr. Citizen exemption. You must apply by 3/1.						
For more information, call your assessor at 716/942-6016						

Property description(s): 15 05 06

Penalty/Interest	Amount	<u> 1 otal Due</u>
0.00	513.85	513.85
5.14	513.85	518.99
10.28	513.85	524.13
	0.00 5.14	0.00 513.85 5.14 513.85

TOTAL TAXES DUE

\$513.85

Apply For Third Party Notification By: 11/30/2014

CHECK BOX [] AND RETURN ENTIRE BILL FOR RECEIPT

Bill No. 2014 TOWN & COUNTY TAXES 000156 042200 20.004-1-48 RECEIVER'S STUB Ashford Town of: Pay By: 01/31/2014 Bank Code 0.00 513.85 513.85 School: West Valley Central 02/28/2014 5.14 513.85 518.99 Property Address: 5391 Hillview Dr TOTAL TAXES DUE 03/31/2014 10.28 524.13 513.85 \$513.85

Buczek David 5391 Hillview Dr West Valley, NY 14171



* For Fiscal Year 01/01/2014 to 12/31/2014

* Warrant Date 12/11/2013

Bill No. Sequence No.

000157

Page No.

136 1 of 1

MAKE CHECKS PAYABLE TO:

Patricia R Dashnaw, Tax Coll PO Box 306

West Valley, NY 14171

716-942-6016 ext 8

TO PAY IN PERSON

Ashford Community Center 9377 Route 240 West Valley Jan Tu/Th 8-5 W 5-7 Sat 9-11

Feb Tu 8-2 Th 12-5

Mar Tu 8-2 Th 12-5

Buffalo Crushed Stone Inc

PO Box 710

Buffalo, NY 14224

SWIS S/B/L ADDRESS & LEGAL DESCRIPTION & CK DIGIT

10.003-2-15.6 042200

Address: Henrietta Rd Town of: Ashford

Griffith Institute School:

NYS Tax & Finance School District Code:

710 - Manufacture Roll Sect. 1

Parcel Acreage: 4.85

184,100

62.00

Account No.

Bank Code

Estimated State Aid:

CNTY 19,991,024

TOWN 144,476

PROPERTY TAXPAYER'S BILL OF RIGHTS

The Total Assessed Value of this property is:

The Uniform Percentage of Value used to establish assessments in your municipality was:

The assessor estimates the Full Market Value of this property as of July 1, 2012 was:

296,935 If you feel your assessment is too high, you have the right to seek a reduction in the future. For further information, please talk to your assessor or go to www.cattco.org/real_property. Please note that the period for filing complaints

on the above assessment has passed.

Value Tax Purpose Full Value Estimate Value Exemption Exemption Tax Purpose Full Value Estimate

PROPERTY TAXES <u>Taxing Purpose</u>	Total Tax Levy	% Change From <u>Prior Year</u>	Taxable Assessed Value or Units	Rates per \$1000 or per Unit	Tax Amount	
County Tax - 2014	1,022,579	5.0	184,100.00	13.406789	2,468.19	
Medicaid	600,078	-2.0	184,100.00	7.867488	1,448.40	
Town Tax - 2014	414,872	36.5	184,100.00	5.419489	997.73	
If 65 or over, and this is your primary residence, you may be						

eligible for a Sr. Citizen exemption. You must apply by 3/1. For more information, call your assessor at 716/942-6016 Town Clerk/Tax Collector Office has been moved to the Front of the building. Please use front door.

Property description(s): 56-6-7

PENALTY SCHEDULE	Penalty/Interest	Amount	Total Due
Due By: 01/31/2014	0.00	4,914.32	4,914.32
02/28/2014	49.14	4,914.32	4,963.46
03/31/2014	98.29	4,914.32	5,012.61

TOTAL TAXES DUE

\$4,914.32

Apply For Third Party Notification By: 11/30/2014

CHECK BOX [] AND RETURN ENTIRE BILL FOR RECEIPT

2014 TOWN & COUNTY TAXES

0.00

98.29

RECEIVER'S STUB

Pay By: 01/31/2014 02/28/2014 49.14

03/31/2014

4.914.32 4,914.32 4,914.32

4.914.32 4,963.46

5,012.61

Bill No. 000157 042200 10.003-2-15.6

Bank Code

TOTAL TAXES DUE

\$4,914.32

Buffalo Crushed Stone Inc PO Box 710

Ashford

Griffith Institute

Henrietta Rd

Buffalo, NY 14224

Town of:

School:



* For Fiscal Year 01/01/2014 to 12/31/2014

* Warrant Date 12/11/2013

Bill No. Sequence No.

000161 137

Page No. 1 of 1

MAKE CHECKS PAYABLE TO:

Patricia R Dashnaw, Tax Coll

PO Box 306 West Valley, NY 14171

716-942-6016 ext 8

TO PAY IN PERSON

Ashford Community Center 9377 Route 240 West Valley Jan Tu/Th 8-5 W 5-7 Sat 9-11 Feb Tu 8-2 Th 12-5

Mar Tu 8-2 Th 12-5

Bunnell Overine Bunnell Richard PO Box 172

West Valley, NY 14171

SWIS S/B/L ADDRESS & LEGAL DESCRIPTION & CK DIGIT

042200 29.011-2-5 Address: 5359 Depot St Town of: Ashford

West Valley Central School:

NYS Tax & Finance School District Code:

50,000

62.00

80.645

210 - 1 Family Res Roll Sect. 1 **Parcel Dimensions:** 60.00 X 365.00

Account No.

Estimated State Aid:

Bank Code

CNTY 19,991,024

TOWN 144,476

PROPERTY TAXPAYER'S BILL OF RIGHTS

The Total Assessed Value of this property is:

The Uniform Percentage of Value used to establish assessments in your municipality was: The assessor estimates the Full Market Value of this property as of July 1, 2012 was:

If you feel your assessment is too high, you have the right to seek a reduction in the future. For further information, please talk to your assessor or go to www.cattco.org/real_property. Please note that the period for filing complaints

on the above assessment has passed.

Town Clerk/Tax Collector Office has been moved to the

Front of the building. Please use front door.

Exemption	Value	Tax Purpose	Full Value Estimate	Exemption	Value	Tax Purpose	Full Value Estimate
Exchiption	v aruc	Tux Turpose	I dii value Estillate	Excliption	v aruc	Tax Turpose	Tull value Estillate

PROPERTY TAXES Taxing Purpose	Total Tax Levy	% Change From <u>Prior Year</u>	Taxable Assessed Value or Units	Rates per \$1000 or per Unit	Tax Amount
County Tax - 2014	1,022,579	5.0	50,000.00	13.406789	670.34
Medicaid	600,078	-2.0	50,000.00	7.867488	393.37
Town Tax - 2014	414,872	36.5	50,000.00	5.419489	270.97
West Valley Fire TO	TAL 167,093	0.0	50,000.00	2.094571	104.73
West Valley Light TO	TAL 9,239	0.0	50,000.00	.743235	37.16
If 65 or over, and this is yo	our primary residence, you may b	e			
eligible for a Sr. Citizen ex	emption. You must apply by 3/1	l .			
For more information, call	your assessor at 716/942-6016				

Property description(s): 14 05 06

PENALTY SCHEDULE	Penalty/Interest	Amount	Total Due	TOTAL TAXES DIE	¢1 <i>457 55</i>
Due By: 01/31/2014	0.00	1,476.57	1,476.57	TOTAL TAXES DUE	\$1,476.57
02/28/2014	14.77	1,476.57	1,491.34		
03/31/2014	20.53	1 476 57	1 506 10		

Apply For Third Party Notification By: 11/30/2014

CHECK BOX [] AND RETURN ENTIRE BILL FOR RECEIPT

		2014 TOWN &	COUNTY TA	AXES		Bill No.	000161
Town of:	Ashford	RECEIVER'	S STUB			042200	29.011-2-5
School:	West Valley Central	Pay By: 01/31/2014	0.00	1,476.57	1,476.57	Bank Code	
Property Address:	5359 Depot St	02/28/2014	14.77	1,476.57	1,491.34	TOTAL T	AXES DUE
1 7		03/31/2014	29.53	1,476.57	1,506.10	1011111	\$1,476.57

Bunnell Overine Bunnell Richard PO Box 172 West Valley, NY 14171



* For Fiscal Year 01/01/2014 to 12/31/2014

* Warrant Date 12/11/2013

Bill No. Sequence No.

000162

Page No.

138 1 of 1

MAKE CHECKS PAYABLE TO:

Patricia R Dashnaw, Tax Coll PO Box 306

West Valley, NY 14171

716-942-6016 ext 8

TO PAY IN PERSON

Ashford Community Center 9377 Route 240 West Valley Jan Tu/Th 8-5 W 5-7 Sat 9-11

Feb Tu 8-2 Th 12-5 Mar Tu 8-2 Th 12-5

Burdick Stephen 5479 Twichell Rd West Valley, NY 14171 SWIS S/B/L ADDRESS & LEGAL DESCRIPTION & CK DIGIT

20.001-1-4 042200

Address: 5479 Twichell Rd

Town of: Ashford

West Valley Central School:

NYS Tax & Finance School District Code:

210 - 1 Family Res Roll Sect. 1

2.76

Parcel Acreage:

Account No.

Bank Code

CNTY 19,991,024 **Estimated State Aid:** 34.500

62.00

55.645

TOWN 144,476

PROPERTY TAXPAYER'S BILL OF RIGHTS

The Total Assessed Value of this property is:

The Uniform Percentage of Value used to establish assessments in your municipality was:

The assessor estimates the Full Market Value of this property as of July 1, 2012 was:

If you feel your assessment is too high, you have the right to seek a reduction in the future. For further information, please talk to your assessor or go to www.cattco.org/real_property. Please note that the period for filing complaints

on the above assessment has passed.

Value Tax Purpose Full Value Estimate Value Exemption Exemption Tax Purpose Full Value Estimate

PROPERTY TAXES <u>Taxing Purpose</u>	Total Tax Levy	% Change From <u>Prior Year</u>	Taxable Assessed Value or Units	Rates per \$1000 or per Unit	Tax Amount
County Tax - 2014	1,022,579	5.0	34,500.00	13.406789	462.53
Medicaid	600,078	-2.0	34,500.00	7.867488	271.43
Town Tax - 2014	414,872	36.5	34,500.00	5.419489	186.97
School Relevy					674.61
West Valley Fire TOTAL	167,093	0.0	34,500.00	2.094571	72.26
If 65 or over, and this is your pri	imary residence, you may be				
-1:-:1-1- f C C:+:	: V 1 1 2/1				

eligible for a Sr. Citizen exemption. You must apply by 3/1. For more information, call your assessor at 716/942-6016 Town Clerk/Tax Collector Office has been moved to the

Front of the building. Please use front door.

Property description(s): 50 06 06

PENALTY SCHEDULE	Penalty/Interest	Amount	Total Due	TOTAL TAVECDIE
Due By: 01/31/2014	0.00	1,667.80	1,667.80	TOTAL TAXES DUE
02/28/2014	16.68	1,667.80	1,684.48	
03/31/2014	33.36	1,667.80	1,701.16	

\$1,667.80

000162

20.001-1-4

\$1,667.80

Bill No.

042200

TOTAL TAXES DUE

Bank Code

Apply For Third Party Notification By: 11/30/2014

5479 Twichell Rd

CHECK BOX [] AND RETURN ENTIRE BILL FOR RECEIPT

2014 TOWN & COUNTY TAXES RECEIVER'S STUB Ashford Town of: School: West Valley Central

Pay By: 01/31/2014 0.00 1.667.80 1.667.80 02/28/2014 16.68 1,667.80 1,684.48 03/31/2014 1,667.80 1,701.16 33.36

Burdick Stephen 5479 Twichell Rd West Valley, NY 14171



* For Fiscal Year 01/01/2014 to 12/31/2014

* Warrant Date 12/11/2013

Bill No. Sequence No.

000164 139

Page No.

1 of 1

MAKE CHECKS PAYABLE TO:

Patricia R Dashnaw, Tax Coll PO Box 306

West Valley, NY 14171

716-942-6016 ext 8

TO PAY IN PERSON

Ashford Community Center 9377 Route 240 West Valley Jan Tu/Th 8-5 W 5-7 Sat 9-11

Feb Tu 8-2 Th 12-5 Mar Tu 8-2 Th 12-5

Burke Patricia Hall Kathleen 450 Berg Rd Ontario, NY 14519 SWIS S/B/L ADDRESS & LEGAL DESCRIPTION & CK DIGIT

29.001-1-14.1 042200 Address: Nys Rte 240 Town of: Ashford

School: West Valley Central

NYS Tax & Finance School District Code:

41,700

62.00

67.258

105 - Vac farmland Roll Sect. 1 Parcel Acreage: 144.20

Account No.

Bank Code

Estimated State Aid:

CNTY 19,991,024

TOWN 144,476

PROPERTY TAXPAYER'S BILL OF RIGHTS

The Total Assessed Value of this property is:

The Uniform Percentage of Value used to establish assessments in your municipality was: The assessor estimates the Full Market Value of this property as of July 1, 2012 was:

If you feel your assessment is too high, you have the right to seek a reduction in the future. For further information, please talk to your assessor or go to www.cattco.org/real_property. Please note that the period for filing complaints

on the above assessment has passed.

Value Tax Purpose Full Value Estimate Value Exemption Exemption Tax Purpose Full Value Estimate

PROPERTY TAXES <u>Taxing Purpose</u>	Total Tax Levy	% Change From <u>Prior Year</u>	Taxable Assessed Value or Units	Rates per \$1000 or per Unit	Tax Amount
County Tax - 2014	1,022,579	5.0	41,700.00	13.406789	559.06
Medicaid	600,078	-2.0	41,700.00	7.867488	328.07
Town Tax - 2014	414,872	36.5	41,700.00	5.419489	225.99
West Valley Fire TOTAL	167,093	0.0	41,700.00	2.094571	87.34
West Valley Light TOTAL	9,239	0.0	10,425.00	.743235	7.75
If 65 or over, and this is your pri	mary residence, you may be				
eligible for a Sr. Citizen exempti	ion. You must apply by 3/1.				

Property description(s): 22 05 06 NRF

Front of the building. Please use front door.

For more information, call your assessor at 716/942-6016 Town Clerk/Tax Collector Office has been moved to the

PENALTY SCHEDULE	Penaity/Interest	<u>Amount</u>	Total Due
Due By: 01/31/2014	0.00	1,208.21	1,208.21
02/28/2014	12.08	1,208.21	1,220.29
03/31/2014	24.16	1,208.21	1,232.37

TOTAL TAXES DUE

\$1,208.21

Apply For Third Party Notification By: 11/30/2014

West Valley Central

Nys Rte 240

CHECK BOX [] AND RETURN ENTIRE BILL FOR RECEIPT

2014 TOWN & COUNTY TAXES RECEIVER'S STUB Ashford Town of:

Pay By: 01/31/2014 0.00 1,208,21 1,208,21 02/28/2014 12.08 1,208.21 03/31/2014

1,220.29 24.16 1,208.21 1,232.37

Bill No. 000164 042200 29.001-1-14.1

Bank Code

TOTAL TAXES DUE \$1,208.21

Burke Patricia Hall Kathleen 450 Berg Rd Ontario, NY 14519

Property Address:

School:



* For Fiscal Year 01/01/2014 to 12/31/2014

* Warrant Date 12/11/2013

Bill No. Sequence No.

Page No.

000165

140 1 of 1

MAKE CHECKS PAYABLE TO:

Patricia R Dashnaw, Tax Coll

PO Box 306

West Valley, NY 14171

716-942-6016 ext 8

TO PAY IN PERSON

Ashford Community Center 9377 Route 240 West Valley Jan Tu/Th 8-5 W 5-7 Sat 9-11

Feb Tu 8-2 Th 12-5 Mar Tu 8-2 Th 12-5

Burlingame John PO Box 173

Springville, NY 14141

SWIS S/B/L ADDRESS & LEGAL DESCRIPTION & CK DIGIT

042200 29.007-3-25.2 Address: 5443 Pinecliff Dr

Town of: Ashford

West Valley Central School:

NYS Tax & Finance School District Code:

25,000

62.00

40,323

210 - 1 Family Res Roll Sect. 1 **Parcel Dimensions:** 65.00 X 74.00

Account No.

Estimated State Aid:

Bank Code

CNTY 19,991,024

TOWN 144,476

PROPERTY TAXPAYER'S BILL OF RIGHTS

The Total Assessed Value of this property is:

The Uniform Percentage of Value used to establish assessments in your municipality was:

The assessor estimates the Full Market Value of this property as of July 1, 2012 was:

If you feel your assessment is too high, you have the right to seek a reduction in the future. For further information, please talk to your assessor or go to www.cattco.org/real_property. Please note that the period for filing complaints on the above assessment has passed.

Town Clerk/Tax Collector Office has been moved to the

Front of the building. Please use front door.

Exemption	Value	Tax Purpose	Full Value Estimate	Exemption	Value	Tax Purpose	Full Value Estimate
Exchiption	v aruc	Tux Turpose	I dii value Estillate	Excliption	v aruc	Tax Turpose	Tull value Estillate

PROPERTY TAXES	<u>S</u>		% Change From	Taxable Assessed Value or Units	Rates per \$1000		
Taxing Purpose		Total Tax Levy	Prior Year		or per Unit	Tax Amount	
County Tax - 2014		1,022,579	5.0	25,000.00	13.406789	335.17	
Medicaid		600,078	-2.0	25,000.00	7.867488	196.69	
Town Tax - 2014		414,872	36.5	25,000.00	5.419489	135.49	
West Valley Fire	TOTAL	167,093	0.0	25,000.00	2.094571	52.36	
West Valley Light	TOTAL	9,239	0.0	25,000.00	.743235	18.58	
If 65 or over, and this is your primary residence, you may be							
eligible for a Sr. Citiz	en exemption	n. You must apply by 3/1.					
For more information	, call your as	sessor at 716/942-6016					

Property description(s): 25 05 06

PENALTY SCHEDULE	Penalty/Interest	Amount	Total Due	TOTAL TAXES DIE
Due By: 01/31/2014	0.00	738.29	738.29	TOTAL TAXES DUE
02/28/2014	7.38	738.29	745.67	
03/31/2014	14.77	738.29	753.06	

\$738.29

Apply For Third Party Notification By: 11/30/2014

CHECK BOX [] AND RETURN ENTIRE BILL FOR RECEIPT

		2014 TOWN & ' RECEIVER'		XES		Bill No. 00016 042200 29.007-3-25	
Town of: School:	Ashford West Valley Central	Pay By: 01/31/2014	0.00	738.29	738.29	Bank Code	
Property Address:	5443 Pinecliff Dr	02/28/2014	7.38	738.29	745.67	TOTAL TAXES DU	IJ E
		03/31/2014	14.77	738.29	753.06	\$738.	29

Burlingame John PO Box 173 Springville, NY 14141



* For Fiscal Year 01/01/2014 to 12/31/2014

* Warrant Date 12/11/2013

Bill No. Sequence No.

17.45

000166 141

Page No.

1 of 1

MAKE CHECKS PAYABLE TO:

Patricia R Dashnaw, Tax Coll PO Box 306

West Valley, NY 14171

716-942-6016 ext 8

TO PAY IN PERSON

Ashford Community Center 9377 Route 240 West Valley Jan Tu/Th 8-5 W 5-7 Sat 9-11

Feb Tu 8-2 Th 12-5 Mar Tu 8-2 Th 12-5

Burns Terrence R Burns Nancy L 75 Ruskin Řd Amherst, NY 14226

SWIS S/B/L ADDRESS & LEGAL DESCRIPTION & CK DIGIT

29.003-1-8.4 042200

Address: 5792 Schmacher Rd

Town of: Ashford

West Valley Central School:

NYS Tax & Finance School District Code:

240 - Rural res Roll Sect. 1

Parcel Acreage:

Account No. 1650

Bank Code

CNTY 19,991,024 **Estimated State Aid:**

63,200

62.00

101.935

TOWN 144,476

PROPERTY TAXPAYER'S BILL OF RIGHTS

The Total Assessed Value of this property is:

The Uniform Percentage of Value used to establish assessments in your municipality was:

The assessor estimates the Full Market Value of this property as of July 1, 2012 was:

If you feel your assessment is too high, you have the right to seek a reduction in the future. For further information, please talk to your assessor or go to www.cattco.org/real_property. Please note that the period for filing complaints

on the above assessment has passed.

Value Tax Purpose Full Value Estimate Value Exemption Exemption Tax Purpose Full Value Estimate

PROPERTY TAXES <u>Taxing Purpose</u>		Total Tax Levy	% Change From <u>Prior Year</u>	Taxable Assessed Value or Units	Rates per \$1000 or per Unit	Tax Amount
County Tax - 2014		1,022,579	5.0	63,200.00	13.406789	847.31
Medicaid		600,078	-2.0	63,200.00	7.867488	497.23
Town Tax - 2014		414,872	36.5	63,200.00	5.419489	342.51
West Valley Fire	TOTAL	167,093	0.0	63,200.00	2.094571	132.38
If 65 or over, and this i	s your primar	y residence, you may be				

eligible for a Sr. Citizen exemption. You must apply by 3/1. For more information, call your assessor at 716/942-6016 Town Clerk/Tax Collector Office has been moved to the Front of the building. Please use front door.

Property description(s): 28-5-6

PENALTY SCHEDULE	Penalty/Interest	Amount	Total Due	TOTAL TAXES DUE
Due By: 01/31/2014	0.00	1,819.43	1,819.43	TOTAL TAXES DUE
02/28/2014	18.19	1,819.43	1,837.62	
03/31/2014	36.39	1,819.43	1,855.82	

\$1,819.43

\$1,819.43

Apply For Third Party Notification By: 11/30/2014

CHECK BOX [] AND RETURN ENTIRE BILL FOR RECEIPT

Bill No. 000166 2014 TOWN & COUNTY TAXES 042200 29.003-1-8.4 RECEIVER'S STUB Ashford Town of: Pay By: 01/31/2014 **Bank Code** 0.00 1.819.43 1.819.43 School: West Valley Central 02/28/2014 18.19 1,819.43 1,837.62 Property Address: 5792 Schmacher Rd TOTAL TAXES DUE 03/31/2014 1,819.43 1,855.82

Burns Terrence R Burns Nancy L 75 Ruskin Rd Amherst, NY 14226



36.39

* For Fiscal Year 01/01/2014 to 12/31/2014

* Warrant Date 12/11/2013

Bill No. Sequence No.

000167 142

Page No.

1 of 1

MAKE CHECKS PAYABLE TO:

Patricia R Dashnaw, Tax Coll

West Valley, NY 14171

716-942-6016 ext 8

PO Box 306

Burton Frank A Joanne M.

The Villages, FL 32162

TO PAY IN PERSON

Ashford Community Center

9377 Route 240 West Valley

Feb Tu 8-2 Th 12-5

Mar Tu 8-2 Th 12-5

Jan Tu/Th 8-5 W 5-7 Sat 9-11

19.001-2-34.1 042200 Address:

Connoisarauley Rd

SWIS S/B/L ADDRESS & LEGAL DESCRIPTION & CK DIGIT

Town of: Ashford

Griffith Institute School:

322 - Rural vac>10

NYS Tax & Finance School District Code:

Roll Sect. 1

Parcel Acreage:

31.55

Account No. 0456

Bank Code

Estimated State Aid:

CNTY 19,991,024

TOWN 144,476

PROPERTY TAXPAYER'S BILL OF RIGHTS

874 Gilbert Pl

The Total Assessed Value of this property is:

15,100

The Uniform Percentage of Value used to establish assessments in your municipality was: 62.00 The assessor estimates the Full Market Value of this property as of July 1, 2012 was: 24.355

If you feel your assessment is too high, you have the right to seek a reduction in the future. For further information, please talk to your assessor or go to www.cattco.org/real_property. Please note that the period for filing complaints on the above assessment has passed.

Value Tax Purpose Full Value Estimate Value Exemption Exemption Tax Purpose Full Value Estimate

PROPERTY TAXES Taxing Purpose		Total Tax Levy	% Change From <u>Prior Year</u>	Taxable Assessed Value or Units	Rates per \$1000 or per Unit	Tax Amount
County Tax - 2014		1,022,579	5.0	15,100.00	13.406789	202.44
Medicaid		600,078	-2.0	15,100.00	7.867488	118.80
Town Tax - 2014		414,872	36.5	15,100.00	5.419489	81.83
West Valley Fire	ΓΟΤΑL	167,093	0.0	15,100.00	2.094571	31.63
If 65 or over, and this is	your primary	y residence, you may be				
eligible for a Sr. Citizen	exemption.	You must apply by 3/1.				

For more information, call your assessor at 716/942-6016 Town Clerk/Tax Collector Office has been moved to the Front of the building. Please use front door.

Property description(s): 11/12 06 07

PENALTY SCHEDULE	Penalty/Interest	Amount	Total Due	TOTAL TAVES DUE	¢424.70
Due By: 01/31/2014	0.00	434.70	434.70	TOTAL TAXES DUE	\$434.70
02/28/2014	4.35	434.70	439.05		
03/31/2014	8.69	434.70	443.39		

Apply For Third Party Notification By: 11/30/2014

CHECK BOX [] AND RETURN ENTIRE BILL FOR RECEIPT

Bill No. 000167 2014 TOWN & COUNTY TAXES 042200 19.001-2-34.1 RECEIVER'S STUB Ashford Town of: Pay By: 01/31/2014 **Bank Code** 0.00 434.70 434.70 School: Griffith Institute 02/28/2014 4.35 434.70 439.05 Property Address: TOTAL TAXES DUE Connoisarauley Rd 03/31/2014 434.70 443.39 8.69 \$434.70

Burton Frank A Joanne M. 874 Gilbert Pl The Villages, FL 32162



* For Fiscal Year 01/01/2014 to 12/31/2014

* Warrant Date 12/11/2013

Bill No. Sequence No.

000168 143

Page No.

1 of 1

MAKE CHECKS PAYABLE TO:

Patricia R Dashnaw, Tax Coll PO Box 306

West Valley, NY 14171

716-942-6016 ext 8

TO PAY IN PERSON

Ashford Community Center 9377 Route 240 West Valley Jan Tu/Th 8-5 W 5-7 Sat 9-11 Feb Tu 8-2 Th 12-5

Mar Tu 8-2 Th 12-5

Butcher Keith Butcher Loreen P 6520 Boberg Rd West Valley, NY 14171

SWIS S/B/L ADDRESS & LEGAL DESCRIPTION & CK DIGIT

10.004-1-18.2 042200 Address: 6520 Boberg Rd

Town of: Ashford

Griffith Institute School:

NYS Tax & Finance School District Code:

36,200

62.00

58,387

270 - Mfg housing Roll Sect. 1 **Parcel Dimensions:** 167.00 X 194.00

Account No.

Bank Code

Estimated State Aid:

CNTY 19,991,024

TOWN 144,476

PROPERTY TAXPAYER'S BILL OF RIGHTS

The Total Assessed Value of this property is:

The Uniform Percentage of Value used to establish assessments in your municipality was: The assessor estimates the Full Market Value of this property as of July 1, 2012 was:

If you feel your assessment is too high, you have the right to seek a reduction in the future. For further information, please talk to your assessor or go to www.cattco.org/real_property. Please note that the period for filing complaints

on the above assessment has passed.

Value Tax Purpose Full Value Estimate Value Exemption Exemption Tax Purpose Full Value Estimate

PROPERTY TAXES		% Change From	Taxable Assessed Value or Units	Rates per \$1000	
Taxing Purpose	Total Tax Levy	Prior Year		or per Unit	Tax Amount
County Tax - 2014	1,022,579	5.0	36,200.00	13.406789	485.33
Medicaid	600,078	-2.0	36,200.00	7.867488	284.80
Town Tax - 2014	414,872	36.5	36,200.00	5.419489	196.19
West Valley Fire TOTAL	167,093	0.0	36,200.00	2.094571	75.82
If 65 or over, and this is your primar	y residence, you may be				
eligible for a Sr. Citizen exemption	Vou must apply by 3/1				

eligible for a Sr. Citizen exemption. You must apply by 3/1. For more information, call your assessor at 716/942-6016 Town Clerk/Tax Collector Office has been moved to the Front of the building. Please use front door.

Property description(s): 68 06 06

renaity/interest	Amount	1 otai Due	
0.00	1,042.14	1,042.14	T
10.42	1,042.14	1,052.56	
20.84	1,042.14	1,062.98	
	0.00 10.42	0.00 1,042.14 10.42 1,042.14	0.00 1,042.14 1,042.14 10.42 1,042.14 1,052.56

OTAL TAXES DUE

\$1,042.14

Apply For Third Party Notification By: 11/30/2014

Griffith Institute

6520 Boberg Rd

CHECK BOX [] AND RETURN ENTIRE BILL FOR RECEIPT

2014 TOWN & COUNTY TAXES RECEIVER'S STUB Ashford Town of:

Pay By: 01/31/2014 0.00 1.042.14 1.042.14 02/28/2014 10.42 1,042.14 1,052.56 03/31/2014 20.84 1,042.14 1,062.98

Bill No. 000168 042200 10.004-1-18.2

Bank Code

TOTAL TAXES DUE \$1,042.14

Butcher Keith Butcher Loreen P 6520 Boberg Rd West Valley, NY 14171

School:



* For Fiscal Year 01/01/2014 to 12/31/2014

* Warrant Date 12/11/2013

Bill No. Sequence No.

000169 144

Page No. 1 of 1

MAKE CHECKS PAYABLE TO: Patricia R Dashnaw, Tax Coll

PO Box 306

West Valley, NY 14171

716-942-6016 ext 8

TO PAY IN PERSON

Ashford Community Center 9377 Route 240 West Valley Jan Tu/Th 8-5 W 5-7 Sat 9-11

Feb Tu 8-2 Th 12-5 Mar Tu 8-2 Th 12-5

Butticci Ann M 6693 Cross Rd Springville, NY 14141 SWIS S/B/L ADDRESS & LEGAL DESCRIPTION & CK DIGIT

19.002-1-12.2 042200 Address: 6693 Cross Rd Town of: Ashford

Griffith Institute School:

NYS Tax & Finance School District Code:

48,500

62.00

78,226

210 - 1 Family Res Roll Sect. 1 9.85

Parcel Acreage:

Account No.

Bank Code

Estimated State Aid:

CNTY 19,991,024

TOWN 144,476

PROPERTY TAXPAYER'S BILL OF RIGHTS

The Total Assessed Value of this property is:

Town Clerk/Tax Collector Office has been moved to the

Front of the building. Please use front door.

The Uniform Percentage of Value used to establish assessments in your municipality was: The assessor estimates the Full Market Value of this property as of July 1, 2012 was:

If you feel your assessment is too high, you have the right to seek a reduction in the future. For further information, please talk to your assessor or go to www.cattco.org/real_property. Please note that the period for filing complaints on the above assessment has passed.

Value Tax Purpose Full Value Estimate Value Exemption Exemption Tax Purpose Full Value Estimate

PROPERTY TAXES		% Change From	Taxable Assessed Value or Units	Rates per \$1000		
Taxing Purpose	<u>Total Tax Levy</u>	<u>Prior Year</u>		<u>or per Unit</u>	Tax Amount	
County Tax - 2014	1,022,579	5.0	48,500.00	13.406789	650.23	
Medicaid	600,078	-2.0	48,500.00	7.867488	381.57	
Town Tax - 2014	414,872	36.5	48,500.00	5.419489	262.85	
West Valley Fire TO	TAL 167,093	0.0	48,500.00	2.094571	101.59	
If 65 or over, and this is your primary residence, you may be						
eligible for a Sr. Citizen exemption. You must apply by 3/1.						
For more information, call	your assessor at 716/942-6016					

Property description(s): 72 06 06

PENALTY SCHEDULE	Penaity/Interest	<u>Amount</u>	Total Due
Due By: 01/31/2014	0.00	1,396.24	1,396.24
02/28/2014	13.96	1,396.24	1,410.20
03/31/2014	27.92	1,396.24	1,424.16

TOTAL TAXES DUE

27.92

\$1,396.24

000169

\$1,396.24

Apply For Third Party Notification By: 11/30/2014

1,424.16

CHECK BOX [] AND RETURN ENTIRE BILL FOR RECEIPT

Bill No. 2014 TOWN & COUNTY TAXES 042200 19.002-1-12.2 RECEIVER'S STUB Ashford Town of: Pay By: 01/31/2014 **Bank Code** 0.00 1,396,24 1,396,24 School: Griffith Institute 02/28/2014 13.96 1,396.24 1,410.20 Property Address: 6693 Cross Rd TOTAL TAXES DUE

03/31/2014

Butticci Ann M 6693 Cross Rd Springville, NY 14141

1,396.24

* For Fiscal Year 01/01/2014 to 12/31/2014

* Warrant Date 12/11/2013

Bill No. Sequence No.

000171

145

Page No. 1 of 1

MAKE CHECKS PAYABLE TO:

Patricia R Dashnaw, Tax Coll PO Box 306

West Valley, NY 14171

716-942-6016 ext 8

Ashford Community Center

9377 Route 240 West Valley Jan Tu/Th 8-5 W 5-7 Sat 9-11

TO PAY IN PERSON

Feb Tu 8-2 Th 12-5 Mar Tu 8-2 Th 12-5

Call David A Call Jean M 7081 Peters Rd Springville, NY 14141

SWIS S/B/L ADDRESS & LEGAL DESCRIPTION & CK DIGIT

19.001-2-5 042200 Address: 7081 Peters Rd Town of: Ashford

Griffith Institute School:

NYS Tax & Finance School District Code:

61,200

62.00

98,710

210 - 1 Family Res Roll Sect. 1 Parcel Acreage: 0.65

Account No.

Bank Code

Estimated State Aid:

CNTY 19,991,024

TOWN 144,476

PROPERTY TAXPAYER'S BILL OF RIGHTS

The Total Assessed Value of this property is:

Town Clerk/Tax Collector Office has been moved to the

Front of the building. Please use front door.

The Uniform Percentage of Value used to establish assessments in your municipality was:

The assessor estimates the Full Market Value of this property as of July 1, 2012 was:

If you feel your assessment is too high, you have the right to seek a reduction in the future. For further information,

please talk to your assessor or go to www.cattco.org/real_property. Please note that the period for filing complaints on the above assessment has passed.

Value Tax Purpose Full Value Estimate Value Exemption Exemption Tax Purpose Full Value Estimate

PROPERTY TAXES Taxing Purpose	Total Tax Levy	% Change From <u>Prior Year</u>	Taxable Assessed Value or Units	Rates per \$1000 or per Unit	Tax Amount	
County Tax - 2014	1,022,579	5.0	61,200.00	13.406789	820.50	
Medicaid	600,078	-2.0	61,200.00	7.867488	481.49	
Town Tax - 2014	414,872	36.5	61,200.00	5.419489	331.67	
West Valley Fire TOTAL	L 167,093	0.0	61,200.00	2.094571	128.19	
If 65 or over, and this is your primary residence, you may be						
eligible for a Sr. Citizen exemption. You must apply by 3/1.						
For more information, call you	r assessor at 716/942-6016					

Property description(s): 25 06 07

Penaity/Interest	Amount	<u> 1 otal Due</u>
0.00	1,761.85	1,761.85
17.62	1,761.85	1,779.47
35.24	1,761.85	1,797.09
	0.00 17.62	0.00 1,761.85 17.62 1,761.85

TOTAL TAXES DUE

\$1,761.85

Apply For Third Party Notification By: 11/30/2014

CHECK BOX [] AND RETURN ENTIRE BILL FOR RECEIPT

Bill No. 000171 2014 TOWN & COUNTY TAXES 042200 RECEIVER'S STUB 19.001-2-5 Ashford Town of: Pay By: 01/31/2014 **Bank Code** 0.00 1.761.85 1.761.85 School: Griffith Institute 02/28/2014 17.62 1,761.85 1,779.47 7081 Peters Rd Property Address: TOTAL TAXES DUE 03/31/2014 35.24 1,761.85 1,797.09 \$1,761.85

Call David A Call Jean M 7081 Peters Rd Springville, NY 14141



* For Fiscal Year 01/01/2014 to 12/31/2014

* Warrant Date 12/11/2013

Bill No. Sequence No.

3.13

000172 146

Page No. 1 of 1

MAKE CHECKS PAYABLE TO:

Patricia R Dashnaw, Tax Coll PO Box 306

West Valley, NY 14171

716-942-6016 ext 8

TO PAY IN PERSON

Ashford Community Center 9377 Route 240 West Valley Jan Tu/Th 8-5 W 5-7 Sat 9-11

Feb Tu 8-2 Th 12-5 Mar Tu 8-2 Th 12-5

Call Thomas D Call Holly J 10969 Rte 240

West Valley, NY 14171-9756

SWIS S/B/L ADDRESS & LEGAL DESCRIPTION & CK DIGIT

11.003-1-27.3 042200

Address: 10969 Nys Rte 240

Town of: Ashford

Griffith Institute School:

NYS Tax & Finance School District Code:

210 - 1 Family Res Roll Sect. 1

Parcel Acreage: Account No.

Bank Code

CNTY 19,991,024 **Estimated State Aid:**

65,400

62.00

105,484

TOWN 144,476

PROPERTY TAXPAYER'S BILL OF RIGHTS

The Total Assessed Value of this property is:

The Uniform Percentage of Value used to establish assessments in your municipality was: The assessor estimates the Full Market Value of this property as of July 1, 2012 was:

If you feel your assessment is too high, you have the right to seek a reduction in the future. For further information, please talk to your assessor or go to www.cattco.org/real_property. Please note that the period for filing complaints

on the above assessment has passed.

Value Tax Purpose Full Value Estimate Value Exemption Exemption Tax Purpose Full Value Estimate

PROPERTY TAXES <u>Taxing Purpose</u>	Total Tax Levy	% Change From <u>Prior Year</u>	Taxable Assessed Value or Units	Rates per \$1000 or per Unit	Tax Amount
County Tax - 2014	1,022,579	5.0	65,400.00	13.406789	876.80
Medicaid	600,078	-2.0	65,400.00	7.867488	514.53
Town Tax - 2014	414,872	36.5	65,400.00	5.419489	354.43
West Valley Fire TOTAL	167,093	0.0	65,400.00	2.094571	136.98
If 65 or over, and this is your primar	y residence, you may be				

eligible for a Sr. Citizen exemption. You must apply by 3/1. For more information, call your assessor at 716/942-6016 Town Clerk/Tax Collector Office has been moved to the Front of the building. Please use front door.

Property description(s): 59 06 06

PENALTY SCHEDULE	Penalty/Interest	Amount	Total Due	
Due By: 01/31/2014	0.00	1,882.74	1,882.74	T
02/28/2014	18.83	1,882.74	1,901.57	
03/31/2014	37.65	1,882.74	1,920.39	

TOTAL TAXES DUE

\$1,882.74

Apply For Third Party Notification By: 11/30/2014

CHECK BOX [] AND RETURN ENTIRE BILL FOR RECEIPT

2014 TOWN & COUNTY TAXES

RECEIVER'S STUB Pay By: 01/31/2014 0.00 1.882.74

1.882.74 02/28/2014 18.83 1,882.74 1,901.57 03/31/2014 37.65 1,882.74 1,920.39

Bank Code TOTAL TAXES DUE

042200 11.003-1-27.3

Bill No.

\$1,882.74

000172

Call Thomas D Call Holly J 10969 Rte 240 West Valley, NY 14171-9756

Town of:

School:

Property Address:

Ashford

Griffith Institute

10969 Nys Rte 240



* For Fiscal Year 01/01/2014 to 12/31/2014

* Warrant Date 12/11/2013

TO PAY IN PERSON

Ashford Community Center

9377 Route 240 West Valley

Mar Tu 8-2 Th 12-5

Bill No. Sequence No.

000173 147

Page No.

1 of 1

MAKE CHECKS PAYABLE TO:

Patricia R Dashnaw, Tax Coll PO Box 306

West Valley, NY 14171

716-942-6016 ext 8

Jan Tu/Th 8-5 W 5-7 Sat 9-11 Feb Tu 8-2 Th 12-5

> Cameron Harold G Cameron Keith D

7853 Grassy Garth Elkridge, MD 21075-6139

SWIS S/B/L ADDRESS & LEGAL DESCRIPTION & CK DIGIT

20.004-1-16 042200 Address: Felton Hill Rd

Town of: Ashford

West Valley Central School:

NYS Tax & Finance School District Code:

5,500

62.00

8.871

314 - Rural vac<10 Roll Sect. 1

4.98

Parcel Acreage: Account No.

Bank Code

Estimated State Aid:

CNTY 19,991,024

TOWN 144,476

PROPERTY TAXPAYER'S BILL OF RIGHTS

The Total Assessed Value of this property is:

The Uniform Percentage of Value used to establish assessments in your municipality was:

The assessor estimates the Full Market Value of this property as of July 1, 2012 was:

If you feel your assessment is too high, you have the right to seek a reduction in the future. For further information, please talk to your assessor or go to www.cattco.org/real_property. Please note that the period for filing complaints

on the above assessment has passed.

Value Tax Purpose Full Value Estimate Value Exemption Exemption Tax Purpose Full Value Estimate

PROPERTY TAXES		% Change From	Taxable Assessed Value or Units	Rates per \$1000		
Taxing Purpose	Total Tax Levy	Prior Year		or per Unit	Tax Amount	
County Tax - 2014	1,022,579	5.0	5,500.00	13.406789	73.74	
Medicaid	600,078	-2.0	5,500.00	7.867488	43.27	
Town Tax - 2014	414,872	36.5	5,500.00	5.419489	29.81	
West Valley Fire TOTAL	167,093	0.0	5,500.00	2.094571	11.52	
If 65 or over, and this is your primary residence, you may be						
eligible for a Sr. Citizen exemption.	You must apply by 3/1.					

For more information, call your assessor at 716/942-6016 Town Clerk/Tax Collector Office has been moved to the Front of the building. Please use front door.

Property description(s): 07 05 06 SUB LOT 12 HIGH PINES DR

PENALTY SCHEDULE	Penaity/Interest	Amount	Total Due
Due By: 01/31/2014	0.00	158.34	158.34
02/28/2014	1.58	158.34	159.92
03/31/2014	3.17	158.34	161.51

TOTAL TAXES DUE

3.17

\$158.34

000173

\$158.34

20.004-1-16

Apply For Third Party Notification By: 11/30/2014

161.51

CHECK BOX [] AND RETURN ENTIRE BILL FOR RECEIPT

Bill No. 2014 TOWN & COUNTY TAXES RECEIVER'S STUB Ashford Town of: 158.34 Bank Code Pay By: 01/31/2014 0.00 158.34 School: West Valley Central 02/28/2014 1.58 158.34 159.92 Property Address: Felton Hill Rd TOTAL TAXES DUE

03/31/2014

Cameron Harold G Cameron Keith D 7853 Grassy Garth Elkridge, MD 21075-6139



158.34

042200

* For Fiscal Year 01/01/2014 to 12/31/2014

* Warrant Date 12/11/2013

Bill No. Sequence No.

000174 148

Roll Sect. 1

Page No.

1 of 1

MAKE CHECKS PAYABLE TO:

Patricia R Dashnaw, Tax Coll PO Box 306

716-942-6016 ext 8

West Valley, NY 14171

TO PAY IN PERSON

Ashford Community Center 9377 Route 240 West Valley Jan Tu/Th 8-5 W 5-7 Sat 9-11 Feb Tu 8-2 Th 12-5 Mar Tu 8-2 Th 12-5

Campanella Dean 6761 Cross Rd Springville, NY 14141

SWIS S/B/L ADDRESS & LEGAL DESCRIPTION & CK DIGIT

19.002-1-4.14 042200 Address: Us Rte 219 Town of: Ashford

West Valley Central School:

NYS Tax & Finance School District Code:

449 - Other Storag 3.53

35,000

62.00

56,452

Parcel Acreage: Account No.

Bank Code

Estimated State Aid:

CNTY 19,991,024

TOWN 144,476

PROPERTY TAXPAYER'S BILL OF RIGHTS

The Total Assessed Value of this property is:

The Uniform Percentage of Value used to establish assessments in your municipality was: The assessor estimates the Full Market Value of this property as of July 1, 2012 was:

If you feel your assessment is too high, you have the right to seek a reduction in the future. For further information, please talk to your assessor or go to www.cattco.org/real_property. Please note that the period for filing complaints on the above assessment has passed.

Value Tax Purpose Full Value Estimate Value Exemption Exemption Tax Purpose Full Value Estimate

PROPERTY TAXES		% Change From	Taxable Assessed Value or Units	Rates per \$1000	
Taxing Purpose	Total Tax Levy	Prior Year		or per Unit	Tax Amount
County Tax - 2014	1,022,579	5.0	35,000.00	13.406789	469.24
Medicaid	600,078	-2.0	35,000.00	7.867488	275.36
Town Tax - 2014	414,872	36.5	35,000.00	5.419489	189.68
West Valley Fire TOT	TAL 167,093	0.0	35,000.00	2.094571	73.31
If 65 or over, and this is you	r primary residence, you may be				
eligible for a Sr. Citizen exemption. You must apply by 3/1.					
For more information, call your assessor at 716/942-6016					
Town Clerk/Tax Collector C	Office has been moved to the				

Property description(s): 01-06-07

Front of the building. Please use front door.

PENALTY SCHEDULE	Penalty/Interest	Amount	Total Due	T
Due By: 01/31/2014	0.00	1,007.59	1,007.59	TO
02/28/2014	10.08	1,007.59	1,017.67	
03/31/2014	20.15	1,007.59	1,027.74	

OTAL TAXES DUE

\$1,007.59

Apply For Third Party Notification By: 11/30/2014

CHECK BOX [] AND RETURN ENTIRE BILL FOR RECEIPT

Bill No. 000174 2014 TOWN & COUNTY TAXES 042200 19.002-1-4.14 RECEIVER'S STUB Ashford Town of: Pay By: 01/31/2014 **Bank Code** 0.00 1.007.59 1.007.59 School: West Valley Central 02/28/2014 10.08 1,007.59 1,017.67 Property Address: Us Rte 219 TOTAL TAXES DUE 03/31/2014 20.15 1,007.59 1,027.74 \$1,007.59

Campanella Dean 6761 Cross Rd Springville, NY 14141



* For Fiscal Year 01/01/2014 to 12/31/2014

* Warrant Date 12/11/2013

Bill No. Sequence No.

000175 149

Page No. 1 of 1

MAKE CHECKS PAYABLE TO:

Patricia R Dashnaw, Tax Coll PO Box 306

West Valley, NY 14171

716-942-6016 ext 8

TO PAY IN PERSON

Ashford Community Center 9377 Route 240 West Valley Jan Tu/Th 8-5 W 5-7 Sat 9-11 Feb Tu 8-2 Th 12-5

Mar Tu 8-2 Th 12-5

Campanella Dean 6761 Cross Rd Springville, NY 14141

SWIS S/B/L ADDRESS & LEGAL DESCRIPTION & CK DIGIT

19.002-1-4.15 042200 Address: Us Rte 219 Town of: Ashford

West Valley Central School:

NYS Tax & Finance School District Code:

98,900

62.00

159,516

210 - 1 Family Res Roll Sect. 1 4.70

Parcel Acreage: Account No.

Bank Code

Estimated State Aid:

CNTY 19,991,024

TOWN 144,476

PROPERTY TAXPAYER'S BILL OF RIGHTS

The Total Assessed Value of this property is:

The Uniform Percentage of Value used to establish assessments in your municipality was: The assessor estimates the Full Market Value of this property as of July 1, 2012 was:

If you feel your assessment is too high, you have the right to seek a reduction in the future. For further information, please talk to your assessor or go to www.cattco.org/real_property. Please note that the period for filing complaints on the above assessment has passed.

Exemption	<u>Value</u>	Tax Purpose	Full Value Estimate	Exemption	Value	Tax Purpose	Full Value Estimate
------------------	--------------	-------------	---------------------	------------------	-------	-------------	---------------------

PROPERTY TAXES Taxing Purpose	<u>S</u>	Total Tax Levy	% Change From <u>Prior Year</u>	Taxable Assessed Value or Units	Rates per \$1000 or per Unit	Tax Amount
County Tax - 2014		1,022,579	5.0	98,900.00	13.406789	1,325.93
Medicaid		600,078	-2.0	98,900.00	7.867488	778.09
Town Tax - 2014		414,872	36.5	98,900.00	5.419489	535.99
West Valley Fire	TOTAL	167,093	0.0	98,900.00	2.094571	207.15
If 65 or over, and this	is your prima	ary residence, you may be				
eligible for a Sr. Citizen exemption. You must apply by 3/1.						
For more information, call your assessor at 716/942-6016						
Town Clerk/Tax Colle	ector Office h	as been moved to the				

Property description(s): 01-06-07

Front of the building. Please use front door.

PENALTY SCHEDULE	Penalty/Interest	Amount	Total Due	TOTAL TAYED DIE
Due By: 01/31/2014	0.00	2,847.16	2,847.16	TOTAL TAXES DUE
02/28/2014	28.47	2,847.16	2,875.63	
03/31/2014	56.94	2.847.16	2,904.10	

\$2,847.16

Apply For Third Party Notification By: 11/30/2014

CHECK BOX [] AND RETURN ENTIRE BILL FOR RECEIPT

Bill No. 000175 2014 TOWN & COUNTY TAXES 042200 19.002-1-4.15 RECEIVER'S STUB Ashford Town of: Pay By: 01/31/2014 **Bank Code** 0.00 2,847.16 2,847.16 School: West Valley Central 02/28/2014 28.47 2,847.16 2,875.63 Property Address: Us Rte 219 TOTAL TAXES DUE 03/31/2014 56.94 2,847.16 2,904.10 \$2,847.16

Campanella Dean 6761 Cross Rd Springville, NY 14141



* For Fiscal Year 01/01/2014 to 12/31/2014

* Warrant Date 12/11/2013

Bill No. Sequence No.

0.75

Page No.

000176

150 1 of 1

MAKE CHECKS PAYABLE TO:

Patricia R Dashnaw, Tax Coll PO Box 306

West Valley, NY 14171

716-942-6016 ext 8

TO PAY IN PERSON

Ashford Community Center 9377 Route 240 West Valley Jan Tu/Th 8-5 W 5-7 Sat 9-11

Feb Tu 8-2 Th 12-5 Mar Tu 8-2 Th 12-5

Campanella Dean 6761 Cross Rd Springville, NY 14141 SWIS S/B/L ADDRESS & LEGAL DESCRIPTION & CK DIGIT

19.002-1-4.17 042200

Address: Connoisarauley Rd

Town of: Ashford

School: West Valley Central

NYS Tax & Finance School District Code:

314 - Rural vac<10 Roll Sect. 1

Account No. 1566

Bank Code

Parcel Acreage:

CNTY 19,991,024 **Estimated State Aid:**

3,700

62.00

5,968

TOWN 144,476

PROPERTY TAXPAYER'S BILL OF RIGHTS

The Total Assessed Value of this property is:

The Uniform Percentage of Value used to establish assessments in your municipality was:

Town Clerk/Tax Collector Office has been moved to the

Front of the building. Please use front door.

The assessor estimates the Full Market Value of this property as of July 1, 2012 was:

If you feel your assessment is too high, you have the right to seek a reduction in the future. For further information, please talk to your assessor or go to www.cattco.org/real_property. Please note that the period for filing complaints on the above assessment has passed.

Value Tax Purpose Full Value Estimate Value Exemption Exemption Tax Purpose Full Value Estimate

PROPERTY TAXES <u>Taxing Purpose</u>	<u>Total Tax Levy</u>	% Change From <u>Prior Year</u>	Taxable Assessed Value or Units	Rates per \$1000 or per Unit	Tax Amount	
County Tax - 2014	1,022,579	5.0	3,700.00	13.406789	49.61	
Medicaid	600,078	-2.0	3,700.00	7.867488	29.11	
Town Tax - 2014	414,872	36.5	3,700.00	5.419489	20.05	
West Valley Fire TOTAL	167,093	0.0	3,700.00	2.094571	7.75	
If 65 or over, and this is your primary residence, you may be						
eligible for a Sr. Citizen exemption. You must apply by 3/1.						
For more information, call your	assessor at 716/942-6016					

PENALTY SCHEDULE		Penalty/Interest	Amount	Total Due
Due By:	01/31/2014	0.00	106.52	106.52
	02/28/2014	1.07	106.52	107.59
	03/31/2014	2.13	106.52	108.65

TOTAL TAXES DUE

\$106.52

000176

Apply For Third Party Notification By: 11/30/2014

Connoisarauley Rd

CHECK BOX [] AND RETURN ENTIRE BILL FOR RECEIPT

2014 TOWN & COUNTY TAXES RECEIVER'S STUB Ashford Town of: School: West Valley Central

Pay By: 01/31/2014 0.00 106.52 106.52 02/28/2014 1.07 106.52 107.59 03/31/2014 106.52 108.65 2.13

TOTAL TAXES DUE \$106.52

042200 19.002-1-4.17

Bill No.

Bank Code

Campanella Dean 6761 Cross Rd Springville, NY 14141



* For Fiscal Year 01/01/2014 to 12/31/2014

* Warrant Date 12/11/2013

Bill No. Sequence No. Page No.

000177

151 1 of 1

SWIS S/B/L ADDRESS & LEGAL DESCRIPTION & CK DIGIT TO PAY IN PERSON

MAKE CHECKS PAYABLE TO: Patricia R Dashnaw, Tax Coll

PO Box 306 West Valley, NY 14171

716-942-6016 ext 8

Ashford Community Center 9377 Route 240 West Valley Jan Tu/Th 8-5 W 5-7 Sat 9-11

Feb Tu 8-2 Th 12-5 Mar Tu 8-2 Th 12-5

Campanella Dean 6761 Cross Rd Springville, NY 14141

19.002-1-8 042200 Address: 6761 Cross Rd Town of: Ashford

West Valley Central School:

NYS Tax & Finance School District Code:

124,900

201.452

62.00

240 - Rural res Roll Sect. 1 43.92

Parcel Acreage: Account No. 0570

Bank Code

Estimated State Aid:

CNTY 19,991,024

TOWN 144,476

PROPERTY TAXPAYER'S BILL OF RIGHTS

The Total Assessed Value of this property is:

The Uniform Percentage of Value used to establish assessments in your municipality was: The assessor estimates the Full Market Value of this property as of July 1, 2012 was:

If you feel your assessment is too high, you have the right to seek a reduction in the future. For further information, please talk to your assessor or go to www.cattco.org/real_property. Please note that the period for filing complaints on the above assessment has passed.

Value Tax Purpose Full Value Estimate Value Exemption Exemption Tax Purpose Full Value Estimate

PROPERTY TAXES <u>Taxing Purpose</u>	<u>Total Tax Levy</u>	% Change From <u>Prior Year</u>	Taxable Assessed Value or Units	Rates per \$1000 or per Unit	Tax Amount	
County Tax - 2014	1,022,579	5.0	124,900.00	13.406789	1,674.51	
Medicaid	600,078	-2.0	124,900.00	7.867488	982.65	
Town Tax - 2014	414,872	36.5	124,900.00	5.419489	676.89	
West Valley Fire TOTAL	L 167,093	0.0	124,900.00	2.094571	261.61	
If 65 or over, and this is your primary residence, you may be						
eligible for a Sr. Citizen exemption. You must apply by 3/1.						
For more information, call your assessor at 716/942-6016						
Town Clerk/Tax Collector Off	ice has been moved to the					

Property description(s): 72/76 06 06

Front of the building. Please use front door.

PENALTY SCHEDULE	Penalty/Interest	Amount	Total Due	TOTAL TAVECDIE
Due By: 01/31/2014	0.00	3,595.66	3,595.66	TOTAL TAXES DUE
02/28/2014	35.96	3,595.66	3,631.62	
03/31/2014	71.91	3,595.66	3,667.57	

\$3,595.66

Apply For Third Party Notification By: 11/30/2014

CHECK BOX [] AND RETURN ENTIRE BILL FOR RECEIPT

Bill No. 000177 2014 TOWN & COUNTY TAXES 042200 RECEIVER'S STUB 19.002-1-8 Ashford Town of: Pay By: 01/31/2014 **Bank Code** 0.00 3,595.66 3,595.66 School: West Valley Central 02/28/2014 35.96 3,595.66 3,631.62 Property Address: 6761 Cross Rd TOTAL TAXES DUE 03/31/2014 71.91 3,595.66 3,667.57 \$3,595.66

Campanella Dean 6761 Cross Rd Springville, NY 14141



* For Fiscal Year 01/01/2014 to 12/31/2014

* Warrant Date 12/11/2013

Bill No. Sequence No.

000178

152

Page No. 1 of 1

MAKE CHECKS PAYABLE TO:

Patricia R Dashnaw, Tax Coll PO Box 306

West Valley, NY 14171

716-942-6016 ext 8

TO PAY IN PERSON

Ashford Community Center 9377 Route 240 West Valley Jan Tu/Th 8-5 W 5-7 Sat 9-11 Feb Tu 8-2 Th 12-5 Mar Tu 8-2 Th 12-5

Campanella Dean 6761 Cross Rd Springville, NY 14141

SWIS S/B/L ADDRESS & LEGAL DESCRIPTION & CK DIGIT

19.002-1-13.2 042200

Address: Cross Rd Town of: Ashford

Griffith Institute School:

NYS Tax & Finance School District Code:

21,100

62.00

34.032

270 - Mfg housing

Roll Sect. 1 4.85

Parcel Acreage: Account No.

Bank Code

Estimated State Aid:

CNTY 19,991,024

TOWN 144,476

PROPERTY TAXPAYER'S BILL OF RIGHTS

The Total Assessed Value of this property is:

The Uniform Percentage of Value used to establish assessments in your municipality was:

The assessor estimates the Full Market Value of this property as of July 1, 2012 was:

If you feel your assessment is too high, you have the right to seek a reduction in the future. For further information, please talk to your assessor or go to www.cattco.org/real_property. Please note that the period for filing complaints on the above assessment has passed.

Value Tax Purpose Full Value Estimate Value Exemption Exemption Tax Purpose Full Value Estimate

PROPERTY TAXES		% Change From	Taxable Assessed Value or Units	Rates per \$1000			
Taxing Purpose	Total Tax Levy	Prior Year		or per Unit	Tax Amount		
County Tax - 2014	1,022,579	5.0	21,100.00	13.406789	282.88		
Medicaid	600,078	-2.0	21,100.00	7.867488	166.00		
Town Tax - 2014	414,872	36.5	21,100.00	5.419489	114.35		
School Relevy					748.65		
West Valley Fire TOTAL	167,093	0.0	21,100.00	2.094571	44.20		
If 65 or over, and this is your primary residence, you may be							
eligible for a Sr. Citizen exemption. You must apply by 3/1.							

Property description(s): 72/73 06 07 97 B0R

For more information, call your assessor at 716/942-6016 Town Clerk/Tax Collector Office has been moved to the

Front of the building. Please use front door.

Penalty/Interest	<u>Amount</u>	Total Due
0.00	1,356.08	1,356.08
13.56	1,356.08	1,369.64
27.12	1,356.08	1,383.20
	0.00 13.56	0.00 1,356.08 13.56 1,356.08

TOTAL TAXES DUE

\$1,356.08

Apply For Third Party Notification By: 11/30/2014

CHECK BOX [] AND RETURN ENTIRE BILL FOR RECEIPT

Bill No. 2014 TOWN & COUNTY TAXES 000178 042200 19.002-1-13.2 RECEIVER'S STUB Ashford Town of: Pay By: 01/31/2014 **Bank Code** 0.00 1.356.08 1,356.08 Griffith Institute School: 02/28/2014 13.56 1,356.08 1,369.64 Property Address: TOTAL TAXES DUE Cross Rd 03/31/2014 27.12 1,356.08 1,383.20 \$1,356.08

Campanella Dean 6761 Cross Rd Springville, NY 14141



* For Fiscal Year 01/01/2014 to 12/31/2014

* Warrant Date 12/11/2013

Bill No. Sequence No.

000179 153

1 of 1

Page No.

MAKE CHECKS PAYABLE TO:

Patricia R Dashnaw, Tax Coll PO Box 306

West Valley, NY 14171

716-942-6016 ext 8

TO PAY IN PERSON

Ashford Community Center 9377 Route 240 West Valley Jan Tu/Th 8-5 W 5-7 Sat 9-11 Feb Tu 8-2 Th 12-5

Mar Tu 8-2 Th 12-5

Campbell Wendy J 5111 Riceville Rd West Valley, NY 14171

SWIS S/B/L ADDRESS & LEGAL DESCRIPTION & CK DIGIT

20.002-2-14 042200

Address: 5111 Riceville Rd

Town of: Ashford

School: West Valley Central

NYS Tax & Finance School District Code:

74,300

62.00

119.839

240 - Rural res Roll Sect. 1

Parcel Acreage: 65.54

Account No. 0727

Bank Code

Estimated State Aid:

CNTY 19,991,024

TOWN 144,476

PROPERTY TAXPAYER'S BILL OF RIGHTS

The Total Assessed Value of this property is:

The Uniform Percentage of Value used to establish assessments in your municipality was:

The assessor estimates the Full Market Value of this property as of July 1, 2012 was:

If you feel your assessment is too high, you have the right to seek a reduction in the future. For further information, please talk to your assessor or go to www.cattco.org/real_property. Please note that the period for filing complaints on the above assessment has passed.

Value Tax Purpose Full Value Estimate Value Exemption Exemption Tax Purpose Full Value Estimate

PROPERTY TAXES <u>Taxing Purpose</u>	Total Tax Levy	% Change From <u>Prior Year</u>	Taxable Assessed Value or Units	Rates per \$1000 or per Unit	Tax Amount			
County Tax - 2014	1,022,579	5.0	74,300.00	13.406789	996.12			
Medicaid	600,078	-2.0	74,300.00	7.867488	584.55			
Town Tax - 2014	414,872	36.5	74,300.00	5.419489	402.67			
West Valley Fire TOTAL	167,093	0.0	74,300.00	2.094571	155.63			
If 65 or over, and this is your primary residence, you may be								
eligible for a Sr. Citizen exemption. You must apply by 3/1.								

For more information, call your assessor at 716/942-6016 Town Clerk/Tax Collector Office has been moved to the Front of the building. Please use front door.

Property description(s): 35/42 06 06

PENALTY SCHEDULE	Penalty/Interest	Amount	Total Due	TOTAL TAVECDIE
Due By: 01/31/2014	0.00	2,138.97	2,138.97	TOTAL TAXES DUE
02/28/2014	21.39	2,138.97	2,160.36	
03/31/2014	42.78	2,138.97	2,181.75	

\$2,138.97

Apply For Third Party Notification By: 11/30/2014

2,181.75

CHECK BOX [] AND RETURN ENTIRE BILL FOR RECEIPT

2014 TOWN & COUNTY TAXES RECEIVER'S STUB Ashford Town of: Pay By: 01/31/2014 **Bank Code** 0.00 2.138.97 2.138.97 School: West Valley Central 02/28/2014 21.39 2,138.97 2,160.36 Property Address: 5111 Riceville Rd TOTAL TAXES DUE

03/31/2014

Campbell Wendy J 5111 Riceville Rd West Valley, NY 14171



2,138.97

42.78

Bill No. 000179 042200 20.002-2-14

\$2,138.97

* For Fiscal Year 01/01/2014 to 12/31/2014

* Warrant Date 12/11/2013

Bill No. Sequence No.

000180

Page No.

154 1 of 1

MAKE CHECKS PAYABLE TO:

Patricia R Dashnaw, Tax Coll PO Box 306

West Valley, NY 14171

716-942-6016 ext 8

TO PAY IN PERSON

Ashford Community Center 9377 Route 240 West Valley Jan Tu/Th 8-5 W 5-7 Sat 9-11 Feb Tu 8-2 Th 12-5

Mar Tu 8-2 Th 12-5

Carr Richard D 5981 Ashford Hollow Rd West Valley, NY 14171

SWIS S/B/L ADDRESS & LEGAL DESCRIPTION & CK DIGIT

29.001-2-22 042200

Address: 5981 Ashford Hollow Rd

Town of: Ashford

West Valley Central School:

NYS Tax & Finance School District Code:

72,100

62.00

116,290

210 - 1 Family Res Roll Sect. 1

Parcel Acreage:

Account No.

Bank Code

CNTY 19,991,024 **Estimated State Aid:**

1.40

TOWN 144,476

PROPERTY TAXPAYER'S BILL OF RIGHTS

The Total Assessed Value of this property is:

The Uniform Percentage of Value used to establish assessments in your municipality was:

The assessor estimates the Full Market Value of this property as of July 1, 2012 was:

If you feel your assessment is too high, you have the right to seek a reduction in the future. For further information,

please talk to your assessor or go to www.cattco.org/real_property. Please note that the period for filing complaints on the above assessment has passed.

Value Tax Purpose Full Value Estimate Value Exemption Exemption Tax Purpose Full Value Estimate

PROPERTY TAXES <u>Taxing Purpose</u>	Total Tax Levy	% Change From <u>Prior Year</u>	Taxable Assessed Value or Units	Rates per \$1000 or per Unit	Tax Amount			
County Tax - 2014	1,022,579	5.0	72,100.00	13.406789	966.63			
Medicaid	600,078	-2.0	72,100.00	7.867488	567.25			
Town Tax - 2014	414,872	36.5	72,100.00	5.419489	390.75			
West Valley Fire TOTAL	167,093	0.0	72,100.00	2.094571	151.02			
If 65 or over, and this is your primary residence, you may be								
eligible for a Sr. Citizen exemption. You must apply by 3/1.								

For more information, call your assessor at 716/942-6016 Town Clerk/Tax Collector Office has been moved to the Front of the building. Please use front door.

Property description(s): 29 06 05

PENALTY SCHEDULE	Penalty/Interest	Amount	Total Due	TOTAL TAVES DIE
Due By: 01/31/2014	0.00	2,075.65	2,075.65	TOTAL TAXES DUE
02/28/2014	20.76	2,075.65	2,096.41	
03/31/2014	41.51	2,075.65	2,117.16	

03/31/2014

\$2,075.65

Apply For Third Party Notification By: 11/30/2014

CHECK BOX [] AND RETURN ENTIRE BILL FOR RECEIPT

West Valley Central

5981 Ashford Hollow Rd

2014 TOWN & COUNTY TAXES RECEIVER'S STUB Ashford Town of:

Pay By: 01/31/2014 0.00 2.075.65 02/28/2014 20.76

41.51

2.075.65 2,075.65 2,096.41 2,075.65 2,117.16 Bill No. 000180 042200 29.001-2-22

Bank Code

TOTAL TAXES DUE

\$2,075.65

Carr Richard D 5981 Ashford Hollow Rd West Valley, NY 14171

School:



* For Fiscal Year 01/01/2014 to 12/31/2014

* Warrant Date 12/11/2013

Bill No. Sequence No.

3.73

000181 155 1 of 1

Page No.

MAKE CHECKS PAYABLE TO:

Patricia R Dashnaw, Tax Coll

PO Box 306

West Valley, NY 14171

716-942-6016 ext 8

TO PAY IN PERSON

Ashford Community Center 9377 Route 240 West Valley Jan Tu/Th 8-5 W 5-7 Sat 9-11

Feb Tu 8-2 Th 12-5 Mar Tu 8-2 Th 12-5

Carrier David J Carrier Katy J 10666 Dutch Hill Rd

West Valley, NY 14171-9750

SWIS S/B/L ADDRESS & LEGAL DESCRIPTION & CK DIGIT

10.004-1-59 042200

Address: 10666 Dutch Hill Rd

Town of: Ashford

Griffith Institute School:

NYS Tax & Finance School District Code:

210 - 1 Family Res Roll Sect. 1

Parcel Acreage: Account No.

Bank Code

CNTY 19,991,024 **Estimated State Aid:**

115,000

185,484

62.00

TOWN 144,476

PROPERTY TAXPAYER'S BILL OF RIGHTS

The Total Assessed Value of this property is:

The Uniform Percentage of Value used to establish assessments in your municipality was:

The assessor estimates the Full Market Value of this property as of July 1, 2012 was:

If you feel your assessment is too high, you have the right to seek a reduction in the future. For further information, please talk to your assessor or go to www.cattco.org/real_property. Please note that the period for filing complaints on the above assessment has passed.

Value Tax Purpose Full Value Estimate Value Exemption Exemption Tax Purpose Full Value Estimate

PROPERTY TAXES <u>Taxing Purpose</u>	Total Tax Levy	% Change From <u>Prior Year</u>	Taxable Assessed Value or Units	Rates per \$1000 or per Unit	Tax Amount			
County Tax - 2014	1,022,579	5.0	115,000.00	13.406789	1,541.78			
Medicaid	600,078	-2.0	115,000.00	7.867488	904.76			
Town Tax - 2014	414,872	36.5	115,000.00	5.419489	623.24			
West Valley Fire TOTAL	167,093	0.0	115,000.00	2.094571	240.88			
If 65 or over, and this is your primary residence, you may be								
eligible for a Sr. Citizen exemption. You must apply by 3/1.								

For more information, call your assessor at 716/942-6016 Town Clerk/Tax Collector Office has been moved to the Front of the building. Please use front door.

Property description(s): 74 06 06 **AUTUMN VIEW SUB LOT 11**

Penaity/Interest	Amount	<u> 1 otal Due</u>
0.00	3,310.66	3,310.66
33.11	3,310.66	3,343.77
66.21	3,310.66	3,376.87
	0.00 33.11	0.00 3,310.66 33.11 3,310.66

TOTAL TAXES DUE

\$3,310.66

Apply For Third Party Notification By: 11/30/2014

CHECK BOX [] AND RETURN ENTIRE BILL FOR RECEIPT

2014 TOWN & COUNTY TAXES RECEIVER'S STUB

03/31/2014

Pay By: 01/31/2014 0.00 3.310.66 02/28/2014

3.310.66 33.11 3,310.66 3,343.77 3,310.66 66.21 3,376.87

Bill No. 000181 042200 10.004-1-59

Bank Code

TOTAL TAXES DUE

\$3,310.66

Carrier David J Carrier Katy J 10666 Dutch Hill Rd West Valley, NY 14171-9750

Town of:

School:

Property Address:

Ashford

Griffith Institute

10666 Dutch Hill Rd



* For Fiscal Year 01/01/2014 to 12/31/2014

* Warrant Date 12/11/2013

Bill No. Sequence No.

2.42

000182

Page No. 1 of 1

156

MAKE CHECKS PAYABLE TO:

Patricia R Dashnaw, Tax Coll PO Box 306

West Valley, NY 14171

716-942-6016 ext 8

TO PAY IN PERSON

Ashford Community Center 9377 Route 240 West Valley Jan Tu/Th 8-5 W 5-7 Sat 9-11 Feb Tu 8-2 Th 12-5

Mar Tu 8-2 Th 12-5

Carson Joel Carson Mary Lou 9219 Us Rte 219 West Valley, NY 14171

SWIS S/B/L ADDRESS & LEGAL DESCRIPTION & CK DIGIT

28.007-1-14 042200 Address: 9219 Us Rte 219

Town of: Ashford

West Valley Central School:

NYS Tax & Finance School District Code:

103,600

167.097

62.00

421 - Restaurant Roll Sect. 1

Parcel Acreage:

Account No.

Bank Code

Estimated State Aid:

CNTY 19,991,024

TOWN 144,476

PROPERTY TAXPAYER'S BILL OF RIGHTS

The Total Assessed Value of this property is:

The Uniform Percentage of Value used to establish assessments in your municipality was:

The assessor estimates the Full Market Value of this property as of July 1, 2012 was:

If you feel your assessment is too high, you have the right to seek a reduction in the future. For further information, please talk to your assessor or go to www.cattco.org/real_property. Please note that the period for filing complaints

on the above assessment has passed.

Exemption	Value	Tax Purpose	Full Value Estimate	Exemption	Value	Tax Purpose	Full Value Estimate
Exchiption	v aruc	Tux Turpose	I dii value Estillate	Excliption	v aruc	Tax Turpose	Tull value Estillate

PROPERTY TAXES Taxing Purpose	Total Tax	% Change Levy Prior Y		le Assessed Value or Units	Rates per \$1000 or per Unit	Tax Amount
County Tax - 2014	1,02	2,579	5.0	103,600.00	13.406789	1,388.94
Medicaid	60	0,078	-2.0	103,600.00	7.867488	815.07
Town Tax - 2014	41	4,872	36.5	103,600.00	5.419489	561.46
School Relevy						4,388.79
West Valley Fire TO	OTAL 16	7,093	0.0	103,600.00	2.094571	217.00
Ashford Light TO	OTAL	2,311	0.0	103,600.00	.560332	58.05
If 65 or over, and this is y	our primary residence, yo	ou may be				
eligible for a Sr. Citizen e	exemption. You must app	oly by 3/1.				

For more information, call your assessor at 716/942-6016 Town Clerk/Tax Collector Office has been moved to the Front of the building. Please use front door.

Property description(s): 54 05 06

PENALTY SCHEDULE	Penalty/Interest	<u>Amount</u>	Total Due
Due By: 01/31/2014	0.00	7,429.31	7,429.31
02/28/2014	74.29	7,429.31	7,503.60
03/31/2014	148.59	7,429.31	7,577.90

TOTAL TAXES DUE

\$7,429.31

Apply For Third Party Notification By: 11/30/2014

7,503.60

7,577.90

CHECK BOX [] AND RETURN ENTIRE BILL FOR RECEIPT

2014 TOWN & COUNTY TAXES RECEIVER'S STUB

03/31/2014

Pay By: 01/31/2014 0.00 7,429,31 02/28/2014 74.29

148.59

7,429.31 7,429.31 Bill No. 000182 042200 28.007-1-14

Bank Code 7,429,31

TOTAL TAXES DUE

\$7,429.31

Carson Joel Carson Mary Lou 9219 Us Rte 219 West Valley, NY 14171

Town of:

School:

Property Address:

Ashford

West Valley Central

9219 Us Rte 219



* For Fiscal Year 01/01/2014 to 12/31/2014

* Warrant Date 12/11/2013

Bill No. Sequence No.

000183 157 1 of 1

Page No.

MAKE CHECKS PAYABLE TO:

Patricia R Dashnaw, Tax Coll PO Box 306

West Valley, NY 14171

716-942-6016 ext 8

TO PAY IN PERSON

Ashford Community Center 9377 Route 240 West Valley Jan Tu/Th 8-5 W 5-7 Sat 9-11 Feb Tu 8-2 Th 12-5

Mar Tu 8-2 Th 12-5

Carson Joel Carson Marylou 9219 Us Rte 219 West Valley, NY 14171

SWIS S/B/L ADDRESS & LEGAL DESCRIPTION & CK DIGIT

28.007-1-14./1 042200 Address: 9219 Us Rte 219

Town of: Ashford

West Valley Central School:

NYS Tax & Finance School District Code:

21,700

62.00

35,000

210 - 1 Family Res Roll Sect. 1

Parcel Acreage: Account No.

Bank Code

CNTY 19,991,024 **Estimated State Aid:**

0.00

TOWN 144,476

PROPERTY TAXPAYER'S BILL OF RIGHTS

The Total Assessed Value of this property is:

The Uniform Percentage of Value used to establish assessments in your municipality was: The assessor estimates the Full Market Value of this property as of July 1, 2012 was:

If you feel your assessment is too high, you have the right to seek a reduction in the future. For further information, please talk to your assessor or go to www.cattco.org/real_property. Please note that the period for filing complaints

on the above assessment has passed.

Value Tax Purpose Full Value Estimate Value Exemption Exemption Tax Purpose Full Value Estimate Wvet C/t 3,255 COUNTY/TOWN 5,250

PROPERTY TAXE Taxing Purpose	E <u>S</u>	Total Tax Levy	% Change From <u>Prior Year</u>	Taxable Assessed Value or Units	Rates per \$1000 or per Unit	Tax Amount
County Tax - 2014		1,022,579	5.0	18,445.00	13.406789	247.29
Medicaid		600,078	-2.0	18,445.00	7.867488	145.12
Town Tax - 2014		414,872	36.5	18,445.00	5.419489	99.96
West Valley Fire	TOTAL	167,093	0.0	21,700.00	2.094571	45.45
Ashford Light	TOTAL	2,311	0.0	21,700.00	.560332	12.16
If 65 or over, and thi	s is your prima	ry residence, you may be				

eligible for a Sr. Citizen exemption. You must apply by 3/1. For more information, call your assessor at 716/942-6016 Town Clerk/Tax Collector Office has been moved to the Front of the building. Please use front door.

Property description(s): 54-5-6

PENALTY SCHEDULE	Penalty/Interest	Amount	Total Due	TOTAL TAVECDUE
Due By: 01/31/2014	0.00	549.98	549.98	TOTAL TAXES DUE
02/28/2014	5.50	549.98	555.48	
03/31/2014	11.00	549.98	560.98	

\$549.98

Apply For Third Party Notification By: 11/30/2014

CHECK BOX [] AND RETURN ENTIRE BILL FOR RECEIPT

Bill No. 000183 2014 TOWN & COUNTY TAXES 042200 28.007-1-14./1 RECEIVER'S STUB Ashford Town of: Pay By: 01/31/2014 **Bank Code** 0.00 549.98 549.98 School: West Valley Central 02/28/2014 5.50 549.98 555.48 Property Address: 9219 Us Rte 219 TOTAL TAXES DUE 549.98 03/31/2014 560.98 11.00 \$549.98

Carson Joel Carson Marylou 9219 Us Rte 219 West Valley, NY 14171



* For Fiscal Year 01/01/2014 to 12/31/2014

* Warrant Date 12/11/2013

Bill No. Sequence No.

000184 158

Roll Sect. 1

Page No.

1 of 1

MAKE CHECKS PAYABLE TO:

Patricia R Dashnaw, Tax Coll PO Box 306

716-942-6016 ext 8

West Valley, NY 14171

TO PAY IN PERSON

Ashford Community Center 9377 Route 240 West Valley Jan Tu/Th 8-5 W 5-7 Sat 9-11

Feb Tu 8-2 Th 12-5 Mar Tu 8-2 Th 12-5

Carson Joel Carson Mary Lou PO Box 398 Ellicottville, NY 14731 SWIS S/B/L ADDRESS & LEGAL DESCRIPTION & CK DIGIT

28.007-1-15 042200 Address: Us Rte 219 Town of: Ashford

West Valley Central School:

NYS Tax & Finance School District Code:

800

62.00

1.290

Parcel Acreage: 0.10

Account No.

314 - Rural vac<10

Bank Code

Estimated State Aid:

CNTY 19,991,024

TOWN 144,476

PROPERTY TAXPAYER'S BILL OF RIGHTS

The Total Assessed Value of this property is:

The Uniform Percentage of Value used to establish assessments in your municipality was: The assessor estimates the Full Market Value of this property as of July 1, 2012 was:

If you feel your assessment is too high, you have the right to seek a reduction in the future. For further information, please talk to your assessor or go to www.cattco.org/real_property. Please note that the period for filing complaints

on the above assessment has passed.

Exemption	Value	Tax Purpose	Full Value Estimate	Exemption	Value	Tax Purpose	Full Value Estimate
Exchiption	v aruc	Tux Turpose	I dii value Estillate	Excliption	v aruc	Tax Turpose	Tull value Estillate

PROPERTY TAXE Taxing Purpose	<u>ES</u>	Total Tax Levy	% Change From <u>Prior Year</u>	Taxable Assessed Value or Units	Rates per \$1000 or per Unit	Tax Amount
County Tax - 2014		1,022,579	5.0	800.00	13.406789	10.73
Medicaid		600,078	-2.0	800.00	7.867488	6.29
Town Tax - 2014		414,872	36.5	800.00	5.419489	4.34
School Relevy						33.89
West Valley Fire	TOTAL	167,093	0.0	800.00	2.094571	1.68
Ashford Light	TOTAL	2,311	0.0	800.00	.560332	0.45
If 65 or over, and this is your primary residence, you may be						
eligible for a Sr. Citizen exemption. You must apply by 3/1.						

For more information, call your assessor at 716/942-6016 Town Clerk/Tax Collector Office has been moved to the Front of the building. Please use front door.

Property description(s): 04 05 06

PENALTY SCHEDULE	Penalty/Interest	Amount	Total Due	TOTAL TAVES DUE
Due By: 01/31/2014	0.00	57.38	57.38	TOTAL TAXES DUE
02/28/2014	0.57	57.38	57.95	
03/31/2014	1.15	57.38	58.53	

\$57.38

Apply For Third Party Notification By: 11/30/2014

CHECK BOX [] AND RETURN ENTIRE BILL FOR RECEIPT

Bill No. 000184 2014 TOWN & COUNTY TAXES 042200 RECEIVER'S STUB 28.007-1-15 Ashford Town of: Pay By: 01/31/2014 **Bank Code** 0.00 57.38 57.38 School: West Valley Central 02/28/2014 0.57 57.38 57.95 Property Address: Us Rte 219 TOTAL TAXES DUE 03/31/2014 57.38 58.53 1.15 \$57.38

Carson Joel Carson Mary Lou PO Box 398 Ellicottville, NY 14731



* For Fiscal Year 01/01/2014 to 12/31/2014

* Warrant Date 12/11/2013

Bill No. Sequence No.

000185

Page No. 1 of 1

159

MAKE CHECKS PAYABLE TO:

Patricia R Dashnaw, Tax Coll PO Box 306

West Valley, NY 14171

716-942-6016 ext 8

TO PAY IN PERSON

Ashford Community Center 9377 Route 240 West Valley Jan Tu/Th 8-5 W 5-7 Sat 9-11

Feb Tu 8-2 Th 12-5 Mar Tu 8-2 Th 12-5

Cartwright Kristine E PO Box 141 West Valley, NY 14171

SWIS S/B/L ADDRESS & LEGAL DESCRIPTION & CK DIGIT

29.001-2-14.2 042200

Address: 5635 Ashford Hollow Rd

Town of: Ashford

West Valley Central School:

NYS Tax & Finance School District Code:

75,000

62.00

120,968

210 - 1 Family Res Roll Sect. 1

1.10

Parcel Acreage: Account No.

Bank Code

Estimated State Aid:

CNTY 19,991,024

TOWN 144,476

PROPERTY TAXPAYER'S BILL OF RIGHTS

The Total Assessed Value of this property is:

The Uniform Percentage of Value used to establish assessments in your municipality was:

The assessor estimates the Full Market Value of this property as of July 1, 2012 was:

If you feel your assessment is too high, you have the right to seek a reduction in the future. For further information, please talk to your assessor or go to www.cattco.org/real_property. Please note that the period for filing complaints

on the above assessment has passed.

Exemption	<u>Value</u>	Tax Purpose	Full Value Estimate	<u>Exemption</u>	<u>Value</u>	Tax Purpose	Full Value Estimate

PROPERTY TAXES Taxing Purpose	<u>Total Tax Levy</u>	% Change From <u>Prior Year</u>	Taxable Assessed Value or Units	Rates per \$1000 or per Unit	Tax Amount
County Tax - 2014	1,022,579	5.0	75,000.00	13.406789	1,005.51
Medicaid	600,078	-2.0	75,000.00	7.867488	590.06
Town Tax - 2014	414,872	36.5	75,000.00	5.419489	406.46
West Valley Fire TOTAL	167,093	0.0	75,000.00	2.094571	157.09
If 65 or over, and this is your primary residence, you may be					
eligible for a Sr. Citizen exemption. You must apply by 3/1.					
For more information, call your assessor at 716/942-6016					
Town Clerk/Tax Collector Office h	as been moved to the				

03/31/2014

Property description(s): 21 05 06 FF 235.30

Front of the building. Please use front door.

Penaity/Interest	Amount	<u> 1 otai Due</u>
0.00	2,159.12	2,159.12
21.59	2,159.12	2,180.71
43.18	2,159.12	2,202.30
	0.00 21.59	0.00 2,159.12 21.59 2,159.12

TOTAL TAXES DUE

\$2,159.12

Apply For Third Party Notification By: 11/30/2014

West Valley Central

5635 Ashford Hollow Rd

CHECK BOX [] AND RETURN ENTIRE BILL FOR RECEIPT

2014 TOWN & COUNTY TAXES RECEIVER'S STUB Ashford Town of:

2,159.12 Bank Code Pay By: 01/31/2014 0.00 2.159.12 02/28/2014 21.59 2,159.12

43.18

2,180.71 2,159.12 2,202.30 042200 29.001-2-14.2

000185

Bill No.

TOTAL TAXES DUE \$2,159.12

Cartwright Kristine E PO Box 141 West Valley, NY 14171

School:



* For Fiscal Year 01/01/2014 to 12/31/2014

* Warrant Date 12/11/2013

Bill No. Sequence No.

000187 160

Page No.

1 of 1

MAKE CHECKS PAYABLE TO:

Patricia R Dashnaw, Tax Coll PO Box 306

West Valley, NY 14171

716-942-6016 ext 8

TO PAY IN PERSON

Ashford Community Center 9377 Route 240 West Valley Jan Tu/Th 8-5 W 5-7 Sat 9-11 Feb Tu 8-2 Th 12-5

Mar Tu 8-2 Th 12-5

Centers Irr Supply 908 Niarara Falls Blvd N Tonawanda, NY 14120

SWIS S/B/L ADDRESS & LEGAL DESCRIPTION & CK DIGIT

19.002-1-4.6 042200

Address: 10303 Edies Rd & Us Rte 219

Town of: Ashford

West Valley Central School:

NYS Tax & Finance School District Code:

485 ->1use sm bld Roll Sect. 1

Parcel Acreage: Account No.

1.22

Bank Code

CNTY 19,991,024 **Estimated State Aid:**

102,600

165,484

62.00

TOWN 144,476

PROPERTY TAXPAYER'S BILL OF RIGHTS

The Total Assessed Value of this property is:

For more information, call your assessor at 716/942-6016 Town Clerk/Tax Collector Office has been moved to the

The Uniform Percentage of Value used to establish assessments in your municipality was: The assessor estimates the Full Market Value of this property as of July 1, 2012 was:

If you feel your assessment is too high, you have the right to seek a reduction in the future. For further information, please talk to your assessor or go to www.cattco.org/real_property. Please note that the period for filing complaints on the above assessment has passed.

Value Tax Purpose Full Value Estimate Value Exemption Exemption Tax Purpose Full Value Estimate

PROPERTY TAXE	<u>S</u>		% Change From	Taxable Assessed Value or Units	Rates per \$1000	
Taxing Purpose		Total Tax Levy	Prior Year		or per Unit	Tax Amount
County Tax - 2014		1,022,579	5.0	102,600.00	13.406789	1,375.54
Medicaid		600,078	-2.0	102,600.00	7.867488	807.20
Town Tax - 2014		414,872	36.5	102,600.00	5.419489	556.04
West Valley Fire	TOTAL	167,093	0.0	102,600.00	2.094571	214.90
If 65 or over, and this is your primary residence, you may be						
eligible for a Sr. Citizen exemption. You must apply by 3/1.						

Property description(s): 10 06 07

Front of the building. Please use front door.

Penalty/Interest	<u>Amount</u>	Total Due
0.00	2,953.68	2,953.68
29.54	2,953.68	2,983.22
59.07	2,953.68	3,012.75
	29.54	0.00 2,953.68 29.54 2,953.68

TOTAL TAXES DUE

\$2,953.68

Apply For Third Party Notification By: 11/30/2014

CHECK BOX [] AND RETURN ENTIRE BILL FOR RECEIPT

Bill No. 000187 2014 TOWN & COUNTY TAXES 042200 19.002-1-4.6 RECEIVER'S STUB Ashford Town of: **Bank Code** Pay By: 01/31/2014 0.00 2,953.68 2,953.68 School: West Valley Central 02/28/2014 29.54 2,953.68 2,983.22 Property Address: 10303 Edies Rd & Us Rte 219 TOTAL TAXES DUE 03/31/2014 59.07 2,953.68 3,012.75 \$2,953.68

Centers Irr Supply 908 Niarara Falls Blvd N Tonawanda, NY 14120



* For Fiscal Year 01/01/2014 to 12/31/2014

* Warrant Date 12/11/2013

Bill No. Sequence No.

000188 161

Page No.

1 of 1

MAKE CHECKS PAYABLE TO:

Patricia R Dashnaw, Tax Coll PO Box 306

716-942-6016 ext 8

West Valley, NY 14171

TO PAY IN PERSON

Ashford Community Center 9377 Route 240 West Valley Jan Tu/Th 8-5 W 5-7 Sat 9-11 Feb Tu 8-2 Th 12-5 Mar Tu 8-2 Th 12-5

Chappell Mary Lou 10453 Beech Tree Rd

SWIS S/B/L ADDRESS & LEGAL DESCRIPTION & CK DIGIT

11.004-2-25 042200 Address: Beech Tree Rd Town of: Ashford

West Valley Central School:

NYS Tax & Finance School District Code:

314 - Rural vac<10 Roll Sect. 1

4,700

62.00

7.581

Parcel Acreage: 3.26

Account No.

Estimated State Aid:

Bank Code

CNTY 19,991,024

TOWN 144,476

PROPERTY TAXPAYER'S BILL OF RIGHTS

West Valley, NY 14171

The Total Assessed Value of this property is:

Town Clerk/Tax Collector Office has been moved to the

Front of the building. Please use front door.

The Uniform Percentage of Value used to establish assessments in your municipality was: The assessor estimates the Full Market Value of this property as of July 1, 2012 was:

If you feel your assessment is too high, you have the right to seek a reduction in the future. For further information, please talk to your assessor or go to www.cattco.org/real_property. Please note that the period for filing complaints on the above assessment has passed.

Value Tax Purpose Full Value Estimate Value Exemption Exemption Tax Purpose Full Value Estimate

PROPERTY TAXES Taxing Purpose	Total Tax Lev	% Change From <u>y Prior Year</u>	Taxable Assessed Value or Units	Rates per \$1000 or per Unit	Tax Amount			
County Tax - 2014	1,022,5	79 5.0	4,700.00	13.406789	63.01			
Medicaid	600,0	-2.0	4,700.00	7.867488	36.98			
Town Tax - 2014	414,8	72 36.5	4,700.00	5.419489	25.47			
West Valley Fire TO	OTAL 167,09	0.0	4,700.00	2.094571	9.84			
If 65 or over, and this is yo	If 65 or over, and this is your primary residence, you may be							
eligible for a Sr. Citizen exemption. You must apply by 3/1.								
For more information, call	l your assessor at 716/942-60	16						

Property description(s): 44 06 06

PENALTY SCHEDULE	renaity/interest	Amount	10tai Due	TOTAL TA
Due By: 01/31/2014	0.00	135.30	135.30	TOTAL TA
02/28/2014	1.35	135.30	136.65	
03/31/2014	2.71	135.30	138.01	

AXES DUE

\$135.30

Apply For Third Party Notification By: 11/30/2014

CHECK BOX [] AND RETURN ENTIRE BILL FOR RECEIPT

		2014 TOWN & 0	COUNTY TA	XES		Bill No. 000188
Town of:	Ashford	RECEIVER'S	S STUB			042200 11.004-2-25
School:	West Valley Central	Pay By: 01/31/2014	0.00	135.30	135.30	Bank Code
Property Address:	Beech Tree Rd	02/28/2014	1.35	135.30	136.65	TOTAL TAXES DUE
1	Beech free fre	03/31/2014	2.71	135.30	138.01	\$135.30



* For Fiscal Year 01/01/2014 to 12/31/2014

Bill No. Sequence No.

000189 162 1 of 1

Page No.

* Warrant Date 12/11/2013

MAKE CHECKS PAYABLE TO:

Patricia R Dashnaw, Tax Coll PO Box 306

West Valley, NY 14171

716-942-6016 ext 8

TO PAY IN PERSON

Mar Tu 8-2 Th 12-5

Ashford Community Center 9377 Route 240 West Valley Jan Tu/Th 8-5 W 5-7 Sat 9-11 Feb Tu 8-2 Th 12-5

Chappell Mary Lou 10453 Beech Tree Rd SWIS S/B/L ADDRESS & LEGAL DESCRIPTION & CK DIGIT

11.004-2-26 042200 Address: Beech Tree Rd

Town of: Ashford

West Valley Central School:

NYS Tax & Finance School District Code:

2,500

62.00

4.032

314 - Rural vac<10 Roll Sect. 1 **Parcel Dimensions:** 83.00 X 510.00

Account No.

Bank Code

Estimated State Aid:

CNTY 19,991,024

TOWN 144,476

PROPERTY TAXPAYER'S BILL OF RIGHTS

The Total Assessed Value of this property is:

Town Clerk/Tax Collector Office has been moved to the

Front of the building. Please use front door.

The Uniform Percentage of Value used to establish assessments in your municipality was:

West Valley, NY 14171

The assessor estimates the Full Market Value of this property as of July 1, 2012 was:

If you feel your assessment is too high, you have the right to seek a reduction in the future. For further information, please talk to your assessor or go to www.cattco.org/real_property. Please note that the period for filing complaints on the above assessment has passed.

Value Tax Purpose Full Value Estimate Value Exemption Exemption Tax Purpose Full Value Estimate

PROPERTY TAXES Taxing Purpose	<u>S</u>	Total Tax Levy	% Change From <u>Prior Year</u>	Taxable Assessed Value or Units	Rates per \$1000 or per Unit	<u>Tax Amount</u>		
County Tax - 2014		1,022,579	5.0	2,500.00	13.406789	33.52		
Medicaid		600,078	-2.0	2,500.00	7.867488	19.67		
Town Tax - 2014		414,872	36.5	2,500.00	5.419489	13.55		
West Valley Fire	TOTAL	167,093	0.0	2,500.00	2.094571	5.24		
If 65 or over, and this is your primary residence, you may be								
eligible for a Sr. Citizen exemption. You must apply by 3/1.								
For more information	, call your ass	sessor at 716/942-6016						

Property description(s): 44 06 06

Penalty/Interest	<u>Amount</u>	Total Due
0.00	71.98	71.98
0.72	71.98	72.70
1.44	71.98	73.42
	0.00 0.72	0.00 71.98 0.72 71.98

TOTAL TAXES DUE

\$71.98

Apply For Third Party Notification By: 11/30/2014

CHECK BOX [] AND RETURN ENTIRE BILL FOR RECEIPT

Bill No. 000189 2014 TOWN & COUNTY TAXES 042200 11.004-2-26 RECEIVER'S STUB Town of: Ashford Pay By: 01/31/2014 **Bank Code** 0.00 71.98 71.98 School: West Valley Central 02/28/2014 0.72 71.98 72.70 Property Address: Beech Tree Rd TOTAL TAXES DUE 1.44 73.42 03/31/2014 71.98 \$71.98



* For Fiscal Year 01/01/2014 to 12/31/2014

* Warrant Date 12/11/2013

Bill No. Sequence No.

000190

Page No.

MAKE CHECKS PAYABLE TO:

Patricia R Dashnaw, Tax Coll PO Box 306

716-942-6016 ext 8

West Valley, NY 14171

TO PAY IN PERSON

Ashford Community Center 9377 Route 240 West Valley Jan Tu/Th 8-5 W 5-7 Sat 9-11 Feb Tu 8-2 Th 12-5 Mar Tu 8-2 Th 12-5

Chappell Mary Lou 10453 Beech Tree Rd West Valley, NY 14171

SWIS S/B/L ADDRESS & LEGAL DESCRIPTION & CK DIGIT

11.004-2-27 042200

Address: 10460 Beech Tree Rd

Town of: Ashford

West Valley Central School:

NYS Tax & Finance School District Code:

37,700

62.00

60,806

210 - 1 Family Res Roll Sect. 1 **Parcel Dimensions:** 83.00 X 510.00

Account No.

Bank Code

Estimated State Aid:

CNTY 19,991,024

TOWN 144,476

PROPERTY TAXPAYER'S BILL OF RIGHTS

The Total Assessed Value of this property is:

The Uniform Percentage of Value used to establish assessments in your municipality was: The assessor estimates the Full Market Value of this property as of July 1, 2012 was:

If you feel your assessment is too high, you have the right to seek a reduction in the future. For further information, please talk to your assessor or go to www.cattco.org/real_property. Please note that the period for filing complaints

on the above assessment has passed.

Town Clerk/Tax Collector Office has been moved to the

Front of the building. Please use front door.

Exemption	Value	Tax Purpose	Full Value Estimate	Exemption	Value	Tax Purpose	Full Value Estimate
Exchiption	v aruc	Tux Turpose	I dii value Estillate	Excliption	v aruc	Tax Turpose	Tull value Estillate

PROPERTY TAXES Taxing Purpose	Total Tax Levy	% Change From <u>Prior Year</u>	Taxable Assessed Value or Units	Rates per \$1000 or per Unit	Tax Amount		
County Tax - 2014	1,022,579	5.0	37,700.00	13.406789	505.44		
Medicaid	600,078	-2.0	37,700.00	7.867488	296.60		
Town Tax - 2014	414,872	36.5	37,700.00	5.419489	204.31		
West Valley Fire TOTAL	167,093	0.0	37,700.00	2.094571	78.97		
If 65 or over, and this is your primary residence, you may be							
eligible for a Sr. Citizen exemption. You must apply by 3/1.							
For more information, call your	assessor at 716/942-6016						

Property description(s): 44 06 06

PENALTY SCHEDULE	Penalty/Interest	Amount	Total Due	TOTAL TAXES DIE
Due By: 01/31/2014	0.00	1,085.32	1,085.32	TOTAL TAXES DUE
02/28/2014	10.85	1,085.32	1,096.17	
03/31/2014	21.71	1,085.32	1,107.03	

\$1,085.32

Apply For Third Party Notification By: 11/30/2014

CHECK BOX [] AND RETURN ENTIRE BILL FOR RECEIPT

Bill No. 000190 2014 TOWN & COUNTY TAXES 042200 RECEIVER'S STUB 11.004-2-27 Ashford Town of: Pay By: 01/31/2014 **Bank Code** 0.00 1.085.32 1.085.32 School: West Valley Central 02/28/2014 10.85 1,085.32 1,096.17 Property Address: 10460 Beech Tree Rd TOTAL TAXES DUE 03/31/2014 1,085.32 1,107.03 21.71 \$1,085.32



* For Fiscal Year 01/01/2014 to 12/31/2014

* Warrant Date 12/11/2013

Bill No. Sequence No.

4.28

000191

Page No.

164 1 of 1

MAKE CHECKS PAYABLE TO:

Patricia R Dashnaw, Tax Coll PO Box 306

West Valley, NY 14171

716-942-6016 ext 8

TO PAY IN PERSON

Ashford Community Center 9377 Route 240 West Valley Jan Tu/Th 8-5 W 5-7 Sat 9-11 Feb Tu 8-2 Th 12-5

Mar Tu 8-2 Th 12-5

Chappell Mary Lou 10453 Beech Tree Rd West Valley, NY 14171

SWIS S/B/L ADDRESS & LEGAL DESCRIPTION & CK DIGIT

11.004-2-28 042200

Address: 10450 Beech Tree Rd

Town of: Ashford

West Valley Central School:

NYS Tax & Finance School District Code:

41,100

62.00

66,290

210 - 1 Family Res Roll Sect. 1

Parcel Acreage: Account No.

Bank Code

Estimated State Aid:

CNTY 19,991,024

TOWN 144,476

PROPERTY TAXPAYER'S BILL OF RIGHTS

The Total Assessed Value of this property is:

Town Clerk/Tax Collector Office has been moved to the

Front of the building. Please use front door.

The Uniform Percentage of Value used to establish assessments in your municipality was:

The assessor estimates the Full Market Value of this property as of July 1, 2012 was:

If you feel your assessment is too high, you have the right to seek a reduction in the future. For further information,

please talk to your assessor or go to www.cattco.org/real_property. Please note that the period for filing complaints on the above assessment has passed.

Value Tax Purpose Full Value Estimate Value Exemption Exemption Tax Purpose Full Value Estimate

PROPERTY TAXES		% Change From	Taxable Assessed Value or Units	Rates per \$1000			
Taxing Purpose	Total Tax Levy	Prior Year		or per Unit	Tax Amount		
County Tax - 2014	1,022,579	5.0	41,100.00	13.406789	551.02		
Medicaid	600,078	-2.0	41,100.00	7.867488	323.35		
Town Tax - 2014	414,872	36.5	41,100.00	5.419489	222.74		
West Valley Fire TOTAL	167,093	0.0	41,100.00	2.094571	86.09		
If 65 or over, and this is your primary residence, you may be							
eligible for a Sr. Citizen exemption. You must apply by 3/1.							
For more information, call your	assessor at 716/942-6016						

Property description(s): 44 06 06

PENALTY SCHEDULE	renaity/interest	Amount	1 otal Due
Due By: 01/31/2014	0.00	1,183.20	1,183.20
02/28/2014	11.83	1,183.20	1,195.03
03/31/2014	23.66	1,183.20	1,206.86

TOTAL TAXES DUE

\$1,183.20

000191

\$1,183.20

11.004-2-28

Apply For Third Party Notification By: 11/30/2014

CHECK BOX [] AND RETURN ENTIRE BILL FOR RECEIPT

Bill No. 2014 TOWN & COUNTY TAXES 042200 RECEIVER'S STUB Town of: Ashford Pay By: 01/31/2014 **Bank Code** 0.00 1.183.20 1.183.20 School: West Valley Central Property Address: 10450 Beech Tree Rd

02/28/2014 11.83 1,183.20 1,195.03 TOTAL TAXES DUE 03/31/2014 1,183.20 1,206.86 23.66



* For Fiscal Year 01/01/2014 to 12/31/2014

* Warrant Date 12/11/2013

Bill No. Sequence No.

7.73

000192 165 1 of 1

Page No.

MAKE CHECKS PAYABLE TO:

Patricia R Dashnaw, Tax Coll PO Box 306

West Valley, NY 14171

716-942-6016 ext 8

TO PAY IN PERSON

Ashford Community Center 9377 Route 240 West Valley Jan Tu/Th 8-5 W 5-7 Sat 9-11 Feb Tu 8-2 Th 12-5

Mar Tu 8-2 Th 12-5

Chappell Mary Lou 10453 Beech Tree Rd West Valley, NY 14171

SWIS S/B/L ADDRESS & LEGAL DESCRIPTION & CK DIGIT

11.004-2-31 042200 Address: Beech Tree Rd

Town of: Ashford

West Valley Central School:

NYS Tax & Finance School District Code:

3,600

62.00

5,806

314 - Rural vac<10 Roll Sect. 1

Parcel Acreage:

Account No. 0641

Estimated State Aid:

Bank Code

CNTY 19,991,024

TOWN 144,476

PROPERTY TAXPAYER'S BILL OF RIGHTS

The Total Assessed Value of this property is:

The Uniform Percentage of Value used to establish assessments in your municipality was:

The assessor estimates the Full Market Value of this property as of July 1, 2012 was:

If you feel your assessment is too high, you have the right to seek a reduction in the future. For further information, please talk to your assessor or go to www.cattco.org/real_property. Please note that the period for filing complaints

on the above assessment has passed.

Town Clerk/Tax Collector Office has been moved to the

Exemption	<u>Value</u>	Tax Purpose	Full Value Estimate	<u>Exemption</u>	<u>Value</u>	Tax Purpose	Full Value Estimate

PROPERTY TAXES		% Change From	Taxable Assessed Value or Units	Rates per \$1000		
Taxing Purpose	Total Tax Levy		Turner 125325524 Variet of Care	or per Unit	Tax Amount	
County Tax - 2014	1,022,57	9 5.0	3,600.00	13.406789	48.26	
Medicaid	600,07	-2.0	3,600.00	7.867488	28.32	
Town Tax - 2014	414,87	2 36.5	3,600.00	5.419489	19.51	
West Valley Fire TO	TAL 167,09	3 0.0	3,600.00	2.094571	7.54	
If 65 or over, and this is your primary residence, you may be						
eligible for a Sr. Citizen exemption. You must apply by 3/1.						
For more information, call	your assessor at 716/942-60	16				

Property description(s): 44 -06 -06

Front of the building. Please use front door.

renaity/interest	Amount	10tai Due
0.00	103.63	103.63
1.04	103.63	104.67
2.07	103.63	105.70
	0.00 1.04	0.00 103.63 1.04 103.63

TOTAL TAXES DUE

2.07

\$103.63

000192

\$103.63

Apply For Third Party Notification By: 11/30/2014

105.70

CHECK BOX [] AND RETURN ENTIRE BILL FOR RECEIPT

Bill No. 2014 TOWN & COUNTY TAXES 042200 11.004-2-31 RECEIVER'S STUB Ashford Town of: Pay By: 01/31/2014 **Bank Code** 0.00 103.63 103.63 School: West Valley Central 02/28/2014 1.04 103.63 104.67 Property Address: Beech Tree Rd TOTAL TAXES DUE

03/31/2014

Chappell Mary Lou 10453 Beech Tree Rd West Valley, NY 14171



103.63

* For Fiscal Year 01/01/2014 to 12/31/2014

* Warrant Date 12/11/2013

Bill No. Sequence No.

8.04

000193 166

Page No.

1 of 1

MAKE CHECKS PAYABLE TO:

Patricia R Dashnaw, Tax Coll PO Box 306

West Valley, NY 14171

716-942-6016 ext 8

TO PAY IN PERSON

Ashford Community Center 9377 Route 240 West Valley Jan Tu/Th 8-5 W 5-7 Sat 9-11 Feb Tu 8-2 Th 12-5

Mar Tu 8-2 Th 12-5

Chappell Robert J Chappell Mary Lou 10453 Beech Tree Rd West Valley, NY 14171

SWIS S/B/L ADDRESS & LEGAL DESCRIPTION & CK DIGIT

11.004-2-30 042200

Address: 10453 Beech Tree Rd

Town of: Ashford

West Valley Central School:

NYS Tax & Finance School District Code:

36,800

62.00

210 - 1 Family Res Roll Sect. 1

Parcel Acreage:

Account No.

Bank Code

Estimated State Aid:

CNTY 19,991,024

TOWN 144,476

Full Value Estimate

PROPERTY TAXPAYER'S BILL OF RIGHTS

The Total Assessed Value of this property is:

Town Clerk/Tax Collector Office has been moved to the

Front of the building. Please use front door.

The Uniform Percentage of Value used to establish assessments in your municipality was: The assessor estimates the Full Market Value of this property as of July 1, 2012 was:

59.355 If you feel your assessment is too high, you have the right to seek a reduction in the future. For further information,

please talk to your assessor or go to www.cattco.org/real_property. Please note that the period for filing complaints on the above assessment has passed. Value Tax Purpose Full Value Estimate Value Tax Purpose Exemption Exemption

Lacinpuon	Tall talpose Tall tall tall	Lacinption	- rantal pose	Tun value Estimate
Cvet C/t	9,200 COUNTY/TOWN 14,839			

PROPERTY TAXES Taxing Purpose	Total Tax Levy	% Change From <u>Prior Year</u>	Taxable Assessed Value or Units	Rates per \$1000 or per Unit	Tax Amount		
County Tax - 2014	1,022,579	5.0	27,600.00	13.406789	370.03		
Medicaid	600,078	-2.0	27,600.00	7.867488	217.14		
Town Tax - 2014	414,872	36.5	27,600.00	5.419489	149.58		
West Valley Fire TOTAL	167,093	0.0	36,800.00	2.094571	77.08		
If 65 or over, and this is your primary residence, you may be							
eligible for a Sr. Citizen exemption. You must apply by 3/1.							
For more information, call your	For more information, call your assessor at 716/942-6016						

Property description(s): 44 06 06

Penaity/Interest	Amount	<u> 1 otai Due</u>
0.00	813.83	813.83
8.14	813.83	821.97
16.28	813.83	830.11
	0.00 8.14	0.00 813.83 8.14 813.83

TOTAL TAXES DUE

\$813.83

Apply For Third Party Notification By: 11/30/2014

CHECK BOX [] AND RETURN ENTIRE BILL FOR RECEIPT

Bill No. 000193 2014 TOWN & COUNTY TAXES 042200 11.004-2-30 RECEIVER'S STUB Town of: Ashford Pay By: 01/31/2014 Bank Code 0.00 813.83 813.83 School: West Valley Central 02/28/2014 8.14 813.83 821.97 Property Address: 10453 Beech Tree Rd TOTAL TAXES DUE 03/31/2014 830.11 16.28 813.83 \$813.83

Chappell Robert J Chappell Mary Lou 10453 Beech Tree Rd West Valley, NY 14171



* For Fiscal Year 01/01/2014 to 12/31/2014

* Warrant Date 12/11/2013

Bill No. Sequence No.

000194

Page No.

MAKE CHECKS PAYABLE TO:

Patricia R Dashnaw, Tax Coll PO Box 306

West Valley, NY 14171

716-942-6016 ext 8

TO PAY IN PERSON

Ashford Community Center 9377 Route 240 West Valley Jan Tu/Th 8-5 W 5-7 Sat 9-11 Feb Tu 8-2 Th 12-5

Mar Tu 8-2 Th 12-5

Church Ralph Church Maurene Church Rick 9576 NYS Rte 240 West Valley, NY 14171

SWIS S/B/L ADDRESS & LEGAL DESCRIPTION & CK DIGIT

29.007-1-26 042200

Address: 9576 Nys Rte 240

Town of: Ashford

School: West Valley Central

NYS Tax & Finance School District Code:

57,000

62.00

91.935

210 - 1 Family Res Roll Sect. 1

Parcel Acreage: Account No.

0.72

Bank Code

Estimated State Aid:

CNTY 19,991,024

TOWN 144,476

PROPERTY TAXPAYER'S BILL OF RIGHTS

The Total Assessed Value of this property is:

The Uniform Percentage of Value used to establish assessments in your municipality was:

The assessor estimates the Full Market Value of this property as of July 1, 2012 was:

If you feel your assessment is too high, you have the right to seek a reduction in the future. For further information, please talk to your assessor or go to www.cattco.org/real_property. Please note that the period for filing complaints on the above assessment has passed.

Value Tax Purpose Full Value Estimate Value Exemption Exemption Tax Purpose Full Value Estimate

PROPERTY TAXES <u>Taxing Purpose</u>	Total Tax Levy	% Change From <u>Prior Year</u>	Taxable Assessed Value or Units	Rates per \$1000 or per Unit	Tax Amount
County Tax - 2014	1,022,579	5.0	57,000.00	13.406789	764.19
Medicaid	600,078	-2.0	57,000.00	7.867488	448.45
Town Tax - 2014	414,872	36.5	57,000.00	5.419489	308.91
West Valley Fire TOTAL	167,093	0.0	57,000.00	2.094571	119.39
West Valley Light TOTAL	9,239	0.0	57,000.00	.743235	42.36
If 65 or over, and this is your primar	y residence, you may be				

eligible for a Sr. Citizen exemption. You must apply by 3/1. For more information, call your assessor at 716/942-6016 Town Clerk/Tax Collector Office has been moved to the Front of the building. Please use front door.

Property description(s): 15 05 06

PENALTY SCHEDULE	Penalty/Interest	Amount	Total Due	TOTAL TAVECDIE
Due By: 01/31/2014	0.00	1,683.30	1,683.30	TOTAL TAXES DUE
02/28/2014	16.83	1,683.30	1,700.13	
03/31/2014	33.67	1,683.30	1,716.97	

\$1,683.30

Apply For Third Party Notification By: 11/30/2014

CHECK BOX [] AND RETURN ENTIRE BILL FOR RECEIPT

Bill No. 000194 2014 TOWN & COUNTY TAXES 042200 RECEIVER'S STUB 29.007-1-26 Ashford Town of: Pay By: 01/31/2014 **Bank Code** 0.00 1,683,30 1,683.30 School: West Valley Central 02/28/2014 16.83 1,683.30 1,700.13 Property Address: 9576 Nys Rte 240 TOTAL TAXES DUE 03/31/2014 1,683.30 1,716.97 33.67 \$1,683.30

Church Ralph Church Maurene Church Rick 9576 NYS Rte 240 West Valley, NY 14171



* For Fiscal Year 01/01/2014 to 12/31/2014

* Warrant Date 12/11/2013

Bill No. Sequence No.

000195 168

Page No.

1 of 1

MAKE CHECKS PAYABLE TO:

Patricia R Dashnaw, Tax Coll PO Box 306

716-942-6016 ext 8

West Valley, NY 14171

TO PAY IN PERSON

Ashford Community Center 9377 Route 240 West Valley Jan Tu/Th 8-5 W 5-7 Sat 9-11 Feb Tu 8-2 Th 12-5 Mar Tu 8-2 Th 12-5

Churchill June A Churchill Wesley A 5430 Dole St West Valley, NY 14171

29.007-3-18 042200 Address: 5430 Dole St Town of: Ashford

West Valley Central School:

NYS Tax & Finance School District Code: 210 - 1 Family Res Roll Sect. 1

54,100

62.00

87.258

SWIS S/B/L ADDRESS & LEGAL DESCRIPTION & CK DIGIT

Parcel Dimensions: 66.00 X 165.00

Account No.

Bank Code

Estimated State Aid:

CNTY 19,991,024

TOWN 144,476

PROPERTY TAXPAYER'S BILL OF RIGHTS

The Total Assessed Value of this property is: The Uniform Percentage of Value used to establish assessments in your municipality was: The assessor estimates the Full Market Value of this property as of July 1, 2012 was:

If you feel your assessment is too high, you have the right to seek a reduction in the future. For further information, please talk to your assessor or go to www.cattco.org/real_property. Please note that the period for filing complaints

on the above assessment has passed.

For more information, call your assessor at 716/942-6016 Town Clerk/Tax Collector Office has been moved to the

on the above a	ssessment na	is passeu.					
Exemption	<u>Value</u>	Tax Purpose	Full Value Estimate	Exemption	<u>Value</u>	Tax Purpose	Full Value Estimate

PROPERTY TAXES <u>Taxing Purpose</u>	Total Tax Levy	% Change From <u>Prior Year</u>	Taxable Assessed Value or Units	Rates per \$1000 or per Unit	Tax Amount
County Tax - 2014	1,022,579	5.0	54,100.00	13.406789	725.31
Medicaid	600,078	-2.0	54,100.00	7.867488	425.63
Town Tax - 2014	414,872	36.5	54,100.00	5.419489	293.19
West Valley Fire TOTAL	167,093	0.0	54,100.00	2.094571	113.32
West Valley Light TOTAL	9,239	0.0	54,100.00	.743235	40.21
If 65 or over, and this is your prima	ary residence, you may be				
eligible for a Sr. Citizen exemption	. You must apply by 3/1.				

Property description(s): 22 05 06

Front of the building. Please use front door.

PENALTY SCHEDULE	Penalty/Interest	Amount	Total Due	TOTAL TAXES DIE
Due By: 01/31/2014	0.00	1,597.66	1,597.66	TOTAL TAXES DUE
02/28/2014	15.98	1,597.66	1,613.64	
03/31/2014	31.95	1,597.66	1,629.61	

\$1,597.66

Apply For Third Party Notification By: 11/30/2014

CHECK BOX [] AND RETURN ENTIRE BILL FOR RECEIPT

Bill No. 000195 2014 TOWN & COUNTY TAXES 042200 RECEIVER'S STUB 29.007-3-18 Ashford Town of: Pay By: 01/31/2014 **Bank Code** 0.00 1,597.66 1,597.66 School: West Valley Central 02/28/2014 15.98 1,597.66 1,613.64 5430 Dole St Property Address: TOTAL TAXES DUE 03/31/2014 31.95 1,597.66 1,629.61 \$1,597.66

Churchill June A Churchill Wesley A 5430 Dole St West Valley, NY 14171



* For Fiscal Year 01/01/2014 to 12/31/2014

* Warrant Date 12/11/2013

Bill No. Sequence No.

000197 169

Page No.

1 of 1

MAKE CHECKS PAYABLE TO:

Patricia R Dashnaw, Tax Coll PO Box 306

West Valley, NY 14171

716-942-6016 ext 8

TO PAY IN PERSON

Ashford Community Center 9377 Route 240 West Valley Jan Tu/Th 8-5 W 5-7 Sat 9-11

Feb Tu 8-2 Th 12-5 Mar Tu 8-2 Th 12-5

Ciminesi Jeffrey P Ciminesi Suzanne M 5150 Felton Hill Rd West Valley, NY 14171

SWIS S/B/L ADDRESS & LEGAL DESCRIPTION & CK DIGIT

20.004-1-25 042200

Address: 5150 Felton Hill Rd

Town of: Ashford

West Valley Central School:

NYS Tax & Finance School District Code:

62,100

62.00

100.161

210 - 1 Family Res Roll Sect. 1

Parcel Acreage: 3.30

Account No.

Bank Code

Estimated State Aid:

CNTY 19,991,024

TOWN 144,476

PROPERTY TAXPAYER'S BILL OF RIGHTS

The Total Assessed Value of this property is:

The Uniform Percentage of Value used to establish assessments in your municipality was:

The assessor estimates the Full Market Value of this property as of July 1, 2012 was:

If you feel your assessment is too high, you have the right to seek a reduction in the future. For further information, please talk to your assessor or go to www.cattco.org/real_property. Please note that the period for filing complaints

on the above assessment has passed.

Value Tax Purpose Full Value Estimate Value Exemption Exemption Tax Purpose Full Value Estimate

PROPERTY TAXES <u>Taxing Purpose</u>	Total Tax Levy	% Change From <u>Prior Year</u>	Taxable Assessed Value or Units	Rates per \$1000 or per Unit	Tax Amount
County Tax - 2014	1,022,579	5.0	62,100.00	13.406789	832.56
Medicaid	600,078	-2.0	62,100.00	7.867488	488.57
Town Tax - 2014	414,872	36.5	62,100.00	5.419489	336.55
West Valley Fire TOTAL	167,093	0.0	62,100.00	2.094571	130.07
If 65 or over, and this is your prima	ry residence, you may be				
-1: -: 1-1 - f C - C: t:	V2/1				

eligible for a Sr. Citizen exemption. You must apply by 3/1. For more information, call your assessor at 716/942-6016 Town Clerk/Tax Collector Office has been moved to the Front of the building. Please use front door.

Property description(s): 07 05 06 SUB LOT 8 HIGH PINES DR

<u> 10tai Due</u>
1,787.75
1,805.63
1,823.51

TOTAL TAXES DUE

\$1,787.75

Apply For Third Party Notification By: 11/30/2014

CHECK BOX [] AND RETURN ENTIRE BILL FOR RECEIPT

2014 TOWN & COUNTY TAXES RECEIVER'S STUB

02/28/2014

03/31/2014

Pay By: 01/31/2014 0.00 1.787.75 17.88

35.76

1.787.75 1,787.75 1,805.63 1,787.75 1,823.51

Bill No. 000197 042200 20.004-1-25

Bank Code

TOTAL TAXES DUE

\$1,787.75

Ciminesi Jeffrey P Ciminesi Suzanne M 5150 Felton Hill Rd West Valley, NY 14171

Ashford

West Valley Central

5150 Felton Hill Rd

Town of:

School:



* For Fiscal Year 01/01/2014 to 12/31/2014

* Warrant Date 12/11/2013

Bill No. Sequence No.

3.50

000198

Page No.

170 1 of 1

MAKE CHECKS PAYABLE TO:

Patricia R Dashnaw, Tax Coll PO Box 306

716-942-6016 ext 8

West Valley, NY 14171

TO PAY IN PERSON

Ashford Community Center 9377 Route 240 West Valley Jan Tu/Th 8-5 W 5-7 Sat 9-11

Feb Tu 8-2 Th 12-5 Mar Tu 8-2 Th 12-5

Cizdziel Catherine M Cizdziel Jeffrey J 5294 Folts Rd Springville, NY 14141 SWIS S/B/L ADDRESS & LEGAL DESCRIPTION & CK DIGIT

11.002-2-22.1 042200 Address: 5294 Folts Rd Town of: Ashford

West Valley Central School:

NYS Tax & Finance School District Code:

84,100

62.00

135.645

210 - 1 Family Res Roll Sect. 1

Parcel Acreage: Account No.

Bank Code

Estimated State Aid:

CNTY 19,991,024

TOWN 144,476

PROPERTY TAXPAYER'S BILL OF RIGHTS

The Total Assessed Value of this property is:

The Uniform Percentage of Value used to establish assessments in your municipality was: The assessor estimates the Full Market Value of this property as of July 1, 2012 was:

If you feel your assessment is too high, you have the right to seek a reduction in the future. For further information, please talk to your assessor or go to www.cattco.org/real_property. Please note that the period for filing complaints

on the above assessment has passed.

For more information, call your assessor at 716/942-6016 Town Clerk/Tax Collector Office has been moved to the

Value Tax Purpose Full Value Estimate Value Exemption Exemption Tax Purpose Full Value Estimate Cvet C/t 12,400 COUNTY/TOWN 20,000

PROPERTY TAXES Taxing Purpose	Total Tax Levy	% Change From Prior Year	Taxable Assessed Value or Units	Rates per \$1000 or per Unit	Tax Amount
Taxing Turpose	Total Tax Levy	11101 Teal		or per cint	1 ax Amount
County Tax - 2014	1,022,579	5.0	71,700.00	13.406789	961.27
Medicaid	600,078	-2.0	71,700.00	7.867488	564.10
Town Tax - 2014	414,872	36.5	71,700.00	5.419489	388.58
West Valley Fire TOTAL	167,093	0.0	84,100.00	2.094571	176.15
If 65 or over, and this is your primary residence, you may be					
eligible for a Sr. Citizen exemption.	You must apply by 3/1.				

Property description(s): 46 06 06

Front of the building. Please use front door.

renaity/interest	Amount	1 otal Due
0.00	2,090.10	2,090.10
20.90	2,090.10	2,111.00
41.80	2,090.10	2,131.90
	0.00 20.90	0.00 2,090.10 20.90 2,090.10

TOTAL TAXES DUE

\$2,090.10

000198

Apply For Third Party Notification By: 11/30/2014

5294 Folts Rd

CHECK BOX [] AND RETURN ENTIRE BILL FOR RECEIPT

2014 TOWN & COUNTY TAXES RECEIVER'S STUB Ashford Town of: School: West Valley Central

Pay By: 01/31/2014 0.00 2,090.10 2,090.10 02/28/2014 20.90 2,090.10 2,111.00 03/31/2014 41.80 2,090.10 2,131.90

TOTAL TAXES DUE \$2,090.10

042200 11.002-2-22.1

Bill No.

Bank Code

Cizdziel Catherine M Cizdziel Jeffrey J 5294 Folts Rd Springville, NY 14141



* For Fiscal Year 01/01/2014 to 12/31/2014

* Warrant Date 12/11/2013

Bill No. Sequence No.

000199 171

Page No.

1 of 1

MAKE CHECKS PAYABLE TO:

Patricia R Dashnaw, Tax Coll PO Box 306

West Valley, NY 14171

716-942-6016 ext 8

TO PAY IN PERSON

Ashford Community Center 9377 Route 240 West Valley Jan Tu/Th 8-5 W 5-7 Sat 9-11

Feb Tu 8-2 Th 12-5 Mar Tu 8-2 Th 12-5

Cizdziel Stanley J Cizdziel Kimberly M 5320 Folts Rd Springville, NY 14141 SWIS S/B/L ADDRESS & LEGAL DESCRIPTION & CK DIGIT

11.002-2-22.2 042200 Address: 5320 Folts Rd Town of: Ashford

West Valley Central School:

NYS Tax & Finance School District Code:

75.500

62.00

210 - 1 Family Res Roll Sect. 1 1.65

Parcel Acreage: Account No.

Bank Code

Estimated State Aid:

CNTY 19,991,024

TOWN 144,476

PROPERTY TAXPAYER'S BILL OF RIGHTS

The Total Assessed Value of this property is:

The Uniform Percentage of Value used to establish assessments in your municipality was:

The assessor estimates the Full Market Value of this property as of July 1, 2012 was: 121,774 If you feel your assessment is too high, you have the right to seek a reduction in the future. For further information, please talk to your assessor or go to www.cattco.org/real_property. Please note that the period for filing complaints

on the above assessment has passed.

Value Tax Purpose Full Value Estimate Value Exemption Exemption Tax Purpose Full Value Estimate

PROPERTY TAXES <u>Taxing Purpose</u>	Total Tax Levy	% Change From <u>Prior Year</u>	Taxable Assessed Value or Units	Rates per \$1000 or per Unit	Tax Amount
County Tax - 2014	1,022,579	5.0	75,500.00	13.406789	1,012.21
Medicaid	600,078	-2.0	75,500.00	7.867488	594.00
Town Tax - 2014	414,872	36.5	75,500.00	5.419489	409.17
West Valley Fire TOTAL	167,093	0.0	75,500.00	2.094571	158.14
If 65 or over, and this is your primar	y residence, you may be				
eligible for a Sr. Citizen exemption	You must apply by 3/1				

eligible for a Sr. Citizen exemption. You must apply by 3/1. For more information, call your assessor at 716/942-6016 Town Clerk/Tax Collector Office has been moved to the Front of the building. Please use front door.

Property description(s): 46 06 06

PENALTY SCHEDULE	Penalty/Interest	Amount	Total Due	TOTAL TAVECDIE
Due By: 01/31/2014	0.00	2,173.52	2,173.52	TOTAL TAXES DUE
02/28/2014	21.74	2,173.52	2,195.26	
03/31/2014	43.47	2,173.52	2,216.99	

\$2,173.52

000199

Apply For Third Party Notification By: 11/30/2014

Ashford

West Valley Central

5320 Folts Rd

CHECK BOX [] AND RETURN ENTIRE BILL FOR RECEIPT

2014 TOWN & COUNTY TAXES RECEIVER'S STUB

Pay By: 01/31/2014 0.00 2.173.52 2.173.52 02/28/2014 21.74 2,173.52 2,195.26 03/31/2014 2,173.52 2,216.99 43.47

TOTAL TAXES DUE \$2,173.52

042200 11.002-2-22.2

Bill No.

Bank Code

Cizdziel Stanley J Cizdziel Kimberly M 5320 Folts Rd Springville, NY 14141

Town of:

School:



* For Fiscal Year 01/01/2014 to 12/31/2014

* Warrant Date 12/11/2013

Bill No. Sequence No.

000200

Page No.

172

1 of 1

MAKE CHECKS PAYABLE TO:

Patricia R Dashnaw, Tax Coll PO Box 306

West Valley, NY 14171

716-942-6016 ext 8

TO PAY IN PERSON

Ashford Community Center 9377 Route 240 West Valley Jan Tu/Th 8-5 W 5-7 Sat 9-11

Feb Tu 8-2 Th 12-5 Mar Tu 8-2 Th 12-5

Clark Daniel J Clark Sandra L 9277 Stady Rd West Valley, NY 14171 SWIS S/B/L ADDRESS & LEGAL DESCRIPTION & CK DIGIT

20.001-1-22 042200

Address: 5433 Gooseneck Rd

Town of: Ashford

West Valley Central School:

NYS Tax & Finance School District Code:

13.300

62.00

21,452

210 - 1 Family Res Roll Sect. 1 **Parcel Dimensions:** 77.00 X 214.00

Account No.

Bank Code

Estimated State Aid:

CNTY 19,991,024

TOWN 144,476

PROPERTY TAXPAYER'S BILL OF RIGHTS

The Total Assessed Value of this property is:

The Uniform Percentage of Value used to establish assessments in your municipality was: The assessor estimates the Full Market Value of this property as of July 1, 2012 was:

If you feel your assessment is too high, you have the right to seek a reduction in the future. For further information, please talk to your assessor or go to www.cattco.org/real_property. Please note that the period for filing complaints

on the above assessment has passed.

Exemption	Value	Tax Purpose	Full Value Estimate	Exemption	Value	Tax Purpose	Full Value Estimate
Exchiption	v aruc	Tux Turpose	I dii value Estillate	Excliption	v aruc	Tax Turpose	Tull value Estillate

PROPERTY TAXES		% Change From	Taxable Assessed Value or Units	Rates per \$1000	
Taxing Purpose	Total Tax Levy	<u>Prior Year</u>		<u>or per Unit</u>	Tax Amount
County Tax - 2014	1,022,579	5.0	13,300.00	13.406789	178.31
Medicaid	600,078	-2.0	13,300.00	7.867488	104.64
Town Tax - 2014	414,872	36.5	13,300.00	5.419489	72.08
West Valley Fire T	TOTAL 167,093	0.0	13,300.00	2.094571	27.86
If 65 or over, and this is	your primary residence, you may	be			
eligible for a Sr. Citizen exemption. You must apply by 3/1.					
For more information, call your assessor at 716/942-6016					
Town Clerk/Tax Collecte	or Office has been moved to the				

Property description(s): 49 06 06

Front of the building. Please use front door.

PENALTY SCHEDULE	Penalty/Interest	Amount	Total Due	TOTAL TAVECDIE
Due By: 01/31/2014	0.00	382.89	382.89	TOTAL TAXES DUE
02/28/2014	3.83	382.89	386.72	
03/31/2014	7.66	382.89	390.55	

\$382.89

Apply For Third Party Notification By: 11/30/2014

CHECK BOX [] AND RETURN ENTIRE BILL FOR RECEIPT

Bill No. 000200 2014 TOWN & COUNTY TAXES 042200 RECEIVER'S STUB 20.001-1-22 Ashford Town of: Pay By: 01/31/2014 **Bank Code** 0.00 382.89 382.89 School: West Valley Central 02/28/2014 3.83 382.89 386.72 Property Address: 5433 Gooseneck Rd TOTAL TAXES DUE 03/31/2014 382.89 390.55 7.66 \$382.89

Clark Daniel J Clark Sandra L 9277 Stady Rd West Valley, NY 14171



* For Fiscal Year 01/01/2014 to 12/31/2014

* Warrant Date 12/11/2013

Bill No. Sequence No.

000202

Page No. 1 of 1

173

MAKE CHECKS PAYABLE TO:

Patricia R Dashnaw, Tax Coll PO Box 306

West Valley, NY 14171

716-942-6016 ext 8

TO PAY IN PERSON

Ashford Community Center 9377 Route 240 West Valley Jan Tu/Th 8-5 W 5-7 Sat 9-11

Feb Tu 8-2 Th 12-5 Mar Tu 8-2 Th 12-5

Clarkson Robert J PO Box 23 Bliss, NY 14024

SWIS S/B/L ADDRESS & LEGAL DESCRIPTION & CK DIGIT

29.004-1-19 042200

Address: 8925 Nys Rte 240

Town of: Ashford

School: West Valley Central

NYS Tax & Finance School District Code:

58,400

62.00

94,194

210 - 1 Family Res Roll Sect. 1

Parcel Acreage:

Account No.

Bank Code

CNTY 19,991,024 **Estimated State Aid:**

1.40

TOWN 144,476

PROPERTY TAXPAYER'S BILL OF RIGHTS

The Total Assessed Value of this property is:

The Uniform Percentage of Value used to establish assessments in your municipality was:

The assessor estimates the Full Market Value of this property as of July 1, 2012 was:

If you feel your assessment is too high, you have the right to seek a reduction in the future. For further information, please talk to your assessor or go to www.cattco.org/real_property. Please note that the period for filing complaints on the above assessment has passed.

Town Clerk/Tax Collector Office has been moved to the

Front of the building. Please use front door.

Exemption	<u>Value</u>	Tax Purpose	Full Value Estimate	Exemption	Value	Tax Purpose	Full Value Estimate
------------------	--------------	-------------	---------------------	------------------	-------	-------------	---------------------

PROPERTY TAXES Taxing Purpose	<u>S</u>	<u>Total Tax Levy</u>	% Change From <u>Prior Year</u>	Taxable Assessed Value or Units	Rates per \$1000 or per Unit	Tax Amount
County Tax - 2014		1,022,579	5.0	58,400.00	13.406789	782.96
Medicaid		600,078	-2.0	58,400.00	7.867488	459.46
Town Tax - 2014		414,872	36.5	58,400.00	5.419489	316.50
West Valley Fire	TOTAL	167,093	0.0	58,400.00	2.094571	122.32
If 65 or over, and this is your primary residence, you may be						
eligible for a Sr. Citizen exemption. You must apply by 3/1.						
For more information, call your assessor at 716/942-6016						

Property description(s): 12 05 06

PENALTY SCHEDULE	Penaity/Interest	<u>Amount</u>	Total Due
Due By: 01/31/2014	0.00	1,681.24	1,681.24
02/28/2014	16.81	1,681.24	1,698.05
03/31/2014	33.62	1,681.24	1,714.86

TOTAL TAXES DUE

\$1,681.24

Apply For Third Party Notification By: 11/30/2014

8925 Nys Rte 240

CHECK BOX [] AND RETURN ENTIRE BILL FOR RECEIPT

2014 TOWN & COUNTY TAXES RECEIVER'S STUB Ashford Town of: School: West Valley Central

Pay By: 01/31/2014 0.00 1.681.24 02/28/2014

1.681.24 16.81 1,681.24 1,698.05 03/31/2014 1.681.24 1,714.86 33.62

Bill No. 000202 042200 29.004-1-19

Bank Code

TOTAL TAXES DUE

\$1,681.24

Clarkson Robert J PO Box 23 Bliss, NY 14024



* For Fiscal Year 01/01/2014 to 12/31/2014

* Warrant Date 12/11/2013

Bill No. Sequence No.

000203 174 1 of 1

Page No.

MAKE CHECKS PAYABLE TO:

Patricia R Dashnaw, Tax Coll PO Box 306

West Valley, NY 14171

716-942-6016 ext 8

TO PAY IN PERSON

Ashford Community Center 9377 Route 240 West Valley Jan Tu/Th 8-5 W 5-7 Sat 9-11 Feb Tu 8-2 Th 12-5

Mar Tu 8-2 Th 12-5

Closs John J Jr Closs Teresa A 5049 Riceville Rd West Valley, NY 14171

SWIS S/B/L ADDRESS & LEGAL DESCRIPTION & CK DIGIT

20.002-2-12.1 042200 Address: Riceville Rd Town of: Ashford

West Valley Central School:

NYS Tax & Finance School District Code:

322 - Rural vac>10 Roll Sect. 1 Parcel Acreage: 220.10

68,600

62.00

110.645

Account No. 1490

Bank Code

CNTY 19,991,024 **Estimated State Aid:**

TOWN 144,476

PROPERTY TAXPAYER'S BILL OF RIGHTS

The Total Assessed Value of this property is:

The Uniform Percentage of Value used to establish assessments in your municipality was: The assessor estimates the Full Market Value of this property as of July 1, 2012 was:

If you feel your assessment is too high, you have the right to seek a reduction in the future. For further information, please talk to your assessor or go to www.cattco.org/real_property. Please note that the period for filing complaints on the above assessment has passed.

Value Tax Purpose Full Value Estimate Value Exemption Exemption Tax Purpose Full Value Estimate Ag Dist CO/TOWN/SCH

PROPERTY TAXES Taxing Purpose	Total Tax Levy	% Change From <u>Prior Year</u>	Taxable Assessed Value or Units	Rates per \$1000 or per Unit	Tax Amount
County Tax - 2014	1,022,579	5.0	68,600.00	13.406789	919.71
Medicaid	600,078	-2.0	68,600.00	7.867488	539.71
Town Tax - 2014	414,872	36.5	68,600.00	5.419489	371.78
West Valley Fire TOTAL	167,093	0.0	68,600.00	2.094571	143.69
If 65 or over, and this is your primar	ry residence, you may be				
eligible for a Sr. Citizen exemption	You must apply by 3/1				

eligible for a Sr. Citizen exemption. You must apply by 3/1. For more information, call your assessor at 716/942-6016 Town Clerk/Tax Collector Office has been moved to the Front of the building. Please use front door.

MAY BE SUBJECT TO PAYMENT UNDER AG DIST LAW UNTIL 2017

Property description(s): 35 06 06

PENALTY SCHEDULE	Penalty/Interest	Amount	Total Due	,
Due By: 01/31/2014	0.00	1,974.89	1,974.89	
02/28/2014	19.75	1,974.89	1,994.64	
03/31/2014	39.50	1,974.89	2,014.39	

TOTAL TAXES DUE

\$1,974.89

Apply For Third Party Notification By: 11/30/2014

CHECK BOX [] AND RETURN ENTIRE BILL FOR RECEIPT

Bill No. 2014 TOWN & COUNTY TAXES 000203 042200 20.002-2-12.1 RECEIVER'S STUB Ashford Town of: Pay By: 01/31/2014 **Bank Code** 0.00 1.974.89 1.974.89 School: West Valley Central 02/28/2014 19.75 1,974.89 1,994.64 Property Address: Riceville Rd TOTAL TAXES DUE 03/31/2014 39.50 1,974.89 2,014.39 \$1,974.89

Closs John J Jr Closs Teresa A 5049 Riceville Rd West Valley, NY 14171



* For Fiscal Year 01/01/2014 to 12/31/2014

* Warrant Date 12/11/2013

Bill No. Sequence No.

7.15

000204 175

Page No. 1 of 1

MAKE CHECKS PAYABLE TO:

Patricia R Dashnaw, Tax Coll PO Box 306

West Valley, NY 14171

716-942-6016 ext 8

TO PAY IN PERSON

Ashford Community Center 9377 Route 240 West Valley Jan Tu/Th 8-5 W 5-7 Sat 9-11 Feb Tu 8-2 Th 12-5

Mar Tu 8-2 Th 12-5

Closs John J Jr Closs Teresa A 5049 Riceville Rd West Valley, NY 14171

SWIS S/B/L ADDRESS & LEGAL DESCRIPTION & CK DIGIT

20.002-2-12.5 042200 Address: 5049 Riceville Rd

Town of: Ashford

West Valley Central School:

NYS Tax & Finance School District Code:

210 - 1 Family Res Roll Sect. 1

Parcel Acreage:

Account No.

Bank Code

CNTY 19,991,024 **Estimated State Aid:** 170,900

62.00

275,645

TOWN 144,476

PROPERTY TAXPAYER'S BILL OF RIGHTS

The Total Assessed Value of this property is:

The Uniform Percentage of Value used to establish assessments in your municipality was:

The assessor estimates the Full Market Value of this property as of July 1, 2012 was:

If you feel your assessment is too high, you have the right to seek a reduction in the future. For further information, please talk to your assessor or go to www.cattco.org/real_property. Please note that the period for filing complaints

on the above assessment has passed.

Value Tax Purpose Full Value Estimate Value Exemption Exemption Tax Purpose Full Value Estimate

PROPERTY TAXES		% Change From	Taxable Assessed Value or Units	Rates per \$1000		
Taxing Purpose	Total Tax Levy	Prior Year		or per Unit	Tax Amount	
County Tax - 2014	1,022,579	5.0	170,900.00	13.406789	2,291.22	
Medicaid	600,078	-2.0	170,900.00	7.867488	1,344.55	
Town Tax - 2014	414,872	36.5	170,900.00	5.419489	926.19	
West Valley Fire TOTAL	167,093	0.0	170,900.00	2.094571	357.96	
If 65 or over, and this is your primary residence, you may be						

eligible for a Sr. Citizen exemption. You must apply by 3/1. For more information, call your assessor at 716/942-6016 Town Clerk/Tax Collector Office has been moved to the Front of the building. Please use front door.

Property description(s): 35-6-6

PENALTY SCHEDULE	Penalty/Interest	<u>Amount</u>	Total Due	TO
Due By: 01/31/2014	0.00	4,919.92	4,919.92	TO
02/28/2014	49.20	4,919.92	4,969.12	
03/31/2014	98.40	4,919.92	5,018.32	

DTAL TAXES DUE

\$4,919.92

Apply For Third Party Notification By: 11/30/2014

CHECK BOX [] AND RETURN ENTIRE BILL FOR RECEIPT

2014 TOWN & COUNTY TAXES RECEIVER'S STUB

4,919.92 Bank Code Pay By: 01/31/2014 0.00 4.919.92 02/28/2014 49.20 4,919.92 4,969.12 03/31/2014 98.40 4,919.92 5,018.32

TOTAL TAXES DUE

042200 20.002-2-12.5

Bill No.

\$4,919.92

000204

Closs John J Jr Closs Teresa A 5049 Riceville Rd West Valley, NY 14171

Town of:

School:

Property Address:

Ashford

West Valley Central

5049 Riceville Rd



* For Fiscal Year 01/01/2014 to 12/31/2014

* Warrant Date 12/11/2013

Bill No. Sequence No.

000205 176

Page No.

1 of 1

MAKE CHECKS PAYABLE TO:

Patricia R Dashnaw, Tax Coll PO Box 306

716-942-6016 ext 8

West Valley, NY 14171

TO PAY IN PERSON

Ashford Community Center 9377 Route 240 West Valley Jan Tu/Th 8-5 W 5-7 Sat 9-11 Feb Tu 8-2 Th 12-5 Mar Tu 8-2 Th 12-5

Cobo Daniel D 10535 Dutch Hill Rd West Valley, NY 14171

SWIS S/B/L ADDRESS & LEGAL DESCRIPTION & CK DIGIT

10.004-1-27.2 042200

Address: 10535 Dutch Hill Rd

Town of: Ashford

Griffith Institute School:

NYS Tax & Finance School District Code:

210 - 1 Family Res Roll Sect. 1

Parcel Acreage:

Account No.

Bank Code

CNTY 19,991,024 **Estimated State Aid:**

0.87

TOWN 144,476

PROPERTY TAXPAYER'S BILL OF RIGHTS The Total Assessed Value of this property is:

54,100 The Uniform Percentage of Value used to establish assessments in your municipality was: 62.00 The assessor estimates the Full Market Value of this property as of July 1, 2012 was: 87.258

If you feel your assessment is too high, you have the right to seek a reduction in the future. For further information, please talk to your assessor or go to www.cattco.org/real_property. Please note that the period for filing complaints on the above assessment has passed.

Value Tax Purpose Full Value Estimate Value Exemption Exemption Tax Purpose Full Value Estimate

PROPERTY TAXES		% Change From	Taxable Assessed Value or Units	Rates per \$1000	
Taxing Purpose	Total Tax Levy	Prior Year		or per Unit	Tax Amount
County Tax - 2014	1,022,579	5.0	54,100.00	13.406789	725.31
Medicaid	600,078	-2.0	54,100.00	7.867488	425.63
Town Tax - 2014	414,872	36.5	54,100.00	5.419489	293.19
West Valley Fire TOTAL	167,093	0.0	54,100.00	2.094571	113.32
If 65 or over, and this is your prima	ry residence, you may be				
eligible for a Sr. Citizen exemption.	You must apply by 3/1.				

For more information, call your assessor at 716/942-6016 Town Clerk/Tax Collector Office has been moved to the Front of the building. Please use front door.

Property description(s): 73 06 06

PENALTY SCHEDULE	Penalty/Interest	Amount	Total Due	TOTAL TAVECDIE
Due By: 01/31/2014	0.00	1,557.45	1,557.45	TOTAL TAXES DUE
02/28/2014	15.57	1,557.45	1,573.02	
03/31/2014	31.15	1,557.45	1,588.60	

\$1,557.45

Apply For Third Party Notification By: 11/30/2014

CHECK BOX [] AND RETURN ENTIRE BILL FOR RECEIPT

Bill No. 000205 2014 TOWN & COUNTY TAXES 042200 10.004-1-27.2 RECEIVER'S STUB Ashford Town of: Pay By: 01/31/2014 **Bank Code** 0.00 1.557.45 1,557.45 School: Griffith Institute 02/28/2014 15.57 1,557.45 1,573.02 Property Address: 10535 Dutch Hill Rd TOTAL TAXES DUE 03/31/2014 1,557.45 1,588.60 31.15 \$1,557.45

Cobo Daniel D 10535 Dutch Hill Rd West Valley, NY 14171



* For Fiscal Year 01/01/2014 to 12/31/2014

* Warrant Date 12/11/2013

Bill No. Sequence No.

000206

Page No.

177

1 of 1

MAKE CHECKS PAYABLE TO:

Patricia R Dashnaw, Tax Coll PO Box 306

West Valley, NY 14171

716-942-6016 ext 8

TO PAY IN PERSON

Ashford Community Center 9377 Route 240 West Valley Jan Tu/Th 8-5 W 5-7 Sat 9-11 Feb Tu 8-2 Th 12-5 Mar Tu 8-2 Th 12-5

Cobo David 10423 Dutch Hill Rd West Valley, NY 14171

SWIS S/B/L ADDRESS & LEGAL DESCRIPTION & CK DIGIT

10.004-1-25 042200

Address: 10423 Dutch Hill Rd

Town of: Ashford

Griffith Institute School:

NYS Tax & Finance School District Code:

62,400

62.00

100.645

210 - 1 Family Res Roll Sect. 1 **Parcel Dimensions:** 181.00 X 189.00

Account No.

Bank Code

Estimated State Aid:

CNTY 19,991,024

TOWN 144,476

PROPERTY TAXPAYER'S BILL OF RIGHTS

The Total Assessed Value of this property is:

The Uniform Percentage of Value used to establish assessments in your municipality was:

The assessor estimates the Full Market Value of this property as of July 1, 2012 was:

If you feel your assessment is too high, you have the right to seek a reduction in the future. For further information, please talk to your assessor or go to www.cattco.org/real_property. Please note that the period for filing complaints

on the above assessment has passed.

Value Tax Purpose Full Value Estimate Value Exemption Exemption Tax Purpose Full Value Estimate

PROPERTY TAXES <u>Taxing Purpose</u>	Total Tax Levy	% Change From <u>Prior Year</u>	Taxable Assessed Value or Units	Rates per \$1000 or per Unit	Tax Amount
County Tax - 2014	1,022,579	5.0	62,400.00	13.406789	836.58
Medicaid	600,078	-2.0	62,400.00	7.867488	490.93
Town Tax - 2014	414,872	36.5	62,400.00	5.419489	338.18
West Valley Fire TOTAL	167,093	0.0	62,400.00	2.094571	130.70
If 65 or over, and this is your primar	ry residence, you may be				
1: 11.1 C C C'	37 4 1 1 2/1				

eligible for a Sr. Citizen exemption. You must apply by 3/1. For more information, call your assessor at 716/942-6016 Town Clerk/Tax Collector Office has been moved to the Front of the building. Please use front door.

Property description(s): 73 -06 -06

Penalty/Interest	Amount	<u> 1 otal Due</u>
0.00	1,796.39	1,796.39
17.96	1,796.39	1,814.35
35.93	1,796.39	1,832.32
	0.00 17.96	0.00 1,796.39 17.96 1,796.39

TOTAL TAXES DUE

\$1,796.39

Apply For Third Party Notification By: 11/30/2014

CHECK BOX [] AND RETURN ENTIRE BILL FOR RECEIPT

2014 TOWN & COUNTY TAXES RECEIVER'S STUB

Pay By: 01/31/2014 0.00 1,796,39 1.796.39 02/28/2014 17.96 1,796.39 1,814.35 03/31/2014 35.93 1,796.39 1,832.32

TOTAL TAXES DUE

Bill No.

042200

Bank Code

\$1,796.39

000206

10.004-1-25

Cobo David 10423 Dutch Hill Rd West Valley, NY 14171

Town of:

School:

Property Address:

Ashford

Griffith Institute

10423 Dutch Hill Rd



* For Fiscal Year 01/01/2014 to 12/31/2014

* Warrant Date 12/11/2013

Bill No. Sequence No.

000207 178

Page No.

1 of 1

MAKE CHECKS PAYABLE TO:

Patricia R Dashnaw, Tax Coll PO Box 306

West Valley, NY 14171

716-942-6016 ext 8

TO PAY IN PERSON

Ashford Community Center 9377 Route 240 West Valley Jan Tu/Th 8-5 W 5-7 Sat 9-11

Feb Tu 8-2 Th 12-5 Mar Tu 8-2 Th 12-5

Cobo David

10423 Dutch Hill Rd West Valley, NY 14171 SWIS S/B/L ADDRESS & LEGAL DESCRIPTION & CK DIGIT

10.004-1-27.1 042200 Address: Dutch Hill Rd Town of: Ashford

Griffith Institute School:

NYS Tax & Finance School District Code:

116,900

188,548

62.00

105 - Vac farmland Roll Sect. 1 143.05

Parcel Acreage: 0108

Account No.

Bank Code

Estimated State Aid:

CNTY 19,991,024

TOWN 144,476

PROPERTY TAXPAYER'S BILL OF RIGHTS

The Total Assessed Value of this property is:

The Uniform Percentage of Value used to establish assessments in your municipality was:

The assessor estimates the Full Market Value of this property as of July 1, 2012 was:

If you feel your assessment is too high, you have the right to seek a reduction in the future. For further information, please talk to your assessor or go to www.cattco.org/real_property. Please note that the period for filing complaints on the above assessment has passed.

Value Tax Purpose Full Value Estimate Value Exemption Exemption Tax Purpose Full Value Estimate Ag Dist 36,330 CO/TOWN/SCH 58,597

PROPERTY TAXE Taxing Purpose	<u>S</u>	Total Tax Levy	% Change From <u>Prior Year</u>	Taxable Assessed Value or Units	Rates per \$1000 or per Unit	Tax Amount
County Tax - 2014		1,022,579	5.0	80,570.00	13.406789	1,080.18
Medicaid		600,078	-2.0	80,570.00	7.867488	633.88
Town Tax - 2014		414,872	36.5	80,570.00	5.419489	436.65
West Valley Fire	TOTAL	167,093	0.0	116,900.00	2.094571	244.86
If 65 or over, and this	s is your prima	ry residence, you may be				

eligible for a Sr. Citizen exemption. You must apply by 3/1. For more information, call your assessor at 716/942-6016 Town Clerk/Tax Collector Office has been moved to the Front of the building. Please use front door.

MAY BE SUBJECT TO PAYMENT UNDER AG DIST LAW UNTIL 2017

Property description(s): 73/74 06 06

Penalty/Interest	<u>Amount</u>	Total Due
0.00	2,395.57	2,395.57
23.96	2,395.57	2,419.53
47.91	2,395.57	2,443.48
	0.00 23.96	0.00 2,395.57 23.96 2,395.57

TOTAL TAXES DUE

\$2,395.57

Apply For Third Party Notification By: 11/30/2014

CHECK BOX [] AND RETURN ENTIRE BILL FOR RECEIPT

2014 TOWN & COUNTY TAXES

RECEIVER'S STUB Pay By: 01/31/2014 0.00

2.395.57 2,395.57 02/28/2014 23.96 2,395.57 2,419.53 03/31/2014 47.91 2,395.57 2,443.48

042200 10.004-1-27.1 **Bank Code**

Bill No.

TOTAL TAXES DUE

\$2,395.57

000207

Cobo David 10423 Dutch Hill Rd West Valley, NY 14171

Town of:

School:

Property Address:

Ashford

Griffith Institute

Dutch Hill Rd



* For Fiscal Year 01/01/2014 to 12/31/2014

* Warrant Date 12/11/2013

Bill No. Sequence No.

000208 179

Page No. 1 of 1

MAKE CHECKS PAYABLE TO:

Patricia R Dashnaw, Tax Coll PO Box 306

716-942-6016 ext 8

West Valley, NY 14171

TO PAY IN PERSON

Ashford Community Center 9377 Route 240 West Valley Jan Tu/Th 8-5 W 5-7 Sat 9-11 Feb Tu 8-2 Th 12-5

Mar Tu 8-2 Th 12-5

Cobo David G 10423 Dutch Hill Rd West Valley, NY 14171 SWIS S/B/L ADDRESS & LEGAL DESCRIPTION & CK DIGIT

10.004-1-4.1 042200 Address: Edies Rd Town of: Ashford School:

Griffith Institute

NYS Tax & Finance School District Code: 105 - Vac farmland Roll Sect. 1

30,600

62.00

49,355

Parcel Acreage: 47.95

Account No. 0236

Bank Code

CNTY 19,991,024 **Estimated State Aid:**

TOWN 144,476

Full Value Estimate

PROPERTY TAXPAYER'S BILL OF RIGHTS

The Total Assessed Value of this property is:

Town Clerk/Tax Collector Office has been moved to the

Front of the building. Please use front door.

The Uniform Percentage of Value used to establish assessments in your municipality was:

The assessor estimates the Full Market Value of this property as of July 1, 2012 was:

If you feel your assessment is too high, you have the right to seek a reduction in the future. For further information, please talk to your assessor or go to www.cattco.org/real_property. Please note that the period for filing complaints on the above assessment has passed.

Value Tax Purpose Full Value Estimate Value Exemption Exemption Tax Purpose

PROPERTY TAXES Taxing Purpose	<u>Total Tax Levy</u>	% Change From <u>Prior Year</u>	Taxable Assessed Value or Units	Rates per \$1000 or per Unit	Tax Amount
County Tax - 2014	1,022,579	5.0	30,600.00	13.406789	410.25
Medicaid	600,078	-2.0	30,600.00	7.867488	240.75
Town Tax - 2014	414,872	36.5	30,600.00	5.419489	165.84
West Valley Fire TO	ΓAL 167,093	0.0	30,600.00	2.094571	64.09
If 65 or over, and this is your primary residence, you may be					
eligible for a Sr. Citizen exemption. You must apply by 3/1.					
For more information, call	your assessor at 716/942-6016				

Property description(s): 74 06 06

Penalty/Interest	<u>Amount</u>	Total Due
0.00	880.93	880.93
8.81	880.93	889.74
17.62	880.93	898.55
	0.00 8.81	0.00 880.93 8.81 880.93

TOTAL TAXES DUE

\$880.93

000208

\$880.93

Apply For Third Party Notification By: 11/30/2014

CHECK BOX [] AND RETURN ENTIRE BILL FOR RECEIPT

Bill No. 2014 TOWN & COUNTY TAXES 042200 10.004-1-4.1 RECEIVER'S STUB Ashford Town of: Pay By: 01/31/2014 **Bank Code** 0.00 880.93 880.93 Griffith Institute School: 02/28/2014 8.81 880.93 889.74 Property Address: Edies Rd TOTAL TAXES DUE 03/31/2014 880.93 898.55 17.62

Cobo David G 10423 Dutch Hill Rd West Valley, NY 14171



* For Fiscal Year 01/01/2014 to 12/31/2014

* Warrant Date 12/11/2013

Bill No. Sequence No.

000209

Page No.

180 1 of 1

MAKE CHECKS PAYABLE TO:

Patricia R Dashnaw, Tax Coll PO Box 306

716-942-6016 ext 8

West Valley, NY 14171

TO PAY IN PERSON

Ashford Community Center 9377 Route 240 West Valley Jan Tu/Th 8-5 W 5-7 Sat 9-11 Feb Tu 8-2 Th 12-5 Mar Tu 8-2 Th 12-5

Cobo David G 10423 Dutch Hill Rd

SWIS S/B/L ADDRESS & LEGAL DESCRIPTION & CK DIGIT

10.004-1-26 042200 Address: Dutch Hill Rd Town of: Ashford Griffith Institute School:

NYS Tax & Finance School District Code:

38,500

62.00

62,097

210 - 1 Family Res Roll Sect. 1 **Parcel Dimensions:** 123.00 X 197.00

Account No.

Bank Code

Estimated State Aid:

CNTY 19,991,024

TOWN 144,476

PROPERTY TAXPAYER'S BILL OF RIGHTS

The Total Assessed Value of this property is: The Uniform Percentage of Value used to establish assessments in your municipality was:

West Valley, NY 14171

The assessor estimates the Full Market Value of this property as of July 1, 2012 was:

If you feel your assessment is too high, you have the right to seek a reduction in the future. For further information, please talk to your assessor or go to www.cattco.org/real_property. Please note that the period for filing complaints on the above assessment has passed.

Value Tax Purpose Full Value Estimate Value Exemption Exemption Tax Purpose Full Value Estimate

PROPERTY TAXES	<u>S</u>		% Change From	Taxable Assessed Value or Units	Rates per \$1000	
Taxing Purpose		Total Tax Levy	Prior Year	Tunusci i zisesseu Vuitue or einius	or per Unit	Tax Amount
County Tax - 2014		1,022,579	5.0	38,500.00	13.406789	516.16
Medicaid		600,078	-2.0	38,500.00	7.867488	302.90
Town Tax - 2014		414,872	36.5	38,500.00	5.419489	208.65
West Valley Fire	TOTAL	167,093	0.0	38,500.00	2.094571	80.64
If 65 or over, and this is your primary residence, you may be						
eligible for a Sr. Citiz	en exemptior	. You must apply by 3/1.				
For more information,	, call your ass	sessor at 716/942-6016				

Property description(s): 73 06 06

Town Clerk/Tax Collector Office has been moved to the

Front of the building. Please use front door.

PENALTY SCHEDULE	Penalty/Interest	<u>Amount</u>	Total Due
Due By: 01/31/2014	0.00	1,108.35	1,108.35
02/28/2014	11.08	1,108.35	1,119.43
03/31/2014	22.17	1,108.35	1,130.52

TOTAL TAXES DUE

\$1,108.35

Apply For Third Party Notification By: 11/30/2014

CHECK BOX [] AND RETURN ENTIRE BILL FOR RECEIPT

Bill No. 000209 2014 TOWN & COUNTY TAXES 042200 RECEIVER'S STUB 10.004-1-26 Ashford Town of: Pay By: 01/31/2014 **Bank Code** 0.00 1.108.35 1.108.35 School: Griffith Institute 02/28/2014 11.08 1,108.35 1,119.43 Property Address: Dutch Hill Rd TOTAL TAXES DUE 03/31/2014 22.17 1,108.35 1,130.52 \$1,108.35

Cobo David G 10423 Dutch Hill Rd West Valley, NY 14171



* For Fiscal Year 01/01/2014 to 12/31/2014

* Warrant Date 12/11/2013

Bill No. Sequence No.

000210 181

ience No. 181 Page No. 1 of 1

MAKE CHECKS PAYABLE TO:

Patricia R Dashnaw, Tax Coll

PO Box 306

West Valley, NY 14171

716-942-6016 ext 8

TO PAY IN PERSON

Ashford Community Center 9377 Route 240 West Valley Jan Tu/Th 8-5 W 5-7 Sat 9-11

Feb Tu 8-2 Th 12-5 Mar Tu 8-2 Th 12-5

Cobo Joan

10423 Dutch Hill Rd West Valley, NY 14171 SWIS S/B/L ADDRESS & LEGAL DESCRIPTION & CK DIGIT

042200 19.004-2-10

Address: Neff Rd & Dutch Hill Hl

Town of: Ashford

School: West Valley Central

NYS Tax & Finance School District Code:

35,100

62.00

56,613

105 - Vac farmland Roll Sect. 1

Parcel Acreage:

Account No. 0537

Bank Code

Estimated State Aid: CNTY 19,991,024

54.09

TOWN 144,476

PROPERTY TAXPAYER'S BILL OF RIGHTS

The Total Assessed Value of this property is:

The $\mbox{\bf Uniform Percentage of Value}\,$ used to establish assessments in your municipality was:

The assessor estimates the Full Market Value of this property as of July 1, 2012 was:

If you feel your assessment is too high, you have the right to seek a reduction in the future. For further information, please talk to your assessor or go to www.cattco.org/real_property. Please note that the period for filing complaints

on the above assessment has passed.

Exemption Value Tax Purpose Full Value Estimate **Exemption** Value Tax Purpose Full Value Estimate

PROPERTY TAXES <u>Taxing Purpose</u>	Total Tax Levy	% Change From <u>Prior Year</u>	Taxable Assessed Value or Units	Rates per \$1000 or per Unit	Tax Amount		
County Tax - 2014	1,022,579	5.0	35,100.00	13.406789	470.58		
Medicaid	600,078	-2.0	35,100.00	7.867488	276.15		
Town Tax - 2014	414,872	36.5	35,100.00	5.419489	190.22		
West Valley Fire TOTAL	167,093	0.0	35,100.00	2.094571	73.52		
If 65 or over, and this is your primary residence, you may be							

If 65 or over, and this is your primary residence, you may be eligible for a Sr. Citizen exemption. You must apply by 3/1. For more information, call your assessor at 716/942-6016 Town Clerk/Tax Collector Office has been moved to the Front of the building. Please use front door.

Property description(s): 55 05 06

PENALTY SCHEDULE	Penalty/Interest	Amount	Total Due	TOTAL TAVECDIE
Due By: 01/31/2014	0.00	1,010.47	1,010.47	TOTAL TAXES DUE
02/28/2014	10.10	1,010.47	1,020.57	
03/31/2014	20.21	1,010.47	1,030.68	

\$1,010.47

Apply For Third Party Notification By: 11/30/2014

Taxes paid by _____CA CH

CHECK BOX [] AND RETURN ENTIRE BILL FOR RECEIPT

2014 TOWN & COUNTY TAXES RECEIVER'S STUB

03/31/2014

 RECEIVER'S STUB

 Pay By:
 01/31/2014
 0.00
 1,010.47
 1

 02/28/2014
 10.10
 1,010.47
 1

20.21

1,010.47 1,020.57 1,030.68

Bill No. 000210 042200 19.004-2-10

Bank Code

TOTAL TAXES DUE

\$1,010.47

Cobo Joan 10423 Dutch Hill Rd West Valley, NY 14171

Town of:

School:

Property Address:

Ashford

West Valley Central

Neff Rd & Dutch Hill Hl



1,010.47

* For Fiscal Year 01/01/2014 to 12/31/2014

* Warrant Date 12/11/2013

Bill No. Sequence No.

000211

182

Page No. 1 of 1

MAKE CHECKS PAYABLE TO:

Patricia R Dashnaw, Tax Coll PO Box 306

West Valley, NY 14171

716-942-6016 ext 8

TO PAY IN PERSON

Ashford Community Center 9377 Route 240 West Valley Jan Tu/Th 8-5 W 5-7 Sat 9-11 Feb Tu 8-2 Th 12-5

Mar Tu 8-2 Th 12-5

Cobo Joan

10423 Dutch Hill Rd West Valley, NY 14171

SWIS S/B/L ADDRESS & LEGAL DESCRIPTION & CK DIGIT

19.004-2-11 042200 Address: Neff Rd Town of: Ashford

West Valley Central School:

NYS Tax & Finance School District Code:

5,400

62.00

8,710

105 - Vac farmland Roll Sect. 1

Parcel Acreage: 11.94

Account No.

Bank Code

Estimated State Aid:

CNTY 19,991,024

TOWN 144,476

PROPERTY TAXPAYER'S BILL OF RIGHTS

The Total Assessed Value of this property is:

The Uniform Percentage of Value used to establish assessments in your municipality was:

The assessor estimates the Full Market Value of this property as of July 1, 2012 was:

If you feel your assessment is too high, you have the right to seek a reduction in the future. For further information, please talk to your assessor or go to www.cattco.org/real_property. Please note that the period for filing complaints

on the above assessment has passed.

Exemption	<u>Value</u>	Tax Purpose	Full Value Estimate	Exemption	Value	Tax Purpose	Full Value Estimate
------------------	--------------	-------------	---------------------	------------------	-------	-------------	---------------------

PROPERTY TAXES Taxing Purpose	Total Tax Levy	% Change From <u>Prior Year</u>	Taxable Assessed Value or Units	Rates per \$1000 or per Unit	Tax Amount		
County Tax - 2014	1,022,579	5.0	5,400.00	13.406789	72.40		
Medicaid	600,078	-2.0	5,400.00	7.867488	42.48		
Town Tax - 2014	414,872	36.5	5,400.00	5.419489	29.27		
West Valley Fire TOTAL	167,093	0.0	5,400.00	2.094571	11.31		
If 65 or over, and this is your prim	nary residence, you may be						
eligible for a Sr. Citizen exemption	eligible for a Sr. Citizen exemption. You must apply by 3/1.						
For more information, call your assessor at 716/942-6016							
Town Clerk/Tax Collector Office	has been moved to the						

Property description(s): 55 05 06

Front of the building. Please use front door.

PENALTY SCHEDULE	Penaity/Interest	<u>Amount</u>	<u> 1 otal Due</u>
Due By: 01/31/2014	0.00	155.46	155.46
02/28/2014	1.55	155.46	157.01
03/31/2014	3.11	155.46	158.57

TOTAL TAXES DUE

\$155.46

Apply For Third Party Notification By: 11/30/2014

CHECK BOX [] AND RETURN ENTIRE BILL FOR RECEIPT

Bill No. 000211 2014 TOWN & COUNTY TAXES 042200 19.004-2-11 RECEIVER'S STUB Ashford Town of: Pay By: 01/31/2014 Bank Code 0.00 155.46 155.46 School: West Valley Central 02/28/2014 1.55 155.46 157.01 Property Address: TOTAL TAXES DUE 03/31/2014 155.46 158.57 3.11 \$155.46

Cobo Joan 10423 Dutch Hill Rd West Valley, NY 14171



* For Fiscal Year 01/01/2014 to 12/31/2014

* Warrant Date 12/11/2013

Bill No. Sequence No.

2.56

000212 183 1 of 1

Page No.

MAKE CHECKS PAYABLE TO:

Patricia R Dashnaw, Tax Coll PO Box 306

West Valley, NY 14171

716-942-6016 ext 8

TO PAY IN PERSON

Ashford Community Center 9377 Route 240 West Valley Jan Tu/Th 8-5 W 5-7 Sat 9-11 Feb Tu 8-2 Th 12-5

Mar Tu 8-2 Th 12-5

Cobo Joan

10423 Dutch Hill Rd West Valley, NY 14171

SWIS S/B/L ADDRESS & LEGAL DESCRIPTION & CK DIGIT

28.002-2-1.1 042200

Address: 9357 Dutch Hill Rd

Town of: Ashford

West Valley Central School:

NYS Tax & Finance School District Code:

210 - 1 Family Res Roll Sect. 1

Parcel Acreage: Account No.

Bank Code

CNTY 19,991,024 **Estimated State Aid:**

28,000

62.00

45.161

TOWN 144,476

PROPERTY TAXPAYER'S BILL OF RIGHTS

The Total Assessed Value of this property is:

The Uniform Percentage of Value used to establish assessments in your municipality was:

Town Clerk/Tax Collector Office has been moved to the

Front of the building. Please use front door.

The assessor estimates the Full Market Value of this property as of July 1, 2012 was:

If you feel your assessment is too high, you have the right to seek a reduction in the future. For further information, please talk to your assessor or go to www.cattco.org/real_property. Please note that the period for filing complaints on the above assessment has passed.

Value Tax Purpose Full Value Estimate Value Exemption Exemption Tax Purpose Full Value Estimate

PROPERTY TAXES			% Change From	Taxable Assessed Value or Units	Rates per \$1000		
Taxing Purpose		Total Tax Levy	Prior Year	1	or per Unit	Tax Amount	
County Tax - 2014		1,022,579	5.0	28,000.00	13.406789	375.39	
Medicaid		600,078	-2.0	28,000.00	7.867488	220.29	
Town Tax - 2014		414,872	36.5	28,000.00	5.419489	151.75	
West Valley Fire T	ΓΟΤΑL	167,093	0.0	28,000.00	2.094571	58.65	
If 65 or over, and this is your primary residence, you may be							
eligible for a Sr. Citizen exemption. You must apply by 3/1.							
For more information, call your assessor at 716/942-6016							

Property description(s): 46 05 06

Penalty/Interest	Amount	<u> 1 otai Due</u>
0.00	806.08	806.08
8.06	806.08	814.14
16.12	806.08	822.20
	0.00 8.06	0.00 806.08 8.06 806.08

TOTAL TAXES DUE

\$806.08

000212

Apply For Third Party Notification By: 11/30/2014

9357 Dutch Hill Rd

CHECK BOX [] AND RETURN ENTIRE BILL FOR RECEIPT

2014 TOWN & COUNTY TAXES RECEIVER'S STUB Ashford Town of: School: West Valley Central

Pay By: 01/31/2014 0.00 806.08 806.08 02/28/2014 8.06 806.08 814.14 03/31/2014 806.08 822.20 16.12

TOTAL TAXES DUE \$806.08

042200 28.002-2-1.1

Bill No.

Bank Code

Cobo Joan 10423 Dutch Hill Rd West Valley, NY 14171

Property Address:



* For Fiscal Year 01/01/2014 to 12/31/2014

* Warrant Date 12/11/2013

Bill No. Sequence No.

000213 184

Page No.

184 1 of 1

MAKE CHECKS PAYABLE TO:

Patricia R Dashnaw, Tax Coll PO Box 306

West Valley, NY 14171

716-942-6016 ext 8

Exemption

TO PAY IN PERSON

Ashford Community Center 9377 Route 240 West Valley Jan Tu/Th 8-5 W 5-7 Sat 9-11

Feb Tu 8-2 Th 12-5 Mar Tu 8-2 Th 12-5

Cobo Joan

10423 Dutch Hill Rd West Valley, NY 14171 SWIS S/B/L ADDRESS & LEGAL DESCRIPTION & CK DIGIT

042200 28.002-2-2.1 Address: Dutch Hill Rd **Town of:** Ashford

School: West Valley Central

NYS Tax & Finance School District Code:

314 - Rural vac<10 Roll Sect. 1

Parcel Acreage:

6.35

Account No. 0538

Bank Code

Estimated State Aid:

CNTY 19,991,024

TOWN 144,476

PROPERTY TAXPAYER'S BILL OF RIGHTS

The Total Assessed Value of this property is:

The Uniform Percentage of Value used to establish assessments in your municipality was:

The assessor estimates the Full Market Value of this property as of July 1, 2012 was:

Tax Purpose

The assessor estimates the Full Market Value of this property as of July 1, 2012 was:

If you feel your assessment is too high, you have the right to seek a reduction in the future. For further information, please talk to your assessor or go to www.cattco.org/real_property. Please note that the period for filing complaints

Full Value Estimate

on the above assessment has passed.

Town Clerk/Tax Collector Office has been moved to the

Front of the building. Please use front door.

Value

Exemption

Value Tax Purpose

7,000

62.00

11.290

Full Value Estimate

PROPERTY TAXES		% Change From	Taxable Assessed Value or Units	Rates per \$1000				
Taxing Purpose	Total Tax Levy	Prior Year		or per Unit	Tax Amount			
County Tax - 2014	1,022,579	5.0	7,000.00	13.406789	93.85			
Medicaid	600,078	-2.0	7,000.00	7.867488	55.07			
Town Tax - 2014	414,872	36.5	7,000.00	5.419489	37.94			
West Valley Fire TOTAL	L 167,093	0.0	7,000.00	2.094571	14.66			
If 65 or over, and this is your primary residence, you may be								
eligible for a Sr. Citizen exemption. You must apply by 3/1.								
For more information, call you	For more information, call your assessor at 716/942-6016							

MAY BE SUBJECT TO PAYMENT UNDER AG DIST LAW UNTIL 1999

Property description(s): 46 05 06

PENALTY SCHEDULE	Penaity/Interest	<u>Amount</u>	Total Due
Due By: 01/31/2014	0.00	201.52	201.52
02/28/2014	2.02	201.52	203.54
03/31/2014	4.03	201.52	205.55

TOTAL TAXES DUE

\$201.52

Apply For Third Party Notification By: 11/30/2014

Taxes paid by _____CA CH

CHECK BOX [] AND RETURN ENTIRE BILL FOR RECEIPT

2014 TOWN & COUNTY TAXES RECEIVER'S STUB

 Pay By:
 01/31/2014
 0.00
 201.52
 201.52

 02/28/2014
 2.02
 201.52
 203.54

 03/31/2014
 4.03
 201.52
 205.55

201.52 Bank Code

Bill No.

TOTAL TAXES DUE

042200 28.002-2-2.1

\$201.52

000213

Cobo Joan 10423 Dutch Hill Rd West Valley, NY 14171

Town of:

School:

Property Address:

Ashford

West Valley Central

Dutch Hill Rd



* For Fiscal Year 01/01/2014 to 12/31/2014

* Warrant Date 12/11/2013

Bill No. Sequence No.

000214 185

Page No.

185 1 of 1

MAKE CHECKS PAYABLE TO:

Patricia R Dashnaw, Tax Coll PO Box 306

West Valley, NY 14171

716-942-6016 ext 8

TO PAY IN PERSON

Ashford Community Center 9377 Route 240 West Valley Jan Tu/Th 8-5 W 5-7 Sat 9-11

Feb Tu 8-2 Th 12-5 Mar Tu 8-2 Th 12-5

Codd Jeffrey L Codd Martha J 10921 Bond Rd West Valley, NY 14171 SWIS S/B/L ADDRESS & LEGAL DESCRIPTION & CK DIGIT

042200 11.003-1-28.1 Address: 10921 Bond Rd

Town of: Ashford **School:** Griffith Institute

NYS Tax & Finance School District Code:

210 - 1 Family Res Roll Sect. 1

Parcel Acreage: 5.09

Account No. 0930

Bank Code

Estimated State Aid: CNTY 19,991,024

53,700

62.00

86.613

TOWN 144,476

PROPERTY TAXPAYER'S BILL OF RIGHTS

The Total Assessed Value of this property is:

The **Uniform Percentage of Value** used to establish assessments in your municipality was:

The assessor estimates the **Full Market Value** of this property **as of July 1, 2012 was:**

If you feel your assessment is too high, you have the right to seek a reduction in the future. For further information, please talk to your assessor or go to www.cattco.org/real_property. Please note that the period for filing complaints

on the above assessment has passed.

<u>Exemption</u> <u>Value Tax Purpose</u> <u>Full Value Estimate</u> <u>Exemption</u> <u>Value Tax Purpose</u> <u>Full Value Estimate</u>

PROPERTY TAXES <u>Taxing Purpose</u>	Total Tax Levy	% Change From <u>Prior Year</u>	Taxable Assessed Value or Units	Rates per \$1000 or per Unit	Tax Amount	
County Tax - 2014	1,022,579	5.0	53,700.00	13.406789	719.94	
Medicaid	600,078	-2.0	53,700.00	7.867488	422.48	
Town Tax - 2014	414,872	36.5	53,700.00	5.419489	291.03	
West Valley Fire TOTA	AL 167,093	0.0	53,700.00	2.094571	112.48	
If 65 or over, and this is your primary residence, you may be						
eligible for a Sr. Citizen exen	nption. You must apply by 3/1.					

For more information, call your assessor at 716/942-6016 Town Clerk/Tax Collector Office has been moved to the Front of the building. Please use front door.

Property description(s): 64 06 06

PENALTY SCHEDULE	Penalty/Interest	Amount	Total Due	TOTAL TAVEC DIE
Due By: 01/31/2014	0.00	1,545.93	1,545.93	TOTAL TAXES DUE
02/28/2014	15.46	1,545.93	1,561.39	
03/31/2014	30.92	1,545.93	1,576.85	

\$1,545.93

Apply For Third Party Notification By: 11/30/2014

Taxes paid by______CA_CI

CHECK BOX [] AND RETURN ENTIRE BILL FOR RECEIPT

Bill No. 000214 2014 TOWN & COUNTY TAXES 042200 11.003-1-28.1 RECEIVER'S STUB Ashford Town of: Pay By: 01/31/2014 **Bank Code** 0.00 1,545.93 1,545.93 School: Griffith Institute 02/28/2014 15.46 1,545.93 1,561.39 Property Address: 10921 Bond Rd TOTAL TAXES DUE 03/31/2014 30.92 1,545.93 1,576.85 \$1,545.93

Codd Jeffrey L Codd Martha J 10921 Bond Rd West Valley, NY 14171



* For Fiscal Year 01/01/2014 to 12/31/2014

* Warrant Date 12/11/2013

Bill No. Sequence No. Page No.

000215 186

1 of 1

MAKE CHECKS PAYABLE TO:

Patricia R Dashnaw, Tax Coll

PO Box 306

West Valley, NY 14171

716-942-6016 ext 8

TO PAY IN PERSON

Ashford Community Center 9377 Route 240 West Valley Jan Tu/Th 8-5 W 5-7 Sat 9-11

Feb Tu 8-2 Th 12-5 Mar Tu 8-2 Th 12-5

Colantino Kristina 10043 Dutch Hill Rd West Valley, NY 14171 SWIS S/B/L ADDRESS & LEGAL DESCRIPTION & CK DIGIT

19.002-1-26.2 042200

Address: 10043 Dutch Hill Rd

Town of: Ashford

School: West Valley Central

NYS Tax & Finance School District Code:

43,300

62.00

69.839

240 - Rural res Roll Sect. 1

15.85

Parcel Acreage: 1217

Account No.

Bank Code

Estimated State Aid:

CNTY 19,991,024

TOWN 144,476

PROPERTY TAXPAYER'S BILL OF RIGHTS

The Total Assessed Value of this property is:

Town Clerk/Tax Collector Office has been moved to the

Front of the building. Please use front door.

The Uniform Percentage of Value used to establish assessments in your municipality was:

The assessor estimates the Full Market Value of this property as of July 1, 2012 was:

If you feel your assessment is too high, you have the right to seek a reduction in the future. For further information, please talk to your assessor or go to www.cattco.org/real_property. Please note that the period for filing complaints on the above assessment has passed.

Value Tax Purpose Full Value Estimate Value Exemption Exemption Tax Purpose Full Value Estimate

PROPERTY TAXE	<u>S</u>		% Change From	Taxable Assessed Value or Units	Rates per \$1000		
Taxing Purpose		Total Tax Levy	Prior Year	1	or per Unit	Tax Amount	
County Tax - 2014		1,022,579	5.0	43,300.00	13.406789	580.51	
Medicaid		600,078	-2.0	43,300.00	7.867488	340.66	
Town Tax - 2014		414,872	36.5	43,300.00	5.419489	234.66	
West Valley Fire	TOTAL	167,093	0.0	43,300.00	2.094571	90.69	
If 65 or over, and this is your primary residence, you may be							
eligible for a Sr. Citizen exemption. You must apply by 3/1.							
For more information, call your assessor at 716/942-6016							

Property description(s): 71 06 06

Penalty/Interest	Amount	<u> 1 otal Due</u>
0.00	1,246.52	1,246.52
12.47	1,246.52	1,258.99
24.93	1,246.52	1,271.45
	0.00 12.47	0.00 1,246.52 12.47 1,246.52

TOTAL TAXES DUE

\$1,246.52

Apply For Third Party Notification By: 11/30/2014

10043 Dutch Hill Rd

CHECK BOX [] AND RETURN ENTIRE BILL FOR RECEIPT

2014 TOWN & COUNTY TAXES RECEIVER'S STUB Ashford Town of: School: West Valley Central

Pay By: 01/31/2014 0.00 1.246.52 1,246.52 02/28/2014 12.47 1,246.52 03/31/2014 24.93 1,246.52

Bank Code 1,258.99 TOTAL TAXES DUE 1,271.45

Bill No.

\$1,246.52

042200 19.002-1-26.2

000215

Colantino Kristina 10043 Dutch Hill Rd West Valley, NY 14171

Property Address:



* For Fiscal Year 01/01/2014 to 12/31/2014

* Warrant Date 12/11/2013

Bill No. Sequence No. Page No.

000216 187

1 of 1

MAKE CHECKS PAYABLE TO:

Patricia R Dashnaw, Tax Coll PO Box 306

West Valley, NY 14171

716-942-6016 ext 8

TO PAY IN PERSON

Ashford Community Center 9377 Route 240 West Valley Jan Tu/Th 8-5 W 5-7 Sat 9-11

Feb Tu 8-2 Th 12-5 Mar Tu 8-2 Th 12-5

Cold Spring Construction

Cold

PO Box 358 Akron, NY 14001 SWIS S/B/L ADDRESS & LEGAL DESCRIPTION & CK DIGIT

29.004-1-13.4 042200

Address: Nys Rte 240 Town of: Ashford

School: West Valley Central

NYS Tax & Finance School District Code:

314 - Rural vac<10 Roll Sect. 1

Parcel Acreage: 7.60

Account No.

Bank Code

CNTY 19,991,024 **Estimated State Aid:**

10,700

62.00

TOWN 144,476

PROPERTY TAXPAYER'S BILL OF RIGHTS

The Total Assessed Value of this property is:

The Uniform Percentage of Value used to establish assessments in your municipality was:

The assessor estimates the Full Market Value of this property as of July 1, 2012 was:

17.258 If you feel your assessment is too high, you have the right to seek a reduction in the future. For further information, please talk to your assessor or go to www.cattco.org/real_property. Please note that the period for filing complaints

on the above assessment has passed.

Value Tax Purpose Full Value Estimate Value Exemption Exemption Tax Purpose Full Value Estimate

PROPERTY TAXES <u>Taxing Purpose</u>	<u>Total Tax Levy</u>	% Change From <u>Prior Year</u>	Taxable Assessed Value or Units	Rates per \$1000 or per Unit	Tax Amount		
County Tax - 2014	1,022,579	5.0	10,700.00	13.406789	143.45		
Medicaid	600,078	-2.0	10,700.00	7.867488	84.18		
Town Tax - 2014	414,872	36.5	10,700.00	5.419489	57.99		
West Valley Fire TOT	AL 167,093	0.0	10,700.00	2.094571	22.41		
If 65 or over, and this is your primary residence, you may be							

eligible for a Sr. Citizen exemption. You must apply by 3/1. For more information, call your assessor at 716/942-6016 Town Clerk/Tax Collector Office has been moved to the Front of the building. Please use front door.

Property description(s): 12 05 06 NRF

Ashford

Nys Rte 240

West Valley Central

Penalty/Interest	<u>Amount</u>	Total Due
0.00	308.03	308.03
3.08	308.03	311.11
6.16	308.03	314.19
	0.00 3.08	0.00 308.03 3.08 308.03

TOTAL TAXES DUE

\$308.03

Apply For Third Party Notification By: 11/30/2014

CHECK BOX [] AND RETURN ENTIRE BILL FOR RECEIPT

2014 TOWN & COUNTY TAXES

RECEIVER'S STUB 0.00

3.08

6.16

Pay By: 01/31/2014 02/28/2014 03/31/2014 308.03 308.03 308.03 311.11

314.19

Bill No. 000216 042200 29.004-1-13.4

308.03 Bank Code

TOTAL TAXES DUE

\$308.03

Cold Spring Construction

Cold PO Box 358 Akron, NY 14001

Property Address:

Town of:

School:



* For Fiscal Year 01/01/2014 to 12/31/2014

* Warrant Date 12/11/2013

Bill No. Sequence No.

000217 188

Page No.

1 of 1

MAKE CHECKS PAYABLE TO:

Patricia R Dashnaw, Tax Coll PO Box 306

West Valley, NY 14171

716-942-6016 ext 8

TO PAY IN PERSON

Ashford Community Center 9377 Route 240 West Valley Jan Tu/Th 8-5 W 5-7 Sat 9-11

Feb Tu 8-2 Th 12-5 Mar Tu 8-2 Th 12-5

Cole Jason M Cole Deborah A 10457 Nys Rte 240 West Valley, NY 14171

SWIS S/B/L ADDRESS & LEGAL DESCRIPTION & CK DIGIT

11.003-2-8.2 042200

Address: 10457 Nys Rte 240

Town of: Ashford

School: West Valley Central

NYS Tax & Finance School District Code:

Roll Sect. 1 270 - Mfg housing Parcel Acreage: 1.90

Account No.

Bank Code

CNTY 19,991,024 **Estimated State Aid:**

57.500

62.00

92,742

TOWN 144,476

PROPERTY TAXPAYER'S BILL OF RIGHTS The Total Assessed Value of this property is:

The Uniform Percentage of Value used to establish assessments in your municipality was: The assessor estimates the Full Market Value of this property as of July 1, 2012 was:

If you feel your assessment is too high, you have the right to seek a reduction in the future. For further information, please talk to your assessor or go to www.cattco.org/real_property. Please note that the period for filing complaints on the above assessment has passed.

Town Clerk/Tax Collector Office has been moved to the

Front of the building. Please use front door.

Exemption	<u>Value</u>	Tax Purpose	Full Value Estimate	Exemption	Value	Tax Purpose	Full Value Estimate
------------------	--------------	-------------	---------------------	------------------	-------	-------------	---------------------

PROPERTY TAXES Taxing Purpose	<u>S</u>	Total Tax Levy	% Change From <u>Prior Year</u>	Taxable Assessed Value or Units	Rates per \$1000 or per Unit	Tax Amount		
County Tax - 2014		1,022,579	5.0	57,500.00	13.406789	770.89		
Medicaid		600,078	-2.0	57,500.00	7.867488	452.38		
Town Tax - 2014		414,872	36.5	57,500.00	5.419489	311.62		
West Valley Fire	TOTAL	167,093	0.0	57,500.00	2.094571	120.44		
If 65 or over, and this is your primary residence, you may be								
eligible for a Sr. Citizen exemption. You must apply by 3/1.								
For more information, call your assessor at 716/942-6016								

Property description(s): 51 06 06

PENALTY SCHEDULE	Penalty/Interest	<u>Amount</u>	Total Due
Due By: 01/31/2014	0.00	1,655.33	1,655.33
02/28/2014	16.55	1,655.33	1,671.88
03/31/2014	33.11	1.655.33	1.688.44

TOTAL TAXES DUE

33.11

\$1,655.33

\$1,655.33

Apply For Third Party Notification By: 11/30/2014

CHECK BOX [] AND RETURN ENTIRE BILL FOR RECEIPT

Bill No. 000217 2014 TOWN & COUNTY TAXES 042200 11.003-2-8.2 RECEIVER'S STUB Ashford Town of: Pay By: 01/31/2014 **Bank Code** 0.00 1.655.33 1,655.33 School: West Valley Central 02/28/2014 16.55 1,655.33 1,671.88 Property Address: 10457 Nys Rte 240 TOTAL TAXES DUE 03/31/2014 1,655.33 1,688.44

Cole Jason M Cole Deborah A 10457 Nvs Rte 240 West Valley, NY 14171



* For Fiscal Year 01/01/2014 to 12/31/2014

* Warrant Date 12/11/2013

Bill No. Sequence No.

000219

Page No.

189 1 of 1

MAKE CHECKS PAYABLE TO:

Patricia R Dashnaw, Tax Coll PO Box 306

West Valley, NY 14171

716-942-6016 ext 8

TO PAY IN PERSON

Ashford Community Center 9377 Route 240 West Valley Jan Tu/Th 8-5 W 5-7 Sat 9-11

Feb Tu 8-2 Th 12-5 Mar Tu 8-2 Th 12-5

Colf Dell L Colf Diane L 5872 Fox Valley Rd West Valley, NY 14171

SWIS S/B/L ADDRESS & LEGAL DESCRIPTION & CK DIGIT

20.003-1-8 042200

Address: 5872 Fox Valley Rd

Town of: Ashford

School: West Valley Central

NYS Tax & Finance School District Code:

52,500

210 - 1 Family Res Roll Sect. 1 **Parcel Dimensions:** 265.00 X 100.00

Account No.

Bank Code

Estimated State Aid:

CNTY 19,991,024

TOWN 144,476

PROPERTY TAXPAYER'S BILL OF RIGHTS

The Total Assessed Value of this property is:

For more information, call your assessor at 716/942-6016 Town Clerk/Tax Collector Office has been moved to the

The Uniform Percentage of Value used to establish assessments in your municipality was:

The assessor estimates the Full Market Value of this property as of July 1, 2012 was:

62.00 84,677

If you feel your assessment is too high, you have the right to seek a reduction in the future. For further information, please talk to your assessor or go to www.cattco.org/real_property. Please note that the period for filing complaints on the above assessment has passed.

Value Tax Purpose Full Value Estimate Value Exemption Exemption Tax Purpose Full Value Estimate 7,440 COUNTY/TOWN Wvet C/t 12,000

PROPERTY TAXES		% Change From	Taxable Assessed Value or Units	Rates per \$1000				
Taxing Purpose	Total Tax Levy	Prior Year	Tunusci i zisesseu Vuitue or einius	or per Unit	Tax Amount			
County Tax - 2014	1,022,579	5.0	45,060.00	13.406789	604.11			
Medicaid	600,078	-2.0	45,060.00	7.867488	354.51			
Town Tax - 2014	414,872	36.5	45,060.00	5.419489	244.20			
West Valley Fire TOTAL	167,093	0.0	52,500.00	2.094571	109.96			
If 65 or over, and this is your primary residence, you may be								
eligible for a Sr. Citizen exemption. You must apply by 3/1.								

Property description(s): 32 05 06

Front of the building. Please use front door.

PENALTY SCHEDULE	Penalty/Interest	<u>Amount</u>	Total Due	TOTAL TAYES DIE
Due By: 01/31/2014	0.00	1,312.78	1,312.78	TOTAL TAXES DUE
02/28/2014	13.13	1,312.78	1,325.91	
03/31/2014	26.26	1.312.78	1.339.04	

\$1,312.78

Apply For Third Party Notification By: 11/30/2014

CHECK BOX [] AND RETURN ENTIRE BILL FOR RECEIPT

Bill No. 000219 2014 TOWN & COUNTY TAXES 042200 RECEIVER'S STUB 20.003-1-8 Ashford Town of: Pay By: 01/31/2014 **Bank Code** 0.00 1.312.78 1.312.78 School: West Valley Central 02/28/2014 13.13 1,312.78 1,325.91 Property Address: 5872 Fox Valley Rd TOTAL TAXES DUE 03/31/2014 26.26 1,312.78 1,339.04 \$1,312.78

Colf Dell L Colf Diane L 5872 Fox Valley Rd West Valley, NY 14171



* For Fiscal Year 01/01/2014 to 12/31/2014

* Warrant Date 12/11/2013

Bill No. Sequence No.

000220

190

Page No. 1 of 1

MAKE CHECKS PAYABLE TO:

Patricia R Dashnaw, Tax Coll PO Box 306

West Valley, NY 14171

716-942-6016 ext 8

Exemption

TO PAY IN PERSON

Ashford Community Center 9377 Route 240 West Valley Jan Tu/Th 8-5 W 5-7 Sat 9-11 Feb Tu 8-2 Th 12-5

Mar Tu 8-2 Th 12-5

Colf Roger W Colf Doren R 5150 Roszyk Hill Rd Machias, NY 14101

Value

SWIS S/B/L ADDRESS & LEGAL DESCRIPTION & CK DIGIT

29.002-1-16.18 042200 Address: 5150 Roszyk Hill Rd

Town of: Ashford

School: West Valley Central

NYS Tax & Finance School District Code:

210 - 1 Family Res Roll Sect. 1

Parcel Acreage: Account No. 1530

Bank Code

Estimated State Aid:

CNTY 19,991,024

TOWN 144,476

PROPERTY TAXPAYER'S BILL OF RIGHTS

The Total Assessed Value of this property is:

The Uniform Percentage of Value used to establish assessments in your municipality was:

The assessor estimates the Full Market Value of this property as of July 1, 2012 was:

If you feel your assessment is too high, you have the right to seek a reduction in the future. For further information, please talk to your assessor or go to www.cattco.org/real_property. Please note that the period for filing complaints

on the above assessment has passed.

47,700

76,935

62.00

17.35

Tax Purpose Full Value Estimate Value Exemption Tax Purpose Full Value Estimate

PROPERTY TAXE	<u>S</u>		% Change From	Taxable Assessed Value or Units	Rates per \$1000	
Taxing Purpose		Total Tax Levy	Prior Year		or per Unit	Tax Amount
County Tax - 2014		1,022,579	5.0	47,700.00	13.406789	639.50
Medicaid		600,078	-2.0	47,700.00	7.867488	375.28
Town Tax - 2014		414,872	36.5	47,700.00	5.419489	258.51
West Valley Fire	TOTAL	167,093	0.0	47,700.00	2.094571	99.91
West Valley Light	TOTAL	9,239	0.0	47,700.00	.743235	35.45
If 65 or over, and this is your primary residence, you may be						
eligible for a Sr. Citiz	en exemption.	You must apply by 3/1.				

For more information, call your assessor at 716/942-6016 Town Clerk/Tax Collector Office has been moved to the Front of the building. Please use front door.

Property description(s): 13-5-6

PENALTY SCHEDULE	Penalty/Interest	Amount	Total Due
Due By: 01/31/2014	0.00	1,408.65	1,408.65
02/28/2014	14.09	1,408.65	1,422.74
03/31/2014	28.17	1,408.65	1,436.82

TOTAL TAXES DUE

\$1,408.65

Apply For Third Party Notification By: 11/30/2014

Ashford

West Valley Central

5150 Roszyk Hill Rd

CHECK BOX [] AND RETURN ENTIRE BILL FOR RECEIPT

2014 TOWN & COUNTY TAXES RECEIVER'S STUB

Pay By: 01/31/2014 0.00 1,408.65 1,408.65 02/28/2014 14.09 1,408.65 1,422.74 03/31/2014 28.17 1,408.65 1,436.82

TOTAL TAXES DUE

042200 29.002-1-16.18

Bill No.

Bank Code

\$1,408.65

000220

Colf Roger W Colf Doren R 5150 Roszyk Hill Rd Machias, NY 14101

Town of:

School:

Property Address:



* For Fiscal Year 01/01/2014 to 12/31/2014

* Warrant Date 12/11/2013

Bill No. Sequence No.

000221 191 1 of 1

Page No.

MAKE CHECKS PAYABLE TO:

Patricia R Dashnaw, Tax Coll PO Box 306

West Valley, NY 14171

716-942-6016 ext 8

TO PAY IN PERSON

Ashford Community Center 9377 Route 240 West Valley Jan Tu/Th 8-5 W 5-7 Sat 9-11 Feb Tu 8-2 Th 12-5 Mar Tu 8-2 Th 12-5

Colf Scott A 5872 Fox Valley Rd West Valley, NY 14171

SWIS S/B/L ADDRESS & LEGAL DESCRIPTION & CK DIGIT

20.003-1-10.1 042200 Address: Fox Valley Rd Town of: Ashford

School: West Valley Central

NYS Tax & Finance School District Code:

5,700

62.00

9,194

322 - Rural vac>10 Roll Sect. 1

11.50

Parcel Acreage:

Account No. 0812

Bank Code

Estimated State Aid:

CNTY 19,991,024

TOWN 144,476

PROPERTY TAXPAYER'S BILL OF RIGHTS

The Total Assessed Value of this property is:

The Uniform Percentage of Value used to establish assessments in your municipality was:

The assessor estimates the Full Market Value of this property as of July 1, 2012 was:

If you feel your assessment is too high, you have the right to seek a reduction in the future. For further information, please talk to your assessor or go to www.cattco.org/real_property. Please note that the period for filing complaints

on the above assessment has passed.

Exemption	Value	Tax Purpose	Full Value Estimate	Exemption	Value	Tax Purpose	Full Value Estimate
Exchiption	v aruc	Tux Turpose	I dii value Estillate	Excliption	v aruc	Tax Turpose	Tull value Estillate

PROPERTY TAXES		% Change From	Taxable Assessed Value or Units	Rates per \$1000		
Taxing Purpose	Total Tax Levy	Prior Year		or per Unit	Tax Amount	
County Tax - 2014	1,022,579	5.0	5,700.00	13.406789	76.42	
Medicaid	600,078	-2.0	5,700.00	7.867488	44.84	
Town Tax - 2014	414,872	36.5	5,700.00	5.419489	30.89	
West Valley Fire TOTA	L 167,093	0.0	5,700.00	2.094571	11.94	
If 65 or over, and this is your	primary residence, you may be					
eligible for a Sr. Citizen exemption. You must apply by 3/1.						
For more information, call your assessor at 716/942-6016						
Town Clerk/Tax Collector Of	fice has been moved to the					

Property description(s): 31 05 06 1999 BAR

Fox Valley Rd

Front of the building. Please use front door.

PENALTY SCHEDULE	Penalty/Interest	<u>Amount</u>	Total Due
Due By: 01/31/2014	0.00	164.09	164.09
02/28/2014	1.64	164.09	165.73
03/31/2014	3.28	164.09	167.37

TOTAL TAXES DUE

\$164.09

Apply For Third Party Notification By: 11/30/2014

CHECK BOX [] AND RETURN ENTIRE BILL FOR RECEIPT

2014 TOWN & COUNTY TAXES RECEIVER'S STUB Ashford Town of: Pay By: 01/31/2014 0.00 School: West Valley Central

164.09 02/28/2014 1.64 164.09 03/31/2014 164.09 3.28

164.09 165.73 167.37

000221 042200 20.003-1-10.1

Bank Code

Bill No.

TOTAL TAXES DUE \$164.09

Colf Scott A 5872 Fox Valley Rd West Valley, NY 14171

Property Address:



* For Fiscal Year 01/01/2014 to 12/31/2014

* Warrant Date 12/11/2013

Bill No. Sequence No.

000222

Page No.

192

1 of 1

MAKE CHECKS PAYABLE TO:

Patricia R Dashnaw, Tax Coll PO Box 306

716-942-6016 ext 8

West Valley, NY 14171

TO PAY IN PERSON

Ashford Community Center 9377 Route 240 West Valley Jan Tu/Th 8-5 W 5-7 Sat 9-11 Feb Tu 8-2 Th 12-5 Mar Tu 8-2 Th 12-5

Colf Scott A 5872 Fox Valley Rd West Valley, NY 14171

SWIS S/B/L ADDRESS & LEGAL DESCRIPTION & CK DIGIT

042200 20.003-1-11

Address: 5942 Fox Valley Rd

Town of: Ashford

School: West Valley Central

NYS Tax & Finance School District Code:

314 - Rural vac<10 Roll Sect. 1 **Parcel Dimensions:**

Account No. 0133

132.00 X 98.00

Bank Code

Estimated State Aid:

CNTY 19,991,024

TOWN 144,476

PROPERTY TAXPAYER'S BILL OF RIGHTS

The Total Assessed Value of this property is:

The Uniform Percentage of Value used to establish assessments in your municipality was:

The assessor estimates the Full Market Value of this property as of July 1, 2012 was:

If you feel your assessment is too high, you have the right to seek a reduction in the future. For further information, please talk to your assessor or go to www.cattco.org/real_property. Please note that the period for filing complaints

1.500 62.00

2,419

on the above assessment has passed. Value Tax Purpose Full Value Estimate Value Exemption

PROPERTY TAXES eligible for a Sr. Citizen exemption. You must apply by 3/1. For more information, call your assessor at 716/942-6016

Town Clerk/Tax Collector Office has been moved to the

Front of the building. Please use front door.

Exemption

Tax Purpose

Full Value Estimate

Taxing Purpose	Total Tax Levy	% Change From <u>Prior Year</u>	Taxable Assessed Value or Units	Rates per \$1000 or per Unit	Tax Amount	
County Tax - 2014	1,022,579	5.0	1,500.00	13.406789	20.11	
Medicaid	600,078	-2.0	1,500.00	7.867488	11.80	
Town Tax - 2014	414,872	36.5	1,500.00	5.419489	8.13	
West Valley Fire TOTAL	167,093	0.0	1,500.00	2.094571	3.14	
If 65 or over, and this is your primary residence, you may be						
eligible for a Sr. Citizen exempti	on Vou must apply by 3/1					

Property description(s): 31 05 06

PENALTY SCHEDULE	Penalty/Interest	<u>Amount</u>	Total Due
Due By: 01/31/2014	0.00	43.18	43.18
02/28/2014	0.43	43.18	43.61
03/31/2014	0.86	43.18	44.04

TOTAL TAXES DUE

\$43.18

Apply For Third Party Notification By: 11/30/2014

CHECK BOX [] AND RETURN ENTIRE BILL FOR RECEIPT

RECEIVER'S STUB Ashford Town of: Pay By: 01/31/2014 0.00 School: West Valley Central 02/28/2014 0.43 Property Address: 5942 Fox Valley Rd

03/31/2014

2014 TOWN & COUNTY TAXES

0.86

43.18 43.18 43.18

042200 43.18 43.61

44.04

000222 20.003-1-11

Bank Code

Bill No.

TOTAL TAXES DUE \$43.18

Colf Scott A 5872 Fox Valley Rd West Valley, NY 14171



* For Fiscal Year 01/01/2014 to 12/31/2014

* Warrant Date 12/11/2013

Bill No. Sequence No.

32.43

000224

Page No.

193

1 of 1

MAKE CHECKS PAYABLE TO:

Patricia R Dashnaw, Tax Coll

West Valley, NY 14171

716-942-6016 ext 8

PO Box 306

TO PAY IN PERSON

Ashford Community Center 9377 Route 240 West Valley Jan Tu/Th 8-5 W 5-7 Sat 9-11

Feb Tu 8-2 Th 12-5

Mar Tu 8-2 Th 12-5

Connoisarauley Creek

Farms Inc

218 N Van Dyke Rd Hopewell, NJ 08525 SWIS S/B/L ADDRESS & LEGAL DESCRIPTION & CK DIGIT

19.001-2-35 042200

Address: Connoisarauley Rd

Town of: Ashford

Griffith Institute **School:**

NYS Tax & Finance School District Code:

12,900

62.00

322 - Rural vac>10 Roll Sect. 1

Parcel Acreage:

Account No. 0175

Bank Code

Estimated State Aid:

CNTY 19,991,024

TOWN 144,476

PROPERTY TAXPAYER'S BILL OF RIGHTS

The Total Assessed Value of this property is:

The Uniform Percentage of Value used to establish assessments in your municipality was:

The assessor estimates the Full Market Value of this property as of July 1, 2012 was:

20,806 If you feel your assessment is too high, you have the right to seek a reduction in the future. For further information, please talk to your assessor or go to www.cattco.org/real_property. Please note that the period for filing complaints

on the above assessment has passed.

Value Tax Purpose Full Value Estimate Value Exemption Exemption Tax Purpose Full Value Estimate

PROPERTY TAXES <u>Taxing Purpose</u>	Total Tax Levy	% Change From <u>Prior Year</u>	Taxable Assessed Value or Units	Rates per \$1000 or per Unit	Tax Amount
County Tax - 2014	1,022,579	5.0	12,900.00	13.406789	172.95
Medicaid	600,078	-2.0	12,900.00	7.867488	101.49
Town Tax - 2014	414,872	36.5	12,900.00	5.419489	69.91
West Valley Fire TOTAL	167,093	0.0	12,900.00	2.094571	27.02
If 65 or over, and this is your primary residence, you may be					

eligible for a Sr. Citizen exemption. You must apply by 3/1. For more information, call your assessor at 716/942-6016 Town Clerk/Tax Collector Office has been moved to the Front of the building. Please use front door.

Property description(s): 27 06 07

PENALTY SCHEDULE	Penalty/Interest	<u>Amount</u>	Total Due	TOTAL TAYED DIE
Due By: 01/31/2014	0.00	371.37	371.37	TOTAL TAXES DUE
02/28/2014	3.71	371.37	375.08	
03/31/2014	7.43	371.37	378.80	

\$371.37

000224

\$371.37

19.001-2-35

Apply For Third Party Notification By: 11/30/2014

378.80

Bill No.

CHECK BOX [] AND RETURN ENTIRE BILL FOR RECEIPT

2014 TOWN & COUNTY TAXES RECEIVER'S STUB

03/31/2014

042200 Pay By: 01/31/2014 **Bank Code** 0.00 371.37 371.37 02/28/2014 3.71 371.37 375.08 TOTAL TAXES DUE

7.43

Connoisarauley Creek Farms Inc 218 N Van Dyke Rd Hopewell, NJ 08525

Town of:

School:

Property Address:

Ashford

Griffith Institute

Connoisarauley Rd



371.37

* For Fiscal Year 01/01/2014 to 12/31/2014

* Warrant Date 12/11/2013

Bill No. Sequence No.

000225

Page No.

194 1 of 1

MAKE CHECKS PAYABLE TO:

Patricia R Dashnaw, Tax Coll PO Box 306

716-942-6016 ext 8

West Valley, NY 14171

TO PAY IN PERSON

Ashford Community Center 9377 Route 240 West Valley Jan Tu/Th 8-5 W 5-7 Sat 9-11 Feb Tu 8-2 Th 12-5 Mar Tu 8-2 Th 12-5

Conrad Richard J 9718 Nys Rte 240 West Valley, NY 14171

PROPERTY TAXPAYER'S BILL OF RIGHTS

Town Clerk/Tax Collector Office has been moved to the

Front of the building. Please use front door.

SWIS S/B/L ADDRESS & LEGAL DESCRIPTION & CK DIGIT

20.003-2-2.3 042200 Address: Nys Rte 240 Town of: Ashford

West Valley Central School:

NYS Tax & Finance School District Code:

314 - Rural vac<10 Roll Sect. 1

Parcel Acreage:

4.35

Account No.

Bank Code

CNTY 19,991,024

Estimated State Aid:

6,400

TOWN 144,476

The Total Assessed Value of this property is: The Uniform Percentage of Value used to establish assessments in your municipality was: 62.00 The assessor estimates the Full Market Value of this property as of July 1, 2012 was: 10,323

If you feel your assessment is too high, you have the right to seek a reduction in the future. For further information, please talk to your assessor or go to www.cattco.org/real_property. Please note that the period for filing complaints on the above assessment has passed.

Value Tax Purpose Full Value Estimate Value Exemption Exemption Tax Purpose Full Value Estimate

PROPERTY TAXES			% Change From	Taxable Assessed Value or Units	Rates per \$1000	
Taxing Purpose		Total Tax Levy	Prior Year		<u>or per Unit</u>	Tax Amount
County Tax - 2014		1,022,579	5.0	6,400.00	13.406789	85.80
Medicaid		600,078	-2.0	6,400.00	7.867488	50.35
Town Tax - 2014		414,872	36.5	6,400.00	5.419489	34.68
West Valley Fire	TOTAL	167,093	0.0	6,400.00	2.094571	13.41
If 65 or over, and this is your primary residence, you may be						
eligible for a Sr. Citizen exemption. You must apply by 3/1.						
For more information, call your assessor at 716/942-6016						

Property description(s): 24-5-6

PENALTY SCHEDULE	Penaity/Interest	Amount	Total Due	TOTAT
Due By: 01/31/2014	0.00	184.24	184.24	TOTAL
02/28/2014	1.84	184.24	186.08	
03/31/2014	3.68	184.24	187.92	

L TAXES DUE

\$184.24

Apply For Third Party Notification By: 11/30/2014

CHECK BOX [] AND RETURN ENTIRE BILL FOR RECEIPT

Town of Ashford		2014 TOWN & COUNTY TAXES RECEIVER'S STUB			Bill No. 000225 042200 20.003-2-2.3	
Town of: School:	Ashford West Valley Central	Pay By: 01/31/2014	0.00	184.24		Bank Code
Property Address:	Nys Rte 240	02/28/2014 03/31/2014	1.84 3.68	184.24 184.24	186.08 187.92	TOTAL TAXES DUE \$184.24

Conrad Richard J 9718 Nys Rte 240 West Valley, NY 14171



* For Fiscal Year 01/01/2014 to 12/31/2014

* Warrant Date 12/11/2013

Bill No. Sequence No.

000226

195

Page No. 1 of 1

MAKE CHECKS PAYABLE TO:

Patricia R Dashnaw, Tax Coll PO Box 306

West Valley, NY 14171

716-942-6016 ext 8

TO PAY IN PERSON

Ashford Community Center 9377 Route 240 West Valley Jan Tu/Th 8-5 W 5-7 Sat 9-11 Feb Tu 8-2 Th 12-5

Mar Tu 8-2 Th 12-5

Conrad Richard J 9718 Rte 240

West Valley, NY 14171

SWIS S/B/L ADDRESS & LEGAL DESCRIPTION & CK DIGIT

20.004-1-59.1 042200 Address: Nys Rte 240 Town of: Ashford

School: West Valley Central

NYS Tax & Finance School District Code: 314 - Rural vac<10 Roll Sect. 1

200

323

62.00

Parcel Dimensions: 30.00 X 255.00

Account No.

Bank Code

Estimated State Aid:

CNTY 19,991,024

TOWN 144,476

PROPERTY TAXPAYER'S BILL OF RIGHTS

The Total Assessed Value of this property is:

For more information, call your assessor at 716/942-6016 Town Clerk/Tax Collector Office has been moved to the

The Uniform Percentage of Value used to establish assessments in your municipality was: The assessor estimates the Full Market Value of this property as of July 1, 2012 was:

If you feel your assessment is too high, you have the right to seek a reduction in the future. For further information, please talk to your assessor or go to www.cattco.org/real_property. Please note that the period for filing complaints on the above assessment has passed.

Value Tax Purpose Full Value Estimate Value Exemption Exemption Tax Purpose Full Value Estimate

PROPERTY TAXES Taxing Purpose	<u>Total Tax Levy</u>	% Change From <u>Prior Year</u>	Taxable Assessed Value or Units	Rates per \$1000 or per Unit	Tax Amount
County Tax - 2014	1,022,579	5.0	200.00	13.406789	2.68
Medicaid	600,078	-2.0	200.00	7.867488	1.57
Town Tax - 2014	414,872	36.5	200.00	5.419489	1.08
West Valley Fire TOTAL	167,093	0.0	200.00	2.094571	0.42
West Valley Light TOTAL	9,239	0.0	200.00	.743235	0.15
If 65 or over, and this is your primary residence, you may be					
eligible for a Sr. Citizen exemption. You must apply by 3/1.					

Property description(s): 15 05 06

Front of the building. Please use front door.

PENALTY SO	THEDULE P	<u>enaity/interest</u>	Amount	Total Due
Due By: 01/3	1/2014	0.00	5.90	5.90
02/2	8/2014	0.06	5.90	5.96
03/3	1/2014	0.12	5.90	6.02

TOTAL TAXES DUE

\$5.90

Apply For Third Party Notification By: 11/30/2014

CHECK BOX [] AND RETURN ENTIRE BILL FOR RECEIPT

Bill No. 2014 TOWN & COUNTY TAXES 000226 042200 20.004-1-59.1 RECEIVER'S STUB Ashford Town of: Pay By: 01/31/2014 Bank Code 0.00 5.90 5.90 School: West Valley Central 02/28/2014 0.06 5.90 5.96 Property Address: Nys Rte 240 TOTAL TAXES DUE 03/31/2014 0.12 5.90 6.02 \$5.90

Conrad Richard J 9718 Rte 240 West Valley, NY 14171



* For Fiscal Year 01/01/2014 to 12/31/2014

MAKE CHECKS PAYABLE TO:

* Warrant Date 12/11/2013

Bill No. Sequence No. Page No.

000227

1 of 1

196

SWIS S/B/L ADDRESS & LEGAL DESCRIPTION & CK DIGIT TO PAY IN PERSON

Patricia R Dashnaw, Tax Coll

PO Box 306 West Valley, NY 14171

716-942-6016 ext 8

Ashford Community Center 9377 Route 240 West Valley Jan Tu/Th 8-5 W 5-7 Sat 9-11 Feb Tu 8-2 Th 12-5

Mar Tu 8-2 Th 12-5

Conrad Richard J 9718 Nys Route 240 West Valley, NY 14171

20.004-1-64.3 042200 Address: Nys Rte 240

Town of: Ashford

School: West Valley Central

NYS Tax & Finance School District Code: Roll Sect. 1

314 - Rural vac<10 Parcel Acreage: 0.25

Account No.

Bank Code

CNTY 19,991,024 **Estimated State Aid:**

300

62.00

TOWN 144,476

PROPERTY TAXPAYER'S BILL OF RIGHTS

The Total Assessed Value of this property is:

The Uniform Percentage of Value used to establish assessments in your municipality was: The assessor estimates the Full Market Value of this property as of July 1, 2012 was:

If you feel your assessment is too high, you have the right to seek a reduction in the future. For further information, please talk to your assessor or go to www.cattco.org/real_property. Please note that the period for filing complaints

on the above assessment has passed.

Value Tax Purpose Full Value Estimate Value Exemption Exemption Tax Purpose Full Value Estimate

PROPERTY TAXES Taxing Purpose	Total Tax Levy	% Change From <u>Prior Year</u>	Taxable Assessed Value or Units	Rates per \$1000 or per Unit	Tax Amount
County Tax - 2014	1,022,579	5.0	300.00	13.406789	4.02
Medicaid	600,078	-2.0	300.00	7.867488	2.36
Town Tax - 2014	414,872	36.5	300.00	5.419489	1.63
West Valley Fire TOTA	L 167,093	0.0	300.00	2.094571	0.63
West Valley Light TOTA	L 9,239	0.0	300.00	.743235	0.22
If 65 or over, and this is your	primary residence, you may be				

eligible for a Sr. Citizen exemption. You must apply by 3/1. For more information, call your assessor at 716/942-6016 Town Clerk/Tax Collector Office has been moved to the Front of the building. Please use front door.

Property description(s): 15,5,6

PENALTY SCHEDULE	Penalty/Interest	Amount	Total Due	TOTAL TAVEC DUE
Due By: 01/31/2014	0.00	8.86	8.86	TOTAL TAXES DUE
02/28/2014	0.09	8.86	8.95	
03/31/2014	0.18	8.86	9.04	

\$8.86

Apply For Third Party Notification By: 11/30/2014

CHECK BOX [] AND RETURN ENTIRE BILL FOR RECEIPT

Bill No. 000227 2014 TOWN & COUNTY TAXES 042200 20.004-1-64.3 RECEIVER'S STUB Ashford Town of: Pay By: 01/31/2014 **Bank Code** 0.00 8.86 8.86 School: West Valley Central 02/28/2014 0.09 8.86 8.95 Property Address: TOTAL TAXES DUE Nys Rte 240 03/31/2014 0.18 8.86 9.04 \$8.86

Conrad Richard J 9718 Nys Route 240 West Valley, NY 14171



* For Fiscal Year 01/01/2014 to 12/31/2014

* Warrant Date 12/11/2013

Bill No. Sequence No.

000228

Page No.

197 1 of 1

MAKE CHECKS PAYABLE TO:

Patricia R Dashnaw, Tax Coll PO Box 306

West Valley, NY 14171

716-942-6016 ext 8

TO PAY IN PERSON

Ashford Community Center 9377 Route 240 West Valley Jan Tu/Th 8-5 W 5-7 Sat 9-11

Feb Tu 8-2 Th 12-5 Mar Tu 8-2 Th 12-5

Conrad Richard J (L/U) Conrad Jacqueline Solomon 9718 Nys Rte 240 West Valley, NY 14171

SWIS S/B/L ADDRESS & LEGAL DESCRIPTION & CK DIGIT

20.004-1-61 042200

Address: 9718 Nys Rte 240

Town of: Ashford

West Valley Central School:

NYS Tax & Finance School District Code:

210 - 1 Family Res Roll Sect. 1 **Parcel Dimensions:** 161.00 X 180.00

Account No.

Bank Code

CNTY 19,991,024 **Estimated State Aid:** 73,700

62.00

Tax Purpose

118,871

TOWN 144,476

Full Value Estimate

Value

The Total Assessed Value of this property is: The Uniform Percentage of Value used to establish assessments in your municipality was: The assessor estimates the Full Market Value of this property as of July 1, 2012 was:

Full Value Estimate

If you feel your assessment is too high, you have the right to seek a reduction in the future. For further information, please talk to your assessor or go to www.cattco.org/real_property. Please note that the period for filing complaints on the above assessment has passed.

Value Tax Purpose Exemption

PROPERTY TAXPAYER'S BILL OF RIGHTS

PROPERTY TAXE Taxing Purpose	 E <u>S</u>	Total Tax Levy	% Change From <u>Prior Year</u>	Taxable Assessed Value or Units	Rates per \$1000 or per Unit	Tax Amount
County Tax - 2014		1,022,579	5.0	73,700.00	13.406789	988.08
Medicaid		600,078	-2.0	73,700.00	7.867488	579.83
Town Tax - 2014		414,872	36.5	73,700.00	5.419489	399.42
West Valley Fire	TOTAL	167,093	0.0	73,700.00	2.094571	154.37
West Valley Light	TOTAL	9,239	0.0	73,700.00	.743235	54.78

Exemption

West Valley Light TOTAL 9,239 If 65 or over, and this is your primary residence, you may be eligible for a Sr. Citizen exemption. You must apply by 3/1. For more information, call your assessor at 716/942-6016 Town Clerk/Tax Collector Office has been moved to the Front of the building. Please use front door.

Property description(s): 15-05-06

PENALTY SCHEDULE	Penalty/Interest	Amount	Total Due	TOTAL TAXES DIE
Due By: 01/31/2014	0.00	2,176.48	2,176.48	TOTAL TAXES DUE
02/28/2014	21.76	2,176.48	2,198.24	
03/31/2014	43.53	2,176.48	2,220.01	

\$2,176.48

Apply For Third Party Notification By: 11/30/2014

CHECK BOX [] AND RETURN ENTIRE BILL FOR RECEIPT

		2014 TOW	'N & COUNTY T	AXES		BIII No.	000228
Town of:	Ashford	RECEI	VER'S STUB			042200	20.004-1-61
School:	West Valley Central	Pay By: 01/31/2014	0.00	2,176.48	2,176.48	Bank Code	!
Property Address:	9718 Nys Rte 240	02/28/2014		2,176.48	2,198.24	TOTAL T	TAXES DUE
	•	03/31/2014	43.53	2,176.48	2,220.01		\$2,176.48

Conrad Richard J (L/U) Conrad Jacqueline Solomon 9718 Nys Rte 240 West Valley, NY 14171



* For Fiscal Year 01/01/2014 to 12/31/2014

* Warrant Date 12/11/2013

Bill No. Sequence No.

1.90

000229 198

Page No.

1 of 1

MAKE CHECKS PAYABLE TO:

Patricia R Dashnaw, Tax Coll PO Box 306

West Valley, NY 14171

716-942-6016 ext 8

TO PAY IN PERSON

Ashford Community Center 9377 Route 240 West Valley Jan Tu/Th 8-5 W 5-7 Sat 9-11

Feb Tu 8-2 Th 12-5 Mar Tu 8-2 Th 12-5

Conrad Robert C Conrad Esther 9789 Nys Rte 240 West Valley, NY 14171

SWIS S/B/L ADDRESS & LEGAL DESCRIPTION & CK DIGIT

20.003-2-4.2 042200 Address: 9789 Nys Rte 240

Town of: Ashford

West Valley Central School:

NYS Tax & Finance School District Code:

210 - 1 Family Res Roll Sect. 1

Parcel Acreage: Account No.

Bank Code

CNTY 19,991,024 **Estimated State Aid:**

110,000

177,419

62.00

TOWN 144,476

PROPERTY TAXPAYER'S BILL OF RIGHTS

The Total Assessed Value of this property is:

The Uniform Percentage of Value used to establish assessments in your municipality was:

The assessor estimates the Full Market Value of this property as of July 1, 2012 was:

If you feel your assessment is too high, you have the right to seek a reduction in the future. For further information, please talk to your assessor or go to www.cattco.org/real_property. Please note that the period for filing complaints on the above assessment has passed.

Value Tax Purpose Full Value Estimate Value Exemption Exemption Tax Purpose Full Value Estimate

PROPERTY TAXES Taxing Purpose	Total Tax Levy	% Change From <u>Prior Year</u>	Taxable Assessed Value or Units	Rates per \$1000 or per Unit	Tax Amount
County Tax - 2014	1.022.579	5.0	110.000.00	13.406789	1,474.75
Medicaid	600,078	-2.0	110,000.00	7.867488	865.42
Town Tax - 2014	414,872	36.5	110,000.00	5.419489	596.14
West Valley Light TOTAL	9,239	0.0	110,000.00	.743235	81.76
If 65 or over, and this is your prima	ry residence, you may be				
eligible for a Sr. Citizen exemption	You must apply by 3/1				

eligible for a Sr. Citizen exemption. You must apply by 3/1. For more information, call your assessor at 716/942-6016 Town Clerk/Tax Collector Office has been moved to the Front of the building. Please use front door.

Property description(s): 23 05 06

PENALTY SCHEDULE	Penalty/Interest	Amount	Total Due	TOTAL TAVECDIE
Due By: 01/31/2014	0.00	3,018.07	3,018.07	TOTAL TAXES DUE
02/28/2014	30.18	3,018.07	3,048.25	
03/31/2014	60.36	3,018.07	3,078.43	

\$3,018.07

Apply For Third Party Notification By: 11/30/2014

CHECK BOX [] AND RETURN ENTIRE BILL FOR RECEIPT

Bill No. 000229 2014 TOWN & COUNTY TAXES 042200 20.003-2-4.2 RECEIVER'S STUB Ashford Town of: Pay By: 01/31/2014 **Bank Code** 0.00 3.018.07 3.018.07 School: West Valley Central 02/28/2014 30.18 3,018.07 3,048.25 Property Address: 9789 Nys Rte 240 TOTAL TAXES DUE 03/31/2014 60.36 3,018.07 3,078.43 \$3,018.07

Conrad Robert C Conrad Esther 9789 Nys Rte 240 West Valley, NY 14171



* For Fiscal Year 01/01/2014 to 12/31/2014

* Warrant Date 12/11/2013

Bill No. Sequence No.

000230

199

Page No. 1 of 1

MAKE CHECKS PAYABLE TO:

Patricia R Dashnaw, Tax Coll PO Box 306

West Valley, NY 14171

716-942-6016 ext 8

TO PAY IN PERSON

Ashford Community Center 9377 Route 240 West Valley Jan Tu/Th 8-5 W 5-7 Sat 9-11

Feb Tu 8-2 Th 12-5 Mar Tu 8-2 Th 12-5

Conrad Robert P 9793 Rte 240

West Valley, NY 14171

SWIS S/B/L ADDRESS & LEGAL DESCRIPTION & CK DIGIT

20.003-2-3 042200 Address: Nys Rte 240 Town of: Ashford

School: West Valley Central

NYS Tax & Finance School District Code:

1,600

62.00

2.581

314 - Rural vac<10 Roll Sect. 1 **Parcel Dimensions:** 135.00 X 335.00

Account No. 0120

Bank Code

CNTY 19,991,024 **Estimated State Aid:**

TOWN 144,476

PROPERTY TAXPAYER'S BILL OF RIGHTS

The Total Assessed Value of this property is:

Town Clerk/Tax Collector Office has been moved to the

Front of the building. Please use front door.

The Uniform Percentage of Value used to establish assessments in your municipality was:

The assessor estimates the Full Market Value of this property as of July 1, 2012 was:

If you feel your assessment is too high, you have the right to seek a reduction in the future. For further information, please talk to your assessor or go to www.cattco.org/real_property. Please note that the period for filing complaints on the above assessment has passed.

Value Tax Purpose Full Value Estimate Value Exemption Exemption Tax Purpose Full Value Estimate

PROPERTY TAXES Taxing Purpose		Total Tax Levy	% Change From <u>Prior Year</u>	Taxable Assessed Value or Units	Rates per \$1000 or per Unit	Tax Amount
County Tax - 2014		1,022,579	5.0	1,600.00	13.406789	21.45
Medicaid		600,078	-2.0	1,600.00	7.867488	12.59
Town Tax - 2014		414,872	36.5	1,600.00	5.419489	8.67
West Valley Fire	TOTAL	167,093	0.0	1,600.00	2.094571	3.35
If 65 or over, and this is your primary residence, you may be						
eligible for a Sr. Citizen	exemption.	You must apply by 3/1.				
For more information, c	all your asses	sor at 716/942-6016				

Property description(s): 24 05 06

Total Due
46.06
46.52
46.98

TOTAL TAXES DUE

\$46.06

Apply For Third Party Notification By: 11/30/2014

CHECK BOX [] AND RETURN ENTIRE BILL FOR RECEIPT

Bill No. 000230 2014 TOWN & COUNTY TAXES RECEIVER'S STUB 042200 20.003-2-3 Ashford Town of: Pay By: 01/31/2014 **Bank Code** 0.00 46.06 46.06 School: West Valley Central 02/28/2014 0.46 46.06 46.52 Property Address: Nys Rte 240 TOTAL TAXES DUE 03/31/2014 0.92 46.06 46.98 \$46.06

Conrad Robert P 9793 Rte 240 West Valley, NY 14171



* For Fiscal Year 01/01/2014 to 12/31/2014

* Warrant Date 12/11/2013

Bill No. Sequence No.

000231

Page No.

200 1 of 1

MAKE CHECKS PAYABLE TO:

Patricia R Dashnaw, Tax Coll PO Box 306

West Valley, NY 14171 716-942-6016 ext 8

TO PAY IN PERSON

Ashford Community Center 9377 Route 240 West Valley Jan Tu/Th 8-5 W 5-7 Sat 9-11 Feb Tu 8-2 Th 12-5 Mar Tu 8-2 Th 12-5

Conrad Robert P 9793 Rte 240

West Valley, NY 14171

SWIS S/B/L ADDRESS & LEGAL DESCRIPTION & CK DIGIT

20.003-2-4.1 042200 Address: 9793 Nys Rte 240

Town of: Ashford

School: West Valley Central

NYS Tax & Finance School District Code:

89,200

62.00

143.871

210 - 1 Family Res Roll Sect. 1 **Parcel Dimensions:** 158.00 X 275.00

Account No. 0121

Bank Code

Estimated State Aid:

CNTY 19,991,024

TOWN 144,476

PROPERTY TAXPAYER'S BILL OF RIGHTS

The Total Assessed Value of this property is:

The Uniform Percentage of Value used to establish assessments in your municipality was: The assessor estimates the Full Market Value of this property as of July 1, 2012 was:

If you feel your assessment is too high, you have the right to seek a reduction in the future. For further information, please talk to your assessor or go to www.cattco.org/real_property. Please note that the period for filing complaints

on the above assessment has passed.

Town Clerk/Tax Collector Office has been moved to the

Front of the building. Please use front door.

Exemption	Value	Tax Purpose	Full Value Estimate	Exemption	Value	Tax Purpose	Full Value Estimate
Exchiption	v aruc	Tux Turpose	I dii value Estillate	Excliption	v aruc	Tax Turpose	Tull value Estillate

PROPERTY TAXES			% Change From	Taxable Assessed Value or Units	Rates per \$1000		
Taxing Purpose		Total Tax Levy	Prior Year		or per Unit	Tax Amount	
County Tax - 2014		1,022,579	5.0	89,200.00	13.406789	1,195.89	
Medicaid		600,078	-2.0	89,200.00	7.867488	701.78	
Town Tax - 2014		414,872	36.5	89,200.00	5.419489	483.42	
West Valley Light	TOTAL	9,239	0.0	89,200.00	.743235	66.30	
If 65 or over, and this is your primary residence, you may be							
eligible for a Sr. Citizen exemption. You must apply by 3/1.							
For more information,	call your ass	essor at 716/942-6016					

Property description(s): 23 05 06

PENALTY SCHEDULE	renaity/interest	Amount	Total Due	T
Due By: 01/31/2014	0.00	2,447.39	2,447.39	TC
02/28/2014	24.47	2,447.39	2,471.86	
03/31/2014	48.95	2,447.39	2,496.34	

OTAL TAXES DUE

\$2,447.39

Apply For Third Party Notification By: 11/30/2014

CHECK BOX [] AND RETURN ENTIRE BILL FOR RECEIPT

Bill No. 000231 2014 TOWN & COUNTY TAXES 042200 20.003-2-4.1 RECEIVER'S STUB Ashford Town of: Pay By: 01/31/2014 **Bank Code** 0.00 2,447.39 2,447.39 School: West Valley Central 02/28/2014 24.47 2,447.39 2,471.86 Property Address: 9793 Nys Rte 240 TOTAL TAXES DUE 03/31/2014 48.95 2,447.39 2,496.34 \$2,447.39

Conrad Robert P 9793 Rte 240 West Valley, NY 14171



* For Fiscal Year 01/01/2014 to 12/31/2014

* Warrant Date 12/11/2013

Bill No. Sequence No.

000232

Page No.

201 1 of 1

MAKE CHECKS PAYABLE TO:

Patricia R Dashnaw, Tax Coll

West Valley, NY 14171

716-942-6016 ext 8

PO Box 306

TO PAY IN PERSON

Ashford Community Center

9377 Route 240 West Valley

Feb Tu 8-2 Th 12-5

Mar Tu 8-2 Th 12-5

Jan Tu/Th 8-5 W 5-7 Sat 9-11

SWIS S/B/L ADDRESS & LEGAL DESCRIPTION & CK DIGIT 042200

> Address: 6189 Emerson Rd

11.003-1-31

Town of: Ashford

Griffith Institute School:

NYS Tax & Finance School District Code:

210 - 1 Family Res Roll Sect. 1 2.60

Parcel Acreage: Account No.

Bank Code

CNTY 19,991,024 **Estimated State Aid:** 58,400

62.00

94.194

TOWN 144,476

PROPERTY TAXPAYER'S BILL OF RIGHTS

Conrad Thomas E

6189 Emerson Rd West Valley, NY 14171

The Total Assessed Value of this property is:

The Uniform Percentage of Value used to establish assessments in your municipality was:

The assessor estimates the Full Market Value of this property as of July 1, 2012 was: If you feel your assessment is too high, you have the right to seek a reduction in the future. For further information,

please talk to your assessor or go to www.cattco.org/real_property. Please note that the period for filing complaints on the above assessment has passed.

Value Tax Purpose Full Value Estimate Value Exemption Exemption Tax Purpose Full Value Estimate

PROPERTY TAXES Taxing Purpose	Total Tax Levy	% Change From Prior Year	Taxable Assessed Value or Units	Rates per \$1000 or per Unit	Tax Amount
County Tax - 2014	1,022,579	5.0	58,400.00	13.406789	782.96
Medicaid	600,078	-2.0	58,400.00	7.867488	459.46
Town Tax - 2014	414,872	36.5	58,400.00	5.419489	316.50
West Valley Fire TOTAL	167,093	0.0	58,400.00	2.094571	122.32
If 65 or over, and this is your primar	y residence, you may be				
eligible for a Sr. Citizen exemption	You must apply by 3/1				

eligible for a Sr. Citizen exemption. You must apply by 3/1. For more information, call your assessor at 716/942-6016 Town Clerk/Tax Collector Office has been moved to the Front of the building. Please use front door.

Property description(s): 64 06 06

PENALTY SCHEDULE	Penalty/Interest	Amount	Total Due	TOTAL TAYED DIE
Due By: 01/31/2014	0.00	1,681.24	1,681.24	TOTAL TAXES DUE
02/28/2014	16.81	1,681.24	1,698.05	
03/31/2014	33.62	1,681.24	1,714.86	

\$1,681.24

Apply For Third Party Notification By: 11/30/2014

CHECK BOX [] AND RETURN ENTIRE BILL FOR RECEIPT

Bill No. 000232 2014 TOWN & COUNTY TAXES 042200 RECEIVER'S STUB 11.003-1-31 Ashford Town of: Pay By: 01/31/2014 **Bank Code** 0.00 1.681.24 1.681.24 School: Griffith Institute 02/28/2014 16.81 1,681.24 1,698.05 Property Address: TOTAL TAXES DUE 6189 Emerson Rd 03/31/2014 1.681.24 1,714.86 33.62 \$1,681.24

Conrad Thomas E 6189 Emerson Rd West Valley, NY 14171



* For Fiscal Year 01/01/2014 to 12/31/2014

* Warrant Date 12/11/2013

Bill No. Sequence No.

1.97

000233

202

Page No. 1 of 1

MAKE CHECKS PAYABLE TO:

Patricia R Dashnaw, Tax Coll PO Box 306

West Valley, NY 14171

716-942-6016 ext 8

TO PAY IN PERSON

Ashford Community Center 9377 Route 240 West Valley Jan Tu/Th 8-5 W 5-7 Sat 9-11

Feb Tu 8-2 Th 12-5 Mar Tu 8-2 Th 12-5

Cornell Douglas W 509 Hunter Rd Troy, ON Canada

SWIS S/B/L ADDRESS & LEGAL DESCRIPTION & CK DIGIT

28.004-2-26.2 042200 Address: 8887 Us Rte 219

Town of: Ashford

West Valley Central School:

NYS Tax & Finance School District Code:

35.500

62.00

57.258

210 - 1 Family Res Roll Sect. 1

Parcel Acreage: Account No.

Bank Code

Estimated State Aid:

CNTY 19,991,024

TOWN 144,476

PROPERTY TAXPAYER'S BILL OF RIGHTS

The Total Assessed Value of this property is:

The Uniform Percentage of Value used to establish assessments in your municipality was:

The assessor estimates the Full Market Value of this property as of July 1, 2012 was:

If you feel your assessment is too high, you have the right to seek a reduction in the future. For further information, please talk to your assessor or go to www.cattco.org/real_property. Please note that the period for filing complaints

on the above assessment has passed.

Value Tax Purpose Full Value Estimate Value Exemption Exemption Tax Purpose Full Value Estimate

PROPERTY TAXES Taxing Purpose	Total Tax Levy	% Change From <u>Prior Year</u>	Taxable Assessed Value or Units	Rates per \$1000 or per Unit	Tax Amount	
	1 022 570		25 500 00	12.40.7700	475.04	
County Tax - 2014	1,022,579	5.0	35,500.00	13.406789	475.94	
Medicaid	600,078	-2.0	35,500.00	7.867488	279.30	
Town Tax - 2014	414,872	36.5	35,500.00	5.419489	192.39	
West Valley Fire TOTAL	167,093	0.0	35,500.00	2.094571	74.36	
If 65 or over, and this is your primary residence, you may be						
eligible for a Sr. Citizen exemption. You must apply by 3/1.						

For more information, call your assessor at 716/942-6016 Town Clerk/Tax Collector Office has been moved to the Front of the building. Please use front door.

Property description(s): 44 05 06

PENALTY SCHEDULE	Penalty/Interest	Amount	Total Due	TOTAL TAVECDIE
Due By: 01/31/2014	0.00	1,021.99	1,021.99	TOTAL TAXES DUE
02/28/2014	10.22	1,021.99	1,032.21	
03/31/2014	20.44	1,021.99	1,042.43	

\$1,021.99

000233

\$1,021.99

Apply For Third Party Notification By: 11/30/2014

1,042.43

CHECK BOX [] AND RETURN ENTIRE BILL FOR RECEIPT

Bill No. 2014 TOWN & COUNTY TAXES 042200 28.004-2-26.2 RECEIVER'S STUB Ashford Town of: Pay By: 01/31/2014 **Bank Code** 0.00 1.021.99 1.021.99 School: West Valley Central 02/28/2014 10.22 1,021.99 1,032.21 Property Address: 8887 Us Rte 219 TOTAL TAXES DUE

03/31/2014

Cornell Douglas W 509 Hunter Rd Troy, ON Canada

1,021.99

20.44

* For Fiscal Year 01/01/2014 to 12/31/2014

* Warrant Date 12/11/2013

Bill No. Sequence No.

1.45

000234 203

Page No.

1 of 1

MAKE CHECKS PAYABLE TO:

Patricia R Dashnaw, Tax Coll PO Box 306

West Valley, NY 14171

716-942-6016 ext 8

TO PAY IN PERSON

Ashford Community Center 9377 Route 240 West Valley Jan Tu/Th 8-5 W 5-7 Sat 9-11 Feb Tu 8-2 Th 12-5 Mar Tu 8-2 Th 12-5

Cornell Robert 9601 Us Rte 219

SWIS S/B/L ADDRESS & LEGAL DESCRIPTION & CK DIGIT

19.004-1-20 042200

Address: 9601 Us Rte 219

Town of: Ashford

West Valley Central School:

NYS Tax & Finance School District Code:

210 - 1 Family Res Roll Sect. 1

Parcel Acreage:

Account No.

Bank Code

Estimated State Aid:

23,000

62.00

37.097

CNTY 19,991,024

TOWN 144,476

PROPERTY TAXPAYER'S BILL OF RIGHTS

West Valley, NY 14171

The Total Assessed Value of this property is:

The Uniform Percentage of Value used to establish assessments in your municipality was: The assessor estimates the Full Market Value of this property as of July 1, 2012 was:

If you feel your assessment is too high, you have the right to seek a reduction in the future. For further information, please talk to your assessor or go to www.cattco.org/real_property. Please note that the period for filing complaints on the above assessment has passed.

Value Tax Purpose Full Value Estimate Value Exemption Exemption Tax Purpose Full Value Estimate

PROPERTY TAXES		% Change From	Taxable Assessed Value or Units	Rates per \$1000	
Taxing Purpose	Total Tax Levy	Prior Year		or per Unit	Tax Amount
County Tax - 2014	1,022,579	5.0	23,000.00	13.406789	308.36
Medicaid	600,078	-2.0	23,000.00	7.867488	180.95
Town Tax - 2014	414,872	36.5	23,000.00	5.419489	124.65
West Valley Fire TO	OTAL 167,093	0.0	23,000.00	2.094571	48.18
If 65 or over, and this is your primary residence, you may be					
eligible for a Sr. Citizen exemption. You must apply by 3/1.					
For more information, call your assessor at 716/942-6016					
Town Clerk/Tax Collector	Office has been moved to the				

Property description(s): 63 05 06

Front of the building. Please use front door.

Penaity/Interest	<u>Amount</u>	<u> 1 otai Due</u>
0.00	662.14	662.14
6.62	662.14	668.76
13.24	662.14	675.38
	0.00 6.62	0.00 662.14 6.62 662.14

TOTAL TAXES DUE

\$662.14

Apply For Third Party Notification By: 11/30/2014

CHECK BOX [] AND RETURN ENTIRE BILL FOR RECEIPT

Bill No. 000234 2014 TOWN & COUNTY TAXES 042200 RECEIVER'S STUB 19.004-1-20 Ashford Town of: Pay By: 01/31/2014 **Bank Code** 0.00 662.14 662.14 School: West Valley Central 02/28/2014 6.62 662.14 668.76 Property Address: 9601 Us Rte 219 TOTAL TAXES DUE 03/31/2014 662.14 675.38 13.24 \$662.14

Cornell Robert 9601 Us Rte 219 West Valley, NY 14171



* For Fiscal Year 01/01/2014 to 12/31/2014

* Warrant Date 12/11/2013

Bill No. Sequence No.

000235

Page No.

204 1 of 1

MAKE CHECKS PAYABLE TO:

Patricia R Dashnaw, Tax Coll

PO Box 306

West Valley, NY 14171

716-942-6016 ext 8

TO PAY IN PERSON

Ashford Community Center 9377 Route 240 West Valley Jan Tu/Th 8-5 W 5-7 Sat 9-11

Feb Tu 8-2 Th 12-5 Mar Tu 8-2 Th 12-5

Cornerstone Homes Inc 11801 Harrington Dr Corning, NY 14830

SWIS S/B/L ADDRESS & LEGAL DESCRIPTION & CK DIGIT

29.007-3-6 042200

Address: 9439 Nys Rte 240

Town of: Ashford

School: West Valley Central

Value

NYS Tax & Finance School District Code:

67,000

62.00

210 - 1 Family Res Roll Sect. 1 80.00 X 178.00

Parcel Dimensions: Account No.

Bank Code

CNTY 19,991,024 **Estimated State Aid:**

Tax Purpose

TOWN 144,476

Full Value Estimate

PROPERTY TAXPAYER'S BILL OF RIGHTS

The Total Assessed Value of this property is:

The Uniform Percentage of Value used to establish assessments in your municipality was:

Full Value Estimate

The assessor estimates the Full Market Value of this property as of July 1, 2012 was: 108.065

If you feel your assessment is too high, you have the right to seek a reduction in the future. For further information, please talk to your assessor or go to www.cattco.org/real_property. Please note that the period for filing complaints on the above assessment has passed.

Value Tax Purpose Exemption

PROPERTY TAXES		% Change From	Taxable Assessed Value or Units	Rates per \$1000	
Taxing Purpose	Total Tax Levy	Prior Year	Taxable Assessed value of Chies	or per Unit	Tax Amount
County Tax - 2014	1,022,579	5.0	67,000.00	13.406789	898.25
Medicaid	600,078	-2.0	67,000.00	7.867488	527.12
Town Tax - 2014	414,872	36.5	67,000.00	5.419489	363.11
School Relevy					2,051.40
West Valley Fire TOTAL	167,093	0.0	67,000.00	2.094571	140.34
West Valley Light TOTAL	9,239	0.0	67,000.00	.743235	49.80

If 65 or over, and this is your primary residence, you may be eligible for a Sr. Citizen exemption. You must apply by 3/1. For more information, call your assessor at 716/942-6016

Town Clerk/Tax Collector Office has been moved to the

Front of the building. Please use front door.

West Valley Light

Property description(s): 22 05 06 L/C BRAYMILLER/LUX

PENALTY SCHEDULE	Penalty/Interest	Amount	Total Due
Due By: 01/31/2014	0.00	4,030.02	4,030.02
02/28/2014	40.30	4,030.02	4,070.32
03/31/2014	80.60	4.030.02	4.110.62

TOTAL TAXES DUE

Exemption

\$4,030.02

Apply For Third Party Notification By: 11/30/2014

4,110.62

CHECK BOX [] AND RETURN ENTIRE BILL FOR RECEIPT

2014 TOWN & COUNTY TAXES RECEIVER'S STUB

03/31/2014

Pay By: 01/31/2014 **Bank Code** 0.00 4,030.02 4.030.02 02/28/2014 40.30 4,030.02 4,070.32

80.60

TOTAL TAXES DUE

Bill No.

042200

\$4,030.02

000235

29.007-3-6

Cornerstone Homes Inc 11801 Harrington Dr Corning, NY 14830

Town of:

School:

Property Address:

Ashford

West Valley Central

9439 Nys Rte 240



4,030.02

* For Fiscal Year 01/01/2014 to 12/31/2014

* Warrant Date 12/11/2013

Bill No. Sequence No.

11.10

000236 205

Page No.

1 of 1

MAKE CHECKS PAYABLE TO:

Patricia R Dashnaw, Tax Coll PO Box 306

West Valley, NY 14171

716-942-6016 ext 8

TO PAY IN PERSON

Ashford Community Center 9377 Route 240 West Valley Jan Tu/Th 8-5 W 5-7 Sat 9-11 Feb Tu 8-2 Th 12-5

Mar Tu 8-2 Th 12-5

Cortright Barbara L 9152 Us Rte 219 West Valley, NY 14171

SWIS S/B/L ADDRESS & LEGAL DESCRIPTION & CK DIGIT

28.002-1-16.2 042200 Address: 9152 Us Rte 219

Town of: Ashford

West Valley Central School:

NYS Tax & Finance School District Code:

53,300

62.00

85.968

270 - Mfg housing Roll Sect. 1

Parcel Acreage:

Account No.

Bank Code

Estimated State Aid:

CNTY 19,991,024

TOWN 144,476

PROPERTY TAXPAYER'S BILL OF RIGHTS

The Total Assessed Value of this property is:

The Uniform Percentage of Value used to establish assessments in your municipality was:

The assessor estimates the Full Market Value of this property as of July 1, 2012 was:

If you feel your assessment is too high, you have the right to seek a reduction in the future. For further information,

please talk to your assessor or go to www.cattco.org/real_property. Please note that the period for filing complaints on the above assessment has passed.

Value Tax Purpose Full Value Estimate Value Exemption Exemption Tax Purpose Full Value Estimate

PROPERTY TAXE Taxing Purpose	E <u>S</u>	Total Tax Levy	% Change From <u>Prior Year</u>	Taxable Assessed Value or Units	Rates per \$1000 or per Unit	Tax Amount
County Tax - 2014		1,022,579	5.0	53,300.00	13.406789	714.58
Medicaid		600,078	-2.0	53,300.00	7.867488	419.34
Town Tax - 2014		414,872	36.5	53,300.00	5.419489	288.86
West Valley Fire	TOTAL	167,093	0.0	53,300.00	2.094571	111.64
Ashford Light	TOTAL	2,311	0.0	53,300.00	.560332	29.87
If 65 or over, and thi	s is your prima	ry residence, you may be				

eligible for a Sr. Citizen exemption. You must apply by 3/1. For more information, call your assessor at 716/942-6016 Town Clerk/Tax Collector Office has been moved to the Front of the building. Please use front door.

Property description(s): 53/54 05 06

PENALTY SCHEDULE	Penalty/Interest	Amount	Total Due	,	
Due By: 01/31/2014	0.00	1,564.29	1,564.29		
02/28/2014	15.64	1,564.29	1,579.93		
03/31/2014	31.29	1,564.29	1,595.58		

TOTAL TAXES DUE

\$1,564.29

000236

Apply For Third Party Notification By: 11/30/2014

CHECK BOX [] AND RETURN ENTIRE BILL FOR RECEIPT

2014 TOWN & COUNTY TAXES RECEIVER'S STUB

Pay By: 01/31/2014 0.00 1.564.29 1,564.29 02/28/2014 15.64 1,564.29 1,579.93 03/31/2014 31.29 1,564.29 1,595.58

TOTAL TAXES DUE \$1,564.29

042200 28.002-1-16.2

Bill No.

Bank Code

Cortright Barbara L 9152 Us Rte 219 West Valley, NY 14171

Town of:

School:

Property Address:

Ashford

West Valley Central

9152 Us Rte 219



* For Fiscal Year 01/01/2014 to 12/31/2014

* Warrant Date 12/11/2013

Bill No. Sequence No.

000237

Page No.

206 1 of 1

MAKE CHECKS PAYABLE TO:

Patricia R Dashnaw, Tax Coll PO Box 306

West Valley, NY 14171

716-942-6016 ext 8

TO PAY IN PERSON

Ashford Community Center 9377 Route 240 West Valley Jan Tu/Th 8-5 W 5-7 Sat 9-11 Feb Tu 8-2 Th 12-5

Mar Tu 8-2 Th 12-5

Costa Francesco PO Box 116

West Valley, NY 14171

SWIS S/B/L ADDRESS & LEGAL DESCRIPTION & CK DIGIT

042200 29.011-2-31

Address: 9270 Nys Rte 240

Town of: Ashford

School: West Valley Central

NYS Tax & Finance School District Code:

91.100

62.00

146,935

483 - Converted Re Roll Sect. 1 **Parcel Dimensions:** 98.00 X 70.00

Account No.

Bank Code

Estimated State Aid:

CNTY 19,991,024

TOWN 144,476

PROPERTY TAXPAYER'S BILL OF RIGHTS

The Total Assessed Value of this property is:

The Uniform Percentage of Value used to establish assessments in your municipality was:

The assessor estimates the Full Market Value of this property as of July 1, 2012 was:

If you feel your assessment is too high, you have the right to seek a reduction in the future. For further information, please talk to your assessor or go to www.cattco.org/real_property. Please note that the period for filing complaints on the above assessment has passed.

Exemption	<u>Value</u> <u>Tax Purpose</u>	Full Value Estimate	<u>Exemption</u>	<u>Value</u> <u>Tax Purpose</u>	Full Value Estimate
Aged C/t/s	45,550 COUNTY	73,468	Aged C/t/s	45,550 TOWN	73,468

PROPERTY TAXES Taxing Purpose	Total Tax Levy	% Change From <u>Prior Year</u>	Taxable Assessed Value or Units	Rates per \$1000 or per Unit	Tax Amount	
County Tax - 2014	1,022,579	5.0	45,550.00	13.406789	610.68	
Medicaid	600,078	-2.0	45,550.00	7.867488	358.36	
Town Tax - 2014	414,872	36.5	45,550.00	5.419489	246.86	
West Valley Fire TOTA	AL 167,093	0.0	91,100.00	2.094571	190.82	
West Valley Light TOTA	AL 9,239	0.0	91,100.00	.743235	67.71	
If 65 or over, and this is your primary residence, you may be						
eligible for a Sr. Citizen exemption. You must apply by 3/1.						
For more information, call your assessor at 716/942-6016						

Property description(s): 14 05 06

Town Clerk/Tax Collector Office has been moved to the

Front of the building. Please use front door.

PENALTY SCHEDULE	Penaity/Interest	Amount	<u> 1 otal Due</u>
Due By: 01/31/2014	0.00	1,474.43	1,474.43
02/28/2014	14.74	1,474.43	1,489.17
03/31/2014	29.49	1,474.43	1,503.92
03/31/2014	29.49	1,474.43	1,503.9

TOTAL TAXES DUE

\$1,474.43

Apply For Third Party Notification By: 11/30/2014

CHECK BOX [] AND RETURN ENTIRE BILL FOR RECEIPT

Bill No. 000237 2014 TOWN & COUNTY TAXES 042200 RECEIVER'S STUB 29.011-2-31 Ashford Town of: Pay By: 01/31/2014 **Bank Code** 0.00 1,474,43 1,474,43 School: West Valley Central 02/28/2014 14.74 1,474.43 1,489.17 Property Address: 9270 Nys Rte 240 TOTAL TAXES DUE 03/31/2014 29.49 1,474.43 1,503.92 \$1,474.43

Costa Francesco PO Box 116 West Valley, NY 14171



* For Fiscal Year 01/01/2014 to 12/31/2014

* Warrant Date 12/11/2013

Bill No. Sequence No.

000238

Page No.

207 1 of 1

MAKE CHECKS PAYABLE TO:

Patricia R Dashnaw, Tax Coll PO Box 306

West Valley, NY 14171

716-942-6016 ext 8

TO PAY IN PERSON

Ashford Community Center 9377 Route 240 West Valley Jan Tu/Th 8-5 W 5-7 Sat 9-11

Feb Tu 8-2 Th 12-5 Mar Tu 8-2 Th 12-5

Costa Francesco 9308 Nys Rte 240 West Valley, NY 14171 SWIS S/B/L ADDRESS & LEGAL DESCRIPTION & CK DIGIT

29.011-2-32 042200 Address: Nys Rte 240 Town of: Ashford

School: West Valley Central

NYS Tax & Finance School District Code:

1.100

62.00

1,774

314 - Rural vac<10 Roll Sect. 1 **Parcel Dimensions:** 33.50 X 66.00

Account No.

Estimated State Aid:

Bank Code

CNTY 19,991,024

TOWN 144,476

PROPERTY TAXPAYER'S BILL OF RIGHTS

The Total Assessed Value of this property is:

For more information, call your assessor at 716/942-6016 Town Clerk/Tax Collector Office has been moved to the

The Uniform Percentage of Value used to establish assessments in your municipality was:

The assessor estimates the Full Market Value of this property as of July 1, 2012 was:

If you feel your assessment is too high, you have the right to seek a reduction in the future. For further information, please talk to your assessor or go to www.cattco.org/real_property. Please note that the period for filing complaints on the above assessment has passed.

Value Tax Purpose Full Value Estimate Value Exemption Exemption Tax Purpose Full Value Estimate

PROPERTY TAXES		% Change From	Taxable Assessed Value or Units	Rates per \$1000	
Taxing Purpose	Total Tax Levy	Prior Year		or per Unit	Tax Amount
County Tax - 2014	1,022,579	5.0	1,100.00	13.406789	14.75
Medicaid	600,078	-2.0	1,100.00	7.867488	8.65
Town Tax - 2014	414,872	36.5	1,100.00	5.419489	5.96
West Valley Fire TOTAL	167,093	0.0	1,100.00	2.094571	2.30
West Valley Light TOTAL	9,239	0.0	1,100.00	.743235	0.82
If 65 or over, and this is your pri	mary residence, you may be				
eligible for a Sr. Citizen exempti	on. You must apply by 3/1.				

Property description(s): 14 06 05

Front of the building. Please use front door.

PENALTY SCHEDULE	Penalty/Interest	Amount	Total Due
Due By: 01/31/2014	0.00	32.48	32.48
02/28/2014	0.32	32.48	32.80
03/31/2014	0.65	32.48	33.13

TOTAL TAXES DUE

\$32,48

Apply For Third Party Notification By: 11/30/2014

CHECK BOX [] AND RETURN ENTIRE BILL FOR RECEIPT

Bill No. 2014 TOWN & COUNTY TAXES 000238 042200 RECEIVER'S STUB 29.011-2-32 Ashford Town of: Pay By: 01/31/2014 Bank Code 0.00 32.48 32.48 School: West Valley Central 02/28/2014 0.32 32.48 32.80 Property Address: Nys Rte 240 TOTAL TAXES DUE 03/31/2014 32.48 33.13 0.65 \$32.48

Costa Francesco 9308 Nys Rte 240 West Valley, NY 14171



* For Fiscal Year 01/01/2014 to 12/31/2014

* Warrant Date 12/11/2013

Bill No.

000239 208

Roll Sect. 1

Sequence No. Page No. 1 of 2

MAKE CHECKS PAYABLE TO:

Patricia R Dashnaw, Tax Coll PO Box 306

West Valley, NY 14171

716-942-6016 ext 8

TO PAY IN PERSON

Ashford Community Center 9377 Route 240 West Valley Jan Tu/Th 8-5 W 5-7 Sat 9-11

Feb Tu 8-2 Th 12-5 Mar Tu 8-2 Th 12-5

Costa Joseph Hatch Brenda PO Box 116

West Valley, NY 14171

SWIS S/B/L ADDRESS & LEGAL DESCRIPTION & CK DIGIT

29.011-2-37 042200

Address: 9308 Nys Rte 240

Town of: Ashford

School: West Valley Central

NYS Tax & Finance School District Code:

482 - Det row bldg

102,200

164.839

62.00

Parcel Acreage:

Account No.

Estimated State Aid:

Bank Code

CNTY 19,991,024

2.25

TOWN 144,476

PROPERTY TAXPAYER'S BILL OF RIGHTS

The Total Assessed Value of this property is:

The Uniform Percentage of Value used to establish assessments in your municipality was:

The assessor estimates the Full Market Value of this property as of July 1, 2012 was:

If you feel your assessment is too high, you have the right to seek a reduction in the future. For further information, please talk to your assessor or go to www.cattco.org/real_property. Please note that the period for filing complaints

on the above assessment has passed.

Value Tax Purpose Full Value Estimate Value Exemption Exemption Tax Purpose Full Value Estimate

PROPERTY TAXES <u>Taxing Purpose</u>	<u>S</u>	Total Tax Levy	% Change From <u>Prior Year</u>	Taxable Assessed Value or Units	Rates per \$1000 or per Unit	Tax Amount
County Tax - 2014		1,022,579	5.0	102,200.00	13.406789	1,370.17
Medicaid		600,078	-2.0	102,200.00	7.867488	804.06
Town Tax - 2014		414,872	36.5	102,200.00	5.419489	553.87
School Relevy						4,329.47
West Valley Fire	TOTAL	167,093	0.0	102,200.00	2.094571	214.07
West Valley Light	TOTAL	9,239	0.0	102,200.00	.743235	75.96

If 65 or over, and this is your primary residence, you may be eligible for a Sr. Citizen exemption. You must apply by 3/1. For more information, call your assessor at 716/942-6016

Town Clerk/Tax Collector Office has been moved to the

Front of the building. Please use front door.

Taxes from one or more prior levies remain due and owing as of 12/10/12. For payment information contact the County Treasurers

Property description(s): 14 05 06

PENALTY SCHEDULE Penalty/Interest

Amount

Total Due

Due By:

Apply For Third Party Notification By: 11/30/2014

CHECK BOX [] AND RETURN ENTIRE BILL FOR RECEIPT

2014 TOWN & COUNTY TAXES RECEIVER'S STUB

Ashford Town of: School:

West Valley Central 9308 Nys Rte 240

Pay By:

Bill No. 000239 042200 29.011-2-37

Bank Code

TOTAL TAXES DUE \$7,347.60

** Prior Taxes Due **

Costa Joseph Hatch Brenda PO Box 116 West Valley, NY 14171

Property Address:



* For Fiscal Year 01/01/2014 to 12/31/2014

* Warrant Date 12/11/2013

Bill No. Sequence No.

2.25

000239 209 2 of 2

Roll Sect. 1

Page No.

MAKE CHECKS PAYABLE TO:

Patricia R Dashnaw, Tax Coll

PO Box 306

West Valley, NY 14171

716-942-6016 ext 8

TO PAY IN PERSON

Ashford Community Center 9377 Route 240 West Valley Jan Tu/Th 8-5 W 5-7 Sat 9-11

Feb Tu 8-2 Th 12-5 Mar Tu 8-2 Th 12-5

Costa Joseph Hatch Brenda PO Box 116

West Valley, NY 14171

SWIS S/B/L ADDRESS & LEGAL DESCRIPTION & CK DIGIT

29.011-2-37 042200

Address: 9308 Nys Rte 240

Town of: Ashford

School: West Valley Central

NYS Tax & Finance School District Code:

482 - Det row bldg

Parcel Acreage:

Account No.

Bank Code

CNTY 19,991,024 **Estimated State Aid:**

102,200

164.839

62.00

TOWN 144,476

PROPERTY TAXPAYER'S BILL OF RIGHTS

The Total Assessed Value of this property is:

The Uniform Percentage of Value used to establish assessments in your municipality was: The assessor estimates the Full Market Value of this property as of July 1, 2012 was:

If you feel your assessment is too high, you have the right to seek a reduction in the future. For further information, please talk to your assessor or go to www.cattco.org/real_property. Please note that the period for filing complaints

on the above assessment has passed.

Value Tax Purpose Full Value Estimate Value Exemption Exemption Tax Purpose Full Value Estimate

PROPERTY TAXES

Taxing Purpose Total Tax Levy % Change From **Prior Year**

Taxable Assessed Value or Units

Rates per \$1000 or per Unit

Tax Amount

Property description(s): 14 05 06

PENALTY SCHEDULE	Penalty/Interest	<u>Amount</u>	Total Due
Due By: 01/31/2014	0.00	7,347.60	7,347.60
02/28/2014	73.48	7,347.60	7,421.08
03/31/2014	146.95	7,347.60	7,494.55

TOTAL TAXES DUE

\$7,347.60

Apply For Third Party Notification By: 11/30/2014

CHECK BOX [] AND RETURN ENTIRE BILL FOR RECEIPT

2014 TOWN & COUNTY TAXES RECEIVER'S STUB

Pay By: 01/31/2014

02/28/2014 03/31/2014

0.00 7,347.60 73.48 7,347.60 146.95 7,347.60 7,347.60 7,421.08 7,494.55

Bill No. 000239 042200 29.011-2-37

Bank Code

TOTAL TAXES DUE \$7,347.60

** Prior Taxes Due **

Costa Joseph Hatch Brenda PO Box 116 West Valley, NY 14171

Town of:

School:

Property Address:

Ashford

West Valley Central

9308 Nys Rte 240



* For Fiscal Year 01/01/2014 to 12/31/2014

MAKE CHECKS PAYABLE TO:

Patricia R Dashnaw, Tax Coll

West Valley, NY 14171

716-942-6016 ext 8

PO Box 306

* Warrant Date 12/11/2013

Ashford Community Center

9377 Route 240 West Valley

Feb Tu 8-2 Th 12-5

Mar Tu 8-2 Th 12-5

Jan Tu/Th 8-5 W 5-7 Sat 9-11

Bill No. Sequence No. Page No.

0.33

000240 210

210 1 of 1

TO PAY IN PERSON SWIS S/B/L ADDRESS & LEGAL DESCRIPTION & CK DIGIT

042200 29.011-2-34

Address: 9284 Nys Rte 240

Town of: Ashford

School: West Valley Central

NYS Tax & Finance School District Code: 314 - Rural vac<10 Roll Sect. 1

3,600

62.00

5,806

Parcel Acreage:

Account No. 0394

Estimated State Aid:

Bank Code

CNTY 19,991,024

TOWN 144,476

West Valley, NY 14171

PROPERTY TAXPAYER'S BILL OF RIGHTS

Costa Joseph F

PO Box 116

The Total Assessed Value of this property is:

The **Uniform Percentage of Value** used to establish assessments in your municipality was:

The assessor estimates the **Full Market Value** of this property **as of July 1, 2012 was:**

If you feel your assessment is too high, you have the right to seek a reduction in the future. For further information,

please talk to your assessment is too high, you have the right to seek a reduction in the future. For further information, please talk to your assessor or go to www.cattco.org/real_property. Please note that the period for filing complaints on the above assessment has passed.

<u>Exemption</u> <u>Value</u> <u>Tax Purpose</u> <u>Full Value Estimate</u> <u>Exemption</u> <u>Value</u> <u>Tax Purpose</u> <u>Full Value Estimate</u>

PROPERTY TAXES Taxing Purpose	Total Tax Levy	% Change From <u>Prior Year</u>	Taxable Assessed Value or Units	Rates per \$1000 or per Unit	Tax Amount
County Tax - 2014	1,022,579	5.0	3,600.00	13.406789	48.26
Medicaid	600,078	-2.0	3,600.00	7.867488	28.32
Town Tax - 2014	414,872	36.5	3,600.00	5.419489	19.51
School Relevy					152.51
West Valley Fire TOTAL	167,093	0.0	3,600.00	2.094571	7.54
West Valley Light TOTAL	9,239	0.0	3,600.00	.743235	2.68
If 65 or over, and this is your pr	rimary residence, you may be				
eligible for a Sr. Citizen exemp	tion. You must apply by 3/1.				

If 65 or over, and this is your primary residence, you may be eligible for a Sr. Citizen exemption. You must apply by 3/1 For more information, call your assessor at 716/942-6016 Town Clerk/Tax Collector Office has been moved to the

Front of the building. Please use front door.

Property description(s): 14 -05 -06

PENALTY SCHEDULE	Penalty/Interest	<u>Amount</u>	Total Due	TOTAL TAVECDIE
Due By: 01/31/2014	0.00	258.82	258.82	TOTAL TAXES DUE
02/28/2014	2.59	258.82	261.41	
03/31/2014	5.18	258.82	264.00	

\$258.82

Apply For Third Party Notification By: 11/30/2014

Taxes paid by _____CA CH

CHECK BOX [] AND RETURN ENTIRE BILL FOR RECEIPT

Bill No. 000240 2014 TOWN & COUNTY TAXES 042200 RECEIVER'S STUB 29.011-2-34 Ashford Town of: Pay By: 01/31/2014 **Bank Code** 0.00 258.82 258.82 School: West Valley Central 02/28/2014 2.59 258.82 261.41 Property Address: 9284 Nys Rte 240 TOTAL TAXES DUE 03/31/2014 258.82 264.00 5.18 \$258.82

Costa Joseph F PO Box 116 West Valley, NY 14171



* For Fiscal Year 01/01/2014 to 12/31/2014

* Warrant Date 12/11/2013

Bill No. Sequence No.

000241 211

Page No.

1 of 1

MAKE CHECKS PAYABLE TO:

Patricia R Dashnaw, Tax Coll PO Box 306

West Valley, NY 14171

716-942-6016 ext 8

TO PAY IN PERSON

Ashford Community Center 9377 Route 240 West Valley Jan Tu/Th 8-5 W 5-7 Sat 9-11

Feb Tu 8-2 Th 12-5 Mar Tu 8-2 Th 12-5

Costa Joseph F Hatch Brenda L PO Box 116

West Valley, NY 14171-0116

SWIS S/B/L ADDRESS & LEGAL DESCRIPTION & CK DIGIT

042200 29.011-2-36

Address: 9272 Nys Rte 240

Town of: Ashford

School: West Valley Central

NYS Tax & Finance School District Code:

2,800

62.00

4.516

312 - Vac w/imprv Roll Sect. 1 **Parcel Dimensions:** 100.00 X 108.75

Account No.

Bank Code

Estimated State Aid:

CNTY 19,991,024

TOWN 144,476

PROPERTY TAXPAYER'S BILL OF RIGHTS

The Total Assessed Value of this property is:

The Uniform Percentage of Value used to establish assessments in your municipality was: The assessor estimates the Full Market Value of this property as of July 1, 2012 was:

If you feel your assessment is too high, you have the right to seek a reduction in the future. For further information, please talk to your assessor or go to www.cattco.org/real_property. Please note that the period for filing complaints

on the above assessment has passed.

Town Clerk/Tax Collector Office has been moved to the

Exemption	Value Tax Purpose	Full Value Estimate	Exemption	Value	Tax Purpose	Full Value Estimate

PROPERTY TAXES Taxing Purpose	<u>S</u>	Total Tax Levy	% Change From <u>Prior Year</u>	Taxable Assessed Value or Units	Rates per \$1000 or per Unit	Tax Amount
County Tax - 2014		1,022,579	5.0	2,800.00	13.406789	37.54
Medicaid		600,078	-2.0	2,800.00	7.867488	22.03
Town Tax - 2014		414,872	36.5	2,800.00	5.419489	15.17
School Relevy						118.62
West Valley Fire	TOTAL	167,093	0.0	2,800.00	2.094571	5.86
West Valley Light	TOTAL	9,239	0.0	2,800.00	.743235	2.08
If 65 or over, and this is your primary residence, you may be						
eligible for a Sr. Citizen exemption. You must apply by 3/1.						
For more information, call your assessor at 716/942-6016						

Property description(s): 14 05 06

Front of the building. Please use front door.

PENALTY SCHEDULE	Penalty/Interest	Amount	Total Due	TOTA
Due By: 01/31/2014	0.00	201.30	201.30	TOTA
02/28/2014	2.01	201.30	203.31	
03/31/2014	4.03	201.30	205.33	

AL TAXES DUE

\$201.30

Apply For Third Party Notification By: 11/30/2014

CHECK BOX [] AND RETURN ENTIRE BILL FOR RECEIPT

Bill No. 000241 2014 TOWN & COUNTY TAXES 042200 29.011-2-36 RECEIVER'S STUB Ashford Town of: 201.30 Bank Code Pay By: 01/31/2014 0.00 201.30 School: West Valley Central 02/28/2014 2.01 201.30 203.31 Property Address: 9272 Nys Rte 240 TOTAL TAXES DUE 03/31/2014 201.30 205.33 4.03 \$201.30

Costa Joseph F Hatch Brenda L PO Box 116 West Valley, NY 14171-0116



* For Fiscal Year 01/01/2014 to 12/31/2014

* Warrant Date 12/11/2013

Bill No. Sequence No.

3.10

000242 212

Page No. 1 of 1

MAKE CHECKS PAYABLE TO:

TO PAY IN PERSON

Patricia R Dashnaw, Tax Coll PO Box 306

West Valley, NY 14171

716-942-6016 ext 8

Ashford Community Center 9377 Route 240 West Valley Jan Tu/Th 8-5 W 5-7 Sat 9-11 Feb Tu 8-2 Th 12-5

Mar Tu 8-2 Th 12-5

Cottage Industires Realty LLC

6763 Schwartz Rd West Valley, NY 14171 SWIS S/B/L ADDRESS & LEGAL DESCRIPTION & CK DIGIT

10.003-2-16.1 042200

Address: 7020 Henrietta Rd

Town of: Ashford

Griffith Institute **School:**

NYS Tax & Finance School District Code:

330,000

62.00

532,258

710 - Manufacture Roll Sect. 1

Parcel Acreage:

Account No.

Bank Code

Estimated State Aid:

CNTY 19,991,024

TOWN 144,476

PROPERTY TAXPAYER'S BILL OF RIGHTS

The Total Assessed Value of this property is:

The Uniform Percentage of Value used to establish assessments in your municipality was: The assessor estimates the Full Market Value of this property as of July 1, 2012 was:

If you feel your assessment is too high, you have the right to seek a reduction in the future. For further information, please talk to your assessor or go to www.cattco.org/real_property. Please note that the period for filing complaints on the above assessment has passed.

Value Tax Purpose Full Value Estimate Value Exemption Exemption Tax Purpose Full Value Estimate

PROPERTY TAXE Taxing Purpose	<u>S</u>	Total Tax Levy	% Change From Prior Year	Taxable Assessed Value or Units	Rates per \$1000 or per Unit	Tax Amount
G . T . 2014		1 000 570		220 000 00	12.40.6700	1 121 21
County Tax - 2014		1,022,579	5.0	330,000.00	13.406789	4,424.24
Medicaid		600,078	-2.0	330,000.00	7.867488	2,596.27
Town Tax - 2014		414,872	36.5	330,000.00	5.419489	1,788.43
West Valley Fire	TOTAL	167,093	0.0	330,000.00	2.094571	691.21
If 65 or over, and this is your primary residence, you may be						

eligible for a Sr. Citizen exemption. You must apply by 3/1. For more information, call your assessor at 716/942-6016 Town Clerk/Tax Collector Office has been moved to the Front of the building. Please use front door.

Property description(s): 53 06 07

PENALTY SCHEDULE	Penalty/Interest	Amount	Total Due	
Due By: 01/31/2014	0.00	9,500.15	9,500.15	
02/28/2014	95.00	9,500.15	9,595.15	
03/31/2014	190.00	9,500.15	9,690.15	

TOTAL TAXES DUE

\$9,500.15

Apply For Third Party Notification By: 11/30/2014

CHECK BOX [] AND RETURN ENTIRE BILL FOR RECEIPT

2014 TOWN & COUNTY TAXES

RECEIVER'S STUB Pay By: 01/31/2014 0.00

02/28/2014

03/31/2014

9,500.15 9,500.15 95.00 9,500.15 9,595.15 190.00 9,500.15 9,690.15

042200 10.003-2-16.1

Bank Code

Bill No.

TOTAL TAXES DUE

\$9,500.15

000242

Cottage Industires Realty LLC 6763 Schwartz Rd West Valley, NY 14171

Town of:

School:

Property Address:

Ashford

Griffith Institute

7020 Henrietta Rd



* For Fiscal Year 01/01/2014 to 12/31/2014

* Warrant Date 12/11/2013

Bill No. Sequence No.

000243

Page No.

213 1 of 1

MAKE CHECKS PAYABLE TO:

Patricia R Dashnaw, Tax Coll PO Box 306

West Valley, NY 14171 716-942-6016 ext 8

TO PAY IN PERSON

Ashford Community Center 9377 Route 240 West Valley Jan Tu/Th 8-5 W 5-7 Sat 9-11 Feb Tu 8-2 Th 12-5

Mar Tu 8-2 Th 12-5

Cottage Industries Realty LLC

6763 Schwartz Rd West Valley, NY 14171

SWIS S/B/L ADDRESS & LEGAL DESCRIPTION & CK DIGIT

10.003-2-15.3 042200 Address: Henrietta Rd Town of: Ashford

Griffith Institute School:

NYS Tax & Finance School District Code:

4,200

62.00

6,774

330 - Vacant comm Roll Sect. 1

10.95

Parcel Acreage:

Account No. 1302

Estimated State Aid:

Bank Code

CNTY 19,991,024

TOWN 144,476

PROPERTY TAXPAYER'S BILL OF RIGHTS

The Total Assessed Value of this property is:

Town Clerk/Tax Collector Office has been moved to the

Front of the building. Please use front door.

The Uniform Percentage of Value used to establish assessments in your municipality was:

The assessor estimates the Full Market Value of this property as of July 1, 2012 was:

If you feel your assessment is too high, you have the right to seek a reduction in the future. For further information, please talk to your assessor or go to www.cattco.org/real_property. Please note that the period for filing complaints on the above assessment has passed.

Value Tax Purpose Full Value Estimate Value Exemption Exemption Tax Purpose Full Value Estimate

PROPERTY TAXES Taxing Purpose	<u>To</u>	tal Tax Levy	% Change From <u>Prior Year</u>	Taxable Assessed Value or Units	Rates per \$1000 or per Unit	Tax Amount
County Tax - 2014		1,022,579	5.0	4,200.00	13.406789	56.31
Medicaid		600,078	-2.0	4,200.00	7.867488	33.04
Town Tax - 2014		414,872	36.5	4,200.00	5.419489	22.76
West Valley Fire To	OTAL	167,093	0.0	4,200.00	2.094571	8.80
If 65 or over, and this is your primary residence, you may be						
eligible for a Sr. Citizen exemption. You must apply by 3/1.						
For more information, call your assessor at 716/942-6016						

Property description(s): 53 06 07

Penaity/Interest	Amount	<u> 1 otai Due</u>
0.00	120.91	120.91
1.21	120.91	122.12
2.42	120.91	123.33
	0.00 1.21	0.00 120.91 1.21 120.91

TOTAL TAXES DUE

\$120.91

Apply For Third Party Notification By: 11/30/2014

CHECK BOX [] AND RETURN ENTIRE BILL FOR RECEIPT

Bill No. 000243 2014 TOWN & COUNTY TAXES 042200 10.003-2-15.3 RECEIVER'S STUB Ashford Town of: Pay By: 01/31/2014 **Bank Code** 0.00 120.91 120.91 School: Griffith Institute 02/28/2014 1.21 120.91 122.12 Property Address: Henrietta Rd TOTAL TAXES DUE 03/31/2014 120.91 123.33 2.42 \$120.91

Cottage Industries Realty LLC 6763 Schwartz Rd West Valley, NY 14171



* For Fiscal Year 01/01/2014 to 12/31/2014

* Warrant Date 12/11/2013

Bill No. Sequence No.

000244

Page No.

214 1 of 1

TO PAY IN PERSON

MAKE CHECKS PAYABLE TO:

Patricia R Dashnaw, Tax Coll PO Box 306

West Valley, NY 14171

Ashford Community Center 9377 Route 240 West Valley

Jan Tu/Th 8-5 W 5-7 Sat 9-11 Feb Tu 8-2 Th 12-5

716-942-6016 ext 8

Mar Tu 8-2 Th 12-5

Cottage Industries Realty LLC

6763 Schwartz Rd West Valley, NY 14171 SWIS S/B/L ADDRESS & LEGAL DESCRIPTION & CK DIGIT

10.003-2-16.2 042200 Address: Henrietta Rd Town of: Ashford

Griffith Institute **School:**

NYS Tax & Finance School District Code:

710 - Manufacture Roll Sect. 1 Parcel Acreage: 2.25

294,000

474,194

62.00

Account No. 1386

Estimated State Aid:

Bank Code

CNTY 19,991,024

TOWN 144,476

PROPERTY TAXPAYER'S BILL OF RIGHTS

The Total Assessed Value of this property is:

The Uniform Percentage of Value used to establish assessments in your municipality was:

The assessor estimates the Full Market Value of this property as of July 1, 2012 was:

If you feel your assessment is too high, you have the right to seek a reduction in the future. For further information, please talk to your assessor or go to www.cattco.org/real_property. Please note that the period for filing complaints

on the above assessment has passed.

Value Tax Purpose Full Value Estimate Value Exemption Exemption Tax Purpose Full Value Estimate

PROPERTY TAXES		% Change From	Taxable Assessed Value or Units	Rates per \$1000	
Taxing Purpose	Total Tax Levy	Prior Year		or per Unit	Tax Amount
County Tax - 2014	1,022,579	5.0	294,000.00	13.406789	3,941.60
Medicaid	600,078	-2.0	294,000.00	7.867488	2,313.04
Town Tax - 2014	414,872	36.5	294,000.00	5.419489	1,593.33
West Valley Fire TOTAL	167,093	0.0	294,000.00	2.094571	615.80
If 65 or over, and this is your primar	ry residence, you may be				
1: 11.1	37 . 1 1 0/1				

eligible for a Sr. Citizen exemption. You must apply by 3/1. For more information, call your assessor at 716/942-6016 Town Clerk/Tax Collector Office has been moved to the Front of the building. Please use front door.

Property description(s): 53 06 07

PENALTY SCHEDULE	Penalty/Interest	Amount	Total Due	TO	
Due By: 01/31/2014	0.00	8,463.77	8,463.77	TOT	
02/28/2014	84.64	8,463.77	8,548.41		
03/31/2014	169.28	8,463.77	8,633.05		

TAL TAXES DUE

\$8,463.77

000244

042200 10.003-2-16.2

Apply For Third Party Notification By: 11/30/2014

Griffith Institute

Henrietta Rd

CHECK BOX [] AND RETURN ENTIRE BILL FOR RECEIPT

2014 TOWN & COUNTY TAXES RECEIVER'S STUB Ashford Town of:

Pay By: 01/31/2014 0.00 8,463.77 8,463.77 02/28/2014 84.64 8,463.77 8,548.41

TOTAL TAXES DUE 8,633.05 \$8,463.77

Bank Code

Bill No.

03/31/2014 169.28 8,463.77



Cottage Industries Realty LLC 6763 Schwartz Rd West Valley, NY 14171

School:

Property Address:

* For Fiscal Year 01/01/2014 to 12/31/2014

* Warrant Date 12/11/2013

Bill No. Sequence No.

28.75

000245

215

Page No. 1 of 1

MAKE CHECKS PAYABLE TO:

Patricia R Dashnaw, Tax Coll PO Box 306

West Valley, NY 14171

716-942-6016 ext 8

Exemption

TO PAY IN PERSON

Ashford Community Center 9377 Route 240 West Valley Jan Tu/Th 8-5 W 5-7 Sat 9-11

Feb Tu 8-2 Th 12-5 Mar Tu 8-2 Th 12-5

Coughenour Cathy 11527 Beech Tree Rd Springville, NY 14141

SWIS S/B/L ADDRESS & LEGAL DESCRIPTION & CK DIGIT

11.001-1-10.1 042200

Address: 11487 Beech Tree Rd

Town of: Ashford

Griffith Institute School:

NYS Tax & Finance School District Code:

39,800

62.00

270 - Mfg housing Roll Sect. 1

Parcel Acreage:

Estimated State Aid:

Account No. 0284

Bank Code

CNTY 19,991,024

TOWN 144,476

PROPERTY TAXPAYER'S BILL OF RIGHTS

The Total Assessed Value of this property is:

The Uniform Percentage of Value used to establish assessments in your municipality was:

The assessor estimates the Full Market Value of this property as of July 1, 2012 was:

64.194 If you feel your assessment is too high, you have the right to seek a reduction in the future. For further information, please talk to your assessor or go to www.cattco.org/real_property. Please note that the period for filing complaints

Full Value Estimate

on the above assessment has passed.

Town Clerk/Tax Collector Office has been moved to the

Value

Tax Purpose

Value Exemption Tax Purpose Full Value Estimate

PROPERTY TAXES Taxing Purpose		Total Tax Levy	% Change From <u>Prior Year</u>	Taxable Assessed Value or Units	Rates per \$1000 or per Unit	Tax Amount	
County Tax - 2014		1,022,579	5.0	39,800.00	13.406789	533.59	
Medicaid		600,078	-2.0	39,800.00	7.867488	313.13	
Town Tax - 2014		414,872	36.5	39,800.00	5.419489	215.70	
West Valley Fire	TOTAL	167,093	0.0	39,800.00	2.094571	83.36	
If 65 or over, and this is your primary residence, you may be							
eligible for a Sr. Citizen exemption. You must apply by 3/1.							
For more information, call your assessor at 716/942-6016							

Property description(s): 60/65 06 06

Front of the building. Please use front door.

Penalty/Interest	Amount	<u> 1 otal Due</u>
0.00	1,145.78	1,145.78
11.46	1,145.78	1,157.24
22.92	1,145.78	1,168.70
	0.00 11.46	0.00 1,145.78 11.46 1,145.78

TOTAL TAXES DUE

\$1,145.78

\$1,145.78

Apply For Third Party Notification By: 11/30/2014

CHECK BOX [] AND RETURN ENTIRE BILL FOR RECEIPT

Bill No. 000245 2014 TOWN & COUNTY TAXES 042200 11.001-1-10.1 RECEIVER'S STUB Ashford Town of: Pay By: 01/31/2014 **Bank Code** 0.00 1.145.78 1.145.78 School: Griffith Institute 02/28/2014 11.46 1,145.78 1,157.24 Property Address: 11487 Beech Tree Rd TOTAL TAXES DUE 03/31/2014 22.92 1,145.78 1,168.70

Coughenour Cathy 11527 Beech Tree Rd Springville, NY 14141



* For Fiscal Year 01/01/2014 to 12/31/2014

* Warrant Date 12/11/2013

Bill No. Sequence No.

000246

Page No.

216 1 of 1

MAKE CHECKS PAYABLE TO:

Patricia R Dashnaw, Tax Coll PO Box 306

West Valley, NY 14171

716-942-6016 ext 8

TO PAY IN PERSON

Ashford Community Center 9377 Route 240 West Valley Jan Tu/Th 8-5 W 5-7 Sat 9-11 Feb Tu 8-2 Th 12-5

Mar Tu 8-2 Th 12-5

Coughenour John E Coughenour Cathy J 11527 Beechtree Rd Springville, NY 14141

SWIS S/B/L ADDRESS & LEGAL DESCRIPTION & CK DIGIT

11.001-1-10.4 042200

Address: 11543 Beech Tree Rd

Town of: Ashford

Griffith Institute School:

NYS Tax & Finance School District Code:

210 - 1 Family Res Roll Sect. 1

1.80

Parcel Acreage: Account No.

Bank Code

CNTY 19,991,024 **Estimated State Aid:**

66,000

62.00

106,452

TOWN 144,476

PROPERTY TAXPAYER'S BILL OF RIGHTS

The Total Assessed Value of this property is:

The Uniform Percentage of Value used to establish assessments in your municipality was: The assessor estimates the Full Market Value of this property as of July 1, 2012 was:

If you feel your assessment is too high, you have the right to seek a reduction in the future. For further information, please talk to your assessor or go to www.cattco.org/real_property. Please note that the period for filing complaints on the above assessment has passed.

Exemption	<u>Value</u>	Tax Purpose	Full Value Estimate	Exemption	Value	Tax Purpose	Full Value Estimate
------------------	--------------	-------------	---------------------	------------------	-------	-------------	---------------------

PROPERTY TAXES Taxing Purpose		Total Tax Levy	% Change From Prior Year	Taxable Assessed Value or Units	Rates per \$1000 or per Unit	Tax Amount
Taxing Turpose		Total Tax Devy	THOI Tear		or per cine	1 dx Alliount
County Tax - 2014		1,022,579	5.0	66,000.00	13.406789	884.85
Medicaid		600,078	-2.0	66,000.00	7.867488	519.25
Town Tax - 2014		414,872	36.5	66,000.00	5.419489	357.69
West Valley Fire	TOTAL	167,093	0.0	66,000.00	2.094571	138.24
If 65 or over, and this is your primary residence, you may be						
eligible for a Sr. Citizen exemption. You must apply by 3/1.						
For more information, call your assessor at 716/942-6016						
Town Clerk/Tax Collector Office has been moved to the						

Property description(s): 60 06 06

Front of the building. Please use front door.

PENALTY SCHEDULE	Penalty/Interest	Amount	Total Due	TOTAL TAXES DIE
Due By: 01/31/2014	0.00	1,900.03	1,900.03	TOTAL TAXES DUE
02/28/2014	19.00	1,900.03	1,919.03	
03/31/2014	38.00	1,900.03	1,938.03	

\$1,900.03

Apply For Third Party Notification By: 11/30/2014

CHECK BOX [] AND RETURN ENTIRE BILL FOR RECEIPT

Bill No. 000246 2014 TOWN & COUNTY TAXES 042200 11.001-1-10.4 RECEIVER'S STUB Ashford Town of: Pay By: 01/31/2014 **Bank Code** 0.00 1,900.03 1,900.03 School: Griffith Institute 02/28/2014 19.00 1,900.03 1,919.03 Property Address: 11543 Beech Tree Rd TOTAL TAXES DUE 03/31/2014 38.00 1,900.03 1,938.03 \$1,900.03

Coughenour John E Coughenour Cathy J 11527 Beechtree Rd Springville, NY 14141



* For Fiscal Year 01/01/2014 to 12/31/2014

* Warrant Date 12/11/2013

Bill No. Sequence No.

000248

Roll Sect. 1

Page No. 1 of 1

217

MAKE CHECKS PAYABLE TO:

Patricia R Dashnaw, Tax Coll PO Box 306

West Valley, NY 14171

716-942-6016 ext 8

TO PAY IN PERSON

Ashford Community Center 9377 Route 240 West Valley Jan Tu/Th 8-5 W 5-7 Sat 9-11

Feb Tu 8-2 Th 12-5 Mar Tu 8-2 Th 12-5

Courtney Richard 5461 Twichell RD West Valley, NY 14171

SWIS S/B/L ADDRESS & LEGAL DESCRIPTION & CK DIGIT

11.003-2-17 042200

Address: 10626 Nys Rte 240

Town of: Ashford

School: West Valley Central

NYS Tax & Finance School District Code:

220 - 2 Family Res 3.22

58,600

62.00

94.516

Parcel Acreage:

Account No.

Estimated State Aid:

Bank Code

CNTY 19,991,024

TOWN 144,476

PROPERTY TAXPAYER'S BILL OF RIGHTS

The Total Assessed Value of this property is:

Town Clerk/Tax Collector Office has been moved to the

Front of the building. Please use front door.

The Uniform Percentage of Value used to establish assessments in your municipality was:

The assessor estimates the Full Market Value of this property as of July 1, 2012 was:

If you feel your assessment is too high, you have the right to seek a reduction in the future. For further information, please talk to your assessor or go to www.cattco.org/real_property. Please note that the period for filing complaints on the above assessment has passed.

Value Tax Purpose Full Value Estimate Value Exemption Exemption Tax Purpose Full Value Estimate

PROPERTY TAXES		% Change From	Taxable Assessed Value or Units	Rates per \$1000			
Taxing Purpose	Total Tax Levy	Prior Year	Tunus Tabbesseu Vuide 62 Cinus	or per Unit	Tax Amount		
County Tax - 2014	1,022,579	5.0	58,600.00	13.406789	785.64		
Medicaid	600,078	-2.0	58,600.00	7.867488	461.03		
Town Tax - 2014	414,872	36.5	58,600.00	5.419489	317.58		
West Valley Fire TOTAL	167,093	0.0	58,600.00	2.094571	122.74		
If 65 or over, and this is your pr	imary residence, you may be						
eligible for a Sr. Citizen exemption. You must apply by 3/1.							
For more information, call your	assessor at 716/942-6016						

Property description(s): 57 06 06

PENALTY SCHEDULE	Penaity/Interest	<u>Amount</u>	Total Due
Due By: 01/31/2014	0.00	1,686.99	1,686.99
02/28/2014	16.87	1,686.99	1,703.86
03/31/2014	33.74	1,686.99	1,720.73

TOTAL TAXES DUE

\$1,686.99

Apply For Third Party Notification By: 11/30/2014

CHECK BOX [] AND RETURN ENTIRE BILL FOR RECEIPT

2014 TOWN & COUNTY TAXES RECEIVER'S STUB

Pay By: 01/31/2014 0.00 1,686,99 1.686.99 02/28/2014 16.87 1,686.99 03/31/2014 33.74

1,703.86 TOTAL TAXES DUE 1,686.99 1,720.73

Bill No.

042200

Bank Code

\$1,686.99

000248

11.003-2-17

Courtney Richard 5461 Twichell RD West Valley, NY 14171

Town of:

School:

Property Address:

Ashford

West Valley Central

10626 Nys Rte 240



* For Fiscal Year 01/01/2014 to 12/31/2014

* Warrant Date 12/11/2013

Bill No. Sequence No.

84.94

000249

Page No.

218

1 of 1

MAKE CHECKS PAYABLE TO:

Patricia R Dashnaw, Tax Coll PO Box 306

West Valley, NY 14171

716-942-6016 ext 8

TO PAY IN PERSON

Ashford Community Center 9377 Route 240 West Valley Jan Tu/Th 8-5 W 5-7 Sat 9-11

Feb Tu 8-2 Th 12-5 Mar Tu 8-2 Th 12-5

Courtney Richard D 5461 Twichell Rd West Valley, NY 14171

SWIS S/B/L ADDRESS & LEGAL DESCRIPTION & CK DIGIT

11.003-2-5 042200

Address: 5461 Twichell Rd

Town of: Ashford

West Valley Central School:

NYS Tax & Finance School District Code:

61.900

62.00

99.839

240 - Rural res Roll Sect. 1

Parcel Acreage: Account No. 0174

Bank Code

Estimated State Aid:

CNTY 19,991,024

TOWN 144,476

PROPERTY TAXPAYER'S BILL OF RIGHTS

The Total Assessed Value of this property is:

The Uniform Percentage of Value used to establish assessments in your municipality was:

The assessor estimates the Full Market Value of this property as of July 1, 2012 was:

If you feel your assessment is too high, you have the right to seek a reduction in the future. For further information, please talk to your assessor or go to www.cattco.org/real_property. Please note that the period for filing complaints on the above assessment has passed.

Value Tax Purpose Full Value Estimate Value Exemption Exemption Tax Purpose Full Value Estimate

PROPERTY TAXES	<u>S</u>		% Change From	Taxable Assessed Value or Units	Rates per \$1000		
Taxing Purpose		Total Tax Levy	Prior Year		or per Unit	Tax Amount	
County Tax - 2014		1,022,579	5.0	61,900.00	13.406789	829.88	
Medicaid		600,078	-2.0	61,900.00	7.867488	487.00	
Town Tax - 2014		414,872	36.5	61,900.00	5.419489	335.47	
West Valley Fire	TOTAL	167,093	0.0	61,900.00	2.094571	129.65	
If 65 or over, and this is your primary residence, you may be							
eligible for a Sr. Citiz	en exemption.	You must apply by 3/1.					

For more information, call your assessor at 716/942-6016 Town Clerk/Tax Collector Office has been moved to the Front of the building. Please use front door.

Property description(s): 44/51 06 06

PENALTY SCHEDULE	Penalty/Interest	Amount	Total Due	TOTAL TAYES DIE	¢1 703 00
Due By: 01/31/2014	0.00	1,782.00	1,782.00	TOTAL TAXES DUE	\$1,782.00
02/28/2014	17.82	1,782.00	1,799.82		
03/31/2014	35.64	1,782.00	1,817.64		

Apply For Third Party Notification By: 11/30/2014

CHECK BOX [] AND RETURN ENTIRE BILL FOR RECEIPT

		20	014 TOWN &	COUNTY TA	XES		Bill No.	000249
Town of:	Ashford		RECEIVER'	'S STUB			042200	11.003-2-5
School:	West Valley Central	Pay By:	01/31/2014	0.00	1,782.00	1,782.00	Bank Code	
Property Address:	5461 Twichell Rd		02/28/2014	17.82	1,782.00	1,799.82	TOTAL TA	AXES DUE
1 7			03/31/2014	35.64	1,782.00	1,817.64		\$1,782.00

Courtney Richard D 5461 Twichell Rd West Valley, NY 14171



* For Fiscal Year 01/01/2014 to 12/31/2014

* Warrant Date 12/11/2013

Bill No. Sequence No.

5.00

000250

Page No. 1 of 1

219

MAKE CHECKS PAYABLE TO:

Patricia R Dashnaw, Tax Coll PO Box 306

West Valley, NY 14171

716-942-6016 ext 8

TO PAY IN PERSON

Ashford Community Center 9377 Route 240 West Valley Jan Tu/Th 8-5 W 5-7 Sat 9-11 Feb Tu 8-2 Th 12-5

Mar Tu 8-2 Th 12-5

Courtney Ruth Ann 5995 Ashford Hollow Rd West Valley, NY 14171

SWIS S/B/L ADDRESS & LEGAL DESCRIPTION & CK DIGIT

29.003-1-3.6 042200

Address: 5995 Ashford Hollow Rd

Town of: Ashford

West Valley Central School:

NYS Tax & Finance School District Code:

51.000

62.00

82,258

270 - Mfg housing Roll Sect. 1

Parcel Acreage:

Account No.

Estimated State Aid:

Bank Code

CNTY 19,991,024

TOWN 144,476

PROPERTY TAXPAYER'S BILL OF RIGHTS

The Total Assessed Value of this property is:

The Uniform Percentage of Value used to establish assessments in your municipality was:

The assessor estimates the Full Market Value of this property as of July 1, 2012 was:

If you feel your assessment is too high, you have the right to seek a reduction in the future. For further information,

please talk to your assessor or go to www.cattco.org/real_property. Please note that the period for filing complaints on the above assessment has passed.

Value Tax Purpose Full Value Estimate Value Exemption Exemption Tax Purpose Full Value Estimate

PROPERTY TAXES Taxing Purpose	Total Tax Levy	% Change From <u>Prior Year</u>	Taxable Assessed Value or Units	Rates per \$1000 or per Unit	Tax Amount		
County Tax - 2014	1,022,579	5.0	51,000.00	13.406789	683.75		
Medicaid	600,078	-2.0	51,000.00	7.867488	401.24		
Town Tax - 2014	414,872	36.5	51,000.00	5.419489	276.39		
West Valley Fire TOTAL	167,093	0.0	51,000.00	2.094571	106.82		
If 65 or over, and this is your prin	mary residence, you may be						
eligible for a Sr. Citizen exemption. You must apply by 3/1.							
For more information, call your a	assessor at 716/942-6016						

Property description(s): 37 05 06

Town Clerk/Tax Collector Office has been moved to the

Front of the building. Please use front door.

PENALT	Y SCHEDULE	Penalty/Interest	Amount	Total Due
Due By:	01/31/2014	0.00	1,468.20	1,468.20
	02/28/2014	14.68	1,468.20	1,482.88
	03/31/2014	29.36	1,468.20	1,497.56

TOTAL TAXES DUE

\$1,468.20

Apply For Third Party Notification By: 11/30/2014

CHECK BOX [] AND RETURN ENTIRE BILL FOR RECEIPT

2014 TOWN & COUNTY TAXES RECEIVER'S STUB

Pay By: 01/31/2014 0.00

1,468.20 02/28/2014 14.68 1,468.20 03/31/2014 29.36 1,468.20 1,468.20 1,482.88

1,497.56

000250 042200 29.003-1-3.6

Bank Code

Bill No.

TOTAL TAXES DUE

\$1,468.20

Courtney Ruth Ann 5995 Ashford Hollow Rd West Valley, NY 14171

Town of:

School:

Property Address:

Ashford

West Valley Central

5995 Ashford Hollow Rd



* For Fiscal Year 01/01/2014 to 12/31/2014

* Warrant Date 12/11/2013

Bill No. Sequence No.

1.69

000251

Page No.

220 1 of 1

MAKE CHECKS PAYABLE TO:

Patricia R Dashnaw, Tax Coll PO Box 306

West Valley, NY 14171

716-942-6016 ext 8

Tmp Ghouse

TO PAY IN PERSON

Ashford Community Center 9377 Route 240 West Valley Jan Tu/Th 8-5 W 5-7 Sat 9-11 Feb Tu 8-2 Th 12-5

Mar Tu 8-2 Th 12-5

Couture Charles W Couture Phyllis M 5790 Fox Valley Rd West Valley, NY 14171

SWIS S/B/L ADDRESS & LEGAL DESCRIPTION & CK DIGIT

20.003-1-4 042200

Address: 5790 Fox Valley Rd

Town of: Ashford

School: West Valley Central

NYS Tax & Finance School District Code:

105,200

169,677

62.00

210 - 1 Family Res Roll Sect. 1

Parcel Acreage:

Account No. 0130

Estimated State Aid:

Bank Code

CNTY 19,991,024

TOWN 144,476

PROPERTY TAXPAYER'S BILL OF RIGHTS

The Total Assessed Value of this property is:

Town Clerk/Tax Collector Office has been moved to the

Front of the building. Please use front door.

The Uniform Percentage of Value used to establish assessments in your municipality was:

12,700 CO/TOWN/SCH

The assessor estimates the Full Market Value of this property as of July 1, 2012 was:

If you feel your assessment is too high, you have the right to seek a reduction in the future. For further information, please talk to your assessor or go to www.cattco.org/real_property. Please note that the period for filing complaints

20,484

on the above assessment has passed. Value Tax Purpose Full Value Estimate Value **Exemption** Exemption Tax Purpose Full Value Estimate

PROPERTY TAXES Taxing Purpose	Total Tax Levy	% Change From <u>Prior Year</u>	Taxable Assessed Value or Units	Rates per \$1000 or per Unit	Tax Amount		
County Tax - 2014	1,022,579	5.0	92,500.00	13.406789	1,240.13		
Medicaid	600,078	-2.0	92,500.00	7.867488	727.74		
Town Tax - 2014	414,872	36.5	92,500.00	5.419489	501.30		
West Valley Fire TOTAL	167,093	0.0	105,200.00	2.094571	220.35		
If 65 or over, and this is your prima	ry residence, you may be						
eligible for a Sr. Citizen exemption. You must apply by 3/1.							
For more information, call your ass	essor at 716/942-6016						

Property description(s): 32 05 06

/ Interest	Amount	Total Due	
0.00	2,689.52	2,689.52	T
26.90	2,689.52	2,716.42	
53.79	2,689.52	2,743.31	
		0.00 2,689.52 26.90 2,689.52	26.90 2,689.52 2,716.42

OTAL TAXES DUE

\$2,689.52

Apply For Third Party Notification By: 11/30/2014

CHECK BOX [] AND RETURN ENTIRE BILL FOR RECEIPT

Bill No. 000251 2014 TOWN & COUNTY TAXES 042200 RECEIVER'S STUB 20.003-1-4 Ashford Town of: Pay By: 01/31/2014 **Bank Code** 0.00 2,689,52 2,689.52 School: West Valley Central 02/28/2014 26.90 2,689.52 2,716.42 Property Address: 5790 Fox Valley Rd TOTAL TAXES DUE 03/31/2014 53.79 2,689.52 2,743.31 \$2,689.52

Couture Charles W Couture Phyllis M 5790 Fox Valley Rd West Valley, NY 14171



* For Fiscal Year 01/01/2014 to 12/31/2014

* Warrant Date 12/11/2013

Bill No. Sequence No.

000252 221

Page No.

1 of 1

MAKE CHECKS PAYABLE TO:

Patricia R Dashnaw, Tax Coll

West Valley, NY 14171

716-942-6016 ext 8

PO Box 306

TO PAY IN PERSON

19.004-1-26.1 042200

Address: 9850 Us Rte 219

Town of: Ashford

West Valley Central School:

NYS Tax & Finance School District Code:

280 - Res Multiple Roll Sect. 1

SWIS S/B/L ADDRESS & LEGAL DESCRIPTION & CK DIGIT

Parcel Acreage: Account No.

72.65

Bank Code

Estimated State Aid:

CNTY 19,991,024 TOWN 144,476

PROPERTY TAXPAYER'S BILL OF RIGHTS

Crandall Bruce R

Crandall Mary A 9850 Rte 219

West Valley, NY 14171

The Total Assessed Value of this property is:

92,400

The Uniform Percentage of Value used to establish assessments in your municipality was: 62.00 The assessor estimates the Full Market Value of this property as of July 1, 2012 was: 149.032

Ashford Community Center

9377 Route 240 West Valley

Feb Tu 8-2 Th 12-5

Mar Tu 8-2 Th 12-5

Jan Tu/Th 8-5 W 5-7 Sat 9-11

If you feel your assessment is too high, you have the right to seek a reduction in the future. For further information, please talk to your assessor or go to www.cattco.org/real_property. Please note that the period for filing complaints on the above assessment has passed.

Value Tax Purpose Full Value Estimate Value Exemption Exemption Tax Purpose Full Value Estimate

PROPERTY TAXES <u>Taxing Purpose</u>	Total Tax Levy	% Change From <u>Prior Year</u>	Taxable Assessed Value or Units	Rates per \$1000 or per Unit	Tax Amount		
County Tax - 2014	1,022,579	5.0	92,400.00	13.406789	1,238.79		
Medicaid	600,078	-2.0	92,400.00	7.867488	726.96		
Town Tax - 2014	414,872	36.5	92,400.00	5.419489	500.76		
West Valley Fire TOTAL	167,093	0.0	92,400.00	2.094571	193.54		
If 65 or over, and this is your primary residence, you may be							
eligible for a Sr. Citizen exemptio	n. You must apply by 3/1.						

For more information, call your assessor at 716/942-6016 Town Clerk/Tax Collector Office has been moved to the Front of the building. Please use front door.

Property description(s): 56/64 05 06

PENALTY SCHEDULE	Penalty/Interest	Amount	Total Due	TOTAL TAXES
Due By: 01/31/2014	0.00	2,660.05	2,660.05	TOTAL TAXES
02/28/2014	26.60	2,660.05	2,686.65	
03/31/2014	53.20	2,660.05	2,713.25	

\$2,660.05

Apply For Third Party Notification By: 11/30/2014

DUE

CHECK BOX [] AND RETURN ENTIRE BILL FOR RECEIPT

West Valley Central

9850 Us Rte 219

2014 TOWN & COUNTY TAXES RECEIVER'S STUB Ashford Town of:

Pay By: 01/31/2014 0.00 2,660.05 2,660.05 02/28/2014 26.60 2,660.05 2,686.65 03/31/2014 2,660.05 53.20

Bank Code TOTAL TAXES DUE 2,713.25

Bill No.

\$2,660.05

042200 19.004-1-26.1

000252

Crandall Bruce R Crandall Mary A 9850 Rte 219 West Valley, NY 14171

School:

Property Address:



* For Fiscal Year 01/01/2014 to 12/31/2014

* Warrant Date 12/11/2013

Bill No. Sequence No.

000253

Page No.

223 1 of 1

MAKE CHECKS PAYABLE TO:

TO PAY IN PERSON

Patricia R Dashnaw, Tax Coll PO Box 306

716-942-6016 ext 8

West Valley, NY 14171

Ashford Community Center 9377 Route 240 West Valley Jan Tu/Th 8-5 W 5-7 Sat 9-11 Feb Tu 8-2 Th 12-5

Mar Tu 8-2 Th 12-5

Crandall Emilie M 9862 Rte 219 West Valley, NY 14171 SWIS S/B/L ADDRESS & LEGAL DESCRIPTION & CK DIGIT

19.004-1-27 042200 Address: 9862 Us Rte 219

Town of: Ashford

West Valley Central School:

NYS Tax & Finance School District Code:

61.600

210 - 1 Family Res Roll Sect. 1 **Parcel Dimensions:** 245.00 X 235.00

Account No. 0134

Bank Code

Estimated State Aid:

CNTY 19,991,024

TOWN 144,476

PROPERTY TAXPAYER'S BILL OF RIGHTS

The Total Assessed Value of this property is:

The Uniform Percentage of Value used to establish assessments in your municipality was: The assessor estimates the Full Market Value of this property as of July 1, 2012 was:

62.00 99,355

If you feel your assessment is too high, you have the right to seek a reduction in the future. For further information, please talk to your assessor or go to www.cattco.org/real_property. Please note that the period for filing complaints

on the above assessment has passed.

Town Clerk/Tax Collector Office has been moved to the

Front of the building. Please use front door.

Value Tax Purpose Full Value Estimate Value Exemption Exemption Tax Purpose Full Value Estimate Cvet C/t 12,400 COUNTY/TOWN 20,000

PROPERTY TAXES Taxing Purpose	<u>s</u>	Total Tax Levy	% Change From <u>Prior Year</u>	Taxable Assessed Value or Units	Rates per \$1000 or per Unit	Tax Amount	
County Tax - 2014		1,022,579	5.0	49,200.00	13.406789	659.61	
Medicaid		600,078	-2.0	49,200.00	7.867488	387.08	
Town Tax - 2014		414,872	36.5	49,200.00	5.419489	266.64	
West Valley Fire	TOTAL	167,093	0.0	61,600.00	2.094571	129.03	
If 65 or over, and this	s is your prim	ary residence, you may be					
eligible for a Sr. Citizen exemption. You must apply by 3/1.							
For more information	, call your as	sessor at 716/942-6016					

Property description(s): 64 05 06

Penalty/Interest	<u>Amount</u>	Total Due
0.00	1,442.36	1,442.36
14.42	1,442.36	1,456.78
28.85	1,442.36	1,471.21
	0.00 14.42	0.00 1,442.36 14.42 1,442.36

TOTAL TAXES DUE

\$1,442.36

Apply For Third Party Notification By: 11/30/2014

CHECK BOX [] AND RETURN ENTIRE BILL FOR RECEIPT

Bill No. 000253 2014 TOWN & COUNTY TAXES 042200 RECEIVER'S STUB 19.004-1-27 Ashford Town of: Pay By: 01/31/2014 **Bank Code** 0.00 1,442.36 1,442.36 School: West Valley Central 02/28/2014 14.42 1,442.36 1,456.78 Property Address: 9862 Us Rte 219 TOTAL TAXES DUE 03/31/2014 28.85 1,442.36 1,471.21 \$1,442.36

Crandall Emilie M 9862 Rte 219 West Valley, NY 14171



* For Fiscal Year 01/01/2014 to 12/31/2014

* Warrant Date 12/11/2013

Bill No. Sequence No.

000254 224

Roll Sect. 1

Page No. 1 of 1

MAKE CHECKS PAYABLE TO:

Patricia R Dashnaw, Tax Coll PO Box 306

West Valley, NY 14171

716-942-6016 ext 8

TO PAY IN PERSON

Ashford Community Center 9377 Route 240 West Valley Jan Tu/Th 8-5 W 5-7 Sat 9-11 Feb Tu 8-2 Th 12-5

Mar Tu 8-2 Th 12-5

Crandall Gordon Crandall Barbara 10676 Dutch Hill Rd West Valley, NY 14171

SWIS S/B/L ADDRESS & LEGAL DESCRIPTION & CK DIGIT

10.004-1-58 042200

Address: 10676 Dutch Hill Rd

Town of: Ashford

Griffith Institute School:

NYS Tax & Finance School District Code:

80,100

62.00

129,194

210 - 1 Family Res 3.66

Parcel Acreage:

Account No.

Bank Code

Estimated State Aid:

CNTY 19,991,024

TOWN 144,476

PROPERTY TAXPAYER'S BILL OF RIGHTS

The Total Assessed Value of this property is:

The Uniform Percentage of Value used to establish assessments in your municipality was: The assessor estimates the Full Market Value of this property as of July 1, 2012 was:

If you feel your assessment is too high, you have the right to seek a reduction in the future. For further information, please talk to your assessor or go to www.cattco.org/real_property. Please note that the period for filing complaints on the above assessment has passed.

Value Tax Purpose Full Value Estimate Value Exemption Exemption Tax Purpose Full Value Estimate Cvet C/t 12,400 COUNTY/TOWN 20,000

PROPERTY TAXES		% Change From	Taxable Assessed Value or Units	Rates per \$1000		
Taxing Purpose	Total Tax Levy	Prior Year	Tunuse Tablessed Value of Chills	or per Unit	Tax Amount	
County Tax - 2014	1,022,579	5.0	67,700.00	13.406789	907.64	
Medicaid	600,078	-2.0	67,700.00	7.867488	532.63	
Town Tax - 2014	414,872	36.5	67,700.00	5.419489	366.90	
West Valley Fire TOTAL	167,093	0.0	80,100.00	2.094571	167.78	
If 65 or over, and this is your primary residence, you may be						
11 11 1 0 0 01.1	77 . 1 1 0/1					

eligible for a Sr. Citizen exemption. You must apply by 3/1. For more information, call your assessor at 716/942-6016 Town Clerk/Tax Collector Office has been moved to the Front of the building. Please use front door.

Property description(s): 74 06 06

PENALTY SCHEDULE	Penalty/Interest	<u>Amount</u>	Total Due	TOTAL
Due By: 01/31/2014	0.00	1,974.95	1,974.95	TOTAI
02/28/2014	19.75	1,974.95	1,994.70	
03/31/2014	39.50	1,974.95	2,014.45	

L TAXES DUE

\$1,974.95

Apply For Third Party Notification By: 11/30/2014

CHECK BOX [] AND RETURN ENTIRE BILL FOR RECEIPT

Bill No. 000254 2014 TOWN & COUNTY TAXES 042200 RECEIVER'S STUB 10.004-1-58 Ashford Town of: Pay By: 01/31/2014 **Bank Code** 0.00 1.974.95 1.974.95 School: Griffith Institute 02/28/2014 19.75 1,974.95 1,994.70 Property Address: 10676 Dutch Hill Rd TOTAL TAXES DUE 03/31/2014 39.50 1,974.95 2,014.45 \$1,974.95

Crandall Gordon Crandall Barbara 10676 Dutch Hill Rd West Valley, NY 14171



* For Fiscal Year 01/01/2014 to 12/31/2014

* Warrant Date 12/11/2013

Bill No. Sequence No. Page No.

000255 225

1 of 1

MAKE CHECKS PAYABLE TO:

Patricia R Dashnaw, Tax Coll

PO Box 306 West Valley, NY 14171

716-942-6016 ext 8

TO PAY IN PERSON

Ashford Community Center 9377 Route 240 West Valley Jan Tu/Th 8-5 W 5-7 Sat 9-11 Feb Tu 8-2 Th 12-5

Mar Tu 8-2 Th 12-5

Crandall Gordon W 10261 Edies Rd Springville, NY 14141

SWIS S/B/L ADDRESS & LEGAL DESCRIPTION & CK DIGIT

19.002-1-2 042200 Address: 10261 Edies Rd Town of: Ashford

West Valley Central School:

NYS Tax & Finance School District Code:

210 - 1 Family Res Roll Sect. 1 Parcel Acreage: 2.90

10,000

62.00

16,129

Account No. 0132

Bank Code

Estimated State Aid:

CNTY 19,991,024

TOWN 144,476

PROPERTY TAXPAYER'S BILL OF RIGHTS

The Total Assessed Value of this property is:

The Uniform Percentage of Value used to establish assessments in your municipality was:

The assessor estimates the Full Market Value of this property as of July 1, 2012 was:

If you feel your assessment is too high, you have the right to seek a reduction in the future. For further information,

please talk to your assessor or go to www.cattco.org/real_property. Please note that the period for filing complaints on the above assessment has passed.

Value Tax Purpose Full Value Estimate Value Exemption Exemption Tax Purpose Full Value Estimate

PROPERTY TAXES <u>Taxing Purpose</u>	Total Tax Levy	% Change From <u>Prior Year</u>	Taxable Assessed Value or Units	Rates per \$1000 or per Unit	Tax Amount
County Tax - 2014	1,022,579	5.0	10,000.00	13.406789	134.07
Medicaid	600,078	-2.0	10,000.00	7.867488	78.67
Town Tax - 2014	414,872	36.5	10,000.00	5.419489	54.19
West Valley Fire TOTAL	167,093	0.0	10,000.00	2.094571	20.95
If 65 or over, and this is your prir	nary residence, you may be				
eligible for a Sr. Citizen exemption	on. You must apply by 3/1.				

For more information, call your assessor at 716/942-6016 Town Clerk/Tax Collector Office has been moved to the Front of the building. Please use front door.

Property description(s): 10/76 06 06/07 BAR 2009

PENALTY SCHEDULE	Penalty/Interest	Amount	Total Due	TO
Due By: 01/31/2014	0.00	287.88	287.88	TO
02/28/2014	2.88	287.88	290.76	
03/31/2014	5.76	287.88	293.64	

TAL TAXES DUE

\$287.88

Apply For Third Party Notification By: 11/30/2014

CHECK BOX [] AND RETURN ENTIRE BILL FOR RECEIPT

Bill No. 2014 TOWN & COUNTY TAXES 000255 042200 RECEIVER'S STUB 19.002-1-2 Ashford Town of: Pay By: 01/31/2014 **Bank Code** 0.00 287.88 287.88 School: West Valley Central 02/28/2014 2.88 287.88 290.76 Property Address: 10261 Edies Rd TOTAL TAXES DUE 03/31/2014 5.76 287.88 293.64 \$287.88

Crandall Gordon W 10261 Edies Rd Springville, NY 14141



* For Fiscal Year 01/01/2014 to 12/31/2014

* Warrant Date 12/11/2013

Bill No. Sequence No.

7.30

000256 226

Page No.

1 of 1

MAKE CHECKS PAYABLE TO:

Patricia R Dashnaw, Tax Coll PO Box 306

West Valley, NY 14171

716-942-6016 ext 8

TO PAY IN PERSON

Ashford Community Center 9377 Route 240 West Valley Jan Tu/Th 8-5 W 5-7 Sat 9-11 Feb Tu 8-2 Th 12-5 Mar Tu 8-2 Th 12-5

Crandall Gordon W Barbara & Laura Crandall 10261 Edies Rd Springville, NY 14141

SWIS S/B/L ADDRESS & LEGAL DESCRIPTION & CK DIGIT

19.002-1-3 042200 Address: Edies Rd Town of: Ashford

West Valley Central School:

NYS Tax & Finance School District Code:

270 - Mfg housing Roll Sect. 1

Parcel Acreage: Account No. 0131

Bank Code

CNTY 19,991,024 **Estimated State Aid:**

24,600

62.00

39,677

TOWN 144,476

PROPERTY TAXPAYER'S BILL OF RIGHTS

The Total Assessed Value of this property is: The Uniform Percentage of Value used to establish assessments in your municipality was: The assessor estimates the Full Market Value of this property as of July 1, 2012 was:

If you feel your assessment is too high, you have the right to seek a reduction in the future. For further information, please talk to your assessor or go to www.cattco.org/real_property. Please note that the period for filing complaints on the above assessment has passed.

Value Tax Purpose Full Value Estimate Value Exemption Exemption Tax Purpose Full Value Estimate

PROPERTY TAXES	<u>S</u>		% Change From	Taxable Assessed Value or Units	Rates per \$1000	
Taxing Purpose		Total Tax Levy	Prior Year		or per Unit	Tax Amount
County Tax - 2014		1,022,579	5.0	24,600.00	13.406789	329.81
Medicaid		600,078	-2.0	24,600.00	7.867488	193.54
Town Tax - 2014		414,872	36.5	24,600.00	5.419489	133.32
West Valley Fire	TOTAL	167,093	0.0	24,600.00	2.094571	51.53
If 65 or over, and this is your primary residence, you may be						
eligible for a Sr. Citizen exemption. You must apply by 3/1.						

For more information, call your assessor at 716/942-6016 Town Clerk/Tax Collector Office has been moved to the Front of the building. Please use front door.

Property description(s): 10/76 06 06/07 BAR 2009

PENALTY SCHEDULE	Penalty/Interest	Amount	Total Due	TOTAL TAVECDIE
Due By: 01/31/2014	0.00	708.20	708.20	TOTAL TAXES DUE
02/28/2014	7.08	708.20	715.28	
03/31/2014	14.16	708.20	722.36	

\$708.20

Apply For Third Party Notification By: 11/30/2014

CHECK BOX [] AND RETURN ENTIRE BILL FOR RECEIPT

Bill No. 000256 2014 TOWN & COUNTY TAXES 042200 RECEIVER'S STUB 19.002-1-3 Ashford Town of: Pay By: 01/31/2014 **Bank Code** 0.00 708.20 708.20 School: West Valley Central 02/28/2014 7.08 708.20 715.28 Property Address: Edies Rd TOTAL TAXES DUE 03/31/2014 14.16 708.20 722.36 \$708.20

Crandall Gordon W Barbara & Laura Crandall 10261 Edies Rd Springville, NY 14141



* For Fiscal Year 01/01/2014 to 12/31/2014

* Warrant Date 12/11/2013

Bill No. Sequence No.

000257 227

Page No.

1 of 1

MAKE CHECKS PAYABLE TO:

Patricia R Dashnaw, Tax Coll PO Box 306

West Valley, NY 14171

716-942-6016 ext 8

TO PAY IN PERSON

Ashford Community Center 9377 Route 240 West Valley Jan Tu/Th 8-5 W 5-7 Sat 9-11

Feb Tu 8-2 Th 12-5 Mar Tu 8-2 Th 12-5

Cranston Charles D Cranston Lori L 8842 Rte 219 West Valley, NY 14171 SWIS S/B/L ADDRESS & LEGAL DESCRIPTION & CK DIGIT

28.004-2-22 042200 Address: 8842 Us Rte 219

Town of: Ashford

West Valley Central School:

NYS Tax & Finance School District Code:

64,000

62.00

240 - Rural res Roll Sect. 1

16.03

Parcel Acreage: Account No. 0135

Bank Code

Estimated State Aid:

CNTY 19,991,024

TOWN 144,476

PROPERTY TAXPAYER'S BILL OF RIGHTS

The Total Assessed Value of this property is:

The Uniform Percentage of Value used to establish assessments in your municipality was: The assessor estimates the Full Market Value of this property as of July 1, 2012 was:

103,226 If you feel your assessment is too high, you have the right to seek a reduction in the future. For further information,

please talk to your assessor or go to www.cattco.org/real_property. Please note that the period for filing complaints on the above assessment has passed.

Value Tax Purpose Full Value Estimate Value Exemption Exemption Tax Purpose Full Value Estimate

PROPERTY TAXES		% Change From	Taxable Assessed Value or Units	Rates per \$1000		
Taxing Purpose	Total Tax Levy	Prior Year		or per Unit	Tax Amount	
County Tax - 2014	1,022,579	5.0	64,000.00	13.406789	858.03	
Medicaid	600,078	-2.0	64,000.00	7.867488	503.52	
Town Tax - 2014	414,872	36.5	64,000.00	5.419489	346.85	
West Valley Fire TOTAL	167,093	0.0	64,000.00	2.094571	134.05	
If 65 or over, and this is your primary residence, you may be						
eligible for a Sr. Citizen exempti	on. You must apply by 3/1.					

For more information, call your assessor at 716/942-6016 Town Clerk/Tax Collector Office has been moved to the Front of the building. Please use front door.

Property description(s): 44 05 06

PENALTY SCHEDULE	Penalty/Interest	Amount	Total Due	_
Due By: 01/31/2014	0.00	1,842.45	1,842.45	
02/28/2014	18.42	1,842.45	1,860.87	
03/31/2014	36.85	1,842.45	1,879.30	

TOTAL TAXES DUE

\$1,842.45

000257

28.004-2-22

042200

Apply For Third Party Notification By: 11/30/2014

CHECK BOX [] AND RETURN ENTIRE BILL FOR RECEIPT

Bill No. 2014 TOWN & COUNTY TAXES RECEIVER'S STUB Ashford Town of: Pay By: 01/31/2014 **Bank Code** 0.00 1.842.45 1.842.45 School: West Valley Central 02/28/2014 18.42 1,842.45 1,860.87

Property Address: 8842 Us Rte 219 TOTAL TAXES DUE 03/31/2014 1,842.45 1,879.30 36.85 \$1,842.45 Cranston Charles D

Cranston Lori L 8842 Rte 219 West Valley, NY 14171



* For Fiscal Year 01/01/2014 to 12/31/2014

* Warrant Date 12/11/2013

Bill No. Sequence No.

1.77

000258

Page No.

228 1 of 1

MAKE CHECKS PAYABLE TO:

Patricia R Dashnaw, Tax Coll

PO Box 306 West Valley, NY 14171

716-942-6016 ext 8

TO PAY IN PERSON

Ashford Community Center 9377 Route 240 West Valley Jan Tu/Th 8-5 W 5-7 Sat 9-11

Feb Tu 8-2 Th 12-5 Mar Tu 8-2 Th 12-5

Crawlev Patricia E 9475 Route 219 West Valley, NY 14171

SWIS S/B/L ADDRESS & LEGAL DESCRIPTION & CK DIGIT

28.002-1-5 042200 Address: 9472 Us Rte 219

Town of: Ashford

West Valley Central School:

NYS Tax & Finance School District Code:

40,800

62.00

210 - 1 Family Res Roll Sect. 1

Parcel Acreage: Account No.

Bank Code

Estimated State Aid:

CNTY 19,991,024

TOWN 144,476

PROPERTY TAXPAYER'S BILL OF RIGHTS

The Total Assessed Value of this property is:

The Uniform Percentage of Value used to establish assessments in your municipality was:

The assessor estimates the Full Market Value of this property as of July 1, 2012 was:

65,806 If you feel your assessment is too high, you have the right to seek a reduction in the future. For further information, please talk to your assessor or go to www.cattco.org/real_property. Please note that the period for filing complaints

on the above assessment has passed.

Value Tax Purpose Full Value Estimate Value Exemption Exemption Tax Purpose Full Value Estimate

PROPERTY TAXES		% Change From	Taxable Assessed Value or Units	Rates per \$1000		
Taxing Purpose	Total Tax Levy	Prior Year		or per Unit	Tax Amount	
County Tax - 2014	1,022,579	5.0	40,800.00	13.406789	547.00	
Medicaid	600,078	-2.0	40,800.00	7.867488	320.99	
Town Tax - 2014	414,872	36.5	40,800.00	5.419489	221.12	
West Valley Fire TOTAL	167,093	0.0	40,800.00	2.094571	85.46	
If 65 or over, and this is your primary residence, you may be						
11 11 1 0 0 011	** 1 1 0/4					

eligible for a Sr. Citizen exemption. You must apply by 3/1. For more information, call your assessor at 716/942-6016 Town Clerk/Tax Collector Office has been moved to the Front of the building. Please use front door.

LIFE USE Property description(s): 62 05 06

PENALTY SCHEDULE	Penalty/Interest	Amount	Total Due	TOTAL TAXES DIE
Due By: 01/31/2014	0.00	1,174.57	1,174.57	TOTAL TAXES DUE
02/28/2014	11.75	1,174.57	1,186.32	
03/31/2014	23.49	1,174.57	1,198.06	

\$1,174.57

Apply For Third Party Notification By: 11/30/2014

9472 Us Rte 219

CHECK BOX [] AND RETURN ENTIRE BILL FOR RECEIPT

2014 TOWN & COUNTY TAXES RECEIVER'S STUB Ashford West Valley Central

03/31/2014

Pay By: 01/31/2014 0.00 1.174.57 02/28/2014 11.75 1,174.57

23.49

1,186.32 1,174.57

Bill No. 000258 042200 28.002-1-5

Bank Code 1.174.57

> TOTAL TAXES DUE 1,198.06 \$1,174.57

Crawley Patricia E 9475 Route 219 West Valley, NY 14171

Town of:

School:

Property Address:



* For Fiscal Year 01/01/2014 to 12/31/2014

* Warrant Date 12/11/2013

Bill No. Sequence No.

000259 229

Page No. 1 of 1

MAKE CHECKS PAYABLE TO:

Patricia R Dashnaw, Tax Coll PO Box 306

West Valley, NY 14171

716-942-6016 ext 8

TO PAY IN PERSON

Ashford Community Center 9377 Route 240 West Valley Jan Tu/Th 8-5 W 5-7 Sat 9-11

Feb Tu 8-2 Th 12-5 Mar Tu 8-2 Th 12-5

Creeley Jack B Creeley Corydon J

11726 Markham Rd Gowanda, NY 14070 SWIS S/B/L ADDRESS & LEGAL DESCRIPTION & CK DIGIT

28.002-1-27 042200 Address: Us Rte 219 Town of: Ashford

West Valley Central School:

NYS Tax & Finance School District Code:

13,900

62.00

22,419

312 - Vac w/imprv Roll Sect. 1 **Parcel Dimensions:** 350.00 X 95.00

Account No.

Estimated State Aid:

Bank Code

CNTY 19,991,024

TOWN 144,476

PROPERTY TAXPAYER'S BILL OF RIGHTS

The Total Assessed Value of this property is:

The Uniform Percentage of Value used to establish assessments in your municipality was:

The assessor estimates the Full Market Value of this property as of July 1, 2012 was:

If you feel your assessment is too high, you have the right to seek a reduction in the future. For further information, please talk to your assessor or go to www.cattco.org/real_property. Please note that the period for filing complaints

on the above assessment has passed.

Value Tax Purpose Full Value Estimate Value Exemption Exemption Tax Purpose Full Value Estimate

PROPERTY TAXES <u>Taxing Purpose</u>	Total Tax Levy	% Change From <u>Prior Year</u>	Taxable Assessed Value or Units	Rates per \$1000 or per Unit	Tax Amount	
County Tax - 2014	1,022,579	5.0	13,900.00	13.406789	186.35	
Medicaid	600,078	-2.0	13,900.00	7.867488	109.36	
Town Tax - 2014	414,872	36.5	13,900.00	5.419489	75.33	
West Valley Fire TOTAL	167,093	0.0	13,900.00	2.094571	29.11	
Ashford Light TOTAL	2,311	0.0	13,900.00	.560332	7.79	
If 65 or over, and this is your primary residence, you may be						

eligible for a Sr. Citizen exemption. You must apply by 3/1. For more information, call your assessor at 716/942-6016 Town Clerk/Tax Collector Office has been moved to the

Front of the building. Please use front door.

Property description(s): 53 05 06

PENALTY SCHEDULE	Penalty/Interest	<u>Amount</u>	Total Due	7
Due By: 01/31/2014	0.00	407.94	407.94	ı
02/28/2014	4.08	407.94	412.02	
03/31/2014	8.16	407.94	416.10	

TOTAL TAXES DUE

\$407.94

Apply For Third Party Notification By: 11/30/2014

Ashford

Us Rte 219

West Valley Central

CHECK BOX [] AND RETURN ENTIRE BILL FOR RECEIPT

2014 TOWN & COUNTY TAXES RECEIVER'S STUB

Pay By: 01/31/2014

0.00 407.94 02/28/2014 4.08 407.94 03/31/2014 407.94 8.16

412.02 416.10 Bill No. 000259 042200 28.002-1-27

407.94 Bank Code

TOTAL TAXES DUE


\$407.94

Creeley Jack B Creeley Corydon J 11726 Markham Rd Gowanda, NY 14070

Town of:

School:

Property Address:



* For Fiscal Year 01/01/2014 to 12/31/2014

* Warrant Date 12/11/2013

Bill No. Sequence No. Page No.

000260 230

1 of 1

SWIS S/B/L ADDRESS & LEGAL DESCRIPTION & CK DIGIT MAKE CHECKS PAYABLE TO: TO PAY IN PERSON 11.004-2-3 042200

Patricia R Dashnaw, Tax Coll

PO Box 306

West Valley, NY 14171

716-942-6016 ext 8

Ashford Community Center 9377 Route 240 West Valley

Cross Joan E 91 Treehaven Ln Elma, NY 14059

Jan Tu/Th 8-5 W 5-7 Sat 9-11 Feb Tu 8-2 Th 12-5 Mar Tu 8-2 Th 12-5

Address: Beech Tree Rd Town of: Ashford

West Valley Central School:

NYS Tax & Finance School District Code:

910 - Priv forest Roll Sect. 1

Parcel Acreage: 153.65

Account No. 0137

Bank Code

CNTY 19,991,024 **Estimated State Aid:** 46,400

TOWN 144,476

PROPERTY TAXPAYER'S BILL OF RIGHTS The Total Assessed Value of this property is:

The Uniform Percentage of Value used to establish assessments in your municipality was: 62.00 The assessor estimates the Full Market Value of this property as of July 1, 2012 was: 74.839

If you feel your assessment is too high, you have the right to seek a reduction in the future. For further information, please talk to your assessor or go to www.cattco.org/real_property. Please note that the period for filing complaints on the above assessment has passed.

Value Tax Purpose Full Value Estimate Value Exemption Exemption Tax Purpose Full Value Estimate

PROPERTY TAXES <u>Taxing Purpose</u>	Total Tax Levy	% Change From <u>Prior Year</u>	Taxable Assessed Value or Units	Rates per \$1000 or per Unit	Tax Amount		
County Tax - 2014	1,022,579	5.0	46,400.00	13.406789	622.08		
Medicaid	600,078	-2.0	46,400.00	7.867488	365.05		
Town Tax - 2014	414,872	36.5	46,400.00	5.419489	251.46		
West Valley Fire TOTAL	167,093	0.0	46,400.00	2.094571	97.19		
If 65 or over, and this is your primary residence, you may be							
eligible for a Sr. Citizen exemption. You must apply by 3/1.							
For more information, call your	assessor at 716/942-6016						

Property description(s): 44/45 06 06

Front of the building. Please use front door.

Town Clerk/Tax Collector Office has been moved to the

renaity/interest	Amount	Total Due
0.00	1,335.78	1,335.78
13.36	1,335.78	1,349.14
26.72	1,335.78	1,362.50
	0.00 13.36	0.00 1,335.78 13.36 1,335.78

TOTAL TAXES DUE

\$1,335.78

Apply For Third Party Notification By: 11/30/2014

CHECK BOX [] AND RETURN ENTIRE BILL FOR RECEIPT

Bill No. 000260 2014 TOWN & COUNTY TAXES 042200 RECEIVER'S STUB 11.004-2-3 Ashford Town of: Pay By: 01/31/2014 **Bank Code** 0.00 1.335.78 1,335.78 School: West Valley Central 02/28/2014 13.36 1,335.78 1,349.14 Property Address: Beech Tree Rd TOTAL TAXES DUE 03/31/2014 26.72 1,335.78 1,362.50 \$1,335.78

Cross Joan E 91 Treehaven Ln Elma, NY 14059



* For Fiscal Year 01/01/2014 to 12/31/2014

* Warrant Date 12/11/2013

Bill No. Sequence No.

8.40

000261

Page No.

231 1 of 1

MAKE CHECKS PAYABLE TO:

Patricia R Dashnaw, Tax Coll PO Box 306

West Valley, NY 14171

716-942-6016 ext 8

TO PAY IN PERSON

Ashford Community Center 9377 Route 240 West Valley Jan Tu/Th 8-5 W 5-7 Sat 9-11

Feb Tu 8-2 Th 12-5 Mar Tu 8-2 Th 12-5

Cruse Andrea K 5078 Bigelow Rd West Valley, NY 14171

SWIS S/B/L ADDRESS & LEGAL DESCRIPTION & CK DIGIT

042200 29.002-1-16.15 Address: Nys Rte 240 Town of: Ashford

West Valley Central School:

NYS Tax & Finance School District Code:

9,400

62.00

15,161

Roll Sect. 1 314 - Rural vac<10

Parcel Acreage:

Account No.

Estimated State Aid:

Bank Code

CNTY 19,991,024

TOWN 144,476

PROPERTY TAXPAYER'S BILL OF RIGHTS

The Total Assessed Value of this property is:

The Uniform Percentage of Value used to establish assessments in your municipality was:

The assessor estimates the Full Market Value of this property as of July 1, 2012 was: If you feel your assessment is too high, you have the right to seek a reduction in the future. For further information,

please talk to your assessor or go to www.cattco.org/real_property. Please note that the period for filing complaints on the above assessment has passed.

Value Tax Purpose Full Value Estimate Value Exemption Exemption Tax Purpose Full Value Estimate

PROPERTY TAXES Taxing Purpose		Total Tax Levy	% Change From <u>Prior Year</u>	Taxable Assessed Value or Units	Rates per \$1000 or per Unit	Tax Amount	
County Tax - 2014		1,022,579	5.0	9,400.00	13.406789	126.02	
Medicaid		600,078	-2.0	9,400.00	7.867488	73.95	
Town Tax - 2014		414,872	36.5	9,400.00	5.419489	50.94	
West Valley Fire	TOTAL	167,093	0.0	9,400.00	2.094571	19.69	
West Valley Light	TOTAL	9,239	0.0	9,400.00	.743235	6.99	
If 65 or over, and this is your primary residence, you may be							

eligible for a Sr. Citizen exemption. You must apply by 3/1. For more information, call your assessor at 716/942-6016 Town Clerk/Tax Collector Office has been moved to the Front of the building. Please use front door.

Property description(s): 13-5-6

PENALTY SCHEDULE	Penalty/Interest	Amount	Total Due	TOTAL TAYES DIE
Due By: 01/31/2014	0.00	277.59	277.59	TOTAL TAXES DUE
02/28/2014	2.78	277.59	280.37	
03/31/2014	5 5 5	277.50	283 14	

\$277.59

Apply For Third Party Notification By: 11/30/2014

CHECK BOX [] AND RETURN ENTIRE BILL FOR RECEIPT

			14 TOWN & C		ŒS		Bill No. 000261 042200 29.002-1-16.15
Town of:	Ashford		RECEIVER'S	SIUB			
School:	West Valley Central	Pay By:	01/31/2014	0.00	277.59	277.59	Bank Code
Property Address:	Nys Rte 240	(02/28/2014	2.78	277.59	280.37	TOTAL TAXES DUE
1 7	,	(03/31/2014	5.55	277.59	283.14	\$277.59

Cruse Andrea K 5078 Bigelow Rd West Valley, NY 14171



* For Fiscal Year 01/01/2014 to 12/31/2014

* Warrant Date 12/11/2013

Bill No. Sequence No.

000262

Page No.

232 1 of 1

MAKE CHECKS PAYABLE TO:

Patricia R Dashnaw, Tax Coll PO Box 306

West Valley, NY 14171

716-942-6016 ext 8

TO PAY IN PERSON

Ashford Community Center 9377 Route 240 West Valley Jan Tu/Th 8-5 W 5-7 Sat 9-11 Feb Tu 8-2 Th 12-5

Mar Tu 8-2 Th 12-5

Cruz Fundador Jr Butticci Ann M 6693 Cross Rd Springville, NY 14141

SWIS S/B/L ADDRESS & LEGAL DESCRIPTION & CK DIGIT

19.002-1-12.1 042200

Address: Cross Rd Town of: Ashford

Griffith Institute School:

NYS Tax & Finance School District Code:

19,000

62.00

30.645

322 - Rural vac>10 Roll Sect. 1 Parcel Acreage: 32.50

Account No. 0087

Bank Code

Estimated State Aid:

CNTY 19,991,024

TOWN 144,476

PROPERTY TAXPAYER'S BILL OF RIGHTS

The Total Assessed Value of this property is:

The Uniform Percentage of Value used to establish assessments in your municipality was:

The assessor estimates the Full Market Value of this property as of July 1, 2012 was:

If you feel your assessment is too high, you have the right to seek a reduction in the future. For further information, please talk to your assessor or go to www.cattco.org/real_property. Please note that the period for filing complaints on the above assessment has passed.

Value Tax Purpose Full Value Estimate Value Exemption Exemption Tax Purpose Full Value Estimate

PROPERTY TAXES Taxing Purpose	Total Tax Levy	% Change From <u>Prior Year</u>	Taxable Assessed Value or Units	Rates per \$1000 or per Unit	Tax Amount				
									
County Tax - 2014	1,022,579	5.0	19,000.00	13.406789	254.73				
Medicaid	600,078	-2.0	19,000.00	7.867488	149.48				
Town Tax - 2014	414,872	36.5	19,000.00	5.419489	102.97				
West Valley Fire TOTAL	167,093	0.0	19,000.00	2.094571	39.80				
If 65 or over, and this is your primary residence, you may be									
eligible for a Sr. Citizen exemption.	eligible for a Sr. Citizen exemption. You must apply by 3/1.								

For more information, call your assessor at 716/942-6016 Town Clerk/Tax Collector Office has been moved to the Front of the building. Please use front door.

Property description(s): 72 06 06

PENALTY SCHEDULE	Penalty/Interest	Amount	Total Due	TOTAL TAVECDIE
Due By: 01/31/2014	0.00	546.98	546.98	TOTAL TAXES DUE
02/28/2014	5.47	546.98	552.45	
03/31/2014	10.94	546.98	557.92	

\$546.98

Apply For Third Party Notification By: 11/30/2014

CHECK BOX [] AND RETURN ENTIRE BILL FOR RECEIPT

Bill No. 000262 2014 TOWN & COUNTY TAXES 042200 19.002-1-12.1 RECEIVER'S STUB Ashford Town of: Pay By: 01/31/2014 **Bank Code** 0.00 546.98 546.98 School: Griffith Institute 02/28/2014 5.47 546.98 552.45 Property Address: TOTAL TAXES DUE Cross Rd 03/31/2014 10.94 546.98 557.92 \$546.98

Cruz Fundador Jr Butticci Ann M 6693 Cross Rd Springville, NY 14141



* For Fiscal Year 01/01/2014 to 12/31/2014

* Warrant Date 12/11/2013

Bill No. Sequence No.

000265

Roll Sect. 1

Page No.

233 1 of 1

MAKE CHECKS PAYABLE TO:

Patricia R Dashnaw, Tax Coll PO Box 306

West Valley, NY 14171

716-942-6016 ext 8

TO PAY IN PERSON

Ashford Community Center 9377 Route 240 West Valley Jan Tu/Th 8-5 W 5-7 Sat 9-11 Feb Tu 8-2 Th 12-5

Mar Tu 8-2 Th 12-5

Cussen Myrtle M 9561 Nys Rte 240 West Valley, NY 14171

SWIS S/B/L ADDRESS & LEGAL DESCRIPTION & CK DIGIT

29.007-1-39 042200

Address: 9561 Nys Rte 240

Town of: Ashford

School: West Valley Central

NYS Tax & Finance School District Code:

210 - 1 Family Res Parcel Acreage: 1.31

55,900

62.00

90.161

Account No.

Bank Code

CNTY 19,991,024 **Estimated State Aid:**

TOWN 144,476

PROPERTY TAXPAYER'S BILL OF RIGHTS

The Total Assessed Value of this property is:

The Uniform Percentage of Value used to establish assessments in your municipality was:

The assessor estimates the Full Market Value of this property as of July 1, 2012 was:

If you feel your assessment is too high, you have the right to seek a reduction in the future. For further information, please talk to your assessor or go to www.cattco.org/real_property. Please note that the period for filing complaints on the above assessment has passed.

Value Tax Purpose Full Value Estimate Value Exemption Exemption Tax Purpose Full Value Estimate

PROPERTY TAXE Taxing Purpose	<u>SS</u>	Total Tax Levy	% Change From <u>Prior Year</u>	Taxable Assessed Value or Units	Rates per \$1000 or per Unit	Tax Amount		
County Tax - 2014		1,022,579	5.0	55,900.00	13.406789	749.44		
Medicaid		600,078	-2.0	55,900.00	7.867488	439.79		
Town Tax - 2014		414,872	36.5	55,900.00	5.419489	302.95		
School Relevy						1,581.18		
West Valley Fire	TOTAL	167,093	0.0	55,900.00	2.094571	117.09		
West Valley Light	TOTAL	9,239	0.0	55,900.00	.743235	41.55		
If 65 or over, and this is your primary residence, you may be								

eligible for a Sr. Citizen exemption. You must apply by 3/1. For more information, call your assessor at 716/942-6016 Town Clerk/Tax Collector Office has been moved to the Front of the building. Please use front door.

Property description(s): 22/23 05 06

PENALTY SCHEDULE	Penalty/Interest	Amount	Total Due	TOTAL TAVECDIE
Due By: 01/31/2014	0.00	3,232.00	3,232.00	TOTAL TAXES DUE
02/28/2014	32.32	3,232.00	3,264.32	
03/31/2014	64.64	3,232.00	3,296.64	

\$3,232.00

Apply For Third Party Notification By: 11/30/2014

CHECK BOX [] AND RETURN ENTIRE BILL FOR RECEIPT

Bill No. 000265 2014 TOWN & COUNTY TAXES 042200 RECEIVER'S STUB 29.007-1-39 Ashford Town of: Pay By: 01/31/2014 **Bank Code** 0.00 3,232.00 3,232.00 School: West Valley Central 02/28/2014 32.32 3,232.00 3,264.32 Property Address: 9561 Nys Rte 240 TOTAL TAXES DUE 03/31/2014 64.64 3,296.64 3.232.00 \$3,232.00

Cussen Myrtle M 9561 Nys Rte 240 West Valley, NY 14171



* For Fiscal Year 01/01/2014 to 12/31/2014

* Warrant Date 12/11/2013

Bill No. Sequence No.

000266 234

Page No.

1 of 1

MAKE CHECKS PAYABLE TO:

Patricia R Dashnaw, Tax Coll PO Box 306

West Valley, NY 14171

716-942-6016 ext 8

TO PAY IN PERSON

Ashford Community Center 9377 Route 240 West Valley Jan Tu/Th 8-5 W 5-7 Sat 9-11

Feb Tu 8-2 Th 12-5 Mar Tu 8-2 Th 12-5

Cutts Jane

512 Doverwood Dr

Oakville, ON L6H 6N4, Canada

SWIS S/B/L ADDRESS & LEGAL DESCRIPTION & CK DIGIT

28.004-2-10 042200

Address: 8984 Us Rte 219

Town of: Ashford

West Valley Central School:

NYS Tax & Finance School District Code:

240 - Rural res Roll Sect. 1 Parcel Acreage: 15.00

74,300

62.00

119.839

Account No.

Bank Code

Estimated State Aid:

CNTY 19,991,024

TOWN 144,476

PROPERTY TAXPAYER'S BILL OF RIGHTS

The Total Assessed Value of this property is:

The Uniform Percentage of Value used to establish assessments in your municipality was:

The assessor estimates the Full Market Value of this property as of July 1, 2012 was:

If you feel your assessment is too high, you have the right to seek a reduction in the future. For further information, please talk to your assessor or go to www.cattco.org/real_property. Please note that the period for filing complaints on the above assessment has passed.

Value Tax Purpose Full Value Estimate Value Exemption Exemption Tax Purpose Full Value Estimate

PROPERTY TAXES	<u>S</u>		% Change From	Taxable Assessed Value or Units	Rates per \$1000		
Taxing Purpose		Total Tax Levy	Prior Year		or per Unit	Tax Amount	
County Tax - 2014		1,022,579	5.0	74,300.00	13.406789	996.12	
Medicaid		600,078	-2.0	74,300.00	7.867488	584.55	
Town Tax - 2014		414,872	36.5	74,300.00	5.419489	402.67	
West Valley Fire	TOTAL	167,093	0.0	74,300.00	2.094571	155.63	
If 65 or over, and this is your primary residence, you may be							

eligible for a Sr. Citizen exemption. You must apply by 3/1. For more information, call your assessor at 716/942-6016 Town Clerk/Tax Collector Office has been moved to the Front of the building. Please use front door.

Property description(s): 44/45/52/53 05 06

PENALTY SCHEDULE	Penalty/Interest	Amount	Total Due	TOTAL TAXES DIE
Due By: 01/31/2014	0.00	2,138.97	2,138.97	TOTAL TAXES DUE
02/28/2014	21.39	2,138.97	2,160.36	
03/31/2014	42.78	2,138.97	2,181.75	

\$2,138.97

000266

\$2,138.97

28.004-2-10

Apply For Third Party Notification By: 11/30/2014

CHECK BOX [] AND RETURN ENTIRE BILL FOR RECEIPT

2014 TOWN & COUNTY TAXES RECEIVER'S STUB

Pay By: 01/31/2014 0.00 2.138.97 2.138.97 02/28/2014 21.39 2,138.97 2,160.36 03/31/2014 42.78 2,138.97 2,181.75

Bank Code TOTAL TAXES DUE

Bill No.

042200

Cutts Jane 512 Doverwood Dr Oakville, ON L6H 6N4.Canada

Town of:

School:

Property Address:

Ashford

West Valley Central

8984 Us Rte 219



* For Fiscal Year 01/01/2014 to 12/31/2014

* Warrant Date 12/11/2013

Bill No. Sequence No.

000267 235

Page No. 1 of 1

MAKE CHECKS PAYABLE TO:

Patricia R Dashnaw, Tax Coll PO Box 306

West Valley, NY 14171

716-942-6016 ext 8

TO PAY IN PERSON

Ashford Community Center 9377 Route 240 West Valley Jan Tu/Th 8-5 W 5-7 Sat 9-11

Feb Tu 8-2 Th 12-5 Mar Tu 8-2 Th 12-5

Cvcon Patricia A PO Box 54

West Valley, NY 14171

SWIS S/B/L ADDRESS & LEGAL DESCRIPTION & CK DIGIT

10.004-1-56 042200

Address: 10710 Dutch Hill Rd

Town of: Ashford

Griffith Institute School:

NYS Tax & Finance School District Code:

210 - 1 Family Res Roll Sect. 1 3.71

53,000

62.00

85,484

Parcel Acreage: 0940 Account No.

Bank Code

Estimated State Aid:

CNTY 19,991,024

TOWN 144,476

PROPERTY TAXPAYER'S BILL OF RIGHTS

The Total Assessed Value of this property is:

The Uniform Percentage of Value used to establish assessments in your municipality was: The assessor estimates the Full Market Value of this property as of July 1, 2012 was:

If you feel your assessment is too high, you have the right to seek a reduction in the future. For further information, please talk to your assessor or go to www.cattco.org/real_property. Please note that the period for filing complaints

on the above assessment has passed.

Front of the building. Please use front door.

Exemption	Value Tax Purpose	Full Value Estimate	Exemption	Value	Tax Purpose	Full Value Estimate
------------------	-------------------	---------------------	------------------	-------	-------------	---------------------

PROPERTY TAXES <u>Taxing Purpose</u>	Total Tax Levy	% Change From <u>Prior Year</u>	Taxable Assessed Value or Units	Rates per \$1000 or per Unit	Tax Amount		
County Tax - 2014	1,022,579	5.0	53,000.00	13.406789	710.56		
Medicaid	600,078	-2.0	53,000.00	7.867488	416.98		
Town Tax - 2014	414,872	36.5	53,000.00	5.419489	287.23		
West Valley Fire TOTAL	167,093	0.0	53,000.00	2.094571	111.01		
If 65 or over, and this is your pri	mary residence, you may be						
eligible for a Sr. Citizen exemption. You must apply by 3/1.							
For more information, call your assessor at 716/942-6016							
Town Clerk/Tax Collector Office	e has been moved to the						

Property description(s): 74 06 06 **AUTUMN VIEW SUB LOT 14**

izej/ziitez est	Amount	Total Due
0.00	1,525.78	1,525.78
15.26	1,525.78	1,541.04
30.52	1,525.78	1,556.30
	0.00 15.26	15.26 1,525.78

TOTAL TAXES DUE

\$1,525.78

000267

\$1,525.78

Apply For Third Party Notification By: 11/30/2014

1,556.30

CHECK BOX [] AND RETURN ENTIRE BILL FOR RECEIPT

Bill No. 2014 TOWN & COUNTY TAXES 042200 10.004-1-56 RECEIVER'S STUB Pay By: 01/31/2014 **Bank Code** 0.00 1,525.78 1,525.78 Griffith Institute 02/28/2014 15.26 1,525.78 1,541.04 10710 Dutch Hill Rd TOTAL TAXES DUE

30.52

03/31/2014

Cycon Patricia A PO Box 54 West Valley, NY 14171

Town of:

School:

Property Address:

Ashford



1,525.78

* For Fiscal Year 01/01/2014 to 12/31/2014

* Warrant Date 12/11/2013

Bill No. Sequence No.

Page No.

000268

236 1 of 1

MAKE CHECKS PAYABLE TO:

Patricia R Dashnaw, Tax Coll

West Valley, NY 14171

716-942-6016 ext 8

PO Box 306

TO PAY IN PERSON

Ashford Community Center 9377 Route 240 West Valley Jan Tu/Th 8-5 W 5-7 Sat 9-11 Feb Tu 8-2 Th 12-5

Mar Tu 8-2 Th 12-5

Czapla Benedict 9726 Us Rte 219 West Valley, NY 14171

SWIS S/B/L ADDRESS & LEGAL DESCRIPTION & CK DIGIT

19.004-1-9.2 042200 Address: Us Rte 219 Town of: Ashford

West Valley Central School:

NYS Tax & Finance School District Code:

31.900

62.00

51.452

270 - Mfg housing Roll Sect. 1 **Parcel Dimensions:** 118.00 X 177.72

Account No. 1120

Bank Code

Estimated State Aid:

CNTY 19,991,024

TOWN 144,476

PROPERTY TAXPAYER'S BILL OF RIGHTS

The Total Assessed Value of this property is:

Town Clerk/Tax Collector Office has been moved to the

Front of the building. Please use front door.

The Uniform Percentage of Value used to establish assessments in your municipality was: The assessor estimates the Full Market Value of this property as of July 1, 2012 was:

If you feel your assessment is too high, you have the right to seek a reduction in the future. For further information, please talk to your assessor or go to www.cattco.org/real_property. Please note that the period for filing complaints on the above assessment has passed.

Value Tax Purpose Full Value Estimate Value Exemption Exemption Tax Purpose Full Value Estimate

PROPERTY TAXE	<u>S</u>		% Change From	Taxable Assessed Value or Units	Rates per \$1000			
Taxing Purpose		Total Tax Levy	Prior Year	1	or per Unit	Tax Amount		
County Tax - 2014		1,022,579	5.0	31,900.00	13.406789	427.68		
Medicaid		600,078	-2.0	31,900.00	7.867488	250.97		
Town Tax - 2014		414,872	36.5	31,900.00	5.419489	172.88		
West Valley Fire	TOTAL	167,093	0.0	31,900.00	2.094571	66.82		
If 65 or over, and this is your primary residence, you may be								
eligible for a Sr. Citizen exemption. You must apply by 3/1.								
For more information, call your assessor at 716/942-6016								

Property description(s): 63 05 06

Penalty/Interest	<u>Amount</u>	Total Due
0.00	918.35	918.35
9.18	918.35	927.53
18.37	918.35	936.72
	0.00 9.18	0.00 918.35 9.18 918.35

TOTAL TAXES DUE

\$918.35

Apply For Third Party Notification By: 11/30/2014

CHECK BOX [] AND RETURN ENTIRE BILL FOR RECEIPT

Bill No. 000268 2014 TOWN & COUNTY TAXES 042200 19.004-1-9.2 RECEIVER'S STUB Ashford Town of: Pay By: 01/31/2014 **Bank Code** 0.00 918.35 918.35 School: West Valley Central 02/28/2014 9.18 918.35 927.53 Property Address: Us Rte 219 TOTAL TAXES DUE 03/31/2014 18.37 918.35 936.72 \$918.35

Czapla Benedict 9726 Us Rte 219 West Valley, NY 14171



* For Fiscal Year 01/01/2014 to 12/31/2014

* Warrant Date 12/11/2013

Bill No. Sequence No.

000269

Page No.

237 1 of 1

MAKE CHECKS PAYABLE TO:

Patricia R Dashnaw, Tax Coll PO Box 306

716-942-6016 ext 8

West Valley, NY 14171

TO PAY IN PERSON

Ashford Community Center 9377 Route 240 West Valley Jan Tu/Th 8-5 W 5-7 Sat 9-11 Feb Tu 8-2 Th 12-5 Mar Tu 8-2 Th 12-5

Czapla Elizabeth A Czapla Eric 9728 Us Rte 219 West Valley, NY 14171

SWIS S/B/L ADDRESS & LEGAL DESCRIPTION & CK DIGIT

19.004-1-9.1 042200 Address: 9728 Us Rte 219

Town of: Ashford

West Valley Central School:

NYS Tax & Finance School District Code: 271 - Mfg housings Roll Sect. 1

Parcel Acreage: 9.30

35,700

62.00

57.581

Account No.

Bank Code

CNTY 19,991,024 **Estimated State Aid:**

TOWN 144,476

PROPERTY TAXPAYER'S BILL OF RIGHTS

The Total Assessed Value of this property is:

The Uniform Percentage of Value used to establish assessments in your municipality was: The assessor estimates the Full Market Value of this property as of July 1, 2012 was:

If you feel your assessment is too high, you have the right to seek a reduction in the future. For further information, please talk to your assessor or go to www.cattco.org/real_property. Please note that the period for filing complaints on the above assessment has passed.

Town Clerk/Tax Collector Office has been moved to the

Front of the building. Please use front door.

<u>Exemption</u>	<u>Value</u> <u>Tax Purpose</u>	Full Value Estimate	<u>Exemption</u>	<u>Value</u> <u>Tax Purpose</u>	Full Value Estimate
Aged C/t/s	11,781 COUNTY	19,002	Aged C/t/s	11,781 TOWN	19,002

PROPERTY TAXES <u>Taxing Purpose</u>	<u>S</u>	Total Tax Levy	% Change From <u>Prior Year</u>	Taxable Assessed Value or Units	Rates per \$1000 or per Unit	Tax Amount			
County Tax - 2014		1,022,579	5.0	23,919.00	13.406789	320.68			
Medicaid		600,078	-2.0	23,919.00	7.867488	188.18			
Town Tax - 2014		414,872	36.5	23,919.00	5.419489	129.63			
West Valley Fire	TOTAL	167,093	0.0	35,700.00	2.094571	74.78			
If 65 or over, and this is your primary residence, you may be									
eligible for a Sr. Citizen exemption. You must apply by 3/1.									
For more information,	For more information, call your assessor at 716/942-6016								

Property description(s): 63 05 06

renaity/interest	Amount	<u> 10tai Due</u>
0.00	713.27	713.27
7.13	713.27	720.40
14.27	713.27	727.54
	0.00 7.13	0.00 713.27 7.13 713.27

TOTAL TAXES DUE

\$713.27

Apply For Third Party Notification By: 11/30/2014

CHECK BOX [] AND RETURN ENTIRE BILL FOR RECEIPT

Bill No. 000269 2014 TOWN & COUNTY TAXES 042200 19.004-1-9.1 RECEIVER'S STUB Ashford Town of: **Bank Code** Pay By: 01/31/2014 0.00 713.27 713.27 School: West Valley Central 02/28/2014 7.13 713.27 720.40 Property Address: 9728 Us Rte 219 TOTAL TAXES DUE 03/31/2014 727.54 14.27 713.27 \$713.27

Czapla Elizabeth A Czapla Eric 9728 Us Rte 219 West Valley, NY 14171



* For Fiscal Year 01/01/2014 to 12/31/2014

* Warrant Date 12/11/2013

Bill No. Sequence No.

000272

Page No.

238 1 of 1

MAKE CHECKS PAYABLE TO:

Patricia R Dashnaw, Tax Coll PO Box 306

West Valley, NY 14171

716-942-6016 ext 8

TO PAY IN PERSON

Ashford Community Center 9377 Route 240 West Valley Jan Tu/Th 8-5 W 5-7 Sat 9-11

Feb Tu 8-2 Th 12-5 Mar Tu 8-2 Th 12-5

Czapla Jonathan M 44 East Ave Springville, NY 14141 SWIS S/B/L ADDRESS & LEGAL DESCRIPTION & CK DIGIT

20.004-1-46 042200

Address: 9652 Nys Rte 240

Town of: Ashford

School: West Valley Central

NYS Tax & Finance School District Code:

73,000

62.00

117,742

210 - 1 Family Res Roll Sect. 1 **Parcel Dimensions:** 110.00 X 135.00

Account No.

Bank Code

Estimated State Aid:

CNTY 19,991,024

TOWN 144,476

PROPERTY TAXPAYER'S BILL OF RIGHTS

The Total Assessed Value of this property is:

The Uniform Percentage of Value used to establish assessments in your municipality was:

The assessor estimates the Full Market Value of this property as of July 1, 2012 was:

If you feel your assessment is too high, you have the right to seek a reduction in the future. For further information, please talk to your assessor or go to www.cattco.org/real_property. Please note that the period for filing complaints on the above assessment has passed.

Value Tax Purpose Full Value Estimate Value Exemption Exemption Tax Purpose Full Value Estimate

PROPERTY TAXES <u>Taxing Purpose</u>	Total Tax Levy	% Change From <u>Prior Year</u>	Taxable Assessed Value or Units	Rates per \$1000 or per Unit	Tax Amount			
County Tax - 2014	1,022,579	5.0	73,000.00	13.406789	978.70			
Medicaid	600,078	-2.0	73,000.00	7.867488	574.33			
Town Tax - 2014	414,872	36.5	73,000.00	5.419489	395.62			
West Valley Fire TOTAL	167,093	0.0	73,000.00	2.094571	152.90			
West Valley Light TOTAL	9,239	0.0	73,000.00	.743235	54.26			
If 65 or over, and this is your primary residence, you may be								

eligible for a Sr. Citizen exemption. You must apply by 3/1. For more information, call your assessor at 716/942-6016 Town Clerk/Tax Collector Office has been moved to the Front of the building. Please use front door.

Property description(s): 15 05 06

PENALTY SCHEDULE	Penaity/Interest	<u>Amount</u>	Total Due
Due By: 01/31/2014	0.00	2,155.81	2,155.81
02/28/2014	21.56	2,155.81	2,177.37
03/31/2014	43.12	2,155.81	2,198.93

TOTAL TAXES DUE

\$2,155.81

000272

\$2,155.81

20.004-1-46

TOTAL TAXES DUE

Bill No.

042200

Bank Code

Apply For Third Party Notification By: 11/30/2014

Ashford

West Valley Central

9652 Nys Rte 240

CHECK BOX [] AND RETURN ENTIRE BILL FOR RECEIPT

2014 TOWN & COUNTY TAXES RECEIVER'S STUB

Pay By: 01/31/2014 0.00 2.155.81 2.155.81 02/28/2014 21.56 2,155.81 2,177.37 03/31/2014 2,155.81 2,198.93 43.12

Czapla Jonathan M 44 East Ave Springville, NY 14141

Town of:

School:

Property Address:

* For Fiscal Year 01/01/2014 to 12/31/2014

* Warrant Date 12/11/2013

Bill No. Sequence No.

2.00

000273 239

Page No. 1 of 1

MAKE CHECKS PAYABLE TO:

Patricia R Dashnaw, Tax Coll PO Box 306

West Valley, NY 14171

716-942-6016 ext 8

TO PAY IN PERSON

Ashford Community Center 9377 Route 240 West Valley Jan Tu/Th 8-5 W 5-7 Sat 9-11 Feb Tu 8-2 Th 12-5

Mar Tu 8-2 Th 12-5

Dahlman Ann H 9636 Rte 240 West Valley, NY 14171

SWIS S/B/L ADDRESS & LEGAL DESCRIPTION & CK DIGIT

20.004-1-44 042200

Address: 9636 Nys Rte 240

Town of: Ashford

School: West Valley Central

NYS Tax & Finance School District Code:

62,400

62.00

100.645

210 - 1 Family Res Roll Sect. 1

Parcel Acreage:

Account No.

Estimated State Aid:

Bank Code

CNTY 19,991,024

TOWN 144,476

PROPERTY TAXPAYER'S BILL OF RIGHTS

The Total Assessed Value of this property is:

The Uniform Percentage of Value used to establish assessments in your municipality was:

The assessor estimates the Full Market Value of this property as of July 1, 2012 was:

If you feel your assessment is too high, you have the right to seek a reduction in the future. For further information, please talk to your assessor or go to www.cattco.org/real_property. Please note that the period for filing complaints

on the above assessment has passed.

For more information, call your assessor at 716/942-6016 Town Clerk/Tax Collector Office has been moved to the

Exemption	Value	Tax Purpose	Full Value Estimate	Exemption	<u>Value</u>	Tax Purpose	Full Value Estimate

PROPERTY TAXES		% Change From	Taxable Assessed Value or Units	Rates per \$1000				
Taxing Purpose	Total Tax Levy	Prior Year		or per Unit	Tax Amount			
County Tax - 2014	1,022,579	5.0	62,400.00	13.406789	836.58			
Medicaid	600,078	-2.0	62,400.00	7.867488	490.93			
Town Tax - 2014	414,872	36.5	62,400.00	5.419489	338.18			
West Valley Fire TOTAL	L 167,093	0.0	62,400.00	2.094571	130.70			
West Valley Light TOTAL	L 9,239	0.0	62,400.00	.743235	46.38			
If 65 or over, and this is your primary residence, you may be								
eligible for a Sr. Citizen exemption. You must apply by 3/1.								

Property description(s): 15 05 06

Front of the building. Please use front door.

Penaity/Interest	<u>Amount</u>	<u> 1 otai Due</u>
0.00	1,842.77	1,842.77
18.43	1,842.77	1,861.20
36.86	1,842.77	1,879.63
	0.00 18.43	0.00 1,842.77 18.43 1,842.77

TOTAL TAXES DUE

\$1,842.77

000273

20.004-1-44

Apply For Third Party Notification By: 11/30/2014

9636 Nys Rte 240

CHECK BOX [] AND RETURN ENTIRE BILL FOR RECEIPT

2014 TOWN & COUNTY TAXES RECEIVER'S STUB Ashford Town of: Pay By: 01/31/2014 School: West Valley Central

0.00 1.842.77 1.842.77 02/28/2014 18.43 1,842.77 03/31/2014 1,842.77 36.86

Bank Code 1,861.20 1,879.63

Bill No.

042200

TOTAL TAXES DUE \$1,842.77

Dahlman Ann H 9636 Rte 240 West Valley, NY 14171

Property Address:



* For Fiscal Year 01/01/2014 to 12/31/2014

* Warrant Date 12/11/2013

Bill No. Sequence No.

8.21

000274 240

Page No.

1 of 1

MAKE CHECKS PAYABLE TO:

Patricia R Dashnaw, Tax Coll PO Box 306

716-942-6016 ext 8

West Valley, NY 14171

TO PAY IN PERSON

Ashford Community Center 9377 Route 240 West Valley Jan Tu/Th 8-5 W 5-7 Sat 9-11 Feb Tu 8-2 Th 12-5

Mar Tu 8-2 Th 12-5

Dahlman Ann H Tr Dahlman Gregory Tr 9636 Route 240 West Valley, NY 14171 SWIS S/B/L ADDRESS & LEGAL DESCRIPTION & CK DIGIT

20.004-1-43 042200

Address: 9636 Nys Rte 240

Town of: Ashford

School: West Valley Central

NYS Tax & Finance School District Code:

9,400

62.00

15,161

312 - Vac w/imprv Roll Sect. 1

Parcel Acreage:

Account No.

Bank Code

Estimated State Aid:

CNTY 19,991,024

TOWN 144,476

PROPERTY TAXPAYER'S BILL OF RIGHTS

The Total Assessed Value of this property is:

The Uniform Percentage of Value used to establish assessments in your municipality was: The assessor estimates the Full Market Value of this property as of July 1, 2012 was:

If you feel your assessment is too high, you have the right to seek a reduction in the future. For further information, please talk to your assessor or go to www.cattco.org/real_property. Please note that the period for filing complaints on the above assessment has passed.

Value Tax Purpose Full Value Estimate Value Exemption Exemption Tax Purpose Full Value Estimate

PROPERTY TAXES Taxing Purpose	Total Tax Levy	% Change From <u>Prior Year</u>	Taxable Assessed Value or Units	Rates per \$1000 or per Unit	Tax Amount		
County Tax - 2014	1,022,579	5.0	9,400.00	13.406789	126.02		
Medicaid	600,078	-2.0	9,400.00	7.867488	73.95		
Town Tax - 2014	414,872	36.5	9,400.00	5.419489	50.94		
West Valley Fire TO	TAL 167,093	0.0	9,400.00	2.094571	19.69		
West Valley Light TO	TAL 9,239	0.0	5,640.00	.743235	4.19		
If 65 or over, and this is your primary residence, you may be							

eligible for a Sr. Citizen exemption. You must apply by 3/1. For more information, call your assessor at 716/942-6016 Town Clerk/Tax Collector Office has been moved to the Front of the building. Please use front door.

Property description(s): 15 05 06

PENALTY SCHEDULE	Penalty/Interest	Amount	Total Due	TOTAL TAVECDIE
Due By: 01/31/2014	0.00	274.79	274.79	TOTAL TAXES DUE
02/28/2014	2.75	274.79	277.54	
03/31/2014	5.50	274.79	280.29	

\$274.79

Apply For Third Party Notification By: 11/30/2014

CHECK BOX [] AND RETURN ENTIRE BILL FOR RECEIPT

Bill No. 000274 2014 TOWN & COUNTY TAXES 042200 RECEIVER'S STUB 20.004-1-43 Ashford Town of: Pay By: 01/31/2014 **Bank Code** 0.00 274.79 274.79 School: West Valley Central 02/28/2014 2.75 274.79 277.54 Property Address: 9636 Nys Rte 240 TOTAL TAXES DUE 03/31/2014 5.50 274.79 280.29 \$274.79

Dahlman Ann H Tr Dahlman Gregory Tr 9636 Route 240 West Valley, NY 14171



* For Fiscal Year 01/01/2014 to 12/31/2014

* Warrant Date 12/11/2013

Bill No. Sequence No.

000275

Page No.

241 1 of 1

MAKE CHECKS PAYABLE TO:

Patricia R Dashnaw, Tax Coll PO Box 306

West Valley, NY 14171

716-942-6016 ext 8

TO PAY IN PERSON

Ashford Community Center 9377 Route 240 West Valley Jan Tu/Th 8-5 W 5-7 Sat 9-11 Feb Tu 8-2 Th 12-5

Mar Tu 8-2 Th 12-5

Dahlman Ann H Tr Dahlman Gregory Tr 9636 NYS Rte 240 West Valley, NY 14171

SWIS S/B/L ADDRESS & LEGAL DESCRIPTION & CK DIGIT

29.007-1-5 042200

Address: 5370 Williams St

Town of: Ashford

West Valley Central School:

NYS Tax & Finance School District Code:

220 - 2 Family Res Roll Sect. 1 **Parcel Dimensions:** 125.00 X 159.00

Account No.

Bank Code

CNTY 19,991,024 **Estimated State Aid:**

58,800

62.00

94.839

TOWN 144,476

PROPERTY TAXPAYER'S BILL OF RIGHTS

The Total Assessed Value of this property is:

The Uniform Percentage of Value used to establish assessments in your municipality was: The assessor estimates the Full Market Value of this property as of July 1, 2012 was:

If you feel your assessment is too high, you have the right to seek a reduction in the future. For further information, please talk to your assessor or go to www.cattco.org/real_property. Please note that the period for filing complaints

on the above assessment has passed.

Exemption	<u>Value</u>	Tax Purpose	Full Value Estimate	<u>Exemption</u>	<u>Value</u>	Tax Purpose	Full Value Estimate

PROPERTY TAXES		% Change From	Taxable Assessed Value or Units	Rates per \$1000			
Taxing Purpose	Total Tax Levy	Prior Year		or per Unit	Tax Amount		
County Tax - 2014	1,022,579	5.0	58,800.00	13.406789	788.32		
Medicaid	600,078	-2.0	58,800.00	7.867488	462.61		
Town Tax - 2014	414,872	36.5	58,800.00	5.419489	318.67		
West Valley Light TOTAL	9,239	0.0	58,800.00	.743235	43.70		
If 65 or over, and this is your primary residence, you may be							
eligible for a Sr. Citizen exemption	You must apply by 3/1.						

For more information, call your assessor at 716/942-6016 Town Clerk/Tax Collector Office has been moved to the Front of the building. Please use front door.

Property description(s): 15 05 06

Penaity/Interest	Amount	<u> 1 otal Due</u>	
0.00	1,613.30	1,613.30	T
16.13	1,613.30	1,629.43	
32.27	1,613.30	1,645.57	
	0.00 16.13	0.00 1,613.30 16.13 1,613.30	0.00 1,613.30 1,613.30 16.13 1,613.30 1,629.43

OTAL TAXES DUE

\$1,613.30

Apply For Third Party Notification By: 11/30/2014

5370 Williams St

CHECK BOX [] AND RETURN ENTIRE BILL FOR RECEIPT

2014 TOWN & COUNTY TAXES RECEIVER'S STUB Ashford Town of: School: West Valley Central

Pay By: 01/31/2014 0.00 1.613.30 1,613.30 02/28/2014 16.13 1,613.30 1,629.43 03/31/2014 1,613.30 1,645.57 32.27

Bank Code TOTAL TAXES DUE

042200

Bill No.

\$1,613.30

000275

29.007-1-5

Dahlman Ann H Tr Dahlman Gregory Tr 9636 NYS Rte 240 West Valley, NY 14171

Property Address:



* For Fiscal Year 01/01/2014 to 12/31/2014

* Warrant Date 12/11/2013

Bill No. Sequence No.

1.37

000276 242

Page No. 1 of 1

MAKE CHECKS PAYABLE TO:

Patricia R Dashnaw, Tax Coll

PO Box 306

716-942-6016 ext 8

West Valley, NY 14171

Ashford Community Center 9377 Route 240 West Valley Jan Tu/Th 8-5 W 5-7 Sat 9-11 Feb Tu 8-2 Th 12-5

Mar Tu 8-2 Th 12-5

TO PAY IN PERSON

Dahlman Ann H Tr

Dahlman Gregory Tr 9636 NYS Rte 240 West Valley, NY 14171 SWIS S/B/L ADDRESS & LEGAL DESCRIPTION & CK DIGIT

29.011-2-3 042200

Address: 5369/5373 Depot St

Town of: Ashford

School: West Valley Central

NYS Tax & Finance School District Code:

280 - Res Multiple Roll Sect. 1

Parcel Acreage:

Account No.

Bank Code

CNTY 19,991,024 **Estimated State Aid:**

137.500

62.00

221,774

TOWN 144,476

PROPERTY TAXPAYER'S BILL OF RIGHTS

The Total Assessed Value of this property is:

The Uniform Percentage of Value used to establish assessments in your municipality was:

The assessor estimates the Full Market Value of this property as of July 1, 2012 was:

If you feel your assessment is too high, you have the right to seek a reduction in the future. For further information, please talk to your assessor or go to www.cattco.org/real_property. Please note that the period for filing complaints on the above assessment has passed.

Value Tax Purpose Full Value Estimate Value Exemption Exemption Tax Purpose Full Value Estimate

PROPERTY TAXES <u>Taxing Purpose</u>	<u>l</u>	Total Tax Levy	% Change From <u>Prior Year</u>	Taxable Assessed Value or Units	Rates per \$1000 or per Unit	Tax Amount
County Tax - 2014		1,022,579	5.0	137,500.00	13.406789	1,843.43
Medicaid		600,078	-2.0	137,500.00	7.867488	1,081.78
Town Tax - 2014		414,872	36.5	137,500.00	5.419489	745.18
West Valley Fire	TOTAL	167,093	0.0	137,500.00	2.094571	288.00
West Valley Light	TOTAL	9,239	0.0	137,500.00	.743235	102.19
If 65 or over, and this	is your prima	ry residence, you may be				

eligible for a Sr. Citizen exemption. You must apply by 3/1. For more information, call your assessor at 716/942-6016 Town Clerk/Tax Collector Office has been moved to the Front of the building. Please use front door.

Property description(s): 14 05 06

PENALTY SCHEDULE	Penalty/Interest	Amount	Total Due	ТОТАТ
Due By: 01/31/2014	0.00	4,060.58	4,060.58	TOTAL
02/28/2014	40.61	4,060.58	4,101.19	
03/31/2014	81.21	4.060.58	4.141.79	

L TAXES DUE

\$4,060.58

Apply For Third Party Notification By: 11/30/2014

CHECK BOX [] AND RETURN ENTIRE BILL FOR RECEIPT

2014 TOWN & COUNTY TAXES RECEIVER'S STUB

Pay By: 01/31/2014 0.00 4.060.58 4.060.58 02/28/2014 40.61 4,060.58 03/31/2014 81.21 4,060.58

4,101.19 4,141.79

Bill No.

Bank Code

042200

TOTAL TAXES DUE

\$4,060.58

000276

29.011-2-3

Dahlman Ann H Tr Dahlman Gregory Tr 9636 NYS Rte 240 West Valley, NY 14171

Town of:

School:

Property Address:

Ashford

West Valley Central

5369/5373 Depot St



* For Fiscal Year 01/01/2014 to 12/31/2014

* Warrant Date 12/11/2013

Bill No. Sequence No.

000277 243

Page No. 243

MAKE CHECKS PAYABLE TO:

Patricia R Dashnaw, Tax Coll PO Box 306

West Valley, NY 14171

716-942-6016 ext 8

TO PAY IN PERSON

Ashford Community Center 9377 Route 240 West Valley Jan Tu/Th 8-5 W 5-7 Sat 9-11 Feb Tu 8-2 Th 12-5 Mar Tu 8-2 Th 12-5

Dahlman Gregory 9767 Burns Hill Rd West Valley, NY 14171

SWIS S/B/L ADDRESS & LEGAL DESCRIPTION & CK DIGIT

042200 29.007-1-9 Address: Williams St **Town of:** Ashford

School: West Valley Central

NYS Tax & Finance School District Code:

4,200

62.00

6,774

314 - Rural vac<10 **Roll Sect.** 1 **Parcel Dimensions:** 90.00 X 185.00

Account No. 1253

Bank Code

Estimated State Aid:

CNTY 19,991,024

TOWN 144,476

PROPERTY TAXPAYER'S BILL OF RIGHTS

The Uniform Percentage of Value used to esta

The Uniform Percentage of Value used to establish assessments in your municipality was:
The assessor estimates the Full Market Value of this property as of July 1, 2012 was:

If you feel your assessment is too high, you have the right to seek a reduction in the future. For further information, please talk to your assessor or go to www.cattco.org/real_property. Please note that the period for filing complaints on the above assessment has passed.

<u>Exemption</u> <u>Value</u> <u>Tax Purpose</u> <u>Full Value Estimate</u> <u>Exemption</u> <u>Value</u> <u>Tax Purpose</u> <u>Full Value Estimate</u>

PROPERTY TAXES <u>Taxing Purpose</u>	Total Tax Levy	% Change From <u>Prior Year</u>	Taxable Assessed Value or Units	Rates per \$1000 or per Unit	Tax Amount	
County Tax - 2014	1,022,579	5.0	4,200.00	13.406789	56.31	
Medicaid	600,078	-2.0	4,200.00	7.867488	33.04	
Town Tax - 2014	414,872	36.5	4,200.00	5.419489	22.76	
West Valley Fire TOTAL	167,093	0.0	4,200.00	2.094571	8.80	
West Valley Light TOTAL	9,239	0.0	4,200.00	.743235	3.12	
If 65 or over, and this is your primary residence, you may be						
eligible for a Sr. Citizen exemp	otion. You must apply by 3/1.					

Property description(s): 15 05 06

Front of the building. Please use front door.

For more information, call your assessor at 716/942-6016 Town Clerk/Tax Collector Office has been moved to the

PENALTY SCHEDULE	Penalty/Interest	Amount	Total Due
Due By: 01/31/2014	0.00	124.03	124.03
02/28/2014	1.24	124.03	125.27
03/31/2014	2.48	124.03	126.51

TOTAL TAXES DUE

\$124.03

Apply For Third Party Notification By: 11/30/2014

Taxes paid by _____CA CH

CHECK BOX [] AND RETURN ENTIRE BILL FOR RECEIPT

		20	14 TOWN & (COUNTY TAX	XES		Bill No.	000277
Town of:	Ashford		RECEIVER'S	S STUB			042200	29.007-1-9
School:	West Valley Central	Pay By:	01/31/2014	0.00	124.03	124.03	Bank Code	
Property Address:	Williams St		02/28/2014	1.24	124.03	125.27	TOTAL T	AXES DUE
	Williams St		03/31/2014	2.48	124.03	126.51	TOTAL	\$124.03

Dahlman Gregory 9767 Burns Hill Rd West Valley, NY 14171



* For Fiscal Year 01/01/2014 to 12/31/2014

* Warrant Date 12/11/2013

Bill No. Sequence No.

000279 244

Page No.

244 1 of 1

MAKE CHECKS PAYABLE TO:

Patricia R Dashnaw, Tax Coll PO Box 306

West Valley, NY 14171

716-942-6016 ext 8

TO PAY IN PERSON

Ashford Community Center 9377 Route 240 West Valley Jan Tu/Th 8-5 W 5-7 Sat 9-11 Feb Tu 8-2 Th 12-5 Mar Tu 8-2 Th 12-5

Dahlman Gregory J 9767 Burns Hill Rd West Valley, NY 14171

SWIS S/B/L ADDRESS & LEGAL DESCRIPTION & CK DIGIT

042200 29.007-1-8 Address: Williams St **Town of:** Ashford

School: West Valley Central

NYS Tax & Finance School District Code:

4,000

62.00

6,452

314 - Rural vac<10 **Roll Sect.** 1 **Parcel Dimensions:** 100.00 X 159.00

Account No. 0147

Bank Code

Estimated State Aid:

CNTY 19,991,024

TOWN 144,476

PROPERTY TAXPAYER'S BILL OF RIGHTS

The Uniform Percentage of Value used to esta

The Uniform Percentage of Value used to establish assessments in your municipality was:

The assessor estimates the Full Market Value of this property as of July 1, 2012 was:

If you feel your assessment is too high, you have the right to seek a reduction in the future. For further information, please talk to your assessor or go to www.cattco.org/real_property. Please note that the period for filing complaints on the above assessment has passed.

Exemption Value Tax Purpose Full Value Estimate Exemption Value Tax Purpose Full Value Estimate

PROPERTY TAXES Taxing Purpose	Total Tax Levy	% Change From <u>Prior Year</u>	Taxable Assessed Value or Units	Rates per \$1000 or per Unit	Tax Amount	
County Tax - 2014	1,022,579	5.0	4,000.00	13.406789	53.63	
Medicaid	600,078	-2.0	4,000.00	7.867488	31.47	
Town Tax - 2014	414,872	36.5	4,000.00	5.419489	21.68	
West Valley Light TOTAL	9,239	0.0	4,000.00	.743235	2.97	
If 65 or over, and this is your pri	mary residence, you may be					
eligible for a Sr. Citizen exemption. You must apply by 3/1.						
For more information, call your	assessor at 716/942-6016					

Property description(s): 15 05 06

Town Clerk/Tax Collector Office has been moved to the

Front of the building. Please use front door.

Penaity/Interest	Amount	<u> 1 otai Due</u>
0.00	109.75	109.75
1.10	109.75	110.85
2.20	109.75	111.95
	0.00 1.10	0.00 109.75 1.10 109.75

TOTAL TAXES DUE

\$109.75

Apply For Third Party Notification By: 11/30/2014

Taxes paid by _____CA CH

CHECK BOX [] AND RETURN ENTIRE BILL FOR RECEIPT

Bill No. 000279 2014 TOWN & COUNTY TAXES RECEIVER'S STUB 042200 29.007-1-8 Ashford Town of: Pay By: 01/31/2014 **Bank Code** 0.00 109.75 109.75 School: West Valley Central 02/28/2014 1.10 109.75 110.85 Property Address: Williams St TOTAL TAXES DUE 03/31/2014 109.75 111.95 2.20 \$109.75

Dahlman Gregory J 9767 Burns Hill Rd West Valley, NY 14171



* For Fiscal Year 01/01/2014 to 12/31/2014

* Warrant Date 12/11/2013

Bill No. Sequence No.

000280 245

Page No. 1 of 1

MAKE CHECKS PAYABLE TO:

Patricia R Dashnaw, Tax Coll PO Box 306

West Valley, NY 14171

716-942-6016 ext 8

TO PAY IN PERSON

Ashford Community Center 9377 Route 240 West Valley Jan Tu/Th 8-5 W 5-7 Sat 9-11

Feb Tu 8-2 Th 12-5 Mar Tu 8-2 Th 12-5

Dallas William R Dallas Mary J 5044 Felton Hill Rd West Valley, NY 14171

SWIS S/B/L ADDRESS & LEGAL DESCRIPTION & CK DIGIT

20.004-1-13.1 042200

Address: 5044 Felton Hill Rd

Town of: Ashford

West Valley Central School:

NYS Tax & Finance School District Code:

16,700

62.00

26,935

322 - Rural vac>10 Roll Sect. 1

21.90

Parcel Acreage:

Account No.

Bank Code

Estimated State Aid:

CNTY 19,991,024

TOWN 144,476

PROPERTY TAXPAYER'S BILL OF RIGHTS

The Total Assessed Value of this property is:

For more information, call your assessor at 716/942-6016 Town Clerk/Tax Collector Office has been moved to the

The Uniform Percentage of Value used to establish assessments in your municipality was:

The assessor estimates the Full Market Value of this property as of July 1, 2012 was:

If you feel your assessment is too high, you have the right to seek a reduction in the future. For further information, please talk to your assessor or go to www.cattco.org/real_property. Please note that the period for filing complaints on the above assessment has passed.

Value Tax Purpose Full Value Estimate Value Exemption Exemption Tax Purpose Full Value Estimate

PROPERTY TAXES		% Change From	Taxable Assessed Value or Units	Rates per \$1000				
Taxing Purpose	Total Tax Levy	Prior Year		or per Unit	Tax Amount			
County Tax - 2014	1,022,579	5.0	16,700.00	13.406789	223.89			
Medicaid	600,078	-2.0	16,700.00	7.867488	131.39			
Town Tax - 2014	414,872	36.5	16,700.00	5.419489	90.51			
West Valley Fire TOTAL	167,093	0.0	16,700.00	2.094571	34.98			
If 65 or over, and this is your primary residence, you may be								
eligible for a Sr. Citizen exemption. You must apply by 3/1.								

Property description(s): 07 05 06

Front of the building. Please use front door.

Penalty/Interest	<u>Amount</u>	<u> 1 otai Due</u>
0.00	480.77	480.77
4.81	480.77	485.58
9.62	480.77	490.39
	0.00 4.81	0.00 480.77 4.81 480.77

TOTAL TAXES DUE

\$480.77

Apply For Third Party Notification By: 11/30/2014

CHECK BOX [] AND RETURN ENTIRE BILL FOR RECEIPT

Bill No. 000280 2014 TOWN & COUNTY TAXES 042200 20.004-1-13.1 RECEIVER'S STUB Ashford Town of: Pay By: 01/31/2014 **Bank Code** 0.00 480.77 480.77 School: West Valley Central 02/28/2014 4.81 480.77 485.58 Property Address: 5044 Felton Hill Rd TOTAL TAXES DUE 03/31/2014 480.77 490.39 9.62 \$480.77

Dallas William R Dallas Mary J 5044 Felton Hill Rd West Valley, NY 14171



* For Fiscal Year 01/01/2014 to 12/31/2014

* Warrant Date 12/11/2013

Bill No. Sequence No.

9.70

000281 246

Page No.

1 of 1

MAKE CHECKS PAYABLE TO:

Patricia R Dashnaw, Tax Coll

PO Box 306 West Valley, NY 14171

716-942-6016 ext 8

TO PAY IN PERSON

Ashford Community Center 9377 Route 240 West Valley Jan Tu/Th 8-5 W 5-7 Sat 9-11

Feb Tu 8-2 Th 12-5 Mar Tu 8-2 Th 12-5

Dallas William R Dallas Mary J 5044 Felton Hill Rd West Valley, NY 14171 SWIS S/B/L ADDRESS & LEGAL DESCRIPTION & CK DIGIT

20.004-1-13.4 042200

Address: 5044 Felton Hill Rd

Town of: Ashford

West Valley Central School:

NYS Tax & Finance School District Code:

210 - 1 Family Res Roll Sect. 1

Parcel Acreage: Account No.

Bank Code

CNTY 19,991,024 **Estimated State Aid:** 55,100

62.00

88.871

TOWN 144,476

PROPERTY TAXPAYER'S BILL OF RIGHTS

The Total Assessed Value of this property is:

The Uniform Percentage of Value used to establish assessments in your municipality was:

The assessor estimates the Full Market Value of this property as of July 1, 2012 was:

If you feel your assessment is too high, you have the right to seek a reduction in the future. For further information, please talk to your assessor or go to www.cattco.org/real_property. Please note that the period for filing complaints

on the above assessment has passed.

Value Tax Purpose Full Value Estimate Value Exemption Exemption Tax Purpose Full Value Estimate

PROPERTY TAXES <u>Taxing Purpose</u>	Total Tax Levy	% Change From <u>Prior Year</u>	Taxable Assessed Value or Units	Rates per \$1000 or per Unit	Tax Amount		
County Tax - 2014	1,022,579	5.0	55,100.00	13.406789	738.71		
Medicaid	600,078	-2.0	55,100.00	7.867488	433.50		
Town Tax - 2014	414,872	36.5	55,100.00	5.419489	298.61		
West Valley Fire TOTAL	167,093	0.0	55,100.00	2.094571	115.41		
If 65 or over, and this is your primary residence, you may be							
1: 11.1 C C C'	37 4 1 1 2/1						

eligible for a Sr. Citizen exemption. You must apply by 3/1. For more information, call your assessor at 716/942-6016 Town Clerk/Tax Collector Office has been moved to the Front of the building. Please use front door.

Property description(s): 07 05 06

PENALTY SCHEDULE	Penalty/Interest	Amount	Total Due
Due By: 01/31/2014	0.00	1,586.23	1,586.23
02/28/2014	15.86	1,586.23	1,602.09
03/31/2014	31.72	1,586.23	1,617.95

TOTAL TAXES DUE

\$1,586.23

000281

Apply For Third Party Notification By: 11/30/2014

CHECK BOX [] AND RETURN ENTIRE BILL FOR RECEIPT

2014 TOWN & COUNTY TAXES RECEIVER'S STUB

Pay By: 01/31/2014 0.00 1.586.23 1,586.23 02/28/2014 15.86 1,586.23 1,602.09 03/31/2014 31.72 1,586.23 1,617.95

Bank Code

Bill No.

TOTAL TAXES DUE \$1,586.23

042200 20.004-1-13.4

Dallas William R Dallas Mary J 5044 Felton Hill Rd West Valley, NY 14171

Town of:

School:

Property Address:

Ashford

West Valley Central

5044 Felton Hill Rd



* For Fiscal Year 01/01/2014 to 12/31/2014

* Warrant Date 12/11/2013

Bill No. Sequence No.

000282

247

Page No. 1 of 1

MAKE CHECKS PAYABLE TO:

Patricia R Dashnaw, Tax Coll PO Box 306

West Valley, NY 14171

716-942-6016 ext 8

Ashford Community Center 9377 Route 240 West Valley Jan Tu/Th 8-5 W 5-7 Sat 9-11

TO PAY IN PERSON

Feb Tu 8-2 Th 12-5 Mar Tu 8-2 Th 12-5

Damstetter Jr Anthony J. 842 Dunny Ave Sheffield Lake, OH 44054

SWIS S/B/L ADDRESS & LEGAL DESCRIPTION & CK DIGIT

28.004-2-31 042200 Address: Prill Rd Town of: Ashford

West Valley Central School:

NYS Tax & Finance School District Code:

314 - Rural vac<10 Roll Sect. 1

1.24

Parcel Acreage: Account No.

Bank Code

CNTY 19,991,024 **Estimated State Aid:**

2,800

62.00

4.516

TOWN 144,476

PROPERTY TAXPAYER'S BILL OF RIGHTS

The Total Assessed Value of this property is:

The Uniform Percentage of Value used to establish assessments in your municipality was: The assessor estimates the Full Market Value of this property as of July 1, 2012 was:

If you feel your assessment is too high, you have the right to seek a reduction in the future. For further information, please talk to your assessor or go to www.cattco.org/real_property. Please note that the period for filing complaints

on the above assessment has passed.

Exemption	Value Tax Purpose	Full Value Estimate	Exemption	Value	Tax Purpose	Full Value Estimate

PROPERTY TAXES <u>Taxing Purpose</u>	Total Tax Levy	% Change From <u>Prior Year</u>	Taxable Assessed Value or Units	Rates per \$1000 or per Unit	Tax Amount	
County Tax - 2014	1,022,579	5.0	2,800.00	13.406789	37.54	
Medicaid	600,078	-2.0	2,800.00	7.867488	22.03	
Town Tax - 2014	414,872	36.5	2,800.00	5.419489	15.17	
West Valley Fire TOT	ΓAL 167,093	0.0	2,800.00	2.094571	5.86	
If 65 or over, and this is you	ur primary residence, you may be					
eligible for a Sr. Citizen exemption. You must apply by 3/1.						
For more information, call your assessor at 716/942-6016						
Town Clerk/Tax Collector C	Office has been moved to the					

Property description(s): 60 05 06

Front of the building. Please use front door.

PENALTY SCHEDULE	Penalty/Interest	Amount	Total Due	TOTAL TAVECDIE
Due By: 01/31/2014	0.00	80.60	80.60	TOTAL TAXES DUE
02/28/2014	0.81	80.60	81.41	
03/31/2014	1.61	80.60	82.21	

\$80.60

Apply For Third Party Notification By: 11/30/2014

CHECK BOX [] AND RETURN ENTIRE BILL FOR RECEIPT

Bill No. 000282 2014 TOWN & COUNTY TAXES 042200 RECEIVER'S STUB 28.004-2-31 Ashford Town of: Pay By: 01/31/2014 Bank Code 0.00 80.60 80.60 School: West Valley Central 02/28/2014 0.81 80.60 81.41 Property Address: Prill Rd TOTAL TAXES DUE 03/31/2014 80.60 82.21 1.61 \$80.60

Damstetter Jr Anthony J. 842 Dunny Ave Sheffield Lake, OH 44054



* For Fiscal Year 01/01/2014 to 12/31/2014

* Warrant Date 12/11/2013

Bill No. Sequence No.

000283

Page No.

248 1 of 1

MAKE CHECKS PAYABLE TO:

Patricia R Dashnaw, Tax Coll PO Box 306

West Valley, NY 14171

716-942-6016 ext 8

TO PAY IN PERSON

Ashford Community Center 9377 Route 240 West Valley Jan Tu/Th 8-5 W 5-7 Sat 9-11

Feb Tu 8-2 Th 12-5 Mar Tu 8-2 Th 12-5

Danni Louis R Danni Mary T 4214 Deveaux St

Niagara Falls, NY 14305

SWIS S/B/L ADDRESS & LEGAL DESCRIPTION & CK DIGIT

28.002-2-21 042200

Address: Ashford Hollow Rd

Town of: Ashford

West Valley Central School:

NYS Tax & Finance School District Code:

270 - Mfg housing Roll Sect. 1 Parcel Acreage: 4.31

21,400

62.00

34.516

Account No.

Estimated State Aid:

Bank Code

CNTY 19,991,024

TOWN 144,476

PROPERTY TAXPAYER'S BILL OF RIGHTS

The Total Assessed Value of this property is:

The Uniform Percentage of Value used to establish assessments in your municipality was:

The assessor estimates the Full Market Value of this property as of July 1, 2012 was:

If you feel your assessment is too high, you have the right to seek a reduction in the future. For further information, please talk to your assessor or go to www.cattco.org/real_property. Please note that the period for filing complaints

on the above assessment has passed.

Value Tax Purpose Full Value Estimate Value Exemption Exemption Tax Purpose Full Value Estimate

PROPERTY TAXES <u>Taxing Purpose</u>	Total Tax Levy	% Change From <u>Prior Year</u>	Taxable Assessed Value or Units	Rates per \$1000 or per Unit	Tax Amount
County Tax - 2014	1,022,579	5.0	21,400.00	13.406789	286.91
Medicaid	600,078	-2.0	21,400.00	7.867488	168.36
Town Tax - 2014	414,872	36.5	21,400.00	5.419489	115.98
West Valley Fire TOTAL	167,093	0.0	21,400.00	2.094571	44.82
If 65 or over, and this is your primar	ry residence, you may be				

eligible for a Sr. Citizen exemption. You must apply by 3/1. For more information, call your assessor at 716/942-6016 Town Clerk/Tax Collector Office has been moved to the Front of the building. Please use front door.

Property description(s): 45 05 06

PENALTY SCHEDULE	Penalty/Interest	Amount	Total Due	TOTAL TAVECDIE
Due By: 01/31/2014	0.00	616.07	616.07	TOTAL TAXES DUE
02/28/2014	6.16	616.07	622.23	
03/31/2014	12.32	616.07	628.39	

\$616.07

000283

28.002-2-21

Apply For Third Party Notification By: 11/30/2014

Ashford Hollow Rd

CHECK BOX [] AND RETURN ENTIRE BILL FOR RECEIPT

2014 TOWN & COUNTY TAXES RECEIVER'S STUB Ashford Town of: Pay By: 01/31/2014 0.00 616.07 School: West Valley Central

Bank Code 616.07 02/28/2014 6.16 616.07 622.23 03/31/2014 12.32 628.39 616.07

TOTAL TAXES DUE \$616.07

Bill No.

042200

Danni Louis R Danni Mary T 4214 Deveaux St Niagara Falls, NY 14305

Property Address:



* For Fiscal Year 01/01/2014 to 12/31/2014

* Warrant Date 12/11/2013

Bill No. Sequence No.

123.73

000284 249

Page No.

1 of 1

MAKE CHECKS PAYABLE TO:

Patricia R Dashnaw, Tax Coll PO Box 306

716-942-6016 ext 8

West Valley, NY 14171

TO PAY IN PERSON

Ashford Community Center 9377 Route 240 West Valley Jan Tu/Th 8-5 W 5-7 Sat 9-11

Feb Tu 8-2 Th 12-5 Mar Tu 8-2 Th 12-5

Danzer Forestland Inc 119 A.i.d. Dr Darlington, PA 16115

SWIS S/B/L ADDRESS & LEGAL DESCRIPTION & CK DIGIT

11.004-2-1 042200 Address: Beech Tree Rd

Town of: Ashford

West Valley Central School:

NYS Tax & Finance School District Code:

44,700

62.00

72,097

910 - Priv forest Roll Sect. 1

Parcel Acreage: Account No. 0239

Bank Code

Estimated State Aid:

CNTY 19,991,024

TOWN 144,476

PROPERTY TAXPAYER'S BILL OF RIGHTS

The Total Assessed Value of this property is:

The Uniform Percentage of Value used to establish assessments in your municipality was: The assessor estimates the Full Market Value of this property as of July 1, 2012 was:

If you feel your assessment is too high, you have the right to seek a reduction in the future. For further information,

please talk to your assessor or go to www.cattco.org/real_property. Please note that the period for filing complaints on the above assessment has passed.

Exemption	<u>Value</u>	Tax Purpose	Full Value Estimate	Exemption	Value	Tax Purpose	Full Value Estimate
------------------	--------------	-------------	---------------------	------------------	-------	-------------	---------------------

PROPERTY TAXES <u>Taxing Purpose</u>	Total Tax Levy	% Change From <u>Prior Year</u>	Taxable Assessed Value or Units	Rates per \$1000 or per Unit	Tax Amount	
County Tax - 2014	1,022,579	5.0	44,700.00	13.406789	599.28	
Medicaid	600,078	-2.0	44,700.00	7.867488	351.68	
Town Tax - 2014	414,872	36.5	44,700.00	5.419489	242.25	
School Relevy					1,893.62	
West Valley Fire	TOTAL 167,093	0.0	44,700.00	2.094571	93.63	
If 65 or over, and this is	s your primary residence, you may be	•				
eligible for a Sr. Citizer	exemption. You must apply by 3/1.	<u>.</u>				
For more information, call your assessor at 716/942-6016						
Town Clerk/Tax Collector Office has been moved to the						
Front of the building. P.	lease use front door.					

Property description(s): 45 06 06 OFF RD

Penaity/Interest	Amount	<u> 1 otai Due</u>
0.00	3,180.46	3,180.46
31.80	3,180.46	3,212.26
63.61	3,180.46	3,244.07
	0.00 31.80	0.00 3,180.46 31.80 3,180.46

TOTAL TAXES DUE

\$3,180.46

Apply For Third Party Notification By: 11/30/2014

CHECK BOX [] AND RETURN ENTIRE BILL FOR RECEIPT

Bill No. 000284 2014 TOWN & COUNTY TAXES 042200 RECEIVER'S STUB 11.004-2-1 Ashford Town of: Pay By: 01/31/2014 **Bank Code** 0.00 3.180.46 3.180.46 West Valley Central School: 02/28/2014 31.80 3,180.46 3,212.26 Property Address: Beech Tree Rd TOTAL TAXES DUE 03/31/2014 3,180.46 3,244.07 63.61 \$3,180.46

Danzer Forestland Inc 119 A.i.d. Dr Darlington, PA 16115



* For Fiscal Year 01/01/2014 to 12/31/2014

* Warrant Date 12/11/2013

Bill No. Sequence No.

000285

250

Page No. 1 of 1

MAKE CHECKS PAYABLE TO:

TO PAY IN PERSON Ashford Community Center

Patricia R Dashnaw, Tax Coll

PO Box 306

West Valley, NY 14171

716-942-6016 ext 8

9377 Route 240 West Valley Jan Tu/Th 8-5 W 5-7 Sat 9-11 Feb Tu 8-2 Th 12-5

Mar Tu 8-2 Th 12-5

Darcy Daniel J

Lamphier Lynn 5801 Ashford Hollow Rd West Valley, NY 14171

SWIS S/B/L ADDRESS & LEGAL DESCRIPTION & CK DIGIT

29.001-2-19 042200

Address: 5801 Ashford Hollow Rd

Town of: Ashford

West Valley Central School:

NYS Tax & Finance School District Code:

5,600

62.00

9.032

314 - Rural vac<10 Roll Sect. 1 115.00 X 198.00

Parcel Dimensions:

Account No.

Bank Code

Estimated State Aid:

CNTY 19,991,024

TOWN 144,476

PROPERTY TAXPAYER'S BILL OF RIGHTS

The Total Assessed Value of this property is:

The Uniform Percentage of Value used to establish assessments in your municipality was:

The assessor estimates the Full Market Value of this property as of July 1, 2012 was:

If you feel your assessment is too high, you have the right to seek a reduction in the future. For further information, please talk to your assessor or go to www.cattco.org/real_property. Please note that the period for filing complaints

on the above assessment has passed.

Value Tax Purpose Full Value Estimate Value Exemption Exemption Tax Purpose Full Value Estimate

PROPERTY TAXES Taxing Purpose	<u>S</u>	Total Tax Levy	% Change From <u>Prior Year</u>	Taxable Assessed Value or Units	Rates per \$1000 or per Unit	Tax Amount
County Tax - 2014		1,022,579	5.0	5,600.00	13.406789	75.08
Medicaid		600,078	-2.0	5,600.00	7.867488	44.06
Town Tax - 2014		414,872	36.5	5,600.00	5.419489	30.35
West Valley Fire	TOTAL	167,093	0.0	5,600.00	2.094571	11.73
If 65 or over, and this	is your prima	ry residence, you may be				

eligible for a Sr. Citizen exemption. You must apply by 3/1. For more information, call your assessor at 716/942-6016 Town Clerk/Tax Collector Office has been moved to the Front of the building. Please use front door.

Property description(s): 29 05 06

PENALTY SCHEDULE	Penalty/Interest	Amount	Total Due
Due By: 01/31/2014	0.00	161.22	161.22
02/28/2014	1.61	161.22	162.83
03/31/2014	3.22	161.22	164.44

TOTAL TAXES DUE

\$161.22

\$161.22

Apply For Third Party Notification By: 11/30/2014

CHECK BOX [] AND RETURN ENTIRE BILL FOR RECEIPT

Bill No. 000285 2014 TOWN & COUNTY TAXES 042200 29.001-2-19 RECEIVER'S STUB Ashford Town of: Pay By: 01/31/2014 Bank Code 0.00 161.22 161.22 School: West Valley Central 02/28/2014 1.61 161.22 162.83 Property Address: 5801 Ashford Hollow Rd TOTAL TAXES DUE 03/31/2014 3.22 161.22 164.44

Darcy Daniel J Lamphier Lynn 5801 Ashford Hollow Rd West Valley, NY 14171



* For Fiscal Year 01/01/2014 to 12/31/2014

* Warrant Date 12/11/2013

Bill No. Sequence No.

000286

251

Page No. 1 of 1

MAKE CHECKS PAYABLE TO:

Patricia R Dashnaw, Tax Coll PO Box 306

West Valley, NY 14171

716-942-6016 ext 8

TO PAY IN PERSON

Ashford Community Center 9377 Route 240 West Valley Jan Tu/Th 8-5 W 5-7 Sat 9-11

Feb Tu 8-2 Th 12-5 Mar Tu 8-2 Th 12-5

Darling Edward Darling Patricia 5407 Pinecliff Dr West Valley, NY 14171 SWIS S/B/L ADDRESS & LEGAL DESCRIPTION & CK DIGIT

29.007-3-8 042200 Address: 5407 Pinecliff Dr

Town of: Ashford

West Valley Central School:

NYS Tax & Finance School District Code:

72,100

62.00

116,290

210 - 1 Family Res Roll Sect. 1 **Parcel Dimensions:**

130.00 X 225.00

Account No.

Bank Code

Estimated State Aid:

CNTY 19,991,024

TOWN 144,476

PROPERTY TAXPAYER'S BILL OF RIGHTS

The Total Assessed Value of this property is: The Uniform Percentage of Value used to establish assessments in your municipality was:

For more information, call your assessor at 716/942-6016 Town Clerk/Tax Collector Office has been moved to the

The assessor estimates the Full Market Value of this property as of July 1, 2012 was:

If you feel your assessment is too high, you have the right to seek a reduction in the future. For further information, please talk to your assessor or go to www.cattco.org/real_property. Please note that the period for filing complaints on the above assessment has passed.

Value Tax Purpose Full Value Estimate Value Exemption Exemption Tax Purpose Full Value Estimate

PROPERTY TAXES		% Change From	Taxable Assessed Value or Units	Rates per \$1000	
Taxing Purpose	Total Tax Levy	<u>Prior Year</u>		or per Unit	Tax Amount
County Tax - 2014	1,022,579	5.0	72,100.00	13.406789	966.63
Medicaid	600,078	-2.0	72,100.00	7.867488	567.25
Town Tax - 2014	414,872	36.5	72,100.00	5.419489	390.75
West Valley Fire TOTA	L 167,093	0.0	72,100.00	2.094571	151.02
West Valley Light TOTA	L 9,239	0.0	72,100.00	.743235	53.59
If 65 or over, and this is your	primary residence, you may be				
eligible for a Sr. Citizen exem	ption. You must apply by 3/1.				

Property description(s): 22 05 06

Front of the building. Please use front door.

Penaity/Interest	<u>Amount</u>	<u> 1 otal Due</u>
0.00	2,129.24	2,129.24
21.29	2,129.24	2,150.53
42.58	2,129.24	2,171.82
	0.00 21.29	0.00 2,129.24 21.29 2,129.24

TOTAL TAXES DUE

\$2,129.24

Apply For Third Party Notification By: 11/30/2014

CHECK BOX [] AND RETURN ENTIRE BILL FOR RECEIPT

Bill No. 2014 TOWN & COUNTY TAXES 000286 042200 RECEIVER'S STUB 29.007-3-8 Ashford Town of: Pay By: 01/31/2014 **Bank Code** 0.00 2.129.24 2.129.24 School: West Valley Central 02/28/2014 21.29 2,129.24 2,150.53 Property Address: 5407 Pinecliff Dr TOTAL TAXES DUE 03/31/2014 42.58 2,129.24 2,171.82 \$2,129.24

Darling Edward Darling Patricia 5407 Pinecliff Dr West Valley, NY 14171



* For Fiscal Year 01/01/2014 to 12/31/2014

* Warrant Date 12/11/2013

Bill No. Sequence No.

000288

Page No.

252 1 of 1

MAKE CHECKS PAYABLE TO:

Patricia R Dashnaw, Tax Coll PO Box 306

West Valley, NY 14171

716-942-6016 ext 8

TO PAY IN PERSON Ashford Community Center 9377 Route 240 West Valley Jan Tu/Th 8-5 W 5-7 Sat 9-11 Feb Tu 8-2 Th 12-5

Mar Tu 8-2 Th 12-5

Darnley William Darnley Kimberly 6769 Čross Rd

Springville, NY 14141-9414

SWIS S/B/L ADDRESS & LEGAL DESCRIPTION & CK DIGIT

20.003-1-5.2 042200

Address: 5731 Thornwood Dr

Town of: Ashford

West Valley Central School:

NYS Tax & Finance School District Code:

270 - Mfg housing Roll Sect. 1 Parcel Acreage: 2.08

Account No.

Value

Bank Code

CNTY 19,991,024 **Estimated State Aid:**

Tax Purpose

38,200

TOWN 144,476

Full Value Estimate

PROPERTY TAXPAYER'S BILL OF RIGHTS The Total Assessed Value of this property is:

The Uniform Percentage of Value used to establish assessments in your municipality was: 62.00 The assessor estimates the Full Market Value of this property as of July 1, 2012 was: 61.613

Full Value Estimate

If you feel your assessment is too high, you have the right to seek a reduction in the future. For further information, please talk to your assessor or go to www.cattco.org/real_property. Please note that the period for filing complaints on the above assessment has passed.

Value Tax Purpose Exemption

PROPERTY TAXE Taxing Purpose	<u>s</u>	Total Tax Levy	% Change From <u>Prior Year</u>	Taxable Assessed Value or Units	Rates per \$1000 or per Unit	Tax Amount
County Tax - 2014		1,022,579	5.0	38,200.00	13.406789	512.14
Medicaid		600,078	-2.0	38,200.00	7.867488	300.54
Town Tax - 2014		414,872	36.5	38,200.00	5.419489	207.02
School Relevy						1,618.26
West Valley Fire	TOTAL	167,093	0.0	38,200.00	2.094571	80.01
		ry residence, you may be You must apply by 3/1.				

For more information, call your assessor at 716/942-6016 Town Clerk/Tax Collector Office has been moved to the Front of the building. Please use front door.

Taxes from one or more prior levies remain due and owing as of 12/10/12. For payment information contact the County Treasurers

Office at 716/701-3296 or 716/938-2290.

Property description(s): 32 05 06

Penaity/Interest	<u>Amount</u>	<u> 1 otai Due</u>
0.00	2,717.97	2,717.97
27.18	2,717.97	2,745.15
54.36	2,717.97	2,772.33
	0.00 27.18	0.00 2,717.97 27.18 2,717.97

TOTAL TAXES DUE

Exemption

\$2,717.97

** Prior Taxes Due **

Apply For Third Party Notification By: 11/30/2014

CHECK BOX [] AND RETURN ENTIRE BILL FOR RECEIPT

Bill No. 2014 TOWN & COUNTY TAXES 000288 042200 20.003-1-5.2 RECEIVER'S STUB Ashford Town of: Pay By: 01/31/2014 **Bank Code** 0.00 2,717.97 2,717.97 School: West Valley Central 02/28/2014 27.18 2,717.97 2,745.15 Property Address: 5731 Thornwood Dr TOTAL TAXES DUE 03/31/2014 54.36 2.717.97 2,772,33 \$2,717.97

Darnley William Darnley Kimberly 6769 Cross Rd Springville, NY 14141-9414



* For Fiscal Year 01/01/2014 to 12/31/2014

* Warrant Date 12/11/2013

Bill No. Sequence No.

9.65

000289

Page No.

253 1 of 1

MAKE CHECKS PAYABLE TO:

Patricia R Dashnaw, Tax Coll PO Box 306

West Valley, NY 14171

716-942-6016 ext 8

TO PAY IN PERSON

Ashford Community Center 9377 Route 240 West Valley Jan Tu/Th 8-5 W 5-7 Sat 9-11

Feb Tu 8-2 Th 12-5 Mar Tu 8-2 Th 12-5

Dashnaw Joseph E 5131 Riceville Rd West Valley, NY 14171 SWIS S/B/L ADDRESS & LEGAL DESCRIPTION & CK DIGIT

20.002-2-15.1 042200 Address: Riceville Rd Town of: Ashford

West Valley Central School:

NYS Tax & Finance School District Code:

45,400

62.00

73,226

210 - 1 Family Res Roll Sect. 1

Parcel Acreage: Account No.

Bank Code

Estimated State Aid:

CNTY 19,991,024

TOWN 144,476

PROPERTY TAXPAYER'S BILL OF RIGHTS

The Total Assessed Value of this property is:

The Uniform Percentage of Value used to establish assessments in your municipality was:

The assessor estimates the Full Market Value of this property as of July 1, 2012 was:

If you feel your assessment is too high, you have the right to seek a reduction in the future. For further information, please talk to your assessor or go to www.cattco.org/real_property. Please note that the period for filing complaints

on the above assessment has passed.

Town Clerk/Tax Collector Office has been moved to the

Front of the building. Please use front door.

Value Tax Purpose Full Value Estimate Value Exemption Exemption Tax Purpose Full Value Estimate

PROPERTY TAXES Taxing Purpose	Total Tax Levy	% Change From <u>Prior Year</u>	Taxable Assessed Value or Units	Rates per \$1000 or per Unit	Tax Amount
County Toy 2014	1,022,570	5.0	45,400.00	13.406789	608.67
County Tax - 2014	1,022,579	5.0	43,400.00	13.400789	008.07
Medicaid	600,078	-2.0	45,400.00	7.867488	357.18
Town Tax - 2014	414,872	36.5	45,400.00	5.419489	246.04
West Valley Fire TOTAL	167,093	0.0	45,400.00	2.094571	95.09
If 65 or over, and this is your prir	nary residence, you may be				
eligible for a Sr. Citizen exemption	on. You must apply by 3/1.				
For more information, call your a	ssessor at 716/942-6016				

Property description(s): 36 06 06

Penalty/Interest	<u>Amount</u>	Total Due
0.00	1,306.98	1,306.98
13.07	1,306.98	1,320.05
26.14	1,306.98	1,333.12
	13.07	0.00 1,306.98 13.07 1,306.98

TOTAL TAXES DUE

\$1,306.98

Apply For Third Party Notification By: 11/30/2014

Riceville Rd

CHECK BOX [] AND RETURN ENTIRE BILL FOR RECEIPT

2014 TOWN & COUNTY TAXES RECEIVER'S STUB Ashford Town of: School: West Valley Central

Pay By: 01/31/2014 0.00 1.306.98 02/28/2014 13.07 1,306.98

1,306.98 1,320.05 03/31/2014 1,306.98 1,333.12 26.14

Bill No. 000289 042200 20.002-2-15.1

Bank Code

TOTAL TAXES DUE

\$1,306.98

Dashnaw Joseph E 5131 Riceville Rd West Valley, NY 14171

Property Address:



* For Fiscal Year 01/01/2014 to 12/31/2014

* Warrant Date 12/11/2013

Bill No. Sequence No.

000290

Page No.

254 1 of 1

MAKE CHECKS PAYABLE TO:

Patricia R Dashnaw, Tax Coll

PO Box 306 West Valley, NY 14171

716-942-6016 ext 8

Silo T/c/s

TO PAY IN PERSON

Ashford Community Center 9377 Route 240 West Valley Jan Tu/Th 8-5 W 5-7 Sat 9-11

Feb Tu 8-2 Th 12-5 Mar Tu 8-2 Th 12-5

Dashnaw Timothy H Dashnaw Patricia R 5190 Riceville Rd West Valley, NY 14171 SWIS S/B/L ADDRESS & LEGAL DESCRIPTION & CK DIGIT

20.002-2-15.4 042200

Address: 5190 Riceville Rd

Town of: Ashford

West Valley Central School:

NYS Tax & Finance School District Code:

99,800

62.00

113 - Cattle farm Roll Sect. 1

58.25

Parcel Acreage: Account No. 1569

Estimated State Aid:

Bank Code

CNTY 19,991,024

TOWN 144,476

PROPERTY TAXPAYER'S BILL OF RIGHTS

The Total Assessed Value of this property is:

Town Clerk/Tax Collector Office has been moved to the

Front of the building. Please use front door.

The Uniform Percentage of Value used to establish assessments in your municipality was:

The assessor estimates the Full Market Value of this property as of July 1, 2012 was:

820 CO/TOWN/SCH

160.968 If you feel your assessment is too high, you have the right to seek a reduction in the future. For further information, please talk to your assessor or go to www.cattco.org/real_property. Please note that the period for filing complaints

1,323

on the above assessment has passed. Value Tax Purpose Full Value Estimate Value Exemption Exemption Tax Purpose Full Value Estimate

PROPERTY TAXES		% Change From	Taxable Assessed Value or Units	Rates per \$1000	
Taxing Purpose	Total Tax Levy	Prior Year	Tunus Tissessed (und of cinis	or per Unit	Tax Amount
County Tax - 2014	1,022,579	5.0	98,980.00	13.406789	1,327.00
Medicaid	600,078	-2.0	98,980.00	7.867488	778.72
Town Tax - 2014	414,872	36.5	98,980.00	5.419489	536.42
West Valley Fire TOTAL	167,093	0.0	99,800.00	2.094571	209.04
If 65 or over, and this is your pr	imary residence, you may be				
eligible for a Sr. Citizen exemption. You must apply by 3/1.					
For more information, call your	assessor at 716/942-6016				

Property description(s): 36/6/6

PENALTY SCHEDULE	Penalty/Interest	<u>Amount</u>	Total Due	TOTAL TAYED DIE
Due By: 01/31/2014	0.00	2,851.18	2,851.18	TOTAL TAXES DUE
02/28/2014	28.51	2,851.18	2,879.69	
03/31/2014	57.02	2.851.18	2,908.20	

\$2,851.18

Apply For Third Party Notification By: 11/30/2014

CHECK BOX [] AND RETURN ENTIRE BILL FOR RECEIPT

Bill No. 000290 2014 TOWN & COUNTY TAXES 042200 20.002-2-15.4 RECEIVER'S STUB Ashford Town of: Pay By: 01/31/2014 **Bank Code** 0.00 2.851.18 2.851.18 School: West Valley Central 02/28/2014 28.51 2,851.18 2,879.69 Property Address: 5190 Riceville Rd TOTAL TAXES DUE 03/31/2014 57.02 2,851.18 2,908.20 \$2,851.18

Dashnaw Timothy H Dashnaw Patricia R 5190 Riceville Rd West Valley, NY 14171



* For Fiscal Year 01/01/2014 to 12/31/2014

MAKE CHECKS PAYABLE TO:

Patricia R Dashnaw, Tax Coll

West Valley, NY 14171

716-942-6016 ext 8

PO Box 306

* Warrant Date 12/11/2013

TO PAY IN PERSON

Ashford Community Center

9377 Route 240 West Valley

Feb Tu 8-2 Th 12-5

Mar Tu 8-2 Th 12-5

Jan Tu/Th 8-5 W 5-7 Sat 9-11

Bill No. Sequence No.

000291 255

Page No. 1 of 1

SWIS S/B/L ADDRESS & LEGAL DESCRIPTION & CK DIGIT

11.002-2-31.3 042200

Town of: Ashford

Address:

West Valley Central School:

NYS Tax & Finance School District Code:

25,500

62.00

41.129

312 - Vac w/imprv Roll Sect. 1 Parcel Acreage: 30.45

11110 Beech Tree Rd

Account No.

Estimated State Aid:

Bank Code

CNTY 19,991,024

TOWN 144,476

PROPERTY TAXPAYER'S BILL OF RIGHTS

Davies Paul F

Davies Tara J 9461 Dutch Hill Rd

West Valley, NY 14171

The Total Assessed Value of this property is:

The Uniform Percentage of Value used to establish assessments in your municipality was: The assessor estimates the Full Market Value of this property as of July 1, 2012 was:

If you feel your assessment is too high, you have the right to seek a reduction in the future. For further information, please talk to your assessor or go to www.cattco.org/real_property. Please note that the period for filing complaints

on the above assessment has passed.

Value Tax Purpose Full Value Estimate Value Exemption Exemption Tax Purpose Full Value Estimate

PROPERTY TAXES			% Change From	Taxable Assessed Value or Units	Rates per \$1000		
Taxing Purpose		Total Tax Levy	Prior Year		or per Unit	Tax Amount	
County Tax - 2014		1,022,579	5.0	25,500.00	13.406789	341.87	
Medicaid		600,078	-2.0	25,500.00	7.867488	200.62	
Town Tax - 2014		414,872	36.5	25,500.00	5.419489	138.20	
West Valley Fire	TOTAL	167,093	0.0	25,500.00	2.094571	53.41	
If 65 or over, and this is your primary residence, you may be							
eligible for a Sr. Citizen	exemption	You must apply by 3/1					

eligible for a Sr. Citizen exemption. You must apply by 3/1. For more information, call your assessor at 716/942-6016 Town Clerk/Tax Collector Office has been moved to the Front of the building. Please use front door.

Property description(s): 46 06 06

PENALTY SCHEDULE	Penalty/Interest	Amount	Total Due	TOTAL TAVEC DUE
Due By: 01/31/2014	0.00	734.10	734.10	TOTAL TAXES DUE
02/28/2014	7.34	734.10	741.44	
03/31/2014	14.68	734.10	748.78	

\$734.10

Apply For Third Party Notification By: 11/30/2014

CHECK BOX [] AND RETURN ENTIRE BILL FOR RECEIPT

Bill No. 000291 2014 TOWN & COUNTY TAXES 042200 11.002-2-31.3 RECEIVER'S STUB Ashford Town of: Pay By: 01/31/2014 Bank Code 0.00 734.10 734.10 School: West Valley Central 02/28/2014 7.34 734.10 741.44 Property Address: 11110 Beech Tree Rd TOTAL TAXES DUE 748.78 03/31/2014 14.68 734.10 \$734.10

Davies Paul F Davies Tara J 9461 Dutch Hill Rd West Valley, NY 14171



* For Fiscal Year 01/01/2014 to 12/31/2014

* Warrant Date 12/11/2013

Bill No. Sequence No.

000292

Page No.

256 1 of 1

MAKE CHECKS PAYABLE TO:

Patricia R Dashnaw, Tax Coll PO Box 306

West Valley, NY 14171

716-942-6016 ext 8

TO PAY IN PERSON

Ashford Community Center 9377 Route 240 West Valley Jan Tu/Th 8-5 W 5-7 Sat 9-11

Feb Tu 8-2 Th 12-5 Mar Tu 8-2 Th 12-5

Davies Paul F III 9461 Dutch Hill Rd West Valley, NY 14171 SWIS S/B/L ADDRESS & LEGAL DESCRIPTION & CK DIGIT

28.002-1-13.3 042200

Address: 9461 Dutch Hill Rd

Town of: Ashford

School: West Valley Central

NYS Tax & Finance School District Code:

240 - Rural res Roll Sect. 1

22.03

Parcel Acreage: 1019

Account No.

Bank Code

CNTY 19,991,024 **Estimated State Aid:**

108,000

174,194

62.00

TOWN 144,476

PROPERTY TAXPAYER'S BILL OF RIGHTS

The Total Assessed Value of this property is:

The Uniform Percentage of Value used to establish assessments in your municipality was: The assessor estimates the Full Market Value of this property as of July 1, 2012 was:

If you feel your assessment is too high, you have the right to seek a reduction in the future. For further information, please talk to your assessor or go to www.cattco.org/real_property. Please note that the period for filing complaints on the above assessment has passed.

Value Tax Purpose Full Value Estimate Value Exemption Exemption Tax Purpose Full Value Estimate

PROPERTY TAXES <u>Taxing Purpose</u>	Total Tax Levy	% Change From <u>Prior Year</u>	Taxable Assessed Value or Units	Rates per \$1000 or per Unit	Tax Amount		
County Tax - 2014	1,022,579	5.0	108,000.00	13.406789	1,447.93		
Medicaid	600,078	-2.0	108,000.00	7.867488	849.69		
Town Tax - 2014	414,872	36.5	108,000.00	5.419489	585.30		
West Valley Fire TOTAL	167,093	0.0	108,000.00	2.094571	226.21		
If 65 or over, and this is your primary residence, you may be							
eligible for a Sr. Citizen exemption	Vou must apply by 3/1						

eligible for a Sr. Citizen exemption. You must apply by 3/1. For more information, call your assessor at 716/942-6016 Town Clerk/Tax Collector Office has been moved to the Front of the building. Please use front door.

MAY BE SUBJECT TO PAYMENT UNDER AG DIST LAW UNTIL 2017

Property description(s): 54 05 06

PENALTY SCHEDULE	Penalty/Interest	Amount	Total Due	TOTAL TAVES DIE
Due By: 01/31/2014	0.00	3,109.13	3,109.13	TOTAL TAXES DUE
02/28/2014	31.09	3,109.13	3,140.22	
03/31/2014	62.18	3,109.13	3,171.31	

\$3,109.13

Apply For Third Party Notification By: 11/30/2014

CHECK BOX [] AND RETURN ENTIRE BILL FOR RECEIPT

Bill No. 000292 2014 TOWN & COUNTY TAXES 042200 28.002-1-13.3 RECEIVER'S STUB Ashford Town of: **Bank Code** Pay By: 01/31/2014 0.00 3.109.13 3.109.13 School: West Valley Central 02/28/2014 31.09 3,109.13 3,140.22 Property Address: 9461 Dutch Hill Rd TOTAL TAXES DUE 03/31/2014 62.18 3,109.13 3,171.31 \$3,109.13

Davies Paul F III 9461 Dutch Hill Rd West Valley, NY 14171



* For Fiscal Year 01/01/2014 to 12/31/2014

* Warrant Date 12/11/2013

Bill No. Sequence No.

1.68

000293 257

Page No. 1 of 1

MAKE CHECKS PAYABLE TO:

Patricia R Dashnaw, Tax Coll PO Box 306

West Valley, NY 14171

716-942-6016 ext 8

Davis Marlene Esther 9226 Rte 219 West Valley, NY 14171

TO PAY IN PERSON

Ashford Community Center 9377 Route 240 West Valley Jan Tu/Th 8-5 W 5-7 Sat 9-11 Feb Tu 8-2 Th 12-5

Mar Tu 8-2 Th 12-5

SWIS S/B/L ADDRESS & LEGAL DESCRIPTION & CK DIGIT

042200 28.007-1-6 Address: 9226 Us Rte 219

Town of: Ashford

West Valley Central School:

NYS Tax & Finance School District Code:

Roll Sect. 1 270 - Mfg housing

Parcel Acreage: Account No.

Bank Code

CNTY 19,991,024 **Estimated State Aid:**

21.200

62.00

34,194

TOWN 144,476

PROPERTY TAXPAYER'S BILL OF RIGHTS

The Total Assessed Value of this property is:

The Uniform Percentage of Value used to establish assessments in your municipality was: The assessor estimates the Full Market Value of this property as of July 1, 2012 was:

If you feel your assessment is too high, you have the right to seek a reduction in the future. For further information, please talk to your assessor or go to www.cattco.org/real_property. Please note that the period for filing complaints

on the above assessment has passed.

Town Clerk/Tax Collector Office has been moved to the

Front of the building. Please use front door.

<u>Exemption</u>	<u>Value</u> <u>Tax Purpose</u>	Full Value Estimate	<u>Exemption</u>	<u>Value</u> <u>Tax Purpose</u>	Full Value Estimate
Aged C/t/s	10,600 COUNTY	17,097	Aged C/t/s	10,600 TOWN	17,097

PROPERTY TAXE Taxing Purpose	E <u>S</u>	Total Tax Levy	% Change From <u>Prior Year</u>	Taxable Assessed Value or Units	Rates per \$1000 or per Unit	Tax Amount		
County Tax - 2014		1,022,579	5.0	10,600.00	13.406789	142.11		
Medicaid		600,078	-2.0	10,600.00	7.867488	83.40		
Town Tax - 2014		414,872	36.5	10,600.00	5.419489	57.45		
West Valley Fire	TOTAL	167,093	0.0	21,200.00	2.094571	44.40		
Ashford Light	TOTAL	2,311	0.0	21,200.00	.560332	11.88		
If 65 or over, and thi	is is your prima	ary residence, you may be						
eligible for a Sr. Citizen exemption. You must apply by 3/1.								
For more information	n, call your ass	For more information, call your assessor at 716/942-6016						

Property description(s): 54 05 06

Penaity/Interest	Amount	<u> 1 otal Due</u>	r
0.00	339.24	339.24	
3.39	339.24	342.63	
6.78	339.24	346.02	
	0.00 3.39	0.00 339.24 3.39 339.24	0.00 339.24 339.24 3.39 339.24 342.63

TOTAL TAXES DUE

\$339.24

Apply For Third Party Notification By: 11/30/2014

CHECK BOX [] AND RETURN ENTIRE BILL FOR RECEIPT

		2014 TOWN	N & COUNTY TA	AXES		Bill No.	000293
Town of:	Ashford	RECEIV	ER'S STUB			042200	28.007-1-6
School:	West Valley Central	Pay By: 01/31/2014	0.00	339.24	339.24	Bank Code	
Property Address:	9226 Us Rte 219	02/28/2014	3.39	339.24	342.63	TOTAL T	AXES DUE
		03/31/2014	6.78	339.24	346.02	_ = =	\$339.24

Davis Marlene Esther 9226 Rte 219 West Valley, NY 14171



* For Fiscal Year 01/01/2014 to 12/31/2014

* Warrant Date 12/11/2013

Bill No. Sequence No.

000294

Page No.

258 1 of 1

MAKE CHECKS PAYABLE TO:

Patricia R Dashnaw, Tax Coll PO Box 306

West Valley, NY 14171

716-942-6016 ext 8

TO PAY IN PERSON

Ashford Community Center 9377 Route 240 West Valley Jan Tu/Th 8-5 W 5-7 Sat 9-11 Feb Tu 8-2 Th 12-5

Mar Tu 8-2 Th 12-5

Davis Robert J Sr Davis Elaine M 5388 Hillview Dr West Valley, NY 14171

SWIS S/B/L ADDRESS & LEGAL DESCRIPTION & CK DIGIT

20.004-1-56 042200

Address: 5388 Hillview Dr

Town of: Ashford

West Valley Central School:

NYS Tax & Finance School District Code:

66,100

62.00

210 - 1 Family Res Roll Sect. 1 **Parcel Dimensions:** 97.00 X 171.00

Account No.

Bank Code

Estimated State Aid:

CNTY 19,991,024

TOWN 144,476

PROPERTY TAXPAYER'S BILL OF RIGHTS

The Total Assessed Value of this property is:

The Uniform Percentage of Value used to establish assessments in your municipality was: The assessor estimates the Full Market Value of this property as of July 1, 2012 was:

106,613 If you feel your assessment is too high, you have the right to seek a reduction in the future. For further information, please talk to your assessor or go to www.cattco.org/real_property. Please note that the period for filing complaints

on the above assessment has passed.

Value Tax Purpose Full Value Estimate Value Exemption Exemption Tax Purpose Full Value Estimate

PROPERTY TAXE	<u>s</u>		% Change From	Taxable Assessed Value or Units	Rates per \$1000	
Taxing Purpose		Total Tax Levy	Prior Year		or per Unit	Tax Amount
County Tax - 2014		1,022,579	5.0	66,100.00	13.406789	886.19
Medicaid		600,078	-2.0	66,100.00	7.867488	520.04
Town Tax - 2014		414,872	36.5	66,100.00	5.419489	358.23
West Valley Fire	TOTAL	167,093	0.0	66,100.00	2.094571	138.45
West Valley Light	TOTAL	9,239	0.0	66,100.00	.743235	49.13
If 65 or over and this	is vour prima	ry residence, you may be				

If 65 or over, and this is your primary residence, you may be eligible for a Sr. Citizen exemption. You must apply by 3/1. For more information, call your assessor at 716/942-6016 Town Clerk/Tax Collector Office has been moved to the Front of the building. Please use front door.

Property description(s): 15 05 06

PENALTY SCHEDULE	Penalty/Interest	<u>Amount</u>	Total Due	
Due By: 01/31/2014	0.00	1,952.04	1,952.04	1
02/28/2014	19.52	1,952.04	1,971.56	
03/31/2014	39.04	1.952.04	1.991.08	

TOTAL TAXES DUE

\$1,952.04

Apply For Third Party Notification By: 11/30/2014

West Valley Central

5388 Hillview Dr

CHECK BOX [] AND RETURN ENTIRE BILL FOR RECEIPT

2014 TOWN & COUNTY TAXES RECEIVER'S STUB Ashford Town of:

Pay By: 01/31/2014 0.00 1,952.04 1.952.04 02/28/2014 19.52 1,952.04 03/31/2014 39.04 1,952.04

1,971.56 1,991.08

042200 20.004-1-56

Bank Code

Bill No.

TOTAL TAXES DUE \$1,952.04

000294

Davis Robert J Sr Davis Elaine M 5388 Hillview Dr West Valley, NY 14171

School:

Property Address:



* For Fiscal Year 01/01/2014 to 12/31/2014

* Warrant Date 12/11/2013

Bill No. Sequence No.

000295 259

Page No.

1 of 1

MAKE CHECKS PAYABLE TO:

TO PAY IN PERSON

Ashford Community Center

9377 Route 240 West Valley

Patricia R Dashnaw, Tax Coll PO Box 306

West Valley, NY 14171

Jan Tu/Th 8-5 W 5-7 Sat 9-11 Feb Tu 8-2 Th 12-5 716-942-6016 ext 8 Mar Tu 8-2 Th 12-5

> De Kay Richard R De Kay Cynthia PO Box 33 West Valley, NY 14171

SWIS S/B/L ADDRESS & LEGAL DESCRIPTION & CK DIGIT

29.011-1-18 042200 Address: 9247 White St Town of: Ashford

West Valley Central School:

NYS Tax & Finance School District Code: 210 - 1 Family Res Roll Sect. 1

51,100

62.00

82,419

Parcel Dimensions: 155.00 X 145.00

Account No.

Bank Code

Estimated State Aid:

CNTY 19,991,024

TOWN 144,476

PROPERTY TAXPAYER'S BILL OF RIGHTS

The Total Assessed Value of this property is:

The Uniform Percentage of Value used to establish assessments in your municipality was:

The assessor estimates the Full Market Value of this property as of July 1, 2012 was:

If you feel your assessment is too high, you have the right to seek a reduction in the future. For further information, please talk to your assessor or go to www.cattco.org/real_property. Please note that the period for filing complaints

on the above assessment has passed.

For more information, call your assessor at 716/942-6016 Town Clerk/Tax Collector Office has been moved to the

Exemption	<u>Value</u>	Tax Purpose	Full Value Estimate	Exemption	Value	Tax Purpose	Full Value Estimate
------------------	--------------	-------------	---------------------	------------------	-------	-------------	---------------------

PROPERTY TAXE Taxing Purpose	<u>SS</u>	Total Tax Levy	% Change From <u>Prior Year</u>	Taxable Assessed Value or Units	Rates per \$1000 or per Unit	Tax Amount
County Tax - 2014		1,022,579	5.0	51,100.00	13.406789	685.09
Medicaid		600,078	-2.0	51,100.00	7.867488	402.03
Town Tax - 2014		414,872	36.5	51,100.00	5.419489	276.94
School Relevy						1,377.84
West Valley Fire	TOTAL	167,093	0.0	51,100.00	2.094571	107.03
West Valley Light	TOTAL	9,239	0.0	51,100.00	.743235	37.98
If 65 or over, and this	s is your prima	ry residence, you may be				
eligible for a Sr. Citiz	zen exemption.	You must apply by 3/1.				

Property description(s): 22 05 06

Front of the building. Please use front door.

PENALTY SCHEDULE	Penalty/Interest	Amount	Total Due
Due By: 01/31/2014	0.00	2,886.91	2,886.91
02/28/2014	28.87	2,886.91	2,915.78
03/31/2014	57.74	2,886.91	2,944.65

TOTAL TAXES DUE

\$2,886.91

Apply For Third Party Notification By: 11/30/2014

9247 White St

CHECK BOX [] AND RETURN ENTIRE BILL FOR RECEIPT

2014 TOWN & COUNTY TAXES RECEIVER'S STUB Ashford Town of: School: West Valley Central

Pay By: 01/31/2014 0.00 02/28/2014 28.87

57.74

03/31/2014

2,886.91 2,915.78 2,886.91

Bill No. 042200

000295 29.011-1-18

Bank Code 2.886.91 2.886.91

> TOTAL TAXES DUE 2,944.65

\$2,886.91

De Kay Richard R De Kay Cynthia PO Box 33 West Valley, NY 14171

Property Address:



* For Fiscal Year 01/01/2014 to 12/31/2014

* Warrant Date 12/11/2013

Bill No. Sequence No.

000297 260

Page No. 1 of 1

MAKE CHECKS PAYABLE TO:

Patricia R Dashnaw, Tax Coll PO Box 306

West Valley, NY 14171

716-942-6016 ext 8

TO PAY IN PERSON

Ashford Community Center 9377 Route 240 West Valley Jan Tu/Th 8-5 W 5-7 Sat 9-11 Feb Tu 8-2 Th 12-5

Mar Tu 8-2 Th 12-5

Decourcey Robert J 7243 Connoisarauley Rd West Valley, NY 14171

SWIS S/B/L ADDRESS & LEGAL DESCRIPTION & CK DIGIT

19.001-2-23 042200

Address: Connoisarauley Rd

Town of: Ashford

School: West Valley Central

NYS Tax & Finance School District Code:

323 - Vacant rural Roll Sect. 1

600

62.00

3.03

Parcel Acreage: Account No.

Bank Code

Estimated State Aid:

CNTY 19,991,024

TOWN 144,476

PROPERTY TAXPAYER'S BILL OF RIGHTS

The Total Assessed Value of this property is:

The Uniform Percentage of Value used to establish assessments in your municipality was:

The assessor estimates the Full Market Value of this property as of July 1, 2012 was: 968 If you feel your assessment is too high, you have the right to seek a reduction in the future. For further information, please talk to your assessor or go to www.cattco.org/real_property. Please note that the period for filing complaints

on the above assessment has passed.

Value Tax Purpose Full Value Estimate Value Exemption Exemption Tax Purpose Full Value Estimate

PROPERTY TAXES		% Change From	Taxable Assessed Value or Units	Rates per \$1000	
Taxing Purpose	Total Tax Levy	Prior Year		or per Unit	Tax Amount
County Tax - 2014	1,022,579	5.0	600.00	13.406789	8.04
Medicaid	600,078	-2.0	600.00	7.867488	4.72
Town Tax - 2014	414,872	36.5	600.00	5.419489	3.25
West Valley Fire TOTAL	167,093	0.0	600.00	2.094571	1.26
If 65 or over, and this is your primar	ry residence, you may be				
eligible for a Sr. Citizen exemption	Vou must apply by 3/1				

eligible for a Sr. Citizen exemption. You must apply by 3/1. For more information, call your assessor at 716/942-6016 Town Clerk/Tax Collector Office has been moved to the Front of the building. Please use front door.

Property description(s): 01 06 07

PENALTY SCHEDULE	Penalty/Interest	Amount	Total Due	TOTAL TAVES DIE
Due By: 01/31/2014	0.00	17.27	17.27	TOTAL TAXES DUE
02/28/2014	0.17	17.27	17.44	
03/31/2014	0.35	17.27	17.62	

\$17.27

Apply For Third Party Notification By: 11/30/2014

CHECK BOX [] AND RETURN ENTIRE BILL FOR RECEIPT

Bill No. 000297 2014 TOWN & COUNTY TAXES 042200 RECEIVER'S STUB 19.001-2-23 Ashford Town of: Pay By: 01/31/2014 **Bank Code** 0.00 17.27 17.27 School: West Valley Central 02/28/2014 0.17 17.27 17.44 Property Address: TOTAL TAXES DUE Connoisarauley Rd 03/31/2014 17.27 17.62 0.35 \$17.27

Decourcey Robert J 7243 Connoisarauley Rd West Valley, NY 14171



* For Fiscal Year 01/01/2014 to 12/31/2014

* Warrant Date 12/11/2013

Bill No. Sequence No. Page No.

000298

261 1 of 1

MAKE CHECKS PAYABLE TO:

Patricia R Dashnaw, Tax Coll PO Box 306

West Valley, NY 14171 716-942-6016 ext 8

TO PAY IN PERSON

Ashford Community Center 9377 Route 240 West Valley Jan Tu/Th 8-5 W 5-7 Sat 9-11

Feb Tu 8-2 Th 12-5 Mar Tu 8-2 Th 12-5

Decourcey Robert J 7243 Connoisarauley Rd West Valley, NY 14171

SWIS S/B/L ADDRESS & LEGAL DESCRIPTION & CK DIGIT

19.001-2-24 042200

Address: Connoisarauley Rd

Town of: Ashford

School: West Valley Central

NYS Tax & Finance School District Code:

13,600

62.00

21.935

323 - Vacant rural Roll Sect. 1

Parcel Acreage: Account No. 0500

Bank Code

CNTY 19,991,024 **Estimated State Aid:**

23.04

TOWN 144,476

PROPERTY TAXPAYER'S BILL OF RIGHTS

The Total Assessed Value of this property is:

The Uniform Percentage of Value used to establish assessments in your municipality was: The assessor estimates the Full Market Value of this property as of July 1, 2012 was:

If you feel your assessment is too high, you have the right to seek a reduction in the future. For further information, please talk to your assessor or go to www.cattco.org/real_property. Please note that the period for filing complaints on the above assessment has passed.

Value Tax Purpose Full Value Estimate Value Exemption Exemption Tax Purpose Full Value Estimate

PROPERTY TAXES Taxing Purpose	<u>Total Tax Levy</u>	% Change From <u>Prior Year</u>	Taxable Assessed Value or Units	Rates per \$1000 or per Unit	Tax Amount	
County Tax - 2014	1,022,579	5.0	13,600.00	13.406789	182.33	
Medicaid	600,078	-2.0	13,600.00	7.867488	107.00	
Town Tax - 2014	414,872	36.5	13,600.00	5.419489	73.71	
West Valley Fire TOTA	AL 167,093	0.0	13,600.00	2.094571	28.49	
If 65 or over, and this is your	primary residence, you may be					
eligible for a Sr. Citizen exen	nption. You must apply by 3/1.					
For more information, call your assessor at 716/942-6016						
Town Clerk/Tax Collector Of	ffice has been moved to the					

Property description(s): 01/02 -06 -07

Front of the building. Please use front door.

PENALTY SCHEDULE	Penaity/Interest	<u>Amount</u>	<u> 1 otai Due</u>	
Due By: 01/31/2014	0.00	391.53	391.53	T
02/28/2014	3.92	391.53	395.45	
03/31/2014	7.83	391.53	399.36	

TOTAL TAXES DUE

\$391.53

Apply For Third Party Notification By: 11/30/2014

CHECK BOX [] AND RETURN ENTIRE BILL FOR RECEIPT

Bill No. 000298 2014 TOWN & COUNTY TAXES 042200 19.001-2-24 RECEIVER'S STUB Ashford Town of: Pay By: 01/31/2014 **Bank Code** 0.00 391.53 391.53 School: West Valley Central 02/28/2014 3.92 391.53 395.45 Property Address: TOTAL TAXES DUE Connoisarauley Rd 03/31/2014 7.83 391.53 399.36 \$391.53

Decourcey Robert J 7243 Connoisarauley Rd West Valley, NY 14171



* For Fiscal Year 01/01/2014 to 12/31/2014

* Warrant Date 12/11/2013

Bill No. Sequence No.

000300

Page No.

262 1 of 1

MAKE CHECKS PAYABLE TO:

Patricia R Dashnaw, Tax Coll PO Box 306

West Valley, NY 14171

716-942-6016 ext 8

TO PAY IN PERSON

Ashford Community Center 9377 Route 240 West Valley Jan Tu/Th 8-5 W 5-7 Sat 9-11

Feb Tu 8-2 Th 12-5 Mar Tu 8-2 Th 12-5

Degrange Carolyn Degrange Lawrence A PO Box 1766 Zephyrhills, FL 33539

SWIS S/B/L ADDRESS & LEGAL DESCRIPTION & CK DIGIT

11.001-1-30.1 042200

Address: 11276 Nys Rte 240

Town of: Ashford

Griffith Institute **School:**

NYS Tax & Finance School District Code:

72,300

62.00

116,613

240 - Rural res Roll Sect. 1 21.32

Parcel Acreage: Account No. 0157

Bank Code

Estimated State Aid:

CNTY 19,991,024

TOWN 144,476

PROPERTY TAXPAYER'S BILL OF RIGHTS

The Total Assessed Value of this property is:

The Uniform Percentage of Value used to establish assessments in your municipality was:

The assessor estimates the Full Market Value of this property as of July 1, 2012 was:

If you feel your assessment is too high, you have the right to seek a reduction in the future. For further information,

please talk to your assessor or go to www.cattco.org/real_property. Please note that the period for filing complaints on the above assessment has passed.

Value Tax Purpose Full Value Estimate Value Exemption Exemption Tax Purpose Full Value Estimate

PROPERTY TAXES	<u>S</u>		% Change From	Taxable Assessed Value or Units	Rates per \$1000	
Taxing Purpose		Total Tax Levy	Prior Year		or per Unit	Tax Amount
County Tax - 2014		1,022,579	5.0	72,300.00	13.406789	969.31
Medicaid		600,078	-2.0	72,300.00	7.867488	568.82
Town Tax - 2014		414,872	36.5	72,300.00	5.419489	391.83
West Valley Fire	TOTAL	167,093	0.0	72,300.00	2.094571	151.44
If 65 or over, and this is your primary residence, you may be						

eligible for a Sr. Citizen exemption. You must apply by 3/1. For more information, call your assessor at 716/942-6016 Town Clerk/Tax Collector Office has been moved to the Front of the building. Please use front door.

Property description(s): 60 06 06

PENALTY SCHEDULE	Penalty/Interest	Amount	Total Due	TOTAL TAVECDIE
Due By: 01/31/2014	0.00	2,081.40	2,081.40	TOTAL TAXES DUE
02/28/2014	20.81	2,081.40	2,102.21	
03/31/2014	41.63	2,081.40	2,123.03	

\$2,081.40

Apply For Third Party Notification By: 11/30/2014

CHECK BOX [] AND RETURN ENTIRE BILL FOR RECEIPT

2014 TOWN & COUNTY TAXES RECEIVER'S STUB

Pay By: 01/31/2014

02/28/2014

03/31/2014

0.00 2.081.40 20.81 2,081.40

41.63

2.081.40 2,102.21 2,123.03

Bill No. 000300 042200 11.001-1-30.1

Bank Code

TOTAL TAXES DUE

\$2,081.40

Degrange Carolyn Degrange Lawrence A PO Box 1766 Zephyrhills, FL 33539

Town of:

School:

Property Address:

Ashford

Griffith Institute

11276 Nys Rte 240



2,081.40

* For Fiscal Year 01/01/2014 to 12/31/2014

* Warrant Date 12/11/2013

Bill No. Sequence No. Page No.

000301 263

1 of 1

MAKE CHECKS PAYABLE TO:

Patricia R Dashnaw, Tax Coll PO Box 306

716-942-6016 ext 8

West Valley, NY 14171

TO PAY IN PERSON

Ashford Community Center 9377 Route 240 West Valley Jan Tu/Th 8-5 W 5-7 Sat 9-11 Feb Tu 8-2 Th 12-5 Mar Tu 8-2 Th 12-5

DeLisle Andrea 5902 Cole Rd

West Valley, NY 14171

SWIS S/B/L ADDRESS & LEGAL DESCRIPTION & CK DIGIT

11.003-1-10 042200 Address: 5902 Cole Rd Town of: Ashford Griffith Institute School:

NYS Tax & Finance School District Code:

210 - 1 Family Res Roll Sect. 1 1.27

50,000

62.00

80.645

Parcel Acreage: Account No.

Bank Code

Estimated State Aid:

CNTY 19,991,024

TOWN 144,476

PROPERTY TAXPAYER'S BILL OF RIGHTS

The Total Assessed Value of this property is:

The Uniform Percentage of Value used to establish assessments in your municipality was: The assessor estimates the Full Market Value of this property as of July 1, 2012 was:

If you feel your assessment is too high, you have the right to seek a reduction in the future. For further information, please talk to your assessor or go to www.cattco.org/real_property. Please note that the period for filing complaints

on the above assessment has passed.

Exemption	<u>Value</u>	Tax Purpose	Full Value Estimate	Exemption	Value	Tax Purpose	Full Value Estimate
------------------	--------------	-------------	---------------------	------------------	-------	-------------	---------------------

PROPERTY TAXES Taxing Purpose	Total Tax Levy	% Change From <u>Prior Year</u>	Taxable Assessed Value or Units	Rates per \$1000 or per Unit	<u>Tax Amount</u>		
County Tax - 2014	1,022,579	5.0	50,000.00	13.406789	670.34		
Medicaid	600,078	-2.0	50,000.00	7.867488	393.37		
Town Tax - 2014	414,872	36.5	50,000.00	5.419489	270.97		
West Valley Fire TC	OTAL 167,093	0.0	50,000.00	2.094571	104.73		
If 65 or over, and this is yo	our primary residence, you may be						
eligible for a Sr. Citizen ex	xemption. You must apply by 3/1.						
For more information, call	For more information, call your assessor at 716/942-6016						
Town Clerk/Tax Collector	Office has been moved to the						

Property description(s): 59 06 06

Front of the building. Please use front door.

PENALTI SCHEDULE	r enanty/interest	Amount	Total Due
Due By: 01/31/2014	0.00	1,439.41	1,439.41
02/28/2014	14.39	1,439.41	1,453.80
03/31/2014	28.79	1,439.41	1,468.20

TOTAL TAXES DUE

\$1,439.41

Apply For Third Party Notification By: 11/30/2014

CHECK BOX [] AND RETURN ENTIRE BILL FOR RECEIPT

Bill No. 000301 2014 TOWN & COUNTY TAXES 042200 RECEIVER'S STUB 11.003-1-10 Ashford Town of: Pay By: 01/31/2014 **Bank Code** 0.00 1,439,41 1,439,41 School: Griffith Institute 02/28/2014 14.39 1,439.41 1,453.80 5902 Cole Rd Property Address: TOTAL TAXES DUE 03/31/2014 28.79 1,439.41 1,468.20 \$1,439.41

DeLisle Andrea 5902 Cole Rd West Valley, NY 14171



* For Fiscal Year 01/01/2014 to 12/31/2014

* Warrant Date 12/11/2013

Bill No. Sequence No.

000302

Page No.

264 1 of 1

MAKE CHECKS PAYABLE TO:

Patricia R Dashnaw, Tax Coll PO Box 306

West Valley, NY 14171

716-942-6016 ext 8

TO PAY IN PERSON

Ashford Community Center 9377 Route 240 West Valley Jan Tu/Th 8-5 W 5-7 Sat 9-11

Feb Tu 8-2 Th 12-5 Mar Tu 8-2 Th 12-5

Dell'Isola Anthony Dell'Isola Lisa 2563 David Dr

Niagara Falls, NY 14304

SWIS S/B/L ADDRESS & LEGAL DESCRIPTION & CK DIGIT

11.004-2-21.1 042200

Address: Beech Tree Rd

Town of: Ashford

West Valley Central School:

NYS Tax & Finance School District Code: Roll Sect. 1

323 - Vacant rural Parcel Acreage: 7.35

7,000

62.00

11.290

Account No.

Bank Code

Estimated State Aid:

CNTY 19,991,024

TOWN 144,476

PROPERTY TAXPAYER'S BILL OF RIGHTS

The Total Assessed Value of this property is:

The Uniform Percentage of Value used to establish assessments in your municipality was:

The assessor estimates the Full Market Value of this property as of July 1, 2012 was:

If you feel your assessment is too high, you have the right to seek a reduction in the future. For further information, please talk to your assessor or go to www.cattco.org/real_property. Please note that the period for filing complaints

on the above assessment has passed.

Value Tax Purpose Full Value Estimate Value Exemption Exemption Tax Purpose Full Value Estimate

PROPERTY TAXES	m-4-1m- T	% Change From	Taxable Assessed Value or Units	Rates per \$1000	TF: 4
Taxing Purpose	Total Tax Levy	Prior Year		<u>or per Unit</u>	Tax Amount
County Tax - 2014	1,022,579	5.0	7,000.00	13.406789	93.85
Medicaid	600,078	-2.0	7,000.00	7.867488	55.07
Town Tax - 2014	414,872	36.5	7,000.00	5.419489	37.94
West Valley Fire TOTAL	167,093	0.0	7,000.00	2.094571	14.66
If 65 or over, and this is your prin	nary residence, you may be				
eligible for a Sr. Citizen exemption	n You must apply by 3/1				

eligible for a Sr. Citizen exemption. You must apply by 3/1. For more information, call your assessor at 716/942-6016 Town Clerk/Tax Collector Office has been moved to the Front of the building. Please use front door.

Property description(s): 44 06 06 OFF RD

PENALTY SCHEDULE	Penaity/Interest	Amount	Total Due
Due By: 01/31/2014	0.00	201.52	201.52
02/28/2014	2.02	201.52	203.54
03/31/2014	4.03	201.52	205.55

TOTAL TAXES DUE

\$201.52

\$201.52

Apply For Third Party Notification By: 11/30/2014

CHECK BOX [] AND RETURN ENTIRE BILL FOR RECEIPT

Bill No. 2014 TOWN & COUNTY TAXES 000302 042200 11.004-2-21.1 RECEIVER'S STUB Ashford Town of: 201.52 Bank Code Pay By: 01/31/2014 0.00 201.52 School: West Valley Central 02/28/2014 2.02 201.52 203.54 Property Address: Beech Tree Rd TOTAL TAXES DUE 03/31/2014 4.03 201.52 205.55

Dell'Isola Anthony Dell'Isola Lisa 2563 David Dr Niagara Falls, NY 14304



* For Fiscal Year 01/01/2014 to 12/31/2014

* Warrant Date 12/11/2013

Bill No. Sequence No.

4.00

000303 265

Page No. 1 of 1

MAKE CHECKS PAYABLE TO:

Patricia R Dashnaw, Tax Coll PO Box 306

West Valley, NY 14171

716-942-6016 ext 8

TO PAY IN PERSON

Ashford Community Center 9377 Route 240 West Valley Jan Tu/Th 8-5 W 5-7 Sat 9-11

Feb Tu 8-2 Th 12-5 Mar Tu 8-2 Th 12-5

Dell'Isola Anthony Dell'Isola Lisa 2563 David Dr Niagara Falls, NY 14304 SWIS S/B/L ADDRESS & LEGAL DESCRIPTION & CK DIGIT

11.004-2-21.2 042200

Address: 10498 Beech Tree Rd

Town of: Ashford

West Valley Central School:

NYS Tax & Finance School District Code:

21,400

62.00

34.516

210 - 1 Family Res Roll Sect. 1

Parcel Acreage: Account No.

Bank Code

Estimated State Aid:

CNTY 19,991,024

TOWN 144,476

PROPERTY TAXPAYER'S BILL OF RIGHTS

The Total Assessed Value of this property is:

The Uniform Percentage of Value used to establish assessments in your municipality was: The assessor estimates the Full Market Value of this property as of July 1, 2012 was:

If you feel your assessment is too high, you have the right to seek a reduction in the future. For further information, please talk to your assessor or go to www.cattco.org/real_property. Please note that the period for filing complaints

on the above assessment has passed.

Value Tax Purpose Full Value Estimate Value Exemption Exemption Tax Purpose Full Value Estimate

PROPERTY TAXES		% Change From	Taxable Assessed Value or Units	Rates per \$1000	
Taxing Purpose	Total Tax Levy	Prior Year		or per Unit	Tax Amount
County Tax - 2014	1,022,579	5.0	21,400.00	13.406789	286.91
Medicaid	600,078	-2.0	21,400.00	7.867488	168.36
Town Tax - 2014	414,872	36.5	21,400.00	5.419489	115.98
West Valley Fire TOTAL	167,093	0.0	21,400.00	2.094571	44.82
If 65 or over, and this is your prin	nary residence, you may be				
1: 11.1 6 6 61.2	37 . 1 1 0/1				

eligible for a Sr. Citizen exemption. You must apply by 3/1. For more information, call your assessor at 716/942-6016 Town Clerk/Tax Collector Office has been moved to the Front of the building. Please use front door.

Property description(s): 44 06 06 OFF RD

Ashford

West Valley Central

10498 Beech Tree Rd

PENALTY SCHEDULE	Penaity/Interest	<u>Amount</u>	Total Due
Due By: 01/31/2014	0.00	616.07	616.07
02/28/2014	6.16	616.07	622.23
03/31/2014	12.32	616.07	628.39

TOTAL TAXES DUE

\$616.07

Apply For Third Party Notification By: 11/30/2014

CHECK BOX [] AND RETURN ENTIRE BILL FOR RECEIPT

2014 TOWN & COUNTY TAXES RECEIVER'S STUB

Pay By: 01/31/2014 0.00

616.07 02/28/2014 6.16 616.07 03/31/2014 12.32 616.07

616.07 622.23 628.39

Bill No. 000303 042200 11.004-2-21.2

Bank Code

TOTAL TAXES DUE \$616.07

Dell'Isola Anthony Dell'Isola Lisa 2563 David Dr Niagara Falls, NY 14304

Town of:

School:

Property Address:



* For Fiscal Year 01/01/2014 to 12/31/2014

* Warrant Date 12/11/2013

Bill No. Sequence No.

000304

Page No.

266 1 of 1

MAKE CHECKS PAYABLE TO:

Patricia R Dashnaw, Tax Coll PO Box 306

716-942-6016 ext 8

West Valley, NY 14171

TO PAY IN PERSON

Ashford Community Center 9377 Route 240 West Valley Jan Tu/Th 8-5 W 5-7 Sat 9-11

Feb Tu 8-2 Th 12-5 Mar Tu 8-2 Th 12-5

Demarie Daniel 10364 Beech Tree Rd West Valley, NY 14171 SWIS S/B/L ADDRESS & LEGAL DESCRIPTION & CK DIGIT

20.002-3-10.9 042200

Address: 10364 Beech Tree Rd

Town of: Ashford

West Valley Central School:

NYS Tax & Finance School District Code:

210 - 1 Family Res Roll Sect. 1

4.90

Parcel Acreage:

Account No.

Bank Code

CNTY 19,991,024 **Estimated State Aid:**

80,900

62.00

130,484

TOWN 144,476

PROPERTY TAXPAYER'S BILL OF RIGHTS

The Total Assessed Value of this property is:

Town Clerk/Tax Collector Office has been moved to the

Front of the building. Please use front door.

The Uniform Percentage of Value used to establish assessments in your municipality was: The assessor estimates the Full Market Value of this property as of July 1, 2012 was:

If you feel your assessment is too high, you have the right to seek a reduction in the future. For further information, please talk to your assessor or go to www.cattco.org/real_property. Please note that the period for filing complaints on the above assessment has passed.

Value Tax Purpose Full Value Estimate Value Exemption Exemption Tax Purpose Full Value Estimate

PROPERTY TAXES		% Change From	Taxable Assessed Value or Units	Rates per \$1000	
Taxing Purpose	Total Tax Levy	<u>Prior Year</u>		<u>or per Unit</u>	Tax Amount
County Tax - 2014	1,022,579	5.0	80,900.00	13.406789	1,084.61
Medicaid	600,078	-2.0	80,900.00	7.867488	636.48
Town Tax - 2014	414,872	36.5	80,900.00	5.419489	438.44
West Valley Fire TOTA	L 167,093	0.0	80,900.00	2.094571	169.45
If 65 or over, and this is your primary residence, you may be					
eligible for a Sr. Citizen exem	ption. You must apply by 3/1.				
For more information, call you	ır assessor at 716/942-6016				

Property description(s): 43 06 06

Penalty/Interest	<u>Amount</u>	Total Due
0.00	2,328.98	2,328.98
23.29	2,328.98	2,352.27
46.58	2,328.98	2,375.56
	0.00 23.29	0.00 2,328.98 23.29 2,328.98

TOTAL TAXES DUE

\$2,328.98

Apply For Third Party Notification By: 11/30/2014

CHECK BOX [] AND RETURN ENTIRE BILL FOR RECEIPT

2014 TOWN & COUNTY TAXES RECEIVER'S STUB

Pay By: 01/31/2014 0.00 2,328,98 2,328,98 02/28/2014 23.29 2,328.98 03/31/2014 46.58 2,328.98

2,352.27 2,375.56

Bill No.

Bank Code

TOTAL TAXES DUE

042200 20.002-3-10.9

\$2,328.98

000304

Demarie Daniel 10364 Beech Tree Rd West Valley, NY 14171

Town of:

School:

Property Address:

Ashford

West Valley Central

10364 Beech Tree Rd



* For Fiscal Year 01/01/2014 to 12/31/2014

* Warrant Date 12/11/2013

Bill No. Sequence No.

000305 267

Page No.

1 of 1

MAKE CHECKS PAYABLE TO:

Patricia R Dashnaw, Tax Coll PO Box 306

West Valley, NY 14171

716-942-6016 ext 8

TO PAY IN PERSON

Ashford Community Center 9377 Route 240 West Valley Jan Tu/Th 8-5 W 5-7 Sat 9-11

Feb Tu 8-2 Th 12-5 Mar Tu 8-2 Th 12-5

Den-San Enterprises PO Box 165 Machias, NY 14101

SWIS S/B/L ADDRESS & LEGAL DESCRIPTION & CK DIGIT

20.004-1-12 042200 Address: McLaughlin Rd

Town of: Ashford

School: West Valley Central

NYS Tax & Finance School District Code:

72,900

62.00

117.581

260 - Seasonal res Roll Sect. 1

Parcel Acreage:

Account No. 0165

Estimated State Aid:

Bank Code

CNTY 19,991,024

72.61

TOWN 144,476

PROPERTY TAXPAYER'S BILL OF RIGHTS

The Total Assessed Value of this property is:

The Uniform Percentage of Value used to establish assessments in your municipality was:

The assessor estimates the Full Market Value of this property as of July 1, 2012 was:

If you feel your assessment is too high, you have the right to seek a reduction in the future. For further information, please talk to your assessor or go to www.cattco.org/real_property. Please note that the period for filing complaints on the above assessment has passed.

Value Tax Purpose Full Value Estimate Value Exemption Exemption Tax Purpose Full Value Estimate

PROPERTY TAXES			% Change From	Taxable Assessed Value or Units	Rates per \$1000	
Taxing Purpose		Total Tax Levy	Prior Year		or per Unit	Tax Amount
County Tax - 2014		1,022,579	5.0	72,900.00	13.406789	977.35
Medicaid		600,078	-2.0	72,900.00	7.867488	573.54
Town Tax - 2014		414,872	36.5	72,900.00	5.419489	395.08
West Valley Fire	TOTAL	167,093	0.0	72,900.00	2.094571	152.69
If 65 or over, and this is	your primar	y residence, you may be				

eligible for a Sr. Citizen exemption. You must apply by 3/1. For more information, call your assessor at 716/942-6016 Town Clerk/Tax Collector Office has been moved to the

Front of the building. Please use front door.

Taxes from one or more prior levies remain due and owing as of 12/10/12. For payment information contact the County Treasurers

Office at 716/701-3296 or 716/938-2290.

CONTINUED FAILURE TO PAY ALL OF THE TAXES LEVIED AGAINST THE

Property description(s): 08 -05 -06

Ashford

West Valley Central

McLaughlin Rd

Penaity/Interest	Amount	<u> 1 otal Due</u>
0.00	2,098.66	2,098.66
20.99	2,098.66	2,119.65
41.97	2,098.66	2,140.63
	0.00 20.99	0.00 2,098.66 20.99 2,098.66

TOTAL TAXES DUE

\$2,098.66

Apply For Third Party Notification By: 11/30/2014

CHECK BOX [] AND RETURN ENTIRE BILL FOR RECEIPT

2014 TOWN & COUNTY TAXES RECEIVER'S STUB

Pay By: 01/31/2014 0.00 2.098.66 2.098.66 02/28/2014 20.99 2,098.66 2,119.65 03/31/2014 41.97 2,098.66 2,140.63

Bill No. 000305 042200 20.004-1-12

Bank Code

TOTAL TAXES DUE \$2,098.66

** Prior Taxes Due **

Den-San Enterprises PO Box 165 Machias, NY 14101

Town of:

School:

Property Address:



* For Fiscal Year 01/01/2014 to 12/31/2014

* Warrant Date 12/11/2013

Bill No. Sequence No.

1.01

000306 268

Page No.

1 of 1

MAKE CHECKS PAYABLE TO:

Patricia R Dashnaw, Tax Coll PO Box 306

West Valley, NY 14171

716-942-6016 ext 8

TO PAY IN PERSON

Ashford Community Center 9377 Route 240 West Valley Jan Tu/Th 8-5 W 5-7 Sat 9-11

Feb Tu 8-2 Th 12-5 Mar Tu 8-2 Th 12-5

Denaro James Denaro Jennifer 5445 Riley Rd

West Valley, NY 14171

SWIS S/B/L ADDRESS & LEGAL DESCRIPTION & CK DIGIT

20.001-1-11.2 042200

Address: 5455 Riley Rd & Nys Rte 240

Town of: Ashford

School: West Valley Central

NYS Tax & Finance School District Code:

30,700

62.00

49.516

270 - Mfg housing Roll Sect. 1

Parcel Acreage: Account No.

Bank Code

Estimated State Aid:

CNTY 19,991,024

TOWN 144,476

PROPERTY TAXPAYER'S BILL OF RIGHTS

The Total Assessed Value of this property is:

Town Clerk/Tax Collector Office has been moved to the

Front of the building. Please use front door.

The Uniform Percentage of Value used to establish assessments in your municipality was: The assessor estimates the Full Market Value of this property as of July 1, 2012 was:

If you feel your assessment is too high, you have the right to seek a reduction in the future. For further information,

please talk to your assessor or go to www.cattco.org/real_property. Please note that the period for filing complaints on the above assessment has passed.

Value Tax Purpose Full Value Estimate Value Exemption Exemption Tax Purpose Full Value Estimate

PROPERTY TAXES Taxing Purpose	Total Tax Levy	% Change From <u>Prior Year</u>	Taxable Assessed Value or Units	Rates per \$1000 or per Unit	Tax Amount
County Tax - 2014	1,022,579	5.0	30,700.00	13.406789	411.59
Medicaid	600,078	-2.0	30,700.00	7.867488	241.53
Town Tax - 2014	414,872	36.5	30,700.00	5.419489	166.38
West Valley Fire TOTAL	167,093	0.0	30,700.00	2.094571	64.30
If 65 or over, and this is your prima	ry residence, you may be				
eligible for a Sr. Citizen exemption.	You must apply by 3/1.				
For more information, call your ass	essor at 716/942-6016				

Property description(s): 50 06 06

Penalty/Interest	<u>Amount</u>	<u> 1 otai Due</u>
0.00	883.80	883.80
8.84	883.80	892.64
17.68	883.80	901.48
	0.00 8.84	0.00 883.80 8.84 883.80

TOTAL TAXES DUE

17.68

\$883.80

000306

\$883.80

Apply For Third Party Notification By: 11/30/2014

901.48

CHECK BOX [] AND RETURN ENTIRE BILL FOR RECEIPT

Bill No. 2014 TOWN & COUNTY TAXES 042200 20.001-1-11.2 RECEIVER'S STUB Ashford Town of: Pay By: 01/31/2014 **Bank Code** 0.00 883.80 883.80 School: West Valley Central 02/28/2014 8.84 883.80 892.64 Property Address: 5455 Riley Rd & Nys Rte 240 TOTAL TAXES DUE

03/31/2014

Denaro James Denaro Jennifer 5445 Rilev Rd West Valley, NY 14171



883.80

* For Fiscal Year 01/01/2014 to 12/31/2014

* Warrant Date 12/11/2013

Bill No. Sequence No.

3.62

000307 269

Page No. 1 of 1

MAKE CHECKS PAYABLE TO:

Patricia R Dashnaw, Tax Coll PO Box 306

West Valley, NY 14171

716-942-6016 ext 8

TO PAY IN PERSON

Ashford Community Center 9377 Route 240 West Valley Jan Tu/Th 8-5 W 5-7 Sat 9-11

Feb Tu 8-2 Th 12-5 Mar Tu 8-2 Th 12-5

Denzien Gerald C Denzien Sharon L 10689 Autumn View Trl West Valley, NY 14171

SWIS S/B/L ADDRESS & LEGAL DESCRIPTION & CK DIGIT

10.004-1-72 042200

Address: 10689 Autumn View Trl

Town of: Ashford

Griffith Institute School:

NYS Tax & Finance School District Code:

210 - 1 Family Res Roll Sect. 1

57,400

62.00

92,581

Parcel Acreage: Account No. 0956

Bank Code

Estimated State Aid:

CNTY 19,991,024

TOWN 144,476

PROPERTY TAXPAYER'S BILL OF RIGHTS

The Total Assessed Value of this property is:

The Uniform Percentage of Value used to establish assessments in your municipality was:

The assessor estimates the Full Market Value of this property as of July 1, 2012 was:

If you feel your assessment is too high, you have the right to seek a reduction in the future. For further information, please talk to your assessor or go to www.cattco.org/real_property. Please note that the period for filing complaints on the above assessment has passed.

Value Tax Purpose Full Value Estimate Value Exemption Exemption Tax Purpose Full Value Estimate

PROPERTY TAXES		% Change From	Taxable Assessed Value or Units	Rates per \$1000	
Taxing Purpose	Total Tax Levy	Prior Year		or per Unit	Tax Amount
County Tax - 2014	1,022,579	5.0	57,400.00	13.406789	769.55
Medicaid	600,078	-2.0	57,400.00	7.867488	451.59
Town Tax - 2014	414,872	36.5	57,400.00	5.419489	311.08
West Valley Fire TOTAL	167,093	0.0	57,400.00	2.094571	120.23
If 65 or over, and this is your primar	ry residence, you may be				
11 11 1 0 0 01	X7 . 1 1 2/1				

eligible for a Sr. Citizen exemption. You must apply by 3/1. For more information, call your assessor at 716/942-6016 Town Clerk/Tax Collector Office has been moved to the Front of the building. Please use front door.

Property description(s): 74 06 06 AUTUMN VIEW SUB LOT 19

PENALT	Y SCHEDULE	Penaity/Interest	<u>Amount</u>	Total Due
Due By:	01/31/2014	0.00	1,652.45	1,652.45
	02/28/2014	16.52	1,652.45	1,668.97
	03/31/2014	33.05	1,652.45	1,685.50

TOTAL TAXES DUE

\$1,652.45

Apply For Third Party Notification By: 11/30/2014

CHECK BOX [] AND RETURN ENTIRE BILL FOR RECEIPT

2014 TOWN & COUNTY TAXES RECEIVER'S STUB

02/28/2014

03/31/2014

Pay By: 01/31/2014 0.00

16.52

33.05

1.652.45 1,652.45 1,652.45 1,652,45 1,668.97

1,685.50

Bill No. 000307 042200 10.004-1-72

Bank Code

TOTAL TAXES DUE

\$1,652.45

Denzien Gerald C Denzien Sharon L 10689 Autumn View Trl West Valley, NY 14171

Town of:

School:

Property Address:

Ashford

Griffith Institute

10689 Autumn View Trl



* For Fiscal Year 01/01/2014 to 12/31/2014

* Warrant Date 12/11/2013

Bill No. Sequence No.

000308

Page No.

270 1 of 1

MAKE CHECKS PAYABLE TO:

Patricia R Dashnaw, Tax Coll PO Box 306

West Valley, NY 14171

716-942-6016 ext 8

TO PAY IN PERSON

Ashford Community Center 9377 Route 240 West Valley Jan Tu/Th 8-5 W 5-7 Sat 9-11 Feb Tu 8-2 Th 12-5

Mar Tu 8-2 Th 12-5

Denzien Gerald C Piniewski Jerry 10689 Autumn View Trl West Valley, NY 14171

SWIS S/B/L ADDRESS & LEGAL DESCRIPTION & CK DIGIT

10.004-1-74 042200

Address: Autumn View Trl

Town of: Ashford

Griffith Institute School:

NYS Tax & Finance School District Code:

314 - Rural vac<10 Roll Sect. 1 Parcel Acreage: 1.81

Account No.

Bank Code

CNTY 19,991,024 **Estimated State Aid:** 2,000

62.00

TOWN 144,476

PROPERTY TAXPAYER'S BILL OF RIGHTS

The Total Assessed Value of this property is:

The Uniform Percentage of Value used to establish assessments in your municipality was: The assessor estimates the Full Market Value of this property as of July 1, 2012 was:

3,226 If you feel your assessment is too high, you have the right to seek a reduction in the future. For further information, please talk to your assessor or go to www.cattco.org/real_property. Please note that the period for filing complaints

on the above assessment has passed.

For more information, call your assessor at 716/942-6016 Town Clerk/Tax Collector Office has been moved to the

Front of the building. Please use front door.

Value Tax Purpose Full Value Estimate Value Exemption Exemption Tax Purpose Full Value Estimate

PROPERTY TAXES <u>Taxing Purpose</u>	Total Tax Levy	% Change From <u>Prior Year</u>	Taxable Assessed Value or Units	Rates per \$1000 or per Unit	Tax Amount
County Tax - 2014	1,022,579	5.0	2,000.00	13.406789	26.81
Medicaid	600,078	-2.0	2,000.00	7.867488	15.73
Town Tax - 2014	414,872	36.5	2,000.00	5.419489	10.84
West Valley Fire TOTAL	167,093	0.0	2,000.00	2.094571	4.19
If 65 or over, and this is your prima	ary residence, you may be				
eligible for a Sr. Citizen exemption	. You must apply by 3/1.				

AUTUMN VIEW SUB LOT A NRF Property description(s): 74 06 06 PENALTY SCHEDULE Penalty/Interest Amount **Total Due** Due By: 01/31/2014 57.57 0.0057.57 02/28/2014 57.57 0.58 58.15 03/31/2014 57.57 58.72 1.15

TOTAL TAXES DUE

\$57.57

Apply For Third Party Notification By: 11/30/2014

CHECK BOX [] AND RETURN ENTIRE BILL FOR RECEIPT

Bill No. 000308 2014 TOWN & COUNTY TAXES 042200 RECEIVER'S STUB 10.004-1-74 Ashford Town of: Pay By: 01/31/2014 **Bank Code** 0.00 57.57 57.57 School: Griffith Institute 02/28/2014 0.58 57.57 58.15 Property Address: Autumn View Trl TOTAL TAXES DUE 03/31/2014 57.57 58.72 1.15 \$57.57

Denzien Gerald C Piniewski Jerry 10689 Autumn View Trl West Valley, NY 14171



* For Fiscal Year 01/01/2014 to 12/31/2014

* Warrant Date 12/11/2013

Bill No. Sequence No.

000309

Page No.

MAKE CHECKS PAYABLE TO:

Patricia R Dashnaw, Tax Coll PO Box 306

West Valley, NY 14171

716-942-6016 ext 8

TO PAY IN PERSON

Ashford Community Center 9377 Route 240 West Valley Jan Tu/Th 8-5 W 5-7 Sat 9-11 Feb Tu 8-2 Th 12-5

Mar Tu 8-2 Th 12-5

Derby Ian R The Woods At Holimont 119 Holiview Rd PO Box 1705

Ellicottville, NY 14731-1705

SWIS S/B/L ADDRESS & LEGAL DESCRIPTION & CK DIGIT

11.001-1-28 042200 Address: 5664 Cole Rd Town of: Ashford Griffith Institute School:

NYS Tax & Finance School District Code:

312 - Vac w/imprv Roll Sect. 1

58.79

Parcel Acreage: Account No. 0280

Bank Code

CNTY 19,991,024 **Estimated State Aid:**

56,800

62.00

91.613

TOWN 144,476

PROPERTY TAXPAYER'S BILL OF RIGHTS

The Total Assessed Value of this property is:

The Uniform Percentage of Value used to establish assessments in your municipality was: The assessor estimates the Full Market Value of this property as of July 1, 2012 was:

If you feel your assessment is too high, you have the right to seek a reduction in the future. For further information, please talk to your assessor or go to www.cattco.org/real_property. Please note that the period for filing complaints

on the above assessment has passed.

Town Clerk/Tax Collector Office has been moved to the

Exemption	<u>Value</u>	Tax Purpose	Full Value Estimate	Exemption	Value	Tax Purpose	Full Value Estimate
------------------	--------------	-------------	---------------------	------------------	-------	-------------	---------------------

PROPERTY TAXES	<u>S</u>		% Change From	Taxable Assessed Value or Units	Rates per \$1000	
Taxing Purpose		Total Tax Levy	Prior Year		or per Unit	Tax Amount
County Tax - 2014		1,022,579	5.0	56,800.00	13.406789	761.51
Medicaid		600,078	-2.0	56,800.00	7.867488	446.87
Town Tax - 2014		414,872	36.5	56,800.00	5.419489	307.83
West Valley Fire	TOTAL	167,093	0.0	56,800.00	2.094571	118.97
If 65 or over, and this	is your prim	ary residence, you may be				
eligible for a Sr. Citizen exemption. You must apply by 3/1.						
For more information	, call your as	sessor at 716/942-6016				

Property description(s): 53/54 06 06

Front of the building. Please use front door.

PENALTY SCHEDULE	Penalty/Interest	Amount	Total Due	TOTAL TAXES DIE
Due By: 01/31/2014	0.00	1,635.18	1,635.18	TOTAL TAXES DUE
02/28/2014	16.35	1,635.18	1,651.53	
03/31/2014	32.70	1,635.18	1,667.88	

\$1,635.18

Apply For Third Party Notification By: 11/30/2014

CHECK BOX [] AND RETURN ENTIRE BILL FOR RECEIPT

Bill No. 000309 2014 TOWN & COUNTY TAXES 042200 RECEIVER'S STUB 11.001-1-28 Ashford Town of: Pay By: 01/31/2014 **Bank Code** 0.00 1.635.18 1,635.18 School: Griffith Institute 02/28/2014 16.35 1,635.18 1,651.53 Property Address: 5664 Cole Rd TOTAL TAXES DUE 03/31/2014 32.70 1,635.18 1,667.88 \$1,635.18

Derby Ian R The Woods At Holimont 119 Holiview Rd PO Box 1705 Ellicottville, NY 14731-1705



* For Fiscal Year 01/01/2014 to 12/31/2014

* Warrant Date 12/11/2013

Bill No. Sequence No.

17.66

000310

Page No.

272 1 of 1

MAKE CHECKS PAYABLE TO:

Patricia R Dashnaw, Tax Coll PO Box 306

West Valley, NY 14171

Ashford Community Center 9377 Route 240 West Valley Jan Tu/Th 8-5 W 5-7 Sat 9-11 Feb Tu 8-2 Th 12-5 Mar Tu 8-2 Th 12-5

TO PAY IN PERSON

716-942-6016 ext 8

Di Matteo Attilio 3060 Niagara Falls Blvd North Tonawanda, NY 14120

SWIS S/B/L ADDRESS & LEGAL DESCRIPTION & CK DIGIT

28.002-1-34 042200 Address: Ahrens Rd Town of: Ashford

West Valley Central School:

NYS Tax & Finance School District Code:

322 - Rural vac>10 Roll Sect. 1

Parcel Acreage:

Account No.

Bank Code

CNTY 19,991,024 **Estimated State Aid:**

31.300

62.00

50,484

TOWN 144,476

PROPERTY TAXPAYER'S BILL OF RIGHTS

The Total Assessed Value of this property is:

The Uniform Percentage of Value used to establish assessments in your municipality was: The assessor estimates the Full Market Value of this property as of July 1, 2012 was:

If you feel your assessment is too high, you have the right to seek a reduction in the future. For further information, please talk to your assessor or go to www.cattco.org/real_property. Please note that the period for filing complaints on the above assessment has passed.

Exemption	<u>Value</u>	Tax Purpose	Full Value Estimate	Exemption	Value	Tax Purpose	Full Value Estimate

PROPERTY TAXES		% Change From	Taxable Assessed Value or Units	Rates per \$1000	
Taxing Purpose	Total Tax Lev	y Prior Year		or per Unit	Tax Amount
County Tax - 2014	1,022,5	79 5.0	31,300.00	13.406789	419.63
Medicaid	600,0	78 -2.0	31,300.00	7.867488	246.25
Town Tax - 2014	414,8	72 36.5	31,300.00	5.419489	169.63
West Valley Fire	TOTAL 167,0	93 0.0	31,300.00	2.094571	65.56
If 65 or over, and this	is your primary residence, you r	nay be			
eligible for a Sr. Citize	en exemption. You must apply				
For more information, call your assessor at 716/942-6016					
Town Clerk/Tax Collector Office has been moved to the					
Front of the building.	Please use front door.				

Property description(s): 61 -05 -06

PENALTY SCHEDULE	Penalty/Interest	Amount	Total Due	ТОТАТ
Due By: 01/31/2014	0.00	901.07	901.07	TOTAL
02/28/2014	9.01	901.07	910.08	
03/31/2014	18.02	901.07	919.09	

L TAXES DUE

\$901.07

000310

\$901.07

28.002-1-34

TOTAL TAXES DUE

Bill No.

042200

Bank Code

Apply For Third Party Notification By: 11/30/2014

CHECK BOX [] AND RETURN ENTIRE BILL FOR RECEIPT

2014 TOWN & COUNTY TAXES RECEIVER'S STUB Ashford Town of: Pay By: 01/31/2014 0.00 School: West Valley Central

901.07 901.07 02/28/2014 9.01 901.07 910.08 03/31/2014 18.02 901.07 919.09

Di Matteo Attilio 3060 Niagara Falls Blvd North Tonawanda, NY 14120

Ahrens Rd

Property Address:



* For Fiscal Year 01/01/2014 to 12/31/2014

* Warrant Date 12/11/2013

Bill No. Sequence No.

3.15

000311

Page No.

273 1 of 1

MAKE CHECKS PAYABLE TO:

Patricia R Dashnaw, Tax Coll PO Box 306

West Valley, NY 14171

716-942-6016 ext 8

TO PAY IN PERSON

Ashford Community Center 9377 Route 240 West Valley Jan Tu/Th 8-5 W 5-7 Sat 9-11

Feb Tu 8-2 Th 12-5 Mar Tu 8-2 Th 12-5

Diarmid Mac

Diarmid Shamrock Rosemary A

10373 Nys Rte 240 West Valley, NY 14171 SWIS S/B/L ADDRESS & LEGAL DESCRIPTION & CK DIGIT

20.001-1-3.6 042200

Address: 10373 Nys Rte 240

Town of: Ashford

School: West Valley Central

NYS Tax & Finance School District Code:

61.800

62.00

99,677

210 - 1 Family Res Roll Sect. 1

Parcel Acreage:

Account No.

Estimated State Aid:

Bank Code

CNTY 19,991,024

TOWN 144,476

PROPERTY TAXPAYER'S BILL OF RIGHTS

The Total Assessed Value of this property is:

The Uniform Percentage of Value used to establish assessments in your municipality was:

The assessor estimates the Full Market Value of this property as of July 1, 2012 was:

If you feel your assessment is too high, you have the right to seek a reduction in the future. For further information, please talk to your assessor or go to www.cattco.org/real_property. Please note that the period for filing complaints

on the above assessment has passed.

Value Tax Purpose Full Value Estimate Value Exemption Exemption Tax Purpose Full Value Estimate

PROPERTY TAXES Taxing Purpose	<u>S</u>	Total Tax Levy	% Change From <u>Prior Year</u>	Taxable Assessed Value or Units	Rates per \$1000 or per Unit	Tax Amount
County Tax - 2014		1,022,579	5.0	61,800.00	13.406789	828.54
Medicaid		600,078	-2.0	61,800.00	7.867488	486.21
Town Tax - 2014		414,872	36.5	61,800.00	5.419489	334.92
West Valley Fire	TOTAL	167,093	0.0	61,800.00	2.094571	129.44
If 65 or over, and this	is your prima	ry residence, you may be				

eligible for a Sr. Citizen exemption. You must apply by 3/1. For more information, call your assessor at 716/942-6016 Town Clerk/Tax Collector Office has been moved to the Front of the building. Please use front door.

Property description(s): 50 06 06

PENALTY SCHEDULE	Penalty/Interest	Amount	Total Due	TOTAL TAYES DIE
Due By: 01/31/2014	0.00	1,779.11	1,779.11	TOTAL TAXES DUE
02/28/2014	17.79	1,779.11	1,796.90	
03/31/2014	35.58	1.779.11	1.814.69	

\$1,779.11

Apply For Third Party Notification By: 11/30/2014

CHECK BOX [] AND RETURN ENTIRE BILL FOR RECEIPT

2014 TOWN & COUNTY TAXES RECEIVER'S STUB

Pay By: 01/31/2014 0.00 1,779.11 1,779.11 02/28/2014 17.79 1,779.11 03/31/2014 35.58 1.779.11

Bank Code 1,796.90 1,814.69

Bill No.

TOTAL TAXES DUE \$1,779.11

042200 20.001-1-3.6

000311

Diarmid Mac Diarmid Shamrock Rosemary A 10373 Nvs Rte 240 West Valley, NY 14171

Town of:

School:

Property Address:

Ashford

West Valley Central

10373 Nys Rte 240



* For Fiscal Year 01/01/2014 to 12/31/2014

* Warrant Date 12/11/2013

Bill No. Sequence No.

000312

Page No. 1 of 1

274

SWIS S/B/L ADDRESS & LEGAL DESCRIPTION & CK DIGIT

MAKE CHECKS PAYABLE TO:

Patricia R Dashnaw, Tax Coll PO Box 306

West Valley, NY 14171

716-942-6016 ext 8

TO PAY IN PERSON Ashford Community Center

9377 Route 240 West Valley Jan Tu/Th 8-5 W 5-7 Sat 9-11

Feb Tu 8-2 Th 12-5 Mar Tu 8-2 Th 12-5

Dickinson William Zintl-Dickinson Amy 5654 Cole Rd West Valley, NY 14171

11.003-1-19.11 042200

Address: 5654 Cole Rd Town of: Ashford Griffith Institute School:

NYS Tax & Finance School District Code:

178,200

287,419

62.00

210 - 1 Family Res Roll Sect. 1 Parcel Acreage: 4.65

Account No.

Bank Code

Estimated State Aid:

CNTY 19,991,024

TOWN 144,476

PROPERTY TAXPAYER'S BILL OF RIGHTS

The Total Assessed Value of this property is:

Town Clerk/Tax Collector Office has been moved to the

Front of the building. Please use front door.

The Uniform Percentage of Value used to establish assessments in your municipality was: The assessor estimates the Full Market Value of this property as of July 1, 2012 was:

If you feel your assessment is too high, you have the right to seek a reduction in the future. For further information, please talk to your assessor or go to www.cattco.org/real_property. Please note that the period for filing complaints on the above assessment has passed.

Value Tax Purpose Full Value Estimate Value Exemption Exemption Tax Purpose Full Value Estimate

PROPERTY TAXES		% Change From	Taxable Assessed Value or Units	Rates per \$1000	
Taxing Purpose	Total Tax Levy	Prior Year	Tunuse Tassessed Value of Chilis	or per Unit	Tax Amount
County Tax - 2014	1,022,579	5.0	178,200.00	13.406789	2,389.09
Medicaid	600,078	-2.0	178,200.00	7.867488	1,401.99
Town Tax - 2014	414,872	36.5	178,200.00	5.419489	965.75
If 65 or over, and this is your prin	nary residence, you may be				
eligible for a Sr. Citizen exemption	on. You must apply by 3/1.				
For more information, call your a	ssessor at 716/942-6016				

Property description(s): 53,6,6

PENALTY SCHE	DULE <u>Penalty/Int</u>	terest Amount	Total Due	TOTAL TAXES DIE
Due By: 01/31/201	4 0.0	00 4,756.8	3 4,756.83	TOTAL TAXES DUE
02/28/201	4 47.5	57 4,756.8	3 4,804.40	
03/31/201	4 95.1	14 4,756.8	3 4,851.97	

\$4,756.83

Apply For Third Party Notification By: 11/30/2014

CHECK BOX [] AND RETURN ENTIRE BILL FOR RECEIPT

Bill No. 000312 2014 TOWN & COUNTY TAXES 042200 11.003-1-19.11 RECEIVER'S STUB Ashford Town of: Pay By: 01/31/2014 **Bank Code** 0.00 4,756.83 4.756.83 School: Griffith Institute 02/28/2014 47.57 4,756.83 4,804.40 Property Address: 5654 Cole Rd TOTAL TAXES DUE 03/31/2014 95.14 4,756.83 4,851.97 \$4,756.83

Dickinson William Zintl-Dickinson Amy 5654 Cole Rd West Valley, NY 14171



* For Fiscal Year 01/01/2014 to 12/31/2014

* Warrant Date 12/11/2013

Bill No. Sequence No. Page No.

12.65

000313

1 of 1

275

MAKE CHECKS PAYABLE TO:

Patricia R Dashnaw, Tax Coll PO Box 306

West Valley, NY 14171

716-942-6016 ext 8

TO PAY IN PERSON

Ashford Community Center 9377 Route 240 West Valley Jan Tu/Th 8-5 W 5-7 Sat 9-11

Feb Tu 8-2 Th 12-5 Mar Tu 8-2 Th 12-5

Dickson Lynda S 4021 Crestpark Dr Dallas, TX 75244

SWIS S/B/L ADDRESS & LEGAL DESCRIPTION & CK DIGIT

10.004-1-44.1 042200

Address: Edies Rd Town of: Ashford

Griffith Institute School:

NYS Tax & Finance School District Code:

260 - Seasonal res Roll Sect. 1

40,400

62.00

65.161

Parcel Acreage:

Account No. 0160

Bank Code

Estimated State Aid:

CNTY 19,991,024

TOWN 144,476

PROPERTY TAXPAYER'S BILL OF RIGHTS

The Total Assessed Value of this property is:

The Uniform Percentage of Value used to establish assessments in your municipality was: The assessor estimates the Full Market Value of this property as of July 1, 2012 was:

If you feel your assessment is too high, you have the right to seek a reduction in the future. For further information, please talk to your assessor or go to www.cattco.org/real_property. Please note that the period for filing complaints on the above assessment has passed.

Value Tax Purpose Full Value Estimate Value Exemption Exemption Tax Purpose Full Value Estimate

PROPERTY TAXES	<u>S</u>		% Change From	Taxable Assessed Value or Units	Rates per \$1000	
Taxing Purpose		Total Tax Levy	Prior Year		or per Unit	Tax Amount
County Tax - 2014		1,022,579	5.0	40,400.00	13.406789	541.63
Medicaid		600,078	-2.0	40,400.00	7.867488	317.85
Town Tax - 2014		414,872	36.5	40,400.00	5.419489	218.95
West Valley Fire	TOTAL	167,093	0.0	40,400.00	2.094571	84.62
If 65 or over, and this	is your primar	ry residence, you may be				
eligible for a Sr. Citiz	en exemption.	You must apply by 3/1.				

For more information, call your assessor at 716/942-6016 Town Clerk/Tax Collector Office has been moved to the Front of the building. Please use front door.

Property description(s): 73 06 07

PENALTY SCHEDULE	Penaity/Interest	<u>Amount</u>	Total Due
Due By: 01/31/2014	0.00	1,163.05	1,163.05
02/28/2014	11.63	1,163.05	1,174.68
03/31/2014	23.26	1,163.05	1,186.31

TOTAL TAXES DUE

23.26

\$1,163.05

Apply For Third Party Notification By: 11/30/2014

1,186.31

CHECK BOX [] AND RETURN ENTIRE BILL FOR RECEIPT

Bill No. 2014 TOWN & COUNTY TAXES 042200 10.004-1-44.1 RECEIVER'S STUB Ashford Town of: Pay By: 01/31/2014 0.00 1.163.05 1.163.05 School: Griffith Institute 02/28/2014 11.63 1,163.05 1,174.68 Property Address: Edies Rd

03/31/2014

Dickson Lynda S 4021 Crestpark Dr Dallas, TX 75244

1,163.05

Bank Code

TOTAL TAXES DUE

\$1,163.05

000313

* For Fiscal Year 01/01/2014 to 12/31/2014

* Warrant Date 12/11/2013

Bill No. Sequence No.

000314

276 1 of 1

.07

Page No.

MAKE CHECKS PAYABLE TO:

Patricia R Dashnaw, Tax Coll PO Box 306

West Valley, NY 14171

716-942-6016 ext 8

TO PAY IN PERSON

Ashford Community Center 9377 Route 240 West Valley Jan Tu/Th 8-5 W 5-7 Sat 9-11

Feb Tu 8-2 Th 12-5 Mar Tu 8-2 Th 12-5

Dickson Richard N Dickson Patricia A 10639 Edies Rd Springville, NY 14141 SWIS S/B/L ADDRESS & LEGAL DESCRIPTION & CK DIGIT

10.004-1-29.1 042200 Address: Edies Rd

Town of: Ashford Griffith Institute School:

NYS Tax & Finance School District Code:

322 - Rural vac>10 Roll Sect. 1

9.15

Parcel Acreage:

Account No.

Bank Code

CNTY 19,991,024 **Estimated State Aid:**

14,800

62.00

23.871

TOWN 144,476

PROPERTY TAXPAYER'S BILL OF RIGHTS The Total Assessed Value of this property is:

The Uniform Percentage of Value used to establish assessments in your municipality was: The assessor estimates the Full Market Value of this property as of July 1, 2012 was:

If you feel your assessment is too high, you have the right to seek a reduction in the future. For further information, please talk to your assessor or go to www.cattco.org/real_property. Please note that the period for filing complaints

on the above assessment has passed.

Value Tax Purpose Full Value Estimate Value Exemption Exemption Tax Purpose Full Value Estimate

PROPERTY TAXES Taxing Purpose	Total Tax Levy	% Change From <u>Prior Year</u>	Taxable Assessed Value or Units	Rates per \$1000 or per Unit	Tax Amount
County Tax - 2014	1,022,579	5.0	14,800.00	13.406789	198.42
Medicaid	600,078	-2.0	14,800.00	7.867488	116.44
Town Tax - 2014	414,872	36.5	14,800.00	5.419489	80.21
West Valley Fire TOTAL	167,093	0.0	14,800.00	2.094571	31.00
If 65 or over, and this is your primary residence, you may be					
eligible for a Sr. Citizen exemption.	You must apply by 3/1.				

For more information, call your assessor at 716/942-6016 Town Clerk/Tax Collector Office has been moved to the Front of the building. Please use front door.

Property description(s): 73/74 06 07

PENALTY SCHEDULE	Penalty/Interest	Amount	Total Due	TOTAL TAXES DIE	¢126
Due By: 01/31/2014	0.00	426.07	426.07	TOTAL TAXES DUE	\$426.
02/28/2014	4.26	426.07	430.33		
03/31/2014	8 52	426.07	131 50		

Apply For Third Party Notification By: 11/30/2014

CHECK BOX [] AND RETURN ENTIRE BILL FOR RECEIPT

Bill No. 000314 2014 TOWN & COUNTY TAXES 042200 10.004-1-29.1 RECEIVER'S STUB Ashford Town of: Pay By: 01/31/2014 **Bank Code** 0.00 426.07 426.07 Griffith Institute School: 02/28/2014 4.26 426.07 430.33 Property Address: Edies Rd TOTAL TAXES DUE 03/31/2014 426.07 434.59 8.52 \$426.07

Dickson Richard N Dickson Patricia A 10639 Edies Rd Springville, NY 14141



* For Fiscal Year 01/01/2014 to 12/31/2014

* Warrant Date 12/11/2013

Bill No. Sequence No. Page No.

3.23

000315

277 1 of 1

SWIS S/B/L ADDRESS & LEGAL DESCRIPTION & CK DIGIT

MAKE CHECKS PAYABLE TO:

Patricia R Dashnaw, Tax Coll PO Box 306

West Valley, NY 14171

716-942-6016 ext 8

TO PAY IN PERSON Ashford Community Center

9377 Route 240 West Valley Jan Tu/Th 8-5 W 5-7 Sat 9-11

Feb Tu 8-2 Th 12-5

Mar Tu 8-2 Th 12-5

Dickson Richard N Dickson Patricia A 10639 Edies Rd Springville, NY 14141

10.004-1-31 042200

Address: 10639 Edies Rd

Town of: Ashford

Griffith Institute School:

NYS Tax & Finance School District Code:

39,800

62.00

270 - Mfg housing Roll Sect. 1

Parcel Acreage: Account No.

Bank Code

Estimated State Aid:

CNTY 19,991,024

TOWN 144,476

PROPERTY TAXPAYER'S BILL OF RIGHTS

The Total Assessed Value of this property is:

The Uniform Percentage of Value used to establish assessments in your municipality was:

The assessor estimates the Full Market Value of this property as of July 1, 2012 was:

64.194 If you feel your assessment is too high, you have the right to seek a reduction in the future. For further information,

please talk to your assessor or go to www.cattco.org/real_property. Please note that the period for filing complaints on the above assessment has passed.

For more information, call your assessor at 716/942-6016 Town Clerk/Tax Collector Office has been moved to the

Value Tax Purpose Full Value Estimate Value Exemption Exemption Tax Purpose Full Value Estimate

PROPERTY TAXES <u>Taxing Purpose</u>	Total Tax Levy	% Change From <u>Prior Year</u>	Taxable Assessed Value or Units	Rates per \$1000 or per Unit	Tax Amount
County Tax - 2014	1,022,579	5.0	39,800.00	13.406789	533.59
Medicaid	600,078	-2.0	39,800.00	7.867488	313.13
Town Tax - 2014	414,872	36.5	39,800.00	5.419489	215.70
West Valley Fire TOTAL	167,093	0.0	39,800.00	2.094571	83.36
If 65 or over, and this is your prim	ary residence, you may be				
eligible for a Sr. Citizen exemption	n. You must apply by 3/1.				

Front of the building. Please use front door.

Property description(s): 73 06 06

PENALTY SCHEDULE	Penaity/Interest	Amount	Total Due
Due By: 01/31/2014	0.00	1,145.78	1,145.78
02/28/2014	11.46	1,145.78	1,157.24
03/31/2014	22.92	1,145.78	1,168.70

TOTAL TAXES DUE

\$1,145.78

000315

10.004-1-31

Apply For Third Party Notification By: 11/30/2014

CHECK BOX [] AND RETURN ENTIRE BILL FOR RECEIPT

Bill No. 2014 TOWN & COUNTY TAXES RECEIVER'S STUB Ashford Town of: Pay By: 01/31/2014 **Bank Code** 0.00 1.145.78 1.145.78 School: Griffith Institute Property Address: 10639 Edies Rd

02/28/2014 11.46 1,145.78 1,157.24 03/31/2014 22.92 1,145.78 1,168.70

TOTAL TAXES DUE \$1,145.78

042200

Dickson Richard N Dickson Patricia A 10639 Edies Rd Springville, NY 14141



* For Fiscal Year 01/01/2014 to 12/31/2014

* Warrant Date 12/11/2013

Bill No. Sequence No.

37.72

000316

278

Page No. 1 of 1

MAKE CHECKS PAYABLE TO:

Patricia R Dashnaw, Tax Coll PO Box 306

West Valley, NY 14171

716-942-6016 ext 8

TO PAY IN PERSON

Ashford Community Center 9377 Route 240 West Valley Jan Tu/Th 8-5 W 5-7 Sat 9-11 Feb Tu 8-2 Th 12-5

Mar Tu 8-2 Th 12-5

Diebold Clarence J 13672 Dowd Rd Springville, NY 14141

SWIS S/B/L ADDRESS & LEGAL DESCRIPTION & CK DIGIT

11.001-1-10.3 042200

Address: 11492 Beech Tree Rd

Town of: Ashford

Griffith Institute School:

NYS Tax & Finance School District Code:

27,100

62.00

43,710

270 - Mfg housing Roll Sect. 1

Parcel Acreage: Account No.

Bank Code

Estimated State Aid:

CNTY 19,991,024

TOWN 144,476

PROPERTY TAXPAYER'S BILL OF RIGHTS

The Total Assessed Value of this property is:

Town Clerk/Tax Collector Office has been moved to the

Front of the building. Please use front door.

The Uniform Percentage of Value used to establish assessments in your municipality was: The assessor estimates the Full Market Value of this property as of July 1, 2012 was:

If you feel your assessment is too high, you have the right to seek a reduction in the future. For further information, please talk to your assessor or go to www.cattco.org/real_property. Please note that the period for filing complaints on the above assessment has passed.

Value Tax Purpose Full Value Estimate Value Exemption Exemption Tax Purpose Full Value Estimate

PROPERTY TAXES <u>Taxing Purpose</u>	Total Tax Levy	% Change From <u>Prior Year</u>	Taxable Assessed Value or Units	Rates per \$1000 or per Unit	Tax Amount
County Tax - 2014	1,022,579	5.0	27,100.00	13.406789	363.32
Medicaid	600,078	-2.0	27,100.00	7.867488	213.21
Town Tax - 2014	414,872	36.5	27,100.00	5.419489	146.87
West Valley Fire TOTAL	167,093	0.0	27,100.00	2.094571	56.76
If 65 or over, and this is your prin	nary residence, you may be				
eligible for a Sr. Citizen exemption	on. You must apply by 3/1.				
For more information, call your a	ssessor at 716/942-6016				

Property description(s): 60 06 06

PENALTY SCHEDULE	Penalty/Interest	Amount	Total Due
Due By: 01/31/2014	0.00	780.16	780.16
02/28/2014	7.80	780.16	787.96
03/31/2014	15.60	780.16	795.76

TOTAL TAXES DUE

\$780.16

Apply For Third Party Notification By: 11/30/2014

CHECK BOX [] AND RETURN ENTIRE BILL FOR RECEIPT

Bill No. 2014 TOWN & COUNTY TAXES 000316 042200 11.001-1-10.3 RECEIVER'S STUB Ashford Town of: Pay By: 01/31/2014 Bank Code 0.00 780.16 780.16 School: Griffith Institute 02/28/2014 7.80 780.16 787.96 Property Address: 11492 Beech Tree Rd TOTAL TAXES DUE 03/31/2014 15.60 780.16 795.76 \$780.16

Diebold Clarence J 13672 Dowd Rd Springville, NY 14141



* For Fiscal Year 01/01/2014 to 12/31/2014

* Warrant Date 12/11/2013

Bill No. Sequence No.

76.82

000317 279

Page No.

1 of 1

MAKE CHECKS PAYABLE TO:

Patricia R Dashnaw, Tax Coll PO Box 306

West Valley, NY 14171

716-942-6016 ext 8

TO PAY IN PERSON

Ashford Community Center 9377 Route 240 West Valley Jan Tu/Th 8-5 W 5-7 Sat 9-11

Feb Tu 8-2 Th 12-5 Mar Tu 8-2 Th 12-5

Dimatteo Gary

3060 Niagara Falls Blvd North Tonawanda, NY 14120

SWIS S/B/L ADDRESS & LEGAL DESCRIPTION & CK DIGIT

042200 28.002-1-33 Address: 6762 Prill Rd Town of: Ashford

West Valley Central School:

NYS Tax & Finance School District Code:

157,500

62.00

260 - Seasonal res Roll Sect. 1

Parcel Acreage: Account No. 0631

Estimated State Aid:

Bank Code

CNTY 19,991,024

TOWN 144,476

PROPERTY TAXPAYER'S BILL OF RIGHTS

The Total Assessed Value of this property is:

The Uniform Percentage of Value used to establish assessments in your municipality was: The assessor estimates the Full Market Value of this property as of July 1, 2012 was:

254.032 If you feel your assessment is too high, you have the right to seek a reduction in the future. For further information, please talk to your assessor or go to www.cattco.org/real_property. Please note that the period for filing complaints

on the above assessment has passed.

Value Tax Purpose Full Value Estimate Value Exemption Exemption Tax Purpose Full Value Estimate

PROPERTY TAXES		% Change From	Taxable Assessed Value or Units	Rates per \$1000	
Taxing Purpose	Total Tax Levy	Prior Year		or per Unit	Tax Amount
County Tax - 2014	1,022,579	5.0	157,500.00	13.406789	2,111.57
Medicaid	600,078	-2.0	157,500.00	7.867488	1,239.13
Town Tax - 2014	414,872	36.5	157,500.00	5.419489	853.57
West Valley Fire TOTAL	167,093	0.0	157,500.00	2.094571	329.89
If 65 or over, and this is your primary residence, you may be					
eligible for a Sr. Citizen exempti	on. You must apply by 3/1.				

For more information, call your assessor at 716/942-6016 Town Clerk/Tax Collector Office has been moved to the Front of the building. Please use front door.

Property description(s): 61 05 06

PENALTY SCHEDULE	Penaity/Interest	<u>Amount</u>	Total Due	T
Due By: 01/31/2014	0.00	4,534.16	4,534.16	T
02/28/2014	45.34	4,534.16	4,579.50	
03/31/2014	90.68	4,534.16	4,624.84	

OTAL TAXES DUE

\$4,534.16

Apply For Third Party Notification By: 11/30/2014

CHECK BOX [] AND RETURN ENTIRE BILL FOR RECEIPT

2014 TOWN & COUNTY TAXES RECEIVER'S STUB

Pay By: 01/31/2014 0.00 4.534.16 4,534.16 02/28/2014 45.34 4,534.16 4,579.50 03/31/2014 90.68 4,534.16 4,624.84

TOTAL TAXES DUE

Bill No.

042200

Bank Code

\$4,534.16

000317

28.002-1-33

Dimatteo Gary 3060 Niagara Falls Blvd North Tonawanda, NY 14120

Town of:

School:

Property Address:

Ashford

6762 Prill Rd

West Valley Central



* For Fiscal Year 01/01/2014 to 12/31/2014

* Warrant Date 12/11/2013

Bill No. Sequence No.

23.45

000318

Page No.

280 1 of 1

MAKE CHECKS PAYABLE TO:

Patricia R Dashnaw, Tax Coll PO Box 306

West Valley, NY 14171

716-942-6016 ext 8

TO PAY IN PERSON

Ashford Community Center 9377 Route 240 West Valley Jan Tu/Th 8-5 W 5-7 Sat 9-11 Feb Tu 8-2 Th 12-5

Mar Tu 8-2 Th 12-5

Dinderski David Dinderski Elizabeth 9427 Dutch Hill Rd West Valley, NY 14171

SWIS S/B/L ADDRESS & LEGAL DESCRIPTION & CK DIGIT

28.002-1-13.2 042200 Address: 9427 Dutch Hill Rd

Town of: Ashford

West Valley Central School:

NYS Tax & Finance School District Code:

240 - Rural res Roll Sect. 1

Parcel Acreage:

Account No. 1018

Bank Code

CNTY 19,991,024 **Estimated State Aid:**

77,500

62.00

125,000

TOWN 144,476

PROPERTY TAXPAYER'S BILL OF RIGHTS

The Total Assessed Value of this property is:

For more information, call your assessor at 716/942-6016 Town Clerk/Tax Collector Office has been moved to the

Front of the building. Please use front door.

The Uniform Percentage of Value used to establish assessments in your municipality was:

The assessor estimates the Full Market Value of this property as of July 1, 2012 was:

If you feel your assessment is too high, you have the right to seek a reduction in the future. For further information, please talk to your assessor or go to www.cattco.org/real_property. Please note that the period for filing complaints on the above assessment has passed.

Value Tax Purpose Full Value Estimate Value Exemption Exemption Tax Purpose Full Value Estimate

PROPERTY TAXE Taxing Purpose	<u>s</u>	Total Tax Levy	% Change From Prior Year	Taxable Assessed Value or Units	Rates per \$1000 or per Unit	Tax Amount
1 axing 1 ui pose		Total Tax Levy	11101 I Cal		or per cint	1 ax Amount
County Tax - 2014		1,022,579	5.0	77,500.00	13.406789	1,039.03
Medicaid		600,078	-2.0	77,500.00	7.867488	609.73
Town Tax - 2014		414,872	36.5	77,500.00	5.419489	420.01
West Valley Fire	TOTAL	167,093	0.0	77,500.00	2.094571	162.33
If 65 or over, and this is your primary residence, you may be						
eligible for a Sr. Citizen exemption. You must apply by 3/1.						

Property description(s): 54 05 06

PENALTY SCHEDULE	Penalty/Interest	Amount	Total Due	TOTAL TAVECDIE
Due By: 01/31/2014	0.00	2,231.10	2,231.10	TOTAL TAXES DUE
02/28/2014	22.31	2,231.10	2,253.41	
03/31/2014	44.62	2,231.10	2,275.72	

\$2,231.10

Apply For Third Party Notification By: 11/30/2014

CHECK BOX [] AND RETURN ENTIRE BILL FOR RECEIPT

Bill No. 000318 2014 TOWN & COUNTY TAXES 042200 28.002-1-13.2 RECEIVER'S STUB Town of: Ashford Pay By: 01/31/2014 **Bank Code** 0.00 2.231.10 2,231.10 School: West Valley Central 02/28/2014 22.31 2,231.10 2,253.41 Property Address: 9427 Dutch Hill Rd TOTAL TAXES DUE 03/31/2014 44.62 2,275.72 2,231.10 \$2,231.10

Dinderski David Dinderski Elizabeth 9427 Dutch Hill Rd West Valley, NY 14171



* For Fiscal Year 01/01/2014 to 12/31/2014

* Warrant Date 12/11/2013

Bill No. Sequence No.

000321 281

Page No. 1 of 1

MAKE CHECKS PAYABLE TO:

Patricia R Dashnaw, Tax Coll PO Box 306

West Valley, NY 14171

716-942-6016 ext 8

TO PAY IN PERSON

Ashford Community Center 9377 Route 240 West Valley Jan Tu/Th 8-5 W 5-7 Sat 9-11

Feb Tu 8-2 Th 12-5 Mar Tu 8-2 Th 12-5

Domon Donald D Domon Betty A 7190 Connoisarauley Rd West Valley, NY 14171

SWIS S/B/L ADDRESS & LEGAL DESCRIPTION & CK DIGIT

19.001-2-25.5 042200

Address: 7190 Connoisarauley Rd

Town of: Ashford

School: West Valley Central

NYS Tax & Finance School District Code:

210 - 1 Family Res Roll Sect. 1

6.40

Parcel Acreage:

Account No.

Bank Code

CNTY 19,991,024 **Estimated State Aid:**

29,400

62.00

47,419

TOWN 144,476

PROPERTY TAXPAYER'S BILL OF RIGHTS

The Total Assessed Value of this property is:

The Uniform Percentage of Value used to establish assessments in your municipality was: The assessor estimates the Full Market Value of this property as of July 1, 2012 was:

If you feel your assessment is too high, you have the right to seek a reduction in the future. For further information, please talk to your assessor or go to www.cattco.org/real_property. Please note that the period for filing complaints

on the above assessment has passed.

Value Tax Purpose Full Value Estimate Value Exemption Exemption Tax Purpose Full Value Estimate

PROPERTY TAXES <u>Taxing Purpose</u>	Total Tax Levy	% Change From <u>Prior Year</u>	Taxable Assessed Value or Units	Rates per \$1000 or per Unit	Tax Amount
County Tax - 2014	1,022,579	5.0	29,400.00	13.406789	394.16
Medicaid	600,078	-2.0	29,400.00	7.867488	231.30
Town Tax - 2014	414,872	36.5	29,400.00	5.419489	159.33
West Valley Fire TOTAL	167,093	0.0	29,400.00	2.094571	61.58
If 65 or over, and this is your prima	ry residence, you may be				
1' 11 C C C''	37 4 1 1 2/1				

eligible for a Sr. Citizen exemption. You must apply by 3/1. For more information, call your assessor at 716/942-6016 Town Clerk/Tax Collector Office has been moved to the Front of the building. Please use front door.

Property description(s): 1,2,10,11,6,7

PENALTY SCHEDULE	Penalty/Interest	Amount	Total Due
Due By: 01/31/2014	0.00	846.37	846.37
02/28/2014	8.46	846.37	854.83
03/31/2014	16.93	846.37	863.30

TOTAL TAXES DUE

\$846.37

Apply For Third Party Notification By: 11/30/2014

CHECK BOX [] AND RETURN ENTIRE BILL FOR RECEIPT

2014 TOWN & COUNTY TAXES RECEIVER'S STUB

Pay By: 01/31/2014 0.00 846.37 846.37 02/28/2014 8.46 846.37

854.83 03/31/2014 16.93 846.37 863.30

042200 19.001-2-25.5 **Bank Code** TOTAL TAXES DUE

Bill No.

\$846.37

000321

Domon Donald D Domon Betty A 7190 Connoisarauley Rd West Valley, NY 14171

Town of:

School:

Property Address:

Ashford

West Valley Central

7190 Connoisarauley Rd



* For Fiscal Year 01/01/2014 to 12/31/2014

* Warrant Date 12/11/2013

Bill No. Sequence No.

000322 282

Page No. 1 of 1

MAKE CHECKS PAYABLE TO:

Patricia R Dashnaw, Tax Coll

PO Box 306 West Valley, NY 14171

716-942-6016 ext 8

TO PAY IN PERSON

Ashford Community Center 9377 Route 240 West Valley Jan Tu/Th 8-5 W 5-7 Sat 9-11 Feb Tu 8-2 Th 12-5

Mar Tu 8-2 Th 12-5

Domon Kevin G 10930 Nys Rte 240 West Valley, NY 14171

SWIS S/B/L ADDRESS & LEGAL DESCRIPTION & CK DIGIT

11.003-1-21.4 042200

Address: 10930 Nys Rte 240

Town of: Ashford

Griffith Institute School:

NYS Tax & Finance School District Code:

105 - Vac farmland Roll Sect. 1

4.85

Parcel Acreage: Account No. 1166

Bank Code

CNTY 19,991,024 **Estimated State Aid:** 28,300

62.00

45.645

TOWN 144,476

PROPERTY TAXPAYER'S BILL OF RIGHTS The Total Assessed Value of this property is:

The Uniform Percentage of Value used to establish assessments in your municipality was: The assessor estimates the Full Market Value of this property as of July 1, 2012 was:

If you feel your assessment is too high, you have the right to seek a reduction in the future. For further information, please talk to your assessor or go to www.cattco.org/real_property. Please note that the period for filing complaints

on the above assessment has passed.

Exemption	<u>Value</u>	Tax Purpose	Full Value Estimate	<u>Exemption</u>	<u>Value</u>	Tax Purpose	Full Value Estimate

PROPERTY TAXES Taxing Purpose	Total Tax Levy	% Change From <u>Prior Year</u>	Taxable Assessed Value or Units	Rates per \$1000 or per Unit	Tax Amount
County Tax - 2014	1,022,579	5.0	28,300.00	13.406789	379.41
Medicaid	600,078	-2.0	28,300.00	7.867488	222.65
Town Tax - 2014	414,872	36.5	28,300.00	5.419489	153.37
West Valley Fire TO	TAL 167,093	0.0	28,300.00	2.094571	59.28
If 65 or over, and this is yo	our primary residence, you may be				
eligible for a Sr. Citizen exemption. You must apply by 3/1.					
For more information, call your assessor at 716/942-6016					
Town Clerk/Tax Collector	Office has been moved to the				

Property description(s): 58 06 06

Front of the building. Please use front door.

renaity/interest	Amount	1 otal Due	T
0.00	814.71	814.71	T
8.15	814.71	822.86	
16.29	814.71	831.00	
	0.00 8.15	0.00 814.71 8.15 814.71	0.00 814.71 814.71 8.15 814.71 822.86

TOTAL TAXES DUE

\$814.71

Apply For Third Party Notification By: 11/30/2014

CHECK BOX [] AND RETURN ENTIRE BILL FOR RECEIPT

Bill No. 000322 2014 TOWN & COUNTY TAXES 042200 11.003-1-21.4 RECEIVER'S STUB Ashford Town of: 814.71 Bank Code Pay By: 01/31/2014 0.00 814.71 School: Griffith Institute 02/28/2014 8.15 814.71 822.86 Property Address: 10930 Nys Rte 240 TOTAL TAXES DUE 03/31/2014 831.00 16.29 814.71 \$814.71

Domon Kevin G 10930 Nys Rte 240 West Valley, NY 14171



* For Fiscal Year 01/01/2014 to 12/31/2014

* Warrant Date 12/11/2013

Bill No. Sequence No. Page No.

000323

1 of 1

283

SWIS S/B/L ADDRESS & LEGAL DESCRIPTION & CK DIGIT TO PAY IN PERSON

MAKE CHECKS PAYABLE TO: Patricia R Dashnaw, Tax Coll PO Box 306

West Valley, NY 14171

716-942-6016 ext 8

Ashford Community Center 9377 Route 240 West Valley Jan Tu/Th 8-5 W 5-7 Sat 9-11 Feb Tu 8-2 Th 12-5

Mar Tu 8-2 Th 12-5

Domon Kevin G 10930 Nys Rte 240 West Valley, NY 14171

11.003-1-21.5 042200 Address: Nys Rte 240 Town of: Ashford Griffith Institute School:

NYS Tax & Finance School District Code:

96,900

62.00

156,290

105 - Vac farmland Roll Sect. 1

Parcel Acreage: 76.30 Account No.

Bank Code

CNTY 19,991,024 **Estimated State Aid:**

TOWN 144,476

PROPERTY TAXPAYER'S BILL OF RIGHTS

The Total Assessed Value of this property is:

Town Clerk/Tax Collector Office has been moved to the

Front of the building. Please use front door.

The Uniform Percentage of Value used to establish assessments in your municipality was: The assessor estimates the Full Market Value of this property as of July 1, 2012 was:

If you feel your assessment is too high, you have the right to seek a reduction in the future. For further information, please talk to your assessor or go to www.cattco.org/real_property. Please note that the period for filing complaints on the above assessment has passed.

Value Tax Purpose Full Value Estimate Value Exemption Exemption Tax Purpose Full Value Estimate

PROPERTY TAXES		% Change From	Taxable Assessed Value or Units	Rates per \$1000	
Taxing Purpose	Total Tax Levy	Prior Year	Tunus Tassessed Value of Chills	or per Unit	Tax Amount
County Tax - 2014	1,022,579	5.0	96,900.00	13.406789	1,299.12
Medicaid	600,078	-2.0	96,900.00	7.867488	762.36
Town Tax - 2014	414,872	36.5	96,900.00	5.419489	525.15
West Valley Fire TOTAL	167,093	0.0	96,900.00	2.094571	202.96
If 65 or over, and this is your primary residence, you may be					
eligible for a Sr. Citizen exemp	tion. You must apply by 3/1.				
For more information, call your	assessor at 716/942-6016				

Property description(s): 58 06 06

PENALTY SCHEDULE	Penaity/Interest	<u>Amount</u>	Total Due
Due By: 01/31/2014	0.00	2,789.59	2,789.59
02/28/2014	27.90	2,789.59	2,817.49
03/31/2014	55.79	2,789.59	2,845.38

TOTAL TAXES DUE

\$2,789.59

000323

Bill No.

Apply For Third Party Notification By: 11/30/2014

CHECK BOX [] AND RETURN ENTIRE BILL FOR RECEIPT

2014 TOWN & COUNTY TAXES RECEIVER'S STUB Ashford Town of: Pay By: 01/31/2014 0.00 2,789.59 2,789.59 School: Griffith Institute 02/28/2014 27.90 2,789.59 Property Address: Nys Rte 240

Domon Kevin G 10930 Nys Rte 240 West Valley, NY 14171

042200 11.003-1-21.5 **Bank Code** 2,817.49 TOTAL TAXES DUE 03/31/2014 55.79 2,789.59 2,845.38 \$2,789.59



* For Fiscal Year 01/01/2014 to 12/31/2014

* Warrant Date 12/11/2013

Bill No. Sequence No.

Page No.

000324

284 1 of 1

MAKE CHECKS PAYABLE TO: TO PAY IN PERSON

Patricia R Dashnaw, Tax Coll

PO Box 306

West Valley, NY 14171

716-942-6016 ext 8

Ashford Community Center 9377 Route 240 West Valley Jan Tu/Th 8-5 W 5-7 Sat 9-11 Feb Tu 8-2 Th 12-5

Mar Tu 8-2 Th 12-5

Domon Kevin G

10930 Rte 240

West Valley, NY 14171

SWIS S/B/L ADDRESS & LEGAL DESCRIPTION & CK DIGIT

11.003-1-21.7 042200

Address: 10905 Nys Rte 240

Town of: Ashford

Griffith Institute School:

NYS Tax & Finance School District Code:

28,300

62.00

45.645

270 - Mfg housing

Roll Sect. 1

Parcel Acreage:

Account No.

Estimated State Aid:

Bank Code

CNTY 19,991,024 TOWN 144,476

6.60

PROPERTY TAXPAYER'S BILL OF RIGHTS

The Total Assessed Value of this property is:

The Uniform Percentage of Value used to establish assessments in your municipality was:

The assessor estimates the Full Market Value of this property as of July 1, 2012 was:

If you feel your assessment is too high, you have the right to seek a reduction in the future. For further information, please talk to your assessor or go to www.cattco.org/real_property. Please note that the period for filing complaints

on the above assessment has passed.

Value Tax Purpose Full Value Estimate Value Exemption Exemption Tax Purpose Full Value Estimate

PROPERTY TAXES	<u>S</u>		% Change From	Taxable Assessed Value or Units	Rates per \$1000	
Taxing Purpose		Total Tax Levy	Prior Year		or per Unit	Tax Amount
County Tax - 2014		1,022,579	5.0	28,300.00	13.406789	379.41
Medicaid		600,078	-2.0	28,300.00	7.867488	222.65
Town Tax - 2014		414,872	36.5	28,300.00	5.419489	153.37
West Valley Fire	TOTAL	167,093	0.0	28,300.00	2.094571	59.28
If 65 or over, and this is your primary residence, you may be						

eligible for a Sr. Citizen exemption. You must apply by 3/1. For more information, call your assessor at 716/942-6016 Town Clerk/Tax Collector Office has been moved to the Front of the building. Please use front door.

Property description(s): 58 06 06

PENALTY SCHEDULE	Penalty/Interest	Amount	Total Due	TOTAL TAVECDIE
Due By: 01/31/2014	0.00	814.71	814.71	TOTAL TAXES DUE
02/28/2014	8.15	814.71	822.86	
03/31/2014	16.29	814.71	831.00	

\$814.71

000324

\$814.71

042200 11.003-1-21.7

Bill No.

Bank Code

Apply For Third Party Notification By: 11/30/2014

CHECK BOX [] AND RETURN ENTIRE BILL FOR RECEIPT

2014 TOWN & COUNTY TAXES RECEIVER'S STUB

Pay By: 01/31/2014 0.00 814.71 02/28/2014 8.15 814.71

814.71 822.86 TOTAL TAXES DUE 03/31/2014 814.71 831.00 16.29

Domon Kevin G 10930 Rte 240 West Valley, NY 14171

Town of:

School:

Property Address:

Ashford

Griffith Institute

10905 Nys Rte 240



* For Fiscal Year 01/01/2014 to 12/31/2014

* Warrant Date 12/11/2013

Bill No. Sequence No. Page No.

000325

Roll Sect. 1

285 1 of 1

SWIS S/B/L ADDRESS & LEGAL DESCRIPTION & CK DIGIT

10930 Nys Rte 240

Griffith Institute

NYS Tax & Finance School District Code:

35,000

62.00

56,452

11.003-1-21.3

Ashford

042200

Address:

Town of:

School:

MAKE CHECKS PAYABLE TO:

Patricia R Dashnaw, Tax Coll PO Box 306

West Valley, NY 14171

716-942-6016 ext 8

TO PAY IN PERSON

Ashford Community Center 9377 Route 240 West Valley Jan Tu/Th 8-5 W 5-7 Sat 9-11

Feb Tu 8-2 Th 12-5

Mar Tu 8-2 Th 12-5

Domon Laurence H Domon Kevin G 10930 Rte 240 West Valley, NY 14171

Estimated State Aid:

270 - Mfg housing

Parcel Acreage:

Account No.

Bank Code

CNTY 19,991,024 TOWN 144,476

0.89

PROPERTY TAXPAYER'S BILL OF RIGHTS

The Total Assessed Value of this property is:

Town Clerk/Tax Collector Office has been moved to the

Front of the building. Please use front door.

The Uniform Percentage of Value used to establish assessments in your municipality was:

The assessor estimates the Full Market Value of this property as of July 1, 2012 was:

If you feel your assessment is too high, you have the right to seek a reduction in the future. For further information,

please talk to your assessor or go to www.cattco.org/real_property. Please note that the period for filing complaints on the above assessment has passed.

Value Tax Purpose Full Value Estimate Value Exemption Exemption Tax Purpose Full Value Estimate

PROPERTY TAXES Taxing Purpose	<u>Total Tax L</u>	% Change From <u>evy</u> <u>Prior Year</u>	Taxable Assessed Value or Units	Rates per \$1000 or per Unit	Tax Amount
County Tax - 2014	1,022	5.0	35,000.00	13.406789	469.24
Medicaid	600	.078 -2.0	35,000.00	7.867488	275.36
Town Tax - 2014	414	872 36.5	35,000.00	5.419489	189.68
West Valley Fire TC	OTAL 167.	.093 0.0	35,000.00	2.094571	73.31
If 65 or over, and this is your primary residence, you may be					
eligible for a Sr. Citizen ex	xemption. You must apply	by 3/1.			
For more information, call	your assessor at 716/942-	6016			

Property description(s): 58 06 06

renaity/interest	Amount	Total Due
0.00	1,007.59	1,007.59
10.08	1,007.59	1,017.67
20.15	1,007.59	1,027.74
	0.00 10.08	10.08 1,007.59

TOTAL TAXES DUE

\$1,007.59

000325

Apply For Third Party Notification By: 11/30/2014

10930 Nys Rte 240

CHECK BOX [] AND RETURN ENTIRE BILL FOR RECEIPT

2014 TOWN & COUNTY TAXES RECEIVER'S STUB Ashford Town of: School: Griffith Institute

Pay By: 01/31/2014 0.00 1.007.59 1.007.59 02/28/2014 10.08 1,007.59 1,017.67 03/31/2014 20.15 1,007.59 1,027.74

TOTAL TAXES DUE \$1,007.59

042200 11.003-1-21.3

Bill No.

Bank Code

Domon Laurence H Domon Kevin G 10930 Rte 240 West Valley, NY 14171

Property Address:



* For Fiscal Year 01/01/2014 to 12/31/2014

* Warrant Date 12/11/2013

Bill No. Sequence No.

82.82

000326 286

Page No.

286 1 of 1

MAKE CHECKS PAYABLE TO:

Patricia R Dashnaw, Tax Coll PO Box 306

West Valley, NY 14171

716-942-6016 ext 8

TO PAY IN PERSON

Ashford Community Center 9377 Route 240 West Valley Jan Tu/Th 8-5 W 5-7 Sat 9-11 Feb Tu 8-2 Th 12-5

Feb Tu 8-2 Th 12-5 Mar Tu 8-2 Th 12-5

Donohue Thomas R Zielen Lori 5376 Riley Rd West Valley, NY 14171

SWIS S/B/L ADDRESS & LEGAL DESCRIPTION & CK DIGIT

042200 20.002-3-3.1 Address: 5376 Riley Rd **Town of:** Ashford

School: West Valley Central

NYS Tax & Finance School District Code:

191,400

62.00

308,710

240 - Rural res Roll Sect. 1

Parcel Acreage: Account No. 0630

Dowl- Code

Bank Code

Estimated State Aid:

CNTY 19,991,024

TOWN 144,476

PROPERTY TAXPAYER'S BILL OF RIGHTS

The Uniform Percentage of Value used to estab

The Uniform Percentage of Value used to establish assessments in your municipality was:

The assessor estimates the Full Market Value of this property as of July 1, 2012 was:

If you feel your assessment is too high, you have the right to seek a reduction in the future. For further information, please talk to your assessor or go to www.cattco.org/real_property. Please note that the period for filing complaints on the above assessment has passed.

Exemption Value Tax Purpose Full Value Estimate Exemption Value Tax Purpose Full Value Estimate

PROPERTY TAXES			% Change From	Taxable Assessed Value or Units	Rates per \$1000	
Taxing Purpose	Total	al Tax Levy	Prior Year		or per Unit	Tax Amount
County Tax - 2014		1,022,579	5.0	191,400.00	13.406789	2,566.06
Medicaid		600,078	-2.0	191,400.00	7.867488	1,505.84
Town Tax - 2014		414,872	36.5	191,400.00	5.419489	1,037.29
West Valley Fire To	OTAL	167,093	0.0	191,400.00	2.094571	400.90
If 65 or over, and this is your primary residence, you may be						
eligible for a Sr. Citizen e	exemption. You m	nust apply by 3/1.				
For more information, cal	ll your assessor at	716/942-6016				

Property description(s): 43 06 06

Town Clerk/Tax Collector Office has been moved to the

Front of the building. Please use front door.

PENALTY SCHEDULE	renaity/interest	Amount	Total Due
Due By: 01/31/2014	0.00	5,510.09	5,510.09
02/28/2014	55.10	5,510.09	5,565.19
03/31/2014	110.20	5,510.09	5,620.29

TOTAL TAXES DUE

\$5,510.09

Apply For Third Party Notification By: 11/30/2014

5376 Riley Rd

Taxes paid by _____CA CH

CHECK BOX [] AND RETURN ENTIRE BILL FOR RECEIPT

 2014 TOWN & COUNTY TAXES

 Town of:
 Ashford
 RECEIVER'S STUB

 School:
 West Valley Central
 Pay By: 01/31/2014 0.00 5,5

 By:
 01/31/2014
 0.00
 5,510.09
 5,510.09

 02/28/2014
 55.10
 5,510.09
 5,565.19

 03/31/2014
 110.20
 5,510.09
 5,620.29

Bank Code
TOTAL TAXES DUE

042200 20.002-3-3.1

Bill No.

\$5,510.09

000326

Donohue Thomas R Zielen Lori 5376 Riley Rd West Valley, NY 14171

Property Address:



* For Fiscal Year 01/01/2014 to 12/31/2014

* Warrant Date 12/11/2013

Bill No. Sequence No.

000328 287

Page No. 1 of 1

MAKE CHECKS PAYABLE TO:

Patricia R Dashnaw, Tax Coll PO Box 306

West Valley, NY 14171

716-942-6016 ext 8

TO PAY IN PERSON

Ashford Community Center 9377 Route 240 West Valley Jan Tu/Th 8-5 W 5-7 Sat 9-11 Feb Tu 8-2 Th 12-5

Mar Tu 8-2 Th 12-5

Drake Daniel J Drake Clyde M 93 Newman St Springville, NY 14141

SWIS S/B/L ADDRESS & LEGAL DESCRIPTION & CK DIGIT

11.002-2-2.5 042200 Address: Folts Rd Town of: Ashford

West Valley Central School:

NYS Tax & Finance School District Code:

322 - Rural vac>10 Roll Sect. 1

30.75

Parcel Acreage: Account No. 1556

Bank Code

CNTY 19,991,024 **Estimated State Aid:**

13,700

62.00

22,097

TOWN 144,476

PROPERTY TAXPAYER'S BILL OF RIGHTS

The Total Assessed Value of this property is:

The Uniform Percentage of Value used to establish assessments in your municipality was: The assessor estimates the Full Market Value of this property as of July 1, 2012 was:

If you feel your assessment is too high, you have the right to seek a reduction in the future. For further information, please talk to your assessor or go to www.cattco.org/real_property. Please note that the period for filing complaints on the above assessment has passed.

Exemption	Value	Tax Purpose	Full Value Estimate	Exemption	Value	Tax Purpose	Full Value Estimate
Exchiption	v arac	Tax Turpose	I dil Valde Estillate	Excliption	v aruc	Tax Turpose	Tull value Estillate

PROPERTY TAXES		% Change From	Taxable Assessed Value or Units	Rates per \$1000		
Taxing Purpose	Total Tax Levy	Prior Year		or per Unit	Tax Amount	
County Tax - 2014	1,022,579	5.0	13,700.00	13.406789	183.67	
Medicaid	600,078	-2.0	13,700.00	7.867488	107.78	
Town Tax - 2014	414,872	36.5	13,700.00	5.419489	74.25	
West Valley Fire TOT	AL 167,093	0.0	13,700.00	2.094571	28.70	
If 65 or over, and this is you	r primary residence, you may be					
eligible for a Sr. Citizen exemption. You must apply by 3/1.						
For more information, call your assessor at 716/942-6016						
Town Clerk/Tax Collector Office has been moved to the						
Front of the building. Please	use front door.					

Property description(s): 39/6/6

PENALTY SCHEDULE	Penalty/Interest	Amount	Total Due	TOTAL TAVECDIE	d
Due By: 01/31/2014	0.00	394.40	394.40	TOTAL TAXES DUE	4
02/28/2014	3.94	394.40	398.34		
03/31/2014	7.89	394.40	402.29		

\$394.40

Apply For Third Party Notification By: 11/30/2014

CHECK BOX [] AND RETURN ENTIRE BILL FOR RECEIPT

		2014 TOWN &	k COUNTY TA	XES		Bill No. 000328
Town of:	Ashford	RECEIVER	R'S STUB			042200 11.002-2-2.5
School:	West Valley Central	Pay By: 01/31/2014	0.00	394.40	394.40	Bank Code
Property Address:	Folts Rd	02/28/2014	3.94	394.40	398.34	TOTAL TAXES DUE
		03/31/2014	7.89	394.40	402.29	\$394.40

Drake Daniel J Drake Clyde M 93 Newman St Springville, NY 14141



* For Fiscal Year 01/01/2014 to 12/31/2014

* Warrant Date 12/11/2013

Bill No. Sequence No.

52.45

000329 288

Page No. 1 of 1

MAKE CHECKS PAYABLE TO:

Patricia R Dashnaw, Tax Coll PO Box 306

West Valley, NY 14171

716-942-6016 ext 8

TO PAY IN PERSON

Ashford Community Center 9377 Route 240 West Valley Jan Tu/Th 8-5 W 5-7 Sat 9-11 Feb Tu 8-2 Th 12-5 Mar Tu 8-2 Th 12-5

Drake Eric J Drake Jessica A 6069 Fox Valley Rd

SWIS S/B/L ADDRESS & LEGAL DESCRIPTION & CK DIGIT

042200 20.003-1-18.1

Address: 6069 Fox Valley Rd

Town of: Ashford

School: West Valley Central

NYS Tax & Finance School District Code:

104,300

62.00

168,226

240 - Rural res Roll Sect. 1 Parcel Acreage:

Account No. 0220

Bank Code

Estimated State Aid:

CNTY 19,991,024

TOWN 144,476

PROPERTY TAXPAYER'S BILL OF RIGHTS

West Valley, NY 14171

The Total Assessed Value of this property is:

The Uniform Percentage of Value used to establish assessments in your municipality was:

The assessor estimates the Full Market Value of this property as of July 1, 2012 was:

If you feel your assessment is too high, you have the right to seek a reduction in the future. For further information, please talk to your assessor or go to www.cattco.org/real_property. Please note that the period for filing complaints

on the above assessment has passed.

Value Tax Purpose Full Value Estimate Value Exemption Exemption Tax Purpose Full Value Estimate

PROPERTY TAXES Taxing Purpose	Total Tax Levy	% Change From <u>Prior Year</u>	Taxable Assessed Value or Units	Rates per \$1000 or per Unit	Tax Amount		
County Tax - 2014	1,022,579	5.0	104,300.00	13.406789	1,398.33		
Medicaid	600,078	-2.0	104,300.00	7.867488	820.58		
Town Tax - 2014	414,872	36.5	104,300.00	5.419489	565.25		
West Valley Fire TOTA	AL 167,093	0.0	104,300.00	2.094571	218.46		
If 65 or over, and this is your primary residence, you may be							
clicible for a Cr. Citigan argumetica. Voy must conduct by 2/1							

eligible for a Sr. Citizen exemption. You must apply by 3/1. For more information, call your assessor at 716/942-6016 Town Clerk/Tax Collector Office has been moved to the Front of the building. Please use front door.

Property description(s): 38,39 5,6

PENALTY SCHEDULE	Penalty/Interest	Amount	Total Due	TOTAL TAVECDIE
Due By: 01/31/2014	0.00	3,002.62	3,002.62	TOTAL TAXES DUE
02/28/2014	30.03	3,002.62	3,032.65	
03/31/2014	60.05	3,002.62	3,062.67	

\$3,002.62

Apply For Third Party Notification By: 11/30/2014

CHECK BOX [] AND RETURN ENTIRE BILL FOR RECEIPT

Bill No. 000329 2014 TOWN & COUNTY TAXES 042200 20.003-1-18.1 RECEIVER'S STUB Ashford Town of: Pay By: 01/31/2014 **Bank Code** 0.00 3,002.62 3,002.62 School: West Valley Central 02/28/2014 30.03 3,002.62 3,032.65 Property Address: 6069 Fox Valley Rd TOTAL TAXES DUE 03/31/2014 60.05 3,002.62 3,062.67 \$3,002.62

Drake Eric J Drake Jessica A 6069 Fox Valley Rd West Valley, NY 14171



* For Fiscal Year 01/01/2014 to 12/31/2014

* Warrant Date 12/11/2013

Bill No. Sequence No.

000331 289

Page No. 1 of 1

MAKE CHECKS PAYABLE TO:

Patricia R Dashnaw, Tax Coll

PO Box 306

West Valley, NY 14171

716-942-6016 ext 8

TO PAY IN PERSON

Ashford Community Center 9377 Route 240 West Valley Jan Tu/Th 8-5 W 5-7 Sat 9-11

Feb Tu 8-2 Th 12-5 Mar Tu 8-2 Th 12-5

Durandetto Scott A Durandetto Lesley G 5237 Riceville Rď West Valley, NY 14171 SWIS S/B/L ADDRESS & LEGAL DESCRIPTION & CK DIGIT

20.002-3-16.2 042200

Address: 5237 Riceville Rd

Town of: Ashford

West Valley Central School:

NYS Tax & Finance School District Code:

61.100

62.00

240 - Rural res Roll Sect. 1 **Parcel Dimensions:** 457.50 X 0.00

Account No. 1501

Estimated State Aid:

Bank Code

CNTY 19,991,024

TOWN 144,476

PROPERTY TAXPAYER'S BILL OF RIGHTS

The Total Assessed Value of this property is:

The Uniform Percentage of Value used to establish assessments in your municipality was:

The assessor estimates the Full Market Value of this property as of July 1, 2012 was:

98.548 If you feel your assessment is too high, you have the right to seek a reduction in the future. For further information, please talk to your assessor or go to www.cattco.org/real_property. Please note that the period for filing complaints

on the above assessment has passed.

Value Tax Purpose Full Value Estimate Value Exemption Exemption Tax Purpose Full Value Estimate

PROPERTY TAXES		% Change From	Taxable Assessed Value or Units	Rates per \$1000			
Taxing Purpose	Total Tax Levy	Prior Year		or per Unit	Tax Amount		
County Tax - 2014	1,022,579	5.0	61,100.00	13.406789	819.15		
Medicaid	600,078	-2.0	61,100.00	7.867488	480.70		
Town Tax - 2014	414,872	36.5	61,100.00	5.419489	331.13		
West Valley Fire TOTA	L 167,093	0.0	61,100.00	2.094571	127.98		
If 65 or over, and this is your primary residence, you may be							
eligible for a Sr. Citizen exem-	otion You must apply by 3/1						

eligible for a Sr. Citizen exemption. You must apply by 3/1. For more information, call your assessor at 716/942-6016 Town Clerk/Tax Collector Office has been moved to the Front of the building. Please use front door.

Property description(s): 43 06 06

PENALTY SCHEDULE	Penalty/Interest	Amount	Total Due	TOTAL TAVECDIE
Due By: 01/31/2014	0.00	1,758.96	1,758.96	TOTAL TAXES DUE
02/28/2014	17.59	1,758.96	1,776.55	
03/31/2014	35.18	1,758.96	1,794.14	

\$1,758.96

Apply For Third Party Notification By: 11/30/2014

CHECK BOX [] AND RETURN ENTIRE BILL FOR RECEIPT

2014 TOWN & COUNTY TAXES RECEIVER'S STUB West Valley Central

Pay By: 01/31/2014 0.00 1.758.96 1.758.96 02/28/2014 17.59 1,758.96 1,776.55 03/31/2014 35.18 1,758.96 1,794.14

Bill No. 000331 042200 20.002-3-16.2

Bank Code

TOTAL TAXES DUE

\$1,758.96

Durandetto Scott A Durandetto Leslev G 5237 Riceville Rd West Valley, NY 14171

Town of:

School:

Property Address:

Ashford

5237 Riceville Rd



* For Fiscal Year 01/01/2014 to 12/31/2014

* Warrant Date 12/11/2013

Bill No. Sequence No.

000332 290

Page No. 1 of 1

MAKE CHECKS PAYABLE TO:

Patricia R Dashnaw, Tax Coll PO Box 306

West Valley, NY 14171 716-942-6016 ext 8

TO PAY IN PERSON

Ashford Community Center 9377 Route 240 West Valley Jan Tu/Th 8-5 W 5-7 Sat 9-11 Feb Tu 8-2 Th 12-5 Mar Tu 8-2 Th 12-5

Eagan Alan C Eagan Robert J 7336 Henrietta Rd Springville, NY 14141

SWIS S/B/L ADDRESS & LEGAL DESCRIPTION & CK DIGIT

10.003-2-7.1 042200

Address: 7336 Henrietta Rd

Town of: Ashford

Griffith Institute School:

NYS Tax & Finance School District Code:

16,700

62.00

26,935

270 - Mfg housing

Roll Sect. 1

Parcel Acreage:

Account No.

Bank Code

Estimated State Aid:

10.85

CNTY 19,991,024

TOWN 144,476

PROPERTY TAXPAYER'S BILL OF RIGHTS

The Total Assessed Value of this property is:

The Uniform Percentage of Value used to establish assessments in your municipality was:

The assessor estimates the Full Market Value of this property as of July 1, 2012 was:

If you feel your assessment is too high, you have the right to seek a reduction in the future. For further information, please talk to your assessor or go to www.cattco.org/real_property. Please note that the period for filing complaints on the above assessment has passed.

Value Tax Purpose Full Value Estimate Value Exemption Exemption Tax Purpose Full Value Estimate

PROPERTY TAXES <u>Taxing Purpose</u>	Total Tax Levy	% Change From <u>Prior Year</u>	Taxable Assessed Value or Units	Rates per \$1000 or per Unit	Tax Amount	
County Tax - 2014	1,022,579	5.0	16,700.00	13.406789	223.89	
Medicaid	600,078	-2.0	16,700.00	7.867488	131.39	
Town Tax - 2014	414,872	36.5	16,700.00	5.419489	90.51	
West Valley Fire TOTAL	167,093	0.0	16,700.00	2.094571	34.98	
If 65 or over, and this is your primary residence, you may be						
eligible for a Sr. Citizen exemption.	You must apply by 3/1.					

For more information, call your assessor at 716/942-6016 Town Clerk/Tax Collector Office has been moved to the Front of the building. Please use front door.

Property description(s): 75 06 07

PENALTY SCHEDULE	Penalty/Interest	Amount	Total Due	TOTAL
Due By: 01/31/2014	0.00	480.77	480.77	TOTAL
02/28/2014	4.81	480.77	485.58	
03/31/2014	9.62	480.77	490.39	

L TAXES DUE

\$480.77

Apply For Third Party Notification By: 11/30/2014

CHECK BOX [] AND RETURN ENTIRE BILL FOR RECEIPT

Bill No. 000332 2014 TOWN & COUNTY TAXES 042200 10.003-2-7.1 RECEIVER'S STUB Ashford Town of: Pay By: 01/31/2014 **Bank Code** 0.00 480.77 480.77 School: Griffith Institute 02/28/2014 4.81 480.77 485.58 Property Address: TOTAL TAXES DUE 7336 Henrietta Rd 03/31/2014 480.77 490.39 9.62 \$480.77

Eagan Alan C Eagan Robert J 7336 Henrietta Rd Springville, NY 14141



* For Fiscal Year 01/01/2014 to 12/31/2014

* Warrant Date 12/11/2013

Bill No. Sequence No.

000333

Page No.

292 1 of 1

MAKE CHECKS PAYABLE TO:

Patricia R Dashnaw, Tax Coll PO Box 306

West Valley, NY 14171

716-942-6016 ext 8

Exemption

TO PAY IN PERSON

Ashford Community Center 9377 Route 240 West Valley Jan Tu/Th 8-5 W 5-7 Sat 9-11 Feb Tu 8-2 Th 12-5

Mar Tu 8-2 Th 12-5

Eagan Gary 11024 Scoby Rd Springville, NY 14141

SWIS S/B/L ADDRESS & LEGAL DESCRIPTION & CK DIGIT

10.003-2-14 042200 Address: 11024 Scoby Rd

Town of: Ashford

Griffith Institute **School:**

NYS Tax & Finance School District Code:

46,500

62.00

Tax Purpose

240 - Rural res Roll Sect. 1 Parcel Acreage: 23.50

Account No. 0155

Bank Code

Estimated State Aid:

Value

CNTY 19,991,024

Full Value Estimate

TOWN 144,476

PROPERTY TAXPAYER'S BILL OF RIGHTS

The Total Assessed Value of this property is:

For more information, call your assessor at 716/942-6016 Town Clerk/Tax Collector Office has been moved to the

The Uniform Percentage of Value used to establish assessments in your municipality was:

Tax Purpose

Value

The assessor estimates the Full Market Value of this property as of July 1, 2012 was:

75,000 If you feel your assessment is too high, you have the right to seek a reduction in the future. For further information,

Full Value Estimate

please talk to your assessor or go to www.cattco.org/real_property. Please note that the period for filing complaints on the above assessment has passed.

PROPERTY TAXE	<u>S</u>		% Change From	Taxable Assessed Value or Units	Rates per \$1000	
Taxing Purpose		Total Tax Levy	Prior Year		or per Unit	Tax Amount
County Tax - 2014		1,022,579	5.0	46,500.00	13.406789	623.42
Medicaid		600,078	-2.0	46,500.00	7.867488	365.84
Town Tax - 2014		414,872	36.5	46,500.00	5.419489	252.01
West Valley Fire	TOTAL	167,093	0.0	46,500.00	2.094571	97.40
If 65 or over, and this is your primary residence, you may be						
eligible for a Sr. Citizen exemption. You must apply by 3/1.						

Property description(s): 53 06 06

Front of the building. Please use front door.

PENALTY SCHEDULE	renaity/interest	Amount	10tai Due
Due By: 01/31/2014	0.00	1,338.67	1,338.67
02/28/2014	13.39	1,338.67	1,352.06
03/31/2014	26.77	1,338.67	1,365.44

TOTAL TAXES DUE

Exemption

\$1,338.67

Apply For Third Party Notification By: 11/30/2014

CHECK BOX [] AND RETURN ENTIRE BILL FOR RECEIPT

Bill No. 000333 2014 TOWN & COUNTY TAXES 042200 RECEIVER'S STUB 10.003-2-14 Ashford Town of: Pay By: 01/31/2014 **Bank Code** 0.00 1.338.67 1,338.67 School: Griffith Institute 02/28/2014 13.39 1,338.67 1,352.06 Property Address: TOTAL TAXES DUE 11024 Scoby Rd 03/31/2014 26.77 1,365.44 1,338.67 \$1,338.67

Eagan Gary 11024 Scoby Rd Springville, NY 14141



* For Fiscal Year 01/01/2014 to 12/31/2014

* Warrant Date 12/11/2013

Bill No. Sequence No.

14.76

000334 293

Page No.

1 of 1

MAKE CHECKS PAYABLE TO:

Patricia R Dashnaw, Tax Coll PO Box 306

West Valley, NY 14171

716-942-6016 ext 8

TO PAY IN PERSON

Ashford Community Center 9377 Route 240 West Valley Jan Tu/Th 8-5 W 5-7 Sat 9-11

Feb Tu 8-2 Th 12-5 Mar Tu 8-2 Th 12-5

Ebel Donna M Kurtzworth Merry Ann 5467 Twichell Rd West Valley, NY 14171 SWIS S/B/L ADDRESS & LEGAL DESCRIPTION & CK DIGIT

20.001-1-6.3 042200

Address: 5467 Twichell Rd

Town of: Ashford

West Valley Central School:

NYS Tax & Finance School District Code:

78,000

62.00

240 - Rural res Roll Sect. 1

Parcel Acreage: Account No.

Estimated State Aid:

0936

Bank Code

CNTY 19,991,024

TOWN 144,476

PROPERTY TAXPAYER'S BILL OF RIGHTS

The Total Assessed Value of this property is:

The Uniform Percentage of Value used to establish assessments in your municipality was:

The assessor estimates the Full Market Value of this property as of July 1, 2012 was:

125,806 If you feel your assessment is too high, you have the right to seek a reduction in the future. For further information, please talk to your assessor or go to www.cattco.org/real_property. Please note that the period for filing complaints

on the above assessment has passed.

For more information, call your assessor at 716/942-6016 Town Clerk/Tax Collector Office has been moved to the

Value Tax Purpose Full Value Estimate Value Exemption Exemption Tax Purpose Full Value Estimate

PROPERTY TAXES	<u> </u>	Total Tax Levy	% Change From	Taxable Assessed Value or Units	Rates per \$1000	Tor Amount	
Taxing Purpose		Total Tax Levy	Prior Year		<u>or per Unit</u>	Tax Amount	
County Tax - 2014		1,022,579	5.0	78,000.00	13.406789	1,045.73	
Medicaid		600,078	-2.0	78,000.00	7.867488	613.66	
Town Tax - 2014		414,872	36.5	78,000.00	5.419489	422.72	
West Valley Fire	TOTAL	167,093	0.0	78,000.00	2.094571	163.38	
If 65 or over, and this is your primary residence, you may be							
eligible for a Sr. Citizen exemption. You must apply by 3/1.							

Property description(s): 43/50 06 06

Front of the building. Please use front door.

PENALTY SCHEDULE	Penalty/Interest	Amount	Total Due	
Due By: 01/31/2014	0.00	2,245.49	2,245.49	T(
02/28/2014	22.45	2,245.49	2,267.94	
03/31/2014	44.91	2,245.49	2,290.40	

OTAL TAXES DUE

\$2,245.49

000334

Apply For Third Party Notification By: 11/30/2014

CHECK BOX [] AND RETURN ENTIRE BILL FOR RECEIPT

2014 TOWN & COUNTY TAXES RECEIVER'S STUB Ashford Town of: Pay By: 01/31/2014 0.00 2,245,49 School: West Valley Central Property Address: 5467 Twichell Rd

2,245,49 02/28/2014 22.45 2,245.49 2,267.94 03/31/2014 44.91 2,245.49 2,290.40

TOTAL TAXES DUE \$2,245.49

042200 20.001-1-6.3

Bill No.

Bank Code

Ebel Donna M Kurtzworth Merry Ann 5467 Twichell Rd West Valley, NY 14171



* For Fiscal Year 01/01/2014 to 12/31/2014

* Warrant Date 12/11/2013

Bill No. Sequence No. Page No.

000335 294

1 of 1

MAKE CHECKS PAYABLE TO:

Patricia R Dashnaw, Tax Coll PO Box 306

West Valley, NY 14171

716-942-6016 ext 8

TO PAY IN PERSON

Ashford Community Center 9377 Route 240 West Valley Jan Tu/Th 8-5 W 5-7 Sat 9-11 Feb Tu 8-2 Th 12-5

Mar Tu 8-2 Th 12-5

Ebert Gary Ebert Laurel 10466 Edies Rd Springville, NY 14141

SWIS S/B/L ADDRESS & LEGAL DESCRIPTION & CK DIGIT

10.004-1-47.1 042200 Address: Edies Rd Town of: Ashford

Griffith Institute School:

NYS Tax & Finance School District Code:

322 - Rural vac>10 Roll Sect. 1 Parcel Acreage: 16.30

17,900

62.00

28,871

Account No.

Bank Code

Estimated State Aid:

CNTY 19,991,024

TOWN 144,476

PROPERTY TAXPAYER'S BILL OF RIGHTS The Total Assessed Value of this property is:

The Uniform Percentage of Value used to establish assessments in your municipality was: The assessor estimates the Full Market Value of this property as of July 1, 2012 was:

If you feel your assessment is too high, you have the right to seek a reduction in the future. For further information, please talk to your assessor or go to www.cattco.org/real_property. Please note that the period for filing complaints on the above assessment has passed.

Exemption	<u>Value</u>	Tax Purpose	Full Value Estimate	Exemption	Value	Tax Purpose	Full Value Estimate
------------------	--------------	-------------	---------------------	------------------	-------	-------------	---------------------

PROPERTY TAXES Taxing Purpose	Total Tax Levy	% Change From <u>Prior Year</u>	Taxable Assessed Value or Units	Rates per \$1000 or per Unit	<u>Tax Amount</u>	
County Tax - 2014	1,022,579	5.0	17,900.00	13.406789	239.98	
Medicaid	600,078	-2.0	17,900.00	7.867488	140.83	
Town Tax - 2014	414,872	36.5	17,900.00	5.419489	97.01	
West Valley Fire TO	TAL 167,093	0.0	17,900.00	2.094571	37.49	
If 65 or over, and this is yo	our primary residence, you may be					
eligible for a Sr. Citizen exemption. You must apply by 3/1.						
For more information, call your assessor at 716/942-6016						
Town Clerk/Tax Collector	Office has been moved to the					

Property description(s): 77 06 06

Front of the building. Please use front door.

PENALTY SCHEDULE	renaity/interest	Amount	1 otal Due
Due By: 01/31/2014	0.00	515.31	515.31
02/28/2014	5.15	515.31	520.46
03/31/2014	10.31	515.31	525.62

TOTAL TAXES DUE

\$515.31

Apply For Third Party Notification By: 11/30/2014

CHECK BOX [] AND RETURN ENTIRE BILL FOR RECEIPT

Bill No. 000335 2014 TOWN & COUNTY TAXES 042200 10.004-1-47.1 RECEIVER'S STUB Ashford Town of: Pay By: 01/31/2014 **Bank Code** 0.00 515.31 515.31 Griffith Institute School: 02/28/2014 5.15 515.31 520.46 Property Address: Edies Rd TOTAL TAXES DUE 03/31/2014 10.31 525.62 515.31 \$515.31

Ebert Gary Ebert Laurel 10466 Edies Rd Springville, NY 14141



* For Fiscal Year 01/01/2014 to 12/31/2014

* Warrant Date 12/11/2013

Bill No. Sequence No.

10.40

000336

Page No.

295 1 of 1

MAKE CHECKS PAYABLE TO:

Patricia R Dashnaw, Tax Coll PO Box 306

West Valley, NY 14171

716-942-6016 ext 8

TO PAY IN PERSON

Ashford Community Center 9377 Route 240 West Valley Jan Tu/Th 8-5 W 5-7 Sat 9-11 Feb Tu 8-2 Th 12-5

Mar Tu 8-2 Th 12-5

Ebert Garv C Ebert Laurel 10466 Edies Rd Springville, NY 14141

SWIS S/B/L ADDRESS & LEGAL DESCRIPTION & CK DIGIT

10.004-1-44.2 042200 Address: 10466 Edies Rd Town of: Ashford

Griffith Institute School:

NYS Tax & Finance School District Code: 240 - Rural res Roll Sect. 1

Parcel Acreage: Account No. 0981

Bank Code

CNTY 19,991,024 **Estimated State Aid:** 106,500

62.00

171,774

TOWN 144,476

PROPERTY TAXPAYER'S BILL OF RIGHTS The Total Assessed Value of this property is:

The Uniform Percentage of Value used to establish assessments in your municipality was:

The assessor estimates the Full Market Value of this property as of July 1, 2012 was:

If you feel your assessment is too high, you have the right to seek a reduction in the future. For further information, please talk to your assessor or go to www.cattco.org/real_property. Please note that the period for filing complaints on the above assessment has passed.

Value Tax Purpose Full Value Estimate Value Exemption Exemption Tax Purpose Full Value Estimate

PROPERTY TAXES <u>Taxing Purpose</u>	Total Tax Levy	% Change From <u>Prior Year</u>	Taxable Assessed Value or Units	Rates per \$1000 or per Unit	Tax Amount	
County Tax - 2014	1,022,579	5.0	106,500.00	13.406789	1,427.82	
Medicaid	600,078	-2.0	106,500.00	7.867488	837.89	
Town Tax - 2014	414,872	36.5	106,500.00	5.419489	577.18	
West Valley Fire TOTAL	167,093	0.0	106,500.00	2.094571	223.07	
If 65 or over, and this is your primary residence, you may be						
eligible for a Sr. Citizen exemption.	You must apply by 3/1.					

For more information, call your assessor at 716/942-6016 Town Clerk/Tax Collector Office has been moved to the Front of the building. Please use front door.

Property description(s): 73 06 06

Penalty/Interest	<u>Amount</u>	Total Due
0.00	3,065.96	3,065.96
30.66	3,065.96	3,096.62
61.32	3,065.96	3,127.28
	0.00 30.66	0.00 3,065.96 30.66 3,065.96

TOTAL TAXES DUE

\$3,065.96

Apply For Third Party Notification By: 11/30/2014

10466 Edies Rd

CHECK BOX [] AND RETURN ENTIRE BILL FOR RECEIPT

2014 TOWN & COUNTY TAXES RECEIVER'S STUB Ashford Town of: School: Griffith Institute

Pay By: 01/31/2014 0.00 3.065.96 3.065.96 02/28/2014 30.66 3,065.96 3,096.62 03/31/2014 61.32 3,065.96 3,127.28

TOTAL TAXES DUE

042200 10.004-1-44.2

Bill No.

Bank Code

\$3,065.96

000336

Ebert Gary C Ebert Laurel 10466 Edies Rd Springville, NY 14141

Property Address:



* For Fiscal Year 01/01/2014 to 12/31/2014

* Warrant Date 12/11/2013

Bill No. Sequence No.

000337 296

Page No.

1 of 1

MAKE CHECKS PAYABLE TO:

Patricia R Dashnaw, Tax Coll PO Box 306

West Valley, NY 14171

716-942-6016 ext 8

TO PAY IN PERSON

Ashford Community Center 9377 Route 240 West Valley Jan Tu/Th 8-5 W 5-7 Sat 9-11 Feb Tu 8-2 Th 12-5

Mar Tu 8-2 Th 12-5

Edminster Michael C 6266 Fox Valley Rd West Valley, NY 14171

SWIS S/B/L ADDRESS & LEGAL DESCRIPTION & CK DIGIT

19.004-2-8.2 042200

Address: 6266 Fox Valley Rd

Town of: Ashford

School: West Valley Central

NYS Tax & Finance School District Code:

62,700

62.00

101,129

210 - 1 Family Res Roll Sect. 1 3.30

Parcel Acreage: Account No.

Estimated State Aid:

Bank Code

CNTY 19,991,024

TOWN 144,476

PROPERTY TAXPAYER'S BILL OF RIGHTS

The Total Assessed Value of this property is:

The Uniform Percentage of Value used to establish assessments in your municipality was:

The assessor estimates the Full Market Value of this property as of July 1, 2012 was:

If you feel your assessment is too high, you have the right to seek a reduction in the future. For further information, please talk to your assessor or go to www.cattco.org/real_property. Please note that the period for filing complaints on the above assessment has passed.

Value Tax Purpose Full Value Estimate Value Exemption Exemption Tax Purpose Full Value Estimate

PROPERTY TAXES Taxing Purpose	Total Tax Levy	% Change From Prior Year	Taxable Assessed Value or Units	Rates per \$1000 or per Unit	Tax Amount		
Taxing Turpose	Total Tax Levy	11101 Ital		or per cint	1 ax Amount		
County Tax - 2014	1,022,579	5.0	62,700.00	13.406789	840.61		
Medicaid	600,078	-2.0	62,700.00	7.867488	493.29		
Town Tax - 2014	414,872	36.5	62,700.00	5.419489	339.80		
School Relevy					1,869.25		
West Valley Fire TOTAL	167,093	0.0	62,700.00	2.094571	131.33		
If 65 or over, and this is your primary residence, you may be							
eligible for a Sr. Citizen exemption. You must apply by 3/1.							
For more information, call your assessor at 716/942-6016							

Property description(s): 46 05 06

Town Clerk/Tax Collector Office has been moved to the

Front of the building. Please use front door.

renaity/interest	Amount	<u> 1 otai Due</u>
0.00	3,674.28	3,674.28
36.74	3,674.28	3,711.02
73.49	3,674.28	3,747.77
	0.00 36.74	36.74 3,674.28

TOTAL TAXES DUE

73.49

\$3,674.28

000337

\$3,674.28

Apply For Third Party Notification By: 11/30/2014

3,747.77

CHECK BOX [] AND RETURN ENTIRE BILL FOR RECEIPT

Bill No. 2014 TOWN & COUNTY TAXES 042200 19.004-2-8.2 RECEIVER'S STUB Ashford Town of: Pay By: 01/31/2014 **Bank Code** 0.00 3,674.28 3,674.28 School: West Valley Central 02/28/2014 36.74 3,674.28 3,711.02 Property Address: 6266 Fox Valley Rd TOTAL TAXES DUE

03/31/2014

Edminster Michael C 6266 Fox Valley Rd West Valley, NY 14171



3,674.28

* For Fiscal Year 01/01/2014 to 12/31/2014

* Warrant Date 12/11/2013

Bill No. Sequence No. Page No.

1.65

000338 297

1 of 1

MAKE CHECKS PAYABLE TO:

Patricia R Dashnaw, Tax Coll

PO Box 306

West Valley, NY 14171

716-942-6016 ext 8

TO PAY IN PERSON

Ashford Community Center 9377 Route 240 West Valley Jan Tu/Th 8-5 W 5-7 Sat 9-11

Feb Tu 8-2 Th 12-5

Mar Tu 8-2 Th 12-5

Edwards Robert L Jr 5370 Depot St

West Valley, NY 14171

SWIS S/B/L ADDRESS & LEGAL DESCRIPTION & CK DIGIT

29.007-2-16 042200 Address: 5370 Depot St Town of: Ashford

School: West Valley Central

NYS Tax & Finance School District Code:

59,200

62.00

95,484

210 - 1 Family Res Roll Sect. 1

Parcel Acreage:

Account No.

Bank Code

Estimated State Aid:

CNTY 19,991,024

TOWN 144,476

PROPERTY TAXPAYER'S BILL OF RIGHTS

The Total Assessed Value of this property is:

For more information, call your assessor at 716/942-6016 Town Clerk/Tax Collector Office has been moved to the

The Uniform Percentage of Value used to establish assessments in your municipality was: The assessor estimates the Full Market Value of this property as of July 1, 2012 was:

If you feel your assessment is too high, you have the right to seek a reduction in the future. For further information,

please talk to your assessor or go to www.cattco.org/real_property. Please note that the period for filing complaints on the above assessment has passed.

Value Tax Purpose Full Value Estimate Value Exemption Exemption Tax Purpose Full Value Estimate

PROPERTY TAXES		% Change From	Taxable Assessed Value or Units	Rates per \$1000		
Taxing Purpose	Total Tax Levy	Prior Year		or per Unit	Tax Amount	
County Tax - 2014	1,022,579	5.0	59,200.00	13.406789	793.68	
Medicaid	600,078	-2.0	59,200.00	7.867488	465.76	
Town Tax - 2014	414,872	36.5	59,200.00	5.419489	320.83	
West Valley Fire TOTAL	L 167,093	0.0	59,200.00	2.094571	124.00	
West Valley Light TOTAL	L 9,239	0.0	59,200.00	.743235	44.00	
If 65 or over, and this is your primary residence, you may be						
eligible for a Sr. Citizen exemption. You must apply by 3/1.						

Property description(s): 14 05 06

Front of the building. Please use front door.

PENALTY SCHEDULE	Penaity/Interest	<u>Amount</u>	Total Due
Due By: 01/31/2014	0.00	1,748.27	1,748.27
02/28/2014	17.48	1,748.27	1,765.75
03/31/2014	34.97	1,748.27	1,783.24

TOTAL TAXES DUE

\$1,748.27

Apply For Third Party Notification By: 11/30/2014

5370 Depot St

CHECK BOX [] AND RETURN ENTIRE BILL FOR RECEIPT

2014 TOWN & COUNTY TAXES RECEIVER'S STUB Ashford Town of: School: West Valley Central

03/31/2014

Pay By: 01/31/2014 0.00 1,748.27 1,748.27 02/28/2014 17.48 1,748.27

34.97

Bank Code 1,765.75 1,783.24

Bill No.

042200

TOTAL TAXES DUE

\$1,748.27

000338

29.007-2-16

Edwards Robert L Jr 5370 Depot St West Valley, NY 14171

Property Address:



1,748.27

* For Fiscal Year 01/01/2014 to 12/31/2014

* Warrant Date 12/11/2013

Bill No. Sequence No.

1.44

000339 298

Page No. 1 of 1

MAKE CHECKS PAYABLE TO:

Patricia R Dashnaw, Tax Coll PO Box 306

West Valley, NY 14171

716-942-6016 ext 8

TO PAY IN PERSON

Ashford Community Center 9377 Route 240 West Valley Jan Tu/Th 8-5 W 5-7 Sat 9-11

Feb Tu 8-2 Th 12-5 Mar Tu 8-2 Th 12-5

Ehman Robert Ehman Alta 9607 Rte 240

West Valley, NY 14171

SWIS S/B/L ADDRESS & LEGAL DESCRIPTION & CK DIGIT

20.003-2-10 042200

Address: 9607 Nys Rte 240

Town of: Ashford

School: West Valley Central

NYS Tax & Finance School District Code:

63,000

62.00

210 - 1 Family Res Roll Sect. 1

Parcel Acreage:

Account No.

Bank Code

Estimated State Aid:

CNTY 19,991,024

TOWN 144,476

PROPERTY TAXPAYER'S BILL OF RIGHTS

The Total Assessed Value of this property is:

The Uniform Percentage of Value used to establish assessments in your municipality was: The assessor estimates the Full Market Value of this property as of July 1, 2012 was:

101.613 If you feel your assessment is too high, you have the right to seek a reduction in the future. For further information, please talk to your assessor or go to www.cattco.org/real_property. Please note that the period for filing complaints

on the above assessment has passed.

Value Tax Purpose Full Value Estimate Value Exemption Exemption Tax Purpose Full Value Estimate 7,440 COUNTY/TOWN Wvet C/t 12,000

PROPERTY TAXES <u>Taxing Purpose</u>	Total Tax Levy	% Change From <u>Prior Year</u>	Taxable Assessed Value or Units	Rates per \$1000 or per Unit	Tax Amount
County Tax - 2014	1,022,579	5.0	55,560.00	13.406789	744.88
Medicaid	600,078	-2.0	55,560.00	7.867488	437.12
Town Tax - 2014	414,872	36.5	55,560.00	5.419489	301.11
West Valley Fire TOTAL	167,093	0.0	63,000.00	2.094571	131.96
West Valley Light TOTAL	9,239	0.0	63,000.00	.743235	46.82
If 65 or over and this is your pr	imary rasidanaa way may ba				

If 65 or over, and this is your primary residence, you may be eligible for a Sr. Citizen exemption. You must apply by 3/1. For more information, call your assessor at 716/942-6016 Town Clerk/Tax Collector Office has been moved to the Front of the building. Please use front door.

Property description(s): 23 05 06

PENALTY SCHEDULE	Penaity/Interest	<u>Amount</u>	Total Due	,
Due By: 01/31/2014	0.00	1,661.89	1,661.89	
02/28/2014	16.62	1,661.89	1,678.51	
03/31/2014	33.24	1,661.89	1,695.13	

TOTAL TAXES DUE

\$1,661.89

Apply For Third Party Notification By: 11/30/2014

CHECK BOX [] AND RETURN ENTIRE BILL FOR RECEIPT

2014 TOWN & COUNTY TAXES RECEIVER'S STUB

Pay By: 01/31/2014 0.00 1.661.89 1.661.89 02/28/2014 16.62 1,661.89 03/31/2014 1,661.89 33.24

1,678.51 1,695.13

Bank Code TOTAL TAXES DUE

Bill No.

042200

\$1,661.89

000339

20.003-2-10

Ehman Robert Ehman Alta 9607 Rte 240 West Valley, NY 14171

Town of:

School:

Property Address:

Ashford

West Valley Central

9607 Nys Rte 240



* For Fiscal Year 01/01/2014 to 12/31/2014

* Warrant Date 12/11/2013

Bill No. Sequence No.

000340 299

Page No. 1 of 1

MAKE CHECKS PAYABLE TO:

Patricia R Dashnaw, Tax Coll

PO Box 306 West Valley, NY 14171

716-942-6016 ext 8

TO PAY IN PERSON

Ashford Community Center 9377 Route 240 West Valley Jan Tu/Th 8-5 W 5-7 Sat 9-11 Feb Tu 8-2 Th 12-5

Mar Tu 8-2 Th 12-5

Ehman Robert Ehman Alta 9607 Nys Rte 240 West Valley, NY 14171

SWIS S/B/L ADDRESS & LEGAL DESCRIPTION & CK DIGIT

20.004-1-36.2 042200 Address: Burns Hill Rd Town of: Ashford

West Valley Central School:

NYS Tax & Finance School District Code:

43,100

62.00

69.516

260 - Seasonal res Roll Sect. 1

Parcel Acreage:

Account No. 1508

Bank Code

CNTY 19,991,024 **Estimated State Aid:**

91.80

TOWN 144,476

PROPERTY TAXPAYER'S BILL OF RIGHTS

The Total Assessed Value of this property is:

The Uniform Percentage of Value used to establish assessments in your municipality was: The assessor estimates the Full Market Value of this property as of July 1, 2012 was:

If you feel your assessment is too high, you have the right to seek a reduction in the future. For further information, please talk to your assessor or go to www.cattco.org/real_property. Please note that the period for filing complaints on the above assessment has passed.

Exemption	Value	Tax Purpose	Full Value Estimate	Exemption	Value	Tax Purpose	Full Value Estimate

PROPERTY TAXES Taxing Purpose	Total Tax Levy	% Change From <u>Prior Year</u>	Taxable Assessed Value or Units	Rates per \$1000 or per Unit	<u>Tax Amount</u>
County Tax - 2014	1,022,579	5.0	43,100.00	13.406789	577.83
Medicaid	600,078	-2.0	43,100.00	7.867488	339.09
Town Tax - 2014	414,872	36.5	43,100.00	5.419489	233.58
West Valley Fire TOTAL	L 167,093	0.0	43,100.00	2.094571	90.28
If 65 or over, and this is your p	orimary residence, you may be				
eligible for a Sr. Citizen exemption. You must apply by 3/1.					
For more information, call you	r assessor at 716/942-6016				
Town Clerk/Tax Collector Off	ice has been moved to the				

Property description(s): 15-5-6

Front of the building. Please use front door.

PENALTY SCHEDULE	Penalty/Interest	Amount	Total Due	TOTAL TAXES DIE
Due By: 01/31/2014	0.00	1,240.78	1,240.78	TOTAL TAXES DUE
02/28/2014	12.41	1,240.78	1,253.19	
03/31/2014	24.82	1.240.78	1.265.60	

\$1,240.78

Apply For Third Party Notification By: 11/30/2014

CHECK BOX [] AND RETURN ENTIRE BILL FOR RECEIPT

Bill No. 000340 2014 TOWN & COUNTY TAXES 042200 20.004-1-36.2 RECEIVER'S STUB Ashford Town of: Pay By: 01/31/2014 **Bank Code** 0.00 1,240.78 1,240.78 School: West Valley Central 02/28/2014 12.41 1,240.78 1,253.19 Property Address: Burns Hill Rd TOTAL TAXES DUE 03/31/2014 24.82 1,240.78 1,265.60 \$1,240.78

Ehman Robert Ehman Alta 9607 Nys Rte 240 West Valley, NY 14171



Feb Tu 8-2 Th 12-5

Mar Tu 8-2 Th 12-5

* For Fiscal Year 01/01/2014 to 12/31/2014

Ehman Robert D

West Valley, NY 14171

Ehman Alta A 9607 NYS Rte 240

PROPERTY TAXPAYER'S BILL OF RIGHTS

For more information, call your assessor at 716/942-6016 Town Clerk/Tax Collector Office has been moved to the

MAKE CHECKS PAYABLE TO:

Patricia R Dashnaw, Tax Coll

West Valley, NY 14171

716-942-6016 ext 8

PO Box 306

* Warrant Date 12/11/2013

Bill No. Sequence No.

Page No.

000341

300 1 of 1

SWIS S/B/L ADDRESS & LEGAL DESCRIPTION & CK DIGIT TO PAY IN PERSON

042200 29.007-2-18 Ashford Community Center 9377 Route 240 West Valley Address: Depot St Jan Tu/Th 8-5 W 5-7 Sat 9-11 Town of: Ashford

> School: West Valley Central

NYS Tax & Finance School District Code: 449 - Other Storag Roll Sect. 1

Parcel Dimensions: 65.25 X 155.00

Account No.

Bank Code

CNTY 19,991,024 **Estimated State Aid:**

TOWN 144,476 20,000

The Total Assessed Value of this property is: The Uniform Percentage of Value used to establish assessments in your municipality was: 62.00 The assessor estimates the Full Market Value of this property as of July 1, 2012 was: 32.258

If you feel your assessment is too high, you have the right to seek a reduction in the future. For further information, please talk to your assessor or go to www.cattco.org/real_property. Please note that the period for filing complaints on the above assessment has passed.

Value Tax Purpose Full Value Estimate Value Exemption Exemption Tax Purpose Full Value Estimate

PROPERTY TAXES		% Change From	Taxable Assessed Value or Units	Rates per \$1000	
Taxing Purpose	Total Tax Levy	Prior Year		or per Unit	Tax Amount
County Tax - 2014	1,022,579	5.0	20,000.00	13.406789	268.14
Medicaid	600,078	-2.0	20,000.00	7.867488	157.35
Town Tax - 2014	414,872	36.5	20,000.00	5.419489	108.39
West Valley Fire TOTAL	167,093	0.0	20,000.00	2.094571	41.89
West Valley Light TOTAL	9,239	0.0	20,000.00	.743235	14.86
If 65 or over, and this is your primary residence, you may be					
eligible for a Sr. Citizen exemp	ion. You must apply by 3/1.				

Property description(s): 14 05 06

Front of the building. Please use front door.

PENALTY SCHEDULE	Penalty/Interest	Amount	Total Due	TOTAL TAVECDIE
Due By: 01/31/2014	0.00	590.63	590.63	TOTAL TAXES DUE
02/28/2014	5.91	590.63	596.54	
03/31/2014	11.81	590.63	602.44	

\$590.63

Apply For Third Party Notification By: 11/30/2014

CHECK BOX [] AND RETURN ENTIRE BILL FOR RECEIPT

		2014 TOWN &	COUNTY TA	XES		Bill No.	000341
Town of:	Ashford	RECEIVER'	S STUB			042200	29.007-2-18
School:	West Valley Central	Pay By: 01/31/2014	0.00	590.63	590.63	Bank Code	:
Property Address:	Depot St	02/28/2014	5.91	590.63	596.54	TOTAL T	TAXES DUE
		03/31/2014	11.81	590.63	602.44		\$590.63

Ehman Robert D Ehman Alta A 9607 NYS Rte 240 West Valley, NY 14171



* For Fiscal Year 01/01/2014 to 12/31/2014

* Warrant Date 12/11/2013

Bill No. Sequence No.

000342 301

Page No.

1 of 1

MAKE CHECKS PAYABLE TO:

Patricia R Dashnaw, Tax Coll PO Box 306

West Valley, NY 14171

716-942-6016 ext 8

TO PAY IN PERSON

Ashford Community Center 9377 Route 240 West Valley Jan Tu/Th 8-5 W 5-7 Sat 9-11

Feb Tu 8-2 Th 12-5 Mar Tu 8-2 Th 12-5

Ehman Sheila Anderson Mary 7270 Brennan Rd Ellicottville, NY 14731 SWIS S/B/L ADDRESS & LEGAL DESCRIPTION & CK DIGIT

29.007-3-13 042200

Address: 9397 Nys Rte 240

Town of: Ashford

School: West Valley Central

NYS Tax & Finance School District Code:

52,600

62.00

84.839

210 - 1 Family Res Roll Sect. 1 **Parcel Dimensions:** 53.00 X 305.00

Account No.

Bank Code

Estimated State Aid:

CNTY 19,991,024

TOWN 144,476

PROPERTY TAXPAYER'S BILL OF RIGHTS

The Total Assessed Value of this property is:

The Uniform Percentage of Value used to establish assessments in your municipality was: The assessor estimates the Full Market Value of this property as of July 1, 2012 was:

If you feel your assessment is too high, you have the right to seek a reduction in the future. For further information, please talk to your assessor or go to www.cattco.org/real_property. Please note that the period for filing complaints

on the above assessment has passed.

Value Tax Purpose Full Value Estimate Value Exemption Exemption Tax Purpose Full Value Estimate

PROPERTY TAXES <u>Taxing Purpose</u>	Total Tax Levy	% Change From <u>Prior Year</u>	Taxable Assessed Value or Units	Rates per \$1000 or per Unit	Tax Amount
County Tax - 2014	1,022,579	5.0	52,600.00	13.406789	705.20
Medicaid	600,078	-2.0	52,600.00	7.867488	413.83
Town Tax - 2014	414,872	36.5	52,600.00	5.419489	285.07
West Valley Fire TOTAL	167,093	0.0	52,600.00	2.094571	110.17
West Valley Light TOTAL	9,239	0.0	52,600.00	.743235	39.09
If 65 or over, and this is your prima	ry residence, you may be				

eligible for a Sr. Citizen exemption. You must apply by 3/1. For more information, call your assessor at 716/942-6016 Town Clerk/Tax Collector Office has been moved to the Front of the building. Please use front door.

Property description(s): 22 05 06

PENALTY SCHEDULE	Penalty/Interest	Amount	Total Due	TOTAL TAVECDUE
Due By: 01/31/2014	0.00	1,553.36	1,553.36	TOTAL TAXES DUE
02/28/2014	15.53	1,553.36	1,568.89	
03/31/2014	31.07	1,553.36	1,584.43	

\$1,553.36

Apply For Third Party Notification By: 11/30/2014

CHECK BOX [] AND RETURN ENTIRE BILL FOR RECEIPT

Bill No. 000342 2014 TOWN & COUNTY TAXES 042200 RECEIVER'S STUB 29.007-3-13 Ashford Town of: Pay By: 01/31/2014 **Bank Code** 0.00 1.553.36 1,553.36 School: West Valley Central 02/28/2014 15.53 1,553.36 1,568.89 Property Address: 9397 Nys Rte 240 TOTAL TAXES DUE 03/31/2014 31.07 1,553.36 1,584.43 \$1,553.36

Ehman Sheila Anderson Mary 7270 Brennan Rd Ellicottville, NY 14731



* For Fiscal Year 01/01/2014 to 12/31/2014

* Warrant Date 12/11/2013

TO PAY IN PERSON

Ashford Community Center

Bill No. Sequence No. Page No.

000344 302

1 of 1

SWIS S/B/L ADDRESS & LEGAL DESCRIPTION & CK DIGIT

MAKE CHECKS PAYABLE TO:

Patricia R Dashnaw, Tax Coll PO Box 306

West Valley, NY 14171

716-942-6016 ext 8

9377 Route 240 West Valley Jan Tu/Th 8-5 W 5-7 Sat 9-11 Feb Tu 8-2 Th 12-5 Mar Tu 8-2 Th 12-5

Ehrig James J Jr Ehrig Creina R 8964 Carriage Crossing Eden. NY 14057

11.004-2-36 042200

Address: Beech Tree Rd Town of: Ashford

West Valley Central School:

NYS Tax & Finance School District Code:

15.300

62.00

322 - Rural vac>10 Roll Sect. 1

Parcel Acreage:

Account No.

Bank Code

CNTY 19,991,024 **Estimated State Aid:**

18.96

TOWN 144,476

PROPERTY TAXPAYER'S BILL OF RIGHTS

The Total Assessed Value of this property is:

The Uniform Percentage of Value used to establish assessments in your municipality was: The assessor estimates the Full Market Value of this property as of July 1, 2012 was:

24,677 If you feel your assessment is too high, you have the right to seek a reduction in the future. For further information, please talk to your assessor or go to www.cattco.org/real_property. Please note that the period for filing complaints

on the above assessment has passed.

For more information, call your assessor at 716/942-6016 Town Clerk/Tax Collector Office has been moved to the

Value Tax Purpose Full Value Estimate Value Exemption Exemption Tax Purpose Full Value Estimate

PROPERTY TAXES <u>Taxing Purpose</u>		Total Tax Levy	% Change From <u>Prior Year</u>	Taxable Assessed Value or Units	Rates per \$1000 or per Unit	Tax Amount
County Tax - 2014		1,022,579	5.0	15,300.00	13.406789	205.12
Medicaid		600,078	-2.0	15,300.00	7.867488	120.37
Town Tax - 2014		414,872	36.5	15,300.00	5.419489	82.92
West Valley Fire	TOTAL	167,093	0.0	15,300.00	2.094571	32.05
If 65 or over, and this is your primary residence, you may be						
eligible for a Sr. Citizen exemption. You must apply by 3/1.						

Property description(s): 44 06 06

Front of the building. Please use front door.

PENALTY SCHEDULE	Penalty/Interest	<u>Amount</u>	Total Due	-
Due By: 01/31/2014	0.00	440.46	440.46	
02/28/2014	4.40	440.46	444.86	
03/31/2014	8.81	440.46	449.27	

TOTAL TAXES DUE

\$440.46

Apply For Third Party Notification By: 11/30/2014

CHECK BOX [] AND RETURN ENTIRE BILL FOR RECEIPT

Bill No. 000344 2014 TOWN & COUNTY TAXES 042200 11.004-2-36 RECEIVER'S STUB Ashford Town of: Pay By: 01/31/2014 **Bank Code** 0.00 440.46 440.46 School: West Valley Central 02/28/2014 4.40 440.46 444.86 Property Address: Beech Tree Rd TOTAL TAXES DUE 440.46 449.27 03/31/2014 8.81 \$440.46

Ehrig James J Jr Ehrig Creina R 8964 Carriage Crossing Eden, NY 14057



* For Fiscal Year 01/01/2014 to 12/31/2014

* Warrant Date 12/11/2013

Bill No. Sequence No.

000345

303

Page No. 1 of 1

MAKE CHECKS PAYABLE TO:

Patricia R Dashnaw, Tax Coll PO Box 306

716-942-6016 ext 8

West Valley, NY 14171

TO PAY IN PERSON

Ashford Community Center 9377 Route 240 West Valley Jan Tu/Th 8-5 W 5-7 Sat 9-11 Feb Tu 8-2 Th 12-5 Mar Tu 8-2 Th 12-5

Ehrin James K Ehrin Maureen C 38 Rue Madeleine Way Lancaster, NY 14086

SWIS S/B/L ADDRESS & LEGAL DESCRIPTION & CK DIGIT

11.001-1-17.1 042200 Address: Watson Rd Town of: Ashford Griffith Institute School:

NYS Tax & Finance School District Code:

8,800

62.00

14,194

314 - Rural vac<10 Roll Sect. 1 5.87

Parcel Acreage: Account No.

Bank Code

Estimated State Aid:

CNTY 19,991,024

TOWN 144,476

PROPERTY TAXPAYER'S BILL OF RIGHTS

The Total Assessed Value of this property is:

The Uniform Percentage of Value used to establish assessments in your municipality was: The assessor estimates the Full Market Value of this property as of July 1, 2012 was:

If you feel your assessment is too high, you have the right to seek a reduction in the future. For further information, please talk to your assessor or go to www.cattco.org/real_property. Please note that the period for filing complaints on the above assessment has passed.

Value Tax Purpose Full Value Estimate Value Exemption Exemption Tax Purpose Full Value Estimate

PROPERTY TAXES Taxing Purpose	<u>s</u>	Total Tax Levy	% Change From <u>Prior Year</u>	Taxable Assessed Value or Units	Rates per \$1000 or per Unit	Tax Amount
County Tax - 2014		1,022,579	5.0	8,800.00	13.406789	117.98
Medicaid		600,078	-2.0	8,800.00	7.867488	69.23
Town Tax - 2014		414,872	36.5	8,800.00	5.419489	47.69
West Valley Fire	TOTAL	167,093	0.0	8,800.00	2.094571	18.43
If 65 or over, and this is your primary residence, you may be						
eligible for a Sr. Citizen exemption. You must apply by 3/1.						
For more information	, call your ass	sessor at 716/942-6016				

Property description(s): 54 -06 -06

Front of the building. Please use front door.

Town Clerk/Tax Collector Office has been moved to the

3.33
5.86
8.40

TOTAL TAXES DUE

\$253.33

Apply For Third Party Notification By: 11/30/2014

CHECK BOX [] AND RETURN ENTIRE BILL FOR RECEIPT

Bill No. 000345 2014 TOWN & COUNTY TAXES 042200 11.001-1-17.1 RECEIVER'S STUB Ashford Town of: Pay By: 01/31/2014 **Bank Code** 0.00 253.33 253.33 School: Griffith Institute 02/28/2014 2.53 253.33 255.86 Property Address: TOTAL TAXES DUE Watson Rd 03/31/2014 253.33 258.40 5.07 \$253.33

Ehrin James K Ehrin Maureen C 38 Rue Madeleine Way Lancaster, NY 14086



* For Fiscal Year 01/01/2014 to 12/31/2014

* Warrant Date 12/11/2013

Bill No. Sequence No.

000346

Page No. 1 of 1

304

MAKE CHECKS PAYABLE TO:

Patricia R Dashnaw, Tax Coll

PO Box 306 West Valley, NY 14171

716-942-6016 ext 8

TO PAY IN PERSON

Ashford Community Center 9377 Route 240 West Valley Jan Tu/Th 8-5 W 5-7 Sat 9-11 Feb Tu 8-2 Th 12-5

Mar Tu 8-2 Th 12-5

Eichner Janice R Eichner Karl W 6468 Ashford Hollow Rd West Valley, NY 14171

SWIS S/B/L ADDRESS & LEGAL DESCRIPTION & CK DIGIT

28.002-2-8 042200

Address: 6468 Ashford Hollow Rd

Town of: Ashford

West Valley Central School:

NYS Tax & Finance School District Code:

50,000

62.00

80.645

210 - 1 Family Res Roll Sect. 1 **Parcel Dimensions:**

Account No.

90.00 X 280.00

Bank Code

Estimated State Aid:

CNTY 19,991,024

TOWN 144,476

PROPERTY TAXPAYER'S BILL OF RIGHTS

The Total Assessed Value of this property is:

The Uniform Percentage of Value used to establish assessments in your municipality was: The assessor estimates the Full Market Value of this property as of July 1, 2012 was:

If you feel your assessment is too high, you have the right to seek a reduction in the future. For further information, please talk to your assessor or go to www.cattco.org/real_property. Please note that the period for filing complaints

on the above assessment has passed.

Value Tax Purpose Full Value Estimate Value Exemption Exemption Tax Purpose Full Value Estimate

PROPERTY TAXES Taxing Purpose		Total Tax Levy	% Change From <u>Prior Year</u>	Taxable Assessed Value or Units	Rates per \$1000 or per Unit	Tax Amount
County Tax - 2014		1,022,579	5.0	50,000.00	13.406789	670.34
Medicaid		600,078	-2.0	50,000.00	7.867488	393.37
Town Tax - 2014		414,872	36.5	50,000.00	5.419489	270.97
West Valley Fire	TOTAL	167,093	0.0	50,000.00	2.094571	104.73
If 65 or over, and this	is your prima	ry residence, you may be				

eligible for a Sr. Citizen exemption. You must apply by 3/1. For more information, call your assessor at 716/942-6016 Town Clerk/Tax Collector Office has been moved to the Front of the building. Please use front door.

Property description(s): 45 05 06

renaity/interest	Amount	Total Due
0.00	1,439.41	1,439.41
14.39	1,439.41	1,453.80
28.79	1,439.41	1,468.20
	0.00 14.39	0.00 1,439.41 14.39 1,439.41

TOTAL TAXES DUE

\$1,439.41

000346

28.002-2-8

\$1,439.41

Bill No.

042200

TOTAL TAXES DUE

Bank Code

Apply For Third Party Notification By: 11/30/2014

CHECK BOX [] AND RETURN ENTIRE BILL FOR RECEIPT

2014 TOWN & COUNTY TAXES RECEIVER'S STUB

Pay By: 01/31/2014 0.00 1,439,41 1,439,41 02/28/2014 14.39 1,439.41 1,453.80 03/31/2014 28.79 1,439.41 1,468.20

Eichner Janice R Eichner Karl W 6468 Ashford Hollow Rd West Valley, NY 14171

Town of:

School:

Property Address:

Ashford

West Valley Central

6468 Ashford Hollow Rd



* For Fiscal Year 01/01/2014 to 12/31/2014

* Warrant Date 12/11/2013

Bill No. Sequence No.

000347

305 1 of 1

Page No.

MAKE CHECKS PAYABLE TO:

Patricia R Dashnaw, Tax Coll

PO Box 306

West Valley, NY 14171

716-942-6016 ext 8

TO PAY IN PERSON

Ashford Community Center 9377 Route 240 West Valley Jan Tu/Th 8-5 W 5-7 Sat 9-11

Feb Tu 8-2 Th 12-5 Mar Tu 8-2 Th 12-5

Eikenburg James

6061 Ashford Hollow Rd West Valley, NY 14171

SWIS S/B/L ADDRESS & LEGAL DESCRIPTION & CK DIGIT

29.003-1-3.2 042200

Address: 6061 Ashford Hollow Rd

Town of: Ashford

West Valley Central School:

NYS Tax & Finance School District Code:

240 - Rural res Roll Sect. 1

12.50

Parcel Acreage:

Account No. 1033

Bank Code

CNTY 19,991,024 **Estimated State Aid:** 80,100

62.00

129,194

TOWN 144,476

PROPERTY TAXPAYER'S BILL OF RIGHTS

The Total Assessed Value of this property is:

For more information, call your assessor at 716/942-6016 Town Clerk/Tax Collector Office has been moved to the

Front of the building. Please use front door.

The Uniform Percentage of Value used to establish assessments in your municipality was:

The assessor estimates the Full Market Value of this property as of July 1, 2012 was:

If you feel your assessment is too high, you have the right to seek a reduction in the future. For further information, please talk to your assessor or go to www.cattco.org/real_property. Please note that the period for filing complaints on the above assessment has passed.

Value Tax Purpose Full Value Estimate Value Exemption Exemption Tax Purpose Full Value Estimate

PROPERTY TAXES	<u>S</u>	m	% Change From	Taxable Assessed Value or Units	Rates per \$1000	
Taxing Purpose		Total Tax Levy	Prior Year		<u>or per Unit</u>	Tax Amount
County Tax - 2014		1,022,579	5.0	80,100.00	13.406789	1,073.88
Medicaid		600,078	-2.0	80,100.00	7.867488	630.19
Town Tax - 2014		414,872	36.5	80,100.00	5.419489	434.10
West Valley Fire	TOTAL	167,093	0.0	80,100.00	2.094571	167.78
If 65 or over, and this is your primary residence, you may be						
eligible for a Sr. Citize	en exemption.	You must apply by 3/1.				

Property description(s): 37 05 06

PENALTY SCHEDULE	Penalty/Interest	Amount	Total Due	TOTAL TAYED DIE
Due By: 01/31/2014	0.00	2,305.95	2,305.95	TOTAL TAXES DUE
02/28/2014	23.06	2,305.95	2,329.01	
03/31/2014	46.12	2.305.95	2,352.07	

\$2,305.95

000347

\$2,305.95

042200 29.003-1-3.2

Apply For Third Party Notification By: 11/30/2014

2,352.07

CHECK BOX [] AND RETURN ENTIRE BILL FOR RECEIPT

Bill No. 2014 TOWN & COUNTY TAXES RECEIVER'S STUB Ashford Town of: Pay By: 01/31/2014 Bank Code 0.00 2.305.95 2,305.95 School: West Valley Central 02/28/2014 23.06 2,305.95 2,329.01 Property Address: 6061 Ashford Hollow Rd TOTAL TAXES DUE

03/31/2014

Eikenburg James 6061 Ashford Hollow Rd West Valley, NY 14171



2,305.95

46.12

* For Fiscal Year 01/01/2014 to 12/31/2014

* Warrant Date 12/11/2013

Bill No. Sequence No.

000348

Page No.

306 1 of 1

MAKE CHECKS PAYABLE TO:

Patricia R Dashnaw, Tax Coll PO Box 306

716-942-6016 ext 8

West Valley, NY 14171

TO PAY IN PERSON

Ashford Community Center 9377 Route 240 West Valley Jan Tu/Th 8-5 W 5-7 Sat 9-11 Feb Tu 8-2 Th 12-5

Mar Tu 8-2 Th 12-5

Elberson David M 4949 Main St Amherst, NY 14226 SWIS S/B/L ADDRESS & LEGAL DESCRIPTION & CK DIGIT

20.003-1-23.4 042200 Address: Rock Springs Rd

Town of: Ashford

School: West Valley Central

NYS Tax & Finance School District Code:

41,300

62.00

66,613

323 - Vacant rural Roll Sect. 1

81.00

Parcel Acreage: Account No. 1564

Bank Code

Estimated State Aid:

CNTY 19,991,024

TOWN 144,476

PROPERTY TAXPAYER'S BILL OF RIGHTS

The Total Assessed Value of this property is:

The Uniform Percentage of Value used to establish assessments in your municipality was: The assessor estimates the Full Market Value of this property as of July 1, 2012 was:

If you feel your assessment is too high, you have the right to seek a reduction in the future. For further information, please talk to your assessor or go to www.cattco.org/real_property. Please note that the period for filing complaints

on the above assessment has passed. Value Tax Purpose Full Value Estimate Value Exemption Exemption Tax Purpose Full Value Estimate Ag Dist 18,787 CO/TOWN/SCH 30,302

PROPERTY TAXES <u>Taxing Purpose</u>	Total Tax Levy	% Change From <u>Prior Year</u>	Taxable Assessed Value or Units	Rates per \$1000 or per Unit	Tax Amount
County Tax - 2014	1,022,579	5.0	22,513.00	13.406789	301.83
Medicaid	600,078	-2.0	22,513.00	7.867488	177.12
Town Tax - 2014	414,872	36.5	22,513.00	5.419489	122.01
West Valley Fire TOTAL	167,093	0.0	41,300.00	2.094571	86.51
If 65 or over, and this is your primary residence, you may be					
eligible for a Sr. Citizen exemption	. You must apply by 3/1.				

Town Clerk/Tax Collector Office has been moved to the Front of the building. Please use front door.

For more information, call your assessor at 716/942-6016

MAY BE SUBJECT TO PAYMENT UNDER AG DIST LAW UNTIL 2017

Property description(s): 40/48/5/6

Penalty/Interest	<u>Amount</u>	Total Due
0.00	687.47	687.47
6.87	687.47	694.34
13.75	687.47	701.22
	0.00 6.87	0.00 687.47 6.87 687.47

TOTAL TAXES DUE

\$687.47

Apply For Third Party Notification By: 11/30/2014

CHECK BOX [] AND RETURN ENTIRE BILL FOR RECEIPT

Bill No. 000348 2014 TOWN & COUNTY TAXES 042200 20.003-1-23.4 RECEIVER'S STUB Ashford Town of: Pay By: 01/31/2014 **Bank Code** 0.00 687.47 687.47 School: West Valley Central 02/28/2014 6.87 687.47 694.34 Property Address: Rock Springs Rd TOTAL TAXES DUE 701.22 03/31/2014 13.75 687.47 \$687.47

Elberson David M 4949 Main St Amherst, NY 14226



* For Fiscal Year 01/01/2014 to 12/31/2014

* Warrant Date 12/11/2013

Bill No. Sequence No.

000349

Page No.

307 1 of 1

MAKE CHECKS PAYABLE TO:

Patricia R Dashnaw, Tax Coll PO Box 306

716-942-6016 ext 8

West Valley, NY 14171

TO PAY IN PERSON

Ashford Community Center 9377 Route 240 West Valley Jan Tu/Th 8-5 W 5-7 Sat 9-11 Feb Tu 8-2 Th 12-5 Mar Tu 8-2 Th 12-5

Elberson David M 4949 Main St Amherst, NY 14226

SWIS S/B/L ADDRESS & LEGAL DESCRIPTION & CK DIGIT

20.003-1-24 042200

Address: Rock Springs Rd

Town of: Ashford

School: West Valley Central

NYS Tax & Finance School District Code:

240 - Rural res Roll Sect. 1

Parcel Acreage: 112.96

Account No. 0842

Bank Code

CNTY 19,991,024 **Estimated State Aid:**

80,000

62.00

129.032

TOWN 144,476

PROPERTY TAXPAYER'S BILL OF RIGHTS

The Total Assessed Value of this property is:

For more information, call your assessor at 716/942-6016 Town Clerk/Tax Collector Office has been moved to the

The Uniform Percentage of Value used to establish assessments in your municipality was:

The assessor estimates the Full Market Value of this property as of July 1, 2012 was:

If you feel your assessment is too high, you have the right to seek a reduction in the future. For further information, please talk to your assessor or go to www.cattco.org/real_property. Please note that the period for filing complaints on the above assessment has passed.

Value Tax Purpose Full Value Estimate Value Exemption Exemption Tax Purpose Full Value Estimate

PROPERTY TAXES		% Change From	Taxable Assessed Value or Units	Rates per \$1000	
Taxing Purpose	Total Tax Levy	Prior Year		or per Unit	Tax Amount
County Tax - 2014	1,022,579	5.0	80,000.00	13.406789	1,072.54
Medicaid	600,078	-2.0	80,000.00	7.867488	629.40
Town Tax - 2014	414,872	36.5	80,000.00	5.419489	433.56
West Valley Fire TOTAL	167,093	0.0	80,000.00	2.094571	167.57
If 65 or over, and this is your primary residence, you may be					
eligible for a Sr. Citizen exemption.	You must apply by 3/1.				

Property description(s): 40/48-05 06

Front of the building. Please use front door.

PENALTY SCHEDULE	Penalty/Interest	Amount	Total Due
Due By: 01/31/2014	0.00	2,303.07	2,303.07
02/28/2014	23.03	2,303.07	2,326.10
03/31/2014	46.06	2,303.07	2,349.13

TOTAL TAXES DUE

46.06

\$2,303.07

000349

\$2,303.07

Apply For Third Party Notification By: 11/30/2014

2,349.13

CHECK BOX [] AND RETURN ENTIRE BILL FOR RECEIPT

Bill No. 2014 TOWN & COUNTY TAXES 042200 RECEIVER'S STUB 20.003-1-24 Ashford Town of: Pay By: 01/31/2014 **Bank Code** 0.00 2.303.07 2,303.07 School: West Valley Central 02/28/2014 23.03 2,303.07 2,326.10 Property Address: Rock Springs Rd TOTAL TAXES DUE

03/31/2014

Elberson David M 4949 Main St Amherst, NY 14226



2,303.07

* For Fiscal Year 01/01/2014 to 12/31/2014

* Warrant Date 12/11/2013

Bill No. Sequence No.

000350 308

1 of 1

Page No.

MAKE CHECKS PAYABLE TO:

Patricia R Dashnaw, Tax Coll PO Box 306

West Valley, NY 14171

716-942-6016 ext 8

TO PAY IN PERSON

Ashford Community Center 9377 Route 240 West Valley Jan Tu/Th 8-5 W 5-7 Sat 9-11

Feb Tu 8-2 Th 12-5 Mar Tu 8-2 Th 12-5

Emerling Roy L 8975 Boston State Rd PO Box 204 Boston, NY 14025

SWIS S/B/L ADDRESS & LEGAL DESCRIPTION & CK DIGIT

28.004-2-27.1 042200 Address: Rohr Hill Rd Town of: Ashford

West Valley Central School:

NYS Tax & Finance School District Code:

22,000

62.00

35,484

322 - Rural vac>10 Roll Sect. 1

84.85

Parcel Acreage:

Account No.

Estimated State Aid:

Bank Code

CNTY 19,991,024

TOWN 144,476

PROPERTY TAXPAYER'S BILL OF RIGHTS

The Total Assessed Value of this property is:

The Uniform Percentage of Value used to establish assessments in your municipality was: The assessor estimates the Full Market Value of this property as of July 1, 2012 was:

If you feel your assessment is too high, you have the right to seek a reduction in the future. For further information,

on the above assessment has passed.

Town Clerk/Tax Collector Office has been moved to the

Front of the building. Please use front door.

please talk to your assessor or go to www.cattco.org/real_property. Please note that the period for filing complaints

Value Tax Purpose Full Value Estimate Value Exemption Exemption Tax Purpose Full Value Estimate

PROPERTY TAXES Taxing Purpose	Total Tax Levy	% Change From <u>Prior Year</u>	Taxable Assessed Value or Units	Rates per \$1000 or per Unit	Tax Amount
County Tax - 2014	1,022,579	5.0	22,000.00	13.406789	294.95
Medicaid	600,078	-2.0	22,000.00	7.867488	173.08
Town Tax - 2014	414,872	36.5	22,000.00	5.419489	119.23
West Valley Fire TOTAL	167,093	0.0	22,000.00	2.094571	46.08
If 65 or over, and this is your primary residence, you may be					
eligible for a Sr. Citizen exemption. You must apply by 3/1.					
For more information, call your ass	essor at 716/942-6016				

Property description(s): 52-05-06

Penaity/Interest	Amount	1 otal Due
0.00	633.34	633.34
6.33	633.34	639.67
12.67	633.34	646.01
	0.00 6.33	0.00 633.34 6.33 633.34

TOTAL TAXES DUE

\$633.34

Apply For Third Party Notification By: 11/30/2014

CHECK BOX [] AND RETURN ENTIRE BILL FOR RECEIPT

Bill No. 000350 2014 TOWN & COUNTY TAXES 042200 28.004-2-27.1 RECEIVER'S STUB Ashford Town of: Pay By: 01/31/2014 **Bank Code** 0.00 633.34 633.34 School: West Valley Central 02/28/2014 6.33 633.34 639.67 Property Address: Rohr Hill Rd TOTAL TAXES DUE 03/31/2014 633.34 646.01 12.67 \$633.34

Emerling Roy L 8975 Boston State Rd PO Box 204 Boston, NY 14025



* For Fiscal Year 01/01/2014 to 12/31/2014

* Warrant Date 12/11/2013

Bill No. Sequence No.

000351 309

Page No. 1 of 1

MAKE CHECKS PAYABLE TO:

Patricia R Dashnaw, Tax Coll

PO Box 306 West Valley, NY 14171

716-942-6016 ext 8

TO PAY IN PERSON

Ashford Community Center 9377 Route 240 West Valley Jan Tu/Th 8-5 W 5-7 Sat 9-11

Feb Tu 8-2 Th 12-5 Mar Tu 8-2 Th 12-5

Emerson Donald R Emerson Anna M 6069 Thomas Corners Rd West Valley, NY 14171

SWIS S/B/L ADDRESS & LEGAL DESCRIPTION & CK DIGIT

11.003-1-4.1 042200

Address: 6069 Thomas Corners Rd

Town of: Ashford

Griffith Institute School:

NYS Tax & Finance School District Code:

88,300

62.00

112 - Dairy farm Roll Sect. 1

Parcel Acreage: 135.50 Account No. 0191

Bank Code

Estimated State Aid:

CNTY 19,991,024

TOWN 144,476

PROPERTY TAXPAYER'S BILL OF RIGHTS

The Total Assessed Value of this property is:

The Uniform Percentage of Value used to establish assessments in your municipality was:

The assessor estimates the Full Market Value of this property as of July 1, 2012 was:

142,419 If you feel your assessment is too high, you have the right to seek a reduction in the future. For further information,

please talk to your assessor or go to www.cattco.org/real_property. Please note that the period for filing complaints on the above assessment has passed.

Exemption	<u>Value Tax Purpose</u> <u>Full Value Estimate</u>	<u>Exemption</u>	Value Tax Purpose	Full Value Estimate
Wvet C/t	7,440 COUNTY/TOWN 12,000			

PROPERTY TAXES Taxing Purpose	<u>Total Tax Levy</u>	% Change From <u>Prior Year</u>	Taxable Assessed Value or Units	Rates per \$1000 or per Unit	Tax Amount	
County Tax - 2014	1,022,579	5.0	80,860.00	13.406789	1,084.07	
Medicaid	600,078	-2.0	80,860.00	7.867488	636.17	
Town Tax - 2014	414,872	36.5	80,860.00	5.419489	438.22	
West Valley Fire TOTA	L 167,093	0.0	88,300.00	2.094571	184.95	
If 65 or over, and this is your primary residence, you may be						
eligible for a Sr. Citizen exemption. You must apply by 3/1.						
For more information, call yo	ur assessor at 716/942-6016					

MAY BE SUBJECT TO PAYMENT UNDER AG DIST LAW UNTIL 2016

Property description(s): 65/64/59 06 06

Front of the building. Please use front door.

Town Clerk/Tax Collector Office has been moved to the

PENALTY SCHEDULE	Penalty/Interest	Amount	Total Due
Due By: 01/31/2014	0.00	2,343.41	2,343.41
02/28/2014	23.43	2,343.41	2,366.84
03/31/2014	46.87	2,343.41	2,390.28

TOTAL TAXES DUE

\$2,343.41

Apply For Third Party Notification By: 11/30/2014

CHECK BOX [] AND RETURN ENTIRE BILL FOR RECEIPT

Bill No. 000351 2014 TOWN & COUNTY TAXES 042200 11.003-1-4.1 RECEIVER'S STUB Ashford Town of: Pay By: 01/31/2014 **Bank Code** 0.00 2.343.41 2,343,41 School: Griffith Institute 02/28/2014 23.43 2,343.41 2,366.84 Property Address: 6069 Thomas Corners Rd TOTAL TAXES DUE 03/31/2014 2,390.28 46.87 2,343.41 \$2,343.41

Emerson Donald R Emerson Anna M 6069 Thomas Corners Rd West Valley, NY 14171



* For Fiscal Year 01/01/2014 to 12/31/2014

* Warrant Date 12/11/2013

Bill No. Sequence No.

6.50

000352

Page No.

310 1 of 1

MAKE CHECKS PAYABLE TO:

Patricia R Dashnaw, Tax Coll PO Box 306

West Valley, NY 14171

716-942-6016 ext 8

TO PAY IN PERSON

Ashford Community Center 9377 Route 240 West Valley Jan Tu/Th 8-5 W 5-7 Sat 9-11 Feb Tu 8-2 Th 12-5 Mar Tu 8-2 Th 12-5

Emerson Donald R Emerson Anna M

6069 Thomas Corners Rd West Valley, NY 14171

SWIS S/B/L ADDRESS & LEGAL DESCRIPTION & CK DIGIT

11.003-1-27.1 042200 Address: Nys Rte 240 Town of: Ashford Griffith Institute School:

NYS Tax & Finance School District Code:

314 - Rural vac<10 Roll Sect. 1

1,600

62.00

2.581

Parcel Acreage: Account No.

Bank Code

Estimated State Aid:

CNTY 19,991,024

TOWN 144,476

PROPERTY TAXPAYER'S BILL OF RIGHTS

The Total Assessed Value of this property is:

The Uniform Percentage of Value used to establish assessments in your municipality was: The assessor estimates the Full Market Value of this property as of July 1, 2012 was:

If you feel your assessment is too high, you have the right to seek a reduction in the future. For further information, please talk to your assessor or go to www.cattco.org/real_property. Please note that the period for filing complaints

on the above assessment has passed.

Exemption	Value	Tax Purpose	Full Value Estimate	Exemption	Value	Tax Purpose	Full Value Estimate
Exchiption	v aruc	Tux Turpose	I dii value Estillate	Excliption	v aruc	Tax Turpose	Tull value Estillate

PROPERTY TAXES		% Change From	Taxable Assessed Value or Units	Rates per \$1000	
Taxing Purpose	Total Tax Levy	Prior Year		or per Unit	Tax Amount
County Tax - 2014	1,022,579	5.0	1,600.00	13.406789	21.45
Medicaid	600,078	-2.0	1,600.00	7.867488	12.59
Town Tax - 2014	414,872	36.5	1,600.00	5.419489	8.67
West Valley Fire TO	OTAL 167,093	0.0	1,600.00	2.094571	3.35
If 65 or over, and this is yo	our primary residence, you may be				
eligible for a Sr. Citizen exemption. You must apply by 3/1.					
For more information, call your assessor at 716/942-6016					
Town Clerk/Tax Collector	Office has been moved to the				

Property description(s): 59 06 06

Front of the building. Please use front door.

PENALTY SCHEDULE	renaity/interest	Amount	Total Due	TOT
Due By: 01/31/2014	0.00	46.06	46.06	TOTA
02/28/2014	0.46	46.06	46.52	
03/31/2014	0.92	46.06	46.98	

AL TAXES DUE

\$46.06

Apply For Third Party Notification By: 11/30/2014

CHECK BOX [] AND RETURN ENTIRE BILL FOR RECEIPT

Bill No. 000352 2014 TOWN & COUNTY TAXES 042200 11.003-1-27.1 RECEIVER'S STUB Ashford Town of: Pay By: 01/31/2014 **Bank Code** 0.00 46.06 46.06 School: Griffith Institute 02/28/2014 0.46 46.06 46.52 Property Address: TOTAL TAXES DUE Nys Rte 240 03/31/2014 0.92 46.06 46.98 \$46.06

Emerson Donald R Emerson Anna M 6069 Thomas Corners Rd West Valley, NY 14171



* For Fiscal Year 01/01/2014 to 12/31/2014

* Warrant Date 12/11/2013

Bill No. Sequence No.

000353

Page No.

311 1 of 1

MAKE CHECKS PAYABLE TO:

Patricia R Dashnaw, Tax Coll PO Box 306

West Valley, NY 14171 716-942-6016 ext 8

TO PAY IN PERSON

Ashford Community Center 9377 Route 240 West Valley Jan Tu/Th 8-5 W 5-7 Sat 9-11 Feb Tu 8-2 Th 12-5

Mar Tu 8-2 Th 12-5

Emerson Lyle S Emerson Sandra M 3906 Mapleton Rd

North Tonawanda, NY 14120

SWIS S/B/L ADDRESS & LEGAL DESCRIPTION & CK DIGIT

11.003-1-15.1 042200

Address: Cole Rd Town of: Ashford

Griffith Institute School:

NYS Tax & Finance School District Code:

314 - Rural vac<10 Roll Sect. 1

Parcel Acreage: Account No.

Bank Code

CNTY 19,991,024 **Estimated State Aid:**

3,800

62.00

6.129

3.44

TOWN 144,476

PROPERTY TAXPAYER'S BILL OF RIGHTS

The Total Assessed Value of this property is:

The Uniform Percentage of Value used to establish assessments in your municipality was: The assessor estimates the Full Market Value of this property as of July 1, 2012 was:

If you feel your assessment is too high, you have the right to seek a reduction in the future. For further information, please talk to your assessor or go to www.cattco.org/real_property. Please note that the period for filing complaints on the above assessment has passed.

Value Tax Purpose Full Value Estimate Value Exemption Exemption Tax Purpose Full Value Estimate

PROPERTY TAXES <u>Taxing Purpose</u>	Total Tax Levy	% Change From <u>Prior Year</u>	Taxable Assessed Value or Units	Rates per \$1000 or per Unit	Tax Amount
County Tax - 2014	1,022,579	5.0	3,800.00	13.406789	50.95
Medicaid	600,078	-2.0	3,800.00	7.867488	29.90
Town Tax - 2014	414,872	36.5	3,800.00	5.419489	20.59
West Valley Fire TOTAL	167,093	0.0	3,800.00	2.094571	7.96
If 65 or over, and this is your prin	nary residence, you may be				
aliaible for a Cr. Citizan avanutio	Way myst amply by 2/1				

eligible for a Sr. Citizen exemption. You must apply by 3/1. For more information, call your assessor at 716/942-6016 Town Clerk/Tax Collector Office has been moved to the Front of the building. Please use front door.

Property description(s): 59/6/6

PENALTY SCHEDULE	Penalty/Interest	Amount	Total Due	TOTAL TAXES DIE
Due By: 01/31/2014	0.00	109.40	109.40	TOTAL TAXES DUE
02/28/2014	1.09	109.40	110.49	
03/31/2014	2.19	109.40	111.59	

\$109.40

Apply For Third Party Notification By: 11/30/2014

CHECK BOX [] AND RETURN ENTIRE BILL FOR RECEIPT

Bill No. 000353 2014 TOWN & COUNTY TAXES 042200 11.003-1-15.1 RECEIVER'S STUB Ashford Town of: Pay By: 01/31/2014 Bank Code 0.00 109.40 109.40 Griffith Institute School: 02/28/2014 1.09 109.40 110.49 Property Address: TOTAL TAXES DUE Cole Rd 2.19 03/31/2014 109.40 111.59 \$109.40

Emerson Lyle S Emerson Sandra M 3906 Mapleton Rd North Tonawanda, NY 14120



* For Fiscal Year 01/01/2014 to 12/31/2014

* Warrant Date 12/11/2013

Bill No. Sequence No.

Page No.

000354

312 1 of 1

MAKE CHECKS PAYABLE TO:

Patricia R Dashnaw, Tax Coll PO Box 306

West Valley, NY 14171

716-942-6016 ext 8

TO PAY IN PERSON

Ashford Community Center 9377 Route 240 West Valley Jan Tu/Th 8-5 W 5-7 Sat 9-11

Feb Tu 8-2 Th 12-5 Mar Tu 8-2 Th 12-5

Emerson Scott 112 Leonard Dr Syracuse, NY 13209 SWIS S/B/L ADDRESS & LEGAL DESCRIPTION & CK DIGIT

11.003-1-3.7 042200 Address: Emerson Rd Town of: Ashford

Griffith Institute School:

NYS Tax & Finance School District Code:

2,500

62.00

4.032

314 - Rural vac<10 Roll Sect. 1

Parcel Acreage: Account No.

Bank Code

Estimated State Aid:

CNTY 19,991,024

TOWN 144,476

PROPERTY TAXPAYER'S BILL OF RIGHTS

The Total Assessed Value of this property is:

The Uniform Percentage of Value used to establish assessments in your municipality was:

The assessor estimates the Full Market Value of this property as of July 1, 2012 was:

If you feel your assessment is too high, you have the right to seek a reduction in the future. For further information, please talk to your assessor or go to www.cattco.org/real_property. Please note that the period for filing complaints

on the above assessment has passed.

Value Tax Purpose Full Value Estimate Exemption Exemption

Value

Tax Purpose

8.35

Full Value Estimate

PROPERTY TAXES Taxing Purpose	Total Tax Levy	% Change From <u>Prior Year</u>	Taxable Assessed Value or Units	Rates per \$1000 or per Unit	Tax Amount	
County Tax - 2014	1,022,579	5.0	2,500.00	13.406789	33.52	
Medicaid	600,078	-2.0	2,500.00	7.867488	19.67	
Town Tax - 2014	414,872	36.5	2,500.00	5.419489	13.55	
West Valley Fire TOTAL	167,093	0.0	2,500.00	2.094571	5.24	
If 65 or over, and this is your primary residence, you may be						
eligible for a Sr. Citizen exemption. You must apply by 3/1.						

For more information, call your assessor at 716/942-6016 Town Clerk/Tax Collector Office has been moved to the Front of the building. Please use front door.

Property description(s): 64 06 06

Penalty/Interest	<u>Amount</u>	Total Due
0.00	71.98	71.98
0.72	71.98	72.70
1.44	71.98	73.42
	0.00 0.72	0.00 71.98 0.72 71.98

TOTAL TAXES DUE

\$71.98

Apply For Third Party Notification By: 11/30/2014

Ashford

Griffith Institute

Emerson Rd

CHECK BOX [] AND RETURN ENTIRE BILL FOR RECEIPT

2014 TOWN & COUNTY TAXES RECEIVER'S STUB

03/31/2014

Pay By: 01/31/2014 0.00 71.98 02/28/2014 0.72 71.98

1.44

72.70 71.98 73.42 Bill No. 000354 042200 11.003-1-3.7

71.98 Bank Code

TOTAL TAXES DUE

\$71.98

Emerson Scott 112 Leonard Dr Syracuse, NY 13209

Town of:

School:

Property Address:



* For Fiscal Year 01/01/2014 to 12/31/2014

* Warrant Date 12/11/2013

Bill No. Sequence No.

000356 313

Page No. 1 of 1

MAKE CHECKS PAYABLE TO:

Patricia R Dashnaw, Tax Coll

PO Box 306

West Valley, NY 14171

716-942-6016 ext 8

TO PAY IN PERSON

Ashford Community Center 9377 Route 240 West Valley Jan Tu/Th 8-5 W 5-7 Sat 9-11

Feb Tu 8-2 Th 12-5

Mar Tu 8-2 Th 12-5

Engels Jane 5328 Depot St

West Valley, NY 14171

SWIS S/B/L ADDRESS & LEGAL DESCRIPTION & CK DIGIT

29.007-2-8 042200

Address: 5328 Depot St

Town of: Ashford

School: West Valley Central

NYS Tax & Finance School District Code:

56,400

62.00

90,968

210 - 1 Family Res Roll Sect. 1

Parcel Dimensions: 109.50 X 305.00

Account No.

Bank Code

Estimated State Aid:

CNTY 19,991,024

TOWN 144,476

PROPERTY TAXPAYER'S BILL OF RIGHTS

The Total Assessed Value of this property is:

The Uniform Percentage of Value used to establish assessments in your municipality was:

The assessor estimates the Full Market Value of this property as of July 1, 2012 was:

If you feel your assessment is too high, you have the right to seek a reduction in the future. For further information, please talk to your assessor or go to www.cattco.org/real_property. Please note that the period for filing complaints

on the above assessment has passed.

Value Tax Purpose Full Value Estimate Value Exemption Exemption Tax Purpose Full Value Estimate Aged C 19,740 COUNTY 31,839

PROPERTY TAXES <u>Taxing Purpose</u>	Total Tax Levy	% Change From <u>Prior Year</u>	Taxable Assessed Value or Units	Rates per \$1000 or per Unit	Tax Amount
County Tax - 2014	1,022,579	5.0	36,660.00	13.406789	491.49
Medicaid	600,078	-2.0	36,660.00	7.867488	288.42
Town Tax - 2014	414,872	36.5	56,400.00	5.419489	305.66
West Valley Fire TOTAL	167,093	0.0	56,400.00	2.094571	118.13
West Valley Light TOTAL	9,239	0.0	56,400.00	.743235	41.92
If 65 or over, and this is your pri	mary residence, you may be				

eligible for a Sr. Citizen exemption. You must apply by 3/1. For more information, call your assessor at 716/942-6016 Town Clerk/Tax Collector Office has been moved to the Front of the building. Please use front door.

Property description(s): 14 05 06

PENALTY SCHEDULE	Penalty/Interest	Amount	Total Due	TOTAL TAVES DUE
Due By: 01/31/2014	0.00	1,245.62	1,245.62	TOTAL TAXES DUE
02/28/2014	12.46	1,245.62	1,258.08	
03/31/2014	24.91	1,245.62	1,270.53	

\$1,245.62

000356

29.007-2-8

Apply For Third Party Notification By: 11/30/2014

CHECK BOX [] AND RETURN ENTIRE BILL FOR RECEIPT

West Valley Central

5328 Depot St

2014 TOWN & COUNTY TAXES RECEIVER'S STUB Ashford Town of:

Pay By: 01/31/2014 0.00 1.245.62 1,245.62 02/28/2014 12.46 1,245.62 1,258.08 03/31/2014 24.91 1,245.62 1,270.53

TOTAL TAXES DUE \$1,245.62

Bill No.

Bank Code

042200

Engels Jane 5328 Depot St West Valley, NY 14171

School:

Property Address:



* For Fiscal Year 01/01/2014 to 12/31/2014

* Warrant Date 12/11/2013

Bill No. Sequence No.

000357 314 1 of 1

Page No.

MAKE CHECKS PAYABLE TO:

Patricia R Dashnaw, Tax Coll PO Box 306

West Valley, NY 14171

716-942-6016 ext 8

TO PAY IN PERSON

Ashford Community Center 9377 Route 240 West Valley Jan Tu/Th 8-5 W 5-7 Sat 9-11 Feb Tu 8-2 Th 12-5

Mar Tu 8-2 Th 12-5

Engels Pauline 5341 Depot St

West Valley, NY 14171

SWIS S/B/L ADDRESS & LEGAL DESCRIPTION & CK DIGIT

29.011-2-9 042200 Address: 5341 Depot St Town of: Ashford

School: West Valley Central

NYS Tax & Finance School District Code:

60,200

62.00

97.097

210 - 1 Family Res Roll Sect. 1 **Parcel Dimensions:** 95.00 X 370.00

Account No.

Bank Code

Estimated State Aid:

CNTY 19,991,024

TOWN 144,476

PROPERTY TAXPAYER'S BILL OF RIGHTS

The Total Assessed Value of this property is:

The Uniform Percentage of Value used to establish assessments in your municipality was:

The assessor estimates the Full Market Value of this property as of July 1, 2012 was:

If you feel your assessment is too high, you have the right to seek a reduction in the future. For further information, please talk to your assessor or go to www.cattco.org/real_property. Please note that the period for filing complaints

on the above assessment has passed.

Town Clerk/Tax Collector Office has been moved to the

Front of the building. Please use front door.

Exemption	Value	Tax Purpose	Full Value Estimate	Exemption	Value	Tax Purpose	Full Value Estimate
Exchiption	v aruc	Tux Turpose	I dii value Estillate	Excliption	v aruc	Tax Turpose	Tull value Estillate

PROPERTY TAXES Taxing Purpose	<u>Total Tax Levy</u>	% Change From <u>Prior Year</u>	Taxable Assessed Value or Units	Rates per \$1000 or per Unit	Tax Amount
County Tax - 2014	1,022,579	5.0	60,200.00	13.406789	807.09
Medicaid	600,078	-2.0	60,200.00	7.867488	473.62
Town Tax - 2014	414,872	36.5	60,200.00	5.419489	326.25
West Valley Fire TOT	AL 167,093	0.0	60,200.00	2.094571	126.09
West Valley Light TOT	AL 9,239	0.0	60,200.00	.743235	44.74
If 65 or over, and this is your primary residence, you may be					
eligible for a Sr. Citizen exemption. You must apply by 3/1.					
For more information, call ye	our assessor at 716/942-6016				

Property description(s): 14 05 06

PENALTY SCHEDULE	Penaity/Interest	<u>Amount</u>	Total Due
Due By: 01/31/2014	0.00	1,777.79	1,777.79
02/28/2014	17.78	1,777.79	1,795.57
03/31/2014	35.56	1,777.79	1,813.35

TOTAL TAXES DUE

\$1,777.79

Apply For Third Party Notification By: 11/30/2014

CHECK BOX [] AND RETURN ENTIRE BILL FOR RECEIPT

Bill No. 2014 TOWN & COUNTY TAXES 000357 042200 RECEIVER'S STUB 29.011-2-9 Ashford Town of: Pay By: 01/31/2014 **Bank Code** 0.00 1,777.79 1,777.79 School: West Valley Central 02/28/2014 17.78 1,777.79 1,795.57 Property Address: 5341 Depot St TOTAL TAXES DUE 03/31/2014 35.56 1.777.79 1,813.35 \$1,777.79

Engels Pauline 5341 Depot St West Valley, NY 14171



* For Fiscal Year 01/01/2014 to 12/31/2014

* Warrant Date 12/11/2013

Bill No. Sequence No.

000358 315

Page No.

1 of 1

MAKE CHECKS PAYABLE TO:

Patricia R Dashnaw, Tax Coll PO Box 306

West Valley, NY 14171

716-942-6016 ext 8

TO PAY IN PERSON

Ashford Community Center 9377 Route 240 West Valley Jan Tu/Th 8-5 W 5-7 Sat 9-11

Feb Tu 8-2 Th 12-5 Mar Tu 8-2 Th 12-5

Engels Tim A Engels Frances M 9204 Route 240 West Valley, NY 14171

SWIS S/B/L ADDRESS & LEGAL DESCRIPTION & CK DIGIT

29.011-1-9 042200

Address: 9335 Nys Rte 240

Town of: Ashford

School: West Valley Central

NYS Tax & Finance School District Code:

35,000

62.00

56,452

220 - 2 Family Res Roll Sect. 1 **Parcel Dimensions:** 95.00 X 330.00

Account No.

Bank Code

Estimated State Aid:

CNTY 19,991,024

TOWN 144,476

PROPERTY TAXPAYER'S BILL OF RIGHTS

The Total Assessed Value of this property is:

For more information, call your assessor at 716/942-6016 Town Clerk/Tax Collector Office has been moved to the

The Uniform Percentage of Value used to establish assessments in your municipality was:

The assessor estimates the Full Market Value of this property as of July 1, 2012 was:

If you feel your assessment is too high, you have the right to seek a reduction in the future. For further information, please talk to your assessor or go to www.cattco.org/real_property. Please note that the period for filing complaints on the above assessment has passed.

Value Tax Purpose Full Value Estimate Value Exemption Exemption Tax Purpose Full Value Estimate

PROPERTY TAXES		% Change From	Taxable Assessed Value or Units	Rates per \$1000	
Taxing Purpose	Total Tax Levy	Prior Year		or per Unit	Tax Amount
County Tax - 2014	1,022,579	5.0	35,000.00	13.406789	469.24
Medicaid	600,078	-2.0	35,000.00	7.867488	275.36
Town Tax - 2014	414,872	36.5	35,000.00	5.419489	189.68
West Valley Fire TOTAL	167,093	0.0	35,000.00	2.094571	73.31
West Valley Light TOTAL	9,239	0.0	35,000.00	.743235	26.01
If 65 or over, and this is your pr	imary residence, you may be				
eligible for a Sr. Citizen exemp	tion. You must apply by 3/1.				

Property description(s): 22 05 06

Front of the building. Please use front door.

Penaity/Interest	Amount	<u> 1 otai Due</u>
0.00	1,033.60	1,033.60
10.34	1,033.60	1,043.94
20.67	1,033.60	1,054.27
	0.00 10.34	0.00 1,033.60 10.34 1,033.60

TOTAL TAXES DUE

\$1,033.60

Apply For Third Party Notification By: 11/30/2014

CHECK BOX [] AND RETURN ENTIRE BILL FOR RECEIPT

Bill No. 000358 2014 TOWN & COUNTY TAXES 042200 RECEIVER'S STUB 29.011-1-9 Ashford Town of: Pay By: 01/31/2014 **Bank Code** 0.00 1.033.60 1.033.60 School: West Valley Central 02/28/2014 10.34 1,033.60 1,043.94 Property Address: 9335 Nys Rte 240 TOTAL TAXES DUE 03/31/2014 20.67 1,033.60 1,054.27 \$1,033.60

Engels Tim A Engels Frances M 9204 Route 240 West Valley, NY 14171



* For Fiscal Year 01/01/2014 to 12/31/2014

* Warrant Date 12/11/2013

Bill No. Sequence No.

000359 316

Page No. 1

316 1 of 1

MAKE CHECKS PAYABLE TO:

Patricia R Dashnaw, Tax Coll PO Box 306

716-942-6016 ext 8

West Valley, NY 14171

TO PAY IN PERSON

Ashford Community Center 9377 Route 240 West Valley Jan Tu/Th 8-5 W 5-7 Sat 9-11 Feb Tu 8-2 Th 12-5 Mar Tu 8-2 Th 12-5

Engels Tim A Engels Frances 9204 Route 240 West Valley, NY 14171

SWIS S/B/L ADDRESS & LEGAL DESCRIPTION & CK DIGIT

042200 29.011-2-44 Address: 5384 School St

Town of: Ashford

School: West Valley Central

NYS Tax & Finance School District Code:

63,800

62.00

102,903

210 - 1 Family Res **Roll Sect.** 1 **Parcel Dimensions:** 121.00 X 66.00

Account No. 0712

Bank Code

Estimated State Aid:

CNTY 19,991,024

TOWN 144,476

PROPERTY TAXPAYER'S BILL OF RIGHTS

The Total Assessed Value of this property is:

The **Uniform Percentage of Value** used to establish assessments in your municipality was: The assessor estimates the **Full Market Value** of this property **as of July 1, 2012 was:**

If you feel your assessment is too high, you have the right to seek a reduction in the future. For further information, please talk to your assessor or go to www.cattco.org/real_property. Please note that the period for filing complaints

on the above assessment has passed.

For more information, call your assessor at 716/942-6016 Town Clerk/Tax Collector Office has been moved to the

<u>Exemption</u> <u>Value Tax Purpose</u> <u>Full Value Estimate</u> <u>Exemption</u> <u>Value Tax Purpose</u> <u>Full Value Estimate</u>

PROPERTY TAXES Taxing Purpose	Total Tax Levy	% Change From <u>Prior Year</u>	Taxable Assessed Value or Units	Rates per \$1000 or per Unit	Tax Amount
County Tax - 2014	1,022,579	5.0	63,800.00	13.406789	855.35
Medicaid	600,078	-2.0	63,800.00	7.867488	501.95
Town Tax - 2014	414,872	36.5	63,800.00	5.419489	345.76
West Valley Fire TOT.	AL 167,093	0.0	63,800.00	2.094571	133.63
West Valley Light TOT.	AL 9,239	0.0	63,800.00	.743235	47.42
If 65 or over, and this is your	primary residence, you may be				
eligible for a Sr. Citizen exer	nption. You must apply by 3/1.				

Property description(s): 14 05 06

Front of the building. Please use front door.

PENALTY SCHEDULE	Penalty/Interest	Amount	Total Due
Due By: 01/31/2014	0.00	1,884.11	1,884.11
02/28/2014	18.84	1,884.11	1,902.95
03/31/2014	37.68	1,884.11	1,921.79

TOTAL TAXES DUE

\$1,884.11

Apply For Third Party Notification By: 11/30/2014

Taxes paid by _____CA CH

CHECK BOX [] AND RETURN ENTIRE BILL FOR RECEIPT

Bill No. 000359 2014 TOWN & COUNTY TAXES 042200 RECEIVER'S STUB 29.011-2-44 Ashford Town of: Pay By: 01/31/2014 **Bank Code** 0.00 1.884.11 1.884.11 School: West Valley Central 02/28/2014 18.84 1,884.11 1,902.95 Property Address: 5384 School St TOTAL TAXES DUE 03/31/2014 37.68 1,884.11 1,921.79 \$1,884.11

Engels Tim A Engels Frances 9204 Route 240 West Valley, NY 14171



* For Fiscal Year 01/01/2014 to 12/31/2014

* Warrant Date 12/11/2013

Bill No. Sequence No.

8.85

000360 317

Page No.

317 1 of 1

MAKE CHECKS PAYABLE TO:

Patricia R Dashnaw, Tax Coll PO Box 306

West Valley, NY 14171 716-942-6016 ext 8

TO PAY IN PERSON

Ashford Community Center 9377 Route 240 West Valley Jan Tu/Th 8-5 W 5-7 Sat 9-11 Feb Tu 8-2 Th 12-5 Mar Tu 8-2 Th 12-5

Engels Tim Frances 9204 NYS Rte 240 West Valley, NY 14171

SWIS S/B/L ADDRESS & LEGAL DESCRIPTION & CK DIGIT

042200 29.011-2-18

Address: 9204 Nys Rte 240

Town of: Ashford

School: West Valley Central

NYS Tax & Finance School District Code:

103.000

166,129

62.00

210 - 1 Family Res Roll Sect. 1

Parcel Acreage: Account No. 0045

Bank Code

Estimated State Aid:

CNTY 19,991,024

TOWN 144,476

PROPERTY TAXPAYER'S BILL OF RIGHTS

The Total Assessed Value of this property is:

The **Uniform Percentage of Value** used to establish assessments in your municipality was: The assessor estimates the **Full Market Value** of this property **as of July 1, 2012 was:**

If you feel your assessment is too high, you have the right to seek a reduction in the future. For further information, please talk to your assessor or go to www.cattco.org/real_property. Please note that the period for filing complaints

on the above assessment has passed.

For more information, call your assessor at 716/942-6016 Town Clerk/Tax Collector Office has been moved to the

<u>Exemption</u> <u>Value Tax Purpose</u> <u>Full Value Estimate</u> <u>Exemption</u> <u>Value Tax Purpose</u> <u>Full Value Estimate</u>

PROPERTY TAXES <u>Taxing Purpose</u>	Total Tax Levy	% Change From <u>Prior Year</u>	Taxable Assessed Value or Units	Rates per \$1000 or per Unit	Tax Amount
County Tax - 2014	1,022,579	5.0	103,000.00	13.406789	1,380.90
Medicaid	600,078	-2.0	103,000.00	7.867488	810.35
Town Tax - 2014	414,872	36.5	103,000.00	5.419489	558.21
West Valley Fire TOTAL	167,093	0.0	103,000.00	2.094571	215.74
West Valley Light TOTAL	9,239	0.0	103,000.00	.743235	76.55
If 65 or over, and this is your prin	nary residence, you may be				
eligible for a Sr. Citizen exemption	on. You must apply by 3/1.				

Property description(s): 13/14 05 06

Front of the building. Please use front door.

PENALTY SCHEDULE	Penalty/Interest	Amount	Total Due
Due By: 01/31/2014	0.00	3,041.75	3,041.75
02/28/2014	30.42	3,041.75	3,072.17
03/31/2014	60.84	3,041.75	3,102.59

TOTAL TAXES DUE

\$3,041.75

Apply For Third Party Notification By: 11/30/2014

Taxes paid by _____CA CH

CHECK BOX [] AND RETURN ENTIRE BILL FOR RECEIPT

Bill No. 2014 TOWN & COUNTY TAXES 000360 042200 RECEIVER'S STUB 29.011-2-18 Ashford Town of: Pay By: 01/31/2014 **Bank Code** 0.00 3.041.75 3.041.75 School: West Valley Central 02/28/2014 30.42 3,041.75 3,072.17 Property Address: 9204 Nys Rte 240 TOTAL TAXES DUE 03/31/2014 60.84 3,041.75 3,102.59 \$3,041.75

Engels Tim Frances 9204 NYS Rte 240 West Valley, NY 14171



* For Fiscal Year 01/01/2014 to 12/31/2014

* Warrant Date 12/11/2013

Bill No. Sequence No.

000362

Page No.

MAKE CHECKS PAYABLE TO:

Patricia R Dashnaw, Tax Coll PO Box 306

West Valley, NY 14171

716-942-6016 ext 8

TO PAY IN PERSON

Ashford Community Center 9377 Route 240 West Valley Jan Tu/Th 8-5 W 5-7 Sat 9-11 Feb Tu 8-2 Th 12-5

Mar Tu 8-2 Th 12-5

Enser Richard P Enser Lori A 5426 Pinecliff Dr West Valley, NY 14171

SWIS S/B/L ADDRESS & LEGAL DESCRIPTION & CK DIGIT

29.001-1-11.4 042200 Address: 5426 Pinecliff Dr

Town of: Ashford

West Valley Central School:

NYS Tax & Finance School District Code:

113,900

62.00

183,710

210 - 1 Family Res Roll Sect. 1

Parcel Acreage: Account No.

19.58

Estimated State Aid:

Bank Code

CNTY 19,991,024

TOWN 144,476

PROPERTY TAXPAYER'S BILL OF RIGHTS

The Total Assessed Value of this property is:

The Uniform Percentage of Value used to establish assessments in your municipality was:

The assessor estimates the Full Market Value of this property as of July 1, 2012 was:

If you feel your assessment is too high, you have the right to seek a reduction in the future. For further information,

please talk to your assessor or go to www.cattco.org/real_property. Please note that the period for filing complaints

on the above assessment has passed.

eligible for a Sr. Citizen exemption. You must apply by 3/1. For more information, call your assessor at 716/942-6016 Town Clerk/Tax Collector Office has been moved to the

Value Tax Purpose Full Value Estimate Value Exemption Exemption Tax Purpose Full Value Estimate

PROPERTY TAXES Taxing Purpose	<u> </u>	Total Tax Levy	% Change From <u>Prior Year</u>	Taxable Assessed Value or Units	Rates per \$1000 or per Unit	Tax Amount
County Tax - 2014		1,022,579	5.0	113,900.00	13.406789	1,527.03
Medicaid		600,078	-2.0	113,900.00	7.867488	896.11
Town Tax - 2014		414,872	36.5	113,900.00	5.419489	617.28
West Valley Fire	TOTAL	167,093	0.0	113,900.00	2.094571	238.57
West Valley Light	TOTAL	9,239	0.0	108,205.00	.743235	80.42
If 65 or over, and this is your primary residence, you may be						

Property description(s): 22 05 06

Front of the building. Please use front door.

PENALTY SCHEDULE	Penalty/Interest	Amount	Total Due	
Due By: 01/31/2014	0.00	3,359.41	3,359.41	
02/28/2014	33.59	3,359.41	3,393.00	
03/31/2014	67.19	3,359.41	3,426.60	

TOTAL TAXES DUE

\$3,359.41

Apply For Third Party Notification By: 11/30/2014

5426 Pinecliff Dr

CHECK BOX [] AND RETURN ENTIRE BILL FOR RECEIPT

2014 TOWN & COUNTY TAXES RECEIVER'S STUB Ashford Town of: School: West Valley Central

Pay By: 01/31/2014 0.00 3.359.41 02/28/2014 33.59 3,359.41 03/31/2014 67.19 3,359.41

3.359.41 3,393.00 3,426.60

Bill No. 000362 042200 29.001-1-11.4

Bank Code

TOTAL TAXES DUE \$3,359.41

Enser Richard P Enser Lori A 5426 Pinecliff Dr West Valley, NY 14171

Property Address:



* For Fiscal Year 01/01/2014 to 12/31/2014

* Warrant Date 12/11/2013

Bill No. Sequence No.

000364 319

Page No.

1 of 1

MAKE CHECKS PAYABLE TO:

Patricia R Dashnaw, Tax Coll PO Box 306

West Valley, NY 14171

716-942-6016 ext 8

TO PAY IN PERSON

Ashford Community Center 9377 Route 240 West Valley Jan Tu/Th 8-5 W 5-7 Sat 9-11

Feb Tu 8-2 Th 12-5 Mar Tu 8-2 Th 12-5

Erie Ctv Coon Club Inc PO Box 53

East Concord, NY 14055

SWIS S/B/L ADDRESS & LEGAL DESCRIPTION & CK DIGIT

20.001-1-34.3 042200

Fox Valley Rd Address:

Town of: Ashford

School: West Valley Central

NYS Tax & Finance School District Code:

920 - Priv Hunt/Fi Roll Sect. 1

21.85

Parcel Acreage:

Account No.

Bank Code

CNTY 19,991,024 **Estimated State Aid:** 28,300

62.00

45.645

TOWN 144,476

PROPERTY TAXPAYER'S BILL OF RIGHTS

The Total Assessed Value of this property is:

The Uniform Percentage of Value used to establish assessments in your municipality was: The assessor estimates the Full Market Value of this property as of July 1, 2012 was:

If you feel your assessment is too high, you have the right to seek a reduction in the future. For further information, please talk to your assessor or go to www.cattco.org/real_property. Please note that the period for filing complaints

on the above assessment has passed.

Value Tax Purpose Full Value Estimate Value Exemption Exemption Tax Purpose Full Value Estimate

PROPERTY TAXE Taxing Purpose	<u>S</u>	Total Tax Levy	% Change From Prior Year	Taxable Assessed Value or Units	Rates per \$1000 or per Unit	Tax Amount
Tuxing Turpose		Total Tax Levy	THOI ICUI		or per cint	Tax /tmount
County Tax - 2014		1,022,579	5.0	28,300.00	13.406789	379.41
Medicaid		600,078	-2.0	28,300.00	7.867488	222.65
Town Tax - 2014		414,872	36.5	28,300.00	5.419489	153.37
West Valley Fire	TOTAL	167,093	0.0	28,300.00	2.094571	59.28
If 65 or over, and this is your primary residence, you may be						

eligible for a Sr. Citizen exemption. You must apply by 3/1. For more information, call your assessor at 716/942-6016 Town Clerk/Tax Collector Office has been moved to the Front of the building. Please use front door.

Property description(s): 49 06 06

PENALTY SCHEDULE	Penaity/Interest	Amount	<u> 1 otal Due</u>	TOTAL TA
Due By: 01/31/2014	0.00	814.71	814.71	TOTAL TA
02/28/2014	8.15	814.71	822.86	
03/31/2014	16.29	814.71	831.00	

AXES DUE

\$814.71

000364

\$814.71

042200 20.001-1-34.3

TOTAL TAXES DUE

Bill No.

Bank Code

Apply For Third Party Notification By: 11/30/2014

CHECK BOX [] AND RETURN ENTIRE BILL FOR RECEIPT

2014 TOWN & COUNTY TAXES

RECEIVER'S STUB

Pay By: 01/31/2014 0.00 814.71 814.71 02/28/2014 8.15 814.71 822.86 03/31/2014 814.71 831.00 16.29

Erie Cty Coon Club Inc PO Box 53

Town of:

School:

Property Address:

East Concord, NY 14055

Ashford

West Valley Central

Fox Valley Rd



* For Fiscal Year 01/01/2014 to 12/31/2014

* Warrant Date 12/11/2013

Bill No. Sequence No.

000366

Page No.

320 1 of 1

MAKE CHECKS PAYABLE TO:

Patricia R Dashnaw, Tax Coll

PO Box 306 West Valley, NY 14171

716-942-6016 ext 8

TO PAY IN PERSON

Ashford Community Center 9377 Route 240 West Valley Jan Tu/Th 8-5 W 5-7 Sat 9-11

Feb Tu 8-2 Th 12-5 Mar Tu 8-2 Th 12-5

Ertman Donald M Ertman Karen

5299 Chestnut Ridge Rd Unit E Orchard Park, NY 14127

SWIS S/B/L ADDRESS & LEGAL DESCRIPTION & CK DIGIT

20.002-3-9.2 042200 Address: Beech Tree Rd

Town of: Ashford

West Valley Central School:

NYS Tax & Finance School District Code:

322 - Rural vac>10 Roll Sect. 1

35.15

Parcel Acreage:

Account No. 1207

Bank Code

CNTY 19,991,024 **Estimated State Aid:**

21.500

TOWN 144,476

PROPERTY TAXPAYER'S BILL OF RIGHTS

The Total Assessed Value of this property is: The Uniform Percentage of Value used to establish assessments in your municipality was:

62.00 The assessor estimates the Full Market Value of this property as of July 1, 2012 was: 34,677

If you feel your assessment is too high, you have the right to seek a reduction in the future. For further information, please talk to your assessor or go to www.cattco.org/real_property. Please note that the period for filing complaints

on the above assessment has passed.

Town Clerk/Tax Collector Office has been moved to the

Front of the building. Please use front door.

Exemption	<u>Value</u>	Tax Purpose	Full Value Estimate	Exemption	Value	Tax Purpose	Full Value Estimate
------------------	--------------	-------------	---------------------	------------------	-------	-------------	---------------------

PROPERTY TAXES		% Change From	Taxable Assessed Value or Units	Rates per \$1000		
Taxing Purpose	Total Tax Levy	Prior Year		or per Unit	Tax Amount	
County Tax - 2014	1,022,579	5.0	21,500.00	13.406789	288.25	
Medicaid	600,078	-2.0	21,500.00	7.867488	169.15	
Town Tax - 2014	414,872	36.5	21,500.00	5.419489	116.52	
West Valley Fire TOTAL	167,093	0.0	21,500.00	2.094571	45.03	
If 65 or over, and this is your primary residence, you may be						
eligible for a Sr. Citizen exemption. You must apply by 3/1.						
For more information, call you	assessor at 716/942-6016					

Property description(s): 43 06 06

PENALTY SCHEDULE	Penaity/Interest	<u>Amount</u>	Total Due
Due By: 01/31/2014	0.00	618.95	618.95
02/28/2014	6.19	618.95	625.14
03/31/2014	12.38	618.95	631.33

TOTAL TAXES DUE

\$618.95

Apply For Third Party Notification By: 11/30/2014

CHECK BOX [] AND RETURN ENTIRE BILL FOR RECEIPT

Bill No. 000366 2014 TOWN & COUNTY TAXES 042200 20.002-3-9.2 RECEIVER'S STUB Ashford Town of: 618.95 Bank Code Pay By: 01/31/2014 0.00 618.95 School: West Valley Central 02/28/2014 6.19 618.95 625.14 Property Address: Beech Tree Rd TOTAL TAXES DUE 03/31/2014 12.38 618.95 631.33 \$618.95

Ertman Donald M Ertman Karen 5299 Chestnut Ridge Rd Unit E Orchard Park, NY 14127



* For Fiscal Year 01/01/2014 to 12/31/2014

* Warrant Date 12/11/2013

Bill No. Sequence No.

000367 321

Page No.

321 1 of 1

MAKE CHECKS PAYABLE TO:

Patricia R Dashnaw, Tax Coll PO Box 306

West Valley, NY 14171

716-942-6016 ext 8

TO PAY IN PERSON

Ashford Community Center 9377 Route 240 West Valley Jan Tu/Th 8-5 W 5-7 Sat 9-11

Feb Tu 8-2 Th 12-5 Mar Tu 8-2 Th 12-5

Evens William J Jr Evens Nancy 9421 Stady Rd West Valley, NY 14171 SWIS S/B/L ADDRESS & LEGAL DESCRIPTION & CK DIGIT

042200 29.001-1-19.4 Address: 9421 Stady Rd **Town of:** Ashford

School: West Valley Central

NYS Tax & Finance School District Code:

55,000

62.00

88,710

210 - 1 Family Res Roll Sect. 1

Parcel Acreage: 0.91 Account No. 1240

Bank Code

Estimated State Aid:

CNTY 19,991,024

TOWN 144,476

PROPERTY TAXPAYER'S BILL OF RIGHTS
The Total Assessed Value of this property is:

The Herifarms Demonstrate of this property is:

For more information, call your assessor at 716/942-6016 Town Clerk/Tax Collector Office has been moved to the

The **Uniform Percentage of Value** used to establish assessments in your municipality was:

The assessor estimates the **Full Market Value** of this property **as of July 1, 2012 was:**

If you feel your assessment is too high, you have the right to seek a reduction in the future. For further information, please talk to your assessor or go to www.cattco.org/real_property. Please note that the period for filing complaints on the above assessment has passed.

Exemption Value Tax Purpose Full Value Estimate Exemption Value Tax Purpose Full Value Estimate

PROPERTY TAXES Taxing Purpose	Total Tax Levy	% Change From Prior Year	Taxable Assessed Value or Units	Rates per \$1000 or per Unit	Tor. Amount			
<u>Taxing Purpose</u>	Total Tax Levy	rrior rear		or per Cint	Tax Amount			
County Tax - 2014	1,022,579	5.0	55,000.00	13.406789	737.37			
Medicaid	600,078	-2.0	55,000.00	7.867488	432.71			
Town Tax - 2014	414,872	36.5	55,000.00	5.419489	298.07			
School Relevy					1,543.05			
West Valley Fire TOTAL	167,093	0.0	55,000.00	2.094571	115.20			
If 65 or over, and this is your primary residence, you may be								
eligible for a Sr. Citizen exemption	eligible for a Sr. Citizen exemption. You must apply by 3/1.							

Property description(s): 30 05 06

Front of the building. Please use front door.

PENALTY SCHEDULE	Penalty/Interest	Amount	Total Due	TOTAL TAVECDIE
Due By: 01/31/2014	0.00	3,126.40	3,126.40	TOTAL TAXES DUE
02/28/2014	31.26	3,126.40	3,157.66	
03/31/2014	62.53	3,126.40	3,188.93	

\$3,126.40

Apply For Third Party Notification By: 11/30/2014

Taxes paid by _____CA CH

CHECK BOX [] AND RETURN ENTIRE BILL FOR RECEIPT

Bill No. 000367 2014 TOWN & COUNTY TAXES 042200 29.001-1-19.4 RECEIVER'S STUB Ashford Town of: Pay By: 01/31/2014 **Bank Code** 0.00 3.126.40 3.126.40 School: West Valley Central 02/28/2014 31.26 3,126.40 3,157.66 Property Address: 9421 Stady Rd TOTAL TAXES DUE 03/31/2014 62.53 3,126.40 3,188.93 \$3,126.40

Evens William J Jr Evens Nancy 9421 Stady Rd West Valley, NY 14171



* For Fiscal Year 01/01/2014 to 12/31/2014

* Warrant Date 12/11/2013

Bill No. Sequence No.

000368

Page No.

322 1 of 1

MAKE CHECKS PAYABLE TO:

Patricia R Dashnaw, Tax Coll PO Box 306

West Valley, NY 14171 716-942-6016 ext 8

TO PAY IN PERSON

Ashford Community Center 9377 Route 240 West Valley Jan Tu/Th 8-5 W 5-7 Sat 9-11 Feb Tu 8-2 Th 12-5 Mar Tu 8-2 Th 12-5

Fagnan Robert A Fagnan Mary 11417 Beech Tree Rd Springville, NY 14141

SWIS S/B/L ADDRESS & LEGAL DESCRIPTION & CK DIGIT

042200 11.001-1-11.2 Address: 11417 Watson Rd

Town of: Ashford

School: Griffith Institute

NYS Tax & Finance School District Code: 210 - 1 Family Res Roll Sect. 1

210 - 1 Family Res Parcel Acreage: 2.86

68,700

62.00

110,806

Account No. 0984

Bank Code

Estimated State Aid: CNTY 19,991,024

TOWN 144,476

PROPERTY TAXPAYER'S BILL OF RIGHTS

The Total Assessed Value of this property is:

The **Uniform Percentage of Value** used to establish assessments in your municipality was: The assessor estimates the **Full Market Value** of this property **as of July 1, 2012 was:**

If you feel your assessment is too high, you have the right to seek a reduction in the future. For further information, please talk to your assessor or go to www.cattco.org/real_property. Please note that the period for filing complaints

on the above assessment has passed.

Exemption	<u>Value</u> <u>Tax Purpose</u>	Full Value Estimate	Exemption	Value	Tax Purpose	Full Value Estimate
Cvet C/t	12,400 COUNTY/TOWN	20,000	Dvet C/t	20,61	0 COUNTY/TOW	N 33,242

PROPERTY TAXES Taxing Purpose		Total Tax Levy	% Change From <u>Prior Year</u>	Taxable Assessed Value or Units	Rates per \$1000 or per Unit	Tax Amount
County Tax - 2014		1,022,579	5.0	35,690.00	13.406789	478.49
Medicaid		600,078	-2.0	35,690.00	7.867488	280.79
Town Tax - 2014		414,872	36.5	35,690.00	5.419489	193.42
West Valley Fire	TOTAL	167,093	0.0	68,700.00	2.094571	143.90
If 65 or over, and this is	s your primary	residence, you may be				
eligible for a Sr. Citizer	n exemption.	You must apply by 3/1.				
For more information, call your assessor at 716/942-6016						
Town Clerk/Tax Collec	ctor Office has	been moved to the				

Property description(s): 60 06 06

Front of the building. Please use front door.

PENALTY SCHEDULE	Penalty/Interest	Amount	Total Due	TOTAL TA
Due By: 01/31/2014	0.00	1,096.60	1,096.60	TOTAL TA
02/28/2014	10.97	1,096.60	1,107.57	
03/31/2014	21.93	1,096.60	1,118.53	

AXES DUE \$1,096.60

Apply For Third Party Notification By: 11/30/2014

Taxes paid by _____CA CH

CHECK BOX [] AND RETURN ENTIRE BILL FOR RECEIPT

Bill No. 000368 2014 TOWN & COUNTY TAXES 042200 11.001-1-11.2 RECEIVER'S STUB Ashford Town of: 1,096.60 Bank Code Pay By: 01/31/2014 0.00 1.096.60 School: Griffith Institute 02/28/2014 10.97 1,096.60 1,107.57 Property Address: 11417 Watson Rd TOTAL TAXES DUE 03/31/2014 21.93 1,096.60 1,118.53 \$1,096.60

Fagnan Robert A Fagnan Mary 11417 Beech Tree Rd Springville, NY 14141



* For Fiscal Year 01/01/2014 to 12/31/2014

* Warrant Date 12/11/2013

Bill No. Sequence No. Page No.

000369

323 1 of 1

Roll Sect. 1

MAKE CHECKS PAYABLE TO:

Patricia R Dashnaw, Tax Coll PO Box 306

West Valley, NY 14171 716-942-6016 ext 8

TO PAY IN PERSON

Ashford Community Center 9377 Route 240 West Valley Jan Tu/Th 8-5 W 5-7 Sat 9-11 Feb Tu 8-2 Th 12-5 Mar Tu 8-2 Th 12-5

Farley Donald 27 Cobb Ave PO Box 291 Delevan, NY 14042

SWIS S/B/L ADDRESS & LEGAL DESCRIPTION & CK DIGIT

11.003-1-3.4 042200 Address: Emerson Rd Town of: Ashford Griffith Institute School:

NYS Tax & Finance School District Code:

10,600

62.00

17.097

260 - Seasonal res Parcel Acreage:

1.40

Account No.

Bank Code

Estimated State Aid:

CNTY 19,991,024

TOWN 144,476

PROPERTY TAXPAYER'S BILL OF RIGHTS

The Total Assessed Value of this property is:

Town Clerk/Tax Collector Office has been moved to the

Front of the building. Please use front door.

The Uniform Percentage of Value used to establish assessments in your municipality was:

The assessor estimates the Full Market Value of this property as of July 1, 2012 was: If you feel your assessment is too high, you have the right to seek a reduction in the future. For further information,

please talk to your assessor or go to www.cattco.org/real_property. Please note that the period for filing complaints on the above assessment has passed.

Value Tax Purpose Full Value Estimate Value Exemption Exemption Tax Purpose Full Value Estimate

PROPERTY TAXES <u>Taxing Purpose</u>	Total Tax Levy	% Change From <u>Prior Year</u>	Taxable Assessed Value or Units	Rates per \$1000 or per Unit	Tax Amount
County Tax - 2014	1,022,579	5.0	10,600.00	13.406789	142.11
Medicaid	600,078	-2.0	10,600.00	7.867488	83.40
Town Tax - 2014	414,872	36.5	10,600.00	5.419489	57.45
West Valley Fire TOT	AL 167,093	0.0	10,600.00	2.094571	22.20
If 65 or over, and this is you	r primary residence, you may be				
eligible for a Sr. Citizen exe	mption. You must apply by 3/1.				
For more information, call y	our assessor at 716/942-6016				

Property description(s): 64 06 06

PENALTY SCHEDULE	Penaity/Interest	<u>Amount</u>	Total Due
Due By: 01/31/2014	0.00	305.16	305.16
02/28/2014	3.05	305.16	308.21
03/31/2014	6.10	305.16	311.26

TOTAL TAXES DUE

\$305.16

Apply For Third Party Notification By: 11/30/2014

CHECK BOX [] AND RETURN ENTIRE BILL FOR RECEIPT

Bill No. 2014 TOWN & COUNTY TAXES 000369 042200 11.003-1-3.4 RECEIVER'S STUB Ashford Town of: Pay By: 01/31/2014 Bank Code 0.00 305.16 305.16 Griffith Institute School: 02/28/2014 3.05 305.16 308.21 Property Address: TOTAL TAXES DUE Emerson Rd 03/31/2014 305.16 311.26 6.10 \$305.16

Farley Donald 27 Cobb Ave PO Box 291 Delevan, NY 14042



* For Fiscal Year 01/01/2014 to 12/31/2014

* Warrant Date 12/11/2013

Bill No. Sequence No.

30.91

000370 324

Page No. 324

MAKE CHECKS PAYABLE TO:

Patricia R Dashnaw, Tax Coll

PO Box 306 West Valley, NY 14171

716-942-6016 ext 8

TO PAY IN PERSON

Ashford Community Center 9377 Route 240 West Valley Jan Tu/Th 8-5 W 5-7 Sat 9-11 Feb Tu 8-2 Th 12-5

Feb Tu 8-2 Th 12-5 Mar Tu 8-2 Th 12-5

Farner Henry 11000 Bond Rd West Valley, NY 14171

SWIS S/B/L ADDRESS & LEGAL DESCRIPTION & CK DIGIT

042200 10.004-1-11 Address: Bond Rd **Town of:** Ashford

School: Griffith Institute

NYS Tax & Finance School District Code:

18,000

62.00

29,032

322 - Rural vac>10 **Roll Sect.** 1

Parcel Acreage: Account No. 0158

Bank Code

Estimated State Aid:

CNTY 19,991,024

TOWN 144,476

PROPERTY TAXPAYER'S BILL OF RIGHTS

The Total Assessed Value of this property is:

Town Clerk/Tax Collector Office has been moved to the

Front of the building. Please use front door.

The Uniform Percentage of Value used to establish assessments in your municipality was:

The assessor estimates the Full Market Value of this property as of July 1, 2012 was:

If you feel your assessment is too high, you have the right to seek a reduction in the future. For further information, please talk to your assessor or go to www.cattco.org/real_property. Please note that the period for filing complaints on the above assessment has passed.

<u>Exemption</u> <u>Value</u> <u>Tax Purpose</u> <u>Full Value Estimate</u> <u>Exemption</u> <u>Value</u> <u>Tax Purpose</u> <u>Full Value Estimate</u>

PROPERTY TAXES Taxing Purpose	Total Tax Levy	% Change From <u>Prior Year</u>	Taxable Assessed Value or Units	Rates per \$1000 or per Unit	Tax Amount
County Tax - 2014	1,022,579	5.0	18,000.00	13.406789	241.32
Medicaid	600,078	-2.0	18,000.00	7.867488	141.61
Town Tax - 2014	414,872	36.5	18,000.00	5.419489	97.55
West Valley Fire TOTA	L 167,093	0.0	18,000.00	2.094571	37.70
If 65 or over, and this is your primary residence, you may be					
eligible for a Sr. Citizen exemption. You must apply by 3/1.					
For more information, call yo	ur assessor at 716/942-6016				

Property description(s): 69 06 06

Penalty/Interest	<u>Amount</u>	Total Due
0.00	518.18	518.18
5.18	518.18	523.36
10.36	518.18	528.54
	0.00 5.18	0.00 518.18 5.18 518.18

TOTAL TAXES DUE

\$518.18

Apply For Third Party Notification By: 11/30/2014

Taxes paid by _____CA CH

CHECK BOX [] AND RETURN ENTIRE BILL FOR RECEIPT

Bill No. 000370 2014 TOWN & COUNTY TAXES 042200 RECEIVER'S STUB 10.004-1-11 Ashford Town of: Pay By: 01/31/2014 **Bank Code** 0.00 518.18 518.18 Griffith Institute School: 02/28/2014 5.18 518.18 523.36 Property Address: Bond Rd TOTAL TAXES DUE 03/31/2014 10.36 528.54 518.18 \$518.18

Farner Henry 11000 Bond Rd West Valley, NY 14171



* For Fiscal Year 01/01/2014 to 12/31/2014

* Warrant Date 12/11/2013

Bill No. Sequence No.

000371

Page No.

325 1 of 1

MAKE CHECKS PAYABLE TO:

Patricia R Dashnaw, Tax Coll PO Box 306

West Valley, NY 14171

716-942-6016 ext 8

TO PAY IN PERSON

Ashford Community Center 9377 Route 240 West Valley Jan Tu/Th 8-5 W 5-7 Sat 9-11

Feb Tu 8-2 Th 12-5 Mar Tu 8-2 Th 12-5

Farner Henry 11000 Bond Rd West Valley, NY 14171

SWIS S/B/L ADDRESS & LEGAL DESCRIPTION & CK DIGIT

10.004-1-12 042200 Address: 11000 Bond Rd Town of: Ashford

Griffith Institute School:

NYS Tax & Finance School District Code:

210 - 1 Family Res Roll Sect. 1

1.90

Parcel Acreage: Account No.

Bank Code

CNTY 19,991,024 **Estimated State Aid:** 62,800

62.00

101,290

TOWN 144,476

PROPERTY TAXPAYER'S BILL OF RIGHTS

The Total Assessed Value of this property is:

The Uniform Percentage of Value used to establish assessments in your municipality was: The assessor estimates the Full Market Value of this property as of July 1, 2012 was:

If you feel your assessment is too high, you have the right to seek a reduction in the future. For further information, please talk to your assessor or go to www.cattco.org/real_property. Please note that the period for filing complaints

on the above assessment has passed.

Exemption	<u>Value</u>	Tax Purpose	Full Value Estimate	<u>Exemption</u>	<u>Value</u>	Tax Purpose	Full Value Estimate

PROPERTY TAXES		% Change From	Taxable Assessed Value or Units	Rates per \$1000		
Taxing Purpose	Total Tax Levy	Prior Year	Tunus 1155 essect Value of Chile	or per Unit	Tax Amount	
County Tax - 2014	1,022,579	5.0	62,800.00	13.406789	841.95	
Medicaid	600,078	-2.0	62,800.00	7.867488	494.08	
Town Tax - 2014	414,872	36.5	62,800.00	5.419489	340.34	
West Valley Fire	TOTAL 167,093	0.0	62,800.00	2.094571	131.54	
If 65 or over, and this is	your primary residence, you may be					
eligible for a Sr. Citizen	exemption. You must apply by 3/1.					
For more information, call your assessor at 716/942-6016						
Town Clerk/Tax Collector Office has been moved to the						
Front of the building. Pl	lease use front door.					

Property description(s): 69 06 06

PENALTY SCHEDULE	renaity/interest	Amount	<u> 10tai Due</u>
Due By: 01/31/2014	0.00	1,807.91	1,807.91
02/28/2014	18.08	1,807.91	1,825.99
03/31/2014	36.16	1,807.91	1,844.07

TOTAL TAXES DUE

\$1,807.91

Apply For Third Party Notification By: 11/30/2014

CHECK BOX [] AND RETURN ENTIRE BILL FOR RECEIPT

Bill No. 000371 2014 TOWN & COUNTY TAXES 042200 RECEIVER'S STUB 10.004-1-12 Ashford Town of: Pay By: 01/31/2014 **Bank Code** 0.00 1.807.91 1.807.91 School: Griffith Institute 02/28/2014 18.08 1,807.91 1,825.99 Property Address: 11000 Bond Rd TOTAL TAXES DUE 03/31/2014 1,807.91 1,844.07 36.16 \$1,807.91

Farner Henry 11000 Bond Rd West Valley, NY 14171



* For Fiscal Year 01/01/2014 to 12/31/2014

* Warrant Date 12/11/2013

Bill No. Sequence No. Page No.

000372

1 of 1

326

MAKE CHECKS PAYABLE TO:

Patricia R Dashnaw, Tax Coll PO Box 306

West Valley, NY 14171

716-942-6016 ext 8

TO PAY IN PERSON

Ashford Community Center 9377 Route 240 West Valley Jan Tu/Th 8-5 W 5-7 Sat 9-11

Feb Tu 8-2 Th 12-5 Mar Tu 8-2 Th 12-5

Feldman Clifford H Feldman Valerie M 5440 Pinecliff Dr West Valley, NY 14171 SWIS S/B/L ADDRESS & LEGAL DESCRIPTION & CK DIGIT

29.001-1-12.1 042200 Address: 5440 Pinecliff Dr

Town of: Ashford

West Valley Central School:

NYS Tax & Finance School District Code:

114,400

62.00

184,516

240 - Rural res Roll Sect. 1

10.17

Parcel Acreage:

Account No. 0216

Bank Code

Estimated State Aid:

CNTY 19,991,024

TOWN 144,476

PROPERTY TAXPAYER'S BILL OF RIGHTS

The Total Assessed Value of this property is:

The Uniform Percentage of Value used to establish assessments in your municipality was:

The assessor estimates the Full Market Value of this property as of July 1, 2012 was:

If you feel your assessment is too high, you have the right to seek a reduction in the future. For further information, please talk to your assessor or go to www.cattco.org/real_property. Please note that the period for filing complaints

on the above assessment has passed.

For more information, call your assessor at 716/942-6016 Town Clerk/Tax Collector Office has been moved to the

Exemption	Value	Tax Purpose	Full Value Estimate	Exemption	Value	Tax Purpose	Full Value Estimate
Exchiption	V arac	Tax Turpose	I dil Valde Estillate	Excliption	v aruc	Tax Turpose	Tull value Estillate

PROPERTY TAXES		% Change From	Taxable Assessed Value or Units	Rates per \$1000	
Taxing Purpose	Total Tax Levy	Prior Year		or per Unit	Tax Amount
County Tax - 2014	1,022,579	5.0	114,400.00	13.406789	1,533.74
Medicaid	600,078	-2.0	114,400.00	7.867488	900.04
Town Tax - 2014	414,872	36.5	114,400.00	5.419489	619.99
West Valley Fire TOTAL	167,093	0.0	114,400.00	2.094571	239.62
West Valley Light TOTAL	9,239	0.0	97,240.00	.743235	72.27
If 65 or over, and this is your p	rimary residence, you may be				
eligible for a Sr. Citizen exemp	otion. You must apply by 3/1.				

Property description(s): 22 05 06

Front of the building. Please use front door.

PENALTY SCHEDULE	Penalty/Interest	<u>Amount</u>	Total Due
Due By: 01/31/2014	0.00	3,365.66	3,365.66
02/28/2014	33.66	3,365.66	3,399.32
03/31/2014	67.31	3,365.66	3,432.97

TOTAL TAXES DUE

67.31

\$3,365.66

000372

\$3,365.66

Apply For Third Party Notification By: 11/30/2014

3,432.97

CHECK BOX [] AND RETURN ENTIRE BILL FOR RECEIPT

Bill No. 2014 TOWN & COUNTY TAXES 042200 29.001-1-12.1 RECEIVER'S STUB Ashford Town of: Pay By: 01/31/2014 **Bank Code** 0.00 3,365,66 3.365.66 School: West Valley Central 02/28/2014 33.66 3,365.66 3,399.32 Property Address: 5440 Pinecliff Dr TOTAL TAXES DUE

03/31/2014

Feldman Clifford H Feldman Valerie M 5440 Pinecliff Dr West Valley, NY 14171



3,365.66

* For Fiscal Year 01/01/2014 to 12/31/2014

* Warrant Date 12/11/2013

Bill No. Sequence No.

000373

327

Page No. 1 of 1

MAKE CHECKS PAYABLE TO:

Patricia R Dashnaw, Tax Coll PO Box 306

West Valley, NY 14171

716-942-6016 ext 8

TO PAY IN PERSON

Ashford Community Center 9377 Route 240 West Valley Jan Tu/Th 8-5 W 5-7 Sat 9-11 Feb Tu 8-2 Th 12-5

Mar Tu 8-2 Th 12-5

Feldman Daniel J Feldman Cheryl 5418 Pinecliff Dr West Valley, NY 14171

SWIS S/B/L ADDRESS & LEGAL DESCRIPTION & CK DIGIT

29.001-1-11.2 042200 Address: 5418 Pinecliff Dr

Town of: Ashford

West Valley Central School:

NYS Tax & Finance School District Code:

87,200

62.00

210 - 1 Family Res Roll Sect. 1 **Parcel Dimensions:** 251.64 X 182.40

Account No.

Bank Code

Estimated State Aid:

CNTY 19,991,024

TOWN 144,476

PROPERTY TAXPAYER'S BILL OF RIGHTS

The Total Assessed Value of this property is:

The Uniform Percentage of Value used to establish assessments in your municipality was:

The assessor estimates the Full Market Value of this property as of July 1, 2012 was:

140,645 If you feel your assessment is too high, you have the right to seek a reduction in the future. For further information, please talk to your assessor or go to www.cattco.org/real_property. Please note that the period for filing complaints

on the above assessment has passed.

Value Tax Purpose Full Value Estimate Value Exemption Exemption Tax Purpose Full Value Estimate

PROPERTY TAXE Taxing Purpose	<u>S</u>	Total Tax Levy	% Change From Prior Year	Taxable Assessed Value or Units	Rates per \$1000 or per Unit	Tax Amount
		*				
County Tax - 2014		1,022,579	5.0	87,200.00	13.406789	1,169.07
Medicaid		600,078	-2.0	87,200.00	7.867488	686.04
Town Tax - 2014		414,872	36.5	87,200.00	5.419489	472.58
West Valley Fire	TOTAL	167,093	0.0	87,200.00	2.094571	182.65
West Valley Light	TOTAL	9,239	0.0	78,480.00	.743235	58.33
If 65 or over, and this is your primary residence, you may be						

eligible for a Sr. Citizen exemption. You must apply by 3/1. For more information, call your assessor at 716/942-6016 Town Clerk/Tax Collector Office has been moved to the Front of the building. Please use front door.

Property description(s): 22 05 06

PENALTY SCHEDULE	Penalty/Interest	Amount	Total Due	TOTAL TAVECDIE
Due By: 01/31/2014	0.00	2,568.67	2,568.67	TOTAL TAXES DUE
02/28/2014	25.69	2,568.67	2,594.36	
03/31/2014	51.37	2,568.67	2,620.04	

\$2,568.67

000373

Apply For Third Party Notification By: 11/30/2014

5418 Pinecliff Dr

CHECK BOX [] AND RETURN ENTIRE BILL FOR RECEIPT

2014 TOWN & COUNTY TAXES RECEIVER'S STUB Ashford Town of: School: West Valley Central

Pay By: 01/31/2014 0.00 2,568,67 2,568.67 02/28/2014 25.69 2,568.67 2,594.36 03/31/2014 51.37 2,620.04 2,568.67

TOTAL TAXES DUE \$2,568.67

042200 29.001-1-11.2

Bill No.

Bank Code

Feldman Daniel J Feldman Chervl 5418 Pinecliff Dr West Valley, NY 14171



* For Fiscal Year 01/01/2014 to 12/31/2014

* Warrant Date 12/11/2013

Bill No. Sequence No.

000374

328

Page No. 1 of 1

MAKE CHECKS PAYABLE TO:

Patricia R Dashnaw, Tax Coll

PO Box 306

West Valley, NY 14171

716-942-6016 ext 8

TO PAY IN PERSON

Ashford Community Center 9377 Route 240 West Valley Jan Tu/Th 8-5 W 5-7 Sat 9-11

Feb Tu 8-2 Th 12-5

Mar Tu 8-2 Th 12-5

Feldman Donald J Perkins Agnes M 5462 Pinecliff Dr West Valley, NY 14171 SWIS S/B/L ADDRESS & LEGAL DESCRIPTION & CK DIGIT

20.003-2-11.1 042200

Address: 9583 Nys Rte 240

Town of: Ashford

School: West Valley Central

NYS Tax & Finance School District Code:

312 - Vac w/imprv Roll Sect. 1

36,300

62.00

58.548

Parcel Acreage: 60.05

Account No.

Estimated State Aid:

Bank Code

CNTY 19,991,024

TOWN 144,476

PROPERTY TAXPAYER'S BILL OF RIGHTS

The Total Assessed Value of this property is:

The Uniform Percentage of Value used to establish assessments in your municipality was:

The assessor estimates the Full Market Value of this property as of July 1, 2012 was:

If you feel your assessment is too high, you have the right to seek a reduction in the future. For further information, please talk to your assessor or go to www.cattco.org/real_property. Please note that the period for filing complaints on the above assessment has passed.

Value Tax Purpose Full Value Estimate Value Exemption Exemption Tax Purpose Full Value Estimate

PROPERTY TAXES <u>Taxing Purpose</u>	Total Tax Levy	% Change From <u>Prior Year</u>	Taxable Assessed Value or Units	Rates per \$1000 or per Unit	Tax Amount
County Tax - 2014	1,022,579	5.0	36,300.00	13.406789	486.67
Medicaid	600,078	-2.0	36,300.00	7.867488	285.59
Town Tax - 2014	414,872	36.5	36,300.00	5.419489	196.73
West Valley Fire TOTAL	167,093	0.0	36,300.00	2.094571	76.03
West Valley Light TOTAL	9,239	0.0	500.00	.743235	0.37
If 65 or over, and this is your prin	nary residence, you may be				

eligible for a Sr. Citizen exemption. You must apply by 3/1. For more information, call your assessor at 716/942-6016 Town Clerk/Tax Collector Office has been moved to the Front of the building. Please use front door.

Property description(s): 23 05 06

PENALTY SCHEDULE	Penalty/Interest	Amount	Total Due	TOTAL TAXES DIE
Due By: 01/31/2014	0.00	1,045.39	1,045.39	TOTAL TAXES DUE
02/28/2014	10.45	1,045.39	1,055.84	
03/31/2014	20.91	1,045.39	1,066.30	

\$1,045.39

Apply For Third Party Notification By: 11/30/2014

CHECK BOX [] AND RETURN ENTIRE BILL FOR RECEIPT

2014 TOWN & COUNTY TAXES RECEIVER'S STUB

Pay By: 01/31/2014 0.00 1.045.39 1.045.39 02/28/2014 10.45 1,045.39 1,055.84 03/31/2014 20.91 1,045.39 1,066.30

Bill No. 000374 042200 20.003-2-11.1

Bank Code

TOTAL TAXES DUE

\$1,045.39

Feldman Donald J Perkins Agnes M 5462 Pinecliff Dr West Valley, NY 14171

Town of:

School:

Property Address:

Ashford

West Valley Central

9583 Nys Rte 240



* For Fiscal Year 01/01/2014 to 12/31/2014

* Warrant Date 12/11/2013

Bill No. Sequence No.

000375 329

Page No.

1 of 1

MAKE CHECKS PAYABLE TO:

Patricia R Dashnaw, Tax Coll

PO Box 306 West Valley, NY 14171

716-942-6016 ext 8

TO PAY IN PERSON

Ashford Community Center 9377 Route 240 West Valley Jan Tu/Th 8-5 W 5-7 Sat 9-11

Feb Tu 8-2 Th 12-5 Mar Tu 8-2 Th 12-5

Feldman Donald J 5467 Pinecliff Dr West Valley, NY 14171 SWIS S/B/L ADDRESS & LEGAL DESCRIPTION & CK DIGIT

29.007-3-21 042200 Address: 5467 Pinecliff Dr

Town of: Ashford

West Valley Central School:

NYS Tax & Finance School District Code: 220 - 2 Family Res Roll Sect. 1

70,000

62.00

Parcel Dimensions: 115.00 X 74.00

Account No. 0217

Bank Code

Estimated State Aid:

CNTY 19,991,024

TOWN 144,476

PROPERTY TAXPAYER'S BILL OF RIGHTS

The Total Assessed Value of this property is:

The Uniform Percentage of Value used to establish assessments in your municipality was: The assessor estimates the Full Market Value of this property as of July 1, 2012 was:

112,903 If you feel your assessment is too high, you have the right to seek a reduction in the future. For further information, please talk to your assessor or go to www.cattco.org/real_property. Please note that the period for filing complaints

on the above assessment has passed.

Value Tax Purpose Full Value Estimate Value Exemption Exemption Tax Purpose Full Value Estimate

PROPERTY TAXES <u>Taxing Purpose</u>	Total Tax Levy	% Change From <u>Prior Year</u>	Taxable Assessed Value or Units	Rates per \$1000 or per Unit	Tax Amount	
County Tax - 2014	1,022,579	5.0	70,000.00	13.406789	938.48	
Medicaid	600,078	-2.0	70,000.00	7.867488	550.72	
Town Tax - 2014	414,872	36.5	70,000.00	5.419489	379.36	
West Valley Fire TOTAL	167,093	0.0	70,000.00	2.094571	146.62	
West Valley Light TOTAL	9,239	0.0	70,000.00	.743235	52.03	
If 65 or over, and this is your primary residence, you may be						

eligible for a Sr. Citizen exemption. You must apply by 3/1. For more information, call your assessor at 716/942-6016 Town Clerk/Tax Collector Office has been moved to the Front of the building. Please use front door.

Property description(s): 22 05 06

PENALTY SCHEDULE	Penalty/Interest	Amount	Total Due	TOTAL
Due By: 01/31/2014	0.00	2,067.21	2,067.21	TOTAL
02/28/2014	20.67	2,067.21	2,087.88	
03/31/2014	41.34	2,067.21	2,108.55	

L TAXES DUE

\$2,067.21

Apply For Third Party Notification By: 11/30/2014

CHECK BOX [] AND RETURN ENTIRE BILL FOR RECEIPT

2014 TOWN & COUNTY TAXES RECEIVER'S STUB

Pay By: 01/31/2014 0.00 2.067.21 2.067.21 02/28/2014 20.67 2,067.21 03/31/2014 41.34 2,067.21

2,087.88 2,108.55 Bill No. 000375 042200 29.007-3-21

Bank Code

TOTAL TAXES DUE

\$2,067.21

Feldman Donald J 5467 Pinecliff Dr West Valley, NY 14171

Town of:

School:

Property Address:

Ashford

West Valley Central

5467 Pinecliff Dr



* For Fiscal Year 01/01/2014 to 12/31/2014

* Warrant Date 12/11/2013

Bill No. Sequence No.

000376 330

Page No.

1 of 1

MAKE CHECKS PAYABLE TO:

Patricia R Dashnaw, Tax Coll PO Box 306

West Valley, NY 14171 716-942-6016 ext 8

TO PAY IN PERSON

Mar Tu 8-2 Th 12-5

Ashford Community Center 9377 Route 240 West Valley Jan Tu/Th 8-5 W 5-7 Sat 9-11 Feb Tu 8-2 Th 12-5

Feldman Doron Feldman Deborah 205 Viscount Dr

Williamsville, NY 14221

SWIS S/B/L ADDRESS & LEGAL DESCRIPTION & CK DIGIT

29.002-1-14 042200

Address: 5116 Roszyk Hill Rd

Town of: Ashford

School: West Valley Central

NYS Tax & Finance School District Code:

195,000

62.00

240 - Rural res Roll Sect. 1

Parcel Acreage: 150.58 Account No. 0700

Bank Code

Estimated State Aid:

CNTY 19,991,024

TOWN 144,476

PROPERTY TAXPAYER'S BILL OF RIGHTS

The Total Assessed Value of this property is:

The Uniform Percentage of Value used to establish assessments in your municipality was:

The assessor estimates the Full Market Value of this property as of July 1, 2012 was:

314,516 If you feel your assessment is too high, you have the right to seek a reduction in the future. For further information, please talk to your assessor or go to www.cattco.org/real_property. Please note that the period for filing complaints

on the above assessment has passed.

Value Tax Purpose Full Value Estimate Value Exemption Exemption Tax Purpose Full Value Estimate Ag Dist 10,576 CO/TOWN/SCH 17,058

PROPERTY TAXES <u>Taxing Purpose</u>	Total Tax Levy	% Change From <u>Prior Year</u>	Taxable Assessed Value or Units	Rates per \$1000 or per Unit	Tax Amount
County Tax - 2014	1,022,579	5.0	184,424.00	13.406789	2,472.53
Medicaid	600,078	-2.0	184,424.00	7.867488	1,450.95
Town Tax - 2014	414,872	36.5	184,424.00	5.419489	999.48
West Valley Fire TOTAL	167,093	0.0	195,000.00	2.094571	408.44
If 65 or over, and this is your pr	rimary residence, you may be				

eligible for a Sr. Citizen exemption. You must apply by 3/1. For more information, call your assessor at 716/942-6016 Town Clerk/Tax Collector Office has been moved to the Front of the building. Please use front door.

MAY BE SUBJECT TO PAYMENT UNDER AG DIST LAW UNTIL 2017

Property description(s): 05/13 05 06

PENALTY SCHEDULE	Penalty/Interest	Amount	Total Due	TOTAL T
Due By: 01/31/2014	0.00	5,331.40	5,331.40	TOTAL T
02/28/2014	53.31	5,331.40	5,384.71	
03/31/2014	106.63	5,331.40	5,438.03	

TAXES DUE

\$5,331.40

Apply For Third Party Notification By: 11/30/2014

CHECK BOX [] AND RETURN ENTIRE BILL FOR RECEIPT

2014 TOWN & COUNTY TAXES RECEIVER'S STUB

Pay By: 01/31/2014

0.00 5.331.40 02/28/2014 53.31 5,331.40 03/31/2014 106.63 5,331.40

5.331.40 5,384.71 5,438.03

Bill No. 000376 042200 29.002-1-14

Bank Code

TOTAL TAXES DUE

\$5,331.40

Feldman Doron Feldman Deborah 205 Viscount Dr Williamsville, NY 14221

Town of:

School:

Property Address:

Ashford

West Valley Central

5116 Roszyk Hill Rd



* For Fiscal Year 01/01/2014 to 12/31/2014

* Warrant Date 12/11/2013

Bill No. Sequence No.

000377 331

Page No.

1 of 1

MAKE CHECKS PAYABLE TO:

Patricia R Dashnaw, Tax Coll PO Box 306

West Valley, NY 14171

716-942-6016 ext 8

TO PAY IN PERSON

Ashford Community Center 9377 Route 240 West Valley Jan Tu/Th 8-5 W 5-7 Sat 9-11 Feb Tu 8-2 Th 12-5

Mar Tu 8-2 Th 12-5

Feldman Gary J Feldman Julie A 9657 Nys Rte 240 West Valley, NY 14171

SWIS S/B/L ADDRESS & LEGAL DESCRIPTION & CK DIGIT

20.003-2-9.1 042200

Address: 9657 Nys Rte 240

Town of: Ashford

School: West Valley Central

NYS Tax & Finance School District Code:

112 - Dairy farm Roll Sect. 1

Parcel Acreage: 125.00

Account No. 0226

Bank Code

CNTY 19,991,024 **Estimated State Aid:**

137,200

62.00

221,290

TOWN 144,476

PROPERTY TAXPAYER'S BILL OF RIGHTS

The Total Assessed Value of this property is:

The Uniform Percentage of Value used to establish assessments in your municipality was: The assessor estimates the Full Market Value of this property as of July 1, 2012 was:

If you feel your assessment is too high, you have the right to seek a reduction in the future. For further information, please talk to your assessor or go to www.cattco.org/real_property. Please note that the period for filing complaints on the above assessment has passed.

Full Value Estimate Value Full Value Estimate Exemption Value Tax Purpose Exemption Tax Purpose Ag Bldg CO/TOWN/SCH 20,000 CO/TOWN/SCH 32,258 Ag Dist Silo T/c/s 4,575 CO/TOWN/SCH 7,379

PROPERTY TAX Taxing Purpose	<u>ES</u>	Total Tax Levy	% Change From <u>Prior Year</u>	Taxable Assessed Value or Units	Rates per \$1000 or per Unit	Tax Amount
County Tax - 2014		1,022,579	5.0	112,625.00	13.406789	1,509.94
Medicaid		600,078	-2.0	112,625.00	7.867488	886.08
Town Tax - 2014		414,872	36.5	112,625.00	5.419489	610.37
West Valley Fire	TOTAL	167,093	0.0	137,200.00	2.094571	287.38
West Valley Light	TOTAL	9,239	0.0	2,600.00	.743235	1.93
If 65 or over and th	ic ic vour primo	ru rasidanaa wan may ba				

If 65 or over, and this is your primary residence, you may be eligible for a Sr. Citizen exemption. You must apply by 3/1. For more information, call your assessor at 716/942-6016 Town Clerk/Tax Collector Office has been moved to the Front of the building. Please use front door.

MAY BE SUBJECT TO PAYMENT UNDER AG DIST LAW UNTIL 2017

Property description(s): 23 05 06

PENALTY SCHEDULI	Penalty/Interest	Amount	Total Due
Due By: 01/31/2014	0.00	3,295.70	3,295.70
02/28/2014	32.96	3,295.70	3,328.66
03/31/2014	65.91	3,295.70	3,361.61

TOTAL TAXES DUE

\$3,295.70

000377

Apply For Third Party Notification By: 11/30/2014

West Valley Central

9657 Nys Rte 240

CHECK BOX [] AND RETURN ENTIRE BILL FOR RECEIPT

2014 TOWN & COUNTY TAXES RECEIVER'S STUB Ashford Town of:

Pay By: 01/31/2014 0.00 3,295,70 3,295,70 02/28/2014 32.96 3,295.70 03/31/2014 65.91 3,295.70 3,361.61

Bank Code 3,328.66

Bill No.

TOTAL TAXES DUE \$3,295.70

042200 20.003-2-9.1

Feldman Gary J Feldman Julie A 9657 Nvs Rte 240 West Valley, NY 14171

School:



* For Fiscal Year 01/01/2014 to 12/31/2014

* Warrant Date 12/11/2013

Bill No. Sequence No.

000378

Page No.

332 1 of 1

MAKE CHECKS PAYABLE TO:

Patricia R Dashnaw, Tax Coll PO Box 306

West Valley, NY 14171

716-942-6016 ext 8

TO PAY IN PERSON

Mar Tu 8-2 Th 12-5

Ashford Community Center 9377 Route 240 West Valley Jan Tu/Th 8-5 W 5-7 Sat 9-11 Feb Tu 8-2 Th 12-5

Feldman Gary J Feldman Julie A 9657 Nys Rte 240 West Valley, NY 14171

SWIS S/B/L ADDRESS & LEGAL DESCRIPTION & CK DIGIT

042200 29.002-1-16.5 Address: Nys Rte 240 Town of: Ashford

School: West Valley Central

NYS Tax & Finance School District Code:

10,100

62.00

16,290

314 - Rural vac<10 Roll Sect. 1

6.45

Parcel Acreage: Account No. 1306

Bank Code

Estimated State Aid:

CNTY 19,991,024

TOWN 144,476

PROPERTY TAXPAYER'S BILL OF RIGHTS

The Total Assessed Value of this property is:

The Uniform Percentage of Value used to establish assessments in your municipality was:

The assessor estimates the Full Market Value of this property as of July 1, 2012 was:

If you feel your assessment is too high, you have the right to seek a reduction in the future. For further information, please talk to your assessor or go to www.cattco.org/real_property. Please note that the period for filing complaints on the above assessment has passed.

Value Tax Purpose Full Value Estimate Value Exemption Exemption Tax Purpose Full Value Estimate Ag Dist 7,767 CO/TOWN/SCH 12,527

PROPERTY TAXES <u>Taxing Purpose</u>	Total Tax Levy	% Change From <u>Prior Year</u>	Taxable Assessed Value or Units	Rates per \$1000 or per Unit	Tax Amount	
County Tax - 2014	1,022,579	5.0	2,333.00	13.406789	31.28	
Medicaid	600,078	-2.0	2,333.00	7.867488	18.35	
Town Tax - 2014	414,872	36.5	2,333.00	5.419489	12.64	
West Valley Fire TOTAL	167,093	0.0	10,100.00	2.094571	21.16	
West Valley Light TOTAL	9,239	0.0	5,050.00	.743235	3.75	
If 65 or over, and this is your primary residence, you may be						

eligible for a Sr. Citizen exemption. You must apply by 3/1. For more information, call your assessor at 716/942-6016 Town Clerk/Tax Collector Office has been moved to the Front of the building. Please use front door.

MAY BE SUBJECT TO PAYMENT UNDER AG DIST LAW UNTIL 2017

Property description(s): 13 05 06

PENALTY SCHEDULE	Penaity/Interest	Amount	<u> 1 otai Due</u>	$\mathbf{T}\mathbf{\Omega}$
Due By: 01/31/2014	0.00	87.18	87.18	TO
02/28/2014	0.87	87.18	88.05	
03/31/2014	1.74	87.18	88.92	

DTAL TAXES DUE

0.00

0.87

1.74

\$87.18

Apply For Third Party Notification By: 11/30/2014

West Valley Central

Nys Rte 240

CHECK BOX [] AND RETURN ENTIRE BILL FOR RECEIPT

2014 TOWN & COUNTY TAXES RECEIVER'S STUB Ashford Town of:

Pay By: 01/31/2014

02/28/2014 03/31/2014 87.18 87.18 87.18

88.05 88.92

Bill No. 000378 042200 29.002-1-16.5

87.18 Bank Code

TOTAL TAXES DUE \$87.18

Feldman Gary J Feldman Julie A 9657 Nys Rte 240 West Valley, NY 14171

School:



* For Fiscal Year 01/01/2014 to 12/31/2014

* Warrant Date 12/11/2013

Bill No. Sequence No.

000379 333

Page No. 1 of 1

MAKE CHECKS PAYABLE TO:

Patricia R Dashnaw, Tax Coll PO Box 306

West Valley, NY 14171

716-942-6016 ext 8

TO PAY IN PERSON

Ashford Community Center 9377 Route 240 West Valley Jan Tu/Th 8-5 W 5-7 Sat 9-11 Feb Tu 8-2 Th 12-5

Mar Tu 8-2 Th 12-5

Feldman Gary J Feldman Julie A 9657 Rte 240 West Valley, NY 14171

SWIS S/B/L ADDRESS & LEGAL DESCRIPTION & CK DIGIT

29.002-1-16.16 042200 Address: Nys Rte 240 Off

Town of: Ashford

School: West Valley Central

NYS Tax & Finance School District Code:

314 - Rural vac<10 Roll Sect. 1 5.30

3,300

62.00

5.323

Parcel Acreage: Account No.

Estimated State Aid:

Bank Code

CNTY 19,991,024

TOWN 144,476

PROPERTY TAXPAYER'S BILL OF RIGHTS

The Total Assessed Value of this property is:

Town Clerk/Tax Collector Office has been moved to the

Front of the building. Please use front door.

The Uniform Percentage of Value used to establish assessments in your municipality was:

The assessor estimates the Full Market Value of this property as of July 1, 2012 was:

If you feel your assessment is too high, you have the right to seek a reduction in the future. For further information, please talk to your assessor or go to www.cattco.org/real_property. Please note that the period for filing complaints on the above assessment has passed.

Value Tax Purpose Full Value Estimate Value Exemption Exemption Tax Purpose Full Value Estimate

PROPERTY TAXE	<u>S</u>	T I.T X	% Change From	Taxable Assessed Value or Units	Rates per \$1000	TD
Taxing Purpose		Total Tax Levy	<u>Prior Year</u>		<u>or per Unit</u>	Tax Amount
County Tax - 2014		1,022,579	5.0	3,300.00	13.406789	44.24
Medicaid		600,078	-2.0	3,300.00	7.867488	25.96
Town Tax - 2014		414,872	36.5	3,300.00	5.419489	17.88
West Valley Fire	TOTAL	167,093	0.0	3,300.00	2.094571	6.91
West Valley Light	TOTAL	9,239	0.0	1,650.00	.743235	1.23
If 65 or over, and this	s is your prima	ary residence, you may be				
eligible for a Sr. Citiz	zen exemption	. You must apply by 3/1.				
For more information	n, call your ass	essor at 716/942-6016				

Property description(s): 13-5-6

PENALTY SCHEDULE	Penalty/Interest	Amount	Total Due	TOTAL TAYED DIE
Due By: 01/31/2014	0.00	96.22	96.22	TOTAL TAXES DUE
02/28/2014	0.96	96.22	97.18	
03/31/2014	1.92	96.22	98.14	

\$96.22

Apply For Third Party Notification By: 11/30/2014

CHECK BOX [] AND RETURN ENTIRE BILL FOR RECEIPT

Bill No. 000379 2014 TOWN & COUNTY TAXES 042200 29.002-1-16.16 RECEIVER'S STUB Ashford Town of: Pay By: 01/31/2014 **Bank Code** 0.00 96.22 96.22 School: West Valley Central 02/28/2014 0.96 96.22 97.18 Property Address: Nys Rte 240 Off TOTAL TAXES DUE 98.14 03/31/2014 1.92 96.22 \$96.22

Feldman Gary J Feldman Julie A 9657 Rte 240 West Valley, NY 14171



* For Fiscal Year 01/01/2014 to 12/31/2014

* Warrant Date 12/11/2013

Bill No. Sequence No.

000380 334

Page No.

1 of 1

MAKE CHECKS PAYABLE TO:

Patricia R Dashnaw, Tax Coll PO Box 306

West Valley, NY 14171

716-942-6016 ext 8

TO PAY IN PERSON

Ashford Community Center 9377 Route 240 West Valley Jan Tu/Th 8-5 W 5-7 Sat 9-11 Feb Tu 8-2 Th 12-5 Mar Tu 8-2 Th 12-5

Feldman Gary J Feldman Julie A 9657 Nys Rte 240 West Valley, NY 14171

SWIS S/B/L ADDRESS & LEGAL DESCRIPTION & CK DIGIT

29.002-1-16.20 042200 Address: Nys Rte 240 Town of: Ashford

School: West Valley Central

NYS Tax & Finance School District Code:

314 - Rural vac<10 Roll Sect. 1

9.50

Parcel Acreage: Account No.

Bank Code

CNTY 19,991,024 **Estimated State Aid:**

8,500

62.00

13,710

TOWN 144,476

PROPERTY TAXPAYER'S BILL OF RIGHTS The Total Assessed Value of this property is:

The Uniform Percentage of Value used to establish assessments in your municipality was: The assessor estimates the Full Market Value of this property as of July 1, 2012 was:

If you feel your assessment is too high, you have the right to seek a reduction in the future. For further information, please talk to your assessor or go to www.cattco.org/real_property. Please note that the period for filing complaints

on the above assessment has passed.

Exemption	**	ull Value Estimate	<u>Exemption</u>	Value	Tax Purpose	Full Value Estimate
Ag Dist	5,684 CO/TOWN/SCH	9,168				

PROPERTY TAXES Taxing Purpose	Total Tax Levy	% Change From <u>Prior Year</u>	Taxable Assessed Value or Units	Rates per \$1000 or per Unit	Tax Amount
County Tax - 2014	1,022,579	5.0	2,816.00	13.406789	37.75
Medicaid	600,078	-2.0	2,816.00	7.867488	22.15
Town Tax - 2014	414,872	36.5	2,816.00	5.419489	15.26
West Valley Fire TOTAL	167,093	0.0	8,500.00	2.094571	17.80
West Valley Light TOTAL	9,239	0.0	8,500.00	.743235	6.32
If 65 or over, and this is your pr	imary residence, you may be				

eligible for a Sr. Citizen exemption. You must apply by 3/1. For more information, call your assessor at 716/942-6016 Town Clerk/Tax Collector Office has been moved to the Front of the building. Please use front door.

MAY BE SUBJECT TO PAYMENT UNDER AG DIST LAW UNTIL 2017

Property description(s): 13,5,6

PENALTY SCHEDULE	Penalty/Interest	Amount	Total Due	TOTAL TAVECDUE
Due By: 01/31/2014	0.00	99.28	99.28	TOTAL TAXES DUE
02/28/2014	0.99	99.28	100.27	
03/31/2014	1.99	99.28	101.27	

\$99.28

Apply For Third Party Notification By: 11/30/2014

CHECK BOX [] AND RETURN ENTIRE BILL FOR RECEIPT

T	A -1.5J	20)14 TOWN & (RECEIVER'S		XES		Bill No. 042200	000380 29.002-1-16.20
Town of: School:	Ashford West Valley Central	Pay By:	01/31/2014	0.00	99.28	99.28	Bank Co	de
Property Address:	Nys Rte 240		02/28/2014 03/31/2014	0.99	99.28	100.27	TOTAL	L TAXES DUE
			03/31/2014	1.99	99.28	101.27		\$00.28

Feldman Gary J Feldman Julie A 9657 Nys Rte 240 West Valley, NY 14171



* For Fiscal Year 01/01/2014 to 12/31/2014

* Warrant Date 12/11/2013

Bill No. Sequence No.

000381 335

\$2,214.79

Page No.

1 of 1

MAKE CHECKS PAYABLE TO:

Patricia R Dashnaw, Tax Coll PO Box 306

West Valley, NY 14171

716-942-6016 ext 8

TO PAY IN PERSON

Ashford Community Center 9377 Route 240 West Valley Jan Tu/Th 8-5 W 5-7 Sat 9-11

Feb Tu 8-2 Th 12-5 Mar Tu 8-2 Th 12-5

Feldman Gerald A 9470 NYS Rte 240 West Valley, NY 14171 SWIS S/B/L ADDRESS & LEGAL DESCRIPTION & CK DIGIT

29.007-2-1 042200

Address: 9470 Nys Rte 240

Town of: Ashford

School: West Valley Central

NYS Tax & Finance School District Code:

87,800

62.00

141.613

240 - Rural res Roll Sect. 1

Parcel Acreage:

Account No. 0242

Bank Code

CNTY 19,991,024 **Estimated State Aid:**

13.87

TOWN 144,476

PROPERTY TAXPAYER'S BILL OF RIGHTS

The Total Assessed Value of this property is:

The Uniform Percentage of Value used to establish assessments in your municipality was:

The assessor estimates the Full Market Value of this property as of July 1, 2012 was:

If you feel your assessment is too high, you have the right to seek a reduction in the future. For further information, please talk to your assessor or go to www.cattco.org/real_property. Please note that the period for filing complaints

on the above assessment has passed.

Value Tax Purpose Full Value Estimate Value Exemption Exemption Tax Purpose Full Value Estimate Ag Dist 13,797 CO/TOWN/SCH 22,253

PROPERTY TAXES	<u>S</u>		% Change From	Taxable Assessed Value or Units	Rates per \$1000	
Taxing Purpose		Total Tax Levy	Prior Year		or per Unit	Tax Amount
County Tax - 2014		1,022,579	5.0	74,003.00	13.406789	992.14
Medicaid		600,078	-2.0	74,003.00	7.867488	582.22
Town Tax - 2014		414,872	36.5	74,003.00	5.419489	401.06
West Valley Fire	TOTAL	167,093	0.0	87,800.00	2.094571	183.90
West Valley Light	TOTAL	9,239	0.0	74,630.00	.743235	55.47
If 65 or over and this	is vour prima	ry residence, you may be				

If 65 or over, and this is your primary residence, you may be eligible for a Sr. Citizen exemption. You must apply by 3/1. For more information, call your assessor at 716/942-6016 Town Clerk/Tax Collector Office has been moved to the Front of the building. Please use front door.

MAY BE SUBJECT TO PAYMENT UNDER AG DIST LAW UNTIL 2017

Property description(s): 14 05 06

PENALTY SCHEDULE	Penalty/Interest	Amount	Total Due	TOTAL TAYES DIE	¢2 21 4 70
Due By: 01/31/2014	0.00	2,214.79	2,214.79	TOTAL TAXES DUE	\$2,214.79
02/28/2014	22.15	2,214.79	2,236.94		
03/31/2014	44.30	2,214.79	2,259.09		

Apply For Third Party Notification By: 11/30/2014

CHECK BOX [] AND RETURN ENTIRE BILL FOR RECEIPT

Bill No. 000381 2014 TOWN & COUNTY TAXES RECEIVER'S STUB 042200 29.007-2-1 Ashford Town of: Pay By: 01/31/2014 **Bank Code** 0.00 2,214,79 2,214,79 School: West Valley Central 02/28/2014 22.15 2,214.79 2,236.94 Property Address: 9470 Nys Rte 240 TOTAL TAXES DUE 03/31/2014 44.30 2,214.79 2.259.09

Feldman Gerald A 9470 NYS Rte 240 West Valley, NY 14171



* For Fiscal Year 01/01/2014 to 12/31/2014

* Warrant Date 12/11/2013

Bill No. Sequence No.

000382

336

1 of 1

Page No.

MAKE CHECKS PAYABLE TO:

Patricia R Dashnaw, Tax Coll PO Box 306

West Valley, NY 14171

716-942-6016 ext 8

TO PAY IN PERSON

Ashford Community Center 9377 Route 240 West Valley Jan Tu/Th 8-5 W 5-7 Sat 9-11

Feb Tu 8-2 Th 12-5 Mar Tu 8-2 Th 12-5

Feldman Lawrence D Feldman Susan E 5456 Pinecliff Dr West Valley, NY 14171 SWIS S/B/L ADDRESS & LEGAL DESCRIPTION & CK DIGIT

29.007-3-20.1 042200 Address: 5462 Pinecliff Dr

Town of: Ashford

West Valley Central School:

NYS Tax & Finance School District Code:

65,100

62.00

105,000

220 - 2 Family Res Roll Sect. 1 **Parcel Dimensions:** 108.00 X 100.00

Account No.

Estimated State Aid:

Bank Code

CNTY 19,991,024

TOWN 144,476

PROPERTY TAXPAYER'S BILL OF RIGHTS

The Total Assessed Value of this property is:

The Uniform Percentage of Value used to establish assessments in your municipality was:

The assessor estimates the Full Market Value of this property as of July 1, 2012 was:

If you feel your assessment is too high, you have the right to seek a reduction in the future. For further information, please talk to your assessor or go to www.cattco.org/real_property. Please note that the period for filing complaints on the above assessment has passed.

Value Tax Purpose Full Value Estimate Value Exemption Exemption Tax Purpose Full Value Estimate

PROPERTY TAXES <u>Taxing Purpose</u>	Total Tax Levy	% Change From <u>Prior Year</u>	Taxable Assessed Value or Units	Rates per \$1000 or per Unit	Tax Amount
County Tax - 2014	1,022,579	5.0	65,100.00	13.406789	872.78
Medicaid	600,078	-2.0	65,100.00	7.867488	512.17
Town Tax - 2014	414,872	36.5	65,100.00	5.419489	352.81
West Valley Fire TOTAL	167,093	0.0	65,100.00	2.094571	136.36
West Valley Light TOTAL	9,239	0.0	65,100.00	.743235	48.38
If 65 or over, and this is your primary	y residence, you may be				

eligible for a Sr. Citizen exemption. You must apply by 3/1. For more information, call your assessor at 716/942-6016 Town Clerk/Tax Collector Office has been moved to the Front of the building. Please use front door.

Property description(s): 22 -05

PENALTY SCHEDULE	Penalty/Interest	Amount	Total Due	TOTAL TAVECDIE
Due By: 01/31/2014	0.00	1,922.50	1,922.50	TOTAL TAXES DUE
02/28/2014	19.23	1,922.50	1,941.73	
03/31/2014	38.45	1,922.50	1,960.95	

\$1,922.50

Apply For Third Party Notification By: 11/30/2014

West Valley Central

5462 Pinecliff Dr

CHECK BOX [] AND RETURN ENTIRE BILL FOR RECEIPT

2014 TOWN & COUNTY TAXES RECEIVER'S STUB Ashford Town of:

Pay By: 01/31/2014 0.00 1.922.50 1,922.50 02/28/2014 19.23 1,922.50 1,941.73 03/31/2014 38.45 1,922.50 1,960.95

042200 29.007-3-20.1 **Bank Code** TOTAL TAXES DUE

000382

\$1,922.50

Bill No.

Feldman Lawrence D Feldman Susan E 5456 Pinecliff Dr West Valley, NY 14171

School:



* For Fiscal Year 01/01/2014 to 12/31/2014

* Warrant Date 12/11/2013

Bill No. Sequence No.

000384

337 Page No. 1 of 1

MAKE CHECKS PAYABLE TO:

Patricia R Dashnaw, Tax Coll PO Box 306

West Valley, NY 14171

716-942-6016 ext 8

TO PAY IN PERSON

Ashford Community Center 9377 Route 240 West Valley Jan Tu/Th 8-5 W 5-7 Sat 9-11

Feb Tu 8-2 Th 12-5 Mar Tu 8-2 Th 12-5

Feldman Louis E Feldman Rose M 9579 Nys Rte 240 West Valley, NY 14171 SWIS S/B/L ADDRESS & LEGAL DESCRIPTION & CK DIGIT

20.003-2-11.2 042200 Address: Nys Rte 240 Town of: Ashford

School: West Valley Central

NYS Tax & Finance School District Code:

314 - Rural vac<10 Roll Sect. 1

0.46

Parcel Acreage:

Account No.

Bank Code

CNTY 19,991,024 **Estimated State Aid:** 200

62.00

TOWN 144,476

PROPERTY TAXPAYER'S BILL OF RIGHTS

The Total Assessed Value of this property is:

For more information, call your assessor at 716/942-6016 Town Clerk/Tax Collector Office has been moved to the

The Uniform Percentage of Value used to establish assessments in your municipality was: The assessor estimates the Full Market Value of this property as of July 1, 2012 was:

323 If you feel your assessment is too high, you have the right to seek a reduction in the future. For further information, please talk to your assessor or go to www.cattco.org/real_property. Please note that the period for filing complaints on the above assessment has passed.

Value Tax Purpose Full Value Estimate Value Exemption Exemption Tax Purpose Full Value Estimate

PROPERTY TAXES		% Change From	Taxable Assessed Value or Units	Rates per \$1000	
Taxing Purpose	Total Tax Levy	Prior Year		<u>or per Unit</u>	Tax Amount
County Tax - 2014	1,022,579	5.0	200.00	13.406789	2.68
Medicaid	600,078	-2.0	200.00	7.867488	1.57
Town Tax - 2014	414,872	36.5	200.00	5.419489	1.08
West Valley Fire TOTAL	167,093	0.0	200.00	2.094571	0.42
West Valley Light TOTAL	9,239	0.0	500.00	.743235	0.37
If 65 or over, and this is your prin	nary residence, you may be				
eligible for a Sr. Citizen exemption	on. You must apply by 3/1.				

Property description(s): 23 05 06

Front of the building. Please use front door.

PENALTY SCHEDULE	Penalty/Interest	<u>Amount</u>	Total Due	
Due By: 01/31/2014	0.00	6.12	6.12	T(
02/28/2014	0.06	6.12	6.18	
03/31/2014	0.12	6.12	6.24	

OTAL TAXES DUE

\$6.12

Apply For Third Party Notification By: 11/30/2014

CHECK BOX [] AND RETURN ENTIRE BILL FOR RECEIPT

Bill No. 000384 2014 TOWN & COUNTY TAXES 042200 20.003-2-11.2 RECEIVER'S STUB Ashford Town of: 6.12 Bank Code Pay By: 01/31/2014 0.00 6.12 School: West Valley Central 02/28/2014 0.06 6.12 6.18 Property Address: TOTAL TAXES DUE Nys Rte 240 03/31/2014 6.24 0.12 6.12 \$6.12

Feldman Louis E Feldman Rose M 9579 Nys Rte 240 West Valley, NY 14171



* For Fiscal Year 01/01/2014 to 12/31/2014

* Warrant Date 12/11/2013

Bill No. Sequence No.

000385

Page No.

338 1 of 1

MAKE CHECKS PAYABLE TO:

Patricia R Dashnaw, Tax Coll PO Box 306

West Valley, NY 14171

716-942-6016 ext 8

TO PAY IN PERSON

Ashford Community Center 9377 Route 240 West Valley Jan Tu/Th 8-5 W 5-7 Sat 9-11

Feb Tu 8-2 Th 12-5 Mar Tu 8-2 Th 12-5

Feldman Louis E Feldman Rose Marie 9579 Main St West Valley, NY 14171 SWIS S/B/L ADDRESS & LEGAL DESCRIPTION & CK DIGIT

29.007-1-40 042200

Address: 9579 Nys Rte 240

Town of: Ashford

School: West Valley Central

NYS Tax & Finance School District Code:

69,000

62.00

111,290

210 - 1 Family Res Roll Sect. 1

Parcel Acreage: Account No.

Bank Code

CNTY 19,991,024 **Estimated State Aid:**

1.80

TOWN 144,476

PROPERTY TAXPAYER'S BILL OF RIGHTS

The Total Assessed Value of this property is:

The Uniform Percentage of Value used to establish assessments in your municipality was:

The assessor estimates the Full Market Value of this property as of July 1, 2012 was:

If you feel your assessment is too high, you have the right to seek a reduction in the future. For further information, please talk to your assessor or go to www.cattco.org/real_property. Please note that the period for filing complaints

on the above assessment has passed.

Town Clerk/Tax Collector Office has been moved to the

Front of the building. Please use front door.

Exemption	<u>Value</u>	Tax Purpose	Full Value Estimate	Exemption	Value	Tax Purpose	Full Value Estimate
------------------	--------------	-------------	---------------------	------------------	-------	-------------	---------------------

PROPERTY TAXES Taxing Purpose	<u>Total Tax Levy</u>	% Change From <u>Prior Year</u>	Taxable Assessed Value or Units	Rates per \$1000 or per Unit	Tax Amount		
County Tax - 2014	1,022,579	5.0	69,000.00	13.406789	925.07		
Medicaid	600,078	-2.0	69,000.00	7.867488	542.86		
Town Tax - 2014	414,872	36.5	69,000.00	5.419489	373.94		
West Valley Fire TOT	AL 167,093	0.0	69,000.00	2.094571	144.53		
West Valley Light TOT	AL 9,239	0.0	69,000.00	.743235	51.28		
If 65 or over, and this is your primary residence, you may be							
eligible for a Sr. Citizen exemption. You must apply by 3/1.							
For more information, call ye	For more information, call your assessor at 716/942-6016						

Property description(s): 23 05 06

Penaity/Interest	Amount	<u> 1 otai Due</u>
0.00	2,037.68	2,037.68
20.38	2,037.68	2,058.06
40.75	2,037.68	2,078.43
	0.00 20.38	0.00 2,037.68 20.38 2,037.68

TOTAL TAXES DUE

\$2,037.68

000385

29.007-1-40

Apply For Third Party Notification By: 11/30/2014

9579 Nys Rte 240

CHECK BOX [] AND RETURN ENTIRE BILL FOR RECEIPT

2014 TOWN & COUNTY TAXES RECEIVER'S STUB Ashford Town of: School: West Valley Central

Pay By: 01/31/2014 0.00 2.037.68 2.037.68 02/28/2014 20.38 2,037.68 2,058.06 03/31/2014 40.75 2,037.68 2,078.43

TOTAL TAXES DUE \$2,037.68

Bill No.

042200

Bank Code

Feldman Louis E Feldman Rose Marie 9579 Main St West Valley, NY 14171



* For Fiscal Year 01/01/2014 to 12/31/2014

* Warrant Date 12/11/2013

Bill No. Sequence No.

000386

339

Page No. 1 of 1

MAKE CHECKS PAYABLE TO:

Patricia R Dashnaw, Tax Coll PO Box 306

West Valley, NY 14171

716-942-6016 ext 8

TO PAY IN PERSON

Ashford Community Center 9377 Route 240 West Valley Jan Tu/Th 8-5 W 5-7 Sat 9-11

Feb Tu 8-2 Th 12-5

Mar Tu 8-2 Th 12-5

Felix Donald R 58 Mt View Ave Warsaw, NY 14569 SWIS S/B/L ADDRESS & LEGAL DESCRIPTION & CK DIGIT

29.003-1-9 042200

Address: Town Line Rd

Town of: Ashford

West Valley Central School:

NYS Tax & Finance School District Code:

322 - Rural vac>10 Roll Sect. 1

Parcel Acreage:

19.77

Account No. 0231

Bank Code

CNTY 19,991,024 **Estimated State Aid:** 20,100

62.00

32,419

TOWN 144,476

PROPERTY TAXPAYER'S BILL OF RIGHTS The Total Assessed Value of this property is:

The Uniform Percentage of Value used to establish assessments in your municipality was: The assessor estimates the Full Market Value of this property as of July 1, 2012 was:

If you feel your assessment is too high, you have the right to seek a reduction in the future. For further information, please talk to your assessor or go to www.cattco.org/real_property. Please note that the period for filing complaints on the above assessment has passed.

Value Tax Purpose Full Value Estimate Value Exemption Exemption Tax Purpose Full Value Estimate

PROPERTY TAXES		% Change From	Taxable Assessed Value or Units	Rates per \$1000	
Taxing Purpose	Total Tax Levy	Prior Year		or per Unit	Tax Amount
County Tax - 2014	1,022,579	5.0	20,100.00	13.406789	269.48
Medicaid	600,078	-2.0	20,100.00	7.867488	158.14
Town Tax - 2014	414,872	36.5	20,100.00	5.419489	108.93
West Valley Fire TOTAL	167,093	0.0	20,100.00	2.094571	42.10
If 65 or over, and this is your primar	y residence, you may be				
eligible for a Sr. Citizen exemption	Vou must apply by 3/1				

eligible for a Sr. Citizen exemption. You must apply by 3/1. For more information, call your assessor at 716/942-6016 Town Clerk/Tax Collector Office has been moved to the Front of the building. Please use front door.

Property description(s): 28 05 06

PENALTY SCHEDULE	Penalty/Interest	Amount	Total Due	TC
Due By: 01/31/2014	0.00	578.65	578.65	TC
02/28/2014	5.79	578.65	584.44	
03/31/2014	11.57	578.65	590.22	

OTAL TAXES DUE

\$578.65

000386

29.003-1-9

Apply For Third Party Notification By: 11/30/2014

West Valley Central

Town Line Rd

CHECK BOX [] AND RETURN ENTIRE BILL FOR RECEIPT

2014 TOWN & COUNTY TAXES RECEIVER'S STUB Ashford Town of:

Pay By: 01/31/2014 0.00 578.65 578.65 02/28/2014 5.79 578.65 584.44 590.22 03/31/2014 11.57 578.65

TOTAL TAXES DUE \$578.65

Bill No.

Bank Code

042200

Felix Donald R 58 Mt View Ave Warsaw, NY 14569

School:



* For Fiscal Year 01/01/2014 to 12/31/2014

* Warrant Date 12/11/2013

Bill No. Sequence No.

000387 340

Page No. 1 of 1

MAKE CHECKS PAYABLE TO:

Patricia R Dashnaw, Tax Coll PO Box 306

West Valley, NY 14171

716-942-6016 ext 8

TO PAY IN PERSON

Ashford Community Center 9377 Route 240 West Valley Jan Tu/Th 8-5 W 5-7 Sat 9-11

Feb Tu 8-2 Th 12-5 Mar Tu 8-2 Th 12-5

Felton Patricia A 8 Pinewood Dr

Orchard Park, NY 14127

SWIS S/B/L ADDRESS & LEGAL DESCRIPTION & CK DIGIT

10.004-1-3 042200 Address: 10956 Edies Rd

Town of: Ashford

Griffith Institute School:

NYS Tax & Finance School District Code:

42,800

62.00

69.032

270 - Mfg housing Roll Sect. 1 50.10

Parcel Acreage: Account No. 0232

Bank Code

Estimated State Aid:

CNTY 19,991,024

TOWN 144,476

PROPERTY TAXPAYER'S BILL OF RIGHTS

The Total Assessed Value of this property is:

The Uniform Percentage of Value used to establish assessments in your municipality was: The assessor estimates the Full Market Value of this property as of July 1, 2012 was:

If you feel your assessment is too high, you have the right to seek a reduction in the future. For further information,

please talk to your assessor or go to www.cattco.org/real_property. Please note that the period for filing complaints on the above assessment has passed.

Town Clerk/Tax Collector Office has been moved to the

Front of the building. Please use front door.

Exemption	Value Tax Purpose	Full Value Estimate	Exemption	<u>Value</u> <u>Tax Purpose</u>	Full Value Estimate
-----------	-------------------	---------------------	------------------	---------------------------------	---------------------

PROPERTY TAXES	<u>S</u>		% Change From	Taxable Assessed Value or Units	Rates per \$1000		
Taxing Purpose		Total Tax Levy	Prior Year		or per Unit	Tax Amount	
County Tax - 2014		1,022,579	5.0	42,800.00	13.406789	573.81	
Medicaid		600,078	-2.0	42,800.00	7.867488	336.73	
Town Tax - 2014		414,872	36.5	42,800.00	5.419489	231.95	
West Valley Fire	TOTAL	167,093	0.0	42,800.00	2.094571	89.65	
If 65 or over, and this is your primary residence, you may be							
eligible for a Sr. Citizen exemption. You must apply by 3/1.							
For more information	For more information, call your assessor at 716/942-6016						

Property description(s): 74 06 06

Penaity/Interest	Amount	<u> 1 otai Due</u>
0.00	1,232.14	1,232.14
12.32	1,232.14	1,244.46
24.64	1,232.14	1,256.78
	12.32	0.00 1,232.14 12.32 1,232.14

TOTAL TAXES DUE

\$1,232.14

Apply For Third Party Notification By: 11/30/2014

CHECK BOX [] AND RETURN ENTIRE BILL FOR RECEIPT

Bill No. 000387 2014 TOWN & COUNTY TAXES 042200 RECEIVER'S STUB 10.004-1-3 Ashford Town of: Pay By: 01/31/2014 **Bank Code** 0.00 1,232,14 1,232,14 School: Griffith Institute 02/28/2014 12.32 1,232.14 1,244.46 Property Address: 10956 Edies Rd TOTAL TAXES DUE 03/31/2014 24.64 1,232.14 1,256.78 \$1,232.14

Felton Patricia A 8 Pinewood Dr Orchard Park, NY 14127



* For Fiscal Year 01/01/2014 to 12/31/2014

* Warrant Date 12/11/2013

Bill No. Sequence No.

000388 341

Page No.

1 of 1

MAKE CHECKS PAYABLE TO:

Patricia R Dashnaw, Tax Coll PO Box 306

West Valley, NY 14171

716-942-6016 ext 8

TO PAY IN PERSON

Ashford Community Center 9377 Route 240 West Valley Jan Tu/Th 8-5 W 5-7 Sat 9-11

Feb Tu 8-2 Th 12-5 Mar Tu 8-2 Th 12-5

Felton Patricia A 8 Pinewood Dr

Orchard Park, NY 14127

SWIS S/B/L ADDRESS & LEGAL DESCRIPTION & CK DIGIT

10.004-1-6 042200 Address: Edies Rd Town of: Ashford

Griffith Institute School:

NYS Tax & Finance School District Code:

38,000

62.00

61.290

105 - Vac farmland Roll Sect. 1

Parcel Acreage: 55.15

Account No. 0233

Bank Code

Estimated State Aid:

CNTY 19,991,024

TOWN 144,476

PROPERTY TAXPAYER'S BILL OF RIGHTS

The Total Assessed Value of this property is:

The Uniform Percentage of Value used to establish assessments in your municipality was:

The assessor estimates the Full Market Value of this property as of July 1, 2012 was:

If you feel your assessment is too high, you have the right to seek a reduction in the future. For further information, please talk to your assessor or go to www.cattco.org/real_property. Please note that the period for filing complaints on the above assessment has passed.

Value Tax Purpose Full Value Estimate Value Exemption Exemption Tax Purpose Full Value Estimate

PROPERTY TAXES Taxing Purpose	Total Tax Levy	% Change From <u>Prior Year</u>	Taxable Assessed Value or Units	Rates per \$1000 or per Unit	Tax Amount
County Tax - 2014	1,022,579	5.0	38,000.00	13.406789	509.46
Medicaid	600,078	-2.0	38,000.00	7.867488	298.96
Town Tax - 2014	414,872	36.5	38,000.00	5.419489	205.94
West Valley Fire TOTAL	167,093	0.0	38,000.00	2.094571	79.59
If 65 or over, and this is your primar	y residence, you may be				

eligible for a Sr. Citizen exemption. You must apply by 3/1. For more information, call your assessor at 716/942-6016 Town Clerk/Tax Collector Office has been moved to the Front of the building. Please use front door.

MAY BE SUBJECT TO PAYMENT UNDER AG DIST LAW UNTIL 2016

Property description(s): 74 06 06

renaity/interest	Amount	Total Due
0.00	1,093.95	1,093.95
10.94	1,093.95	1,104.89
21.88	1,093.95	1,115.83
	0.00 10.94	10.94 1,093.95

TOTAL TAXES DUE

\$1,093.95

Apply For Third Party Notification By: 11/30/2014

CHECK BOX [] AND RETURN ENTIRE BILL FOR RECEIPT

2014 TOWN & COUNTY TAXES

RECEIVER'S STUB Pay By: 01/31/2014 0.00

1.093.95 02/28/2014 10.94 1,093.95 03/31/2014 21.88 1,093.95 1.093.95 1,104.89 1,115.83 Bill No. 000388 042200 10.004-1-6

Bank Code

TOTAL TAXES DUE

\$1,093.95

Felton Patricia A 8 Pinewood Dr Orchard Park, NY 14127

Town of:

School:

Property Address:

Ashford

Edies Rd

Griffith Institute



* For Fiscal Year 01/01/2014 to 12/31/2014

* Warrant Date 12/11/2013

Bill No. Sequence No.

000389

342

Page No. 1 of 1

Roll Sect. 1

MAKE CHECKS PAYABLE TO:

Patricia R Dashnaw, Tax Coll PO Box 306

West Valley, NY 14171

716-942-6016 ext 8

TO PAY IN PERSON

Ashford Community Center 9377 Route 240 West Valley Jan Tu/Th 8-5 W 5-7 Sat 9-11

Feb Tu 8-2 Th 12-5 Mar Tu 8-2 Th 12-5

Ferraro Joseph Ferraro Melissa

10733 Autumn View Trl West Vallely, NY 14171

SWIS S/B/L ADDRESS & LEGAL DESCRIPTION & CK DIGIT

10.004-1-60 042200

Address: 10733 Autumn View Trl

Town of: Ashford

Griffith Institute School:

NYS Tax & Finance School District Code:

65,000

62.00

104.839

210 - 1 Family Res 3.54

Parcel Acreage: Account No.

Bank Code

Estimated State Aid:

CNTY 19,991,024

TOWN 144,476

PROPERTY TAXPAYER'S BILL OF RIGHTS

The Total Assessed Value of this property is:

The Uniform Percentage of Value used to establish assessments in your municipality was:

The assessor estimates the Full Market Value of this property as of July 1, 2012 was:

If you feel your assessment is too high, you have the right to seek a reduction in the future. For further information,

please talk to your assessor or go to www.cattco.org/real_property. Please note that the period for filing complaints on the above assessment has passed.

Value Tax Purpose Full Value Estimate Value Exemption Exemption Tax Purpose Full Value Estimate

PROPERTY TAXES <u>Taxing Purpose</u>	Total Tax Levy	% Change From <u>Prior Year</u>	Taxable Assessed Value or Units	Rates per \$1000 or per Unit	Tax Amount
County Tax - 2014	1,022,579	5.0	65,000.00	13.406789	871.44
Medicaid	600,078	-2.0	65,000.00	7.867488	511.39
Town Tax - 2014	414,872	36.5	65,000.00	5.419489	352.27
West Valley Fire TOTAL	167,093	0.0	65,000.00	2.094571	136.15
If 65 or over, and this is your prin	nary residence, you may be				
-1: -:1-1- f C. C:4:	V 1 1 2/1				

eligible for a Sr. Citizen exemption. You must apply by 3/1. For more information, call your assessor at 716/942-6016 Town Clerk/Tax Collector Office has been moved to the Front of the building. Please use front door.

Property description(s): 74 06 06 AUTUMN VIEW SUB LOT 10

PENALTY SCHEDULE	Penaity/Interest	<u>Amount</u>	Total Due
Due By: 01/31/2014	0.00	1,871.25	1,871.25
02/28/2014	18.71	1,871.25	1,889.96
03/31/2014	37.43	1,871.25	1,908.68

TOTAL TAXES DUE

\$1,871.25

Apply For Third Party Notification By: 11/30/2014

CHECK BOX [] AND RETURN ENTIRE BILL FOR RECEIPT

2014 TOWN & COUNTY TAXES RECEIVER'S STUB

Pay By: 01/31/2014

02/28/2014

03/31/2014

0.00 1.871.25 18.71 1,871.25 1,871.25 37.43

1.871.25 1,889.96

1,908.68

Bill No. 000389 042200 10.004-1-60

Bank Code

TOTAL TAXES DUE

\$1,871.25

Ferraro Joseph Ferraro Melissa 10733 Autumn View Trl West Vallely, NY 14171

Town of:

School:

Property Address:

Ashford

Griffith Institute

10733 Autumn View Trl



* For Fiscal Year 01/01/2014 to 12/31/2014

* Warrant Date 12/11/2013

Bill No. Sequence No.

86.50

000390 343

Page No.

1 of 1

MAKE CHECKS PAYABLE TO:

Patricia R Dashnaw, Tax Coll PO Box 306

West Valley, NY 14171

716-942-6016 ext 8

TO PAY IN PERSON

Ashford Community Center 9377 Route 240 West Valley Jan Tu/Th 8-5 W 5-7 Sat 9-11 Feb Tu 8-2 Th 12-5

Mar Tu 8-2 Th 12-5

Feuz Donald L Feuz Kathie A 8656 Heath Rd Colden, NY 14033

SWIS S/B/L ADDRESS & LEGAL DESCRIPTION & CK DIGIT

19.001-2-4.1 042200

Address: Peters Rd & Us Rte 219

Town of: Ashford

Griffith Institute School:

NYS Tax & Finance School District Code:

105 - Vac farmland Roll Sect. 1

Parcel Acreage:

Account No. 0068

Bank Code

Estimated State Aid:

75,000

62.00

120,968

CNTY 19,991,024

TOWN 144,476

PROPERTY TAXPAYER'S BILL OF RIGHTS

The Total Assessed Value of this property is:

The Uniform Percentage of Value used to establish assessments in your municipality was: The assessor estimates the Full Market Value of this property as of July 1, 2012 was:

If you feel your assessment is too high, you have the right to seek a reduction in the future. For further information, please talk to your assessor or go to www.cattco.org/real_property. Please note that the period for filing complaints on the above assessment has passed.

Exemption	<u>Value Tax Purpose</u> <u>Full Value Estimate</u>	lue Tax Purpose Full Value Estimate
Ag Dist	27,333 CO/TOWN/SCH 44,085	

PROPERTY TAXES		% Change From	Taxable Assessed Value or Units	Rates per \$1000		
Taxing Purpose	Total Tax Levy	Prior Year		or per Unit	Tax Amount	
County Tax - 2014	1,022,579	5.0	47,667.00	13.406789	639.06	
Medicaid	600,078	-2.0	47,667.00	7.867488	375.02	
Town Tax - 2014	414,872	36.5	47,667.00	5.419489	258.33	
West Valley Fire TOTAL	167,093	0.0	75,000.00	2.094571	157.09	
If 65 or over, and this is your primary residence, you may be						
eligible for a Sr. Citizen exemption. You must apply by 3/1.						
For more information, call your assessor at 716/942-6016						

MAY BE SUBJECT TO PAYMENT UNDER AG DIST LAW UNTIL 2017

Town Clerk/Tax Collector Office has been moved to the

Front of the building. Please use front door.

Property description(s): 25 06 07

PENALTY SCHEDULE	Penalty/Interest	Amount	Total Due	TOT
Due By: 01/31/2014	0.00	1,429.50	1,429.50	TOT
02/28/2014	14.30	1,429.50	1,443.80	
03/31/2014	28.59	1,429.50	1,458.09	

TAL TAXES DUE

\$1,429.50

Apply For Third Party Notification By: 11/30/2014

CHECK BOX [] AND RETURN ENTIRE BILL FOR RECEIPT

Bill No. 000390 2014 TOWN & COUNTY TAXES 042200 19.001-2-4.1 RECEIVER'S STUB Ashford Town of: **Bank Code** Pay By: 01/31/2014 0.00 1.429.50 1,429.50 School: Griffith Institute 02/28/2014 14.30 1,429.50 1,443.80 Property Address: Peters Rd & Us Rte 219 TOTAL TAXES DUE 03/31/2014 28.59 1,429.50 1,458.09 \$1,429.50

Feuz Donald L Feuz Kathie A 8656 Heath Rd Colden, NY 14033



* For Fiscal Year 01/01/2014 to 12/31/2014

* Warrant Date 12/11/2013

Bill No. Sequence No.

2.40

000391

Page No.

344 1 of 1

MAKE CHECKS PAYABLE TO:

Patricia R Dashnaw, Tax Coll PO Box 306

West Valley, NY 14171

716-942-6016 ext 8

TO PAY IN PERSON

Ashford Community Center 9377 Route 240 West Valley Jan Tu/Th 8-5 W 5-7 Sat 9-11 Feb Tu 8-2 Th 12-5

Mar Tu 8-2 Th 12-5

Feuz Joann M 10843 Edies Rd Springville, NY 14141

SWIS S/B/L ADDRESS & LEGAL DESCRIPTION & CK DIGIT

10.004-1-4.2 042200 Address: 10843 Edies Rd

Town of: Ashford

Griffith Institute School:

NYS Tax & Finance School District Code:

210 - 1 Family Res Roll Sect. 1

Parcel Acreage: Account No.

Bank Code

Estimated State Aid:

79,100

62.00

127.581

CNTY 19,991,024

TOWN 144,476

PROPERTY TAXPAYER'S BILL OF RIGHTS

The Total Assessed Value of this property is:

The Uniform Percentage of Value used to establish assessments in your municipality was: The assessor estimates the Full Market Value of this property as of July 1, 2012 was:

If you feel your assessment is too high, you have the right to seek a reduction in the future. For further information, please talk to your assessor or go to www.cattco.org/real_property. Please note that the period for filing complaints

on the above assessment has passed.

Exemption	Value	Tax Purpose	Full Value Estimate	Exemption	Value	Tax Purpose	Full Value Estimate
Exchiption	v aruc	Tux Turpose	I dii value Estillate	Excliption	v aruc	Tax Turpose	Tull value Estillate

PROPERTY TAXES	<u>S</u>		% Change From	Taxable Assessed Value or Units	Rates per \$1000	
Taxing Purpose		Total Tax Levy	Prior Year	Tunuse Tassessed Value of Chais	or per Unit	Tax Amount
County Tax - 2014		1,022,579	5.0	79,100.00	13.406789	1,060.48
Medicaid		600,078	-2.0	79,100.00	7.867488	622.32
Town Tax - 2014		414,872	36.5	79,100.00	5.419489	428.68
West Valley Fire	TOTAL	167,093	0.0	79,100.00	2.094571	165.68
If 65 or over, and this	is your prima	ary residence, you may be				
eligible for a Sr. Citize	en exemption	. You must apply by 3/1.				
For more information, call your assessor at 716/942-6016						
Town Clerk/Tax Collector Office has been moved to the						
Front of the building.	Please use fro	ont door.				

Property description(s): 74 06 06

renaity/interest	Amount	10tai Due
0.00	2,277.16	2,277.16
22.77	2,277.16	2,299.93
45.54	2,277.16	2,322.70
	0.00 22.77	0.00 2,277.16 22.77 2,277.16

TOTAL TAXES DUE

45.54

\$2,277.16

000391

\$2,277.16

Apply For Third Party Notification By: 11/30/2014

2,322.70

CHECK BOX [] AND RETURN ENTIRE BILL FOR RECEIPT

Bill No. 2014 TOWN & COUNTY TAXES 042200 10.004-1-4.2 RECEIVER'S STUB Ashford Town of: Pay By: 01/31/2014 **Bank Code** 0.00 2,277.16 2,277.16 School: Griffith Institute 02/28/2014 22.77 2,277.16 2,299.93 Property Address: 10843 Edies Rd TOTAL TAXES DUE

03/31/2014

Feuz Joann M 10843 Edies Rd Springville, NY 14141



2.277.16

* For Fiscal Year 01/01/2014 to 12/31/2014

* Warrant Date 12/11/2013

Bill No. Sequence No. Page No.

000392

345 1 of 1

MAKE CHECKS PAYABLE TO:

Patricia R Dashnaw, Tax Coll PO Box 306

West Valley, NY 14171

716-942-6016 ext 8

TO PAY IN PERSON

Ashford Community Center 9377 Route 240 West Valley Jan Tu/Th 8-5 W 5-7 Sat 9-11 Feb Tu 8-2 Th 12-5

Mar Tu 8-2 Th 12-5

Feuz Joann M 10843 Edies Rd Springville, NY 14141

SWIS S/B/L ADDRESS & LEGAL DESCRIPTION & CK DIGIT

10.004-1-4.3 042200 Address: Edies Rd Town of: Ashford Griffith Institute School:

NYS Tax & Finance School District Code:

9,600

62.00

15,484

314 - Rural vac<10 Roll Sect. 1 Parcel Acreage: 9.70

Account No.

Bank Code

Estimated State Aid:

CNTY 19,991,024

TOWN 144,476

PROPERTY TAXPAYER'S BILL OF RIGHTS

The Total Assessed Value of this property is:

The Uniform Percentage of Value used to establish assessments in your municipality was: The assessor estimates the Full Market Value of this property as of July 1, 2012 was:

If you feel your assessment is too high, you have the right to seek a reduction in the future. For further information, please talk to your assessor or go to www.cattco.org/real_property. Please note that the period for filing complaints on the above assessment has passed.

Value Tax Purpose Full Value Estimate Value Exemption Exemption Tax Purpose Full Value Estimate

PROPERTY TAXES	m .		% Change From	Taxable Assessed Value or Units	Rates per \$1000	
Taxing Purpose	Tota	<u>l Tax Levy</u>	Prior Year		<u>or per Unit</u>	Tax Amount
County Tax - 2014		1,022,579	5.0	9,600.00	13.406789	128.71
Medicaid		600,078	-2.0	9,600.00	7.867488	75.53
Town Tax - 2014		414,872	36.5	9,600.00	5.419489	52.03
West Valley Fire	TOTAL	167,093	0.0	9,600.00	2.094571	20.11
If 65 or over, and this is your primary residence, you may be						
eligible for a Sr. Citizen exemption. You must apply by 3/1.						
For more information, call your assessor at 716/942-6016						
Town Clerk/Tax Collector Office has been moved to the						

Property description(s): 74 06 06

Front of the building. Please use front door.

PENALTY SCHEDULE	Penaity/Interest	<u>Amount</u>	<u> 1 otai Due</u>
Due By: 01/31/2014	0.00	276.38	276.38
02/28/2014	2.76	276.38	279.14
03/31/2014	5.53	276.38	281.91

TOTAL TAXES DUE

\$276.38

Apply For Third Party Notification By: 11/30/2014

CHECK BOX [] AND RETURN ENTIRE BILL FOR RECEIPT

Bill No. 000392 2014 TOWN & COUNTY TAXES 042200 10.004-1-4.3 RECEIVER'S STUB Ashford Town of: Pay By: 01/31/2014 **Bank Code** 0.00 276.38 276.38 Griffith Institute School: 02/28/2014 2.76 276.38 279.14 Property Address: Edies Rd TOTAL TAXES DUE 03/31/2014 281.91 5.53 276.38 \$276.38

Feuz Joann M 10843 Edies Rd Springville, NY 14141



* For Fiscal Year 01/01/2014 to 12/31/2014

* Warrant Date 12/11/2013

Bill No. Sequence No.

000393 346

Page No.

1 of 1

MAKE CHECKS PAYABLE TO:

Patricia R Dashnaw, Tax Coll PO Box 306

West Valley, NY 14171

716-942-6016 ext 8

TO PAY IN PERSON

Ashford Community Center 9377 Route 240 West Valley Jan Tu/Th 8-5 W 5-7 Sat 9-11 Feb Tu 8-2 Th 12-5

Mar Tu 8-2 Th 12-5

Ffranklin Keith M Franklin Michelle 11576 Watson Rd Springville, NY 14141

SWIS S/B/L ADDRESS & LEGAL DESCRIPTION & CK DIGIT

11.001-1-17.2 042200 Address: 11576 Watson Rd

Town of: Ashford Griffith Institute School:

NYS Tax & Finance School District Code:

210 - 1 Family Res Roll Sect. 1

72,900

62.00

117,581

Parcel Acreage: 4.49

Account No.

Estimated State Aid:

Bank Code

CNTY 19,991,024

TOWN 144,476

PROPERTY TAXPAYER'S BILL OF RIGHTS

The Total Assessed Value of this property is:

For more information, call your assessor at 716/942-6016 Town Clerk/Tax Collector Office has been moved to the

Front of the building. Please use front door.

The Uniform Percentage of Value used to establish assessments in your municipality was:

The assessor estimates the Full Market Value of this property as of July 1, 2012 was:

If you feel your assessment is too high, you have the right to seek a reduction in the future. For further information, please talk to your assessor or go to www.cattco.org/real_property. Please note that the period for filing complaints on the above assessment has passed.

Value Tax Purpose Full Value Estimate Value Exemption Exemption Tax Purpose Full Value Estimate

PROPERTY TAXES <u>Taxing Purpose</u>	Total Tax Levy	% Change From <u>Prior Year</u>	Taxable Assessed Value or Units	Rates per \$1000 or per Unit	Tax Amount		
County Tax - 2014	1,022,579	5.0	72,900.00	13.406789	977.35		
Medicaid	600,078	-2.0	72,900.00	7.867488	573.54		
Town Tax - 2014	414,872	36.5	72,900.00	5.419489	395.08		
West Valley Fire TOTAL	167,093	0.0	72,900.00	2.094571	152.69		
If 65 or over, and this is your primary residence, you may be							
eligible for a Sr. Citizen exemption. You must apply by 3/1.							

Property description(s): 54 06 06

PENALTY SCHEDULE	Penalty/Interest	Amount	Total Due	
Due By: 01/31/2014	0.00	2,098.66	2,098.66	
02/28/2014	20.99	2,098.66	2,119.65	
03/31/2014	41.97	2,098.66	2,140.63	

TOTAL TAXES DUE

\$2,098.66

000393

Apply For Third Party Notification By: 11/30/2014

11576 Watson Rd

CHECK BOX [] AND RETURN ENTIRE BILL FOR RECEIPT

2014 TOWN & COUNTY TAXES RECEIVER'S STUB Ashford Town of: Pay By: 01/31/2014 0.00 School: Griffith Institute

2,098.66 2.098.66 02/28/2014 20.99 2,098.66 2,119.65 03/31/2014 41.97 2,098.66 2,140.63

TOTAL TAXES DUE

042200 11.001-1-17.2

Bill No.

Bank Code

\$2,098.66

Ffranklin Keith M Franklin Michelle 11576 Watson Rd Springville, NY 14141



* For Fiscal Year 01/01/2014 to 12/31/2014

* Warrant Date 12/11/2013

Bill No. Sequence No.

000394 347

Page No. 1 of 1

MAKE CHECKS PAYABLE TO:

Patricia R Dashnaw, Tax Coll PO Box 306

West Valley, NY 14171

716-942-6016 ext 8

TO PAY IN PERSON

Ashford Community Center 9377 Route 240 West Valley Jan Tu/Th 8-5 W 5-7 Sat 9-11 Feb Tu 8-2 Th 12-5

Mar Tu 8-2 Th 12-5

Fiegel Paul J 5389 Williams St West Valley, NY 14171

SWIS S/B/L ADDRESS & LEGAL DESCRIPTION & CK DIGIT

29.007-1-17 042200 Address: 5389 Williams St

Town of: Ashford

West Valley Central School:

NYS Tax & Finance School District Code:

69,000

62.00

111,290

210 - 1 Family Res Roll Sect. 1 **Parcel Dimensions:** 159.00 X 200.00

Account No.

Bank Code

Estimated State Aid:

CNTY 19,991,024

TOWN 144,476

PROPERTY TAXPAYER'S BILL OF RIGHTS

The Total Assessed Value of this property is:

The Uniform Percentage of Value used to establish assessments in your municipality was:

The assessor estimates the Full Market Value of this property as of July 1, 2012 was:

If you feel your assessment is too high, you have the right to seek a reduction in the future. For further information, please talk to your assessor or go to www.cattco.org/real_property. Please note that the period for filing complaints on the above assessment has passed.

Value Tax Purpose Full Value Estimate Value Exemption Exemption Tax Purpose Full Value Estimate Cvet C/t 12,400 COUNTY/TOWN 20,000

PROPERTY TAXES Taxing Purpose	<u>S</u>	Total Tax Levy	% Change From <u>Prior Year</u>	Taxable Assessed Value or Units	Rates per \$1000 or per Unit	Tax Amount
County Tax - 2014		1,022,579	5.0	56,600.00	13.406789	758.82
Medicaid		600,078	-2.0	56,600.00	7.867488	445.30
Town Tax - 2014		414,872	36.5	56,600.00	5.419489	306.74
West Valley Fire	TOTAL	167,093	0.0	69,000.00	2.094571	144.53
West Valley Light	TOTAL	9,239	0.0	69,000.00	.743235	51.28
If 65 or over and this	ie vour prima	ary residence, you may be				

If 65 or over, and this is your primary residence, you may be eligible for a Sr. Citizen exemption. You must apply by 3/1. For more information, call your assessor at 716/942-6016 Town Clerk/Tax Collector Office has been moved to the Front of the building. Please use front door.

Property description(s): 15 05 06

PENALTY SCHEDULE	Penalty/Interest	Amount	Total Due	TOTAL TAXES DIE
Due By: 01/31/2014	0.00	1,706.67	1,706.67	TOTAL TAXES DUE
02/28/2014	17.07	1,706.67	1,723.74	
03/31/2014	34.13	1,706.67	1,740.80	

\$1,706.67

000394

29.007-1-17

Bill No.

042200

Bank Code

Apply For Third Party Notification By: 11/30/2014

CHECK BOX [] AND RETURN ENTIRE BILL FOR RECEIPT

2014 TOWN & COUNTY TAXES RECEIVER'S STUB Ashford Town of: Pay By: 01/31/2014 0.00 1,706.67 1,706.67 School: West Valley Central Property Address: 5389 Williams St

Fiegel Paul J 5389 Williams St West Valley, NY 14171

02/28/2014 17.07 1,706.67 1,723.74 TOTAL TAXES DUE 03/31/2014 34.13 1,706.67 1,740.80 \$1,706.67

* For Fiscal Year 01/01/2014 to 12/31/2014

* Warrant Date 12/11/2013

Bill No. Sequence No. Page No. 000396 348

348 1 of 1

MAKE CHECKS PAYABLE TO:

Patricia R Dashnaw, Tax Coll

PO Box 306 West Valley, NY 14171

716-942-6016 ext 8

TO PAY IN PERSON

Ashford Community Center 9377 Route 240 West Valley Jan Tu/Th 8-5 W 5-7 Sat 9-11

Feb Tu 8-2 Th 12-5 Mar Tu 8-2 Th 12-5

Fino David 2371 Main Rd Corfu, NY 14036 SWIS S/B/L ADDRESS & LEGAL DESCRIPTION & CK DIGIT

042200 29.002-1-4 Address: Depot St **Town of:** Ashford

School: West Valley Central

NYS Tax & Finance School District Code:

314 - Rural vac<10 **Roll Sect.** 1

1.20

Parcel Acreage: Account No. 0209

Bank Code

Estimated State Aid: CNTY

1.300

62.00

2,097

CNTY 19,991,024 TOWN 144,476

PROPERTY TAXPAYER'S BILL OF RIGHTS

The Total Assessed Value of this property is:

The **Uniform Percentage of Value** used to establish assessments in your municipality was:

The assessor estimates the **Full Market Value** of this property **as of July 1, 2012 was:**

If you feel your assessment is too high, you have the right to seek a reduction in the future. For further information, please talk to your assessor or go to www.cattco.org/real_property. Please note that the period for filing complaints

on the above assessment has passed.

<u>Exemption</u> <u>Value Tax Purpose</u> <u>Full Value Estimate</u> <u>Exemption</u> <u>Value Tax Purpose</u> <u>Full Value Estimate</u>

PROPERTY TAXES	T-4-1 T	T	% Change From	Taxable Assessed Value or Units	Rates per \$1000	T A
Taxing Purpose	<u> 10tai 1</u>	'ax Levy	Prior Year		<u>or per Unit</u>	Tax Amount
County Tax - 2014	1	,022,579	5.0	1,300.00	13.406789	17.43
Medicaid		600,078	-2.0	1,300.00	7.867488	10.23
Town Tax - 2014		414,872	36.5	1,300.00	5.419489	7.05
West Valley Fire TC	OTAL	167,093	0.0	1,300.00	2.094571	2.72
If 65 or over, and this is yo	our primary residence	e, you may be				
eligible for a Sr. Citizen ex	xemption. You must	apply by 3/1.				
For more information, call	l your assessor at 716	/942-6016				

Property description(s): 14 05 06 NRF

Town Clerk/Tax Collector Office has been moved to the

Front of the building. Please use front door.

<u>ue</u>
7.43
7.80
8.18
7.

TOTAL TAXES DUE

\$37.43

Apply For Third Party Notification By: 11/30/2014

Taxes paid by _____CA CF

CHECK BOX [] AND RETURN ENTIRE BILL FOR RECEIPT

Bill No. 2014 TOWN & COUNTY TAXES 000396 042200 RECEIVER'S STUB 29.002-1-4 Ashford Town of: Pay By: 01/31/2014 **Bank Code** 0.00 37.43 37.43 School: West Valley Central 02/28/2014 0.37 37.43 37.80 Property Address: TOTAL TAXES DUE Depot St 03/31/2014 0.75 37.43 38.18 \$37.43

Fino David 2371 Main Rd Corfu, NY 14036



* For Fiscal Year 01/01/2014 to 12/31/2014

* Warrant Date 12/11/2013

Bill No. Sequence No.

1.80

000400

Page No.

349 1 of 1

MAKE CHECKS PAYABLE TO:

Patricia R Dashnaw, Tax Coll PO Box 306

West Valley, NY 14171

716-942-6016 ext 8

TO PAY IN PERSON

Ashford Community Center 9377 Route 240 West Valley Jan Tu/Th 8-5 W 5-7 Sat 9-11 Feb Tu 8-2 Th 12-5

Mar Tu 8-2 Th 12-5

Fisher Janice A PO Box 285 Machias, NY 14101

SWIS S/B/L ADDRESS & LEGAL DESCRIPTION & CK DIGIT

042200 20.003-1-10.5

Address: 5954 Fox Valley Rd

Town of: Ashford

School: West Valley Central

NYS Tax & Finance School District Code:

270 - Mfg housing Roll Sect. 1

Parcel Acreage:

Account No. 1630

Bank Code

Estimated State Aid: CNTY

15.300

62.00

24,677

CNTY 19,991,024

TOWN 144,476

PROPERTY TAXPAYER'S BILL OF RIGHTS

The Total Assessed Value of this property is:

The **Uniform Percentage of Value** used to establish assessments in your municipality was: The assessor estimates the **Full Market Value** of this property **as of July 1, 2012 was:**

If you feel your assessment is too high, you have the right to seek a reduction in the future. For further information, please talk to your assessor or go to www.cattco.org/real_property. Please note that the period for filing complaints

on the above assessment has passed.

Exemption	Value	Tax Purpose	Full Value Estimate	Exemption	Value	Tax Purpose	Full Value Estimate
Exchiption	v aruc	Tux Turpose	I dii value Estillate	Excliption	v aruc	Tax Turpose	Tull value Estillate

	% Change From	Taxable Assessed Value or Units	Rates per \$1000	
Total Tax Levy	Prior Year		or per Unit	Tax Amount
1,022,579	5.0	15,300.00	13.406789	205.12
600,078	-2.0	15,300.00	7.867488	120.37
414,872	36.5	15,300.00	5.419489	82.92
nary residence, you may be				
on. You must apply by 3/1.				
ssessor at 716/942-6016				
has been moved to the				
front door.				
	1,022,579 600,078 414,872 mary residence, you may be on. You must apply by 3/1. ssessor at 716/942-6016 has been moved to the	1,022,579 5.0 600,078 -2.0 414,872 36.5 mary residence, you may be on. You must apply by 3/1. ssessor at 716/942-6016 has been moved to the	Total Tax Levy Prior Year 1,022,579 5.0 15,300.00 600,078 -2.0 15,300.00 414,872 36.5 15,300.00 mary residence, you may be on. You must apply by 3/1. ssessor at 716/942-6016 has been moved to the	Total Tax Levy Prior Year or per Unit 1,022,579 5.0 15,300.00 13.406789 600,078 -2.0 15,300.00 7.867488 414,872 36.5 15,300.00 5.419489 mary residence, you may be on. You must apply by 3/1. ssessor at 716/942-6016 has been moved to the

Property description(s): 31-5-6

renaity/interest	Amount	1 otal Due
0.00	408.41	408.41
4.08	408.41	412.49
8.17	408.41	416.58
	0.00 4.08	0.00 408.41 4.08 408.41

TOTAL TAXES DUE

\$408.41

Apply For Third Party Notification By: 11/30/2014

Taxes paid by _____CA CH

CHECK BOX [] AND RETURN ENTIRE BILL FOR RECEIPT

Bill No. 000400 2014 TOWN & COUNTY TAXES 042200 20.003-1-10.5 RECEIVER'S STUB Ashford Town of: Pay By: 01/31/2014 **Bank Code** 0.00 408.41 408.41 School: West Valley Central 02/28/2014 4.08 408.41 412.49 Property Address: 5954 Fox Valley Rd TOTAL TAXES DUE 03/31/2014 408.41 416.58 8.17 \$408.41

Fisher Janice A PO Box 285 Machias, NY 14101



* For Fiscal Year 01/01/2014 to 12/31/2014

* Warrant Date 12/11/2013

Bill No. Sequence No.

000401 350

35

Page No. 1 of 1

MAKE CHECKS PAYABLE TO:

Patricia R Dashnaw, Tax Coll PO Box 306

West Valley, NY 14171

716-942-6016 ext 8

TO PAY IN PERSON

Ashford Community Center 9377 Route 240 West Valley Jan Tu/Th 8-5 W 5-7 Sat 9-11 Feb Tu 8-2 Th 12-5

Mar Tu 8-2 Th 12-5

Fisher Janice A PO Box 285 Machias, NY 14101

SWIS S/B/L ADDRESS & LEGAL DESCRIPTION & CK DIGIT

042200 29.011-1-12

Address: 9317 Nys Rte 240

Town of: Ashford

School: West Valley Central

NYS Tax & Finance School District Code:

411 - Apartment Roll Sect. 1

Parcel Dimensions: 105.00 X 184.74

46,700

62.00

75.323

Account No. 0298

Bank Code

Estimated State Aid:

CNTY 19,991,024

TOWN 144,476

PROPERTY TAXPAYER'S BILL OF RIGHTS

The Total Assessed Value of this property is:

For more information, call your assessor at 716/942-6016 Town Clerk/Tax Collector Office has been moved to the

The Uniform Percentage of Value used to establish assessments in your municipality was:

The assessor estimates the Full Market Value of this property as of July 1, 2012 was:

If you feel your assessment is too high, you have the right to seek a reduction in the future. For further information, please talk to your assessor or go to www.cattco.org/real_property. Please note that the period for filing complaints on the above assessment has passed.

Exemption Value Tax Purpose Full Value Estimate Exemption Value Tax Purpose Full Value Estimate

PROPERTY TAXES		% Change From	Taxable Assessed Value or Units	Rates per \$1000	
Taxing Purpose	Total Tax Levy	Prior Year	Tunus Tabbesseu Vunue of China	or per Unit	Tax Amount
County Tax - 2014	1,022,579	5.0	46,700.00	13.406789	626.10
Medicaid	600,078	-2.0	46,700.00	7.867488	367.41
Town Tax - 2014	414,872	36.5	46,700.00	5.419489	253.09
West Valley Fire TOTAL	L 167,093	0.0	46,700.00	2.094571	97.82
West Valley Light TOTAL	L 9,239	0.0	46,700.00	.743235	34.71
If 65 or over, and this is your p	orimary residence, you may be				
eligible for a Sr. Citizen exemp	otion. You must apply by 3/1.				

Property description(s): 22 05 06

Front of the building. Please use front door.

PENALTY SCHEDULE	renaity/interest	Amount	10tai Due
Due By: 01/31/2014	0.00	1,379.13	1,379.13
02/28/2014	13.79	1,379.13	1,392.92
03/31/2014	27.58	1,379.13	1,406.71

TOTAL TAXES DUE

\$1,379.13

Apply For Third Party Notification By: 11/30/2014

Taxes paid by _____CA CH

CHECK BOX [] AND RETURN ENTIRE BILL FOR RECEIPT

Bill No. 000401 2014 TOWN & COUNTY TAXES 042200 RECEIVER'S STUB 29.011-1-12 Ashford Town of: Pay By: 01/31/2014 **Bank Code** 0.00 1.379.13 1,379.13 School: West Valley Central 02/28/2014 13.79 1,379.13 1,392.92 Property Address: 9317 Nys Rte 240 TOTAL TAXES DUE 03/31/2014 27.58 1,379.13 1,406.71 \$1,379.13

Fisher Janice A PO Box 285 Machias, NY 14101



* For Fiscal Year 01/01/2014 to 12/31/2014

* Warrant Date 12/11/2013

Bill No. Sequence No.

000402 351

Page No.

1 of 1

MAKE CHECKS PAYABLE TO:

Patricia R Dashnaw, Tax Coll PO Box 306

West Valley, NY 14171

716-942-6016 ext 8

TO PAY IN PERSON

Ashford Community Center 9377 Route 240 West Valley Jan Tu/Th 8-5 W 5-7 Sat 9-11

Feb Tu 8-2 Th 12-5 Mar Tu 8-2 Th 12-5

Fisher Living Trust Fisher Raymond C 411 Faust Ln Houston, TX 77024 SWIS S/B/L ADDRESS & LEGAL DESCRIPTION & CK DIGIT

11.001-1-25 042200

Address: 11256 Beech Tree Rd

Town of: Ashford

Griffith Institute School:

NYS Tax & Finance School District Code:

130,000

209,677

62.00

240 - Rural res Roll Sect. 1 Parcel Acreage: 167.00

Account No. 0237

Bank Code

Estimated State Aid:

CNTY 19,991,024

TOWN 144,476

PROPERTY TAXPAYER'S BILL OF RIGHTS

The Total Assessed Value of this property is:

The Uniform Percentage of Value used to establish assessments in your municipality was:

The assessor estimates the Full Market Value of this property as of July 1, 2012 was:

If you feel your assessment is too high, you have the right to seek a reduction in the future. For further information, please talk to your assessor or go to www.cattco.org/real_property. Please note that the period for filing complaints on the above assessment has passed.

Value Tax Purpose Full Value Estimate Value Exemption Exemption Tax Purpose Full Value Estimate Ag Dist 13,585 CO/TOWN/SCH 21,911

PROPERTY TAXES Taxing Purpose	Total Tax Levy	% Change From <u>Prior Year</u>	Taxable Assessed Value or Units	Rates per \$1000 or per Unit	Tax Amount
County Tax - 2014	1,022,579	5.0	116,415.00	13.406789	1,560.75
Medicaid	600,078	-2.0	116,415.00	7.867488	915.89
Town Tax - 2014	414,872	36.5	116,415.00	5.419489	630.91
West Valley Fire TOTAL	167,093	0.0	130,000.00	2.094571	272.29
If 65 or over, and this is your primar	y residence, you may be				
eligible for a Sr. Citizen exemption.	You must apply by 3/1.				

For more information, call your assessor at 716/942-6016 Town Clerk/Tax Collector Office has been moved to the Front of the building. Please use front door.

MAY BE SUBJECT TO PAYMENT UNDER AG DIST LAW UNTIL 2017

Property description(s): 47/54 06 06

PENALTY SCHEDULE	Penalty/Interest	Amount	Total Due	TOTAL TAYED DIE
Due By: 01/31/2014	0.00	3,379.84	3,379.84	TOTAL TAXES DUE
02/28/2014	33.80	3,379.84	3,413.64	
03/31/2014	67.60	3,379.84	3,447.44	

\$3,379.84

Apply For Third Party Notification By: 11/30/2014

CHECK BOX [] AND RETURN ENTIRE BILL FOR RECEIPT

Bill No. 000402 2014 TOWN & COUNTY TAXES 042200 RECEIVER'S STUB 11.001-1-25 Ashford Town of: Pay By: 01/31/2014 **Bank Code** 0.00 3,379,84 3,379.84 School: Griffith Institute 02/28/2014 33.80 3,379.84 3,413.64 Property Address: TOTAL TAXES DUE 11256 Beech Tree Rd 3,379.84 03/31/2014 67.60 3,447.44 \$3,379.84

Fisher Living Trust Fisher Raymond C 411 Faust Ln Houston, TX 77024



* For Fiscal Year 01/01/2014 to 12/31/2014

* Warrant Date 12/11/2013

Bill No. Sequence No.

000403

352

Page No. 1 of 1

MAKE CHECKS PAYABLE TO:

Patricia R Dashnaw, Tax Coll PO Box 306

716-942-6016 ext 8

West Valley, NY 14171

TO PAY IN PERSON

Ashford Community Center 9377 Route 240 West Valley Jan Tu/Th 8-5 W 5-7 Sat 9-11

Feb Tu 8-2 Th 12-5 Mar Tu 8-2 Th 12-5

Fisher Living Trust Fisher Raymond C Trustee 411 Faust Ln Houston, TX 77024

SWIS S/B/L ADDRESS & LEGAL DESCRIPTION & CK DIGIT

19.001-2-7 042200 Address: Us Rte 219 Town of: Ashford

Griffith Institute School: NYS Tax & Finance School District Code:

105 - Vac farmland Roll Sect. 1

Parcel Acreage: 66.48

Account No. 0238

Bank Code

CNTY 19,991,024 **Estimated State Aid:**

42,300

62.00

68,226

TOWN 144,476

PROPERTY TAXPAYER'S BILL OF RIGHTS

The Total Assessed Value of this property is:

The Uniform Percentage of Value used to establish assessments in your municipality was:

The assessor estimates the Full Market Value of this property as of July 1, 2012 was:

If you feel your assessment is too high, you have the right to seek a reduction in the future. For further information, please talk to your assessor or go to www.cattco.org/real_property. Please note that the period for filing complaints on the above assessment has passed.

Value Tax Purpose Full Value Estimate Value Exemption Exemption Tax Purpose Full Value Estimate

PROPERTY TAXES Taxing Purpose	Total Tax Levy	% Change From <u>Prior Year</u>	Taxable Assessed Value or Units	Rates per \$1000 or per Unit	Tax Amount
County Tax - 2014	1,022,579	5.0	42,300.00	13.406789	567.11
Medicaid	600,078	-2.0	42,300.00	7.867488	332.79
Town Tax - 2014	414,872	36.5	42,300.00	5.419489	229.24
West Valley Fire TOTAL	167,093	0.0	42,300.00	2.094571	88.60
If 65 or over, and this is your pri	mary residence, you may be				
eligible for a Sr. Citizen exempti	ion. You must apply by 3/1.				
For more information, call your assessor at 716/942-6016					
Town Clerk/Tax Collector Office	e has been moved to the				

Property description(s): 25 06 07

Front of the building. Please use front door.

Total Due
1,217.74
1,229.92
1,242.09

TOTAL TAXES DUE

\$1,217.74

Apply For Third Party Notification By: 11/30/2014

CHECK BOX [] AND RETURN ENTIRE BILL FOR RECEIPT

Bill No. 000403 2014 TOWN & COUNTY TAXES 042200 RECEIVER'S STUB 19.001-2-7 Ashford Town of: Pay By: 01/31/2014 **Bank Code** 0.00 1,217,74 1,217,74 School: Griffith Institute 02/28/2014 12.18 1,217.74 1,229.92 Property Address: Us Rte 219 TOTAL TAXES DUE 03/31/2014 24.35 1,217.74 1,242.09 \$1,217.74

Fisher Living Trust Fisher Raymond C Trustee 411 Faust Ln Houston, TX 77024



* For Fiscal Year 01/01/2014 to 12/31/2014

* Warrant Date 12/11/2013

Bill No. Sequence No.

000404 354

Page No.

1 of 1

MAKE CHECKS PAYABLE TO:

Patricia R Dashnaw, Tax Coll

PO Box 306

West Valley, NY 14171

716-942-6016 ext 8

TO PAY IN PERSON Ashford Community Center

9377 Route 240 West Valley Jan Tu/Th 8-5 W 5-7 Sat 9-11

Feb Tu 8-2 Th 12-5

Mar Tu 8-2 Th 12-5

Fisher Steven PO Box 52

West Valley, NY 14171

SWIS S/B/L ADDRESS & LEGAL DESCRIPTION & CK DIGIT

20.004-1-22 042200

Address: 5108 Felton Hill Rd

Town of: Ashford

West Valley Central School:

NYS Tax & Finance School District Code:

270 - Mfg housing Roll Sect. 1

2.69

Parcel Acreage: 1056

Account No.

Bank Code

CNTY 19,991,024 **Estimated State Aid:**

26,100

62.00

42,097

TOWN 144,476

PROPERTY TAXPAYER'S BILL OF RIGHTS

The Total Assessed Value of this property is:

The Uniform Percentage of Value used to establish assessments in your municipality was:

The assessor estimates the Full Market Value of this property as of July 1, 2012 was:

If you feel your assessment is too high, you have the right to seek a reduction in the future. For further information, please talk to your assessor or go to www.cattco.org/real_property. Please note that the period for filing complaints on the above assessment has passed.

Value Tax Purpose Full Value Estimate Value Exemption Exemption Tax Purpose Full Value Estimate

PROPERTY TAXES <u>Taxing Purpose</u>	Total Tax Levy	% Change From <u>Prior Year</u>	Taxable Assessed Value or Units	Rates per \$1000 or per Unit	Tax Amount
County Tax - 2014	1,022,579	5.0	26,100.00	13.406789	349.92
Medicaid	600,078	-2.0	26,100.00	7.867488	205.34
Town Tax - 2014	414,872	36.5	26,100.00	5.419489	141.45
West Valley Fire TOTAL	167,093	0.0	26,100.00	2.094571	54.67
If 65 or over, and this is your prim	ary residence, you may be				
eligible for a Sr. Citizen exemption	n. You must apply by 3/1.				

For more information, call your assessor at 716/942-6016 Town Clerk/Tax Collector Office has been moved to the Front of the building. Please use front door.

SUB LOT 16 HIGH PINES DR LAND CONTRACT FISHER Property description(s): 07 05 06

PENALTY SCHEDULE	Penalty/Interest	Amount	Total Due	TOTAL TAXES DIE
Due By: 01/31/2014	0.00	751.38	751.38	TOTAL TAXES DUE
02/28/2014	7.51	751.38	758.89	
03/31/2014	15.03	751.38	766.41	

\$751.38

\$751.38

Apply For Third Party Notification By: 11/30/2014

CHECK BOX [] AND RETURN ENTIRE BILL FOR RECEIPT

Bill No. 000404 2014 TOWN & COUNTY TAXES 042200 RECEIVER'S STUB 20.004-1-22 Ashford Town of: Pay By: 01/31/2014 **Bank Code** 0.00 751.38 751.38 School: West Valley Central 02/28/2014 7.51 751.38 758.89 Property Address: 5108 Felton Hill Rd TOTAL TAXES DUE 15.03 751.38 03/31/2014 766.41

Fisher Steven PO Box 52 West Valley, NY 14171



* For Fiscal Year 01/01/2014 to 12/31/2014

* Warrant Date 12/11/2013

Bill No. Sequence No. Page No.

8.37

000405

355

1 of 1

TO PAY IN PERSON

MAKE CHECKS PAYABLE TO:

Patricia R Dashnaw, Tax Coll PO Box 306

West Valley, NY 14171

716-942-6016 ext 8

Ashford Community Center 9377 Route 240 West Valley Jan Tu/Th 8-5 W 5-7 Sat 9-11

Feb Tu 8-2 Th 12-5 Mar Tu 8-2 Th 12-5

Fleckenstein Joseph C West Valley, NY 14171

8831 Potter Rd

SWIS S/B/L ADDRESS & LEGAL DESCRIPTION & CK DIGIT

29.004-1-5.1 042200

Address: 5125 Roszyk Hill Rd

Town of: Ashford

School: West Valley Central

NYS Tax & Finance School District Code:

15,600

62.00

25.161

210 - 1 Family Res Roll Sect. 1

Parcel Acreage:

Estimated State Aid:

Account No.

Bank Code

CNTY 19,991,024

TOWN 144,476

PROPERTY TAXPAYER'S BILL OF RIGHTS

The Total Assessed Value of this property is:

The Uniform Percentage of Value used to establish assessments in your municipality was:

Town Clerk/Tax Collector Office has been moved to the

Front of the building. Please use front door.

The assessor estimates the Full Market Value of this property as of July 1, 2012 was:

If you feel your assessment is too high, you have the right to seek a reduction in the future. For further information,

please talk to your assessor or go to www.cattco.org/real_property. Please note that the period for filing complaints on the above assessment has passed.

Value Tax Purpose Full Value Estimate Value Exemption Exemption Tax Purpose Full Value Estimate

PROPERTY TAXES		% Change From	Taxable Assessed Value or Units	Rates per \$1000			
Taxing Purpose	Total Tax Levy	Prior Year		or per Unit	Tax Amount		
County Tax - 2014	1,022,579	5.0	15,600.00	13.406789	209.15		
Medicaid	600,078	-2.0	15,600.00	7.867488	122.73		
Town Tax - 2014	414,872	36.5	15,600.00	5.419489	84.54		
West Valley Fire TOTA	AL 167,093	0.0	15,600.00	2.094571	32.68		
If 65 or over, and this is your primary residence, you may be							
eligible for a Sr. Citizen exemption. You must apply by 3/1.							
For more information, call yo	our assessor at 716/942-6016						

Property description(s): 12 05 06

PENALTY SCHEDULE	Penalty/Interest	Amount	Total Due
Due By: 01/31/2014	0.00	449.10	449.10
02/28/2014	4.49	449.10	453.59
03/31/2014	8.98	449.10	458.08

TOTAL TAXES DUE

\$449,10

Apply For Third Party Notification By: 11/30/2014

CHECK BOX [] AND RETURN ENTIRE BILL FOR RECEIPT

Bill No. 000405 2014 TOWN & COUNTY TAXES 042200 29.004-1-5.1 RECEIVER'S STUB Ashford Town of: Pay By: 01/31/2014 **Bank Code** 0.00 449.10 449.10 School: West Valley Central 02/28/2014 4.49 449.10 453.59 Property Address: 5125 Roszyk Hill Rd TOTAL TAXES DUE 449.10 03/31/2014 8.98 458.08 \$449.10

Fleckenstein Joseph C 8831 Potter Rd West Valley, NY 14171



* For Fiscal Year 01/01/2014 to 12/31/2014

* Warrant Date 12/11/2013

Bill No. Sequence No.

000406

Page No.

356 1 of 1

MAKE CHECKS PAYABLE TO:

Patricia R Dashnaw, Tax Coll PO Box 306

West Valley, NY 14171

716-942-6016 ext 8

TO PAY IN PERSON

Mar Tu 8-2 Th 12-5

Ashford Community Center 9377 Route 240 West Valley Jan Tu/Th 8-5 W 5-7 Sat 9-11 Feb Tu 8-2 Th 12-5

Fleckenstein Wavne Fleckenstein Patricia PO Box 472

Okahumpka, FL 34762

SWIS S/B/L ADDRESS & LEGAL DESCRIPTION & CK DIGIT

29.003-1-3.3 042200

Address: 5997 Ashford Hollow Rd

Town of: Ashford

West Valley Central School:

NYS Tax & Finance School District Code:

18,800

62.00

30.323

270 - Mfg housing Roll Sect. 1 **Parcel Dimensions:** 225.00 X 0.00

Account No.

Bank Code

Estimated State Aid:

CNTY 19,991,024

TOWN 144,476

PROPERTY TAXPAYER'S BILL OF RIGHTS

The Total Assessed Value of this property is:

The Uniform Percentage of Value used to establish assessments in your municipality was: The assessor estimates the Full Market Value of this property as of July 1, 2012 was:

If you feel your assessment is too high, you have the right to seek a reduction in the future. For further information, please talk to your assessor or go to www.cattco.org/real_property. Please note that the period for filing complaints on the above assessment has passed.

Value Tax Purpose Full Value Estimate Value Exemption Exemption Tax Purpose Full Value Estimate

PROPERTY TAXES			% Change From	Taxable Assessed Value or Units	Rates per \$1000		
Taxing Purpose		Total Tax Levy	Prior Year		or per Unit	Tax Amount	
County Tax - 2014		1,022,579	5.0	18,800.00	13.406789	252.05	
Medicaid		600,078	-2.0	18,800.00	7.867488	147.91	
Town Tax - 2014		414,872	36.5	18,800.00	5.419489	101.89	
West Valley Fire	TOTAL	167,093	0.0	18,800.00	2.094571	39.38	
If 65 or over, and this is your primary residence, you may be							
eligible for a Sr. Citizen	exemption	You must apply by 3/1.					

For more information, call your assessor at 716/942-6016 Town Clerk/Tax Collector Office has been moved to the Front of the building. Please use front door.

Property description(s): 37 05 06

PENALTY SCHEDULE	Penalty/Interest	Amount	Total Due	TOTAL TAVES DUE
Due By: 01/31/2014	0.00	541.23	541.23	TOTAL TAXES DUE
02/28/2014	5.41	541.23	546.64	
03/31/2014	10.82	541.23	552.05	

\$541.23

Apply For Third Party Notification By: 11/30/2014

CHECK BOX [] AND RETURN ENTIRE BILL FOR RECEIPT

Bill No. 000406 2014 TOWN & COUNTY TAXES 042200 29.003-1-3.3 RECEIVER'S STUB Ashford Town of: Pay By: 01/31/2014 **Bank Code** 0.00 541.23 541.23 School: West Valley Central 02/28/2014 5.41 541.23 546.64 Property Address: 5997 Ashford Hollow Rd TOTAL TAXES DUE 03/31/2014 10.82 541.23 552.05 \$541.23

Fleckenstein Wayne Fleckenstein Patricia PO Box 472 Okahumpka, FL 34762



* For Fiscal Year 01/01/2014 to 12/31/2014

* Warrant Date 12/11/2013

Bill No. Sequence No. Page No.

000407 358

1 of 1

MAKE CHECKS PAYABLE TO:

Patricia R Dashnaw, Tax Coll

PO Box 306

West Valley, NY 14171

716-942-6016 ext 8

TO PAY IN PERSON

Ashford Community Center 9377 Route 240 West Valley Jan Tu/Th 8-5 W 5-7 Sat 9-11

Feb Tu 8-2 Th 12-5 Mar Tu 8-2 Th 12-5

Fleckenstein William C 5433 Ashford Hollow Rd West Valley, NY 14171

SWIS S/B/L ADDRESS & LEGAL DESCRIPTION & CK DIGIT

29.001-1-14.2 042200

Address: Ashford Hollow Rd

Town of: Ashford

West Valley Central School:

NYS Tax & Finance School District Code:

1.800

62.00

2,903

314 - Rural vac<10 Roll Sect. 1

2.23

Account No.

Estimated State Aid:

Bank Code

Parcel Acreage:

CNTY 19,991,024

TOWN 144,476

PROPERTY TAXPAYER'S BILL OF RIGHTS

The Total Assessed Value of this property is:

The Uniform Percentage of Value used to establish assessments in your municipality was:

The assessor estimates the Full Market Value of this property as of July 1, 2012 was: If you feel your assessment is too high, you have the right to seek a reduction in the future. For further information,

please talk to your assessor or go to www.cattco.org/real_property. Please note that the period for filing complaints on the above assessment has passed.

Exemption	<u>Value</u>	Tax Purpose	Full Value Estimate	Exemption	Value	Tax Purpose	Full Value Estimate
------------------	--------------	-------------	---------------------	------------------	-------	-------------	---------------------

PROPERTY TAXE Taxing Purpose	<u>S</u>	Total Tax Levy	% Change From <u>Prior Year</u>	Taxable Assessed Value or Units	Rates per \$1000 or per Unit	Tax Amount
County Tax - 2014		1,022,579	5.0	1,800.00	13.406789	24.13
Medicaid		600,078	-2.0	1,800.00	7.867488	14.16
Town Tax - 2014		414,872	36.5	1,800.00	5.419489	9.76
West Valley Fire	TOTAL	167,093	0.0	1,800.00	2.094571	3.77
West Valley Light	TOTAL	9,239	0.0	1,800.00	.743235	1.34
If 65 or over, and this	s is your prima	ry residence, you may be				
eligible for a Sr. Citiz	zen exemption	. You must apply by 3/1.				
For more information	ı call vour ass	essor at 716/9/2-6016				

Property description(s): 22 05 06

Town Clerk/Tax Collector Office has been moved to the

Front of the building. Please use front door.

Penaity/Interest	<u>Amount</u>	<u> 1 otai Due</u>
0.00	53.16	53.16
0.53	53.16	53.69
1.06	53.16	54.22
	0.00 0.53	0.00 53.16 0.53 53.16

TOTAL TAXES DUE

\$53.16

Apply For Third Party Notification By: 11/30/2014

CHECK BOX [] AND RETURN ENTIRE BILL FOR RECEIPT

Bill No. 2014 TOWN & COUNTY TAXES 000407 042200 29.001-1-14.2 RECEIVER'S STUB Ashford Town of: 53.16 Bank Code Pay By: 01/31/2014 0.00 53.16 School: West Valley Central 02/28/2014 0.53 53.16 53.69 Property Address: Ashford Hollow Rd TOTAL TAXES DUE 03/31/2014 1.06 53.16 54.22 \$53.16

Fleckenstein William C 5433 Ashford Hollow Rd West Valley, NY 14171



* For Fiscal Year 01/01/2014 to 12/31/2014

* Warrant Date 12/11/2013

Bill No. Sequence No.

000408 360 1 of 1

Page No.

MAKE CHECKS PAYABLE TO:

Patricia R Dashnaw, Tax Coll PO Box 306

West Valley, NY 14171

716-942-6016 ext 8

TO PAY IN PERSON

Ashford Community Center 9377 Route 240 West Valley Jan Tu/Th 8-5 W 5-7 Sat 9-11

Feb Tu 8-2 Th 12-5 Mar Tu 8-2 Th 12-5

Fleckenstein William C 5433 Ashford Hollow Rd West Valley, NY 14171

SWIS S/B/L ADDRESS & LEGAL DESCRIPTION & CK DIGIT

29.001-2-8.1 042200

Address: 5433 Ashford Hollow Rd

Town of: Ashford

West Valley Central School:

NYS Tax & Finance School District Code:

220 - 2 Family Res Roll Sect. 1

Parcel Acreage: Account No. 0247

13.40

Bank Code

CNTY 19,991,024 **Estimated State Aid:** 84,000

62.00

135,484

TOWN 144,476

PROPERTY TAXPAYER'S BILL OF RIGHTS

The Total Assessed Value of this property is:

The Uniform Percentage of Value used to establish assessments in your municipality was:

The assessor estimates the Full Market Value of this property as of July 1, 2012 was:

If you feel your assessment is too high, you have the right to seek a reduction in the future. For further information, please talk to your assessor or go to www.cattco.org/real_property. Please note that the period for filing complaints on the above assessment has passed.

Exemption	<u>Value</u> <u>Tax Purpose</u>	Full Value Estimate	Exemption	<u>Value</u>	Tax Purpose	Full Value Estimate
Wvet C/t	7,440 COUNTY/TOW	N 12,000	Dvet C/t	3,570) COUNTY/TOW	'N 5,758

PROPERTY TAXES	<u>S</u>		% Change From	Taxable Assessed Value or Units	Rates per \$1000	
Taxing Purpose		Total Tax Levy	Prior Year		or per Unit	Tax Amount
County Tax - 2014		1,022,579	5.0	72,990.00	13.406789	978.56
Medicaid		600,078	-2.0	72,990.00	7.867488	574.25
Town Tax - 2014		414,872	36.5	72,990.00	5.419489	395.57
West Valley Fire	TOTAL	167,093	0.0	84,000.00	2.094571	175.94
West Valley Light	TOTAL	9,239	0.0	84,000.00	.743235	62.43
If 65 or over, and this	is your prim	ary residence, you may be				
eligible for a Sr. Citiz	en exemption	n. You must apply by 3/1.				
For more information, call your assessor at 716/942-6016						
Town Clerk/Tax Colle	ector Office l	nas been moved to the				
Front of the building.	Please use fr	ont door.				

Property description(s): 21 05 06

PENALTY SCHEDULE	Penalty/Interest	Amount	Total Due	TOTAL TAXES DIE
Due By: 01/31/2014	0.00	2,186.75	2,186.75	TOTAL TAXES DUE
02/28/2014	21.87	2,186.75	2,208.62	
03/31/2014	43.74	2,186.75	2,230.49	

\$2,186.75

Apply For Third Party Notification By: 11/30/2014

CHECK BOX [] AND RETURN ENTIRE BILL FOR RECEIPT

Bill No. 000408 2014 TOWN & COUNTY TAXES 042200 29.001-2-8.1 RECEIVER'S STUB Town of: Ashford Pay By: 01/31/2014 Bank Code 0.00 2.186.75 2.186.75 School: West Valley Central 02/28/2014 21.87 2,186.75 2,208.62 Property Address: 5433 Ashford Hollow Rd TOTAL TAXES DUE 03/31/2014 2,186.75 2,230.49 43.74 \$2,186.75

Fleckenstein William C 5433 Ashford Hollow Rd West Valley, NY 14171



* For Fiscal Year 01/01/2014 to 12/31/2014

* Warrant Date 12/11/2013

Bill No. Sequence No.

54.59

000409 361

Page No.

1 of 1

MAKE CHECKS PAYABLE TO:

Patricia R Dashnaw, Tax Coll PO Box 306

West Valley, NY 14171

716-942-6016 ext 8

TO PAY IN PERSON

Ashford Community Center 9377 Route 240 West Valley Jan Tu/Th 8-5 W 5-7 Sat 9-11 Feb Tu 8-2 Th 12-5

Mar Tu 8-2 Th 12-5

Flintier Deborah S 5560 Buttermilk Rd West Valley, NY 14171

SWIS S/B/L ADDRESS & LEGAL DESCRIPTION & CK DIGIT

20.001-1-35 042200

Address: 5579 Buttermilk Rd

Town of: Ashford

West Valley Central School:

NYS Tax & Finance School District Code:

65,200

62.00

280 - Res Multiple Roll Sect. 1

Account No. 0250

Parcel Acreage:

Bank Code

Estimated State Aid:

CNTY 19,991,024

TOWN 144,476

PROPERTY TAXPAYER'S BILL OF RIGHTS

The Total Assessed Value of this property is:

The Uniform Percentage of Value used to establish assessments in your municipality was:

The assessor estimates the Full Market Value of this property as of July 1, 2012 was:

105,161 If you feel your assessment is too high, you have the right to seek a reduction in the future. For further information, please talk to your assessor or go to www.cattco.org/real_property. Please note that the period for filing complaints on the above assessment has passed.

Value Tax Purpose Full Value Estimate Value Exemption Exemption Tax Purpose Full Value Estimate

PROPERTY TAXES		% Change From	Taxable Assessed Value or Units	Rates per \$1000				
Taxing Purpose		Total Tax Levy	Prior Year		or per Unit	Tax Amount		
County Tax - 2014		1,022,579	5.0	65,200.00	13.406789	874.12		
Medicaid		600,078	-2.0	65,200.00	7.867488	512.96		
Town Tax - 2014		414,872	36.5	65,200.00	5.419489	353.35		
West Valley Fire	TOTAL	167,093	0.0	65,200.00	2.094571	136.57		
If 65 or over, and this is your primary residence, you may be								
eligible for a Sr. Citizen	exemption.	You must apply by 3/1.						

For more information, call your assessor at 716/942-6016 Town Clerk/Tax Collector Office has been moved to the Front of the building. Please use front door.

Property description(s): 49 06 06

PENALTY SCHEDULE	Penalty/Interest	Amount	Total Due	TOTAL TAVES DIE
Due By: 01/31/2014	0.00	1,877.00	1,877.00	TOTAL TAXES DUE
02/28/2014	18.77	1,877.00	1,895.77	
03/31/2014	37.54	1,877.00	1,914.54	

\$1,877.00

000409

20.001-1-35

Apply For Third Party Notification By: 11/30/2014

West Valley Central

5579 Buttermilk Rd

CHECK BOX [] AND RETURN ENTIRE BILL FOR RECEIPT

2014 TOWN & COUNTY TAXES RECEIVER'S STUB Ashford Town of:

Pay By: 01/31/2014 0.00 1.877.00

1.877.00 02/28/2014 18.77 1,877.00 1,895.77 03/31/2014 37.54 1,877.00

TOTAL TAXES DUE 1,914.54 \$1,877.00

Bill No.

042200

Bank Code

Flintjer Deborah S 5560 Buttermilk Rd West Valley, NY 14171

School:



* For Fiscal Year 01/01/2014 to 12/31/2014

* Warrant Date 12/11/2013

Bill No. Sequence No.

000410 362

Page No.

1 of 1

MAKE CHECKS PAYABLE TO:

Patricia R Dashnaw, Tax Coll PO Box 306

West Valley, NY 14171

716-942-6016 ext 8

TO PAY IN PERSON

Ashford Community Center 9377 Route 240 West Valley Jan Tu/Th 8-5 W 5-7 Sat 9-11

Feb Tu 8-2 Th 12-5 Mar Tu 8-2 Th 12-5

Flvnn Joseph 5706 Thornwood Dr West Valley, NY 14171 SWIS S/B/L ADDRESS & LEGAL DESCRIPTION & CK DIGIT

042200 20.003-1-9.6 Address: Thornwood Dr

Town of: Ashford

West Valley Central School:

NYS Tax & Finance School District Code:

Roll Sect. 1 314 - Rural vac<10

0.44

Parcel Acreage:

Account No.

Bank Code

CNTY 19,991,024 **Estimated State Aid:**

400

62.00

TOWN 144,476

PROPERTY TAXPAYER'S BILL OF RIGHTS

The Total Assessed Value of this property is:

The Uniform Percentage of Value used to establish assessments in your municipality was:

The assessor estimates the Full Market Value of this property as of July 1, 2012 was:

If you feel your assessment is too high, you have the right to seek a reduction in the future. For further information, please talk to your assessor or go to www.cattco.org/real_property. Please note that the period for filing complaints on the above assessment has passed.

Value Tax Purpose Full Value Estimate Value Tax Purpose Exemption Exemption Full Value Estimate

PROPERTY TAXES		% Change From	Taxable Assessed Value or Units	Rates per \$1000		
Taxing Purpose	Total Tax Levy	Prior Year		or per Unit	Tax Amount	
County Tax - 2014	1,022,579	5.0	400.00	13.406789	5.36	
Medicaid	600,078	-2.0	400.00	7.867488	3.15	
Town Tax - 2014	414,872	36.5	400.00	5.419489	2.17	
West Valley Fire TOTAL	L 167,093	0.0	400.00	2.094571	0.84	
If 65 or over, and this is your p	orimary residence, you may be					
eligible for a Sr. Citizen exemption. You must apply by 3/1.						
For more information, call your assessor at 716/942-6016						
Town Clerk/Tax Collector Off	ice has been moved to the					

Property description(s): 32/5/6

Front of the building. Please use front door.

PENALTY SCHEDULE	Penalty/Interest	Amount	Total Due	TOTAL TAVES DUE
Due By: 01/31/2014	0.00	11.52	11.52	TOTAL TAXES DUE
02/28/2014	0.12	11.52	11.64	
03/31/2014	0.23	11.52	11.75	

\$11.52

Apply For Third Party Notification By: 11/30/2014

CHECK BOX [] AND RETURN ENTIRE BILL FOR RECEIPT

		2014 TOWN & COUNTY TAXES RECEIVER'S STUB				Bill No. 000410 042200 20.003-1-9.6
Town of: School:	Ashford West Valley Central	Pay By: 01/31/2014	0.00	11.52	11.52	Bank Code
Property Address:	Thornwood Dr	02/28/2014 03/31/2014	0.12 0.23	11.52 11.52	11.64 11.75	TOTAL TAXES DUE

Flynn Joseph 5706 Thornwood Dr West Valley, NY 14171



* For Fiscal Year 01/01/2014 to 12/31/2014

* Warrant Date 12/11/2013

Bill No. Sequence No.

000411

Page No.

363 1 of 1

MAKE CHECKS PAYABLE TO:

Patricia R Dashnaw, Tax Coll PO Box 306

West Valley, NY 14171

716-942-6016 ext 8

TO PAY IN PERSON

Ashford Community Center 9377 Route 240 West Valley Jan Tu/Th 8-5 W 5-7 Sat 9-11 Feb Tu 8-2 Th 12-5

Mar Tu 8-2 Th 12-5

Flvnn Joseph 5706 Thornwood Dr West Valley, NY 14171

SWIS S/B/L ADDRESS & LEGAL DESCRIPTION & CK DIGIT

20.003-2-13 042200

Address: 5706 Thornwood Dr

Town of: Ashford

West Valley Central School:

NYS Tax & Finance School District Code:

270 - Mfg housing Roll Sect. 1 Parcel Acreage: 1.24

13,600

62.00

21.935

Account No.

Estimated State Aid:

Bank Code

CNTY 19,991,024

TOWN 144,476

PROPERTY TAXPAYER'S BILL OF RIGHTS

The Total Assessed Value of this property is:

The Uniform Percentage of Value used to establish assessments in your municipality was:

The assessor estimates the Full Market Value of this property as of July 1, 2012 was:

If you feel your assessment is too high, you have the right to seek a reduction in the future. For further information, please talk to your assessor or go to www.cattco.org/real_property. Please note that the period for filing complaints on the above assessment has passed.

Exemption	<u>Value</u> <u>Tax Purpose</u>	<u>Full Value Estimate</u>	Exemption	Value	Tax Purpose	Full Value Estimate
Cvet C/t	3,400 COUNTY/TOWN	N 5,484				

PROPERTY TAXES		% Change From	Taxable Assessed Value or Units	Rates per \$1000		
Taxing Purpose	Total Tax Levy	Prior Year		or per Unit	Tax Amount	
County Tax - 2014	1,022,579	5.0	10,200.00	13.406789	136.75	
Medicaid	600,078	-2.0	10,200.00	7.867488	80.25	
Town Tax - 2014	414,872	36.5	10,200.00	5.419489	55.28	
West Valley Fire TOT	AL 167,093	0.0	13,600.00	2.094571	28.49	
If 65 or over, and this is you	r primary residence, you may be					
eligible for a Sr. Citizen exemption. You must apply by 3/1.						
For more information, call your assessor at 716/942-6016						
Town Clerk/Tax Collector O	ffice has been moved to the					

Property description(s): 32 05 06

Front of the building. Please use front door.

Penalty/Interest	Amount	<u> 1 otal Due</u>
0.00	300.77	300.77
3.01	300.77	303.78
6.02	300.77	306.79
	0.00 3.01	0.00 300.77 3.01 300.77

TOTAL TAXES DUE

6.02

\$300.77

Apply For Third Party Notification By: 11/30/2014

306.79

CHECK BOX [] AND RETURN ENTIRE BILL FOR RECEIPT

2014 TOWN & COUNTY TAXES RECEIVER'S STUB Ashford Town of: Pay By: 01/31/2014 0.00 300.77 300.77 School: West Valley Central 02/28/2014 3.01 300.77 303.78 Property Address: 5706 Thornwood Dr

03/31/2014

Flynn Joseph 5706 Thornwood Dr West Valley, NY 14171

300.77

Bill No. 000411 042200 20.003-2-13

Bank Code

TOTAL TAXES DUE

\$300.77

* For Fiscal Year 01/01/2014 to 12/31/2014

* Warrant Date 12/11/2013

Bill No. Sequence No.

000414 364

Page No.

1 of 1

MAKE CHECKS PAYABLE TO:

Patricia R Dashnaw, Tax Coll PO Box 306

West Valley, NY 14171

716-942-6016 ext 8

TO PAY IN PERSON

Ashford Community Center 9377 Route 240 West Valley Jan Tu/Th 8-5 W 5-7 Sat 9-11

Feb Tu 8-2 Th 12-5 Mar Tu 8-2 Th 12-5

Ford Bros Whlsle Meat Inc

9129 Rte 219

West Valley, NY 14171

SWIS S/B/L ADDRESS & LEGAL DESCRIPTION & CK DIGIT

28.002-1-22 042200

Address: 9129 Us Rte 219

Town of: Ashford

West Valley Central School:

NYS Tax & Finance School District Code:

710 - Manufacture Roll Sect. 1 Parcel Acreage: 6.26

500,000

Account No.

Bank Code

Estimated State Aid:

CNTY 19,991,024

TOWN 144,476

PROPERTY TAXPAYER'S BILL OF RIGHTS

The Total Assessed Value of this property is:

The Uniform Percentage of Value used to establish assessments in your municipality was: 62.00 The assessor estimates the Full Market Value of this property as of July 1, 2012 was: 806,452

If you feel your assessment is too high, you have the right to seek a reduction in the future. For further information, please talk to your assessor or go to www.cattco.org/real_property. Please note that the period for filing complaints on the above assessment has passed.

Value Tax Purpose Full Value Estimate Value Exemption Exemption Tax Purpose Full Value Estimate Bus C/t 4,600 COUNTY/TOWN 7,419

PROPERTY TAXE <u>Taxing Purpose</u>	<u>CS</u>	Total Tax Levy	% Change From <u>Prior Year</u>	Taxable Assessed Value or Units	Rates per \$1000 or per Unit	Tax Amount
County Tax - 2014		1,022,579	5.0	495,400.00	13.406789	6,641.72
Medicaid		600,078	-2.0	495,400.00	7.867488	3,897.55
Town Tax - 2014		414,872	36.5	495,400.00	5.419489	2,684.81
West Valley Fire	TOTAL	167,093	0.0	500,000.00	2.094571	1,047.29
Ashford Light	TOTAL	2,311	0.0	495,400.00	.560332	277.59
If 65 or over and thi	e ie vour prima	ry residence, you may be				

If 65 or over, and this is your primary residence, you may be eligible for a Sr. Citizen exemption. You must apply by 3/1. For more information, call your assessor at 716/942-6016 Town Clerk/Tax Collector Office has been moved to the

Property description(s): 53 05 06

Front of the building. Please use front door.

PENALTY SCHEDULE	Penalty/Interest	Amount	Total Due	TOTAL TAXES DIE	φ1.4. 5.40 .0.6
Due By: 01/31/2014	0.00	14,548.96	14,548.96	TOTAL TAXES DUE	\$14,548.96
02/28/2014	145.49	14,548.96	14,694.45		
03/31/2014	200.08	14 548 96	14 830 04		

Apply For Third Party Notification By: 11/30/2014

CHECK BOX [] AND RETURN ENTIRE BILL FOR RECEIPT

Bill No. 000414 2014 TOWN & COUNTY TAXES 042200 RECEIVER'S STUB 28.002-1-22 Ashford Town of: Pay By: 01/31/2014 **Bank Code** 0.00 14,548.96 14,548.96 School: West Valley Central 02/28/2014 145.49 14,548.96 14,694.45 Property Address: 9129 Us Rte 219 TOTAL TAXES DUE 14,548.96 03/31/2014 290.98 14,839.94 \$14,548.96

Ford Bros Whlsle Meat Inc 9129 Rte 219 West Valley, NY 14171



* For Fiscal Year 01/01/2014 to 12/31/2014

MAKE CHECKS PAYABLE TO:

* Warrant Date 12/11/2013

Bill No. Sequence No. Page No.

000415

365 1 of 1

SWIS S/B/L ADDRESS & LEGAL DESCRIPTION & CK DIGIT TO PAY IN PERSON

Patricia R Dashnaw, Tax Coll PO Box 306

West Valley, NY 14171

716-942-6016 ext 8

Ashford Community Center 9377 Route 240 West Valley Jan Tu/Th 8-5 W 5-7 Sat 9-11 Feb Tu 8-2 Th 12-5 Mar Tu 8-2 Th 12-5

Ford Brothers Wholesale Meats Inc 9129 Us Rte 219 West Valley, NY 14171

28.002-1-23 042200 Address: Us Rte 219 Town of: Ashford

West Valley Central School:

NYS Tax & Finance School District Code: 314 - Rural vac<10 Roll Sect. 1

3,600

62.00

5,806

Tax Purpose

Parcel Acreage: 1.11

Account No.

Value

Bank Code

CNTY 19,991,024 **Estimated State Aid:**

TOWN 144,476

Full Value Estimate

PROPERTY TAXPAYER'S BILL OF RIGHTS The Total Assessed Value of this property is:

The Uniform Percentage of Value used to establish assessments in your municipality was: The assessor estimates the Full Market Value of this property as of July 1, 2012 was:

Full Value Estimate

If you feel your assessment is too high, you have the right to seek a reduction in the future. For further information, please talk to your assessor or go to www.cattco.org/real_property. Please note that the period for filing complaints

on the above assessment has passed. Value Tax Purpose Exemption

Exemption

PROPERTY TAXE <u>Taxing Purpose</u>	E <u>S</u>	Total Tax Levy	% Change From <u>Prior Year</u>	Taxable Assessed Value or Units	Rates per \$1000 or per Unit	Tax Amount	
County Tax - 2014		1,022,579	5.0	3,600.00	13.406789	48.26	
Medicaid		600,078	-2.0	3,600.00	7.867488	28.32	
Town Tax - 2014		414,872	36.5	3,600.00	5.419489	19.51	
West Valley Fire	TOTAL	167,093	0.0	3,600.00	2.094571	7.54	
Ashford Light	TOTAL	2,311	0.0	3,600.00	.560332	2.02	
If 65 or over, and this is your primary residence, you may be eligible for a Sr. Citizen exemption. You must apply by 3/1.							

For more information, call your assessor at 716/942-6016 Town Clerk/Tax Collector Office has been moved to the Front of the building. Please use front door.

Property description(s): 53 06 05

PENALTY SCHEDULE	Penalty/Interest	Amount	Total Due	TOTAL TAVECDIE
Due By: 01/31/2014	0.00	105.65	105.65	TOTAL TAXES DUE
02/28/2014	1.06	105.65	106.71	
03/31/2014	2.11	105.65	107.76	

\$105.65

Apply For Third Party Notification By: 11/30/2014

CHECK BOX [] AND RETURN ENTIRE BILL FOR RECEIPT

Bill No. 000415 2014 TOWN & COUNTY TAXES 042200 RECEIVER'S STUB 28.002-1-23 Ashford Town of: Pay By: 01/31/2014 **Bank Code** 0.00 105.65 105.65 School: West Valley Central 02/28/2014 1.06 105.65 106.71 Property Address: Us Rte 219 TOTAL TAXES DUE 03/31/2014 105.65 107.76 2.11 \$105.65

Ford Brothers Wholesale Meats Inc 9129 Us Rte 219 West Valley, NY 14171



* For Fiscal Year 01/01/2014 to 12/31/2014

* Warrant Date 12/11/2013

Bill No. Sequence No.

000416

Page No.

366 1 of 1

MAKE CHECKS PAYABLE TO:

Patricia R Dashnaw, Tax Coll PO Box 306

West Valley, NY 14171

716-942-6016 ext 8

TO PAY IN PERSON

Ashford Community Center 9377 Route 240 West Valley Jan Tu/Th 8-5 W 5-7 Sat 9-11 Feb Tu 8-2 Th 12-5

Mar Tu 8-2 Th 12-5

Ford Donald E Ford Jeanne M 9744 Dutch Hill Rd West Valley, NY 14171

SWIS S/B/L ADDRESS & LEGAL DESCRIPTION & CK DIGIT

19.004-2-5.2 042200

Address: 9744 Dutch Hill Rd

Town of: Ashford

West Valley Central School:

NYS Tax & Finance School District Code:

96,700

112 - Dairy farm Roll Sect. 1

Parcel Acreage: 68.95 Account No. 1300

Bank Code

Estimated State Aid:

CNTY 19,991,024

TOWN 144,476

PROPERTY TAXPAYER'S BILL OF RIGHTS

The Total Assessed Value of this property is:

The Uniform Percentage of Value used to establish assessments in your municipality was:

The assessor estimates the Full Market Value of this property as of July 1, 2012 was:

62.00 155.968

If you feel your assessment is too high, you have the right to seek a reduction in the future. For further information, please talk to your assessor or go to www.cattco.org/real_property. Please note that the period for filing complaints on the above assessment has passed.

Exemption	Value Tax Purpose Full Value Estim	ate Exemption	<u>Value</u> <u>Tax Purpose</u> <u>Full Value Estimate</u>	2
Ag Dist	21,914 CO/TOWN/SCH 35,345	Silo T/c/s	2,000 CO/TOWN/SCH 3,226	

PROPERTY TAXES		% Change From	Taxable Assessed Value or Units	Rates per \$1000	
Taxing Purpose	Total Tax Le			or per Unit	Tax Amount
County Tax - 2014	1,022,	5.0	72,786.00	13.406789	975.83
Medicaid	600,0	-2.0	72,786.00	7.867488	572.64
Town Tax - 2014	414,	36.5	72,786.00	5.419489	394.46
West Valley Fire TC	OTAL 167,0	0.0	96,700.00	2.094571	202.55
If 65 or over, and this is yo	our primary residence, you	may be			
eligible for a Sr. Citizen exemption. You must apply by 3/1.					
For more information, call	l your assessor at 716/942-6	016			

MAY BE SUBJECT TO PAYMENT UNDER AG DIST LAW UNTIL 2017

Town Clerk/Tax Collector Office has been moved to the

Front of the building. Please use front door.

Property description(s): 47 05 06

PENALTY SCHEDULE	Penalty/Interest	Amount	Total Due
Due By: 01/31/2014	0.00	2,145.48	2,145.48
02/28/2014	21.45	2,145.48	2,166.93
03/31/2014	42.91	2,145.48	2,188.39

TOTAL TAXES DUE

\$2,145.48

Apply For Third Party Notification By: 11/30/2014

9744 Dutch Hill Rd

CHECK BOX [] AND RETURN ENTIRE BILL FOR RECEIPT

2014 TOWN & COUNTY TAXES RECEIVER'S STUB Ashford Town of: Pay By: 01/31/2014 School: West Valley Central

0.00 2.145.48 2.145.48 02/28/2014 21.45 2,145.48 2,166.93 03/31/2014 42.91 2,145.48 2,188.39

TOTAL TAXES DUE

042200 19.004-2-5.2

Bill No.

Bank Code

\$2,145.48

000416

Ford Donald E Ford Jeanne M 9744 Dutch Hill Rd West Valley, NY 14171

Property Address:



* For Fiscal Year 01/01/2014 to 12/31/2014

* Warrant Date 12/11/2013

Bill No. Sequence No.

000417 367

Page No.

1 of 1

MAKE CHECKS PAYABLE TO:

Patricia R Dashnaw, Tax Coll PO Box 306

West Valley, NY 14171

716-942-6016 ext 8

TO PAY IN PERSON

Ashford Community Center 9377 Route 240 West Valley Jan Tu/Th 8-5 W 5-7 Sat 9-11

Feb Tu 8-2 Th 12-5 Mar Tu 8-2 Th 12-5

Ford Richard A Ford Dawn M 9447 Rte 219

West Valley, NY 14171

SWIS S/B/L ADDRESS & LEGAL DESCRIPTION & CK DIGIT

042200 28.002-1-3 Address: 9447 Us Rte 219

Town of: Ashford

West Valley Central School:

NYS Tax & Finance School District Code:

210 - 1 Family Res Roll Sect. 1 Parcel Acreage: 1.22

Account No.

Bank Code

CNTY 19,991,024 **Estimated State Aid:**

93,900

TOWN 144,476

PROPERTY TAXPAYER'S BILL OF RIGHTS The Total Assessed Value of this property is:

The Uniform Percentage of Value used to establish assessments in your municipality was: 62.00 The assessor estimates the Full Market Value of this property as of July 1, 2012 was: 151.452

If you feel your assessment is too high, you have the right to seek a reduction in the future. For further information, please talk to your assessor or go to www.cattco.org/real_property. Please note that the period for filing complaints

on the above assessment has passed.

Value Tax Purpose Full Value Estimate Value Exemption Exemption Tax Purpose Full Value Estimate Wvet C/t 7,440 COUNTY/TOWN 12,000

PROPERTY TAXES	<u>S</u>		% Change From	Taxable Assessed Value or Units	Rates per \$1000		
Taxing Purpose		Total Tax Levy	Prior Year		or per Unit	Tax Amount	
County Tax - 2014		1,022,579	5.0	86,460.00	13.406789	1,159.15	
Medicaid		600,078	-2.0	86,460.00	7.867488	680.22	
Town Tax - 2014		414,872	36.5	86,460.00	5.419489	468.57	
West Valley Fire	TOTAL	167,093	0.0	93,900.00	2.094571	196.68	
If 65 or over, and this is your primary residence, you may be							
eligible for a Sr. Citize	eligible for a Sr. Citizen exemption. You must apply by 3/1.						

For more information, call your assessor at 716/942-6016 Town Clerk/Tax Collector Office has been moved to the Front of the building. Please use front door.

Property description(s): 62 05 06

PENALTY SCHEDULE	Penalty/Interest	Amount	Total Due	TOTAL TAXES DIE	\$ /
Due By: 01/31/2014	0.00	2,504.62	2,504.62	TOTAL TAXES DUE	D 2
02/28/2014	25.05	2,504.62	2,529.67		
03/31/2014	50.09	2,504.62	2,554.71		

82,504.62

Apply For Third Party Notification By: 11/30/2014

CHECK BOX [] AND RETURN ENTIRE BILL FOR RECEIPT

Bill No. 000417 2014 TOWN & COUNTY TAXES 042200 RECEIVER'S STUB 28.002-1-3 Ashford Town of: Pay By: 01/31/2014 **Bank Code** 0.00 2,504.62 2,504.62 School: West Valley Central 02/28/2014 25.05 2,504.62 2,529.67 Property Address: 9447 Us Rte 219 TOTAL TAXES DUE 03/31/2014 50.09 2,504.62 2,554.71 \$2,504.62

Ford Richard A Ford Dawn M 9447 Rte 219 West Valley, NY 14171



* For Fiscal Year 01/01/2014 to 12/31/2014

* Warrant Date 12/11/2013

Bill No. Sequence No.

000418

Page No.

368 1 of 1

MAKE CHECKS PAYABLE TO:

Patricia R Dashnaw, Tax Coll

West Valley, NY 14171

716-942-6016 ext 8

PO Box 306

Ashford Community Center 9377 Route 240 West Valley Jan Tu/Th 8-5 W 5-7 Sat 9-11

TO PAY IN PERSON

Feb Tu 8-2 Th 12-5 Mar Tu 8-2 Th 12-5

Ford Richard Alan Ford Dawn Marie 9447 Rte 219 PO Box 211

West Valley, NY 14171

SWIS S/B/L ADDRESS & LEGAL DESCRIPTION & CK DIGIT

042200 29.007-1-19.2 Address: Nys Rte 240 Town of: Ashford

West Valley Central School:

NYS Tax & Finance School District Code:

8,100

Tax Purpose

Roll Sect. 1 314 - Rural vac<10

4.20

Parcel Acreage: Account No.

Bank Code

CNTY 19,991,024 **Estimated State Aid:**

Value

TOWN 144,476

Full Value Estimate

PROPERTY TAXPAYER'S BILL OF RIGHTS The Total Assessed Value of this property is:

The Uniform Percentage of Value used to establish assessments in your municipality was: 62.00 The assessor estimates the Full Market Value of this property as of July 1, 2012 was: 13.065

Full Value Estimate

If you feel your assessment is too high, you have the right to seek a reduction in the future. For further information, please talk to your assessor or go to www.cattco.org/real_property. Please note that the period for filing complaints on the above assessment has passed.

Value Tax Purpose Exemption

For more information, call your assessor at 716/942-6016 Town Clerk/Tax Collector Office has been moved to the

Exemption

PROPERTY TAXES Taxing Purpose	Total Tax Levy	% Change From Prior Year	Taxable Assessed Value or Units	Rates per \$1000 or per Unit	Tax Amount	
Turning Turpose	Total Tax Ecv.	THOI TEUL		or per cine	Tux minount	
County Tax - 2014	1,022,579	5.0	8,100.00	13.406789	108.59	
Medicaid	600,078	-2.0	8,100.00	7.867488	63.73	
Town Tax - 2014	414,872	36.5	8,100.00	5.419489	43.90	
West Valley Fire TOTAL	167,093	0.0	8,100.00	2.094571	16.97	
West Valley Light TOTAL	9,239	0.0	8,100.00	.743235	6.02	
If 65 or over, and this is your prin	mary residence, you may be					
eligible for a Sr. Citizen exemption. You must apply by 3/1.						

Property description(s): 15 05 06

Front of the building. Please use front door.

PENALTY SCHEDULE	Penalty/Interest	Amount	Total Due	TOTAL TAVECDUE
Due By: 01/31/2014	0.00	239.21	239.21	TOTAL TAXES DUE
02/28/2014	2.39	239.21	241.60	
03/31/2014	4.78	239.21	243.99	

\$239.21

Apply For Third Party Notification By: 11/30/2014

CHECK BOX [] AND RETURN ENTIRE BILL FOR RECEIPT

T 6 416.1	A 10 1	2014 TOWN & C RECEIVER'S		XES		Bill No. 042200	000418 29.007-1-19.2
Town of: School:	Ashford West Valley Central	Pay By: 01/31/2014	0.00	239.21	239.21	Bank Cod	le
Property Address:	Nys Rte 240	02/28/2014 03/31/2014	2.39 4.78	239.21 239.21	241.60 243.99	TOTAL	TAXES DUE

Ford Richard Alan Ford Dawn Marie 9447 Rte 219 PO Box 211 West Valley, NY 14171



* For Fiscal Year 01/01/2014 to 12/31/2014

* Warrant Date 12/11/2013

Bill No. Sequence No.

1.20

000419 369

Page No.

1 of 1

MAKE CHECKS PAYABLE TO:

Patricia R Dashnaw, Tax Coll PO Box 306

West Valley, NY 14171

716-942-6016 ext 8

TO PAY IN PERSON

Ashford Community Center 9377 Route 240 West Valley Jan Tu/Th 8-5 W 5-7 Sat 9-11 Feb Tu 8-2 Th 12-5

Mar Tu 8-2 Th 12-5

Ford Robert D 9108 Us Rte 219 West Valley, NY 14171

SWIS S/B/L ADDRESS & LEGAL DESCRIPTION & CK DIGIT

28.002-2-30 042200 Address: Us Rte 219 Town of: Ashford

West Valley Central School:

NYS Tax & Finance School District Code:

3,700

62.00

5,968

314 - Rural vac<10 Roll Sect. 1

Parcel Acreage:

Account No.

Bank Code

Estimated State Aid:

CNTY 19,991,024

TOWN 144,476

PROPERTY TAXPAYER'S BILL OF RIGHTS

The Total Assessed Value of this property is:

The Uniform Percentage of Value used to establish assessments in your municipality was: The assessor estimates the Full Market Value of this property as of July 1, 2012 was:

If you feel your assessment is too high, you have the right to seek a reduction in the future. For further information, please talk to your assessor or go to www.cattco.org/real_property. Please note that the period for filing complaints on the above assessment has passed.

Town Clerk/Tax Collector Office has been moved to the

Front of the building. Please use front door.

Exemption	<u>Value</u>	Tax Purpose	Full Value Estimate	Exemption	Value	Tax Purpose	Full Value Estimate
------------------	--------------	-------------	---------------------	------------------	-------	-------------	---------------------

PROPERTY TAXE Taxing Purpose	<u>ES</u>	Total Tax Levy	% Change From <u>Prior Year</u>	Taxable Assessed Value or Units	Rates per \$1000 or per Unit	Tax Amount
County Tax - 2014		1,022,579	5.0	3,700.00	13.406789	49.61
Medicaid		600,078	-2.0	3,700.00	7.867488	29.11
Town Tax - 2014		414,872	36.5	3,700.00	5.419489	20.05
West Valley Fire	TOTAL	167,093	0.0	3,700.00	2.094571	7.75
Ashford Light	TOTAL	2,311	0.0	3,700.00	.560332	2.07
If 65 or over, and thi	is is your prima	ry residence, you may be				
eligible for a Sr. Citizen exemption. You must apply by 3/1.						
For more informatio	For more information, call your assessor at 716/942-6016					

Property description(s): 53 05 06

PENALTY SCHEDULE	Penaity/Interest	<u>Amount</u>	<u> 1 otai Due</u>	,
Due By: 01/31/2014	0.00	108.59	108.59	
02/28/2014	1.09	108.59	109.68	
03/31/2014	2.17	108.59	110.76	

TOTAL TAXES DUE

\$108.59

Apply For Third Party Notification By: 11/30/2014

CHECK BOX [] AND RETURN ENTIRE BILL FOR RECEIPT

Bill No. 2014 TOWN & COUNTY TAXES 000419 042200 RECEIVER'S STUB 28.002-2-30 Ashford Town of: Pay By: 01/31/2014 **Bank Code** 0.00 108.59 108.59 School: West Valley Central 02/28/2014 1.09 108.59 109.68 Property Address: Us Rte 219 TOTAL TAXES DUE 2.17 03/31/2014 108.59 110.76 \$108.59

Ford Robert D 9108 Us Rte 219 West Valley, NY 14171



* For Fiscal Year 01/01/2014 to 12/31/2014

* Warrant Date 12/11/2013

Bill No. Sequence No.

000420 370

Page No.

1 of 1

MAKE CHECKS PAYABLE TO:

Patricia R Dashnaw, Tax Coll PO Box 306

West Valley, NY 14171

716-942-6016 ext 8

TO PAY IN PERSON

Ashford Community Center 9377 Route 240 West Valley Jan Tu/Th 8-5 W 5-7 Sat 9-11

Feb Tu 8-2 Th 12-5 Mar Tu 8-2 Th 12-5

Ford Robert D 9108 Rte 219

West Valley, NY 14171

SWIS S/B/L ADDRESS & LEGAL DESCRIPTION & CK DIGIT

042200 28.002-2-31.1

Address: 9114 Us Rte 219/Rock Springs

Town of: Ashford

School: West Valley Central

NYS Tax & Finance School District Code:

240 - Rural res Roll Sect. 1

Parcel Acreage: 25.95

Account No. 0566

Bank Code

CNTY 19,991,024 **Estimated State Aid:**

72,200

62.00

TOWN 144,476

PROPERTY TAXPAYER'S BILL OF RIGHTS

The Total Assessed Value of this property is:

The Uniform Percentage of Value used to establish assessments in your municipality was:

The assessor estimates the Full Market Value of this property as of July 1, 2012 was:

116,452 If you feel your assessment is too high, you have the right to seek a reduction in the future. For further information, please talk to your assessor or go to www.cattco.org/real_property. Please note that the period for filing complaints

on the above assessment has passed.

Value Tax Purpose Full Value Estimate Value Exemption Exemption Tax Purpose Full Value Estimate

PROPERTY TAXES <u>Taxing Purpose</u>	<u>l</u>	Total Tax Levy	% Change From <u>Prior Year</u>	Taxable Assessed Value or Units	Rates per \$1000 or per Unit	Tax Amount
County Tax - 2014		1,022,579	5.0	72,200.00	13.406789	967.97
Medicaid		600,078	-2.0	72,200.00	7.867488	568.03
Town Tax - 2014		414,872	36.5	72,200.00	5.419489	391.29
West Valley Fire	TOTAL	167,093	0.0	72,200.00	2.094571	151.23
Ashford Light	TOTAL	2,311	0.0	72,200.00	.560332	40.46
If 65 or over, and this is your primary residence, you may be						

eligible for a Sr. Citizen exemption. You must apply by 3/1. For more information, call your assessor at 716/942-6016 Town Clerk/Tax Collector Office has been moved to the Front of the building. Please use front door.

Property description(s): 53 05 06

PENALTY SCHEDULE	Penalty/Interest	<u>Amount</u>	Total Due	_
Due By: 01/31/2014	0.00	2,118.98	2,118.98	_
02/28/2014	21.19	2,118.98	2,140.17	
03/31/2014	42.38	2,118.98	2,161.36	

TOTAL TAXES DUE

\$2,118.98

Apply For Third Party Notification By: 11/30/2014

9114 Us Rte 219/Rock Springs

CHECK BOX [] AND RETURN ENTIRE BILL FOR RECEIPT

2014 TOWN & COUNTY TAXES RECEIVER'S STUB

Pay By: 01/31/2014 0.00 2.118.98 02/28/2014 21.19 2,118.98 03/31/2014 42.38 2,118.98

2.118.98 2,140.17 2,161.36

Bill No. 000420 042200 28.002-2-31.1

Bank Code

TOTAL TAXES DUE

\$2,118.98

Ford Robert D 9108 Rte 219 West Valley, NY 14171

Town of:

School:

Property Address:

Ashford

West Valley Central



* For Fiscal Year 01/01/2014 to 12/31/2014

* Warrant Date 12/11/2013

Bill No. Sequence No.

000421

Page No.

371 1 of 1

MAKE CHECKS PAYABLE TO:

Patricia R Dashnaw, Tax Coll PO Box 306

West Valley, NY 14171

716-942-6016 ext 8

TO PAY IN PERSON

Ashford Community Center 9377 Route 240 West Valley Jan Tu/Th 8-5 W 5-7 Sat 9-11

Feb Tu 8-2 Th 12-5 Mar Tu 8-2 Th 12-5

Ford Robert D 9108 Route 219 West Valley, NY 14171 SWIS S/B/L ADDRESS & LEGAL DESCRIPTION & CK DIGIT

28.002-2-31.2 042200 Address: 9120 Us Rte 219

Town of: Ashford

West Valley Central School:

NYS Tax & Finance School District Code:

312 - Vac w/imprv Roll Sect. 1 Parcel Acreage: 14.80

Account No.

Bank Code

Estimated State Aid:

CNTY 19,991,024

TOWN 144,476

PROPERTY TAXPAYER'S BILL OF RIGHTS

The Total Assessed Value of this property is:

The Uniform Percentage of Value used to establish assessments in your municipality was:

The assessor estimates the Full Market Value of this property as of July 1, 2012 was:

If you feel your assessment is too high, you have the right to seek a reduction in the future. For further information, please talk to your assessor or go to www.cattco.org/real_property. Please note that the period for filing complaints

on the above assessment has passed.

For more information, call your assessor at 716/942-6016 Town Clerk/Tax Collector Office has been moved to the

Value Tax Purpose Full Value Estimate Exemption Exemption

Value Tax Purpose

13.000

62.00

20,968

Full Value Estimate

PROPERTY TAXE <u>Taxing Purpose</u>	<u>ES</u>	Total Tax Levy	% Change From <u>Prior Year</u>	Taxable Assessed Value or Units	Rates per \$1000 or per Unit	Tax Amount
County Tax - 2014		1,022,579	5.0	13,000.00	13.406789	174.29
Medicaid		600,078	-2.0	13,000.00	7.867488	102.28
Town Tax - 2014		414,872	36.5	13,000.00	5.419489	70.45
West Valley Fire	TOTAL	167,093	0.0	13,000.00	2.094571	27.23
Ashford Light	TOTAL	2,311	0.0	13,000.00	.560332	7.28
If 65 or over, and the	is is your prima	ry residence, you may be				
eligible for a Sr. Citizen exemption. You must apply by 3/1.						

Property description(s): 53 05 06

Front of the building. Please use front door.

PENALTY SCHEDULE	Penaity/Interest	<u>Amount</u>	Total Due
Due By: 01/31/2014	0.00	381.53	381.53
02/28/2014	3.82	381.53	385.35
03/31/2014	7.63	381.53	389.16

TOTAL TAXES DUE

\$381.53

\$381.53

Apply For Third Party Notification By: 11/30/2014

CHECK BOX [] AND RETURN ENTIRE BILL FOR RECEIPT

Bill No. 000421 2014 TOWN & COUNTY TAXES 042200 28.002-2-31.2 RECEIVER'S STUB Ashford Town of: Pay By: 01/31/2014 Bank Code 0.00 381.53 381.53 School: West Valley Central 02/28/2014 3.82 381.53 385.35 Property Address: 9120 Us Rte 219 TOTAL TAXES DUE 381.53 03/31/2014 7.63 389.16

Ford Robert D 9108 Route 219 West Valley, NY 14171



* For Fiscal Year 01/01/2014 to 12/31/2014

* Warrant Date 12/11/2013

Bill No. Sequence No.

000422

372

Page No. 1 of 1

MAKE CHECKS PAYABLE TO:

Patricia R Dashnaw, Tax Coll PO Box 306

West Valley, NY 14171

716-942-6016 ext 8

TO PAY IN PERSON

Ashford Community Center 9377 Route 240 West Valley Jan Tu/Th 8-5 W 5-7 Sat 9-11

Feb Tu 8-2 Th 12-5 Mar Tu 8-2 Th 12-5

Fortini John R Fortini Sharon M 113 Hunters Ridge Rd Orchard Park, NY 14127

SWIS S/B/L ADDRESS & LEGAL DESCRIPTION & CK DIGIT

20.002-2-7 042200

Address: 5027 Gooseneck Rd

Town of: Ashford

West Valley Central School:

NYS Tax & Finance School District Code:

260 - Seasonal res Roll Sect. 1 27.14

35,200

62.00

56,774

Parcel Acreage: Account No. 0271

Estimated State Aid:

Bank Code

CNTY 19,991,024

TOWN 144,476

PROPERTY TAXPAYER'S BILL OF RIGHTS

The Total Assessed Value of this property is:

The Uniform Percentage of Value used to establish assessments in your municipality was:

The assessor estimates the Full Market Value of this property as of July 1, 2012 was:

If you feel your assessment is too high, you have the right to seek a reduction in the future. For further information,

please talk to your assessor or go to www.cattco.org/real_property. Please note that the period for filing complaints on the above assessment has passed.

Value Tax Purpose Full Value Estimate Value Exemption Exemption Tax Purpose Full Value Estimate

PROPERTY TAXES <u>Taxing Purpose</u>	Total Tax Levy	% Change From <u>Prior Year</u>	Taxable Assessed Value or Units	Rates per \$1000 or per Unit	Tax Amount
County Tax - 2014	1,022,579	5.0	35,200.00	13.406789	471.92
Medicaid	600,078	-2.0	35,200.00	7.867488	276.94
Town Tax - 2014	414,872	36.5	35,200.00	5.419489	190.77
West Valley Fire TOTAL	167,093	0.0	35,200.00	2.094571	73.73
If 65 or over, and this is your primary residence, you may be					
1: 11.1 C C C'.: .:	37 . 1 1 2/1				

eligible for a Sr. Citizen exemption. You must apply by 3/1. For more information, call your assessor at 716/942-6016 Town Clerk/Tax Collector Office has been moved to the Front of the building. Please use front door.

Property description(s): 36 06 06

PENALTY SCHEDULE	Penalty/Interest	Amount	Total Due	TOTAL
Due By: 01/31/2014	0.00	1,013.36	1,013.36	TOTAL 7
02/28/2014	10.13	1,013.36	1,023.49	
03/31/2014	20.27	1,013.36	1,033.63	

TAXES DUE

\$1,013.36

000422

20.002-2-7

Apply For Third Party Notification By: 11/30/2014

CHECK BOX [] AND RETURN ENTIRE BILL FOR RECEIPT

2014 TOWN & COUNTY TAXES RECEIVER'S STUB

Pay By: 01/31/2014 0.00 1.013.36 1.013.36 02/28/2014 10.13 1,013.36 1,023.49 1,033.63 03/31/2014 20.27 1,013.36

TOTAL TAXES DUE \$1,013.36

Bill No.

Bank Code

042200

Fortini John R Fortini Sharon M 113 Hunters Ridge Rd Orchard Park, NY 14127

Town of:

School:

Property Address:

Ashford

West Valley Central

5027 Gooseneck Rd



* For Fiscal Year 01/01/2014 to 12/31/2014

* Warrant Date 12/11/2013

Bill No. Sequence No.

000423

Page No.

373 1 of 1

MAKE CHECKS PAYABLE TO:

Patricia R Dashnaw, Tax Coll PO Box 306

West Valley, NY 14171

716-942-6016 ext 8

TO PAY IN PERSON

Ashford Community Center 9377 Route 240 West Valley Jan Tu/Th 8-5 W 5-7 Sat 9-11

Feb Tu 8-2 Th 12-5 Mar Tu 8-2 Th 12-5

Foss Douglas H 6467 Ashford Hollow Rd West Valley, NY 14171

SWIS S/B/L ADDRESS & LEGAL DESCRIPTION & CK DIGIT

28.002-2-17 042200

Address: 6467 Ashford Hollow Rd

Town of: Ashford

West Valley Central School:

NYS Tax & Finance School District Code:

210 - 1 Family Res Roll Sect. 1 3.79

Parcel Acreage: Account No.

Bank Code

CNTY 19,991,024

TOWN 144,476

PROPERTY TAXPAYER'S BILL OF RIGHTS

The Total Assessed Value of this property is:

The Uniform Percentage of Value used to establish assessments in your municipality was:

The assessor estimates the Full Market Value of this property as of July 1, 2012 was:

If you feel your assessment is too high, you have the right to seek a reduction in the future. For further information,

on the above assessment has passed.

Town Clerk/Tax Collector Office has been moved to the

Front of the building. Please use front door.

Estimated State Aid:

46,100

62.00 74.355

Value Tax Purpose Exemption Full Value Estimate Exemption Value Tax Purpose Full Value Estimate Cvet C/t 11,525 COUNTY/TOWN 18,589 Dvet C/t 23.050 COUNTY/TOWN 37,177

please talk to your assessor or go to www.cattco.org/real_property. Please note that the period for filing complaints

PROPERTY TAXES <u>Taxing Purpose</u>	Total Tax Levy	% Change From <u>Prior Year</u>	Taxable Assessed Value or Units	Rates per \$1000 or per Unit	Tax Amount
County Tax - 2014	1,022,579	5.0	11,525.00	13.406789	154.51
Medicaid	600,078	-2.0	11,525.00	7.867488	90.67
Town Tax - 2014	414,872	36.5	11,525.00	5.419489	62.46
West Valley Fire TOTAL	167,093	0.0	46,100.00	2.094571	96.56
If 65 or over, and this is your primary residence, you may be					
eligible for a Sr. Citizen exemption. You must apply by 3/1.					
For more information, call your asse	essor at 716/942-6016				

Property description(s): 45 05 06

PENALTY SCHEDULE	Penaity/Interest	<u>Amount</u>	Total Due
Due By: 01/31/2014	0.00	404.20	404.20
02/28/2014	4.04	404.20	408.24
03/31/2014	8.08	404.20	412.28

TOTAL TAXES DUE

\$404.20

Apply For Third Party Notification By: 11/30/2014

CHECK BOX [] AND RETURN ENTIRE BILL FOR RECEIPT

Bill No. 000423 2014 TOWN & COUNTY TAXES 042200 RECEIVER'S STUB 28.002-2-17 Town of: Ashford Pay By: 01/31/2014 **Bank Code** 0.00 404.20 404.20 School: West Valley Central 02/28/2014 4.04 404.20 408.24 Property Address: 6467 Ashford Hollow Rd TOTAL TAXES DUE 03/31/2014 404.20 412.28 8.08 \$404.20

Foss Douglas H 6467 Ashford Hollow Rd West Valley, NY 14171



* For Fiscal Year 01/01/2014 to 12/31/2014

* Warrant Date 12/11/2013

Bill No. Sequence No.

000424

Page No.

374 1 of 1

MAKE CHECKS PAYABLE TO:

Patricia R Dashnaw, Tax Coll

West Valley, NY 14171

716-942-6016 ext 8

PO Box 306

TO PAY IN PERSON

Ashford Community Center

9377 Route 240 West Valley

Feb Tu 8-2 Th 12-5

Mar Tu 8-2 Th 12-5

Jan Tu/Th 8-5 W 5-7 Sat 9-11

SWIS S/B/L ADDRESS & LEGAL DESCRIPTION & CK DIGIT

20.001-1-6.1 042200

Address: 10376 Nys Rte 240

Town of: Ashford

School: West Valley Central

NYS Tax & Finance School District Code:

19,100

62.00

30,806

270 - Mfg housing Roll Sect. 1 **Parcel Dimensions:**

Account No.

238.00 X 155.95

Bank Code

Estimated State Aid:

CNTY 19,991,024

TOWN 144,476

PROPERTY TAXPAYER'S BILL OF RIGHTS

Foster Kevin

Schulze Ashley 10376 Nys Rte 240

West Valley, NY 14171

The Total Assessed Value of this property is:

The Uniform Percentage of Value used to establish assessments in your municipality was: The assessor estimates the Full Market Value of this property as of July 1, 2012 was:

If you feel your assessment is too high, you have the right to seek a reduction in the future. For further information, please talk to your assessor or go to www.cattco.org/real_property. Please note that the period for filing complaints

on the above assessment has passed.

Town Clerk/Tax Collector Office has been moved to the

Front of the building. Please use front door.

Value Tax Purpose Full Value Estimate Value Exemption Exemption Tax Purpose Full Value Estimate

PROPERTY TAXES		% Change From	Taxable Assessed Value or Units	Rates per \$1000		
Taxing Purpose	Total Tax Levy	Prior Year		or per Unit	Tax Amount	
County Tax - 2014	1,022,579	5.0	19,100.00	13.406789	256.07	
Medicaid	600,078	-2.0	19,100.00	7.867488	150.27	
Town Tax - 2014	414,872	36.5	19,100.00	5.419489	103.51	
West Valley Fire TOTAL	167,093	0.0	19,100.00	2.094571	40.01	
If 65 or over, and this is your primary residence, you may be						
eligible for a Sr. Citizen exemption. You must apply by 3/1.						
For more information, call your assessor at 716/942-6016						

Property description(s): 50 06 06

PENALTY SCHEDULE	Penaity/Interest	<u>Amount</u>	Total Due
Due By: 01/31/2014	0.00	549.86	549.86
02/28/2014	5.50	549.86	555.36
03/31/2014	11.00	549.86	560.86

TOTAL TAXES DUE

\$549.86

Apply For Third Party Notification By: 11/30/2014

CHECK BOX [] AND RETURN ENTIRE BILL FOR RECEIPT

Bill No. 000424 2014 TOWN & COUNTY TAXES 042200 20.001-1-6.1 RECEIVER'S STUB Ashford Town of: Pay By: 01/31/2014 **Bank Code** 0.00 549.86 549.86 School: West Valley Central 02/28/2014 5.50 549.86 555.36 Property Address: 10376 Nys Rte 240 TOTAL TAXES DUE 03/31/2014 549.86 560.86 11.00 \$549.86

Foster Kevin Schulze Ashley 10376 Nys Rte 240 West Valley, NY 14171



* For Fiscal Year 01/01/2014 to 12/31/2014

* Warrant Date 12/11/2013

Bill No. Sequence No.

21.50

000425

Page No.

375 1 of 1

MAKE CHECKS PAYABLE TO:

Patricia R Dashnaw, Tax Coll PO Box 306

716-942-6016 ext 8

West Valley, NY 14171

TO PAY IN PERSON

Ashford Community Center 9377 Route 240 West Valley Jan Tu/Th 8-5 W 5-7 Sat 9-11

Feb Tu 8-2 Th 12-5 Mar Tu 8-2 Th 12-5

Fox Timothy P Sr Fox Carrie A 4608 Thornwood Ct Hamburg, NY 14075 SWIS S/B/L ADDRESS & LEGAL DESCRIPTION & CK DIGIT

20.001-1-6.2 042200

Address: 10320 Nys Rte 240

Town of: Ashford

School: West Valley Central

NYS Tax & Finance School District Code:

322 - Rural vac>10 Roll Sect. 1

Parcel Acreage:

Account No.

Bank Code

CNTY 19,991,024 **Estimated State Aid:**

19,500

62.00

31.452

TOWN 144,476

PROPERTY TAXPAYER'S BILL OF RIGHTS

The Total Assessed Value of this property is:

The Uniform Percentage of Value used to establish assessments in your municipality was: The assessor estimates the Full Market Value of this property as of July 1, 2012 was:

If you feel your assessment is too high, you have the right to seek a reduction in the future. For further information, please talk to your assessor or go to www.cattco.org/real_property. Please note that the period for filing complaints

on the above assessment has passed.

Town Clerk/Tax Collector Office has been moved to the

Value Tax Purpose Full Value Estimate Value Exemption Exemption Tax Purpose Full Value Estimate

PROPERTY TAXES Taxing Purpose	<u>Total Tax Levy</u>	% Change From <u>Prior Year</u>	Taxable Assessed Value or Units	Rates per \$1000 or per Unit	Tax Amount
County Tax - 2014	1,022,579	5.0	19,500.00	13.406789	261.43
Medicaid	600,078	-2.0	19,500.00	7.867488	153.42
Town Tax - 2014	414,872	36.5	19,500.00	5.419489	105.68
West Valley Fire TOT	AL 167,093	0.0	19,500.00	2.094571	40.84
If 65 or over, and this is your primary residence, you may be					
eligible for a Sr. Citizen exemption. You must apply by 3/1.					
For more information, call ye	our assessor at 716/942-6016				

Property description(s): 43/50 06 06

Front of the building. Please use front door.

PENALTY SCHEDULE	Penalty/Interest	Amount	Total Due	T
Due By: 01/31/2014	0.00	561.37	561.37	T
02/28/2014	5.61	561.37	566.98	
03/31/2014	11.23	561.37	572.60	

OTAL TAXES DUE

\$561.37

Apply For Third Party Notification By: 11/30/2014

CHECK BOX [] AND RETURN ENTIRE BILL FOR RECEIPT

Bill No. 000425 2014 TOWN & COUNTY TAXES 042200 20.001-1-6.2 RECEIVER'S STUB Ashford Town of: Pay By: 01/31/2014 **Bank Code** 0.00 561.37 561.37 School: West Valley Central 02/28/2014 5.61 561.37 566.98 Property Address: 10320 Nys Rte 240 TOTAL TAXES DUE 561.37 03/31/2014 11.23 572.60 \$561.37

Fox Timothy P Sr Fox Carrie A 4608 Thornwood Ct Hamburg, NY 14075



* For Fiscal Year 01/01/2014 to 12/31/2014

* Warrant Date 12/11/2013

Bill No. Sequence No.

000427 376

Page No.

1 of 1

MAKE CHECKS PAYABLE TO:

Patricia R Dashnaw, Tax Coll PO Box 306

West Valley, NY 14171

716-942-6016 ext 8

TO PAY IN PERSON

Ashford Community Center 9377 Route 240 West Valley Jan Tu/Th 8-5 W 5-7 Sat 9-11

Feb Tu 8-2 Th 12-5 Mar Tu 8-2 Th 12-5

Frank Dale Frank Amy L

9214 Rte 240 West Valley, NY 14171 SWIS S/B/L ADDRESS & LEGAL DESCRIPTION & CK DIGIT

042200 29.011-2-23

Address: 9214 Nys Rte 240

Town of: Ashford

School: West Valley Central

NYS Tax & Finance School District Code:

76,000

62.00

122.581

210 - 1 Family Res Roll Sect. 1

Parcel Dimensions: 80.00 X 200.00

Account No.

Bank Code

Estimated State Aid:

CNTY 19,991,024

TOWN 144,476

PROPERTY TAXPAYER'S BILL OF RIGHTS

The Total Assessed Value of this property is:

The Uniform Percentage of Value used to establish assessments in your municipality was: The assessor estimates the Full Market Value of this property as of July 1, 2012 was:

If you feel your assessment is too high, you have the right to seek a reduction in the future. For further information, please talk to your assessor or go to www.cattco.org/real_property. Please note that the period for filing complaints on the above assessment has passed.

Value Tax Purpose Value Exemption Full Value Estimate Exemption Tax Purpose Full Value Estimate Wvet C/t 7,440 COUNTY/TOWN 12,000

PROPERTY TAXES Taxing Purpose	Total Tax Levy	% Change From <u>Prior Year</u>	Taxable Assessed Value or Units	Rates per \$1000 or per Unit	Tax Amount
County Tax - 2014	1,022,579	5.0	68,560.00	13.406789	919.17
Medicaid	600,078	-2.0	68,560.00	7.867488	539.39
Town Tax - 2014	414,872	36.5	68,560.00	5.419489	371.56
West Valley Fire TOTAL	167,093	0.0	76,000.00	2.094571	159.19
West Valley Light TOTAI	9,239	0.0	76,000.00	.743235	56.49
If 65 or over, and this is your p	rimary residence, you may be				

eligible for a Sr. Citizen exemption. You must apply by 3/1. For more information, call your assessor at 716/942-6016 Town Clerk/Tax Collector Office has been moved to the Front of the building. Please use front door.

Property description(s): 13 05 06

PENALTY SCHEDULE	Penalty/Interest	Amount	Total Due	TOTAL TAVECDIE
Due By: 01/31/2014	0.00	2,045.80	2,045.80	TOTAL TAXES DUE
02/28/2014	20.46	2,045.80	2,066.26	
03/31/2014	40.92	2,045.80	2,086.72	

\$2,045.80

Apply For Third Party Notification By: 11/30/2014

CHECK BOX [] AND RETURN ENTIRE BILL FOR RECEIPT

2014 TOWN & COUNTY TAXES

RECEIVER'S STUB Pay By: 01/31/2014 0.00 2.045.80

2,045.80 02/28/2014 20.46 2,045.80 2,066.26 03/31/2014 40.92 2,045.80 2,086.72

Bank Code

000427

29.011-2-23

Bill No.

042200

TOTAL TAXES DUE \$2,045.80

Frank Dale Frank Amv L 9214 Rte 240 West Valley, NY 14171

Town of:

School:

Property Address:

Ashford

West Valley Central

9214 Nys Rte 240



* For Fiscal Year 01/01/2014 to 12/31/2014

* Warrant Date 12/11/2013

Bill No. Sequence No.

000428 377

Page No.

377 1 of 1

MAKE CHECKS PAYABLE TO:

Patricia R Dashnaw, Tax Coll PO Box 306

West Valley, NY 14171

716-942-6016 ext 8

TO PAY IN PERSON

Ashford Community Center 9377 Route 240 West Valley Jan Tu/Th 8-5 W 5-7 Sat 9-11 Feb Tu 8-2 Th 12-5

Feb Tu 8-2 Th 12-5 Mar Tu 8-2 Th 12-5

Frank Dale L Frank Amy 9214 Nys Rte 240 West Valley, NY 14171

SWIS S/B/L ADDRESS & LEGAL DESCRIPTION & CK DIGIT

042200 29.011-2-22

Address: 9208 Nys Rte 240

Town of: Ashford

School: West Valley Central

NYS Tax & Finance School District Code:

1.300

62.00

2,097

270 - Mfg housing **Roll Sect.** 1 **Parcel Dimensions:** 25.00 X 200.00

Account No. 0510

Bank Code

Estimated State Aid:

CNTY 19,991,024

TOWN 144,476

PROPERTY TAXPAYER'S BILL OF RIGHTS

The Total Assessed Value of this property is:

The **Uniform Percentage of Value** used to establish assessments in your municipality was: The assessor estimates the **Full Market Value** of this property **as of July 1, 2012 was:**

If you feel your assessment is too high, you have the right to seek a reduction in the future. For further information,

on the above assessment has passed.

For more information, call your assessor at 716/942-6016 Town Clerk/Tax Collector Office has been moved to the

If you feel your assessment is too high, you have the right to seek a reduction in the future. For further information, please talk to your assessor or go to www.cattco.org/real_property. Please note that the period for filing complaints

Exemption	Value T	<u> Fax Purpose</u>	Full Value Estimate	Exemption	<u>Value</u>	Tax Purpose	Full Value Estimate
------------------	---------	---------------------	---------------------	------------------	--------------	-------------	---------------------

PROPERTY TAXES		% Change From	Taxable Assessed Value or Units	Rates per \$1000	
Taxing Purpose	Total Tax Levy	Prior Year		or per Unit	Tax Amount
County Tax - 2014	1,022,579	5.0	1,300.00	13.406789	17.43
Medicaid	600,078	-2.0	1,300.00	7.867488	10.23
Town Tax - 2014	414,872	36.5	1,300.00	5.419489	7.05
West Valley Fire TOTAL	167,093	0.0	1,300.00	2.094571	2.72
West Valley Light TOTAL	9,239	0.0	1,300.00	.743235	0.97
If 65 or over, and this is your pr	imary residence, you may be				
eligible for a Sr. Citizen exemp	tion. You must apply by 3/1.				

Property description(s): 13 05 06

Front of the building. Please use front door.

PENALTY SCHEDULE	Penalty/Interest	Amount	Total Due	TOTAL TAXES DIE
Due By: 01/31/2014	0.00	38.40	38.40	TOTAL TAXES DUE
02/28/2014	0.38	38.40	38.78	
03/31/2014	0.77	38.40	39.17	

\$38.40

Apply For Third Party Notification By: 11/30/2014

Taxes paid by _____CA CH

CHECK BOX [] AND RETURN ENTIRE BILL FOR RECEIPT

Bill No. 000428 2014 TOWN & COUNTY TAXES 042200 RECEIVER'S STUB 29.011-2-22 Ashford Town of: Pay By: 01/31/2014 **Bank Code** 0.00 38.40 38.40 School: West Valley Central 02/28/2014 0.38 38.40 38.78 Property Address: 9208 Nys Rte 240 TOTAL TAXES DUE 03/31/2014 0.77 38.40 39.17 \$38.40

Frank Dale L Frank Amy 9214 Nys Rte 240 West Valley, NY 14171



* For Fiscal Year 01/01/2014 to 12/31/2014

* Warrant Date 12/11/2013

Bill No. Sequence No.

000429

Page No.

378 1 of 2

MAKE CHECKS PAYABLE TO:

Patricia R Dashnaw, Tax Coll PO Box 306

West Valley, NY 14171

716-942-6016 ext 8

TO PAY IN PERSON

Ashford Community Center 9377 Route 240 West Valley Jan Tu/Th 8-5 W 5-7 Sat 9-11

Feb Tu 8-2 Th 12-5 Mar Tu 8-2 Th 12-5

Frank Donna J 9326 Us Rte 219 West Valley, NY 14171 SWIS S/B/L ADDRESS & LEGAL DESCRIPTION & CK DIGIT

28.002-1-7 042200

Address: 9326 Us Rte 219

Town of: Ashford

West Valley Central School:

NYS Tax & Finance School District Code:

210 - 1 Family Res Roll Sect. 1 Parcel Acreage: 2.72

59,200

62.00

95,484

Account No. 0263

Bank Code

Estimated State Aid:

CNTY 19,991,024

TOWN 144,476

PROPERTY TAXPAYER'S BILL OF RIGHTS

The Total Assessed Value of this property is:

The Uniform Percentage of Value used to establish assessments in your municipality was:

The assessor estimates the Full Market Value of this property as of July 1, 2012 was:

If you feel your assessment is too high, you have the right to seek a reduction in the future. For further information, please talk to your assessor or go to www.cattco.org/real_property. Please note that the period for filing complaints

on the above assessment has passed.

Value Tax Purpose Full Value Estimate Value Exemption Exemption Tax Purpose Full Value Estimate

PROPERTY TAXES <u>Taxing Purpose</u>	Total Tax Levy	% Change From <u>Prior Year</u>	Taxable Assessed Value or Units	Rates per \$1000 or per Unit	Tax Amount
County Tax - 2014	1,022,579	5.0	59,200.00	13.406789	793.68
Medicaid	600,078	-2.0	59,200.00	7.867488	465.76
Town Tax - 2014	414,872	36.5	59,200.00	5.419489	320.83
School Relevy					927.47
West Valley Fire TOTAL	167,093	0.0	59,200.00	2.094571	124.00
Ashford Light TOTAL	2,311	0.0	59,200.00	.560332	33.17

If 65 or over, and this is your primary residence, you may be eligible for a Sr. Citizen exemption. You must apply by 3/1. For more information, call your assessor at 716/942-6016 Town Clerk/Tax Collector Office has been moved to the

Front of the building. Please use front door.

Taxes from one or more prior levies remain due and owing as of 12/10/12. For payment information contact the County Treasurers

Property description(s): 62 05 06

PENALTY SCHEDULE Penalty/Interest

Amount

Total Due

Due By:

Apply For Third Party Notification By: 11/30/2014

CHECK BOX [] AND RETURN ENTIRE BILL FOR RECEIPT

2014 TOWN & COUNTY TAXES RECEIVER'S STUB

Ashford Town of: School: West Valley Central

Property Address: 9326 Us Rte 219

Frank Donna J 9326 Us Rte 219 West Valley, NY 14171 Pay By:

Bill No. 042200 28.002-1-7

Bank Code

TOTAL TAXES DUE \$2,664.91

000429

** Prior Taxes Due **



* For Fiscal Year 01/01/2014 to 12/31/2014

* Warrant Date 12/11/2013

Bill No. Sequence No.

000429

Page No. 2 of 2

379

MAKE CHECKS PAYABLE TO:

Patricia R Dashnaw, Tax Coll

PO Box 306

West Valley, NY 14171

716-942-6016 ext 8

TO PAY IN PERSON

Ashford Community Center 9377 Route 240 West Valley Jan Tu/Th 8-5 W 5-7 Sat 9-11

Feb Tu 8-2 Th 12-5 Mar Tu 8-2 Th 12-5

Frank Donna J 9326 Us Rte 219 West Valley, NY 14171

SWIS S/B/L ADDRESS & LEGAL DESCRIPTION & CK DIGIT

28.002-1-7 042200 Address: 9326 Us Rte 219

Town of: Ashford

West Valley Central School:

NYS Tax & Finance School District Code:

210 - 1 Family Res Roll Sect. 1

2.72

Parcel Acreage:

Account No. 0263

Bank Code

CNTY 19,991,024 **Estimated State Aid:**

59,200

62.00

95,484

TOWN 144,476

PROPERTY TAXPAYER'S BILL OF RIGHTS

The Total Assessed Value of this property is:

The Uniform Percentage of Value used to establish assessments in your municipality was: The assessor estimates the Full Market Value of this property as of July 1, 2012 was:

If you feel your assessment is too high, you have the right to seek a reduction in the future. For further information, please talk to your assessor or go to www.cattco.org/real_property. Please note that the period for filing complaints

on the above assessment has passed.

Value Tax Purpose Full Value Estimate Value Exemption Exemption Tax Purpose Full Value Estimate

PROPERTY TAXES

Taxing Purpose

Total Tax Levy

% Change From **Prior Year**

Taxable Assessed Value or Units

Rates per \$1000 <u>or per Unit</u>

Tax Amount

Property description(s): 62 05 06

Penalty/Interest	<u>Amount</u>	Total Due
0.00	2,664.91	2,664.91
26.65	2,664.91	2,691.56
53.30	2,664.91	2,718.21
	0.00 26.65	0.00 2,664.91 26.65 2,664.91

TOTAL TAXES DUE

\$2,664.91

Apply For Third Party Notification By: 11/30/2014

CHECK BOX [] AND RETURN ENTIRE BILL FOR RECEIPT

2014 TOWN & COUNTY TAXES

RECEIVER'S STUB

Pay By: 01/31/2014 0.00

> 02/28/2014 03/31/2014

2,664.91 26.65 2,664.91 2,664.91 53.30

2,664,91 2,691.56 2,718.21

Bill No. 000429 042200 28.002-1-7

Bank Code

TOTAL TAXES DUE \$2,664.91

** Prior Taxes Due **

Frank Donna J 9326 Us Rte 219 West Valley, NY 14171

Town of:

School:

Property Address:

Ashford

West Valley Central

9326 Us Rte 219



* For Fiscal Year 01/01/2014 to 12/31/2014

* Warrant Date 12/11/2013

Bill No. Sequence No.

000430

Page No.

380 1 of 1

MAKE CHECKS PAYABLE TO:

Patricia R Dashnaw, Tax Coll

West Valley, NY 14171

716-942-6016 ext 8

PO Box 306

TO PAY IN PERSON

Ashford Community Center 9377 Route 240 West Valley Jan Tu/Th 8-5 W 5-7 Sat 9-11

Feb Tu 8-2 Th 12-5 Mar Tu 8-2 Th 12-5

Frank Donna J 9326 US Rte 219 West Valley, NY 14171 SWIS S/B/L ADDRESS & LEGAL DESCRIPTION & CK DIGIT

28.002-1-45 042200 Address: Us Rte 219 Town of: Ashford

West Valley Central School:

NYS Tax & Finance School District Code:

314 - Rural vac<10 Roll Sect. 1 **Parcel Dimensions:** 49.00 X 75.00

Account No.

Bank Code

CNTY 19,991,024 **Estimated State Aid:** 400

62.00

TOWN 144,476

PROPERTY TAXPAYER'S BILL OF RIGHTS

The Total Assessed Value of this property is:

The Uniform Percentage of Value used to establish assessments in your municipality was: The assessor estimates the Full Market Value of this property as of July 1, 2012 was:

If you feel your assessment is too high, you have the right to seek a reduction in the future. For further information, please talk to your assessor or go to www.cattco.org/real_property. Please note that the period for filing complaints

on the above assessment has passed.

on the above asse	ssment nas passeu.					
Exemption	Value Tax Purpose	Full Value Estimate	<u>Exemption</u>	<u>Value</u>	Tax Purpose	Full Value Estimate

PROPERTY TAXES <u>Taxing Purpose</u>		Total Tax Levy	% Change From <u>Prior Year</u>	Taxable Assessed Value or Units	Rates per \$1000 or per Unit	Tax Amount
County Tax - 2014		1,022,579	5.0	400.00	13.406789	5.36
Medicaid		600,078	-2.0	400.00	7.867488	3.15
Town Tax - 2014		414,872	36.5	400.00	5.419489	2.17
School Relevy						16.95
West Valley Fire	TOTAL	167,093	0.0	400.00	2.094571	0.84
If 65 or over, and this is	s your primar	y residence, you may be				
eligible for a Sr. Citizen	n exemption	You must apply by 3/1.				

For more information, call your assessor at 716/942-6016 Town Clerk/Tax Collector Office has been moved to the

Front of the building. Please use front door.

Taxes from one or more prior levies remain due and owing as of 12/10/12. For payment information contact the County Treasurers Office at 716/701-3296 or 716/938-2290.

Property description(s): 62 05 06

PENALTY SCHEDULE	Penalty/Interest	Amount	Total Due	TOTAL TAVES DUE
Due By: 01/31/2014	0.00	28.47	28.47	TOTAL TAXES DUE
02/28/2014	0.28	28.47	28.75	
03/31/2014	0.57	28.47	29.04	

\$28.47

** Prior Taxes Due **

Apply For Third Party Notification By: 11/30/2014

CHECK BOX [] AND RETURN ENTIRE BILL FOR RECEIPT

Bill No. 000430 2014 TOWN & COUNTY TAXES 042200 RECEIVER'S STUB 28.002-1-45 Ashford Town of: Pay By: 01/31/2014 **Bank Code** 0.00 28.47 28.47 School: West Valley Central 02/28/2014 0.28 28.47 28.75 Property Address: Us Rte 219 TOTAL TAXES DUE 03/31/2014 28.47 29.04 0.57 \$28.47

Frank Donna J 9326 US Rte 219 West Valley, NY 14171



* For Fiscal Year 01/01/2014 to 12/31/2014

* Warrant Date 12/11/2013

Bill No. Sequence No.

000431

Page No. 1 of 1

381

MAKE CHECKS PAYABLE TO:

Patricia R Dashnaw, Tax Coll PO Box 306

West Valley, NY 14171

716-942-6016 ext 8

TO PAY IN PERSON

Ashford Community Center 9377 Route 240 West Valley Jan Tu/Th 8-5 W 5-7 Sat 9-11 Feb Tu 8-2 Th 12-5

Mar Tu 8-2 Th 12-5

Frank Garv C Frank Bonnie L SWIS S/B/L ADDRESS & LEGAL DESCRIPTION & CK DIGIT

20.004-1-53 042200 Address: 5370 Hillview Dr

Town of: Ashford

West Valley Central School:

NYS Tax & Finance School District Code:

210 - 1 Family Res Roll Sect. 1 **Parcel Dimensions:** 128.00 X 187.00

Account No.

Bank Code

CNTY 19,991,024 **Estimated State Aid:**

64,300

62.00

103,710

TOWN 144,476

PROPERTY TAXPAYER'S BILL OF RIGHTS

5370 Hillview Dr

West Valley, NY 14171

The Total Assessed Value of this property is:

The Uniform Percentage of Value used to establish assessments in your municipality was: The assessor estimates the Full Market Value of this property as of July 1, 2012 was:

If you feel your assessment is too high, you have the right to seek a reduction in the future. For further information, please talk to your assessor or go to www.cattco.org/real_property. Please note that the period for filing complaints on the above assessment has passed.

Value Tax Purpose Full Value Estimate Value Exemption Exemption Tax Purpose Full Value Estimate Wvet C/t 7,440 COUNTY/TOWN 12,000

PROPERTY TAXES <u>Taxing Purpose</u>	Total Tax Levy	% Change From <u>Prior Year</u>	Taxable Assessed Value or Units	Rates per \$1000 or per Unit	Tax Amount
County Tax - 2014	1,022,579	5.0	56,860.00	13.406789	762.31
Medicaid	600,078	-2.0	56,860.00	7.867488	447.35
Town Tax - 2014	414,872	36.5	56,860.00	5.419489	308.15
West Valley Fire TOTAL	167,093	0.0	64,300.00	2.094571	134.68
West Valley Light TOTAL	9,239	0.0	64,300.00	.743235	47.79
If 65 or over and this is your prime	ry residence, you may be				

If 65 or over, and this is your primary residence, you may be eligible for a Sr. Citizen exemption. You must apply by 3/1. For more information, call your assessor at 716/942-6016 Town Clerk/Tax Collector Office has been moved to the Front of the building. Please use front door.

Property description(s): 15 05 06

PENALTY SCHEDULE	Penalty/Interest	Amount	Total Due	TOTAL TAVECDIE
Due By: 01/31/2014	0.00	1,700.28	1,700.28	TOTAL TAXES DUE
02/28/2014	17.00	1,700.28	1,717.28	
03/31/2014	34.01	1,700.28	1,734.29	

\$1,700.28

Apply For Third Party Notification By: 11/30/2014

CHECK BOX [] AND RETURN ENTIRE BILL FOR RECEIPT

Bill No. 000431 2014 TOWN & COUNTY TAXES 042200 RECEIVER'S STUB 20.004-1-53 Ashford Town of: Pay By: 01/31/2014 **Bank Code** 0.00 1,700.28 1,700.28 School: West Valley Central 02/28/2014 17.00 1,700.28 1,717.28 Property Address: 5370 Hillview Dr TOTAL TAXES DUE 03/31/2014 34.01 1,700.28 1,734.29 \$1,700.28

Frank Gary C Frank Bonnie L 5370 Hillview Dr West Valley, NY 14171



* For Fiscal Year 01/01/2014 to 12/31/2014

* Warrant Date 12/11/2013

Bill No. Sequence No.

000432

Page No.

382 1 of 1

MAKE CHECKS PAYABLE TO:

Patricia R Dashnaw, Tax Coll PO Box 306

West Valley, NY 14171

716-942-6016 ext 8

TO PAY IN PERSON

Ashford Community Center 9377 Route 240 West Valley Jan Tu/Th 8-5 W 5-7 Sat 9-11

Feb Tu 8-2 Th 12-5 Mar Tu 8-2 Th 12-5

Frank Larry A Frank Patricia D 10038 Rte 219

West Valley, NY 14171

SWIS S/B/L ADDRESS & LEGAL DESCRIPTION & CK DIGIT

19.002-1-31 042200 Address: Us Rte 219 Town of: Ashford

West Valley Central School:

NYS Tax & Finance School District Code:

600

968

62.00

314 - Rural vac<10 Roll Sect. 1 **Parcel Dimensions:** 80.00 X 88.00

Account No.

Bank Code

Estimated State Aid:

CNTY 19,991,024

TOWN 144,476

PROPERTY TAXPAYER'S BILL OF RIGHTS

The Total Assessed Value of this property is:

Town Clerk/Tax Collector Office has been moved to the

Front of the building. Please use front door.

The Uniform Percentage of Value used to establish assessments in your municipality was:

The assessor estimates the Full Market Value of this property as of July 1, 2012 was:

If you feel your assessment is too high, you have the right to seek a reduction in the future. For further information, please talk to your assessor or go to www.cattco.org/real_property. Please note that the period for filing complaints on the above assessment has passed.

Value Tax Purpose Full Value Estimate Value Exemption Exemption Tax Purpose Full Value Estimate

PROPERTY TAXES Taxing Purpose		Total Tax Levy	% Change From <u>Prior Year</u>	Taxable Assessed Value or Units	Rates per \$1000 or per Unit	Tax Amount		
County Tax - 2014		1,022,579	5.0	600.00	13.406789	8.04		
Medicaid		600,078	-2.0	600.00	7.867488	4.72		
Town Tax - 2014		414,872	36.5	600.00	5.419489	3.25		
West Valley Fire T	OTAL	167,093	0.0	600.00	2.094571	1.26		
If 65 or over, and this is your primary residence, you may be								
eligible for a Sr. Citizen exemption. You must apply by 3/1.								
For more information, ca	For more information, call your assessor at 716/942-6016							

Property description(s): 75 06 06

PENALTY SCHEDULE	Penalty/Interest	Amount	Total Due	тот
Due By: 01/31/2014	0.00	17.27	17.27	TOT
02/28/2014	0.17	17.27	17.44	
03/31/2014	0.35	17.27	17.62	

TAL TAXES DUE

\$17.27

Apply For Third Party Notification By: 11/30/2014

CHECK BOX [] AND RETURN ENTIRE BILL FOR RECEIPT

Bill No. 000432 2014 TOWN & COUNTY TAXES 042200 19.002-1-31 RECEIVER'S STUB Town of: Ashford Pay By: 01/31/2014 **Bank Code** 0.00 17.27 17.27 School: West Valley Central 02/28/2014 0.17 17.27 17.44 Property Address: Us Rte 219 TOTAL TAXES DUE 03/31/2014 17.27 17.62 0.35 \$17.27

Frank Larry A Frank Patricia D 10038 Rte 219 West Valley, NY 14171



* For Fiscal Year 01/01/2014 to 12/31/2014

* Warrant Date 12/11/2013

Bill No. Sequence No. Page No.

000433 383

1 of 1

MAKE CHECKS PAYABLE TO:

Patricia R Dashnaw, Tax Coll PO Box 306

West Valley, NY 14171

716-942-6016 ext 8

TO PAY IN PERSON

Ashford Community Center 9377 Route 240 West Valley Jan Tu/Th 8-5 W 5-7 Sat 9-11 Feb Tu 8-2 Th 12-5

Mar Tu 8-2 Th 12-5

Frank Larry A Frank Patricia D 10038 Rte 219 West Valley, NY 14171

SWIS S/B/L ADDRESS & LEGAL DESCRIPTION & CK DIGIT

19.002-1-33.2 042200 Address: 10038 Us Rte 219

Town of: Ashford

West Valley Central School:

NYS Tax & Finance School District Code:

270 - Mfg housing Roll Sect. 1

Parcel Acreage: Account No.

11.75

49,500

62.00

Bank Code

Estimated State Aid:

CNTY 19,991,024

TOWN 144,476

PROPERTY TAXPAYER'S BILL OF RIGHTS

The Total Assessed Value of this property is:

The Uniform Percentage of Value used to establish assessments in your municipality was:

The assessor estimates the Full Market Value of this property as of July 1, 2012 was:

79,839 If you feel your assessment is too high, you have the right to seek a reduction in the future. For further information, please talk to your assessor or go to www.cattco.org/real_property. Please note that the period for filing complaints

on the above assessment has passed.

Value Tax Purpose Full Value Estimate Value Tax Purpose Exemption Exemption Full Value Estimate Aged C/t/s 24,750 COUNTY 39,919 Aged C/t/s 24.750 TOWN 39,919

PROPERTY TAXES Taxing Purpose		Total Tax Levy	% Change From Prior Year	Taxable Assessed Value or Units	Rates per \$1000 or per Unit	Tax Amount	
Tuning Tun pose		1000110111011	<u> </u>		or per come		
County Tax - 2014		1,022,579	5.0	24,750.00	13.406789	331.82	
Medicaid		600,078	-2.0	24,750.00	7.867488	194.72	
Town Tax - 2014		414,872	36.5	24,750.00	5.419489	134.13	
West Valley Fire T	TOTAL	167,093	0.0	49,500.00	2.094571	103.68	
If 65 or over, and this is your primary residence, you may be							
eligible for a Sr. Citizen exemption. You must apply by 3/1.							
For more information, call your assessor at 716/942-6016							

Property description(s): 01/75 06 06/07

Front of the building. Please use front door.

Town Clerk/Tax Collector Office has been moved to the

Penaity/Interest	Amount	<u> 1 otai Due</u>
0.00	764.35	764.35
7.64	764.35	771.99
15.29	764.35	779.64
	0.00 7.64	0.00 764.35 7.64 764.35

TOTAL TAXES DUE

\$764.35

Apply For Third Party Notification By: 11/30/2014

CHECK BOX [] AND RETURN ENTIRE BILL FOR RECEIPT

Bill No. 000433 2014 TOWN & COUNTY TAXES 042200 19.002-1-33.2 RECEIVER'S STUB Ashford Town of: Pay By: 01/31/2014 **Bank Code** 0.00 764.35 764.35 School: West Valley Central 02/28/2014 7.64 764.35 771.99 Property Address: 10038 Us Rte 219 TOTAL TAXES DUE 03/31/2014 15.29 764.35 779.64 \$764.35

Frank Larry A Frank Patricia D 10038 Rte 219 West Valley, NY 14171



* For Fiscal Year 01/01/2014 to 12/31/2014

* Warrant Date 12/11/2013

Bill No. Sequence No.

48.00

000434 384

Page No. 1 of 1

MAKE CHECKS PAYABLE TO:

Patricia R Dashnaw, Tax Coll PO Box 306

West Valley, NY 14171 716-942-6016 ext 8

TO PAY IN PERSON

Ashford Community Center 9377 Route 240 West Valley Jan Tu/Th 8-5 W 5-7 Sat 9-11 Feb Tu 8-2 Th 12-5 Mar Tu 8-2 Th 12-5

Frank Larry A Frank Patricia D 10038 Us Rte 219 West Valley, NY 14171

SWIS S/B/L ADDRESS & LEGAL DESCRIPTION & CK DIGIT

19.002-1-33.3 042200 Address: Us Rte 219 Town of: Ashford

West Valley Central School:

NYS Tax & Finance School District Code:

322 - Rural vac>10 Roll Sect. 1

Parcel Acreage:

Account No.

Bank Code

CNTY 19,991,024 **Estimated State Aid:** 16,900

62.00

27,258

TOWN 144,476

PROPERTY TAXPAYER'S BILL OF RIGHTS

The Total Assessed Value of this property is:

The Uniform Percentage of Value used to establish assessments in your municipality was: The assessor estimates the Full Market Value of this property as of July 1, 2012 was:

If you feel your assessment is too high, you have the right to seek a reduction in the future. For further information, please talk to your assessor or go to www.cattco.org/real_property. Please note that the period for filing complaints

on the above assessment has passed.

Exemption	<u>Value</u>	Tax Purpose	Full Value Estimate	Exemption	<u>Value</u>	Tax Purpose	Full Value Estimate
-----------	--------------	-------------	---------------------	------------------	--------------	-------------	---------------------

PROPERTY TAXES Taxing Purpose	Total Tax Levy	% Change From <u>Prior Year</u>	Taxable Assessed Value or Units	Rates per \$1000 or per Unit	Tax Amount	
County Tax - 2014	1,022,579	5.0	16,900.00	13.406789	226.57	
Medicaid	600,078	-2.0	16,900.00	7.867488	132.96	
Town Tax - 2014	414,872	36.5	16,900.00	5.419489	91.59	
West Valley Fire TOT	AL 167,093	0.0	16,900.00	2.094571	35.40	
If 65 or over, and this is you	r primary residence, you may be					
eligible for a Sr. Citizen exemption. You must apply by 3/1.						
For more information, call your assessor at 716/942-6016						
Town Clerk/Tax Collector O	ffice has been moved to the					

Property description(s): 1,75,6,6

Front of the building. Please use front door.

PENALTY SCHEDULE	Penalty/Interest	Amount	Total Due	TOTAL TAVECDIE
Due By: 01/31/2014	0.00	486.52	486.52	TOTAL TAXES DUE
02/28/2014	4.87	486.52	491.39	
03/31/2014	9.73	486.52	496.25	

\$486.52

Apply For Third Party Notification By: 11/30/2014

CHECK BOX [] AND RETURN ENTIRE BILL FOR RECEIPT

Bill No. 000434 2014 TOWN & COUNTY TAXES 042200 19.002-1-33.3 RECEIVER'S STUB Ashford Town of: Pay By: 01/31/2014 **Bank Code** 0.00 486.52 486.52 School: West Valley Central 02/28/2014 4.87 486.52 491.39 Property Address: Us Rte 219 TOTAL TAXES DUE 03/31/2014 9.73 486.52 496.25 \$486.52

Frank Larry A Frank Patricia D 10038 Us Rte 219 West Valley, NY 14171



* For Fiscal Year 01/01/2014 to 12/31/2014

* Warrant Date 12/11/2013

Bill No. Sequence No.

45.62

000436 385

Page No. 1 of 1

MAKE CHECKS PAYABLE TO:

Patricia R Dashnaw, Tax Coll PO Box 306

716-942-6016 ext 8

West Valley, NY 14171

TO PAY IN PERSON

Ashford Community Center 9377 Route 240 West Valley Jan Tu/Th 8-5 W 5-7 Sat 9-11

Feb Tu 8-2 Th 12-5 Mar Tu 8-2 Th 12-5

Frank Wavne R Frank Larry A 10038 Us Řte 219 West Valley, NY 14171 SWIS S/B/L ADDRESS & LEGAL DESCRIPTION & CK DIGIT

19.002-1-33.1 042200 Address: 10008 Us Rte 219

Town of: Ashford

West Valley Central School:

NYS Tax & Finance School District Code:

105 - Vac farmland Roll Sect. 1

Parcel Acreage:

Account No. 0262

Bank Code

Estimated State Aid:

20,800

62.00

33.548

CNTY 19,991,024

TOWN 144,476

PROPERTY TAXPAYER'S BILL OF RIGHTS

The Total Assessed Value of this property is:

The Uniform Percentage of Value used to establish assessments in your municipality was: The assessor estimates the Full Market Value of this property as of July 1, 2012 was:

If you feel your assessment is too high, you have the right to seek a reduction in the future. For further information, please talk to your assessor or go to www.cattco.org/real_property. Please note that the period for filing complaints on the above assessment has passed.

Value Tax Purpose Full Value Estimate Value Exemption Exemption Tax Purpose Full Value Estimate

PROPERTY TAXES	7 0.		% Change From	Taxable Assessed Value or Units	Rates per \$1000	m		
Taxing Purpose	101	tal Tax Levy	Prior Year		or per Unit	Tax Amount		
County Tax - 2014		1,022,579	5.0	20,800.00	13.406789	278.86		
Medicaid		600,078	-2.0	20,800.00	7.867488	163.64		
Town Tax - 2014		414,872	36.5	20,800.00	5.419489	112.73		
West Valley Fire TO	OTAL	167,093	0.0	20,800.00	2.094571	43.57		
If 65 or over, and this is your primary residence, you may be								
eligible for a Sr. Citizen exemption. You must apply by 3/1.								
For more information, cal	For more information, call your assessor at 716/942-6016							

Property description(s): 01/75 06 06/07

Front of the building. Please use front door.

Town Clerk/Tax Collector Office has been moved to the

Penalty/Interest	Amount	Total Due
0.00	598.80	598.80
5.99	598.80	604.79
11.98	598.80	610.78
	0.00 5.99	0.00 598.80 5.99 598.80

TOTAL TAXES DUE

\$598.80

Apply For Third Party Notification By: 11/30/2014

CHECK BOX [] AND RETURN ENTIRE BILL FOR RECEIPT

Bill No. 000436 2014 TOWN & COUNTY TAXES 042200 19.002-1-33.1 RECEIVER'S STUB Ashford Town of: Pay By: 01/31/2014 **Bank Code** 0.00 598.80 598.80 School: West Valley Central 02/28/2014 5.99 598.80 604.79 Property Address: 10008 Us Rte 219 TOTAL TAXES DUE 03/31/2014 11.98 598.80 610.78 \$598.80

Frank Wayne R Frank Larry A 10038 Us Řte 219 West Valley, NY 14171



* For Fiscal Year 01/01/2014 to 12/31/2014

* Warrant Date 12/11/2013

Bill No. Sequence No.

000437

Page No.

386 1 of 1

MAKE CHECKS PAYABLE TO:

Patricia R Dashnaw, Tax Coll PO Box 306

West Valley, NY 14171 716-942-6016 ext 8

TO PAY IN PERSON

Ashford Community Center 9377 Route 240 West Valley Jan Tu/Th 8-5 W 5-7 Sat 9-11 Feb Tu 8-2 Th 12-5

Mar Tu 8-2 Th 12-5

Frank Wavne R 4932 Fenton Hill Rd West Valley, NY 14171

SWIS S/B/L ADDRESS & LEGAL DESCRIPTION & CK DIGIT

19.002-1-33.4 042200 Address: Us Rte 219 Town of: Ashford

West Valley Central School:

NYS Tax & Finance School District Code:

105 - Vac farmland Roll Sect. 1 43.35

10,600

62.00

17.097

Parcel Acreage: Account No.

Estimated State Aid:

Bank Code

CNTY 19,991,024

TOWN 144,476

PROPERTY TAXPAYER'S BILL OF RIGHTS

The Total Assessed Value of this property is:

The Uniform Percentage of Value used to establish assessments in your municipality was:

The assessor estimates the Full Market Value of this property as of July 1, 2012 was: If you feel your assessment is too high, you have the right to seek a reduction in the future. For further information,

please talk to your assessor or go to www.cattco.org/real_property. Please note that the period for filing complaints on the above assessment has passed.

Value Tax Purpose Exemption

Exemption	<u>Value</u>	Tax Purpose	Full Value Estimate	Exemption	Value	Tax Purpose	Full Value Estimate

PROPERTY TAXES Taxing Purpose	Total Tax Levy	% Change From <u>Prior Year</u>	Taxable Assessed Value or Units	Rates per \$1000 or per Unit	Tax Amount	
County Tax - 2014	1,022,579	5.0	10,600.00	13.406789	142.11	
Medicaid	600,078	-2.0	10,600.00	7.867488	83.40	
Town Tax - 2014	414,872	36.5	10,600.00	5.419489	57.45	
West Valley Fire TO	OTAL 167,093	0.0	10,600.00	2.094571	22.20	
If 65 or over, and this is yo	our primary residence, you may be					
eligible for a Sr. Citizen exemption. You must apply by 3/1.						
For more information, call your assessor at 716/942-6016						
Town Clerk/Tax Collector	Office has been moved to the					

Property description(s): 1,75,6,6

Front of the building. Please use front door.

Penalty/Interest	<u>Amount</u>	Total Due
0.00	305.16	305.16
3.05	305.16	308.21
6.10	305.16	311.26
	0.00 3.05	0.00 305.16 3.05 305.16

TOTAL TAXES DUE

6.10

\$305.16

000437

\$305.16

Apply For Third Party Notification By: 11/30/2014

CHECK BOX [] AND RETURN ENTIRE BILL FOR RECEIPT

Bill No. 2014 TOWN & COUNTY TAXES 042200 19.002-1-33.4 RECEIVER'S STUB Ashford Town of: 305.16 Bank Code Pay By: 01/31/2014 0.00 305.16 School: West Valley Central 02/28/2014 3.05 305.16 308.21 Property Address: Us Rte 219 TOTAL TAXES DUE 03/31/2014 305.16 311.26

Frank Wayne R 4932 Fenton Hill Rd West Valley, NY 14171



* For Fiscal Year 01/01/2014 to 12/31/2014

* Warrant Date 12/11/2013

Bill No. Sequence No.

4.44

000439

Page No.

387 1 of 1

MAKE CHECKS PAYABLE TO:

Patricia R Dashnaw, Tax Coll

PO Box 306 West Valley, NY 14171

716-942-6016 ext 8

TO PAY IN PERSON

Ashford Community Center 9377 Route 240 West Valley Jan Tu/Th 8-5 W 5-7 Sat 9-11 Feb Tu 8-2 Th 12-5

Mar Tu 8-2 Th 12-5

Franks Timothy M 7333 Erica

N. Tonawanda, NY 14120

SWIS S/B/L ADDRESS & LEGAL DESCRIPTION & CK DIGIT

19.001-2-22 042200

Address: Connoisarauley Rd

Town of: Ashford

School: West Valley Central

NYS Tax & Finance School District Code:

323 - Vacant rural Roll Sect. 1

Parcel Acreage: 1245

Account No.

Bank Code

CNTY 19,991,024 **Estimated State Aid:** 900

62.00

TOWN 144,476

PROPERTY TAXPAYER'S BILL OF RIGHTS

The Total Assessed Value of this property is:

The Uniform Percentage of Value used to establish assessments in your municipality was: The assessor estimates the Full Market Value of this property as of July 1, 2012 was:

1,452 If you feel your assessment is too high, you have the right to seek a reduction in the future. For further information, please talk to your assessor or go to www.cattco.org/real_property. Please note that the period for filing complaints

on the above assessment has passed.

Value Tax Purpose Full Value Estimate Value Exemption Exemption Tax Purpose Full Value Estimate

PROPERTY TAXES		% Change From	Taxable Assessed Value or Units	Rates per \$1000	
Taxing Purpose	Total Tax Levy	Prior Year		<u>or per Unit</u>	Tax Amount
County Tax - 2014	1,022,579	5.0	900.00	13.406789	12.07
Medicaid	600,078	-2.0	900.00	7.867488	7.08
Town Tax - 2014	414,872	36.5	900.00	5.419489	4.88
West Valley Fire	TOTAL 167,093	0.0	900.00	2.094571	1.89
If 65 or over, and this is your primary residence, you may be					
eligible for a Sr. Citizen exemption. You must apply by 3/1.					
For more information, call your assessor at 716/942-6016					
Town Clerk/Tax Collect	or Office has been moved to the				

Property description(s): 01 06 07

Front of the building. Please use front door.

PENALTY SCHEDULE	Penaity/Interest	Amount	<u> 1 otal Due</u>	TO
Due By: 01/31/2014	0.00	25.92	25.92	TO
02/28/2014	0.26	25.92	26.18	
03/31/2014	0.52	25.92	26.44	

TAL TAXES DUE

\$25.92

Apply For Third Party Notification By: 11/30/2014

CHECK BOX [] AND RETURN ENTIRE BILL FOR RECEIPT

Bill No. 000439 2014 TOWN & COUNTY TAXES 042200 19.001-2-22 RECEIVER'S STUB Ashford Town of: 25.92 Bank Code Pay By: 01/31/2014 0.00 25.92 School: West Valley Central 02/28/2014 0.26 25.92 26.18 Property Address: Connoisarauley Rd TOTAL TAXES DUE 25.92 03/31/2014 0.52 26.44 \$25.92

Franks Timothy M 7333 Erica

N. Tonawanda, NY 14120



* For Fiscal Year 01/01/2014 to 12/31/2014

* Warrant Date 12/11/2013

Bill No. Sequence No.

000441

Page No.

388 1 of 1

MAKE CHECKS PAYABLE TO:

Patricia R Dashnaw, Tax Coll PO Box 306

West Valley, NY 14171

716-942-6016 ext 8

TO PAY IN PERSON

Ashford Community Center 9377 Route 240 West Valley Jan Tu/Th 8-5 W 5-7 Sat 9-11 Feb Tu 8-2 Th 12-5

Mar Tu 8-2 Th 12-5

Frentz Derek Garey Tiffany 6557 Boberg Rd West Valley, NY 14171

SWIS S/B/L ADDRESS & LEGAL DESCRIPTION & CK DIGIT

10.004-1-23.3 042200 Address: 6557 Boberg Rd

Town of: Ashford Griffith Institute School:

NYS Tax & Finance School District Code:

210 - 1 Family Res Roll Sect. 1

Parcel Acreage: 5.75

Account No.

Bank Code

Estimated State Aid:

CNTY 19,991,024 TOWN 144,476

53,800

62.00

86,774

PROPERTY TAXPAYER'S BILL OF RIGHTS

The Total Assessed Value of this property is:

For more information, call your assessor at 716/942-6016 Town Clerk/Tax Collector Office has been moved to the

Front of the building. Please use front door.

The Uniform Percentage of Value used to establish assessments in your municipality was: The assessor estimates the Full Market Value of this property as of July 1, 2012 was:

If you feel your assessment is too high, you have the right to seek a reduction in the future. For further information, please talk to your assessor or go to www.cattco.org/real_property. Please note that the period for filing complaints on the above assessment has passed.

Value Tax Purpose Full Value Estimate Value Exemption Exemption Tax Purpose Full Value Estimate

PROPERTY TAXES		% Change From	Taxable Assessed Value or Units	Rates per \$1000	
Taxing Purpose	Total Tax Levy	Prior Year		or per Unit	Tax Amount
County Tax - 2014	1,022,579	5.0	53,800.00	13.406789	721.29
Medicaid	600,078	-2.0	53,800.00	7.867488	423.27
Town Tax - 2014	414,872	36.5	53,800.00	5.419489	291.57
School Relevy					1,908.88
West Valley Fire TOTAL	167,093	0.0	53,800.00	2.094571	112.69
If 65 or over, and this is your primary residence, you may be					
eligible for a Sr. Citizen exemption. You must apply by 3/1.					

Property description(s): 73-6-6

PENALTY SCHEDULE	Penalty/Interest	Amount	Total Due	тот
Due By: 01/31/2014	0.00	3,457.70	3,457.70	TOT
02/28/2014	34.58	3,457.70	3,492.28	
03/31/2014	69.15	3,457.70	3,526.85	

TAL TAXES DUE

\$3,457.70

Apply For Third Party Notification By: 11/30/2014

CHECK BOX [] AND RETURN ENTIRE BILL FOR RECEIPT

Bill No. 000441 2014 TOWN & COUNTY TAXES 042200 10.004-1-23.3 RECEIVER'S STUB Ashford Town of: Pay By: 01/31/2014 **Bank Code** 0.00 3,457,70 3,457.70 School: Griffith Institute 02/28/2014 34.58 3,457.70 3,492.28 Property Address: TOTAL TAXES DUE 6557 Boberg Rd 03/31/2014 69.15 3,457.70 3,526.85 \$3,457.70

Frentz Derek Garey Tiffany 6557 Boberg Rd West Valley, NY 14171



* For Fiscal Year 01/01/2014 to 12/31/2014

MAKE CHECKS PAYABLE TO:

Patricia R Dashnaw, Tax Coll

West Valley, NY 14171

716-942-6016 ext 8

PO Box 306

* Warrant Date 12/11/2013

Bill No. Sequence No.

4.33

Page No.

000443

389 1 of 1

TO PAY IN PERSON

Ashford Community Center 9377 Route 240 West Valley Jan Tu/Th 8-5 W 5-7 Sat 9-11

Feb Tu 8-2 Th 12-5

Mar Tu 8-2 Th 12-5

Fruci Vincent T 1065 Seneca Creek Rd PO Box 304 West Seneca, NY 14224

West Valley Central NYS Tax & Finance School District Code: Roll Sect. 1

312 - Vac w/imprv

5,900

62.00

9.516

Tax Purpose

.560332

SWIS S/B/L ADDRESS & LEGAL DESCRIPTION & CK DIGIT

28.002-1-28

Ashford

Us Rte 219

Parcel Acreage: Account No.

Estimated State Aid:

Value

Bank Code

042200

Address:

Town of:

School:

Exemption

5,900.00

CNTY 19,991,024

TOWN 144,476

Full Value Estimate

PROPERTY TAXPAYER'S BILL OF RIGHTS

The Total Assessed Value of this property is:

The Uniform Percentage of Value used to establish assessments in your municipality was: The assessor estimates the Full Market Value of this property as of July 1, 2012 was:

Full Value Estimate

If you feel your assessment is too high, you have the right to seek a reduction in the future. For further information, please talk to your assessor or go to www.cattco.org/real_property. Please note that the period for filing complaints

on the above assessment has passed. Value Tax Purpose Exemption

PROPERTY TAXE Taxing Purpose	<u> </u>	Total Tax Levy	% Change From <u>Prior Year</u>	Taxable Assessed Value or Units	Rates per \$1000 or per Unit	Tax Amount
County Tax - 2014		1,022,579	5.0	5,900.00	13.406789	79.10
Medicaid		600,078	-2.0	5,900.00	7.867488	46.42
Town Tax - 2014		414,872	36.5	5,900.00	5.419489	31.97
West Valley Fire	TOTAL	167,093	0.0	5,900.00	2.094571	12.36

0.0

West Valley Fire TOTAL 167,093 Ashford Light TOTAL 2,311 If 65 or over, and this is your primary residence, you may be eligible for a Sr. Citizen exemption. You must apply by 3/1. For more information, call your assessor at 716/942-6016 Town Clerk/Tax Collector Office has been moved to the Front of the building. Please use front door.

Property description(s): 53 05 06 NRF

PENALTY SCHEDULE Penalty/Interest Amount **Total Due** TOTAL TAXES DUE Due By: 01/31/2014 0.00 173.16 173.16 02/28/2014 173.16 174.89 1.73 03/31/2014 3.46 173.16 176.62

\$173.16

3.31

Apply For Third Party Notification By: 11/30/2014

CHECK BOX [] AND RETURN ENTIRE BILL FOR RECEIPT

2014 TOWN & COUNTY TAXES RECEIVER'S STUB

03/31/2014

Bill No. 000443 042200 28.002-1-28

Pay By: 01/31/2014 0.00 173.16 02/28/2014 1.73 173.16

3.46

Bank Code 173.16 174.89 176.62

TOTAL TAXES DUE

\$173.16

Fruci Vincent T 1065 Seneca Creek Rd PO Box 304 West Seneca, NY 14224

Town of:

School:

Property Address:

Ashford

Us Rte 219

West Valley Central



173.16

* For Fiscal Year 01/01/2014 to 12/31/2014

* Warrant Date 12/11/2013

Bill No. Sequence No.

000444

Roll Sect. 1

Page No.

390 1 of 1

MAKE CHECKS PAYABLE TO:

Patricia R Dashnaw, Tax Coll PO Box 306

West Valley, NY 14171

716-942-6016 ext 8

TO PAY IN PERSON

Ashford Community Center 9377 Route 240 West Valley Jan Tu/Th 8-5 W 5-7 Sat 9-11

Feb Tu 8-2 Th 12-5 Mar Tu 8-2 Th 12-5

Fuchs Joseph J Fuchs Donna M 8965 Woodside Dr Eden, NY 14057-1460 SWIS S/B/L ADDRESS & LEGAL DESCRIPTION & CK DIGIT

20.002-2-8 042200 Address: Riceville Rd Town of: Ashford

West Valley Central School:

NYS Tax & Finance School District Code:

Parcel Acreage: 74.00

36,200

62.00

58,387

Account No.

321 - Abandoned ag

Bank Code

Estimated State Aid:

CNTY 19,991,024

TOWN 144,476

PROPERTY TAXPAYER'S BILL OF RIGHTS

The Total Assessed Value of this property is:

The Uniform Percentage of Value used to establish assessments in your municipality was: The assessor estimates the Full Market Value of this property as of July 1, 2012 was:

If you feel your assessment is too high, you have the right to seek a reduction in the future. For further information, please talk to your assessor or go to www.cattco.org/real_property. Please note that the period for filing complaints on the above assessment has passed.

Value Tax Purpose Full Value Estimate Value Exemption Exemption Tax Purpose Full Value Estimate

PROPERTY TAXES Taxing Purpose Total Tax	% Change Fro x Levy Prior Year	om Taxable Assessed Value or Units	Rates per \$1000 or per Unit	Tax Amount
County Tax - 2014 1,0	022,579 5.0	36,200.00	13.406789	485.33
Medicaid 6	600,078 -2.0	36,200.00	7.867488	284.80
Town Tax - 2014	414,872 36.5	36,200.00	5.419489	196.19
School Relevy				1,533.52
West Valley Fire TOTAL	167,093 0.0	36,200.00	2.094571	75.82
If 65 or over, and this is your primary residence,	you may be			
eligible for a Sr. Citizen exemption. You must ap	pply by 3/1.			
For more information, call your assessor at 716/9	942-6016			
Town Clerk/Tax Collector Office has been moved	d to the			

Property description(s): 36 06 06

Front of the building. Please use front door.

Penaity/Interest	<u>Amount</u>	<u> 1 otai Due</u>
0.00	2,575.66	2,575.66
25.76	2,575.66	2,601.42
51.51	2,575.66	2,627.17
	0.00 25.76	0.00 2,575.66 25.76 2,575.66

TOTAL TAXES DUE

\$2,575.66

Apply For Third Party Notification By: 11/30/2014

CHECK BOX [] AND RETURN ENTIRE BILL FOR RECEIPT

Bill No. 000444 2014 TOWN & COUNTY TAXES 042200 RECEIVER'S STUB 20.002-2-8 Ashford Town of: Pay By: 01/31/2014 **Bank Code** 0.00 2,575.66 2,575.66 School: West Valley Central 02/28/2014 25.76 2,575.66 2,601.42 Property Address: Riceville Rd TOTAL TAXES DUE 03/31/2014 51.51 2,627.17 2.575.66 \$2,575.66

Fuchs Joseph J Fuchs Donna M 8965 Woodside Dr Eden, NY 14057-1460



* For Fiscal Year 01/01/2014 to 12/31/2014

* Warrant Date 12/11/2013

Bill No. Sequence No.

000445 391

Page No. 1 of 1

MAKE CHECKS PAYABLE TO:

Patricia R Dashnaw, Tax Coll PO Box 306

West Valley, NY 14171

716-942-6016 ext 8

TO PAY IN PERSON

Ashford Community Center 9377 Route 240 West Valley Jan Tu/Th 8-5 W 5-7 Sat 9-11

Feb Tu 8-2 Th 12-5 Mar Tu 8-2 Th 12-5

Fuller Alfred E Fuller Betty M 10714 Edies Rd Springville, NY 14141 SWIS S/B/L ADDRESS & LEGAL DESCRIPTION & CK DIGIT

10.004-1-28 042200 Address: 10714 Edies Rd

Town of: Ashford

Griffith Institute School:

NYS Tax & Finance School District Code:

34,700

62.00

210 - 1 Family Res Roll Sect. 1 **Parcel Dimensions:** 220.00 X 185.00

Account No.

Bank Code

Estimated State Aid:

CNTY 19,991,024

TOWN 144,476

PROPERTY TAXPAYER'S BILL OF RIGHTS

The Total Assessed Value of this property is:

The Uniform Percentage of Value used to establish assessments in your municipality was: The assessor estimates the Full Market Value of this property as of July 1, 2012 was:

55.968 If you feel your assessment is too high, you have the right to seek a reduction in the future. For further information, please talk to your assessor or go to www.cattco.org/real_property. Please note that the period for filing complaints

on the above assessment has passed.

Value Tax Purpose Full Value Estimate Value Exemption Exemption Tax Purpose Full Value Estimate 8,675 COUNTY/TOWN Cvet C/t 13,992

PROPERTY TAXES			% Change From	Taxable Assessed Value or Units	Rates per \$1000	
Taxing Purpose		Total Tax Levy	Prior Year		or per Unit	Tax Amount
County Tax - 2014		1,022,579	5.0	26,025.00	13.406789	348.91
Medicaid		600,078	-2.0	26,025.00	7.867488	204.75
Town Tax - 2014		414,872	36.5	26,025.00	5.419489	141.04
West Valley Fire	TOTAL	167,093	0.0	34,700.00	2.094571	72.68
If 65 or over, and this is your primary residence, you may be						
eligible for a Sr. Citizen exemption. You must apply by 3/1.						

For more information, call your assessor at 716/942-6016 Town Clerk/Tax Collector Office has been moved to the Front of the building. Please use front door.

Property description(s): 74 06 06

PENALTY SCHEDULE	Penalty/Interest	Amount	Total Due	TD4
Due By: 01/31/2014	0.00	767.38	767.38	T
02/28/2014	7.67	767.38	775.05	
03/31/2014	15.35	767.38	782.73	

OTAL TAXES DUE

15.35

\$767.38

000445

\$767.38

10.004-1-28

Apply For Third Party Notification By: 11/30/2014

782.73

CHECK BOX [] AND RETURN ENTIRE BILL FOR RECEIPT

Bill No. 2014 TOWN & COUNTY TAXES 042200 RECEIVER'S STUB Ashford Town of: Pay By: 01/31/2014 **Bank Code** 0.00 767.38 767.38 School: Griffith Institute 02/28/2014 7.67 767.38 775.05 Property Address: 10714 Edies Rd TOTAL TAXES DUE

03/31/2014

Fuller Alfred E Fuller Betty M 10714 Edies Rd Springville, NY 14141



767.38

* For Fiscal Year 01/01/2014 to 12/31/2014

* Warrant Date 12/11/2013

Bill No. Sequence No.

1.85

000446

Page No.

392 1 of 1

MAKE CHECKS PAYABLE TO:

Patricia R Dashnaw, Tax Coll PO Box 306

West Valley, NY 14171

716-942-6016 ext 8

TO PAY IN PERSON

Ashford Community Center 9377 Route 240 West Valley Jan Tu/Th 8-5 W 5-7 Sat 9-11 Feb Tu 8-2 Th 12-5

Mar Tu 8-2 Th 12-5

Fuller Alice M 7418 Henrietta Rd Springville, NY 14141

SWIS S/B/L ADDRESS & LEGAL DESCRIPTION & CK DIGIT

10.003-2-5.2 042200

Address: 7418 Henrietta Rd

Town of: Ashford

Griffith Institute School:

NYS Tax & Finance School District Code:

270 - Mfg housing Roll Sect. 1

Parcel Acreage: Account No.

Bank Code

CNTY 19,991,024 **Estimated State Aid:**

37,400

62.00

TOWN 144,476

PROPERTY TAXPAYER'S BILL OF RIGHTS

The Total Assessed Value of this property is:

The Uniform Percentage of Value used to establish assessments in your municipality was: The assessor estimates the Full Market Value of this property as of July 1, 2012 was:

60,323 If you feel your assessment is too high, you have the right to seek a reduction in the future. For further information, please talk to your assessor or go to www.cattco.org/real_property. Please note that the period for filing complaints

on the above assessment has passed.

Town Clerk/Tax Collector Office has been moved to the

Front of the building. Please use front door.

Value Tax Purpose Full Value Estimate Value Exemption Exemption Tax Purpose Full Value Estimate

PROPERTY TAXES Taxing Purpose	Total Tax Levy	% Change From Prior Year	Taxable Assessed Value or Units	Rates per \$1000 or per Unit	Tax Amount	
County Tax - 2014	1,022,579	5.0	37.400.00	13.406789	501.41	
•	, , , , , , , , , , , , , , , , , , ,		,			
Medicaid	600,078	-2.0	37,400.00	7.867488	294.24	
Town Tax - 2014	414,872	36.5	37,400.00	5.419489	202.69	
School Relevy					667.04	
West Valley Fire TOTAL	167,093	0.0	37,400.00	2.094571	78.34	
If 65 or over, and this is your primary residence, you may be						
eligible for a Sr. Citizen exemption. You must apply by 3/1.						
For more information, call your assessor at 716/942-6016						

Property description(s): 55 06 07

renaity/interest	Amount	1 otai Due
0.00	1,743.72	1,743.72
17.44	1,743.72	1,761.16
34.87	1,743.72	1,778.59
	0.00 17.44	0.00 1,743.72 17.44 1,743.72

TOTAL TAXES DUE

\$1,743.72

Apply For Third Party Notification By: 11/30/2014

CHECK BOX [] AND RETURN ENTIRE BILL FOR RECEIPT

Bill No. 000446 2014 TOWN & COUNTY TAXES 042200 10.003-2-5.2 RECEIVER'S STUB Ashford Town of: Pay By: 01/31/2014 **Bank Code** 0.00 1.743.72 1,743,72 School: Griffith Institute 02/28/2014 17.44 1,743.72 1,761.16 Property Address: TOTAL TAXES DUE 7418 Henrietta Rd 03/31/2014 34.87 1,743.72 1,778.59 \$1,743.72

Fuller Alice M 7418 Henrietta Rd Springville, NY 14141



* For Fiscal Year 01/01/2014 to 12/31/2014

* Warrant Date 12/11/2013

Bill No. Sequence No.

000447 393

Page No.

1 of 1

MAKE CHECKS PAYABLE TO:

Patricia R Dashnaw, Tax Coll PO Box 306

West Valley, NY 14171

716-942-6016 ext 8

TO PAY IN PERSON

Ashford Community Center 9377 Route 240 West Valley Jan Tu/Th 8-5 W 5-7 Sat 9-11 Feb Tu 8-2 Th 12-5

Mar Tu 8-2 Th 12-5

Fuller Charles Fuller Patricia 910 Creekside

Tonawanda, NY 14150

SWIS S/B/L ADDRESS & LEGAL DESCRIPTION & CK DIGIT

042200 29.011-1-6

Address: 9349 Nys Rte 240

Town of: Ashford

School: West Valley Central

NYS Tax & Finance School District Code:

80,100

62.00

129,194

421 - Restaurant Roll Sect. 1

Account No.

Parcel Dimensions: 73.00 X 330.00

Bank Code

Estimated State Aid:

CNTY 19,991,024

TOWN 144,476

PROPERTY TAXPAYER'S BILL OF RIGHTS

The Total Assessed Value of this property is:

The Uniform Percentage of Value used to establish assessments in your municipality was:

The assessor estimates the Full Market Value of this property as of July 1, 2012 was:

If you feel your assessment is too high, you have the right to seek a reduction in the future. For further information, please talk to your assessor or go to www.cattco.org/real_property. Please note that the period for filing complaints

on the above assessment has passed.

Value Tax Purpose Full Value Estimate Value Exemption Exemption Tax Purpose Full Value Estimate

PROPERTY TAXES <u>Taxing Purpose</u>	Total Tax Levy	% Change From <u>Prior Year</u>	Taxable Assessed Value or Units	Rates per \$1000 or per Unit	Tax Amount
County Tax - 2014	1,022,579	5.0	80,100.00	13.406789	1,073.88
Medicaid	600,078	-2.0	80,100.00	7.867488	630.19
Town Tax - 2014	414,872	36.5	80,100.00	5.419489	434.10
West Valley Fire TOTAL	167,093	0.0	80,100.00	2.094571	167.78
West Valley Light TOTAL	9,239	0.0	80,100.00	.743235	59.53
If 65 or over, and this is your pri	mary residence, you may be				

eligible for a Sr. Citizen exemption. You must apply by 3/1. For more information, call your assessor at 716/942-6016 Town Clerk/Tax Collector Office has been moved to the Front of the building. Please use front door.

Property description(s): 22 05 06

PENALTY SCHEDULE	Penalty/Interest	Amount	Total Due	TOTAL TAXECDIE
Due By: 01/31/2014	0.00	2,365.48	2,365.48	TOTAL TAXES DUE
02/28/2014	23.65	2,365.48	2,389.13	
03/31/2014	47.31	2,365.48	2,412.79	

\$2,365.48

Apply For Third Party Notification By: 11/30/2014

CHECK BOX [] AND RETURN ENTIRE BILL FOR RECEIPT

Bill No. 000447 2014 TOWN & COUNTY TAXES RECEIVER'S STUB 042200 29.011-1-6 Ashford Town of: Pay By: 01/31/2014 **Bank Code** 0.00 2.365.48 2,365,48 School: West Valley Central 02/28/2014 23.65 2,365.48 2,389.13 Property Address: 9349 Nys Rte 240 TOTAL TAXES DUE 03/31/2014 47.31 2,365.48 2,412.79 \$2,365.48

Fuller Charles Fuller Patricia 910 Creekside Tonawanda, NY 14150



* For Fiscal Year 01/01/2014 to 12/31/2014

* Warrant Date 12/11/2013

Bill No. Sequence No.

000448 394

Page No.

1 of 1

MAKE CHECKS PAYABLE TO:

Patricia R Dashnaw, Tax Coll PO Box 306

West Valley, NY 14171 716-942-6016 ext 8

TO PAY IN PERSON Ashford Community Center

9377 Route 240 West Valley Jan Tu/Th 8-5 W 5-7 Sat 9-11

Feb Tu 8-2 Th 12-5 Mar Tu 8-2 Th 12-5

Fuller Daniel L 11520 Beech Tree Rd Springville, NY 14141

SWIS S/B/L ADDRESS & LEGAL DESCRIPTION & CK DIGIT

11.001-1-10.2 042200

Address: 11532 Beech Tree Rd

Town of: Ashford

Griffith Institute School:

NYS Tax & Finance School District Code:

18,400

62.00

29,677

322 - Rural vac>10 Roll Sect. 1

Parcel Acreage:

Account No.

Bank Code

CNTY 19,991,024 **Estimated State Aid:**

35.35

TOWN 144,476

PROPERTY TAXPAYER'S BILL OF RIGHTS

The Total Assessed Value of this property is:

Town Clerk/Tax Collector Office has been moved to the

Front of the building. Please use front door.

The Uniform Percentage of Value used to establish assessments in your municipality was:

The assessor estimates the Full Market Value of this property as of July 1, 2012 was:

If you feel your assessment is too high, you have the right to seek a reduction in the future. For further information, please talk to your assessor or go to www.cattco.org/real_property. Please note that the period for filing complaints on the above assessment has passed.

Value Tax Purpose Full Value Estimate Value Exemption Exemption Tax Purpose Full Value Estimate

PROPERTY TAXE	<u>S</u>		% Change From	Taxable Assessed Value or Units	Rates per \$1000			
Taxing Purpose		Total Tax Levy	Prior Year		or per Unit	Tax Amount		
County Tax - 2014		1,022,579	5.0	18,400.00	13.406789	246.68		
Medicaid		600,078	-2.0	18,400.00	7.867488	144.76		
Town Tax - 2014		414,872	36.5	18,400.00	5.419489	99.72		
West Valley Fire	TOTAL	167,093	0.0	18,400.00	2.094571	38.54		
If 65 or over, and this is your primary residence, you may be								
eligible for a Sr. Citizen exemption. You must apply by 3/1.								
For more information	For more information, call your assessor at 716/942-6016							

Property description(s): 60 06 06

PENALTY SCHEDULE	Penalty/Interest	<u>Amount</u>	Total Due
Due By: 01/31/2014	0.00	529.70	529.70
02/28/2014	5.30	529.70	535.00
03/31/2014	10.59	529.70	540.29

TOTAL TAXES DUE

\$529.70

Apply For Third Party Notification By: 11/30/2014

CHECK BOX [] AND RETURN ENTIRE BILL FOR RECEIPT

Bill No. 000448 2014 TOWN & COUNTY TAXES 042200 11.001-1-10.2 RECEIVER'S STUB Ashford Town of: Pay By: 01/31/2014 **Bank Code** 0.00 529.70 529.70 School: Griffith Institute 02/28/2014 5.30 529.70 535.00 Property Address: TOTAL TAXES DUE 11532 Beech Tree Rd 03/31/2014 10.59 529.70 540.29 \$529.70

Fuller Daniel L 11520 Beech Tree Rd Springville, NY 14141



* For Fiscal Year 01/01/2014 to 12/31/2014

* Warrant Date 12/11/2013

Bill No. Sequence No.

000449 395

Page No.

1 of 1

MAKE CHECKS PAYABLE TO:

Patricia R Dashnaw, Tax Coll PO Box 306

West Valley, NY 14171 716-942-6016 ext 8

TO PAY IN PERSON

Ashford Community Center 9377 Route 240 West Valley Jan Tu/Th 8-5 W 5-7 Sat 9-11 Feb Tu 8-2 Th 12-5 Mar Tu 8-2 Th 12-5

Fuller Daniel L Fuller Leigh A 11520 Beech Tree Rd Springville, NY 14141

SWIS S/B/L ADDRESS & LEGAL DESCRIPTION & CK DIGIT

11.001-1-10.5 042200

Address: 11520 Beech Tree Rd

Town of: Ashford

Griffith Institute School:

NYS Tax & Finance School District Code:

132,400

62.00

213,548

210 - 1 Family Res Roll Sect. 1

Parcel Acreage: Account No.

Bank Code

CNTY 19,991,024 **Estimated State Aid:**

4.75

TOWN 144,476

PROPERTY TAXPAYER'S BILL OF RIGHTS

The Total Assessed Value of this property is:

The Uniform Percentage of Value used to establish assessments in your municipality was:

The assessor estimates the Full Market Value of this property as of July 1, 2012 was:

If you feel your assessment is too high, you have the right to seek a reduction in the future. For further information, please talk to your assessor or go to www.cattco.org/real_property. Please note that the period for filing complaints

Total Due

2.818.57 2,846.76 2,874.94

on the above assessment has passed.

Town Clerk/Tax Collector Office has been moved to the

Front of the building. Please use front door.

Exemption	<u>Value</u> <u>Tax Purpose</u> <u>Ful</u>	1 Value Estimate	Exemption	Value	Tax Purpose	Full Value Estimate
Cvet C/t	12,400 COUNTY/TOWN	20,000	Dvet C/t	24,80	0 COUNTY/TOW	N 40,000

PROPERTY TAXES Taxing Purpose	<u>S</u>	Total Tax Levy	% Change From Prior Year	Taxable Assessed Value or Units	Rates per \$1000 or per Unit	Tax Amount		
		<u> </u>			<u></u>			
County Tax - 2014		1,022,579	5.0	95,200.00	13.406789	1,276.33		
Medicaid		600,078	-2.0	95,200.00	7.867488	748.98		
Town Tax - 2014		414,872	36.5	95,200.00	5.419489	515.94		
West Valley Fire	TOTAL	167,093	0.0	132,400.00	2.094571	277.32		
If 65 or over, and this is your primary residence, you may be								
eligible for a Sr. Citizen exemption. You must apply by 3/1.								
For more information	For more information, call your assessor at 716/942-6016							

Property description(s): 60-6-6

permanent certificate

PENALTY SCHEDULE	Penalty/Interest	Amount
Due By: 01/31/2014	0.00	2,818.57
02/28/2014	28.19	2,818.57
03/31/2014	56.37	2,818.57

TOTAL TAXES DUE

\$2,818.57

Apply For Third Party Notification By: 11/30/2014

CHECK BOX [] AND RETURN ENTIRE BILL FOR RECEIPT

Bill No. 000449 2014 TOWN & COUNTY TAXES 042200 11.001-1-10.5 RECEIVER'S STUB Ashford Town of: Pay By: 01/31/2014 **Bank Code** 0.00 2.818.57 2.818.57 School: Griffith Institute 02/28/2014 28.19 2,818.57 2,846.76 Property Address: 11520 Beech Tree Rd TOTAL TAXES DUE 03/31/2014 2,874.94 56.37 2,818.57 \$2,818.57

Fuller Daniel L Fuller Leigh A 11520 Beech Tree Rd Springville, NY 14141



* For Fiscal Year 01/01/2014 to 12/31/2014

* Warrant Date 12/11/2013

Bill No. Sequence No.

000450 396

Page No.

1 of 1

MAKE CHECKS PAYABLE TO:

Patricia R Dashnaw, Tax Coll PO Box 306

West Valley, NY 14171 716-942-6016 ext 8

TO PAY IN PERSON

Ashford Community Center 9377 Route 240 West Valley Jan Tu/Th 8-5 W 5-7 Sat 9-11 Feb Tu 8-2 Th 12-5 Mar Tu 8-2 Th 12-5

Fuller Donald L Fuller Paula A 11266 Beech Tree Rd Springville, NY 14141

SWIS S/B/L ADDRESS & LEGAL DESCRIPTION & CK DIGIT

11.001-1-26 042200

Address: 11266 Beech Tree Rd

Town of: Ashford

Griffith Institute School:

NYS Tax & Finance School District Code:

210 - 1 Family Res Roll Sect. 1 2.49

Parcel Acreage:

Account No.

Bank Code

CNTY 19,991,024 **Estimated State Aid:**

TOWN 144,476

The Total Assessed Value of this property is: 57,800 The Uniform Percentage of Value used to establish assessments in your municipality was: 62.00 The assessor estimates the Full Market Value of this property as of July 1, 2012 was: 93,226

If you feel your assessment is too high, you have the right to seek a reduction in the future. For further information, please talk to your assessor or go to www.cattco.org/real_property. Please note that the period for filing complaints

on the above assessment has passed. Value Tax Purpose Exemption

Town Clerk/Tax Collector Office has been moved to the

Front of the building. Please use front door.

PROPERTY TAXPAYER'S BILL OF RIGHTS

Exemption	<u>Value</u>	Tax Purpose	Full Value Estimate	Exemption	Value	Tax Purpose	Full Value Estimate

PROPERTY TAXES		% Change From	Taxable Assessed Value or Units	Rates per \$1000		
Taxing Purpose	Total Tax Levy	Prior Year	Tunus Tabbesseu Vunue of China	or per Unit	Tax Amount	
County Tax - 2014	1,022,579	5.0	57,800.00	13.406789	774.91	
Medicaid	600,078	-2.0	57,800.00	7.867488	454.74	
Town Tax - 2014	414,872	36.5	57,800.00	5.419489	313.25	
West Valley Fire TOT	TAL 167,093	0.0	57,800.00	2.094571	121.07	
If 65 or over, and this is your primary residence, you may be						
eligible for a Sr. Citizen exemption. You must apply by 3/1.						
For more information, call y	our assessor at 716/942-6016					

Property description(s): 54 06 06

PENALTY SCHED	ULE Penalty/Interest	Amount	Total Due	TOTAL TAVECDIE
Due By: 01/31/2014	0.00	1,663.97	1,663.97	TOTAL TAXES DUE
02/28/2014	16.64	1,663.97	1,680.61	
03/31/2014	33.28	1,663,97	1.697.25	

\$1,663.97

Apply For Third Party Notification By: 11/30/2014

CHECK BOX [] AND RETURN ENTIRE BILL FOR RECEIPT

Bill No. 000450 2014 TOWN & COUNTY TAXES 042200 RECEIVER'S STUB 11.001-1-26 Ashford Town of: Pay By: 01/31/2014 **Bank Code** 0.00 1,663.97 1.663.97 School: Griffith Institute 02/28/2014 16.64 1,663.97 1,680.61 Property Address: TOTAL TAXES DUE 11266 Beech Tree Rd 03/31/2014 1,663.97 1,697.25 33.28 \$1,663.97

Fuller Donald L Fuller Paula A 11266 Beech Tree Rd Springville, NY 14141



* For Fiscal Year 01/01/2014 to 12/31/2014

* Warrant Date 12/11/2013

Bill No. Sequence No.

3.20

000452

Page No.

397 1 of 1

MAKE CHECKS PAYABLE TO:

Patricia R Dashnaw, Tax Coll PO Box 306

West Valley, NY 14171

716-942-6016 ext 8

TO PAY IN PERSON

Ashford Community Center 9377 Route 240 West Valley Jan Tu/Th 8-5 W 5-7 Sat 9-11

Feb Tu 8-2 Th 12-5 Mar Tu 8-2 Th 12-5

Fuller Eric R 4385 Riceville Rd Machias, NY 14101 SWIS S/B/L ADDRESS & LEGAL DESCRIPTION & CK DIGIT

28.002-1-37.2 042200 Address: 9115 Ahrens Rd

Town of: Ashford

West Valley Central School:

NYS Tax & Finance School District Code:

270 - Mfg housing Roll Sect. 1

Parcel Acreage:

Account No.

Bank Code

CNTY 19,991,024 **Estimated State Aid:** 15.800

62.00

TOWN 144,476

PROPERTY TAXPAYER'S BILL OF RIGHTS

The Total Assessed Value of this property is:

The Uniform Percentage of Value used to establish assessments in your municipality was: The assessor estimates the Full Market Value of this property as of July 1, 2012 was:

25,484 If you feel your assessment is too high, you have the right to seek a reduction in the future. For further information, please talk to your assessor or go to www.cattco.org/real_property. Please note that the period for filing complaints

on the above assessment has passed.

Value Tax Purpose Full Value Estimate Value Exemption Exemption Tax Purpose Full Value Estimate

PROPERTY TAXES <u>Taxing Purpose</u>	Total Tax Levy	% Change From <u>Prior Year</u>	Taxable Assessed Value or Units	Rates per \$1000 or per Unit	Tax Amount		
County Tax - 2014	1,022,579	5.0	15,800.00	13.406789	211.83		
Medicaid	600,078	-2.0	15,800.00	7.867488	124.31		
Town Tax - 2014	414,872	36.5	15,800.00	5.419489	85.63		
School Relevy					669.33		
West Valley Fire TOTAL	167,093	0.0	15,800.00	2.094571	33.09		
If 65 or over, and this is your primary residence, you may be							

eligible for a Sr. Citizen exemption. You must apply by 3/1. For more information, call your assessor at 716/942-6016 Town Clerk/Tax Collector Office has been moved to the

Front of the building. Please use front door.

Taxes from one or more prior levies remain due and owing as of 12/10/12. For payment information contact the County Treasurers Office at 716/701-3296 or 716/938-2290.

Property description(s): 61 05 06

PENALTY SCHEDULE	Penalty/Interest	<u>Amount</u>	Total Due
Due By: 01/31/2014	0.00	1,124.19	1,124.19
02/28/2014	11.24	1,124.19	1,135.43
03/31/2014	22.48	1,124.19	1,146.67

TOTAL TAXES DUE

\$1,124.19

Apply For Third Party Notification By: 11/30/2014

Ashford

9115 Ahrens Rd

CHECK BOX [] AND RETURN ENTIRE BILL FOR RECEIPT

RECEIVER'S STUB Pay By: 01/31/2014 0.00 1.124.19 West Valley Central 02/28/2014 11.24 1,124.19

2014 TOWN & COUNTY TAXES

Fuller Eric R 4385 Riceville Rd Machias, NY 14101

Town of:

School:

Property Address:

1.124.19 1,135.43 03/31/2014 22.48 1,124.19 1,146.67

TOTAL TAXES DUE \$1,124,19

042200 28.002-1-37.2

000452

** Prior Taxes Due **

Bill No.

Bank Code



* For Fiscal Year 01/01/2014 to 12/31/2014

* Warrant Date 12/11/2013

Bill No. Sequence No.

000453

Page No.

398 1 of 1

MAKE CHECKS PAYABLE TO:

Patricia R Dashnaw, Tax Coll PO Box 306

West Valley, NY 14171

716-942-6016 ext 8

Medicaid

Town Tax - 2014

TO PAY IN PERSON

Ashford Community Center 9377 Route 240 West Valley Jan Tu/Th 8-5 W 5-7 Sat 9-11

Feb Tu 8-2 Th 12-5 Mar Tu 8-2 Th 12-5

Fuller Kenneth Fuller June 9141 Ahrens Rd West Valley, NY 14171 SWIS S/B/L ADDRESS & LEGAL DESCRIPTION & CK DIGIT

28.002-1-36 042200 Address: 9141 Ahrens Rd

Town of: Ashford

West Valley Central School:

NYS Tax & Finance School District Code: 270 - Mfg housing Roll Sect. 1

Parcel Acreage: 1.65

Account No.

Value

Bank Code

CNTY 19,991,024 **Estimated State Aid:**

Tax Purpose

7 867488

5.419489

2.094571

TOWN 144,476

Full Value Estimate

349.32

240.63

93.00

1,094.01

PROPERTY TAXPAYER'S BILL OF RIGHTS The Total Assessed Value of this property is:

44,400 The Uniform Percentage of Value used to establish assessments in your municipality was: 62.00 The assessor estimates the Full Market Value of this property as of July 1, 2012 was: 71.613

Full Value Estimate

600.078

414,872

If you feel your assessment is too high, you have the right to seek a reduction in the future. For further information, please talk to your assessor or go to www.cattco.org/real_property. Please note that the period for filing complaints on the above assessment has passed.

-2.0

36.5

0.0

Value Tax Purpose Exemption

PROPERTY TAXES Taxing Purpose	Total Tax Levy	% Change From <u>Prior Year</u>	Taxable Assessed Value or Units	Rates per \$1000 or per Unit	Tax Amount
County Tax - 2014	1,022,579	5.0	44,400.00	13.406789	595.26

School Relevy West Valley Fire TOTAL 167,093 If 65 or over, and this is your primary residence, you may be

eligible for a Sr. Citizen exemption. You must apply by 3/1. For more information, call your assessor at 716/942-6016

Town Clerk/Tax Collector Office has been moved to the

Front of the building. Please use front door.

Taxes from one or more prior levies remain due and owing as of 12/10/12. For payment information contact the County Treasurers Office at 716/701-3296 or 716/938-2290.

Property description(s): 61 05 06

Penalty/Interest	<u>Amount</u>	Total Due
0.00	2,372.22	2,372.22
23.72	2,372.22	2,395.94
47.44	2,372.22	2,419.66
	0.00 23.72	0.00 2,372.22 23.72 2,372.22

TOTAL TAXES DUE

Exemption

44 400 00

44,400.00

44,400.00

\$2,372.22

000453

28.002-1-36

Apply For Third Party Notification By: 11/30/2014

CHECK BOX [] AND RETURN ENTIRE BILL FOR RECEIPT

2014 TOWN & COUNTY TAXES RECEIVER'S STUB

Pay By: 01/31/2014 0.00 2,372,22 2,372,22 02/28/2014 23.72 2,372.22 2,395.94 03/31/2014 47.44 2,419.66 2.372.22

Bank Code

Bill No.

042200

TOTAL TAXES DUE \$2,372.22

** Prior Taxes Due **

Fuller Kenneth Fuller June 9141 Ahrens Rd West Valley, NY 14171

Town of:

School:

Property Address:

Ashford

West Valley Central

9141 Ahrens Rd



* For Fiscal Year 01/01/2014 to 12/31/2014

* Warrant Date 12/11/2013

Bill No. Sequence No.

000455

399

Page No. 1 of 1

MAKE CHECKS PAYABLE TO:

Patricia R Dashnaw, Tax Coll PO Box 306

West Valley, NY 14171

716-942-6016 ext 8

TO PAY IN PERSON

Ashford Community Center 9377 Route 240 West Valley Jan Tu/Th 8-5 W 5-7 Sat 9-11 Feb Tu 8-2 Th 12-5

Mar Tu 8-2 Th 12-5

Fuller Paul Michael Fuller Deborah Sue 11468 NYS Rte 240 Springville, NY 14141

SWIS S/B/L ADDRESS & LEGAL DESCRIPTION & CK DIGIT

11.001-1-9.1 042200

Address: 11468 Nys Rte 240

Town of: Ashford

Griffith Institute School: NYS Tax & Finance School District Code:

270 - Mfg housing Roll Sect. 1

Parcel Acreage: 1.02

53,300

62.00

85.968

Account No.

Bank Code

Estimated State Aid:

CNTY 19,991,024

TOWN 144,476

PROPERTY TAXPAYER'S BILL OF RIGHTS

The Total Assessed Value of this property is:

The Uniform Percentage of Value used to establish assessments in your municipality was:

The assessor estimates the Full Market Value of this property as of July 1, 2012 was:

If you feel your assessment is too high, you have the right to seek a reduction in the future. For further information, please talk to your assessor or go to www.cattco.org/real_property. Please note that the period for filing complaints

on the above assessment has passed. Value Tax Purpose Full Value Estimate Value Exemption Exemption Tax Purpose Full Value Estimate

PROPERTY TAXES Taxing Purpose	<u>S</u>	Total Tax Levy	% Change From <u>Prior Year</u>	Taxable Assessed Value or Units	Rates per \$1000 or per Unit	Tax Amount
County Tax - 2014		1,022,579	5.0	53,300.00	13.406789	714.58
Medicaid		600,078	-2.0	53,300.00	7.867488	419.34
Town Tax - 2014		414,872	36.5	53,300.00	5.419489	288.86
West Valley Fire	TOTAL	167,093	0.0	53,300.00	2.094571	111.64
If 65 or over, and this	is vour prima	ry residence, you may be				

eligible for a Sr. Citizen exemption. You must apply by 3/1. For more information, call your assessor at 716/942-6016 Town Clerk/Tax Collector Office has been moved to the Front of the building. Please use front door.

Property description(s): 60/65 06 06

Ashford

Griffith Institute

11468 Nys Rte 240

PENALTY SCHEDULE	renaity/interest	Amount	<u> 1 otai Due</u>
Due By: 01/31/2014	0.00	1,534.42	1,534.42
02/28/2014	15.34	1,534.42	1,549.76
03/31/2014	30.69	1,534.42	1,565.11

TOTAL TAXES DUE

\$1,534.42

000455

Apply For Third Party Notification By: 11/30/2014

1,565.11

CHECK BOX [] AND RETURN ENTIRE BILL FOR RECEIPT

2014 TOWN & COUNTY TAXES RECEIVER'S STUB

03/31/2014

Pay By: 01/31/2014 0.00 1.534.42 1,534.42 02/28/2014 15.34 1,534.42 1,549.76 30.69

TOTAL TAXES DUE \$1,534.42

042200 11.001-1-9.1

Bill No.

Bank Code

Fuller Paul Michael Fuller Deborah Sue 11468 NYS Rte 240 Springville, NY 14141

Town of:

School:

Property Address:



1,534.42

* For Fiscal Year 01/01/2014 to 12/31/2014

* Warrant Date 12/11/2013

Bill No. Sequence No.

4.79

000456

Roll Sect. 1

Page No.

400 1 of 1

MAKE CHECKS PAYABLE TO:

Patricia R Dashnaw, Tax Coll PO Box 306

West Valley, NY 14171

716-942-6016 ext 8

TO PAY IN PERSON

Ashford Community Center 9377 Route 240 West Valley Jan Tu/Th 8-5 W 5-7 Sat 9-11 Feb Tu 8-2 Th 12-5

Mar Tu 8-2 Th 12-5

Fuller Richard F Fuller Mest Deborah R. PO Box 581 Springville, NY 14141-0581

SWIS S/B/L ADDRESS & LEGAL DESCRIPTION & CK DIGIT

11.001-1-21 042200

Address: 11379 Beech Tree Rd

Town of: Ashford

Griffith Institute School:

NYS Tax & Finance School District Code:

210 - 1 Family Res

46,600

62.00

75.161

Parcel Acreage:

Account No.

Bank Code

Estimated State Aid:

CNTY 19,991,024

TOWN 144,476

PROPERTY TAXPAYER'S BILL OF RIGHTS

The Total Assessed Value of this property is:

The Uniform Percentage of Value used to establish assessments in your municipality was: The assessor estimates the Full Market Value of this property as of July 1, 2012 was:

If you feel your assessment is too high, you have the right to seek a reduction in the future. For further information, please talk to your assessor or go to www.cattco.org/real_property. Please note that the period for filing complaints

on the above assessment has passed.

Exemption	<u>Value</u> <u>Tax Purpose</u> <u>Full Val</u>	lue Estimate Exemption	<u>Value</u>	Tax Purpose	Full Value Estimate
Wvet C/t	6,990 COUNTY/TOWN	1,274 Aged C/t/s	19,805	COUNTY	31,944
Aged C/t/s	19,805 TOWN 3	1,944			

PROPERTY TAXES Taxing Purpose	<u></u>	Total Tax Levy	% Change From <u>Prior Year</u>	Taxable Assessed Value or Units	Rates per \$1000 or per Unit	Tax Amount
County Tax - 2014		1,022,579	5.0	19,805.00	13.406789	265.52
Medicaid		600,078	-2.0	19,805.00	7.867488	155.82
Town Tax - 2014		414,872	36.5	19,805.00	5.419489	107.33
West Valley Fire	ΓΟΤΑL	167,093	0.0	46,600.00	2.094571	97.61
If 65 or over, and this is your primary residence, you may be						
eligible for a Sr. Citizen exemption. You must apply by 3/1.						
For more information, call your assessor at 716/942-6016						
Town Clerk/Tax Collector Office has been moved to the						

Property description(s): 60 06 06

Front of the building. Please use front door.

PENALTY SCHEDULE	renaity/interest	Amount	1 otal Due	T
Due By: 01/31/2014	0.00	626.28	626.28	T
02/28/2014	6.26	626.28	632.54	
03/31/2014	12.53	626.28	638.81	

OTAL TAXES DUE

\$626.28



CHECK BOX [] AND RETURN ENTIRE BILL FOR RECEIPT

Bill No. 000456 2014 TOWN & COUNTY TAXES 042200 11.001-1-21 RECEIVER'S STUB Ashford Town of: Pay By: 01/31/2014 **Bank Code** 0.00 626.28 626.28 School: Griffith Institute 02/28/2014 6.26 626.28 632.54 Property Address: 11379 Beech Tree Rd TOTAL TAXES DUE 03/31/2014 638.81 12.53 626.28 \$626.28

Fuller Richard F Fuller Mest Deborah R. PO Box 581 Springville, NY 14141-0581



Apply For Third Party Notification By: 11/30/2014

* For Fiscal Year 01/01/2014 to 12/31/2014

* Warrant Date 12/11/2013

Bill No. Sequence No.

Page No.

MAKE CHECKS PAYABLE TO:

Patricia R Dashnaw, Tax Coll PO Box 306

West Valley, NY 14171

716-942-6016 ext 8

TO PAY IN PERSON

Ashford Community Center 9377 Route 240 West Valley Jan Tu/Th 8-5 W 5-7 Sat 9-11

Feb Tu 8-2 Th 12-5 Mar Tu 8-2 Th 12-5

Fullington Duane Fullington Marilyn 10568 Dutch Hl West Valley, NY 14171 SWIS S/B/L ADDRESS & LEGAL DESCRIPTION & CK DIGIT

042200 10.004-1-15.1

Address: 10568 Dutch Hill Rd

Town of: Ashford

School: Griffith Institute

NYS Tax & Finance School District Code:

168,200

62.00

271,290

240 - Rural res Roll Sect. 1 Parcel Acreage: 44.00

Account No. 0516

Bank Code

Estimated State Aid:

CNTY 19,991,024

TOWN 144,476

PROPERTY TAXPAYER'S BILL OF RIGHTS

The Total Assessed Value of this property is:

The **Uniform Percentage of Value** used to establish assessments in your municipality was: The assessor estimates the **Full Market Value** of this property **as of July 1, 2012 was:**

The assessor estimates the **Full Market Value** of this property **as of July 1, 2012 was:**If you feel your assessment is too high, you have the right to seek a reduction in the full

If you feel your assessment is too high, you have the right to seek a reduction in the future. For further information, please talk to your assessor or go to www.cattco.org/real_property. Please note that the period for filing complaints on the above assessment has passed.

Exemption Value Tax Purpose Full Value Estimate Exemption Value Tax Purpose Full Value Estimate

PROPERTY TAXES		% Change From	Taxable Assessed Value or Units	Rates per \$1000		
Taxing Purpose	Total Tax Levy	Prior Year	Tunus Tassessed Value of Chills	or per Unit	Tax Amount	
County Tax - 2014	1,022,579	5.0	168,200.00	13.406789	2,255.02	
Medicaid	600,078	-2.0	168,200.00	7.867488	1,323.31	
Town Tax - 2014	414,872	36.5	168,200.00	5.419489	911.56	
West Valley Fire TOTAL	167,093	0.0	168,200.00	2.094571	352.31	
If 65 or over, and this is your primary residence, you may be						
eligible for a Sr. Citizen exemp	tion. You must apply by 3/1.					
For more information, call your	assessor at 716/942-6016					

Property description(s): 68/73 06 06

Front of the building. Please use front door.

Town Clerk/Tax Collector Office has been moved to the

PENALTY SCHEDULE	Penalty/Interest	Amount	Total Due	TOTAL TAXES DIE
Due By: 01/31/2014	0.00	4,842.20	4,842.20	TOTAL TAXES DUE
02/28/2014	48.42	4,842.20	4,890.62	
03/31/2014	96.84	4,842.20	4,939.04	

\$4,842.20

Apply For Third Party Notification By: 11/30/2014

Taxes paid by______(

CHECK BOX [] AND RETURN ENTIRE BILL FOR RECEIPT

Bill No. 000458 2014 TOWN & COUNTY TAXES 042200 10.004-1-15.1 RECEIVER'S STUB Ashford Town of: Pay By: 01/31/2014 **Bank Code** 0.00 4,842,20 4.842.20 School: Griffith Institute 02/28/2014 48.42 4,842.20 4,890.62 Property Address: 10568 Dutch Hill Rd TOTAL TAXES DUE 03/31/2014 96.84 4,842.20 4,939.04 \$4,842.20

Fullington Duane Fullington Marilyn 10568 Dutch Hl West Valley, NY 14171



* For Fiscal Year 01/01/2014 to 12/31/2014

* Warrant Date 12/11/2013

Bill No. Sequence No.

000460 402

Page No. 1 of 1

MAKE CHECKS PAYABLE TO:

Patricia R Dashnaw, Tax Coll PO Box 306

West Valley, NY 14171

716-942-6016 ext 8

TO PAY IN PERSON

Ashford Community Center 9377 Route 240 West Valley Jan Tu/Th 8-5 W 5-7 Sat 9-11 Feb Tu 8-2 Th 12-5

Mar Tu 8-2 Th 12-5

Gambino Joseph D 11689 Bolton Rd Springville, NY 14141

SWIS S/B/L ADDRESS & LEGAL DESCRIPTION & CK DIGIT

3.004-2-3.4 042200 Address: Bolton Rd Town of: Ashford

Griffith Institute School:

NYS Tax & Finance School District Code:

7,900

62.00

12,742

322 - Rural vac>10 Roll Sect. 1

Parcel Acreage: Account No. 1580

Bank Code

CNTY 19,991,024 **Estimated State Aid:**

13.10

TOWN 144,476

PROPERTY TAXPAYER'S BILL OF RIGHTS

The Total Assessed Value of this property is:

Town Clerk/Tax Collector Office has been moved to the

Front of the building. Please use front door.

The Uniform Percentage of Value used to establish assessments in your municipality was:

The assessor estimates the Full Market Value of this property as of July 1, 2012 was:

If you feel your assessment is too high, you have the right to seek a reduction in the future. For further information, please talk to your assessor or go to www.cattco.org/real_property. Please note that the period for filing complaints on the above assessment has passed.

Value Tax Purpose Full Value Estimate Value Exemption Exemption Tax Purpose Full Value Estimate

PROPERTY TAXES Taxing Purpose	Total Tax Levy	% Change From Prior Year	Taxable Assessed Value or Units	Rates per \$1000 or per Unit	Tax Amount		
Turing Turpose	Total Tax Bery	11101 1011		or per cine	Tux minount		
County Tax - 2014	1,022,579	5.0	7,900.00	13.406789	105.91		
Medicaid	600,078	-2.0	7,900.00	7.867488	62.15		
Town Tax - 2014	414,872	36.5	7,900.00	5.419489	42.81		
West Valley Fire TOTAL	167,093	0.0	7,900.00	2.094571	16.55		
If 65 or over, and this is your primary residence, you may be							
eligible for a Sr. Citizen exemption. You must apply by 3/1.							
For more information, call your assessor at 716/942-6016							

Property description(s): 41/6/6

PENALTY SCHEDULE	renaity/interest	Amount	Total Due
Due By: 01/31/2014	0.00	227.42	227.42
02/28/2014	2.27	227.42	229.69
03/31/2014	4.55	227.42	231.97

TOTAL TAXES DUE

\$227.42

Apply For Third Party Notification By: 11/30/2014

CHECK BOX [] AND RETURN ENTIRE BILL FOR RECEIPT

Bill No. 000460 2014 TOWN & COUNTY TAXES 042200 RECEIVER'S STUB 3.004-2-3.4 Ashford Town of: Pay By: 01/31/2014 Bank Code 0.00 227.42 227.42 School: Griffith Institute 02/28/2014 2.27 227.42 229.69 Property Address: Bolton Rd TOTAL TAXES DUE 03/31/2014 4.55 227.42 231.97 \$227.42

Gambino Joseph D 11689 Bolton Rd Springville, NY 14141



* For Fiscal Year 01/01/2014 to 12/31/2014

* Warrant Date 12/11/2013

Bill No. Sequence No.

6.99

000461

Page No.

404 1 of 1

MAKE CHECKS PAYABLE TO:

Patricia R Dashnaw, Tax Coll

PO Box 306 West Valley, NY 14171

716-942-6016 ext 8

TO PAY IN PERSON

Ashford Community Center 9377 Route 240 West Valley Jan Tu/Th 8-5 W 5-7 Sat 9-11

Feb Tu 8-2 Th 12-5 Mar Tu 8-2 Th 12-5

Gangloff Thomas 6150 Gott Creek Trail Rd East Amherst, NY 14051

SWIS S/B/L ADDRESS & LEGAL DESCRIPTION & CK DIGIT

11.004-2-38.1 042200

Address: 10673 Beech Tree Rd

Town of: Ashford

West Valley Central School:

NYS Tax & Finance School District Code:

21,700

62.00

35,000

270 - Mfg housing Roll Sect. 1

Parcel Acreage:

Account No.

Estimated State Aid:

Bank Code

CNTY 19,991,024

TOWN 144,476

PROPERTY TAXPAYER'S BILL OF RIGHTS

The Total Assessed Value of this property is:

The Uniform Percentage of Value used to establish assessments in your municipality was:

The assessor estimates the Full Market Value of this property as of July 1, 2012 was:

If you feel your assessment is too high, you have the right to seek a reduction in the future. For further information, please talk to your assessor or go to www.cattco.org/real_property. Please note that the period for filing complaints on the above assessment has passed.

Value Tax Purpose Full Value Estimate Value Exemption Exemption Tax Purpose Full Value Estimate

PROPERTY TAXES		% Change From	Taxable Assessed Value or Units	Rates per \$1000		
Taxing Purpose	Total Tax Levy	Prior Year		or per Unit	Tax Amount	
County Tax - 2014	1,022,579	5.0	21,700.00	13.406789	290.93	
Medicaid	600,078	-2.0	21,700.00	7.867488	170.72	
Town Tax - 2014	414,872	36.5	21,700.00	5.419489	117.60	
West Valley Fire T	OTAL 167,093	0.0	21,700.00	2.094571	45.45	
If 65 or over, and this is	your primary residence, you may b	oe .				
eligible for a Sr. Citizen exemption. You must apply by 3/1.						
For more information, call your assessor at 716/942-6016						
Town Clerk/Tax Collecto	or Office has been moved to the					

Property description(s): 44/45 06 06

Front of the building. Please use front door.

renaity/interest	Amount	Total Due
0.00	624.70	624.70
6.25	624.70	630.95
12.49	624.70	637.19
	0.00 6.25	0.00 624.70 6.25 624.70

TOTAL TAXES DUE

\$624.70

Apply For Third Party Notification By: 11/30/2014

10673 Beech Tree Rd

CHECK BOX [] AND RETURN ENTIRE BILL FOR RECEIPT

2014 TOWN & COUNTY TAXES RECEIVER'S STUB Ashford Town of: School: West Valley Central

Pay By: 01/31/2014 0.00 624.70 624.70 02/28/2014 6.25 624.70 630.95 03/31/2014 624.70 637.19 12.49

TOTAL TAXES DUE

042200 11.004-2-38.1

Bill No.

Bank Code

\$624.70

000461

Gangloff Thomas 6150 Gott Creek Trail Rd East Amherst, NY 14051

Property Address:



* For Fiscal Year 01/01/2014 to 12/31/2014

* Warrant Date 12/11/2013

Bill No. Sequence No.

000462

Page No.

406 1 of 1

MAKE CHECKS PAYABLE TO:

Patricia R Dashnaw, Tax Coll PO Box 306

West Valley, NY 14171 716-942-6016 ext 8

TO PAY IN PERSON

Ashford Community Center 9377 Route 240 West Valley Jan Tu/Th 8-5 W 5-7 Sat 9-11 Feb Tu 8-2 Th 12-5

Mar Tu 8-2 Th 12-5

Gangloff Thomas 6150 Gott Creek Trail Rd East Amherst, NY 14051

SWIS S/B/L ADDRESS & LEGAL DESCRIPTION & CK DIGIT

11.004-2-38.2 042200 Address: Beech Tree Rd

Town of: Ashford

West Valley Central School:

NYS Tax & Finance School District Code:

1.100

62.00

1,774

314 - Rural vac<10 Roll Sect. 1

Parcel Acreage:

Account No.

Bank Code

CNTY 19,991,024 **Estimated State Aid:**

1.00

TOWN 144,476

PROPERTY TAXPAYER'S BILL OF RIGHTS

The Total Assessed Value of this property is:

The Uniform Percentage of Value used to establish assessments in your municipality was:

The assessor estimates the Full Market Value of this property as of July 1, 2012 was: If you feel your assessment is too high, you have the right to seek a reduction in the future. For further information,

please talk to your assessor or go to www.cattco.org/real_property. Please note that the period for filing complaints on the above assessment has passed.

Exemption	<u>Value</u>	Tax Purpose	Full Value Estimate	<u>Exemption</u>	<u>Value</u>	Tax Purpose	Full Value Estimate

PROPERTY TAXES Taxing Purpose	<u>Total Tax Levy</u>	% Change From <u>Prior Year</u>	Taxable Assessed Value or Units	Rates per \$1000 or per Unit	Tax Amount	
County Tax - 2014	1,022,579	5.0	1,100.00	13.406789	14.75	
Medicaid	600,078	-2.0	1,100.00	7.867488	8.65	
Town Tax - 2014	414,872	36.5	1,100.00	5.419489	5.96	
West Valley Fire T	OTAL 167,093	0.0	1,100.00	2.094571	2.30	
If 65 or over, and this is	your primary residence, you may be					
eligible for a Sr. Citizen	exemption. You must apply by 3/1.					
For more information, call your assessor at 716/942-6016						
Town Clerk/Tax Collector Office has been moved to the						
Front of the building. Ple	ease use front door.					

Property description(s): 45 06 06

Penaity/Interest	<u>Amount</u>	1 otal Due	ı
0.00	31.66	31.66	
0.32	31.66	31.98	
0.63	31.66	32.29	
	0.00 0.32	0.00 31.66 0.32 31.66	0.00 31.66 31.66 0.32 31.66 31.98

TOTAL TAXES DUE

\$31.66

Apply For Third Party Notification By: 11/30/2014

CHECK BOX [] AND RETURN ENTIRE BILL FOR RECEIPT

Bill No. 000462 2014 TOWN & COUNTY TAXES 042200 11.004-2-38.2 RECEIVER'S STUB Ashford Town of: 31.66 Bank Code Pay By: 01/31/2014 0.00 31.66 School: West Valley Central 02/28/2014 0.32 31.66 31.98 Property Address: Beech Tree Rd TOTAL TAXES DUE 03/31/2014 32.29 0.63 31.66 \$31.66

Gangloff Thomas 6150 Gott Creek Trail Rd East Amherst, NY 14051



* For Fiscal Year 01/01/2014 to 12/31/2014

* Warrant Date 12/11/2013

Bill No. Sequence No.

000463

Page No.

408 1 of 1

MAKE CHECKS PAYABLE TO:

Patricia R Dashnaw, Tax Coll PO Box 306

West Valley, NY 14171

716-942-6016 ext 8

TO PAY IN PERSON

Ashford Community Center 9377 Route 240 West Valley Jan Tu/Th 8-5 W 5-7 Sat 9-11

Feb Tu 8-2 Th 12-5 Mar Tu 8-2 Th 12-5

Gangloff Thomas 6150 Gott Creek Trail Rd East Amherst, NY 14051

SWIS S/B/L ADDRESS & LEGAL DESCRIPTION & CK DIGIT

11.004-2-38.3 042200

Address: Beech Tree Rd

Town of: Ashford

West Valley Central School:

NYS Tax & Finance School District Code:

1.200

62.00

1.935

314 - Rural vac<10 Roll Sect. 1

1.00

Parcel Acreage: Account No.

Bank Code

Estimated State Aid:

CNTY 19,991,024

TOWN 144,476

PROPERTY TAXPAYER'S BILL OF RIGHTS

The Total Assessed Value of this property is:

The Uniform Percentage of Value used to establish assessments in your municipality was:

The assessor estimates the Full Market Value of this property as of July 1, 2012 was:

If you feel your assessment is too high, you have the right to seek a reduction in the future. For further information, please talk to your assessor or go to www.cattco.org/real_property. Please note that the period for filing complaints

on the above assessment has passed.

Exemption	Value	Tax Purpose	Full Value Estimate	Exemption	Value	Tax Purpose	Full Value Estimate
Exchiption	v aruc	Tux Turpose	I dii value Estillate	Excliption	v aruc	Tax Turpose	Tull value Estillate

PROPERTY TAXES		% Change From	Taxable Assessed Value or Units	Rates per \$1000		
Taxing Purpose	Total Tax Levy	Prior Year		or per Unit	Tax Amount	
County Tax - 2014	1,022,579	5.0	1,200.00	13.406789	16.09	
Medicaid	600,078	-2.0	1,200.00	7.867488	9.44	
Town Tax - 2014	414,872	36.5	1,200.00	5.419489	6.50	
West Valley Fire TO	TAL 167,093	0.0	1,200.00	2.094571	2.51	
If 65 or over, and this is yo	our primary residence, you may be					
eligible for a Sr. Citizen ex	temption. You must apply by 3/1.					
For more information, call your assessor at 716/942-6016						
Town Clerk/Tax Collector Office has been moved to the						
Front of the building. Pleas	se use front door.					

Property description(s): 45 06 06

PENALTY SCHEDULE	Penaity/Interest	<u>Amount</u>	Total Due
Due By: 01/31/2014	0.00	34.54	34.54
02/28/2014	0.35	34.54	34.89
03/31/2014	0.69	34.54	35.23

TOTAL TAXES DUE

\$34.54

Apply For Third Party Notification By: 11/30/2014

CHECK BOX [] AND RETURN ENTIRE BILL FOR RECEIPT

Bill No. 000463 2014 TOWN & COUNTY TAXES 042200 11.004-2-38.3 RECEIVER'S STUB Ashford Town of: 34.54 Bank Code Pay By: 01/31/2014 0.00 34.54 West Valley Central School: 02/28/2014 0.35 34.54 34.89 Property Address: Beech Tree Rd TOTAL TAXES DUE 03/31/2014 34.54 35.23 0.69 \$34.54

Gangloff Thomas 6150 Gott Creek Trail Rd East Amherst, NY 14051



Mar Tu 8-2 Th 12-5

* For Fiscal Year 01/01/2014 to 12/31/2014

MAKE CHECKS PAYABLE TO:

Patricia R Dashnaw, Tax Coll

West Valley, NY 14171

716-942-6016 ext 8

PO Box 306

* Warrant Date 12/11/2013

Bill No. Sequence No.

Page No.

000464

409 1 of 1

SWIS S/B/L ADDRESS & LEGAL DESCRIPTION & CK DIGIT TO PAY IN PERSON

10.002-1-5.2 Ashford Community Center 042200 9377 Route 240 West Valley Address: 6140 Bond Rd Jan Tu/Th 8-5 W 5-7 Sat 9-11 Town of: Ashford Feb Tu 8-2 Th 12-5 Griffith Institute School:

NYS Tax & Finance School District Code:

70,600

62.00

113.871

210 - 1 Family Res Roll Sect. 1 Parcel Acreage: 6.24

Account No.

Bank Code

CNTY 19,991,024 **Estimated State Aid:**

TOWN 144,476

PROPERTY TAXPAYER'S BILL OF RIGHTS

Garvey George P

Gentner Christine M 6140 Bond Rd

West Valley, NY 14171

The Total Assessed Value of this property is:

The Uniform Percentage of Value used to establish assessments in your municipality was:

Town Clerk/Tax Collector Office has been moved to the

Front of the building. Please use front door.

The assessor estimates the Full Market Value of this property as of July 1, 2012 was:

If you feel your assessment is too high, you have the right to seek a reduction in the future. For further information, please talk to your assessor or go to www.cattco.org/real_property. Please note that the period for filing complaints on the above assessment has passed.

Value Tax Purpose Full Value Estimate Value Exemption Exemption Tax Purpose Full Value Estimate Wvet C/t 7,440 COUNTY/TOWN 12,000

PROPERTY TAXES		% Change From	Taxable Assessed Value or Units	Rates per \$1000			
Taxing Purpose	Total Tax Levy	Prior Year	Tunus Tabbesseu Vunue of Chins	or per Unit	Tax Amount		
County Tax - 2014	1,022,579	5.0	63,160.00	13.406789	846.77		
Medicaid	600,078	-2.0	63,160.00	7.867488	496.91		
Town Tax - 2014	414,872	36.5	63,160.00	5.419489	342.29		
West Valley Fire TOTAL	167,093	0.0	70,600.00	2.094571	147.88		
If 65 or over, and this is your primary residence, you may be							
eligible for a Sr. Citizen exemption. You must apply by 3/1.							
For more information, call your assessor at 716/942-6016							

Property description(s): 70 06 06

PENALTY SCHEDULE	Penalty/Interest	Amount	Total Due	TOTAL TAXES DIE
Due By: 01/31/2014	0.00	1,833.85	1,833.85	TOTAL TAXES DUE
02/28/2014	18.34	1,833.85	1,852.19	
03/31/2014	36.68	1,833.85	1,870.53	

\$1,833.85

Apply For Third Party Notification By: 11/30/2014

CHECK BOX [] AND RETURN ENTIRE BILL FOR RECEIPT

Bill No. 000464 2014 TOWN & COUNTY TAXES 042200 10.002-1-5.2 RECEIVER'S STUB Ashford Town of: Pay By: 01/31/2014 **Bank Code** 0.00 1.833.85 1.833.85 School: Griffith Institute 02/28/2014 18.34 1,833.85 1,852.19 Property Address: 6140 Bond Rd TOTAL TAXES DUE 03/31/2014 1,833.85 1,870.53 36.68 \$1,833.85

Garvey George P Gentner Christine M 6140 Bond Rd West Valley, NY 14171



* For Fiscal Year 01/01/2014 to 12/31/2014

* Warrant Date 12/11/2013

Bill No. Sequence No.

000465

Page No.

410 1 of 1

MAKE CHECKS PAYABLE TO:

Patricia R Dashnaw, Tax Coll PO Box 306

West Valley, NY 14171

716-942-6016 ext 8

TO PAY IN PERSON

Ashford Community Center 9377 Route 240 West Valley Jan Tu/Th 8-5 W 5-7 Sat 9-11

Feb Tu 8-2 Th 12-5 Mar Tu 8-2 Th 12-5

Gebauer John C Gebauer Diane M 9192 Nys Rte 240 West Valley, NY 14171 SWIS S/B/L ADDRESS & LEGAL DESCRIPTION & CK DIGIT

29.002-1-22.2 042200 Address: Nys Rte 240 Town of: Ashford

School: West Valley Central

NYS Tax & Finance School District Code:

300

62.00

314 - Rural vac<10 Roll Sect. 1 **Parcel Dimensions:** 26.00 X 170.00

Account No.

Bank Code

Estimated State Aid:

CNTY 19,991,024

TOWN 144,476

PROPERTY TAXPAYER'S BILL OF RIGHTS

The Total Assessed Value of this property is:

The Uniform Percentage of Value used to establish assessments in your municipality was: The assessor estimates the Full Market Value of this property as of July 1, 2012 was:

If you feel your assessment is too high, you have the right to seek a reduction in the future. For further information, please talk to your assessor or go to www.cattco.org/real_property. Please note that the period for filing complaints

on the above assessment has passed.

Town Clerk/Tax Collector Office has been moved to the

Front of the building. Please use front door.

Exemption	<u>Value</u>	Tax Purpose	Full Value Estimate	Exemption	Value	Tax Purpose	Full Value Estimate
------------------	--------------	-------------	---------------------	------------------	-------	-------------	---------------------

PROPERTY TAXES	<u>.</u>		% Change From	Taxable Assessed Value or Units	Rates per \$1000	
Taxing Purpose		Total Tax Levy	Prior Year	Tunusci i zisesseu Vuitue or einius	or per Unit	Tax Amount
County Tax - 2014		1,022,579	5.0	300.00	13.406789	4.02
Medicaid		600,078	-2.0	300.00	7.867488	2.36
Town Tax - 2014		414,872	36.5	300.00	5.419489	1.63
West Valley Fire	TOTAL	167,093	0.0	300.00	2.094571	0.63
West Valley Light	TOTAL	9,239	0.0	300.00	.743235	0.22
If 65 or over, and this	is your prim	ary residence, you may be				
eligible for a Sr. Citize	en exemption	n. You must apply by 3/1.				
For more information,	call your as	sessor at 716/942-6016				

Property description(s): 13,5,6

PENALTY SCHEDULE	Penalty/Interest	Amount	Total Due	TOTAL TAYED DIE
Due By: 01/31/2014	0.00	8.86	8.86	TOTAL TAXES DUE
02/28/2014	0.09	8.86	8.95	
03/31/2014	0.18	8.86	9.04	

\$8.86

Apply For Third Party Notification By: 11/30/2014

CHECK BOX [] AND RETURN ENTIRE BILL FOR RECEIPT

Bill No. 000465 2014 TOWN & COUNTY TAXES 042200 29.002-1-22.2 RECEIVER'S STUB Ashford Town of: Pay By: 01/31/2014 **Bank Code** 0.00 8.86 8.86 School: West Valley Central 02/28/2014 0.09 8.86 8.95 Property Address: Nys Rte 240 TOTAL TAXES DUE 03/31/2014 0.18 8.86 9.04 \$8.86

Gebauer John C Gebauer Diane M 9192 Nys Rte 240 West Valley, NY 14171



* For Fiscal Year 01/01/2014 to 12/31/2014

* Warrant Date 12/11/2013

Bill No. Sequence No.

000466

Page No.

411 1 of 1

MAKE CHECKS PAYABLE TO:

Patricia R Dashnaw, Tax Coll PO Box 306

West Valley, NY 14171

716-942-6016 ext 8

TO PAY IN PERSON

Ashford Community Center 9377 Route 240 West Valley Jan Tu/Th 8-5 W 5-7 Sat 9-11

Feb Tu 8-2 Th 12-5 Mar Tu 8-2 Th 12-5

Gebauer John C Gebauer Diane C 9192 NYS Rte 240 West Valley, NY 14171 SWIS S/B/L ADDRESS & LEGAL DESCRIPTION & CK DIGIT

29.011-2-20 042200

Address: 9192 Nys Rte 240

Town of: Ashford

School: West Valley Central

NYS Tax & Finance School District Code:

59,300

62.00

210 - 1 Family Res Roll Sect. 1 **Parcel Dimensions:**

Account No.

90.00 X 220.00

Bank Code

Estimated State Aid:

CNTY 19,991,024

TOWN 144,476

PROPERTY TAXPAYER'S BILL OF RIGHTS

The Total Assessed Value of this property is:

The Uniform Percentage of Value used to establish assessments in your municipality was: The assessor estimates the Full Market Value of this property as of July 1, 2012 was:

95.645 If you feel your assessment is too high, you have the right to seek a reduction in the future. For further information, please talk to your assessor or go to www.cattco.org/real_property. Please note that the period for filing complaints

on the above assessment has passed.

Value Tax Purpose Full Value Estimate Value Exemption Exemption Tax Purpose Full Value Estimate Cvet C/t 12,400 COUNTY/TOWN 20,000

PROPERTY TAXE Taxing Purpose	<u>S</u>	Total Tax Levy	% Change From <u>Prior Year</u>	Taxable Assessed Value or Units	Rates per \$1000 or per Unit	Tax Amount
County Tax - 2014		1,022,579	5.0	46,900.00	13.406789	628.78
Medicaid		600,078	-2.0	46,900.00	7.867488	368.99
Town Tax - 2014		414,872	36.5	46,900.00	5.419489	254.17
West Valley Fire	TOTAL	167,093	0.0	59,300.00	2.094571	124.21
West Valley Light	TOTAL	9,239	0.0	59,300.00	.743235	44.07
If 65 or over and this	ie vour nrima	ry residence, you may be				

If 65 or over, and this is your primary residence, you may be eligible for a Sr. Citizen exemption. You must apply by 3/1. For more information, call your assessor at 716/942-6016 Town Clerk/Tax Collector Office has been moved to the Front of the building. Please use front door.

Property description(s): 13 05 06

PENALTY SCHEDULE	Penalty/Interest	Amount	Total Due	TOTAL
Due By: 01/31/2014	0.00	1,420.22	1,420.22	TOTAL T
02/28/2014	14.20	1,420.22	1,434.42	
03/31/2014	28.40	1,420.22	1,448.62	

TAXES DUE \$1,420.22

Apply For Third Party Notification By: 11/30/2014

CHECK BOX [] AND RETURN ENTIRE BILL FOR RECEIPT

Bill No. 000466 2014 TOWN & COUNTY TAXES 042200 RECEIVER'S STUB 29.011-2-20 Ashford Town of: Pay By: 01/31/2014 **Bank Code** 0.00 1,420,22 1,420,22 School: West Valley Central 02/28/2014 14.20 1,420.22 1,434.42 Property Address: 9192 Nys Rte 240 TOTAL TAXES DUE 1,420.22 1,448.62 03/31/2014 28.40 \$1,420.22

Gebauer John C Gebauer Diane C 9192 NYS Rte 240 West Valley, NY 14171



* For Fiscal Year 01/01/2014 to 12/31/2014

* Warrant Date 12/11/2013

Bill No. Sequence No.

000467

Page No. 1 of 2

412

MAKE CHECKS PAYABLE TO:

Patricia R Dashnaw, Tax Coll PO Box 306

West Valley, NY 14171

716-942-6016 ext 8

TO PAY IN PERSON

Ashford Community Center 9377 Route 240 West Valley Jan Tu/Th 8-5 W 5-7 Sat 9-11

Feb Tu 8-2 Th 12-5 Mar Tu 8-2 Th 12-5

Genovese Ralph J Jr 4889 East Shorewood Rd Dunkirk, NY 14048

SWIS S/B/L ADDRESS & LEGAL DESCRIPTION & CK DIGIT

28.002-1-40 042200

Address: 9241 Us Rte 219

Town of: Ashford

West Valley Central School:

NYS Tax & Finance School District Code:

12,300

62.00

19.839

330 - Vacant comm Roll Sect. 1

Parcel Acreage: 10.61

Account No.

Bank Code

Estimated State Aid:

CNTY 19,991,024

TOWN 144,476

PROPERTY TAXPAYER'S BILL OF RIGHTS

The Total Assessed Value of this property is:

The Uniform Percentage of Value used to establish assessments in your municipality was:

The assessor estimates the Full Market Value of this property as of July 1, 2012 was:

If you feel your assessment is too high, you have the right to seek a reduction in the future. For further information, please talk to your assessor or go to www.cattco.org/real_property. Please note that the period for filing complaints on the above assessment has passed.

Value Tax Purpose Full Value Estimate Value Exemption Exemption Tax Purpose Full Value Estimate

PROPERTY TAXES Taxing Purpose	Total Tax Levy	% Change From <u>Prior Year</u>	Taxable Assessed Value or Units	Rates per \$1000 or per Unit	Tax Amount
County Tax - 2014	1,022,579	5.0	12,300.00	13.406789	164.90
Medicaid	600,078	-2.0	12,300.00	7.867488	96.77
Town Tax - 2014	414,872	36.5	12,300.00	5.419489	66.66
School Relevy					521.06
West Valley Fire TO	ΓAL 167,093	0.0	12,300.00	2.094571	25.76
Ashford Light TO	ΓAL 2,311	0.0	12,300.00	.560332	6.89

If 65 or over, and this is your primary residence, you may be eligible for a Sr. Citizen exemption. You must apply by 3/1. For more information, call your assessor at 716/942-6016

Town Clerk/Tax Collector Office has been moved to the

Front of the building. Please use front door.

Taxes from one or more prior levies remain due and owing as of 12/10/12. For payment information contact the County Treasurers

Property description(s): 62 05 06

PENALTY SCHEDULE Penalty/Interest

Amount

Total Due

Due By:

Apply For Third Party Notification By: 11/30/2014

CHECK BOX [] AND RETURN ENTIRE BILL FOR RECEIPT

2014 TOWN & COUNTY TAXES RECEIVER'S STUB

Ashford Town of: School:

West Valley Central Property Address: 9241 Us Rte 219

Pay By:

Bill No. 000467 042200 28.002-1-40

Bank Code

TOTAL TAXES DUE

\$882.04 ** Prior Taxes Due **

Genovese Ralph J Jr 4889 East Shorewood Rd Dunkirk, NY 14048



* For Fiscal Year 01/01/2014 to 12/31/2014

* Warrant Date 12/11/2013

Bill No. Sequence No.

000467 413

Page No. 2 of 2

MAKE CHECKS PAYABLE TO:

Patricia R Dashnaw, Tax Coll PO Box 306

West Valley, NY 14171

716-942-6016 ext 8

TO PAY IN PERSON

Ashford Community Center 9377 Route 240 West Valley Jan Tu/Th 8-5 W 5-7 Sat 9-11

Feb Tu 8-2 Th 12-5 Mar Tu 8-2 Th 12-5

Genovese Ralph J Jr 4889 East Shorewood Rd Dunkirk, NY 14048

SWIS S/B/L ADDRESS & LEGAL DESCRIPTION & CK DIGIT

28.002-1-40 042200

Address: 9241 Us Rte 219

Town of: Ashford

West Valley Central School:

NYS Tax & Finance School District Code:

330 - Vacant comm Roll Sect. 1

10.61

Parcel Acreage: Account No.

Bank Code

CNTY 19,991,024 **Estimated State Aid:** 12,300

62.00

19.839

TOWN 144,476

PROPERTY TAXPAYER'S BILL OF RIGHTS

The Total Assessed Value of this property is:

The Uniform Percentage of Value used to establish assessments in your municipality was:

The assessor estimates the Full Market Value of this property as of July 1, 2012 was:

If you feel your assessment is too high, you have the right to seek a reduction in the future. For further information, please talk to your assessor or go to www.cattco.org/real_property. Please note that the period for filing complaints on the above assessment has passed.

Exemption

Value

Tax Purpose

Full Value Estimate

Exemption

Value Tax Purpose

Full Value Estimate

PROPERTY TAXES

Taxing Purpose

Total Tax Levy

% Change From **Prior Year**

Taxable Assessed Value or Units

Rates per \$1000 or per Unit

Tax Amount

Property description(s): 62 05 06

PENALTY SCHEDULE	Penalty/Interest	Amount	Total Due
Due By: 01/31/2014	0.00	882.04	882.04
02/28/2014	8.82	882.04	890.86
03/31/2014	17.64	882.04	899.68

TOTAL TAXES DUE

\$882.04

Apply For Third Party Notification By: 11/30/2014

CHECK BOX [] AND RETURN ENTIRE BILL FOR RECEIPT

2014 TOWN & COUNTY TAXES RECEIVER'S STUB

Pay By: 01/31/2014

02/28/2014 03/31/2014

0.00 882.04 8.82 882.04 882.04 17.64

882.04 890.86 899.68

Bill No. 000467 042200 28.002-1-40

Bank Code

TOTAL TAXES DUE \$882.04

** Prior Taxes Due **

Genovese Ralph J Jr 4889 East Shorewood Rd Dunkirk, NY 14048

Town of:

School:

Property Address:

Ashford

West Valley Central

9241 Us Rte 219



* For Fiscal Year 01/01/2014 to 12/31/2014

* Warrant Date 12/11/2013

Bill No. Sequence No.

000468 414

Page No.

1 of 2

MAKE CHECKS PAYABLE TO:

Patricia R Dashnaw, Tax Coll

PO Box 306

West Valley, NY 14171

716-942-6016 ext 8

TO PAY IN PERSON

Ashford Community Center 9377 Route 240 West Valley Jan Tu/Th 8-5 W 5-7 Sat 9-11

Feb Tu 8-2 Th 12-5 Mar Tu 8-2 Th 12-5

Genovese Ralph J Jr 4889 East Shorewood Rd Dunkirk, NY 14048

SWIS S/B/L ADDRESS & LEGAL DESCRIPTION & CK DIGIT

28.007-1-3 042200

Address: Us Rte 219 & Neff Rd Rd

Town of: Ashford

West Valley Central School:

NYS Tax & Finance School District Code:

1.500

62.00

2,419

314 - Rural vac<10 Roll Sect. 1 **Parcel Dimensions:** 250.00 X 40.00

Account No.

Bank Code

Estimated State Aid:

CNTY 19,991,024

TOWN 144,476

PROPERTY TAXPAYER'S BILL OF RIGHTS

The Total Assessed Value of this property is:

The Uniform Percentage of Value used to establish assessments in your municipality was:

The assessor estimates the Full Market Value of this property as of July 1, 2012 was:

If you feel your assessment is too high, you have the right to seek a reduction in the future. For further information, please talk to your assessor or go to www.cattco.org/real_property. Please note that the period for filing complaints

on the above assessment has passed.

Exemption	Value	Tax Purpose	Full Value Estimate	Exemption	<u>Value</u>	Tax Purpose	Full Value Estimate

PROPERTY TAXES Taxing Purpose	Total Tax Levy	% Change From <u>Prior Year</u>	Taxable Assessed Value or Units	Rates per \$1000 or per Unit	Tax Amount
County Tax - 2014	1,022,579	5.0	1,500.00	13.406789	20.11
Medicaid	600,078	-2.0	1,500.00	7.867488	11.80
Town Tax - 2014	414,872	36.5	1,500.00	5.419489	8.13
School Relevy					63.55
West Valley Fire TOTAL	167,093	0.0	1,500.00	2.094571	3.14
Ashford Light TOTAL	2,311	0.0	1,500.00	.560332	0.84
TC 65	.1				

If 65 or over, and this is your primary residence, you may be eligible for a Sr. Citizen exemption. You must apply by 3/1. For more information, call your assessor at 716/942-6016 Town Clerk/Tax Collector Office has been moved to the

Front of the building. Please use front door.

Taxes from one or more prior levies remain due and owing as of 12/10/12. For payment information contact the County Treasurers

Property description(s): 62 05 06

PENALTY SCHEDULE Penalty/Interest

Amount

Total Due

Due By:

Apply For Third Party Notification By: 11/30/2014

CHECK BOX [] AND RETURN ENTIRE BILL FOR RECEIPT

2014 TOWN & COUNTY TAXES RECEIVER'S STUB

Ashford Town of:

School: West Valley Central Property Address:

Us Rte 219 & Neff Rd Rd

Genovese Ralph J Jr 4889 East Shorewood Rd Dunkirk, NY 14048

Pay By:

Bill No. 000468 042200 28.007-1-3

Bank Code

TOTAL TAXES DUE \$107.57

** Prior Taxes Due **



* For Fiscal Year 01/01/2014 to 12/31/2014

* Warrant Date 12/11/2013

Bill No. Sequence No.

000468 415

Page No. 2 of 2

MAKE CHECKS PAYABLE TO:

Patricia R Dashnaw, Tax Coll PO Box 306

West Valley, NY 14171

716-942-6016 ext 8

TO PAY IN PERSON

Ashford Community Center 9377 Route 240 West Valley Jan Tu/Th 8-5 W 5-7 Sat 9-11

Feb Tu 8-2 Th 12-5 Mar Tu 8-2 Th 12-5

Genovese Ralph J Jr 4889 East Shorewood Rd Dunkirk, NY 14048

SWIS S/B/L ADDRESS & LEGAL DESCRIPTION & CK DIGIT

28.007-1-3 042200

Address: Us Rte 219 & Neff Rd Rd

Town of: Ashford

West Valley Central School:

NYS Tax & Finance School District Code:

314 - Rural vac<10 Roll Sect. 1 **Parcel Dimensions:** 250.00 X 40.00

Account No.

Bank Code

CNTY 19,991,024 **Estimated State Aid:**

1.500

62.00

2,419

TOWN 144,476

PROPERTY TAXPAYER'S BILL OF RIGHTS

The Total Assessed Value of this property is:

The Uniform Percentage of Value used to establish assessments in your municipality was:

The assessor estimates the Full Market Value of this property as of July 1, 2012 was:

If you feel your assessment is too high, you have the right to seek a reduction in the future. For further information, please talk to your assessor or go to www.cattco.org/real_property. Please note that the period for filing complaints on the above assessment has passed.

Value Tax Purpose Full Value Estimate Value Exemption Exemption Tax Purpose Full Value Estimate

PROPERTY TAXES

Taxing Purpose

Total Tax Levy

% Change From **Prior Year**

Taxable Assessed Value or Units

Rates per \$1000 or per Unit

Tax Amount

Property description(s): 62 05 06

PENALTY SCHEDULE	Penalty/Interest	Amount	Total Due
Due By: 01/31/2014	0.00	107.57	107.57
02/28/2014	1.08	107.57	108.65
03/31/2014	2.15	107.57	109.72

TOTAL TAXES DUE

\$107.57

Apply For Third Party Notification By: 11/30/2014

CHECK BOX [] AND RETURN ENTIRE BILL FOR RECEIPT

2014 TOWN & COUNTY TAXES RECEIVER'S STUB

Pay By: 01/31/2014

02/28/2014 03/31/2014

0.00 107.57 1.08 107.57 107.57 2.15

107.57 108.65 109.72

Bill No. 000468 042200 28.007-1-3

Bank Code

TOTAL TAXES DUE \$107.57

** Prior Taxes Due **

Genovese Ralph J Jr 4889 East Shorewood Rd Dunkirk, NY 14048

Town of:

School:

Property Address:

Ashford

West Valley Central

Us Rte 219 & Neff Rd Rd



* For Fiscal Year 01/01/2014 to 12/31/2014

* Warrant Date 12/11/2013

Bill No. Sequence No.

000469 416

Page No. 1 of 2

MAKE CHECKS PAYABLE TO:

Patricia R Dashnaw, Tax Coll PO Box 306

West Valley, NY 14171

716-942-6016 ext 8

TO PAY IN PERSON

Ashford Community Center 9377 Route 240 West Valley Jan Tu/Th 8-5 W 5-7 Sat 9-11 Feb Tu 8-2 Th 12-5

Mar Tu 8-2 Th 12-5

Genovese Ralph J Jr 4889 East Shorewood Rd Dunkirk, NY 14048

SWIS S/B/L ADDRESS & LEGAL DESCRIPTION & CK DIGIT

28.007-1-17 042200 Address: Us Rte 219 Town of: Ashford

West Valley Central School:

NYS Tax & Finance School District Code:

1.000

62.00

1.613

314 - Rural vac<10 Roll Sect. 1 **Parcel Dimensions:** 84.00 X 160.00

Account No. 0254

Bank Code

Estimated State Aid:

CNTY 19,991,024

TOWN 144,476

PROPERTY TAXPAYER'S BILL OF RIGHTS

The Total Assessed Value of this property is:

The Uniform Percentage of Value used to establish assessments in your municipality was: The assessor estimates the Full Market Value of this property as of July 1, 2012 was:

If you feel your assessment is too high, you have the right to seek a reduction in the future. For further information, please talk to your assessor or go to www.cattco.org/real_property. Please note that the period for filing complaints

on the above assessment has passed.

Exemption	Value Tax Purpose	Full Value Estimate	Exemption	Value	Tax Purpose	Full Value Estimate

PROPERTY TAXES Taxing Purpose	<u>S</u>	Total Tax Levy	% Change From <u>Prior Year</u>	Taxable Assessed Value or Units	Rates per \$1000 or per Unit	Tax Amount
County Tax - 2014		1,022,579	5.0	1,000.00	13.406789	13.41
Medicaid		600,078	-2.0	1,000.00	7.867488	7.87
Town Tax - 2014		414,872	36.5	1,000.00	5.419489	5.42
School Relevy						42.36
West Valley Fire	TOTAL	167,093	0.0	1,000.00	2.094571	2.09
Ashford Light	TOTAL	2,311	0.0	1,000.00	.560332	0.56
If 65 or over and this	ic vour primo	er racidanaa van may ba				

If 65 or over, and this is your primary residence, you may be eligible for a Sr. Citizen exemption. You must apply by 3/1. For more information, call your assessor at 716/942-6016 Town Clerk/Tax Collector Office has been moved to the

Front of the building. Please use front door.

Taxes from one or more prior levies remain due and owing as of 12/10/12. For payment information contact the County Treasurers

Property description(s): 62 05 06

PENALTY SCHEDULE Penalty/Interest

Amount

Total Due

Due By:

Apply For Third Party Notification By: 11/30/2014

CHECK BOX [] AND RETURN ENTIRE BILL FOR RECEIPT

2014 TOWN & COUNTY TAXES

Ashford Town of: School:

West Valley Central

Property Address: Us Rte 219

Genovese Ralph J Jr 4889 East Shorewood Rd Dunkirk, NY 14048

Pay By:

RECEIVER'S STUB

Bill No. 042200

000469 28.007-1-17

Bank Code

TOTAL TAXES DUE \$71.71

** Prior Taxes Due **



* For Fiscal Year 01/01/2014 to 12/31/2014

Genovese Ralph J Jr

4889 East Shorewood Rd Dunkirk, NY 14048

MAKE CHECKS PAYABLE TO:

Patricia R Dashnaw, Tax Coll

West Valley, NY 14171

716-942-6016 ext 8

PO Box 306

* Warrant Date 12/11/2013

Bill No. Sequence No. Page No.

000469

417 2 of 2

SWIS S/B/L ADDRESS & LEGAL DESCRIPTION & CK DIGIT TO PAY IN PERSON

Taxable Assessed Value or Units

28.007-1-17 042200 Address: Us Rte 219 Town of: Ashford

> West Valley Central School:

NYS Tax & Finance School District Code: 314 - Rural vac<10 Roll Sect. 1

Parcel Dimensions: 84.00 X 160.00

Account No. 0254

Bank Code

CNTY 19,991,024 **Estimated State Aid:**

TOWN 144,476

1.000

The Uniform Percentage of Value used to establish assessments in your municipality was: 62.00 The assessor estimates the Full Market Value of this property as of July 1, 2012 was: 1.613

Ashford Community Center

9377 Route 240 West Valley

Feb Tu 8-2 Th 12-5

Mar Tu 8-2 Th 12-5

Jan Tu/Th 8-5 W 5-7 Sat 9-11

If you feel your assessment is too high, you have the right to seek a reduction in the future. For further information, please talk to your assessor or go to www.cattco.org/real_property. Please note that the period for filing complaints on the above assessment has passed.

% Change From

PROPERTY TAXPAYER'S BILL OF RIGHTS

The Total Assessed Value of this property is:

Value Tax Purpose Full Value Estimate Value Exemption Exemption Tax Purpose Full Value Estimate

PROPERTY TAXES

Rates per \$1000 **Taxing Purpose Total Tax Levy Prior Year** or per Unit Tax Amount

Property description(s): 62 05 06

Dunkirk, NY 14048

PENALTY SCHEDULE	Penalty/Interest	Amount	Total Due	TOTAL TAXES DIE
Due By: 01/31/2014	0.00	71.71	71.71	TOTAL TAXES DUE
02/28/2014	0.72	71.71	72.43	
03/31/2014	1.43	71.71	73.14	

\$71.71

Apply For Third Party Notification By: 11/30/2014

CHECK BOX [] AND RETURN ENTIRE BILL FOR RECEIPT

Bill No. 000469 2014 TOWN & COUNTY TAXES 042200 RECEIVER'S STUB 28.007-1-17 Ashford Town of: Pay By: 01/31/2014 **Bank Code** 0.00 71.71 71.71 School: West Valley Central 02/28/2014 0.72 71.71 72.43 Property Address: Us Rte 219 TOTAL TAXES DUE 03/31/2014 71.71 73.14 1.43 \$71.71 Genovese Ralph J Jr

** Prior Taxes Due ** 4889 East Shorewood Rd



* For Fiscal Year 01/01/2014 to 12/31/2014

* Warrant Date 12/11/2013

Bill No. Sequence No.

000470

Page No.

418 1 of 2

MAKE CHECKS PAYABLE TO:

Patricia R Dashnaw, Tax Coll PO Box 306

West Valley, NY 14171 716-942-6016 ext 8

TO PAY IN PERSON

Ashford Community Center 9377 Route 240 West Valley Jan Tu/Th 8-5 W 5-7 Sat 9-11

Feb Tu 8-2 Th 12-5 Mar Tu 8-2 Th 12-5

Genovese Ralph J Jr 4889 East Shorewood Rd Dunkirk, NY 14048

SWIS S/B/L ADDRESS & LEGAL DESCRIPTION & CK DIGIT

28.007-1-18 042200 Address: Us Rte 219 Town of: Ashford

West Valley Central School:

NYS Tax & Finance School District Code:

2,100

62.00

3,387

314 - Rural vac<10 Roll Sect. 1 **Parcel Dimensions:** 69.00 X 123.00

Account No.

Bank Code

Estimated State Aid:

CNTY 19,991,024

TOWN 144,476

PROPERTY TAXPAYER'S BILL OF RIGHTS

The Total Assessed Value of this property is:

The Uniform Percentage of Value used to establish assessments in your municipality was: The assessor estimates the Full Market Value of this property as of July 1, 2012 was:

If you feel your assessment is too high, you have the right to seek a reduction in the future. For further information, please talk to your assessor or go to www.cattco.org/real_property. Please note that the period for filing complaints

on the above assessment has passed.

Exemption	Value Tax Purpose	Full Value Estimate	Exemption	Value	Tax Purpose	Full Value Estimate

PROPERTY TAXE <u>Taxing Purpose</u>	<u>ES</u>	Total Tax Levy	% Change From <u>Prior Year</u>	Taxable Assessed Value or Units	Rates per \$1000 or per Unit	Tax Amount
County Tax - 2014		1,022,579	5.0	2,100.00	13.406789	28.15
Medicaid		600,078	-2.0	2,100.00	7.867488	16.52
Town Tax - 2014		414,872	36.5	2,100.00	5.419489	11.38
School Relevy						88.96
West Valley Fire	TOTAL	167,093	0.0	2,100.00	2.094571	4.40
Ashford Light	TOTAL	2,311	0.0	2,100.00	.560332	1.18
If 65 or over and the	ic ic vour prime	er racidanaa van may ba				

If 65 or over, and this is your primary residence, you may be eligible for a Sr. Citizen exemption. You must apply by 3/1. For more information, call your assessor at 716/942-6016 Town Clerk/Tax Collector Office has been moved to the

Front of the building. Please use front door.

Taxes from one or more prior levies remain due and owing as of 12/10/12. For payment information contact the County Treasurers

Property description(s): 62 05 06

PENALTY SCHEDULE Penalty/Interest

Amount

Total Due

Due By:

Town of:

School:

Apply For Third Party Notification By: 11/30/2014

CHECK BOX [] AND RETURN ENTIRE BILL FOR RECEIPT

2014 TOWN & COUNTY TAXES RECEIVER'S STUB

West Valley Central

Property Address: Us Rte 219

Ashford

Genovese Ralph J Jr 4889 East Shorewood Rd Dunkirk, NY 14048

Pay By:

Bill No. 000470 042200 28.007-1-18

Bank Code

TOTAL TAXES DUE \$150.59

** Prior Taxes Due **



* For Fiscal Year 01/01/2014 to 12/31/2014

* Warrant Date 12/11/2013

Bill No. Sequence No.

000470

419

Page No. 2 of 2

MAKE CHECKS PAYABLE TO:

Patricia R Dashnaw, Tax Coll

PO Box 306

West Valley, NY 14171

716-942-6016 ext 8

TO PAY IN PERSON

Ashford Community Center 9377 Route 240 West Valley Jan Tu/Th 8-5 W 5-7 Sat 9-11

Feb Tu 8-2 Th 12-5 Mar Tu 8-2 Th 12-5

Genovese Ralph J Jr 4889 East Shorewood Rd Dunkirk, NY 14048

SWIS S/B/L ADDRESS & LEGAL DESCRIPTION & CK DIGIT

28.007-1-18 042200 Address: Us Rte 219 Town of: Ashford

West Valley Central School:

NYS Tax & Finance School District Code:

314 - Rural vac<10 Roll Sect. 1 **Parcel Dimensions:** 69.00 X 123.00

Account No.

Bank Code

Estimated State Aid:

CNTY 19,991,024

TOWN 144,476

PROPERTY TAXPAYER'S BILL OF RIGHTS

The Total Assessed Value of this property is:

The Uniform Percentage of Value used to establish assessments in your municipality was: The assessor estimates the Full Market Value of this property as of July 1, 2012 was:

3,387 If you feel your assessment is too high, you have the right to seek a reduction in the future. For further information, please talk to your assessor or go to www.cattco.org/real_property. Please note that the period for filing complaints

on the above assessment has passed.

Exemption

Value

Tax Purpose Full Value Estimate Exemption

Value Tax Purpose

2,100

62.00

Full Value Estimate

PROPERTY TAXES

Taxing Purpose

Total Tax Levy

% Change From **Prior Year**

Taxable Assessed Value or Units

Rates per \$1000 or per Unit

Tax Amount

Property description(s): 62 05 06

PENALTY SCHEDULE	Penalty/Interest	Amount	Total Due
Due By: 01/31/2014	0.00	150.59	150.59
02/28/2014	1.51	150.59	152.10
03/31/2014	3.01	150.59	153.60

TOTAL TAXES DUE

\$150.59

Apply For Third Party Notification By: 11/30/2014

CHECK BOX [] AND RETURN ENTIRE BILL FOR RECEIPT

2014 TOWN & COUNTY TAXES RECEIVER'S STUB

02/28/2014

03/31/2014

Pay By: 01/31/2014

0.00 1.51

3.01

150.59 150.59 150.59 152.10 150.59 153.60 Bill No. 000470 042200 28.007-1-18

Bank Code

TOTAL TAXES DUE \$150.59

** Prior Taxes Due **

Genovese Ralph J Jr 4889 East Shorewood Rd Dunkirk, NY 14048

Town of:

School:

Property Address:

Ashford

Us Rte 219

West Valley Central



* For Fiscal Year 01/01/2014 to 12/31/2014

* Warrant Date 12/11/2013

Bill No. Sequence No.

000471 420

Page No. 1 of 1

MAKE CHECKS PAYABLE TO:

Patricia R Dashnaw, Tax Coll PO Box 306

West Valley, NY 14171 716-942-6016 ext 8

TO PAY IN PERSON

Ashford Community Center 9377 Route 240 West Valley Jan Tu/Th 8-5 W 5-7 Sat 9-11

Feb Tu 8-2 Th 12-5 Mar Tu 8-2 Th 12-5

Gentner Marc

Harold & Patricia Morton L/C

5322 Depot St

West Valley, NY 14171

SWIS S/B/L ADDRESS & LEGAL DESCRIPTION & CK DIGIT

29.007-2-7 042200 Address: 5322 Depot St Town of: Ashford

School: West Valley Central

NYS Tax & Finance School District Code:

55,200

62.00

210 - 1 Family Res Roll Sect. 1 78.93 X 305.00

Parcel Dimensions:

Account No.

Bank Code

Estimated State Aid:

CNTY 19,991,024

TOWN 144,476

PROPERTY TAXPAYER'S BILL OF RIGHTS

The Total Assessed Value of this property is:

The Uniform Percentage of Value used to establish assessments in your municipality was:

The assessor estimates the Full Market Value of this property as of July 1, 2012 was:

89,032 If you feel your assessment is too high, you have the right to seek a reduction in the future. For further information, please talk to your assessor or go to www.cattco.org/real_property. Please note that the period for filing complaints

on the above assessment has passed.

Value Tax Purpose Full Value Estimate Value Exemption Exemption Tax Purpose Full Value Estimate

PROPERTY TAXES	<u>S</u>		% Change From	Taxable Assessed Value or Units	Rates per \$1000	
Taxing Purpose		Total Tax Levy	Prior Year		or per Unit	Tax Amount
County Tax - 2014		1,022,579	5.0	55,200.00	13.406789	740.05
Medicaid		600,078	-2.0	55,200.00	7.867488	434.29
Town Tax - 2014		414,872	36.5	55,200.00	5.419489	299.16
School Relevy						1,551.52
West Valley Fire	TOTAL	167,093	0.0	55,200.00	2.094571	115.62
West Valley Light	TOTAL	9,239	0.0	55,200.00	.743235	41.03
If 65 or over, and this	is your prima	ry residence, you may be				

eligible for a Sr. Citizen exemption. You must apply by 3/1. For more information, call your assessor at 716/942-6016 Town Clerk/Tax Collector Office has been moved to the Front of the building. Please use front door.

Property description(s): 14 05 06

PENALTY SCHEDULE	Penalty/Interest	Amount	Total Due
Due By: 01/31/2014	0.00	3,181.67	3,181.67
02/28/2014	31.82	3,181.67	3,213.49
03/31/2014	63.63	3.181.67	3,245.30

TOTAL TAXES DUE

\$3,181.67

000471

29.007-2-7

Apply For Third Party Notification By: 11/30/2014

CHECK BOX [] AND RETURN ENTIRE BILL FOR RECEIPT

2014 TOWN & COUNTY TAXES RECEIVER'S STUB

Pay By: 01/31/2014 0.00 3.181.67 3.181.67 02/28/2014 31.82 3,181.67 3,213.49 03/31/2014 3,245.30 63.63 3.181.67

TOTAL TAXES DUE \$3,181.67

Bill No.

042200

Bank Code

Gentner Marc Harold & Patricia Morton L/C 5322 Depot St West Valley, NY 14171

Town of:

School:

Property Address:

Ashford

West Valley Central

5322 Depot St



* For Fiscal Year 01/01/2014 to 12/31/2014

* Warrant Date 12/11/2013

Bill No. Sequence No.

000472

Page No.

421 1 of 1

MAKE CHECKS PAYABLE TO:

Patricia R Dashnaw, Tax Coll PO Box 306

West Valley, NY 14171

716-942-6016 ext 8

TO PAY IN PERSON

Ashford Community Center 9377 Route 240 West Valley Jan Tu/Th 8-5 W 5-7 Sat 9-11 Feb Tu 8-2 Th 12-5 Mar Tu 8-2 Th 12-5

Gentner Millard 8870 Nys Rte 240 West Valley, NY 14171

SWIS S/B/L ADDRESS & LEGAL DESCRIPTION & CK DIGIT

11.003-2-3.1 042200 Address: Nys Rte 240 Town of: Ashford Griffith Institute School:

NYS Tax & Finance School District Code:

10,300

62.00

322 - Rural vac>10 Roll Sect. 1

Parcel Acreage: 26.20 Account No. 0543

Estimated State Aid:

Bank Code

CNTY 19,991,024

TOWN 144,476

PROPERTY TAXPAYER'S BILL OF RIGHTS

The Total Assessed Value of this property is:

The Uniform Percentage of Value used to establish assessments in your municipality was:

The assessor estimates the Full Market Value of this property as of July 1, 2012 was: 16.613 If you feel your assessment is too high, you have the right to seek a reduction in the future. For further information, please talk to your assessor or go to www.cattco.org/real_property. Please note that the period for filing complaints

on the above assessment has passed.

For more information, call your assessor at 716/942-6016 Town Clerk/Tax Collector Office has been moved to the

Value Tax Purpose Full Value Estimate Value Exemption Exemption Tax Purpose Full Value Estimate

PROPERTY TAXES		% Change From	Taxable Assessed Value or Units	Rates per \$1000		
Taxing Purpose	Total Tax Levy	Prior Year	1	or per Unit	Tax Amount	
County Tax - 2014	1,022,579	5.0	10,300.00	13.406789	138.09	
Medicaid	600,078	-2.0	10,300.00	7.867488	81.04	
Town Tax - 2014	414,872	36.5	10,300.00	5.419489	55.82	
School Relevy					365.46	
West Valley Fire TOTAL	167,093	0.0	10,300.00	2.094571	21.57	
If 65 or over, and this is your primary residence, you may be						
eligible for a Sr. Citizen exemption. You must apply by 3/1.						

Property description(s): 58 06 06

Front of the building. Please use front door.

PENALTY SCHEDULE	Penaity/Interest	<u>Amount</u>	Total Due	,
Due By: 01/31/2014	0.00	661.98	661.98	
02/28/2014	6.62	661.98	668.60	
03/31/2014	13.24	661.98	675.22	

TOTAL TAXES DUE

\$661.98

Apply For Third Party Notification By: 11/30/2014

CHECK BOX [] AND RETURN ENTIRE BILL FOR RECEIPT

Bill No. 000472 2014 TOWN & COUNTY TAXES 042200 11.003-2-3.1 RECEIVER'S STUB Ashford Town of: Pay By: 01/31/2014 **Bank Code** 0.00 661.98 661.98 School: Griffith Institute 02/28/2014 6.62 661.98 668.60 Property Address: TOTAL TAXES DUE Nys Rte 240 03/31/2014 13.24 661.98 675.22 \$661.98

Gentner Millard 8870 Nys Rte 240 West Valley, NY 14171



* For Fiscal Year 01/01/2014 to 12/31/2014

* Warrant Date 12/11/2013

Bill No. Sequence No.

000473 422

uence No. 422 Page No. 1 of 1

MAKE CHECKS PAYABLE TO:

Patricia R Dashnaw, Tax Coll PO Box 306

West Valley, NY 14171

716-942-6016 ext 8

TO PAY IN PERSON

Ashford Community Center 9377 Route 240 West Valley Jan Tu/Th 8-5 W 5-7 Sat 9-11

Feb Tu 8-2 Th 12-5 Mar Tu 8-2 Th 12-5

Gentner Millard C 8870 Nys Rte 240 West Valley, NY 14171 SWIS S/B/L ADDRESS & LEGAL DESCRIPTION & CK DIGIT

042200 11.003-2-12.2 Address: Nys Rte 240 **Town of:** Ashford

School: West Valley Central

NYS Tax & Finance School District Code:

13,400

62.00

21.613

322 - Rural vac>10 **Roll Sect.** 1

Parcel Acreage: 16.40 Account No. 1582

Bank Code

Estimated State Aid:

CNTY 19,991,024

TOWN 144,476

PROPERTY TAXPAYER'S BILL OF RIGHTS

The Total Assessed Value of this property is:

The **Uniform Percentage of Value** used to establish assessments in your municipality was:

The assessor estimates the **Full Market Value** of this property **as of July 1, 2012 was:**

If you feel your assessment is too high, you have the right to seek a reduction in the future. For further information, please talk to your assessor or go to www.cattco.org/real_property. Please note that the period for filing complaints

on the above assessment has passed.

Exemption	Value	Tax Purpose	Full Value Estimate	Exemption	Value	Tax Purpose	Full Value Estimate
Exchiption	v aruc	Tux Turpose	I dii value Estillate	Excliption	v aruc	Tax Turpose	Tull value Estillate

PROPERTY TAXES Taxing Purpose	<u>S</u>	Total Tax Levy	% Change From <u>Prior Year</u>	Taxable Assessed Value or Units	Rates per \$1000 or per Unit	Tax Amount	
County Tax - 2014		1,022,579	5.0	13,400.00	13.406789	179.65	
Medicaid		600,078	-2.0	13,400.00	7.867488	105.42	
Town Tax - 2014		414,872	36.5	13,400.00	5.419489	72.62	
West Valley Fire	TOTAL	167,093	0.0	13,400.00	2.094571	28.07	
If 65 or over, and this	is your prima	ary residence, you may be					
eligible for a Sr. Citiz	eligible for a Sr. Citizen exemption. You must apply by 3/1.						
For more information, call your assessor at 716/942-6016							
Town Clerk/Tax Colle	ector Office h	as been moved to the					

Property description(s): 51 06 06

Front of the building. Please use front door.

PENALTY SCHEDULE	renaity/interest	Amount	Total Due
Due By: 01/31/2014	0.00	385.76	385.76
02/28/2014	3.86	385.76	389.62
03/31/2014	7.72	385.76	393.48

TOTAL TAXES DUE

\$385.76

Taxes paid by _____CA CH

CHECK BOX [] AND RETURN ENTIRE BILL FOR RECEIPT

Bill No. 000473 2014 TOWN & COUNTY TAXES 042200 11.003-2-12.2 RECEIVER'S STUB Ashford Town of: Pay By: 01/31/2014 **Bank Code** 0.00 385.76 385.76 School: West Valley Central 02/28/2014 3.86 385.76 389.62 Property Address: Nys Rte 240 TOTAL TAXES DUE 03/31/2014 7.72 385.76 393.48 \$385.76

Gentner Millard C 8870 Nys Rte 240 West Valley, NY 14171



Apply For Third Party Notification By: 11/30/2014

* For Fiscal Year 01/01/2014 to 12/31/2014

* Warrant Date 12/11/2013

Bill No. Sequence No.

000474 423

Page No.

1 of 1

MAKE CHECKS PAYABLE TO:

Patricia R Dashnaw, Tax Coll PO Box 306

West Valley, NY 14171

716-942-6016 ext 8

TO PAY IN PERSON

Ashford Community Center 9377 Route 240 West Valley Jan Tu/Th 8-5 W 5-7 Sat 9-11

Feb Tu 8-2 Th 12-5 Mar Tu 8-2 Th 12-5

Gentner Millard C 8870 Nys Rte 240 West Valley, NY 14171 SWIS S/B/L ADDRESS & LEGAL DESCRIPTION & CK DIGIT

11.003-2-13.3 042200 Address: Nys Rte 240

Town of: Ashford

School: West Valley Central

NYS Tax & Finance School District Code:

105 - Vac farmland Roll Sect. 1

31.40

Parcel Acreage:

Account No.

Bank Code

CNTY 19,991,024 **Estimated State Aid:**

26,300

62.00

42,419

TOWN 144,476

PROPERTY TAXPAYER'S BILL OF RIGHTS The Total Assessed Value of this property is:

The Uniform Percentage of Value used to establish assessments in your municipality was: The assessor estimates the Full Market Value of this property as of July 1, 2012 was:

If you feel your assessment is too high, you have the right to seek a reduction in the future. For further information, please talk to your assessor or go to www.cattco.org/real_property. Please note that the period for filing complaints

on the above assessment has passed.

Value Tax Purpose Full Value Estimate Value Exemption Exemption Tax Purpose Full Value Estimate

PROPERTY TAXES		% Change From	Taxable Assessed Value or Units	Rates per \$1000		
Taxing Purpose	Total Tax Levy	Prior Year		or per Unit	Tax Amount	
County Tax - 2014	1,022,579	5.0	26,300.00	13.406789	352.60	
Medicaid	600,078	-2.0	26,300.00	7.867488	206.91	
Town Tax - 2014	414,872	36.5	26,300.00	5.419489	142.53	
West Valley Fire TOTAL	167,093	0.0	26,300.00	2.094571	55.09	
If 65 or over, and this is your primary residence, you may be						
eligible for a Sr. Citizen exemption.	You must apply by 3/1.					

For more information, call your assessor at 716/942-6016 Town Clerk/Tax Collector Office has been moved to the Front of the building. Please use front door.

Property description(s): 57 06 06

PENALTY SCHEDULE	Penalty/Interest	Amount	Total Due	TOTAL
Due By: 01/31/2014	0.00	757.13	757.13	TOTAL
02/28/2014	7.57	757.13	764.70	
03/31/2014	15.14	757.13	772.27	

\$757.13

000474

042200 11.003-2-13.3

Apply For Third Party Notification By: 11/30/2014

TAXES DUE

Bill No.

CHECK BOX [] AND RETURN ENTIRE BILL FOR RECEIPT

2014 TOWN & COUNTY TAXES RECEIVER'S STUB Ashford Town of: Pay By: 01/31/2014 0.00 757.13 757.13 School: West Valley Central

Bank Code 02/28/2014 7.57 757.13 764.70 TOTAL TAXES DUE 03/31/2014 15.14 757.13 772.27 \$757.13

Gentner Millard C 8870 Nys Rte 240 West Valley, NY 14171

Nys Rte 240

Property Address:



* For Fiscal Year 01/01/2014 to 12/31/2014

* Warrant Date 12/11/2013

Bill No. Sequence No.

Page No.

000475

424 1 of 1

MAKE CHECKS PAYABLE TO:

Patricia R Dashnaw, Tax Coll PO Box 306

West Valley, NY 14171

716-942-6016 ext 8

TO PAY IN PERSON

Ashford Community Center 9377 Route 240 West Valley Jan Tu/Th 8-5 W 5-7 Sat 9-11

Feb Tu 8-2 Th 12-5 Mar Tu 8-2 Th 12-5

Gentner Millard C 8870 Route 240 West Valley, NY 14171 SWIS S/B/L ADDRESS & LEGAL DESCRIPTION & CK DIGIT

19.002-1-26.7 042200 Address: Dutch Hill Rd Town of: Ashford

West Valley Central School:

NYS Tax & Finance School District Code:

50.500

62.00

81.452

271 - Mfg housings Roll Sect. 1

19.65

Parcel Acreage: Account No.

Bank Code

Estimated State Aid:

CNTY 19,991,024

TOWN 144,476

PROPERTY TAXPAYER'S BILL OF RIGHTS

The Total Assessed Value of this property is:

The Uniform Percentage of Value used to establish assessments in your municipality was: The assessor estimates the Full Market Value of this property as of July 1, 2012 was:

If you feel your assessment is too high, you have the right to seek a reduction in the future. For further information, please talk to your assessor or go to www.cattco.org/real_property. Please note that the period for filing complaints

on the above assessment has passed.

Exemption	Value	Tax Purpose	Full Value Estimate	Exemption	Value	Tax Purpose	Full Value Estimate
Exchiption	v aruc	Tux Turpose	I dii value Estillate	Excliption	v aruc	Tax Turpose	Tull value Estillate

PROPERTY TAXES <u>Taxing Purpose</u>	Total Tax Levy	% Change From <u>Prior Year</u>	Taxable Assessed Value or Units	Rates per \$1000 or per Unit	Tax Amount
County Tax - 2014	1,022,579	5.0	50,500.00	13.406789	677.04
Medicaid	600,078	-2.0	50,500.00	7.867488	397.31
Town Tax - 2014	414,872	36.5	50,500.00	5.419489	273.68
School Relevy					2,139.32
West Valley Fire TOTAL	167,093	0.0	50,500.00	2.094571	105.78
If 65 or over, and this is your primary residence, you may be					
eligible for a Sr. Citizen exemption. You must apply by 3/1.					
For more information, call your assessor at 716/942-6016					
Town Clerk/Tax Collector Office	has been moved to the				

Taxes from one or more prior levies remain due and owing as of 12/10/12. For payment information contact the County Treasurers Office at 716/701-3296 or 716/938-2290.

Front of the building. Please use front door.

PENALTY SCHEDULE	Penalty/Interest	Amount	Total Due
Due By: 01/31/2014	0.00	3,593.13	3,593.13
02/28/2014	35.93	3,593.13	3,629.06
03/31/2014	71.86	3,593.13	3,664.99

TOTAL TAXES DUE

\$3,593.13

000475

Apply For Third Party Notification By: 11/30/2014

CHECK BOX [] AND RETURN ENTIRE BILL FOR RECEIPT

RECEIVER'S STUB Ashford Town of: Pay By: 01/31/2014 0.00 3,593,13 West Valley Central School: Property Address: Dutch Hill Rd

3,593.13 02/28/2014 35.93 3,593.13 3,629.06 03/31/2014 71.86 3,593.13 3,664.99

2014 TOWN & COUNTY TAXES

TOTAL TAXES DUE \$3,593.13

042200 19.002-1-26.7

** Prior Taxes Due **

Bill No.

Bank Code

Gentner Millard C 8870 Route 240 West Valley, NY 14171



* For Fiscal Year 01/01/2014 to 12/31/2014

* Warrant Date 12/11/2013

Bill No. Sequence No.

000476 425

Page No.

1 of 1

MAKE CHECKS PAYABLE TO:

Patricia R Dashnaw, Tax Coll

West Valley, NY 14171

716-942-6016 ext 8

PO Box 306

TO PAY IN PERSON Ashford Community Center

9377 Route 240 West Valley

Feb Tu 8-2 Th 12-5

Mar Tu 8-2 Th 12-5

Jan Tu/Th 8-5 W 5-7 Sat 9-11

Address: Nys Rte 240 Town of:

042200

Ashford

29.002-1-16.3

School: West Valley Central

NYS Tax & Finance School District Code: 322 - Rural vac>10 Roll Sect. 1

SWIS S/B/L ADDRESS & LEGAL DESCRIPTION & CK DIGIT

Parcel Acreage:

18.80

Account No.

Bank Code

CNTY 19,991,024 **Estimated State Aid:**

62.00

22,419

TOWN 144,476 13,900

PROPERTY TAXPAYER'S BILL OF RIGHTS The Total Assessed Value of this property is:

Gentner Millard C

8870 Nys Rte 240 West Valley, NY 14171

The Uniform Percentage of Value used to establish assessments in your municipality was: The assessor estimates the Full Market Value of this property as of July 1, 2012 was:

If you feel your assessment is too high, you have the right to seek a reduction in the future. For further information, please talk to your assessor or go to www.cattco.org/real_property. Please note that the period for filing complaints on the above assessment has passed.

Value Tax Purpose Full Value Estimate Value Exemption Exemption Tax Purpose Full Value Estimate

PROPERTY TAXES <u>Taxing Purpose</u>	Total Tax Levy	% Change From <u>Prior Year</u>	Taxable Assessed Value or Units	Rates per \$1000 or per Unit	Tax Amount
County Tax - 2014	1,022,579	5.0	13,900.00	13.406789	186.35
Medicaid	600,078	-2.0	13,900.00	7.867488	109.36
Town Tax - 2014	414,872	36.5	13,900.00	5.419489	75.33
West Valley Fire TOTA	L 167,093	0.0	13,900.00	2.094571	29.11
West Valley Light TOTA	L 9,239	0.0	3,475.00	.743235	2.58
If 65 or over, and this is your	primary residence, you may be				

eligible for a Sr. Citizen exemption. You must apply by 3/1. For more information, call your assessor at 716/942-6016 Town Clerk/Tax Collector Office has been moved to the Front of the building. Please use front door.

Property description(s): 13 05 06

PENALTY SCHEDULE	Penalty/Interest	Amount	Total Due	TOTAL TAVECDUE
Due By: 01/31/2014	0.00	402.73	402.73	TOTAL TAXES DUE
02/28/2014	4.03	402.73	406.76	
03/31/2014	8.05	402.73	410.78	

\$402.73

Apply For Third Party Notification By: 11/30/2014

CHECK BOX [] AND RETURN ENTIRE BILL FOR RECEIPT

Bill No. 000476 2014 TOWN & COUNTY TAXES 042200 29.002-1-16.3 RECEIVER'S STUB Ashford Town of: Pay By: 01/31/2014 **Bank Code** 0.00 402.73 402.73 School: West Valley Central 02/28/2014 4.03 402.73 406.76 Property Address: TOTAL TAXES DUE Nys Rte 240 03/31/2014 402.73 410.78 8.05 \$402.73

Gentner Millard C 8870 Nys Rte 240 West Valley, NY 14171



* For Fiscal Year 01/01/2014 to 12/31/2014

* Warrant Date 12/11/2013

Bill No. Sequence No.

000477

426

Page No. 1 of 1

MAKE CHECKS PAYABLE TO:

Patricia R Dashnaw, Tax Coll PO Box 306

West Valley, NY 14171

716-942-6016 ext 8

TO PAY IN PERSON

Ashford Community Center 9377 Route 240 West Valley Jan Tu/Th 8-5 W 5-7 Sat 9-11

Feb Tu 8-2 Th 12-5 Mar Tu 8-2 Th 12-5

Gentner Millard C Gentner Regis C 8870 Rte 240 West Valley, NY 14171 SWIS S/B/L ADDRESS & LEGAL DESCRIPTION & CK DIGIT

29.003-1-13 042200 Address: Potter Rd Town of: Ashford

West Valley Central School:

NYS Tax & Finance School District Code: 323 - Vacant rural Roll Sect. 1

24,600

62.00

39,677

Parcel Acreage: 70.20

Account No.

Estimated State Aid:

Bank Code

CNTY 19,991,024

TOWN 144,476

PROPERTY TAXPAYER'S BILL OF RIGHTS

The Total Assessed Value of this property is:

The Uniform Percentage of Value used to establish assessments in your municipality was: The assessor estimates the Full Market Value of this property as of July 1, 2012 was:

If you feel your assessment is too high, you have the right to seek a reduction in the future. For further information, please talk to your assessor or go to www.cattco.org/real_property. Please note that the period for filing complaints on the above assessment has passed.

Value Tax Purpose Full Value Estimate Value Exemption Exemption Tax Purpose Full Value Estimate

PROPERTY TAXES			% Change From	Taxable Assessed Value or Units	Rates per \$1000	
Taxing Purpose		Total Tax Levy	Prior Year		or per Unit	Tax Amount
County Tax - 2014		1,022,579	5.0	24,600.00	13.406789	329.81
Medicaid		600,078	-2.0	24,600.00	7.867488	193.54
Town Tax - 2014		414,872	36.5	24,600.00	5.419489	133.32
West Valley Fire	TOTAL	167,093	0.0	24,600.00	2.094571	51.53
If 65 or over, and this is your primary residence, you may be						
eligible for a Sr. Citizen exemption. You must apply by 3/1.						

Front of the building. Please use front door.

For more information, call your assessor at 716/942-6016 Town Clerk/Tax Collector Office has been moved to the

Property description(s): 20 05 06 NRF

Ashford

Potter Rd

West Valley Central

Penalty/Interest	<u>Amount</u>	Total Due
0.00	708.20	708.20
7.08	708.20	715.28
14.16	708.20	722.36
	0.00 7.08	0.00 708.20 7.08 708.20

TOTAL TAXES DUE

\$708.20

000477

29.003-1-13

Apply For Third Party Notification By: 11/30/2014

Bill No.

042200

Bank Code

CHECK BOX [] AND RETURN ENTIRE BILL FOR RECEIPT

2014 TOWN & COUNTY TAXES RECEIVER'S STUB

Pay By: 01/31/2014 0.00 708.20 708.20 02/28/2014 7.08 708.20 03/31/2014

715.28 TOTAL TAXES DUE 14.16 708.20 722.36 \$708.20

Gentner Millard C Gentner Regis C 8870 Rte 240 West Valley, NY 14171

Town of:

School:

Property Address:



* For Fiscal Year 01/01/2014 to 12/31/2014

* Warrant Date 12/11/2013

Bill No. Sequence No.

000478

427

Page No. 1 of 1

MAKE CHECKS PAYABLE TO:

Patricia R Dashnaw, Tax Coll PO Box 306

West Valley, NY 14171

716-942-6016 ext 8

TO PAY IN PERSON

Ashford Community Center 9377 Route 240 West Valley Jan Tu/Th 8-5 W 5-7 Sat 9-11 Feb Tu 8-2 Th 12-5

Mar Tu 8-2 Th 12-5

Gentner Millard C Gentner Maurice H 8870 Rte 240 West Valley, NY 14171

SWIS S/B/L ADDRESS & LEGAL DESCRIPTION & CK DIGIT

29.004-1-15 042200 Address: Nys Rte 240 Town of: Ashford

School: West Valley Central

NYS Tax & Finance School District Code:

322 - Rural vac>10 Roll Sect. 1

54.11

Parcel Acreage:

Account No. 0294

Bank Code

CNTY 19,991,024 **Estimated State Aid:**

24,900

62.00

40.161

TOWN 144,476

PROPERTY TAXPAYER'S BILL OF RIGHTS

The Total Assessed Value of this property is:

Town Clerk/Tax Collector Office has been moved to the

Front of the building. Please use front door.

The Uniform Percentage of Value used to establish assessments in your municipality was: The assessor estimates the Full Market Value of this property as of July 1, 2012 was:

If you feel your assessment is too high, you have the right to seek a reduction in the future. For further information, please talk to your assessor or go to www.cattco.org/real_property. Please note that the period for filing complaints on the above assessment has passed.

Value Tax Purpose Full Value Estimate Value Exemption Exemption Tax Purpose Full Value Estimate

PROPERTY TAXES		% Change From	Taxable Assessed Value or Units	Rates per \$1000	
Taxing Purpose	Total Tax Levy	<u>Prior Year</u>		<u>or per Unit</u>	Tax Amount
County Tax - 2014	1,022,579	5.0	24,900.00	13.406789	333.83
Medicaid	600,078	-2.0	24,900.00	7.867488	195.90
Town Tax - 2014	414,872	36.5	24,900.00	5.419489	134.95
West Valley Fire TOTAL	L 167,093	0.0	24,900.00	2.094571	52.15
If 65 or over, and this is your primary residence, you may be					
eligible for a Sr. Citizen exemption. You must apply by 3/1.					
For more information, call your assessor at 716/942-6016					

Property description(s): 12 05 06

Penaity/Interest	Amount	<u> 1 otal Due</u>
0.00	716.83	716.83
7.17	716.83	724.00
14.34	716.83	731.17
	0.00 7.17	0.00 716.83 7.17 716.83

TOTAL TAXES DUE

\$716.83

Apply For Third Party Notification By: 11/30/2014

CHECK BOX [] AND RETURN ENTIRE BILL FOR RECEIPT

Bill No. 000478 2014 TOWN & COUNTY TAXES 042200 RECEIVER'S STUB 29.004-1-15 Ashford Town of: Pay By: 01/31/2014 **Bank Code** 0.00 716.83 716.83 School: West Valley Central 02/28/2014 7.17 716.83 724.00 Property Address: TOTAL TAXES DUE Nys Rte 240 03/31/2014 14.34 731.17 716.83 \$716.83

Gentner Millard C Gentner Maurice H 8870 Rte 240 West Valley, NY 14171



* For Fiscal Year 01/01/2014 to 12/31/2014

* Warrant Date 12/11/2013

Bill No. Sequence No.

000479 428

Page No.

1 of 1

MAKE CHECKS PAYABLE TO:

Patricia R Dashnaw, Tax Coll PO Box 306

West Valley, NY 14171

716-942-6016 ext 8

TO PAY IN PERSON

Ashford Community Center 9377 Route 240 West Valley Jan Tu/Th 8-5 W 5-7 Sat 9-11

Feb Tu 8-2 Th 12-5 Mar Tu 8-2 Th 12-5

Gentner Millard C 8870 Rte 240

West Valley, NY 14171

SWIS S/B/L ADDRESS & LEGAL DESCRIPTION & CK DIGIT

29.004-1-16 042200

Address: 8870 Nys Rte 240

Town of: Ashford

School: West Valley Central

NYS Tax & Finance School District Code:

118,700

191.452

62.00

240 - Rural res Roll Sect. 1

Parcel Acreage: Account No. 0292

Bank Code

CNTY 19,991,024 **Estimated State Aid:**

61.05

TOWN 144,476

PROPERTY TAXPAYER'S BILL OF RIGHTS

The Total Assessed Value of this property is:

The Uniform Percentage of Value used to establish assessments in your municipality was:

The assessor estimates the Full Market Value of this property as of July 1, 2012 was:

If you feel your assessment is too high, you have the right to seek a reduction in the future. For further information, please talk to your assessor or go to www.cattco.org/real_property. Please note that the period for filing complaints on the above assessment has passed.

Value Tax Purpose Full Value Estimate Value Exemption Exemption Tax Purpose Full Value Estimate Cvet C/t 12,400 COUNTY/TOWN 20,000

PROPERTY TAXES		% Change From	Taxable Assessed Value or Units	Rates per \$1000	
Taxing Purpose	Total Tax Levy	Prior Year		or per Unit	Tax Amount
County Tax - 2014	1,022,579	5.0	106,300.00	13.406789	1,425.14
Medicaid	600,078	-2.0	106,300.00	7.867488	836.31
Town Tax - 2014	414,872	36.5	106,300.00	5.419489	576.09
West Valley Fire TOTAL	167,093	0.0	118,700.00	2.094571	248.63
If 65 or over, and this is your primar	ry residence, you may be				
11 11 1 2 2 21 21	** 1 1 0/4				

eligible for a Sr. Citizen exemption. You must apply by 3/1. For more information, call your assessor at 716/942-6016 Town Clerk/Tax Collector Office has been moved to the Front of the building. Please use front door.

Property description(s): 12 05 06

PENALTY SCHEDULE	Penalty/Interest	Amount	Total Due	тот
Due By: 01/31/2014	0.00	3,086.17	3,086.17	TOT
02/28/2014	30.86	3,086.17	3,117.03	
03/31/2014	61.72	3,086.17	3,147.89	

TAL TAXES DUE

\$3,086.17

Apply For Third Party Notification By: 11/30/2014

CHECK BOX [] AND RETURN ENTIRE BILL FOR RECEIPT

2014 TOWN & COUNTY TAXES RECEIVER'S STUB

Pay By: 01/31/2014 0.00 3.086.17

3.086.17 02/28/2014 30.86 3,086.17 3,117.03 3,147.89 03/31/2014 61.72 3,086.17

Bank Code TOTAL TAXES DUE

Bill No.

042200

\$3,086.17

000479

29.004-1-16

Gentner Millard C 8870 Rte 240 West Valley, NY 14171

Town of:

School:

Property Address:

Ashford

West Valley Central

8870 Nys Rte 240



* For Fiscal Year 01/01/2014 to 12/31/2014

* Warrant Date 12/11/2013

Bill No. Sequence No.

61.60

000480 429

Page No.

1 of 1

MAKE CHECKS PAYABLE TO:

Patricia R Dashnaw, Tax Coll PO Box 306

West Valley, NY 14171

716-942-6016 ext 8

TO PAY IN PERSON

Ashford Community Center 9377 Route 240 West Valley Jan Tu/Th 8-5 W 5-7 Sat 9-11 Feb Tu 8-2 Th 12-5

Mar Tu 8-2 Th 12-5

Gentner Millard C Gentner Maurice H 8870 Nys Rte 240 West Valley, NY 14171

SWIS S/B/L ADDRESS & LEGAL DESCRIPTION & CK DIGIT

29.004-1-17 042200

Address: Nys Rte 240 (Off)

Town of: Ashford

School: West Valley Central

NYS Tax & Finance School District Code:

323 - Vacant rural Roll Sect. 1

Parcel Acreage:

Account No.

Bank Code

CNTY 19,991,024 **Estimated State Aid:**

22,700

62.00

36,613

TOWN 144,476

PROPERTY TAXPAYER'S BILL OF RIGHTS

The Total Assessed Value of this property is:

The Uniform Percentage of Value used to establish assessments in your municipality was:

The assessor estimates the Full Market Value of this property as of July 1, 2012 was:

If you feel your assessment is too high, you have the right to seek a reduction in the future. For further information, please talk to your assessor or go to www.cattco.org/real_property. Please note that the period for filing complaints

on the above assessment has passed.

Value Tax Purpose Full Value Estimate Value Exemption Exemption Tax Purpose Full Value Estimate

PROPERTY TAXES Taxing Purpose	<u>3</u>	Total Tax Levy	% Change From <u>Prior Year</u>	Taxable Assessed Value or Units	Rates per \$1000 or per Unit	Tax Amount
County Tax - 2014		1,022,579	5.0	22,700.00	13.406789	304.33
Medicaid		600,078	-2.0	22,700.00	7.867488	178.59
Town Tax - 2014		414,872	36.5	22,700.00	5.419489	123.02
West Valley Fire	TOTAL	167,093	0.0	22,700.00	2.094571	47.55
If 65 or over, and this is your primary residence, you may be						

eligible for a Sr. Citizen exemption. You must apply by 3/1. For more information, call your assessor at 716/942-6016 Town Clerk/Tax Collector Office has been moved to the Front of the building. Please use front door.

Property description(s): 12 05 06

PENALTY SCHEDULE	Penalty/Interest	Amount	Total Due
Due By: 01/31/2014	0.00	653.49	653.49
02/28/2014	6.53	653.49	660.02
03/31/2014	13.07	653.49	666.56

TOTAL TAXES DUE

\$653,49

000480

29.004-1-17

Apply For Third Party Notification By: 11/30/2014

West Valley Central

Nys Rte 240 (Off)

CHECK BOX [] AND RETURN ENTIRE BILL FOR RECEIPT

2014 TOWN & COUNTY TAXES RECEIVER'S STUB Ashford Town of:

Pay By: 01/31/2014 0.00 653.49 02/28/2014 6.53 653.49 03/31/2014 13.07 653.49

Bank Code 653.49 660.02 TOTAL TAXES DUE 666.56

Bill No.

042200

\$653.49

Gentner Millard C Gentner Maurice H 8870 Nys Rte 240 West Valley, NY 14171

School:

Property Address:



* For Fiscal Year 01/01/2014 to 12/31/2014

* Warrant Date 12/11/2013

Bill No. Sequence No.

46.62

000481

Page No.

430 1 of 1

MAKE CHECKS PAYABLE TO:

Patricia R Dashnaw, Tax Coll PO Box 306

West Valley, NY 14171

716-942-6016 ext 8

TO PAY IN PERSON

Ashford Community Center 9377 Route 240 West Valley Jan Tu/Th 8-5 W 5-7 Sat 9-11 Feb Tu 8-2 Th 12-5

Mar Tu 8-2 Th 12-5

Gentner Millard C Gentner Maurice H 8870 Rte 240 West Valley, NY 14171

SWIS S/B/L ADDRESS & LEGAL DESCRIPTION & CK DIGIT

29.004-1-21 042200 Address: Nys Rte 240 Town of: Ashford

School: West Valley Central

NYS Tax & Finance School District Code:

21.500

62.00

34,677

105 - Vac farmland Roll Sect. 1

Parcel Acreage: Account No. 0295

Bank Code

Estimated State Aid:

CNTY 19,991,024

TOWN 144,476

PROPERTY TAXPAYER'S BILL OF RIGHTS

The Total Assessed Value of this property is:

The Uniform Percentage of Value used to establish assessments in your municipality was: The assessor estimates the Full Market Value of this property as of July 1, 2012 was:

If you feel your assessment is too high, you have the right to seek a reduction in the future. For further information, please talk to your assessor or go to www.cattco.org/real_property. Please note that the period for filing complaints on the above assessment has passed.

Exemption	Value	Tax Purpose	Full Value Estimate	Exemption	Value	Tax Purpose	Full Value Estimate
Exchiption	v aruc	Tux Turpose	I dii value Estillate	Excliption	v aruc	Tax Turpose	Tull value Estillate

PROPERTY TAXES Taxing Purpose	<u>S</u>	Total Tax Levy	% Change From <u>Prior Year</u>	Taxable Assessed Value or Units	Rates per \$1000 or per Unit	Tax Amount
County Tax - 2014		1,022,579	5.0	21,500.00	13.406789	288.25
Medicaid		600,078	-2.0	21,500.00	7.867488	169.15
Town Tax - 2014		414,872	36.5	21,500.00	5.419489	116.52
West Valley Fire	TOTAL	167,093	0.0	21,500.00	2.094571	45.03
If 65 or over, and this	is your prima	ary residence, you may be				
eligible for a Sr. Citize	en exemption	. You must apply by 3/1.				
For more information, call your assessor at 716/942-6016						
Town Clerk/Tax Colle	ector Office h	as been moved to the				

Property description(s): 12 05 06

Front of the building. Please use front door.

Penalty/Interest	<u>Amount</u>	Total Due
0.00	618.95	618.95
6.19	618.95	625.14
12.38	618.95	631.33
	0.00 6.19	0.00 618.95 6.19 618.95

TOTAL TAXES DUE

\$618.95

Apply For Third Party Notification By: 11/30/2014

CHECK BOX [] AND RETURN ENTIRE BILL FOR RECEIPT

Bill No. 000481 2014 TOWN & COUNTY TAXES 042200 RECEIVER'S STUB 29.004-1-21 Ashford Town of: Pay By: 01/31/2014 Bank Code 0.00 618.95 618.95 School: West Valley Central 02/28/2014 6.19 618.95 625.14 Property Address: TOTAL TAXES DUE Nys Rte 240 03/31/2014 12.38 618.95 631.33 \$618.95

Gentner Millard C Gentner Maurice H 8870 Rte 240 West Valley, NY 14171



* For Fiscal Year 01/01/2014 to 12/31/2014

* Warrant Date 12/11/2013

Bill No. Sequence No.

6.40

000482 431

Page No.

1 of 1

MAKE CHECKS PAYABLE TO:

Patricia R Dashnaw, Tax Coll PO Box 306

West Valley, NY 14171

716-942-6016 ext 8

Ag Dist

TO PAY IN PERSON

Ashford Community Center 9377 Route 240 West Valley Jan Tu/Th 8-5 W 5-7 Sat 9-11

Feb Tu 8-2 Th 12-5 Mar Tu 8-2 Th 12-5

Gentner Raymond C Gentner June E 8983 Gentner Rd Machias, NY 14101

SWIS S/B/L ADDRESS & LEGAL DESCRIPTION & CK DIGIT

29.004-1-8.2 042200

Address: 8983 Roszyk Hill Rd

Town of: Ashford

School: West Valley Central

NYS Tax & Finance School District Code:

210 - 1 Family Res Roll Sect. 1

Account No.

Value

Bank Code

Parcel Acreage:

CNTY 19,991,024 **Estimated State Aid:** 81.000

62.00

Tax Purpose

2.094571

130.645

TOWN 144,476

Full Value Estimate

169.66

PROPERTY TAXPAYER'S BILL OF RIGHTS

The Total Assessed Value of this property is:

The Uniform Percentage of Value used to establish assessments in your municipality was:

9,214 CO/TOWN/SCH

The assessor estimates the Full Market Value of this property as of July 1, 2012 was:

If you feel your assessment is too high, you have the right to seek a reduction in the future. For further information, please talk to your assessor or go to www.cattco.org/real_property. Please note that the period for filing complaints on the above assessment has passed.

14,861

Value Tax Purpose Full Value Estimate Exemption

PROPERTY TAXES Taxing Purpose	Total Tax Levy	% Change From <u>Prior Year</u>	Taxable Assessed Value or Units	Rates per \$1000 or per Unit	Tax Amount
County Tax - 2014	1,022,579	5.0	71,786.00	13.406789	962.42
Medicaid	600,078	-2.0	71,786.00	7.867488	564.78
Town Tax - 2014	414,872	36.5	71,786.00	5.419489	389.04

0.0

West Valley Fire TOTAL 167,093 If 65 or over, and this is your primary residence, you may be eligible for a Sr. Citizen exemption. You must apply by 3/1. For more information, call your assessor at 716/942-6016 Town Clerk/Tax Collector Office has been moved to the Front of the building. Please use front door.

MAY BE SUBJECT TO PAYMENT UNDER AG DIST LAW UNTIL 2017

Property description(s): 04 05 06

PENALTY SCHEDULE	Penalty/Interest	Amount	Total Due	
Due By: 01/31/2014	0.00	2,085.90	2,085.90	
02/28/2014	20.86	2,085.90	2,106.76	
03/31/2014	41.72	2,085.90	2,127.62	

TOTAL TAXES DUE

Exemption

81,000.00

\$2,085.90

Apply For Third Party Notification By: 11/30/2014

Ashford

West Valley Central

8983 Roszyk Hill Rd

CHECK BOX [] AND RETURN ENTIRE BILL FOR RECEIPT

2014 TOWN & COUNTY TAXES RECEIVER'S STUB

Pay By: 01/31/2014 0.00

02/28/2014

03/31/2014

2,085.90 20.86 2,085.90 41.72 2,085.90 2.085.90 2,106.76 2,127.62

Bill No. 000482 042200 29.004-1-8.2

Bank Code

TOTAL TAXES DUE

\$2,085.90

Gentner Raymond C Gentner June E 8983 Gentner Rd Machias, NY 14101

Town of:

School:

Property Address:



* For Fiscal Year 01/01/2014 to 12/31/2014

* Warrant Date 12/11/2013

Bill No. Sequence No.

000483 432

ience No. Page No. 432 1 of 1

MAKE CHECKS PAYABLE TO:

Patricia R Dashnaw, Tax Coll PO Box 306

West Valley, NY 14171 716-942-6016 ext 8

TO PAY IN PERSON

Ashford Community Center 9377 Route 240 West Valley Jan Tu/Th 8-5 W 5-7 Sat 9-11 Feb Tu 8-2 Th 12-5 Mar Tu 8-2 Th 12-5

Gentner Regis C PO Box 87

West Valley, NY 14171

SWIS S/B/L ADDRESS & LEGAL DESCRIPTION & CK DIGIT

042200 29.011-2-8.1 Address: 5347 Depot St **Town of:** Ashford

School: West Valley Central

NYS Tax & Finance School District Code:

60,800

62.00

98.065

210 - 1 Family Res **Roll Sect.** 1 **Parcel Dimensions:** 109.00 X 220.00

Account No. 0203

Bank Code

Estimated State Aid:

CNTY 19,991,024

TOWN 144,476

PROPERTY TAXPAYER'S BILL OF RIGHTS

The Total Assessed Value of this property is:

The **Uniform Percentage of Value** used to establish assessments in your municipality was:

The assessor estimates the **Full Market Value** of this property **as of July 1, 2012 was:**

If you feel your assessment is too high, you have the right to seek a reduction in the future. For further information, please talk to your assessor or go to www.cattco.org/real_property. Please note that the period for filing complaints

on the above assessment has passed.

Town Clerk/Tax Collector Office has been moved to the

Exemption	Value	Tax Purpose	Full Value Estimate	Exemption	Value	Tax Purpose	Full Value Estimate
Exchiption	v aruc	Tux Turpose	I dii value Estillate	Excliption	v aruc	Tax Turpose	Tull value Estillate

PROPERTY TAXES Taxing Purpose	<u>s</u>	Total Tax Levy	% Change From <u>Prior Year</u>	Taxable Assessed Value or Units	Rates per \$1000 or per Unit	Tax Amount
County Tax - 2014		1,022,579	5.0	60,800.00	13.406789	815.13
Medicaid		600,078	-2.0	60,800.00	7.867488	478.34
Town Tax - 2014		414,872	36.5	60,800.00	5.419489	329.50
School Relevy						1,788.75
West Valley Fire	TOTAL	167,093	0.0	60,800.00	2.094571	127.35
West Valley Light	TOTAL	9,239	0.0	60,800.00	.743235	45.19
If 65 or over, and this	s is your prim	ary residence, you may be				
eligible for a Sr. Citiz	en exemption	n. You must apply by 3/1.				
For more information	, call your as	sessor at 716/942-6016				

Property description(s): 14 05 06

Front of the building. Please use front door.

PENALTY SCHEDULE	renaity/interest	Amount	1 otal Due
Due By: 01/31/2014	0.00	3,584.26	3,584.26
02/28/2014	35.84	3,584.26	3,620.10
03/31/2014	71.69	3,584.26	3,655.95

TOTAL TAXES DUE

\$3,584.26

Apply For Third Party Notification By: 11/30/2014

Taxes paid by _____CA CH

CHECK BOX [] AND RETURN ENTIRE BILL FOR RECEIPT

Bill No. 000483 2014 TOWN & COUNTY TAXES 042200 29.011-2-8.1 RECEIVER'S STUB Ashford Town of: Pay By: 01/31/2014 **Bank Code** 0.00 3,584.26 3,584.26 School: West Valley Central 02/28/2014 35.84 3,584.26 3,620.10 Property Address: 5347 Depot St TOTAL TAXES DUE 03/31/2014 71.69 3,584.26 3,655.95 \$3,584.26

Gentner Regis C PO Box 87 West Valley, NY 14171



* For Fiscal Year 01/01/2014 to 12/31/2014

* Warrant Date 12/11/2013

Bill No. Sequence No.

000484 433

Page No. 1 of 1

MAKE CHECKS PAYABLE TO:

Patricia R Dashnaw, Tax Coll PO Box 306

West Valley, NY 14171

716-942-6016 ext 8

TO PAY IN PERSON

Mar Tu 8-2 Th 12-5

Ashford Community Center 9377 Route 240 West Valley Jan Tu/Th 8-5 W 5-7 Sat 9-11 Feb Tu 8-2 Th 12-5

Gentner Theresa M

5318 Depot St West Valley, NY 14171

SWIS S/B/L ADDRESS & LEGAL DESCRIPTION & CK DIGIT

29.007-2-6 042200 Address: 5318 Depot St Town of: Ashford

School: West Valley Central

NYS Tax & Finance School District Code:

65,000

62.00

104.839

210 - 1 Family Res Roll Sect. 1 **Parcel Dimensions:** 111.89 X 140.00

Account No.

Bank Code

Estimated State Aid:

CNTY 19,991,024

TOWN 144,476

PROPERTY TAXPAYER'S BILL OF RIGHTS

The Total Assessed Value of this property is:

For more information, call your assessor at 716/942-6016 Town Clerk/Tax Collector Office has been moved to the

The Uniform Percentage of Value used to establish assessments in your municipality was: The assessor estimates the Full Market Value of this property as of July 1, 2012 was:

If you feel your assessment is too high, you have the right to seek a reduction in the future. For further information,

please talk to your assessor or go to www.cattco.org/real_property. Please note that the period for filing complaints on the above assessment has passed.

Value Tax Purpose Full Value Estimate Value Exemption Exemption Tax Purpose Full Value Estimate

PROPERTY TAXES <u>Taxing Purpose</u>	Total Tax Levy	% Change From <u>Prior Year</u>	Taxable Assessed Value or Units	Rates per \$1000 or per Unit	Tax Amount
County Tax - 2014	1,022,579	5.0	65,000.00	13.406789	871.44
Medicaid	600,078	-2.0	65,000.00	7.867488	511.39
Town Tax - 2014	414,872	36.5	65,000.00	5.419489	352.27
West Valley Fire TOTAL	167,093	0.0	65,000.00	2.094571	136.15
West Valley Light TOTAL	9,239	0.0	65,000.00	.743235	48.31
If 65 or over, and this is your prima	ary residence, you may be				
eligible for a Sr. Citizen exemption	n. You must apply by 3/1.				

Property description(s): 14 05 06

Front of the building. Please use front door.

PENALTY SCHEDULE	Penaity/Interest	Amount	<u> 1 otal Due</u>
Due By: 01/31/2014	0.00	1,919.56	1,919.56
02/28/2014	19.20	1,919.56	1,938.76
03/31/2014	38.39	1,919.56	1,957.95

TOTAL TAXES DUE

\$1,919.56

Apply For Third Party Notification By: 11/30/2014

CHECK BOX [] AND RETURN ENTIRE BILL FOR RECEIPT

Bill No. 2014 TOWN & COUNTY TAXES 000484 042200 RECEIVER'S STUB 29.007-2-6 Ashford Town of: Pay By: 01/31/2014 **Bank Code** 0.00 1.919.56 1.919.56 School: West Valley Central 02/28/2014 19.20 1,919.56 1,938.76 Property Address: 5318 Depot St TOTAL TAXES DUE 03/31/2014 38.39 1,919.56 1,957.95 \$1,919.56

Gentner Theresa M 5318 Depot St West Valley, NY 14171



* For Fiscal Year 01/01/2014 to 12/31/2014

* Warrant Date 12/11/2013

Bill No. Sequence No.

000486 434

Page No.

1 of 1

MAKE CHECKS PAYABLE TO:

Patricia R Dashnaw, Tax Coll PO Box 306

West Valley, NY 14171

716-942-6016 ext 8

TO PAY IN PERSON

Ashford Community Center 9377 Route 240 West Valley Jan Tu/Th 8-5 W 5-7 Sat 9-11

Feb Tu 8-2 Th 12-5 Mar Tu 8-2 Th 12-5

Gernatt Richard L

Gernatt Joyce M PO Box 85

Perrysburg, NY 14129-0085

SWIS S/B/L ADDRESS & LEGAL DESCRIPTION & CK DIGIT

20.003-1-5.4 042200

Address: 5717 Thornwood Dr

Town of: Ashford

West Valley Central School:

NYS Tax & Finance School District Code:

75,000

62.00

120,968

210 - 1 Family Res Roll Sect. 1

Parcel Acreage: 2.00

Account No.

Bank Code

CNTY 19,991,024 **Estimated State Aid:**

TOWN 144,476

PROPERTY TAXPAYER'S BILL OF RIGHTS

The Total Assessed Value of this property is:

The Uniform Percentage of Value used to establish assessments in your municipality was:

The assessor estimates the Full Market Value of this property as of July 1, 2012 was:

If you feel your assessment is too high, you have the right to seek a reduction in the future. For further information, please talk to your assessor or go to www.cattco.org/real_property. Please note that the period for filing complaints

on the above assessment has passed.

Value Tax Purpose Full Value Estimate Value Exemption Exemption Tax Purpose Full Value Estimate

PROPERTY TAXES	<u>S</u>		% Change From	Taxable Assessed Value or Units	Rates per \$1000	
Taxing Purpose		Total Tax Levy	Prior Year		or per Unit	Tax Amount
County Tax - 2014		1,022,579	5.0	75,000.00	13.406789	1,005.51
Medicaid		600,078	-2.0	75,000.00	7.867488	590.06
Town Tax - 2014		414,872	36.5	75,000.00	5.419489	406.46
West Valley Fire	TOTAL	167,093	0.0	75,000.00	2.094571	157.09
If 65 or over, and this is your primary residence, you may be						

eligible for a Sr. Citizen exemption. You must apply by 3/1. For more information, call your assessor at 716/942-6016 Town Clerk/Tax Collector Office has been moved to the Front of the building. Please use front door.

Property description(s): 32 05 06

PENALTY SCHEDULE	Penalty/Interest	Amount	Total Due	
Due By: 01/31/2014	0.00	2,159.12	2,159.12	TOTAL T
02/28/2014	21.59	2,159.12	2,180.71	
03/31/2014	43.18	2.159.12	2.202.30	

TAXES DUE

\$2,159.12

Apply For Third Party Notification By: 11/30/2014

CHECK BOX [] AND RETURN ENTIRE BILL FOR RECEIPT

2014 TOWN & COUNTY TAXES RECEIVER'S STUB

03/31/2014

Pay By: 01/31/2014 0.00 2.159.12 02/28/2014 21.59 2,159.12

43.18

2.159.12 2,180.71 2,202.30

042200 20.003-1-5.4 **Bank Code**

TOTAL TAXES DUE

Bill No.

\$2,159.12

000486

Gernatt Richard L Gernatt Joyce M PO Box 85 Perrysburg, NY 14129-0085

Town of:

School:

Property Address:

Ashford

West Valley Central

5717 Thornwood Dr



2,159.12

* For Fiscal Year 01/01/2014 to 12/31/2014

* Warrant Date 12/11/2013

Bill No. Sequence No.

000487 435

Page No. 435

Roll Sect. 1

MAKE CHECKS PAYABLE TO:

Patricia R Dashnaw, Tax Coll

PO Box 306

West Valley, NY 14171

716-942-6016 ext 8

TO PAY IN PERSON

Ashford Community Center 9377 Route 240 West Valley Jan Tu/Th 8-5 W 5-7 Sat 9-11

Feb Tu 8-2 Th 12-5

Mar Tu 8-2 Th 12-5

Gerwitz Agnes D Gerwitz Charles J 5092 Roszyk Hill Rd Machias, NY 14101 SWIS S/B/L ADDRESS & LEGAL DESCRIPTION & CK DIGIT

042200 29.002-1-10.1

Address: 5092 Roszyk Hill Rd

Town of: Ashford

School: West Valley Central

NYS Tax & Finance School District Code:

76,200

210 - 1 Family Res **Parcel Acreage:** 1.73

1.75

Account No. 0305

ccount No. 0303

Bank Code

Estimated State Aid:

CNTY 19,991,024

TOWN 144,476

PROPERTY TAXPAYER'S BILL OF RIGHTS

The Total Assessed Value of this property is:

The Uniform Percentage of Value used to establish assessments in your municipality was:

The assessor estimates the Full Market Value of this property as of July 1, 2012 was:

62.00

The assessor estimates the Full Market Value of this property as of July 1, 2012 was: 122,903

If you feel your assessment is too high, you have the right to seek a reduction in the future. For further information, please talk to your assessor or go to www.cattco.org/real_property. Please note that the period for filing complaints

on the above assessment has passed.

ExemptionValueTax PurposeFull Value EstimateExemptionValueTax PurposeFull Value EstimateAged C/t/s38,100 COUNTY61,452Aged C/t/s38,100 TOWN61,452

PROPERTY TAXES Taxing Purpose	<u> </u>	Total Tax Levy	% Change From <u>Prior Year</u>	Taxable Assessed Value or Units	Rates per \$1000 or per Unit	Tax Amount
County Tax - 2014		1,022,579	5.0	38,100.00	13.406789	510.80
Medicaid		600,078	-2.0	38,100.00	7.867488	299.75
Town Tax - 2014		414,872	36.5	38,100.00	5.419489	206.48
West Valley Fire	TOTAL	167,093	0.0	76,200.00	2.094571	159.61
If 65 or over, and this is your primary residence, you may be						
eligible for a Sr. Citizen exemption. You must apply by 3/1.						
For more information, call your assessor at 716/942-6016						
Town Clerk/Tax Collector Office has been moved to the						

Property description(s): 05 05 06

Front of the building. Please use front door.

PENALTY SCHEDULE	Penaity/Interest	<u>Amount</u>	<u> 1 otai Due</u>	TO
Due By: 01/31/2014	0.00	1,176.64	1,176.64	TOT
02/28/2014	11.77	1,176.64	1,188.41	
03/31/2014	23.53	1,176.64	1,200.17	

TOTAL TAXES DUE

\$1,176.64

\$1,176.64

Apply For Third Party Notification By: 11/30/2014

Taxes paid by _____CA CH

CHECK BOX [] AND RETURN ENTIRE BILL FOR RECEIPT

Bill No. 000487 2014 TOWN & COUNTY TAXES 042200 29.002-1-10.1 RECEIVER'S STUB Ashford Town of: Pay By: 01/31/2014 **Bank Code** 0.00 1.176.64 1.176.64 School: West Valley Central 02/28/2014 11.77 1,176.64 1,188.41 Property Address: 5092 Roszyk Hill Rd TOTAL TAXES DUE 03/31/2014 1,176.64 1,200.17 23.53

Gerwitz Agnes D Gerwitz Charles J 5092 Roszyk Hill Rd Machias, NY 14101



* For Fiscal Year 01/01/2014 to 12/31/2014

* Warrant Date 12/11/2013

Bill No. Sequence No.

000489 436

Page No.

1 of 1

MAKE CHECKS PAYABLE TO:

Patricia R Dashnaw, Tax Coll PO Box 306

West Valley, NY 14171

716-942-6016 ext 8

TO PAY IN PERSON

Ashford Community Center 9377 Route 240 West Valley Jan Tu/Th 8-5 W 5-7 Sat 9-11

Feb Tu 8-2 Th 12-5 Mar Tu 8-2 Th 12-5

Gerwitz Christopher Gerwitz Colleen 5452 Dole Ave West Valley, NY 14171 SWIS S/B/L ADDRESS & LEGAL DESCRIPTION & CK DIGIT

29.011-2-46 042200

Address: 9340 5452 Nys Rte 240

Town of: Ashford

School: West Valley Central

NYS Tax & Finance School District Code:

64,800

62.00

104,516

280 - Res Multiple Roll Sect. 1 **Parcel Dimensions:** 68.00 X 300.00

Account No.

Bank Code

Estimated State Aid:

CNTY 19,991,024

TOWN 144,476

PROPERTY TAXPAYER'S BILL OF RIGHTS

The Total Assessed Value of this property is:

The Uniform Percentage of Value used to establish assessments in your municipality was: The assessor estimates the Full Market Value of this property as of July 1, 2012 was:

If you feel your assessment is too high, you have the right to seek a reduction in the future. For further information, please talk to your assessor or go to www.cattco.org/real_property. Please note that the period for filing complaints on the above assessment has passed.

Value Tax Purpose Full Value Estimate Value Exemption Exemption Tax Purpose Full Value Estimate

PROPERTY TAXES <u>Taxing Purpose</u>	Total Tax Levy	% Change From <u>Prior Year</u>	Taxable Assessed Value or Units	Rates per \$1000 or per Unit	Tax Amount
County Tax - 2014	1,022,579	5.0	64,800.00	13.406789	868.76
Medicaid	600,078	-2.0	64,800.00	7.867488	509.81
Town Tax - 2014	414,872	36.5	64,800.00	5.419489	351.18
West Valley Fire TOTAL	167,093	0.0	64,800.00	2.094571	135.73
West Valley Light TOTAL	9,239	0.0	64,800.00	.743235	48.16
If 65 or over, and this is your primary	residence, you may be				

eligible for a Sr. Citizen exemption. You must apply by 3/1. For more information, call your assessor at 716/942-6016 Town Clerk/Tax Collector Office has been moved to the Front of the building. Please use front door.

Property description(s): 14 -05 -06

Penaity/Interest	Amount	<u> 1 otal Due</u>
0.00	1,913.64	1,913.64
19.14	1,913.64	1,932.78
38.27	1,913.64	1,951.91
	0.00 19.14	0.00 1,913.64 1,913.64 1,913.64

TOTAL TAXES DUE

\$1,913.64

Apply For Third Party Notification By: 11/30/2014

CHECK BOX [] AND RETURN ENTIRE BILL FOR RECEIPT

2014 TOWN & COUNTY TAXES RECEIVER'S STUB

03/31/2014

Pay By: 01/31/2014 0.00 1.913.64 02/28/2014 19.14 1,913.64

38.27

1.913.64 1,932.78 1,951.91

Bill No. 000489 042200 29.011-2-46

Bank Code

TOTAL TAXES DUE

\$1,913.64

Gerwitz Christopher Gerwitz Colleen 5452 Dole Ave West Valley, NY 14171

Town of:

School:

Property Address:

Ashford

West Valley Central

9340 5452 Nys Rte 240



1,913.64

* For Fiscal Year 01/01/2014 to 12/31/2014

* Warrant Date 12/11/2013

Bill No. Sequence No.

000491

Page No.

437 1 of 2

MAKE CHECKS PAYABLE TO: TO PAY IN PERSON

Patricia R Dashnaw, Tax Coll

PO Box 306

West Valley, NY 14171

716-942-6016 ext 8

Ashford Community Center 9377 Route 240 West Valley Jan Tu/Th 8-5 W 5-7 Sat 9-11

Feb Tu 8-2 Th 12-5 Mar Tu 8-2 Th 12-5

Gerwitz Elaine M 9209 Nys Route 240 West Valley, NY 14171 SWIS S/B/L ADDRESS & LEGAL DESCRIPTION & CK DIGIT

042200 29.011-2-21

Address: 9209 Nys Rte 240

Town of: Ashford

School: West Valley Central

NYS Tax & Finance School District Code:

15,600

62.00

25.161

210 - 1 Family Res Roll Sect. 1

Parcel Dimensions: 259.50 X 131.40

Account No.

Bank Code

Estimated State Aid:

CNTY 19,991,024

TOWN 144,476

PROPERTY TAXPAYER'S BILL OF RIGHTS

The Total Assessed Value of this property is:

The Uniform Percentage of Value used to establish assessments in your municipality was:

The assessor estimates the Full Market Value of this property as of July 1, 2012 was:

If you feel your assessment is too high, you have the right to seek a reduction in the future. For further information, please talk to your assessor or go to www.cattco.org/real_property. Please note that the period for filing complaints

on the above assessment has passed.

Value Tax Purpose Full Value Estimate Value Exemption Exemption Tax Purpose Full Value Estimate

PROPERTY TAXES <u>Taxing Purpose</u>	<u>S</u>	Total Tax Levy	% Change From <u>Prior Year</u>	Taxable Assessed Value or Units	Rates per \$1000 or per Unit	Tax Amount
County Tax - 2014		1,022,579	5.0	15,600.00	13.406789	209.15
Medicaid		600,078	-2.0	15,600.00	7.867488	122.73
Town Tax - 2014		414,872	36.5	15,600.00	5.419489	84.54
School Relevy						660.86
West Valley Fire	TOTAL	167,093	0.0	15,600.00	2.094571	32.68
West Valley Light	TOTAL	9,239	0.0	15,600.00	.743235	11.59
If 65 an arran and this		umi masidan aa viasi maari ba				

If 65 or over, and this is your primary residence, you may be eligible for a Sr. Citizen exemption. You must apply by 3/1.

For more information, call your assessor at 716/942-6016 Town Clerk/Tax Collector Office has been moved to the

Front of the building. Please use front door.

Taxes from one or more prior levies remain due and owing as of 12/10/12. For payment information contact the County Treasurers

Property description(s): 13 05 06

PENALTY SCHEDULE Penalty/Interest

Amount

Total Due

Due By:

Apply For Third Party Notification By: 11/30/2014

CHECK BOX [] AND RETURN ENTIRE BILL FOR RECEIPT

2014 TOWN & COUNTY TAXES RECEIVER'S STUB

Ashford Town of:

School: West Valley Central Property Address:

9209 Nys Rte 240

Gerwitz Elaine M 9209 Nys Route 240 West Valley, NY 14171 Pay By:

Bill No. 000491 042200 29.011-2-21

Bank Code

TOTAL TAXES DUE \$1,121.55

** Prior Taxes Due **



* For Fiscal Year 01/01/2014 to 12/31/2014

* Warrant Date 12/11/2013

Bill No. Sequence No.

000491 438

2 of 2

Page No.

MAKE CHECKS PAYABLE TO:

Patricia R Dashnaw, Tax Coll PO Box 306

West Valley, NY 14171

716-942-6016 ext 8

Ashford Community Center 9377 Route 240 West Valley Jan Tu/Th 8-5 W 5-7 Sat 9-11

TO PAY IN PERSON

Feb Tu 8-2 Th 12-5 Mar Tu 8-2 Th 12-5

Gerwitz Elaine M 9209 Nys Route 240 West Valley, NY 14171 SWIS S/B/L ADDRESS & LEGAL DESCRIPTION & CK DIGIT

042200 29.011-2-21

Address: 9209 Nys Rte 240

Town of: Ashford

School: West Valley Central

NYS Tax & Finance School District Code:

15,600

62.00

25.161

210 - 1 Family Res Roll Sect. 1

Parcel Dimensions: Account No.

259.50 X 131.40

Bank Code

Estimated State Aid:

CNTY 19,991,024

TOWN 144,476

PROPERTY TAXPAYER'S BILL OF RIGHTS The Total Assessed Value of this property is:

The Uniform Percentage of Value used to establish assessments in your municipality was: The assessor estimates the Full Market Value of this property as of July 1, 2012 was:

If you feel your assessment is too high, you have the right to seek a reduction in the future. For further information, please talk to your assessor or go to www.cattco.org/real_property. Please note that the period for filing complaints

on the above assessment has passed.

Exemption

Value

Tax Purpose

Full Value Estimate

Exemption

Value Tax Purpose Full Value Estimate

PROPERTY TAXES

Taxing Purpose

Total Tax Levy

% Change From **Prior Year**

Taxable Assessed Value or Units

Rates per \$1000 or per Unit

Tax Amount

Property description(s): 13 05 06

PENALTY SCHEDULE	Penalty/Interest	<u>Amount</u>	Total Due
Due By: 01/31/2014	0.00	1,121.55	1,121.55
02/28/2014	11.22	1,121.55	1,132.77
03/31/2014	22.43	1,121.55	1,143.98

TOTAL TAXES DUE

\$1,121.55

000491

\$1,121.55

29.011-2-21

Apply For Third Party Notification By: 11/30/2014

CHECK BOX [] AND RETURN ENTIRE BILL FOR RECEIPT

2014 TOWN & COUNTY TAXES RECEIVER'S STUB

Gerwitz Elaine M 9209 Nys Route 240 West Valley, NY 14171

Town of:

School:

Property Address:

Ashford

West Valley Central

9209 Nys Rte 240

Pay By: 01/31/2014 0.00 1.121.55 1.121.55 02/28/2014 11.22 1,121.55 1,132.77 03/31/2014 22.43 1,121.55 1,143.98

** Prior Taxes Due **

TOTAL TAXES DUE

Bill No.

042200

Bank Code



* For Fiscal Year 01/01/2014 to 12/31/2014

* Warrant Date 12/11/2013

Bill No. Sequence No.

000492

Page No.

439 1 of 1

MAKE CHECKS PAYABLE TO:

Patricia R Dashnaw, Tax Coll PO Box 306

716-942-6016 ext 8

West Valley, NY 14171

TO PAY IN PERSON

Ashford Community Center 9377 Route 240 West Valley Jan Tu/Th 8-5 W 5-7 Sat 9-11 Feb Tu 8-2 Th 12-5 Mar Tu 8-2 Th 12-5

Gerwitz Joseph 5082 Roszyk Hill Rd Machias, NY 14101

SWIS S/B/L ADDRESS & LEGAL DESCRIPTION & CK DIGIT

29.002-1-11 042200

Address: 5082 Roszyk Hill Rd

Town of: Ashford

School: West Valley Central

NYS Tax & Finance School District Code:

68,500

62.00

110,484

210 - 1 Family Res Roll Sect. 1 Parcel Acreage: 1.52

Account No.

Bank Code

CNTY 19,991,024 **Estimated State Aid:**

TOWN 144,476

PROPERTY TAXPAYER'S BILL OF RIGHTS

The Total Assessed Value of this property is:

The Uniform Percentage of Value used to establish assessments in your municipality was:

The assessor estimates the Full Market Value of this property as of July 1, 2012 was:

If you feel your assessment is too high, you have the right to seek a reduction in the future. For further information, please talk to your assessor or go to www.cattco.org/real_property. Please note that the period for filing complaints on the above assessment has passed.

Value Tax Purpose Full Value Estimate Value Exemption Exemption Tax Purpose Full Value Estimate

PROPERTY TAXES		% Change From	Taxable Assessed Value or Units	Rates per \$1000	
Taxing Purpose	Total Tax Levy	Prior Year	Tunus Tabbesseu Vunue of Chins	or per Unit	Tax Amount
County Tax - 2014	1,022,579	5.0	68,500.00	13.406789	918.37
Medicaid	600,078	-2.0	68,500.00	7.867488	538.92
Town Tax - 2014	414,872	36.5	68,500.00	5.419489	371.24
School Relevy					2,114.95
West Valley Fire TOTAL	167,093	0.0	68,500.00	2.094571	143.48
If 65 or over, and this is your primary residence, you may be					
eligible for a Sr. Citizen exemption.	You must apply by 3/1.				

For more information, call your assessor at 716/942-6016 Town Clerk/Tax Collector Office has been moved to the Front of the building. Please use front door.

Taxes from one or more prior levies remain due and owing as of 12/10/12. For payment information contact the County Treasurers Office at 716/701-3296 or 716/938-2290.

Property description(s): 05 05 06

PENALTY SCHEDULE	Penalty/Interest	Amount	Total Due
Due By: 01/31/2014	0.00	4,086.96	4,086.96
02/28/2014	40.87	4,086.96	4,127.83
03/31/2014	81.74	4,086.96	4,168.70

TOTAL TAXES DUE

\$4,086.96

Apply For Third Party Notification By: 11/30/2014

West Valley Central

5082 Roszyk Hill Rd

CHECK BOX [] AND RETURN ENTIRE BILL FOR RECEIPT

2014 TOWN & COUNTY TAXES RECEIVER'S STUB Ashford

Pay By: 01/31/2014 0.00 02/28/2014 40.87 03/31/2014 81.74

4.086.96 4.086.96 4,086.96 4,127.83 4,086.96 4,168.70

Bill No. 000492 042200 29.002-1-11

Bank Code

TOTAL TAXES DUE \$4,086.96

** Prior Taxes Due **

Gerwitz Joseph 5082 Roszyk Hill Rd Machias, NY 14101

Town of:

School:

Property Address:



* For Fiscal Year 01/01/2014 to 12/31/2014

* Warrant Date 12/11/2013

Bill No. Sequence No.

000493

Page No.

440 1 of 1

MAKE CHECKS PAYABLE TO:

Patricia R Dashnaw, Tax Coll

PO Box 306 West Valley, NY 14171

716-942-6016 ext 8

TO PAY IN PERSON

Ashford Community Center 9377 Route 240 West Valley Jan Tu/Th 8-5 W 5-7 Sat 9-11 Feb Tu 8-2 Th 12-5

Mar Tu 8-2 Th 12-5

Gerwitz Joseph G 5082 Roszyk Hill Rd Machias, NY 14101

SWIS S/B/L ADDRESS & LEGAL DESCRIPTION & CK DIGIT

29.002-1-10.5 042200 Address: Roszyk Hill Rd

Town of: Ashford

School: West Valley Central

NYS Tax & Finance School District Code:

6,800

62.00

10,968

312 - Vac w/imprv Roll Sect. 1 **Parcel Dimensions:**

Account No.

150.00 X 225.00

Bank Code

Estimated State Aid:

CNTY 19,991,024

TOWN 144,476

PROPERTY TAXPAYER'S BILL OF RIGHTS

The Total Assessed Value of this property is:

The Uniform Percentage of Value used to establish assessments in your municipality was:

The assessor estimates the Full Market Value of this property as of July 1, 2012 was:

If you feel your assessment is too high, you have the right to seek a reduction in the future. For further information, please talk to your assessor or go to www.cattco.org/real_property. Please note that the period for filing complaints

on the above assessment has passed.

Value Tax Purpose Full Value Estimate Value Exemption Exemption Tax Purpose Full Value Estimate

PROPERTY TAXES <u>Taxing Purpose</u>	Total Tax Levy	% Change From <u>Prior Year</u>	Taxable Assessed Value or Units	Rates per \$1000 or per Unit	Tax Amount
County Tax - 2014	1,022,579	5.0	6,800.00	13.406789	91.17
Medicaid	600,078	-2.0	6,800.00	7.867488	53.50
Town Tax - 2014	414,872	36.5	6,800.00	5.419489	36.85
School Relevy					288.07
West Valley Fire TOTAL	L 167,093	0.0	6,800.00	2.094571	14.24
If 65 or over, and this is your r	primary residence, you may be				

eligible for a Sr. Citizen exemption. You must apply by 3/1. For more information, call your assessor at 716/942-6016 Town Clerk/Tax Collector Office has been moved to the

Front of the building. Please use front door.

Taxes from one or more prior levies remain due and owing as of 12/10/12. For payment information contact the County Treasurers Office at 716/701-3296 or 716/938-2290.

Property description(s): 05 05 06

PENALTY SCHEDULE	Penalty/Interest	Amount	Total Due	
Due By: 01/31/2014	0.00	483.83	483.83	
02/28/2014	4.84	483.83	488.67	
03/31/2014	9.68	483.83	493.51	

TOTAL TAXES DUE

\$483.83

000493

Apply For Third Party Notification By: 11/30/2014

CHECK BOX [] AND RETURN ENTIRE BILL FOR RECEIPT

RECEIVER'S STUB Ashford Town of: Pay By: 01/31/2014 0.00 483.83 School: West Valley Central 02/28/2014 4.84 483.83 Property Address: Roszyk Hill Rd

Gerwitz Joseph G 5082 Roszyk Hill Rd Machias, NY 14101

483.83 488.67 03/31/2014 9.68 483.83 493.51

2014 TOWN & COUNTY TAXES

042200 29.002-1-10.5 **Bank Code**

Bill No.

TOTAL TAXES DUE \$483.83

** Prior Taxes Due **



* For Fiscal Year 01/01/2014 to 12/31/2014

* Warrant Date 12/11/2013

Bill No. Sequence No.

000494 441

Page No.

1 of 1

MAKE CHECKS PAYABLE TO:

Patricia R Dashnaw, Tax Coll

West Valley, NY 14171

716-942-6016 ext 8

PO Box 306

TO PAY IN PERSON

Ashford Community Center

9377 Route 240 West Valley

Feb Tu 8-2 Th 12-5

Mar Tu 8-2 Th 12-5

Jan Tu/Th 8-5 W 5-7 Sat 9-11

SWIS S/B/L ADDRESS & LEGAL DESCRIPTION & CK DIGIT

29.002-1-10.6 042200 Address: Roszyk Hill Rd

Town of: Ashford

School: West Valley Central

NYS Tax & Finance School District Code: 105 - Vac farmland Roll Sect. 1

Parcel Dimensions: 490.00 X 0.00

54.500

62.00

87.903

Account No.

Estimated State Aid:

Bank Code

CNTY 19,991,024

TOWN 144,476

PROPERTY TAXPAYER'S BILL OF RIGHTS

Gerwitz Joseph G

5082 Roszyk Hill Rd Machias, NY 14101

The Total Assessed Value of this property is:

The Uniform Percentage of Value used to establish assessments in your municipality was: The assessor estimates the Full Market Value of this property as of July 1, 2012 was:

If you feel your assessment is too high, you have the right to seek a reduction in the future. For further information, please talk to your assessor or go to www.cattco.org/real_property. Please note that the period for filing complaints

on the above assessment has passed.

Value Tax Purpose Full Value Estimate Value Exemption Exemption Tax Purpose Full Value Estimate

PROPERTY TAXES Taxing Purpose	Total Tax Levy	% Change From <u>Prior Year</u>	Taxable Assessed Value or Units	Rates per \$1000 or per Unit	Tax Amount
County Tax - 2014	1,022,579	5.0	54,500.00	13.406789	730.67
Medicaid	600,078	-2.0	54,500.00	7.867488	428.78
Town Tax - 2014	414,872	36.5	54,500.00	5.419489	295.36
School Relevy					2,308.77
West Valley Fire TOTAL	167,093	0.0	54,500.00	2.094571	114.15
If 65 or over, and this is your prin	mary residence, you may be				

eligible for a Sr. Citizen exemption. You must apply by 3/1. For more information, call your assessor at 716/942-6016 Town Clerk/Tax Collector Office has been moved to the

Front of the building. Please use front door.

Taxes from one or more prior levies remain due and owing as of 12/10/12. For payment information contact the County Treasurers Office at 716/701-3296 or 716/938-2290.

Property description(s): 5-05-06

Penalty/Interest	<u>Amount</u>	Total Due
0.00	3,877.73	3,877.73
38.78	3,877.73	3,916.51
77.55	3,877.73	3,955.28
	0.00 38.78	0.00 3,877.73 38.78 3,877.73

TOTAL TAXES DUE

\$3,877.73

000494

Apply For Third Party Notification By: 11/30/2014

CHECK BOX [] AND RETURN ENTIRE BILL FOR RECEIPT

2014 TOWN & COUNTY TAXES RECEIVER'S STUB West Valley Central

Pay By: 01/31/2014 0.00 3.877.73 3.877.73 02/28/2014 38.78 3,877.73 3,916.51 3,877.73 03/31/2014 77.55 3,955.28

TOTAL TAXES DUE \$3,877.73

042200 29.002-1-10.6

Bill No.

Bank Code

** Prior Taxes Due **

Gerwitz Joseph G 5082 Roszyk Hill Rd Machias, NY 14101

Town of:

School:

Property Address:

Ashford

Roszyk Hill Rd



* For Fiscal Year 01/01/2014 to 12/31/2014

* Warrant Date 12/11/2013

Bill No. Sequence No.

000495 442

Page No.

1 of 1

MAKE CHECKS PAYABLE TO:

Patricia R Dashnaw, Tax Coll

PO Box 306

West Valley, NY 14171

716-942-6016 ext 8

TO PAY IN PERSON

Ashford Community Center 9377 Route 240 West Valley Jan Tu/Th 8-5 W 5-7 Sat 9-11

Feb Tu 8-2 Th 12-5 Mar Tu 8-2 Th 12-5

Gerwitz Joseph G 5111 Roszyk Hill Rd Machias, NY 14101

SWIS S/B/L ADDRESS & LEGAL DESCRIPTION & CK DIGIT

29.004-1-7 042200

Address: 5111 Roszyk Hill Rd

Town of: Ashford

School: West Valley Central

NYS Tax & Finance School District Code:

57,100

62.00

240 - Rural res Roll Sect. 1

Parcel Acreage:

Account No. 0720

Estimated State Aid:

Bank Code

CNTY 19,991,024

24.60

TOWN 144,476

PROPERTY TAXPAYER'S BILL OF RIGHTS

The Total Assessed Value of this property is:

The Uniform Percentage of Value used to establish assessments in your municipality was:

The assessor estimates the Full Market Value of this property as of July 1, 2012 was:

92,097 If you feel your assessment is too high, you have the right to seek a reduction in the future. For further information, please talk to your assessor or go to www.cattco.org/real_property. Please note that the period for filing complaints

on the above assessment has passed.

<u>Exemption</u> <u>Value Tax Purpose</u> <u>Full Value Estimate</u> <u>Exemption</u> <u>Value Tax Purpose</u> <u>Full V</u>	Ill Value Estimate
--	--------------------

PROPERTY TAXES Taxing Purpose	Total Tax Levy	% Change From <u>Prior Year</u>	Taxable Assessed Value or Units	Rates per \$1000 or per Unit	Tax Amount		
County Tax - 2014	1,022,579	5.0	57,100.00	13.406789	765.53		
Medicaid	600,078	-2.0	57,100.00	7.867488	449.23		
Town Tax - 2014	414,872	36.5	57,100.00	5.419489	309.45		
School Relevy					2,418.91		
West Valley Fire TOT	TAL 167,093	0.0	57,100.00	2.094571	119.60		
If 65 or over, and this is your primary residence, you may be							
eligible for a Sr. Citizen exe	emption You must apply by 3/1						

For more information, call your assessor at 716/942-6016 Town Clerk/Tax Collector Office has been moved to the

Front of the building. Please use front door.

Taxes from one or more prior levies remain due and owing as of 12/10/12. For payment information contact the County Treasurers Office at 716/701-3296 or 716/938-2290.

Property description(s): 04 05 06

PENALTY SCHEDULE	Penalty/Interest	Amount	Total Due	TOTAL TAXES DIE
Due By: 01/31/2014	0.00	4,062.72	4,062.72	TOTAL TAXES DUE
02/28/2014	40.63	4,062.72	4,103.35	
03/31/2014	81.25	4,062.72	4,143.97	

\$4,062.72

000495

29.004-1-7

Apply For Third Party Notification By: 11/30/2014

5111 Roszyk Hill Rd

CHECK BOX [] AND RETURN ENTIRE BILL FOR RECEIPT

2014 TOWN & COUNTY TAXES RECEIVER'S STUB Ashford Town of: School: West Valley Central

Pay By: 01/31/2014 0.00 4.062.72 4.062.72 02/28/2014 40.63 4,062.72 4,103.35 03/31/2014 81.25 4,062.72 4,143.97

TOTAL TAXES DUE \$4,062.72

** Prior Taxes Due **

Bill No.

Bank Code

042200

Gerwitz Joseph G 5111 Roszyk Hill Rd Machias, NY 14101

Property Address:



* For Fiscal Year 01/01/2014 to 12/31/2014

* Warrant Date 12/11/2013

Bill No. Sequence No.

000496 443

Page No.

1 of 1

Patricia R Dashnaw, Tax Coll PO Box 306 West Valley, NY 14171

716-942-6016 ext 8

MAKE CHECKS PAYABLE TO: TO PAY IN PERSON Ashford Community Center 9377 Route 240 West Valley Jan Tu/Th 8-5 W 5-7 Sat 9-11 Feb Tu 8-2 Th 12-5 Mar Tu 8-2 Th 12-5

> Gerwitz Leonard F & Etal 442 Martha Ave Olean, NY 14760

SWIS S/B/L ADDRESS & LEGAL DESCRIPTION & CK DIGIT

29.002-1-22.3 042200 Address: Nys Rte 240 Town of: Ashford

School: West Valley Central

NYS Tax & Finance School District Code:

322 - Rural vac>10 Roll Sect. 1 Parcel Acreage: 55.90

Tax Purpose

Account No.

Bank Code

CNTY 19,991,024 **Estimated State Aid:**

Value

TOWN 144,476

Full Value Estimate

PROPERTY TAXPAYER'S BILL OF RIGHTS The Total Assessed Value of this property is:

27,800 The Uniform Percentage of Value used to establish assessments in your municipality was: 62.00 The assessor estimates the Full Market Value of this property as of July 1, 2012 was: 44.839

Full Value Estimate

If you feel your assessment is too high, you have the right to seek a reduction in the future. For further information, please talk to your assessor or go to www.cattco.org/real_property. Please note that the period for filing complaints on the above assessment has passed.

Value Tax Purpose Exemption

Exemption

PROPERTY TAXES	AXES		% Change From	Taxable Assessed Value or Units	Rates per \$1000	
Taxing Purpose		Total Tax Levy	Prior Year		or per Unit	Tax Amount
County Tax - 2014		1,022,579	5.0	27,800.00	13.406789	372.71
Medicaid		600,078	-2.0	27,800.00	7.867488	218.72
Town Tax - 2014		414,872	36.5	27,800.00	5.419489	150.66
West Valley Fire	ΓΟΤΑL	167,093	0.0	27,800.00	2.094571	58.23
West Valley Light 7	ΓΟΤΑL	9,239	0.0	27,800.00	.743235	20.66
If 65 or over, and this is your primary residence, you may be						
eligible for a Sr. Citizen	exemption.	You must apply by 3/1.				

For more information, call your assessor at 716/942-6016 Town Clerk/Tax Collector Office has been moved to the Front of the building. Please use front door.

Property description(s): 13,5,6

PENALTY SCHEDULE	Penalty/Interest	Amount	Total Due	TOTAL TAYED DIE
Due By: 01/31/2014	0.00	820.98	820.98	TOTAL TAXES DUE
02/28/2014	8.21	820.98	829.19	
03/31/2014	16.42	820.98	837.40	

\$820.98

Apply For Third Party Notification By: 11/30/2014

CHECK BOX [] AND RETURN ENTIRE BILL FOR RECEIPT

Bill No. 000496 2014 TOWN & COUNTY TAXES 042200 29.002-1-22.3 RECEIVER'S STUB Ashford Town of: Pay By: 01/31/2014 **Bank Code** 0.00 820.98 820.98 School: West Valley Central 02/28/2014 8.21 820.98 829.19 Property Address: TOTAL TAXES DUE Nys Rte 240 03/31/2014 820.98 837.40 16.42 \$820.98

Gerwitz Leonard F & Etal 442 Martha Ave Olean, NY 14760



* For Fiscal Year 01/01/2014 to 12/31/2014

* Warrant Date 12/11/2013

Bill No. Sequence No.

 $\begin{array}{c} 000497 \\ 444 \end{array}$

uence No. 444 Page No. 1 of 1

MAKE CHECKS PAYABLE TO:

Patricia R Dashnaw, Tax Coll PO Box 306

716-942-6016 ext 8

West Valley, NY 14171

TO PAY IN PERSON

Ashford Community Center 9377 Route 240 West Valley Jan Tu/Th 8-5 W 5-7 Sat 9-11 Feb Tu 8-2 Th 12-5 Mar Tu 8-2 Th 12-5

Gerwitz Micahel C Gerwitz Kim M 5762 Thornwood Dr West Valley, NY 14171

SWIS S/B/L ADDRESS & LEGAL DESCRIPTION & CK DIGIT

042200 20.003-1-5.5 Address: Thornwood Dr **Town of:** Ashford

School: West Valley Central

NYS Tax & Finance School District Code:

312 - Vac w/imprv Roll Sect. 1

6.70

Parcel Acreage: Account No. 1426

Bank Code

Estimated State Aid:

CNTY 19,991,024

TOWN 144,476

PROPERTY TAXPAYER'S BILL OF RIGHTS

Town Clerk/Tax Collector Office has been moved to the

Front of the building. Please use front door.

The Total Assessed Value of this property is:

11,800
The **Uniform Percentage of Value** used to establish assessments in your municipality was:
62.00
The assessor estimates the **Full Market Value** of this property **as of July 1, 2012 was:**19,032

If you feel your assessment is too high, you have the right to seek a reduction in the future. For further information, please talk to your assessor or go to www.cattco.org/real_property. Please note that the period for filing complaints on the above assessment has passed.

Exemption Value Tax Purpose Full Value Estimate Exemption Value Tax Purpose Full Value Estimate

PROPERTY TAXES Taxing Purpose	Total Tax Levy	% Change From Prior Year	Taxable Assessed Value or Units	Rates per \$1000 or per Unit	Tax Amount			
		<u></u>						
County Tax - 2014	1,022,579	5.0	11,800.00	13.406789	158.20			
Medicaid	600,078	-2.0	11,800.00	7.867488	92.84			
Town Tax - 2014	414,872	36.5	11,800.00	5.419489	63.95			
West Valley Fire TOTAL	167,093	0.0	11,800.00	2.094571	24.72			
If 65 or over, and this is your primary residence, you may be								
eligible for a Sr. Citizen exemption. You must apply by 3/1.								
For more information, call your assessor at 716/942-6016								

PENALTY SCHEDULE	Penalty/Interest	Amount	Total Due	TOTAL TAXES DUE	\$339.71
Due By: 01/31/2014	0.00	339.71	339.71	IUIAL IAAES DUE	\$339./1
02/28/2014	3.40	339.71	343.11		
03/31/2014	6.79	339.71	346.50		

Apply For Third Party Notification By: 11/30/2014

Taxes paid by_____CA CH

CHECK BOX [] AND RETURN ENTIRE BILL FOR RECEIPT

Bill No. 000497 2014 TOWN & COUNTY TAXES 042200 20.003-1-5.5 RECEIVER'S STUB Ashford Town of: Pay By: 01/31/2014 **Bank Code** 0.00 339.71 339.71 School: West Valley Central 02/28/2014 3.40 339.71 343.11 Property Address: Thornwood Dr TOTAL TAXES DUE 03/31/2014 6.79 339.71 346.50 \$339.71

Gerwitz Micahel C Gerwitz Kim M 5762 Thornwood Dr West Valley, NY 14171



* For Fiscal Year 01/01/2014 to 12/31/2014

* Warrant Date 12/11/2013

Bill No. Sequence No.

000498 445

Page No.

1 of 1

MAKE CHECKS PAYABLE TO:

Patricia R Dashnaw, Tax Coll PO Box 306

West Valley, NY 14171

716-942-6016 ext 8

TO PAY IN PERSON

Ashford Community Center 9377 Route 240 West Valley Jan Tu/Th 8-5 W 5-7 Sat 9-11 Feb Tu 8-2 Th 12-5

Mar Tu 8-2 Th 12-5

Gerwitz Michael C Gerwitz Kim M 5762 Thornwood Dr West Valley, NY 14171

SWIS S/B/L ADDRESS & LEGAL DESCRIPTION & CK DIGIT

20.003-1-2.2 042200 Address: Thornwood Dr Town of: Ashford

West Valley Central School:

NYS Tax & Finance School District Code:

314 - Rural vac<10 Roll Sect. 1 2.84

Parcel Acreage: Account No.

Bank Code

CNTY 19,991,024 **Estimated State Aid:** 3,400

62.00

5,484

TOWN 144,476

PROPERTY TAXPAYER'S BILL OF RIGHTS

The Total Assessed Value of this property is:

The Uniform Percentage of Value used to establish assessments in your municipality was: The assessor estimates the Full Market Value of this property as of July 1, 2012 was:

If you feel your assessment is too high, you have the right to seek a reduction in the future. For further information, please talk to your assessor or go to www.cattco.org/real_property. Please note that the period for filing complaints on the above assessment has passed. PHVI PC

<u>Exemption</u>	Value	Tax Purpose	Full Value Estimate	<u>Exemption</u>	Value	Tax Purpose	Full Value Estimate

PROPERTY TAXES	T-4-1 T I	% Change From	Taxable Assessed Value or Units	Rates per \$1000	Т А	
Taxing Purpose	Total Tax Levy	Prior Year		<u>or per Unit</u>	Tax Amount	
County Tax - 2014	1,022,579	5.0	3,400.00	13.406789	45.58	
Medicaid	600,078	-2.0	3,400.00	7.867488	26.75	
Town Tax - 2014	414,872	36.5	3,400.00	5.419489	18.43	
West Valley Fire TOTAL	167,093	0.0	3,400.00	2.094571	7.12	
If 65 or over, and this is your primary residence, you may be						
eligible for a Sr. Citizen exemption. You must apply by 3/1.						
For more information, call your assessor at 716/942-6016						
Town Clerk/Tax Collector Offic	e has been moved to the					

Property description(s): 32/55 05/06 06

Front of the building. Please use front door.

PENALIT SCHEDULE	renaity/interest	Amount	Total Due	TOT
Due By: 01/31/2014	0.00	97.88	97.88	TOTA
02/28/2014	0.98	97.88	98.86	
03/31/2014	1.96	97.88	99.84	

AL TAXES DUE

\$97.88

Apply For Third Party Notification By: 11/30/2014

CHECK BOX [] AND RETURN ENTIRE BILL FOR RECEIPT

Bill No. 000498 2014 TOWN & COUNTY TAXES 042200 20.003-1-2.2 RECEIVER'S STUB Ashford Town of: 97.88 Bank Code Pay By: 01/31/2014 0.00 97.88 School: West Valley Central 02/28/2014 0.98 97.88 98.86 Property Address: Thornwood Dr TOTAL TAXES DUE 99.84 03/31/2014 1.96 97.88 \$97.88

Gerwitz Michael C Gerwitz Kim M 5762 Thornwood Dr West Valley, NY 14171



* For Fiscal Year 01/01/2014 to 12/31/2014

* Warrant Date 12/11/2013

Bill No. Sequence No.

000499 446

Page No. 1 of 1

MAKE CHECKS PAYABLE TO:

Patricia R Dashnaw, Tax Coll PO Box 306

West Valley, NY 14171

716-942-6016 ext 8

TO PAY IN PERSON

Ashford Community Center 9377 Route 240 West Valley Jan Tu/Th 8-5 W 5-7 Sat 9-11

Feb Tu 8-2 Th 12-5 Mar Tu 8-2 Th 12-5

Gerwitz Michael C Gerwitz Kim M 5762 Thornwood Dr West Valley, NY 14171 SWIS S/B/L ADDRESS & LEGAL DESCRIPTION & CK DIGIT

20.003-2-14 042200 Address: Thornwood Dr

Town of: Ashford

West Valley Central School:

NYS Tax & Finance School District Code:

2,400

62.00

314 - Rural vac<10 Roll Sect. 1

Parcel Acreage: Account No.

Estimated State Aid:

Bank Code

CNTY 19,991,024

3.03

TOWN 144,476

PROPERTY TAXPAYER'S BILL OF RIGHTS

The Total Assessed Value of this property is:

Town Clerk/Tax Collector Office has been moved to the

Front of the building. Please use front door.

The Uniform Percentage of Value used to establish assessments in your municipality was: The assessor estimates the Full Market Value of this property as of July 1, 2012 was:

3.871 If you feel your assessment is too high, you have the right to seek a reduction in the future. For further information, please talk to your assessor or go to www.cattco.org/real_property. Please note that the period for filing complaints on the above assessment has passed.

Value Tax Purpose Full Value Estimate Value Exemption Exemption Tax Purpose Full Value Estimate

PROPERTY TAXES Taxing Purpose	<u>s</u>	Total Tax Levy	% Change From <u>Prior Year</u>	Taxable Assessed Value or Units	Rates per \$1000 or per Unit	Tax Amount
County Tax - 2014		1,022,579	5.0	2,400.00	13.406789	32.18
Medicaid		600,078	-2.0	2,400.00	7.867488	18.88
Town Tax - 2014		414,872	36.5	2,400.00	5.419489	13.01
West Valley Fire	TOTAL	167,093	0.0	2,400.00	2.094571	5.03
If 65 or over, and this is your primary residence, you may be						
eligible for a Sr. Citizen exemption. You must apply by 3/1.						
For more information, call your assessor at 716/942-6016						

Property description(s): 32 05 06

PENALTY SCHEDULE	renaity/interest	Amount	1 otai Due
Due By: 01/31/2014	0.00	69.10	69.10
02/28/2014	0.69	69.10	69.79
03/31/2014	1.38	69.10	70.48

TOTAL TAXES DUE

\$69.10

Apply For Third Party Notification By: 11/30/2014

CHECK BOX [] AND RETURN ENTIRE BILL FOR RECEIPT

Bill No. 000499 2014 TOWN & COUNTY TAXES 042200 RECEIVER'S STUB 20.003-2-14 Ashford Town of: Pay By: 01/31/2014 **Bank Code** 0.00 69.10 69.10 School: West Valley Central 02/28/2014 0.69 69.10 69.79 Property Address: Thornwood Dr TOTAL TAXES DUE 03/31/2014 69.10 70.48 1.38 \$69.10

Gerwitz Michael C Gerwitz Kim M 5762 Thornwood Dr West Valley, NY 14171



* For Fiscal Year 01/01/2014 to 12/31/2014

* Warrant Date 12/11/2013

Bill No. Sequence No.

1.78

000500 447

Page No.

1 of 1

MAKE CHECKS PAYABLE TO:

Patricia R Dashnaw, Tax Coll PO Box 306

West Valley, NY 14171

716-942-6016 ext 8

TO PAY IN PERSON

Ashford Community Center 9377 Route 240 West Valley Jan Tu/Th 8-5 W 5-7 Sat 9-11 Feb Tu 8-2 Th 12-5

Mar Tu 8-2 Th 12-5

Gerwitz Michael C Gerwitz Kim M 5762 Thornwood Dr West Valley, NY 14171

SWIS S/B/L ADDRESS & LEGAL DESCRIPTION & CK DIGIT

20.003-2-15 042200

Address: 5762 Thornwood Dr

Town of: Ashford

West Valley Central School:

NYS Tax & Finance School District Code:

210 - 1 Family Res Roll Sect. 1

Parcel Acreage: Account No.

Bank Code

Estimated State Aid:

179,500

62.00

289,516

CNTY 19,991,024

TOWN 144,476

PROPERTY TAXPAYER'S BILL OF RIGHTS

The Total Assessed Value of this property is:

The Uniform Percentage of Value used to establish assessments in your municipality was:

The assessor estimates the Full Market Value of this property as of July 1, 2012 was:

If you feel your assessment is too high, you have the right to seek a reduction in the future. For further information, please talk to your assessor or go to www.cattco.org/real_property. Please note that the period for filing complaints on the above assessment has passed.

Value Tax Purpose Full Value Estimate Value Exemption Exemption Tax Purpose Full Value Estimate

PROPERTY TAXES		% Change From	Taxable Assessed Value or Units	Rates per \$1000	
Taxing Purpose	Total Tax Levy	Prior Year		or per Unit	Tax Amount
County Tax - 2014	1,022,579	5.0	179,500.00	13.406789	2,406.52
Medicaid	600,078	-2.0	179,500.00	7.867488	1,412.21
Town Tax - 2014	414,872	36.5	179,500.00	5.419489	972.80
West Valley Fire TOTAL	167,093	0.0	179,500.00	2.094571	375.98
If 65 or over, and this is your primary residence, you may be					
eligible for a Sr. Citizen exemption	You must apply by 3/1.				

For more information, call your assessor at 716/942-6016 Town Clerk/Tax Collector Office has been moved to the Front of the building. Please use front door.

Property description(s): 32 05 06

PENALTY SCHEDULE	renaity/interest	Amount	Total Due
Due By: 01/31/2014	0.00	5,167.51	5,167.51
02/28/2014	51.68	5,167.51	5,219.19
03/31/2014	103.35	5,167.51	5,270.86

TOTAL TAXES DUE

\$5,167.51

Apply For Third Party Notification By: 11/30/2014

5762 Thornwood Dr

CHECK BOX [] AND RETURN ENTIRE BILL FOR RECEIPT

2014 TOWN & COUNTY TAXES RECEIVER'S STUB Ashford Town of: School: West Valley Central

Pay By: 01/31/2014 0.00 5.167.51 5.167.51 02/28/2014 51.68 5,167.51 03/31/2014 103.35 5,167.51

5,219.19 5,270.86

Bill No. 000500 042200 20.003-2-15

Bank Code

TOTAL TAXES DUE

\$5,167.51

Gerwitz Michael C Gerwitz Kim M 5762 Thornwood Dr West Valley, NY 14171

Property Address:



* For Fiscal Year 01/01/2014 to 12/31/2014

* Warrant Date 12/11/2013

Bill No. Sequence No.

000501 448

Page No.

448 1 of 1

MAKE CHECKS PAYABLE TO:

Patricia R Dashnaw, Tax Coll PO Box 306

716-942-6016 ext 8

West Valley, NY 14171

TO PAY IN PERSON

Ashford Community Center 9377 Route 240 West Valley Jan Tu/Th 8-5 W 5-7 Sat 9-11 Feb Tu 8-2 Th 12-5 Mar Tu 8-2 Th 12-5

Ghani Lateef Ghani Michele M 5101 Riceville Rd West Valley, NY 14171

SWIS S/B/L ADDRESS & LEGAL DESCRIPTION & CK DIGIT

042200 20.002-2-13.2 Address: 5101 Riceville Rd

Town of: Ashford

School: West Valley Central

NYS Tax & Finance School District Code:

60,900

62.00

98,226

210 - 1 Family Res **Roll Sect.** 1 **Parcel Dimensions:** 200.00 X 162.00

Account No. 1086

Bank Code

Estimated State Aid:

CNTY 19,991,024

TOWN 144,476

PROPERTY TAXPAYER'S BILL OF RIGHTS

The Total Assessed Value of this property is:

For more information, call your assessor at 716/942-6016 Town Clerk/Tax Collector Office has been moved to the

The **Uniform Percentage of Value** used to establish assessments in your municipality was: The assessor estimates the **Full Market Value** of this property **as of July 1, 2012 was:**

If you feel your assessment is too high, you have the right to seek a reduction in the future. For further information, please talk to your assessor or go to www.cattco.org/real_property. Please note that the period for filing complaints on the above assessment has passed.

Exemption Value Tax Purpose Full Value Estimate Exemption Value Tax Purpose Full Value Estimate

PROPERTY TAXES <u>Taxing Purpose</u>	Total Tax Levy	% Change From <u>Prior Year</u>	Taxable Assessed Value or Units	Rates per \$1000 or per Unit	Tax Amount
County Tax - 2014	1,022,579	5.0	60,900.00	13.406789	816.47
Medicaid	600,078	-2.0	60,900.00	7.867488	479.13
Town Tax - 2014	414,872	36.5	60,900.00	5.419489	330.05
School Relevy					1,793.00
West Valley Fire TOTAL	167,093	0.0	60,900.00	2.094571	127.56
If 65 or over, and this is your primary residence, you may be					
eligible for a Sr. Citizen exemption.	You must apply by 3/1.				

Property description(s): 35 06 06

Front of the building. Please use front door.

PENALTY SCHE	DULE <u>Penaity/Interest</u>	<u>Amount</u>	Total Due
Due By: 01/31/201	4 0.00	3,546.21	3,546.21
02/28/2014	4 35.46	3,546.21	3,581.67
03/31/2014	4 70.92	3,546.21	3,617.13

TOTAL TAXES DUE

\$3,546.21

Apply For Third Party Notification By: 11/30/2014

Taxes paid by _____CA CH

CHECK BOX [] AND RETURN ENTIRE BILL FOR RECEIPT

Bill No. 000501 2014 TOWN & COUNTY TAXES 042200 20.002-2-13.2 RECEIVER'S STUB Ashford Town of: Pay By: 01/31/2014 **Bank Code** 0.00 3,546,21 3,546.21 School: West Valley Central 02/28/2014 35.46 3,546.21 3,581.67 Property Address: 5101 Riceville Rd TOTAL TAXES DUE 03/31/2014 70.92 3,546.21 3,617.13 \$3,546.21

Ghani Lateef Ghani Michele M 5101 Riceville Rd West Valley, NY 14171



* For Fiscal Year 01/01/2014 to 12/31/2014

* Warrant Date 12/11/2013

Bill No. Sequence No.

000502

Page No.

449 1 of 1

MAKE CHECKS PAYABLE TO:

Patricia R Dashnaw, Tax Coll PO Box 306

West Valley, NY 14171

716-942-6016 ext 8

Exemption

TO PAY IN PERSON

Ashford Community Center 9377 Route 240 West Valley Jan Tu/Th 8-5 W 5-7 Sat 9-11 Feb Tu 8-2 Th 12-5

Mar Tu 8-2 Th 12-5

Full Value Estimate

Ghani Michele 5101 Riceville Rd West Valley, NY 14171

SWIS S/B/L ADDRESS & LEGAL DESCRIPTION & CK DIGIT

20.004-1-17.2 042200

Address: 5190 Felton Hill Rd

Town of: Ashford

West Valley Central School:

NYS Tax & Finance School District Code:

88,387

Tax Purpose

210 - 1 Family Res Roll Sect. 1

Parcel Acreage:

Account No.

Value

Bank Code

CNTY 19,991,024 **Estimated State Aid:**

1.10

TOWN 144,476

PROPERTY TAXPAYER'S BILL OF RIGHTS

The Total Assessed Value of this property is:

The Uniform Percentage of Value used to establish assessments in your municipality was:

The assessor estimates the Full Market Value of this property as of July 1, 2012 was:

If you feel your assessment is too high, you have the right to seek a reduction in the future. For further information,

on the above assessment has passed.

Value

Tax Purpose

54,800

62.00

please talk to your assessor or go to www.cattco.org/real_property. Please note that the period for filing complaints

Full Value Estimate

PROPERTY TAXES <u>Taxing Purpose</u>	Total Tax Levy	% Change From <u>Prior Year</u>	Taxable Assessed Value or Units	Rates per \$1000 or per Unit	Tax Amount	
County Tax - 2014	1,022,579	5.0	54,800.00	13.406789	734.69	
Medicaid	600,078	-2.0	54,800.00	7.867488	431.14	
Town Tax - 2014	414,872	36.5	54,800.00	5.419489	296.99	
School Relevy					2,321.47	
West Valley Fire TOTAL	167,093	0.0	54,800.00	2.094571	114.78	
If 65 or over, and this is your primary residence, you may be						
eligible for a Sr. Citizen exemption. You must apply by 3/1.						
F : C :: 11	71.5/0.10 501.5					

For more information, call your assessor at 716/942-6016 Town Clerk/Tax Collector Office has been moved to the Front of the building. Please use front door.

Taxes from one or more prior levies remain due and owing as of 12/10/12. For payment information contact the County Treasurers

Office at 716/701-3296 or 716/938-2290.

Property description(s): 15 06 06

PENALTY SCHEDULE	Penalty/Interest	Amount	Total Due
Due By: 01/31/2014	0.00	3,899.07	3,899.07
02/28/2014	38.99	3,899.07	3,938.06
03/31/2014	77.98	3,899.07	3,977.05

TOTAL TAXES DUE

Exemption

\$3,899.07

000502

Apply For Third Party Notification By: 11/30/2014

CHECK BOX [] AND RETURN ENTIRE BILL FOR RECEIPT

2014 TOWN & COUNTY TAXES RECEIVER'S STUB

Pay By: 01/31/2014 0.00 3.899.07 3.899.07 02/28/2014 38.99 3,899.07 3,938.06 03/31/2014 77.98 3,899.07 3,977.05

TOTAL TAXES DUE \$3,899.07 ** Prior Taxes Due **

042200 20.004-1-17.2

Bill No.

Bank Code

Ghani Michele 5101 Riceville Rd West Valley, NY 14171

Town of:

School:

Property Address:

Ashford

West Valley Central

5190 Felton Hill Rd



* For Fiscal Year 01/01/2014 to 12/31/2014

* Warrant Date 12/11/2013

Bill No. Sequence No.

000503

Page No.

450 1 of 1

MAKE CHECKS PAYABLE TO:

Patricia R Dashnaw, Tax Coll PO Box 306

716-942-6016 ext 8

West Valley, NY 14171

TO PAY IN PERSON

Ashford Community Center 9377 Route 240 West Valley Jan Tu/Th 8-5 W 5-7 Sat 9-11 Feb Tu 8-2 Th 12-5 Mar Tu 8-2 Th 12-5

Ghani Michele 5101 Riceville Rd West Valley, NY 14171

SWIS S/B/L ADDRESS & LEGAL DESCRIPTION & CK DIGIT

042200 20.004-1-36.5 Address: Felton Hill Rd Town of: Ashford

West Valley Central School:

NYS Tax & Finance School District Code:

314 - Rural vac<10 Roll Sect. 1 **Parcel Dimensions:** 207.40 X 153.30

Account No.

Bank Code

CNTY 19,991,024 **Estimated State Aid:** 200

62.00

323

TOWN 144,476

PROPERTY TAXPAYER'S BILL OF RIGHTS

The Total Assessed Value of this property is:

The Uniform Percentage of Value used to establish assessments in your municipality was: The assessor estimates the Full Market Value of this property as of July 1, 2012 was:

If you feel your assessment is too high, you have the right to seek a reduction in the future. For further information, please talk to your assessor or go to www.cattco.org/real_property. Please note that the period for filing complaints

on the above assessment has passed.

Exemption	Value	Tax Purpose	Full Value Estimate	Exemption	<u>Value</u>	Tax Purpose	Full Value Estimate

PROPERTY TAXES <u>Taxing Purpose</u>	Total Tax Levy	% Change From <u>Prior Year</u>	Taxable Assessed Value or Units	Rates per \$1000 or per Unit	Tax Amount
County Tax - 2014	1,022,579	5.0	200.00	13.406789	2.68
Medicaid	600,078	-2.0	200.00	7.867488	1.57
Town Tax - 2014	414,872	36.5	200.00	5.419489	1.08
School Relevy					8.47
West Valley Fire TOTAL	167,093	0.0	200.00	2.094571	0.42
If 65 or over, and this is your prima	ary residence, you may be				
eligible for a Sr. Citizen exemption	You must apply by 3/1.				

Town Clerk/Tax Collector Office has been moved to the Front of the building. Please use front door.

For more information, call your assessor at 716/942-6016

Taxes from one or more prior levies remain due and owing as of 12/10/12. For payment information contact the County Treasurers Office at 716/701-3296 or 716/938-2290.

Property description(s): 15-5-6

PENALTY SCHEDULE	Penalty/Interest	<u>Amount</u>	Total Due	TOTA
Due By: 01/31/2014	0.00	14.22	14.22	TOTA
02/28/2014	0.14	14.22	14.36	
03/31/2014	0.28	14.22	14.50	

L TAXES DUE

\$14.22

** Prior Taxes Due **

Apply For Third Party Notification By: 11/30/2014

CHECK BOX [] AND RETURN ENTIRE BILL FOR RECEIPT

		2014 TOWN &	COUNTY TA	XES		Bill No.	000503
Town of:	Ashford	RECEIVER	'S STUB			042200	20.004-1-36.5
School:	West Valley Central	Pay By: 01/31/2014	0.00	14.22	14.22	Bank Cod	le
Property Address:	Felton Hill Rd	02/28/2014	0.14	14.22	14.36	TOTAL	TAXES DUE
1 7		03/31/2014	0.28	14.22	14.50	101111	\$14.22

Ghani Michele 5101 Riceville Rd West Valley, NY 14171



* For Fiscal Year 01/01/2014 to 12/31/2014

* Warrant Date 12/11/2013

Bill No. Sequence No.

000504 451

Page No.

1 of 1

MAKE CHECKS PAYABLE TO:

Patricia R Dashnaw, Tax Coll

West Valley, NY 14171

716-942-6016 ext 8

PO Box 306

TO PAY IN PERSON

Ashford Community Center

9377 Route 240 West Valley

Feb Tu 8-2 Th 12-5

Mar Tu 8-2 Th 12-5

Jan Tu/Th 8-5 W 5-7 Sat 9-11

10.004-1-71 042200

Address: 10733 Rock Springs Rd

Town of: Ashford

Griffith Institute School:

NYS Tax & Finance School District Code:

SWIS S/B/L ADDRESS & LEGAL DESCRIPTION & CK DIGIT

210 - 1 Family Res Roll Sect. 1 6.72

103,400

62.00

166,774

Parcel Acreage: Account No.

Estimated State Aid:

Bank Code

CNTY 19,991,024

TOWN 144,476

West Valley, NY 14171

Gierdowski Paul

Gierdowski Debra J 10733 Rock Springs Rd

PROPERTY TAXPAYER'S BILL OF RIGHTS

The Total Assessed Value of this property is:

The Uniform Percentage of Value used to establish assessments in your municipality was:

The assessor estimates the Full Market Value of this property as of July 1, 2012 was:

If you feel your assessment is too high, you have the right to seek a reduction in the future. For further information, please talk to your assessor or go to www.cattco.org/real_property. Please note that the period for filing complaints

on the above assessment has passed.

Value Tax Purpose Full Value Estimate Value Exemption Exemption Tax Purpose Full Value Estimate

PROPERTY TAXES Taxing Purpose		Total Tax Levy	% Change From <u>Prior Year</u>	Taxable Assessed Value or Units	Rates per \$1000 or per Unit	Tax Amount
County Tax - 2014		1,022,579	5.0	103,400.00	13.406789	1,386.26
Medicaid		600,078	-2.0	103,400.00	7.867488	813.50
Town Tax - 2014		414,872	36.5	103,400.00	5.419489	560.38
West Valley Fire T	OTAL	167,093	0.0	103,400.00	2.094571	216.58
If 65 or over, and this is	your primary	residence, you may be				
eligible for a Sr. Citizen	exemption. Y	ou must apply by 3/1.				

For more information, call your assessor at 716/942-6016 Town Clerk/Tax Collector Office has been moved to the Front of the building. Please use front door.

Property description(s): 69/74 06 06 **AUTUMN VIEW SUB LOT 20**

76.72
006.49
)36.25
(

TOTAL TAXES DUE

\$2,976.72

Apply For Third Party Notification By: 11/30/2014

CHECK BOX [] AND RETURN ENTIRE BILL FOR RECEIPT

2014 TOWN & COUNTY TAXES RECEIVER'S STUB

Pay By: 01/31/2014 0.00 2,976,72 2,976,72 02/28/2014 29.77 2,976.72 3,006.49 03/31/2014 59.53 2,976.72 3,036.25

Bank Code

042200

Bill No.

TOTAL TAXES DUE \$2,976.72

000504

10.004-1-71

Gierdowski Paul Gierdowski Debra J 10733 Rock Springs Rd West Valley, NY 14171

Town of:

School:

Property Address:

Ashford

Griffith Institute

10733 Rock Springs Rd



* For Fiscal Year 01/01/2014 to 12/31/2014

* Warrant Date 12/11/2013

Bill No. Sequence No.

000505

452

Page No. 1 of 1

MAKE CHECKS PAYABLE TO:

Patricia R Dashnaw, Tax Coll PO Box 306

West Valley, NY 14171

716-942-6016 ext 8

TO PAY IN PERSON

Ashford Community Center 9377 Route 240 West Valley Jan Tu/Th 8-5 W 5-7 Sat 9-11 Feb Tu 8-2 Th 12-5 Mar Tu 8-2 Th 12-5

Giroux Raynald J 4962 Gunbarrel Rd Springville, NY 14141

SWIS S/B/L ADDRESS & LEGAL DESCRIPTION & CK DIGIT

3.004-2-6.1 042200 Address: Bolton Rd Town of: Ashford Griffith Institute School:

NYS Tax & Finance School District Code:

Roll Sect. 1 314 - Rural vac<10 Parcel Acreage: 1.70

5,000

62.00

8,065

Account No.

Bank Code

Estimated State Aid:

CNTY 19,991,024

TOWN 144,476

PROPERTY TAXPAYER'S BILL OF RIGHTS

The Total Assessed Value of this property is:

The Uniform Percentage of Value used to establish assessments in your municipality was: The assessor estimates the Full Market Value of this property as of July 1, 2012 was:

If you feel your assessment is too high, you have the right to seek a reduction in the future. For further information, please talk to your assessor or go to www.cattco.org/real_property. Please note that the period for filing complaints on the above assessment has passed.

Exemption	<u>Value</u>	Tax Purpose	Full Value Estimate	Exemption	Value	Tax Purpose	Full Value Estimate
------------------	--------------	-------------	---------------------	------------------	-------	-------------	---------------------

PROPERTY TAXES	<u>S</u>		% Change From	Taxable Assessed Value or Units	Rates per \$1000	
Taxing Purpose		Total Tax Levy	Prior Year		or per Unit	Tax Amount
County Tax - 2014		1,022,579	5.0	5,000.00	13.406789	67.03
Medicaid		600,078	-2.0	5,000.00	7.867488	39.34
Town Tax - 2014		414,872	36.5	5,000.00	5.419489	27.10
West Valley Fire	TOTAL	167,093	0.0	5,000.00	2.094571	10.47
If 65 or over, and this	is your prima	ary residence, you may be				
eligible for a Sr. Citiz	en exemption	. You must apply by 3/1.				
For more information, call your assessor at 716/942-6016						
Town Clerk/Tax Collector Office has been moved to the						
Front of the building.	Please use fro	ont door.				

Property description(s): 41/6/6

PENALTY SCHEDULE	Penalty/Interest	Amount	Total Due	TOTAL TAYED DIE	¢
Due By: 01/31/2014	0.00	143.94	143.94	TOTAL TAXES DUE	7
02/28/2014	1.44	143.94	145.38		
03/31/2014	2.88	143.94	146.82		

\$143.94

Apply For Third Party Notification By: 11/30/2014

CHECK BOX [] AND RETURN ENTIRE BILL FOR RECEIPT

		2014 TOWN & 0	COUNTY TA	XES		Bill No.	000505
Town of:	Ashford	RECEIVER'S	STUB			042200	3.004-2-6.1
School:	Griffith Institute	Pay By: 01/31/2014	0.00	143.94	143.94	Bank Code	
Property Address:	Bolton Rd	02/28/2014	1.44	143.94	145.38	TOTAL T	AXES DUE
. r y	2011011111	03/31/2014	2.88	143.94	146.82		\$143.94

Giroux Raynald J 4962 Gunbarrel Rd Springville, NY 14141



* For Fiscal Year 01/01/2014 to 12/31/2014

* Warrant Date 12/11/2013

Bill No. Sequence No.

22.84

000506 453 1 of 1

Page No.

MAKE CHECKS PAYABLE TO:

Patricia R Dashnaw, Tax Coll PO Box 306

West Valley, NY 14171

716-942-6016 ext 8

TO PAY IN PERSON

Ashford Community Center 9377 Route 240 West Valley Jan Tu/Th 8-5 W 5-7 Sat 9-11

Feb Tu 8-2 Th 12-5 Mar Tu 8-2 Th 12-5

Giumento Joseph 10282 Dutch Hill Rd West Valley, NY 14171

SWIS S/B/L ADDRESS & LEGAL DESCRIPTION & CK DIGIT

19.002-1-20 042200

Address: 10282 Dutch Hill Rd

Town of: Ashford

Griffith Institute School:

NYS Tax & Finance School District Code:

75,900

62.00

122,419

240 - Rural res Roll Sect. 1

Parcel Acreage: Account No. 0331

Bank Code

Estimated State Aid:

CNTY 19,991,024

TOWN 144,476

PROPERTY TAXPAYER'S BILL OF RIGHTS

The Total Assessed Value of this property is:

The Uniform Percentage of Value used to establish assessments in your municipality was:

The assessor estimates the Full Market Value of this property as of July 1, 2012 was:

If you feel your assessment is too high, you have the right to seek a reduction in the future. For further information, please talk to your assessor or go to www.cattco.org/real_property. Please note that the period for filing complaints on the above assessment has passed.

Value Tax Purpose Full Value Estimate Value Exemption Exemption Tax Purpose Full Value Estimate

PROPERTY TAXES Taxing Purpose	Total Tax Levy	% Change From <u>Prior Year</u>	Taxable Assessed Value or Units	Rates per \$1000 or per Unit	Tax Amount
County Tax - 2014	1,022,579	5.0	75,900.00	13.406789	1,017.58
Medicaid	600,078	-2.0	75,900.00	7.867488	597.14
Town Tax - 2014	414,872	36.5	75,900.00	5.419489	411.34
West Valley Fire TOTAL	167,093	0.0	75,900.00	2.094571	158.98
If 65 or over, and this is your primar	y residence, you may be				
aliaible for a Cr. Citizen exemption	V 1 1 2/1				

eligible for a Sr. Citizen exemption. You must apply by 3/1. For more information, call your assessor at 716/942-6016 Town Clerk/Tax Collector Office has been moved to the Front of the building. Please use front door.

Property description(s): 72 06 06

PENALTY SCHEDULE	Penaity/Interest	<u>Amount</u>	Total Due
Due By: 01/31/2014	0.00	2,185.04	2,185.04
02/28/2014	21.85	2,185.04	2,206.89
03/31/2014	43.70	2,185.04	2,228.74

TOTAL TAXES DUE

\$2,185.04

Apply For Third Party Notification By: 11/30/2014

CHECK BOX [] AND RETURN ENTIRE BILL FOR RECEIPT

2014 TOWN & COUNTY TAXES RECEIVER'S STUB

Pay By: 01/31/2014 0.00 2.185.04 2.185.04 02/28/2014 21.85 2,185.04 2,206.89 03/31/2014 2,185.04 2,228.74 43.70

Bank Code

042200

Bill No.

TOTAL TAXES DUE

\$2,185.04

000506

19.002-1-20

Ashford Town of:

School: Griffith Institute Property Address: 10282 Dutch Hill Rd

Giumento Joseph 10282 Dutch Hill Rd West Valley, NY 14171



* For Fiscal Year 01/01/2014 to 12/31/2014

* Warrant Date 12/11/2013

Bill No. Sequence No.

000507

Page No. 1 of 1

454

MAKE CHECKS PAYABLE TO:

Patricia R Dashnaw, Tax Coll PO Box 306

West Valley, NY 14171

716-942-6016 ext 8

TO PAY IN PERSON

Ashford Community Center 9377 Route 240 West Valley Jan Tu/Th 8-5 W 5-7 Sat 9-11 Feb Tu 8-2 Th 12-5

Mar Tu 8-2 Th 12-5

Glanowski Patricia D Glanowski Henry C 6115 Ashford Hollow Rd West Valley, NY 14171

SWIS S/B/L ADDRESS & LEGAL DESCRIPTION & CK DIGIT

29.003-1-3.1 042200

Address: 6115 Ashford Hollow Rd

Town of: Ashford

West Valley Central School:

NYS Tax & Finance School District Code:

96,100

62.00

155,000

210 - 1 Family Res Roll Sect. 1

Parcel Acreage:

Account No.

Bank Code

CNTY 19,991,024 **Estimated State Aid:**

7.65

TOWN 144,476

PROPERTY TAXPAYER'S BILL OF RIGHTS

The Total Assessed Value of this property is:

The Uniform Percentage of Value used to establish assessments in your municipality was: The assessor estimates the Full Market Value of this property as of July 1, 2012 was:

If you feel your assessment is too high, you have the right to seek a reduction in the future. For further information, please talk to your assessor or go to www.cattco.org/real_property. Please note that the period for filing complaints

on the above assessment has passed.

Town Clerk/Tax Collector Office has been moved to the

Front of the building. Please use front door.

Exemption	Value	Tax Purpose	Full Value Estimate	Exemption	Value	Tax Purpose	Full Value Estimate
Exchiption	v aruc	Tux Turpose	I dii value Estillate	Excliption	v aruc	Tax Turpose	Tull value Estillate

PROPERTY TAXES Taxing Purpose	<u>S</u>	Total Tax Levy	% Change From <u>Prior Year</u>	Taxable Assessed Value or Units	Rates per \$1000 or per Unit	Tax Amount
County Tax - 2014		1,022,579	5.0	96,100.00	13.406789	1,288.39
Medicaid		600,078	-2.0	96,100.00	7.867488	756.07
Town Tax - 2014		414,872	36.5	96,100.00	5.419489	520.81
West Valley Fire	TOTAL	167,093	0.0	96,100.00	2.094571	201.29
If 65 or over, and this is your primary residence, you may be						
eligible for a Sr. Citizen exemption. You must apply by 3/1.						
For more information,	, call your ass	sessor at 716/942-6016				

Property description(s): 37 05 06

PENALTY SCHEDULE	Penalty/Interest	Amount	Total Due
Due By: 01/31/2014	0.00	2,766.56	2,766.56
02/28/2014	27.67	2,766.56	2,794.23
03/31/2014	55.33	2,766.56	2,821.89

TOTAL TAXES DUE

55.33

\$2,766.56

000507

\$2,766.56

Apply For Third Party Notification By: 11/30/2014

2,821.89

CHECK BOX [] AND RETURN ENTIRE BILL FOR RECEIPT

Bill No. 2014 TOWN & COUNTY TAXES 042200 29.003-1-3.1 RECEIVER'S STUB Ashford Town of: Pay By: 01/31/2014 **Bank Code** 0.00 2,766.56 2,766.56 School: West Valley Central 02/28/2014 27.67 2,766.56 2,794.23 Property Address: 6115 Ashford Hollow Rd TOTAL TAXES DUE

03/31/2014

Glanowski Patricia D Glanowski Henry C 6115 Ashford Hollow Rd West Valley, NY 14171



2,766.56

* For Fiscal Year 01/01/2014 to 12/31/2014

* Warrant Date 12/11/2013

Bill No. Sequence No.

000508 455

Page No. 1 of 1

MAKE CHECKS PAYABLE TO:

Patricia R Dashnaw, Tax Coll PO Box 306

West Valley, NY 14171

716-942-6016 ext 8

TO PAY IN PERSON

Ashford Community Center 9377 Route 240 West Valley Jan Tu/Th 8-5 W 5-7 Sat 9-11 Feb Tu 8-2 Th 12-5

Mar Tu 8-2 Th 12-5

Goggin Timothy A 10427 Rte 240 West Valley, NY 14171

SWIS S/B/L ADDRESS & LEGAL DESCRIPTION & CK DIGIT

11.003-2-9.2 042200

Address: 10427 Nys Rte 240

Town of: Ashford

School: West Valley Central

NYS Tax & Finance School District Code:

24,500

62.00

39.516

270 - Mfg housing Roll Sect. 1

Parcel Dimensions: 185.00 X 0.00 Account No.

Bank Code

Estimated State Aid:

CNTY 19,991,024

TOWN 144,476

PROPERTY TAXPAYER'S BILL OF RIGHTS

The Total Assessed Value of this property is:

The Uniform Percentage of Value used to establish assessments in your municipality was:

The assessor estimates the Full Market Value of this property as of July 1, 2012 was:

If you feel your assessment is too high, you have the right to seek a reduction in the future. For further information, please talk to your assessor or go to www.cattco.org/real_property. Please note that the period for filing complaints

on the above assessment has passed.

Town Clerk/Tax Collector Office has been moved to the

Front of the building. Please use front door.

Exemption	Value	Tax Purpose	Full Value Estimate	Exemption	Value	Tax Purpose	Full Value Estimate
Exchiption	v aruc	Tux Turpose	I dii value Estillate	Excliption	v aruc	Tax Turpose	Tull value Estillate

PROPERTY TAXES Taxing Purpose		Total Tax Levy	% Change From <u>Prior Year</u>	Taxable Assessed Value or Units	Rates per \$1000 or per Unit	Tax Amount			
County Tax - 2014		1,022,579	5.0	24,500.00	13.406789	328.47			
Medicaid		600,078	-2.0	24,500.00	7.867488	192.75			
Town Tax - 2014		414,872	36.5	24,500.00	5.419489	132.78			
West Valley Fire	TOTAL	167,093	0.0	24,500.00	2.094571	51.32			
If 65 or over, and this i	If 65 or over, and this is your primary residence, you may be								
eligible for a Sr. Citizen exemption. You must apply by 3/1.									
For more information.	call your asses	ssor at 716/942-6016							

Property description(s): 51 06 06

Penalty/Interest	<u>Amount</u>	Total Due
0.00	705.32	705.32
7.05	705.32	712.37
14.11	705.32	719.43
	0.00 7.05	0.00 705.32 7.05 705.32

TOTAL TAXES DUE

\$705.32

Apply For Third Party Notification By: 11/30/2014

CHECK BOX [] AND RETURN ENTIRE BILL FOR RECEIPT

Bill No. 2014 TOWN & COUNTY TAXES 000508 042200 11.003-2-9.2 RECEIVER'S STUB Ashford Town of: 705.32 Bank Code Pay By: 01/31/2014 0.00 705.32 School: West Valley Central 02/28/2014 7.05 705.32 712.37 Property Address: 10427 Nys Rte 240 TOTAL TAXES DUE 03/31/2014 14.11 705.32 719.43 \$705.32

Goggin Timothy A 10427 Rte 240 West Valley, NY 14171



* For Fiscal Year 01/01/2014 to 12/31/2014

* Warrant Date 12/11/2013

Bill No. Sequence No.

000509

Page No. 1 of 2

456

MAKE CHECKS PAYABLE TO:

Patricia R Dashnaw, Tax Coll PO Box 306

West Valley, NY 14171

716-942-6016 ext 8

TO PAY IN PERSON

Ashford Community Center 9377 Route 240 West Valley Jan Tu/Th 8-5 W 5-7 Sat 9-11 Feb Tu 8-2 Th 12-5

Mar Tu 8-2 Th 12-5

Goggin Timothy A Goggin Bobbie J 10427 Route 240 West Valley, NY 14171

SWIS S/B/L ADDRESS & LEGAL DESCRIPTION & CK DIGIT

29.002-1-16.10 042200 Address: Nys Rte 240 Town of: Ashford

School: West Valley Central

NYS Tax & Finance School District Code:

900

62.00

1,452

314 - Rural vac<10 Roll Sect. 1 **Parcel Dimensions:** 20.00 X 612.00

Account No.

Estimated State Aid:

Bank Code

CNTY 19,991,024

TOWN 144,476

PROPERTY TAXPAYER'S BILL OF RIGHTS

The Total Assessed Value of this property is:

The Uniform Percentage of Value used to establish assessments in your municipality was: The assessor estimates the Full Market Value of this property as of July 1, 2012 was:

If you feel your assessment is too high, you have the right to seek a reduction in the future. For further information, please talk to your assessor or go to www.cattco.org/real_property. Please note that the period for filing complaints

on the above assessment has passed.

Exemption	<u>Value</u>	Tax Purpose	Full Value Estimate	Exemption	<u>Value</u>	Tax Purpose	Full Value Estimate

PROPERTY TAXES <u>Taxing Purpose</u>	<u>S</u>	Total Tax Levy	% Change From <u>Prior Year</u>	Taxable Assessed Value or Units	Rates per \$1000 or per Unit	Tax Amount
County Tax - 2014		1,022,579	5.0	900.00	13.406789	12.07
Medicaid		600,078	-2.0	900.00	7.867488	7.08
Town Tax - 2014		414,872	36.5	900.00	5.419489	4.88
School Relevy						38.12
West Valley Fire	TOTAL	167,093	0.0	900.00	2.094571	1.89
West Valley Light	TOTAL	9,239	0.0	900.00	.743235	0.67
If 65 or over and this	ic vour prima	ry racidanca, you may ba				

If 65 or over, and this is your primary residence, you may be eligible for a Sr. Citizen exemption. You must apply by 3/1. For more information, call your assessor at 716/942-6016

Town Clerk/Tax Collector Office has been moved to the

Front of the building. Please use front door.

Taxes from one or more prior levies remain due and owing as of 12/10/12. For payment information contact the County Treasurers

PENALTY SCHEDULE Penalty/Interest

Amount

Total Due

Due By:

Apply For Third Party Notification By: 11/30/2014

CHECK BOX [] AND RETURN ENTIRE BILL FOR RECEIPT

School:

Town of:

Property Address:

West Valley Central Nys Rte 240

Ashford

Pay By:

Goggin Timothy A Goggin Bobbie J 10427 Route 240 West Valley, NY 14171 2014 TOWN & COUNTY TAXES RECEIVER'S STUB

Bill No. 000509 042200 29.002-1-16.10

Bank Code

TOTAL TAXES DUE \$64.71

** Prior Taxes Due **



* For Fiscal Year 01/01/2014 to 12/31/2014

* Warrant Date 12/11/2013

Bill No. Sequence No.

000509

457

Page No. 2 of 2

MAKE CHECKS PAYABLE TO:

Patricia R Dashnaw, Tax Coll

PO Box 306

West Valley, NY 14171

716-942-6016 ext 8

TO PAY IN PERSON

Ashford Community Center 9377 Route 240 West Valley Jan Tu/Th 8-5 W 5-7 Sat 9-11

Feb Tu 8-2 Th 12-5

Mar Tu 8-2 Th 12-5

Goggin Timothy A Goggin Bobbie J 10427 Route 240 West Valley, NY 14171 SWIS S/B/L ADDRESS & LEGAL DESCRIPTION & CK DIGIT

29.002-1-16.10 042200

Address: Nys Rte 240 Town of: Ashford

School: West Valley Central

NYS Tax & Finance School District Code:

314 - Rural vac<10 Roll Sect. 1

Parcel Dimensions: 20.00 X 612.00

900

Account No.

Bank Code

Estimated State Aid:

CNTY 19,991,024

TOWN 144,476

PROPERTY TAXPAYER'S BILL OF RIGHTS

The Total Assessed Value of this property is:

The Uniform Percentage of Value used to establish assessments in your municipality was:

The assessor estimates the Full Market Value of this property as of July 1, 2012 was:

62.00 1,452

If you feel your assessment is too high, you have the right to seek a reduction in the future. For further information, please talk to your assessor or go to www.cattco.org/real_property. Please note that the period for filing complaints

on the above assessment has passed.

Exemption

Value Tax Purpose Full Value Estimate

Exemption

Value Tax Purpose

Full Value Estimate

PROPERTY TAXES

Taxing Purpose

Total Tax Levy

% Change From **Prior Year**

Taxable Assessed Value or Units

Rates per \$1000 or per Unit

Tax Amount

PENALT	Y SCHEDULE	Penalty/Interest	Amount	Total Due
Due By:	01/31/2014	0.00	64.71	64.71
	02/28/2014	0.65	64.71	65.36
	03/31/2014	1.29	64.71	66.00

TOTAL TAXES DUE

\$64.71

Apply For Third Party Notification By: 11/30/2014

64.71

65.36

66.00

CHECK BOX [] AND RETURN ENTIRE BILL FOR RECEIPT

2014 TOWN & COUNTY TAXES RECEIVER'S STUB

Pay By: 01/31/2014

0.00 02/28/2014 0.65 03/31/2014 1.29

64.71 64.71 64.71 Bill No. 000509 042200 29.002-1-16.10

Bank Code

TOTAL TAXES DUE \$64.71

** Prior Taxes Due **

Goggin Timothy A Goggin Bobbie J 10427 Route 240 West Valley, NY 14171

Town of:

School:

Property Address:

Ashford

Nys Rte 240

West Valley Central



* For Fiscal Year 01/01/2014 to 12/31/2014

* Warrant Date 12/11/2013

Bill No. Sequence No.

000511

Page No.

458 1 of 1

MAKE CHECKS PAYABLE TO:

Patricia R Dashnaw, Tax Coll

PO Box 306

West Valley, NY 14171

716-942-6016 ext 8

TO PAY IN PERSON

Ashford Community Center 9377 Route 240 West Valley Jan Tu/Th 8-5 W 5-7 Sat 9-11

Feb Tu 8-2 Th 12-5 Mar Tu 8-2 Th 12-5

Gorko Linda L PO Box 314

Springville, NY 14141

SWIS S/B/L ADDRESS & LEGAL DESCRIPTION & CK DIGIT

11.002-2-29.1 042200

Address: 11085 Beech Tree Rd

Town of: Ashford

West Valley Central School:

NYS Tax & Finance School District Code:

240 - Rural res Roll Sect. 1

18.80

Parcel Acreage:

Account No. 0735

Bank Code

CNTY 19,991,024 **Estimated State Aid:**

70,700

62.00

114,032

TOWN 144,476

PROPERTY TAXPAYER'S BILL OF RIGHTS

The Total Assessed Value of this property is:

The Uniform Percentage of Value used to establish assessments in your municipality was:

The assessor estimates the Full Market Value of this property as of July 1, 2012 was:

If you feel your assessment is too high, you have the right to seek a reduction in the future. For further information, please talk to your assessor or go to www.cattco.org/real_property. Please note that the period for filing complaints on the above assessment has passed.

Value Tax Purpose Full Value Estimate Value Exemption Exemption Tax Purpose Full Value Estimate Wvet C/t 7,440 COUNTY/TOWN 12,000

PROPERTY TAXES		% Change From	Taxable Assessed Value or Units	Rates per \$1000		
Taxing Purpose	Total Tax Levy	Prior Year		or per Unit	Tax Amount	
County Tax - 2014	1,022,579	5.0	63,260.00	13.406789	848.11	
Medicaid	600,078	-2.0	63,260.00	7.867488	497.70	
Town Tax - 2014	414,872	36.5	63,260.00	5.419489	342.84	
West Valley Fire TOTAL	167,093	0.0	70,700.00	2.094571	148.09	
If 65 or over, and this is your primary residence, you may be						

eligible for a Sr. Citizen exemption. You must apply by 3/1. For more information, call your assessor at 716/942-6016 Town Clerk/Tax Collector Office has been moved to the Front of the building. Please use front door.

Property description(s): 46 06 06

PENALTY SCHEDULE	Penaity/Interest	<u>Amount</u>	<u> 1 otai Due</u>
Due By: 01/31/2014	0.00	1,836.74	1,836.74
02/28/2014	18.37	1,836.74	1,855.11
03/31/2014	36.73	1,836.74	1,873.47

TOTAL TAXES DUE

\$1,836.74

Apply For Third Party Notification By: 11/30/2014

CHECK BOX [] AND RETURN ENTIRE BILL FOR RECEIPT

2014 TOWN & COUNTY TAXES

RECEIVER'S STUB

Pay By: 01/31/2014 0.00 1.836.74 02/28/2014 18.37 1,836.74 03/31/2014 1,836.74 36.73

1.836.74 1,855.11 1,873.47

Bill No. 000511 042200 11.002-2-29.1

Bank Code

TOTAL TAXES DUE

\$1,836.74

Gorko Linda L PO Box 314 Springville, NY 14141

Town of:

School:

Property Address:

Ashford

West Valley Central

11085 Beech Tree Rd



* For Fiscal Year 01/01/2014 to 12/31/2014

* Warrant Date 12/11/2013

Bill No. Sequence No.

000512

459

Page No. 1 of 1

MAKE CHECKS PAYABLE TO:

Patricia R Dashnaw, Tax Coll PO Box 306

West Valley, NY 14171

716-942-6016 ext 8

TO PAY IN PERSON

Ashford Community Center 9377 Route 240 West Valley Jan Tu/Th 8-5 W 5-7 Sat 9-11

Feb Tu 8-2 Th 12-5 Mar Tu 8-2 Th 12-5

Gorney Debra L 244 Nagel Dr

Cheektowaga, NY 14225

SWIS S/B/L ADDRESS & LEGAL DESCRIPTION & CK DIGIT

19.004-2-12.3 042200

Address: Neff Rd Town of: Ashford

West Valley Central School:

NYS Tax & Finance School District Code:

5,300

62.00

8.548

314 - Rural vac<10 Roll Sect. 1

2.50

Parcel Acreage:

Account No.

Estimated State Aid:

Bank Code

CNTY 19,991,024

TOWN 144,476

PROPERTY TAXPAYER'S BILL OF RIGHTS

The Total Assessed Value of this property is:

For more information, call your assessor at 716/942-6016 Town Clerk/Tax Collector Office has been moved to the

The Uniform Percentage of Value used to establish assessments in your municipality was:

The assessor estimates the Full Market Value of this property as of July 1, 2012 was:

If you feel your assessment is too high, you have the right to seek a reduction in the future. For further information,

please talk to your assessor or go to www.cattco.org/real_property. Please note that the period for filing complaints on the above assessment has passed.

Value Tax Purpose Full Value Estimate Value Exemption Exemption Tax Purpose Full Value Estimate

PROPERTY TAXES <u>Taxing Purpose</u>	Total Tax Levy	% Change From <u>Prior Year</u>	Taxable Assessed Value or Units	Rates per \$1000 or per Unit	Tax Amount			
County Tax - 2014	1,022,579	5.0	5,300.00	13.406789	71.06			
Medicaid	600,078	-2.0	5,300.00	7.867488	41.70			
Town Tax - 2014	414,872	36.5	5,300.00	5.419489	28.72			
West Valley Fire TOTAL	167,093	0.0	5,300.00	2.094571	11.10			
If 65 or over, and this is your primary residence, you may be								
eligible for a Sr. Citizen exemption.	eligible for a Sr. Citizen exemption. You must apply by 3/1.							

Property description(s): 54/55 05 06

Front of the building. Please use front door.

PENALTY SCHEDULE	Penalty/Interest	Amount	Total Due	TOTAL TA
Due By: 01/31/2014	0.00	152.58	152.58	TOTAL TA
02/28/2014	1.53	152.58	154.11	
03/31/2014	3.05	152.58	155.63	

XES DUE

\$152.58

Apply For Third Party Notification By: 11/30/2014

CHECK BOX [] AND RETURN ENTIRE BILL FOR RECEIPT

Bill No. 000512 2014 TOWN & COUNTY TAXES 042200 19.004-2-12.3 RECEIVER'S STUB Ashford Town of: Pay By: 01/31/2014 **Bank Code** 0.00 152.58 152.58 School: West Valley Central 02/28/2014 1.53 152.58 154.11 Property Address: Neff Rd TOTAL TAXES DUE 03/31/2014 3.05 152.58 155.63 \$152.58

Gorney Debra L 244 Nagel Dr

Cheektowaga, NY 14225



* For Fiscal Year 01/01/2014 to 12/31/2014

* Warrant Date 12/11/2013

Bill No. Sequence No.

000513 460

Page No.

1 of 1

MAKE CHECKS PAYABLE TO:

Patricia R Dashnaw, Tax Coll PO Box 306

West Valley, NY 14171

716-942-6016 ext 8

TO PAY IN PERSON

Ashford Community Center 9377 Route 240 West Valley Jan Tu/Th 8-5 W 5-7 Sat 9-11 Feb Tu 8-2 Th 12-5

Mar Tu 8-2 Th 12-5

Grace Howard 10201 Burns Hill Rd West Valley, NY 14171

SWIS S/B/L ADDRESS & LEGAL DESCRIPTION & CK DIGIT

20.002-3-26 042200

Address: 10201 Burns Hill Rd

Town of: Ashford

West Valley Central School:

NYS Tax & Finance School District Code:

49,100

62.00

210 - 1 Family Res Roll Sect. 1 7.34

Parcel Acreage: Account No.

Bank Code

Estimated State Aid:

CNTY 19,991,024

TOWN 144,476

PROPERTY TAXPAYER'S BILL OF RIGHTS

The Total Assessed Value of this property is:

The Uniform Percentage of Value used to establish assessments in your municipality was:

The assessor estimates the Full Market Value of this property as of July 1, 2012 was:

79,194 If you feel your assessment is too high, you have the right to seek a reduction in the future. For further information, please talk to your assessor or go to www.cattco.org/real_property. Please note that the period for filing complaints

on the above assessment has passed.

Town Clerk/Tax Collector Office has been moved to the

Front of the building. Please use front door.

Value Tax Purpose Full Value Estimate Value Exemption Exemption Tax Purpose Full Value Estimate 7,365 COUNTY/TOWN Wvet C/t 11,879

PROPERTY TAXES		% Change From	Taxable Assessed Value or Units	Rates per \$1000					
Taxing Purpose	Total Tax Levy	Prior Year		or per Unit	Tax Amount				
County Tax - 2014	1,022,579	5.0	41,735.00	13.406789	559.53				
Medicaid	600,078	-2.0	41,735.00	7.867488	328.35				
Town Tax - 2014	414,872	36.5	41,735.00	5.419489	226.18				
West Valley Fire TOTAL	167,093	0.0	49,100.00	2.094571	102.84				
If 65 or over, and this is your p	If 65 or over, and this is your primary residence, you may be								
eligible for a Sr. Citizen exemption. You must apply by 3/1.									
For more information, call your	assessor at 716/942-6016								

Property description(s): 42 06 06

PENALTY SCH	EDULE <u>Penai</u>	ty/Interest	Amount	Total Due
Due By: 01/31/20	014	0.00	1,216.90	1,216.90
02/28/20	014	12.17	1,216.90	1,229.07
03/31/20	014	24.34	1,216.90	1,241.24

TOTAL TAXES DUE

\$1,216.90

Apply For Third Party Notification By: 11/30/2014

CHECK BOX [] AND RETURN ENTIRE BILL FOR RECEIPT

Bill No. 000513 2014 TOWN & COUNTY TAXES 042200 RECEIVER'S STUB 20.002-3-26 Ashford Town of: Pay By: 01/31/2014 **Bank Code** 0.00 1,216,90 1.216.90 School: West Valley Central 02/28/2014 12.17 1,216.90 1,229.07 Property Address: 10201 Burns Hill Rd TOTAL TAXES DUE 03/31/2014 24.34 1,216.90 1,241.24 \$1,216.90

Grace Howard 10201 Burns Hill Rd West Valley, NY 14171



* For Fiscal Year 01/01/2014 to 12/31/2014

* Warrant Date 12/11/2013

Bill No. Sequence No. Page No.

000514 461

1 of 1

MAKE CHECKS PAYABLE TO:

Patricia R Dashnaw, Tax Coll PO Box 306

West Valley, NY 14171

716-942-6016 ext 8

TO PAY IN PERSON

Ashford Community Center 9377 Route 240 West Valley Jan Tu/Th 8-5 W 5-7 Sat 9-11 Feb Tu 8-2 Th 12-5

Mar Tu 8-2 Th 12-5

Grange Paul Hejna Jeanne 196 Bullis Rd

West Seneca, NY 14224

SWIS S/B/L ADDRESS & LEGAL DESCRIPTION & CK DIGIT

29.001-1-4 042200

Address: 9430 Bobseine Rd

Town of: Ashford

West Valley Central School:

NYS Tax & Finance School District Code:

25,400

62.00

40,968

260 - Seasonal res Roll Sect. 1

Parcel Acreage: Account No.

2.83

Bank Code

Estimated State Aid:

CNTY 19,991,024

TOWN 144,476

PROPERTY TAXPAYER'S BILL OF RIGHTS

The Total Assessed Value of this property is:

The Uniform Percentage of Value used to establish assessments in your municipality was:

The assessor estimates the Full Market Value of this property as of July 1, 2012 was:

If you feel your assessment is too high, you have the right to seek a reduction in the future. For further information, please talk to your assessor or go to www.cattco.org/real_property. Please note that the period for filing complaints

on the above assessment has passed.

Value Tax Purpose Full Value Estimate Value Exemption Exemption Tax Purpose Full Value Estimate

PROPERTY TAXES		% Change From	Taxable Assessed Value or Units	Rates per \$1000			
Taxing Purpose	Total Tax Levy	Prior Year		or per Unit	Tax Amount		
County Tax - 2014	1,022,579	5.0	25,400.00	13.406789	340.53		
Medicaid	600,078	-2.0	25,400.00	7.867488	199.83		
Town Tax - 2014	414,872	36.5	25,400.00	5.419489	137.66		
West Valley Fire TOTAL	167,093	0.0	25,400.00	2.094571	53.20		
If 65 or over, and this is your primary residence, you may be							
11 11 1 0 0 01.1	37 . 1 1 0/1						

eligible for a Sr. Citizen exemption. You must apply by 3/1. For more information, call your assessor at 716/942-6016 Town Clerk/Tax Collector Office has been moved to the Front of the building. Please use front door.

Property description(s): 38 05 06

PENALTY SCHEDULE	Penaity/Interest	Amount	Total Due
Due By: 01/31/2014	0.00	731.22	731.22
02/28/2014	7.31	731.22	738.53
03/31/2014	14.62	731.22	745.84

TOTAL TAXES DUE

\$731.22

000514

29.001-1-4

Apply For Third Party Notification By: 11/30/2014

Bill No.

Bank Code

042200

CHECK BOX [] AND RETURN ENTIRE BILL FOR RECEIPT

2014 TOWN & COUNTY TAXES RECEIVER'S STUB

Pay By: 01/31/2014 0.00 731.22 731.22 02/28/2014 7.31 731.22 738.53

TOTAL TAXES DUE 03/31/2014 731.22 745.84 14.62 \$731.22

Grange Paul Heina Jeanne 196 Bullis Rd West Seneca, NY 14224

Town of:

School:

Property Address:

Ashford

West Valley Central

9430 Bobseine Rd



* For Fiscal Year 01/01/2014 to 12/31/2014

* Warrant Date 12/11/2013

Bill No.

000516 462

Sequence No. Page No. 1 of 1

MAKE CHECKS PAYABLE TO:

Patricia R Dashnaw, Tax Coll PO Box 306

West Valley, NY 14171

716-942-6016 ext 8

TO PAY IN PERSON

Ashford Community Center 9377 Route 240 West Valley Jan Tu/Th 8-5 W 5-7 Sat 9-11 Feb Tu 8-2 Th 12-5

Mar Tu 8-2 Th 12-5

Grav Timothy R 8935 US Rte 219 West Valley, NY 14171

SWIS S/B/L ADDRESS & LEGAL DESCRIPTION & CK DIGIT

28.004-2-26.1 042200 Address: 8935 Us Rte 219

Town of: Ashford

West Valley Central School:

NYS Tax & Finance School District Code:

40,400

62.00

65.161

210 - 1 Family Res Roll Sect. 1 7.94

Parcel Acreage: Account No.

Estimated State Aid:

Bank Code

CNTY 19,991,024

TOWN 144,476

PROPERTY TAXPAYER'S BILL OF RIGHTS

The Total Assessed Value of this property is:

Town Clerk/Tax Collector Office has been moved to the

Front of the building. Please use front door.

The Uniform Percentage of Value used to establish assessments in your municipality was:

The assessor estimates the Full Market Value of this property as of July 1, 2012 was:

If you feel your assessment is too high, you have the right to seek a reduction in the future. For further information, please talk to your assessor or go to www.cattco.org/real_property. Please note that the period for filing complaints on the above assessment has passed.

Value Tax Purpose Full Value Estimate Value Exemption Exemption Tax Purpose Full Value Estimate

PROPERTY TAXES	<u>S</u>	m.4.1m. r.	% Change From	Taxable Assessed Value or Units	Rates per \$1000	70° A 4	
Taxing Purpose		Total Tax Levy	Prior Year		<u>or per Unit</u>	Tax Amount	
County Tax - 2014		1,022,579	5.0	40,400.00	13.406789	541.63	
Medicaid		600,078	-2.0	40,400.00	7.867488	317.85	
Town Tax - 2014		414,872	36.5	40,400.00	5.419489	218.95	
West Valley Fire	TOTAL	167,093	0.0	40,400.00	2.094571	84.62	
If 65 or over, and this is your primary residence, you may be							
eligible for a Sr. Citizen exemption. You must apply by 3/1.							
For more information	, call your ass	essor at 716/942-6016					

Property description(s): 44 05 06

PENALTY SCHEDULE	Penaity/Interest	<u>Amount</u>	Total Due
Due By: 01/31/2014	0.00	1,163.05	1,163.05
02/28/2014	11.63	1,163.05	1,174.68
03/31/2014	23.26	1,163.05	1,186.31

TOTAL TAXES DUE

\$1,163.05

Apply For Third Party Notification By: 11/30/2014

8935 Us Rte 219

CHECK BOX [] AND RETURN ENTIRE BILL FOR RECEIPT

2014 TOWN & COUNTY TAXES RECEIVER'S STUB Ashford Town of: School: West Valley Central

Pay By: 01/31/2014 02/28/2014 03/31/2014

0.00 1.163.05 11.63 1,163.05 1,163.05 23.26

1.163.05 1,174.68 1,186.31

Bill No. 000516 042200 28.004-2-26.1

Bank Code

TOTAL TAXES DUE \$1,163.05

Gray Timothy R 8935 US Rte 219 West Valley, NY 14171

Property Address:



* For Fiscal Year 01/01/2014 to 12/31/2014

* Warrant Date 12/11/2013

Bill No. Sequence No.

9.85

000517

Page No.

463 1 of 1

MAKE CHECKS PAYABLE TO:

Patricia R Dashnaw, Tax Coll PO Box 306

West Valley, NY 14171 716-942-6016 ext 8

TO PAY IN PERSON

Ashford Community Center 9377 Route 240 West Valley Jan Tu/Th 8-5 W 5-7 Sat 9-11

Feb Tu 8-2 Th 12-5 Mar Tu 8-2 Th 12-5

Green Green Mary E

9127 Nys Řte 240 West Valley, NY 14171 SWIS S/B/L ADDRESS & LEGAL DESCRIPTION & CK DIGIT

11.003-2-12.5 042200 Address: Nys Rte 240

Town of: Ashford **School:** West Valley Central

NYS Tax & Finance School District Code:

314 - Rural vac<10 Roll Sect. 1

Parcel Acreage:

Account No.

Bank Code

CNTY 19,991,024 **Estimated State Aid:**

9,800

TOWN 144,476

PROPERTY TAXPAYER'S BILL OF RIGHTS

The Total Assessed Value of this property is:

The Uniform Percentage of Value used to establish assessments in your municipality was: 62.00 The assessor estimates the Full Market Value of this property as of July 1, 2012 was: 15,806

If you feel your assessment is too high, you have the right to seek a reduction in the future. For further information, please talk to your assessor or go to www.cattco.org/real_property. Please note that the period for filing complaints

on the above assessment has passed.

Value Tax Purpose Full Value Estimate Value Exemption Exemption Tax Purpose Full Value Estimate

PROPERTY TAXES Taxing Purpose	Total Tax Levy	% Change From <u>Prior Year</u>	Taxable Assessed Value or Units	Rates per \$1000 or per Unit	Tax Amount
County Tax - 2014	1,022,579	5.0	9,800.00	13.406789	131.39
Medicaid	600,078	-2.0	9,800.00	7.867488	77.10
Town Tax - 2014	414,872	36.5	9,800.00	5.419489	53.11
West Valley Fire TOTAL	167,093	0.0	9,800.00	2.094571	20.53
If 65 or over, and this is your prim	ary residence, you may be				
-1:-:1-1- f C C:4:	V 2/1				

eligible for a Sr. Citizen exemption. You must apply by 3/1. For more information, call your assessor at 716/942-6016 Town Clerk/Tax Collector Office has been moved to the Front of the building. Please use front door.

Property description(s): 51 6 6

PENALTY SCHEDULE	Penalty/Interest	Amount	Total Due	TOTAL TAVECDIE
Due By: 01/31/2014	0.00	282.13	282.13	TOTAL TAXES DUE
02/28/2014	2.82	282.13	284.95	
03/31/2014	5.64	282.13	287.77	

\$282.13

000517

Apply For Third Party Notification By: 11/30/2014

Nys Rte 240

CHECK BOX [] AND RETURN ENTIRE BILL FOR RECEIPT

2014 TOWN & COUNTY TAXES RECEIVER'S STUB Ashford Town of: School: West Valley Central

Pay By: 01/31/2014 **Bank Code** 0.00 282.13 282.13 02/28/2014 2.82 282.13 284.95 03/31/2014 282.13 287.77 5.64

TOTAL TAXES DUE \$282.13

042200 11.003-2-12.5

Bill No.

Green Green Mary E 9127 Nys Řte 240 West Valley, NY 14171

Property Address:



* For Fiscal Year 01/01/2014 to 12/31/2014

* Warrant Date 12/11/2013

Bill No. Sequence No.

000519

Page No.

MAKE CHECKS PAYABLE TO:

Patricia R Dashnaw, Tax Coll PO Box 306

West Valley, NY 14171

716-942-6016 ext 8

TO PAY IN PERSON

Ashford Community Center 9377 Route 240 West Valley Jan Tu/Th 8-5 W 5-7 Sat 9-11

Feb Tu 8-2 Th 12-5 Mar Tu 8-2 Th 12-5

Green Emmett B Jr Collins Marge 5943 Cole Rd

West Valley, NY 14171-9757

SWIS S/B/L ADDRESS & LEGAL DESCRIPTION & CK DIGIT

11.003-1-14 042200 Address: 5943 Cole Rd Town of: Ashford Griffith Institute School:

NYS Tax & Finance School District Code:

27,400

62.00

44.194

210 - 1 Family Res Roll Sect. 1 **Parcel Dimensions:** 100.00 X 175.00

Account No.

Estimated State Aid:

Bank Code

CNTY 19,991,024

TOWN 144,476

PROPERTY TAXPAYER'S BILL OF RIGHTS

The Total Assessed Value of this property is:

The Uniform Percentage of Value used to establish assessments in your municipality was: The assessor estimates the Full Market Value of this property as of July 1, 2012 was:

If you feel your assessment is too high, you have the right to seek a reduction in the future. For further information, please talk to your assessor or go to www.cattco.org/real_property. Please note that the period for filing complaints

on the above assessment has passed.

Exemption	Value Tax Purpose	Full Value Estimate	Exemption	Value	Tax Purpose	Full Value Estimate

PROPERTY TAXES <u>Taxing Purpose</u>	Total Tax Levy	% Change From <u>Prior Year</u>	Taxable Assessed Value or Units	Rates per \$1000 or per Unit	Tax Amount
County Tax - 2014	1,022,579	5.0	27,400.00	13.406789	367.35
Medicaid	600,078	-2.0	27,400.00	7.867488	215.57
Town Tax - 2014	414,872	36.5	27,400.00	5.419489	148.49
School Relevy					312.23
West Valley Fire TOTAL	167,093	0.0	27,400.00	2.094571	57.39
If 65 or over, and this is your prim	ary residence, you may be				
eligible for a Sr. Citizen exemption	n. You must apply by 3/1.				
For more information, call your assessor at 716/942-6016					
Town Clerk/Tax Collector Office h	nas been moved to the				
Front of the building. Please use fr	ont door.				

Property description(s): 59 06 06

PENALTY SCHEDULE	Penalty/Interest	Amount	Total Due	TOTAL TAVECDIE
Due By: 01/31/2014	0.00	1,101.03	1,101.03	TOTAL TAXES DUE
02/28/2014	11.01	1,101.03	1,112.04	
03/31/2014	22.02	1,101.03	1,123.05	

\$1,101.03

Apply For Third Party Notification By: 11/30/2014

CHECK BOX [] AND RETURN ENTIRE BILL FOR RECEIPT

Bill No. 000519 2014 TOWN & COUNTY TAXES 042200 RECEIVER'S STUB 11.003-1-14 Ashford Town of: Pay By: 01/31/2014 **Bank Code** 0.00 1.101.03 1.101.03 School: Griffith Institute 02/28/2014 11.01 1,101.03 1,112.04 5943 Cole Rd Property Address: TOTAL TAXES DUE 03/31/2014 22.02 1,101.03 1,123.05 \$1,101.03

Green Emmett B Jr Collins Marge 5943 Cole Rd West Valley, NY 14171-9757



* For Fiscal Year 01/01/2014 to 12/31/2014

* Warrant Date 12/11/2013

Bill No. Sequence No.

000520

Page No.

465 1 of 1

MAKE CHECKS PAYABLE TO:

Patricia R Dashnaw, Tax Coll PO Box 306

West Valley, NY 14171

716-942-6016 ext 8

TO PAY IN PERSON

Ashford Community Center 9377 Route 240 West Valley Jan Tu/Th 8-5 W 5-7 Sat 9-11

Feb Tu 8-2 Th 12-5 Mar Tu 8-2 Th 12-5

Green Robert K Green Diane C 5610 Townline Rd West Valley, NY 14171 SWIS S/B/L ADDRESS & LEGAL DESCRIPTION & CK DIGIT

29.003-1-12 042200

Address: 5610 Town Line Rd

Town of: Ashford

West Valley Central School:

NYS Tax & Finance School District Code:

240 - Rural res Roll Sect. 1

88.80

Parcel Acreage: Account No.

Bank Code

Estimated State Aid:

111.200

179,355

62.00

CNTY 19,991,024

TOWN 144,476

PROPERTY TAXPAYER'S BILL OF RIGHTS The Total Assessed Value of this property is:

The Uniform Percentage of Value used to establish assessments in your municipality was:

The assessor estimates the Full Market Value of this property as of July 1, 2012 was:

If you feel your assessment is too high, you have the right to seek a reduction in the future. For further information, please talk to your assessor or go to www.cattco.org/real_property. Please note that the period for filing complaints

on the above assessment has passed.

Value Tax Purpose Full Value Estimate Value Exemption Exemption Tax Purpose Full Value Estimate

PROPERTY TAXES Taxing Purpose	<u>S</u>	Total Tax Levy	% Change From <u>Prior Year</u>	Taxable Assessed Value or Units	Rates per \$1000 or per Unit	Tax Amount	
County Tax - 2014		1,022,579	5.0	111,200.00	13.406789	1,490.83	
Medicaid		600,078	-2.0	111,200.00	7.867488	874.86	
Town Tax - 2014		414,872	36.5	111,200.00	5.419489	602.65	
West Valley Fire	TOTAL	167,093	0.0	111,200.00	2.094571	232.92	
If 65 or over, and this is your primary residence, you may be							

eligible for a Sr. Citizen exemption. You must apply by 3/1. For more information, call your assessor at 716/942-6016 Town Clerk/Tax Collector Office has been moved to the Front of the building. Please use front door.

Property description(s): 20 05 06

PENALTY SCHEDULE	Penalty/Interest	Amount	Total Due	TOTAL TAXECULE
Due By: 01/31/2014	0.00	3,201.26	3,201.26	TOTAL TAXES DUE
02/28/2014	32.01	3,201.26	3,233.27	
03/31/2014	64.03	3,201.26	3,265.29	

\$3,201.26

000520

\$3,201.26

29.003-1-12

TOTAL TAXES DUE

Bill No.

042200

Bank Code

Apply For Third Party Notification By: 11/30/2014

CHECK BOX [] AND RETURN ENTIRE BILL FOR RECEIPT

2014 TOWN & COUNTY TAXES RECEIVER'S STUB

Pay By: 01/31/2014 0.00 3.201.26 02/28/2014 32.01 3,201.26

3,201,26 3,233.27 03/31/2014 64.03 3,201.26 3,265.29

Green Robert K Green Diane C 5610 Townline Rd West Valley, NY 14171

Town of:

School:

Property Address:

Ashford

West Valley Central

5610 Town Line Rd



* For Fiscal Year 01/01/2014 to 12/31/2014

* Warrant Date 12/11/2013

Bill No. Sequence No.

000521

466

Page No. 1 of 1

MAKE CHECKS PAYABLE TO:

Patricia R Dashnaw, Tax Coll PO Box 306

West Valley, NY 14171

716-942-6016 ext 8

TO PAY IN PERSON

Ashford Community Center 9377 Route 240 West Valley Jan Tu/Th 8-5 W 5-7 Sat 9-11 Feb Tu 8-2 Th 12-5

Mar Tu 8-2 Th 12-5

Greene Brock M Greene Kellee F 5108 Folts Rd Springville, NY 14141

SWIS S/B/L ADDRESS & LEGAL DESCRIPTION & CK DIGIT

11.002-2-2.3 042200 Address: 5108 Folts Rd Town of: Ashford

West Valley Central School:

NYS Tax & Finance School District Code:

210 - 1 Family Res Roll Sect. 1 Parcel Acreage: 4.80

Account No.

Bank Code

CNTY 19,991,024 **Estimated State Aid:**

82,100

62.00

132,419

TOWN 144,476

PROPERTY TAXPAYER'S BILL OF RIGHTS

The Total Assessed Value of this property is: The Uniform Percentage of Value used to establish assessments in your municipality was:

Town Clerk/Tax Collector Office has been moved to the

Front of the building. Please use front door.

The assessor estimates the Full Market Value of this property as of July 1, 2012 was:

If you feel your assessment is too high, you have the right to seek a reduction in the future. For further information, please talk to your assessor or go to www.cattco.org/real_property. Please note that the period for filing complaints on the above assessment has passed.

Value Tax Purpose Full Value Estimate Value Exemption Exemption Tax Purpose Full Value Estimate

PROPERTY TAXE	<u>S</u>		% Change From	Taxable Assessed Value or Units	Rates per \$1000	
Taxing Purpose		Total Tax Levy	Prior Year	Tunusci ingessed value of Cinus	or per Unit	Tax Amount
County Tax - 2014		1,022,579	5.0	82,100.00	13.406789	1,100.70
Medicaid		600,078	-2.0	82,100.00	7.867488	645.92
Town Tax - 2014		414,872	36.5	82,100.00	5.419489	444.94
West Valley Fire	TOTAL	167,093	0.0	82,100.00	2.094571	171.96
If 65 or over, and this is your primary residence, you may be						
eligible for a Sr. Citizen exemption. You must apply by 3/1.						
For more information	n, call your ass	sessor at 716/942-6016				

Property description(s): 39/6/6

enany/interest	Amount	Total Due	
0.00	2,363.52	2,363.52	
23.64	2,363.52	2,387.16	
47.27	2,363.52	2,410.79	
	0.00 23.64	0.00 2,363.52 23.64 2,363.52	23.64 2,363.52 2,387.16

TOTAL TAXES DUE

\$2,363.52

Apply For Third Party Notification By: 11/30/2014

CHECK BOX [] AND RETURN ENTIRE BILL FOR RECEIPT

Bill No. 000521 2014 TOWN & COUNTY TAXES 042200 11.002-2-2.3 RECEIVER'S STUB Ashford Town of: Pay By: 01/31/2014 **Bank Code** 0.00 2,363,52 2,363.52 School: West Valley Central 02/28/2014 23.64 2,363.52 2,387.16 Property Address: 5108 Folts Rd TOTAL TAXES DUE 03/31/2014 47.27 2,363.52 2,410.79 \$2,363.52

Greene Brock M Greene Kellee F 5108 Folts Rd Springville, NY 14141



* For Fiscal Year 01/01/2014 to 12/31/2014

* Warrant Date 12/11/2013

Bill No. Sequence No.

000522

Page No.

467

1 of 1

MAKE CHECKS PAYABLE TO:

Patricia R Dashnaw, Tax Coll PO Box 306

West Valley, NY 14171

716-942-6016 ext 8

TO PAY IN PERSON

Ashford Community Center 9377 Route 240 West Valley Jan Tu/Th 8-5 W 5-7 Sat 9-11 Feb Tu 8-2 Th 12-5

Mar Tu 8-2 Th 12-5

Greene James M Greene Norine A 5351 Riley Rd West Valley, NY 14171

SWIS S/B/L ADDRESS & LEGAL DESCRIPTION & CK DIGIT

20.002-3-3.2 042200 Address: 5351 Riley Rd Town of: Ashford

School: West Valley Central

NYS Tax & Finance School District Code:

125,900

62.00

210 - 1 Family Res Roll Sect. 1

Parcel Acreage:

Account No.

Estimated State Aid:

Bank Code

CNTY 19,991,024

3.30

TOWN 144,476

PROPERTY TAXPAYER'S BILL OF RIGHTS

The Total Assessed Value of this property is:

The Uniform Percentage of Value used to establish assessments in your municipality was:

The assessor estimates the Full Market Value of this property as of July 1, 2012 was:

203.065 If you feel your assessment is too high, you have the right to seek a reduction in the future. For further information, please talk to your assessor or go to www.cattco.org/real_property. Please note that the period for filing complaints

on the above assessment has passed.

Value Tax Purpose Full Value Estimate Value Exemption Exemption Tax Purpose Full Value Estimate Cvet C/t 12,400 COUNTY/TOWN 20,000

PROPERTY TAXES <u>Taxing Purpose</u>	Total Tax Levy	% Change From <u>Prior Year</u>	Taxable Assessed Value or Units	Rates per \$1000 or per Unit	Tax Amount	
County Tax - 2014	1,022,579	5.0	113,500.00	13.406789	1,521.67	
Medicaid	600,078	-2.0	113,500.00	7.867488	892.96	
Town Tax - 2014	414,872	36.5	113,500.00	5.419489	615.11	
West Valley Fire TOTAL	167,093	0.0	125,900.00	2.094571	263.71	
If 65 or over, and this is your primary residence, you may be						
eligible for a Sr. Citizen exemption. You must apply by 3/1.						

Property description(s): 43 06 06 2011 BAR

For more information, call your assessor at 716/942-6016 Town Clerk/Tax Collector Office has been moved to the

Front of the building. Please use front door.

PENALTY SCHEDULE	Penalty/Interest	Amount	Total Due
Due By: 01/31/2014	0.00	3,293.45	3,293.45
02/28/2014	32.93	3,293.45	3,326.38
03/31/2014	65.87	3,293.45	3,359.32

TOTAL TAXES DUE

\$3,293.45

Apply For Third Party Notification By: 11/30/2014

CHECK BOX [] AND RETURN ENTIRE BILL FOR RECEIPT

Bill No. 000522 2014 TOWN & COUNTY TAXES 042200 20.002-3-3.2 RECEIVER'S STUB Ashford Town of: Pay By: 01/31/2014 **Bank Code** 0.00 3.293.45 3,293,45 School: West Valley Central 02/28/2014 32.93 3,293.45 3,326.38 Property Address: 5351 Riley Rd TOTAL TAXES DUE 03/31/2014 65.87 3,293.45 3,359.32 \$3,293.45

Greene James M Greene Norine A 5351 Rilev Rd West Valley, NY 14171



* For Fiscal Year 01/01/2014 to 12/31/2014

* Warrant Date 12/11/2013

Bill No. Sequence No. Page No.

14.63

000523

468 1 of 1

MAKE CHECKS PAYABLE TO: TO PAY IN PERSON

Patricia R Dashnaw, Tax Coll PO Box 306

West Valley, NY 14171

716-942-6016 ext 8

Ashford Community Center 9377 Route 240 West Valley Jan Tu/Th 8-5 W 5-7 Sat 9-11 Feb Tu 8-2 Th 12-5

Mar Tu 8-2 Th 12-5

Griffith Judy Ruth

8993 US Rte 219 West Valley, NY 14171 SWIS S/B/L ADDRESS & LEGAL DESCRIPTION & CK DIGIT

28.004-2-4 042200 Address: Us Rte 219 Town of: Ashford

West Valley Central School:

NYS Tax & Finance School District Code:

270 - Mfg housing Roll Sect. 1

Parcel Acreage:

Account No.

Bank Code

Estimated State Aid:

CNTY 19,991,024

TOWN 144,476

PROPERTY TAXPAYER'S BILL OF RIGHTS

The Total Assessed Value of this property is:

The Uniform Percentage of Value used to establish assessments in your municipality was:

The assessor estimates the Full Market Value of this property as of July 1, 2012 was:

on the above assessment has passed.

For more information, call your assessor at 716/942-6016 Town Clerk/Tax Collector Office has been moved to the

21,600

62.00 34.839

If you feel your assessment is too high, you have the right to seek a reduction in the future. For further information, please talk to your assessor or go to www.cattco.org/real_property. Please note that the period for filing complaints

Value Tax Purpose Full Value Estimate Value Exemption Exemption Tax Purpose Full Value Estimate

PROPERTY TAXES Taxing Purpose	Total Tax Levy	% Change From <u>Prior Year</u>	Taxable Assessed Value or Units	Rates per \$1000 or per Unit	Tax Amount	
County Tax - 2014	1,022,579	5.0	21,600.00	13.406789	289.59	
Medicaid	600,078	-2.0	21,600.00	7.867488	169.94	
Town Tax - 2014	414,872	36.5	21,600.00	5.419489	117.06	
School Relevy					915.04	
West Valley Fire TO	ΓAL 167,093	0.0	21,600.00	2.094571	45.24	
If 65 or over, and this is your primary residence, you may be						
eligible for a Sr. Citizen exemption. You must apply by 3/1.						

Property description(s): 52/53 05 06

Front of the building. Please use front door.

PENALTY SCHEDULE	Penalty/Interest	Amount	Total Due
Due By: 01/31/2014	0.00	1,536.87	1,536.87
02/28/2014	15.37	1,536.87	1,552.24
03/31/2014	30.74	1,536.87	1,567.61

TOTAL TAXES DUE

\$1,536.87

Apply For Third Party Notification By: 11/30/2014

CHECK BOX [] AND RETURN ENTIRE BILL FOR RECEIPT

2014 TOWN & COUNTY TAXES RECEIVER'S STUB

Pay By: 01/31/2014

02/28/2014

03/31/2014

0.00 1,536.87 15.37 1,536.87 30.74 1,536.87 1.536.87 1,552.24 1,567.61

Bill No. 000523 042200 28.004-2-4

Bank Code

TOTAL TAXES DUE

\$1,536.87

Griffith Judy Ruth 8993 US Rte 219 West Valley, NY 14171

Town of:

School:

Property Address:

Ashford

Us Rte 219

West Valley Central



* For Fiscal Year 01/01/2014 to 12/31/2014

* Warrant Date 12/11/2013

Bill No. Sequence No. Page No.

000525

469 1 of 1

MAKE CHECKS PAYABLE TO:

Patricia R Dashnaw, Tax Coll

PO Box 306

West Valley, NY 14171

716-942-6016 ext 8

TO PAY IN PERSON

Ashford Community Center 9377 Route 240 West Valley Jan Tu/Th 8-5 W 5-7 Sat 9-11

Feb Tu 8-2 Th 12-5 Mar Tu 8-2 Th 12-5

Grose James M 4067 Oak Grove Rd

Red Boling Springs, TN 37150

SWIS S/B/L ADDRESS & LEGAL DESCRIPTION & CK DIGIT

20.003-1-17 042200 Address: 9653 Stady Rd Town of: Ashford

School: West Valley Central

NYS Tax & Finance School District Code:

24,400

62.00

270 - Mfg housing Roll Sect. 1

Parcel Acreage:

10.13

Account No.

Estimated State Aid:

Bank Code

CNTY 19,991,024

TOWN 144,476

PROPERTY TAXPAYER'S BILL OF RIGHTS

The Total Assessed Value of this property is:

The Uniform Percentage of Value used to establish assessments in your municipality was:

The assessor estimates the Full Market Value of this property as of July 1, 2012 was:

39.355 If you feel your assessment is too high, you have the right to seek a reduction in the future. For further information, please talk to your assessor or go to www.cattco.org/real_property. Please note that the period for filing complaints

on the above assessment has passed.

Value Tax Purpose Full Value Estimate Value Exemption Exemption Tax Purpose Full Value Estimate

PROPERTY TAXES Taxing Purpose	Total Tax Levy	% Change From <u>Prior Year</u>	Taxable Assessed Value or Units	Rates per \$1000 or per Unit	Tax Amount	
County Tax - 2014	1,022,579	5.0	24,400.00	13.406789	327.13	
Medicaid	600,078	-2.0	24,400.00	7.867488	191.97	
Town Tax - 2014	414,872	36.5	24,400.00	5.419489	132.24	
West Valley Fire TOTAL	167,093	0.0	24,400.00	2.094571	51.11	
If 65 or over, and this is your primary residence, you may be						
eligible for a Sr. Citizen exemption	You must apply by 3/1					

eligible for a Sr. Citizen exemption. You must apply by 3/1. For more information, call your assessor at 716/942-6016 Town Clerk/Tax Collector Office has been moved to the Front of the building. Please use front door.

Property description(s): 31 05 06

PENALTY SCHEDULE		Penalty/Interest	Amount	Total Due
Due By:	01/31/2014	0.00	702.45	702.45
	02/28/2014	7.02	702.45	709.47
	03/31/2014	14.05	702.45	716.50

TOTAL TAXES DUE

\$702.45

000525

20.003-1-17

Apply For Third Party Notification By: 11/30/2014

West Valley Central

9653 Stady Rd

CHECK BOX [] AND RETURN ENTIRE BILL FOR RECEIPT

2014 TOWN & COUNTY TAXES RECEIVER'S STUB Ashford

Pay By: 01/31/2014 Bank Code 0.00 702.45 702.45 02/28/2014 7.02 702.45 709.47 03/31/2014 14.05 702.45 716.50

TOTAL TAXES DUE \$702.45

Bill No.

042200

Grose James M 4067 Oak Grove Rd Red Boling Springs, TN 37150

Town of:

School:

Property Address:



* For Fiscal Year 01/01/2014 to 12/31/2014

* Warrant Date 12/11/2013

Bill No. Sequence No.

000526

470 Page No. 1 of 1

MAKE CHECKS PAYABLE TO:

Patricia R Dashnaw, Tax Coll PO Box 306

West Valley, NY 14171 716-942-6016 ext 8

TO PAY IN PERSON

Mar Tu 8-2 Th 12-5

Ashford Community Center 9377 Route 240 West Valley Jan Tu/Th 8-5 W 5-7 Sat 9-11 Feb Tu 8-2 Th 12-5

Gross Alvin H Gross Marcia L 10741 Edies Rd Springville, NY 14141

SWIS S/B/L ADDRESS & LEGAL DESCRIPTION & CK DIGIT

10.004-1-29.4 042200 Address: 10741 Edies Rd

Town of: Ashford

Griffith Institute School:

NYS Tax & Finance School District Code:

270 - Mfg housing

Roll Sect. 1

Parcel Acreage:

Account No.

Bank Code

33,900

62.00

54,677

CNTY 19,991,024 **Estimated State Aid:**

3.00

TOWN 144,476

PROPERTY TAXPAYER'S BILL OF RIGHTS

The Total Assessed Value of this property is:

The Uniform Percentage of Value used to establish assessments in your municipality was: The assessor estimates the Full Market Value of this property as of July 1, 2012 was:

If you feel your assessment is too high, you have the right to seek a reduction in the future. For further information, please talk to your assessor or go to www.cattco.org/real_property. Please note that the period for filing complaints

on the above assessment has passed.

For more information, call your assessor at 716/942-6016 Town Clerk/Tax Collector Office has been moved to the

Front of the building. Please use front door.

Value Tax Purpose Full Value Estimate Value Exemption Exemption Tax Purpose Full Value Estimate

PROPERTY TAXES <u>Taxing Purpose</u>	Total Tax Levy	% Change From <u>Prior Year</u>	Taxable Assessed Value or Units	Rates per \$1000 or per Unit	Tax Amount	
County Tax - 2014	1,022,579	5.0	33,900.00	13.406789	454.49	
Medicaid	600,078	-2.0	33,900.00	7.867488	266.71	
Town Tax - 2014	414,872	36.5	33,900.00	5.419489	183.72	
West Valley Fire TOTAL	167,093	0.0	33,900.00	2.094571	71.01	
If 65 or over, and this is your primary residence, you may be						
eligible for a Sr. Citizen exemption. You must apply by 3/1.						

Property description(s): 74 06 06

PENALTY SCHEDULE	Penaity/Interest	Amount	<u> 1 otai Due</u>	T
Due By: 01/31/2014	0.00	975.93	975.93	TO
02/28/2014	9.76	975.93	985.69	
03/31/2014	19.52	975.93	995.45	
03/31/2014	19.52	975.93	995.45	

OTAL TAXES DUE

\$975.93

Apply For Third Party Notification By: 11/30/2014

CHECK BOX [] AND RETURN ENTIRE BILL FOR RECEIPT

Bill No. 000526 2014 TOWN & COUNTY TAXES 042200 10.004-1-29.4 RECEIVER'S STUB Ashford Town of: Pay By: 01/31/2014 **Bank Code** 0.00 975.93 975.93 School: Griffith Institute 02/28/2014 9.76 975.93 985.69 Property Address: 10741 Edies Rd TOTAL TAXES DUE 03/31/2014 19.52 975.93 995.45 \$975.93

Gross Alvin H Gross Marcia L 10741 Edies Rd Springville, NY 14141



* For Fiscal Year 01/01/2014 to 12/31/2014

* Warrant Date 12/11/2013

Bill No. Sequence No.

3.60

000527 471

Page No. 1 of 1

MAKE CHECKS PAYABLE TO:

Patricia R Dashnaw, Tax Coll PO Box 306

West Valley, NY 14171 716-942-6016 ext 8

TO PAY IN PERSON

Ashford Community Center 9377 Route 240 West Valley Jan Tu/Th 8-5 W 5-7 Sat 9-11 Feb Tu 8-2 Th 12-5 Mar Tu 8-2 Th 12-5

Gross Cathleen M 6011 Fox Valley Rd

SWIS S/B/L ADDRESS & LEGAL DESCRIPTION & CK DIGIT

20.003-1-18.4 042200

Address: 6011 Fox Valley Rd

Town of: Ashford

School: West Valley Central

NYS Tax & Finance School District Code:

69,200

62.00

111,613

270 - Mfg housing Roll Sect. 1

Parcel Acreage: Account No.

Bank Code

Estimated State Aid:

CNTY 19,991,024

TOWN 144,476

PROPERTY TAXPAYER'S BILL OF RIGHTS

The Total Assessed Value of this property is:

The Uniform Percentage of Value used to establish assessments in your municipality was:

West Valley, NY 14171

The assessor estimates the Full Market Value of this property as of July 1, 2012 was:

If you feel your assessment is too high, you have the right to seek a reduction in the future. For further information, please talk to your assessor or go to www.cattco.org/real_property. Please note that the period for filing complaints

on the above assessment has passed.

Exemption	Value	Tax Purpose	Full Value Estimate	Exemption	Value	Tax Purpose	Full Value Estimate
Exchiption	v aruc	Tux Turpose	I dii value Estillate	Excliption	v aruc	Tax Turpose	Tull value Estillate

PROPERTY TAXES		% Change From	Taxable Assessed Value or Units	Rates per \$1000	
Taxing Purpose	Total Tax Levy	Prior Year		or per Unit	Tax Amount
County Tax - 2014	1,022,579	5.0	69,200.00	13.406789	927.75
Medicaid	600,078	-2.0	69,200.00	7.867488	544.43
Town Tax - 2014	414,872	36.5	69,200.00	5.419489	375.03
School Relevy					2,144.60
West Valley Fire TOTAL	167,093	0.0	69,200.00	2.094571	144.94
If 65 or over, and this is your prin	nary residence, you may be				
eligible for a Sr. Citizen exemption	on. You must apply by 3/1.				
For more information, call your assessor at 716/942-6016					
Town Clerk/Tax Collector Office has been moved to the					
Front of the building. Please use f	front door.				

Property description(s): 39,5,6

PENALTY SCHEDULE	Penalty/Interest	Amount	Total Due	TOTAL TAYED DIE
Due By: 01/31/2014	0.00	4,136.75	4,136.75	TOTAL TAXES DUE
02/28/2014	41.37	4,136.75	4,178.12	
03/31/2014	82.74	4,136.75	4,219.49	

\$4,136.75

Apply For Third Party Notification By: 11/30/2014

CHECK BOX [] AND RETURN ENTIRE BILL FOR RECEIPT

Bill No. 000527 2014 TOWN & COUNTY TAXES 042200 20.003-1-18.4 RECEIVER'S STUB Ashford Town of: Pay By: 01/31/2014 **Bank Code** 0.00 4.136.75 4.136.75 School: West Valley Central 02/28/2014 41.37 4,136.75 4,178.12 Property Address: 6011 Fox Valley Rd TOTAL TAXES DUE 03/31/2014 82.74 4,136.75 4,219.49 \$4,136.75

Gross Cathleen M 6011 Fox Valley Rd West Valley, NY 14171



* For Fiscal Year 01/01/2014 to 12/31/2014

* Warrant Date 12/11/2013

Bill No. Sequence No.

000528

472 Page No. 1 of 1

MAKE CHECKS PAYABLE TO:

Patricia R Dashnaw, Tax Coll PO Box 306

West Valley, NY 14171

716-942-6016 ext 8

TO PAY IN PERSON

Ashford Community Center 9377 Route 240 West Valley Jan Tu/Th 8-5 W 5-7 Sat 9-11

Feb Tu 8-2 Th 12-5 Mar Tu 8-2 Th 12-5

Gross Gretchen S Shaw Craig 585 Lebrun Rd Eggertsville, NY 14226 SWIS S/B/L ADDRESS & LEGAL DESCRIPTION & CK DIGIT

28.004-2-15 042200 Address: Us Rte 219 Town of: Ashford

West Valley Central School:

NYS Tax & Finance School District Code:

314 - Rural vac<10 Roll Sect. 1

4.50

Parcel Acreage: Account No.

Bank Code

CNTY 19,991,024 **Estimated State Aid:**

5,000

62.00

8,065

TOWN 144,476

PROPERTY TAXPAYER'S BILL OF RIGHTS

The Total Assessed Value of this property is:

The Uniform Percentage of Value used to establish assessments in your municipality was: The assessor estimates the Full Market Value of this property as of July 1, 2012 was:

If you feel your assessment is too high, you have the right to seek a reduction in the future. For further information, please talk to your assessor or go to www.cattco.org/real_property. Please note that the period for filing complaints

on the above assessment has passed.

Exemption	Value	Tax Purpose	Full Value Estimate	<u>Exemption</u>	Value	Tax Purpose	Full Value Estimate
-----------	-------	-------------	---------------------	------------------	-------	-------------	---------------------

PROPERTY TAXES Taxing Purpose	<u>Total Tax Levy</u>	% Change From <u>Prior Year</u>	Taxable Assessed Value or Units	Rates per \$1000 or per Unit	Tax Amount		
County Tax - 2014	1,022,579	5.0	5,000.00	13.406789	67.03		
Medicaid	600,078	-2.0	5,000.00	7.867488	39.34		
Town Tax - 2014	414,872	36.5	5,000.00	5.419489	27.10		
West Valley Fire TO	OTAL 167,093	0.0	5,000.00	2.094571	10.47		
If 65 or over, and this is your primary residence, you may be							
eligible for a Sr. Citizen exemption. You must apply by 3/1.							
For more information, call your assessor at 716/942-6016							
Town Clerk/Tax Collector	Office has been moved to the						

Property description(s): 44 05 06

Front of the building. Please use front door.

Penaity/Interest	Amount	<u> 1 otal Due</u>
0.00	143.94	143.94
1.44	143.94	145.38
2.88	143.94	146.82
	0.00 1.44	0.00 143.94 1.44 143.94

TOTAL TAXES DUE

\$143.94

Apply For Third Party Notification By: 11/30/2014

CHECK BOX [] AND RETURN ENTIRE BILL FOR RECEIPT

Bill No. 000528 2014 TOWN & COUNTY TAXES 042200 RECEIVER'S STUB 28.004-2-15 Ashford Town of: Pay By: 01/31/2014 **Bank Code** 0.00 143.94 143.94 School: West Valley Central 02/28/2014 1.44 143.94 145.38 Property Address: Us Rte 219 TOTAL TAXES DUE 03/31/2014 143.94 146.82 2.88 \$143.94

Gross Gretchen S Shaw Craig 585 Lebrun Rd Eggertsville, NY 14226



* For Fiscal Year 01/01/2014 to 12/31/2014

* Warrant Date 12/11/2013

Bill No. Sequence No.

3.94

Page No.

MAKE CHECKS PAYABLE TO:

Patricia R Dashnaw, Tax Coll PO Box 306

West Valley, NY 14171

716-942-6016 ext 8

TO PAY IN PERSON

Ashford Community Center 9377 Route 240 West Valley Jan Tu/Th 8-5 W 5-7 Sat 9-11

Feb Tu 8-2 Th 12-5 Mar Tu 8-2 Th 12-5

Gross Terry L Gross Cathleen M 6011 Fox Valley Rd West Valley, NY 14171 SWIS S/B/L ADDRESS & LEGAL DESCRIPTION & CK DIGIT

20.003-1-18.2 042200

Address: 6010 Fox Valley Rd

Town of: Ashford

School: West Valley Central

NYS Tax & Finance School District Code:

314 - Rural vac<10 Roll Sect. 1

6,600

62.00

10,645

Parcel Acreage:

Estimated State Aid:

Account No.

Bank Code

CNTY 19,991,024

TOWN 144,476

PROPERTY TAXPAYER'S BILL OF RIGHTS

The Total Assessed Value of this property is:

The Uniform Percentage of Value used to establish assessments in your municipality was:

The assessor estimates the Full Market Value of this property as of July 1, 2012 was:

If you feel your assessment is too high, you have the right to seek a reduction in the future. For further information, please talk to your assessor or go to www.cattco.org/real_property. Please note that the period for filing complaints

on the above assessment has passed.

For more information, call your assessor at 716/942-6016 Town Clerk/Tax Collector Office has been moved to the

Value Tax Purpose Full Value Estimate Value Exemption Exemption Tax Purpose Full Value Estimate

PROPERTY TAXES <u>Taxing Purpose</u>	Total Tax Levy	% Change From <u>Prior Year</u>	Taxable Assessed Value or Units	Rates per \$1000 or per Unit	Tax Amount			
County Tax - 2014	1,022,579	5.0	6,600.00	13.406789	88.48			
Medicaid	600,078	-2.0	6,600.00	7.867488	51.93			
Town Tax - 2014	414,872	36.5	6,600.00	5.419489	35.77			
School Relevy					279.59			
West Valley Fire TOTAL	167,093	0.0	6,600.00	2.094571	13.82			
If 65 or over, and this is your primary residence, you may be								
eligible for a Sr. Citizen exemption. You must apply by 3/1.								

Property description(s): 39 05 06

Front of the building. Please use front door.

PENALTY SCHEDULE	Penalty/Interest	Amount	Total Due	TOTAL TAVES DIE
Due By: 01/31/2014	0.00	469.59	469.59	TOTAL TAXES DUE
02/28/2014	4.70	469.59	474.29	
03/31/2014	9.39	469.59	478.98	

\$469.59

\$469.59

Apply For Third Party Notification By: 11/30/2014

CHECK BOX [] AND RETURN ENTIRE BILL FOR RECEIPT

Bill No. 2014 TOWN & COUNTY TAXES 000529 042200 20.003-1-18.2 RECEIVER'S STUB Ashford Town of: Pay By: 01/31/2014 **Bank Code** 0.00 469.59 469.59 School: West Valley Central 02/28/2014 4.70 469.59 474.29 Property Address: 6010 Fox Valley Rd TOTAL TAXES DUE 478.98 03/31/2014 9.39 469.59

Gross Terry L Gross Cathleen M 6011 Fox Valley Rd West Valley, NY 14171



* For Fiscal Year 01/01/2014 to 12/31/2014

* Warrant Date 12/11/2013

Bill No. Sequence No.

Page No.

000531

1 of 1

474

MAKE CHECKS PAYABLE TO:

Patricia R Dashnaw, Tax Coll PO Box 306

West Valley, NY 14171

716-942-6016 ext 8

TO PAY IN PERSON

Ashford Community Center 9377 Route 240 West Valley Jan Tu/Th 8-5 W 5-7 Sat 9-11 Feb Tu 8-2 Th 12-5

Mar Tu 8-2 Th 12-5

Grudzien Henry A 1061 Reserve Rd

Grudzien Shigenko Apt 8

West Seneca, NY 14224

SWIS S/B/L ADDRESS & LEGAL DESCRIPTION & CK DIGIT

19.001-2-14 042200

Address: Us Rte 219 (Off)

Town of: Ashford

School: West Valley Central

NYS Tax & Finance School District Code:

260 - Seasonal res Roll Sect. 1 Parcel Acreage: 5.00

Account No.

Bank Code

CNTY 19,991,024 **Estimated State Aid:** 21.500

62.00

34,677

TOWN 144,476

PROPERTY TAXPAYER'S BILL OF RIGHTS The Total Assessed Value of this property is:

The Uniform Percentage of Value used to establish assessments in your municipality was: The assessor estimates the Full Market Value of this property as of July 1, 2012 was:

If you feel your assessment is too high, you have the right to seek a reduction in the future. For further information, please talk to your assessor or go to www.cattco.org/real_property. Please note that the period for filing complaints on the above assessment has passed.

Value Tax Purpose Full Value Estimate Value Exemption Exemption Tax Purpose Full Value Estimate

PROPERTY TAXES Taxing Purpose		Total Tax Levy	% Change From Prior Year	Taxable Assessed Value or Units	Rates per \$1000 or per Unit	Tax Amount		
Taxing Turpose		Total Tax Ecvy	THUI Tear		or per eme	Tux / tinount		
County Tax - 2014		1,022,579	5.0	21,500.00	13.406789	288.25		
Medicaid		600,078	-2.0	21,500.00	7.867488	169.15		
Town Tax - 2014		414,872	36.5	21,500.00	5.419489	116.52		
West Valley Fire T	ΓΟΤΑL	167,093	0.0	21,500.00	2.094571	45.03		
If 65 or over, and this is your primary residence, you may be								
eligible for a Sr. Citizen exemption. You must apply by 3/1.								
For more information, call your assessor at 716/942-6016								

Property description(s): 10 06 07 NRF

Town Clerk/Tax Collector Office has been moved to the

Front of the building. Please use front door.

PENALTY SCHEDULE	Penalty/Interest	<u>Amount</u>	Total Due
Due By: 01/31/2014	0.00	618.95	618.95
02/28/2014	6.19	618.95	625.14
03/31/2014	12.38	618.95	631.33

TOTAL TAXES DUE

\$618.95

Apply For Third Party Notification By: 11/30/2014

CHECK BOX [] AND RETURN ENTIRE BILL FOR RECEIPT

Bill No. 2014 TOWN & COUNTY TAXES 000531 042200 19.001-2-14 RECEIVER'S STUB Ashford Town of: Pay By: 01/31/2014 Bank Code 0.00 618.95 618.95 School: West Valley Central 02/28/2014 6.19 618.95 625.14 Property Address: Us Rte 219 (Off) TOTAL TAXES DUE 03/31/2014 12.38 618.95 631.33 \$618.95

Grudzien Henry A Grudzien Shigenko Apt 8 1061 Reserve Rd West Seneca, NY 14224



* For Fiscal Year 01/01/2014 to 12/31/2014

* Warrant Date 12/11/2013

Bill No. Sequence No.

000533 475

Page No.

1 of 1

MAKE CHECKS PAYABLE TO:

Patricia R Dashnaw, Tax Coll PO Box 306

West Valley, NY 14171

716-942-6016 ext 8

TO PAY IN PERSON

Ashford Community Center 9377 Route 240 West Valley Jan Tu/Th 8-5 W 5-7 Sat 9-11 Feb Tu 8-2 Th 12-5 Mar Tu 8-2 Th 12-5

Haberer Ronald L Haberer Denise R 5004 Roszyk Hill Rd Machias, NY 14101

SWIS S/B/L ADDRESS & LEGAL DESCRIPTION & CK DIGIT

29.002-1-9.2 042200

Address: 5004 Roszyk Hill Rd

Town of: Ashford

School: West Valley Central

NYS Tax & Finance School District Code:

240 - Rural res Roll Sect. 1

80.77

Parcel Acreage: Account No. 1127

Bank Code

CNTY 19,991,024 **Estimated State Aid:**

101.500

TOWN 144,476

PROPERTY TAXPAYER'S BILL OF RIGHTS The Total Assessed Value of this property is:

The Uniform Percentage of Value used to establish assessments in your municipality was: 62.00 The assessor estimates the Full Market Value of this property as of July 1, 2012 was: 163,710

If you feel your assessment is too high, you have the right to seek a reduction in the future. For further information, please talk to your assessor or go to www.cattco.org/real_property. Please note that the period for filing complaints

on the above assessment has passed. Value Tax Purpose Exemption

Exemption	<u>Value</u> <u>Tax Purpose</u>	Full Value Estimate	<u>Exemption</u>	Value	Tax Purpose	Full Value Estimate

PROPERTY TAXES Taxing Purpose	Total Tax Levy	% Change From <u>Prior Year</u>	Taxable Assessed Value or Units	Rates per \$1000 or per Unit	Tax Amount		
County Tax - 2014	1,022,579	5.0	101,500.00	13.406789	1,360.79		
Medicaid	600,078	-2.0	101,500.00	7.867488	798.55		
Town Tax - 2014	414,872	36.5	101,500.00	5.419489	550.08		
West Valley Fire TOT	TAL 167,093	0.0	101,500.00	2.094571	212.60		
If 65 or over, and this is you	ir primary residence, you may be						
eligible for a Sr. Citizen exemption. You must apply by 3/1.							
For more information, call your assessor at 716/942-6016							
Town Clerk/Tax Collector C	Office has been moved to the						

Property description(s): 05 05 06

Front of the building. Please use front door.

Penaity/Interest	Amount	<u> 1 otal Due</u>	TOTAL
0.00	2,922.02	2,922.02	TOTAL '
29.22	2,922.02	2,951.24	
58.44	2,922.02	2,980.46	
	0.00 29.22	0.00 2,922.02 29.22 2,922.02	0.00 2,922.02 2,922.02 29.22 2,922.02 2,951.24

\$2,922.02

Apply For Third Party Notification By: 11/30/2014

TAXES DUE

CHECK BOX [] AND RETURN ENTIRE BILL FOR RECEIPT

Bill No. 000533 2014 TOWN & COUNTY TAXES 042200 29.002-1-9.2 RECEIVER'S STUB Ashford Town of: **Bank Code** Pay By: 01/31/2014 0.00 2,922.02 2,922.02 School: West Valley Central 02/28/2014 29.22 2,922.02 2,951.24 Property Address: 5004 Roszyk Hill Rd TOTAL TAXES DUE 03/31/2014 58.44 2,922.02 2,980.46 \$2,922.02

Haberer Ronald L Haberer Denise R 5004 Roszyk Hill Rd Machias, NY 14101



* For Fiscal Year 01/01/2014 to 12/31/2014

* Warrant Date 12/11/2013

Bill No. Sequence No.

000534 476

Page No. 1 of 1

MAKE CHECKS PAYABLE TO:

Patricia R Dashnaw, Tax Coll

PO Box 306 West Valley, NY 14171

716-942-6016 ext 8

TO PAY IN PERSON

Ashford Community Center 9377 Route 240 West Valley Jan Tu/Th 8-5 W 5-7 Sat 9-11 Feb Tu 8-2 Th 12-5 Mar Tu 8-2 Th 12-5

Haddad Gregory 11278 NYS Rte 240

SWIS S/B/L ADDRESS & LEGAL DESCRIPTION & CK DIGIT

11.001-1-30.3 042200

Address: 11278 Nys Rte 240

Town of: Ashford School:

Griffith Institute NYS Tax & Finance School District Code:

240 - Rural res Roll Sect. 1

Parcel Acreage: 24.64

94,000

62.00

151.613

Account No. 1377

Bank Code

Estimated State Aid:

CNTY 19,991,024

TOWN 144,476

PROPERTY TAXPAYER'S BILL OF RIGHTS

West Valley, NY 14171

The Total Assessed Value of this property is:

The Uniform Percentage of Value used to establish assessments in your municipality was:

The assessor estimates the Full Market Value of this property as of July 1, 2012 was:

If you feel your assessment is too high, you have the right to seek a reduction in the future. For further information, please talk to your assessor or go to www.cattco.org/real_property. Please note that the period for filing complaints on the above assessment has passed.

Value Tax Purpose Full Value Estimate Value Exemption Exemption Tax Purpose Full Value Estimate

PROPERTY TAXES Taxing Purpose	<u>Total Tax Levy</u>	% Change From <u>Prior Year</u>	Taxable Assessed Value or Units	Rates per \$1000 or per Unit	Tax Amount		
County Tax - 2014	1,022,579	5.0	94,000.00	13.406789	1,260.24		
Medicaid	600,078	-2.0	94,000.00	7.867488	739.54		
Town Tax - 2014	414,872	36.5	94,000.00	5.419489	509.43		
West Valley Fire TOTA	L 167,093	0.0	94,000.00	2.094571	196.89		
If 65 or over, and this is your J	orimary residence, you may be						
eligible for a Sr. Citizen exemption. You must apply by 3/1.							
For more information, call your assessor at 716/942-6016							
Town Clerk/Tax Collector Off	ice has been moved to the						

Property description(s): 60 06 06

Front of the building. Please use front door.

Penaity/Interest	Amount	<u> 1 otai Due</u>
0.00	2,706.10	2,706.10
27.06	2,706.10	2,733.16
54.12	2,706.10	2,760.22
	0.00 27.06	27.06 2,706.10

TOTAL TAXES DUE

\$2,706.10

000534

\$2,706.10

042200 11.001-1-30.3

Bill No.

Bank Code

Apply For Third Party Notification By: 11/30/2014

CHECK BOX [] AND RETURN ENTIRE BILL FOR RECEIPT

2014 TOWN & COUNTY TAXES RECEIVER'S STUB

Pay By: 01/31/2014 0.00 2,706.10 2,706.10 02/28/2014 27.06 2,706.10 2,733.16

TOTAL TAXES DUE 03/31/2014 54.12 2,706.10 2,760.22

Haddad Gregory 11278 NYS Rte 240 West Valley, NY 14171

Town of:

School:

Property Address:

Ashford

Griffith Institute

11278 Nys Rte 240



* For Fiscal Year 01/01/2014 to 12/31/2014

* Warrant Date 12/11/2013

Bill No. Sequence No.

000535

477

Page No. 1 of 1

MAKE CHECKS PAYABLE TO:

TO PAY IN PERSON

Ashford Community Center

Patricia R Dashnaw, Tax Coll PO Box 306

9377 Route 240 West Valley West Valley, NY 14171 Jan Tu/Th 8-5 W 5-7 Sat 9-11 Feb Tu 8-2 Th 12-5 716-942-6016 ext 8 Mar Tu 8-2 Th 12-5

> Haddad Gregory D Haddad Holly PO Box 577 Springville, NY 14141

SWIS S/B/L ADDRESS & LEGAL DESCRIPTION & CK DIGIT

10.003-2-20.2 042200 Address: Miller Rd Town of: Ashford Griffith Institute School:

NYS Tax & Finance School District Code:

105 - Vac farmland Roll Sect. 1 Parcel Acreage: 24.40

18,500

62.00

29,839

Account No.

Bank Code

Estimated State Aid:

CNTY 19,991,024

TOWN 144,476

PROPERTY TAXPAYER'S BILL OF RIGHTS The Total Assessed Value of this property is:

The Uniform Percentage of Value used to establish assessments in your municipality was:

The assessor estimates the Full Market Value of this property as of July 1, 2012 was:

If you feel your assessment is too high, you have the right to seek a reduction in the future. For further information, please talk to your assessor or go to www.cattco.org/real_property. Please note that the period for filing complaints on the above assessment has passed.

Value Tax Purpose Full Value Estimate Value Exemption Exemption Tax Purpose Full Value Estimate

PROPERTY TAXES <u>Taxing Purpose</u>	Total Tax Levy	% Change From <u>Prior Year</u>	Taxable Assessed Value or Units	Rates per \$1000 or per Unit	Tax Amount
County Tax - 2014	1,022,579	5.0	18,500.00	13.406789	248.03
Medicaid	600,078	-2.0	18,500.00	7.867488	145.55
Town Tax - 2014	414,872	36.5	18,500.00	5.419489	100.26
West Valley Fire TOTAL	167,093	0.0	18,500.00	2.094571	38.75
If 65 or over, and this is your prima	ary residence, you may be				
eligible for a Sr. Citizen evemption	You must apply by 3/1				

eligible for a Sr. Citizen exemption. You must apply by 3/1. For more information, call your assessor at 716/942-6016 Town Clerk/Tax Collector Office has been moved to the Front of the building. Please use front door.

MAY BE SUBJECT TO PAYMENT UNDER AG DIST LAW UNTIL 2015

Property description(s): 25 06 07

PENALTY SCHEDULE	Penalty/Interest	Amount	Total Due	TOTAL TAXES DIE
Due By: 01/31/2014	0.00	532.59	532.59	TOTAL TAXES DUE
02/28/2014	5.33	532.59	537.92	
03/31/2014	10.65	532.59	543.24	

\$532.59

Apply For Third Party Notification By: 11/30/2014

CHECK BOX [] AND RETURN ENTIRE BILL FOR RECEIPT

Bill No. 000535 2014 TOWN & COUNTY TAXES 042200 10.003-2-20.2 RECEIVER'S STUB Ashford Town of: Pay By: 01/31/2014 **Bank Code** 0.00 532.59 532.59 School: Griffith Institute 02/28/2014 5.33 532.59 537.92 Property Address: Miller Rd TOTAL TAXES DUE 03/31/2014 10.65 532.59 543.24 \$532.59

Haddad Gregory D Haddad Holly PO Box 577 Springville, NY 14141



* For Fiscal Year 01/01/2014 to 12/31/2014

* Warrant Date 12/11/2013

Bill No. Sequence No.

000536

Page No.

478 1 of 1

MAKE CHECKS PAYABLE TO:

Patricia R Dashnaw, Tax Coll

PO Box 306

West Valley, NY 14171

716-942-6016 ext 8

TO PAY IN PERSON

Ashford Community Center 9377 Route 240 West Valley Jan Tu/Th 8-5 W 5-7 Sat 9-11

Feb Tu 8-2 Th 12-5 Mar Tu 8-2 Th 12-5

Haddad Gregory D Haddad Holly PO Box 577 Springville, NY 14141 SWIS S/B/L ADDRESS & LEGAL DESCRIPTION & CK DIGIT

10.003-2-20.3 042200 Address: Miller Rd Town of: Ashford

Griffith Institute School:

NYS Tax & Finance School District Code:

17,200

322 - Rural vac>10 Roll Sect. 1

20.75

Parcel Acreage: Account No.

Bank Code

Estimated State Aid:

CNTY 19,991,024

TOWN 144,476

PROPERTY TAXPAYER'S BILL OF RIGHTS

The Total Assessed Value of this property is:

The Uniform Percentage of Value used to establish assessments in your municipality was:

The assessor estimates the Full Market Value of this property as of July 1, 2012 was:

62.00 27,742

If you feel your assessment is too high, you have the right to seek a reduction in the future. For further information, please talk to your assessor or go to www.cattco.org/real_property. Please note that the period for filing complaints

on the above assessment has passed.

Value Tax Purpose Full Value Estimate Value Exemption Exemption Tax Purpose Full Value Estimate Ag Dist 6,057 CO/TOWN/SCH 9,769

PROPERTY TAXE	<u>S</u>		% Change From	Taxable Assessed Value or Units	Rates per \$1000	
Taxing Purpose		Total Tax Levy	Prior Year		or per Unit	Tax Amount
County Tax - 2014		1,022,579	5.0	11,143.00	13.406789	149.39
Medicaid		600,078	-2.0	11,143.00	7.867488	87.67
Town Tax - 2014		414,872	36.5	11,143.00	5.419489	60.39
West Valley Fire	TOTAL	167,093	0.0	17,200.00	2.094571	36.03
If 65 or over, and this is your primary residence, you may be						

eligible for a Sr. Citizen exemption. You must apply by 3/1. For more information, call your assessor at 716/942-6016 Town Clerk/Tax Collector Office has been moved to the Front of the building. Please use front door.

MAY BE SUBJECT TO PAYMENT UNDER AG DIST LAW UNTIL 2017

Property description(s): 25-6-7

PENALTY SCHEDULE	Penalty/Interest	Amount	Total Due	TOTAL TAX
Due By: 01/31/2014	0.00	333.48	333.48	TOTAL TAX
02/28/2014	3.33	333.48	336.81	
03/31/2014	6.67	333.48	340.15	

XES DUE

\$333,48

Apply For Third Party Notification By: 11/30/2014

Ashford

Miller Rd

Griffith Institute

CHECK BOX [] AND RETURN ENTIRE BILL FOR RECEIPT

2014 TOWN & COUNTY TAXES RECEIVER'S STUB

Pay By: 01/31/2014 0.00 333.48 333.48 02/28/2014 3.33 333.48 336.81 03/31/2014 333.48 340.15 6.67

042200 10.003-2-20.3 **Bank Code**

TOTAL TAXES DUE

Bill No.

\$333.48

000536

Haddad Gregory D Haddad Hollv PO Box 577 Springville, NY 14141

Town of:

School:



* For Fiscal Year 01/01/2014 to 12/31/2014

* Warrant Date 12/11/2013

Bill No. Sequence No.

000537 479

Page No. 1 of 1

MAKE CHECKS PAYABLE TO:

Patricia R Dashnaw, Tax Coll

PO Box 306

716-942-6016 ext 8

West Valley, NY 14171

TO PAY IN PERSON

Ashford Community Center 9377 Route 240 West Valley Jan Tu/Th 8-5 W 5-7 Sat 9-11

Feb Tu 8-2 Th 12-5 Mar Tu 8-2 Th 12-5

Hagerty John W 10201 Nys Route 240 West Valley, NY 14171 SWIS S/B/L ADDRESS & LEGAL DESCRIPTION & CK DIGIT

20.001-1-17 042200

Address: 10201 Nys Rte 240

Town of: Ashford

School: West Valley Central

NYS Tax & Finance School District Code:

31.700

62.00

51.129

210 - 1 Family Res Roll Sect. 1 **Parcel Dimensions:** 147.00 X 102.00

Account No. 0159

Bank Code

Estimated State Aid:

CNTY 19,991,024

TOWN 144,476

PROPERTY TAXPAYER'S BILL OF RIGHTS

The Total Assessed Value of this property is:

The Uniform Percentage of Value used to establish assessments in your municipality was:

The assessor estimates the Full Market Value of this property as of July 1, 2012 was: If you feel your assessment is too high, you have the right to seek a reduction in the future. For further information, please talk to your assessor or go to www.cattco.org/real_property. Please note that the period for filing complaints

on the above assessment has passed.

Value Tax Purpose Full Value Estimate Value Exemption Exemption Tax Purpose Full Value Estimate

PROPERTY TAXES	<u>S</u>		% Change From	Taxable Assessed Value or Units	Rates per \$1000	
Taxing Purpose		Total Tax Levy	Prior Year		or per Unit	Tax Amount
County Tax - 2014		1,022,579	5.0	31,700.00	13.406789	425.00
Medicaid		600,078	-2.0	31,700.00	7.867488	249.40
Town Tax - 2014		414,872	36.5	31,700.00	5.419489	171.80
West Valley Fire	TOTAL	167,093	0.0	31,700.00	2.094571	66.40
If 65 or over, and this is your primary residence, you may be						
eligible for a Sr. Citizen exemption. You must apply by 3/1.						

For more information, call your assessor at 716/942-6016 Town Clerk/Tax Collector Office has been moved to the Front of the building. Please use front door.

Property description(s): 49 06 06

PENALTY SCHEDULE	Penalty/Interest	Amount	Total Due	TOTAL
Due By: 01/31/2014	0.00	912.60	912.60	TOTAL
02/28/2014	9.13	912.60	921.73	
03/31/2014	18.25	912.60	930.85	

TAXES DUE \$912.60

000537

\$912.60

20.001-1-17

Apply For Third Party Notification By: 11/30/2014

CHECK BOX [] AND RETURN ENTIRE BILL FOR RECEIPT

Bill No. 2014 TOWN & COUNTY TAXES 042200 RECEIVER'S STUB Ashford Town of: Pay By: 01/31/2014 Bank Code 0.00 912.60 912.60 School: West Valley Central Property Address: 10201 Nys Rte 240

02/28/2014 9.13 912.60 921.73 TOTAL TAXES DUE 03/31/2014 18.25 912.60 930.85

Hagerty John W 10201 Nys Route 240 West Valley, NY 14171



* For Fiscal Year 01/01/2014 to 12/31/2014

* Warrant Date 12/11/2013

Bill No. Sequence No.

2.20

000539

Page No. 1 of 1

480

MAKE CHECKS PAYABLE TO:

Patricia R Dashnaw, Tax Coll

West Valley, NY 14171

PO Box 306

716-942-6016 ext 8

TO PAY IN PERSON

Ashford Community Center 9377 Route 240 West Valley Jan Tu/Th 8-5 W 5-7 Sat 9-11

Feb Tu 8-2 Th 12-5 Mar Tu 8-2 Th 12-5

Haley James M Haley Jane F PO Box 265

Springville, NY 14141-0265

SWIS S/B/L ADDRESS & LEGAL DESCRIPTION & CK DIGIT

042200 11.003-1-15.2 Address: 5931 Cole Rd Town of: Ashford Griffith Institute School:

NYS Tax & Finance School District Code:

55,200

62.00

89.032

210 - 1 Family Res Roll Sect. 1

Parcel Acreage: Account No.

Bank Code

Estimated State Aid:

CNTY 19,991,024

TOWN 144,476

PROPERTY TAXPAYER'S BILL OF RIGHTS

The Total Assessed Value of this property is:

The Uniform Percentage of Value used to establish assessments in your municipality was: The assessor estimates the Full Market Value of this property as of July 1, 2012 was:

If you feel your assessment is too high, you have the right to seek a reduction in the future. For further information, please talk to your assessor or go to www.cattco.org/real_property. Please note that the period for filing complaints

on the above assessment has passed.

Value Tax Purpose Full Value Estimate Value Exemption Exemption Tax Purpose Full Value Estimate

PROPERTY TAXE <u>Taxing Purpose</u>	<u>S</u>	Total Tax Levy	% Change From <u>Prior Year</u>	Taxable Assessed Value or Units	Rates per \$1000 or per Unit	Tax Amount
County Tax - 2014		1,022,579	5.0	55,200.00	13.406789	740.05
Medicaid		600,078	-2.0	55,200.00	7.867488	434.29
Town Tax - 2014		414,872	36.5	55,200.00	5.419489	299.16
School Relevy						1,298.61
West Valley Fire	TOTAL	167,093	0.0	55,200.00	2.094571	115.62
If 65 or over, and this	s is your prima	ry residence, you may be				

eligible for a Sr. Citizen exemption. You must apply by 3/1. For more information, call your assessor at 716/942-6016 Town Clerk/Tax Collector Office has been moved to the

Front of the building. Please use front door.

Taxes from one or more prior levies remain due and owing as of 12/10/12. For payment information contact the County Treasurers Office at 716/701-3296 or 716/938-2290.

Property description(s): 59 06 06

PENALTY SCHEDULE	Penalty/Interest	<u>Amount</u>	Total Due
Due By: 01/31/2014	0.00	2,887.73	2,887.73
02/28/2014	28.88	2,887.73	2,916.61
03/31/2014	57.75	2,887.73	2,945.48

TOTAL TAXES DUE

\$2,887.73

000539

Apply For Third Party Notification By: 11/30/2014

Griffith Institute

5931 Cole Rd

CHECK BOX [] AND RETURN ENTIRE BILL FOR RECEIPT

2014 TOWN & COUNTY TAXES RECEIVER'S STUB Ashford Town of:

Pay By: 01/31/2014 0.00 2.887.73 2.887.73 02/28/2014 28.88 2,887.73 2,916.61 03/31/2014 57.75 2,945.48 2.887.73

TOTAL TAXES DUE \$2,887.73

042200 11.003-1-15.2

** Prior Taxes Due **

Bill No.

Bank Code

Haley James M Haley Jane F PO Box 265 Springville, NY 14141-0265

School:



* For Fiscal Year 01/01/2014 to 12/31/2014

* Warrant Date 12/11/2013

Bill No. Sequence No.

000540 481

Page No.

1 of 1

MAKE CHECKS PAYABLE TO:

Patricia R Dashnaw, Tax Coll PO Box 306

West Valley, NY 14171

716-942-6016 ext 8

TO PAY IN PERSON

Ashford Community Center 9377 Route 240 West Valley Jan Tu/Th 8-5 W 5-7 Sat 9-11 Feb Tu 8-2 Th 12-5

Mar Tu 8-2 Th 12-5

Hall Doris 9603 Stady Rd West Valley, NY 14171

SWIS S/B/L ADDRESS & LEGAL DESCRIPTION & CK DIGIT

29.001-1-5.4 042200 Address: 9603 Stady Rd Town of: Ashford

School: West Valley Central

NYS Tax & Finance School District Code:

32,200

62.00

51.935

270 - Mfg housing Roll Sect. 1

10.95

Parcel Acreage:

Account No.

Bank Code

Estimated State Aid:

CNTY 19,991,024

TOWN 144,476

PROPERTY TAXPAYER'S BILL OF RIGHTS

The Total Assessed Value of this property is:

Town Clerk/Tax Collector Office has been moved to the

Front of the building. Please use front door.

The Uniform Percentage of Value used to establish assessments in your municipality was: The assessor estimates the Full Market Value of this property as of July 1, 2012 was:

If you feel your assessment is too high, you have the right to seek a reduction in the future. For further information, please talk to your assessor or go to www.cattco.org/real_property. Please note that the period for filing complaints on the above assessment has passed.

Value Tax Purpose Full Value Estimate Value Exemption Exemption Tax Purpose Full Value Estimate 4,830 COUNTY/TOWN Wvet C/t 7,790

PROPERTY TAXES <u>Taxing Purpose</u>	Total Tax Levy	% Change From <u>Prior Year</u>	Taxable Assessed Value or Units	Rates per \$1000 or per Unit	Tax Amount	
County Tax - 2014	1,022,579	5.0	27,370.00	13.406789	366.94	
Medicaid	600,078	-2.0	27,370.00	7.867488	215.33	
Town Tax - 2014	414,872	36.5	27,370.00	5.419489	148.33	
West Valley Fire TOTAL	167,093	0.0	32,200.00	2.094571	67.45	
If 65 or over, and this is your primary residence, you may be						
eligible for a Sr. Citizen exemption. You must apply by 3/1.						
For more information, call your	assessor at 716/942-6016					

Property description(s): 31 05 06

PENALTY SCHEDULE	Penalty/Interest	Amount	Total Due	
Due By: 01/31/2014	0.00	798.05	798.05	
02/28/2014	7.98	798.05	806.03	
03/31/2014	15.96	798.05	814.01	

TOTAL TAXES DUE

\$798.05

Apply For Third Party Notification By: 11/30/2014

CHECK BOX [] AND RETURN ENTIRE BILL FOR RECEIPT

Bill No. 2014 TOWN & COUNTY TAXES 000540 042200 29.001-1-5.4 RECEIVER'S STUB Ashford Town of: Pay By: 01/31/2014 **Bank Code** 0.00 798.05 798.05 School: West Valley Central 02/28/2014 7.98 798.05 806.03 Property Address: 9603 Stady Rd TOTAL TAXES DUE 03/31/2014 15.96 798.05 814.01 \$798.05

Hall Doris 9603 Stady Rd West Valley, NY 14171



* For Fiscal Year 01/01/2014 to 12/31/2014

* Warrant Date 12/11/2013

Bill No. Sequence No.

000541 482

Page No. 1 of 1

SWIS S/B/L ADDRESS & LEGAL DESCRIPTION & CK DIGIT

MAKE CHECKS PAYABLE TO:

Patricia R Dashnaw, Tax Coll PO Box 306

West Valley, NY 14171

716-942-6016 ext 8

TO PAY IN PERSON

Ashford Community Center 9377 Route 240 West Valley Jan Tu/Th 8-5 W 5-7 Sat 9-11

Feb Tu 8-2 Th 12-5 Mar Tu 8-2 Th 12-5

Hall Gerald W Hall Sarah M 5109 W Shorewood Dr Dunkirk, NY 14048

11.001-1-24.4 042200

Address: Beech Tree Rd Town of:

Ashford Griffith Institute School:

NYS Tax & Finance School District Code:

19,300

62.00

31.129

322 - Rural vac>10 Roll Sect. 1

Parcel Acreage: 32.50

Account No.

Bank Code

Estimated State Aid:

CNTY 19,991,024

TOWN 144,476

PROPERTY TAXPAYER'S BILL OF RIGHTS

The Total Assessed Value of this property is:

The Uniform Percentage of Value used to establish assessments in your municipality was: The assessor estimates the Full Market Value of this property as of July 1, 2012 was:

If you feel your assessment is too high, you have the right to seek a reduction in the future. For further information, please talk to your assessor or go to www.cattco.org/real_property. Please note that the period for filing complaints

on the above assessment has passed.

Value Tax Purpose Full Value Estimate Value Exemption Exemption Tax Purpose Full Value Estimate

PROPERTY TAXES	<u>S</u>		% Change From	Taxable Assessed Value or Units	Rates per \$1000	
Taxing Purpose		Total Tax Levy	Prior Year		or per Unit	Tax Amount
County Tax - 2014		1,022,579	5.0	19,300.00	13.406789	258.75
Medicaid		600,078	-2.0	19,300.00	7.867488	151.84
Town Tax - 2014		414,872	36.5	19,300.00	5.419489	104.60
West Valley Fire	TOTAL	167,093	0.0	19,300.00	2.094571	40.43
If 65 or over, and this is your primary residence, you may be						
eligible for a Sr. Citizen exemption. You must apply by 3/1.						

For more information, call your assessor at 716/942-6016 Town Clerk/Tax Collector Office has been moved to the Front of the building. Please use front door.

Property description(s): 53-54-6-6

PENALTY SCHEDULE	Penalty/Interest	Amount	Total Due	
Due By: 01/31/2014	0.00	555.62	555.62	
02/28/2014	5.56	555.62	561.18	
03/31/2014	11.11	555.62	566.73	

TOTAL TAXES DUE

\$555.62

000541

\$555.62

042200 11.001-1-24.4

TOTAL TAXES DUE

Bill No.

Bank Code

Apply For Third Party Notification By: 11/30/2014

Griffith Institute

Beech Tree Rd

CHECK BOX [] AND RETURN ENTIRE BILL FOR RECEIPT

2014 TOWN & COUNTY TAXES RECEIVER'S STUB Ashford Town of:

Pay By: 01/31/2014 0.00 555.62 555.62 02/28/2014 5.56 555.62 561.18 03/31/2014 11.11 555.62 566.73

Hall Gerald W Hall Sarah M 5109 W Shorewood Dr Dunkirk, NY 14048

School:



* For Fiscal Year 01/01/2014 to 12/31/2014

* Warrant Date 12/11/2013

Bill No. Sequence No. Page No.

1.14

000542

1 of 1

483

MAKE CHECKS PAYABLE TO:

Patricia R Dashnaw, Tax Coll PO Box 306

West Valley, NY 14171 716-942-6016 ext 8

TO PAY IN PERSON

Ashford Community Center 9377 Route 240 West Valley Jan Tu/Th 8-5 W 5-7 Sat 9-11 Feb Tu 8-2 Th 12-5 Mar Tu 8-2 Th 12-5

Hall Richard Hall Patricia 10454 Rte 219 Springville, NY 14141

SWIS S/B/L ADDRESS & LEGAL DESCRIPTION & CK DIGIT

19.001-2-8 042200

Address: 10454 Us Rte 219

Town of: Ashford

Griffith Institute School:

NYS Tax & Finance School District Code:

76,200

62.00

122,903

210 - 1 Family Res Roll Sect. 1

Parcel Acreage: Account No.

Estimated State Aid:

Bank Code

CNTY 19,991,024

TOWN 144,476

PROPERTY TAXPAYER'S BILL OF RIGHTS

The Total Assessed Value of this property is:

Town Clerk/Tax Collector Office has been moved to the

Front of the building. Please use front door.

The Uniform Percentage of Value used to establish assessments in your municipality was:

The assessor estimates the Full Market Value of this property as of July 1, 2012 was:

If you feel your assessment is too high, you have the right to seek a reduction in the future. For further information, please talk to your assessor or go to www.cattco.org/real_property. Please note that the period for filing complaints on the above assessment has passed.

Value Tax Purpose Full Value Estimate Value Exemption Exemption Tax Purpose Full Value Estimate

PROPERTY TAXES		% Change From	Taxable Assessed Value or Units	Rates per \$1000		
Taxing Purpose	Total Tax Levy	Prior Year	Tunus Tabbesseu Vunue of Chins	or per Unit	Tax Amount	
County Tax - 2014	1,022,579	5.0	76,200.00	13.406789	1,021.60	
Medicaid	600,078	-2.0	76,200.00	7.867488	599.50	
Town Tax - 2014	414,872	36.5	76,200.00	5.419489	412.97	
West Valley Fire TOTAL	167,093	0.0	76,200.00	2.094571	159.61	
If 65 or over, and this is your primary residence, you may be						
eligible for a Sr. Citizen exemption. You must apply by 3/1.						
For more information, call your assessor at 716/942-6016						

Property description(s): 25 06 07

PENALTY SCHE	DULE <u>Penalty/Interes</u>	<u>st Amount</u>	Total Due
Due By: 01/31/201	4 0.00	2,193.68	2,193.68
02/28/201	4 21.94	2,193.68	2,215.62
03/31/201	4 43.87	2,193.68	2,237.55

TOTAL TAXES DUE

\$2,193.68

000542

19.001-2-8

Apply For Third Party Notification By: 11/30/2014

10454 Us Rte 219

CHECK BOX [] AND RETURN ENTIRE BILL FOR RECEIPT

2014 TOWN & COUNTY TAXES RECEIVER'S STUB Ashford Town of: Pay By: 01/31/2014 0.00 School: Griffith Institute Property Address:

2.193.68 2.193.68 02/28/2014 21.94 2,193.68 2,215.62 03/31/2014 2,193.68 2,237.55 43.87

TOTAL TAXES DUE \$2,193.68

Bill No.

Bank Code

042200

Hall Richard Hall Patricia 10454 Rte 219 Springville, NY 14141



* For Fiscal Year 01/01/2014 to 12/31/2014

* Warrant Date 12/11/2013

Bill No. Sequence No.

000543 484

Roll Sect. 1

1 of 1

Page No.

2.00

MAKE CHECKS PAYABLE TO:

Patricia R Dashnaw, Tax Coll PO Box 306

West Valley, NY 14171

716-942-6016 ext 8

TO PAY IN PERSON

Ashford Community Center 9377 Route 240 West Valley Jan Tu/Th 8-5 W 5-7 Sat 9-11 Feb Tu 8-2 Th 12-5

Mar Tu 8-2 Th 12-5

Hallett James Hallett Elaine 6688 Cross Rd Springville, NY 14141

SWIS S/B/L ADDRESS & LEGAL DESCRIPTION & CK DIGIT

19.002-1-13.4 042200 Address: 6712 Cross Rd Town of: Ashford Griffith Institute School:

NYS Tax & Finance School District Code:

270 - Mfg housing

58,000

62.00

93.548

Parcel Acreage: Account No. 1618

Bank Code

Estimated State Aid:

CNTY 19,991,024

TOWN 144,476

PROPERTY TAXPAYER'S BILL OF RIGHTS

The Total Assessed Value of this property is:

The Uniform Percentage of Value used to establish assessments in your municipality was: The assessor estimates the Full Market Value of this property as of July 1, 2012 was:

If you feel your assessment is too high, you have the right to seek a reduction in the future. For further information, please talk to your assessor or go to www.cattco.org/real_property. Please note that the period for filing complaints

on the above assessment has passed.

Value Tax Purpose Full Value Estimate Value Exemption Exemption Tax Purpose Full Value Estimate

PROPERTY TAXES <u>Taxing Purpose</u>	Total Tax Levy	% Change From <u>Prior Year</u>	Taxable Assessed Value or Units	Rates per \$1000 or per Unit	Tax Amount
County Tax - 2014	1,022,579	5.0	58,000.00	13.406789	777.59
Medicaid	600,078	-2.0	58,000.00	7.867488	456.31
Town Tax - 2014	414,872	36.5	58,000.00	5.419489	314.33
West Valley Fire TOTAL	167,093	0.0	58,000.00	2.094571	121.49
If 65 or over, and this is your primar	ry residence, you may be				
1' '11 C C C'.'	37 4 1 1 2/1				

eligible for a Sr. Citizen exemption. You must apply by 3/1. For more information, call your assessor at 716/942-6016 Town Clerk/Tax Collector Office has been moved to the Front of the building. Please use front door.

Property description(s): 72,73-6-7

PENALTY	SCHEDULE	Penaity/Interest	<u>Amount</u>	Total Due
Due By: 0	1/31/2014	0.00	1,669.72	1,669.72
0	2/28/2014	16.70	1,669.72	1,686.42
0	03/31/2014	33.39	1,669.72	1,703.11

TOTAL TAXES DUE

\$1,669.72

Apply For Third Party Notification By: 11/30/2014

CHECK BOX [] AND RETURN ENTIRE BILL FOR RECEIPT

2014 TOWN & COUNTY TAXES RECEIVER'S STUB

Pay By: 01/31/2014 0.00 1,669,72 02/28/2014 16.70 1,669.72

Bank Code 1,669.72 1,686.42 03/31/2014 33.39 1,669.72 1,703.11

TOTAL TAXES DUE

042200 19.002-1-13.4

Bill No.

\$1,669.72

000543

Hallett James Hallett Elaine 6688 Cross Rd Springville, NY 14141

Town of:

School:

Property Address:

Ashford

Griffith Institute

6712 Cross Rd



* For Fiscal Year 01/01/2014 to 12/31/2014

* Warrant Date 12/11/2013

Bill No. Sequence No.

Page No.

000544

1 of 1

485

MAKE CHECKS PAYABLE TO:

Patricia R Dashnaw, Tax Coll PO Box 306

716-942-6016 ext 8

West Valley, NY 14171

TO PAY IN PERSON

Ashford Community Center 9377 Route 240 West Valley Jan Tu/Th 8-5 W 5-7 Sat 9-11 Feb Tu 8-2 Th 12-5 Mar Tu 8-2 Th 12-5

Hallett James S Hallett Elaine M 6688 Cross Rd Springville, NY 14141

SWIS S/B/L ADDRESS & LEGAL DESCRIPTION & CK DIGIT

19.002-1-13.3 042200 Address: Cross Rd Town of: Ashford

Griffith Institute School:

NYS Tax & Finance School District Code:

314 - Rural vac<10 Roll Sect. 1

Parcel Acreage: 2.00 Account No.

Bank Code

CNTY 19,991,024 **Estimated State Aid:** 5,900

62.00

9.516

TOWN 144,476

PROPERTY TAXPAYER'S BILL OF RIGHTS

The Total Assessed Value of this property is:

The Uniform Percentage of Value used to establish assessments in your municipality was: The assessor estimates the Full Market Value of this property as of July 1, 2012 was:

If you feel your assessment is too high, you have the right to seek a reduction in the future. For further information, please talk to your assessor or go to www.cattco.org/real_property. Please note that the period for filing complaints on the above assessment has passed.

Value Tax Purpose Full Value Estimate Value Exemption Exemption Tax Purpose Full Value Estimate

PROPERTY TAXES Taxing Purpose	<u> </u>	Total Tax Levy	% Change From <u>Prior Year</u>	Taxable Assessed Value or Units	Rates per \$1000 or per Unit	Tax Amount
County Tax - 2014		1,022,579	5.0	5,900.00	13.406789	79.10
Medicaid		600,078	-2.0	5,900.00	7.867488	46.42
Town Tax - 2014		414,872	36.5	5,900.00	5.419489	31.97
West Valley Fire	TOTAL	167,093	0.0	5,900.00	2.094571	12.36
If 65 or over, and this is your primary residence, you may be						
eligible for a Sr. Citizen exemption. You must apply by 3/1.						
For more information, call your assessor at 716/942-6016						

Property description(s): 72/73 06 07

Front of the building. Please use front door.

Town Clerk/Tax Collector Office has been moved to the

PENALTY SCHEDULE	Penalty/Interest	Amount	Total Due	TOTAL TAVECDIE
Due By: 01/31/2014	0.00	169.85	169.85	TOTAL TAXES DUE
02/28/2014	1.70	169.85	171.55	
03/31/2014	3.40	169.85	173.25	

\$169.85

Apply For Third Party Notification By: 11/30/2014

CHECK BOX [] AND RETURN ENTIRE BILL FOR RECEIPT

Bill No. 000544 2014 TOWN & COUNTY TAXES 042200 19.002-1-13.3 RECEIVER'S STUB Ashford Town of: Pay By: 01/31/2014 **Bank Code** 0.00 169.85 169.85 School: Griffith Institute 02/28/2014 1.70 169.85 171.55 Property Address: TOTAL TAXES DUE Cross Rd 03/31/2014 3.40 169.85 173.25 \$169.85

Hallett James S Hallett Elaine M 6688 Cross Rd Springville, NY 14141



* For Fiscal Year 01/01/2014 to 12/31/2014

* Warrant Date 12/11/2013

Bill No. Sequence No.

000545

Page No.

486 1 of 1

MAKE CHECKS PAYABLE TO:

Patricia R Dashnaw, Tax Coll PO Box 306

West Valley, NY 14171

716-942-6016 ext 8

TO PAY IN PERSON

Ashford Community Center 9377 Route 240 West Valley Jan Tu/Th 8-5 W 5-7 Sat 9-11

Feb Tu 8-2 Th 12-5 Mar Tu 8-2 Th 12-5

Hallett James S Hallett Elaine M 6688 Cross Rd Springville, NY 14141 SWIS S/B/L ADDRESS & LEGAL DESCRIPTION & CK DIGIT

19.002-1-13.5 042200 Address: 6688 Cross Rd Town of: Ashford

Griffith Institute School:

NYS Tax & Finance School District Code:

93,300

62.00

150,484

210 - 1 Family Res Roll Sect. 1 5.50

Parcel Acreage: Account No.

Bank Code

Estimated State Aid:

CNTY 19,991,024

TOWN 144,476

PROPERTY TAXPAYER'S BILL OF RIGHTS

The Total Assessed Value of this property is:

The Uniform Percentage of Value used to establish assessments in your municipality was: The assessor estimates the Full Market Value of this property as of July 1, 2012 was:

If you feel your assessment is too high, you have the right to seek a reduction in the future. For further information, please talk to your assessor or go to www.cattco.org/real_property. Please note that the period for filing complaints on the above assessment has passed.

Value Tax Purpose Full Value Estimate Value Exemption Exemption Tax Purpose Full Value Estimate Wvet C/t 7,440 COUNTY/TOWN 12,000

PROPERTY TAXES		% Change From	Taxable Assessed Value or Units	Rates per \$1000	
Taxing Purpose	Total Tax Levy	Prior Year		or per Unit	Tax Amount
County Tax - 2014	1,022,579	5.0	85,860.00	13.406789	1,151.11
Medicaid	600,078	-2.0	85,860.00	7.867488	675.50
Town Tax - 2014	414,872	36.5	85,860.00	5.419489	465.32
West Valley Fire TOTAL	167,093	0.0	93,300.00	2.094571	195.42
If 65 or over, and this is your prima	ry residence, you may be				
eligible for a Sr. Citizen exemption	You must apply by 3/1.				

For more information, call your assessor at 716/942-6016 Town Clerk/Tax Collector Office has been moved to the Front of the building. Please use front door.

Property description(s): 72,73-6-7

Penalty/Interest	<u>Amount</u>	Total Due
0.00	2,487.35	2,487.35
24.87	2,487.35	2,512.22
49.75	2,487.35	2,537.10
	0.00 24.87	0.00 2,487.35 24.87 2,487.35

TOTAL TAXES DUE

49.75

\$2,487.35

000545

\$2,487.35

Apply For Third Party Notification By: 11/30/2014

2,537.10

CHECK BOX [] AND RETURN ENTIRE BILL FOR RECEIPT

Bill No. 2014 TOWN & COUNTY TAXES 042200 19.002-1-13.5 RECEIVER'S STUB Ashford Town of: Pay By: 01/31/2014 **Bank Code** 0.00 2,487,35 2,487.35 School: Griffith Institute 02/28/2014 24.87 2,487.35 2,512.22 Property Address: 6688 Cross Rd TOTAL TAXES DUE

03/31/2014

Hallett James S Hallett Elaine M 6688 Cross Rd Springville, NY 14141



2,487.35

* For Fiscal Year 01/01/2014 to 12/31/2014

* Warrant Date 12/11/2013

Bill No. Sequence No. Page No.

4.55

000546

487 1 of 1

TO PAY IN PERSON

MAKE CHECKS PAYABLE TO:

PO Box 306

West Valley, NY 14171

716-942-6016 ext 8

Patricia R Dashnaw, Tax Coll

Ashford Community Center 9377 Route 240 West Valley Jan Tu/Th 8-5 W 5-7 Sat 9-11 Feb Tu 8-2 Th 12-5

Mar Tu 8-2 Th 12-5

Hamblin Steven Michael Hamblin Linda J 10492 Rte 240

West Valley, NY 14171-9712

SWIS S/B/L ADDRESS & LEGAL DESCRIPTION & CK DIGIT

11.003-2-11 042200

Address: 10492 Nys Rte 240

Town of: Ashford

School: West Valley Central

NYS Tax & Finance School District Code:

71.500

62.00

115,323

230 - 3 Family Res Roll Sect. 1

Parcel Acreage: Account No.

Bank Code

Estimated State Aid:

CNTY 19,991,024 TOWN 144,476

PROPERTY TAXPAYER'S BILL OF RIGHTS

The Total Assessed Value of this property is:

The Uniform Percentage of Value used to establish assessments in your municipality was: The assessor estimates the Full Market Value of this property as of July 1, 2012 was:

If you feel your assessment is too high, you have the right to seek a reduction in the future. For further information, please talk to your assessor or go to www.cattco.org/real_property. Please note that the period for filing complaints

on the above assessment has passed.

Town Clerk/Tax Collector Office has been moved to the

Front of the building. Please use front door.

Exemption	<u>Value</u>	Tax Purpose	Full Value Estimate	Exemption	Value	Tax Purpose	Full Value Estimate
------------------	--------------	-------------	---------------------	------------------	-------	-------------	---------------------

PROPERTY TAXES Taxing Purpose	Total Tax Levy	% Change From <u>Prior Year</u>	Taxable Assessed Value or Units	Rates per \$1000 or per Unit	Tax Amount	
County Tax - 2014	1,022,579	5.0	71,500.00	13.406789	958.59	
Medicaid	600,078	-2.0	71,500.00	7.867488	562.53	
Town Tax - 2014	414,872	36.5	71,500.00	5.419489	387.49	
West Valley Fire TOTAL	167,093	0.0	71,500.00	2.094571	149.76	
If 65 or over, and this is your primary residence, you may be						
eligible for a Sr. Citizen exemption	on. You must apply by 3/1.					
For more information, call your assessor at 716/942-6016						

Property description(s): 51 06 06

PENALTY SCHEDULE	Penalty/Interest	Amount	Total Due	TOTAL TAXES DIE
Due By: 01/31/2014	0.00	2,058.37	2,058.37	TOTAL TAXES DUE
02/28/2014	20.58	2,058.37	2,078.95	
03/31/2014	41.17	2,058.37	2,099.54	

\$2,058.37

Apply For Third Party Notification By: 11/30/2014

CHECK BOX [] AND RETURN ENTIRE BILL FOR RECEIPT

Bill No. 000546 2014 TOWN & COUNTY TAXES 042200 RECEIVER'S STUB 11.003-2-11 Ashford Town of: Pay By: 01/31/2014 **Bank Code** 0.00 2.058.37 2.058.37 School: West Valley Central 02/28/2014 20.58 2,058.37 2,078.95 Property Address: 10492 Nys Rte 240 TOTAL TAXES DUE 03/31/2014 41.17 2,058.37 2,099.54 \$2,058.37

Hamblin Steven Michael Hamblin Linda J 10492 Rte 240 West Valley, NY 14171-9712



* For Fiscal Year 01/01/2014 to 12/31/2014

* Warrant Date 12/11/2013

Bill No. Sequence No.

Page No.

000547

1 of 1

488

SWIS S/B/L ADDRESS & LEGAL DESCRIPTION & CK DIGIT TO PAY IN PERSON

Exemption

18,600.00

18,600.00

18,600.00

18,600.00

MAKE CHECKS PAYABLE TO: Patricia R Dashnaw, Tax Coll

PO Box 306 West Valley, NY 14171

716-942-6016 ext 8

Exemption

Ashford Community Center 9377 Route 240 West Valley Jan Tu/Th 8-5 W 5-7 Sat 9-11 Feb Tu 8-2 Th 12-5

Mar Tu 8-2 Th 12-5

Hanna Ellsworth Jr Hanna Sandra 113 Huntington Ct Hamburg, NY 14075

Value

Tax Purpose

11.001-1-11.1 042200 Address: Watson Rd Town of: Ashford

Griffith Institute **School:**

NYS Tax & Finance School District Code:

300 - Vacant Land

Roll Sect. 1

Full Value Estimate

249.37

146.34

100.80

38.96

Parcel Acreage:

Account No. 0060

Value

Bank Code

Estimated State Aid:

62.00

30,000

CNTY 19,991,024

Full Value Estimate

PROPERTY TAXPAYER'S BILL OF RIGHTS

The Total Assessed Value of this property is:

The Uniform Percentage of Value used to establish assessments in your municipality was: The assessor estimates the Full Market Value of this property as of July 1, 2012 was:

If you feel your assessment is too high, you have the right to seek a reduction in the future. For further information,

please talk to your assessor or go to www.cattco.org/real_property. Please note that the period for filing complaints on the above assessment has passed.

Tax Purpose

13.406789

7 867488

5.419489

2.094571

TOWN 144,476 18,600

13.96

PROPERTY TAXES Taxable Assessed Value or Units % Change From Rates per \$1000 Total Tax Levy **Taxing Purpose Prior Year** or per Unit Tax Amount

5.0

-2.0

36.5

0.0

County Tax - 2014 1,022,579 Medicaid 600,078 Town Tax - 2014 414,872 West Valley Fire TOTAL 167,093 If 65 or over, and this is your primary residence, you may be eligible for a Sr. Citizen exemption. You must apply by 3/1. For more information, call your assessor at 716/942-6016 Town Clerk/Tax Collector Office has been moved to the Front of the building. Please use front door.

Property description(s): 60 06 06

PENALTY SCHEDULE	Penalty/Interest	Amount	Total Due	
Due By: 01/31/2014	0.00	535.47	535.47	
02/28/2014	5.35	535.47	540.82	
03/31/2014	10.71	535.47	546.18	

TOTAL TAXES DUE

\$535.47

000547

\$535.47

Apply For Third Party Notification By: 11/30/2014

CHECK BOX [] AND RETURN ENTIRE BILL FOR RECEIPT

Bill No. 2014 TOWN & COUNTY TAXES 042200 11.001-1-11.1 RECEIVER'S STUB Ashford Town of: Pay By: 01/31/2014 **Bank Code** 0.00 535.47 535.47 School: Griffith Institute 02/28/2014 5.35 535.47 540.82 Property Address: TOTAL TAXES DUE Watson Rd 535.47 03/31/2014 10.71 546.18

Hanna Ellsworth Jr Hanna Sandra 113 Huntington Ct Hamburg, NY 14075



* For Fiscal Year 01/01/2014 to 12/31/2014

* Warrant Date 12/11/2013

Bill No. Sequence No.

3.40

Page No.

000548

489 1 of 1

TO PAY IN PERSON

MAKE CHECKS PAYABLE TO:

Patricia R Dashnaw, Tax Coll PO Box 306

West Valley, NY 14171

716-942-6016 ext 8

Ashford Community Center 9377 Route 240 West Valley Jan Tu/Th 8-5 W 5-7 Sat 9-11

Feb Tu 8-2 Th 12-5 Mar Tu 8-2 Th 12-5

Hanny Russell Hanny Elizabeth 8700 Wenner Rd

Williamsville, NY 14221

SWIS S/B/L ADDRESS & LEGAL DESCRIPTION & CK DIGIT

19.001-2-33 042200

Address: Connoisarauley Rd

Town of: Ashford

Griffith Institute **School:**

NYS Tax & Finance School District Code:

260 - Seasonal res Roll Sect. 1

Parcel Acreage: Account No. 0055

Bank Code

CNTY 19,991,024 **Estimated State Aid:**

20,700

62.00

33.387

TOWN 144,476

PROPERTY TAXPAYER'S BILL OF RIGHTS The Total Assessed Value of this property is:

The Uniform Percentage of Value used to establish assessments in your municipality was:

The assessor estimates the Full Market Value of this property as of July 1, 2012 was:

If you feel your assessment is too high, you have the right to seek a reduction in the future. For further information, please talk to your assessor or go to www.cattco.org/real_property. Please note that the period for filing complaints

on the above assessment has passed.

Value Tax Purpose Full Value Estimate Value Exemption Exemption Tax Purpose Full Value Estimate

PROPERTY TAXES Taxing Purpose	<u> </u>	Total Tax Levy	% Change From <u>Prior Year</u>	Taxable Assessed Value or Units	Rates per \$1000 or per Unit	Tax Amount
County Tax - 2014		1,022,579	5.0	20,700.00	13.406789	277.52
Medicaid		600,078	-2.0	20,700.00	7.867488	162.86
Town Tax - 2014		414,872	36.5	20,700.00	5.419489	112.18
West Valley Fire	TOTAL	167,093	0.0	20,700.00	2.094571	43.36
If 65 or over, and this	is your primar	ry residence, you may be				

eligible for a Sr. Citizen exemption. You must apply by 3/1. For more information, call your assessor at 716/942-6016 Town Clerk/Tax Collector Office has been moved to the Front of the building. Please use front door.

Property description(s): 12 06 07

PENALTY SCHEDULE	Penalty/Interest	<u>Amount</u>	Total Due	TOTAL TAYED DIE
Due By: 01/31/2014	0.00	595.92	595.92	TOTAL TAXES DUE
02/28/2014	5.96	595.92	601.88	
03/31/2014	11.92	595.92	607.84	

\$595.92

Apply For Third Party Notification By: 11/30/2014

CHECK BOX [] AND RETURN ENTIRE BILL FOR RECEIPT

2014 TOWN & COUNTY TAXES

RECEIVER'S STUB 0.00 595.92

Pay By: 01/31/2014 595.92 02/28/2014 5.96 595.92 601.88 03/31/2014 11.92 595.92 607.84

Bank Code

042200

Bill No.

TOTAL TAXES DUE \$595.92

000548

19.001-2-33

Hanny Russell Hanny Elizabeth 8700 Wenner Rd Williamsville, NY 14221

Town of:

School:

Property Address:

Ashford

Griffith Institute

Connoisarauley Rd



* For Fiscal Year 01/01/2014 to 12/31/2014

* Warrant Date 12/11/2013

Bill No. Sequence No.

000549

Page No.

490 1 of 1

MAKE CHECKS PAYABLE TO:

Patricia R Dashnaw, Tax Coll PO Box 306

West Valley, NY 14171

716-942-6016 ext 8

TO PAY IN PERSON

Ashford Community Center 9377 Route 240 West Valley Jan Tu/Th 8-5 W 5-7 Sat 9-11 Feb Tu 8-2 Th 12-5

Mar Tu 8-2 Th 12-5

Hanrahan James 51 Robin Ln

West Seneca, NY 14224

SWIS S/B/L ADDRESS & LEGAL DESCRIPTION & CK DIGIT

19.004-1-18 042200 Address: Us Rte 219 Town of: Ashford

West Valley Central School:

NYS Tax & Finance School District Code:

33,000

62.00

53,226

260 - Seasonal res Roll Sect. 1

Parcel Acreage: Account No.

Bank Code

CNTY 19,991,024 **Estimated State Aid:**

3.90

TOWN 144,476

PROPERTY TAXPAYER'S BILL OF RIGHTS

The Total Assessed Value of this property is:

The Uniform Percentage of Value used to establish assessments in your municipality was:

The assessor estimates the Full Market Value of this property as of July 1, 2012 was:

If you feel your assessment is too high, you have the right to seek a reduction in the future. For further information, please talk to your assessor or go to www.cattco.org/real_property. Please note that the period for filing complaints

on the above assessment has passed.

Value Tax Purpose Full Value Estimate Value Exemption Exemption Tax Purpose Full Value Estimate

PROPERTY TAXES <u>Taxing Purpose</u>	Total Tax Levy	% Change From <u>Prior Year</u>	Taxable Assessed Value or Units	Rates per \$1000 or per Unit	Tax Amount
County Tax - 2014	1,022,579	5.0	33,000.00	13.406789	442.42
Medicaid	600,078	-2.0	33,000.00	7.867488	259.63
Town Tax - 2014	414,872	36.5	33,000.00	5.419489	178.84
West Valley Fire TOTAL	167,093	0.0	33,000.00	2.094571	69.12
If 65 or over, and this is your primar	ry residence, you may be				
eligible for a Sr. Citizen exemption	Vou must apply by 3/1				

eligible for a Sr. Citizen exemption. You must apply by 3/1. For more information, call your assessor at 716/942-6016 Town Clerk/Tax Collector Office has been moved to the Front of the building. Please use front door.

Property description(s): 63 05 06

PENALTY SCHEDULE	Penalty/Interest	Amount	Total Due	тот
Due By: 01/31/2014	0.00	950.01	950.01	TOT
02/28/2014	9.50	950.01	959.51	
03/31/2014	19.00	950.01	969.01	

TAL TAXES DUE

\$950.01

000549

\$950.01

19.004-1-18

Apply For Third Party Notification By: 11/30/2014

West Valley Central

Us Rte 219

Bill No.

042200

Bank Code

CHECK BOX [] AND RETURN ENTIRE BILL FOR RECEIPT

2014 TOWN & COUNTY TAXES RECEIVER'S STUB Ashford Town of:

Pay By: 01/31/2014 0.00 950.01 950.01 02/28/2014 9.50 950.01

959.51 TOTAL TAXES DUE 950.01 03/31/2014 19.00 969.01

Hanrahan James 51 Robin Ln West Seneca, NY 14224

School:



* For Fiscal Year 01/01/2014 to 12/31/2014

* Warrant Date 12/11/2013

Bill No. Sequence No.

000550

Page No.

491

1 of 1

MAKE CHECKS PAYABLE TO:

Patricia R Dashnaw, Tax Coll PO Box 306

West Valley, NY 14171 716-942-6016 ext 8

TO PAY IN PERSON

Ashford Community Center 9377 Route 240 West Valley Jan Tu/Th 8-5 W 5-7 Sat 9-11 Feb Tu 8-2 Th 12-5

Mar Tu 8-2 Th 12-5

Hanrahan James 51 Robin Ln

West Seneca, NY 14224

SWIS S/B/L ADDRESS & LEGAL DESCRIPTION & CK DIGIT

19.004-1-19 042200 Address: Us Rte 219 Town of: Ashford

West Valley Central School:

NYS Tax & Finance School District Code:

2,100

62.00

3,387

314 - Rural vac<10 Roll Sect. 1 3.90

Parcel Acreage: Account No.

Estimated State Aid:

Bank Code

CNTY 19,991,024

TOWN 144,476

PROPERTY TAXPAYER'S BILL OF RIGHTS

The Total Assessed Value of this property is:

The Uniform Percentage of Value used to establish assessments in your municipality was: The assessor estimates the Full Market Value of this property as of July 1, 2012 was:

If you feel your assessment is too high, you have the right to seek a reduction in the future. For further information, please talk to your assessor or go to www.cattco.org/real_property. Please note that the period for filing complaints on the above assessment has passed.

Town Clerk/Tax Collector Office has been moved to the

Front of the building. Please use front door.

Value Tax Purpose Full Value Estimate Value Exemption Exemption Tax Purpose Full Value Estimate

PROPERTY TAXES Taxing Purpose	Total Tax Levy	% Change From <u>Prior Year</u>	Taxable Assessed Value or Units	Rates per \$1000 or per Unit	Tax Amount	
County Tax - 2014	1,022,579	5.0	2,100.00	13.406789	28.15	
Medicaid	600,078	-2.0	2,100.00	7.867488	16.52	
Town Tax - 2014	414,872	36.5	2,100.00	5.419489	11.38	
West Valley Fire TOTAL	167,093	0.0	2,100.00	2.094571	4.40	
If 65 or over, and this is your primary residence, you may be						
eligible for a Sr. Citizen exemption. You must apply by 3/1.						
For more information, call your	assessor at 716/942-6016					

Property description(s): 63 05 06

Penaity/Interest	Amount	<u> 1 otai Due</u>
0.00	60.45	60.45
0.60	60.45	61.05
1.21	60.45	61.66
	0.00 0.60	0.00 60.45 0.60 60.45

TOTAL TAXES DUE

1.21

\$60.45

000550

\$60.45

Apply For Third Party Notification By: 11/30/2014

61.66

CHECK BOX [] AND RETURN ENTIRE BILL FOR RECEIPT

Bill No. 2014 TOWN & COUNTY TAXES 042200 19.004-1-19 RECEIVER'S STUB Ashford Town of: Pay By: 01/31/2014 **Bank Code** 0.00 60.45 60.45 School: West Valley Central 02/28/2014 0.60 60.45 61.05 Property Address: Us Rte 219 TOTAL TAXES DUE

03/31/2014

Hanrahan James 51 Robin Ln West Seneca, NY 14224



60.45

* For Fiscal Year 01/01/2014 to 12/31/2014

* Warrant Date 12/11/2013

Bill No. Sequence No.

000551

Roll Sect. 1

492

Page No. 1 of 1

MAKE CHECKS PAYABLE TO:

Patricia R Dashnaw, Tax Coll PO Box 306

West Valley, NY 14171

716-942-6016 ext 8

TO PAY IN PERSON

Ashford Community Center 9377 Route 240 West Valley Jan Tu/Th 8-5 W 5-7 Sat 9-11 Feb Tu 8-2 Th 12-5

Mar Tu 8-2 Th 12-5

Hansen David L 9158 Rte 219 West Valley, NY 14171

SWIS S/B/L ADDRESS & LEGAL DESCRIPTION & CK DIGIT

042200 28.002-1-19 Address: 9158 Us Rte 219

Town of:

Ashford

West Valley Central School:

NYS Tax & Finance School District Code:

210 - 1 Family Res Parcel Acreage: 1.65

Account No.

Bank Code

CNTY 19,991,024 **Estimated State Aid:**

42,900

62.00

69.194

TOWN 144,476

PROPERTY TAXPAYER'S BILL OF RIGHTS

The Total Assessed Value of this property is:

The Uniform Percentage of Value used to establish assessments in your municipality was:

The assessor estimates the Full Market Value of this property as of July 1, 2012 was:

If you feel your assessment is too high, you have the right to seek a reduction in the future. For further information, please talk to your assessor or go to www.cattco.org/real_property. Please note that the period for filing complaints on the above assessment has passed.

Value Tax Purpose Full Value Estimate Value Tax Purpose Full Value Estimate Exemption Exemption

PROPERTY TAXES <u>Taxing Purpose</u>	Total Tax Levy	% Change From <u>Prior Year</u>	Taxable Assessed Value or Units	Rates per \$1000 or per Unit	Tax Amount
County Tax - 2014	1,022,579	5.0	42,900.00	13.406789	575.15
Medicaid	600,078	-2.0	42,900.00	7.867488	337.52
Town Tax - 2014	414,872	36.5	42,900.00	5.419489	232.50
West Valley Fire TOTAL	167,093	0.0	42,900.00	2.094571	89.86
Ashford Light TOTAL	2,311	0.0	42,900.00	.560332	24.04
If 65 or over, and this is your pr	imary residence, you may be				

eligible for a Sr. Citizen exemption. You must apply by 3/1. For more information, call your assessor at 716/942-6016 Town Clerk/Tax Collector Office has been moved to the Front of the building. Please use front door.

Property description(s): 53 05 06

PENALTY SCHEDULE	Penalty/Interest	Amount	Total Due	TOTAL TAVES DIE	ď
Due By: 01/31/2014	0.00	1,259.07	1,259.07	TOTAL TAXES DUE	7
02/28/2014	12.59	1,259.07	1,271.66		
03/31/2014	25.18	1,259.07	1,284.25		

\$1,259.07

Apply For Third Party Notification By: 11/30/2014

CHECK BOX [] AND RETURN ENTIRE BILL FOR RECEIPT

TT 6	. 16 1	20	% NECEIVER RECEIVER	COUNTY TA	AXES		Bill No. 042200	000551 28.002-1-19
Town of: School:	Ashford West Valley Central	Pay By:	01/31/2014	0.00	1,259.07	1,259.07	Bank Code	
Property Address:	9158 Us Rte 219		02/28/2014 03/31/2014	12.59 25.18	1,259.07 1,259.07	1,271.66 1,284.25	TOTAL 7	FAXES DUE \$1,259.07

Hansen David L 9158 Rte 219 West Valley, NY 14171



* For Fiscal Year 01/01/2014 to 12/31/2014

* Warrant Date 12/11/2013

Bill No. Sequence No.

1.05

000552

Page No.

493 1 of 1

MAKE CHECKS PAYABLE TO:

Patricia R Dashnaw, Tax Coll PO Box 306

West Valley, NY 14171

716-942-6016 ext 8

TO PAY IN PERSON

Ashford Community Center 9377 Route 240 West Valley Jan Tu/Th 8-5 W 5-7 Sat 9-11

Feb Tu 8-2 Th 12-5 Mar Tu 8-2 Th 12-5

Hansen Donald R Hansen Carol A 5929 Fox Valley Rd West Valley, NY 14171

SWIS S/B/L ADDRESS & LEGAL DESCRIPTION & CK DIGIT

20.003-1-10.2 042200

Address: 5929 Fox Valley Rd

Town of: Ashford

School: West Valley Central

NYS Tax & Finance School District Code:

210 - 1 Family Res Roll Sect. 1

Parcel Acreage: Account No.

Bank Code

CNTY 19,991,024 **Estimated State Aid:** 47,600

62.00

TOWN 144,476

The Total Assessed Value of this property is: The Uniform Percentage of Value used to establish assessments in your municipality was:

The assessor estimates the Full Market Value of this property as of July 1, 2012 was: 76,774 If you feel your assessment is too high, you have the right to seek a reduction in the future. For further information, please talk to your assessor or go to www.cattco.org/real_property. Please note that the period for filing complaints

on the above assessment has passed.

PROPERTY TAXPAYER'S BILL OF RIGHTS

Value Tax Purpose Full Value Estimate Value Exemption Exemption Tax Purpose Full Value Estimate 1,860 TOWN Rptl466 c 3,000

PROPERTY TAXES		% Change From	Taxable Assessed Value or Units	Rates per \$1000	
Taxing Purpose	Total Tax Levy	Prior Year		or per Unit	Tax Amount
County Tax - 2014	1,022,579	5.0	47,600.00	13.406789	638.16
Medicaid	600,078	-2.0	47,600.00	7.867488	374.49
Town Tax - 2014	414,872	36.5	45,740.00	5.419489	247.89
West Valley Fire TOTAL	167,093	0.0	47,600.00	2.094571	99.70
If 65 or over, and this is your prin	nary residence, you may be				
11 11 1 0 0 01.1	37 . 1 1 0/1				

eligible for a Sr. Citizen exemption. You must apply by 3/1. For more information, call your assessor at 716/942-6016 Town Clerk/Tax Collector Office has been moved to the Front of the building. Please use front door.

Property description(s): 31 05 06

PENALTY SCHEDULE	Penaity/Interest	<u>Amount</u>	Total Due
Due By: 01/31/2014	0.00	1,360.24	1,360.24
02/28/2014	13.60	1,360.24	1,373.84
03/31/2014	27.20	1,360.24	1,387.44

TOTAL TAXES DUE

\$1,360.24

000552

Apply For Third Party Notification By: 11/30/2014

CHECK BOX [] AND RETURN ENTIRE BILL FOR RECEIPT

Bill No. 2014 TOWN & COUNTY TAXES 042200 20.003-1-10.2 RECEIVER'S STUB Ashford Town of: Pay By: 01/31/2014 **Bank Code** 0.00 1,360,24 1,360,24 School: West Valley Central Property Address: 5929 Fox Valley Rd

02/28/2014 13.60 1,360.24 1,373.84 TOTAL TAXES DUE 03/31/2014 27.20 1,360.24 1,387.44 \$1,360.24

Hansen Donald R Hansen Carol A 5929 Fox Valley Rd West Valley, NY 14171



* For Fiscal Year 01/01/2014 to 12/31/2014

* Warrant Date 12/11/2013

Bill No. Sequence No.

000553

Page No.

494 1 of 1

MAKE CHECKS PAYABLE TO:

Patricia R Dashnaw, Tax Coll PO Box 306

West Valley, NY 14171 716-942-6016 ext 8

TO PAY IN PERSON

Ashford Community Center 9377 Route 240 West Valley Jan Tu/Th 8-5 W 5-7 Sat 9-11

Feb Tu 8-2 Th 12-5 Mar Tu 8-2 Th 12-5

Hansen Mark A Hansen Lisa R 8662 Rte 240 Machias, NY 14101 SWIS S/B/L ADDRESS & LEGAL DESCRIPTION & CK DIGIT

29.004-1-13.5 042200 Address: Town Line Rd

Town of: Ashford

West Valley Central School:

NYS Tax & Finance School District Code:

4,700

62.00

7.581

Roll Sect. 1 314 - Rural vac<10

6.20

Parcel Acreage: Account No.

Bank Code

Estimated State Aid:

CNTY 19,991,024

TOWN 144,476

PROPERTY TAXPAYER'S BILL OF RIGHTS

The Total Assessed Value of this property is:

Town Clerk/Tax Collector Office has been moved to the

Front of the building. Please use front door.

The Uniform Percentage of Value used to establish assessments in your municipality was:

The assessor estimates the Full Market Value of this property as of July 1, 2012 was:

If you feel your assessment is too high, you have the right to seek a reduction in the future. For further information, please talk to your assessor or go to www.cattco.org/real_property. Please note that the period for filing complaints on the above assessment has passed.

Value Tax Purpose Full Value Estimate Value Tax Purpose Exemption Exemption Full Value Estimate

PROPERTY TAXES <u>Taxing Purpose</u>	Total Tax Levy	% Change From <u>Prior Year</u>	Taxable Assessed Value or Units	Rates per \$1000 or per Unit	Tax Amount
County Tax - 2014	1,022,579	5.0	4,700.00	13.406789	63.01
Medicaid	600,078	-2.0	4,700.00	7.867488	36.98
Town Tax - 2014	414,872	36.5	4,700.00	5.419489	25.47
West Valley Fire TOTA	AL 167,093	0.0	4,700.00	2.094571	9.84
If 65 or over, and this is your primary residence, you may be					
eligible for a Sr. Citizen exemption. You must apply by 3/1.					
For more information, call yo	our assessor at 716/942-6016				

Property description(s): 12 05 06

PENALTY SCHEDULE	Penalty/Interest	Amount	Total Due	TOTAL
Due By: 01/31/2014	0.00	135.30	135.30	TOTAI
02/28/2014	1.35	135.30	136.65	
03/31/2014	2.71	135.30	138.01	

L TAXES DUE \$135.30

Apply For Third Party Notification By: 11/30/2014

CHECK BOX [] AND RETURN ENTIRE BILL FOR RECEIPT

		2014 TOWN & (COUNTY TA	XES		Bill No.	000553
Town of:	Ashford	RECEIVER'S	S STUB			042200	29.004-1-13.5
School:	West Valley Central	Pay By: 01/31/2014	0.00	135.30	135.30	Bank Co	de
Property Address:	Town Line Rd	02/28/2014	1.35	135.30	136.65	TOTAL	TAXES DUE
		03/31/2014	2.71	135.30	138.01	3	\$135.30

Hansen Mark A Hansen Lisa R 8662 Rte 240 Machias, NY 14101



* For Fiscal Year 01/01/2014 to 12/31/2014

* Warrant Date 12/11/2013

Bill No. Sequence No.

5.50

000555

Page No.

495 1 of 1

MAKE CHECKS PAYABLE TO:

Patricia R Dashnaw, Tax Coll PO Box 306

West Valley, NY 14171 716-942-6016 ext 8

TO PAY IN PERSON

Ashford Community Center 9377 Route 240 West Valley Jan Tu/Th 8-5 W 5-7 Sat 9-11 Feb Tu 8-2 Th 12-5 Mar Tu 8-2 Th 12-5

Hansen Norman I 72 Childs St Springville, NY 14141

SWIS S/B/L ADDRESS & LEGAL DESCRIPTION & CK DIGIT

20.002-3-10.8 042200 Address: Gooseneck Rd Town of: Ashford

West Valley Central School:

NYS Tax & Finance School District Code:

7,600

62.00

12.258

Roll Sect. 1 314 - Rural vac<10

Parcel Acreage: Account No.

Bank Code

Estimated State Aid:

CNTY 19,991,024

TOWN 144,476

PROPERTY TAXPAYER'S BILL OF RIGHTS

The Total Assessed Value of this property is:

The Uniform Percentage of Value used to establish assessments in your municipality was:

The assessor estimates the Full Market Value of this property as of July 1, 2012 was:

If you feel your assessment is too high, you have the right to seek a reduction in the future. For further information, please talk to your assessor or go to www.cattco.org/real_property. Please note that the period for filing complaints on the above assessment has passed.

Exemption	<u>Value</u>	Tax Purpose	Full Value Estimate	Exemption	Value	Tax Purpose	Full Value Estimate
------------------	--------------	-------------	---------------------	------------------	-------	-------------	---------------------

PROPERTY TAXES Taxing Purpose	Total Tax Levy	% Change From <u>Prior Year</u>	Taxable Assessed Value or Units	Rates per \$1000 or per Unit	Tax Amount	
County Tax - 2014	1,022,579	5.0	7,600.00	13.406789	101.89	
Medicaid	600,078	-2.0	7,600.00	7.867488	59.79	
Town Tax - 2014	414,872	36.5	7,600.00	5.419489	41.19	
School Relevy					321.95	
West Valley Fire TOTA	AL 167,093	0.0	7,600.00	2.094571	15.92	
If 65 or over, and this is your primary residence, you may be						
eligible for a Sr. Citizen exemption. You must apply by 3/1.						

For more information, call your assessor at 716/942-6016 Town Clerk/Tax Collector Office has been moved to the Front of the building. Please use front door.

Taxes from one or more prior levies remain due and owing as of 12/10/12. For payment information contact the County Treasurers

Office at 716/701-3296 or 716/938-2290.

Property description(s): 43 06 06

PENALTY SCHEDULE	Penalty/Interest	Amount	Total Due
Due By: 01/31/2014	0.00	540.74	540.74
02/28/2014	5.41	540.74	546.15
03/31/2014	10.81	540.74	551.55

TOTAL TAXES DUE

\$540.74

Apply For Third Party Notification By: 11/30/2014

Gooseneck Rd

CHECK BOX [] AND RETURN ENTIRE BILL FOR RECEIPT

2014 TOWN & COUNTY TAXES RECEIVER'S STUB Ashford Town of: West Valley Central School:

Pay By: 01/31/2014 02/28/2014 03/31/2014

0.00 540.74 5.41 540.74 540.74 10.81

540.74 546.15 551.55

Bill No. 000555 042200 20.002-3-10.8

Bank Code

TOTAL TAXES DUE \$540.74

** Prior Taxes Due **

Hansen Norman I 72 Childs St Springville, NY 14141



* For Fiscal Year 01/01/2014 to 12/31/2014

* Warrant Date 12/11/2013

Bill No. Sequence No.

000556

496

Page No. 1 of 1

MAKE CHECKS PAYABLE TO:

Patricia R Dashnaw, Tax Coll PO Box 306

West Valley, NY 14171

716-942-6016 ext 8

TO PAY IN PERSON

Ashford Community Center 9377 Route 240 West Valley Jan Tu/Th 8-5 W 5-7 Sat 9-11 Feb Tu 8-2 Th 12-5

Mar Tu 8-2 Th 12-5

Hansen Rov Hansen Ken 9182 Rte 219

West Valley, NY 14171

SWIS S/B/L ADDRESS & LEGAL DESCRIPTION & CK DIGIT

28.002-1-32 042200 Address: 9182 Us Rte 219

Town of: Ashford

West Valley Central School:

NYS Tax & Finance School District Code:

145,900

235,323

62.00

112 - Dairy farm Roll Sect. 1

116.14

Parcel Acreage: Account No.

Bank Code

Estimated State Aid:

CNTY 19,991,024

TOWN 144,476

PROPERTY TAXPAYER'S BILL OF RIGHTS

The Total Assessed Value of this property is:

The Uniform Percentage of Value used to establish assessments in your municipality was: The assessor estimates the Full Market Value of this property as of July 1, 2012 was:

If you feel your assessment is too high, you have the right to seek a reduction in the future. For further information, please talk to your assessor or go to www.cattco.org/real_property. Please note that the period for filing complaints

on the above assessment has passed.

Value Tax Purpose Full Value Estimate Value Exemption Exemption Tax Purpose Full Value Estimate Aged C 58,360 COUNTY 94,129

PROPERTY TAXES Taxing Purpose	<u> </u>	Total Tax Levy	% Change From <u>Prior Year</u>	Taxable Assessed Value or Units	Rates per \$1000 or per Unit	Tax Amount
County Tax - 2014		1,022,579	5.0	87,540.00	13.406789	1,173.63
Medicaid		600,078	-2.0	87,540.00	7.867488	688.72
Town Tax - 2014		414,872	36.5	145,900.00	5.419489	790.70
West Valley Fire	TOTAL	167,093	0.0	145,900.00	2.094571	305.60
Ashford Light	TOTAL	2,311	0.0	3,000.00	.560332	1.68
If 65 or over, and this	is your prima	ry residence, you may be				

eligible for a Sr. Citizen exemption. You must apply by 3/1. For more information, call your assessor at 716/942-6016 Town Clerk/Tax Collector Office has been moved to the Front of the building. Please use front door.

Property description(s): 52/53 05 06 LIFE USE

Ashford

West Valley Central

9182 Us Rte 219

PENALTY SCHEDULE	Penalty/Interest	<u>Amount</u>	Total Due
Due By: 01/31/2014	0.00	2,960.33	2,960.33
02/28/2014	29.60	2,960.33	2,989.93
03/31/2014	59.21	2,960.33	3,019.54

TOTAL TAXES DUE

\$2,960.33

Apply For Third Party Notification By: 11/30/2014

CHECK BOX [] AND RETURN ENTIRE BILL FOR RECEIPT

2014 TOWN & COUNTY TAXES RECEIVER'S STUB

Pay By: 01/31/2014 0.00 2,960.33 2,960.33 02/28/2014 29.60 2,960.33

2,989.93 03/31/2014 59.21 2,960.33 3,019.54 Bill No. 000556 042200 28.002-1-32

Bank Code

TOTAL TAXES DUE

\$2,960.33

Hansen Roy Hansen Ken 9182 Rte 219 West Valley, NY 14171

Town of:

School:



* For Fiscal Year 01/01/2014 to 12/31/2014

* Warrant Date 12/11/2013

Bill No. Sequence No.

61.34

000557

Page No. 1 of 1

497

SWIS S/B/L ADDRESS & LEGAL DESCRIPTION & CK DIGIT TO PAY IN PERSON

MAKE CHECKS PAYABLE TO: Patricia R Dashnaw, Tax Coll

PO Box 306

West Valley, NY 14171

716-942-6016 ext 8

Ashford Community Center 9377 Route 240 West Valley Jan Tu/Th 8-5 W 5-7 Sat 9-11

Feb Tu 8-2 Th 12-5 Mar Tu 8-2 Th 12-5

Harding Scott B Harding Kathleen S 129 W Girard Blvd Kenmore, NY 14215

20.002-2-9 042200

Address: 5064 Lindsley Rd

Town of: Ashford

School: West Valley Central

NYS Tax & Finance School District Code:

90,000

62.00

145,161

260 - Seasonal res Roll Sect. 1

Parcel Acreage:

Account No.

Bank Code

Estimated State Aid:

CNTY 19,991,024

TOWN 144,476

PROPERTY TAXPAYER'S BILL OF RIGHTS

The Total Assessed Value of this property is:

The Uniform Percentage of Value used to establish assessments in your municipality was:

The assessor estimates the Full Market Value of this property as of July 1, 2012 was:

If you feel your assessment is too high, you have the right to seek a reduction in the future. For further information, please talk to your assessor or go to www.cattco.org/real_property. Please note that the period for filing complaints

on the above assessment has passed.

For more information, call your assessor at 716/942-6016 Town Clerk/Tax Collector Office has been moved to the

Front of the building. Please use front door.

Value Tax Purpose Full Value Estimate Value Exemption Exemption Tax Purpose Full Value Estimate

PROPERTY TAXES Taxing Purpose	Total Tax Levy	% Change From <u>Prior Year</u>	Taxable Assessed Value or Units	Rates per \$1000 or per Unit	Tax Amount		
County Tax - 2014	1,022,579	5.0	90,000.00	13.406789	1,206.61		
Medicaid	600,078	-2.0	90,000.00	7.867488	708.07		
Town Tax - 2014	414,872	36.5	90,000.00	5.419489	487.75		
West Valley Fire TOTAL	167,093	0.0	90,000.00	2.094571	188.51		
If 65 or over, and this is your primary residence, you may be							
eligible for a Sr. Citizen exemption	eligible for a Sr. Citizen exemption. You must apply by 3/1.						

Property description(s): 36 06 06

PENALTY SCHEDULE	Penaity/Interest	<u>Amount</u>	Total Due
Due By: 01/31/2014	0.00	2,590.94	2,590.94
02/28/2014	25.91	2,590.94	2,616.85
03/31/2014	51.82	2,590.94	2,642.76

TOTAL TAXES DUE

\$2,590.94

Apply For Third Party Notification By: 11/30/2014

Ashford

West Valley Central

5064 Lindsley Rd

CHECK BOX [] AND RETURN ENTIRE BILL FOR RECEIPT

2014 TOWN & COUNTY TAXES RECEIVER'S STUB

Pay By: 01/31/2014 0.00 2,590,94 02/28/2014 25.91 2,590.94

2,590,94 2,616.85 03/31/2014 51.82 2,590.94 2,642.76

TOTAL TAXES DUE

Bill No.

Bank Code

042200

\$2,590.94

000557

20.002-2-9

Harding Scott B Harding Kathleen S 129 W Girard Blvd Kenmore, NY 14215

Town of:

School:



* For Fiscal Year 01/01/2014 to 12/31/2014

* Warrant Date 12/11/2013

Bill No. Sequence No.

000558 498

Roll Sect. 1

Full Value Estimate

Page No.

1 of 1

MAKE CHECKS PAYABLE TO:

Patricia R Dashnaw, Tax Coll PO Box 306

716-942-6016 ext 8

West Valley, NY 14171

TO PAY IN PERSON

Ashford Community Center 9377 Route 240 West Valley Jan Tu/Th 8-5 W 5-7 Sat 9-11

Feb Tu 8-2 Th 12-5 Mar Tu 8-2 Th 12-5

Harkeem Muhammed Harkeem Aeyshaa Mrs John Gaines 60 N Parade Buffalo, NY 14211

SWIS S/B/L ADDRESS & LEGAL DESCRIPTION & CK DIGIT

11.004-2-34 042200 Address: Beech Tree Rd

Town of: Ashford

West Valley Central School:

NYS Tax & Finance School District Code:

Parcel Acreage: 10.82

Tax Purpose

Account No.

Value

321 - Abandoned ag

Bank Code

CNTY 19,991,024 **Estimated State Aid:** 9,300

TOWN 144,476

PROPERTY TAXPAYER'S BILL OF RIGHTS The Total Assessed Value of this property is:

The Uniform Percentage of Value used to establish assessments in your municipality was:

62.00 The assessor estimates the Full Market Value of this property as of July 1, 2012 was: 15,000

Full Value Estimate

If you feel your assessment is too high, you have the right to seek a reduction in the future. For further information, please talk to your assessor or go to www.cattco.org/real_property. Please note that the period for filing complaints on the above assessment has passed.

Value Tax Purpose Exemption

PROPERTY TAXES <u>Taxing Purpose</u>	Total Tax Levy	% Change From <u>Prior Year</u>	Taxable Assessed Value or Units	Rates per \$1000 or per Unit	Tax Amount
County Tax - 2014	1,022,579	5.0	9,300.00	13.406789	124.68
Medicaid	600,078	-2.0	9,300.00	7.867488	73.17
Town Tax - 2014	414,872	36.5	9,300.00	5.419489	50.40
School Relevy					393.97
West Valley Fire TO	TAL 167,093	0.0	9,300.00	2.094571	19.48
If 65 or over, and this is yo	ur primary residence, you may be				
aligible for a Sr. Citizan av	amption Vou must apply by 2/1				

eligible for a Sr. Citizen exemption. You must apply by 3/1. For more information, call your assessor at 716/942-6016 Town Clerk/Tax Collector Office has been moved to the

Front of the building. Please use front door.

Taxes from one or more prior levies remain due and owing as of 12/10/12. For payment information contact the County Treasurers Office at 716/701-3296 or 716/938-2290.

Property description(s): 44 06 06

PENALTY SCHEDULE	Penalty/Interest	Amount	Total Due	TOTAT
Due By: 01/31/2014	0.00	661.70	661.70	TOTAL
02/28/2014	6.62	661.70	668.32	
03/31/2014	13.23	661.70	674.93	

TAXES DUE

Exemption

\$661.70

000558

\$661.70

** Prior Taxes Due **

Apply For Third Party Notification By: 11/30/2014

CHECK BOX [] AND RETURN ENTIRE BILL FOR RECEIPT

Bill No. 2014 TOWN & COUNTY TAXES 042200 11.004-2-34 RECEIVER'S STUB Ashford Town of: Pay By: 01/31/2014 Bank Code 0.00 661.70 661.70 West Valley Central School: 02/28/2014 6.62 661.70 668.32 Property Address: Beech Tree Rd TOTAL TAXES DUE 03/31/2014 13.23 661.70 674.93

Harkeem Muhammed Harkeem Aevshaa Mrs John Gaines 60 N Parade Buffalo, NY 14211



* For Fiscal Year 01/01/2014 to 12/31/2014

* Warrant Date 12/11/2013

Bill No. Sequence No.

2.06

000559 499

Page No. 1 of 1

MAKE CHECKS PAYABLE TO:

Patricia R Dashnaw, Tax Coll

West Valley, NY 14171

716-942-6016 ext 8

PO Box 306

TO PAY IN PERSON

Ashford Community Center 9377 Route 240 West Valley Jan Tu/Th 8-5 W 5-7 Sat 9-11

Feb Tu 8-2 Th 12-5 Mar Tu 8-2 Th 12-5

Harrigan Charles M Jr 10180 Rte 240 West Valley, NY 14171 SWIS S/B/L ADDRESS & LEGAL DESCRIPTION & CK DIGIT

20.001-1-23 042200

Address: 10180 Nys Rte 240

Town of: Ashford

School: West Valley Central

NYS Tax & Finance School District Code:

40,600

62.00

65,484

484 - 1 use sm bld Roll Sect. 1

Parcel Acreage:

Account No.

Bank Code

Estimated State Aid:

CNTY 19,991,024

TOWN 144,476

PROPERTY TAXPAYER'S BILL OF RIGHTS

The Total Assessed Value of this property is:

The Uniform Percentage of Value used to establish assessments in your municipality was: The assessor estimates the Full Market Value of this property as of July 1, 2012 was:

If you feel your assessment is too high, you have the right to seek a reduction in the future. For further information, please talk to your assessor or go to www.cattco.org/real_property. Please note that the period for filing complaints on the above assessment has passed.

Value Tax Purpose Full Value Estimate Value Exemption Exemption Tax Purpose Full Value Estimate

PROPERTY TAXES <u>Taxing Purpose</u>	Total Tax Levy	% Change From <u>Prior Year</u>	Taxable Assessed Value or Units	Rates per \$1000 or per Unit	Tax Amount
County Tax - 2014	1,022,579	5.0	40,600.00	13.406789	544.32
Medicaid	600,078	-2.0	40,600.00	7.867488	319.42
Town Tax - 2014	414,872	36.5	40,600.00	5.419489	220.03
West Valley Fire TOTAL	167,093	0.0	40,600.00	2.094571	85.04
If 65 or over, and this is your primary	y residence, you may be				
eligible for a Sr. Citizen exemption.	You must apply by 3/1.				

For more information, call your assessor at 716/942-6016 Town Clerk/Tax Collector Office has been moved to the Front of the building. Please use front door.

Property description(s): 49 05 06

PENALTY SCHEDULE	Penalty/Interest	Amount	Total Due	TOTAL TAXES DIE
Due By: 01/31/2014	0.00	1,168.81	1,168.81	TOTAL TAXES DUE
02/28/2014	11.69	1,168.81	1,180.50	
03/31/2014	23.38	1,168.81	1,192.19	

\$1,168.81

Apply For Third Party Notification By: 11/30/2014

CHECK BOX [] AND RETURN ENTIRE BILL FOR RECEIPT

Bill No. 000559 2014 TOWN & COUNTY TAXES 042200 RECEIVER'S STUB 20.001-1-23 Ashford Town of: Pay By: 01/31/2014 **Bank Code** 0.00 1.168.81 1.168.81 School: West Valley Central 02/28/2014 11.69 1,168.81 1,180.50 Property Address: 10180 Nys Rte 240 TOTAL TAXES DUE 03/31/2014 1,168.81 1,192.19 23.38 \$1,168.81

Harrigan Charles M Jr 10180 Rte 240 West Valley, NY 14171



* For Fiscal Year 01/01/2014 to 12/31/2014

* Warrant Date 12/11/2013

Bill No. Sequence No.

18.23

000560

Page No.

500 1 of 1

MAKE CHECKS PAYABLE TO:

Patricia R Dashnaw, Tax Coll PO Box 306

West Valley, NY 14171

716-942-6016 ext 8

TO PAY IN PERSON

Ashford Community Center 9377 Route 240 West Valley Jan Tu/Th 8-5 W 5-7 Sat 9-11 Feb Tu 8-2 Th 12-5 Mar Tu 8-2 Th 12-5

Harrigan Charles M Jr 5374 Hillview Dr West Valley, NY 14171

SWIS S/B/L ADDRESS & LEGAL DESCRIPTION & CK DIGIT

20.001-1-24 042200 Nys Rte 240 Address: Town of: Ashford

School: West Valley Central

NYS Tax & Finance School District Code:

14,400

62.00

23,226

321 - Abandoned ag Roll Sect. 1

Parcel Acreage:

Account No.

Bank Code

Estimated State Aid:

CNTY 19,991,024

TOWN 144,476

PROPERTY TAXPAYER'S BILL OF RIGHTS

The Total Assessed Value of this property is:

The Uniform Percentage of Value used to establish assessments in your municipality was: The assessor estimates the Full Market Value of this property as of July 1, 2012 was:

If you feel your assessment is too high, you have the right to seek a reduction in the future. For further information, please talk to your assessor or go to www.cattco.org/real_property. Please note that the period for filing complaints

on the above assessment has passed.

Exemption	Value	Tax Purpose	Full Value Estimate	Exemption	<u>Value</u>	Tax Purpose	Full Value Estimate

PROPERTY TAXES Taxing Purpose		Total Tax Levy	% Change From <u>Prior Year</u>	Taxable Assessed Value or Units	Rates per \$1000 or per Unit	Tax Amount
County Tax - 2014		1,022,579	5.0	14,400.00	13.406789	193.06
Medicaid		600,078	-2.0	14,400.00	7.867488	113.29
Town Tax - 2014		414,872	36.5	14,400.00	5.419489	78.04
West Valley Fire	TOTAL	167,093	0.0	14,400.00	2.094571	30.16
If 65 or over, and this i	s your primar	y residence, you may be				
eligible for a Sr. Citizer	n exemption.	You must apply by 3/1.				
For more information, call your assessor at 716/942-6016						
Town Clerk/Tax Collect	ctor Office has	s been moved to the				

Property description(s): 49 06 06

Front of the building. Please use front door.

PENALTY SCHEDULE	Penaity/Interest	<u>Amount</u>	Total Due
Due By: 01/31/2014	0.00	414.55	414.55
02/28/2014	4.15	414.55	418.70
03/31/2014	8.29	414.55	422.84

TOTAL TAXES DUE

\$414.55

Apply For Third Party Notification By: 11/30/2014

CHECK BOX [] AND RETURN ENTIRE BILL FOR RECEIPT

Bill No. 000560 2014 TOWN & COUNTY TAXES 042200 RECEIVER'S STUB 20.001-1-24 Ashford Town of: Pay By: 01/31/2014 Bank Code 0.00 414.55 414.55 School: West Valley Central 02/28/2014 4.15 414.55 418.70 Property Address: Nys Rte 240 TOTAL TAXES DUE 03/31/2014 414.55 422.84 8.29 \$414.55

Harrigan Charles M Jr 5374 Hillview Dr West Valley, NY 14171



* For Fiscal Year 01/01/2014 to 12/31/2014

* Warrant Date 12/11/2013

Bill No. Sequence No.

000561

Page No.

501 1 of 1

MAKE CHECKS PAYABLE TO:

Patricia R Dashnaw, Tax Coll PO Box 306

West Valley, NY 14171

716-942-6016 ext 8

TO PAY IN PERSON

Ashford Community Center 9377 Route 240 West Valley Jan Tu/Th 8-5 W 5-7 Sat 9-11 Feb Tu 8-2 Th 12-5

Mar Tu 8-2 Th 12-5

Harrigan Charles M Jr 5374 Hillview Dr West Valley, NY 14171

SWIS S/B/L ADDRESS & LEGAL DESCRIPTION & CK DIGIT

20.001-1-26 042200 Address: Nys Rte 240 Town of: Ashford

School: West Valley Central

NYS Tax & Finance School District Code:

15.000

62.00

24,194

322 - Rural vac>10 Roll Sect. 1

39.20

Parcel Acreage: 0643

Account No.

Bank Code

Estimated State Aid:

CNTY 19,991,024

TOWN 144,476

PROPERTY TAXPAYER'S BILL OF RIGHTS

The Total Assessed Value of this property is:

The Uniform Percentage of Value used to establish assessments in your municipality was: The assessor estimates the Full Market Value of this property as of July 1, 2012 was:

If you feel your assessment is too high, you have the right to seek a reduction in the future. For further information, please talk to your assessor or go to www.cattco.org/real_property. Please note that the period for filing complaints

on the above assessment has passed.

Exemption	Value	Tax Purpose	Full Value Estimate	Exemption	Value	Tax Purpose	Full Value Estimate
Exchiption	v aruc	Tux Turpose	I dii value Estillate	Excliption	v aruc	Tax Turpose	Tull value Estillate

PROPERTY TAXES Taxing Purpose	<u>Total Tax Levy</u>	% Change From <u>Prior Year</u>	Taxable Assessed Value or Units	Rates per \$1000 or per Unit	Tax Amount
County Tax - 2014	1,022,579	5.0	15,000.00	13.406789	201.10
Medicaid	600,078	-2.0	15,000.00	7.867488	118.01
Town Tax - 2014	414,872	36.5	15,000.00	5.419489	81.29
West Valley Fire TC	OTAL 167,093	0.0	15,000.00	2.094571	31.42
If 65 or over, and this is yo	our primary residence, you may be				
eligible for a Sr. Citizen ex	xemption. You must apply by 3/1.				
For more information, call	your assessor at 716/942-6016				
Town Clerk/Tax Collector	Office has been moved to the				

Property description(s): 49 06 06

Front of the building. Please use front door.

PENALTY SCHEDULE	renaity/interest	Amount	1 otai Due
Due By: 01/31/2014	0.00	431.82	431.82
02/28/2014	4.32	431.82	436.14
03/31/2014	8.64	431.82	440.46

TOTAL TAXES DUE

\$431.82

Apply For Third Party Notification By: 11/30/2014

CHECK BOX [] AND RETURN ENTIRE BILL FOR RECEIPT

Bill No. 000561 2014 TOWN & COUNTY TAXES 042200 RECEIVER'S STUB 20.001-1-26 Ashford Town of: 431.82 Bank Code Pay By: 01/31/2014 0.00 431.82 School: West Valley Central 02/28/2014 4.32 431.82 436.14 Property Address: Nys Rte 240 TOTAL TAXES DUE 431.82 03/31/2014 440.46 8.64 \$431.82

Harrigan Charles M Jr 5374 Hillview Dr West Valley, NY 14171



* For Fiscal Year 01/01/2014 to 12/31/2014

* Warrant Date 12/11/2013

Bill No. Sequence No.

000562 502

Page No. 1 of 1

MAKE CHECKS PAYABLE TO:

Patricia R Dashnaw, Tax Coll PO Box 306

West Valley, NY 14171

716-942-6016 ext 8

TO PAY IN PERSON

Ashford Community Center 9377 Route 240 West Valley Jan Tu/Th 8-5 W 5-7 Sat 9-11

Feb Tu 8-2 Th 12-5 Mar Tu 8-2 Th 12-5

Harrigan Charles M Jr

Hillview Dr

West Valley, NY 14171

SWIS S/B/L ADDRESS & LEGAL DESCRIPTION & CK DIGIT

20.002-3-24 042200 Address: Burns Hill Rd

Town of: Ashford

West Valley Central School:

NYS Tax & Finance School District Code:

323 - Vacant rural Roll Sect. 1

Parcel Acreage: 172.07

Account No. 0347

Bank Code

Estimated State Aid:

43,600

62.00

CNTY 19,991,024

TOWN 144,476

PROPERTY TAXPAYER'S BILL OF RIGHTS

The Total Assessed Value of this property is:

The Uniform Percentage of Value used to establish assessments in your municipality was: The assessor estimates the Full Market Value of this property as of July 1, 2012 was:

70,323 If you feel your assessment is too high, you have the right to seek a reduction in the future. For further information, please talk to your assessor or go to www.cattco.org/real_property. Please note that the period for filing complaints

on the above assessment has passed.

Value Tax Purpose Full Value Estimate Value Exemption Exemption Tax Purpose Full Value Estimate

PROPERTY TAXES <u>Taxing Purpose</u>	Total Tax Levy	% Change From <u>Prior Year</u>	Taxable Assessed Value or Units	Rates per \$1000 or per Unit	Tax Amount
County Tax - 2014	1,022,579	5.0	43,600.00	13.406789	584.54
Medicaid	600,078	-2.0	43,600.00	7.867488	343.02
Town Tax - 2014	414,872	36.5	43,600.00	5.419489	236.29
West Valley Fire TOTAL	167,093	0.0	43,600.00	2.094571	91.32
If 65 or over, and this is your primar	ry residence, you may be				
eligible for a Sr. Citizen exemption	You must apply by 3/1				

eligible for a Sr. Citizen exemption. You must apply by 3/1. For more information, call your assessor at 716/942-6016 Town Clerk/Tax Collector Office has been moved to the Front of the building. Please use front door.

Property description(s): 42 -06 -06

PENALTY SCHEDULE	renaity/interest	Amount	Total Due	TOT
Due By: 01/31/2014	0.00	1,255.17	1,255.17	TOTA
02/28/2014	12.55	1,255.17	1,267.72	
03/31/2014	25.10	1,255.17	1,280.27	

AL TAXES DUE

\$1,255.17

000562

20.002-3-24

Apply For Third Party Notification By: 11/30/2014

West Valley Central

Burns Hill Rd

CHECK BOX [] AND RETURN ENTIRE BILL FOR RECEIPT

2014 TOWN & COUNTY TAXES RECEIVER'S STUB Ashford

Pay By: 01/31/2014 0.00 1.255.17

Bank Code 1,255.17 02/28/2014 12.55 1,255.17 1,267.72 TOTAL TAXES DUE 03/31/2014 25.10 1,255.17 1,280.27

\$1,255.17

Bill No.

042200

Harrigan Charles M Jr Hillview Dr West Valley, NY 14171

Town of:

School:



* For Fiscal Year 01/01/2014 to 12/31/2014

* Warrant Date 12/11/2013

Bill No. Sequence No.

000563 503

Page No.

1 of 1

MAKE CHECKS PAYABLE TO:

Patricia R Dashnaw, Tax Coll PO Box 306

West Valley, NY 14171

716-942-6016 ext 8

TO PAY IN PERSON

Ashford Community Center 9377 Route 240 West Valley Jan Tu/Th 8-5 W 5-7 Sat 9-11 Feb Tu 8-2 Th 12-5 Mar Tu 8-2 Th 12-5

Harrigan Charles M Jr 5374 Hillview Dr West Valley, NY 14171

SWIS S/B/L ADDRESS & LEGAL DESCRIPTION & CK DIGIT

20.004-1-51 042200 Address: Hillview Dr Town of: Ashford

West Valley Central School:

NYS Tax & Finance School District Code:

15.900

62.00

25,645

312 - Vac w/imprv Roll Sect. 1 **Parcel Dimensions:** 140.00 X 180.00

Account No.

Bank Code

Estimated State Aid:

CNTY 19,991,024

TOWN 144,476

PROPERTY TAXPAYER'S BILL OF RIGHTS

The Total Assessed Value of this property is:

The Uniform Percentage of Value used to establish assessments in your municipality was: The assessor estimates the Full Market Value of this property as of July 1, 2012 was:

If you feel your assessment is too high, you have the right to seek a reduction in the future. For further information, please talk to your assessor or go to www.cattco.org/real_property. Please note that the period for filing complaints on the above assessment has passed.

Town Clerk/Tax Collector Office has been moved to the

Front of the building. Please use front door.

Exemption	Value	Tax Purpose	Full Value Estimate	Exemption	Value	Tax Purpose	Full Value Estimate
Exchiption	v aruc	Tux Turpose	I dii value Estillate	Excliption	v aruc	Tax Turpose	Tull value Estillate

PROPERTY TAXES Taxing Purpose		Total Tax Levy	% Change From <u>Prior Year</u>	Taxable Assessed Value or Units	Rates per \$1000 or per Unit	Tax Amount
County Tax - 2014		1,022,579	5.0	15,900.00	13.406789	213.17
Medicaid		600,078	-2.0	15,900.00	7.867488	125.09
Town Tax - 2014		414,872	36.5	15,900.00	5.419489	86.17
West Valley Fire	TOTAL	167,093	0.0	15,900.00	2.094571	33.30
West Valley Light	TOTAL	9,239	0.0	15,900.00	.743235	11.82
If 65 or over, and this	is your prima	ry residence, you may be				
eligible for a Sr. Citize	n exemption	You must apply by 3/1.				
For more information.	call your ass	essor at 716/942-6016				

Property description(s): 15 05 06

PENALTY SCHEDULE	Penalty/Interest	Amount	Total Due
Due By: 01/31/2014	0.00	469.55	469.55
02/28/2014	4.70	469.55	474.25
03/31/2014	9.39	469.55	478.94

TOTAL TAXES DUE

\$469.55

Apply For Third Party Notification By: 11/30/2014

CHECK BOX [] AND RETURN ENTIRE BILL FOR RECEIPT

Bill No. 000563 2014 TOWN & COUNTY TAXES 042200 RECEIVER'S STUB 20.004-1-51 Ashford Town of: Pay By: 01/31/2014 **Bank Code** 0.00 469.55 469.55 School: West Valley Central 02/28/2014 4.70 469.55 474.25 Property Address: Hillview Dr TOTAL TAXES DUE 478.94 03/31/2014 9.39 469.55 \$469.55

Harrigan Charles M Jr 5374 Hillview Dr West Valley, NY 14171



* For Fiscal Year 01/01/2014 to 12/31/2014

* Warrant Date 12/11/2013

Bill No. Sequence No.

000564

Page No.

504 1 of 1

MAKE CHECKS PAYABLE TO:

Patricia R Dashnaw, Tax Coll PO Box 306

West Valley, NY 14171 716-942-6016 ext 8

TO PAY IN PERSON

Ashford Community Center 9377 Route 240 West Valley Jan Tu/Th 8-5 W 5-7 Sat 9-11 Feb Tu 8-2 Th 12-5 Mar Tu 8-2 Th 12-5

Harrigan Charles M Jr 5374 Hillview Dr West Valley, NY 14171

SWIS S/B/L ADDRESS & LEGAL DESCRIPTION & CK DIGIT

20.004-1-54 042200 Address: 5374 Hillview Dr

Town of: Ashford

West Valley Central School:

NYS Tax & Finance School District Code:

79,800

62.00

210 - 1 Family Res Roll Sect. 1 **Parcel Dimensions:**

Account No.

95.00 X 180.00

Bank Code

Estimated State Aid:

CNTY 19,991,024

TOWN 144,476

PROPERTY TAXPAYER'S BILL OF RIGHTS

The Total Assessed Value of this property is:

The Uniform Percentage of Value used to establish assessments in your municipality was:

The assessor estimates the Full Market Value of this property as of July 1, 2012 was:

128,710

If you feel your assessment is too high, you have the right to seek a reduction in the future. For further information, please talk to your assessor or go to www.cattco.org/real_property. Please note that the period for filing complaints on the above assessment has passed.

Exemption	<u>Value</u> <u>Tax Purpose</u>	Full Value Estimate	Exemption	Value	Tax Purpose	Full Value Estimate
Cw 15 vet/	7,440 COUNTY/TOW	N 12,000				

PROPERTY TAXES Taxing Purpose	Total Tax Levy	% Change From <u>Prior Year</u>	Taxable Assessed Value or Units	Rates per \$1000 or per Unit	Tax Amount	
County Tax - 2014	1,022,579	5.0	72,360.00	13.406789	970.12	
Medicaid	600,078	-2.0	72,360.00	7.867488	569.29	
Town Tax - 2014	414,872	36.5	72,360.00	5.419489	392.15	
West Valley Fire TOTAL	167,093	0.0	79,800.00	2.094571	167.15	
West Valley Light TOTAL	9,239	0.0	79,800.00	.743235	59.31	
If 65 or over, and this is your primary residence, you may be						
eligible for a Sr. Citizen exemption. You must apply by 3/1.						
For more information, call your	assessor at 716/942-6016					

Property description(s): 15 05 06

Town Clerk/Tax Collector Office has been moved to the

Front of the building. Please use front door.

PENALTY SCHEDULE	Penaity/Interest	Amount	<u> 1 otai Due</u>	r
Due By: 01/31/2014	0.00	2,158.02	2,158.02	
02/28/2014	21.58	2,158.02	2,179.60	
03/31/2014	43.16	2,158.02	2,201.18	
		-,	_,	

TOTAL TAXES DUE

\$2,158.02

Apply For Third Party Notification By: 11/30/2014

CHECK BOX [] AND RETURN ENTIRE BILL FOR RECEIPT

Bill No. 000564 2014 TOWN & COUNTY TAXES 042200 RECEIVER'S STUB 20.004-1-54 Ashford Town of: 2,158.02 Bank Code Pay By: 01/31/2014 0.00 2.158.02 School: West Valley Central 02/28/2014 21.58 2,158.02 2,179.60 Property Address: 5374 Hillview Dr TOTAL TAXES DUE 03/31/2014 2,158.02 2,201.18 43.16 \$2,158.02

Harrigan Charles M Jr 5374 Hillview Dr West Valley, NY 14171



* For Fiscal Year 01/01/2014 to 12/31/2014

* Warrant Date 12/11/2013

Bill No. Sequence No.

000565 505

Page No.

1 of 1

MAKE CHECKS PAYABLE TO:

Patricia R Dashnaw, Tax Coll PO Box 306

West Valley, NY 14171

716-942-6016 ext 8

TO PAY IN PERSON

Ashford Community Center 9377 Route 240 West Valley Jan Tu/Th 8-5 W 5-7 Sat 9-11 Feb Tu 8-2 Th 12-5

Mar Tu 8-2 Th 12-5

Harrigan Charles M Jr 5374 Hillview Dr West Valley, NY 14171

SWIS S/B/L ADDRESS & LEGAL DESCRIPTION & CK DIGIT

20.004-1-59.3 042200 Address: Hillview Dr Town of: Ashford

West Valley Central School:

NYS Tax & Finance School District Code: 314 - Rural vac<10 Roll Sect. 1

Parcel Dimensions: 95.00 X 61.00

Account No.

Bank Code

Estimated State Aid:

62.00

CNTY 19,991,024

300

TOWN 144,476

PROPERTY TAXPAYER'S BILL OF RIGHTS The Total Assessed Value of this property is:

The Uniform Percentage of Value used to establish assessments in your municipality was:

The assessor estimates the Full Market Value of this property as of July 1, 2012 was:

If you feel your assessment is too high, you have the right to seek a reduction in the future. For further information, please talk to your assessor or go to www.cattco.org/real_property. Please note that the period for filing complaints on the above assessment has passed.

Value Tax Purpose Full Value Estimate Value Exemption Exemption Tax Purpose Full Value Estimate

PROPERTY TAXES <u>Taxing Purpose</u>		Total Tax Levy	% Change From <u>Prior Year</u>	Taxable Assessed Value or Units	Rates per \$1000 or per Unit	Tax Amount
County Tax - 2014		1,022,579	5.0	300.00	13.406789	4.02
Medicaid		600,078	-2.0	300.00	7.867488	2.36
Town Tax - 2014		414,872	36.5	300.00	5.419489	1.63
West Valley Fire	TOTAL	167,093	0.0	300.00	2.094571	0.63
West Valley Light	TOTAL	9,239	0.0	300.00	.743235	0.22
If 65 or over, and this	is your prima	ry residence, you may be				

eligible for a Sr. Citizen exemption. You must apply by 3/1. For more information, call your assessor at 716/942-6016 Town Clerk/Tax Collector Office has been moved to the Front of the building. Please use front door.

Property description(s): 15 05 06

PENALTY SCHEDULE	Penalty/Interest	Amount	Total Due	TOTAL TAVECDIE
Due By: 01/31/2014	0.00	8.86	8.86	TOTAL TAXES DUE
02/28/2014	0.09	8.86	8.95	
03/31/2014	0.18	8.86	9.04	

\$8.86

000565

\$8.86

Apply For Third Party Notification By: 11/30/2014

9.04

CHECK BOX [] AND RETURN ENTIRE BILL FOR RECEIPT

Bill No. 2014 TOWN & COUNTY TAXES 042200 20.004-1-59.3 RECEIVER'S STUB Ashford Town of: Pay By: 01/31/2014 **Bank Code** 0.00 8.86 8.86 School: West Valley Central 02/28/2014 0.09 8.86 8.95 Property Address: Hillview Dr TOTAL TAXES DUE

03/31/2014

Harrigan Charles M Jr 5374 Hillview Dr West Valley, NY 14171



8.86

0.18

* For Fiscal Year 01/01/2014 to 12/31/2014

* Warrant Date 12/11/2013

Bill No. Sequence No.

000566

Page No.

506 1 of 1

MAKE CHECKS PAYABLE TO:

Patricia R Dashnaw, Tax Coll PO Box 306

716-942-6016 ext 8

West Valley, NY 14171

TO PAY IN PERSON

Ashford Community Center 9377 Route 240 West Valley Jan Tu/Th 8-5 W 5-7 Sat 9-11 Feb Tu 8-2 Th 12-5 Mar Tu 8-2 Th 12-5

Harshbarger Larry O Harshbarger Rebecca 7087 Peters Rd Springville, NY 14141

SWIS S/B/L ADDRESS & LEGAL DESCRIPTION & CK DIGIT

19.001-2-4.2 042200 Address: 7087 Peters Rd Town of: Ashford Griffith Institute School:

NYS Tax & Finance School District Code:

69,700

62.00

112,419

210 - 1 Family Res Roll Sect. 1 **Parcel Dimensions:** 180.00 X 185.00

Account No.

Bank Code

Estimated State Aid:

CNTY 19,991,024

TOWN 144,476

PROPERTY TAXPAYER'S BILL OF RIGHTS

The Total Assessed Value of this property is: The Uniform Percentage of Value used to establish assessments in your municipality was:

The assessor estimates the Full Market Value of this property as of July 1, 2012 was:

If you feel your assessment is too high, you have the right to seek a reduction in the future. For further information, please talk to your assessor or go to www.cattco.org/real_property. Please note that the period for filing complaints on the above assessment has passed.

Value Tax Purpose Full Value Estimate Value Exemption Exemption Tax Purpose Full Value Estimate

PROPERTY TAXES Taxing Purpose	Total Tax Levy	% Change From Prior Year	Taxable Assessed Value or Units	Rates per \$1000 or per Unit	Tax Amount	
				<u></u>		
County Tax - 2014	1,022,579	5.0	69,700.00	13.406789	934.45	
Medicaid	600,078	-2.0	69,700.00	7.867488	548.36	
Town Tax - 2014	414,872	36.5	69,700.00	5.419489	377.74	
West Valley Fire TOTAL	167,093	0.0	69,700.00	2.094571	145.99	
If 65 or over, and this is your primary residence, you may be						
eligible for a Sr. Citizen exemp	ion. You must apply by 3/1.					
For more information, call your	assessor at 716/942-6016					

Property description(s): 25 06 07

Town Clerk/Tax Collector Office has been moved to the

Front of the building. Please use front door.

PENALTY SCHEDULE	Penalty/Interest	<u>Amount</u>	Total Due
Due By: 01/31/2014	0.00	2,006.54	2,006.54
02/28/2014	20.07	2,006.54	2,026.61
03/31/2014	40.13	2,006.54	2,046.67

TOTAL TAXES DUE

\$2,006.54

000566

Apply For Third Party Notification By: 11/30/2014

CHECK BOX [] AND RETURN ENTIRE BILL FOR RECEIPT

2014 TOWN & COUNTY TAXES RECEIVER'S STUB Ashford Town of: Pay By: 01/31/2014 0.00 2,006.54 School: Griffith Institute 02/28/2014 20.07 2,006.54 Property Address: 7087 Peters Rd

2,006.54 2,026.61 03/31/2014 40.13 2,006.54 2,046.67

TOTAL TAXES DUE \$2,006.54

042200 19.001-2-4.2

Bill No.

Bank Code

Harshbarger Larry O Harshbarger Rebecca 7087 Peters Rd

Springville, NY 14141



* For Fiscal Year 01/01/2014 to 12/31/2014

* Warrant Date 12/11/2013

Bill No. Sequence No.

9.55

Page No.

000568 507

1 of 1

MAKE CHECKS PAYABLE TO:

Patricia R Dashnaw, Tax Coll PO Box 306

West Valley, NY 14171 716-942-6016 ext 8

TO PAY IN PERSON

Ashford Community Center 9377 Route 240 West Valley Jan Tu/Th 8-5 W 5-7 Sat 9-11 Feb Tu 8-2 Th 12-5 Mar Tu 8-2 Th 12-5

Hartzell Edward M Jr 10285 US Rte 219 Springville, NY 14141

SWIS S/B/L ADDRESS & LEGAL DESCRIPTION & CK DIGIT

19.001-2-17.1 042200 Address: 10285 US Rte 219

Town of: Ashford

West Valley Central School:

NYS Tax & Finance School District Code:

46,500

62.00

75,000

210 - 1 Family Res Roll Sect. 1

Parcel Acreage: Account No.

Bank Code

Estimated State Aid:

CNTY 19,991,024

TOWN 144,476

PROPERTY TAXPAYER'S BILL OF RIGHTS

The Total Assessed Value of this property is:

The Uniform Percentage of Value used to establish assessments in your municipality was:

The assessor estimates the Full Market Value of this property as of July 1, 2012 was:

If you feel your assessment is too high, you have the right to seek a reduction in the future. For further information, please talk to your assessor or go to www.cattco.org/real_property. Please note that the period for filing complaints

on the above assessment has passed.

Exemption	Value	Tax Purpose	Full Value Estimate	Exemption	Value	Tax Purpose	Full Value Estimate

PROPERTY TAXES			% Change From	Taxable Assessed Value or Units	Rates per \$1000	
Taxing Purpose		Total Tax Levy	Prior Year		or per Unit	Tax Amount
County Tax - 2014		1,022,579	5.0	46,500.00	13.406789	623.42
Medicaid		600,078	-2.0	46,500.00	7.867488	365.84
Town Tax - 2014		414,872	36.5	46,500.00	5.419489	252.01
West Valley Fire	TOTAL	167,093	0.0	46,500.00	2.094571	97.40
If 65 or over, and this is	your primary	residence, you may be				
eligible for a Sr. Citizen exemption. You must apply by 3/1.						
For more information, call your assessor at 716/942-6016						
Town Clerk/Tax Collect	tor Office has	been moved to the				

Property description(s): 10 06 07

Front of the building. Please use front door.

PENALIT SCH	IEDULE <u>Penai</u>	ty/Interest	Amount	Total Due
Due By: 01/31/2	2014	0.00	1,338.67	1,338.67
02/28/2	2014	13.39	1,338.67	1,352.06
03/31/2	2014	26.77	1,338.67	1,365.44

TOTAL TAXES DUE

\$1,338.67

000568

Apply For Third Party Notification By: 11/30/2014

West Valley Central

10285 US Rte 219

CHECK BOX [] AND RETURN ENTIRE BILL FOR RECEIPT

2014 TOWN & COUNTY TAXES RECEIVER'S STUB Town of: Ashford

Pay By: 01/31/2014 0.00 1.338.67 1,338.67 02/28/2014 13.39 1,338.67 1,352.06 03/31/2014 26.77 1,338.67 1,365.44

TOTAL TAXES DUE \$1,338.67

042200 19.001-2-17.1

Bill No.

Bank Code

Hartzell Edward M Jr 10285 US Rte 219 Springville, NY 14141

School:



* For Fiscal Year 01/01/2014 to 12/31/2014

* Warrant Date 12/11/2013

Bill No. Sequence No.

51.55

Page No.

000569

508 1 of 1

MAKE CHECKS PAYABLE TO:

Patricia R Dashnaw, Tax Coll PO Box 306

West Valley, NY 14171

716-942-6016 ext 8

TO PAY IN PERSON

Ashford Community Center 9377 Route 240 West Valley Jan Tu/Th 8-5 W 5-7 Sat 9-11 Feb Tu 8-2 Th 12-5 Mar Tu 8-2 Th 12-5

Harvey Gordon H Harvey Doris M 7579 Žoar Valley Rd Springville, NY 14141

SWIS S/B/L ADDRESS & LEGAL DESCRIPTION & CK DIGIT

19.002-1-4.26 042200 Address: Us Rte 219 Town of: Ashford

West Valley Central School:

NYS Tax & Finance School District Code:

322 - Rural vac>10 Roll Sect. 1

Parcel Acreage: Account No. 1643

Bank Code

Estimated State Aid:

22,600

62.00

36,452

CNTY 19,991,024

TOWN 144,476

PROPERTY TAXPAYER'S BILL OF RIGHTS

The Total Assessed Value of this property is:

The Uniform Percentage of Value used to establish assessments in your municipality was: The assessor estimates the Full Market Value of this property as of July 1, 2012 was:

If you feel your assessment is too high, you have the right to seek a reduction in the future. For further information, please talk to your assessor or go to www.cattco.org/real_property. Please note that the period for filing complaints

on the above assessment has passed.

Value Tax Purpose Full Value Estimate Value Exemption Exemption Tax Purpose Full Value Estimate

PROPERTY TAXES		% Change From	Taxable Assessed Value or Units	Rates per \$1000		
Taxing Purpose	Total Tax Levy	Prior Year		or per Unit	Tax Amount	
County Tax - 2014	1,022,579	5.0	22,600.00	13.406789	302.99	
Medicaid	600,078	-2.0	22,600.00	7.867488	177.81	
Town Tax - 2014	414,872	36.5	22,600.00	5.419489	122.48	
If 65 or over, and this is your pri	imary residence, you may be					
eligible for a Sr. Citizen exempt	ion. You must apply by 3/1.					
For more information, call your assessor at 716/942-6016						
Town Clerk/Tax Collector Offic	e has been moved to the					

Property description(s): 75,76-6-6

Front of the building. Please use front door.

Penaity/Interest	Amount	<u> 1 otai Due</u>
0.00	603.28	603.28
6.03	603.28	609.31
12.07	603.28	615.35
	0.00 6.03	0.00 603.28 6.03 603.28

TOTAL TAXES DUE

\$603.28

000569

Apply For Third Party Notification By: 11/30/2014

CHECK BOX [] AND RETURN ENTIRE BILL FOR RECEIPT

Town of: Ashford

School: West Valley Central Property Address: Us Rte 219

Harvey Gordon H Harvey Doris M 7579 Žoar Valley Rd Springville, NY 14141

2014 TOWN & COUNTY TAXES RECEIVER'S STUB Pay By: 01/31/2014 0.00 603.28

603.28 02/28/2014 6.03 603.28 609.31 03/31/2014 615.35 12.07 603.28

042200 19.002-1-4.26 **Bank Code**

Bill No.

TOTAL TAXES DUE

\$603.28



* For Fiscal Year 01/01/2014 to 12/31/2014

* Warrant Date 12/11/2013

Bill No. Sequence No.

000570 509

Page No. 1 of 1

MAKE CHECKS PAYABLE TO:

Patricia R Dashnaw, Tax Coll PO Box 306

West Valley, NY 14171

716-942-6016 ext 8

TO PAY IN PERSON

Ashford Community Center 9377 Route 240 West Valley Jan Tu/Th 8-5 W 5-7 Sat 9-11 Feb Tu 8-2 Th 12-5

Mar Tu 8-2 Th 12-5

Haskell Jovce V 37 Howard Ave Williamsville, NY 14221

SWIS S/B/L ADDRESS & LEGAL DESCRIPTION & CK DIGIT

042200 20.004-1-20 Address: Felton Hill Rd Town of: Ashford

West Valley Central School:

NYS Tax & Finance School District Code:

6,800

62.00

10.968

312 - Vac w/imprv Roll Sect. 1 2.41

Parcel Acreage: Account No.

Bank Code

CNTY 19,991,024 **Estimated State Aid:**

TOWN 144,476

PROPERTY TAXPAYER'S BILL OF RIGHTS

The Total Assessed Value of this property is:

The Uniform Percentage of Value used to establish assessments in your municipality was:

The assessor estimates the Full Market Value of this property as of July 1, 2012 was:

If you feel your assessment is too high, you have the right to seek a reduction in the future. For further information, please talk to your assessor or go to www.cattco.org/real_property. Please note that the period for filing complaints

on the above assessment has passed.

Exemption	Value Tax	x Purpose	Full Value Estimate	Exemption	Value	Tax Purpose	Full Value Estimate

PROPERTY TAXES Taxing Purpose	<u>S</u>	Total Tax Levy	% Change From Prior Year	Taxable Assessed Value or Units	Rates per \$1000 or per Unit	Tax Amount	
Taxing Ful pose		Total Tax Levy	riidi ieai		or per cint	1 ax Amount	
County Tax - 2014		1,022,579	5.0	6,800.00	13.406789	91.17	
Medicaid		600,078	-2.0	6,800.00	7.867488	53.50	
Town Tax - 2014		414,872	36.5	6,800.00	5.419489	36.85	
West Valley Fire	TOTAL	167,093	0.0	6,800.00	2.094571	14.24	
If 65 or over, and this	is your prima	ary residence, you may be					
eligible for a Sr. Citizen exemption. You must apply by 3/1.							
For more information, call your assessor at 716/942-6016							
Town Clerk/Tax Collector Office has been moved to the							
Front of the building.	Please use fro	ont door.					

Property description(s): 07 05 06 SUB LOT 11 HIGH PINES DR

renaity/interest	Amount	<u> 1 otai Due</u>
0.00	195.76	195.76
1.96	195.76	197.72
3.92	195.76	199.68
	0.00 1.96	0.00 195.76 1.96 195.76

TOTAL TAXES DUE

\$195.76

000570

\$195.76

Apply For Third Party Notification By: 11/30/2014

Felton Hill Rd

CHECK BOX [] AND RETURN ENTIRE BILL FOR RECEIPT

2014 TOWN & COUNTY TAXES RECEIVER'S STUB Ashford Town of: Pay By: 01/31/2014 0.00 195.76 West Valley Central School:

195.76 Bank Code 02/28/2014 1.96 195.76 197.72 03/31/2014 3.92 195.76 199.68

Haskell Joyce V 37 Howard Ave Williamsville, NY 14221

Property Address:



042200 20.004-1-20

TOTAL TAXES DUE

Bill No.

* For Fiscal Year 01/01/2014 to 12/31/2014

* Warrant Date 12/11/2013

Bill No. Sequence No.

000571

Page No.

510 1 of 1

MAKE CHECKS PAYABLE TO:

Patricia R Dashnaw, Tax Coll PO Box 306

West Valley, NY 14171

716-942-6016 ext 8

TO PAY IN PERSON

Ashford Community Center 9377 Route 240 West Valley Jan Tu/Th 8-5 W 5-7 Sat 9-11 Feb Tu 8-2 Th 12-5

Mar Tu 8-2 Th 12-5

Haught Elizabeth Haught Jane L Martinez Joan M 12781 Vaughn St Springville, NY 14141

SWIS S/B/L ADDRESS & LEGAL DESCRIPTION & CK DIGIT

20.001-1-3.3 042200 Address: Heinz Rd Town of: Ashford

West Valley Central School:

NYS Tax & Finance School District Code:

6,400

62.00

10,323

314 - Rural vac<10 Roll Sect. 1 Parcel Acreage: 2.27

Account No.

Bank Code

Estimated State Aid:

CNTY 19,991,024

TOWN 144,476

PROPERTY TAXPAYER'S BILL OF RIGHTS The Total Assessed Value of this property is:

The Uniform Percentage of Value used to establish assessments in your municipality was: The assessor estimates the Full Market Value of this property as of July 1, 2012 was:

If you feel your assessment is too high, you have the right to seek a reduction in the future. For further information, please talk to your assessor or go to www.cattco.org/real_property. Please note that the period for filing complaints on the above assessment has passed.

Exemption	<u>Value</u>	Tax Purpose	Full Value Estimate	Exemption	Value	Tax Purpose	Full Value Estimate
------------------	--------------	-------------	---------------------	------------------	-------	-------------	---------------------

PROPERTY TAXES	<u>S</u>		% Change From	Taxable Assessed Value or Units	Rates per \$1000	
Taxing Purpose		Total Tax Levy	Prior Year		or per Unit	Tax Amount
County Tax - 2014		1,022,579	5.0	6,400.00	13.406789	85.80
Medicaid		600,078	-2.0	6,400.00	7.867488	50.35
Town Tax - 2014		414,872	36.5	6,400.00	5.419489	34.68
West Valley Fire	TOTAL	167,093	0.0	6,400.00	2.094571	13.41
If 65 or over, and this	is your primary	residence, you may be				
eligible for a Sr. Citize	en exemption.	You must apply by 3/1.				
For more information, call your assessor at 716/942-6016						
Town Clerk/Tax Collector Office has been moved to the						
Front of the building.	Please use front	door.				

Property description(s): 50 06 06

PENALTY SCHEDULE	Penalty/Interest	<u>Amount</u>	Total Due	TOTAL TAVECDIE
Due By: 01/31/2014	0.00	184.24	184.24	TOTAL TAXES DUE
02/28/2014	1.84	184.24	186.08	
03/31/2014	3.68	184.24	187.92	

\$184.24

Apply For Third Party Notification By: 11/30/2014

CHECK BOX [] AND RETURN ENTIRE BILL FOR RECEIPT

Bill No. 000571 2014 TOWN & COUNTY TAXES 042200 20.001-1-3.3 RECEIVER'S STUB Ashford Town of: Pay By: 01/31/2014 **Bank Code** 0.00 184.24 184.24 School: West Valley Central 02/28/2014 1.84 184.24 186.08 Property Address: Heinz Rd TOTAL TAXES DUE 187.92 03/31/2014 184.24 3.68 \$184.24

Haught Elizabeth Haught Jane L Martinez Joan M 12781 Vaughn St Springville, NY 14141



* For Fiscal Year 01/01/2014 to 12/31/2014

* Warrant Date 12/11/2013

Bill No. Sequence No.

000573

Page No.

511 1 of 1

MAKE CHECKS PAYABLE TO:

Patricia R Dashnaw, Tax Coll PO Box 306

West Valley, NY 14171

716-942-6016 ext 8

TO PAY IN PERSON

Ashford Community Center 9377 Route 240 West Valley Jan Tu/Th 8-5 W 5-7 Sat 9-11 Feb Tu 8-2 Th 12-5 Mar Tu 8-2 Th 12-5

Hauri Donald Hauri Delores 9725 Dutch Hill Rd West Valley, NY 14171

SWIS S/B/L ADDRESS & LEGAL DESCRIPTION & CK DIGIT

19.004-1-6 042200 Address: Dutch Hill Rd Town of: Ashford

West Valley Central School:

NYS Tax & Finance School District Code:

112 - Dairy farm Roll Sect. 1

148.54

Parcel Acreage: Account No. 0365

Bank Code

CNTY 19,991,024 **Estimated State Aid:** 97,000

62.00

156,452

TOWN 144,476

PROPERTY TAXPAYER'S BILL OF RIGHTS

The Total Assessed Value of this property is:

The Uniform Percentage of Value used to establish assessments in your municipality was: The assessor estimates the Full Market Value of this property as of July 1, 2012 was:

If you feel your assessment is too high, you have the right to seek a reduction in the future. For further information, please talk to your assessor or go to www.cattco.org/real_property. Please note that the period for filing complaints on the above assessment has passed.

Value Tax Purpose Full Value Estimate Value Exemption Exemption Tax Purpose Full Value Estimate Ag Dist 31,969 CO/TOWN/SCH 51,563

_	PROPERTY TAXES Taxing Purpose	<u>S</u>	Total Tax Levy	% Change From <u>Prior Year</u>	Taxable Assessed Value or Units	Rates per \$1000 or per Unit	Tax Amount
(County Tax - 2014		1,022,579	5.0	65,031.00	13.406789	871.86
1	Medicaid		600,078	-2.0	65,031.00	7.867488	511.63
7	Town Tax - 2014		414,872	36.5	65,031.00	5.419489	352.43
1	West Valley Fire	TOTAL	167,093	0.0	97,000.00	2.094571	203.17
]	If 65 or over, and this is your primary residence, you may be						
	-1: -: 1-1 - f C C:4:		37 . 1 1 2/1				

eligible for a Sr. Citizen exemption. You must apply by 3/1. For more information, call your assessor at 716/942-6016 Town Clerk/Tax Collector Office has been moved to the Front of the building. Please use front door.

MAY BE SUBJECT TO PAYMENT UNDER AG DIST LAW UNTIL 2017

Property description(s): 56 05 06

PENALTY SCHEDULE	Penalty/Interest	Amount	Total Due	TOTAL TAVECDIE
Due By: 01/31/2014	0.00	1,939.09	1,939.09	TOTAL TAXES DUE
02/28/2014	19.39	1,939.09	1,958.48	
03/31/2014	38.78	1,939.09	1,977.87	

\$1,939.09

Apply For Third Party Notification By: 11/30/2014

CHECK BOX [] AND RETURN ENTIRE BILL FOR RECEIPT

Bill No. 000573 2014 TOWN & COUNTY TAXES 042200 RECEIVER'S STUB 19.004-1-6 Ashford Town of: Pay By: 01/31/2014 **Bank Code** 0.00 1,939.09 1.939.09 School: West Valley Central 02/28/2014 19.39 1,939.09 1,958.48 Property Address: Dutch Hill Rd TOTAL TAXES DUE 03/31/2014 38.78 1,939.09 1,977.87 \$1,939.09

Hauri Donald Hauri Delores 9725 Dutch Hill Rd West Valley, NY 14171



* For Fiscal Year 01/01/2014 to 12/31/2014

* Warrant Date 12/11/2013

Bill No. Sequence No. Page No. 000574 512

512 1 of 1

MAKE CHECKS PAYABLE TO:

Patricia R Dashnaw, Tax Coll PO Box 306

716-942-6016 ext 8

West Valley, NY 14171

TO PAY IN PERSON

Ashford Community Center 9377 Route 240 West Valley Jan Tu/Th 8-5 W 5-7 Sat 9-11 Feb Tu 8-2 Th 12-5 Mar Tu 8-2 Th 12-5

Hauri Donald Hauri Delores 9725 Dutch Hill Rd West Valley, NY 14171

SWIS S/B/L ADDRESS & LEGAL DESCRIPTION & CK DIGIT

042200 19.004-2-15 Address: Dutch Hill Rd **Town of:** Ashford

School: West Valley Central

NYS Tax & Finance School District Code:

54,700

62.00

88,226

210 - 1 Family Res **Roll Sect.** 1 **Parcel Dimensions:** 190.00 X 130.00

Account No. 0362

Bank Code

Estimated State Aid:

CNTY 19,991,024

TOWN 144,476

PROPERTY TAXPAYER'S BILL OF RIGHTS

The Total Assessed Value of this property is:

The **Uniform Percentage of Value** used to establish assessments in your municipality was:

The assessor estimates the **Full Market Value** of this property **as of July 1, 2012 was:**

If you feel your assessment is too high, you have the right to seek a reduction in the future. For further information, please talk to your assessor or go to www.cattco.org/real_property. Please note that the period for filing complaints on the above assessment has passed.

Exemption Value Tax Purpose Full Value Estimate Exemption Value Tax Purpose Full Value Estimate

PROPERTY TAXES Taxing Purpose	Total Tax Levy	% Change From <u>Prior Year</u>	Taxable Assessed Value or Units	Rates per \$1000 or per Unit	Tax Amount		
Taxing I til post	Total Tax Levy	11101 Ital		or per cint	1 ax Amount		
County Tax - 2014	1,022,579	5.0	54,700.00	13.406789	733.35		
Medicaid	600,078	-2.0	54,700.00	7.867488	430.35		
Town Tax - 2014	414,872	36.5	54,700.00	5.419489	296.45		
West Valley Fire TOTAL	167,093	0.0	54,700.00	2.094571	114.57		
If 65 or over, and this is your primary residence, you may be							
eligible for a Sr. Citizen exemption.	You must apply by 3/1.						

Front of the building. Please use front door.

For more information, call your assessor at 716/942-6016 Town Clerk/Tax Collector Office has been moved to the

Property description(s): 55 05 06

PENALT	Y SCHEDULE	Penaity/Interest	<u>Amount</u>	Total Due
Due By:	01/31/2014	0.00	1,574.72	1,574.72
	02/28/2014	15.75	1,574.72	1,590.47
	03/31/2014	31.49	1,574.72	1,606.21

TOTAL TAXES DUE

\$1,574.72

Apply For Third Party Notification By: 11/30/2014

Taxes paid by _____CA CH

CHECK BOX [] AND RETURN ENTIRE BILL FOR RECEIPT

Bill No. 000574 2014 TOWN & COUNTY TAXES 042200 RECEIVER'S STUB 19.004-2-15 Ashford Town of: Pay By: 01/31/2014 **Bank Code** 0.00 1.574.72 1,574,72 School: West Valley Central 02/28/2014 15.75 1,574.72 1,590.47 Property Address: Dutch Hill Rd TOTAL TAXES DUE 03/31/2014 31.49 1,574.72 1,606.21 \$1,574.72

Hauri Donald Hauri Delores 9725 Dutch Hill Rd West Valley, NY 14171



* For Fiscal Year 01/01/2014 to 12/31/2014

* Warrant Date 12/11/2013

Bill No. Sequence No.

000575 513

Page No. 1 of 1

MAKE CHECKS PAYABLE TO:

Patricia R Dashnaw, Tax Coll PO Box 306

West Valley, NY 14171

716-942-6016 ext 8

TO PAY IN PERSON

Ashford Community Center 9377 Route 240 West Valley Jan Tu/Th 8-5 W 5-7 Sat 9-11 Feb Tu 8-2 Th 12-5

Mar Tu 8-2 Th 12-5

Hauri Donald Hauri Delores 9725 Dutch Hill Rd West Valley, NY 14171

SWIS S/B/L ADDRESS & LEGAL DESCRIPTION & CK DIGIT

19.004-2-16.1 042200

Address: 9725 Dutch Hill Rd

Town of: Ashford

West Valley Central School:

NYS Tax & Finance School District Code:

98,100

62.00

158,226

112 - Dairy farm Roll Sect. 1

Parcel Acreage: 127.78

Account No. 0364

Estimated State Aid:

Bank Code

CNTY 19,991,024

TOWN 144,476

PROPERTY TAXPAYER'S BILL OF RIGHTS

The Total Assessed Value of this property is:

The Uniform Percentage of Value used to establish assessments in your municipality was:

The assessor estimates the Full Market Value of this property as of July 1, 2012 was:

If you feel your assessment is too high, you have the right to seek a reduction in the future. For further information, please talk to your assessor or go to www.cattco.org/real_property. Please note that the period for filing complaints on the above assessment has passed.

Exemption	<u>Value Tax Purpose</u> <u>Full Value Estimate</u>	<u>Exemption</u>	Value Tax Purpose	Full Value Estimate
Wvet C/t	7,440 COUNTY/TOWN 12,000	Ag Dist	31,523 CO/TOWN/SCH	50,844
Aged C/t/s	34,049 COUNTY 54,918	Aged C/t/s	34,049 TOWN	54,918

PROPERTY TAXES Taxing Purpose	<u>S</u>	Total Tax Levy	% Change From <u>Prior Year</u>	Taxable Assessed Value or Units	Rates per \$1000 or per Unit	Tax Amount
County Tax - 2014		1,022,579	5.0	25,088.00	13.406789	336.35
Medicaid		600,078	-2.0	25,088.00	7.867488	197.38
Town Tax - 2014		414,872	36.5	25,088.00	5.419489	135.96
West Valley Fire	TOTAL	167,093	0.0	98,100.00	2.094571	205.48
If 65 or over, and this	s is your prima	ry residence, you may be				

eligible for a Sr. Citizen exemption. You must apply by 3/1. For more information, call your assessor at 716/942-6016 Town Clerk/Tax Collector Office has been moved to the Front of the building. Please use front door.

MAY BE SUBJECT TO PAYMENT UNDER AG DIST LAW UNTIL 2017

Property description(s): 55 05 06

PENALTY SCHEDULE	Penaity/Interest	<u>Amount</u>	Total Due
Due By: 01/31/2014	0.00	875.17	875.17
02/28/2014	8.75	875.17	883.92
03/31/2014	17.50	875.17	892.67

TOTAL TAXES DUE

\$875.17

Apply For Third Party Notification By: 11/30/2014

9725 Dutch Hill Rd

CHECK BOX [] AND RETURN ENTIRE BILL FOR RECEIPT

2014 TOWN & COUNTY TAXES RECEIVER'S STUB Town of: Ashford 0.00 School: West Valley Central

Pay By: 01/31/2014 02/28/2014

03/31/2014

875.17 8.75 875.17 17.50 875.17

875.17 883.92 892.67

Bill No. 000575 042200 19.004-2-16.1

Bank Code

TOTAL TAXES DUE \$875.17

Hauri Donald Hauri Delores 9725 Dutch Hill Rd West Valley, NY 14171

Property Address:



* For Fiscal Year 01/01/2014 to 12/31/2014

* Warrant Date 12/11/2013

Bill No. Sequence No.

1.30

000576 514

Page No. 1 of 1

MAKE CHECKS PAYABLE TO:

Patricia R Dashnaw, Tax Coll PO Box 306

West Valley, NY 14171

716-942-6016 ext 8

TO PAY IN PERSON

Ashford Community Center 9377 Route 240 West Valley Jan Tu/Th 8-5 W 5-7 Sat 9-11

Feb Tu 8-2 Th 12-5 Mar Tu 8-2 Th 12-5

Hauri Donald Hauri Delores 9725 Dutch Hill Rd West Valley, NY 14171 SWIS S/B/L ADDRESS & LEGAL DESCRIPTION & CK DIGIT

20.001-1-14 042200

Address: 5426 Gooseneck Rd

Town of: Ashford

West Valley Central School:

NYS Tax & Finance School District Code:

210 - 1 Family Res Roll Sect. 1

6,300

62.00

10,161

Parcel Acreage:

Account No.

Bank Code

Estimated State Aid:

CNTY 19,991,024

TOWN 144,476

PROPERTY TAXPAYER'S BILL OF RIGHTS

The Total Assessed Value of this property is:

The Uniform Percentage of Value used to establish assessments in your municipality was:

The assessor estimates the Full Market Value of this property as of July 1, 2012 was:

If you feel your assessment is too high, you have the right to seek a reduction in the future. For further information, please talk to your assessor or go to www.cattco.org/real_property. Please note that the period for filing complaints on the above assessment has passed.

For more information, call your assessor at 716/942-6016 Town Clerk/Tax Collector Office has been moved to the

Value Tax Purpose Full Value Estimate Value Exemption Exemption Tax Purpose Full Value Estimate

PROPERTY TAXES Taxing Purpose	Total Tax Levy	% Change From <u>Prior Year</u>	Taxable Assessed Value or Units	Rates per \$1000 or per Unit	Tax Amount
County Tax - 2014	1,022,579	5.0	6,300.00	13.406789	84.46
Medicaid	600,078	-2.0	6,300.00	7.867488	49.57
Town Tax - 2014	414,872	36.5	6,300.00	5.419489	34.14
School Relevy					266.88
West Valley Fire TOTAL	167,093	0.0	6,300.00	2.094571	13.20
If 65 or over, and this is your primar	ry residence, you may be				
eligible for a Sr. Citizen exemption.	You must apply by 3/1.				

Property description(s): 42/49 06 06

Front of the building. Please use front door.

PENALTY	SCHEDULE	Penalty/Interest	Amount	Total Due
Due By: 0	01/31/2014	0.00	448.25	448.25
C)2/28/2014	4.48	448.25	452.73
C	03/31/2014	8.97	448.25	457.22

TOTAL TAXES DUE

\$448.25

Apply For Third Party Notification By: 11/30/2014

CHECK BOX [] AND RETURN ENTIRE BILL FOR RECEIPT

Bill No. 2014 TOWN & COUNTY TAXES 000576 042200 RECEIVER'S STUB 20.001-1-14 Ashford Town of: Pay By: 01/31/2014 Bank Code 0.00 448.25 448.25 School: West Valley Central 02/28/2014 4.48 448.25 452.73 Property Address: 5426 Gooseneck Rd TOTAL TAXES DUE 457.22 03/31/2014 8.97 448.25 \$448.25

Hauri Donald Hauri Delores 9725 Dutch Hill Rd West Valley, NY 14171



* For Fiscal Year 01/01/2014 to 12/31/2014

* Warrant Date 12/11/2013

Bill No. Sequence No.

000577

Page No.

515 1 of 1

MAKE CHECKS PAYABLE TO:

Patricia R Dashnaw, Tax Coll PO Box 306

West Valley, NY 14171

716-942-6016 ext 8

TO PAY IN PERSON

Ashford Community Center 9377 Route 240 West Valley Jan Tu/Th 8-5 W 5-7 Sat 9-11

Feb Tu 8-2 Th 12-5 Mar Tu 8-2 Th 12-5

Hauri Donald Hauri Delores 9725 Dutch Hill Rd West Valley, NY 14171 SWIS S/B/L ADDRESS & LEGAL DESCRIPTION & CK DIGIT

20.002-3-30 042200 Address: Gooseneck Rd

Town of: Ashford

West Valley Central School:

NYS Tax & Finance School District Code:

323 - Vacant rural Roll Sect. 1 **Parcel Dimensions:** 80.00 X 110.00

500

806

62.00

Account No.

Estimated State Aid:

Bank Code

CNTY 19,991,024

TOWN 144,476

PROPERTY TAXPAYER'S BILL OF RIGHTS

The Total Assessed Value of this property is:

The Uniform Percentage of Value used to establish assessments in your municipality was:

The assessor estimates the Full Market Value of this property as of July 1, 2012 was:

If you feel your assessment is too high, you have the right to seek a reduction in the future. For further information, please talk to your assessor or go to www.cattco.org/real_property. Please note that the period for filing complaints

on the above assessment has passed.

Value Tax Purpose Full Value Estimate Value Exemption Exemption Tax Purpose Full Value Estimate

PROPERTY TAXES Taxing Purpose	Total Tax Levy	% Change From <u>Prior Year</u>	Taxable Assessed Value or Units	Rates per \$1000 or per Unit	Tax Amount
County Tax - 2014	1,022,579	5.0	500.00	13.406789	6.70
Medicaid	600,078	-2.0	500.00	7.867488	3.93
Town Tax - 2014	414,872	36.5	500.00	5.419489	2.71
School Relevy					21.19
West Valley Fire TOTA	L 167,093	0.0	500.00	2.094571	1.05
If 65 or over, and this is your j	primary residence, you may be				
eligible for a Sr. Citizen exem	ption. You must apply by 3/1.				

Front of the building. Please use front door.

For more information, call your assessor at 716/942-6016 Town Clerk/Tax Collector Office has been moved to the

Property description(s): 42 06 06

PENALTY SCHEDULE	Penalty/Interest	Amount	Total Due	TOTAL TAXE
Due By: 01/31/2014	0.00	35.58	35.58	TOTAL TAXE
02/28/2014	0.36	35.58	35.94	
03/31/2014	0.71	35.58	36.29	

ES DUE \$35.58

Apply For Third Party Notification By: 11/30/2014

CHECK BOX [] AND RETURN ENTIRE BILL FOR RECEIPT

Bill No. 2014 TOWN & COUNTY TAXES 000577 042200 RECEIVER'S STUB 20.002-3-30 Ashford Town of: Pay By: 01/31/2014 **Bank Code** 0.00 35.58 35.58 School: West Valley Central 02/28/2014 0.36 35.58 35.94 Property Address: Gooseneck Rd TOTAL TAXES DUE 03/31/2014 0.71 35.58 36.29 \$35.58

Hauri Donald Hauri Delores 9725 Dutch Hill Rd West Valley, NY 14171



* For Fiscal Year 01/01/2014 to 12/31/2014

* Warrant Date 12/11/2013

Bill No. Sequence No.

000578

Page No.

516 1 of 1

MAKE CHECKS PAYABLE TO:

Patricia R Dashnaw, Tax Coll PO Box 306

West Valley, NY 14171

716-942-6016 ext 8

TO PAY IN PERSON

Ashford Community Center 9377 Route 240 West Valley Jan Tu/Th 8-5 W 5-7 Sat 9-11

Feb Tu 8-2 Th 12-5 Mar Tu 8-2 Th 12-5

Hauri Donald H Hauri Delores J 9725 Dutch Hill Rd West Valley, NY 14171 SWIS S/B/L ADDRESS & LEGAL DESCRIPTION & CK DIGIT

042200 19.004-2-14 Address: Dutch Hill Rd Town of: Ashford

West Valley Central School:

NYS Tax & Finance School District Code:

16,200

62.00

26,129

Roll Sect. 1 270 - Mfg housing 3.69

Parcel Acreage: Account No.

Bank Code

Estimated State Aid:

CNTY 19,991,024

TOWN 144,476

PROPERTY TAXPAYER'S BILL OF RIGHTS

The Total Assessed Value of this property is:

The Uniform Percentage of Value used to establish assessments in your municipality was:

The assessor estimates the Full Market Value of this property as of July 1, 2012 was: If you feel your assessment is too high, you have the right to seek a reduction in the future. For further information,

please talk to your assessor or go to www.cattco.org/real_property. Please note that the period for filing complaints on the above assessment has passed.

Exemption	<u>Value</u> <u>Tax Purpose</u> <u>F</u>	ull Value Estimate	<u>Exemption</u>	Value	Tax Purpose	Full Value Estimate
Ag Dist	4,293 CO/TOWN/SCH	6,924				

PROPERTY TAXES		% Change From	Taxable Assessed Value or Units	Rates per \$1000			
Taxing Purpose	Total Tax Levy	Prior Year		or per Unit	Tax Amount		
County Tax - 2014	1,022,579	5.0	11,907.00	13.406789	159.63		
Medicaid	600,078	-2.0	11,907.00	7.867488	93.68		
Town Tax - 2014	414,872	36.5	11,907.00	5.419489	64.53		
West Valley Fire TOTAL	167,093	0.0	16,200.00	2.094571	33.93		
If 65 or over, and this is your primary residence, you may be							
eligible for a Sr. Citizen exemp							
For more information, call you	r assessor at 716/942-6016						

MAY BE SUBJECT TO PAYMENT UNDER AG DIST LAW UNTIL 2017

Town Clerk/Tax Collector Office has been moved to the

Front of the building. Please use front door.

Property description(s): 55 05 06

PENALTY SCHEDULE	Penalty/Interest	Amount	Total Due	TOTAL TAVECDIE
Due By: 01/31/2014	0.00	351.77	351.77	TOTAL TAXES DUE
02/28/2014	3.52	351.77	355.29	
03/31/2014	7.04	351.77	358.81	

\$351.77

Apply For Third Party Notification By: 11/30/2014

CHECK BOX [] AND RETURN ENTIRE BILL FOR RECEIPT

		2014 TOWN & (RECEIVER'S		XES		Bill No. 000578 042200 19.004-2-14	
Town of: School:	Ashford West Valley Central	Pay By: 01/31/2014	0.00	351.77	351.77	Bank Code	
Property Address:	Dutch Hill Rd	02/28/2014 03/31/2014	3.52 7.04	351.77 351.77	355.29 358.81	TOTAL TAXES DUE	

Hauri Donald H Hauri Delores J 9725 Dutch Hill Rd West Valley, NY 14171



* For Fiscal Year 01/01/2014 to 12/31/2014

* Warrant Date 12/11/2013

Bill No. Sequence No.

1.00

000579 517

Page No. 1 of 1

MAKE CHECKS PAYABLE TO:

Patricia R Dashnaw, Tax Coll

PO Box 306

West Valley, NY 14171

716-942-6016 ext 8

TO PAY IN PERSON

Ashford Community Center 9377 Route 240 West Valley Jan Tu/Th 8-5 W 5-7 Sat 9-11

Feb Tu 8-2 Th 12-5 Mar Tu 8-2 Th 12-5

Hauri Fred J

5411 Ashford Hollow Rd West Valley, NY 14171

SWIS S/B/L ADDRESS & LEGAL DESCRIPTION & CK DIGIT

042200 29.007-1-19.1

Address: 9393 Nys Rte 240

Town of: Ashford

School: West Valley Central

NYS Tax & Finance School District Code:

71,700

62.00

210 - 1 Family Res Roll Sect. 1

Parcel Acreage:

Account No. 0375

Bank Code

Estimated State Aid:

CNTY 19,991,024

TOWN 144,476

PROPERTY TAXPAYER'S BILL OF RIGHTS

The Total Assessed Value of this property is:

The **Uniform Percentage of Value** used to establish assessments in your municipality was: The assessor estimates the **Full Market Value** of this property **as of July 1, 2012 was:**

The assessor estimates the **Full Market Value** of this property **as of July 1, 2012 was:** 115,645

If you feel your assessment is too high, you have the right to seek a reduction in the future. For further information, please talk to your assessor or go to www.cattco.org/real_property. Please note that the period for filing complaints

on the above assessment has passed.

<u>Exemption</u> <u>Value Tax Purpose</u> <u>Full Value Estimate</u> <u>Exemption</u> <u>Value Tax Purpose</u> <u>Full Value Estimate</u>

PROPERTY TAXES Taxing Purpose		Total Tax Levy	% Change From <u>Prior Year</u>	Taxable Assessed Value or Units	Rates per \$1000 or per Unit	Tax Amount
County Tax - 2014		1,022,579	5.0	71,700.00	13.406789	961.27
Medicaid		600,078	-2.0	71,700.00	7.867488	564.10
Town Tax - 2014		414,872	36.5	71,700.00	5.419489	388.58
West Valley Fire 7	ΓΟΤΑL	167,093	0.0	71,700.00	2.094571	150.18
West Valley Light 7	ΓΟΤΑL	9,239	0.0	71,700.00	.743235	53.29
If 65 or over, and this is	your primar	y residence, you may be				

eligible for a Sr. Citizen exemption. You must apply by 3/1. For more information, call your assessor at 716/942-6016 Town Clerk/Tax Collector Office has been moved to the Front of the building. Please use front door.

Property description(s): 15 05 06

PENALTY SCHEDULE	Penalty/Interest	Amount	Total Due	TOTAL TAVEC DIE
Due By: 01/31/2014	0.00	2,117.42	2,117.42	TOTAL TAXES DUE
02/28/2014	21.17	2,117.42	2,138.59	
03/31/2014	42.35	2,117.42	2,159.77	

\$2,117.42

Apply For Third Party Notification By: 11/30/2014

Taxes paid by _____CA CH

CHECK BOX [] AND RETURN ENTIRE BILL FOR RECEIPT

Bill No. 000579 2014 TOWN & COUNTY TAXES 042200 29.007-1-19.1 RECEIVER'S STUB Ashford Town of: **Bank Code** Pay By: 01/31/2014 0.00 2.117.42 2.117.42 School: West Valley Central 02/28/2014 21.17 2,117.42 2,138.59 Property Address: 9393 Nys Rte 240 TOTAL TAXES DUE 03/31/2014 2,117.42 2,159.77 42.35 \$2,117.42

Hauri Fred J 5411 Ashford Hollow Rd West Valley, NY 14171



* For Fiscal Year 01/01/2014 to 12/31/2014

* Warrant Date 12/11/2013

Bill No. Sequence No.

8.25

000580 518

Page No.

1 of 1

MAKE CHECKS PAYABLE TO:

Patricia R Dashnaw, Tax Coll PO Box 306

West Valley, NY 14171

716-942-6016 ext 8

TO PAY IN PERSON

Ashford Community Center 9377 Route 240 West Valley Jan Tu/Th 8-5 W 5-7 Sat 9-11

Feb Tu 8-2 Th 12-5 Mar Tu 8-2 Th 12-5

Hauri Frederick

5411 Ashford Hollow Rd West Valley, NY 14171

SWIS S/B/L ADDRESS & LEGAL DESCRIPTION & CK DIGIT

29.001-2-9.1 042200

Address: 5411 Ashford Hollow Rd

Town of: Ashford

West Valley Central School:

NYS Tax & Finance School District Code:

210 - 1 Family Res Roll Sect. 1

Parcel Acreage:

Account No.

Bank Code

CNTY 19,991,024 **Estimated State Aid:** 31.500

62.00

50,806

TOWN 144,476

PROPERTY TAXPAYER'S BILL OF RIGHTS

The Total Assessed Value of this property is:

The Uniform Percentage of Value used to establish assessments in your municipality was:

The assessor estimates the Full Market Value of this property as of July 1, 2012 was:

If you feel your assessment is too high, you have the right to seek a reduction in the future. For further information, please talk to your assessor or go to www.cattco.org/real_property. Please note that the period for filing complaints

on the above assessment has passed.

Value Tax Purpose Full Value Estimate Value Exemption Exemption Tax Purpose Full Value Estimate

PROPERTY TAXES <u>Taxing Purpose</u>	<u>S</u>	Total Tax Levy	% Change From <u>Prior Year</u>	Taxable Assessed Value or Units	Rates per \$1000 or per Unit	Tax Amount
County Tax - 2014		1,022,579	5.0	31,500.00	13.406789	422.31
Medicaid		600,078	-2.0	31,500.00	7.867488	247.83
Town Tax - 2014		414,872	36.5	31,500.00	5.419489	170.71
West Valley Fire	TOTAL	167,093	0.0	31,500.00	2.094571	65.98
West Valley Light	TOTAL	9,239	0.0	31,500.00	.743235	23.41
If 65 or over, and this	s is your prima	ary residence, you may be				
1: 11 6 6 61.1		37 . 1 1 0/1				

eligible for a Sr. Citizen exemption. You must apply by 3/1. For more information, call your assessor at 716/942-6016 Town Clerk/Tax Collector Office has been moved to the Front of the building. Please use front door.

Property description(s): 13/21 05 06

PENALTY SCHEDULE	Penalty/Interest	Amount	Total Due	TOTAL TAVECDUE
Due By: 01/31/2014	0.00	930.24	930.24	TOTAL TAXES DUE
02/28/2014	9.30	930.24	939.54	
03/31/2014	18.60	930.24	948.84	

\$930.24

Apply For Third Party Notification By: 11/30/2014

CHECK BOX [] AND RETURN ENTIRE BILL FOR RECEIPT

Bill No. 000580 2014 TOWN & COUNTY TAXES 042200 29.001-2-9.1 RECEIVER'S STUB Ashford Town of: Pay By: 01/31/2014 **Bank Code** 0.00 930.24 930.24 School: West Valley Central 02/28/2014 9.30 930.24 939.54 Property Address: 5411 Ashford Hollow Rd TOTAL TAXES DUE 948.84 03/31/2014 18.60 930.24 \$930.24

Hauri Frederick 5411 Ashford Hollow Rd West Valley, NY 14171



* For Fiscal Year 01/01/2014 to 12/31/2014

* Warrant Date 12/11/2013

Bill No. Sequence No.

000581

Page No.

519 1 of 1

MAKE CHECKS PAYABLE TO:

Patricia R Dashnaw, Tax Coll PO Box 306

West Valley, NY 14171

716-942-6016 ext 8

TO PAY IN PERSON

Ashford Community Center 9377 Route 240 West Valley Jan Tu/Th 8-5 W 5-7 Sat 9-11

Feb Tu 8-2 Th 12-5 Mar Tu 8-2 Th 12-5

Hawley Development Corp

PO Box 987

Lockport, NY 14095

SWIS S/B/L ADDRESS & LEGAL DESCRIPTION & CK DIGIT

28.007-1-10 042200

Address: 9193 Us Rte 219

Town of: Ashford

West Valley Central School:

NYS Tax & Finance School District Code:

97,900

62.00

157,903

484 - 1 use sm bld Roll Sect. 1 **Parcel Dimensions:** 143.00 X 175.00

Account No.

Bank Code

Estimated State Aid:

CNTY 19,991,024

TOWN 144,476

PROPERTY TAXPAYER'S BILL OF RIGHTS

The Total Assessed Value of this property is:

The Uniform Percentage of Value used to establish assessments in your municipality was: The assessor estimates the Full Market Value of this property as of July 1, 2012 was:

If you feel your assessment is too high, you have the right to seek a reduction in the future. For further information, please talk to your assessor or go to www.cattco.org/real_property. Please note that the period for filing complaints on the above assessment has passed.

Value Tax Purpose Full Value Estimate Value Exemption Exemption Tax Purpose Full Value Estimate

PROPERTY TAXE Taxing Purpose	<u> </u>	Total Tax Levy	% Change From <u>Prior Year</u>	Taxable Assessed Value or Units	Rates per \$1000 or per Unit	Tax Amount
County Tax - 2014		1,022,579	5.0	97,900.00	13.406789	1,312.52
Medicaid		600,078	-2.0	97,900.00	7.867488	770.23
Town Tax - 2014		414,872	36.5	97,900.00	5.419489	530.57
West Valley Fire	TOTAL	167,093	0.0	97,900.00	2.094571	205.06
Ashford Light	TOTAL	2,311	0.0	97,900.00	.560332	54.86
If 65 or over, and thi	s is your prima	ry residence, you may be				

eligible for a Sr. Citizen exemption. You must apply by 3/1. For more information, call your assessor at 716/942-6016 Town Clerk/Tax Collector Office has been moved to the Front of the building. Please use front door.

Property description(s): 53/45 05 06

PENALTY SCHEDULE	Penalty/Interest	Amount	Total Due	TOTAL TAVECDUE
Due By: 01/31/2014	0.00	2,873.24	2,873.24	TOTAL TAXES DUE
02/28/2014	28.73	2,873.24	2,901.97	
03/31/2014	57.46	2,873.24	2,930.70	

\$2,873.24

\$2,873.24

Apply For Third Party Notification By: 11/30/2014

CHECK BOX [] AND RETURN ENTIRE BILL FOR RECEIPT

Bill No. 000581 2014 TOWN & COUNTY TAXES 042200 RECEIVER'S STUB 28.007-1-10 Ashford Town of: Pay By: 01/31/2014 **Bank Code** 0.00 2,873,24 2,873,24 School: West Valley Central 02/28/2014 28.73 2,873.24 2,901.97 Property Address: 9193 Us Rte 219 TOTAL TAXES DUE 03/31/2014 57.46 2,873.24 2,930.70

Hawley Development Corp

Inc

PO Box 987

Lockport, NY 14095



* For Fiscal Year 01/01/2014 to 12/31/2014

* Warrant Date 12/11/2013

Bill No. Sequence No.

000582 520

Page No.

1 of 1

MAKE CHECKS PAYABLE TO:

Patricia R Dashnaw, Tax Coll PO Box 306

West Valley, NY 14171 716-942-6016 ext 8

TO PAY IN PERSON

Ashford Community Center 9377 Route 240 West Valley Jan Tu/Th 8-5 W 5-7 Sat 9-11 Feb Tu 8-2 Th 12-5 Mar Tu 8-2 Th 12-5

Hawley Ryan 10863 Edies Rd Springville, NY 14141

SWIS S/B/L ADDRESS & LEGAL DESCRIPTION & CK DIGIT

10.004-1-4.5 042200 Address: 10863 Edies Rd Town of: Ashford

Griffith Institute School:

NYS Tax & Finance School District Code:

210 - 1 Family Res Roll Sect. 1

Parcel Acreage: 1.80

Account No.

Bank Code

CNTY 19,991,024 **Estimated State Aid:** 45,600

62.00

73.548

TOWN 144,476

PROPERTY TAXPAYER'S BILL OF RIGHTS

The Total Assessed Value of this property is:

Town Clerk/Tax Collector Office has been moved to the

Front of the building. Please use front door.

The Uniform Percentage of Value used to establish assessments in your municipality was: The assessor estimates the Full Market Value of this property as of July 1, 2012 was:

If you feel your assessment is too high, you have the right to seek a reduction in the future. For further information, please talk to your assessor or go to www.cattco.org/real_property. Please note that the period for filing complaints on the above assessment has passed.

Value Tax Purpose Full Value Estimate Value Exemption Exemption Tax Purpose Full Value Estimate

PROPERTY TAXES <u>Taxing Purpose</u>	<u>Total Tax Levy</u>	% Change From <u>Prior Year</u>	Taxable Assessed Value or Units	Rates per \$1000 or per Unit	Tax Amount
County Tax - 2014	1,022,579	5.0	45,600.00	13.406789	611.35
Medicaid	600,078	-2.0	45,600.00	7.867488	358.76
Town Tax - 2014	414,872	36.5	45,600.00	5.419489	247.13
West Valley Fire TOTAL	167,093	0.0	45,600.00	2.094571	95.51
If 65 or over, and this is your p	rimary residence, you may be				
eligible for a Sr. Citizen exemp	tion. You must apply by 3/1.				
For more information, call your	r assessor at 716/942-6016				

Property description(s): 74-6-6

PENALTY SCHEDULE	renaity/interest	Amount	1 otal Due	
Due By: 01/31/2014	0.00	1,312.75	1,312.75	T
02/28/2014	13.13	1,312.75	1,325.88	
03/31/2014	26.26	1,312.75	1,339.01	
		,	,	

OTAL TAXES DUE

\$1,312.75

Apply For Third Party Notification By: 11/30/2014

CHECK BOX [] AND RETURN ENTIRE BILL FOR RECEIPT

Bill No. 000582 2014 TOWN & COUNTY TAXES 042200 10.004-1-4.5 RECEIVER'S STUB Ashford Town of: Pay By: 01/31/2014 **Bank Code** 0.00 1.312.75 1.312.75 School: Griffith Institute 02/28/2014 13.13 1,312.75 1,325.88 Property Address: 10863 Edies Rd TOTAL TAXES DUE 03/31/2014 1,312.75 1,339.01 26.26 \$1,312.75

Hawley Ryan 10863 Edies Rd Springville, NY 14141



* For Fiscal Year 01/01/2014 to 12/31/2014

* Warrant Date 12/11/2013

Bill No. Sequence No.

000583 521

Page No.

521 1 of 1

MAKE CHECKS PAYABLE TO:

Patricia R Dashnaw, Tax Coll PO Box 306

West Valley, NY 14171

716-942-6016 ext 8

TO PAY IN PERSON

Ashford Community Center 9377 Route 240 West Valley Jan Tu/Th 8-5 W 5-7 Sat 9-11 Feb Tu 8-2 Th 12-5 Mar Tu 8-2 Th 12-5

Hayden Devon 291 N Central Ave Springville, NY 14141

SWIS S/B/L ADDRESS & LEGAL DESCRIPTION & CK DIGIT

042200 11.001-1-23 Address: Beech Tree Rd

Town of: Ashford

School: Griffith Institute

NYS Tax & Finance School District Code:

2,700

62.00

4,355

312 - Vac w/imprv **Roll Sect.** 1 **Parcel Dimensions:** 350.00 X 134.00

Parcel Dimensions: Account No. 0692

Bank Code

Estimated State Aid:

CNTY 19,991,024

TOWN 144,476

PROPERTY TAXPAYER'S BILL OF RIGHTS

The Total Assessed Value of this property is:

The Uniform Percentage of Value used to establish assessments in your municipality was:

The assessor estimates the Full Market Value of this property as of July 1, 2012 was:

If you feel your assessment is too high, you have the right to seek a reduction in the future. For further information, please talk to your assessor or go to www.cattco.org/real_property. Please note that the period for filing complaints on the above assessment has passed.

Exemption Value Tax Purpose Full Value Estimate Exemption Value Tax Purpose Full Value Estimate

PROPERTY TAXES <u>Taxing Purpose</u>		Total Tax Levy	% Change From <u>Prior Year</u>	Taxable Assessed Value or Units	Rates per \$1000 or per Unit	Tax Amount
County Tax - 2014		1,022,579	5.0	2,700.00	13.406789	36.20
Medicaid		600,078	-2.0	2,700.00	7.867488	21.24
Town Tax - 2014		414,872	36.5	2,700.00	5.419489	14.63
School Relevy						95.80
West Valley Fire	TOTAL	167,093	0.0	2,700.00	2.094571	5.66
If 65 or over, and this is	s your primar	y residence, you may be				
11 11 1 0 0 0 01 1		** 1 1 0/4				

eligible for a Sr. Citizen exemption. You must apply by 3/1. For more information, call your assessor at 716/942-6016 Town Clerk/Tax Collector Office has been moved to the

Front of the building. Please use front door.

Taxes from one or more prior levies remain due and owing as of 12/10/12. For payment information contact the County Treasurers Office at 716/701-3296 or 716/938-2290.

Property description(s): 54 06 06 NRF

PENALTY SCHEDULE	Penalty/Interest	<u>Amount</u>	Total Due	TOT
Due By: 01/31/2014	0.00	173.53	173.53	TOTA
02/28/2014	1.74	173.53	175.27	
03/31/2014	3.47	173.53	177.00	

OTAL TAXES DUE

\$173.53

** Prior Taxes Due **

Apply For Third Party Notification By: 11/30/2014

Taxes paid by _____CA CH

CHECK BOX [] AND RETURN ENTIRE BILL FOR RECEIPT

Bill No. 000583 2014 TOWN & COUNTY TAXES 042200 11.001-1-23 RECEIVER'S STUB Ashford Town of: Pay By: 01/31/2014 **Bank Code** 0.00 173.53 173.53 Griffith Institute School: 02/28/2014 1.74 173.53 175.27 Property Address: Beech Tree Rd TOTAL TAXES DUE 03/31/2014 3.47 173.53 177.00 \$173.53

Hayden Devon 291 N Central Ave Springville, NY 14141



* For Fiscal Year 01/01/2014 to 12/31/2014

* Warrant Date 12/11/2013

Bill No. Sequence No.

000584 522

Page No. 1 of 1

MAKE CHECKS PAYABLE TO:

Patricia R Dashnaw, Tax Coll PO Box 306

West Valley, NY 14171

716-942-6016 ext 8

TO PAY IN PERSON

Ashford Community Center 9377 Route 240 West Valley Jan Tu/Th 8-5 W 5-7 Sat 9-11 Feb Tu 8-2 Th 12-5

Mar Tu 8-2 Th 12-5

Havden Kenneth S 5594 Cole Rd West Valley, NY 14171

SWIS S/B/L ADDRESS & LEGAL DESCRIPTION & CK DIGIT

11.003-1-20 042200 Address: 5594 Cole Rd Town of: Ashford Griffith Institute School:

NYS Tax & Finance School District Code:

70,000

62.00

112,903

210 - 1 Family Res Roll Sect. 1 Parcel Acreage: 2.35

Account No.

Bank Code

Estimated State Aid:

CNTY 19,991,024

TOWN 144,476

PROPERTY TAXPAYER'S BILL OF RIGHTS

The Total Assessed Value of this property is:

The Uniform Percentage of Value used to establish assessments in your municipality was: The assessor estimates the Full Market Value of this property as of July 1, 2012 was:

If you feel your assessment is too high, you have the right to seek a reduction in the future. For further information, please talk to your assessor or go to www.cattco.org/real_property. Please note that the period for filing complaints on the above assessment has passed.

Value Tax Purpose Full Value Estimate Value Exemption Exemption Tax Purpose Full Value Estimate

PROPERTY TAXES Taxing Purpose	Total Tax Levy	% Change From Prior Year	Taxable Assessed Value or Units	Rates per \$1000	Tax Amount
Taxing Ful pose	Total Tax Levy	riidi ieai		<u>or per Unit</u>	1 ax Amount
County Tax - 2014	1,022,579	5.0	70,000.00	13.406789	938.48
Medicaid	600,078	-2.0	70,000.00	7.867488	550.72
Town Tax - 2014	414,872	36.5	70,000.00	5.419489	379.36
School Relevy					1,823.72
West Valley Fire TOTAL	167,093	0.0	70,000.00	2.094571	146.62
If 65 or over, and this is your prin	mary residence, you may be				
eligible for a Sr. Citizen exemption	on. You must apply by 3/1.				
For more information, call your a	ssessor at 716/942-6016				
Town Clerk/Tax Collector Office	has been moved to the				

Property description(s): 53 06 06

Front of the building. Please use front door.

PENALTY SCHEDULE	renaity/interest	Amount	10tai Due
Due By: 01/31/2014	0.00	3,838.90	3,838.90
02/28/2014	38.39	3,838.90	3,877.29
03/31/2014	76.78	3,838.90	3,915.68

TOTAL TAXES DUE

\$3,838.90

Apply For Third Party Notification By: 11/30/2014

CHECK BOX [] AND RETURN ENTIRE BILL FOR RECEIPT

Bill No. 000584 2014 TOWN & COUNTY TAXES 042200 RECEIVER'S STUB 11.003-1-20 Ashford Town of: Pay By: 01/31/2014 **Bank Code** 0.00 3.838.90 3.838.90 School: Griffith Institute 02/28/2014 38.39 3,838.90 3,877.29 5594 Cole Rd Property Address: TOTAL TAXES DUE 03/31/2014 76.78 3,838.90 3,915.68 \$3,838.90

Hayden Kenneth S 5594 Cole Rd West Valley, NY 14171



* For Fiscal Year 01/01/2014 to 12/31/2014

* Warrant Date 12/11/2013

Bill No. Sequence No.

000585

523 Page No. 1 of 1

MAKE CHECKS PAYABLE TO:

Patricia R Dashnaw, Tax Coll PO Box 306

West Valley, NY 14171

716-942-6016 ext 8

TO PAY IN PERSON

Ashford Community Center 9377 Route 240 West Valley Jan Tu/Th 8-5 W 5-7 Sat 9-11 Feb Tu 8-2 Th 12-5

Mar Tu 8-2 Th 12-5

Haves Richard Hayes Anita M 6142 Emerson Rd West Valley, NY 14171

SWIS S/B/L ADDRESS & LEGAL DESCRIPTION & CK DIGIT

11.003-1-3.5 042200

Address: 6142 Emerson Rd

Town of: Ashford

Griffith Institute School: NYS Tax & Finance School District Code:

270 - Mfg housing Roll Sect. 1

25,400

62.00

40,968

Parcel Dimensions: 230.00 X 233.26

Account No.

Bank Code

CNTY 19,991,024 **Estimated State Aid:**

TOWN 144,476

PROPERTY TAXPAYER'S BILL OF RIGHTS

The Total Assessed Value of this property is:

The Uniform Percentage of Value used to establish assessments in your municipality was:

The assessor estimates the Full Market Value of this property as of July 1, 2012 was:

If you feel your assessment is too high, you have the right to seek a reduction in the future. For further information, please talk to your assessor or go to www.cattco.org/real_property. Please note that the period for filing complaints

on the above assessment has passed.

Town Clerk/Tax Collector Office has been moved to the

Front of the building. Please use front door.

Exemption	<u>Value Tax Purpose</u> <u>Full</u>	Value Estimate	<u>Exemption</u>	<u>Value</u>	Tax Purpose	Full Value Estimate
Wvet C/t	3,810 COUNTY/TOWN	6,145	Dvet C/t	3,81	0 COUNTY/TOW	VN 6,145

PROPERTY TAXES Taxing Purpose	<u>Total Tax Levy</u>	% Change From <u>Prior Year</u>	Taxable Assessed Value or Units	Rates per \$1000 or per Unit	Tax Amount		
County Tax - 2014	1,022,579	5.0	17,780.00	13.406789	238.37		
Medicaid	600,078	-2.0	17,780.00	7.867488	139.88		
Town Tax - 2014	414,872	36.5	17,780.00	5.419489	96.36		
West Valley Fire TOTAL	167,093	0.0	25,400.00	2.094571	53.20		
If 65 or over, and this is your primary residence, you may be							
eligible for a Sr. Citizen exemption. You must apply by 3/1.							
For more information, call your	assessor at 716/942-6016						

Property description(s): 64 06 06

PENALTY SCHEDULE	Penalty/Interest	<u>Amount</u>	Total Due
Due By: 01/31/2014	0.00	527.81	527.81
02/28/2014	5.28	527.81	533.09
03/31/2014	10.56	527.81	538.37

TOTAL TAXES DUE

\$527.81

Apply For Third Party Notification By: 11/30/2014

CHECK BOX [] AND RETURN ENTIRE BILL FOR RECEIPT

Bill No. 000585 2014 TOWN & COUNTY TAXES 042200 11.003-1-3.5 RECEIVER'S STUB Ashford Town of: Pay By: 01/31/2014 **Bank Code** 0.00 527.81 527.81 School: Griffith Institute 02/28/2014 5.28 527.81 533.09 Property Address: 6142 Emerson Rd TOTAL TAXES DUE 03/31/2014 538.37 10.56 527.81 \$527.81

Hayes Richard Hayes Anita M 6142 Emerson Rd West Valley, NY 14171



* For Fiscal Year 01/01/2014 to 12/31/2014

* Warrant Date 12/11/2013

Bill No. Sequence No.

5.90

000586

Page No.

524 1 of 1

MAKE CHECKS PAYABLE TO:

Patricia R Dashnaw, Tax Coll PO Box 306

West Valley, NY 14171

716-942-6016 ext 8

Ashford Community Center 9377 Route 240 West Valley Jan Tu/Th 8-5 W 5-7 Sat 9-11 Feb Tu 8-2 Th 12-5

TO PAY IN PERSON

Mar Tu 8-2 Th 12-5

Hebdon Charles

6028 Beaver Meadows Rd West Valley, NY 14171

SWIS S/B/L ADDRESS & LEGAL DESCRIPTION & CK DIGIT

28.002-2-25.1 042200

Address: Ashford Hollow Rd

Town of: Ashford

West Valley Central School:

NYS Tax & Finance School District Code:

50,000

62.00

80.645

484 - 1 use sm bld Roll Sect. 1

Parcel Acreage: Account No. 0369

Bank Code

Estimated State Aid:

CNTY 19,991,024

TOWN 144,476

PROPERTY TAXPAYER'S BILL OF RIGHTS

The Total Assessed Value of this property is:

The Uniform Percentage of Value used to establish assessments in your municipality was:

The assessor estimates the Full Market Value of this property as of July 1, 2012 was:

If you feel your assessment is too high, you have the right to seek a reduction in the future. For further information, please talk to your assessor or go to www.cattco.org/real_property. Please note that the period for filing complaints

on the above assessment has passed.

Exemption	Value	Tax Purpose	Full Value Estimate	Exemption	Value	Tax Purpose	Full Value Estimate
Exchiption	v aruc	Tux Turpose	I dii value Estillate	Excliption	v aruc	Tax Turpose	Tull value Estillate

PROPERTY TAXES		% Change From	Taxable Assessed Value or Units	Rates per \$1000			
Taxing Purpose	Total Tax Levy	Prior Year		or per Unit	Tax Amount		
County Tax - 2014	1,022,579	5.0	50,000.00	13.406789	670.34		
Medicaid	600,078	-2.0	50,000.00	7.867488	393.37		
Town Tax - 2014	414,872	36.5	50,000.00	5.419489	270.97		
West Valley Fire TO	OTAL 167,093	0.0	50,000.00	2.094571	104.73		
If 65 or over, and this is y	our primary residence, you may be						
eligible for a Sr. Citizen exemption. You must apply by 3/1.							
For more information, call your assessor at 716/942-6016							
Town Clerk/Tax Collector	r Office has been moved to the						

Property description(s): 53 05 06

Front of the building. Please use front door.

1 charty/interest	Amount	Total Due
0.00	1,439.41	1,439.41
14.39	1,439.41	1,453.80
28.79	1,439.41	1,468.20
	0.00 14.39	14.39 1,439.41

TOTAL TAXES DUE

\$1,439.41

Apply For Third Party Notification By: 11/30/2014

CHECK BOX [] AND RETURN ENTIRE BILL FOR RECEIPT

Bill No. 000586 2014 TOWN & COUNTY TAXES 042200 28.002-2-25.1 RECEIVER'S STUB Ashford Town of: Pay By: 01/31/2014 **Bank Code** 0.00 1,439,41 1,439,41 School: West Valley Central 02/28/2014 14.39 1,439.41 1,453.80 Property Address: Ashford Hollow Rd TOTAL TAXES DUE 03/31/2014 28.79 1,439.41 1,468.20 \$1,439.41

Hebdon Charles 6028 Beaver Meadows Rd West Valley, NY 14171



* For Fiscal Year 01/01/2014 to 12/31/2014

* Warrant Date 12/11/2013

Bill No. Sequence No.

000589 525

nence No. 525 Page No. 1 of 1

MAKE CHECKS PAYABLE TO:

Patricia R Dashnaw, Tax Coll

PO Box 306

716-942-6016 ext 8

West Valley, NY 14171

TO PAY IN PERSON

Ashford Community Center 9377 Route 240 West Valley Jan Tu/Th 8-5 W 5-7 Sat 9-11

Feb Tu 8-2 Th 12-5 Mar Tu 8-2 Th 12-5

Hebdon Dwight D 10389 Fritz Rd West Valley, NY 14171

SWIS S/B/L ADDRESS & LEGAL DESCRIPTION & CK DIGIT

042200 20.002-2-1.1 Address: 10389 Fritz Rd

Town of: Ashford

School: West Valley Central

NYS Tax & Finance School District Code:

70,700

62.00

114.032

271 - Mfg housings Roll Sect. 1 Parcel Acreage: 27.95

Account No. 0572

Count No. 057

Bank Code

Estimated State Aid: CNTY 19,991,024

TOWN 144,476

PROPERTY TAXPAYER'S BILL OF RIGHTS

The Total Assessed Value of this property is:

The **Uniform Percentage of Value** used to establish assessments in your municipality was:

The assessor estimates the **Full Market Value** of this property **as of July 1, 2012 was:**

If you feel your assessment is too high, you have the right to seek a reduction in the future. For further information, please talk to your assessor or go to www.cattco.org/real_property. Please note that the period for filing complaints

on the above assessment has passed.

Exemption	<u>Value</u> <u>Tax Purpose</u>	Full Value Estimate	Exemption	Value	Tax Purpose	Full Value Estimate
Wvet C/t	7,440 COUNTY/TOW	N 12,000				

PROPERTY TAXES <u>Taxing Purpose</u>	<u>Total Tax Levy</u>	% Change From <u>Prior Year</u>	Taxable Assessed Value or Units	Rates per \$1000 or per Unit	Tax Amount
County Tax - 2014	1,022,579	5.0	63,260.00	13.406789	848.11
Medicaid	600,078	-2.0	63,260.00	7.867488	497.70
Town Tax - 2014	414,872	36.5	63,260.00	5.419489	342.84
School Relevy					2,208.15
West Valley Fire TOTAL	167,093	0.0	70,700.00	2.094571	148.09
If 65 or over, and this is your prir	mary residence, you may be				
eligible for a Sr. Citizen exemption	on. You must apply by 3/1.				
For more information, call your a	ssessor at 716/942-6016				

Front of the building. Please use front door.

Taxes from one or more prior levies remain due and owing as of 12/10/12. For payment information contact the County Treasurers Office at 716/701-3296 or 716/938-2290.

Town Clerk/Tax Collector Office has been moved to the

Property description(s): 36 06 06

PENALTY SCHEDULE	Penalty/Interest	<u>Amount</u>	Total Due	TO
Due By: 01/31/2014	0.00	4,044.89	4,044.89	TO
02/28/2014	40.45	4,044.89	4,085.34	
03/31/2014	80.90	4,044.89	4,125.79	

TOTAL TAXES DUE

\$4,044.89

000589

\$4,044.89

Apply For Third Party Notification By: 11/30/2014

10389 Fritz Rd

Taxes paid by _____CA CH

CHECK BOX [] AND RETURN ENTIRE BILL FOR RECEIPT

 2014 TOWN & COUNTY TAXES

 Town of:
 Ashford
 RECEIVER'S STUB

 School:
 West Valley Central
 Pay By: 01/31/2014 0.00 4,6

 Pay By:
 01/31/2014
 0.00
 4,044.89
 4,044.89

 02/28/2014
 40.45
 4,044.89
 4,085.34

 03/31/2014
 80.90
 4,044.89
 4,125.79

** Prior Taxes Due **

042200 20.002-2-1.1

TOTAL TAXES DUE

Bill No.

Bank Code

Hebdon Dwight D 10389 Fritz Rd West Valley, NY 14171

Property Address:



* For Fiscal Year 01/01/2014 to 12/31/2014

* Warrant Date 12/11/2013

Bill No. Sequence No.

3.30

000590

Page No.

526 1 of 1

MAKE CHECKS PAYABLE TO:

Patricia R Dashnaw, Tax Coll PO Box 306

716-942-6016 ext 8

West Valley, NY 14171

TO PAY IN PERSON

Ashford Community Center 9377 Route 240 West Valley Jan Tu/Th 8-5 W 5-7 Sat 9-11 Feb Tu 8-2 Th 12-5 Mar Tu 8-2 Th 12-5

Hebdon Jamie Hebdon Pauline 11647 Bolton Rd Springville, NY 14141

SWIS S/B/L ADDRESS & LEGAL DESCRIPTION & CK DIGIT

3.004-2-6.8 042200

Address: 11599 Bolton Rd

Town of: Ashford

Griffith Institute School:

NYS Tax & Finance School District Code:

314 - Rural vac<10 Roll Sect. 1

Parcel Acreage: 1420

Account No.

Bank Code

Estimated State Aid:

CNTY 19,991,024

TOWN 144,476

PROPERTY TAXPAYER'S BILL OF RIGHTS

The Total Assessed Value of this property is: 6,800 The Uniform Percentage of Value used to establish assessments in your municipality was: 62.00 The assessor estimates the Full Market Value of this property as of July 1, 2012 was: 10,968

If you feel your assessment is too high, you have the right to seek a reduction in the future. For further information, please talk to your assessor or go to www.cattco.org/real_property. Please note that the period for filing complaints on the above assessment has passed.

Exemption	Value	Tax Purpose	Full Value Estimate	<u>Exemption</u>	Value	Tax Purpose	Full Value Estimate
-----------	-------	-------------	---------------------	------------------	-------	-------------	---------------------

PROPERTY TAXES <u>Taxing Purpose</u>	Total Tax Levy	% Change From <u>Prior Year</u>	Taxable Assessed Value or Units	Rates per \$1000 or per Unit	Tax Amount	
County Tax - 2014	1,022,579	5.0	6,800.00	13.406789	91.17	
Medicaid	600,078	-2.0	6,800.00	7.867488	53.50	
Town Tax - 2014	414,872	36.5	6,800.00	5.419489	36.85	
West Valley Fire TO	OTAL 167,093	0.0	6,800.00	2.094571	14.24	
If 65 or over, and this is y	our primary residence, you may be					
eligible for a Sr. Citizen e	xemption. You must apply by 3/1.					
For more information, call your assessor at 716/942-6016						
Town Clerk/Tax Collector Office has been moved to the						
Front of the building. Plea	ase use front door.					

PENALTY SCHEDULE	Penalty/Interest	Amount	Total Due	TOTAL TAVES DIE	\$195.76
Due By: 01/31/2014	0.00	195.76	195.76	TOTAL TAXES DUE	\$195.70
02/28/2014	1.96	195.76	197.72		
03/31/2014	3 02	105.76	100.68		

Apply For Third Party Notification By: 11/30/2014

CHECK BOX [] AND RETURN ENTIRE BILL FOR RECEIPT

Bill No. 000590 2014 TOWN & COUNTY TAXES 042200 RECEIVER'S STUB 3.004-2-6.8 Ashford Town of: Pay By: 01/31/2014 **Bank Code** 0.00 195.76 195.76 School: Griffith Institute 02/28/2014 1.96 195.76 197.72 Property Address: 11599 Bolton Rd TOTAL TAXES DUE 03/31/2014 3.92 195.76 199.68 \$195.76

Hebdon Jamie Hebdon Pauline 11647 Bolton Rd Springville, NY 14141



* For Fiscal Year 01/01/2014 to 12/31/2014

* Warrant Date 12/11/2013

Bill No. Sequence No.

000591

Page No.

527 1 of 1

MAKE CHECKS PAYABLE TO:

Patricia R Dashnaw, Tax Coll PO Box 306

West Valley, NY 14171

716-942-6016 ext 8

TO PAY IN PERSON

Ashford Community Center 9377 Route 240 West Valley Jan Tu/Th 8-5 W 5-7 Sat 9-11

Feb Tu 8-2 Th 12-5 Mar Tu 8-2 Th 12-5

Hebdon Jamie A 11647 Bolton Rd

Springville, NY 14141-9503

SWIS S/B/L ADDRESS & LEGAL DESCRIPTION & CK DIGIT

3.004-2-2.2 042200

Address: 11647 Bolton Rd

Town of: Ashford

Griffith Institute School:

NYS Tax & Finance School District Code:

34,000

62.00

54.839

210 - 1 Family Res Roll Sect. 1

6.22

Parcel Acreage:

Account No.

Bank Code

Estimated State Aid:

CNTY 19,991,024

TOWN 144,476

PROPERTY TAXPAYER'S BILL OF RIGHTS

The Total Assessed Value of this property is:

The Uniform Percentage of Value used to establish assessments in your municipality was:

The assessor estimates the Full Market Value of this property as of July 1, 2012 was:

If you feel your assessment is too high, you have the right to seek a reduction in the future. For further information, please talk to your assessor or go to www.cattco.org/real_property. Please note that the period for filing complaints

on the above assessment has passed.

Value Tax Purpose Full Value Estimate Value Exemption Exemption Tax Purpose Full Value Estimate

PROPERTY TAXES		% Change From	Taxable Assessed Value or Units	Rates per \$1000	
Taxing Purpose	Total Tax Levy	Prior Year		or per Unit	Tax Amount
County Tax - 2014	1,022,579	5.0	34,000.00	13.406789	455.83
Medicaid	600,078	-2.0	34,000.00	7.867488	267.49
Town Tax - 2014	414,872	36.5	34,000.00	5.419489	184.26
West Valley Fire TOTAL	167,093	0.0	34,000.00	2.094571	71.22
If 65 or over, and this is your prin	mary residence, you may be				
1. 11 0 0 0	37 4 1 1 2/1				

eligible for a Sr. Citizen exemption. You must apply by 3/1. For more information, call your assessor at 716/942-6016 Town Clerk/Tax Collector Office has been moved to the Front of the building. Please use front door.

Property description(s): 41 06 06

PENALTY SCHEDULE	Penalty/Interest Amount		Total Due	
Due By: 01/31/2014	0.00	978.80	978.80	
02/28/2014	9.79	978.80	988.59	
03/31/2014	19.58	978.80	998.38	

TOTAL TAXES DUE

\$978.80

000591

3.004-2-2.2

Apply For Third Party Notification By: 11/30/2014

CHECK BOX [] AND RETURN ENTIRE BILL FOR RECEIPT

2014 TOWN & COUNTY TAXES RECEIVER'S STUB

Pay By: 01/31/2014 0.00 978.80 978.80 02/28/2014 9.79 978.80 988.59 03/31/2014 19.58 978.80 998.38

TOTAL TAXES DUE \$978.80

Bill No.

042200

Bank Code

Hebdon Jamie A 11647 Bolton Rd

Town of:

School:

Property Address:

Springville, NY 14141-9503

Ashford

Griffith Institute

11647 Bolton Rd



* For Fiscal Year 01/01/2014 to 12/31/2014

* Warrant Date 12/11/2013

Bill No. Sequence No.

000592 528

Page No. 1 of 1

MAKE CHECKS PAYABLE TO:

Patricia R Dashnaw, Tax Coll

PO Box 306

West Valley, NY 14171

716-942-6016 ext 8

TO PAY IN PERSON

Ashford Community Center 9377 Route 240 West Valley Jan Tu/Th 8-5 W 5-7 Sat 9-11

Feb Tu 8-2 Th 12-5 Mar Tu 8-2 Th 12-5

Hebdon Kevin Conrad Rachel A 9745 Rte 240 West Valley, NY 14171 SWIS S/B/L ADDRESS & LEGAL DESCRIPTION & CK DIGIT

20.003-2-5.1 042200

Address: 9745 Nys Rte 240

Town of: Ashford

School: West Valley Central

NYS Tax & Finance School District Code:

129,900

62.00

209,516

113 - Cattle farm Roll Sect. 1

Parcel Acreage: 125.34 Account No. 0116

Bank Code

Estimated State Aid:

CNTY 19,991,024

TOWN 144,476

PROPERTY TAXPAYER'S BILL OF RIGHTS

The Total Assessed Value of this property is:

The Uniform Percentage of Value used to establish assessments in your municipality was:

The assessor estimates the Full Market Value of this property as of July 1, 2012 was:

If you feel your assessment is too high, you have the right to seek a reduction in the future. For further information, please talk to your assessor or go to www.cattco.org/real_property. Please note that the period for filing complaints on the above assessment has passed.

Value Tax Purpose Full Value Estimate Value Exemption Exemption Tax Purpose Full Value Estimate 30,000 CO/TOWN/SCH Ag Bldg 48,387

PROPERTY TAXES		% Change From	Taxable Assessed Value or Units	Rates per \$1000			
Taxing Purpose	Total Tax Levy	Prior Year		or per Unit	Tax Amount		
County Tax - 2014	1,022,579	5.0	99,900.00	13.406789	1,339.34		
Medicaid	600,078	-2.0	99,900.00	7.867488	785.96		
Town Tax - 2014	414,872	36.5	99,900.00	5.419489	541.41		
West Valley Light TOTAL	9,239	0.0	4,700.00	.743235	3.49		
If 65 or over, and this is your primary residence, you may be							

eligible for a Sr. Citizen exemption. You must apply by 3/1. For more information, call your assessor at 716/942-6016 Town Clerk/Tax Collector Office has been moved to the Front of the building. Please use front door.

MAY BE SUBJECT TO PAYMENT UNDER RPTL 483 UNTIL 2020

Property description(s): 23 05 06

PENALTY SCHEDULE	Penalty/Interest	Amount	Total Due
Due By: 01/31/2014	0.00	2,670.20	2,670.20
02/28/2014	26.70	2,670.20	2,696.90
03/31/2014	53.40	2,670.20	2,723.60

TOTAL TAXES DUE

\$2,670.20

Apply For Third Party Notification By: 11/30/2014

CHECK BOX [] AND RETURN ENTIRE BILL FOR RECEIPT

2014 TOWN & COUNTY TAXES RECEIVER'S STUB

Pay By: 01/31/2014

02/28/2014

03/31/2014

0.00 2,670.20 26.70 2,670.20 2,670.20 53.40

2,670.20 2,696.90

2,723.60

Bill No. 000592 042200 20.003-2-5.1

Bank Code

TOTAL TAXES DUE

\$2,670.20

Hebdon Kevin Conrad Rachel A 9745 Rte 240 West Valley, NY 14171

Town of:

School:

Property Address:

Ashford

West Valley Central

9745 Nys Rte 240



* For Fiscal Year 01/01/2014 to 12/31/2014

* Warrant Date 12/11/2013

Bill No. Sequence No.

61.37

000593 529

Page No. 1 of 1

MAKE CHECKS PAYABLE TO:

Patricia R Dashnaw, Tax Coll

PO Box 306

716-942-6016 ext 8

West Valley, NY 14171

TO PAY IN PERSON

Ashford Community Center 9377 Route 240 West Valley Jan Tu/Th 8-5 W 5-7 Sat 9-11

Feb Tu 8-2 Th 12-5 Mar Tu 8-2 Th 12-5

Hebdon Kevin Conrad Rachel A 9745 Nys Rte 240 West Valley, NY 14171 SWIS S/B/L ADDRESS & LEGAL DESCRIPTION & CK DIGIT

20.004-1-64.1 042200 Address: Nys Rte 240

Town of: Ashford

School: West Valley Central

NYS Tax & Finance School District Code:

105 - Vac farmland Roll Sect. 1

Parcel Acreage: Account No.

Bank Code

Estimated State Aid: TOWN 144,476

CNTY 19,991,024

24,100

62.00

38.871

PROPERTY TAXPAYER'S BILL OF RIGHTS

The Total Assessed Value of this property is:

The Uniform Percentage of Value used to establish assessments in your municipality was:

The assessor estimates the Full Market Value of this property as of July 1, 2012 was:

If you feel your assessment is too high, you have the right to seek a reduction in the future. For further information, please talk to your assessor or go to www.cattco.org/real_property. Please note that the period for filing complaints on the above assessment has passed.

Value Tax Purpose Full Value Estimate Value Exemption Exemption Tax Purpose Full Value Estimate

PROPERTY TAXES <u>Taxing Purpose</u>	Total Tax Levy	% Change From <u>Prior Year</u>	Taxable Assessed Value or Units	Rates per \$1000 or per Unit	Tax Amount
County Tax - 2014	1,022,579	5.0	24,100.00	13.406789	323.10
Medicaid	600,078	-2.0	24,100.00	7.867488	189.61
Town Tax - 2014	414,872	36.5	24,100.00	5.419489	130.61
West Valley Fire TOTAL	167,093	0.0	24,100.00	2.094571	50.48
West Valley Light TOTAL	9,239	0.0	4,820.00	.743235	3.58
If 65 or over and this is your n	imary residence, you may be				

If 65 or over, and this is your primary residence, you may be eligible for a Sr. Citizen exemption. You must apply by 3/1. For more information, call your assessor at 716/942-6016 Town Clerk/Tax Collector Office has been moved to the Front of the building. Please use front door.

Property description(s): 15 05 06

PENALTY SCHEDULE	Penalty/Interest	Amount	Total Due
Due By: 01/31/2014	0.00	697.38	697.38
02/28/2014	6.97	697.38	704.35
03/31/2014	13.95	697.38	711.33

TOTAL TAXES DUE

\$697.38

Apply For Third Party Notification By: 11/30/2014

CHECK BOX [] AND RETURN ENTIRE BILL FOR RECEIPT

2014 TOWN & COUNTY TAXES

RECEIVER'S STUB Pay By: 01/31/2014

02/28/2014

03/31/2014

0.00 697.38 6.97 697.38

13.95

697.38 Bank Code 704.35

711.33

000593 042200 20.004-1-64.1

Bill No.

TOTAL TAXES DUE

\$697.38

Hebdon Kevin Conrad Rachel A 9745 Nvs Rte 240 West Valley, NY 14171

Town of:

School:

Property Address:

Ashford

Nys Rte 240

West Valley Central



697.38

* For Fiscal Year 01/01/2014 to 12/31/2014

* Warrant Date 12/11/2013

Bill No. Sequence No.

000595 530

Page No.

1 of 1

MAKE CHECKS PAYABLE TO:

Patricia R Dashnaw, Tax Coll PO Box 306

West Valley, NY 14171 716-942-6016 ext 8

TO PAY IN PERSON

Ashford Community Center 9377 Route 240 West Valley Jan Tu/Th 8-5 W 5-7 Sat 9-11 Feb Tu 8-2 Th 12-5

Mar Tu 8-2 Th 12-5

Heidelberger Joint Rev Tr Heidelberger Edwin 11200 Rte 240 West Valley, NY 14171

SWIS S/B/L ADDRESS & LEGAL DESCRIPTION & CK DIGIT

10.003-2-13 042200 Address: Scoby Rd Town of: Ashford Griffith Institute School:

NYS Tax & Finance School District Code:

314 - Rural vac<10 Roll Sect. 1

12.93

Parcel Acreage: 0172

Account No.

Value

Bank Code

CNTY 19,991,024 **Estimated State Aid:**

Tax Purpose

TOWN 144,476

Full Value Estimate

PROPERTY TAXPAYER'S BILL OF RIGHTS

The Total Assessed Value of this property is: 17,800 The Uniform Percentage of Value used to establish assessments in your municipality was: 62.00 The assessor estimates the Full Market Value of this property as of July 1, 2012 was: 28,710

Full Value Estimate

If you feel your assessment is too high, you have the right to seek a reduction in the future. For further information, please talk to your assessor or go to www.cattco.org/real_property. Please note that the period for filing complaints on the above assessment has passed.

5.0

-2.0

36.5

0.0

Value Tax Purpose Exemption

PROPERTY TAXES		% Change From	Taxable Assessed Value or Units	Rates per \$1000	
Taxing Purpose	Total Tax Levy	Prior Year		or per Unit	Tax Amount

Exemption

County Tax - 2014 1,022,579 Medicaid 600,078 Town Tax - 2014 414,872 West Valley Fire TOTAL 167,093 If 65 or over, and this is your primary residence, you may be eligible for a Sr. Citizen exemption. You must apply by 3/1. For more information, call your assessor at 716/942-6016 Town Clerk/Tax Collector Office has been moved to the Front of the building. Please use front door.

	or per Unit	Tax Amount
17,800.00	13.406789	238.64
17,800.00	7.867488	140.04
17,800.00	5.419489	96.47
17,800.00	2.094571	37.28

Property description(s): 53 06 07

PENALTY SCHEDULE	Penalty/Interest	Amount	Total Due	TOTAL TAXES DIE
Due By: 01/31/2014	0.00	512.43	512.43	TOTAL TAXES DUE
02/28/2014	5.12	512.43	517.55	
03/31/2014	10.25	512.43	522.68	

\$512.43

Apply For Third Party Notification By: 11/30/2014

CHECK BOX [] AND RETURN ENTIRE BILL FOR RECEIPT

		2014 TOWN & 0		XES		Bill No.	000595
Town of:	Ashford	RECEIVER'S	S STUB			042200	10.003-2-13
School:	Griffith Institute	Pay By: 01/31/2014	0.00	512.43	512.43	Bank Code	
Property Address:	Scoby Rd	02/28/2014	5.12	512.43	517.55	TOTAL T	TAXES DUE
		03/31/2014	10.25	512.43	522.68		\$512.43

Heidelberger Joint Rev Tr Heidelberger Edwin 11200 Rte 240 West Valley, NY 14171



* For Fiscal Year 01/01/2014 to 12/31/2014

* Warrant Date 12/11/2013

Bill No. Sequence No.

000596

Page No.

531

1 of 1

MAKE CHECKS PAYABLE TO:

Patricia R Dashnaw, Tax Coll PO Box 306

West Valley, NY 14171

716-942-6016 ext 8

TO PAY IN PERSON

Ashford Community Center 9377 Route 240 West Valley Jan Tu/Th 8-5 W 5-7 Sat 9-11

Feb Tu 8-2 Th 12-5 Mar Tu 8-2 Th 12-5

Heidelberger Joint Rev Tr Heidelberger Edwin 11200 NYS Rte 240 West Valley, NY 14171

SWIS S/B/L ADDRESS & LEGAL DESCRIPTION & CK DIGIT

11.001-1-31.3 042200

Address: 11200 Nys Rte 240

Town of: Ashford

Griffith Institute School:

NYS Tax & Finance School District Code:

215,400

347,419

62.00

240 - Rural res Roll Sect. 1 Parcel Acreage: 48.10

Account No. 1326

Bank Code

Estimated State Aid:

CNTY 19,991,024

TOWN 144,476

PROPERTY TAXPAYER'S BILL OF RIGHTS

The Total Assessed Value of this property is:

The Uniform Percentage of Value used to establish assessments in your municipality was: The assessor estimates the Full Market Value of this property as of July 1, 2012 was:

If you feel your assessment is too high, you have the right to seek a reduction in the future. For further information, please talk to your assessor or go to www.cattco.org/real_property. Please note that the period for filing complaints

on the above assessment has passed.

Exemption	<u>Value</u>	Tax Purpose	Full Value Estimate	Exemption	Value	Tax Purpose	Full Value Estimate
------------------	--------------	-------------	---------------------	------------------	-------	-------------	---------------------

PROPERTY TAXES		% Change From	Taxable Assessed Value or Units	Rates per \$1000		
Taxing Purpose	Total Tax Levy	Prior Year		or per Unit	Tax Amount	
County Tax - 2014	1,022,579	5.0	215,400.00	13.406789	2,887.82	
Medicaid	600,078	-2.0	215,400.00	7.867488	1,694.66	
Town Tax - 2014	414,872	36.5	215,400.00	5.419489	1,167.36	
West Valley Fire TOTAL	167,093	0.0	215,400.00	2.094571	451.17	
If 65 or over, and this is your pr	imary residence, you may be					
eligible for a Sr. Citizen exemption. You must apply by 3/1.						
For more information, call your assessor at 716/942-6016						
Town Clerk/Tax Collector Offic	e has been moved to the					

Property description(s): 60 06 06

Front of the building. Please use front door.

PENALTY SCHEDULE	Penalty/Interest	<u>Amount</u>	Total Due	TOTAL TAYES DIE
Due By: 01/31/2014	0.00	6,201.01	6,201.01	TOTAL TAXES DUE
02/28/2014	62.01	6,201.01	6,263.02	
03/31/2014	124.02	6.201.01	6.325.03	

\$6,201.01

Apply For Third Party Notification By: 11/30/2014

CHECK BOX [] AND RETURN ENTIRE BILL FOR RECEIPT

Bill No. 000596 2014 TOWN & COUNTY TAXES 042200 11.001-1-31.3 RECEIVER'S STUB Ashford Town of: Pay By: 01/31/2014 **Bank Code** 0.00 6.201.01 6.201.01 School: Griffith Institute 02/28/2014 62.01 6,201.01 6,263.02 Property Address: TOTAL TAXES DUE 11200 Nys Rte 240 03/31/2014 124.02 6,201.01 6,325.03 \$6,201.01

Heidelberger Joint Rev Tr Heidelberger Edwin 11200 NYS Rte 240 West Valley, NY 14171



* For Fiscal Year 01/01/2014 to 12/31/2014

* Warrant Date 12/11/2013

Bill No. Sequence No.

000597 532

Page No. 1 o

532 1 of 1

MAKE CHECKS PAYABLE TO:

Patricia R Dashnaw, Tax Coll PO Box 306

West Valley, NY 14171 716-942-6016 ext 8

TO PAY IN PERSON

Ashford Community Center 9377 Route 240 West Valley Jan Tu/Th 8-5 W 5-7 Sat 9-11 Feb Tu 8-2 Th 12-5 Mar Tu 8-2 Th 12-5

Heidelberger Joint Rev Tr Heidelberger Edwin 11200 Rte 240 West Valley, NY 14171

SWIS S/B/L ADDRESS & LEGAL DESCRIPTION & CK DIGIT

042200 11.003-1-19.8

Address: Cole Rd
Town of: Ashford
School: Griffith Institute

NYS Tax & Finance School District Code:

27,200

62.00

321 - Abandoned ag Roll Sect. 1

Parcel Acreage: 4
Account No. 1212

49.40

Bank Code

Estimated State Aid:

CNTY 19,991,024

TOWN 144,476

PROPERTY TAXPAYER'S BILL OF RIGHTS

The Total Assessed Value of this property is:

The Uniform Percentage of Value used to establish assessments in your municipality was: The assessor estimates the Full Market Value of this property as of July 1, 2012 was:

The assessor estimates the **Full Market Value** of this property **as of July 1, 2012 was:**43,871

If you feel your assessment is too high, you have the right to seek a reduction in the future. For further information, please talk to your assessor or go to www.cattco.org/real_property. Please note that the period for filing complaints on the above assessment has passed.

Exemption Value Tax Purpose Full Value Estimate Exemption Value Tax Purpose Full Value Estimate

PROPERTY TAXES Taxing Purpose	Total Tax Levy	% Change From <u>Prior Year</u>	Taxable Assessed Value or Units	Rates per \$1000 or per Unit	Tax Amount		
County Tax - 2014	1,022,579	5.0	27,200.00	13.406789	364.66		
Medicaid	600,078	-2.0	27,200.00	7.867488	214.00		
Town Tax - 2014	414,872	36.5	27,200.00	5.419489	147.41		
West Valley Fire TOTAL	167,093	0.0	27,200.00	2.094571	56.97		
If 65 or over, and this is your primary residence, you may be							
eligible for a Sr. Citizen exemption	You must apply by 3/1						

If 65 or over, and this is your primary residence, you may be eligible for a Sr. Citizen exemption. You must apply by 3/1. For more information, call your assessor at 716/942-6016 Town Clerk/Tax Collector Office has been moved to the Front of the building. Please use front door.

Property description(s): 52/53 06 06

F,(-)				
PENALTY SCHEDULE	Penalty/Interest	Amount	Total Due	TOTAL TAVES DIE
Due By: 01/31/2014	0.00	783.04	783.04	TOTAL TAXES DUE
02/28/2014	7.83	783.04	790.87	
03/31/2014	15.66	783 04	798 70	

\$783.04

Apply For Third Party Notification By: 11/30/2014

Taxes paid by _____CA CH

CHECK BOX [] AND RETURN ENTIRE BILL FOR RECEIPT

Bill No. 000597 2014 TOWN & COUNTY TAXES 042200 11.003-1-19.8 RECEIVER'S STUB Ashford Town of: Pay By: 01/31/2014 **Bank Code** 0.00 783.04 783.04 Griffith Institute School: 02/28/2014 7.83 783.04 790.87 Property Address: TOTAL TAXES DUE Cole Rd 03/31/2014 783.04 798.70 15.66 \$783.04

Heidelberger Joint Rev Tr Heidelberger Edwin 11200 Rte 240 West Valley, NY 14171



* For Fiscal Year 01/01/2014 to 12/31/2014

* Warrant Date 12/11/2013

Bill No. Sequence No.

1.00

000598

533

Page No. 1 of 1

MAKE CHECKS PAYABLE TO:

Patricia R Dashnaw, Tax Coll PO Box 306

West Valley, NY 14171

716-942-6016 ext 8

TO PAY IN PERSON

Ashford Community Center 9377 Route 240 West Valley Jan Tu/Th 8-5 W 5-7 Sat 9-11 Feb Tu 8-2 Th 12-5 Mar Tu 8-2 Th 12-5

Heim Donald L 5201 Riceville Rd West Valley, NY 14171

SWIS S/B/L ADDRESS & LEGAL DESCRIPTION & CK DIGIT

20.002-2-15.3 042200 Address: 5201 Riceville Rd

Town of: Ashford

West Valley Central School:

NYS Tax & Finance School District Code:

77,800

62.00

125,484

210 - 1 Family Res Roll Sect. 1

Parcel Acreage:

Account No.

Estimated State Aid:

Bank Code

CNTY 19,991,024

TOWN 144,476

PROPERTY TAXPAYER'S BILL OF RIGHTS

The Total Assessed Value of this property is:

The Uniform Percentage of Value used to establish assessments in your municipality was:

The assessor estimates the Full Market Value of this property as of July 1, 2012 was:

If you feel your assessment is too high, you have the right to seek a reduction in the future. For further information, please talk to your assessor or go to www.cattco.org/real_property. Please note that the period for filing complaints on the above assessment has passed.

Exemption	Value Tax Purpose	Full Value Estimate	<u>Exemption</u>	Value Tax Purpose	Full Value Estimate
Aged C/t/s	38,900 COUNTY	62,742	Aged C/t/s	38,900 TOWN	62,742

PROPERTY TAXES Taxing Purpose	Total Tax Levy	% Change From <u>Prior Year</u>	Taxable Assessed Value or Units	Rates per \$1000 or per Unit	Tax Amount	
County Tax - 2014	1,022,579	5.0	38,900.00	13.406789	521.52	
Medicaid	600,078	-2.0	38,900.00	7.867488	306.05	
Town Tax - 2014	414,872	36.5	38,900.00	5.419489	210.82	
West Valley Fire TC	TAL 167,093	0.0	77,800.00	2.094571	162.96	
If 65 or over, and this is yo	our primary residence, you may be					
eligible for a Sr. Citizen ex	temption. You must apply by 3/1.					
For more information, call	your assessor at 716/942-6016					
Town Clerk/Tax Collector Office has been moved to the						
Front of the building. Plea	se use front door.					

Property description(s): 36/43 06 06

Penaity/Interest	Amount	<u> 1 otai Due</u>
0.00	1,201.35	1,201.35
12.01	1,201.35	1,213.36
24.03	1,201.35	1,225.38
	0.00 12.01	0.00 1,201.35 12.01 1,201.35

TOTAL TAXES DUE

\$1,201.35

000598

Apply For Third Party Notification By: 11/30/2014

CHECK BOX [] AND RETURN ENTIRE BILL FOR RECEIPT

Bill No. 2014 TOWN & COUNTY TAXES 042200 20.002-2-15.3 RECEIVER'S STUB Ashford Town of: 1,201.35 Bank Code Pay By: 01/31/2014 0.00 1.201.35 School: West Valley Central 02/28/2014 12.01 1,201.35

1,213.36 Property Address: 5201 Riceville Rd TOTAL TAXES DUE 03/31/2014 1,201.35 1,225.38 24.03 \$1,201.35

Heim Donald L 5201 Riceville Rd West Valley, NY 14171



* For Fiscal Year 01/01/2014 to 12/31/2014

* Warrant Date 12/11/2013

Bill No. Sequence No.

000600 534

Page No.

1 of 1

MAKE CHECKS PAYABLE TO:

Patricia R Dashnaw, Tax Coll PO Box 306

716-942-6016 ext 8

Exemption

West Valley, NY 14171

TO PAY IN PERSON

Ashford Community Center 9377 Route 240 West Valley Jan Tu/Th 8-5 W 5-7 Sat 9-11 Feb Tu 8-2 Th 12-5 Mar Tu 8-2 Th 12-5

Full Value Estimate

Heim William 10227 Rte 219 Springville, NY 14141

Value

Tax Purpose

SWIS S/B/L ADDRESS & LEGAL DESCRIPTION & CK DIGIT

19.001-2-19 042200

Address: 10227 Us Rte 219

Town of: Ashford

West Valley Central School:

NYS Tax & Finance School District Code:

240 - Rural res Roll Sect. 1

Parcel Acreage:

Account No.

Bank Code

Estimated State Aid:

CNTY 19,991,024

TOWN 144,476

PROPERTY TAXPAYER'S BILL OF RIGHTS

The Total Assessed Value of this property is:

The Uniform Percentage of Value used to establish assessments in your municipality was:

The assessor estimates the Full Market Value of this property as of July 1, 2012 was:

If you feel your assessment is too high, you have the right to seek a reduction in the future. For further information,

please talk to your assessor or go to www.cattco.org/real_property. Please note that the period for filing complaints on the above assessment has passed.

125,600

70.20

62.00 202.581

Value Exemption Tax Purpose Full Value Estimate

PROPERTY TAXES		% Change From	Taxable Assessed Value or Units	Rates per \$1000			
Taxing Purpose	Total Tax Levy	Prior Year		or per Unit	Tax Amount		
County Tax - 2014	1,022,579	5.0	125,600.00	13.406789	1,683.89		
Medicaid	600,078	-2.0	125,600.00	7.867488	988.16		
Town Tax - 2014	414,872	36.5	125,600.00	5.419489	680.69		
West Valley Fire TOTAL	167,093	0.0	125,600.00	2.094571	263.08		
If 65 or over, and this is your primary residence, you may be							
eligible for a Sr. Citizen exemi	otion. You must apply by 3/1.						

For more information, call your assessor at 716/942-6016 Town Clerk/Tax Collector Office has been moved to the Front of the building. Please use front door.

Property description(s): 10 06 07

Penaity/Interest	<u>Amount</u>	<u> 1 otal Due</u>
0.00	3,615.82	3,615.82
36.16	3,615.82	3,651.98
72.32	3,615.82	3,688.14
	0.00 36.16	0.00 3,615.82 36.16 3,615.82

TOTAL TAXES DUE

\$3,615.82

Apply For Third Party Notification By: 11/30/2014

Ashford

West Valley Central

10227 Us Rte 219

CHECK BOX [] AND RETURN ENTIRE BILL FOR RECEIPT

2014 TOWN & COUNTY TAXES RECEIVER'S STUB

Pay By: 01/31/2014 0.00

02/28/2014 36.16 03/31/2014 72.32

3.615.82 3,615.82 3,615.82 3,651.98 3,615.82 3,688.14

Bill No. 000600 042200 19.001-2-19

Bank Code

TOTAL TAXES DUE

\$3,615.82

Heim William 10227 Rte 219 Springville, NY 14141

Town of:

School:

Property Address:



* For Fiscal Year 01/01/2014 to 12/31/2014

* Warrant Date 12/11/2013

Bill No. Sequence No.

9.50

000601 535

Page No. 1 of 1

MAKE CHECKS PAYABLE TO:

Patricia R Dashnaw, Tax Coll PO Box 306

West Valley, NY 14171

716-942-6016 ext 8

TO PAY IN PERSON

Ashford Community Center 9377 Route 240 West Valley Jan Tu/Th 8-5 W 5-7 Sat 9-11 Feb Tu 8-2 Th 12-5

Mar Tu 8-2 Th 12-5

Heim William 10277 Route 219 Springville, NY 14141

SWIS S/B/L ADDRESS & LEGAL DESCRIPTION & CK DIGIT

19.001-2-21.1 042200

Address: Connoisarauley Rd

Town of: Ashford

West Valley Central School:

NYS Tax & Finance School District Code:

9,400

62.00

15,161

Roll Sect. 1 105 - Vac farmland

Parcel Acreage: Account No.

Bank Code

Estimated State Aid:

CNTY 19,991,024

TOWN 144,476

PROPERTY TAXPAYER'S BILL OF RIGHTS

The Total Assessed Value of this property is:

The Uniform Percentage of Value used to establish assessments in your municipality was:

The assessor estimates the Full Market Value of this property as of July 1, 2012 was:

If you feel your assessment is too high, you have the right to seek a reduction in the future. For further information, please talk to your assessor or go to www.cattco.org/real_property. Please note that the period for filing complaints on the above assessment has passed.

	I					
Exemption	<u>Value</u> <u>Tax Purpose</u> <u>Fu</u>	ıll Value Estimate	Exemption	Value	Tax Purpose	Full Value Estimate
Ag Dist	5,400 CO/TOWN/SCH	8,710				

PROPERTY TAXES Taxing Purpose	<u>Total Tax Levy</u>	% Change From <u>Prior Year</u>	Taxable Assessed Value or Units	Rates per \$1000 or per Unit	Tax Amount		
County Tax - 2014	1,022,579	5.0	4,000.00	13.406789	53.63		
Medicaid	600,078	-2.0	4,000.00	7.867488	31.47		
Town Tax - 2014	414,872	36.5	4,000.00	5.419489	21.68		
West Valley Fire TOT	CAL 167,093	0.0	9,400.00	2.094571	19.69		
If 65 or over, and this is your primary residence, you may be							
eligible for a Sr. Citizen exemption. You must apply by 3/1.							
For more information, call your assessor at 716/942-6016							

MAY BE SUBJECT TO PAYMENT UNDER AG DIST LAW UNTIL 2017

Town Clerk/Tax Collector Office has been moved to the

Front of the building. Please use front door.

Property description(s): 10 06 07

PENALTY SCHEDULE	Penalty/Interest	Amount	Total Due	TOTAL TAYES DIE
Due By: 01/31/2014	0.00	126.47	126.47	TOTAL TAXES DUE
02/28/2014	1.26	126.47	127.73	
03/31/2014	2.53	126.47	129.00	

\$126.47

Apply For Third Party Notification By: 11/30/2014

CHECK BOX [] AND RETURN ENTIRE BILL FOR RECEIPT

T	A -1.5J	2014 TOWN & COUNTY TAXES RECEIVER'S STUB			Bill No. 000601 042200 19.001-2-21.1	
Town of: School:	Ashford West Valley Central	Pay By: 01/31/2014	0.00	126.47	126.47	Bank Code
Property Address:	Connoisarauley Rd	02/28/2014 03/31/2014	1.26 2.53	126.47 126.47	127.73 129.00	TOTAL TAXES DUE

Heim William 10277 Route 219 Springville, NY 14141



* For Fiscal Year 01/01/2014 to 12/31/2014

* Warrant Date 12/11/2013

Bill No. Sequence No.

000602

Page No.

536 1 of 1

MAKE CHECKS PAYABLE TO:

Patricia R Dashnaw, Tax Coll PO Box 306

West Valley, NY 14171

716-942-6016 ext 8

TO PAY IN PERSON

Ashford Community Center 9377 Route 240 West Valley Jan Tu/Th 8-5 W 5-7 Sat 9-11

Feb Tu 8-2 Th 12-5 Mar Tu 8-2 Th 12-5

Heim William 10267 Rte 219 Springville, NY 14141 SWIS S/B/L ADDRESS & LEGAL DESCRIPTION & CK DIGIT

19.001-2-21.9 042200

Address: 7071 Connoisarauley Rd

Town of: Ashford

School: West Valley Central

NYS Tax & Finance School District Code:

58,700

62.00

94,677

220 - 2 Family Res Roll Sect. 1

Parcel Acreage:

Account No.

Bank Code

CNTY 19,991,024 **Estimated State Aid:**

1.90

TOWN 144,476

PROPERTY TAXPAYER'S BILL OF RIGHTS

The Total Assessed Value of this property is:

The Uniform Percentage of Value used to establish assessments in your municipality was:

The assessor estimates the Full Market Value of this property as of July 1, 2012 was:

If you feel your assessment is too high, you have the right to seek a reduction in the future. For further information, please talk to your assessor or go to www.cattco.org/real_property. Please note that the period for filing complaints

on the above assessment has passed.

Value Tax Purpose Full Value Estimate Value Exemption Exemption Tax Purpose Full Value Estimate

PROPERTY TAXES		% Change From	Taxable Assessed Value or Units	Rates per \$1000			
Taxing Purpose		Total Tax Levy	Prior Year		or per Unit	Tax Amount	
County Tax - 2014		1,022,579	5.0	58,700.00	13.406789	786.98	
Medicaid		600,078	-2.0	58,700.00	7.867488	461.82	
Town Tax - 2014		414,872	36.5	58,700.00	5.419489	318.12	
West Valley Fire	TOTAL	167,093	0.0	58,700.00	2.094571	122.95	
If 65 or over, and this is your primary residence, you may be							

eligible for a Sr. Citizen exemption. You must apply by 3/1. For more information, call your assessor at 716/942-6016 Town Clerk/Tax Collector Office has been moved to the Front of the building. Please use front door.

Property description(s): 01 06 07

PENALTY SCHEDULE	Penalty/Interest	Amount	Total Due	TOTAL
Due By: 01/31/2014	0.00	1,689.87	1,689.87	TOTAL
02/28/2014	16.90	1,689.87	1,706.77	
03/31/2014	33.80	1,689.87	1,723.67	

TAXES DUE

\$1,689.87

Apply For Third Party Notification By: 11/30/2014

CHECK BOX [] AND RETURN ENTIRE BILL FOR RECEIPT

2014 TOWN & COUNTY TAXES

16.90

33.80

RECEIVER'S STUB 0.00

Pay By: 01/31/2014 02/28/2014 03/31/2014 1,689.87 1,689.87 1,689.87 1.689.87 1,706.77 1,723.67

Bill No. 000602 042200 19.001-2-21.9

Bank Code

TOTAL TAXES DUE \$1,689.87

Heim William 10267 Rte 219 Springville, NY 14141

Town of:

School:

Property Address:

Ashford

West Valley Central

7071 Connoisarauley Rd



* For Fiscal Year 01/01/2014 to 12/31/2014

* Warrant Date 12/11/2013

Bill No. Sequence No.

000603 537

Page No.

1 of 1

MAKE CHECKS PAYABLE TO:

Patricia R Dashnaw, Tax Coll PO Box 306

West Valley, NY 14171

716-942-6016 ext 8

Ag Dist

TO PAY IN PERSON

Ashford Community Center 9377 Route 240 West Valley Jan Tu/Th 8-5 W 5-7 Sat 9-11 Feb Tu 8-2 Th 12-5

Mar Tu 8-2 Th 12-5

Heim William 10277 Route 219 Springville, NY 14141

SWIS S/B/L ADDRESS & LEGAL DESCRIPTION & CK DIGIT

19.001-2-21.10 042200

Address: Connoisarauley Rd

Town of: Ashford

School: West Valley Central

NYS Tax & Finance School District Code:

10,400

62.00

16,774

322 - Rural vac>10 Roll Sect. 1

23.75

Parcel Acreage: 1279 Account No.

Estimated State Aid:

Bank Code

CNTY 19,991,024

TOWN 144,476

PROPERTY TAXPAYER'S BILL OF RIGHTS

The Total Assessed Value of this property is:

The Uniform Percentage of Value used to establish assessments in your municipality was:

2,119 CO/TOWN/SCH

The assessor estimates the Full Market Value of this property as of July 1, 2012 was:

If you feel your assessment is too high, you have the right to seek a reduction in the future. For further information,

3,418

please talk to your assessor or go to www.cattco.org/real_property. Please note that the period for filing complaints on the above assessment has passed. Value Tax Purpose Full Value Estimate Value Exemption Exemption Tax Purpose Full Value Estimate

PROPERTY TAXES		% Change From	Taxable Assessed Value or Units	Rates per \$1000	
Taxing Purpose	Total Tax Levy	Prior Year		or per Unit	Tax Amount
County Tax - 2014	1,022,579	5.0	8,281.00	13.406789	111.02
Medicaid	600,078	-2.0	8,281.00	7.867488	65.15
Town Tax - 2014	414,872	36.5	8,281.00	5.419489	44.88
West Valley Fire TOTAL	167,093	0.0	10,400.00	2.094571	21.78
If 65 or over, and this is your primar	ry residence, you may be				
11 11 1 0 0 01.1	37 . 1 1 0/1				

eligible for a Sr. Citizen exemption. You must apply by 3/1. For more information, call your assessor at 716/942-6016 Town Clerk/Tax Collector Office has been moved to the Front of the building. Please use front door.

MAY BE SUBJECT TO PAYMENT UNDER AG DIST LAW UNTIL 2017

Property description(s): 01 06 07

PENALTY SCHEDULE	Penalty/Interest	<u>Amount</u>	Total Due	,
Due By: 01/31/2014	0.00	242.83	242.83	
02/28/2014	2.43	242.83	245.26	
03/31/2014	4.86	242.83	247.69	

TOTAL TAXES DUE

\$242.83

Apply For Third Party Notification By: 11/30/2014

West Valley Central

Connoisarauley Rd

CHECK BOX [] AND RETURN ENTIRE BILL FOR RECEIPT

2014 TOWN & COUNTY TAXES RECEIVER'S STUB Ashford Town of:

Pay By: 01/31/2014 0.00 242.83 02/28/2014 2.43 242.83

4.86

03/31/2014

242.83 245.26 247.69

000603 042200 19.001-2-21.10

Bank Code

Bill No.

TOTAL TAXES DUE \$242.83

Heim William 10277 Route 219 Springville, NY 14141

School:

Property Address:



242.83

* For Fiscal Year 01/01/2014 to 12/31/2014

* Warrant Date 12/11/2013

Bill No. Sequence No.

5.25

000604 538

Page No.

1 of 1

MAKE CHECKS PAYABLE TO:

Patricia R Dashnaw, Tax Coll PO Box 306

West Valley, NY 14171

716-942-6016 ext 8

TO PAY IN PERSON

Ashford Community Center 9377 Route 240 West Valley Jan Tu/Th 8-5 W 5-7 Sat 9-11

Feb Tu 8-2 Th 12-5 Mar Tu 8-2 Th 12-5

Heim William 10227 Us Rte 219 Springville, NY 14141 SWIS S/B/L ADDRESS & LEGAL DESCRIPTION & CK DIGIT

19.001-2-25.1 042200

Address: Connoisarauley Rd

Town of: Ashford

School: West Valley Central

NYS Tax & Finance School District Code:

314 - Rural vac<10 Roll Sect. 1

Parcel Acreage:

Account No.

Bank Code

CNTY 19,991,024 **Estimated State Aid:**

1.000

62.00

1.613

TOWN 144,476

PROPERTY TAXPAYER'S BILL OF RIGHTS

The Total Assessed Value of this property is:

The Uniform Percentage of Value used to establish assessments in your municipality was: The assessor estimates the Full Market Value of this property as of July 1, 2012 was:

If you feel your assessment is too high, you have the right to seek a reduction in the future. For further information, please talk to your assessor or go to www.cattco.org/real_property. Please note that the period for filing complaints

on the above assessment has passed.

Town Clerk/Tax Collector Office has been moved to the

Front of the building. Please use front door.

Value Tax Purpose Full Value Estimate Value Exemption Exemption Tax Purpose Full Value Estimate

PROPERTY TAXES Taxing Purpose	Total Tax Levy	% Change From <u>Prior Year</u>	Taxable Assessed Value or Units	Rates per \$1000 or per Unit	Tax Amount		
County Tax - 2014	1,022,579	5.0	1,000.00	13.406789	13.41		
Medicaid	600,078	-2.0	1,000.00	7.867488	7.87		
Town Tax - 2014	414,872	36.5	1,000.00	5.419489	5.42		
West Valley Fire TOTA	AL 167,093	0.0	1,000.00	2.094571	2.09		
If 65 or over, and this is your	primary residence, you may be						
eligible for a Sr. Citizen exemption. You must apply by 3/1.							
For more information, call your assessor at 716/942-6016							

Property description(s): 2-11-6-7

PENALTY SCHEDULE	Penalty/Interest	Amount	Total Due	$T \cap T$
Due By: 01/31/2014	0.00	28.79	28.79	TOTA
02/28/2014	0.29	28.79	29.08	
03/31/2014	0.58	28.79	29.37	

AL TAXES DUE

\$28.79

Apply For Third Party Notification By: 11/30/2014

CHECK BOX [] AND RETURN ENTIRE BILL FOR RECEIPT

Bill No. 000604 2014 TOWN & COUNTY TAXES 042200 19.001-2-25.1 RECEIVER'S STUB Ashford Town of: Pay By: 01/31/2014 **Bank Code** 0.00 28.79 28.79 School: West Valley Central 02/28/2014 0.29 28.79 29.08 Property Address: TOTAL TAXES DUE Connoisarauley Rd 03/31/2014 0.58 28.79 29.37 \$28.79

Heim William 10227 Us Rte 219 Springville, NY 14141



* For Fiscal Year 01/01/2014 to 12/31/2014

* Warrant Date 12/11/2013

Bill No. Sequence No.

000605 539

Page No.

1 of 1

MAKE CHECKS PAYABLE TO:

Patricia R Dashnaw, Tax Coll PO Box 306

716-942-6016 ext 8

West Valley, NY 14171

TO PAY IN PERSON

Ashford Community Center 9377 Route 240 West Valley Jan Tu/Th 8-5 W 5-7 Sat 9-11 Feb Tu 8-2 Th 12-5 Mar Tu 8-2 Th 12-5

Heim William 10227 US Rte 219 Springville, NY 14141

SWIS S/B/L ADDRESS & LEGAL DESCRIPTION & CK DIGIT

042200 19.002-1-4.1 Address: 10100 Us Rte 219

Town of: Ashford

West Valley Central School:

NYS Tax & Finance School District Code:

Roll Sect. 1 210 - 1 Family Res 9.67

Parcel Acreage: Account No.

Bank Code

CNTY 19,991,024 **Estimated State Aid:** 43,400

62.00

70,000

TOWN 144,476

PROPERTY TAXPAYER'S BILL OF RIGHTS

The Total Assessed Value of this property is:

The Uniform Percentage of Value used to establish assessments in your municipality was: The assessor estimates the Full Market Value of this property as of July 1, 2012 was:

If you feel your assessment is too high, you have the right to seek a reduction in the future. For further information, please talk to your assessor or go to www.cattco.org/real_property. Please note that the period for filing complaints on the above assessment has passed.

Value Tax Purpose Full Value Estimate Value Tax Purpose Full Value Estimate Exemption Exemption

PROPERTY TAXES Taxing Purpose	Total Tax Levy	% Change From <u>Prior Year</u>	Taxable Assessed Value or Units	Rates per \$1000 or per Unit	Tax Amount	
County Tax - 2014	1,022,579	5.0	43,400.00	13.406789	581.85	
Medicaid	600,078	-2.0	43,400.00	7.867488	341.45	
Town Tax - 2014	414,872	36.5	43,400.00	5.419489	235.21	
West Valley Fire TOTAL	167,093	0.0	43,400.00	2.094571	90.90	
If 65 or over, and this is your primary	y residence, you may be					
eligible for a Sr. Citizen exemption. You must apply by 3/1.						
For more information, call your assessor at 716/942-6016						
Town Clerk/Tax Collector Office has	s been moved to the					

Property description(s): 75,76,-6-7,6

Front of the building. Please use front door.

PENALTY SCHEDULE	Penalty/Interest	Amount	Total Due	TOTAL TAYED DIE	¢1 240 41
Due By: 01/31/2014	0.00	1,249.41	1,249.41	TOTAL TAXES DUE	\$1,249.41
02/28/2014	12.49	1,249.41	1,261.90		
03/31/2014	24.99	1,249.41	1,274.40		

Apply For Third Party Notification By: 11/30/2014

CHECK BOX [] AND RETURN ENTIRE BILL FOR RECEIPT

		2014 TOWN	& COUNTY TA	AXES		BIII No.	000605
Town of:	Ashford	RECEIVI	ER'S STUB			042200	19.002-1-4.1
School:	West Valley Central	Pay By: 01/31/2014	0.00	1,249.41	1,249.41	Bank Code	•
Property Address:	10100 Us Rte 219	02/28/2014	12.49	1,249.41	1,261.90	TOTAL T	TAXES DUE
		03/31/2014	24.99	1,249.41	1,274.40		\$1,249.41

Heim William 10227 US Rte 219 Springville, NY 14141



* For Fiscal Year 01/01/2014 to 12/31/2014

* Warrant Date 12/11/2013

Bill No. Sequence No.

000606

Page No.

540 1 of 1

MAKE CHECKS PAYABLE TO:

Patricia R Dashnaw, Tax Coll PO Box 306

West Valley, NY 14171

716-942-6016 ext 8

TO PAY IN PERSON

Ashford Community Center 9377 Route 240 West Valley Jan Tu/Th 8-5 W 5-7 Sat 9-11 Feb Tu 8-2 Th 12-5

Mar Tu 8-2 Th 12-5

Heim William 10267 Us Rte 219 Springville, NY 14141

SWIS S/B/L ADDRESS & LEGAL DESCRIPTION & CK DIGIT

042200 19.002-1-4.28 Address: Us Rte 219 Town of: Ashford

West Valley Central School:

NYS Tax & Finance School District Code:

314 - Rural vac<10 Roll Sect. 1

8.40

Parcel Acreage:

Account No.

Bank Code

CNTY 19,991,024 **Estimated State Aid:**

7,600

62.00

12,258

TOWN 144,476

PROPERTY TAXPAYER'S BILL OF RIGHTS

The Total Assessed Value of this property is:

The Uniform Percentage of Value used to establish assessments in your municipality was: The assessor estimates the Full Market Value of this property as of July 1, 2012 was:

If you feel your assessment is too high, you have the right to seek a reduction in the future. For further information, please talk to your assessor or go to www.cattco.org/real_property. Please note that the period for filing complaints

on the above assessment has passed. -----

<u>Exemption</u>	Value	Tax Purpose	Full Value Estimate	<u>Exemption</u>	Value	Tax Purpose	Full Value Estimate

PROPERTY TAXES	m . 1 m . x	% Change From	Taxable Assessed Value or Units	Rates per \$1000		
Taxing Purpose	Total Tax Levy	<u>Prior Year</u>		<u>or per Unit</u>	Tax Amount	
County Tax - 2014	1,022,579	5.0	7,600.00	13.406789	101.89	
Medicaid	600,078	-2.0	7,600.00	7.867488	59.79	
Town Tax - 2014	414,872	36.5	7,600.00	5.419489	41.19	
West Valley Fire TO	TAL 167,093	0.0	7,600.00	2.094571	15.92	
If 65 or over, and this is yo	ur primary residence, you may be					
eligible for a Sr. Citizen ex	emption. You must apply by 3/1.					
For more information, call your assessor at 716/942-6016						
Town Clerk/Tax Collector	Office has been moved to the					

Property description(s): 75,76-6-7,6

Front of the building. Please use front door.

renaity/interest	Amount	Total Due
0.00	218.79	218.79
2.19	218.79	220.98
4.38	218.79	223.17
	0.00 2.19	0.00 218.79 2.19 218.79

TOTAL TAXES DUE

\$218.79

Apply For Third Party Notification By: 11/30/2014

CHECK BOX [] AND RETURN ENTIRE BILL FOR RECEIPT

Bill No. 000606 2014 TOWN & COUNTY TAXES 042200 19.002-1-4.28 RECEIVER'S STUB Town of: Ashford 218.79 Bank Code Pay By: 01/31/2014 0.00 218.79 School: West Valley Central 02/28/2014 2.19 218.79 220.98 Property Address: Us Rte 219 TOTAL TAXES DUE 03/31/2014 4.38 218.79 223.17 \$218.79

Heim William 10267 Us Rte 219 Springville, NY 14141



* For Fiscal Year 01/01/2014 to 12/31/2014

* Warrant Date 12/11/2013

Bill No. Sequence No.

000607 541

Roll Sect. 1

Page No.

541 1 of 1

MAKE CHECKS PAYABLE TO:

Patricia R Dashnaw, Tax Coll

PO Box 306 West Valley, NY 14171

716-942-6016 ext 8

TO PAY IN PERSON

Ashford Community Center 9377 Route 240 West Valley Jan Tu/Th 8-5 W 5-7 Sat 9-11 Feb Tu 8-2 Th 12-5 Mar Tu 8-2 Th 12-5

Heim William J 10227 Us Rte 219 Springville, NY 14141

SWIS S/B/L ADDRESS & LEGAL DESCRIPTION & CK DIGIT

042200 19.001-2-21.3 Address: Us Rte 219 **Town of:** Ashford

School: West Valley Central

NYS Tax & Finance School District Code:

449 - Other Storag **Parcel Acreage:** 1.04

Account No. 0961

Bank Code

Estimated State Aid: CNT

187,200

301.935

62.00

CNTY 19,991,024

TOWN 144,476

PROPERTY TAXPAYER'S BILL OF RIGHTS

The Total Assessed Value of this property is:

The Uniform Percentage of Value used to establish assessments in your municipality was:

The assessor estimates the Full Market Value of this property as of July 1, 2012 was:

If you feel your assessment is too high, you have the right to seek a reduction in the future. For further information, please talk to your assessor or go to www.cattco.org/real_property. Please note that the period for filing complaints on the charge agreement has pessed.

on the above assessment has passed.

Town Clerk/Tax Collector Office has been moved to the

Front of the building. Please use front door.

Exemption	<u>Value</u> <u>Tax Purpose</u>	Full Value Estimate	Exemption	Value	Tax Purpose	Full Value Estimate
Bus C/t	11,300 COUNTY/TOW	/N 18,226				

PROPERTY TAXES Taxing Purpose	<u>Total Tax Levy</u>	% Change From <u>Prior Year</u>	Taxable Assessed Value or Units	Rates per \$1000 or per Unit	Tax Amount	
County Tax - 2014	1,022,579	5.0	175,900.00	13.406789	2,358.25	
Medicaid	600,078	-2.0	175,900.00	7.867488	1,383.89	
Town Tax - 2014	414,872	36.5	175,900.00	5.419489	953.29	
West Valley Fire TOTAL	167,093	0.0	187,200.00	2.094571	392.10	
If 65 or over, and this is your primary residence, you may be						
eligible for a Sr. Citizen exemption. You must apply by 3/1.						
For more information, call your	assessor at 716/942-6016					

Property description(s): 10 06 07

Penalty/Interest	<u>Amount</u>	<u> 1 otal Due</u>
0.00	5,087.53	5,087.53
50.88	5,087.53	5,138.41
101.75	5,087.53	5,189.28
	0.00 50.88	0.00 5,087.53 50.88 5,087.53

TOTAL TAXES DUE

\$5,087.53

Apply For Third Party Notification By: 11/30/2014

Taxes paid by _____CA CF

CHECK BOX [] AND RETURN ENTIRE BILL FOR RECEIPT

Bill No. 000607 2014 TOWN & COUNTY TAXES 042200 19.001-2-21.3 RECEIVER'S STUB Town of: Ashford Pay By: 01/31/2014 **Bank Code** 0.00 5.087.53 5.087.53 School: West Valley Central 02/28/2014 50.88 5,087.53 5,138.41 Property Address: Us Rte 219 TOTAL TAXES DUE 03/31/2014 101.75 5,087.53 5,189.28 \$5,087.53

Heim William J 10227 Us Rte 219 Springville, NY 14141



* For Fiscal Year 01/01/2014 to 12/31/2014

* Warrant Date 12/11/2013

Bill No. Sequence No.

000608

Page No.

542 1 of 1

MAKE CHECKS PAYABLE TO:

Patricia R Dashnaw, Tax Coll PO Box 306

West Valley, NY 14171 716-942-6016 ext 8

TO PAY IN PERSON

Ashford Community Center 9377 Route 240 West Valley Jan Tu/Th 8-5 W 5-7 Sat 9-11 Feb Tu 8-2 Th 12-5 Mar Tu 8-2 Th 12-5

Heim William J 10227 Us Rte 219 Springville, NY 14141

SWIS S/B/L ADDRESS & LEGAL DESCRIPTION & CK DIGIT

19.002-1-4.9 042200

Address: 10227 Us Rte 219 Rd

Town of: Ashford

West Valley Central School:

NYS Tax & Finance School District Code:

240 - Rural res Roll Sect. 1

12.52

Parcel Acreage: Account No. 1181

Bank Code

CNTY 19,991,024 **Estimated State Aid:**

97,000

62.00

156,452

TOWN 144,476

PROPERTY TAXPAYER'S BILL OF RIGHTS

The Total Assessed Value of this property is:

The Uniform Percentage of Value used to establish assessments in your municipality was:

The assessor estimates the Full Market Value of this property as of July 1, 2012 was:

If you feel your assessment is too high, you have the right to seek a reduction in the future. For further information, please talk to your assessor or go to www.cattco.org/real_property. Please note that the period for filing complaints on the above assessment has passed.

Value Tax Purpose Full Value Estimate Value Exemption Exemption Tax Purpose Full Value Estimate

PROPERTY TAXES	<u>S</u>		% Change From	Taxable Assessed Value or Units	Rates per \$1000			
Taxing Purpose		Total Tax Levy	Prior Year		or per Unit	Tax Amount		
County Tax - 2014		1,022,579	5.0	97,000.00	13.406789	1,300.46		
Medicaid		600,078	-2.0	97,000.00	7.867488	763.15		
Town Tax - 2014		414,872	36.5	97,000.00	5.419489	525.69		
West Valley Fire	TOTAL	167,093	0.0	97,000.00	2.094571	203.17		
If 65 or over, and this	If 65 or over, and this is your primary residence, you may be							
eligible for a Sr. Citizen exemption. You must apply by 3/1.								
For more information	, call your ass	sessor at 716/942-6016						

Property description(s): 10/76 06 06/07

Front of the building. Please use front door.

Town Clerk/Tax Collector Office has been moved to the

PENALTY SCHEDULE	Penalty/Interest	Amount	Total Due
Due By: 01/31/2014	0.00	2,792.47	2,792.47
02/28/2014	27.92	2,792.47	2,820.39
03/31/2014	55.85	2,792.47	2,848.32

TOTAL TAXES DUE

\$2,792.47

000608

Apply For Third Party Notification By: 11/30/2014

CHECK BOX [] AND RETURN ENTIRE BILL FOR RECEIPT

Bill No. 2014 TOWN & COUNTY TAXES 042200 19.002-1-4.9 RECEIVER'S STUB Ashford Town of: **Bank Code** Pay By: 01/31/2014 0.00 2,792,47 2,792,47 School: West Valley Central Property Address: 10227 Us Rte 219 Rd

02/28/2014 27.92 2,792.47 2,820.39 TOTAL TAXES DUE 03/31/2014 55.85 2,792.47 2,848.32 \$2,792.47

Heim William J 10227 Us Rte 219 Springville, NY 14141



* For Fiscal Year 01/01/2014 to 12/31/2014

* Warrant Date 12/11/2013

Bill No. Sequence No.

000609 543

Page No.

543 1 of 1

MAKE CHECKS PAYABLE TO:

Patricia R Dashnaw, Tax Coll

West Valley, NY 14171

716-942-6016 ext 8

PO Box 306

TO PAY IN PERSON

Ashford Community Center 9377 Route 240 West Valley Jan Tu/Th 8-5 W 5-7 Sat 9-11

Feb Tu 8-2 Th 12-5 Mar Tu 8-2 Th 12-5

Heim Willilam J 10227 Rte 219 Springville, NY 14141 SWIS S/B/L ADDRESS & LEGAL DESCRIPTION & CK DIGIT

042200 19.002-1-4.11

Address: Connoisaurauley Rd

Town of: Ashford

School: West Valley Central

NYS Tax & Finance School District Code:

72,400

62.00

116,774

411 - Apartment Roll Sect. 1

Parcel Acreage: 2.95

Account No. 1294

Bank Code

Estimated State Aid:

CNTY 19,991,024

TOWN 144,476

PROPERTY TAXPAYER'S BILL OF RIGHTS

The Total Assessed Value of this property is:

Town Clerk/Tax Collector Office has been moved to the

Front of the building. Please use front door.

The **Uniform Percentage of Value** used to establish assessments in your municipality was: The assessor estimates the **Full Market Value** of this property **as of July 1, 2012 was:**

If you feel your assessment is too high, you have the right to seek a reduction in the future. For further information, please talk to your assessor or go to www.cattco.org/real_property. Please note that the period for filing complaints on the above assessment has passed.

Exemption Value Tax Purpose Full Value Estimate Exemption Value Tax Purpose Full Value Estimate

PROPERTY TAXES Taxing Purpose	<u>s</u>	Total Tax Levy	% Change From <u>Prior Year</u>	Taxable Assessed Value or Units	Rates per \$1000 or per Unit	Tax Amount	
County Tax - 2014		1,022,579	5.0	72,400.00	13.406789	970.65	
Medicaid		600,078	-2.0	72,400.00	7.867488	569.61	
Town Tax - 2014		414,872	36.5	72,400.00	5.419489	392.37	
West Valley Fire	TOTAL	167,093	0.0	72,400.00	2.094571	151.65	
If 65 or over, and this	If 65 or over, and this is your primary residence, you may be						
eligible for a Sr. Citizen exemption. You must apply by 3/1.							
For more information	, call your ass	sessor at 716/942-6016					

Property description(s): 1/6/7

PENALTY S	CHEDULE <u>Penai</u>	<u>ty/interest</u> A	mount	Total Due	TOTAL TAYED DIE
Due By: 01/3	31/2014	0.00	2,084.28	2,084.28	TOTAL TAXES DUE
02/2	28/2014	20.84	2,084.28	2,105.12	
03/.	31/2014	41.69	2,084.28	2,125.97	

\$2,084.28

Apply For Third Party Notification By: 11/30/2014

Taxes paid by _____CA CH

CHECK BOX [] AND RETURN ENTIRE BILL FOR RECEIPT

Bill No. 000609 2014 TOWN & COUNTY TAXES 042200 19.002-1-4.11 RECEIVER'S STUB Ashford Town of: Pay By: 01/31/2014 **Bank Code** 0.00 2.084.28 2.084.28 School: West Valley Central 02/28/2014 20.84 2,084.28 2,105.12 Property Address: Connoisaurauley Rd TOTAL TAXES DUE 03/31/2014 41.69 2,084.28 2,125.97 \$2,084.28

Heim Willilam J 10227 Rte 219 Springville, NY 14141



* For Fiscal Year 01/01/2014 to 12/31/2014

* Warrant Date 12/11/2013

Bill No. Sequence No.

1.90

000610 544

Page No.

1 of 1

Roll Sect. 1

MAKE CHECKS PAYABLE TO:

Patricia R Dashnaw, Tax Coll PO Box 306

West Valley, NY 14171

716-942-6016 ext 8

TO PAY IN PERSON

Ashford Community Center 9377 Route 240 West Valley Jan Tu/Th 8-5 W 5-7 Sat 9-11

Feb Tu 8-2 Th 12-5 Mar Tu 8-2 Th 12-5

Heinen Frank

6338 Thomas Corners Rd West Valley, NY 14171

SWIS S/B/L ADDRESS & LEGAL DESCRIPTION & CK DIGIT

10.002-1-6 042200

6338 Thomas Corners Rd Address:

Town of: Ashford

Griffith Institute School:

NYS Tax & Finance School District Code:

270 - Mfg housing

56,000

62.00

90.323

Parcel Acreage:

Account No.

Estimated State Aid:

Bank Code

CNTY 19,991,024

TOWN 144,476

PROPERTY TAXPAYER'S BILL OF RIGHTS

The Total Assessed Value of this property is:

The Uniform Percentage of Value used to establish assessments in your municipality was:

The assessor estimates the Full Market Value of this property as of July 1, 2012 was:

If you feel your assessment is too high, you have the right to seek a reduction in the future. For further information, please talk to your assessor or go to www.cattco.org/real_property. Please note that the period for filing complaints on the above assessment has passed.

Exemption	Value	Tax Purpose	Full Value Estimate	Exemption	Value	Tax Purpose	Full Value Estimate
Exchiption	v aruc	Tux Turpose	I dii value Estillate	Excliption	v aruc	Tax Turpose	Tull value Estillate

PROPERTY TAXES <u>Taxing Purpose</u>	Total Tax Levy	% Change From <u>Prior Year</u>	Taxable Assessed Value or Units	Rates per \$1000 or per Unit	Tax Amount
County Tax - 2014	1,022,579	5.0	56,000.00	13.406789	750.78
Medicaid	600,078	-2.0	56,000.00	7.867488	440.58
Town Tax - 2014	414,872	36.5	56,000.00	5.419489	303.49
School Relevy					1,326.99
West Valley Fire TOTAL	167,093	0.0	56,000.00	2.094571	117.30
If 65 or over, and this is your prin	nary residence, you may be				
1: 11.1 C C C'	37 4 1 1 2/1				

eligible for a Sr. Citizen exemption. You must apply by 3/1. For more information, call your assessor at 716/942-6016 Town Clerk/Tax Collector Office has been moved to the

Front of the building. Please use front door.

Taxes from one or more prior levies remain due and owing as of 12/10/12. For payment information contact the County Treasurers Office at 716/701-3296 or 716/938-2290.

Property description(s): 70 06 06

PENALTY SCHEDULE	Penaity/Interest	Amount	Total Due	
Due By: 01/31/2014	0.00	2,939.14	2,939.14	
02/28/2014	29.39	2,939.14	2,968.53	
03/31/2014	58.78	2,939.14	2,997.92	

TOTAL TAXES DUE

\$2,939.14

000610

10.002-1-6

Apply For Third Party Notification By: 11/30/2014

CHECK BOX [] AND RETURN ENTIRE BILL FOR RECEIPT

2014 TOWN & COUNTY TAXES RECEIVER'S STUB

Pay By: 01/31/2014 0.00 2,939,14 2,939,14 02/28/2014 29.39 2,939.14 2,968.53 03/31/2014 58.78 2,939.14 2,997.92

TOTAL TAXES DUE \$2,939.14

** Prior Taxes Due **

Bill No.

Bank Code

042200

Heinen Frank

Property Address:

Town of:

School:

6338 Thomas Corners Rd West Valley, NY 14171

Ashford

Griffith Institute

6338 Thomas Corners Rd



* For Fiscal Year 01/01/2014 to 12/31/2014

* Warrant Date 12/11/2013

Bill No. Sequence No.

000611

Page No.

545 1 of 1

MAKE CHECKS PAYABLE TO:

Patricia R Dashnaw, Tax Coll PO Box 306

West Valley, NY 14171

716-942-6016 ext 8

TO PAY IN PERSON

Ashford Community Center 9377 Route 240 West Valley Jan Tu/Th 8-5 W 5-7 Sat 9-11 Feb Tu 8-2 Th 12-5

Mar Tu 8-2 Th 12-5

Heinz Sally 9393 NYS Rte 240 West Valley, NY 14171

SWIS S/B/L ADDRESS & LEGAL DESCRIPTION & CK DIGIT

29.007-3-14 042200

Address: 9393 Nys Rte 240

Town of: Ashford

School: West Valley Central

NYS Tax & Finance School District Code:

71.300

62.00

115,000

210 - 1 Family Res Roll Sect. 1

Parcel Dimensions: 53.00 X 305.00

Account No.

Estimated State Aid:

Bank Code

CNTY 19,991,024

TOWN 144,476

PROPERTY TAXPAYER'S BILL OF RIGHTS

The Total Assessed Value of this property is:

The Uniform Percentage of Value used to establish assessments in your municipality was:

The assessor estimates the Full Market Value of this property as of July 1, 2012 was: If you feel your assessment is too high, you have the right to seek a reduction in the future. For further information,

please talk to your assessor or go to www.cattco.org/real_property. Please note that the period for filing complaints on the above assessment has passed. Value Tax Purpose Full Value Estimate Value Tax Purpose Exemption Exemption Full Value Estimate Aged C/t/s 35,650 COUNTY 57,500 Aged C/t/s 35.650 TOWN 57,500

PROPERTY TAXE	<u>S</u>		% Change From	Taxable Assessed Value or Units	Rates per \$1000		
Taxing Purpose		Total Tax Levy	Prior Year		or per Unit	Tax Amount	
County Tax - 2014		1,022,579	5.0	35,650.00	13.406789	477.95	
Medicaid		600,078	-2.0	35,650.00	7.867488	280.48	
Town Tax - 2014		414,872	36.5	35,650.00	5.419489	193.20	
West Valley Fire	TOTAL	167,093	0.0	71,300.00	2.094571	149.34	
West Valley Light	TOTAL	9,239	0.0	71,300.00	.743235	52.99	
If 65 or over, and this is your primary residence, you may be							

eligible for a Sr. Citizen exemption. You must apply by 3/1. For more information, call your assessor at 716/942-6016 Town Clerk/Tax Collector Office has been moved to the Front of the building. Please use front door.

Property description(s): 22 05 06

PENALTY SCHEDULE	Penalty/Interest	Amount	Total Due	TOTAL
Due By: 01/31/2014	0.00	1,153.96	1,153.96	TOTAL
02/28/2014	11.54	1,153.96	1,165.50	
03/31/2014	23.08	1.153.96	1.177.04	

L TAXES DUE

\$1,153.96

Apply For Third Party Notification By: 11/30/2014

9393 Nys Rte 240

CHECK BOX [] AND RETURN ENTIRE BILL FOR RECEIPT

2014 TOWN & COUNTY TAXES RECEIVER'S STUB Ashford Town of: School: West Valley Central

Pay By: 01/31/2014 0.00

1.153.96 02/28/2014 11.54 1,153.96 03/31/2014 23.08 1,153.96

1.153.96 1,165.50 1,177.04

000611 29.007-3-14

042200 **Bank Code**

Bill No.

TOTAL TAXES DUE

\$1,153.96

Heinz Sally 9393 NYS Rte 240 West Valley, NY 14171

Property Address:



* For Fiscal Year 01/01/2014 to 12/31/2014

* Warrant Date 12/11/2013

Bill No. Sequence No.

000613

Page No.

546 1 of 1

MAKE CHECKS PAYABLE TO:

Patricia R Dashnaw, Tax Coll PO Box 306

716-942-6016 ext 8

West Valley, NY 14171

TO PAY IN PERSON

Ashford Community Center 9377 Route 240 West Valley Jan Tu/Th 8-5 W 5-7 Sat 9-11 Feb Tu 8-2 Th 12-5 Mar Tu 8-2 Th 12-5

Heitman Jeffrey J Heitman Colette 11116 Beech Tree Rd Springville, NY 14141

SWIS S/B/L ADDRESS & LEGAL DESCRIPTION & CK DIGIT

11.002-2-31.2 042200

Address: 11116 Beech Tree Rd

Town of: Ashford

West Valley Central School:

NYS Tax & Finance School District Code:

76,700

62.00

210 - 1 Family Res Roll Sect. 1

Parcel Acreage: 4.70

Account No.

Bank Code

Estimated State Aid:

CNTY 19,991,024

TOWN 144,476

PROPERTY TAXPAYER'S BILL OF RIGHTS

The Total Assessed Value of this property is:

The Uniform Percentage of Value used to establish assessments in your municipality was: The assessor estimates the Full Market Value of this property as of July 1, 2012 was:

123,710 If you feel your assessment is too high, you have the right to seek a reduction in the future. For further information, please talk to your assessor or go to www.cattco.org/real_property. Please note that the period for filing complaints

on the above assessment has passed.

Value Tax Purpose Full Value Estimate Value Exemption Exemption Tax Purpose Full Value Estimate

PROPERTY TAXES	<u> </u>		% Change From	Taxable Assessed Value or Units	Rates per \$1000	
Taxing Purpose		Total Tax Levy	Prior Year		or per Unit	Tax Amount
County Tax - 2014		1,022,579	5.0	76,700.00	13.406789	1,028.30
Medicaid		600,078	-2.0	76,700.00	7.867488	603.44
Town Tax - 2014		414,872	36.5	76,700.00	5.419489	415.67
West Valley Fire	TOTAL	167,093	0.0	76,700.00	2.094571	160.65
If 65 or over, and this is your primary residence, you may be						
eligible for a Sr. Citize	en exemption.	You must apply by 3/1.				

For more information, call your assessor at 716/942-6016 Town Clerk/Tax Collector Office has been moved to the Front of the building. Please use front door.

Property description(s): 46 06 06

PENALTY SCHEDULE	Penalty/Interest	Amount	Total Due	TOTAL
Due By: 01/31/2014	0.00	2,208.06	2,208.06	TOTAL 7
02/28/2014	22.08	2,208.06	2,230.14	
03/31/2014	44.16	2,208.06	2,252.22	

TAXES DUE

\$2,208.06

000613

Apply For Third Party Notification By: 11/30/2014

West Valley Central

11116 Beech Tree Rd

CHECK BOX [] AND RETURN ENTIRE BILL FOR RECEIPT

2014 TOWN & COUNTY TAXES RECEIVER'S STUB Ashford Town of:

Pay By: 01/31/2014 0.00 2,208.06 2,208.06 02/28/2014 22.08 2,208.06 2,230.14 03/31/2014 44.16 2,208.06 2,252.22

TOTAL TAXES DUE \$2,208.06

042200 11.002-2-31.2

Bill No.

Bank Code

Heitman Jeffrey J Heitman Colette 11116 Beech Tree Rd Springville, NY 14141

School:

Property Address:



* For Fiscal Year 01/01/2014 to 12/31/2014

* Warrant Date 12/11/2013

Bill No. Sequence No.

4.25

000614 547

1 of 1

Page No.

MAKE CHECKS PAYABLE TO:

Patricia R Dashnaw, Tax Coll PO Box 306

West Valley, NY 14171

716-942-6016 ext 8

TO PAY IN PERSON

Ashford Community Center 9377 Route 240 West Valley Jan Tu/Th 8-5 W 5-7 Sat 9-11 Feb Tu 8-2 Th 12-5

Mar Tu 8-2 Th 12-5

Heitman Terry W Heitman Diane M 5303 Gooseneck Rd West Valley, NY 14171

SWIS S/B/L ADDRESS & LEGAL DESCRIPTION & CK DIGIT

20.002-3-20 042200

Address: 5303 Gooseneck Rd

Town of: Ashford

West Valley Central School:

NYS Tax & Finance School District Code:

68,300

62.00

110,161

210 - 1 Family Res Roll Sect. 1

Parcel Acreage: Account No.

Bank Code

Estimated State Aid:

CNTY 19,991,024

TOWN 144,476

PROPERTY TAXPAYER'S BILL OF RIGHTS

The Total Assessed Value of this property is:

The Uniform Percentage of Value used to establish assessments in your municipality was: The assessor estimates the Full Market Value of this property as of July 1, 2012 was:

If you feel your assessment is too high, you have the right to seek a reduction in the future. For further information, please talk to your assessor or go to www.cattco.org/real_property. Please note that the period for filing complaints on the above assessment has passed.

Value Tax Purpose Full Value Estimate Value Exemption Exemption Tax Purpose Full Value Estimate Cvet C/t 12,400 COUNTY/TOWN 20,000

PROPERTY TAXES <u>Taxing Purpose</u>	Total Tax Levy	% Change From <u>Prior Year</u>	Taxable Assessed Value or Units	Rates per \$1000 or per Unit	Tax Amount
County Tax - 2014	1,022,579	5.0	55,900.00	13.406789	749.44
Medicaid	600,078	-2.0	55,900.00	7.867488	439.79
Town Tax - 2014	414,872	36.5	55,900.00	5.419489	302.95
West Valley Fire TOTAL	167,093	0.0	68,300.00	2.094571	143.06
If 65 or over, and this is your pri	mary residence, you may be				
eligible for a Sr. Citizen exemption. You must apply by 3/1.					

Property description(s): 43 06 06 BAR 2009

For more information, call your assessor at 716/942-6016 Town Clerk/Tax Collector Office has been moved to the

Front of the building. Please use front door.

,635.24
,651.59
,667.94

TOTAL TAXES DUE

\$1,635.24

Apply For Third Party Notification By: 11/30/2014

CHECK BOX [] AND RETURN ENTIRE BILL FOR RECEIPT

Bill No. 2014 TOWN & COUNTY TAXES 000614 042200 RECEIVER'S STUB 20.002-3-20 Town of: Ashford Pay By: 01/31/2014 **Bank Code** 0.00 1.635.24 1,635.24 School: West Valley Central 02/28/2014 16.35 1,635.24 1,651.59 Property Address: 5303 Gooseneck Rd TOTAL TAXES DUE 03/31/2014 32.70 1,635.24 1,667.94 \$1,635.24

Heitman Terry W Heitman Diane M 5303 Gooseneck Rd West Valley, NY 14171



* For Fiscal Year 01/01/2014 to 12/31/2014

* Warrant Date 12/11/2013

Bill No. Sequence No.

000615

Page No.

548 1 of 1

MAKE CHECKS PAYABLE TO:

Patricia R Dashnaw, Tax Coll PO Box 306

716-942-6016 ext 8

West Valley, NY 14171

TO PAY IN PERSON

Ashford Community Center 9377 Route 240 West Valley Jan Tu/Th 8-5 W 5-7 Sat 9-11 Feb Tu 8-2 Th 12-5 Mar Tu 8-2 Th 12-5

Henry Frank J 7660 Charles Dr Hamburg, NY 14075

SWIS S/B/L ADDRESS & LEGAL DESCRIPTION & CK DIGIT

19.004-2-1 042200 Address: Dutch Hill Rd Town of: Ashford

West Valley Central School:

NYS Tax & Finance School District Code:

20,800

62.00

33.548

321 - Abandoned ag Roll Sect. 1

49.06

Parcel Acreage: Account No.

Bank Code

Estimated State Aid:

CNTY 19,991,024

TOWN 144,476

PROPERTY TAXPAYER'S BILL OF RIGHTS

The Total Assessed Value of this property is:

Town Clerk/Tax Collector Office has been moved to the

Front of the building. Please use front door.

The Uniform Percentage of Value used to establish assessments in your municipality was: The assessor estimates the Full Market Value of this property as of July 1, 2012 was:

If you feel your assessment is too high, you have the right to seek a reduction in the future. For further information, please talk to your assessor or go to www.cattco.org/real_property. Please note that the period for filing complaints on the above assessment has passed.

Value Tax Purpose Full Value Estimate Value Exemption Exemption Tax Purpose Full Value Estimate

PROPERTY TAXES		% Change From	Taxable Assessed Value or Units	Rates per \$1000	
Taxing Purpose	Total Tax Levy	Prior Year		or per Unit	Tax Amount
County Tax - 2014	1,022,579	5.0	20,800.00	13.406789	278.86
Medicaid	600,078	-2.0	20,800.00	7.867488	163.64
Town Tax - 2014	414,872	36.5	20,800.00	5.419489	112.73
West Valley Fire TOTAL	167,093	0.0	20,800.00	2.094571	43.57
If 65 or over, and this is your primary residence, you may be					
eligible for a Sr. Citizen exemption. You must apply by 3/1.					
For more information, call your assessor at 716/942-6016					

Property description(s): 48 05 06

PENALTY SCH	EDULE <u>Penaity/1</u>	<u>nterest</u> Amou	int Total	<u>Due</u>
Due By: 01/31/2	014	0.00 59	98.80 5	98.80
02/28/2	014	5.99 59	98.80 6	04.79
03/31/2	014 11	1.98 59	98.80 6	10.78

TOTAL TAXES DUE

\$598.80

000615

\$598.80

19.004-2-1

Bill No.

042200

Apply For Third Party Notification By: 11/30/2014

CHECK BOX [] AND RETURN ENTIRE BILL FOR RECEIPT

2014 TOWN & COUNTY TAXES RECEIVER'S STUB Ashford Town of: Pay By: 01/31/2014 0.00 598.80 598.80 School: West Valley Central 02/28/2014 5.99 598.80 604.79 Property Address: Dutch Hill Rd

Bank Code TOTAL TAXES DUE 03/31/2014 11.98 598.80 610.78

Henry Frank J 7660 Charles Dr Hamburg, NY 14075



* For Fiscal Year 01/01/2014 to 12/31/2014

* Warrant Date 12/11/2013

Bill No. Sequence No.

000617 549

Page No.

549 1 of 1

MAKE CHECKS PAYABLE TO:

Patricia R Dashnaw, Tax Coll PO Box 306

716-942-6016 ext 8

West Valley, NY 14171

TO PAY IN PERSON

Ashford Community Center 9377 Route 240 West Valley Jan Tu/Th 8-5 W 5-7 Sat 9-11 Feb Tu 8-2 Th 12-5 Mar Tu 8-2 Th 12-5

Herrick Marion H Herrick Joanne B 10770 Edies Rd Springville, NY 14141

SWIS S/B/L ADDRESS & LEGAL DESCRIPTION & CK DIGIT

042200 10.004-1-9 Address: 10770 Edies Rd **Town of:** Ashford

School: Griffith Institute

NYS Tax & Finance School District Code:

33.300

210 - 1 Family Res **Roll Sect.** 1 **Parcel Dimensions:** 175.00 X 160.00

Account No. 0091

Bank Code

Estimated State Aid:

CNTY 19,991,024

TOWN 144,476

PROPERTY TAXPAYER'S BILL OF RIGHTS
The Total Assessed Value of this property is:

The **Uniform Percentage of Value** used to establish assessments in your municipality was: 62.00
The assessor estimates the **Full Market Value** of this property **as of July 1, 2012 was:** 53,710

If you feel your assessment is too high, you have the right to seek a reduction in the future. For further information, please talk to your assessor or go to www.cattco.org/real_property. Please note that the period for filing complaints on the above assessment has passed.

Exemption Value Tax Purpose Full Value Estimate Exemption Value Tax Purpose Full Value Estimate

PROPERTY TAXES			% Change From	Taxable Assessed Value or Units	Rates per \$1000	
Taxing Purpose		Total Tax Levy	Prior Year		or per Unit	Tax Amount
County Tax - 2014		1,022,579	5.0	33,300.00	13.406789	446.45
Medicaid		600,078	-2.0	33,300.00	7.867488	261.99
Town Tax - 2014		414,872	36.5	33,300.00	5.419489	180.47
West Valley Fire T	ΓΟΤΑL	167,093	0.0	33,300.00	2.094571	69.75
If 65 or over, and this is your primary residence, you may be						
eligible for a Sr. Citizen	exemption. Y	ou must apply by 3/1.				
For more information, ca	all your assesso	or at 716/942-6016				

Property description(s): 74 06 06

Town Clerk/Tax Collector Office has been moved to the

Front of the building. Please use front door.

Penalty/Interest	<u>Amount</u>	Total Due
0.00	958.66	958.66
9.59	958.66	968.25
19.17	958.66	977.83
	0.00 9.59	0.00 958.66 9.59 958.66

TOTAL TAXES DUE

\$958.66

Apply For Third Party Notification By: 11/30/2014

Taxes paid by _____CA CH

CHECK BOX [] AND RETURN ENTIRE BILL FOR RECEIPT

Bill No. 000617 2014 TOWN & COUNTY TAXES 042200 RECEIVER'S STUB 10.004-1-9 Ashford Town of: Pay By: 01/31/2014 **Bank Code** 0.00 958.66 958.66 School: Griffith Institute 02/28/2014 9.59 958.66 968.25 Property Address: 10770 Edies Rd TOTAL TAXES DUE 03/31/2014 19.17 958.66 977.83 \$958.66

Herrick Marion H Herrick Joanne B 10770 Edies Rd Springville, NY 14141



* For Fiscal Year 01/01/2014 to 12/31/2014

* Warrant Date 12/11/2013

Bill No. Sequence No.

000618

Page No.

550 1 of 1

MAKE CHECKS PAYABLE TO:

Patricia R Dashnaw, Tax Coll

PO Box 306 West Valley, NY 14171

716-942-6016 ext 8

TO PAY IN PERSON

Ashford Community Center 9377 Route 240 West Valley Jan Tu/Th 8-5 W 5-7 Sat 9-11

Feb Tu 8-2 Th 12-5 Mar Tu 8-2 Th 12-5

Herrmann-Diliberto Mary C 3738 Timberlink Rd

North Tonawanda, 14120-3652

SWIS S/B/L ADDRESS & LEGAL DESCRIPTION & CK DIGIT

11.002-2-16 042200

Address: Folts Rd Town of: Ashford

West Valley Central School:

NYS Tax & Finance School District Code:

58,700

62.00

94,677

260 - Seasonal res Roll Sect. 1

115.43

Parcel Acreage:

Account No. 0163

Bank Code

Estimated State Aid:

CNTY 19,991,024

TOWN 144,476

PROPERTY TAXPAYER'S BILL OF RIGHTS

The Total Assessed Value of this property is:

The Uniform Percentage of Value used to establish assessments in your municipality was: The assessor estimates the Full Market Value of this property as of July 1, 2012 was:

If you feel your assessment is too high, you have the right to seek a reduction in the future. For further information, please talk to your assessor or go to www.cattco.org/real_property. Please note that the period for filing complaints

on the above assessment has passed.

Value Tax Purpose Full Value Estimate Value Exemption Exemption Tax Purpose Full Value Estimate

PROPERTY TAXE	<u>S</u>		% Change From	Taxable Assessed Value or Units	Rates per \$1000				
Taxing Purpose		Total Tax Levy	Prior Year		or per Unit	Tax Amount			
County Tax - 2014		1,022,579	5.0	58,700.00	13.406789	786.98			
Medicaid		600,078	-2.0	58,700.00	7.867488	461.82			
Town Tax - 2014		414,872	36.5	58,700.00	5.419489	318.12			
West Valley Fire	TOTAL	167,093	0.0	58,700.00	2.094571	122.95			
If 65 or over, and this	If 65 or over, and this is your primary residence, you may be								

eligible for a Sr. Citizen exemption. You must apply by 3/1. For more information, call your assessor at 716/942-6016 Town Clerk/Tax Collector Office has been moved to the Front of the building. Please use front door.

Property description(s): 39 06 06

PENALTY SCHEDUL	E <u>Penaity/Interest</u>	<u>Amount</u>	Total Due
Due By: 01/31/2014	0.00	1,689.87	1,689.87
02/28/2014	16.90	1,689.87	1,706.77
03/31/2014	33.80	1,689.87	1,723.67

TOTAL TAXES DUE

\$1,689.87

Apply For Third Party Notification By: 11/30/2014

CHECK BOX [] AND RETURN ENTIRE BILL FOR RECEIPT

2014 TOWN & COUNTY TAXES RECEIVER'S STUB

03/31/2014

Pay By: 01/31/2014 0.00 1,689.87 1.689.87 02/28/2014 16.90 1,689.87

33.80

Bank Code 1,706.77 1,723.67

Bill No.

042200

TOTAL TAXES DUE

\$1,689.87

000618

11.002-2-16

Herrmann-Diliberto Mary C 3738 Timberlink Rd North Tonawanda, 14120-3652

Town of:

School:

Property Address:

Ashford

Folts Rd

West Valley Central



1,689.87

* For Fiscal Year 01/01/2014 to 12/31/2014

* Warrant Date 12/11/2013

Bill No. Sequence No.

000619

Page No.

551

1 of 1

MAKE CHECKS PAYABLE TO:

Patricia R Dashnaw, Tax Coll

PO Box 306

West Valley, NY 14171

716-942-6016 ext 8

TO PAY IN PERSON

Ashford Community Center 9377 Route 240 West Valley Jan Tu/Th 8-5 W 5-7 Sat 9-11

Feb Tu 8-2 Th 12-5

Mar Tu 8-2 Th 12-5

Hess Beverly Hess Timothy A 9434 Snake Řun Rd West Valley, NY 14171 SWIS S/B/L ADDRESS & LEGAL DESCRIPTION & CK DIGIT

28.002-1-43 042200

Address: 9434 Snake Run Rd

Town of: Ashford

West Valley Central School:

NYS Tax & Finance School District Code:

210 - 1 Family Res Roll Sect. 1

Parcel Acreage: 2.44

Account No.

Bank Code

CNTY 19,991,024 **Estimated State Aid:**

52,600

62.00

84.839

TOWN 144,476

PROPERTY TAXPAYER'S BILL OF RIGHTS

The Total Assessed Value of this property is:

The Uniform Percentage of Value used to establish assessments in your municipality was:

The assessor estimates the Full Market Value of this property as of July 1, 2012 was:

If you feel your assessment is too high, you have the right to seek a reduction in the future. For further information, please talk to your assessor or go to www.cattco.org/real_property. Please note that the period for filing complaints on the above assessment has passed.

Value Tax Purpose Full Value Estimate Value Exemption Exemption Tax Purpose Full Value Estimate

PROPERTY TAXES <u>Taxing Purpose</u>	Total Tax Levy	% Change From <u>Prior Year</u>	Taxable Assessed Value or Units	Rates per \$1000 or per Unit	Tax Amount
County Tax - 2014	1,022,579	5.0	52,600.00	13.406789	705.20
Medicaid	600,078	-2.0	52,600.00	7.867488	413.83
Town Tax - 2014	414,872	36.5	52,600.00	5.419489	285.07
West Valley Fire TOTAL	167,093	0.0	52,600.00	2.094571	110.17
If 65 or over, and this is your prima	ry residence, you may be				
eligible for a Sr. Citizen exemption	You must apply by 3/1				

eligible for a Sr. Citizen exemption. You must apply by 3/1. For more information, call your assessor at 716/942-6016 Town Clerk/Tax Collector Office has been moved to the Front of the building. Please use front door.

Property description(s): 62 05 06

PENALTY SCHEDULE	Penalty/Interest	Amount	Total Due	TOTAL TAVECDIE	¢1 514 37
Due By: 01/31/2014	0.00	1,514.27	1,514.27	TOTAL TAXES DUE	\$1,514.27
02/28/2014	15.14	1,514.27	1,529.41		
03/31/2014	30.29	1,514.27	1,544.56		

Apply For Third Party Notification By: 11/30/2014

CHECK BOX [] AND RETURN ENTIRE BILL FOR RECEIPT

Bill No. 000619 2014 TOWN & COUNTY TAXES 042200 RECEIVER'S STUB 28.002-1-43 Ashford Town of: Pay By: 01/31/2014 **Bank Code** 0.00 1.514.27 1.514.27 School: West Valley Central 02/28/2014 15.14 1,514.27 1,529.41 Property Address: 9434 Snake Run Rd TOTAL TAXES DUE 03/31/2014 30.29 1,514.27 1,544.56 \$1,514.27

Hess Beverly Hess Timothy A 9434 Snake Run Rd West Valley, NY 14171



* For Fiscal Year 01/01/2014 to 12/31/2014

MAKE CHECKS PAYABLE TO:

* Warrant Date 12/11/2013

Bill No. Sequence No.

000620 552

Page No.

552 1 of 1

TO PAY IN PERSON

Patricia R Dashnaw, Tax Coll PO Box 306

West Valley, NY 14171

716-942-6016 ext 8

Ag Dist

Ashford Community Center 9377 Route 240 West Valley Jan Tu/Th 8-5 W 5-7 Sat 9-11 Feb Tu 8-2 Th 12-5 Mar Tu 8-2 Th 12-5

Hess Beverly R Hess Timothy A Tr 9434 Snake Run Rd West Valley, NY 14171

SWIS S/B/L ADDRESS & LEGAL DESCRIPTION & CK DIGIT

042200 28.002-1-42.1 Address: Us Rte 219 **Town of:** Ashford

School: West Valley Central

NYS Tax & Finance School District Code: 105 - Vac farmland Roll Sect. 1

105 - Vac farmland Ro

Account No. 0607

Bank Code

Estimated State Aid:

112,400

CNTY 19,991,024

TOWN 144,476

The Uniform Percentage of Value used to establish

PROPERTY TAXPAYER'S BILL OF RIGHTS

The **Uniform Percentage of Value** used to establish assessments in your municipality was: 62.00

The assessor estimates the **Full Market Value** of this property **as of July 1, 2012 was:** 181,290

17,295

If you feel your assessment is too high, you have the right to seek a reduction in the future. For further information, please talk to your assessor or go to www.cattco.org/real_property. Please note that the period for filing complaints on the above assessment has passed.

 Exemption
 Value
 Tax Purpose
 Full Value Estimate
 Exemption
 Value
 Tax Purpose
 Full Value Estimate

 Ag Bldg
 15,000 CO/TOWN/SCH
 24,194
 Ag Bldg
 62,600 CO/TOWN/SCH
 100,968

PROPERTY TAXES Taxing Purpose	Total Tax Levy	% Change From <u>Prior Year</u>	Taxable Assessed Value or Units	Rates per \$1000 or per Unit	Tax Amount
County Tax - 2014	1,022,579	5.0	24,077.00	13.406789	322.80
Medicaid	600,078	-2.0	24,077.00	7.867488	189.43
Town Tax - 2014	414,872	36.5	24,077.00	5.419489	130.49
If 65 or over, and this is your pr	rimary residence, you may be				

If 65 or over, and this is your primary residence, you may be eligible for a Sr. Citizen exemption. You must apply by 3/1. For more information, call your assessor at 716/942-6016 Town Clerk/Tax Collector Office has been moved to the Front of the building. Please use front door.

MAY BE SUBJECT TO PAYMENT UNDER AG DIST LAW UNTIL 2017

10,723 CO/TOWN/SCH

Property description(s): 62 05 06

PENALTY SCHEDULE	Penalty/Interest	Amount	Total Due	TOTAL TAYES DIE	¢(12.72
Due By: 01/31/2014	0.00	642.72	642.72	TOTAL TAXES DUE	\$642.72
02/28/2014	6.43	642.72	649.15		
03/31/2014	12.85	642.72	655 57		

Apply For Third Party Notification By: 11/30/2014

Taxes paid by______CA_CF

CHECK BOX [] AND RETURN ENTIRE BILL FOR RECEIPT

T	A -1.6 J	2014 TOWN & (RECEIVER'		AXES		042200	28.002-1-42.1
Town of: School:	Ashford West Valley Central	Pay By: 01/31/2014	0.00	642.72	642.72	Bank Co	de
Property Address:	Us Rte 219	02/28/2014 03/31/2014	6.43 12.85	642.72 642.72	649.15 655.57	TOTAL	TAXES DUE \$642.72

Hess Beverly R Hess Timothy A Tr 9434 Snake Run Rd West Valley, NY 14171



* For Fiscal Year 01/01/2014 to 12/31/2014

* Warrant Date 12/11/2013

Bill No. Sequence No.

000621 553 1 of 1

Page No.

MAKE CHECKS PAYABLE TO:

Patricia R Dashnaw, Tax Coll PO Box 306

West Valley, NY 14171

716-942-6016 ext 8

TO PAY IN PERSON

Ashford Community Center 9377 Route 240 West Valley Jan Tu/Th 8-5 W 5-7 Sat 9-11

Feb Tu 8-2 Th 12-5 Mar Tu 8-2 Th 12-5

Hess Dwight C 1774 Creek Rd Attica, NY 14011 SWIS S/B/L ADDRESS & LEGAL DESCRIPTION & CK DIGIT

28.002-2-29 042200

Address: Us Rte 219 & Rock Springs

Town of: Ashford

School: West Valley Central

NYS Tax & Finance School District Code:

30,700

62.00

49.516

312 - Vac w/imprv Roll Sect. 1

4.85

Parcel Acreage: Account No.

Bank Code

Estimated State Aid:

CNTY 19,991,024

TOWN 144,476

PROPERTY TAXPAYER'S BILL OF RIGHTS

The Total Assessed Value of this property is:

The Uniform Percentage of Value used to establish assessments in your municipality was:

The assessor estimates the Full Market Value of this property as of July 1, 2012 was:

If you feel your assessment is too high, you have the right to seek a reduction in the future. For further information, please talk to your assessor or go to www.cattco.org/real_property. Please note that the period for filing complaints

on the above assessment has passed.

Value Tax Purpose Full Value Estimate Value Exemption Exemption Tax Purpose Full Value Estimate

PROPERTY TAXES <u>Taxing Purpose</u>		Total Tax Levy	% Change From <u>Prior Year</u>	Taxable Assessed Value or Units	Rates per \$1000 or per Unit	Tax Amount
County Tax - 2014		1,022,579	5.0	30,700.00	13.406789	411.59
Medicaid		600,078	-2.0	30,700.00	7.867488	241.53
Town Tax - 2014		414,872	36.5	30,700.00	5.419489	166.38
West Valley Fire T	OTAL	167,093	0.0	30,700.00	2.094571	64.30
Ashford Light T	OTAL	2,311	0.0	30,700.00	.560332	17.20
If 65 or over, and this is your primary residence, you may be						

eligible for a Sr. Citizen exemption. You must apply by 3/1. For more information, call your assessor at 716/942-6016 Town Clerk/Tax Collector Office has been moved to the Front of the building. Please use front door.

Property description(s): 53 05 06

PENALTY SCHEDULE	Penalty/Interest	Amount	Total Due	TOTAL TAVES DIE
Due By: 01/31/2014	0.00	901.00	901.00	TOTAL TAXES DUE
02/28/2014	9.01	901.00	910.01	
03/31/2014	18.02	901.00	010.02	

\$901.00

000621

\$901.00

28.002-2-29

TOTAL TAXES DUE

Apply For Third Party Notification By: 11/30/2014

CHECK BOX [] AND RETURN ENTIRE BILL FOR RECEIPT

Us Rte 219 & Rock Springs

Bill No. 2014 TOWN & COUNTY TAXES 042200 RECEIVER'S STUB Ashford Town of: Pay By: 01/31/2014 **Bank Code** 0.00 901.00 901.00 School: West Valley Central 02/28/2014 9.01 901.00 910.01

03/31/2014

Hess Dwight C 1774 Creek Rd Attica, NY 14011

Property Address:



901.00

919.02

18.02

* For Fiscal Year 01/01/2014 to 12/31/2014

* Warrant Date 12/11/2013

Bill No. Sequence No.

000622

Page No.

554 1 of 1

MAKE CHECKS PAYABLE TO:

Patricia R Dashnaw, Tax Coll PO Box 306

West Valley, NY 14171

716-942-6016 ext 8

Ashford Community Center 9377 Route 240 West Valley Jan Tu/Th 8-5 W 5-7 Sat 9-11

TO PAY IN PERSON

Feb Tu 8-2 Th 12-5 Mar Tu 8-2 Th 12-5

Hess George W 6067 Ashford Hollow Rd West Valley, NY 14171

SWIS S/B/L ADDRESS & LEGAL DESCRIPTION & CK DIGIT

29.003-1-3.5 042200

Address: 6067 Ashford Hollow Rd

Town of: Ashford

West Valley Central School:

NYS Tax & Finance School District Code:

210 - 1 Family Res Roll Sect. 1

6.35

Parcel Acreage:

Account No.

Bank Code

CNTY 19,991,024 **Estimated State Aid:** 64,800

62.00

104,516

TOWN 144,476

PROPERTY TAXPAYER'S BILL OF RIGHTS

The Total Assessed Value of this property is:

The Uniform Percentage of Value used to establish assessments in your municipality was: The assessor estimates the Full Market Value of this property as of July 1, 2012 was:

If you feel your assessment is too high, you have the right to seek a reduction in the future. For further information, please talk to your assessor or go to www.cattco.org/real_property. Please note that the period for filing complaints

on the above assessment has passed.

Value Tax Purpose Full Value Estimate Value Exemption Exemption Tax Purpose Full Value Estimate

PROPERTY TAXES <u>Taxing Purpose</u>	Total Tax Levy	% Change From <u>Prior Year</u>	Taxable Assessed Value or Units	Rates per \$1000 or per Unit	Tax Amount
County Tax - 2014	1,022,579	5.0	64,800.00	13.406789	868.76
Medicaid	600,078	-2.0	64,800.00	7.867488	509.81
Town Tax - 2014	414,872	36.5	64,800.00	5.419489	351.18
West Valley Fire TOTAL	167,093	0.0	64,800.00	2.094571	135.73
If 65 or over, and this is your pri	mary residence, you may be				
aligible for a Sr Citizen avampti	ion. Vou must apply by 2/1				

eligible for a Sr. Citizen exemption. You must apply by 3/1. For more information, call your assessor at 716/942-6016 Town Clerk/Tax Collector Office has been moved to the Front of the building. Please use front door.

Property description(s): 37 05 06

PENALTY SCHEDULE	Penaity/Interest	<u>Amount</u>	Total Due
Due By: 01/31/2014	0.00	1,865.48	1,865.48
02/28/2014	18.65	1,865.48	1,884.13
03/31/2014	37.31	1,865.48	1,902.79

TOTAL TAXES DUE

\$1,865.48

Apply For Third Party Notification By: 11/30/2014

CHECK BOX [] AND RETURN ENTIRE BILL FOR RECEIPT

2014 TOWN & COUNTY TAXES

RECEIVER'S STUB Pay By: 01/31/2014 0.00

02/28/2014

03/31/2014

1.865.48 1.865.48 18.65 1,865.48 1,884.13 37.31 1,865.48 1,902.79

Bill No. 000622 042200 29.003-1-3.5

Bank Code

TOTAL TAXES DUE

\$1,865.48

Hess George W 6067 Ashford Hollow Rd West Valley, NY 14171

Town of:

School:

Property Address:

Ashford

West Valley Central

6067 Ashford Hollow Rd



* For Fiscal Year 01/01/2014 to 12/31/2014

* Warrant Date 12/11/2013

Bill No. Sequence No.

000623

Page No.

555 1 of 1

MAKE CHECKS PAYABLE TO:

Patricia R Dashnaw, Tax Coll PO Box 306

West Valley, NY 14171

716-942-6016 ext 8

TO PAY IN PERSON

Ashford Community Center 9377 Route 240 West Valley Jan Tu/Th 8-5 W 5-7 Sat 9-11

Feb Tu 8-2 Th 12-5 Mar Tu 8-2 Th 12-5

Hess Lawrence C Hess Peggy A 6784 Schwartz Rd West Valley, NY 14171 SWIS S/B/L ADDRESS & LEGAL DESCRIPTION & CK DIGIT

10.004-1-2 042200

Address: 6784 Schwartz Rd

Town of: Ashford

Griffith Institute School:

NYS Tax & Finance School District Code:

240 - Rural res Roll Sect. 1

Parcel Acreage: 102.10 Account No. 0383

Bank Code

CNTY 19,991,024 **Estimated State Aid:**

71,200

62.00

114,839

TOWN 144,476

PROPERTY TAXPAYER'S BILL OF RIGHTS

The Total Assessed Value of this property is:

The Uniform Percentage of Value used to establish assessments in your municipality was: The assessor estimates the Full Market Value of this property as of July 1, 2012 was:

If you feel your assessment is too high, you have the right to seek a reduction in the future. For further information, please talk to your assessor or go to www.cattco.org/real_property. Please note that the period for filing complaints

on the above assessment has passed.

Value Tax Purpose Full Value Estimate Value Exemption Exemption Tax Purpose Full Value Estimate

PROPERTY TAXES <u>Taxing Purpose</u>	Total Tax Levy	% Change From <u>Prior Year</u>	Taxable Assessed Value or Units	Rates per \$1000 or per Unit	Tax Amount
County Tax - 2014	1,022,579	5.0	71,200.00	13.406789	954.56
Medicaid	600,078	-2.0	71,200.00	7.867488	560.17
Town Tax - 2014	414,872	36.5	71,200.00	5.419489	385.87
West Valley Fire TOTAL	167,093	0.0	71,200.00	2.094571	149.13
If 65 or over, and this is your prim	ary residence, you may be				
aligible for a Sr. Citizen avamption	n Vou must apply by 2/1				

eligible for a Sr. Citizen exemption. You must apply by 3/1. For more information, call your assessor at 716/942-6016 Town Clerk/Tax Collector Office has been moved to the Front of the building. Please use front door.

Property description(s): 74/78 06 06

Ashford

Griffith Institute

6784 Schwartz Rd

PENALTY SCHEDULE	Penalty/Interest	Amount	Total Due	TOTAL TAVECDIE
Due By: 01/31/2014	0.00	2,049.73	2,049.73	TOTAL TAXES DUE
02/28/2014	20.50	2,049.73	2,070.23	
03/31/2014	40.99	2,049.73	2,090.72	

\$2,049.73

Apply For Third Party Notification By: 11/30/2014

CHECK BOX [] AND RETURN ENTIRE BILL FOR RECEIPT

2014 TOWN & COUNTY TAXES RECEIVER'S STUB

Pay By: 01/31/2014

02/28/2014

03/31/2014

0.00 2,049,73 20.50 2,049.73 40.99 2,049.73 2,049,73 2,070.23

2,090.72

Bill No. 000623 042200 10.004-1-2

Bank Code

TOTAL TAXES DUE \$2,049.73

Hess Lawrence C Hess Peggy A 6784 Schwartz Rd

Property Address:

Town of:

School:

West Valley, NY 14171



* For Fiscal Year 01/01/2014 to 12/31/2014

* Warrant Date 12/11/2013

Bill No. Sequence No.

000624

Page No.

556 1 of 1

MAKE CHECKS PAYABLE TO:

Patricia R Dashnaw, Tax Coll PO Box 306

West Valley, NY 14171 716-942-6016 ext 8

TO PAY IN PERSON

Ashford Community Center 9377 Route 240 West Valley Jan Tu/Th 8-5 W 5-7 Sat 9-11 Feb Tu 8-2 Th 12-5 Mar Tu 8-2 Th 12-5

Hettrich Jeanne E 10614 Edies Rd Springville, NY 14141

SWIS S/B/L ADDRESS & LEGAL DESCRIPTION & CK DIGIT

10.004-1-35 042200 Address: 10614 Edies Rd Town of: Ashford

Griffith Institute NYS Tax & Finance School District Code:

61.300

62.00

98.871

210 - 1 Family Res Roll Sect. 1 4.55

Parcel Acreage: Account No.

Bank Code

School:

Estimated State Aid:

CNTY 19,991,024

TOWN 144,476

PROPERTY TAXPAYER'S BILL OF RIGHTS

The Total Assessed Value of this property is:

Town Clerk/Tax Collector Office has been moved to the

Front of the building. Please use front door.

The Uniform Percentage of Value used to establish assessments in your municipality was: The assessor estimates the Full Market Value of this property as of July 1, 2012 was:

If you feel your assessment is too high, you have the right to seek a reduction in the future. For further information, please talk to your assessor or go to www.cattco.org/real_property. Please note that the period for filing complaints on the above assessment has passed.

Value Tax Purpose Full Value Estimate Value Exemption Exemption Tax Purpose Full Value Estimate

PROPERTY TAXES Taxing Purpose	<u>s</u>	Total Tax Levy	% Change From <u>Prior Year</u>	Taxable Assessed Value or Units	Rates per \$1000 or per Unit	Tax Amount	
County Tax - 2014		1,022,579	5.0	61,300.00	13.406789	821.84	
Medicaid		600,078	-2.0	61,300.00	7.867488	482.28	
Town Tax - 2014		414,872	36.5	61,300.00	5.419489	332.21	
West Valley Fire	TOTAL	167,093	0.0	61,300.00	2.094571	128.40	
If 65 or over, and this is your primary residence, you may be							
eligible for a Sr. Citizen exemption. You must apply by 3/1.							
For more information, call your assessor at 716/942-6016							

Property description(s): 73 06 06

Penalty/Interest	<u>Amount</u>	Total Due
0.00	1,764.73	1,764.73
17.65	1,764.73	1,782.38
35.29	1,764.73	1,800.02
	0.00 17.65	0.00 1,764.73 17.65 1,764.73

TOTAL TAXES DUE

\$1,764.73

000624

\$1,764.73

Apply For Third Party Notification By: 11/30/2014

CHECK BOX [] AND RETURN ENTIRE BILL FOR RECEIPT

Bill No. 2014 TOWN & COUNTY TAXES 042200 RECEIVER'S STUB 10.004-1-35 Ashford Town of: Pay By: 01/31/2014 **Bank Code** 0.00 1.764.73 1.764.73 School: Griffith Institute 02/28/2014 17.65 1,764.73 1,782.38 Property Address: 10614 Edies Rd TOTAL TAXES DUE 03/31/2014 35.29 1,764.73 1,800.02

Hettrich Jeanne E 10614 Edies Rd Springville, NY 14141



* For Fiscal Year 01/01/2014 to 12/31/2014

* Warrant Date 12/11/2013

Bill No. Sequence No.

000626 557

Page No. 1 of 1

MAKE CHECKS PAYABLE TO:

Patricia R Dashnaw, Tax Coll PO Box 306

West Valley, NY 14171

716-942-6016 ext 8

TO PAY IN PERSON

Ashford Community Center 9377 Route 240 West Valley Jan Tu/Th 8-5 W 5-7 Sat 9-11 Feb Tu 8-2 Th 12-5 Mar Tu 8-2 Th 12-5

Hileman Kathleen A 228 Hirschfield Dr Williamsville, NY 14221

SWIS S/B/L ADDRESS & LEGAL DESCRIPTION & CK DIGIT

19.004-1-26.3 042200 Address: Us Rte 219 Town of: Ashford

West Valley Central School:

NYS Tax & Finance School District Code:

15,100

62.00

24.355

260 - Seasonal res Roll Sect. 1 5.00

Parcel Acreage: Account No.

Bank Code

Estimated State Aid:

CNTY 19,991,024

TOWN 144,476

PROPERTY TAXPAYER'S BILL OF RIGHTS

The Total Assessed Value of this property is:

Town Clerk/Tax Collector Office has been moved to the

Front of the building. Please use front door.

The Uniform Percentage of Value used to establish assessments in your municipality was: The assessor estimates the Full Market Value of this property as of July 1, 2012 was:

If you feel your assessment is too high, you have the right to seek a reduction in the future. For further information, please talk to your assessor or go to www.cattco.org/real_property. Please note that the period for filing complaints on the above assessment has passed.

Value Tax Purpose Full Value Estimate Value Exemption Exemption Tax Purpose Full Value Estimate

PROPERTY TAXES Taxing Purpose	<u>To</u>	otal Tax Levy	% Change From <u>Prior Year</u>	Taxable Assessed Value or Units	Rates per \$1000 or per Unit	Tax Amount
County Tax - 2014		1,022,579	5.0	15,100.00	13.406789	202.44
Medicaid		600,078	-2.0	15,100.00	7.867488	118.80
Town Tax - 2014		414,872	36.5	15,100.00	5.419489	81.83
West Valley Fire T	TOTAL	167,093	0.0	15,100.00	2.094571	31.63
If 65 or over, and this is your primary residence, you may be						
eligible for a Sr. Citizen exemption. You must apply by 3/1.						
For more information, ca	all vour assessor a	nt 716/942-6016				

Property description(s): 56,64-5-6

renaity/interest	Amount	Total Due
0.00	434.70	434.70
4.35	434.70	439.05
8.69	434.70	443.39
	0.00 4.35	0.00 434.70 4.35 434.70

TOTAL TAXES DUE

\$434.70

Apply For Third Party Notification By: 11/30/2014

CHECK BOX [] AND RETURN ENTIRE BILL FOR RECEIPT

Bill No. 2014 TOWN & COUNTY TAXES 000626 042200 19.004-1-26.3 RECEIVER'S STUB Ashford Town of: Pay By: 01/31/2014 **Bank Code** 0.00 434.70 434.70 School: West Valley Central 02/28/2014 4.35 434.70 439.05 Property Address: Us Rte 219 TOTAL TAXES DUE 03/31/2014 434.70 443.39 8.69 \$434.70

Hileman Kathleen A 228 Hirschfield Dr Williamsville, NY 14221



* For Fiscal Year 01/01/2014 to 12/31/2014

* Warrant Date 12/11/2013

Bill No. Sequence No.

4.50

000627

Page No.

558 1 of 1

MAKE CHECKS PAYABLE TO:

Patricia R Dashnaw, Tax Coll PO Box 306

West Valley, NY 14171 716-942-6016 ext 8

TO PAY IN PERSON

Ashford Community Center 9377 Route 240 West Valley Jan Tu/Th 8-5 W 5-7 Sat 9-11 Feb Tu 8-2 Th 12-5 Mar Tu 8-2 Th 12-5

Hilts Gene N 5210 Riceville Rd West Valley, NY 14171

SWIS S/B/L ADDRESS & LEGAL DESCRIPTION & CK DIGIT

20.002-2-16 042200

Address: 5210 Riceville Rd

Town of: Ashford

West Valley Central School:

NYS Tax & Finance School District Code:

83.500

62.00

210 - 1 Family Res Roll Sect. 1

Parcel Acreage: Account No.

Bank Code

Estimated State Aid:

CNTY 19,991,024

TOWN 144,476

PROPERTY TAXPAYER'S BILL OF RIGHTS

The Total Assessed Value of this property is:

The Uniform Percentage of Value used to establish assessments in your municipality was:

The assessor estimates the Full Market Value of this property as of July 1, 2012 was:

134,677 If you feel your assessment is too high, you have the right to seek a reduction in the future. For further information,

please talk to your assessor or go to www.cattco.org/real_property. Please note that the period for filing complaints on the above assessment has passed.

Value Tax Purpose Full Value Estimate Value Exemption Exemption Tax Purpose Full Value Estimate

PROPERTY TAXES Taxing Purpose		Total Tax Levy	% Change From <u>Prior Year</u>	Taxable Assessed Value or Units	Rates per \$1000 or per Unit	Tax Amount	
County Tax - 2014		1,022,579	5.0	83,500.00	13.406789	1,119.47	
Medicaid		600,078	-2.0	83,500.00	7.867488	656.94	
Town Tax - 2014		414,872	36.5	83,500.00	5.419489	452.53	
West Valley Fire T	ΓΟΤΑL	167,093	0.0	83,500.00	2.094571	174.90	
If 65 or over, and this is your primary residence, you may be							
eligible for a Sr. Citizen exemption. You must apply by 3/1.							

For more information, call your assessor at 716/942-6016 Town Clerk/Tax Collector Office has been moved to the Front of the building. Please use front door.

Property description(s): 36 06 06

PENALTY SCHEDULE		Amount	Total Due	TOTAL TAXES DIE	¢2 402 04
Due By: 01/31/2014	0.00	2,403.84	2,403.84	TOTAL TAXES DUE	\$2,403.84
02/28/2014	24.04	2,403.84	2,427.88		
03/31/2014	48.08	2 403 84	2 451 92		

Apply For Third Party Notification By: 11/30/2014

CHECK BOX [] AND RETURN ENTIRE BILL FOR RECEIPT

Bill No. 000627 2014 TOWN & COUNTY TAXES 042200 RECEIVER'S STUB 20.002-2-16 Ashford Town of: Pay By: 01/31/2014 Bank Code 0.00 2,403.84 2,403.84 School: West Valley Central 02/28/2014 24.04 2,403.84 2,427.88 Property Address: 5210 Riceville Rd TOTAL TAXES DUE 03/31/2014 48.08 2,403.84 2,451.92 \$2,403.84

Hilts Gene N 5210 Riceville Rd West Valley, NY 14171



* For Fiscal Year 01/01/2014 to 12/31/2014

* Warrant Date 12/11/2013

Bill No. Sequence No.

6.90

000628

Page No.

559 1 of 1

MAKE CHECKS PAYABLE TO:

Patricia R Dashnaw, Tax Coll PO Box 306

West Valley, NY 14171

716-942-6016 ext 8

TO PAY IN PERSON

Ashford Community Center 9377 Route 240 West Valley Jan Tu/Th 8-5 W 5-7 Sat 9-11

Feb Tu 8-2 Th 12-5 Mar Tu 8-2 Th 12-5

Hilts Gene N 5210 Riceville Rd West Valley, NY 14171 SWIS S/B/L ADDRESS & LEGAL DESCRIPTION & CK DIGIT

20.002-2-17 042200 Address: Gooseneck Rd

Town of: Ashford

West Valley Central School:

NYS Tax & Finance School District Code:

7,000

62.00

11.290

314 - Rural vac<10 Roll Sect. 1

Parcel Acreage: Account No.

Bank Code

Estimated State Aid:

CNTY 19,991,024

TOWN 144,476

PROPERTY TAXPAYER'S BILL OF RIGHTS

The Total Assessed Value of this property is:

Town Clerk/Tax Collector Office has been moved to the

Front of the building. Please use front door.

The Uniform Percentage of Value used to establish assessments in your municipality was:

The assessor estimates the Full Market Value of this property as of July 1, 2012 was:

If you feel your assessment is too high, you have the right to seek a reduction in the future. For further information, please talk to your assessor or go to www.cattco.org/real_property. Please note that the period for filing complaints on the above assessment has passed.

Value Tax Purpose Full Value Estimate Value Exemption Exemption Tax Purpose Full Value Estimate

PROPERTY TAXES	<u>S</u>		% Change From	Taxable Assessed Value or Units	Rates per \$1000			
Taxing Purpose		Total Tax Levy	Prior Year	Tunus Tabbesseu Vunue of Chins	or per Unit	Tax Amount		
County Tax - 2014		1,022,579	5.0	7,000.00	13.406789	93.85		
Medicaid		600,078	-2.0	7,000.00	7.867488	55.07		
Town Tax - 2014		414,872	36.5	7,000.00	5.419489	37.94		
West Valley Fire	TOTAL	167,093	0.0	7,000.00	2.094571	14.66		
If 65 or over, and this is your primary residence, you may be								
eligible for a Sr. Citizen exemption. You must apply by 3/1.								
For more information,	For more information, call your assessor at 716/942-6016							

Property description(s): 36 06 06

PENALTY SCHEDULE	Penalty/Interest	Amount	Total Due
Due By: 01/31/2014	0.00	201.52	201.52
02/28/2014	2.02	201.52	203.54
03/31/2014	4.03	201.52	205.55

TOTAL TAXES DUE

\$201.52

Apply For Third Party Notification By: 11/30/2014

CHECK BOX [] AND RETURN ENTIRE BILL FOR RECEIPT

Bill No. 000628 2014 TOWN & COUNTY TAXES 042200 RECEIVER'S STUB 20.002-2-17 Ashford Town of: 201.52 Bank Code Pay By: 01/31/2014 0.00 201.52 School: West Valley Central 02/28/2014 2.02 201.52 203.54 Property Address: Gooseneck Rd TOTAL TAXES DUE 03/31/2014 4.03 201.52 205.55 \$201.52

Hilts Gene N 5210 Riceville Rd West Valley, NY 14171



* For Fiscal Year 01/01/2014 to 12/31/2014

* Warrant Date 12/11/2013

Bill No. Sequence No.

84.45

000629 560

Page No.

1 of 1

MAKE CHECKS PAYABLE TO:

Patricia R Dashnaw, Tax Coll PO Box 306

West Valley, NY 14171 716-942-6016 ext 8

TO PAY IN PERSON

Ashford Community Center 9377 Route 240 West Valley Jan Tu/Th 8-5 W 5-7 Sat 9-11 Feb Tu 8-2 Th 12-5 Mar Tu 8-2 Th 12-5

Hintz David O Hintz Vernon 5711 Townline Rd West Valley, NY 14171

SWIS S/B/L ADDRESS & LEGAL DESCRIPTION & CK DIGIT

28.002-1-2.1 042200

Address: 9457 Snake Run Rd

Town of: Ashford

West Valley Central School:

NYS Tax & Finance School District Code:

112 - Dairy farm Roll Sect. 1

Parcel Acreage: Account No.

Bank Code

CNTY 19,991,024 **Estimated State Aid:** 77,800

62.00

125,484

TOWN 144,476

PROPERTY TAXPAYER'S BILL OF RIGHTS

The Total Assessed Value of this property is:

The Uniform Percentage of Value used to establish assessments in your municipality was: The assessor estimates the Full Market Value of this property as of July 1, 2012 was:

If you feel your assessment is too high, you have the right to seek a reduction in the future. For further information, please talk to your assessor or go to www.cattco.org/real_property. Please note that the period for filing complaints

on the above assessment has passed.

Exemption	<u>Value</u> <u>Tax Purpose</u> <u>F</u>	Full Value Estimate	Exemption	Value	Tax Purpose	Full Value Estimate
Cvet C/t	12,400 COUNTY/TOWN	20,000	Ag Dist	26,90	8 CO/TOWN/SCH	43,400

PROPERTY TAXES <u>Taxing Purpose</u>	Total Tax Levy	% Change From <u>Prior Year</u>	Taxable Assessed Value or Units	Rates per \$1000 or per Unit	Tax Amount	
County Tax - 2014	1,022,579	5.0	38,492.00	13.406789	516.05	
Medicaid	600,078	-2.0	38,492.00	7.867488	302.84	
Town Tax - 2014	414,872	36.5	38,492.00	5.419489	208.61	
If 65 or over, and this is your prin	mary residence, you may be					
eligible for a Sr. Citizen exemption	on. You must apply by 3/1.					
For more information, call your assessor at 716/942-6016						
Town Clerk/Tax Collector Office has been moved to the						
Front of the building Please use	front door					

MAY BE SUBJECT TO PAYMENT UNDER AG DIST LAW UNTIL 2017

Property description(s): 62/63 05 06

PENALTY SCHEDULE	Penalty/Interest	Amount	Total Due	TOTAL TAX
Due By: 01/31/2014	0.00	1,027.50	1,027.50	TOTAL TAX
02/28/2014	10.28	1,027.50	1,037.78	
03/31/2014	20.55	1,027.50	1,048.05	

XES DUE \$1,027.50

Apply For Third Party Notification By: 11/30/2014

CHECK BOX [] AND RETURN ENTIRE BILL FOR RECEIPT

Bill No. 000629 2014 TOWN & COUNTY TAXES 042200 28.002-1-2.1 RECEIVER'S STUB Ashford Town of: Pay By: 01/31/2014 **Bank Code** 0.00 1.027.50 1.027.50 School: West Valley Central 02/28/2014 10.28 1,027.50 1,037.78 Property Address: 9457 Snake Run Rd TOTAL TAXES DUE 03/31/2014 20.55 1,027.50 1,048.05 \$1,027.50

Hintz David O Hintz Vernon 5711 Townline Rd West Valley, NY 14171



* For Fiscal Year 01/01/2014 to 12/31/2014

* Warrant Date 12/11/2013

Bill No. Sequence No.

24.85

000630 561

Page No.

1 of 1

MAKE CHECKS PAYABLE TO:

Patricia R Dashnaw, Tax Coll PO Box 306

West Valley, NY 14171

716-942-6016 ext 8

9377 Route 240 West Valley Jan Tu/Th 8-5 W 5-7 Sat 9-11 Feb Tu 8-2 Th 12-5 Mar Tu 8-2 Th 12-5

TO PAY IN PERSON

Ashford Community Center

Hintz Lee R Hintz Nancy A 9255 Rte 219 West Valley, NY 14171 SWIS S/B/L ADDRESS & LEGAL DESCRIPTION & CK DIGIT

28.002-1-41.1 042200 Address: 9255 Us Rte 219

Town of: Ashford

West Valley Central School:

NYS Tax & Finance School District Code:

55,900

62.00

90.161

240 - Rural res Roll Sect. 1

Parcel Acreage: Account No. 0388

Bank Code

Estimated State Aid:

CNTY 19,991,024

TOWN 144,476

PROPERTY TAXPAYER'S BILL OF RIGHTS

The Total Assessed Value of this property is:

The Uniform Percentage of Value used to establish assessments in your municipality was: The assessor estimates the Full Market Value of this property as of July 1, 2012 was:

If you feel your assessment is too high, you have the right to seek a reduction in the future. For further information, please talk to your assessor or go to www.cattco.org/real_property. Please note that the period for filing complaints on the above assessment has passed.

Value Tax Purpose Full Value Estimate Value Exemption Exemption Tax Purpose Full Value Estimate

PROPERTY TAXES Taxing Purpose		Total Tax Levy	% Change From <u>Prior Year</u>	Taxable Assessed Value or Units	Rates per \$1000 or per Unit	Tax Amount
County Tax - 2014		1,022,579	5.0	55,900.00	13.406789	749.44
Medicaid		600,078	-2.0	55,900.00	7.867488	439.79
Town Tax - 2014		414,872	36.5	55,900.00	5.419489	302.95
West Valley Fire 7	TOTAL	167,093	0.0	55,900.00	2.094571	117.09
Ashford Light 7	TOTAL	2,311	0.0	3,450.00	.560332	1.93
If 65 or over, and this is	your primary	residence, you may be				

eligible for a Sr. Citizen exemption. You must apply by 3/1. For more information, call your assessor at 716/942-6016 Town Clerk/Tax Collector Office has been moved to the Front of the building. Please use front door.

Property description(s): 62 05 06

PENALTY SCHEDULE	Penalty/Interest	Amount	Total Due
Due By: 01/31/2014	0.00	1,611.20	1,611.20
02/28/2014	16.11	1,611.20	1,627.31
03/31/2014	32.22	1,611.20	1,643.42

TOTAL TAXES DUE

\$1,611.20

Apply For Third Party Notification By: 11/30/2014

9255 Us Rte 219

CHECK BOX [] AND RETURN ENTIRE BILL FOR RECEIPT

2014 TOWN & COUNTY TAXES RECEIVER'S STUB Ashford Town of: School: West Valley Central

Pay By: 01/31/2014 0.00 1.611.20 1,611.20 02/28/2014 16.11 1,611.20 03/31/2014 32.22 1.611.20

1,627.31 1,643.42

Bank Code TOTAL TAXES DUE

042200 28.002-1-41.1

Bill No.

\$1,611.20

000630

Hintz Lee R Hintz Nancy A 9255 Rte 219 West Valley, NY 14171



* For Fiscal Year 01/01/2014 to 12/31/2014

* Warrant Date 12/11/2013

Bill No. Sequence No.

1.80

000631 562 1 of 1

Page No.

MAKE CHECKS PAYABLE TO:

Patricia R Dashnaw, Tax Coll PO Box 306

West Valley, NY 14171

716-942-6016 ext 8

TO PAY IN PERSON

Ashford Community Center 9377 Route 240 West Valley Jan Tu/Th 8-5 W 5-7 Sat 9-11 Feb Tu 8-2 Th 12-5

Mar Tu 8-2 Th 12-5

Hintz Timothy 9255 Rte 219 West Valley, NY 14171

SWIS S/B/L ADDRESS & LEGAL DESCRIPTION & CK DIGIT

28.002-1-41.2 042200 Address: Us Rte 219 Town of: Ashford

West Valley Central School:

NYS Tax & Finance School District Code:

15,200

62.00

24.516

Roll Sect. 1 312 - Vac w/imprv

Parcel Acreage: Account No.

Bank Code

Estimated State Aid:

CNTY 19,991,024

TOWN 144,476

PROPERTY TAXPAYER'S BILL OF RIGHTS

The Total Assessed Value of this property is:

The Uniform Percentage of Value used to establish assessments in your municipality was: The assessor estimates the Full Market Value of this property as of July 1, 2012 was:

If you feel your assessment is too high, you have the right to seek a reduction in the future. For further information, please talk to your assessor or go to www.cattco.org/real_property. Please note that the period for filing complaints on the above assessment has passed.

Town Clerk/Tax Collector Office has been moved to the

Front of the building. Please use front door.

Exemption	<u>Value</u>	Tax Purpose	Full Value Estimate	Exemption	Value	Tax Purpose	Full Value Estimate
------------------	--------------	-------------	---------------------	------------------	-------	-------------	---------------------

PROPERTY TAXES Taxing Purpose		Total Tax Levy	% Change From <u>Prior Year</u>	Taxable Assessed Value or Units	Rates per \$1000 or per Unit	Tax Amount	
County Tax - 2014		1,022,579	5.0	15,200.00	13.406789	203.78	
Medicaid		600,078	-2.0	15,200.00	7.867488	119.59	
Town Tax - 2014		414,872	36.5	15,200.00	5.419489	82.38	
West Valley Fire	ГОТАL	167,093	0.0	15,200.00	2.094571	31.84	
Ashford Light	TOTAL	2,311	0.0	3,450.00	.560332	1.93	
If 65 or over, and this is your primary residence, you may be							
eligible for a Sr. Citizen exemption. You must apply by 3/1.							
For more information, ca	all your assess	or at 716/942-6016					

Property description(s): 62 05 06

PENALTY SCHEDULE	Penalty/Interest	Amount	Total Due	TOTAL TAXECDIE
Due By: 01/31/2014	0.00	439.52	439.52	TOTAL TAXES DUE
02/28/2014	4.40	439.52	443.92	
03/31/2014	8.79	439.52	448.31	

\$439.52

Apply For Third Party Notification By: 11/30/2014

CHECK BOX [] AND RETURN ENTIRE BILL FOR RECEIPT

Bill No. 000631 2014 TOWN & COUNTY TAXES 042200 28.002-1-41.2 RECEIVER'S STUB Ashford Town of: 439.52 Bank Code Pay By: 01/31/2014 0.00 439.52 School: West Valley Central 02/28/2014 4.40 439.52 443.92 Property Address: Us Rte 219 TOTAL TAXES DUE 03/31/2014 8.79 439.52 448.31 \$439.52

Hintz Timothy 9255 Rte 219 West Valley, NY 14171



* For Fiscal Year 01/01/2014 to 12/31/2014

* Warrant Date 12/11/2013

Bill No. Sequence No.

000632 563

1 of 1

Page No.

MAKE CHECKS PAYABLE TO:

Patricia R Dashnaw, Tax Coll PO Box 306

West Valley, NY 14171

716-942-6016 ext 8

Exemption

TO PAY IN PERSON

Ashford Community Center 9377 Route 240 West Valley Jan Tu/Th 8-5 W 5-7 Sat 9-11

Feb Tu 8-2 Th 12-5 Mar Tu 8-2 Th 12-5

Hintz Timothy 9255 Us Route 219 Dr West Valley, NY 14171 SWIS S/B/L ADDRESS & LEGAL DESCRIPTION & CK DIGIT

28.007-1-21 042200 Address: Us Rte 219 Town of: Ashford

West Valley Central School:

NYS Tax & Finance School District Code:

314 - Rural vac<10 Roll Sect. 1 **Parcel Dimensions:** 94.00 X 132.00

Account No. 0040

Bank Code

Estimated State Aid:

CNTY 19,991,024

TOWN 144,476

PROPERTY TAXPAYER'S BILL OF RIGHTS

The Total Assessed Value of this property is:

The Uniform Percentage of Value used to establish assessments in your municipality was:

Tax Purpose

The assessor estimates the Full Market Value of this property as of July 1, 2012 was:

If you feel your assessment is too high, you have the right to seek a reduction in the future. For further information, please talk to your assessor or go to www.cattco.org/real_property. Please note that the period for filing complaints

Full Value Estimate

on the above assessment has passed.

Value

Exemption

Value Tax Purpose

2,200

62.00

3.548

Full Value Estimate

PROPERTY TAXE Taxing Purpose	<u>ES</u>	Total Tax Levy	% Change From Prior Year	Taxable Assessed Value or Units	Rates per \$1000 or per Unit	Tax Amount
County Tax - 2014		1,022,579	5.0	2.200.00	13.406789	29.49
Medicaid		600,078	-2.0	2,200.00	7.867488	17.31
Town Tax - 2014		414,872	36.5	2,200.00	5.419489	11.92
West Valley Fire	TOTAL	167,093	0.0	2,200.00	2.094571	4.61
Ashford Light	TOTAL	2,311	0.0	2,200.00	.560332	1.23
If 65 or over, and thi	s is your prima	ry residence, you may be				
aligible for a Sr. Citi	zan avamption	Vou must apply by 2/1				

eligible for a Sr. Citizen exemption. You must apply by 3/1. For more information, call your assessor at 716/942-6016 Town Clerk/Tax Collector Office has been moved to the Front of the building. Please use front door.

Property description(s): 62 05 06

PENALTY SCHEDULE	Penalty/Interest	Amount	Total Due
Due By: 01/31/2014	0.00	64.56	64.56
02/28/2014	0.65	64.56	65.21
03/31/2014	1.29	64.56	65.85

TOTAL TAXES DUE

\$64.56

Apply For Third Party Notification By: 11/30/2014

West Valley Central

Us Rte 219

CHECK BOX [] AND RETURN ENTIRE BILL FOR RECEIPT

2014 TOWN & COUNTY TAXES RECEIVER'S STUB Ashford

Pay By: 01/31/2014 0.00 02/28/2014

03/31/2014

0.65 64.56 1.29 64.56

Bill No. 042200

000632 28.007-1-21

Bank Code 64.56 64.56 65.21

65.85

TOTAL TAXES DUE

\$64.56

Hintz Timothy 9255 Us Route 219 Dr West Valley, NY 14171

Town of:

School:



* For Fiscal Year 01/01/2014 to 12/31/2014

* Warrant Date 12/11/2013

Bill No. Sequence No.

000633 564

Page No. 1 of 1

MAKE CHECKS PAYABLE TO:

Patricia R Dashnaw, Tax Coll PO Box 306

716-942-6016 ext 8

West Valley, NY 14171

TO PAY IN PERSON

Ashford Community Center 9377 Route 240 West Valley Jan Tu/Th 8-5 W 5-7 Sat 9-11 Feb Tu 8-2 Th 12-5 Mar Tu 8-2 Th 12-5

Hodgson Jeffrey Hodgson Patricia 9389 Dutch Hill Rd West Valley, NY 14171

SWIS S/B/L ADDRESS & LEGAL DESCRIPTION & CK DIGIT

042200 28.002-2-1.2 Address: Dutch Hill Rd Town of: Ashford

West Valley Central School:

NYS Tax & Finance School District Code:

2,000

62.00

3,226

Roll Sect. 1 314 - Rural vac<10 3.90

Parcel Acreage: Account No.

Estimated State Aid:

Bank Code

CNTY 19,991,024

TOWN 144,476

PROPERTY TAXPAYER'S BILL OF RIGHTS

The Total Assessed Value of this property is:

The Uniform Percentage of Value used to establish assessments in your municipality was:

The assessor estimates the Full Market Value of this property as of July 1, 2012 was:

If you feel your assessment is too high, you have the right to seek a reduction in the future. For further information, please talk to your assessor or go to www.cattco.org/real_property. Please note that the period for filing complaints

on the above assessment has passed.

Exemption	<u>Value</u>	Tax Purpose	Full Value Estimate	Exemption	Value	Tax Purpose	Full Value Estimate
------------------	--------------	-------------	---------------------	------------------	-------	-------------	---------------------

PROPERTY TAXES Taxing Purpose	Total Tax Levy	% Change From <u>Prior Year</u>	Taxable Assessed Value or Units	Rates per \$1000 or per Unit	Tax Amount		
County Tax - 2014	1,022,579	5.0	2,000.00	13.406789	26.81		
Medicaid	600,078	-2.0	2,000.00	7.867488	15.73		
Town Tax - 2014	414,872	36.5	2,000.00	5.419489	10.84		
West Valley Fire TOTA	AL 167,093	0.0	2,000.00	2.094571	4.19		
If 65 or over, and this is your	primary residence, you may be						
eligible for a Sr. Citizen exemption. You must apply by 3/1.							
For more information, call your assessor at 716/942-6016							
Town Clerk/Tax Collector Of	fice has been moved to the						

Property description(s): 46 05 06

Front of the building. Please use front door.

PENALTY SCHEDULE	Penalty/Interest	Amount	Total Due	TOTAL TAYED DIE	ሰ 5
Due By: 01/31/2014	0.00	57.57	57.57	TOTAL TAXES DUE	Þ 2
02/28/2014	0.58	57.57	58.15		
03/31/2014	1.15	57.57	58.72		

57.57

Apply For Third Party Notification By: 11/30/2014

CHECK BOX [] AND RETURN ENTIRE BILL FOR RECEIPT

		2014 TOWN &		XES			000633
Town of:	Ashford	RECEIVER	'S STUB)2-2-1.2
School:	West Valley Central	Pay By: 01/31/2014	0.00	57.57	57.57	Bank Code	
Property Address:	Dutch Hill Rd	02/28/2014	0.58	57.57	58.15	TOTAL TAXE	ES DUE
		03/31/2014	1.15	57.57	58.72		\$57.57

Hodgson Jeffrey Hodgson Patricia 9389 Dutch Hill Rd West Valley, NY 14171



* For Fiscal Year 01/01/2014 to 12/31/2014

* Warrant Date 12/11/2013

Bill No. Sequence No.

000634 565

Page No.

1 of 1

MAKE CHECKS PAYABLE TO:

Patricia R Dashnaw, Tax Coll PO Box 306

716-942-6016 ext 8

West Valley, NY 14171

TO PAY IN PERSON

Ashford Community Center 9377 Route 240 West Valley Jan Tu/Th 8-5 W 5-7 Sat 9-11 Feb Tu 8-2 Th 12-5 Mar Tu 8-2 Th 12-5

Hodgson Jeffrey Hodgson Patricia 9389 Dutch Hill Rd West Valley, NY 14171

SWIS S/B/L ADDRESS & LEGAL DESCRIPTION & CK DIGIT

28.002-2-2.3 042200 Address: Rock Springs Rd Town of: Ashford

School: West Valley Central

NYS Tax & Finance School District Code:

314 - Rural vac<10 Roll Sect. 1

900

62.00

1,452

2.35

Parcel Acreage:

Estimated State Aid:

Account No.

Bank Code

CNTY 19,991,024

TOWN 144,476

PROPERTY TAXPAYER'S BILL OF RIGHTS

The Total Assessed Value of this property is:

The Uniform Percentage of Value used to establish assessments in your municipality was:

The assessor estimates the Full Market Value of this property as of July 1, 2012 was:

If you feel your assessment is too high, you have the right to seek a reduction in the future. For further information, please talk to your assessor or go to www.cattco.org/real_property. Please note that the period for filing complaints on the above assessment has passed.

Value Tax Purpose Full Value Estimate Value Exemption Exemption Tax Purpose Full Value Estimate

PROPERTY TAXES		% Change From	Taxable Assessed Value or Units	Rates per \$1000	
Taxing Purpose	Total Tax Levy	<u>Prior Year</u>		<u>or per Unit</u>	Tax Amount
County Tax - 2014	1,022,579	5.0	900.00	13.406789	12.07
Medicaid	600,078	-2.0	900.00	7.867488	7.08
Town Tax - 2014	414,872	36.5	900.00	5.419489	4.88
West Valley Fire TOTA	AL 167,093	0.0	900.00	2.094571	1.89
If 65 or over, and this is your	primary residence, you may be				
eligible for a Sr. Citizen exen	nption. You must apply by 3/1.				
For more information, call yo	our assessor at 716/942-6016				
Town Clerk/Tax Collector Of	fice has been moved to the				

Property description(s): 46-5-6

Front of the building. Please use front door.

PENALTY SCHEDULE	Penalty/Interest	Amount	Total Due	TOTAL TAVECDIE
Due By: 01/31/2014	0.00	25.92	25.92	TOTAL TAXES DUE
02/28/2014	0.26	25.92	26.18	
03/31/2014	0.52	25.92	26.44	

\$25.92

Apply For Third Party Notification By: 11/30/2014

CHECK BOX [] AND RETURN ENTIRE BILL FOR RECEIPT

Bill No. 000634 2014 TOWN & COUNTY TAXES 042200 28.002-2-2.3 RECEIVER'S STUB Ashford Town of: Pay By: 01/31/2014 **Bank Code** 0.00 25.92 25.92 School: West Valley Central 02/28/2014 0.26 25.92 26.18 Property Address: Rock Springs Rd TOTAL TAXES DUE 25.92 03/31/2014 26.44 0.52 \$25.92

Hodgson Jeffrey Hodgson Patricia 9389 Dutch Hill Rd West Valley, NY 14171



* For Fiscal Year 01/01/2014 to 12/31/2014

* Warrant Date 12/11/2013

Bill No. Sequence No.

000635

Page No.

566 1 of 1

MAKE CHECKS PAYABLE TO:

Patricia R Dashnaw, Tax Coll PO Box 306

West Valley, NY 14171

716-942-6016 ext 8

TO PAY IN PERSON

Ashford Community Center 9377 Route 240 West Valley Jan Tu/Th 8-5 W 5-7 Sat 9-11 Feb Tu 8-2 Th 12-5

Mar Tu 8-2 Th 12-5

Hodgson Jeffrey J Hodgson Patricia A 9389 Dutch Hill Rd West Valley, NY 14171

SWIS S/B/L ADDRESS & LEGAL DESCRIPTION & CK DIGIT

28.002-1-13.5 042200

Address: 9389 Dutch Hill Rd

Town of: Ashford

School: West Valley Central

NYS Tax & Finance School District Code:

90,700

62.00

146,290

240 - Rural res Roll Sect. 1

37.05

Parcel Acreage: Account No. 1017

Bank Code

Estimated State Aid:

CNTY 19,991,024

TOWN 144,476

PROPERTY TAXPAYER'S BILL OF RIGHTS

The Total Assessed Value of this property is:

The Uniform Percentage of Value used to establish assessments in your municipality was:

The assessor estimates the Full Market Value of this property as of July 1, 2012 was:

If you feel your assessment is too high, you have the right to seek a reduction in the future. For further information, please talk to your assessor or go to www.cattco.org/real_property. Please note that the period for filing complaints

on the above assessment has passed.

Exemption	Value	Tax Purpose	Full Value Estimate	Exemption	Value	Tax Purpose	Full Value Estimate
Exchiption	v aruc	Tux Turpose	I dii value Estillate	Excliption	v aruc	Tax Turpose	Tull value Estillate

PROPERTY TAXES		% Change From	Taxable Assessed Value or Units	Rates per \$1000	
Taxing Purpose	Total Tax Levy	Prior Year		<u>or per Unit</u>	Tax Amount
County Tax - 2014	1,022,579	5.0	90,700.00	13.406789	1,216.00
Medicaid	600,078	-2.0	90,700.00	7.867488	713.58
Town Tax - 2014	414,872	36.5	90,700.00	5.419489	491.55
West Valley Fire	ГОТАL 167,093	0.0	90,700.00	2.094571	189.98
If 65 or over, and this is	your primary residence, you ma	y be			
eligible for a Sr. Citizen exemption. You must apply by 3/1.					
For more information, ca	all your assessor at 716/942-601	6			
Town Clerk/Tax Collect	or Office has been moved to the				

Property description(s): 54 05 06

Front of the building. Please use front door.

Penalty/Interest	Amount	<u> 1 otal Due</u>
0.00	2,611.11	2,611.11
26.11	2,611.11	2,637.22
52.22	2,611.11	2,663.33
	0.00 26.11	26.11 2,611.11

TOTAL TAXES DUE

\$2,611.11

Apply For Third Party Notification By: 11/30/2014

West Valley Central

9389 Dutch Hill Rd

CHECK BOX [] AND RETURN ENTIRE BILL FOR RECEIPT

2014 TOWN & COUNTY TAXES RECEIVER'S STUB Town of: Ashford

Pay By: 01/31/2014 0.00 2.611.11 2,611.11 02/28/2014 26.11 2,611.11 2,637.22 03/31/2014 2,611.11 52.22

2,663.33

Bill No.

Bank Code TOTAL TAXES DUE

042200 28.002-1-13.5

\$2,611.11

000635

Hodgson Jeffrey J Hodgson Patricia A 9389 Dutch Hill Rd West Valley, NY 14171

School:



* For Fiscal Year 01/01/2014 to 12/31/2014

* Warrant Date 12/11/2013

Bill No. Sequence No.

000636

Page No.

567 1 of 1

MAKE CHECKS PAYABLE TO:

Patricia R Dashnaw, Tax Coll PO Box 306

West Valley, NY 14171

716-942-6016 ext 8

TO PAY IN PERSON

Ashford Community Center 9377 Route 240 West Valley Jan Tu/Th 8-5 W 5-7 Sat 9-11 Feb Tu 8-2 Th 12-5

Mar Tu 8-2 Th 12-5

Hodgson Jeffrey J Hodgson Patricia A 9389 Dutch Hill Rd West Valley, NY 14171

SWIS S/B/L ADDRESS & LEGAL DESCRIPTION & CK DIGIT

28.002-1-13.7 042200 Address: Dutch Hill Rd Town of: Ashford

West Valley Central School:

NYS Tax & Finance School District Code:

323 - Vacant rural Roll Sect. 1

6.79

Parcel Acreage: Account No.

Bank Code

CNTY 19,991,024 **Estimated State Aid:**

2,900

62.00

TOWN 144,476

PROPERTY TAXPAYER'S BILL OF RIGHTS

The Total Assessed Value of this property is:

The Uniform Percentage of Value used to establish assessments in your municipality was: The assessor estimates the Full Market Value of this property as of July 1, 2012 was:

4,677 If you feel your assessment is too high, you have the right to seek a reduction in the future. For further information, please talk to your assessor or go to www.cattco.org/real_property. Please note that the period for filing complaints

on the above assessment has passed.

Value Tax Purpose Full Value Estimate Value Exemption Exemption Tax Purpose Full Value Estimate

PROPERTY TAXES	:		% Change From	Taxable Assessed Value or Units	Rates per \$1000	
Taxing Purpose		Total Tax Levy	Prior Year		or per Unit	Tax Amount
County Tax - 2014		1,022,579	5.0	2,900.00	13.406789	38.88
Medicaid		600,078	-2.0	2,900.00	7.867488	22.82
Town Tax - 2014		414,872	36.5	2,900.00	5.419489	15.72
West Valley Fire	TOTAL	167,093	0.0	2,900.00	2.094571	6.07
If 65 or over, and this is your primary residence, you may be						
eligible for a Sr. Citize	en exemption.	You must apply by 3/1.				

For more information, call your assessor at 716/942-6016 Town Clerk/Tax Collector Office has been moved to the Front of the building. Please use front door.

Property description(s): 54 05 06 NRF

PENALTY SCHEDULE	Penalty/Interest	Amount	Total Due	TOT
Due By: 01/31/2014	0.00	83.49	83.49	TOT
02/28/2014	0.83	83.49	84.32	
03/31/2014	1.67	83.49	85.16	

ΓAL TAXES DUE

\$83.49

Apply For Third Party Notification By: 11/30/2014

CHECK BOX [] AND RETURN ENTIRE BILL FOR RECEIPT

Bill No. 000636 2014 TOWN & COUNTY TAXES 042200 28.002-1-13.7 RECEIVER'S STUB Ashford Town of: Pay By: 01/31/2014 **Bank Code** 0.00 83.49 83.49 School: West Valley Central 02/28/2014 0.83 83.49 84.32 Property Address: Dutch Hill Rd TOTAL TAXES DUE 1.67 03/31/2014 83.49 85.16 \$83.49

Hodgson Jeffrey J Hodgson Patricia A 9389 Dutch Hill Rd West Valley, NY 14171



* For Fiscal Year 01/01/2014 to 12/31/2014

* Warrant Date 12/11/2013

Bill No. Sequence No.

000637

568

Page No. 1 of 1

MAKE CHECKS PAYABLE TO: TO PAY IN PERSON

Patricia R Dashnaw, Tax Coll PO Box 306

West Valley, NY 14171

716-942-6016 ext 8

Ashford Community Center 9377 Route 240 West Valley Jan Tu/Th 8-5 W 5-7 Sat 9-11 Feb Tu 8-2 Th 12-5

Mar Tu 8-2 Th 12-5

Hodgson Jeffrey J Hodgson Patricia A 9389 Dutch Hill Rd West Valley, NY 14171 SWIS S/B/L ADDRESS & LEGAL DESCRIPTION & CK DIGIT

28.002-1-13.8 042200 Address: Dutch Hill Rd Town of: Ashford

West Valley Central School:

NYS Tax & Finance School District Code:

314 - Rural vac<10 Roll Sect. 1

6.39

Parcel Acreage:

Account No.

Bank Code

CNTY 19,991,024 **Estimated State Aid:**

2,800

TOWN 144,476

PROPERTY TAXPAYER'S BILL OF RIGHTS The Total Assessed Value of this property is:

The Uniform Percentage of Value used to establish assessments in your municipality was: 62.00 The assessor estimates the Full Market Value of this property as of July 1, 2012 was: 4.516

If you feel your assessment is too high, you have the right to seek a reduction in the future. For further information, please talk to your assessor or go to www.cattco.org/real_property. Please note that the period for filing complaints on the above assessment has passed.

Value Tax Purpose Full Value Estimate Value Exemption Exemption Tax Purpose Full Value Estimate

PROPERTY TAXES <u>Taxing Purpose</u>	Total Tax Levy	% Change From <u>Prior Year</u>	Taxable Assessed Value or Units	Rates per \$1000 or per Unit	Tax Amount
County Tax - 2014	1,022,579	5.0	2,800.00	13.406789	37.54
Medicaid	600,078	-2.0	2,800.00	7.867488	22.03
Town Tax - 2014	414,872	36.5	2,800.00	5.419489	15.17
West Valley Fire TOTAL	167,093	0.0	2,800.00	2.094571	5.86
If 65 or over, and this is your prim	ary residence, you may be				
eligible for a Sr. Citizen exemption	n. You must apply by 3/1.				
For more information, call your as	sessor at 716/942-6016				

Property description(s): 54 05 06 NRF

Town Clerk/Tax Collector Office has been moved to the

Front of the building. Please use front door.

PENALTY SCHEDULE	Penalty/Interest	<u>Amount</u>	Total Due	TOTAL TAXES DIE
Due By: 01/31/2014	0.00	80.60	80.60	TOTAL TAXES DUE
02/28/2014	0.81	80.60	81.41	
03/31/2014	1.61	80.60	82.21	

\$80.60

Apply For Third Party Notification By: 11/30/2014

CHECK BOX [] AND RETURN ENTIRE BILL FOR RECEIPT

Bill No. 000637 2014 TOWN & COUNTY TAXES 042200 28.002-1-13.8 RECEIVER'S STUB Ashford Town of: 80.60 Bank Code Pay By: 01/31/2014 0.00 80.60 School: West Valley Central 02/28/2014 0.81 80.60 81.41 Property Address: Dutch Hill Rd TOTAL TAXES DUE 03/31/2014 80.60 82.21 1.61 \$80.60

Hodgson Jeffrey J Hodgson Patricia A 9389 Dutch Hill Rd West Valley, NY 14171



* For Fiscal Year 01/01/2014 to 12/31/2014

* Warrant Date 12/11/2013

Bill No. Sequence No.

000638 569

Page No.

1 of 1

MAKE CHECKS PAYABLE TO:

Patricia R Dashnaw, Tax Coll PO Box 306

West Valley, NY 14171

716-942-6016 ext 8

TO PAY IN PERSON

Ashford Community Center 9377 Route 240 West Valley Jan Tu/Th 8-5 W 5-7 Sat 9-11

Feb Tu 8-2 Th 12-5 Mar Tu 8-2 Th 12-5

Hodgson Jeffrey J Hodgson Patricia A 9389 Dutch Hill Rd West Valley, NY 14171 SWIS S/B/L ADDRESS & LEGAL DESCRIPTION & CK DIGIT

28.002-1-44 042200 Address: Dutch Hill Rd Town of: Ashford

West Valley Central School:

NYS Tax & Finance School District Code:

1.100

62.00

1.774

314 - Rural vac<10 Roll Sect. 1 **Parcel Dimensions:** 350.00 X 200.00

Account No.

Bank Code

Estimated State Aid:

CNTY 19,991,024

TOWN 144,476

PROPERTY TAXPAYER'S BILL OF RIGHTS

The Total Assessed Value of this property is:

The Uniform Percentage of Value used to establish assessments in your municipality was:

The assessor estimates the Full Market Value of this property as of July 1, 2012 was:

If you feel your assessment is too high, you have the right to seek a reduction in the future. For further information, please talk to your assessor or go to www.cattco.org/real_property. Please note that the period for filing complaints on the above assessment has passed.

Exemption	Value	Tax Purpose	Full Value Estimate	Exemption	Value	Tax Purpose	Full Value Estimate
Exchiption	v aruc	Tux Turpose	I dii value Estillate	Excliption	v aruc	Tax Turpose	Tull value Estillate

PROPERTY TAXES Taxing Purpose	<u>Total Tax Levy</u>	% Change From <u>Prior Year</u>	Taxable Assessed Value or Units	Rates per \$1000 or per Unit	Tax Amount
County Tax - 2014	1,022,579	5.0	1,100.00	13.406789	14.75
Medicaid	600,078	-2.0	1,100.00	7.867488	8.65
Town Tax - 2014	414,872	36.5	1,100.00	5.419489	5.96
West Valley Fire TO	TAL 167,093	0.0	1,100.00	2.094571	2.30
If 65 or over, and this is yo	our primary residence, you may be				
eligible for a Sr. Citizen ex	temption. You must apply by 3/1.				
For more information, call	your assessor at 716/942-6016				
Town Clerk/Tax Collector	Office has been moved to the				

Property description(s): 46 05 06

Front of the building. Please use front door.

PENALTY SCHEDULE	Penaity/Interest	<u>Amount</u>	Total Due
Due By: 01/31/2014	0.00	31.66	31.66
02/28/2014	0.32	31.66	31.98
03/31/2014	0.63	31.66	32.29

TOTAL TAXES DUE

\$31.66

Apply For Third Party Notification By: 11/30/2014

CHECK BOX [] AND RETURN ENTIRE BILL FOR RECEIPT

Bill No. 000638 2014 TOWN & COUNTY TAXES 042200 RECEIVER'S STUB 28.002-1-44 Ashford Town of: Pay By: 01/31/2014 Bank Code 0.00 31.66 31.66 School: West Valley Central 02/28/2014 0.32 31.66 31.98 Property Address: Dutch Hill Rd TOTAL TAXES DUE 03/31/2014 32.29 0.63 31.66 \$31.66

Hodgson Jeffrey J Hodgson Patricia A 9389 Dutch Hill Rd West Valley, NY 14171



* For Fiscal Year 01/01/2014 to 12/31/2014

* Warrant Date 12/11/2013

Bill No. Sequence No.

000639 570

Page No.

1 of 1

MAKE CHECKS PAYABLE TO:

Patricia R Dashnaw, Tax Coll PO Box 306

West Valley, NY 14171

716-942-6016 ext 8

TO PAY IN PERSON

Ashford Community Center 9377 Route 240 West Valley Jan Tu/Th 8-5 W 5-7 Sat 9-11

Feb Tu 8-2 Th 12-5 Mar Tu 8-2 Th 12-5

Hoffman Jeffrev L 153 Hope Ln Georgetown, SC 29440 SWIS S/B/L ADDRESS & LEGAL DESCRIPTION & CK DIGIT

29.004-1-20 042200

Address: 8951 Nys Rte 240

Town of: Ashford

School: West Valley Central

NYS Tax & Finance School District Code: 280 - Res Multiple Roll Sect. 1

65,200

62.00

105,161

Parcel Dimensions: 245.00 X 230.00

Account No.

Bank Code

Estimated State Aid:

CNTY 19,991,024

TOWN 144,476

PROPERTY TAXPAYER'S BILL OF RIGHTS

The Total Assessed Value of this property is:

For more information, call your assessor at 716/942-6016 Town Clerk/Tax Collector Office has been moved to the

The Uniform Percentage of Value used to establish assessments in your municipality was: The assessor estimates the Full Market Value of this property as of July 1, 2012 was:

If you feel your assessment is too high, you have the right to seek a reduction in the future. For further information, please talk to your assessor or go to www.cattco.org/real_property. Please note that the period for filing complaints on the above assessment has passed.

Value Tax Purpose Full Value Estimate Value Exemption Exemption Tax Purpose Full Value Estimate

PROPERTY TAXE	<u>S</u>		% Change From	Taxable Assessed Value or Units	Rates per \$1000	
Taxing Purpose		Total Tax Levy	Prior Year		or per Unit	Tax Amount
County Tax - 2014		1,022,579	5.0	65,200.00	13.406789	874.12
Medicaid		600,078	-2.0	65,200.00	7.867488	512.96
Town Tax - 2014		414,872	36.5	65,200.00	5.419489	353.35
West Valley Fire	TOTAL	167,093	0.0	65,200.00	2.094571	136.57
If 65 or over, and this	s is your prima	ry residence, you may be				
eligible for a Sr. Citiz	en exemption.	You must apply by 3/1.				

Property description(s): 12 05 06

Front of the building. Please use front door.

PENALTY SCHEDU	LE <u>Penalty/Interest</u>	<u>Amount</u>	Total Due
Due By: 01/31/2014	0.00	1,877.00	1,877.00
02/28/2014	18.77	1,877.00	1,895.77
03/31/2014	37.54	1,877.00	1,914.54

TOTAL TAXES DUE

\$1,877.00

Apply For Third Party Notification By: 11/30/2014

West Valley Central

8951 Nys Rte 240

CHECK BOX [] AND RETURN ENTIRE BILL FOR RECEIPT

2014 TOWN & COUNTY TAXES RECEIVER'S STUB Ashford Town of:

Pay By: 01/31/2014 0.00

1.877.00 02/28/2014 18.77 1,877.00 1,877.00 03/31/2014 37.54

1.877.00 1,895.77 1,914.54

042200 29.004-1-20

Bank Code

Bill No.

TOTAL TAXES DUE

\$1,877.00

000639

Hoffman Jeffrey L 153 Hope Ln Georgetown, SC 29440

School:



* For Fiscal Year 01/01/2014 to 12/31/2014

* Warrant Date 12/11/2013

Bill No. Sequence No.

000640 571 1 of 1

Page No.

MAKE CHECKS PAYABLE TO:

Patricia R Dashnaw, Tax Coll PO Box 306

West Valley, NY 14171

716-942-6016 ext 8

TO PAY IN PERSON

Ashford Community Center 9377 Route 240 West Valley Jan Tu/Th 8-5 W 5-7 Sat 9-11 Feb Tu 8-2 Th 12-5

Mar Tu 8-2 Th 12-5

Hoffman John C 8850 Rohr Hill Rd West Valley, NY 14171

SWIS S/B/L ADDRESS & LEGAL DESCRIPTION & CK DIGIT

28.004-2-27.2 042200 Address: 8850 Rohr Hill Rd

Town of: Ashford

West Valley Central School:

NYS Tax & Finance School District Code:

240 - Rural res Roll Sect. 1

36.15

Parcel Acreage: Account No. 1436

Bank Code

CNTY 19,991,024 **Estimated State Aid:**

103,400

166,774

62.00

TOWN 144,476

PROPERTY TAXPAYER'S BILL OF RIGHTS

The Total Assessed Value of this property is:

The Uniform Percentage of Value used to establish assessments in your municipality was:

The assessor estimates the Full Market Value of this property as of July 1, 2012 was:

If you feel your assessment is too high, you have the right to seek a reduction in the future. For further information, please talk to your assessor or go to www.cattco.org/real_property. Please note that the period for filing complaints

on the above assessment has passed.

Value Tax Purpose Full Value Estimate Value Exemption Exemption Tax Purpose Full Value Estimate

PROPERTY TAXES		% Change From	Taxable Assessed Value or Units	Rates per \$1000	
Taxing Purpose	Total Tax Levy	Prior Year		or per Unit	Tax Amount
County Tax - 2014	1,022,579	5.0	103,400.00	13.406789	1,386.26
Medicaid	600,078	-2.0	103,400.00	7.867488	813.50
Town Tax - 2014	414,872	36.5	103,400.00	5.419489	560.38
West Valley Fire TOTAL	167,093	0.0	103,400.00	2.094571	216.58
If 65 or over, and this is your prir	nary residence, you may be				
11 11 1 0 0 01/1	37 4 1 1 2/1				

eligible for a Sr. Citizen exemption. You must apply by 3/1. For more information, call your assessor at 716/942-6016 Town Clerk/Tax Collector Office has been moved to the Front of the building. Please use front door.

Property description(s): 52 -05 2000 BAR

Ashford

West Valley Central

8850 Rohr Hill Rd

Penalty/Interest	<u>Amount</u>	Total Due
0.00	2,976.72	2,976.72
29.77	2,976.72	3,006.49
59.53	2,976.72	3,036.25
	0.00 29.77	0.00 2,976.72 29.77 2,976.72

TOTAL TAXES DUE

\$2,976.72

Apply For Third Party Notification By: 11/30/2014

CHECK BOX [] AND RETURN ENTIRE BILL FOR RECEIPT

2014 TOWN & COUNTY TAXES RECEIVER'S STUB

Pay By: 01/31/2014 0.00 2,976,72 2,976,72 02/28/2014 29.77 2,976.72 3,006.49 03/31/2014 59.53 2,976.72 3,036.25

Bill No. 000640 042200 28.004-2-27.2

Bank Code

TOTAL TAXES DUE

\$2,976.72

Hoffman John C 8850 Rohr Hill Rd West Valley, NY 14171

Town of:

School:



* For Fiscal Year 01/01/2014 to 12/31/2014

* Warrant Date 12/11/2013

Bill No. Sequence No.

000641

Page No.

572 1 of 1

MAKE CHECKS PAYABLE TO:

Patricia R Dashnaw, Tax Coll PO Box 306

West Valley, NY 14171

716-942-6016 ext 8

TO PAY IN PERSON

Ashford Community Center 9377 Route 240 West Valley Jan Tu/Th 8-5 W 5-7 Sat 9-11

Feb Tu 8-2 Th 12-5 Mar Tu 8-2 Th 12-5

Hogenmiller Michael L Hogenmiller Michelle M 6519 Ashford Hollow Rd West Valley, NY 14171

SWIS S/B/L ADDRESS & LEGAL DESCRIPTION & CK DIGIT

28.002-2-26 042200

Address: Ashford Hollow Rd

Town of: Ashford

West Valley Central School:

NYS Tax & Finance School District Code:

314 - Rural vac<10 Roll Sect. 1 1.77

4,300

62.00

6.935

Parcel Acreage:

Account No.

Bank Code

CNTY 19,991,024 **Estimated State Aid:**

TOWN 144,476

PROPERTY TAXPAYER'S BILL OF RIGHTS

The Total Assessed Value of this property is:

The Uniform Percentage of Value used to establish assessments in your municipality was: The assessor estimates the Full Market Value of this property as of July 1, 2012 was:

If you feel your assessment is too high, you have the right to seek a reduction in the future. For further information, please talk to your assessor or go to www.cattco.org/real_property. Please note that the period for filing complaints

on the above assessment has passed.

Town Clerk/Tax Collector Office has been moved to the

Front of the building. Please use front door.

Value Tax Purpose Full Value Estimate Value Exemption Exemption Tax Purpose Full Value Estimate

PROPERTY TAXES Taxing Purpose	Total Tax Levy	% Change From <u>Prior Year</u>	Taxable Assessed Value or Units	Rates per \$1000 or per Unit	Tax Amount
County Tax - 2014	1,022,579	5.0	4,300.00	13.406789	57.65
Medicaid	600,078	-2.0	4,300.00	7.867488	33.83
Town Tax - 2014	414,872	36.5	4,300.00	5.419489	23.30
West Valley Fire TOTAL	167,093	0.0	4,300.00	2.094571	9.01
If 65 or over, and this is your prim	ary residence, you may be				
eligible for a Sr. Citizen exemption	n. You must apply by 3/1.				
For more information, call your ass	sessor at 716/942-6016				

Property description(s): 53 05 06

Penalty/Interest	<u>Amount</u>	<u> 1 otal Due</u>
0.00	123.79	123.79
1.24	123.79	125.03
2.48	123.79	126.27
	0.00 1.24	0.00 123.79 1.24 123.79

TOTAL TAXES DUE

\$123.79

Apply For Third Party Notification By: 11/30/2014

CHECK BOX [] AND RETURN ENTIRE BILL FOR RECEIPT

Bill No. 2014 TOWN & COUNTY TAXES 000641 042200 RECEIVER'S STUB 28.002-2-26 Ashford Town of: Pay By: 01/31/2014 **Bank Code** 0.00 123.79 123.79 School: West Valley Central 02/28/2014 1.24 123.79 125.03 Property Address: Ashford Hollow Rd TOTAL TAXES DUE 03/31/2014 123.79 126.27 2.48 \$123.79

Hogenmiller Michael L Hogenmiller Michelle M 6519 Ashford Hollow Rd West Valley, NY 14171



* For Fiscal Year 01/01/2014 to 12/31/2014

* Warrant Date 12/11/2013

Bill No. Sequence No.

1.79

000642

Page No.

573 1 of 1

MAKE CHECKS PAYABLE TO:

Patricia R Dashnaw, Tax Coll PO Box 306

West Valley, NY 14171

716-942-6016 ext 8

TO PAY IN PERSON

Ashford Community Center 9377 Route 240 West Valley Jan Tu/Th 8-5 W 5-7 Sat 9-11

Feb Tu 8-2 Th 12-5 Mar Tu 8-2 Th 12-5

Hogenmiller Michael L Hogenmiller Michelle M 6519 Ashford Hollow Rd West Valley, NY 14171

SWIS S/B/L ADDRESS & LEGAL DESCRIPTION & CK DIGIT

28.002-2-27 042200

Address: 6519 Ashford Hollow Rd

Town of: Ashford

West Valley Central School:

NYS Tax & Finance School District Code:

62,400

62.00

100.645

210 - 1 Family Res Roll Sect. 1

Parcel Acreage: 0260

Account No.

Estimated State Aid:

Bank Code

CNTY 19,991,024

TOWN 144,476

PROPERTY TAXPAYER'S BILL OF RIGHTS

The Total Assessed Value of this property is:

For more information, call your assessor at 716/942-6016 Town Clerk/Tax Collector Office has been moved to the

The Uniform Percentage of Value used to establish assessments in your municipality was:

The assessor estimates the Full Market Value of this property as of July 1, 2012 was:

If you feel your assessment is too high, you have the right to seek a reduction in the future. For further information, please talk to your assessor or go to www.cattco.org/real_property. Please note that the period for filing complaints on the above assessment has passed.

Value Tax Purpose Full Value Estimate Value Exemption Exemption Tax Purpose Full Value Estimate

PROPERTY TAXES		% Change From	Taxable Assessed Value or Units	Rates per \$1000	
Taxing Purpose	Total Tax Levy	Prior Year		or per Unit	Tax Amount
County Tax - 2014	1,022,579	5.0	62,400.00	13.406789	836.58
Medicaid	600,078	-2.0	62,400.00	7.867488	490.93
Town Tax - 2014	414,872	36.5	62,400.00	5.419489	338.18
West Valley Fire TOTAL	167,093	0.0	62,400.00	2.094571	130.70
If 65 or over, and this is your prin	nary residence, you may be				
eligible for a Sr. Citizen exemption	on. You must apply by 3/1.				

Property description(s): 53 05 06

Front of the building. Please use front door.

PENALTY SCHEDULE	Penalty/Interest	Amount	Total Due
Due By: 01/31/2014	0.00	1,796.39	1,796.39
02/28/2014	17.96	1,796.39	1,814.35
03/31/2014	35.93	1,796.39	1,832.32

TOTAL TAXES DUE

\$1,796.39

\$1,796.39

Apply For Third Party Notification By: 11/30/2014

CHECK BOX [] AND RETURN ENTIRE BILL FOR RECEIPT

Bill No. 000642 2014 TOWN & COUNTY TAXES 042200 RECEIVER'S STUB 28.002-2-27 Ashford Town of: Pay By: 01/31/2014 **Bank Code** 0.00 1,796,39 1.796.39 School: West Valley Central 02/28/2014 17.96 1,796.39 1,814.35 Property Address: 6519 Ashford Hollow Rd TOTAL TAXES DUE 03/31/2014 35.93 1,796.39 1,832.32

Hogenmiller Michael L Hogenmiller Michelle M 6519 Ashford Hollow Rd West Valley, NY 14171



* For Fiscal Year 01/01/2014 to 12/31/2014

* Warrant Date 12/11/2013

Bill No. Sequence No. Page No.

000643 574

1 of 1

SWIS S/B/L ADDRESS & LEGAL DESCRIPTION & CK DIGIT

MAKE CHECKS PAYABLE TO:

Patricia R Dashnaw, Tax Coll

PO Box 306 West Valley, NY 14171

716-942-6016 ext 8

TO PAY IN PERSON

Ashford Community Center 9377 Route 240 West Valley Jan Tu/Th 8-5 W 5-7 Sat 9-11

Feb Tu 8-2 Th 12-5 Mar Tu 8-2 Th 12-5

Holland Glenn D Holland Molly M PO Box 126 Arcade, NY 14009

19.002-1-4.13 042200 Address: Us Rte 219

Town of: Ashford

West Valley Central School:

NYS Tax & Finance School District Code:

330 - Vacant comm Roll Sect. 1 4.25

Parcel Acreage: Account No.

Bank Code

CNTY 19,991,024 **Estimated State Aid:** 8,900

62.00

14.355

TOWN 144,476

PROPERTY TAXPAYER'S BILL OF RIGHTS

The Total Assessed Value of this property is:

The Uniform Percentage of Value used to establish assessments in your municipality was: The assessor estimates the Full Market Value of this property as of July 1, 2012 was:

If you feel your assessment is too high, you have the right to seek a reduction in the future. For further information, please talk to your assessor or go to www.cattco.org/real_property. Please note that the period for filing complaints on the above assessment has passed.

For more information, call your assessor at 716/942-6016 Town Clerk/Tax Collector Office has been moved to the

Value Tax Purpose Full Value Estimate Value Exemption Exemption Tax Purpose Full Value Estimate

PROPERTY TAXES Taxing Purpose	Total Tax Levy	% Change From Prior Year	Taxable Assessed Value or Units	Rates per \$1000 or per Unit	Tax Amount
Taxing Turpose	Total Tax Levy	11101 I cal		or per cint	1 ax Amount
County Tax - 2014	1,022,579	5.0	8,900.00	13.406789	119.32
Medicaid	600,078	-2.0	8,900.00	7.867488	70.02
Town Tax - 2014	414,872	36.5	8,900.00	5.419489	48.23
West Valley Fire TOTAL	167,093	0.0	8,900.00	2.094571	18.64
If 65 or over, and this is your primary	residence, you may be				
eligible for a Sr. Citizen exemption.	You must apply by 3/1.				

Property description(s): 01 06 06/07

Front of the building. Please use front door.

Penalty/Interest	Amount	Total Due
0.00	256.21	256.21
2.56	256.21	258.77
5.12	256.21	261.33
	0.00 2.56	0.00 256.21 2.56 256.21

TOTAL TAXES DUE

\$256.21

Apply For Third Party Notification By: 11/30/2014

CHECK BOX [] AND RETURN ENTIRE BILL FOR RECEIPT

Bill No. 000643 2014 TOWN & COUNTY TAXES 042200 19.002-1-4.13 RECEIVER'S STUB Ashford Town of: Pay By: 01/31/2014 **Bank Code** 0.00 256.21 256.21 School: West Valley Central 02/28/2014 2.56 256.21 258.77 Property Address: Us Rte 219 TOTAL TAXES DUE 03/31/2014 256.21 261.33 5.12 \$256.21

Holland Glenn D Holland Molly M PO Box 126 Arcade, NY 14009



* For Fiscal Year 01/01/2014 to 12/31/2014

* Warrant Date 12/11/2013

Bill No. Sequence No.

000644

Page No.

575 1 of 1

MAKE CHECKS PAYABLE TO:

Patricia R Dashnaw, Tax Coll PO Box 306

West Valley, NY 14171

716-942-6016 ext 8

TO PAY IN PERSON

Ashford Community Center 9377 Route 240 West Valley Jan Tu/Th 8-5 W 5-7 Sat 9-11 Feb Tu 8-2 Th 12-5

Mar Tu 8-2 Th 12-5

Holtz James M Holtz Robin A

9485 Stady Rd West Valley, NY 14171

SWIS S/B/L ADDRESS & LEGAL DESCRIPTION & CK DIGIT

29.001-1-7 042200 Address: 9485 Stady Rd Town of: Ashford

School: West Valley Central

NYS Tax & Finance School District Code:

87,000

62.00

140,323

240 - Rural res Roll Sect. 1 14.59

Parcel Acreage: Account No.

Bank Code

CNTY 19,991,024 **Estimated State Aid:**

TOWN 144,476

PROPERTY TAXPAYER'S BILL OF RIGHTS

The Total Assessed Value of this property is:

For more information, call your assessor at 716/942-6016 Town Clerk/Tax Collector Office has been moved to the

The Uniform Percentage of Value used to establish assessments in your municipality was:

The assessor estimates the Full Market Value of this property as of July 1, 2012 was:

If you feel your assessment is too high, you have the right to seek a reduction in the future. For further information, please talk to your assessor or go to www.cattco.org/real_property. Please note that the period for filing complaints on the above assessment has passed.

Value Tax Purpose Full Value Estimate Value Exemption Exemption Tax Purpose Full Value Estimate

PROPERTY TAXE	<u>S</u>		% Change From	Taxable Assessed Value or Units	Rates per \$1000	
Taxing Purpose		Total Tax Levy	Prior Year		or per Unit	Tax Amount
County Tax - 2014		1,022,579	5.0	87,000.00	13.406789	1,166.39
Medicaid		600,078	-2.0	87,000.00	7.867488	684.47
Town Tax - 2014		414,872	36.5	87,000.00	5.419489	471.50
West Valley Fire	TOTAL	167,093	0.0	87,000.00	2.094571	182.23
If 65 or over, and this is your primary residence, you may be						
eligible for a Sr. Citiz	zen exemption.	You must apply by 3/1.				

Property description(s): 30 05 06

Front of the building. Please use front door.

PENALTY SCHEDULE	Penalty/Interest Amount		Total Due	
Due By: 01/31/2014	0.00	2,504.59	2,504.59	T
02/28/2014	25.05	2,504.59	2,529.64	
03/31/2014	50.09	2,504.59	2,554.68	

ΓΟΤΑL TAXES DUE

\$2,504.59

Apply For Third Party Notification By: 11/30/2014

CHECK BOX [] AND RETURN ENTIRE BILL FOR RECEIPT

Bill No. 000644 2014 TOWN & COUNTY TAXES RECEIVER'S STUB 042200 29.001-1-7 Ashford Town of: Pay By: 01/31/2014 **Bank Code** 0.00 2,504.59 2,504.59 School: West Valley Central 02/28/2014 25.05 2,504.59 2,529.64 Property Address: 9485 Stady Rd TOTAL TAXES DUE 03/31/2014 50.09 2,504.59 2,554.68 \$2,504.59

Holtz James M Holtz Robin A 9485 Stady Rd West Valley, NY 14171



* For Fiscal Year 01/01/2014 to 12/31/2014

Bill No. Sequence No.

14.48

000645

Page No.

576 1 of 1

* Warrant Date 12/11/2013

MAKE CHECKS PAYABLE TO:

Patricia R Dashnaw, Tax Coll PO Box 306

West Valley, NY 14171 716-942-6016 ext 8

TO PAY IN PERSON

Ashford Community Center 9377 Route 240 West Valley Jan Tu/Th 8-5 W 5-7 Sat 9-11 Feb Tu 8-2 Th 12-5 Mar Tu 8-2 Th 12-5

Holtz James M Holtz Robin A 9485 Stady Rd West Valley, NY 14171

SWIS S/B/L ADDRESS & LEGAL DESCRIPTION & CK DIGIT

29.001-1-8 042200 Address: Stady Rd Town of: Ashford

School: West Valley Central

NYS Tax & Finance School District Code:

312 - Vac w/imprv Roll Sect. 1

Parcel Acreage: Account No.

Bank Code

CNTY 19,991,024 **Estimated State Aid:**

21.800

62.00

35.161

TOWN 144,476

PROPERTY TAXPAYER'S BILL OF RIGHTS

The Total Assessed Value of this property is:

The Uniform Percentage of Value used to establish assessments in your municipality was: The assessor estimates the Full Market Value of this property as of July 1, 2012 was:

If you feel your assessment is too high, you have the right to seek a reduction in the future. For further information, please talk to your assessor or go to www.cattco.org/real_property. Please note that the period for filing complaints on the above assessment has passed.

Value Tax Purpose Full Value Estimate Value Exemption Exemption Tax Purpose Full Value Estimate

PROPERTY TAXE	<u>s</u>		% Change From	Taxable Assessed Value or Units	Rates per \$1000	
Taxing Purpose		Total Tax Levy	Prior Year		<u>or per Unit</u>	Tax Amount
County Tax - 2014		1,022,579	5.0	21,800.00	13.406789	292.27
Medicaid		600,078	-2.0	21,800.00	7.867488	171.51
Town Tax - 2014		414,872	36.5	21,800.00	5.419489	118.14
West Valley Fire	TOTAL	167,093	0.0	21,800.00	2.094571	45.66
If 65 or over, and this is your primary residence, you may be						
eligible for a Sr. Citizen exemption. You must apply by 3/1.						
For more information	, call your ass	essor at 716/942-6016				

Property description(s): 30 -05

Front of the building. Please use front door.

Town Clerk/Tax Collector Office has been moved to the

PENALTY SCHEDULE	Penalty/Interest	Amount	Total Due
Due By: 01/31/2014	0.00	627.58	627.58
02/28/2014	6.28	627.58	633.86
03/31/2014	12.55	627.58	640.13

TOTAL TAXES DUE

\$627.58

Apply For Third Party Notification By: 11/30/2014

CHECK BOX [] AND RETURN ENTIRE BILL FOR RECEIPT

Bill No. 2014 TOWN & COUNTY TAXES 000645 042200 RECEIVER'S STUB 29.001-1-8 Ashford Town of: Pay By: 01/31/2014 **Bank Code** 0.00 627.58 627.58 School: West Valley Central 02/28/2014 6.28 627.58 633.86 Property Address: Stady Rd TOTAL TAXES DUE 03/31/2014 12.55 627.58 640.13 \$627.58

Holtz James M Holtz Robin A 9485 Stady Rd West Valley, NY 14171



* For Fiscal Year 01/01/2014 to 12/31/2014

* Warrant Date 12/11/2013

Bill No. Sequence No.

17.10

000646

577

Page No. 1 of 1

MAKE CHECKS PAYABLE TO:

Patricia R Dashnaw, Tax Coll PO Box 306

West Valley, NY 14171

716-942-6016 ext 8

TO PAY IN PERSON

Ashford Community Center 9377 Route 240 West Valley Jan Tu/Th 8-5 W 5-7 Sat 9-11 Feb Tu 8-2 Th 12-5

Mar Tu 8-2 Th 12-5

Holtz James M Holtz Robin A 9485 Stady Rd West Valley, NY 14171

SWIS S/B/L ADDRESS & LEGAL DESCRIPTION & CK DIGIT

29.001-1-19.1 042200

Address: Stady Rd Town of: Ashford

School: West Valley Central

NYS Tax & Finance School District Code:

321 - Abandoned ag Roll Sect. 1

Parcel Acreage:

Account No.

Bank Code

CNTY 19,991,024 **Estimated State Aid:**

14,700

62.00

23,710

TOWN 144,476

PROPERTY TAXPAYER'S BILL OF RIGHTS The Total Assessed Value of this property is:

The Uniform Percentage of Value used to establish assessments in your municipality was: The assessor estimates the Full Market Value of this property as of July 1, 2012 was:

If you feel your assessment is too high, you have the right to seek a reduction in the future. For further information, please talk to your assessor or go to www.cattco.org/real_property. Please note that the period for filing complaints on the above assessment has passed.

Value Tax Purpose Full Value Estimate Value Exemption Exemption Tax Purpose Full Value Estimate

PROPERTY TAXES	<u>S</u>		% Change From	Taxable Assessed Value or Units	Rates per \$1000	
Taxing Purpose		Total Tax Levy	Prior Year	14.14.0 12.55.55.0 V 4.14.0 02 01.14.5	or per Unit	Tax Amount
County Tax - 2014		1,022,579	5.0	14,700.00	13.406789	197.08
Medicaid		600,078	-2.0	14,700.00	7.867488	115.65
Town Tax - 2014		414,872	36.5	14,700.00	5.419489	79.67
West Valley Fire	TOTAL	167,093	0.0	14,700.00	2.094571	30.79
If 65 or over, and this is your primary residence, you may be						
eligible for a Sr. Citizen exemption. You must apply by 3/1.						
For more information	, call your as:	sessor at 716/942-6016				

Property description(s): 30 05 06

Town Clerk/Tax Collector Office has been moved to the

Front of the building. Please use front door.

Penalty/Interest	Amount	Total Due
0.00	423.19	423.19
4.23	423.19	427.42
8.46	423.19	431.65
	0.00 4.23	0.00 423.19 4.23 423.19

TOTAL TAXES DUE

\$423.19

Apply For Third Party Notification By: 11/30/2014

CHECK BOX [] AND RETURN ENTIRE BILL FOR RECEIPT

Bill No. 2014 TOWN & COUNTY TAXES 000646 042200 29.001-1-19.1 RECEIVER'S STUB Ashford Town of: Pay By: 01/31/2014 **Bank Code** 0.00 423.19 423.19 School: West Valley Central 02/28/2014 4.23 423.19 427.42 Property Address: Stady Rd TOTAL TAXES DUE 03/31/2014 423.19 431.65 8.46 \$423.19

Holtz James M Holtz Robin A 9485 Stady Rd West Valley, NY 14171



* For Fiscal Year 01/01/2014 to 12/31/2014

* Warrant Date 12/11/2013

Bill No. Sequence No.

000647

578

Page No. 1 of 1

MAKE CHECKS PAYABLE TO:

Patricia R Dashnaw, Tax Coll PO Box 306

West Valley, NY 14171

716-942-6016 ext 8

TO PAY IN PERSON

Ashford Community Center 9377 Route 240 West Valley Jan Tu/Th 8-5 W 5-7 Sat 9-11

Feb Tu 8-2 Th 12-5 Mar Tu 8-2 Th 12-5

Homola Elaine

4195 Route 219 Ave Lot 14 Salamaanca, NY 14779-9603 SWIS S/B/L ADDRESS & LEGAL DESCRIPTION & CK DIGIT

29.011-2-33 042200 Address: Nys Rte 240 Town of: Ashford

School: West Valley Central

NYS Tax & Finance School District Code:

1.100

62.00

1,774

314 - Rural vac<10 Roll Sect. 1 **Parcel Dimensions:** 37.95 X 48.00

Account No.

Bank Code

Estimated State Aid:

CNTY 19,991,024

TOWN 144,476

PROPERTY TAXPAYER'S BILL OF RIGHTS

The Total Assessed Value of this property is:

The Uniform Percentage of Value used to establish assessments in your municipality was:

The assessor estimates the Full Market Value of this property as of July 1, 2012 was:

If you feel your assessment is too high, you have the right to seek a reduction in the future. For further information, please talk to your assessor or go to www.cattco.org/real_property. Please note that the period for filing complaints on the above assessment has passed.

Value Tax Purpose Full Value Estimate Value Exemption Exemption Tax Purpose Full Value Estimate

PROPERTY TAXE Taxing Purpose	<u>S</u>	Total Tax Levy	% Change From Prior Year	Taxable Assessed Value or Units	Rates per \$1000 or per Unit	Tax Amount
		<u></u>				
County Tax - 2014		1,022,579	5.0	1,100.00	13.406789	14.75
Medicaid		600,078	-2.0	1,100.00	7.867488	8.65
Town Tax - 2014		414,872	36.5	1,100.00	5.419489	5.96
West Valley Fire	TOTAL	167,093	0.0	1,100.00	2.094571	2.30
West Valley Light	TOTAL	9,239	0.0	1,100.00	.743235	0.82
If 65 or over, and this is your primary residence, you may be						

eligible for a Sr. Citizen exemption. You must apply by 3/1. For more information, call your assessor at 716/942-6016 Town Clerk/Tax Collector Office has been moved to the Front of the building. Please use front door.

Property description(s): 14 05 06

PENALTY SCHEDULE	Penalty/Interest	<u>Amount</u>	Total Due	TOI
Due By: 01/31/2014	0.00	32.48	32.48	TOT
02/28/2014	0.32	32.48	32.80	
03/31/2014	0.65	32.48	33.13	

TAL TAXES DUE

\$32.48

000647

29.011-2-33

Apply For Third Party Notification By: 11/30/2014

CHECK BOX [] AND RETURN ENTIRE BILL FOR RECEIPT

2014 TOWN & COUNTY TAXES RECEIVER'S STUB Ashford Pay By: 01/31/2014 0.00 32.48 32.48 West Valley Central

Bank Code 02/28/2014 0.32 32.48 32.80 TOTAL TAXES DUE 03/31/2014 32.48 33.13 0.65

\$32.48

Bill No.

042200

Homola Elaine 4195 Route 219 Ave Lot 14 Salamaanca, NY 14779-9603

Nys Rte 240

Town of:

School:



* For Fiscal Year 01/01/2014 to 12/31/2014

* Warrant Date 12/11/2013

Bill No. Sequence No.

000648 579

Page No. 1 of 1

MAKE CHECKS PAYABLE TO:

Patricia R Dashnaw, Tax Coll PO Box 306

West Valley, NY 14171

716-942-6016 ext 8

TO PAY IN PERSON

Ashford Community Center 9377 Route 240 West Valley Jan Tu/Th 8-5 W 5-7 Sat 9-11 Feb Tu 8-2 Th 12-5

Mar Tu 8-2 Th 12-5

Hoppel Kenton Hoppel Rhonda 9385 NYS Rte 240 West Valley, NY 14171

SWIS S/B/L ADDRESS & LEGAL DESCRIPTION & CK DIGIT

29.007-3-15 042200

Address: 9385 Nys Rte 240

Town of: Ashford

School: West Valley Central

NYS Tax & Finance School District Code:

51.300

62.00

82,742

210 - 1 Family Res Roll Sect. 1 **Parcel Dimensions:** 82.50 X 305.00

Account No.

Estimated State Aid:

Bank Code

CNTY 19,991,024

TOWN 144,476

PROPERTY TAXPAYER'S BILL OF RIGHTS

The Total Assessed Value of this property is:

The Uniform Percentage of Value used to establish assessments in your municipality was:

The assessor estimates the Full Market Value of this property as of July 1, 2012 was:

If you feel your assessment is too high, you have the right to seek a reduction in the future. For further information,

please talk to your assessor or go to www.cattco.org/real_property. Please note that the period for filing complaints on the above assessment has passed.

For more information, call your assessor at 716/942-6016 Town Clerk/Tax Collector Office has been moved to the

Exemption	Value	Tax Purpose	Full Value Estimate	Exemption	Value	Tax Purpose	Full Value Estimate
Exchiption	v aruc	Tux Turpose	I dii value Estillate	Excliption	v aruc	Tax Turpose	Tull value Estillate

PROPERTY TAXES		% Change From	Taxable Assessed Value or Units	Rates per \$1000		
Taxing Purpose	Total Tax Levy	Prior Year		or per Unit	Tax Amount	
County Tax - 2014	1,022,579	5.0	51,300.00	13.406789	687.77	
Medicaid	600,078	-2.0	51,300.00	7.867488	403.60	
Town Tax - 2014	414,872	36.5	51,300.00	5.419489	278.02	
West Valley Fire TOTAL	167,093	0.0	51,300.00	2.094571	107.45	
West Valley Light TOTAL	9,239	0.0	51,300.00	.743235	38.13	
If 65 or over, and this is your primary residence, you may be						
eligible for a Sr. Citizen exempti	on. You must apply by 3/1.					

Property description(s): 22 05 06

Front of the building. Please use front door.

PENALTY SCHEDULE	Penaity/Interest	<u>Amount</u>	Total Due	n	
Due By: 01/31/2014	0.00	1,514.97	1,514.97	_	
02/28/2014	15.15	1,514.97	1,530.12		
03/31/2014	30.30	1,514.97	1,545.27		

TOTAL TAXES DUE

\$1,514.97

Apply For Third Party Notification By: 11/30/2014

West Valley Central

9385 Nys Rte 240

CHECK BOX [] AND RETURN ENTIRE BILL FOR RECEIPT

2014 TOWN & COUNTY TAXES RECEIVER'S STUB Ashford Town of:

Pay By: 01/31/2014

02/28/2014

03/31/2014

0.00 15.15 30.30 1.514.97 1,514.97 1,514.97

1.514.97 1,530.12 1,545.27

042200 29.007-3-15

000648

Bank Code

Bill No.

TOTAL TAXES DUE \$1,514.97

Hoppel Kenton Hoppel Rhonda 9385 NYS Rte 240 West Valley, NY 14171

School:



* For Fiscal Year 01/01/2014 to 12/31/2014

* Warrant Date 12/11/2013

Bill No. Sequence No.

000649

Page No.

580 1 of 1

MAKE CHECKS PAYABLE TO:

Patricia R Dashnaw, Tax Coll PO Box 306

West Valley, NY 14171

716-942-6016 ext 8

TO PAY IN PERSON

Ashford Community Center 9377 Route 240 West Valley Jan Tu/Th 8-5 W 5-7 Sat 9-11

Feb Tu 8-2 Th 12-5 Mar Tu 8-2 Th 12-5

Horler Walter Horler Elaine 239 Meany Rd Wrightstown, NJ 08562 SWIS S/B/L ADDRESS & LEGAL DESCRIPTION & CK DIGIT

20.002-3-17 042200 Address: Gooseneck Rd Town of: Ashford

West Valley Central School:

NYS Tax & Finance School District Code:

314 - Rural vac<10 Roll Sect. 1 Parcel Acreage: 1.99

2,200

62.00

3.548

Account No.

Bank Code

Estimated State Aid:

CNTY 19,991,024

TOWN 144,476

PROPERTY TAXPAYER'S BILL OF RIGHTS

The Total Assessed Value of this property is:

The Uniform Percentage of Value used to establish assessments in your municipality was: The assessor estimates the Full Market Value of this property as of July 1, 2012 was:

If you feel your assessment is too high, you have the right to seek a reduction in the future. For further information, please talk to your assessor or go to www.cattco.org/real_property. Please note that the period for filing complaints

on the above assessment has passed.

Town Clerk/Tax Collector Office has been moved to the

Front of the building. Please use front door.

Value Tax Purpose Full Value Estimate Value Exemption Exemption Tax Purpose Full Value Estimate

PROPERTY TAXES Taxing Purpose	Total Tax	% Change Fron <u>Levy</u> <u>Prior Year</u>	n Taxable Assessed Value or Unit	ts Rates per \$1000 or per Unit	Tax Amount	
County Tax - 2014	1,02	2,579 5.0	2,200.00	13.406789	29.49	
Medicaid	60	0,078 -2.0	2,200.00	7.867488	17.31	
Town Tax - 2014	41	4,872 36.5	2,200.00	5.419489	11.92	
West Valley Fire TO	OTAL 16	7,093 0.0	2,200.00	2.094571	4.61	
If 65 or over, and this is your primary residence, you may be						
eligible for a Sr. Citizen exemption. You must apply by 3/1.						
For more information, call your assessor at 716/942-6016						

Property description(s): 43 06 06

Penaity/Interest Amount		<u> 1 otai Due</u>
0.00	63.33	63.33
0.63	63.33	63.96
1.27	63.33	64.60
	0.63	0.00 63.33 0.63 63.33

TOTAL TAXES DUE

\$63.33

Apply For Third Party Notification By: 11/30/2014

CHECK BOX [] AND RETURN ENTIRE BILL FOR RECEIPT

Bill No. 2014 TOWN & COUNTY TAXES 000649 042200 RECEIVER'S STUB 20.002-3-17 Ashford Town of: Pay By: 01/31/2014 **Bank Code** 0.00 63.33 63.33 School: West Valley Central 02/28/2014 0.63 63.33 63.96 Property Address: Gooseneck Rd TOTAL TAXES DUE 03/31/2014 1.27 64.60 63.33 \$63.33

Horler Walter Horler Elaine 239 Meany Rd Wrightstown, NJ 08562



* For Fiscal Year 01/01/2014 to 12/31/2014

* Warrant Date 12/11/2013

Bill No. Sequence No.

4.40

000650 581

Page No. 1 of 1

MAKE CHECKS PAYABLE TO:

Patricia R Dashnaw, Tax Coll PO Box 306

West Valley, NY 14171

716-942-6016 ext 8

TO PAY IN PERSON

Ashford Community Center 9377 Route 240 West Valley Jan Tu/Th 8-5 W 5-7 Sat 9-11

Feb Tu 8-2 Th 12-5 Mar Tu 8-2 Th 12-5

Horton John Horton Diana L 9951 Burns Hill Rd West Valley, NY 14171

SWIS S/B/L ADDRESS & LEGAL DESCRIPTION & CK DIGIT

20.004-1-3.3 042200

Address: 9951 Burns Hill Rd

Town of: Ashford

West Valley Central School:

NYS Tax & Finance School District Code:

210 - 1 Family Res Roll Sect. 1

Parcel Acreage: Account No.

Bank Code

CNTY 19,991,024 **Estimated State Aid:** 126,600

62.00

204,194

TOWN 144,476

PROPERTY TAXPAYER'S BILL OF RIGHTS

The Total Assessed Value of this property is:

The Uniform Percentage of Value used to establish assessments in your municipality was: The assessor estimates the Full Market Value of this property as of July 1, 2012 was:

If you feel your assessment is too high, you have the right to seek a reduction in the future. For further information, please talk to your assessor or go to www.cattco.org/real_property. Please note that the period for filing complaints on the above assessment has passed.

Town Clerk/Tax Collector Office has been moved to the

Front of the building. Please use front door.

Exemption	Value	Tax Purpose	Full Value Estimate	Exemption	Value	Tax Purpose	Full Value Estimate
Exchiption	V arac	Tax Turpose	I dil Valde Estillate	Excliption	v aruc	Tax Turpose	Tull value Estillate

PROPERTY TAXES Taxing Purpose	<u>T</u> -	otal Tax Levy	% Change From <u>Prior Year</u>	Taxable Assessed Value or Units	Rates per \$1000 or per Unit	Tax Amount
County Tax - 2014		1,022,579	5.0	126,600.00	13.406789	1,697.30
Medicaid		600,078	-2.0	126,600.00	7.867488	996.02
Town Tax - 2014		414,872	36.5	126,600.00	5.419489	686.11
West Valley Fire T	ΓΟΤΑL	167,093	0.0	126,600.00	2.094571	265.17
If 65 or over, and this is your primary residence, you may be						
eligible for a Sr. Citizen exemption. You must apply by 3/1.						
For more information, ca	all your assessor a	at 716/942-6016				

Property description(s): 16 05 06

PENALTY SCHEDULE	Penalty/Interest	Amount	Total Due	TOTAL TAYED DIE
Due By: 01/31/2014	0.00	3,644.60	3,644.60	TOTAL TAXES DUE
02/28/2014	36.45	3,644.60	3,681.05	
03/31/2014	72.89	3.644.60	3,717.49	

\$3,644.60

Apply For Third Party Notification By: 11/30/2014

CHECK BOX [] AND RETURN ENTIRE BILL FOR RECEIPT

Bill No. 000650 2014 TOWN & COUNTY TAXES 042200 20.004-1-3.3 RECEIVER'S STUB Ashford Town of: Pay By: 01/31/2014 **Bank Code** 0.00 3,644.60 3,644.60 School: West Valley Central 02/28/2014 36.45 3,644.60 3,681.05 Property Address: 9951 Burns Hill Rd TOTAL TAXES DUE 03/31/2014 72.89 3,644.60 3,717.49 \$3,644.60

Horton John Horton Diana L 9951 Burns Hill Rd West Valley, NY 14171



* For Fiscal Year 01/01/2014 to 12/31/2014

* Warrant Date 12/11/2013

Bill No. Sequence No.

000651 582

Page No. 1 of 1

MAKE CHECKS PAYABLE TO:

Patricia R Dashnaw, Tax Coll PO Box 306

West Valley, NY 14171

716-942-6016 ext 8

TO PAY IN PERSON

Ashford Community Center 9377 Route 240 West Valley Jan Tu/Th 8-5 W 5-7 Sat 9-11 Feb Tu 8-2 Th 12-5

Mar Tu 8-2 Th 12-5

Howe Richard Howe Rhonda 10402 Edies Rd Springville, NY 14141

SWIS S/B/L ADDRESS & LEGAL DESCRIPTION & CK DIGIT

19.002-1-6.2 042200 Address: 10402 Edies Rd

Town of: Ashford

West Valley Central School:

NYS Tax & Finance School District Code:

36,800

62.00

59.355

270 - Mfg housing Roll Sect. 1 **Parcel Dimensions:** 260.00 X 145.00

Account No.

Bank Code

Estimated State Aid:

CNTY 19,991,024

TOWN 144,476

PROPERTY TAXPAYER'S BILL OF RIGHTS

The Total Assessed Value of this property is:

Town Clerk/Tax Collector Office has been moved to the

Front of the building. Please use front door.

The Uniform Percentage of Value used to establish assessments in your municipality was:

The assessor estimates the Full Market Value of this property as of July 1, 2012 was:

If you feel your assessment is too high, you have the right to seek a reduction in the future. For further information, please talk to your assessor or go to www.cattco.org/real_property. Please note that the period for filing complaints on the above assessment has passed.

Value Tax Purpose Full Value Estimate Value Exemption Exemption Tax Purpose Full Value Estimate

PROPERTY TAXES Taxing Purpose	Total Tax Levy	% Change From <u>Prior Year</u>	Taxable Assessed Value or Units	Rates per \$1000 or per Unit	Tax Amount
County Tax - 2014	1,022,579	5.0	36,800.00	13.406789	493.37
Medicaid	600,078	-2.0	36,800.00	7.867488	289.52
Town Tax - 2014	414,872	36.5	36,800.00	5.419489	199.44
West Valley Fire TOTAL	167,093	0.0	36,800.00	2.094571	77.08
If 65 or over, and this is your primary residence, you may be					
eligible for a Sr. Citizen exemption. You must apply by 3/1.					
For more information, call your	assessor at 716/942-6016				

Property description(s): 17 06 06

1,059.41
1,070.00
1,080.60

TOTAL TAXES DUE

\$1,059.41

Apply For Third Party Notification By: 11/30/2014

10402 Edies Rd

CHECK BOX [] AND RETURN ENTIRE BILL FOR RECEIPT

2014 TOWN & COUNTY TAXES RECEIVER'S STUB Ashford Town of: Pay By: 01/31/2014 School: West Valley Central

0.00 1.059.41 1.059.41 02/28/2014 10.59 1,059.41 1,070.00 03/31/2014 21.19 1,059.41 1,080.60

Bank Code TOTAL TAXES DUE

042200 19.002-1-6.2

Bill No.

\$1,059.41

000651

Howe Richard Howe Rhonda 10402 Edies Rd Springville, NY 14141



* For Fiscal Year 01/01/2014 to 12/31/2014

* Warrant Date 12/11/2013

Bill No. Sequence No.

000652 583

1 of 1

Page No.

MAKE CHECKS PAYABLE TO:

Patricia R Dashnaw, Tax Coll PO Box 306

West Valley, NY 14171

716-942-6016 ext 8

TO PAY IN PERSON

Ashford Community Center 9377 Route 240 West Valley Jan Tu/Th 8-5 W 5-7 Sat 9-11

Feb Tu 8-2 Th 12-5 Mar Tu 8-2 Th 12-5

Howe Stephen J Woodward Brandy L 5723 Heinz Rd West Valley, NY 14171 SWIS S/B/L ADDRESS & LEGAL DESCRIPTION & CK DIGIT

20.001-1-2.2 042200 Address: 5723 Heinz Rd

Town of: Ashford

West Valley Central School:

NYS Tax & Finance School District Code: Roll Sect. 1

270 - Mfg housing Parcel Acreage: 19.90

54.500

62.00

87.903

Account No.

Bank Code

Estimated State Aid:

CNTY 19,991,024

TOWN 144,476

PROPERTY TAXPAYER'S BILL OF RIGHTS

The Total Assessed Value of this property is:

The Uniform Percentage of Value used to establish assessments in your municipality was: The assessor estimates the Full Market Value of this property as of July 1, 2012 was:

If you feel your assessment is too high, you have the right to seek a reduction in the future. For further information, please talk to your assessor or go to www.cattco.org/real_property. Please note that the period for filing complaints

on the above assessment has passed.

Exemption	<u>Value</u>	Tax Purpose	Full Value Estimate	Exemption	Value	Tax Purpose	Full Value Estimate
------------------	--------------	-------------	---------------------	------------------	-------	-------------	---------------------

PROPERTY TAXES		% Change From	Taxable Assessed Value or Units	Rates per \$1000		
Taxing Purpose	Total Tax Levy	Prior Year	Tunusci i zisesseu Vuitue or einius	or per Unit	Tax Amount	
County Tax - 2014	1,022,579	5.0	54,500.00	13.406789	730.67	
Medicaid	600,078	-2.0	54,500.00	7.867488	428.78	
Town Tax - 2014	414,872	36.5	54,500.00	5.419489	295.36	
West Valley Fire TOTAL	167,093	0.0	54,500.00	2.094571	114.15	
If 65 or over, and this is your primary residence, you may be						
eligible for a Sr. Citizen exemption. You must apply by 3/1.						
For more information, call your assessor at 716/942-6016						
Town Clerk/Tax Collector Office	e has been moved to the					

Property description(s): 50 06 06

Front of the building. Please use front door.

PENALTY SCHI	EDULE <u>Penaity/in</u>	iterest Amount	Total Due
Due By: 01/31/20	0.0	.00 1,568.	96 1,568.96
02/28/20)14 15.	.69 1,568.	96 1,584.65
03/31/20)14 31.	.38 1,568.	96 1,600.34

TOTAL TAXES DUE

\$1,568.96

Apply For Third Party Notification By: 11/30/2014

CHECK BOX [] AND RETURN ENTIRE BILL FOR RECEIPT

Bill No. 2014 TOWN & COUNTY TAXES 000652 042200 20.001-1-2.2 RECEIVER'S STUB Ashford Town of: Pay By: 01/31/2014 **Bank Code** 0.00 1.568.96 1,568.96 School: West Valley Central 02/28/2014 15.69 1,568.96 1,584.65 Property Address: 5723 Heinz Rd TOTAL TAXES DUE 03/31/2014 31.38 1,568.96 1,600.34 \$1,568.96

Howe Stephen J Woodward Brandy L 5723 Heinz Rd West Valley, NY 14171



* For Fiscal Year 01/01/2014 to 12/31/2014

* Warrant Date 12/11/2013

Bill No. Sequence No. Page No.

000653

584 1 of 1

MAKE CHECKS PAYABLE TO:

Patricia R Dashnaw, Tax Coll PO Box 306

West Valley, NY 14171

716-942-6016 ext 8

TO PAY IN PERSON

Ashford Community Center 9377 Route 240 West Valley Jan Tu/Th 8-5 W 5-7 Sat 9-11

Feb Tu 8-2 Th 12-5 Mar Tu 8-2 Th 12-5

Hudson Scott Hudson Susan

6503 Ashford Hollow Rd West Valley, NY 14171

SWIS S/B/L ADDRESS & LEGAL DESCRIPTION & CK DIGIT

28.002-2-25.4 042200 Address: 9020 Us Rte 219

Town of: Ashford

West Valley Central School:

NYS Tax & Finance School District Code:

65,000

62.00

104.839

449 - Other Storag Roll Sect. 1 9.90

Parcel Acreage: Account No.

Estimated State Aid:

Bank Code

CNTY 19,991,024

TOWN 144,476

PROPERTY TAXPAYER'S BILL OF RIGHTS

The Total Assessed Value of this property is:

The Uniform Percentage of Value used to establish assessments in your municipality was: The assessor estimates the Full Market Value of this property as of July 1, 2012 was:

If you feel your assessment is too high, you have the right to seek a reduction in the future. For further information, please talk to your assessor or go to www.cattco.org/real_property. Please note that the period for filing complaints

on the above assessment has passed.

Value Tax Purpose Full Value Estimate Value Exemption Exemption Tax Purpose Full Value Estimate

PROPERTY TAXE Taxing Purpose	<u> </u>	Total Tax Levy	% Change From <u>Prior Year</u>	Taxable Assessed Value or Units	Rates per \$1000 or per Unit	Tax Amount
County Tax - 2014		1,022,579	5.0	65,000.00	13.406789	871.44
Medicaid		600,078	-2.0	65,000.00	7.867488	511.39
Town Tax - 2014		414,872	36.5	65,000.00	5.419489	352.27
West Valley Fire	TOTAL	167,093	0.0	65,000.00	2.094571	136.15
Ashford Light	TOTAL	2,311	0.0	65,000.00	.560332	36.42
If 65 or over, and thi	s is your prima	ry residence, you may be				

eligible for a Sr. Citizen exemption. You must apply by 3/1. For more information, call your assessor at 716/942-6016 Town Clerk/Tax Collector Office has been moved to the Front of the building. Please use front door.

Property description(s): 45/53 05 06

PENALTY SCHEDULE	Penalty/Interest	Amount	Total Due	TOTAL TAVECDUE
Due By: 01/31/2014	0.00	1,907.67	1,907.67	TOTAL TAXES DUE
02/28/2014	19.08	1,907.67	1,926.75	
03/31/2014	38.15	1,907.67	1,945.82	

\$1,907.67

Apply For Third Party Notification By: 11/30/2014

CHECK BOX [] AND RETURN ENTIRE BILL FOR RECEIPT

Bill No. 000653 2014 TOWN & COUNTY TAXES 042200 28.002-2-25.4 RECEIVER'S STUB Ashford Town of: Pay By: 01/31/2014 **Bank Code** 0.00 1,907.67 1,907.67 School: West Valley Central 02/28/2014 19.08 1,907.67 1,926.75 Property Address: 9020 Us Rte 219 TOTAL TAXES DUE 03/31/2014 38.15 1,907.67 1,945.82 \$1,907.67

Hudson Scott Hudson Susan 6503 Ashford Hollow Rd West Valley, NY 14171



* For Fiscal Year 01/01/2014 to 12/31/2014

* Warrant Date 12/11/2013

Bill No. Sequence No.

000654 585

Page No.

1 of 1

MAKE CHECKS PAYABLE TO:

Patricia R Dashnaw, Tax Coll PO Box 306

West Valley, NY 14171

716-942-6016 ext 8

TO PAY IN PERSON

Ashford Community Center 9377 Route 240 West Valley Jan Tu/Th 8-5 W 5-7 Sat 9-11 Feb Tu 8-2 Th 12-5

Mar Tu 8-2 Th 12-5

Hudson Scott D Hudson Susan M 6503 Ashford Hollow Rd West Valley, NY 14171

SWIS S/B/L ADDRESS & LEGAL DESCRIPTION & CK DIGIT

28.002-2-19 042200

Address: 6503 Ashford Hollow Rd

Town of: Ashford

School: West Valley Central

NYS Tax & Finance School District Code:

240 - Rural res Roll Sect. 1

11.85

Parcel Acreage: Account No. 0289

Bank Code

Estimated State Aid: 84.800

62.00

136,774

CNTY 19,991,024

TOWN 144,476

PROPERTY TAXPAYER'S BILL OF RIGHTS

The Total Assessed Value of this property is:

The Uniform Percentage of Value used to establish assessments in your municipality was: The assessor estimates the Full Market Value of this property as of July 1, 2012 was:

If you feel your assessment is too high, you have the right to seek a reduction in the future. For further information, please talk to your assessor or go to www.cattco.org/real_property. Please note that the period for filing complaints

on the above assessment has passed.

Exemption	Value	Tax Purpose	Full Value Estimate	Exemption	Value	Tax Purpose	Full Value Estimate
Exchiption	v aruc	Tux Turpose	I dii value Estillate	Excliption	v aruc	Tax Turpose	Tull value Estillate

PROPERTY TAXES Taxing Purpose	<u>Total Tax Levy</u>	% Change From <u>Prior Year</u>	Taxable Assessed Value or Units	Rates per \$1000 or per Unit	Tax Amount	
County Tax - 2014	1,022,579	5.0	84,800.00	13.406789	1,136.90	
Medicaid	600,078	-2.0	84,800.00	7.867488	667.16	
Town Tax - 2014	414,872	36.5	84,800.00	5.419489	459.57	
West Valley Fire TO	OTAL 167,093	0.0	84,800.00	2.094571	177.62	
If 65 or over, and this is your primary residence, you may be						
eligible for a Sr. Citizen exemption. You must apply by 3/1.						
For more information, call your assessor at 716/942-6016						
Town Clerk/Tax Collector Office has been moved to the						

Property description(s): 45 05 06

Front of the building. Please use front door.

PENALTY SCHEDULE	Penalty/Interest	<u>Amount</u>	Total Due	TOTAL TAVECDIE
Due By: 01/31/2014	0.00	2,441.25	2,441.25	TOTAL TAXES DUE
02/28/2014	24.41	2,441.25	2,465.66	
03/31/2014	48.83	2,441.25	2,490.08	

\$2,441.25

Apply For Third Party Notification By: 11/30/2014

CHECK BOX [] AND RETURN ENTIRE BILL FOR RECEIPT

Bill No. 000654 2014 TOWN & COUNTY TAXES 042200 RECEIVER'S STUB 28.002-2-19 Ashford Town of: Pay By: 01/31/2014 **Bank Code** 0.00 2,441.25 2,441.25 School: West Valley Central 02/28/2014 24.41 2,441.25 2,465.66 Property Address: 6503 Ashford Hollow Rd TOTAL TAXES DUE 03/31/2014 48.83 2,441.25 2,490.08 \$2,441.25

Hudson Scott D Hudson Susan M 6503 Ashford Hollow Rd West Valley, NY 14171



* For Fiscal Year 01/01/2014 to 12/31/2014

* Warrant Date 12/11/2013

Bill No. Sequence No.

000655

Page No.

586 1 of 1

MAKE CHECKS PAYABLE TO:

Patricia R Dashnaw, Tax Coll PO Box 306

West Valley, NY 14171 716-942-6016 ext 8

TO PAY IN PERSON

Ashford Community Center 9377 Route 240 West Valley Jan Tu/Th 8-5 W 5-7 Sat 9-11

Feb Tu 8-2 Th 12-5 Mar Tu 8-2 Th 12-5

Hudson Scott D Hudson Susan M 6503 Ashford Hollow Rd West Valley, NY 14171

SWIS S/B/L ADDRESS & LEGAL DESCRIPTION & CK DIGIT

28.002-2-25.3 042200 Address: Us Rte 219 Town of: Ashford

West Valley Central School:

NYS Tax & Finance School District Code: 314 - Rural vac<10 Roll Sect. 1

3,300

62.00

5.323

Parcel Acreage: 1.75

Account No.

Bank Code

Estimated State Aid:

CNTY 19,991,024

TOWN 144,476

PROPERTY TAXPAYER'S BILL OF RIGHTS

The Total Assessed Value of this property is: The Uniform Percentage of Value used to establish assessments in your municipality was:

The assessor estimates the Full Market Value of this property as of July 1, 2012 was:

If you feel your assessment is too high, you have the right to seek a reduction in the future. For further information, please talk to your assessor or go to www.cattco.org/real_property. Please note that the period for filing complaints on the above assessment has passed.

Town Clerk/Tax Collector Office has been moved to the

Exemption	Value	Tax Purpose	Full Value Estimate	Exemption	Value	Tax Purpose	Full Value Estimate
Exchiption	v aruc	Tux Turpose	I dii value Estillate	Excliption	v aruc	Tax Turpose	Tull value Estillate

PROPERTY TAXES Taxing Purpose	<u>S</u>	Total Tax Levy	% Change From <u>Prior Year</u>	Taxable Assessed Value or Units	Rates per \$1000 or per Unit	Tax Amount	
County Tax - 2014		1,022,579	5.0	3,300.00	13.406789	44.24	
Medicaid		600,078	-2.0	3,300.00	7.867488	25.96	
Town Tax - 2014		414,872	36.5	3,300.00	5.419489	17.88	
West Valley Fire	TOTAL	167,093	0.0	3,300.00	2.094571	6.91	
Ashford Light	TOTAL	2,311	0.0	3,300.00	.560332	1.85	
If 65 or over, and this is your primary residence, you may be							
eligible for a Sr. Citizen exemption. You must apply by 3/1.							
For more information, call your assessor at 716/942-6016							

Property description(s): 45/53 05 06

Front of the building. Please use front door.

PENALTY SCHEDULE	Penalty/Interest	<u>Amount</u>	Total Due
Due By: 01/31/2014	0.00	96.84	96.84
02/28/2014	0.97	96.84	97.81
03/31/2014	1.94	96.84	98.78

TOTAL TAXES DUE

\$96.84

Apply For Third Party Notification By: 11/30/2014



CHECK BOX [] AND RETURN ENTIRE BILL FOR RECEIPT

Bill No. 000655 2014 TOWN & COUNTY TAXES 042200 28.002-2-25.3 RECEIVER'S STUB Ashford Town of: 96.84 Bank Code Pay By: 01/31/2014 0.00 96.84 School: West Valley Central 02/28/2014 0.97 96.84 97.81 Property Address: Us Rte 219 TOTAL TAXES DUE 98.78 03/31/2014 1.94 96.84 \$96.84

Hudson Scott D Hudson Susan M 6503 Ashford Hollow Rd West Valley, NY 14171



* For Fiscal Year 01/01/2014 to 12/31/2014

* Warrant Date 12/11/2013

Bill No. Sequence No.

000656

587

Page No. 1 of 1

MAKE CHECKS PAYABLE TO:

Patricia R Dashnaw, Tax Coll PO Box 306

West Valley, NY 14171

716-942-6016 ext 8

TO PAY IN PERSON

Ashford Community Center 9377 Route 240 West Valley Jan Tu/Th 8-5 W 5-7 Sat 9-11

Feb Tu 8-2 Th 12-5 Mar Tu 8-2 Th 12-5

Hughev Jane 9228 Rte 240 West Valley, NY 14171

SWIS S/B/L ADDRESS & LEGAL DESCRIPTION & CK DIGIT

042200 29.011-2-26

Address: 9228 Nys Rte 240

Town of: Ashford

School: West Valley Central

NYS Tax & Finance School District Code:

280 - Res Multiple Roll Sect. 1 **Parcel Dimensions:**

Account No.

165.00 X 310.00

69,600

62.00

Bank Code

Estimated State Aid:

CNTY 19,991,024

TOWN 144,476

PROPERTY TAXPAYER'S BILL OF RIGHTS

eligible for a Sr. Citizen exemption. You must apply by 3/1. For more information, call your assessor at 716/942-6016 Town Clerk/Tax Collector Office has been moved to the

The Total Assessed Value of this property is:

The Uniform Percentage of Value used to establish assessments in your municipality was:

The assessor estimates the Full Market Value of this property as of July 1, 2012 was:

112,258 If you feel your assessment is too high, you have the right to seek a reduction in the future. For further information,

please talk to your assessor or go to www.cattco.org/real_property. Please note that the period for filing complaints on the above assessment has passed.

Value Tax Purpose Full Value Estimate Value Exemption Exemption Tax Purpose Full Value Estimate

PROPERTY TAXES Taxing Purpose	Total Tax Levy	% Change From <u>Prior Year</u>	Taxable Assessed Value or Units	Rates per \$1000 or per Unit	Tax Amount
County Tax - 2014	1,022,579	5.0	69,600.00	13.406789	933.11
Medicaid	600,078	-2.0	69,600.00	7.867488	547.58
Town Tax - 2014	414,872	36.5	69,600.00	5.419489	377.20
West Valley Fire TOTAL	167,093	0.0	69,600.00	2.094571	145.78
West Valley Light TOTAL	9,239	0.0	69,600.00	.743235	51.73
If 65 or over, and this is your primar	y residence, you may be				

Property description(s): 14 05 06

Front of the building. Please use front door.

2,055.40
2,075.95
2,096.51

TOTAL TAXES DUE

\$2,055.40

Apply For Third Party Notification By: 11/30/2014

West Valley Central

9228 Nys Rte 240

CHECK BOX [] AND RETURN ENTIRE BILL FOR RECEIPT

2014 TOWN & COUNTY TAXES RECEIVER'S STUB Ashford Town of:

Pay By: 01/31/2014 0.00 2.055.40 2,055,40 02/28/2014 20.55 2,055.40 2,075.95 03/31/2014 41.11

TOTAL TAXES DUE

000656

29.011-2-26

2,055.40 2,096.51 \$2,055.40

Bill No.

042200

Bank Code

Hughey Jane 9228 Rte 240 West Valley, NY 14171

School:

Property Address:



* For Fiscal Year 01/01/2014 to 12/31/2014

* Warrant Date 12/11/2013

Bill No. Sequence No.

000657 588

Page No.

1 of 1

MAKE CHECKS PAYABLE TO:

Patricia R Dashnaw, Tax Coll PO Box 306

West Valley, NY 14171

716-942-6016 ext 8

TO PAY IN PERSON

Ashford Community Center 9377 Route 240 West Valley Jan Tu/Th 8-5 W 5-7 Sat 9-11 Feb Tu 8-2 Th 12-5

Mar Tu 8-2 Th 12-5

Hughey Jr James G. Hughey Kristin A 8609 Ús Route 219 West Valley, NY 14171

SWIS S/B/L ADDRESS & LEGAL DESCRIPTION & CK DIGIT

28.004-2-23.3 042200 Address: Us Rte 219 Town of: Ashford

West Valley Central School:

NYS Tax & Finance School District Code:

322 - Rural vac>10 Roll Sect. 1

56.10

Parcel Acreage: Account No.

Bank Code

CNTY 19,991,024 **Estimated State Aid:**

26,200

TOWN 144,476

PROPERTY TAXPAYER'S BILL OF RIGHTS

The Total Assessed Value of this property is:

For more information, call your assessor at 716/942-6016 Town Clerk/Tax Collector Office has been moved to the

Front of the building. Please use front door.

The Uniform Percentage of Value used to establish assessments in your municipality was: 62.00 The assessor estimates the Full Market Value of this property as of July 1, 2012 was: 42,258

If you feel your assessment is too high, you have the right to seek a reduction in the future. For further information, please talk to your assessor or go to www.cattco.org/real_property. Please note that the period for filing complaints on the above assessment has passed.

Value Tax Purpose Full Value Estimate Value Exemption Exemption Tax Purpose Full Value Estimate

PROPERTY TAXES		% Change From	Taxable Assessed Value or Units	Rates per \$1000		
Taxing Purpose	Total Tax Levy	Prior Year		or per Unit	Tax Amount	
County Tax - 2014	1,022,579	5.0	26,200.00	13.406789	351.26	
Medicaid	600,078	-2.0	26,200.00	7.867488	206.13	
Town Tax - 2014	414,872	36.5	26,200.00	5.419489	141.99	
West Valley Fire TOTAL	167,093	0.0	26,200.00	2.094571	54.88	
If 65 or over, and this is your primary residence, you may be						
eligible for a Sr. Citizen exemption. You must apply by 3/1.						

Property description(s): 44-5-6

PENALTY SCHEDULE	Penalty/Interest	Amount	Total Due	TOTAL TAXES DIE
Due By: 01/31/2014	0.00	754.26	754.26	TOTAL TAXES DUE
02/28/2014	7.54	754.26	761.80	
03/31/2014	15.09	754.26	769.35	

\$754.26

Apply For Third Party Notification By: 11/30/2014

CHECK BOX [] AND RETURN ENTIRE BILL FOR RECEIPT

Bill No. 000657 2014 TOWN & COUNTY TAXES 042200 28.004-2-23.3 RECEIVER'S STUB Ashford Town of: Pay By: 01/31/2014 **Bank Code** 0.00 754.26 754.26 School: West Valley Central 02/28/2014 7.54 754.26 761.80 Property Address: Us Rte 219 TOTAL TAXES DUE 03/31/2014 15.09 754.26 769.35 \$754.26

Hughey Jr James G. Hughey Kristin A 8609 Us Route 219 West Valley, NY 14171



* For Fiscal Year 01/01/2014 to 12/31/2014

* Warrant Date 12/11/2013

Bill No. Sequence No.

000658 589

1 of 1

Page No.

MAKE CHECKS PAYABLE TO:

Patricia R Dashnaw, Tax Coll PO Box 306

West Valley, NY 14171

716-942-6016 ext 8

TO PAY IN PERSON

Ashford Community Center 9377 Route 240 West Valley Jan Tu/Th 8-5 W 5-7 Sat 9-11 Feb Tu 8-2 Th 12-5

Mar Tu 8-2 Th 12-5

Hughey Richard G Hughey Daniele 8616 Ús Rte 219 West Valley, NY 14171

SWIS S/B/L ADDRESS & LEGAL DESCRIPTION & CK DIGIT

28.004-2-23.2 042200 Address: Us Rte 219 Town of: Ashford

West Valley Central School:

NYS Tax & Finance School District Code:

51.000

62.00

82,258

105 - Vac farmland Roll Sect. 1

Parcel Acreage: 116.95 Account No. 1577

Bank Code

Estimated State Aid:

CNTY 19,991,024

TOWN 144,476

PROPERTY TAXPAYER'S BILL OF RIGHTS

The Total Assessed Value of this property is:

The Uniform Percentage of Value used to establish assessments in your municipality was:

The assessor estimates the Full Market Value of this property as of July 1, 2012 was: If you feel your assessment is too high, you have the right to seek a reduction in the future. For further information,

For more information, call your assessor at 716/942-6016 Town Clerk/Tax Collector Office has been moved to the

please talk to your assessor or go to www.cattco.org/real_property. Please note that the period for filing complaints on the above assessment has passed.

Value Tax Purpose Full Value Estimate Value Exemption Exemption Tax Purpose Full Value Estimate

PROPERTY TAXES		% Change From	Taxable Assessed Value or Units	Rates per \$1000		
Taxing Purpose	Total Tax Levy	Prior Year		or per Unit	Tax Amount	
County Tax - 2014	1,022,579	5.0	51,000.00	13.406789	683.75	
Medicaid	600,078	-2.0	51,000.00	7.867488	401.24	
Town Tax - 2014	414,872	36.5	51,000.00	5.419489	276.39	
West Valley Fire TOTA	L 167,093	0.0	51,000.00	2.094571	106.82	
If 65 or over, and this is your primary residence, you may be						
eligible for a Sr. Citizen exemption. You must apply by 3/1.						

Property description(s): 44 05 06

Front of the building. Please use front door.

PENALTY SCHEDULE	Penalty/Interest	Amount	Total Due	
Due By: 01/31/2014	0.00	1,468.20	1,468.20	
02/28/2014	14.68	1,468.20	1,482.88	
03/31/2014	29.36	1,468.20	1,497.56	

TOTAL TAXES DUE

\$1,468.20

000658

Apply For Third Party Notification By: 11/30/2014

CHECK BOX [] AND RETURN ENTIRE BILL FOR RECEIPT

2014 TOWN & COUNTY TAXES RECEIVER'S STUB

Pay By: 01/31/2014 0.00 1,468.20 1,468.20 02/28/2014 14.68 1,468.20 1,482.88 03/31/2014 29.36 1,468.20 1,497.56

TOTAL TAXES DUE \$1,468.20

042200 28.004-2-23.2

Bill No.

Bank Code

Hughey Richard G Hughey Daniele 8616 Us Rte 219 West Valley, NY 14171

Town of:

School:

Property Address:

Ashford

Us Rte 219

West Valley Central



* For Fiscal Year 01/01/2014 to 12/31/2014

* Warrant Date 12/11/2013

Bill No. Sequence No.

10.00

000659

Page No.

590

1 of 1

MAKE CHECKS PAYABLE TO:

Patricia R Dashnaw, Tax Coll PO Box 306

West Valley, NY 14171

716-942-6016 ext 8

TO PAY IN PERSON

Ashford Community Center 9377 Route 240 West Valley Jan Tu/Th 8-5 W 5-7 Sat 9-11 Feb Tu 8-2 Th 12-5

Mar Tu 8-2 Th 12-5

Hunter Peter L Jr Hunter Holley C 10638 Dutch Hill Rd West Valley, NY 14171

SWIS S/B/L ADDRESS & LEGAL DESCRIPTION & CK DIGIT

10.004-1-15.2 042200

Address: 10638 Dutch Hill Rd

Town of: Ashford

Griffith Institute School:

NYS Tax & Finance School District Code:

210 - 1 Family Res Roll Sect. 1

Parcel Acreage: Account No.

Bank Code

CNTY 19,991,024 **Estimated State Aid:** 106,900

62.00

172,419

TOWN 144,476

PROPERTY TAXPAYER'S BILL OF RIGHTS

The Total Assessed Value of this property is:

The Uniform Percentage of Value used to establish assessments in your municipality was: The assessor estimates the Full Market Value of this property as of July 1, 2012 was:

If you feel your assessment is too high, you have the right to seek a reduction in the future. For further information, please talk to your assessor or go to www.cattco.org/real_property. Please note that the period for filing complaints

on the above assessment has passed.

Exemption	<u>Value</u>	Tax Purpose	Full Value Estimate	Exemption	Value	Tax Purpose	Full Value Estimate
------------------	--------------	-------------	---------------------	------------------	-------	-------------	---------------------

PROPERTY TAXES <u>Taxing Purpose</u>	Total Tax Levy	% Change From <u>Prior Year</u>	Taxable Assessed Value or Units	Rates per \$1000 or per Unit	Tax Amount		
County Tax - 2014	1,022,579	5.0	106,900.00	13.406789	1,433.19		
Medicaid	600,078	-2.0	106,900.00	7.867488	841.03		
Town Tax - 2014	414,872	36.5	106,900.00	5.419489	579.34		
West Valley Fire TOTAL	167,093	0.0	106,900.00	2.094571	223.91		
If 65 or over, and this is your primary residence, you may be							
eligible for a Sr. Citizen exemption. You must apply by 3/1.							
For more information, call your assessor at 716/942-6016							
Town Clerk/Tax Collector Office	has been moved to the						

Property description(s): 73 06 06

Front of the building. Please use front door.

PENALTY SCI	HEDULE P	enaity/interest	<u>Amount</u>	Total Due
Due By: 01/31/	2014	0.00	3,077.47	3,077.47
02/28/	2014	30.77	3,077.47	3,108.24
03/31/	2014	61.55	3,077.47	3,139.02

TOTAL TAXES DUE

\$3,077.47

Apply For Third Party Notification By: 11/30/2014

CHECK BOX [] AND RETURN ENTIRE BILL FOR RECEIPT

Bill No. 000659 2014 TOWN & COUNTY TAXES 042200 10.004-1-15.2 RECEIVER'S STUB Ashford Town of: Pay By: 01/31/2014 **Bank Code** 0.00 3.077.47 3,077.47 School: Griffith Institute 02/28/2014 30.77 3,077.47 3,108.24 Property Address: 10638 Dutch Hill Rd TOTAL TAXES DUE 03/31/2014 61.55 3,077.47 3,139.02 \$3,077.47

Hunter Peter L Jr Hunter Hollev C 10638 Dutch Hill Rd West Valley, NY 14171



* For Fiscal Year 01/01/2014 to 12/31/2014

* Warrant Date 12/11/2013

Bill No. Sequence No.

000660 591

Page No. 1 of 1

MAKE CHECKS PAYABLE TO:

Patricia R Dashnaw, Tax Coll PO Box 306

West Valley, NY 14171

716-942-6016 ext 8

TO PAY IN PERSON

Ashford Community Center 9377 Route 240 West Valley Jan Tu/Th 8-5 W 5-7 Sat 9-11 Feb Tu 8-2 Th 12-5 Mar Tu 8-2 Th 12-5

Hunter Peter L Jr Hunter Holley C 10638 Dutch Hill Rd Ashford, NY 14171

SWIS S/B/L ADDRESS & LEGAL DESCRIPTION & CK DIGIT

10.004-1-15.3 042200 Address: Dutch Hill Rd Town of: Ashford Griffith Institute School:

NYS Tax & Finance School District Code:

322 - Rural vac>10 Roll Sect. 1 Parcel Acreage: 32.28

Account No.

Bank Code

CNTY 19,991,024 **Estimated State Aid:** 25,700

TOWN 144,476

PROPERTY TAXPAYER'S BILL OF RIGHTS The Total Assessed Value of this property is:

The Uniform Percentage of Value used to establish assessments in your municipality was: 62.00 The assessor estimates the Full Market Value of this property as of July 1, 2012 was: 41.452

If you feel your assessment is too high, you have the right to seek a reduction in the future. For further information, please talk to your assessor or go to www.cattco.org/real_property. Please note that the period for filing complaints on the above assessment has passed.

Value Tax Purpose Full Value Estimate Value Exemption Exemption Tax Purpose Full Value Estimate

PROPERTY TAXES	<u>S</u>		% Change From	Taxable Assessed Value or Units	Rates per \$1000		
Taxing Purpose		Total Tax Levy	Prior Year		<u>or per Unit</u>	Tax Amount	
County Tax - 2014		1,022,579	5.0	25,700.00	13.406789	344.55	
Medicaid		600,078	-2.0	25,700.00	7.867488	202.19	
Town Tax - 2014		414,872	36.5	25,700.00	5.419489	139.28	
West Valley Fire	TOTAL	167,093	0.0	25,700.00	2.094571	53.83	
If 65 or over, and this is your primary residence, you may be							
eligible for a Sr. Citizen exemption. You must apply by 3/1.							
For more information, call your assessor at 716/942-6016							

Property description(s): 68/73 06 06

Front of the building. Please use front door.

Town Clerk/Tax Collector Office has been moved to the

PENALTY SCHEDULE	Penalty/Interest	<u>Amount</u>	Total Due	,
Due By: 01/31/2014	0.00	739.85	739.85	
02/28/2014	7.40	739.85	747.25	
03/31/2014	14.80	739.85	754.65	

TOTAL TAXES DUE

\$739.85

Apply For Third Party Notification By: 11/30/2014

CHECK BOX [] AND RETURN ENTIRE BILL FOR RECEIPT

Bill No. 000660 2014 TOWN & COUNTY TAXES 042200 10.004-1-15.3 RECEIVER'S STUB Ashford Town of: Pay By: 01/31/2014 **Bank Code** 0.00 739.85 739.85 School: Griffith Institute 02/28/2014 7.40 739.85 747.25 Property Address: Dutch Hill Rd TOTAL TAXES DUE 03/31/2014 14.80 739.85 754.65 \$739.85

Hunter Peter L Jr Hunter Hollev C 10638 Dutch Hill Rd Ashford, NY 14171



* For Fiscal Year 01/01/2014 to 12/31/2014

* Warrant Date 12/11/2013

Bill No. Sequence No.

000661 592

Page No.

1 of 1

MAKE CHECKS PAYABLE TO:

Patricia R Dashnaw, Tax Coll PO Box 306

West Valley, NY 14171

716-942-6016 ext 8

TO PAY IN PERSON

Ashford Community Center 9377 Route 240 West Valley Jan Tu/Th 8-5 W 5-7 Sat 9-11

Feb Tu 8-2 Th 12-5 Mar Tu 8-2 Th 12-5

Hvde Jeffrev R Smith Heather A 9664 NYS Rte 240 West Valley, NY 14171

SWIS S/B/L ADDRESS & LEGAL DESCRIPTION & CK DIGIT

20.004-1-47 042200

Address: 9664 Nys Rte 240

Town of: Ashford

School: West Valley Central

NYS Tax & Finance School District Code:

62,500

62.00

100,806

210 - 1 Family Res Roll Sect. 1 **Parcel Dimensions:** 116.00 X 175.00

Account No.

Bank Code

Estimated State Aid:

CNTY 19,991,024

TOWN 144,476

PROPERTY TAXPAYER'S BILL OF RIGHTS

The Total Assessed Value of this property is:

The Uniform Percentage of Value used to establish assessments in your municipality was: The assessor estimates the Full Market Value of this property as of July 1, 2012 was:

If you feel your assessment is too high, you have the right to seek a reduction in the future. For further information, please talk to your assessor or go to www.cattco.org/real_property. Please note that the period for filing complaints

on the above assessment has passed.

Value Tax Purpose Full Value Estimate Value Exemption Exemption Tax Purpose Full Value Estimate

PROPERTY TAXES <u>Taxing Purpose</u>	Total Tax Levy	% Change From <u>Prior Year</u>	Taxable Assessed Value or Units	Rates per \$1000 or per Unit	Tax Amount
County Tax - 2014	1,022,579	5.0	62,500.00	13.406789	837.92
Medicaid	600,078	-2.0	62,500.00	7.867488	491.72
Town Tax - 2014	414,872	36.5	62,500.00	5.419489	338.72
West Valley Fire TOTAL	167,093	0.0	62,500.00	2.094571	130.91
West Valley Light TOTAL	9,239	0.0	62,500.00	.743235	46.45
TC 65					

If 65 or over, and this is your primary residence, you may be eligible for a Sr. Citizen exemption. You must apply by 3/1. For more information, call your assessor at 716/942-6016 Town Clerk/Tax Collector Office has been moved to the Front of the building. Please use front door.

Property description(s): 15 05 06

PENALTY SCHEDUL	E <u>Penaity/Interest</u>	<u>Amount</u>	Total Due
Due By: 01/31/2014	0.00	1,845.72	1,845.72
02/28/2014	18.46	1,845.72	1,864.18
03/31/2014	36.91	1,845.72	1,882.63

TOTAL TAXES DUE

\$1,845.72

Apply For Third Party Notification By: 11/30/2014

CHECK BOX [] AND RETURN ENTIRE BILL FOR RECEIPT

2014 TOWN & COUNTY TAXES RECEIVER'S STUB

Pay By: 01/31/2014 0.00

1,845.72 1,845.72 Bill No. 042200

000661 20.004-1-47

Bank Code 1.845.72 1.845.72

02/28/2014 18.46 1,864.18 03/31/2014 1,882.63 36.91

TOTAL TAXES DUE

\$1,845.72

Hyde Jeffrey R Smith Heather A 9664 NYS Rte 240 West Valley, NY 14171

Town of:

School:

Property Address:

Ashford

West Valley Central

9664 Nys Rte 240



* For Fiscal Year 01/01/2014 to 12/31/2014

* Warrant Date 12/11/2013

Bill No. Sequence No.

000663 593 1 of 1

Page No.

MAKE CHECKS PAYABLE TO:

Patricia R Dashnaw, Tax Coll PO Box 306

West Valley, NY 14171

716-942-6016 ext 8

TO PAY IN PERSON

Ashford Community Center 9377 Route 240 West Valley Jan Tu/Th 8-5 W 5-7 Sat 9-11 Feb Tu 8-2 Th 12-5

Mar Tu 8-2 Th 12-5

Jackson Marvama Jackson Teaselman 10521 Beech Tree Rd West Valley, NY 14171

SWIS S/B/L ADDRESS & LEGAL DESCRIPTION & CK DIGIT

11.004-2-33.1 042200

Address: 10521 Beech Tree Rd

Town of: Ashford

West Valley Central School:

NYS Tax & Finance School District Code:

21,100

62.00

34.032

271 - Mfg housings Roll Sect. 1 168.00 X 175.00

Parcel Dimensions: Account No.

Estimated State Aid:

Bank Code

CNTY 19,991,024

TOWN 144,476

PROPERTY TAXPAYER'S BILL OF RIGHTS

The Total Assessed Value of this property is:

The Uniform Percentage of Value used to establish assessments in your municipality was:

The assessor estimates the Full Market Value of this property as of July 1, 2012 was:

If you feel your assessment is too high, you have the right to seek a reduction in the future. For further information, please talk to your assessor or go to www.cattco.org/real_property. Please note that the period for filing complaints on the above assessment has passed.

Exemption	Value Tax Purpose	Full Value Estimate	<u>Exemption</u>	<u>Value</u> <u>Tax Purpose</u>	Full Value Estimate
Aged C/t/s	10,550 COUNTY	17,016	Aged C/t/s	10,550 TOWN	17,016

PROPERTY TAXES <u>Taxing Purpose</u>	Total Tax Levy	% Change From <u>Prior Year</u>	Taxable Assessed Value or Units	Rates per \$1000 or per Unit	Tax Amount	
County Tax - 2014	1,022,579	5.0	10,550.00	13.406789	141.44	
Medicaid	600,078	-2.0	10,550.00	7.867488	83.00	
Town Tax - 2014	414,872	36.5	10,550.00	5.419489	57.18	
West Valley Fire TOTAL	167,093	0.0	21,100.00	2.094571	44.20	
If 65 or over, and this is your primary residence, you may be						
eligible for a Sr. Citizen exemption. You must apply by 3/1.						

For more information, call your assessor at 716/942-6016

Town Clerk/Tax Collector Office has been moved to the

Front of the building. Please use front door.

Taxes from one or more prior levies remain due and owing as of 12/10/12. For payment information contact the County Treasurers

Office at 716/701-3296 or 716/938-2290.

CONTINUED FAILURE TO PAY ALL OF THE TAXES LEVIED AGAINST THE

PENALTY SCHEDULE	Penalty/Int	terest Amount	Total
Property description(s): 44	06 06	JACKSON MA	KYAMA L/U

PENALTY SCHEDULE	Penaity/Interest	<u>Amount</u>	Total Due
Due By: 01/31/2014	0.00	325.82	325.82
02/28/2014	3.26	325.82	329.08
03/31/2014	6.52	325.82	332.34

TOTAL TAXES DUE

\$325.82

000663

\$325.82

Apply For Third Party Notification By: 11/30/2014

CHECK BOX [] AND RETURN ENTIRE BILL FOR RECEIPT

RECEIVER'S STUB Ashford Town of: Pay By: 01/31/2014 0.00 325.82 School: West Valley Central 02/28/2014 3.26 325.82 Property Address: 10521 Beech Tree Rd

Jackson Maryama Jackson Teaselman 10521 Beech Tree Rd West Valley, NY 14171 2014 TOWN & COUNTY TAXES 325.82 Bank Code 329.08 03/31/2014 325.82 332.34 6.52

TOTAL TAXES DUE

042200 11.004-2-33.1

Bill No.

** Prior Taxes Due **



* For Fiscal Year 01/01/2014 to 12/31/2014

* Warrant Date 12/11/2013

Bill No. Sequence No.

2.15

000664 594

Page No. 594

MAKE CHECKS PAYABLE TO:

Patricia R Dashnaw, Tax Coll PO Box 306

716-942-6016 ext 8

West Valley, NY 14171

TO PAY IN PERSON

Ashford Community Center 9377 Route 240 West Valley Jan Tu/Th 8-5 W 5-7 Sat 9-11 Feb Tu 8-2 Th 12-5 Mar Tu 8-2 Th 12-5

Jackson Teaselman 10536 Beech Tree Rd West Valley, NY 14171

SWIS S/B/L ADDRESS & LEGAL DESCRIPTION & CK DIGIT

042200 11.004-2-19

Address: 10536 Beech Tree Rd

Town of: Ashford

School: West Valley Central

NYS Tax & Finance School District Code:

271 - Mfg housings Roll Sect. 1

Parcel Acreage:

Value

Account No. 0411

Bank Code

Estimated State Aid: CNTY 19,991,024

Tax Purpose

30,300

TOWN 144,476

Full Value Estimate

PROPERTY TAXPAYER'S BILL OF RIGHTS
The Total Assessed Value of this property is:
The Uniform Percentage of Value used to esta

The **Uniform Percentage of Value** used to establish assessments in your municipality was: 62.00
The assessor estimates the **Full Market Value** of this property **as of July 1, 2012 was:** 48,871

Full Value Estimate

If you feel your assessment is too high, you have the right to seek a reduction in the future. For further information, please talk to your assessor or go to www.cattco.org/real_property. Please note that the period for filing complaints on the above assessment has passed.

Exemption Value Tax Purpose

PROPERTY TAXES Taxing Purpose	<u>Total Ta</u>		nge From T <u>r Year</u>	axable Assessed Value or Units	Rates per \$1000 or per Unit	Tax Amount
County Tax - 2014	1,	022,579	5.0	30,300.00	13.406789	406.23
Medicaid	1	600,078	-2.0	30,300.00	7.867488	238.38
Town Tax - 2014	•	414,872	36.5	30,300.00	5.419489	164.21
School Relevy						496.69
West Valley Fire T	OTAL	167,093	0.0	30,300.00	2.094571	63.47
If 65 or over, and this is y	your primary residence,	you may be				

eligible for a Sr. Citizen exemption. You must apply by 3/1. For more information, call your assessor at 716/942-6016 Town Clerk/Tax Collector Office has been moved to the

Front of the building. Please use front door.

Taxes from one or more prior levies remain due and owing as of 12/10/12. For payment information contact the County Treasurers Office at 716/701-3296 or 716/938-2290.

Property description(s): 44 06 06

PENALTY SCHEDULE	Penalty/Interest	Amount	Total Due	TOT
Due By: 01/31/2014	0.00	1,368.98	1,368.98	TOTA
02/28/2014	13.69	1,368.98	1,382.67	
03/31/2014	27.38	1,368.98	1,396.36	

FOTAL TAXES DUE

Exemption

\$1,368.98

** Prior Taxes Due **

Apply For Third Party Notification By: 11/30/2014

Taxes paid by _____CA CF

CHECK BOX [] AND RETURN ENTIRE BILL FOR RECEIPT

Bill No. 000664 2014 TOWN & COUNTY TAXES 042200 11.004-2-19 RECEIVER'S STUB Ashford Town of: Pay By: 01/31/2014 **Bank Code** 0.00 1.368.98 1.368.98 School: West Valley Central 02/28/2014 13.69 1,368.98 1,382.67 Property Address: 10536 Beech Tree Rd TOTAL TAXES DUE 03/31/2014 27.38 1,368.98 1,396.36 \$1,368.98

Jackson Teaselman 10536 Beech Tree Rd West Valley, NY 14171

* For Fiscal Year 01/01/2014 to 12/31/2014

* Warrant Date 12/11/2013

Bill No. Sequence No.

000665

Page No.

595 1 of 1

MAKE CHECKS PAYABLE TO:

Patricia R Dashnaw, Tax Coll PO Box 306

West Valley, NY 14171

716-942-6016 ext 8

TO PAY IN PERSON

Ashford Community Center 9377 Route 240 West Valley Jan Tu/Th 8-5 W 5-7 Sat 9-11 Feb Tu 8-2 Th 12-5

Mar Tu 8-2 Th 12-5

Jaeger John D Jaeger David F 5446 Rosedale Ave King George, VA 22485

SWIS S/B/L ADDRESS & LEGAL DESCRIPTION & CK DIGIT

29.001-1-3 042200

Address: 6110 Fox Valley Rd

Town of: Ashford

School: West Valley Central

NYS Tax & Finance School District Code:

240 - Rural res Roll Sect. 1

Parcel Acreage: 209.59

Account No. 0412

Bank Code

CNTY 19,991,024 **Estimated State Aid:**

79,500

62.00

128,226

TOWN 144,476

PROPERTY TAXPAYER'S BILL OF RIGHTS The Total Assessed Value of this property is:

The Uniform Percentage of Value used to establish assessments in your municipality was:

The assessor estimates the Full Market Value of this property as of July 1, 2012 was:

If you feel your assessment is too high, you have the right to seek a reduction in the future. For further information, please talk to your assessor or go to www.cattco.org/real_property. Please note that the period for filing complaints

on the above assessment has passed.

Town Clerk/Tax Collector Office has been moved to the

Front of the building. Please use front door.

Exemption	Value	Tax Purpose	Full Value Estimate	Exemption	Value	Tax Purpose	Full Value Estimate
Exchiption	v aruc	Tux Turpose	I dii value Estillate	Excliption	v aruc	Tax Turpose	Tull value Estillate

PROPERTY TAXES		% Change From	Taxable Assessed Value or Units	Rates per \$1000		
Taxing Purpose	Total Tax Levy	Prior Year	Tulius i Issessed Value of Claus	or per Unit	Tax Amount	
County Tax - 2014	1,022,579	5.0	79,500.00	13.406789	1,065.84	
Medicaid	600,078	-2.0	79,500.00	7.867488	625.47	
Town Tax - 2014	414,872	36.5	79,500.00	5.419489	430.85	
West Valley Fire TO	TAL 167,093	0.0	79,500.00	2.094571	166.52	
If 65 or over, and this is your primary residence, you may be						
eligible for a Sr. Citizen ex	emption. You must apply by 3/	1.				
For more information, call	your assessor at 716/942-6016					

Property description(s): 38/39 05 06

PENALTY SCHEDULE	Penaity/Interest	Amount	Total Due	TO
Due By: 01/31/2014	0.00	2,288.68	2,288.68	TO
02/28/2014	22.89	2,288.68	2,311.57	
03/31/2014	45.77	2,288.68	2,334.45	

DTAL TAXES DUE

\$2,288.68

Apply For Third Party Notification By: 11/30/2014

CHECK BOX [] AND RETURN ENTIRE BILL FOR RECEIPT

Bill No. 000665 2014 TOWN & COUNTY TAXES RECEIVER'S STUB 042200 29.001-1-3 Ashford Town of: Pay By: 01/31/2014 **Bank Code** 0.00 2,288,68 2,288,68 School: West Valley Central 02/28/2014 22.89 2,288.68 2,311.57 Property Address: 6110 Fox Valley Rd TOTAL TAXES DUE 03/31/2014 45.77 2,288.68 2,334.45 \$2,288.68

Jaeger John D Jaeger David F 5446 Rosedale Ave King George, VA 22485



* For Fiscal Year 01/01/2014 to 12/31/2014

* Warrant Date 12/11/2013

Bill No. Sequence No.

000666 596

Page No. 1 of 1

MAKE CHECKS PAYABLE TO:

Patricia R Dashnaw, Tax Coll

PO Box 306 West Valley, NY 14171

716-942-6016 ext 8

TO PAY IN PERSON

Ashford Community Center 9377 Route 240 West Valley Jan Tu/Th 8-5 W 5-7 Sat 9-11

Feb Tu 8-2 Th 12-5 Mar Tu 8-2 Th 12-5

James Garrick A James Elaine M

7230 Jewett Holmwood Rd Orchard Park, NY 14127

SWIS S/B/L ADDRESS & LEGAL DESCRIPTION & CK DIGIT

19.002-1-12.3 042200

Address: 10289 Dutch Hill Rd

Town of: Ashford

Griffith Institute School:

NYS Tax & Finance School District Code:

240 - Rural res Roll Sect. 1 48.60

Parcel Acreage: Account No. 1597

Bank Code

CNTY 19,991,024 **Estimated State Aid:**

146,300

235,968

62.00

TOWN 144,476

PROPERTY TAXPAYER'S BILL OF RIGHTS

The Total Assessed Value of this property is:

The Uniform Percentage of Value used to establish assessments in your municipality was: The assessor estimates the Full Market Value of this property as of July 1, 2012 was:

If you feel your assessment is too high, you have the right to seek a reduction in the future. For further information, please talk to your assessor or go to www.cattco.org/real_property. Please note that the period for filing complaints

on the above assessment has passed.

Value Tax Purpose Full Value Estimate Value Exemption Exemption Tax Purpose Full Value Estimate

PROPERTY TAXES Taxing Purpose	Total Tax Levy	% Change From <u>Prior Year</u>	Taxable Assessed Value or Units	Rates per \$1000 or per Unit	Tax Amount
County Tax - 2014	1,022,579	5.0	146,300.00	13.406789	1,961.41
Medicaid	600,078	-2.0	146,300.00	7.867488	1,151.01
Town Tax - 2014	414,872	36.5	146,300.00	5.419489	792.87
West Valley Fire TOTAL	167,093	0.0	146,300.00	2.094571	306.44
If 65 or over, and this is your prin	nary residence, you may be				
aligible for a Cr. Citizen exemptic	on Vou must apply by 2/1				

eligible for a Sr. Citizen exemption. You must apply by 3/1. For more information, call your assessor at 716/942-6016 Town Clerk/Tax Collector Office has been moved to the Front of the building. Please use front door.

Property description(s): 72,6,6

PENALTY SCHEDULE	Penalty/Interest	Amount	Total Due	TOTAL TAVECDUE
Due By: 01/31/2014	0.00	4,211.73	4,211.73	TOTAL TAXES DUE
02/28/2014	42.12	4,211.73	4,253.85	
03/31/2014	84.23	4,211.73	4,295.96	

\$4,211.73

Apply For Third Party Notification By: 11/30/2014

CHECK BOX [] AND RETURN ENTIRE BILL FOR RECEIPT

2014 TOWN & COUNTY TAXES RECEIVER'S STUB

Pay By: 01/31/2014 0.00 4.211.73 4.211.73 02/28/2014 42.12 4,211.73 03/31/2014 84.23 4,211.73

4,253.85 4,295.96

Bill No. 000666 042200 19.002-1-12.3

Bank Code

TOTAL TAXES DUE

\$4,211.73

James Garrick A James Elaine M 7230 Jewett Holmwood Rd Orchard Park, NY 14127

Town of:

School:

Property Address:

Ashford

Griffith Institute

10289 Dutch Hill Rd



* For Fiscal Year 01/01/2014 to 12/31/2014

* Warrant Date 12/11/2013

Bill No. Sequence No.

3.47

000668

Page No.

597 1 of 1

MAKE CHECKS PAYABLE TO:

Patricia R Dashnaw, Tax Coll PO Box 306

West Valley, NY 14171 716-942-6016 ext 8

TO PAY IN PERSON

Ashford Community Center 9377 Route 240 West Valley Jan Tu/Th 8-5 W 5-7 Sat 9-11 Feb Tu 8-2 Th 12-5

Mar Tu 8-2 Th 12-5

Jankowski Patti A Jankowski Emil 10690 Autumn View Tr West Valley, NY 14171

SWIS S/B/L ADDRESS & LEGAL DESCRIPTION & CK DIGIT

10.004-1-62 042200

Address: 10690 Autumn View Trl

Town of: Ashford

Griffith Institute School:

NYS Tax & Finance School District Code:

210 - 1 Family Res Roll Sect. 1

Parcel Acreage: Account No.

Bank Code

CNTY 19,991,024 **Estimated State Aid:**

80,000

62.00

TOWN 144,476

PROPERTY TAXPAYER'S BILL OF RIGHTS

The Total Assessed Value of this property is:

The Uniform Percentage of Value used to establish assessments in your municipality was:

The assessor estimates the Full Market Value of this property as of July 1, 2012 was:

129.032 If you feel your assessment is too high, you have the right to seek a reduction in the future. For further information, please talk to your assessor or go to www.cattco.org/real_property. Please note that the period for filing complaints

on the above assessment has passed.

Value Tax Purpose Full Value Estimate Value Exemption Exemption Tax Purpose Full Value Estimate

PROPERTY TAXE	<u>S</u>		% Change From	Taxable Assessed Value or Units	Rates per \$1000	
Taxing Purpose		Total Tax Levy	Prior Year		or per Unit	Tax Amount
County Tax - 2014		1,022,579	5.0	80,000.00	13.406789	1,072.54
Medicaid		600,078	-2.0	80,000.00	7.867488	629.40
Town Tax - 2014		414,872	36.5	80,000.00	5.419489	433.56
West Valley Fire	TOTAL	167,093	0.0	80,000.00	2.094571	167.57
If 65 or over, and this	s is your prima	ry residence, you may be				

eligible for a Sr. Citizen exemption. You must apply by 3/1. For more information, call your assessor at 716/942-6016 Town Clerk/Tax Collector Office has been moved to the Front of the building. Please use front door.

Property description(s): 74 06 06 AUTUMN VIEW SUB LOT 8

PENALTY SCHEDULE	renaity/interest	Amount	Total Due
Due By: 01/31/2014	0.00	2,303.07	2,303.07
02/28/2014	23.03	2,303.07	2,326.10
03/31/2014	46.06	2,303.07	2,349.13
		_,	-,

TOTAL TAXES DUE

\$2,303.07

Apply For Third Party Notification By: 11/30/2014

CHECK BOX [] AND RETURN ENTIRE BILL FOR RECEIPT

2014 TOWN & COUNTY TAXES RECEIVER'S STUB

Pay By: 01/31/2014 0.00 2.303.07

02/28/2014 23.03 2,303.07 03/31/2014 46.06 2.303.07

2,303.07 2,326.10 2,349.13

042200 10.004-1-62 **Bank Code**

Bill No.

TOTAL TAXES DUE

\$2,303.07

000668

Jankowski Patti A Jankowski Emil 10690 Autumn View Tr West Valley, NY 14171

Town of:

School:

Property Address:

Ashford

Griffith Institute

10690 Autumn View Trl



* For Fiscal Year 01/01/2014 to 12/31/2014

* Warrant Date 12/11/2013

Bill No. Sequence No.

000669 598

Page No. 1 of 1

MAKE CHECKS PAYABLE TO:

Patricia R Dashnaw, Tax Coll PO Box 306

West Valley, NY 14171

716-942-6016 ext 8

TO PAY IN PERSON

Ashford Community Center 9377 Route 240 West Valley Jan Tu/Th 8-5 W 5-7 Sat 9-11 Feb Tu 8-2 Th 12-5 Mar Tu 8-2 Th 12-5

Jeeves David Jeeves Karen 8837 Pointe Ave

Niagara Falls, NY 14304

SWIS S/B/L ADDRESS & LEGAL DESCRIPTION & CK DIGIT

20.002-2-11.2 042200

Address: 9993 McLaughlin Rd

Town of: Ashford

School: West Valley Central

NYS Tax & Finance School District Code:

35,000

62.00

56,452

270 - Mfg housing Roll Sect. 1

Parcel Acreage: Account No.

Bank Code

CNTY 19,991,024 **Estimated State Aid:**

2.90

TOWN 144,476

PROPERTY TAXPAYER'S BILL OF RIGHTS

The Total Assessed Value of this property is: The Uniform Percentage of Value used to establish assessments in your municipality was:

The assessor estimates the Full Market Value of this property as of July 1, 2012 was:

If you feel your assessment is too high, you have the right to seek a reduction in the future. For further information, please talk to your assessor or go to www.cattco.org/real_property. Please note that the period for filing complaints

on the above assessment has passed.

Exemption	Value	Tax Purpose	Full Value Estimate	Exemption	Value	Tax Purpose	Full Value Estimate
Exchiption	v aruc	Tux Turpose	I dii value Estillate	Excliption	v aruc	Tax Turpose	Tull value Estillate

PROPERTY TAXES Taxing Purpose	Total Tax Levy	% Change From <u>Prior Year</u>	Taxable Assessed Value or Units	Rates per \$1000 or per Unit	Tax Amount	
County Tax - 2014	1,022,579	5.0	35,000.00	13.406789	469.24	
Medicaid	600,078	-2.0	35,000.00	7.867488	275.36	
Town Tax - 2014	414,872	36.5	35,000.00	5.419489	189.68	
West Valley Fire TOTAL	167,093	0.0	35,000.00	2.094571	73.31	
If 65 or over, and this is your prim	ary residence, you may be					
eligible for a Sr. Citizen exemption	n. You must apply by 3/1.					
For more information, call your assessor at 716/942-6016						
Town Clerk/Tax Collector Office l	has been moved to the					

Property description(s): 35 06 06

Front of the building. Please use front door.

Penalty/Interest	Amount	<u> 1 otal Due</u>
0.00	1,007.59	1,007.59
10.08	1,007.59	1,017.67
20.15	1,007.59	1,027.74
	0.00 10.08	10.08 1,007.59

TOTAL TAXES DUE

\$1,007.59



CHECK BOX [] AND RETURN ENTIRE BILL FOR RECEIPT

Bill No. 000669 2014 TOWN & COUNTY TAXES 042200 20.002-2-11.2 RECEIVER'S STUB Ashford Town of: Pay By: 01/31/2014 **Bank Code** 0.00 1.007.59 1.007.59 School: West Valley Central 02/28/2014 10.08 1,007.59 1,017.67 Property Address: 9993 McLaughlin Rd TOTAL TAXES DUE 03/31/2014 20.15 1,007.59 1,027.74 \$1,007.59

Jeeves David Jeeves Karen 8837 Pointe Ave Niagara Falls, NY 14304



Apply For Third Party Notification By: 11/30/2014

* For Fiscal Year 01/01/2014 to 12/31/2014

* Warrant Date 12/11/2013

Bill No. Sequence No.

5.05

000670 599

Page No.

1 of 1

MAKE CHECKS PAYABLE TO:

Patricia R Dashnaw, Tax Coll PO Box 306

West Valley, NY 14171

716-942-6016 ext 8

TO PAY IN PERSON

Ashford Community Center 9377 Route 240 West Valley Jan Tu/Th 8-5 W 5-7 Sat 9-11

Feb Tu 8-2 Th 12-5 Mar Tu 8-2 Th 12-5

Jenkins Mark

10019 South Protection Rd Chaffee, NY 14030-9772

SWIS S/B/L ADDRESS & LEGAL DESCRIPTION & CK DIGIT

29.001-2-21.1 042200

Address: 5790 Ashford Hollow Rd

Town of: Ashford

West Valley Central School:

NYS Tax & Finance School District Code:

11.600

62.00

18,710

312 - Vac w/imprv Roll Sect. 1

Parcel Acreage:

Account No.

Bank Code

Estimated State Aid:

CNTY 19,991,024

TOWN 144,476

PROPERTY TAXPAYER'S BILL OF RIGHTS

The Total Assessed Value of this property is:

The Uniform Percentage of Value used to establish assessments in your municipality was:

The assessor estimates the Full Market Value of this property as of July 1, 2012 was:

If you feel your assessment is too high, you have the right to seek a reduction in the future. For further information, please talk to your assessor or go to www.cattco.org/real_property. Please note that the period for filing complaints on the above assessment has passed.

Value Tax Purpose Full Value Estimate Value Exemption Exemption Tax Purpose Full Value Estimate

PROPERTY TAXES <u>Taxing Purpose</u>	Total Tax Levy	% Change From <u>Prior Year</u>	Taxable Assessed Value or Units	Rates per \$1000 or per Unit	Tax Amount	
County Tax - 2014	1,022,579	5.0	11,600.00	13.406789	155.52	
Medicaid	600,078	-2.0	11,600.00	7.867488	91.26	
Town Tax - 2014	414,872	36.5	11,600.00	5.419489	62.87	
West Valley Fire TOTAL	167,093	0.0	11,600.00	2.094571	24.30	
If 65 or over, and this is your primary residence, you may be						
aligible for a Cr. Citizan avament	ion Vou must apply by 2/1					

eligible for a Sr. Citizen exemption. You must apply by 3/1. For more information, call your assessor at 716/942-6016 Town Clerk/Tax Collector Office has been moved to the Front of the building. Please use front door.

Property description(s): 29 05 06

PENALTY SCHED	ULE <u>Penalty/Interest</u>	<u>Amount</u>	Total Due
Due By: 01/31/2014	0.00	333.95	333.95
02/28/2014	3.34	333.95	337.29
03/31/2014	6.68	333.95	340.63

TOTAL TAXES DUE

\$333.95

000670

Apply For Third Party Notification By: 11/30/2014

CHECK BOX [] AND RETURN ENTIRE BILL FOR RECEIPT

2014 TOWN & COUNTY TAXES RECEIVER'S STUB

Pay By: 01/31/2014 0.00 333.95

333.95 02/28/2014 3.34 333.95 337.29 03/31/2014 333.95 340.63 6.68

TOTAL TAXES DUE \$333.95

042200 29.001-2-21.1

Bill No.

Bank Code

Jenkins Mark

Property Address:

Town of:

School:

10019 South Protection Rd Chaffee, NY 14030-9772

Ashford

West Valley Central

5790 Ashford Hollow Rd



* For Fiscal Year 01/01/2014 to 12/31/2014

* Warrant Date 12/11/2013

Bill No. Sequence No.

000671 600 1 of 1

Page No.

MAKE CHECKS PAYABLE TO:

Patricia R Dashnaw, Tax Coll PO Box 306

West Valley, NY 14171 716-942-6016 ext 8

TO PAY IN PERSON

Ashford Community Center 9377 Route 240 West Valley Jan Tu/Th 8-5 W 5-7 Sat 9-11 Feb Tu 8-2 Th 12-5

Mar Tu 8-2 Th 12-5

Jennison Tricia PO Box 97

West Valley, NY 14171-0097

SWIS S/B/L ADDRESS & LEGAL DESCRIPTION & CK DIGIT

29.011-2-35.1 042200

Address: 9254 Nys Rte 240

Town of: Ashford

School: West Valley Central

NYS Tax & Finance School District Code:

210 - 1 Family Res Roll Sect. 1

Parcel Acreage: 2.30

Account No.

Bank Code

Estimated State Aid:

30,000

62.00

48,387

CNTY 19,991,024

TOWN 144,476

PROPERTY TAXPAYER'S BILL OF RIGHTS

The Total Assessed Value of this property is:

The Uniform Percentage of Value used to establish assessments in your municipality was:

The assessor estimates the Full Market Value of this property as of July 1, 2012 was:

If you feel your assessment is too high, you have the right to seek a reduction in the future. For further information, please talk to your assessor or go to www.cattco.org/real_property. Please note that the period for filing complaints on the above assessment has passed.

Town Clerk/Tax Collector Office has been moved to the

Front of the building. Please use front door.

Exemption	Value	Tax Purpose	Full Value Estimate	Exemption	Value	Tax Purpose	Full Value Estimate
Exchiption	v aruc	Tux Turpose	I dii value Estillate	Excliption	v aruc	Tax Turpose	Tull value Estillate

PROPERTY TAXES Taxing Purpose	<u> </u>	<u>Total Tax Levy</u>	% Change From <u>Prior Year</u>	Taxable Assessed Value or Units	Rates per \$1000 or per Unit	Tax Amount		
County Tax - 2014		1,022,579	5.0	30,000.00	13.406789	402.20		
Medicaid		600,078	-2.0	30,000.00	7.867488	236.02		
Town Tax - 2014		414,872	36.5	30,000.00	5.419489	162.58		
West Valley Fire	TOTAL	167,093	0.0	30,000.00	2.094571	62.84		
West Valley Light	TOTAL	9,239	0.0	30,000.00	.743235	22.30		
If 65 or over, and this is your primary residence, you may be								
eligible for a Sr. Citizen exemption. You must apply by 3/1.								
For more information, call your assessor at 716/942-6016								

Property description(s): 14-05-06

PENALTY SCHEDULE	Penaity/Interest	Amount	<u> 1 otal Due</u>	$T \cap T$
Due By: 01/31/2014	0.00	885.94	885.94	TOT
02/28/2014	8.86	885.94	894.80	
03/31/2014	17.72	885.94	903.66	

TAL TAXES DUE \$885.94

Apply For Third Party Notification By: 11/30/2014

CHECK BOX [] AND RETURN ENTIRE BILL FOR RECEIPT

Bill No. 000671 2014 TOWN & COUNTY TAXES 042200 29.011-2-35.1 RECEIVER'S STUB Ashford Town of: Pay By: 01/31/2014 **Bank Code** 0.00 885.94 885.94 School: West Valley Central 02/28/2014 8.86 885.94 894.80 Property Address: 9254 Nys Rte 240 TOTAL TAXES DUE 03/31/2014 17.72 885.94 903.66 \$885.94

Jennison Tricia PO Box 97

West Valley, NY 14171-0097



* For Fiscal Year 01/01/2014 to 12/31/2014

* Warrant Date 12/11/2013

Bill No. Sequence No.

000672 601

Page No.

1 of 2

MAKE CHECKS PAYABLE TO:

Patricia R Dashnaw, Tax Coll PO Box 306

West Valley, NY 14171

716-942-6016 ext 8

TO PAY IN PERSON

Ashford Community Center 9377 Route 240 West Valley Jan Tu/Th 8-5 W 5-7 Sat 9-11 Feb Tu 8-2 Th 12-5

Mar Tu 8-2 Th 12-5

Jones David A Jones Susan M 5486 Twichell Rd West Valley, NY 14171

SWIS S/B/L ADDRESS & LEGAL DESCRIPTION & CK DIGIT

11.003-2-6.1 042200

Address: 5486 Twichell Rd

Town of: Ashford

West Valley Central School:

NYS Tax & Finance School District Code: Roll Sect. 1

180 - Special farm Parcel Acreage: 57.75

Account No. 0644

Bank Code

Estimated State Aid:

88,200

62.00

142,258

CNTY 19,991,024

TOWN 144,476

PROPERTY TAXPAYER'S BILL OF RIGHTS

The Total Assessed Value of this property is:

The Uniform Percentage of Value used to establish assessments in your municipality was: The assessor estimates the Full Market Value of this property as of July 1, 2012 was:

If you feel your assessment is too high, you have the right to seek a reduction in the future. For further information, please talk to your assessor or go to www.cattco.org/real_property. Please note that the period for filing complaints

on the above assessment has passed.

Value Tax Purpose Full Value Estimate Value Exemption Exemption Tax Purpose Full Value Estimate Ag Bldg 34,800 CO/TOWN/SCH 56,129

PROPERTY TAXES <u>Taxing Purpose</u>	Total Tax L	% Change Fro		or Units Rates per \$1000 or per Unit) <u>Tax Amount</u>
County Tax - 2014	1,022,	579 5.0	53,400.00	13.406789	715.92
Medicaid	600,	078 -2.0	53,400.00	7.867488	420.12
Town Tax - 2014	414,	872 36.5	53,400.00	5.419489	289.40
School Relevy					1,475.27
West Valley Fire	TOTAL 167,	0.0	88,200.00	2.094571	184.74
TC C5 1 41:- :-		1			

If 65 or over, and this is your primary residence, you may be eligible for a Sr. Citizen exemption. You must apply by 3/1. For more information, call your assessor at 716/942-6016

Town Clerk/Tax Collector Office has been moved to the

Front of the building. Please use front door.

Taxes from one or more prior levies remain due and owing as of 12/10/12. For payment information contact the County Treasurers

Office at 716/701-3296 or 716/938-2290.

Property description(s): 51 06 06

PENALTY SCHEDULE Penalty/Interest Due By:

Amount

Total Due

Pay By:

Apply For Third Party Notification By: 11/30/2014

CHECK BOX [] AND RETURN ENTIRE BILL FOR RECEIPT

Ashford Town of:

School: West Valley Central Property Address:

5486 Twichell Rd

Jones David A Jones Susan M 5486 Twichell Rd West Valley, NY 14171 2014 TOWN & COUNTY TAXES RECEIVER'S STUB

Bill No. 000672 042200 11.003-2-6.1

Bank Code

TOTAL TAXES DUE \$3,085.45

** Prior Taxes Due **



* For Fiscal Year 01/01/2014 to 12/31/2014

* Warrant Date 12/11/2013

Bill No. Sequence No.

57.75

000672 602

Page No. 2 of 2

MAKE CHECKS PAYABLE TO:

Patricia R Dashnaw, Tax Coll

West Valley, NY 14171

716-942-6016 ext 8

PO Box 306

Ashford Community Center 9377 Route 240 West Valley Jan Tu/Th 8-5 W 5-7 Sat 9-11 Feb Tu 8-2 Th 12-5

TO PAY IN PERSON

Mar Tu 8-2 Th 12-5

Jones David A Jones Susan M 5486 Twichell Rd West Valley, NY 14171 SWIS S/B/L ADDRESS & LEGAL DESCRIPTION & CK DIGIT

11.003-2-6.1 042200

Address: 5486 Twichell Rd

Town of: Ashford

West Valley Central School:

NYS Tax & Finance School District Code:

180 - Special farm Roll Sect. 1

Parcel Acreage:

Account No. 0644

Bank Code

CNTY 19,991,024 **Estimated State Aid:**

88,200

62.00

142,258

TOWN 144,476

PROPERTY TAXPAYER'S BILL OF RIGHTS

The Total Assessed Value of this property is:

The Uniform Percentage of Value used to establish assessments in your municipality was: The assessor estimates the Full Market Value of this property as of July 1, 2012 was:

If you feel your assessment is too high, you have the right to seek a reduction in the future. For further information, please talk to your assessor or go to www.cattco.org/real_property. Please note that the period for filing complaints

on the above assessment has passed.

Value Tax Purpose Full Value Estimate Value Exemption Exemption Tax Purpose Full Value Estimate

PROPERTY TAXES

Taxing Purpose Total Tax Levy % Change From **Prior Year**

Taxable Assessed Value or Units

Rates per \$1000 or per Unit

Tax Amount

MAY BE SUBJECT TO PAYMENT UNDER RPTL 483 UNTIL 2019

Property description(s): 51 06 06

Penalty/Interest	<u>Amount</u>	Total Due
0.00	3,085.45	3,085.45
30.85	3,085.45	3,116.30
61.71	3,085.45	3,147.16
	0.00 30.85	0.00 3,085.45 30.85 3,085.45

TOTAL TAXES DUE

\$3,085.45

Apply For Third Party Notification By: 11/30/2014

CHECK BOX [] AND RETURN ENTIRE BILL FOR RECEIPT

2014 TOWN & COUNTY TAXES RECEIVER'S STUB

Pay By: 01/31/2014

02/28/2014

03/31/2014

0.00 3.085.45 30.85 3,085.45 3,085.45 61.71

3.085.45 3,116.30 3,147.16

Bill No. 000672 042200 11.003-2-6.1

Bank Code

TOTAL TAXES DUE \$3,085.45

** Prior Taxes Due **

Jones David A Jones Susan M 5486 Twichell Rd West Valley, NY 14171

Town of:

School:

Property Address:

Ashford

West Valley Central

5486 Twichell Rd



* For Fiscal Year 01/01/2014 to 12/31/2014

* Warrant Date 12/11/2013

Bill No. Sequence No.

23.35

000674

Page No. 1 of 1

603

MAKE CHECKS PAYABLE TO:

Patricia R Dashnaw, Tax Coll PO Box 306

West Valley, NY 14171

716-942-6016 ext 8

TO PAY IN PERSON

Ashford Community Center 9377 Route 240 West Valley Jan Tu/Th 8-5 W 5-7 Sat 9-11 Feb Tu 8-2 Th 12-5

Mar Tu 8-2 Th 12-5

Jones Franlin Davis 5997 Fox Valley Rd West Valley, NY 14171

SWIS S/B/L ADDRESS & LEGAL DESCRIPTION & CK DIGIT

042200 20.003-1-13.1

Address: 5997 Fox Valley Rd

Town of: Ashford

School: West Valley Central

NYS Tax & Finance School District Code:

240 - Rural res Roll Sect. 1

Parcel Acreage: 0337

Account No.

Bank Code

CNTY 19,991,024 **Estimated State Aid:**

62,900

62.00

101.452

TOWN 144,476

PROPERTY TAXPAYER'S BILL OF RIGHTS

The Total Assessed Value of this property is:

The Uniform Percentage of Value used to establish assessments in your municipality was:

The assessor estimates the Full Market Value of this property as of July 1, 2012 was:

If you feel your assessment is too high, you have the right to seek a reduction in the future. For further information, please talk to your assessor or go to www.cattco.org/real_property. Please note that the period for filing complaints on the above assessment has passed.

Value Tax Purpose Full Value Estimate Value Exemption Exemption Tax Purpose Full Value Estimate

PROPERTY TAXES		% Change From	Taxable Assessed Value or Units	Rates per \$1000			
Taxing Purpose	Total Tax Levy	Prior Year		or per Unit	Tax Amount		
County Tax - 2014	1,022,579	5.0	62,900.00	13.406789	843.29		
Medicaid	600,078	-2.0	62,900.00	7.867488	494.87		
Town Tax - 2014	414,872	36.5	62,900.00	5.419489	340.89		
West Valley Fire TOTAL	167,093	0.0	62,900.00	2.094571	131.75		
If 65 or over, and this is your primary residence, you may be							
eligible for a Sr. Citizen exemp	tion. You must apply by 3/1.						

For more information, call your assessor at 716/942-6016 Town Clerk/Tax Collector Office has been moved to the Front of the building. Please use front door.

Property description(s): 31 05 06

PENALTY SCHEDULE	Penalty/Interest	Amount	Total Due	TOTAL TAXES DIE
Due By: 01/31/2014	0.00	1,810.80	1,810.80	TOTAL TAXES DUE
02/28/2014	18.11	1,810.80	1,828.91	
03/31/2014	36.22	1,810.80	1,847.02	

\$1,810.80

Apply For Third Party Notification By: 11/30/2014

CHECK BOX [] AND RETURN ENTIRE BILL FOR RECEIPT

Bill No. 000674 2014 TOWN & COUNTY TAXES 042200 20.003-1-13.1 RECEIVER'S STUB Ashford Town of: Pay By: 01/31/2014 **Bank Code** 0.00 1.810.80 1.810.80 School: West Valley Central 02/28/2014 18.11 1,810.80 1,828.91 Property Address: 5997 Fox Valley Rd TOTAL TAXES DUE 03/31/2014 1,810.80 1,847.02 36.22 \$1,810.80

Jones Franlin Davis 5997 Fox Valley Rd West Valley, NY 14171



* For Fiscal Year 01/01/2014 to 12/31/2014

* Warrant Date 12/11/2013

Bill No. Sequence No.

2.25

000675 604

Page No.

1 of 1

SWIS S/B/L ADDRESS & LEGAL DESCRIPTION & CK DIGIT

MAKE CHECKS PAYABLE TO:

Patricia R Dashnaw, Tax Coll PO Box 306

West Valley, NY 14171

716-942-6016 ext 8

TO PAY IN PERSON

Ashford Community Center 9377 Route 240 West Valley Jan Tu/Th 8-5 W 5-7 Sat 9-11

Feb Tu 8-2 Th 12-5 Mar Tu 8-2 Th 12-5

Jones Jacalyn J 3300 N Main St Ste D Anderson, SC 29621

29.004-1-13.6 042200

Address: 8761 Nys Rte 240

Town of: Ashford

School: West Valley Central

NYS Tax & Finance School District Code:

59,000

62.00

95.161

210 - 1 Family Res Roll Sect. 1

Parcel Acreage:

Account No.

Bank Code

Estimated State Aid:

CNTY 19,991,024

TOWN 144,476

PROPERTY TAXPAYER'S BILL OF RIGHTS

The Total Assessed Value of this property is:

The Uniform Percentage of Value used to establish assessments in your municipality was:

The assessor estimates the Full Market Value of this property as of July 1, 2012 was:

If you feel your assessment is too high, you have the right to seek a reduction in the future. For further information, please talk to your assessor or go to www.cattco.org/real_property. Please note that the period for filing complaints

on the above assessment has passed.

Exemption	Value	Tax Purpose	Full Value Estimate	Exemption	Value	Tax Purpose	Full Value Estimate
Exchiption	v aruc	Tux Turpose	I dii value Estillate	Excliption	v aruc	Tax Turpose	Tull value Estillate

PROPERTY TAXES		% Change From	Taxable Assessed Value or Units	Rates per \$1000			
Taxing Purpose	Total Tax Levy	Prior Year		or per Unit	Tax Amount		
County Tax - 2014	1,022,579	5.0	59,000.00	13.406789	791.00		
Medicaid	600,078	-2.0	59,000.00	7.867488	464.18		
Town Tax - 2014	414,872	36.5	59,000.00	5.419489	319.75		
School Relevy					2,499.40		
West Valley Fire TOTAL	167,093	0.0	59,000.00	2.094571	123.58		
If 65 or over, and this is your prin	nary residence, you may be						
eligible for a Sr. Citizen exemption	on. You must apply by 3/1.						
For more information, call your assessor at 716/942-6016							
Town Clerk/Tax Collector Office has been moved to the							
Front of the building. Please use f	front door.						

Property description(s): 12 05 06 97 B0R

Penalty/Interest	Amount	<u> 1 otal Due</u>
0.00	4,197.91	4,197.91
41.98	4,197.91	4,239.89
83.96	4,197.91	4,281.87
	0.00 41.98	0.00 4,197.91 41.98 4,197.91

TOTAL TAXES DUE

\$4,197.91

000675

Apply For Third Party Notification By: 11/30/2014

8761 Nys Rte 240

CHECK BOX [] AND RETURN ENTIRE BILL FOR RECEIPT

2014 TOWN & COUNTY TAXES RECEIVER'S STUB Ashford Town of: Pay By: 01/31/2014 School: West Valley Central

0.00 4.197.91 4.197.91 02/28/2014 41.98 4,197.91 4,239.89 03/31/2014

TOTAL TAXES DUE

042200 29.004-1-13.6

Bill No.

Bank Code

83.96 4,197.91 4,281.87 \$4,197.91

Jones Jacalyn J 3300 N Main St Ste D Anderson, SC 29621

Property Address:



* For Fiscal Year 01/01/2014 to 12/31/2014

* Warrant Date 12/11/2013

Bill No. Sequence No.

000676 605 1 of 1

Page No.

MAKE CHECKS PAYABLE TO:

Patricia R Dashnaw, Tax Coll PO Box 306

716-942-6016 ext 8

West Valley, NY 14171

TO PAY IN PERSON

Ashford Community Center 9377 Route 240 West Valley Jan Tu/Th 8-5 W 5-7 Sat 9-11 Feb Tu 8-2 Th 12-5 Mar Tu 8-2 Th 12-5

Jurus Walter Jurus Elizabeth A 4180 Gunnville Rd Clarence, NY 14031

SWIS S/B/L ADDRESS & LEGAL DESCRIPTION & CK DIGIT

10.004-1-48.1 042200 Address: Edies Rd Town of: Ashford

Griffith Institute School:

NYS Tax & Finance School District Code:

21,400

62.00

34.516

270 - Mfg housing

Roll Sect. 1 5.60

Parcel Acreage: Account No.

Bank Code

Estimated State Aid:

CNTY 19,991,024

TOWN 144,476

PROPERTY TAXPAYER'S BILL OF RIGHTS

The Total Assessed Value of this property is:

The Uniform Percentage of Value used to establish assessments in your municipality was: The assessor estimates the Full Market Value of this property as of July 1, 2012 was:

If you feel your assessment is too high, you have the right to seek a reduction in the future. For further information, please talk to your assessor or go to www.cattco.org/real_property. Please note that the period for filing complaints on the above assessment has passed.

Value Tax Purpose Full Value Estimate Value Exemption Exemption Tax Purpose Full Value Estimate

PROPERTY TAXES Taxing Purpose	Total Tax Levy	% Change From <u>Prior Year</u>	Taxable Assessed Value or Units	Rates per \$1000 or per Unit	Tax Amount
County Tax - 2014	1,022,579	5.0	21,400.00	13.406789	286.91
Medicaid	600,078	-2.0	21,400.00	7.867488	168.36
Town Tax - 2014	414,872	36.5	21,400.00	5.419489	115.98
West Valley Fire TOTAL	167,093	0.0	21,400.00	2.094571	44.82
If 65 or over, and this is your pr	imary residence, you may be				
eligible for a Sr. Citizen exempt	ion. You must apply by 3/1.				
For more information, call your	assessor at 716/942-6016				

Property description(s): 73/77 06 06

Front of the building. Please use front door.

Town Clerk/Tax Collector Office has been moved to the

PENALTY SCHEDULE	Penalty/Interest	Amount	Total Due	T
Due By: 01/31/2014	0.00	616.07	616.07	TC
02/28/2014	6.16	616.07	622.23	
03/31/2014	12.32	616.07	628.39	

OTAL TAXES DUE \$616.07

Apply For Third Party Notification By: 11/30/2014

CHECK BOX [] AND RETURN ENTIRE BILL FOR RECEIPT

Bill No. 000676 2014 TOWN & COUNTY TAXES 042200 10.004-1-48.1 RECEIVER'S STUB Ashford Town of: Pay By: 01/31/2014 **Bank Code** 0.00 616.07 616.07 Griffith Institute School: 02/28/2014 6.16 616.07 622.23 Property Address: Edies Rd TOTAL TAXES DUE 03/31/2014 12.32 628.39 616.07 \$616.07

Jurus Walter Jurus Elizabeth A 4180 Gunnville Rd Clarence, NY 14031



* For Fiscal Year 01/01/2014 to 12/31/2014

* Warrant Date 12/11/2013

Bill No. Sequence No.

000677 606

Page No. 1 of 1

MAKE CHECKS PAYABLE TO:

Patricia R Dashnaw, Tax Coll PO Box 306

West Valley, NY 14171

716-942-6016 ext 8

TO PAY IN PERSON

Ashford Community Center 9377 Route 240 West Valley Jan Tu/Th 8-5 W 5-7 Sat 9-11 Feb Tu 8-2 Th 12-5 Mar Tu 8-2 Th 12-5

Jurus Walter Jurus Elizabeth A 4180 Gunnville Rd Clarence, NY 14031

PROPERTY TAXPAYER'S BILL OF RIGHTS

Town Clerk/Tax Collector Office has been moved to the

Front of the building. Please use front door.

SWIS S/B/L ADDRESS & LEGAL DESCRIPTION & CK DIGIT

10.004-1-48.5 042200 Address: Peters Rd Town of: Ashford

Griffith Institute School:

NYS Tax & Finance School District Code:

314 - Rural vac<10 Roll Sect. 1 Parcel Acreage: 2.00

Account No.

Bank Code

Estimated State Aid:

CNTY 19,991,024 TOWN 144,476

1.200

The Total Assessed Value of this property is: The Uniform Percentage of Value used to establish assessments in your municipality was: 62.00 The assessor estimates the Full Market Value of this property as of July 1, 2012 was: 1.935

If you feel your assessment is too high, you have the right to seek a reduction in the future. For further information, please talk to your assessor or go to www.cattco.org/real_property. Please note that the period for filing complaints on the above assessment has passed.

Value Tax Purpose Full Value Estimate Value Exemption Exemption Tax Purpose Full Value Estimate

PROPERTY TAXE	<u>S</u>		% Change From	Taxable Assessed Value or Units	Rates per \$1000		
Taxing Purpose		Total Tax Levy	Prior Year	Tunus Tabbesseu Vuide 62 Cinus	or per Unit	Tax Amount	
County Tax - 2014		1,022,579	5.0	1,200.00	13.406789	16.09	
Medicaid		600,078	-2.0	1,200.00	7.867488	9.44	
Town Tax - 2014		414,872	36.5	1,200.00	5.419489	6.50	
West Valley Fire	TOTAL	167,093	0.0	1,200.00	2.094571	2.51	
If 65 or over, and this is your primary residence, you may be							
eligible for a Sr. Citizen exemption. You must apply by 3/1.							
For more information	i, call your ass	essor at 716/942-6016					

Property description(s): 73,77-6-6

PENALTY SCHEDULE	Penalty/Interest	Amount	Total Due	TOTAL TAXES DIE
Due By: 01/31/2014	0.00	34.54	34.54	TOTAL TAXES DUE
02/28/2014	0.35	34.54	34.89	
03/31/2014	0.69	34.54	35.23	

\$34.54

Apply For Third Party Notification By: 11/30/2014

CHECK BOX [] AND RETURN ENTIRE BILL FOR RECEIPT

		2014 TOWN & (XES		Bill No.	000677
Town of:	Ashford	RECEIVER'S	S STUB				10.004-1-48.5
School:	Griffith Institute	Pay By: 01/31/2014	0.00	34.54	34.54	Bank Cod	e
Property Address:	Peters Rd	02/28/2014	0.35	34.54	34.89	TOTAL	TAXES DUE
• •		03/31/2014	0.69	34.54	35.23		\$34.54

Jurus Walter Jurus Elizabeth A 4180 Gunnville Rd Clarence, NY 14031



* For Fiscal Year 01/01/2014 to 12/31/2014

* Warrant Date 12/11/2013

Bill No. Sequence No.

000679 607

Page No. 1 of 1

MAKE CHECKS PAYABLE TO:

Patricia R Dashnaw, Tax Coll PO Box 306

West Valley, NY 14171

716-942-6016 ext 8

TO PAY IN PERSON

Ashford Community Center 9377 Route 240 West Valley Jan Tu/Th 8-5 W 5-7 Sat 9-11 Feb Tu 8-2 Th 12-5

Mar Tu 8-2 Th 12-5

Kamholz Mark L 57 Brantwood Dr West Seneca, NY 14224

SWIS S/B/L ADDRESS & LEGAL DESCRIPTION & CK DIGIT

28.002-1-30 042200 Address: Us Rte 219 Town of: Ashford

West Valley Central School:

NYS Tax & Finance School District Code:

23,600

62.00

38.065

322 - Rural vac>10 Roll Sect. 1

30.71

Parcel Acreage: 0740

Account No.

Bank Code

Estimated State Aid:

CNTY 19,991,024

TOWN 144,476

PROPERTY TAXPAYER'S BILL OF RIGHTS

The Total Assessed Value of this property is:

The Uniform Percentage of Value used to establish assessments in your municipality was:

The assessor estimates the Full Market Value of this property as of July 1, 2012 was:

If you feel your assessment is too high, you have the right to seek a reduction in the future. For further information, please talk to your assessor or go to www.cattco.org/real_property. Please note that the period for filing complaints on the above assessment has passed.

Value Tax Purpose Full Value Estimate Value Exemption Exemption Tax Purpose Full Value Estimate

PROPERTY TAXES <u>Taxing Purpose</u>	Total Tax Levy	% Change From <u>Prior Year</u>	Taxable Assessed Value or Units	Rates per \$1000 or per Unit	Tax Amount
County Tax - 2014	1,022,579	5.0	23,600.00	13.406789	316.40
Medicaid	600,078	-2.0	23,600.00	7.867488	185.67
Town Tax - 2014	414,872	36.5	23,600.00	5.419489	127.90
West Valley Fire TOTAL	167,093	0.0	23,600.00	2.094571	49.43
Ashford Light TOTAL	2,311	0.0	23,600.00	.560332	13.22
If 65 or over, and this is your prin	nary residence, you may be				

eligible for a Sr. Citizen exemption. You must apply by 3/1. For more information, call your assessor at 716/942-6016 Town Clerk/Tax Collector Office has been moved to the Front of the building. Please use front door.

Property description(s): 53 05 06

PENALTY SCHEDULE	Penalty/Interest	Amount	Total Due	7
Due By: 01/31/2014	0.00	692.62	692.62	I
02/28/2014	6.93	692.62	699.55	
03/31/2014	13.85	692.62	706.47	

TOTAL TAXES DUE

\$692.62

Apply For Third Party Notification By: 11/30/2014

West Valley Central

Us Rte 219

CHECK BOX [] AND RETURN ENTIRE BILL FOR RECEIPT

2014 TOWN & COUNTY TAXES RECEIVER'S STUB Ashford Town of:

Pay By: 01/31/2014 0.00 692.62 692.62 02/28/2014 6.93 692.62

Bank Code 699.55 03/31/2014 692.62 706.47 13.85

TOTAL TAXES DUE

Bill No.

042200

\$692.62

000679

28.002-1-30

Kamholz Mark L 57 Brantwood Dr West Seneca, NY 14224

School:

Property Address:



* For Fiscal Year 01/01/2014 to 12/31/2014

* Warrant Date 12/11/2013

Bill No. Sequence No.

000680 608

Page No.

1 of 1

MAKE CHECKS PAYABLE TO:

Patricia R Dashnaw, Tax Coll PO Box 306

716-942-6016 ext 8

West Valley, NY 14171

TO PAY IN PERSON

Ashford Community Center 9377 Route 240 West Valley Jan Tu/Th 8-5 W 5-7 Sat 9-11 Feb Tu 8-2 Th 12-5 Mar Tu 8-2 Th 12-5

Kaminski Phillip 24 Samantha Way Cheektowaga, NÝ 14227

SWIS S/B/L ADDRESS & LEGAL DESCRIPTION & CK DIGIT

11.004-2-13.1 042200 Address: Bigelow Rd Town of: Ashford

School: West Valley Central

NYS Tax & Finance School District Code: Roll Sect. 1

270 - Mfg housing Parcel Acreage: 28.85

35,700

62.00

57.581

Account No. 0568

Bank Code

Estimated State Aid:

CNTY 19,991,024

TOWN 144,476

PROPERTY TAXPAYER'S BILL OF RIGHTS

The Total Assessed Value of this property is:

Town Clerk/Tax Collector Office has been moved to the

Front of the building. Please use front door.

The Uniform Percentage of Value used to establish assessments in your municipality was: The assessor estimates the Full Market Value of this property as of July 1, 2012 was:

If you feel your assessment is too high, you have the right to seek a reduction in the future. For further information, please talk to your assessor or go to www.cattco.org/real_property. Please note that the period for filing complaints on the above assessment has passed.

Value Tax Purpose Full Value Estimate Value Exemption Exemption Tax Purpose Full Value Estimate

PROPERTY TAXES	<u>S</u>		% Change From	Taxable Assessed Value or Units	Rates per \$1000		
Taxing Purpose		Total Tax Levy	Prior Year	Tunus Tabbesseu Vunue of Chins	or per Unit	Tax Amount	
County Tax - 2014		1,022,579	5.0	35,700.00	13.406789	478.62	
Medicaid		600,078	-2.0	35,700.00	7.867488	280.87	
Town Tax - 2014		414,872	36.5	35,700.00	5.419489	193.48	
West Valley Fire	TOTAL	167,093	0.0	35,700.00	2.094571	74.78	
If 65 or over, and this is your primary residence, you may be							
eligible for a Sr. Citize	en exemptior	n. You must apply by 3/1.					
For more information,	, call your ass	sessor at 716/942-6016					

Property description(s): 37 06 06

PENALT	Y SCHEDULE	Penaity/Interest	<u>Amount</u>	Total Due
Due By:	01/31/2014	0.00	1,027.75	1,027.75
	02/28/2014	10.28	1,027.75	1,038.03
	03/31/2014	20.56	1,027.75	1,048.31

TOTAL TAXES DUE

\$1,027.75

Apply For Third Party Notification By: 11/30/2014

CHECK BOX [] AND RETURN ENTIRE BILL FOR RECEIPT

Bill No. 000680 2014 TOWN & COUNTY TAXES 042200 11.004-2-13.1 RECEIVER'S STUB Ashford Town of: Pay By: 01/31/2014 **Bank Code** 0.00 1.027.75 1.027.75 School: West Valley Central 02/28/2014 10.28 1,027.75 1,038.03 Property Address: Bigelow Rd TOTAL TAXES DUE 03/31/2014 20.56 1,027.75 1,048.31 \$1,027.75

Kaminski Phillip 24 Samantha Way Cheektowaga, NY 14227



* For Fiscal Year 01/01/2014 to 12/31/2014

* Warrant Date 12/11/2013

Bill No. Sequence No.

98.99

000681 609 1 of 1

Page No.

MAKE CHECKS PAYABLE TO:

Patricia R Dashnaw, Tax Coll PO Box 306

West Valley, NY 14171 716-942-6016 ext 8

TO PAY IN PERSON

Ashford Community Center 9377 Route 240 West Valley Jan Tu/Th 8-5 W 5-7 Sat 9-11 Feb Tu 8-2 Th 12-5 Mar Tu 8-2 Th 12-5

Karall Laurie Shoulter 2821 W Bryn Mawr Ave Chicago, IL 60659

SWIS S/B/L ADDRESS & LEGAL DESCRIPTION & CK DIGIT

042200 20.004-1-11 McLaughlin Rd

Town of: Ashford

School: West Valley Central

NYS Tax & Finance School District Code:

55,200

62.00

89,032

322 - Rural vac>10 **Roll Sect.** 1

Parcel Acreage: Account No. 0713

Bank Code

Estimated State Aid:

CNTY 19,991,024

TOWN 144,476

PROPERTY TAXPAYER'S BILL OF RIGHTS

The Total Assessed Value of this property is:

The **Uniform Percentage of Value** used to establish assessments in your municipality was: The assessor estimates the **Full Market Value** of this property **as of July 1, 2012 was:**

If you feel your assessment is too high, you have the right to seek a reduction in the future. For further information, please talk to your assessor or go to www.cattco.org/real_property. Please note that the period for filing complaints on the characteristic property.

on the above assessment has passed.

Exemption	<u>Value</u>	Tax Purpose	Full Value Estimate	Exemption	Value	Tax Purpose	Full Value Estimate
------------------	--------------	-------------	---------------------	------------------	-------	-------------	---------------------

PROPERTY TAXES <u>Taxing Purpose</u>	<u>1</u>	Total Tax Levy	% Change From <u>Prior Year</u>	Taxable Assessed Value or Units	Rates per \$1000 or per Unit	Tax Amount
County Tax - 2014		1,022,579	5.0	55,200.00	13.406789	740.05
Medicaid		600,078	-2.0	55,200.00	7.867488	434.29
Town Tax - 2014		414,872	36.5	55,200.00	5.419489	299.16
West Valley Fire	TOTAL	167,093	0.0	55,200.00	2.094571	115.62
If 65 or over, and this is	s your primary res	sidence, you may be				
eligible for a Sr. Citizen exemption. You must apply by 3/1.						
For more information, call your assessor at 716/942-6016						
Town Clerk/Tax Collec	tor Office has bee	en moved to the				

Property description(s): 08 05 06

Front of the building. Please use front door.

PENALTY SCHEDULE	renaity/interest	Amount	1 otal Due
Due By: 01/31/2014	0.00	1,589.12	1,589.12
02/28/2014	15.89	1,589.12	1,605.01
03/31/2014	31.78	1,589.12	1,620.90

TOTAL TAXES DUE

\$1,589.12

Apply For Third Party Notification By: 11/30/2014

Taxes paid by _____CA CH

CHECK BOX [] AND RETURN ENTIRE BILL FOR RECEIPT

Bill No. 000681 2014 TOWN & COUNTY TAXES 042200 RECEIVER'S STUB 20.004-1-11 Ashford Town of: Pay By: 01/31/2014 **Bank Code** 0.00 1.589.12 1.589.12 School: West Valley Central 02/28/2014 15.89 1,589.12 1,605.01 Property Address: McLaughlin Rd TOTAL TAXES DUE 03/31/2014 31.78 1,589.12 1,620.90 \$1,589.12

Karall Laurie Shoulter 2821 W Bryn Mawr Ave Chicago, IL 60659



* For Fiscal Year 01/01/2014 to 12/31/2014

* Warrant Date 12/11/2013

Bill No. Sequence No.

000682

Page No.

610

1 of 1

MAKE CHECKS PAYABLE TO:

Patricia R Dashnaw, Tax Coll PO Box 306

West Valley, NY 14171

716-942-6016 ext 8

TO PAY IN PERSON

Ashford Community Center 9377 Route 240 West Valley Jan Tu/Th 8-5 W 5-7 Sat 9-11 Feb Tu 8-2 Th 12-5

Mar Tu 8-2 Th 12-5

Karen A. Amodeo Irrevocable MO Michael Amodeo, Trustee 2155 Hobblebush Lane Lakeview, NY 14085

SWIS S/B/L ADDRESS & LEGAL DESCRIPTION & CK DIGIT

11.003-1-19.7 042200 Address: 5759 Cole Rd Town of: Ashford Griffith Institute School:

NYS Tax & Finance School District Code:

240 - Rural res Roll Sect. 1

198.65

Parcel Acreage:

Account No. 1211

Bank Code

CNTY 19,991,024 **Estimated State Aid:**

140,900

62.00

227,258

TOWN 144,476

PROPERTY TAXPAYER'S BILL OF RIGHTS

The Total Assessed Value of this property is:

The Uniform Percentage of Value used to establish assessments in your municipality was: The assessor estimates the Full Market Value of this property as of July 1, 2012 was:

If you feel your assessment is too high, you have the right to seek a reduction in the future. For further information, please talk to your assessor or go to www.cattco.org/real_property. Please note that the period for filing complaints

on the above assessment has passed.

Town Clerk/Tax Collector Office has been moved to the

Front of the building. Please use front door.

Exemption	Value	Tax Purpose	Full Value Estimate	Exemption	Value	Tax Purpose	Full Value Estimate
Exchiption	v aruc	Tux Turpose	I dii value Estillate	Excliption	v aruc	Tax Turpose	Tull value Estillate

PROPERTY TAXES		% Change From	Taxable Assessed Value or Units	Rates per \$1000		
Taxing Purpose	Total Tax Levy	Prior Year		or per Unit	Tax Amount	
County Tax - 2014	1,022,579	5.0	140,900.00	13.406789	1,889.02	
Medicaid	600,078	-2.0	140,900.00	7.867488	1,108.53	
Town Tax - 2014	414,872	36.5	140,900.00	5.419489	763.61	
West Valley Fire TOTAL	L 167,093	0.0	140,900.00	2.094571	295.13	
If 65 or over, and this is your primary residence, you may be						
eligible for a Sr. Citizen exemp	otion. You must apply by 3/1.					
For more information, call you	r assessor at 716/942-6016					

Property description(s): 52/53 06 06

Penalty/Interest	<u>Amount</u>	Total Due
0.00	4,056.29	4,056.29
40.56	4,056.29	4,096.85
81.13	4,056.29	4,137.42
	0.00 40.56	0.00 4,056.29 40.56 4,056.29

TOTAL TAXES DUE

\$4,056.29

Apply For Third Party Notification By: 11/30/2014

CHECK BOX [] AND RETURN ENTIRE BILL FOR RECEIPT

Bill No. 000682 2014 TOWN & COUNTY TAXES 042200 11.003-1-19.7 RECEIVER'S STUB Ashford Town of: Pay By: 01/31/2014 **Bank Code** 0.00 4.056.29 4.056.29 School: Griffith Institute 02/28/2014 40.56 4,056.29 4,096.85 5759 Cole Rd Property Address: TOTAL TAXES DUE 03/31/2014 81.13 4,056.29 4,137.42 \$4,056.29

Karen A. Amodeo Irrevocable MQ Michael Amodeo, Trustee 2155 Hobblebush Lane Lakeview, NY 14085



* For Fiscal Year 01/01/2014 to 12/31/2014

* Warrant Date 12/11/2013

TO PAY IN PERSON

Ashford Community Center

9377 Route 240 West Valley

Feb Tu 8-2 Th 12-5

Mar Tu 8-2 Th 12-5

Jan Tu/Th 8-5 W 5-7 Sat 9-11

Bill No. Sequence No.

000685

Page No.

611 1 of 1

MAKE CHECKS PAYABLE TO:

Patricia R Dashnaw, Tax Coll PO Box 306

West Valley, NY 14171

716-942-6016 ext 8 Kazmierczak George F

> Kazmierczak Joan M L/U Ahles Elaine 9144 Rte 240

West Valley, NY 14171

SWIS S/B/L ADDRESS & LEGAL DESCRIPTION & CK DIGIT

29.002-1-20 042200

Address: 9144 Nys Rte 240

Town of: Ashford

School: West Valley Central

NYS Tax & Finance School District Code:

55,900

62.00

90.161

210 - 1 Family Res Roll Sect. 1 155.00 X 200.00

Parcel Dimensions: Account No.

Bank Code

Estimated State Aid:

CNTY 19,991,024

TOWN 144,476

PROPERTY TAXPAYER'S BILL OF RIGHTS

The Total Assessed Value of this property is:

The Uniform Percentage of Value used to establish assessments in your municipality was: The assessor estimates the Full Market Value of this property as of July 1, 2012 was:

If you feel your assessment is too high, you have the right to seek a reduction in the future. For further information, please talk to your assessor or go to www.cattco.org/real_property. Please note that the period for filing complaints on the above assessment has passed.

Exemption	<u>Value</u>	Tax Purpose	Full Value Estimate	Exemption	Value	Tax Purpose	Full Value Estimate
------------------	--------------	-------------	---------------------	------------------	-------	-------------	---------------------

PROPERTY TAXES <u>Taxing Purpose</u>	Total Tax Levy	% Change From <u>Prior Year</u>	Taxable Assessed Value or Units	Rates per \$1000 or per Unit	Tax Amount
County Tax - 2014	1,022,579	5.0	55,900.00	13.406789	749.44
Medicaid	600,078	-2.0	55,900.00	7.867488	439.79
Town Tax - 2014	414,872	36.5	55,900.00	5.419489	302.95
West Valley Fire TOTAL	167,093	0.0	55,900.00	2.094571	117.09
West Valley Light TOTAL	9,239	0.0	55,900.00	.743235	41.55
If 65 or over, and this is your pr	imary residence, you may be				
eligible for a Sr. Citizen exempt	ion. You must apply by 3/1.				

For more information, call your assessor at 716/942-6016 Town Clerk/Tax Collector Office has been moved to the Front of the building. Please use front door.

Property description(s): 13 05 06

PENALTY SCHEDULE	Penalty/Interest	Amount	Total Due	TOTAL TAYED DIE
Due By: 01/31/2014	0.00	1,650.82	1,650.82	TOTAL TAXES DUE
02/28/2014	16.51	1,650.82	1,667.33	
03/31/2014	33.02	1,650.82	1,683.84	

\$1,650.82

Apply For Third Party Notification By: 11/30/2014

CHECK BOX [] AND RETURN ENTIRE BILL FOR RECEIPT

Bill No. 000685 2014 TOWN & COUNTY TAXES 042200 RECEIVER'S STUB 29.002-1-20 Ashford Town of: Pay By: 01/31/2014 **Bank Code** 0.00 1,650.82 1,650.82 School: West Valley Central 02/28/2014 16.51 1,650.82 1,667.33 Property Address: 9144 Nys Rte 240 TOTAL TAXES DUE 1,650.82 03/31/2014 1,683.84 33.02 \$1,650.82

Kazmierczak George F Kazmierczak Joan M L/U Ahles Elaine 9144 Rte 240 West Valley, NY 14171



* For Fiscal Year 01/01/2014 to 12/31/2014

* Warrant Date 12/11/2013

Bill No. Sequence No.

000687 612

Page No.

612 1 of 1

MAKE CHECKS PAYABLE TO:

Patricia R Dashnaw, Tax Coll PO Box 306

West Valley, NY 14171 716-942-6016 ext 8

TO PAY IN PERSON

Ashford Community Center 9377 Route 240 West Valley Jan Tu/Th 8-5 W 5-7 Sat 9-11 Feb Tu 8-2 Th 12-5 Mar Tu 8-2 Th 12-5

Kelley Gary F Kelley Virginia L PO Box 83

West Valley, NY 14171

SWIS S/B/L ADDRESS & LEGAL DESCRIPTION & CK DIGIT

042200 29.011-1-17 Address: 9257 White St **Town of:** Ashford

School: West Valley Central

NYS Tax & Finance School District Code:

30,400

62.00

49,032

210 - 1 Family Res **Roll Sect.** 1 **Parcel Dimensions:** 185.00 X 145.00

Account No. 0490

Bank Code

Estimated State Aid:

CNTY 19,991,024

TOWN 144,476

PROPERTY TAXPAYER'S BILL OF RIGHTS

The Total Assessed Value of this property is:

eligible for a Sr. Citizen exemption. You must apply by 3/1. For more information, call your assessor at 716/942-6016 Town Clerk/Tax Collector Office has been moved to the

The **Uniform Percentage of Value** used to establish assessments in your municipality was:

The assessor estimates the **Full Market Value** of this property **as of July 1, 2012 was:**

If you feel your assessment is too high, you have the right to seek a reduction in the future. For further information, please talk to your assessor or go to www.cattco.org/real_property. Please note that the period for filing complaints on the above assessment has passed.

Exemption Value Tax Purpose Full Value Estimate Exemption Value Tax Purpose Full Value Estimate

PROPERTY TAXES <u>Taxing Purpose</u>		Total Tax Levy	% Change From <u>Prior Year</u>	Taxable Assessed Value or Units	Rates per \$1000 or per Unit	Tax Amount	
County Tax - 2014		1,022,579	5.0	30,400.00	13.406789	407.57	
Medicaid		600,078	-2.0	30,400.00	7.867488	239.17	
Town Tax - 2014		414,872	36.5	30,400.00	5.419489	164.75	
West Valley Fire	TOTAL	167,093	0.0	30,400.00	2.094571	63.67	
West Valley Light	TOTAL	9,239	0.0	30,400.00	.743235	22.59	
If 65 or over, and this is your primary residence, you may be							

Property description(s): 22 05 06

Front of the building. Please use front door.

PENALTY SCHEDULE	Penalty/Interest	Amount	Total Due	
Due By: 01/31/2014	0.00	897.75	897.75	
02/28/2014	8.98	897.75	906.73	
03/31/2014	17.96	897.75	915.71	

TOTAL TAXES DUE

\$897.75

Apply For Third Party Notification By: 11/30/2014

Taxes paid by _____CA CH

CHECK BOX [] AND RETURN ENTIRE BILL FOR RECEIPT

Bill No. 000687 2014 TOWN & COUNTY TAXES 042200 RECEIVER'S STUB 29.011-1-17 Ashford Town of: Pay By: 01/31/2014 **Bank Code** 0.00 897.75 897.75 School: West Valley Central 02/28/2014 8.98 897.75 906.73 Property Address: 9257 White St TOTAL TAXES DUE 03/31/2014 17.96 897.75 915.71 \$897.75

Kelley Gary F Kelley Virginia L PO Box 83 West Valley, NY 14171



* For Fiscal Year 01/01/2014 to 12/31/2014

* Warrant Date 12/11/2013

Bill No. Sequence No.

1.16

000688 613 1 of 1

Page No.

MAKE CHECKS PAYABLE TO:

Patricia R Dashnaw, Tax Coll PO Box 306

West Valley, NY 14171

716-942-6016 ext 8

TO PAY IN PERSON

Ashford Community Center 9377 Route 240 West Valley Jan Tu/Th 8-5 W 5-7 Sat 9-11

Feb Tu 8-2 Th 12-5 Mar Tu 8-2 Th 12-5

Kelley Marlene J 10767 Edies Rd Springville, NY 14141 SWIS S/B/L ADDRESS & LEGAL DESCRIPTION & CK DIGIT

10.004-1-8 042200 Address: 10767 Edies Rd

Town of: Ashford

Griffith Institute School:

NYS Tax & Finance School District Code:

39,200

62.00

63,226

210 - 1 Family Res Roll Sect. 1

Parcel Acreage:

Account No.

Bank Code

Estimated State Aid:

CNTY 19,991,024

TOWN 144,476

PROPERTY TAXPAYER'S BILL OF RIGHTS

The Total Assessed Value of this property is:

The Uniform Percentage of Value used to establish assessments in your municipality was: The assessor estimates the Full Market Value of this property as of July 1, 2012 was:

If you feel your assessment is too high, you have the right to seek a reduction in the future. For further information, please talk to your assessor or go to www.cattco.org/real_property. Please note that the period for filing complaints

on the above assessment has passed.

Town Clerk/Tax Collector Office has been moved to the

Front of the building. Please use front door.

Value Tax Purpose Full Value Estimate Value Exemption Exemption Tax Purpose Full Value Estimate

PROPERTY TAXES			% Change From	Taxable Assessed Value or Units	Rates per \$1000	
Taxing Purpose	Tota	ıl Tax Lev <u>y</u>	Prior Year	Turner research value of Critic	or per Unit	Tax Amount
County Tax - 2014		1,022,579	5.0	39,200.00	13.406789	525.55
Medicaid		600,078	-2.0	39,200.00	7.867488	308.41
Town Tax - 2014		414,872	36.5	39,200.00	5.419489	212.44
West Valley Fire TO	OTAL	167,093	0.0	39,200.00	2.094571	82.11
If 65 or over, and this is your primary residence, you may be						
eligible for a Sr. Citizen e	exemption. You m	ust apply by 3/1.				
For more information, cal	ll your assessor at 7	716/942-6016				

Property description(s): 74 06 07

PENALTY SCHEDULE	renaity/interest	Amount	1 otal Due
Due By: 01/31/2014	0.00	1,128.51	1,128.51
02/28/2014	11.29	1,128.51	1,139.80
03/31/2014	22.57	1,128.51	1,151.08

TOTAL TAXES DUE

\$1,128.51

Apply For Third Party Notification By: 11/30/2014

CHECK BOX [] AND RETURN ENTIRE BILL FOR RECEIPT

Bill No. 000688 2014 TOWN & COUNTY TAXES 042200 RECEIVER'S STUB 10.004-1-8 Ashford Town of: Pay By: 01/31/2014 **Bank Code** 0.00 1.128.51 1.128.51 School: Griffith Institute 02/28/2014 11.29 1,128.51 1,139.80 Property Address: 10767 Edies Rd TOTAL TAXES DUE 03/31/2014 22.57 1,128.51 1,151.08 \$1,128.51

Kelley Marlene J 10767 Edies Rd Springville, NY 14141



* For Fiscal Year 01/01/2014 to 12/31/2014

* Warrant Date 12/11/2013

Bill No. Sequence No.

000689 614 1 of 1

Page No.

MAKE CHECKS PAYABLE TO:

Patricia R Dashnaw, Tax Coll PO Box 306

West Valley, NY 14171

716-942-6016 ext 8

TO PAY IN PERSON

Ashford Community Center 9377 Route 240 West Valley Jan Tu/Th 8-5 W 5-7 Sat 9-11 Feb Tu 8-2 Th 12-5 Mar Tu 8-2 Th 12-5

Kemp James A Kemp Vicki L 5580 Cole Rd

West Valley, NY 14171

SWIS S/B/L ADDRESS & LEGAL DESCRIPTION & CK DIGIT

11.001-1-27.1 042200 Address: 5580 Cole Rd Town of: Ashford Griffith Institute School:

NYS Tax & Finance School District Code:

81.700

62.00

131,774

210 - 1 Family Res Roll Sect. 1 Parcel Acreage: 3.55

Account No.

Bank Code

Estimated State Aid:

CNTY 19,991,024

TOWN 144,476

PROPERTY TAXPAYER'S BILL OF RIGHTS

The Total Assessed Value of this property is:

The Uniform Percentage of Value used to establish assessments in your municipality was: The assessor estimates the Full Market Value of this property as of July 1, 2012 was:

If you feel your assessment is too high, you have the right to seek a reduction in the future. For further information, please talk to your assessor or go to www.cattco.org/real_property. Please note that the period for filing complaints on the above assessment has passed.

For more information, call your assessor at 716/942-6016 Town Clerk/Tax Collector Office has been moved to the

Value Tax Purpose Full Value Estimate Value Exemption Exemption Tax Purpose Full Value Estimate

PROPERTY TAXES Taxing Purpose	Total Tax Levy	% Change From <u>Prior Year</u>	Taxable Assessed Value or Units	Rates per \$1000 or per Unit	Tax Amount
County Tax - 2014	1,022,579	5.0	81,700.00	13.406789	1,095.33
Medicaid	600,078	-2.0	81,700.00	7.867488	642.77
Town Tax - 2014	414,872	36.5	81,700.00	5.419489	442.77
West Valley Fire TOTAL	167,093	0.0	81,700.00	2.094571	171.13
If 65 or over, and this is your primar	y residence, you may be				
eligible for a Sr. Citizen exemption.	You must apply by 3/1.				

Property description(s): 53 06 06

Front of the building. Please use front door.

110	sperty description(s). 33	00 00			
PE	NALTY SCHEDULE	Penalty/Interest	Amount	Total Due	TOTAL TAYED DIE
Du	ie By: 01/31/2014	0.00	2,352.00	2,352.00	TOTAL TAXES DUE
	02/28/2014	23.52	2,352.00	2,375.52	
	03/31/2014	47 04	2.352.00	2 399 04	

\$2,352.00

Apply For Third Party Notification By: 11/30/2014

CHECK BOX [] AND RETURN ENTIRE BILL FOR RECEIPT

Bill No. 000689 2014 TOWN & COUNTY TAXES 042200 11.001-1-27.1 RECEIVER'S STUB Ashford Town of: Pay By: 01/31/2014 **Bank Code** 0.00 2,352.00 2,352.00 School: Griffith Institute 02/28/2014 23.52 2,352.00 2,375.52 Property Address: 5580 Cole Rd TOTAL TAXES DUE 03/31/2014 47.04 2,352.00 2,399.04 \$2,352.00

Kemp James A Kemp Vicki L 5580 Cole Rd West Valley, NY 14171



* For Fiscal Year 01/01/2014 to 12/31/2014

* Warrant Date 12/11/2013

Bill No. Sequence No.

000690 615

Page No. 1 of 1

MAKE CHECKS PAYABLE TO:

Patricia R Dashnaw, Tax Coll PO Box 306

West Valley, NY 14171

716-942-6016 ext 8

TO PAY IN PERSON

Ashford Community Center 9377 Route 240 West Valley Jan Tu/Th 8-5 W 5-7 Sat 9-11 Feb Tu 8-2 Th 12-5

Mar Tu 8-2 Th 12-5

Kennuth Ronald W 30 Roycroft Blvd Cheektowaga, NY 14225 SWIS S/B/L ADDRESS & LEGAL DESCRIPTION & CK DIGIT

10.004-1-7 042200

Address: 6626 Schwartz Rd

Town of: Ashford

Griffith Institute School:

NYS Tax & Finance School District Code:

61.800

210 - 1 Family Res Roll Sect. 1

1.33

Parcel Acreage:

Account No.

Bank Code

Estimated State Aid:

CNTY 19,991,024

TOWN 144,476

PROPERTY TAXPAYER'S BILL OF RIGHTS

The Total Assessed Value of this property is:

The Uniform Percentage of Value used to establish assessments in your municipality was:

62.00 The assessor estimates the Full Market Value of this property as of July 1, 2012 was: 99,677 If you feel your assessment is too high, you have the right to seek a reduction in the future. For further information,

please talk to your assessor or go to www.cattco.org/real_property. Please note that the period for filing complaints on the above assessment has passed.

Value Tax Purpose Full Value Estimate Value Exemption Exemption Tax Purpose Full Value Estimate

PROPERTY TAXES	<u> </u>		% Change From	Taxable Assessed Value or Units	Rates per \$1000	
Taxing Purpose		Total Tax Levy	Prior Year		or per Unit	Tax Amount
County Tax - 2014		1,022,579	5.0	61,800.00	13.406789	828.54
Medicaid		600,078	-2.0	61,800.00	7.867488	486.21
Town Tax - 2014		414,872	36.5	61,800.00	5.419489	334.92
West Valley Fire	TOTAL	167,093	0.0	61,800.00	2.094571	129.44
If 65 or over, and this is your primary residence, you may be eligible for a Sr. Citizen exemption. You must apply by 3/1.						
eligible for a Sr. Citize	en exemption.	You must apply by 3/1.				

Property description(s): 74 06 06

For more information, call your assessor at 716/942-6016 Town Clerk/Tax Collector Office has been moved to the

Front of the building. Please use front door.

PENALTY SCHEDULE	Penalty/Interest	<u>Amount</u>	Total Due
Due By: 01/31/2014	0.00	1,779.11	1,779.11
02/28/2014	17.79	1,779.11	1,796.90
03/31/2014	35.58	1,779.11	1,814.69
03/31/2014	35.58	1,779.11	1,814.

TOTAL TAXES DUE

\$1,779.11

Apply For Third Party Notification By: 11/30/2014

CHECK BOX [] AND RETURN ENTIRE BILL FOR RECEIPT

Bill No. 000690 2014 TOWN & COUNTY TAXES 042200 RECEIVER'S STUB 10.004-1-7 Ashford Town of: Pay By: 01/31/2014 **Bank Code** 0.00 1,779.11 1,779.11 School: Griffith Institute 02/28/2014 17.79 1,779.11 1,796.90 Property Address: TOTAL TAXES DUE 6626 Schwartz Rd 03/31/2014 35.58 1.779.11 1,814.69 \$1,779.11

Kennuth Ronald W 30 Roycroft Blvd Cheektowaga, NY 14225



* For Fiscal Year 01/01/2014 to 12/31/2014

MAKE CHECKS PAYABLE TO:

* Warrant Date 12/11/2013

Bill No. Sequence No.

000693

Page No.

616 1 of 1

SWIS S/B/L ADDRESS & LEGAL DESCRIPTION & CK DIGIT TO PAY IN PERSON

Patricia R Dashnaw, Tax Coll PO Box 306

West Valley, NY 14171

716-942-6016 ext 8

Ashford Community Center 9377 Route 240 West Valley Jan Tu/Th 8-5 W 5-7 Sat 9-11 Feb Tu 8-2 Th 12-5

Mar Tu 8-2 Th 12-5

Kerin Motors Inc PO Box 997 Clarksdale, MS 38614

29.007-2-19.1 042200 Address: Nys Rte 240 Town of: Ashford

School: West Valley Central

NYS Tax & Finance School District Code:

482 - Det row bldg Roll Sect. 1 **Parcel Dimensions:** 54.00 X 165.00

Account No. 0210

Bank Code

Estimated State Aid:

CNTY 19,991,024

TOWN 144,476

PROPERTY TAXPAYER'S BILL OF RIGHTS The Total Assessed Value of this property is:

73,400 The Uniform Percentage of Value used to establish assessments in your municipality was: 62.00 The assessor estimates the Full Market Value of this property as of July 1, 2012 was: 118,387

If you feel your assessment is too high, you have the right to seek a reduction in the future. For further information, please talk to your assessor or go to www.cattco.org/real_property. Please note that the period for filing complaints on the above assessment has passed.

For more information, call your assessor at 716/942-6016 Town Clerk/Tax Collector Office has been moved to the

Value Tax Purpose Full Value Estimate Value Exemption Exemption Tax Purpose Full Value Estimate

PROPERTY TAXES			% Change From	Taxable Assessed Value or Units	Rates per \$1000	
Taxing Purpose		Total Tax Levy	Prior Year		<u>or per Unit</u>	Tax Amount
County Tax - 2014		1,022,579	5.0	73,400.00	13.406789	984.06
Medicaid		600,078	-2.0	73,400.00	7.867488	577.47
Town Tax - 2014		414,872	36.5	73,400.00	5.419489	397.79
West Valley Fire	TOTAL	167,093	0.0	73,400.00	2.094571	153.74
West Valley Light	TOTAL	9,239	0.0	73,400.00	.743235	54.55
If 65 or over, and this is your primary residence, you may be						
eligible for a Sr. Citizen exemption. You must apply by 3/1.						

Property description(s): 14 05 06

Front of the building. Please use front door.

renaity/interest	Amount	Total Due
0.00	2,167.61	2,167.61
21.68	2,167.61	2,189.29
43.35	2,167.61	2,210.96
	0.00 21.68	0.00 2,167.61 21.68 2,167.61

TOTAL TAXES DUE

\$2,167.61

Apply For Third Party Notification By: 11/30/2014

CHECK BOX [] AND RETURN ENTIRE BILL FOR RECEIPT

Bill No. 000693 2014 TOWN & COUNTY TAXES 042200 29.007-2-19.1 RECEIVER'S STUB Ashford Town of: Pay By: 01/31/2014 **Bank Code** 0.00 2.167.61 2.167.61 School: West Valley Central 02/28/2014 21.68 2,167.61 2,189.29 Property Address: Nys Rte 240 TOTAL TAXES DUE 03/31/2014 2,210.96 43.35 2,167.61 \$2,167.61

Kerin Motors Inc PO Box 997 Clarksdale, MS 38614



* For Fiscal Year 01/01/2014 to 12/31/2014

* Warrant Date 12/11/2013

Bill No. Sequence No.

000694

617

Page No. 1 of 1

MAKE CHECKS PAYABLE TO:

Patricia R Dashnaw, Tax Coll

PO Box 306 West Valley, NY 14171

716-942-6016 ext 8

TO PAY IN PERSON

Ashford Community Center 9377 Route 240 West Valley Jan Tu/Th 8-5 W 5-7 Sat 9-11

Feb Tu 8-2 Th 12-5 Mar Tu 8-2 Th 12-5

Kerl Gregory 4204 Eckhardt Rd Eden, NY 14057

SWIS S/B/L ADDRESS & LEGAL DESCRIPTION & CK DIGIT

29.002-1-19 042200

Address: 9140 Nys Rte 240

Town of: Ashford

School: West Valley Central

NYS Tax & Finance School District Code:

56,600

62.00

91,290

220 - 2 Family Res Roll Sect. 1 **Parcel Dimensions:**

Account No.

105.00 X 200.00

Bank Code

Estimated State Aid:

CNTY 19,991,024

TOWN 144,476

PROPERTY TAXPAYER'S BILL OF RIGHTS The Total Assessed Value of this property is:

The Uniform Percentage of Value used to establish assessments in your municipality was:

The assessor estimates the Full Market Value of this property as of July 1, 2012 was:

If you feel your assessment is too high, you have the right to seek a reduction in the future. For further information, please talk to your assessor or go to www.cattco.org/real_property. Please note that the period for filing complaints

on the above assessment has passed.

Value Tax Purpose Full Value Estimate Value Exemption Exemption Tax Purpose Full Value Estimate

PROPERTY TAXES <u>Taxing Purpose</u>	Total Tax Levy	% Change From <u>Prior Year</u>	Taxable Assessed Value or Units	Rates per \$1000 or per Unit	Tax Amount
County Tax - 2014	1,022,579	5.0	56,600.00	13.406789	758.82
Medicaid	600,078	-2.0	56,600.00	7.867488	445.30
Town Tax - 2014	414,872	36.5	56,600.00	5.419489	306.74
West Valley Fire TOTAL	167,093	0.0	56,600.00	2.094571	118.55
West Valley Light TOTAL	9,239	0.0	56,600.00	.743235	42.07
If 65 or over, and this is your pr	rimary residence, you may be				

eligible for a Sr. Citizen exemption. You must apply by 3/1. For more information, call your assessor at 716/942-6016 Town Clerk/Tax Collector Office has been moved to the Front of the building. Please use front door.

Property description(s): 13 05 06

PENALTY SCHEDULE	renaity/interest	Amount	Total Due
Due By: 01/31/2014	0.00	1,671.48	1,671.48
02/28/2014	16.71	1,671.48	1,688.19
03/31/2014	33.43	1,671.48	1,704.91

TOTAL TAXES DUE

\$1,671.48

000694

\$1,671.48

29.002-1-19

TOTAL TAXES DUE

Bill No.

042200

Bank Code

Apply For Third Party Notification By: 11/30/2014

Ashford

West Valley Central

9140 Nys Rte 240

CHECK BOX [] AND RETURN ENTIRE BILL FOR RECEIPT

2014 TOWN & COUNTY TAXES RECEIVER'S STUB

Pay By: 01/31/2014 0.00 1.671.48 1.671.48 02/28/2014 16.71 1,671.48 1,688.19 1,671.48 03/31/2014 1,704.91 33.43

Kerl Gregory 4204 Eckhardt Rd Eden, NY 14057

Property Address:

Town of:

School:



* For Fiscal Year 01/01/2014 to 12/31/2014

* Warrant Date 12/11/2013

Bill No. Sequence No.

1.09

000695

618

Page No. 1 of 1

MAKE CHECKS PAYABLE TO:

Patricia R Dashnaw, Tax Coll PO Box 306

West Valley, NY 14171

716-942-6016 ext 8

TO PAY IN PERSON

Ashford Community Center 9377 Route 240 West Valley Jan Tu/Th 8-5 W 5-7 Sat 9-11 Feb Tu 8-2 Th 12-5

Mar Tu 8-2 Th 12-5

Kessler Barbara 5919 Cole Rd

West Valley, NY 14171

SWIS S/B/L ADDRESS & LEGAL DESCRIPTION & CK DIGIT

11.003-1-6 042200 Address: Cole Rd Town of: Ashford

Griffith Institute School:

NYS Tax & Finance School District Code:

312 - Vac w/imprv Roll Sect. 1

Parcel Acreage: Account No.

Bank Code

CNTY 19,991,024 **Estimated State Aid:** 7,200

62.00

11.613

TOWN 144,476

PROPERTY TAXPAYER'S BILL OF RIGHTS

The Total Assessed Value of this property is:

The Uniform Percentage of Value used to establish assessments in your municipality was:

The assessor estimates the Full Market Value of this property as of July 1, 2012 was:

If you feel your assessment is too high, you have the right to seek a reduction in the future. For further information, please talk to your assessor or go to www.cattco.org/real_property. Please note that the period for filing complaints on the above assessment has passed.

Exemption	Value	Tax Purpose	Full Value Estimate	Exemption	Value	Tax Purpose	Full Value Estimate
Exchiption	v aruc	Tux Turpose	I dii value Estillate	Excliption	v aruc	Tax Turpose	Tull value Estillate

PROPERTY TAXES Taxing Purpose	<u>Total Tax I</u>	% Change Fron Levy Prior Year	n Taxable Assessed Value or Ur	nits Rates per \$1000 or per Unit	Tax Amount
County Tax - 2014	1,022	2,579 5.0	7,200.00	13.406789	96.53
Medicaid	600	0,078 -2.0	7,200.00	7.867488	56.65
Town Tax - 2014	414	4,872 36.5	7,200.00	5.419489	39.02
West Valley Fire T	OTAL 167	7,093 0.0	7,200.00	2.094571	15.08
If 65 or over, and this is	your primary residence, yo	u may be			
eligible for a Sr. Citizen exemption. You must apply by 3/1.					
For more information, call your assessor at 716/942-6016					
Town Clerk/Tax Collecto	or Office has been moved to	o the			

Property description(s): 59 06 06

Front of the building. Please use front door.

PENALTY SCHEDULE	Penaity/Interest	<u>Amount</u>	Total Due
Due By: 01/31/2014	0.00	207.28	207.28
02/28/2014	2.07	207.28	209.35
03/31/2014	4.15	207.28	211.43

TOTAL TAXES DUE

\$207.28

Apply For Third Party Notification By: 11/30/2014

CHECK BOX [] AND RETURN ENTIRE BILL FOR RECEIPT

Bill No. 2014 TOWN & COUNTY TAXES 000695 042200 RECEIVER'S STUB 11.003-1-6 Ashford Town of: Pay By: 01/31/2014 **Bank Code** 0.00 207.28 207.28 Griffith Institute School: 02/28/2014 2.07 207.28 209.35 Property Address: Cole Rd TOTAL TAXES DUE 03/31/2014 207.28 211.43 4.15 \$207.28

Kessler Barbara 5919 Cole Rd West Valley, NY 14171



* For Fiscal Year 01/01/2014 to 12/31/2014

* Warrant Date 12/11/2013

Bill No. Sequence No.

000696 619

Page No.

1 of 1

MAKE CHECKS PAYABLE TO:

Patricia R Dashnaw, Tax Coll PO Box 306

West Valley, NY 14171

716-942-6016 ext 8

TO PAY IN PERSON

Ashford Community Center 9377 Route 240 West Valley Jan Tu/Th 8-5 W 5-7 Sat 9-11 Feb Tu 8-2 Th 12-5

Mar Tu 8-2 Th 12-5

Kessler Barbara 5919 Cole Rd

West Valley, NY 14171

SWIS S/B/L ADDRESS & LEGAL DESCRIPTION & CK DIGIT

11.003-1-16 042200 Address: 5919 Cole Rd Town of: Ashford Griffith Institute School:

NYS Tax & Finance School District Code:

44,200

62.00

71.290

210 - 1 Family Res Roll Sect. 1 1.57

Parcel Acreage: Account No.

Bank Code

Estimated State Aid:

CNTY 19,991,024

TOWN 144,476

PROPERTY TAXPAYER'S BILL OF RIGHTS

The Total Assessed Value of this property is:

Town Clerk/Tax Collector Office has been moved to the

Front of the building. Please use front door.

The Uniform Percentage of Value used to establish assessments in your municipality was: The assessor estimates the Full Market Value of this property as of July 1, 2012 was:

If you feel your assessment is too high, you have the right to seek a reduction in the future. For further information, please talk to your assessor or go to www.cattco.org/real_property. Please note that the period for filing complaints on the above assessment has passed.

Value Tax Purpose Full Value Estimate Value Exemption Exemption Tax Purpose Full Value Estimate

PROPERTY TAXES	1		% Change From	Taxable Assessed Value or Units	Rates per \$1000	
Taxing Purpose		Total Tax Levy	Prior Year		or per Unit	Tax Amount
County Tax - 2014		1,022,579	5.0	44,200.00	13.406789	592.58
Medicaid		600,078	-2.0	44,200.00	7.867488	347.74
Town Tax - 2014		414,872	36.5	44,200.00	5.419489	239.54
West Valley Fire	TOTAL	167,093	0.0	44,200.00	2.094571	92.58
If 65 or over, and this is your primary residence, you may be						
eligible for a Sr. Citizen exemption. You must apply by 3/1.						
For more information, call your assessor at 716/942-6016						

Property description(s): 59 06 06

PENALTY SCHEDULE	renaity/interest	Amount	Total Due
Due By: 01/31/2014	0.00	1,272.44	1,272.44
02/28/2014	12.72	1,272.44	1,285.16
03/31/2014	25.45	1,272.44	1,297.89

TOTAL TAXES DUE

\$1,272.44

Apply For Third Party Notification By: 11/30/2014

CHECK BOX [] AND RETURN ENTIRE BILL FOR RECEIPT

Bill No. 000696 2014 TOWN & COUNTY TAXES 042200 RECEIVER'S STUB 11.003-1-16 Ashford Town of: Pay By: 01/31/2014 **Bank Code** 0.00 1,272,44 1,272,44 School: Griffith Institute 02/28/2014 12.72 1,272.44 1,285.16 Property Address: 5919 Cole Rd TOTAL TAXES DUE 1,297.89 03/31/2014 25.45 1,272.44 \$1,272.44

Kessler Barbara 5919 Cole Rd West Valley, NY 14171



* For Fiscal Year 01/01/2014 to 12/31/2014

* Warrant Date 12/11/2013

Bill No. Sequence No.

000698

Page No.

620

1 of 1

MAKE CHECKS PAYABLE TO:

Patricia R Dashnaw, Tax Coll PO Box 306

West Valley, NY 14171

716-942-6016 ext 8

TO PAY IN PERSON

Ashford Community Center 9377 Route 240 West Valley Jan Tu/Th 8-5 W 5-7 Sat 9-11 Feb Tu 8-2 Th 12-5

Mar Tu 8-2 Th 12-5

Keves Thomas E 9416 Stady Rd West Valley, NY 14171

SWIS S/B/L ADDRESS & LEGAL DESCRIPTION & CK DIGIT

29.001-1-18.1 042200 Address: 9416 Stady Rd Town of: Ashford

School: West Valley Central

NYS Tax & Finance School District Code:

85,100

62.00

137.258

280 - Res Multiple Roll Sect. 1

55.10

Parcel Acreage: Account No.

Estimated State Aid:

Bank Code

CNTY 19,991,024

TOWN 144,476

PROPERTY TAXPAYER'S BILL OF RIGHTS

The Total Assessed Value of this property is:

The Uniform Percentage of Value used to establish assessments in your municipality was:

The assessor estimates the Full Market Value of this property as of July 1, 2012 was:

If you feel your assessment is too high, you have the right to seek a reduction in the future. For further information, please talk to your assessor or go to www.cattco.org/real_property. Please note that the period for filing complaints on the above assessment has passed.

Value Tax Purpose Full Value Estimate Value Exemption Exemption Tax Purpose Full Value Estimate Cvet C/t 12,400 COUNTY/TOWN 20,000

PROPERTY TAXES		% Change From	Taxable Assessed Value or Units	Rates per \$1000	
Taxing Purpose	Total Tax Levy	Prior Year		or per Unit	Tax Amount
County Tax - 2014	1,022,579	5.0	72,700.00	13.406789	974.67
Medicaid	600,078	-2.0	72,700.00	7.867488	571.97
Town Tax - 2014	414,872	36.5	72,700.00	5.419489	394.00
West Valley Fire TOTAL	167,093	0.0	85,100.00	2.094571	178.25
If 65 or over, and this is your primar	ry residence, you may be				
eligible for a Sr. Citizen exemption	You must apply by 3/1				

eligible for a Sr. Citizen exemption. You must apply by 3/1. For more information, call your assessor at 716/942-6016 Town Clerk/Tax Collector Office has been moved to the Front of the building. Please use front door.

Property description(s): 30 05 06

PENALTY SCHEDULE	Penalty/Interest	Amount	Total Due	TOT
Due By: 01/31/2014	0.00	2,118.89	2,118.89	TOTA
02/28/2014	21.19	2,118.89	2,140.08	
03/31/2014	42.38	2,118.89	2,161.27	

AL TAXES DUE

\$2,118.89

000698

042200 29.001-1-18.1

Apply For Third Party Notification By: 11/30/2014

9416 Stady Rd

CHECK BOX [] AND RETURN ENTIRE BILL FOR RECEIPT

2014 TOWN & COUNTY TAXES RECEIVER'S STUB Ashford Town of: School: West Valley Central

Pay By: 01/31/2014 0.00 2.118.89 2.118.89 02/28/2014 21.19 2,118.89 2,140.08 03/31/2014 42.38

TOTAL TAXES DUE 2,118.89 2,161.27 \$2,118.89

Bill No.

Bank Code

Keyes Thomas E 9416 Stady Rd West Valley, NY 14171

Property Address:



* For Fiscal Year 01/01/2014 to 12/31/2014

* Warrant Date 12/11/2013

Bill No. Sequence No.

000699

Page No.

621 1 of 1

MAKE CHECKS PAYABLE TO:

Patricia R Dashnaw, Tax Coll PO Box 306

West Valley, NY 14171

716-942-6016 ext 8

TO PAY IN PERSON

Ashford Community Center 9377 Route 240 West Valley Jan Tu/Th 8-5 W 5-7 Sat 9-11

Feb Tu 8-2 Th 12-5 Mar Tu 8-2 Th 12-5

Khanna Shashi K Khanna Christine G 5850 Beacon St Pittsburgh, PA 15217 SWIS S/B/L ADDRESS & LEGAL DESCRIPTION & CK DIGIT

29.007-1-3 042200

Address: 5384 Williams St

Town of: Ashford

West Valley Central School:

NYS Tax & Finance School District Code:

57,100

62.00

92,097

210 - 1 Family Res Roll Sect. 1 **Parcel Dimensions:**

Account No.

100.00 X 159.00

Bank Code

Estimated State Aid:

CNTY 19,991,024

TOWN 144,476

PROPERTY TAXPAYER'S BILL OF RIGHTS

The Total Assessed Value of this property is:

The Uniform Percentage of Value used to establish assessments in your municipality was:

The assessor estimates the Full Market Value of this property as of July 1, 2012 was:

If you feel your assessment is too high, you have the right to seek a reduction in the future. For further information, please talk to your assessor or go to www.cattco.org/real_property. Please note that the period for filing complaints on the above assessment has passed.

Value Tax Purpose Full Value Estimate Value Exemption Exemption Tax Purpose Full Value Estimate

PROPERTY TAXES <u>Taxing Purpose</u>	Total Tax Levy	% Change From <u>Prior Year</u>	Taxable Assessed Value or Units	Rates per \$1000 or per Unit	Tax Amount
County Tax - 2014	1,022,579	5.0	57,100.00	13.406789	765.53
Medicaid	600,078	-2.0	57,100.00	7.867488	449.23
Town Tax - 2014	414,872	36.5	57,100.00	5.419489	309.45
West Valley Light TOTAL	9,239	0.0	57,100.00	.743235	42.44
If 65 or over, and this is your prim	nary residence, you may be				
aligible for a Sr. Citizen avamption	n Vou must apply by 2/1				

eligible for a Sr. Citizen exemption. You must apply by 3/1. For more information, call your assessor at 716/942-6016 Town Clerk/Tax Collector Office has been moved to the Front of the building. Please use front door.

Property description(s): 15 05 06

PENALTY SCHEDULE	Penalty/Interest	Amount	Total Due
Due By: 01/31/2014	0.00	1,566.65	1,566.65
02/28/2014	15.67	1,566.65	1,582.32
03/31/2014	31.33	1,566.65	1,597.98

TOTAL TAXES DUE

\$1,566.65

000699

29.007-1-3

Apply For Third Party Notification By: 11/30/2014

CHECK BOX [] AND RETURN ENTIRE BILL FOR RECEIPT

2014 TOWN & COUNTY TAXES RECEIVER'S STUB

Pay By: 01/31/2014 0.00 1.566.65 1,566.65 02/28/2014 15.67 1,566.65 1,582.32 03/31/2014 31.33 1,566.65 1,597.98

TOTAL TAXES DUE \$1,566.65

Bill No.

042200

Bank Code

Khanna Shashi K Khanna Christine G

Ashford

West Valley Central

5384 Williams St

5850 Beacon St Pittsburgh, PA 15217

Town of:

School:



* For Fiscal Year 01/01/2014 to 12/31/2014

* Warrant Date 12/11/2013

Bill No. Sequence No.

000701

Page No.

622

1 of 1

MAKE CHECKS PAYABLE TO:

Patricia R Dashnaw, Tax Coll PO Box 306

West Valley, NY 14171

716-942-6016 ext 8

TO PAY IN PERSON

Ashford Community Center 9377 Route 240 West Valley Jan Tu/Th 8-5 W 5-7 Sat 9-11

Feb Tu 8-2 Th 12-5 Mar Tu 8-2 Th 12-5

King Alan P PO Box 313

Springville, NY 14141

SWIS S/B/L ADDRESS & LEGAL DESCRIPTION & CK DIGIT

19.001-2-25.4 042200

Address: Connoisarauley Rd

Town of: Ashford

School: West Valley Central

NYS Tax & Finance School District Code:

314 - Rural vac<10 Roll Sect. 1

Parcel Dimensions: 130.00 X 460.00

100

161

62.00

Account No. 1576

Bank Code

Estimated State Aid:

CNTY 19,991,024

TOWN 144,476

PROPERTY TAXPAYER'S BILL OF RIGHTS

The Total Assessed Value of this property is:

The Uniform Percentage of Value used to establish assessments in your municipality was:

The assessor estimates the Full Market Value of this property as of July 1, 2012 was:

If you feel your assessment is too high, you have the right to seek a reduction in the future. For further information, please talk to your assessor or go to www.cattco.org/real_property. Please note that the period for filing complaints

on the above assessment has passed.

For more information, call your assessor at 716/942-6016 Town Clerk/Tax Collector Office has been moved to the

Front of the building. Please use front door.

Value Tax Purpose Full Value Estimate Value Exemption Exemption Tax Purpose Full Value Estimate

PROPERTY TAXE	<u>S</u>		% Change From	Taxable Assessed Value or Units	Rates per \$1000		
Taxing Purpose		Total Tax Levy	Prior Year		or per Unit	Tax Amount	
County Tax - 2014		1,022,579	5.0	100.00	13.406789	1.34	
Medicaid		600,078	-2.0	100.00	7.867488	0.79	
Town Tax - 2014		414,872	36.5	100.00	5.419489	0.54	
West Valley Fire	TOTAL	167,093	0.0	100.00	2.094571	0.21	
If 65 or over, and this	If 65 or over, and this is your primary residence, you may be						
eligible for a Sr. Citizen exemption. You must apply by 3/1.							

Property description(s): 1,2,11/6/7

PENALTY	Y SCHEDULE	Penalty/Interest	<u>Amount</u>	Total Due
Due By:	01/31/2014	0.00	2.88	2.88
	02/28/2014	0.03	2.88	2.91
	03/31/2014	0.06	2.88	2.94
	03/31/2014	0.06	2.88	2.94

TOTAL TAXES DUE

\$2.88

\$2.88

Apply For Third Party Notification By: 11/30/2014

CHECK BOX [] AND RETURN ENTIRE BILL FOR RECEIPT

Bill No. 000701 2014 TOWN & COUNTY TAXES 042200 19.001-2-25.4 RECEIVER'S STUB Ashford Town of: Pay By: 01/31/2014 **Bank Code** 0.00 2.88 2.88 School: West Valley Central 02/28/2014 0.03 2.88 2.91 Property Address: TOTAL TAXES DUE Connoisarauley Rd 03/31/2014 2.88 2.94 0.06

King Alan P PO Box 313

Springville, NY 14141



* For Fiscal Year 01/01/2014 to 12/31/2014

* Warrant Date 12/11/2013

Bill No. Sequence No.

000702 623

Page No.

1 of 1

MAKE CHECKS PAYABLE TO:

Patricia R Dashnaw, Tax Coll PO Box 306

West Valley, NY 14171

716-942-6016 ext 8

TO PAY IN PERSON

Ashford Community Center 9377 Route 240 West Valley Jan Tu/Th 8-5 W 5-7 Sat 9-11

Feb Tu 8-2 Th 12-5 Mar Tu 8-2 Th 12-5

King William T King Carol PO Box 62

West Valley, NY 14171

SWIS S/B/L ADDRESS & LEGAL DESCRIPTION & CK DIGIT

29.002-1-2 042200 Address: Felton Hill Rd Town of: Ashford

West Valley Central School:

NYS Tax & Finance School District Code:

8,500

62.00

13,710

321 - Abandoned ag Roll Sect. 1

Parcel Acreage:

Account No.

Estimated State Aid:

Bank Code

CNTY 19,991,024

23.85

TOWN 144,476

PROPERTY TAXPAYER'S BILL OF RIGHTS

The Total Assessed Value of this property is:

The Uniform Percentage of Value used to establish assessments in your municipality was:

The assessor estimates the Full Market Value of this property as of July 1, 2012 was:

If you feel your assessment is too high, you have the right to seek a reduction in the future. For further information,

please talk to your assessor or go to www.cattco.org/real_property. Please note that the period for filing complaints on the above assessment has passed.

Value Tax Purpose Full Value Estimate Value Exemption Exemption Tax Purpose Full Value Estimate

PROPERTY TAXES Taxing Purpose		Total Tax Levy	% Change From <u>Prior Year</u>	Taxable Assessed Value or Units	Rates per \$1000 or per Unit	Tax Amount
County Tax - 2014		1,022,579	5.0	8,500.00	13.406789	113.96
Medicaid		600,078	-2.0	8,500.00	7.867488	66.87
Town Tax - 2014		414,872	36.5	8,500.00	5.419489	46.07
West Valley Fire	TOTAL	167,093	0.0	8,500.00	2.094571	17.80
If 65 or over, and this is your primary residence, you may be						
eligible for a Sr. Citizen exemption. You must apply by 3/1.						
For more information, ca	all your asses	ssor at 716/942-6016				

Property description(s): 14 05 06 NRF

Town Clerk/Tax Collector Office has been moved to the

Front of the building. Please use front door.

PENALTY SCHEDULE	Penalty/Interest	<u>Amount</u>	Total Due
Due By: 01/31/2014	0.00	244.70	244.70
02/28/2014	2.45	244.70	247.15
03/31/2014	4.89	244.70	249.59

TOTAL TAXES DUE

\$244.70

Apply For Third Party Notification By: 11/30/2014

CHECK BOX [] AND RETURN ENTIRE BILL FOR RECEIPT

Bill No. 000702 2014 TOWN & COUNTY TAXES 042200 RECEIVER'S STUB 29.002-1-2 Ashford Town of: Pay By: 01/31/2014 **Bank Code** 0.00 244.70 244.70 School: West Valley Central 02/28/2014 2.45 244.70 247.15 Property Address: Felton Hill Rd TOTAL TAXES DUE 249.59 03/31/2014 244.70 4.89 \$244.70

King William T King Carol PO Box 62 West Valley, NY 14171



* For Fiscal Year 01/01/2014 to 12/31/2014

* Warrant Date 12/11/2013

Bill No. Sequence No.

000703 624

Page No.

1 of 1

MAKE CHECKS PAYABLE TO:

Patricia R Dashnaw, Tax Coll PO Box 306

West Valley, NY 14171

716-942-6016 ext 8

TO PAY IN PERSON

Ashford Community Center 9377 Route 240 West Valley Jan Tu/Th 8-5 W 5-7 Sat 9-11

Feb Tu 8-2 Th 12-5 Mar Tu 8-2 Th 12-5

King William T King Carol 5360 Felton Hill Rd PO Box 62

West Valley, NY 14171

SWIS S/B/L ADDRESS & LEGAL DESCRIPTION & CK DIGIT

29.007-1-19.3 042200 Address: Felton Hill Rd Town of: Ashford

West Valley Central School:

NYS Tax & Finance School District Code:

314 - Rural vac<10 Roll Sect. 1 Parcel Acreage: 3.25

2,400

62.00

3.871

Account No.

Bank Code

Estimated State Aid:

CNTY 19,991,024

TOWN 144,476

PROPERTY TAXPAYER'S BILL OF RIGHTS The Total Assessed Value of this property is:

The Uniform Percentage of Value used to establish assessments in your municipality was:

The assessor estimates the Full Market Value of this property as of July 1, 2012 was:

If you feel your assessment is too high, you have the right to seek a reduction in the future. For further information, please talk to your assessor or go to www.cattco.org/real_property. Please note that the period for filing complaints on the above assessment has passed.

Value Tax Purpose Full Value Estimate Value Exemption Exemption Tax Purpose Full Value Estimate

PROPERTY TAXES <u>Taxing Purpose</u>		Total Tax Levy	% Change From <u>Prior Year</u>	Taxable Assessed Value or Units	Rates per \$1000 or per Unit	Tax Amount
County Tax - 2014		1,022,579	5.0	2,400.00	13.406789	32.18
Medicaid		600,078	-2.0	2,400.00	7.867488	18.88
Town Tax - 2014		414,872	36.5	2,400.00	5.419489	13.01
West Valley Fire	TOTAL	167,093	0.0	2,400.00	2.094571	5.03
West Valley Light	TOTAL	9,239	0.0	2,400.00	.743235	1.78
If 65 or over, and this	is your prima	ry residence, you may be				

eligible for a Sr. Citizen exemption. You must apply by 3/1. For more information, call your assessor at 716/942-6016 Town Clerk/Tax Collector Office has been moved to the Front of the building. Please use front door.

Property description(s): 15/5/6

PENALTY SCHEDULE	Penalty/Interest	Amount	Total Due	TOTAL TAVECDIE
Due By: 01/31/2014	0.00	70.88	70.88	TOTAL TAXES DUE
02/28/2014	0.71	70.88	71.59	
03/31/2014	1.42	70.88	72.30	

\$70.88

Apply For Third Party Notification By: 11/30/2014

CHECK BOX [] AND RETURN ENTIRE BILL FOR RECEIPT

Bill No. 000703 2014 TOWN & COUNTY TAXES 042200 29.007-1-19.3 RECEIVER'S STUB Ashford Town of: Pay By: 01/31/2014 **Bank Code** 0.00 70.88 70.88 School: West Valley Central 02/28/2014 0.71 70.88 71.59 Property Address: Felton Hill Rd TOTAL TAXES DUE 03/31/2014 1.42 70.88 72.30 \$70.88

King William T King Carol 5360 Felton Hill Rd PO Box 62 West Valley, NY 14171



* For Fiscal Year 01/01/2014 to 12/31/2014

* Warrant Date 12/11/2013

Bill No. Sequence No.

000704

Page No.

625 1 of 1

MAKE CHECKS PAYABLE TO:

Patricia R Dashnaw, Tax Coll PO Box 306

West Valley, NY 14171

716-942-6016 ext 8

TO PAY IN PERSON

Ashford Community Center 9377 Route 240 West Valley Jan Tu/Th 8-5 W 5-7 Sat 9-11 Feb Tu 8-2 Th 12-5

Mar Tu 8-2 Th 12-5

King William T King Carol 5360 Felton Hill Rd PO Box 62 West Valley, NY 14171

SWIS S/B/L ADDRESS & LEGAL DESCRIPTION & CK DIGIT

29.007-1-20 042200

Address: 5360 Felton Hill Rd

Town of: Ashford

West Valley Central School:

NYS Tax & Finance School District Code:

210 - 1 Family Res Roll Sect. 1 2.10

79,500

62.00

128,226

Parcel Acreage:

Account No.

Estimated State Aid:

Bank Code

CNTY 19,991,024

TOWN 144,476

PROPERTY TAXPAYER'S BILL OF RIGHTS

The Total Assessed Value of this property is:

The Uniform Percentage of Value used to establish assessments in your municipality was:

The assessor estimates the Full Market Value of this property as of July 1, 2012 was:

If you feel your assessment is too high, you have the right to seek a reduction in the future. For further information, please talk to your assessor or go to www.cattco.org/real_property. Please note that the period for filing complaints

on the above assessment has passed.

eligible for a Sr. Citizen exemption. You must apply by 3/1. For more information, call your assessor at 716/942-6016 Town Clerk/Tax Collector Office has been moved to the

Front of the building. Please use front door.

Value Tax Purpose Full Value Estimate Value Exemption Exemption Tax Purpose Full Value Estimate Cw_15_vet/ 7,440 COUNTY/TOWN 12,000

PROPERTY TAXES <u>Taxing Purpose</u>	Total Tax Levy	% Change From <u>Prior Year</u>	Taxable Assessed Value or Units	Rates per \$1000 or per Unit	Tax Amount
County Tax - 2014	1,022,579	5.0	72,060.00	13.406789	966.09
Medicaid	600,078	-2.0	72,060.00	7.867488	566.93
Town Tax - 2014	414,872	36.5	72,060.00	5.419489	390.53
West Valley Fire TOTAL	167,093	0.0	79,500.00	2.094571	166.52
West Valley Light TOTAL	9,239	0.0	79,500.00	.743235	59.09
If 65 or over, and this is your prin	nary residence, you may be				

Property description(s): 15 05 06 INC. 29.007-1-21/34 PENALTY SCHEDULE Penalty/Interest Amount **Total Due** Due By: 01/31/2014 0.00 2,149,16 2,149,16 02/28/2014 2,149.16 2,170.65 21.49

42.98

TOTAL TAXES DUE

\$2,149.16

Apply For Third Party Notification By: 11/30/2014

5360 Felton Hill Rd

CHECK BOX [] AND RETURN ENTIRE BILL FOR RECEIPT

2014 TOWN & COUNTY TAXES RECEIVER'S STUB Town of: Ashford School: West Valley Central

2,149.16

2,192.14

Pay By: 01/31/2014 0.00 2.149.16 2.149.16 02/28/2014 21.49 2,149.16 2,170.65 03/31/2014 42.98 2,149.16 2,192.14

Bank Code TOTAL TAXES DUE

Bill No.

042200

\$2,149.16

000704

29.007-1-20

King William T King Carol 5360 Felton Hill Rd PO Box 62 West Valley, NY 14171

Property Address:

03/31/2014



* For Fiscal Year 01/01/2014 to 12/31/2014

* Warrant Date 12/11/2013

Bill No. Sequence No.

000706

Page No.

626 1 of 1

MAKE CHECKS PAYABLE TO:

Patricia R Dashnaw, Tax Coll PO Box 306

West Valley, NY 14171

716-942-6016 ext 8

TO PAY IN PERSON

Ashford Community Center 9377 Route 240 West Valley Jan Tu/Th 8-5 W 5-7 Sat 9-11 Feb Tu 8-2 Th 12-5 Mar Tu 8-2 Th 12-5

Klahn Dolores R 9832 Rte 219

West Valley, NY 14171

SWIS S/B/L ADDRESS & LEGAL DESCRIPTION & CK DIGIT

19.004-1-25 042200 Address: 9832 Us Rte 219

Town of: Ashford

West Valley Central School:

NYS Tax & Finance School District Code:

210 - 1 Family Res Roll Sect. 1

7.23

Parcel Acreage:

Account No.

Bank Code

CNTY 19,991,024 **Estimated State Aid:** 65,900

62.00

106,290

TOWN 144,476

PROPERTY TAXPAYER'S BILL OF RIGHTS

The Total Assessed Value of this property is:

The Uniform Percentage of Value used to establish assessments in your municipality was: The assessor estimates the Full Market Value of this property as of July 1, 2012 was:

If you feel your assessment is too high, you have the right to seek a reduction in the future. For further information, please talk to your assessor or go to www.cattco.org/real_property. Please note that the period for filing complaints on the above assessment has passed.

Exemption	<u>Value</u>	Tax Purpose	Full Value Estimate	Exemption	Value	Tax Purpose	Full Value Estimate
------------------	--------------	-------------	---------------------	------------------	-------	-------------	---------------------

PROPERTY TAXES		% Change From	Taxable Assessed Value or Units	Rates per \$1000	
Taxing Purpose	Total Tax Levy	Prior Year		or per Unit	Tax Amount
County Tax - 2014	1,022,579	5.0	65,900.00	13.406789	883.51
Medicaid	600,078	-2.0	65,900.00	7.867488	518.47
Town Tax - 2014	414,872	36.5	65,900.00	5.419489	357.14
West Valley Fire TOTAL	167,093	0.0	65,900.00	2.094571	138.03
If 65 or over, and this is your pri	mary residence, you may be				
eligible for a Sr. Citizen exempti	ion. You must apply by 3/1.				
For more information, call your	assessor at 716/942-6016				
Town Clerk/Tax Collector Offic	e has been moved to the				

Property description(s): 64 05 06

Front of the building. Please use front door.

PENALTY SCHEDULE	renaity/interest	Amount	1 otai Due	,
Due By: 01/31/2014	0.00	1,897.15	1,897.15	
02/28/2014	18.97	1,897.15	1,916.12	
03/31/2014	37.94	1,897.15	1,935.09	

TOTAL TAXES DUE

\$1,897.15

Apply For Third Party Notification By: 11/30/2014

CHECK BOX [] AND RETURN ENTIRE BILL FOR RECEIPT

Bill No. 2014 TOWN & COUNTY TAXES 000706 042200 RECEIVER'S STUB 19.004-1-25 Ashford Town of: Pay By: 01/31/2014 **Bank Code** 0.00 1.897.15 1.897.15 School: West Valley Central 02/28/2014 18.97 1,897.15 1,916.12 Property Address: 9832 Us Rte 219 TOTAL TAXES DUE 03/31/2014 37.94 1,897.15 1,935.09 \$1,897.15

Klahn Dolores R 9832 Rte 219 West Valley, NY 14171



* For Fiscal Year 01/01/2014 to 12/31/2014

* Warrant Date 12/11/2013

Bill No. Sequence No.

3.08

000707

627

Page No. 1 of 1

MAKE CHECKS PAYABLE TO:

Patricia R Dashnaw, Tax Coll PO Box 306

West Valley, NY 14171

716-942-6016 ext 8

TO PAY IN PERSON

Ashford Community Center 9377 Route 240 West Valley Jan Tu/Th 8-5 W 5-7 Sat 9-11 Feb Tu 8-2 Th 12-5 Mar Tu 8-2 Th 12-5

Klahn Ronald R 10257 Rte 219 Springville, NY 14141

SWIS S/B/L ADDRESS & LEGAL DESCRIPTION & CK DIGIT

19.001-2-18 042200

Address: 10257 Us Rte 219

Town of: Ashford

West Valley Central School:

NYS Tax & Finance School District Code:

210 - 1 Family Res Roll Sect. 1

Parcel Acreage:

Account No.

Bank Code

CNTY 19,991,024 **Estimated State Aid:**

81,200

62.00

130.968

TOWN 144,476

PROPERTY TAXPAYER'S BILL OF RIGHTS

The Total Assessed Value of this property is:

The Uniform Percentage of Value used to establish assessments in your municipality was: The assessor estimates the Full Market Value of this property as of July 1, 2012 was:

If you feel your assessment is too high, you have the right to seek a reduction in the future. For further information, please talk to your assessor or go to www.cattco.org/real_property. Please note that the period for filing complaints

on the above assessment has passed.

Town Clerk/Tax Collector Office has been moved to the

Front of the building. Please use front door.

Value Tax Purpose Full Value Estimate Value Exemption Exemption Tax Purpose Full Value Estimate

PROPERTY TAXE	<u>S</u>		% Change From	Taxable Assessed Value or Units	Rates per \$1000	
Taxing Purpose		Total Tax Levy	Prior Year		or per Unit	Tax Amount
County Tax - 2014		1,022,579	5.0	81,200.00	13.406789	1,088.63
Medicaid		600,078	-2.0	81,200.00	7.867488	638.84
Town Tax - 2014		414,872	36.5	81,200.00	5.419489	440.06
West Valley Fire	TOTAL	167,093	0.0	81,200.00	2.094571	170.08
If 65 or over, and this is your primary residence, you may be						
eligible for a Sr. Citizen exemption. You must apply by 3/1.						
For more information, call your assessor at 716/942-6016						

Property description(s): 10 06 07

renaity/interest	Amount	Total Due
0.00	2,337.61	2,337.61
23.38	2,337.61	2,360.99
46.75	2,337.61	2,384.36
	0.00 23.38	0.00 2,337.61 23.38 2,337.61

TOTAL TAXES DUE

\$2,337.61

Apply For Third Party Notification By: 11/30/2014

CHECK BOX [] AND RETURN ENTIRE BILL FOR RECEIPT

Bill No. 2014 TOWN & COUNTY TAXES 000707 042200 RECEIVER'S STUB 19.001-2-18 Ashford Town of: Pay By: 01/31/2014 **Bank Code** 0.00 2.337.61 2,337.61 School: West Valley Central 02/28/2014 23.38 2,337.61 2,360.99 Property Address: 10257 Us Rte 219 TOTAL TAXES DUE 03/31/2014 46.75 2,384.36 2,337.61 \$2,337.61

Klahn Ronald R 10257 Rte 219 Springville, NY 14141



* For Fiscal Year 01/01/2014 to 12/31/2014

* Warrant Date 12/11/2013

Bill No. Sequence No.

000708

Page No.

628

1 of 1

MAKE CHECKS PAYABLE TO:

Patricia R Dashnaw, Tax Coll PO Box 306

West Valley, NY 14171

716-942-6016 ext 8

TO PAY IN PERSON

Ashford Community Center 9377 Route 240 West Valley Jan Tu/Th 8-5 W 5-7 Sat 9-11

Feb Tu 8-2 Th 12-5 Mar Tu 8-2 Th 12-5

Klahn Ronald R Klahn Linda L 10257 Us Rte 219 Springville, NY 14141 SWIS S/B/L ADDRESS & LEGAL DESCRIPTION & CK DIGIT

19.002-1-1 042200 Address: 10221 Edies Rd Town of: Ashford

West Valley Central School:

NYS Tax & Finance School District Code:

280 - Res Multiple Roll Sect. 1

80,000

62.00

129.032

Parcel Acreage: 28.70 Account No.

Bank Code

Estimated State Aid:

CNTY 19,991,024

TOWN 144,476

PROPERTY TAXPAYER'S BILL OF RIGHTS The Total Assessed Value of this property is:

The Uniform Percentage of Value used to establish assessments in your municipality was: The assessor estimates the Full Market Value of this property as of July 1, 2012 was:

If you feel your assessment is too high, you have the right to seek a reduction in the future. For further information, please talk to your assessor or go to www.cattco.org/real_property. Please note that the period for filing complaints

on the above assessment has passed.

Town Clerk/Tax Collector Office has been moved to the

Front of the building. Please use front door.

Exemption	Value	Tax Purpose	Full Value Estimate	Exemption	Value	Tax Purpose	Full Value Estimate
Exchiption	v aruc	Tux Turpose	I dii value Estillate	Excliption	v aruc	Tax Turpose	Tull value Estillate

PROPERTY TAXES Taxing Purpose	<u>s</u>	Total Tax Levy	% Change From <u>Prior Year</u>	Taxable Assessed Value or Units	Rates per \$1000 or per Unit	Tax Amount
County Tax - 2014		1,022,579	5.0	80,000.00	13.406789	1,072.54
Medicaid		600,078	-2.0	80,000.00	7.867488	629.40
Town Tax - 2014		414,872	36.5	80,000.00	5.419489	433.56
West Valley Fire	TOTAL	167,093	0.0	80,000.00	2.094571	167.57
If 65 or over, and this is your primary residence, you may be						
eligible for a Sr. Citizen exemption. You must apply by 3/1.						
For more information, call your assessor at 716/942-6016						

Property description(s): 10/76 06 06/07 10231 2ND HOUSE

Penaity/Interest	Amount	<u> 1 otal Due</u>
0.00	2,303.07	2,303.07
23.03	2,303.07	2,326.10
46.06	2,303.07	2,349.13
	0.00 23.03	0.00 2,303.07 23.03 2,303.07

TOTAL TAXES DUE

\$2,303.07

Apply For Third Party Notification By: 11/30/2014

CHECK BOX [] AND RETURN ENTIRE BILL FOR RECEIPT

Bill No. 000708 2014 TOWN & COUNTY TAXES 042200 RECEIVER'S STUB 19.002-1-1 Ashford Town of: Pay By: 01/31/2014 **Bank Code** 0.00 2.303.07 2,303.07 School: West Valley Central 02/28/2014 23.03 2,303.07 2,326.10 TOTAL TAXES DUE Property Address: 10221 Edies Rd 03/31/2014 46.06 2,349.13 2.303.07 \$2,303.07

Klahn Ronald R Klahn Linda L 10257 Us Rte 219 Springville, NY 14141



* For Fiscal Year 01/01/2014 to 12/31/2014

* Warrant Date 12/11/2013

Bill No. Sequence No.

000709 629

Page No. 1 of 1

MAKE CHECKS PAYABLE TO:

Patricia R Dashnaw, Tax Coll PO Box 306

West Valley, NY 14171

716-942-6016 ext 8

TO PAY IN PERSON

Ashford Community Center 9377 Route 240 West Valley Jan Tu/Th 8-5 W 5-7 Sat 9-11 Feb Tu 8-2 Th 12-5

Mar Tu 8-2 Th 12-5

Klahn Scott A 5495 Twitchell Rd West Valley, NY 14171

SWIS S/B/L ADDRESS & LEGAL DESCRIPTION & CK DIGIT

20.001-1-6.6 042200

Address: 5495 Twitchell Rd

Town of: Ashford

West Valley Central School:

NYS Tax & Finance School District Code:

80,900

62.00

130,484

210 - 1 Family Res Roll Sect. 1

Parcel Acreage: Account No.

Bank Code

CNTY 19,991,024 **Estimated State Aid:**

5.85

TOWN 144,476

PROPERTY TAXPAYER'S BILL OF RIGHTS

The Total Assessed Value of this property is:

The Uniform Percentage of Value used to establish assessments in your municipality was:

The assessor estimates the Full Market Value of this property as of July 1, 2012 was:

If you feel your assessment is too high, you have the right to seek a reduction in the future. For further information, please talk to your assessor or go to www.cattco.org/real_property. Please note that the period for filing complaints

on the above assessment has passed.

Value Tax Purpose Full Value Estimate Value Exemption Exemption Tax Purpose Full Value Estimate

PROPERTY TAXES <u>Taxing Purpose</u>	Total Tax Levy	% Change From <u>Prior Year</u>	Taxable Assessed Value or Units	Rates per \$1000 or per Unit	Tax Amount	
County Tax - 2014	1,022,579	5.0	80,900.00	13.406789	1,084.61	
Medicaid	600,078	-2.0	80,900.00	7.867488	636.48	
Town Tax - 2014	414,872	36.5	80,900.00	5.419489	438.44	
West Valley Fire TOTAL	167,093	0.0	80,900.00	2.094571	169.45	
If 65 or over, and this is your primary residence, you may be						
eligible for a Sr. Citizen exemption. You must apply by 3/1.						

For more information, call your assessor at 716/942-6016 Town Clerk/Tax Collector Office has been moved to the Front of the building. Please use front door.

Property description(s): 50-06-06

PENALTY SCHEDULE	Penalty/Interest	Amount	Total Due	TOTAL TAVECDUE
Due By: 01/31/2014	0.00	2,328.98	2,328.98	TOTAL TAXES DUE
02/28/2014	23.29	2,328.98	2,352.27	
03/31/2014	46.58	2,328.98	2,375.56	

\$2,328.98

000709

Apply For Third Party Notification By: 11/30/2014

5495 Twitchell Rd

CHECK BOX [] AND RETURN ENTIRE BILL FOR RECEIPT

2014 TOWN & COUNTY TAXES RECEIVER'S STUB Ashford Town of: Pay By: 01/31/2014 0.00 2,328,98 School: West Valley Central

2,328,98 02/28/2014 23.29 2,328.98 2,352.27 03/31/2014 46.58 2,328.98 2,375.56

TOTAL TAXES DUE \$2,328.98

042200 20.001-1-6.6

Bill No.

Bank Code

Klahn Scott A 5495 Twitchell Rd West Valley, NY 14171



* For Fiscal Year 01/01/2014 to 12/31/2014

* Warrant Date 12/11/2013

Bill No. Sequence No.

000710 630 1 of 1

Page No.

MAKE CHECKS PAYABLE TO:

Patricia R Dashnaw, Tax Coll

PO Box 306

West Valley, NY 14171

716-942-6016 ext 8

TO PAY IN PERSON

Ashford Community Center 9377 Route 240 West Valley Jan Tu/Th 8-5 W 5-7 Sat 9-11

Feb Tu 8-2 Th 12-5 Mar Tu 8-2 Th 12-5

Klahn Timothy Klahn Jacqueline 9930 Us Rte 219 West Valley, NY 14171 SWIS S/B/L ADDRESS & LEGAL DESCRIPTION & CK DIGIT

19.004-1-3.1 042200 Address: 9930 Us Rte 219

Town of: Ashford

School: West Valley Central

NYS Tax & Finance School District Code:

89.371

62.00

Tax Purpose

144,147

240 - Rural res Roll Sect. 1

Parcel Acreage: 87.50 Account No.

Bank Code

Estimated State Aid:

Value

CNTY 19,991,024

TOWN 144,476

Full Value Estimate

PROPERTY TAXPAYER'S BILL OF RIGHTS

The Total Assessed Value of this property is:

The Uniform Percentage of Value used to establish assessments in your municipality was:

The assessor estimates the Full Market Value of this property as of July 1, 2012 was: If you feel your assessment is too high, you have the right to seek a reduction in the future. For further information,

please talk to your assessor or go to www.cattco.org/real_property. Please note that the period for filing complaints on the above assessment has passed.

Value Tax Purpose Full Value Estimate Exemption Exemption Ag Dist 21,542 CO/TOWN/SCH 34,745

PROPERTY TAXES <u>Taxing Purpose</u>	Total Tax Levy	% Change From <u>Prior Year</u>	Taxable Assessed Value or Units	Rates per \$1000 or per Unit	Tax Amount
County Tax - 2014	1,022,579	5.0	67,829.00	13.406789	909.37
Medicaid	600,078	-2.0	67,829.00	7.867488	533.64
Town Tax - 2014	414,872	36.5	67,829.00	5.419489	367.60
West Valley Fire TOTAL	167,093	0.0	89,371.00	2.094571	187.19
If 65 or over, and this is your primary residence, you may be					
eligible for a Sr. Citizen exemption	. You must apply by 3/1.				

MAY BE SUBJECT TO PAYMENT UNDER AG DIST LAW UNTIL 2017

Property description(s): 64/71/75 05/06 06 BAR 2009

For more information, call your assessor at 716/942-6016 Town Clerk/Tax Collector Office has been moved to the

Front of the building. Please use front door.

<u>Due</u>
97.80
17.78
37.76
,

TOTAL TAXES DUE

\$1,997.80

Apply For Third Party Notification By: 11/30/2014

CHECK BOX [] AND RETURN ENTIRE BILL FOR RECEIPT

Bill No. 000710 2014 TOWN & COUNTY TAXES 042200 19.004-1-3.1 RECEIVER'S STUB Town of: Ashford 1,997.80 Bank Code Pay By: 01/31/2014 0.00 1.997.80 School: West Valley Central 02/28/2014 19.98 1,997.80 2,017.78 Property Address: 9930 Us Rte 219 TOTAL TAXES DUE 2,037.76 03/31/2014 39.96 1,997.80 \$1,997.80

Klahn Timothy Klahn Jacqueline 9930 Us Rte 219 West Valley, NY 14171



* For Fiscal Year 01/01/2014 to 12/31/2014

* Warrant Date 12/11/2013

Bill No. Sequence No.

32.27

000713 631 1 of 1

Page No.

MAKE CHECKS PAYABLE TO:

Patricia R Dashnaw, Tax Coll PO Box 306

West Valley, NY 14171

716-942-6016 ext 8

TO PAY IN PERSON

Ashford Community Center 9377 Route 240 West Valley Jan Tu/Th 8-5 W 5-7 Sat 9-11

Feb Tu 8-2 Th 12-5 Mar Tu 8-2 Th 12-5

Koch Melvin **Koch Shirley** 10697 Forks Rd West Valley, NY 14171 SWIS S/B/L ADDRESS & LEGAL DESCRIPTION & CK DIGIT

10.004-1-52.1 042200 Address: 10697 Forks Rd

Town of: Ashford

Griffith Institute School: NYS Tax & Finance School District Code:

240 - Rural res Roll Sect. 1

76,800

62.00

123.871

Parcel Acreage:

Account No.

Bank Code

Estimated State Aid:

CNTY 19,991,024

TOWN 144,476

PROPERTY TAXPAYER'S BILL OF RIGHTS

The Total Assessed Value of this property is:

The Uniform Percentage of Value used to establish assessments in your municipality was: The assessor estimates the Full Market Value of this property as of July 1, 2012 was:

If you feel your assessment is too high, you have the right to seek a reduction in the future. For further information, please talk to your assessor or go to www.cattco.org/real_property. Please note that the period for filing complaints

on the above assessment has passed.

Town Clerk/Tax Collector Office has been moved to the

Front of the building. Please use front door.

Exemption	<u>Value Tax Purpose</u> <u>Full Value Estimate</u>	Exemption	<u>Value</u> <u>Tax Purpose</u>	Full Value Estimate
Cvet C/t	12,400 COUNTY/TOWN 20,000	Aged C/t/s	32,200 COUNTY	51,935
Aged C/t/s	32.200 TOWN 51.935			

PROPERTY TAXES <u>Taxing Purpose</u>	Total Tax Levy	% Change From <u>Prior Year</u>	Taxable Assessed Value or Units	Rates per \$1000 or per Unit	Tax Amount
County Tax - 2014	1,022,579	5.0	32,200.00	13.406789	431.70
Medicaid	600,078	-2.0	32,200.00	7.867488	253.33
Town Tax - 2014	414,872	36.5	32,200.00	5.419489	174.51
West Valley Fire TOTAL	167,093	0.0	76,800.00	2.094571	160.86
If 65 or over, and this is your pr	imary residence, you may be				
eligible for a Sr. Citizen exempt	ion. You must apply by 3/1.				
For more information, call your	assessor at 716/942-6016				

Property description(s): 78 06 06

PENALTY SCHEDULE	Penalty/Interest	Amount	Total Due
Due By: 01/31/2014	0.00	1,020.40	1,020.40
02/28/2014	10.20	1,020.40	1,030.60
03/31/2014	20.41	1.020.40	1.040.81

TOTAL TAXES DUE

\$1,020.40

000713

Apply For Third Party Notification By: 11/30/2014

CHECK BOX [] AND RETURN ENTIRE BILL FOR RECEIPT

Bill No. 2014 TOWN & COUNTY TAXES 042200 10.004-1-52.1 RECEIVER'S STUB Ashford Town of: Pay By: 01/31/2014 **Bank Code** 0.00 1.020.40 1.020.40 School: Griffith Institute

02/28/2014 10.20 1,020.40 1,030.60 TOTAL TAXES DUE Property Address: 10697 Forks Rd 03/31/2014 1,020.40 1,040.81 20.41 \$1,020.40

Koch Melvin **Koch Shirley** 10697 Forks Rd West Valley, NY 14171



* For Fiscal Year 01/01/2014 to 12/31/2014

* Warrant Date 12/11/2013

Bill No. Sequence No.

000714 632

Page No. 1 of 1

MAKE CHECKS PAYABLE TO:

Patricia R Dashnaw, Tax Coll PO Box 306

West Valley, NY 14171

716-942-6016 ext 8

TO PAY IN PERSON

Ashford Community Center 9377 Route 240 West Valley Jan Tu/Th 8-5 W 5-7 Sat 9-11 Feb Tu 8-2 Th 12-5

Mar Tu 8-2 Th 12-5

Kohlbacher Jerry C Kohlbacher Carolyn R 5502 Townline Rd West Valley, NY 14171

SWIS S/B/L ADDRESS & LEGAL DESCRIPTION & CK DIGIT

29.011-1-4 042200

Address: 9361 Nys Rte 240

Town of: Ashford

School: West Valley Central

NYS Tax & Finance School District Code:

41,500

62.00

66,935

210 - 1 Family Res Roll Sect. 1 **Parcel Dimensions:**

Account No.

55.00 X 330.00

Bank Code

Estimated State Aid:

CNTY 19,991,024

TOWN 144,476

PROPERTY TAXPAYER'S BILL OF RIGHTS

The Total Assessed Value of this property is:

The Uniform Percentage of Value used to establish assessments in your municipality was:

The assessor estimates the Full Market Value of this property as of July 1, 2012 was:

If you feel your assessment is too high, you have the right to seek a reduction in the future. For further information, please talk to your assessor or go to www.cattco.org/real_property. Please note that the period for filing complaints

on the above assessment has passed.

Value Tax Purpose Full Value Estimate Value Exemption Exemption Tax Purpose Full Value Estimate

PROPERTY TAXES Taxing Purpose	<u>Total Tax Levy</u>	% Change From Prior Year	Taxable Assessed Value or Units	Rates per \$1000 or per Unit	Tax Amount
County Tax - 2014	1,022,579	5.0	41,500.00	13.406789	556.38
Medicaid	600,078	-2.0	41,500.00	7.867488	326.50
Town Tax - 2014	414,872	36.5	41,500.00	5.419489	224.91
West Valley Fire TOTA	L 167,093	0.0	41,500.00	2.094571	86.92
West Valley Light TOTA	L 9,239	0.0	41,500.00	.743235	30.84
If 65 or over and this is your	primary residence, you may be	a			

If 65 or over, and this is your primary residence, you may be eligible for a Sr. Citizen exemption. You must apply by 3/1. For more information, call your assessor at 716/942-6016 Town Clerk/Tax Collector Office has been moved to the Front of the building. Please use front door.

Property description(s): 22 05 06

Penaity/Interest	Amount	<u> 1 otal Due</u>
0.00	1,225.55	1,225.55
12.26	1,225.55	1,237.81
24.51	1,225.55	1,250.06
	0.00 12.26	0.00 1,225.55 12.26 1,225.55

TOTAL TAXES DUE

\$1,225.55

000714

29.011-1-4

Apply For Third Party Notification By: 11/30/2014

CHECK BOX [] AND RETURN ENTIRE BILL FOR RECEIPT

2014 TOWN & COUNTY TAXES RECEIVER'S STUB

Pay By: 01/31/2014 0.00 1.225.55 1.225.55 02/28/2014 12.26 1,225.55 1,237.81 1,225.55 03/31/2014 24.51 1,250.06

TOTAL TAXES DUE \$1,225.55

042200

Bill No.

Bank Code

Kohlbacher Jerry C Kohlbacher Carolyn R 5502 Townline Rd West Valley, NY 14171

Town of:

School:

Property Address:

Ashford

West Valley Central

9361 Nys Rte 240



* For Fiscal Year 01/01/2014 to 12/31/2014

* Warrant Date 12/11/2013

Bill No. Sequence No.

000715 633 1 of 1

Page No.

MAKE CHECKS PAYABLE TO:

Patricia R Dashnaw, Tax Coll PO Box 306

West Valley, NY 14171

716-942-6016 ext 8

DDODEDTV TAVEC

TO PAY IN PERSON

Ashford Community Center 9377 Route 240 West Valley Jan Tu/Th 8-5 W 5-7 Sat 9-11

Feb Tu 8-2 Th 12-5 Mar Tu 8-2 Th 12-5

Kohlbacker Jerry Kohlbacker Wife 5502 Town Line Rd West Valley, NY 14171 SWIS S/B/L ADDRESS & LEGAL DESCRIPTION & CK DIGIT

29.003-1-14 042200

Address: 5502 Town Line Rd

Town of: Ashford

West Valley Central School:

NYS Tax & Finance School District Code:

240 - Rural res Roll Sect. 1

64.65

Parcel Acreage: Account No.

Bank Code

Estimated State Aid:

CNTY 19,991,024

TOWN 144,476

PROPERTY TAXPAYER'S BILL OF RIGHTS

The Total Assessed Value of this property is:

The Uniform Percentage of Value used to establish assessments in your municipality was: The assessor estimates the Full Market Value of this property as of July 1, 2012 was:

If you feel your assessment is too high, you have the right to seek a reduction in the future. For further information, please talk to your assessor or go to www.cattco.org/real_property. Please note that the period for filing complaints

140,484

Rates per \$1000

or per Unit

13.406789

7 867488

5.419489

2.094571

87,100

62.00

Value Tax Purpose Exemption

on the above assessment has passed.

Full Value Estimate

% Change From

Prior Year

5.0

-2.0

36.5

0.0

Exemption

Taxable Assessed Value or Units

87,100.00

87,100.00

87,100.00

87,100.00

Value Tax Purpose Full Value Estimate

Tax Amount

1,167.73

685.26 472.04

182.44

PROPERTY TAXES	<u>5</u>					
Taxing Purpose		Total Tax Levy				
County Tax - 2014		1,022,579				
Medicaid		600,078				
Town Tax - 2014		414,872				
West Valley Fire	TOTAL	167,093				
If 65 or over, and this	is your primar	ry residence, you may be				
eligible for a Sr. Citiz	en exemption.	You must apply by 3/1.				
For more information, call your assessor at 716/942-6016						
Town Clerk/Tax Collector Office has been moved to the						
Front of the building.	Please use from	nt door.				

Property description(s): 20 05 06

PENALTY SCHEDULE	Penalty/Interest	<u>Amount</u>	Total Due
Due By: 01/31/2014	0.00	2,507.47	2,507.47
02/28/2014	25.07	2,507.47	2,532.54
03/31/2014	50.15	2,507.47	2,557.62

TOTAL TAXES DUE

\$2,507.47

Apply For Third Party Notification By: 11/30/2014

CHECK BOX [] AND RETURN ENTIRE BILL FOR RECEIPT

2014 TOWN & COUNTY TAXES RECEIVER'S STUB

Pay By: 01/31/2014

02/28/2014

03/31/2014

0.00 2,507,47 25.07 2,507.47 50.15 2.507.47

2,507.47 2,532.54 2,557.62

Bill No. 000715 042200 29.003-1-14

Bank Code

TOTAL TAXES DUE

\$2,507.47

Kohlbacker Jerry Kohlbacker Wife 5502 Town Line Rd West Valley, NY 14171

Ashford

West Valley Central

5502 Town Line Rd

Town of:

School:



* For Fiscal Year 01/01/2014 to 12/31/2014

* Warrant Date 12/11/2013

Bill No. Sequence No.

000717

Page No.

634 1 of 1

MAKE CHECKS PAYABLE TO:

Patricia R Dashnaw, Tax Coll

West Valley, NY 14171

716-942-6016 ext 8

PO Box 306

TO PAY IN PERSON

Ashford Community Center 9377 Route 240 West Valley Jan Tu/Th 8-5 W 5-7 Sat 9-11 Feb Tu 8-2 Th 12-5

Mar Tu 8-2 Th 12-5

Kolesar Ronald D 1221 East Park Rd Grand Island, NY 14072

SWIS S/B/L ADDRESS & LEGAL DESCRIPTION & CK DIGIT

10.003-2-26 042200 Address: Henrietta Rd Town of: Ashford

Griffith Institute School:

NYS Tax & Finance School District Code:

321 - Abandoned ag Roll Sect. 1 59.30

Parcel Acreage: Account No. 0176

Bank Code

CNTY 19,991,024 **Estimated State Aid:**

21,200

62.00

34,194

TOWN 144,476

PROPERTY TAXPAYER'S BILL OF RIGHTS

The Total Assessed Value of this property is:

The Uniform Percentage of Value used to establish assessments in your municipality was: The assessor estimates the Full Market Value of this property as of July 1, 2012 was:

If you feel your assessment is too high, you have the right to seek a reduction in the future. For further information, please talk to your assessor or go to www.cattco.org/real_property. Please note that the period for filing complaints

on the above assessment has passed.

Exemption	Value	Tax Purpose	Full Value Estimate	Exemption	Value	Tax Purpose	Full Value Estimate
Exchiption	v aruc	Tux Turpose	I dii value Estillate	Excliption	v aruc	Tax Turpose	Tull value Estillate

PROPERTY TAXES Taxing Purpose	<u>S</u>	<u>Total Tax Levy</u>	% Change From <u>Prior Year</u>	Taxable Assessed Value or Units	Rates per \$1000 or per Unit	Tax Amount		
County Tax - 2014		1,022,579	5.0	21,200.00	13.406789	284.22		
Medicaid		600,078	-2.0	21,200.00	7.867488	166.79		
Town Tax - 2014		414,872	36.5	21,200.00	5.419489	114.89		
West Valley Fire	TOTAL	167,093	0.0	21,200.00	2.094571	44.40		
If 65 or over, and this is your primary residence, you may be								
eligible for a Sr. Citiz	eligible for a Sr. Citizen exemption. You must apply by 3/1.							
For more information, call your assessor at 716/942-6016								
Town Clerk/Tax Collector Office has been moved to the								
Front of the building.	Please use fr	ont door.						

Property description(s): 27/41/42 06 07

Penaity/Interest	Amount	<u> 1 otal Due</u>
0.00	610.30	610.30
6.10	610.30	616.40
12.21	610.30	622.51
	0.00 6.10	0.00 610.30 6.10 610.30

TOTAL TAXES DUE

\$610.30

Apply For Third Party Notification By: 11/30/2014

CHECK BOX [] AND RETURN ENTIRE BILL FOR RECEIPT

Bill No. 000717 2014 TOWN & COUNTY TAXES 042200 10.003-2-26 RECEIVER'S STUB Ashford Town of: Pay By: 01/31/2014 **Bank Code** 0.00 610.30 610.30 School: Griffith Institute 02/28/2014 6.10 610.30 616.40 Henrietta Rd Property Address: TOTAL TAXES DUE 03/31/2014 12.21 610.30 622.51 \$610.30

Kolesar Ronald D 1221 East Park Rd Grand Island, NY 14072



* For Fiscal Year 01/01/2014 to 12/31/2014

* Warrant Date 12/11/2013

Bill No. Sequence No.

15.65

000718 635

Page No.

1 of 1

MAKE CHECKS PAYABLE TO:

Patricia R Dashnaw, Tax Coll PO Box 306

West Valley, NY 14171

716-942-6016 ext 8

TO PAY IN PERSON

Ashford Community Center 9377 Route 240 West Valley Jan Tu/Th 8-5 W 5-7 Sat 9-11

Feb Tu 8-2 Th 12-5 Mar Tu 8-2 Th 12-5

Korbar Louis M Korbar Kathleen A 11269 Bolton Rd Springville, NY 14141 SWIS S/B/L ADDRESS & LEGAL DESCRIPTION & CK DIGIT

11.002-2-11.2 042200 Address: 11269 Bolton Rd

Town of: Ashford

Griffith Institute School:

NYS Tax & Finance School District Code:

240 - Rural res Roll Sect. 1 Parcel Acreage:

140,600

226,774

62.00

Account No. 1204

Bank Code

Estimated State Aid:

CNTY 19,991,024

TOWN 144,476

PROPERTY TAXPAYER'S BILL OF RIGHTS

The Total Assessed Value of this property is:

The Uniform Percentage of Value used to establish assessments in your municipality was: The assessor estimates the Full Market Value of this property as of July 1, 2012 was:

If you feel your assessment is too high, you have the right to seek a reduction in the future. For further information, please talk to your assessor or go to www.cattco.org/real_property. Please note that the period for filing complaints on the above assessment has passed.

Value Tax Purpose Full Value Estimate Value Exemption Exemption Tax Purpose Full Value Estimate

PROPERTY TAXE Taxing Purpose	<u>S</u>	Total Tax Levy	% Change From Prior Year	Taxable Assessed Value or Units	Rates per \$1000 or per Unit	Tax Amount	
County Tax - 2014		1,022,579	5.0	140,600.00	13.406789	1,884.99	
Medicaid		600,078	-2.0	140,600.00	7.867488	1,106.17	
Town Tax - 2014		414,872	36.5	140,600.00	5.419489	761.98	
West Valley Fire	TOTAL	167,093	0.0	140,600.00	2.094571	294.50	
If 65 or over, and this is your primary residence, you may be							

eligible for a Sr. Citizen exemption. You must apply by 3/1. For more information, call your assessor at 716/942-6016 Town Clerk/Tax Collector Office has been moved to the Front of the building. Please use front door.

Property description(s): 40 06 06

PENALTY SCHEDULE	Penalty/Interest	Amount	Total Due	TOTAL TAVECDIE
Due By: 01/31/2014	0.00	4,047.64	4,047.64	TOTAL TAXES DUE
02/28/2014	40.48	4,047.64	4,088.12	
03/31/2014	80.95	4,047.64	4,128.59	

\$4,047.64

000718

Apply For Third Party Notification By: 11/30/2014

Griffith Institute

11269 Bolton Rd

CHECK BOX [] AND RETURN ENTIRE BILL FOR RECEIPT

2014 TOWN & COUNTY TAXES RECEIVER'S STUB Ashford

Pay By: 01/31/2014 0.00 4,047.64 4.047.64 02/28/2014 40.48 4,047.64 03/31/2014 80.95 4.047.64

Bank Code 4,088.12 TOTAL TAXES DUE 4,128.59 \$4,047.64

042200 11.002-2-11.2

Bill No.

Korbar Louis M Korbar Kathleen A 11269 Bolton Rd Springville, NY 14141

Town of:

School:



* For Fiscal Year 01/01/2014 to 12/31/2014

* Warrant Date 12/11/2013

Bill No. Sequence No.

5.13

000719

Page No.

636 1 of 1

MAKE CHECKS PAYABLE TO:

Patricia R Dashnaw, Tax Coll PO Box 306

West Valley, NY 14171 716-942-6016 ext 8

TO PAY IN PERSON

Ashford Community Center 9377 Route 240 West Valley Jan Tu/Th 8-5 W 5-7 Sat 9-11 Feb Tu 8-2 Th 12-5 Mar Tu 8-2 Th 12-5

Kornacki Andrew L Kornacki Jennifer M 9004 Us Rte 219 Rd West Valley, NY 14171

SWIS S/B/L ADDRESS & LEGAL DESCRIPTION & CK DIGIT

28.002-2-22 042200 Address: 9004 Us Rte 219 Town of: Ashford

West Valley Central School:

NYS Tax & Finance School District Code:

34,900

62.00

56,290

270 - Mfg housing Roll Sect. 1

Parcel Acreage:

Account No.

Estimated State Aid:

Bank Code

CNTY 19,991,024

Full Value Estimate

TOWN 144,476

PROPERTY TAXPAYER'S BILL OF RIGHTS

The Total Assessed Value of this property is:

The Uniform Percentage of Value used to establish assessments in your municipality was: The assessor estimates the Full Market Value of this property as of July 1, 2012 was:

If you feel your assessment is too high, you have the right to seek a reduction in the future. For further information, please talk to your assessor or go to www.cattco.org/real_property. Please note that the period for filing complaints on the above assessment has passed.

Value Tax Purpose Full Value Estimate Value Exemption Exemption Tax Purpose

PROPERTY TAXES	<u>S</u>		% Change From	Taxable Assessed Value or Units	Rates per \$1000					
Taxing Purpose		Total Tax Levy	Prior Year	Tunus Tabbesseu Vunue of Chins	or per Unit	Tax Amount				
County Tax - 2014		1,022,579	5.0	34,900.00	13.406789	467.90				
Medicaid		600,078	-2.0	34,900.00	7.867488	274.58				
Town Tax - 2014		414,872	36.5	34,900.00	5.419489	189.14				
West Valley Fire	TOTAL	167,093	0.0	34,900.00	2.094571	73.10				
If 65 or over, and this is your primary residence, you may be										
eligible for a Sr. Citizen exemption. You must apply by 3/1.										
For more information	For more information, call your assessor at 716/942-6016									

Property description(s): 45/53 05 06

Front of the building. Please use front door.

Town Clerk/Tax Collector Office has been moved to the

ai Due	
,004.72	I
,014.77	
,024.81	
	1,004.72 ,014.77 ,024.81

TOTAL TAXES DUE

\$1,004.72

000719

\$1,004.72

28.002-2-22

TOTAL TAXES DUE

Bill No.

042200

Bank Code

Apply For Third Party Notification By: 11/30/2014

9004 Us Rte 219

CHECK BOX [] AND RETURN ENTIRE BILL FOR RECEIPT

2014 TOWN & COUNTY TAXES RECEIVER'S STUB Ashford Town of: Pay By: 01/31/2014 0.00 School: West Valley Central

1.004.72 1.004.72 02/28/2014 10.05 1,004.72 1,014.77 03/31/2014 20.09 1,004.72 1,024.81

Kornacki Andrew L Kornacki Jennifer M 9004 Us Rte 219 Rd West Valley, NY 14171



* For Fiscal Year 01/01/2014 to 12/31/2014

* Warrant Date 12/11/2013

Bill No. Sequence No.

4.35

000722

Page No.

637 1 of 1

SWIS S/B/L ADDRESS & LEGAL DESCRIPTION & CK DIGIT MAKE CHECKS PAYABLE TO: TO PAY IN PERSON

Patricia R Dashnaw, Tax Coll

PO Box 306

West Valley, NY 14171

716-942-6016 ext 8

Ashford Community Center 9377 Route 240 West Valley Jan Tu/Th 8-5 W 5-7 Sat 9-11

Feb Tu 8-2 Th 12-5 Mar Tu 8-2 Th 12-5

Kowalski Stephen Kowalski Patricia 9854 Rock Springs Rd West Valley, NY 14171

20.003-1-23.1 042200

Address: 9854 Rock Springs Rd

Town of: Ashford

School: West Valley Central

NYS Tax & Finance School District Code:

90,000

62.00

145,161

210 - 1 Family Res Roll Sect. 1 Parcel Acreage:

Account No.

Estimated State Aid:

Bank Code

CNTY 19,991,024

TOWN 144,476

PROPERTY TAXPAYER'S BILL OF RIGHTS

The Total Assessed Value of this property is:

The Uniform Percentage of Value used to establish assessments in your municipality was:

The assessor estimates the Full Market Value of this property as of July 1, 2012 was:

If you feel your assessment is too high, you have the right to seek a reduction in the future. For further information, please talk to your assessor or go to www.cattco.org/real_property. Please note that the period for filing complaints on the above assessment has passed.

Value Tax Purpose Full Value Estimate Value Exemption Exemption Tax Purpose Full Value Estimate

PROPERTY TAXES Taxing Purpose	<u>To</u>	tal Tax Levy	% Change From <u>Prior Year</u>	Taxable Assessed Value or Units	Rates per \$1000 or per Unit	Tax Amount	
County Tax - 2014		1,022,579	5.0	90,000.00	13.406789	1,206.61	
Medicaid		600,078	-2.0	90,000.00	7.867488	708.07	
Town Tax - 2014		414,872	36.5	90,000.00	5.419489	487.75	
West Valley Fire TO	OTAL	167,093	0.0	90,000.00	2.094571	188.51	
If 65 or over, and this is your primary residence, you may be							
eligible for a Sr. Citizen exemption. You must apply by 3/1.							
For more information, call	l your assessor at	716/942-6016					

Property description(s): 40/48 05 06

Front of the building. Please use front door.

Town Clerk/Tax Collector Office has been moved to the

PENALTY SCHEDULE	Penaity/Interest	<u>Amount</u>	Total Due
Due By: 01/31/2014	0.00	2,590.94	2,590.94
02/28/2014	25.91	2,590.94	2,616.85
03/31/2014	51.82	2,590.94	2,642.76

TOTAL TAXES DUE

\$2,590.94

Apply For Third Party Notification By: 11/30/2014

West Valley Central

9854 Rock Springs Rd

CHECK BOX [] AND RETURN ENTIRE BILL FOR RECEIPT

2014 TOWN & COUNTY TAXES RECEIVER'S STUB Ashford Town of:

Pay By: 01/31/2014 0.00 2,590,94 02/28/2014 25.91 2,590.94

2,590,94 2,616.85 03/31/2014 51.82 2,590.94 2,642.76

042200 20.003-1-23.1 **Bank Code**

000722

Bill No.

TOTAL TAXES DUE \$2,590.94

Kowalski Stephen Kowalski Patricia 9854 Rock Springs Rd West Valley, NY 14171

School:



* For Fiscal Year 01/01/2014 to 12/31/2014

* Warrant Date 12/11/2013

Bill No. Sequence No.

2.76

000723 638

Page No.

1 of 1

MAKE CHECKS PAYABLE TO:

Patricia R Dashnaw, Tax Coll PO Box 306

West Valley, NY 14171

716-942-6016 ext 8

TO PAY IN PERSON

Ashford Community Center 9377 Route 240 West Valley Jan Tu/Th 8-5 W 5-7 Sat 9-11

Feb Tu 8-2 Th 12-5 Mar Tu 8-2 Th 12-5

Kozlowski Anthony A 73 Pleasant Ave

Lancaster, NY 14086-2210

SWIS S/B/L ADDRESS & LEGAL DESCRIPTION & CK DIGIT

28.002-1-6.1 042200 Address: 9378 Us Rte 219

Town of: Ashford

West Valley Central School:

NYS Tax & Finance School District Code:

26,900

62.00

43,387

210 - 1 Family Res Roll Sect. 1

Parcel Acreage: Account No.

Bank Code

Estimated State Aid:

CNTY 19,991,024

TOWN 144,476

PROPERTY TAXPAYER'S BILL OF RIGHTS

The Total Assessed Value of this property is:

The Uniform Percentage of Value used to establish assessments in your municipality was: The assessor estimates the Full Market Value of this property as of July 1, 2012 was:

If you feel your assessment is too high, you have the right to seek a reduction in the future. For further information, please talk to your assessor or go to www.cattco.org/real_property. Please note that the period for filing complaints

on the above assessment has passed.

Value Tax Purpose Full Value Estimate Value Exemption Exemption Tax Purpose Full Value Estimate

PROPERTY TAXES <u>Taxing Purpose</u>	Total Tax Levy	% Change From <u>Prior Year</u>	Taxable Assessed Value or Units	Rates per \$1000 or per Unit	Tax Amount
County Tax - 2014	1,022,579	5.0	26,900.00	13.406789	360.64
Medicaid	600,078	-2.0	26,900.00	7.867488	211.64
Town Tax - 2014	414,872	36.5	26,900.00	5.419489	145.78
West Valley Fire TOTAL	167,093	0.0	26,900.00	2.094571	56.34
Ashford Light TOTAL	2,311	0.0	13,450.00	.560332	7.54
If 65 or over, and this is your primar	v residence, vou may be				

eligible for a Sr. Citizen exemption. You must apply by 3/1. For more information, call your assessor at 716/942-6016 Town Clerk/Tax Collector Office has been moved to the Front of the building. Please use front door.

Property description(s): 62 05 06

rioperty desemption(s). 62	00 00				
PENALTY SCHEDULE	Penalty/Interest	Amount	Total Due	TOTAL TAVECDIE	¢701 0 <i>4</i>
Due By: 01/31/2014	0.00	781.94	781.94	TOTAL TAXES DUE	\$781.94
02/28/2014	7.82	781.94	789.76		
03/31/2014	15 64	781 94	797 58		

Apply For Third Party Notification By: 11/30/2014

CHECK BOX [] AND RETURN ENTIRE BILL FOR RECEIPT

Bill No. 000723 2014 TOWN & COUNTY TAXES 042200 28.002-1-6.1 RECEIVER'S STUB Ashford Town of: 781.94 Bank Code Pay By: 01/31/2014 0.00 781.94 School: West Valley Central 02/28/2014 7.82 781.94 789.76 Property Address: 9378 Us Rte 219 TOTAL TAXES DUE 03/31/2014 15.64 781.94 797.58 \$781.94

Kozlowski Anthony A 73 Pleasant Ave Lancaster, NY 14086-2210



* For Fiscal Year 01/01/2014 to 12/31/2014

* Warrant Date 12/11/2013

Bill No. Sequence No. Page No.

31.07

000724

639 1 of 1

MAKE CHECKS PAYABLE TO:

Patricia R Dashnaw, Tax Coll

PO Box 306 West Valley, NY 14171

716-942-6016 ext 8

TO PAY IN PERSON

Ashford Community Center 9377 Route 240 West Valley Jan Tu/Th 8-5 W 5-7 Sat 9-11 Feb Tu 8-2 Th 12-5

Mar Tu 8-2 Th 12-5

Kramer Edward W Jr Kramer Sally A 6542 Boberg Rd West Valley, NY 14171

SWIS S/B/L ADDRESS & LEGAL DESCRIPTION & CK DIGIT

10.004-1-17 042200 Address: 6542 Boberg Rd

Town of: Ashford

Griffith Institute School:

NYS Tax & Finance School District Code:

240 - Rural res Roll Sect. 1 Parcel Acreage:

61.700

62.00

99.516

Account No. 0330

Bank Code

Estimated State Aid:

CNTY 19,991,024

TOWN 144,476

PROPERTY TAXPAYER'S BILL OF RIGHTS

The Total Assessed Value of this property is:

The Uniform Percentage of Value used to establish assessments in your municipality was:

The assessor estimates the Full Market Value of this property as of July 1, 2012 was:

If you feel your assessment is too high, you have the right to seek a reduction in the future. For further information, please talk to your assessor or go to www.cattco.org/real_property. Please note that the period for filing complaints

on the above assessment has passed.

Value Tax Purpose Full Value Estimate Value Exemption Exemption Tax Purpose Full Value Estimate 6,016 COUNTY/TOWN Wvet C/t 9,703

PROPERTY TAXES	<u>S</u>		% Change From	Taxable Assessed Value or Units	Rates per \$1000					
Taxing Purpose		Total Tax Levy	Prior Year		or per Unit	Tax Amount				
County Tax - 2014		1,022,579	5.0	55,684.00	13.406789	746.54				
Medicaid		600,078	-2.0	55,684.00	7.867488	438.09				
Town Tax - 2014		414,872	36.5	55,684.00	5.419489	301.78				
West Valley Fire	TOTAL	167,093	0.0	61,700.00	2.094571	129.24				
If 65 or over, and this is your primary residence, you may be										
eligible for a Sr. Citiz	eligible for a Sr. Citizen exemption. You must apply by 3/1.									

For more information, call your assessor at 716/942-6016 Town Clerk/Tax Collector Office has been moved to the Front of the building. Please use front door.

Property description(s): 68 06 06

PENALTY SCHEDULE	Penalty/Interest	<u>Amount</u>	<u> 1 otal Due</u>
Due By: 01/31/2014	0.00	1,615.65	1,615.65
02/28/2014	16.16	1,615.65	1,631.81
03/31/2014	32.31	1,615.65	1,647.96

TOTAL TAXES DUE

\$1,615.65

000724

10.004-1-17

Apply For Third Party Notification By: 11/30/2014

CHECK BOX [] AND RETURN ENTIRE BILL FOR RECEIPT

2014 TOWN & COUNTY TAXES RECEIVER'S STUB

Pay By: 01/31/2014 0.00 1.615.65 1.615.65 02/28/2014 16.16 1,615.65 1,631.81 03/31/2014 1,615.65 1,647.96 32.31

Bank Code

042200

Bill No.

TOTAL TAXES DUE \$1,615.65

Kramer Edward W Jr Kramer Sally A 6542 Boberg Rd West Valley, NY 14171

Town of:

School:

Property Address:

Ashford

Griffith Institute

6542 Boberg Rd



* For Fiscal Year 01/01/2014 to 12/31/2014

* Warrant Date 12/11/2013

Bill No. Sequence No.

000725

640

Page No. 1 of 1

MAKE CHECKS PAYABLE TO:

Patricia R Dashnaw, Tax Coll PO Box 306

West Valley, NY 14171

716-942-6016 ext 8

TO PAY IN PERSON

Ashford Community Center 9377 Route 240 West Valley Jan Tu/Th 8-5 W 5-7 Sat 9-11

Feb Tu 8-2 Th 12-5 Mar Tu 8-2 Th 12-5

Kramer Richard C Kramer Naomi B 5651 Cole Rd West Valley, NY 14171 SWIS S/B/L ADDRESS & LEGAL DESCRIPTION & CK DIGIT

11.003-1-19.1 042200 Address: 5651 Cole Rd Town of: Ashford Griffith Institute School:

NYS Tax & Finance School District Code:

125,800

210 - 1 Family Res Roll Sect. 1 Parcel Acreage: 6.85

Account No.

Bank Code

CNTY 19,991,024 **Estimated State Aid:**

TOWN 144,476

PROPERTY TAXPAYER'S BILL OF RIGHTS The Total Assessed Value of this property is:

The Uniform Percentage of Value used to establish assessments in your municipality was: 62.00 The assessor estimates the Full Market Value of this property as of July 1, 2012 was: 202,903

If you feel your assessment is too high, you have the right to seek a reduction in the future. For further information, please talk to your assessor or go to www.cattco.org/real_property. Please note that the period for filing complaints on the above assessment has passed.

Value Tax Purpose Full Value Estimate Value Exemption Exemption Tax Purpose Full Value Estimate

PROPERTY TAXES		% Change From	Taxable Assessed Value or Units	Rates per \$1000				
Taxing Purpose	Total Tax Levy	Prior Year		or per Unit	Tax Amount			
County Tax - 2014	1,022,579	5.0	125,800.00	13.406789	1,686.57			
Medicaid	600,078	-2.0	125,800.00	7.867488	989.73			
Town Tax - 2014	414,872	36.5	125,800.00	5.419489	681.77			
West Valley Fire TOTA	AL 167,093	0.0	125,800.00	2.094571	263.50			
If 65 or over, and this is your primary residence, you may be								
eligible for a Sr. Citizen ever	nntion You must annly by 3/1							

eligible for a Sr. Citizen exemption. You must apply by 3/1. For more information, call your assessor at 716/942-6016 Town Clerk/Tax Collector Office has been moved to the Front of the building. Please use front door.

Property description(s): 53 06 06 97 BOR

PENALTI SCHEDULE	r enaity/interest	Amount	Total Due	TOTAL TAYED DIE
Due By: 01/31/2014	0.00	3,621.57	3,621.57	TOTAL TAXES DUE
02/28/2014	36.22	3,621.57	3,657.79	
03/31/2014	72.43	3,621.57	3,694.00	

\$3,621.57

Apply For Third Party Notification By: 11/30/2014

CHECK BOX [] AND RETURN ENTIRE BILL FOR RECEIPT

Bill No. 000725 2014 TOWN & COUNTY TAXES 042200 11.003-1-19.1 RECEIVER'S STUB Ashford Town of: Pay By: 01/31/2014 **Bank Code** 0.00 3.621.57 3,621.57 School: Griffith Institute 02/28/2014 36.22 3,621.57 3,657.79 Property Address: TOTAL TAXES DUE 5651 Cole Rd 03/31/2014 72.43 3,694.00 3.621.57 \$3,621.57

Kramer Richard C Kramer Naomi B 5651 Cole Rd West Valley, NY 14171



* For Fiscal Year 01/01/2014 to 12/31/2014

* Warrant Date 12/11/2013

Bill No. Sequence No.

000727

Page No. 1 of 1

641

MAKE CHECKS PAYABLE TO:

Patricia R Dashnaw, Tax Coll PO Box 306

West Valley, NY 14171 716-942-6016 ext 8

TO PAY IN PERSON

Ashford Community Center 9377 Route 240 West Valley Jan Tu/Th 8-5 W 5-7 Sat 9-11 Feb Tu 8-2 Th 12-5 Mar Tu 8-2 Th 12-5

Krause Gregory S 12759 Pratham Rd East Concord, NY 14055

SWIS S/B/L ADDRESS & LEGAL DESCRIPTION & CK DIGIT

29.002-1-1.1 042200 Address: Felton Hill Rd Town of: Ashford

West Valley Central School:

NYS Tax & Finance School District Code:

7,200

62.00

11.613

314 - Rural vac<10 Roll Sect. 1

3.04

Parcel Acreage:

Account No.

Bank Code

Estimated State Aid:

CNTY 19,991,024

TOWN 144,476

PROPERTY TAXPAYER'S BILL OF RIGHTS

The Total Assessed Value of this property is:

The Uniform Percentage of Value used to establish assessments in your municipality was: The assessor estimates the Full Market Value of this property as of July 1, 2012 was:

If you feel your assessment is too high, you have the right to seek a reduction in the future. For further information, please talk to your assessor or go to www.cattco.org/real_property. Please note that the period for filing complaints on the above assessment has passed.

Exemption	Value	Tax Purpose	Full Value Estimate	Exemption	Value	Tax Purpose	Full Value Estimate
Exchiption	v aruc	Tux Turpose	I dii value Estillate	Excliption	v aruc	Tax Turpose	Tull value Estillate

PROPERTY TAXES		% Change From	Taxable Assessed Value or Units	Rates per \$1000			
Taxing Purpose	Total Tax Levy	Prior Year		or per Unit	Tax Amount		
County Tax - 2014	1,022,579	5.0	7,200.00	13.406789	96.53		
Medicaid	600,078	-2.0	7,200.00	7.867488	56.65		
Town Tax - 2014	414,872	36.5	7,200.00	5.419489	39.02		
West Valley Fire TO	TAL 167,093	0.0	7,200.00	2.094571	15.08		
If 65 or over, and this is yo	our primary residence, you may be						
eligible for a Sr. Citizen ex	emption. You must apply by 3/1.						
For more information, call your assessor at 716/942-6016							
Town Clerk/Tax Collector	Office has been moved to the						

Property description(s): 14 05 06

Front of the building. Please use front door.

Penaity/Interest	Amount	<u> 1 otai Due</u>
0.00	207.28	207.28
2.07	207.28	209.35
4.15	207.28	211.43
	0.00 2.07	0.00 207.28 2.07 207.28

TOTAL TAXES DUE

\$207.28

Apply For Third Party Notification By: 11/30/2014

CHECK BOX [] AND RETURN ENTIRE BILL FOR RECEIPT

Bill No. 2014 TOWN & COUNTY TAXES 000727 042200 29.002-1-1.1 RECEIVER'S STUB Ashford Town of: 207.28 Bank Code Pay By: 01/31/2014 0.00 207.28 School: West Valley Central 02/28/2014 2.07 207.28 209.35 Property Address: Felton Hill Rd TOTAL TAXES DUE 03/31/2014 207.28 211.43 4.15 \$207.28

Krause Gregory S 12759 Pratham Rd East Concord, NY 14055



* For Fiscal Year 01/01/2014 to 12/31/2014

* Warrant Date 12/11/2013

Bill No. Sequence No.

26.76

000728 642

Page No.

642 1 of 1

MAKE CHECKS PAYABLE TO:

Patricia R Dashnaw, Tax Coll

PO Box 306 West Valley, NY 14171

716-942-6016 ext 8

TO PAY IN PERSON

Ashford Community Center 9377 Route 240 West Valley Jan Tu/Th 8-5 W 5-7 Sat 9-11 Feb Tu 8-2 Th 12-5

Mar Tu 8-2 Th 12-5

Krause Gregory S 12759 Pratham Rd East Concord, NY 14055

SWIS S/B/L ADDRESS & LEGAL DESCRIPTION & CK DIGIT

042200 29.002-1-1.2

Address: 5345 Felton Hill Rd

Town of: Ashford

School: West Valley Central

NYS Tax & Finance School District Code:

50,000

62.00

80.645

240 - Rural res Roll Sect. 1

Parcel Acreage: Account No. 0937

Bank Code

Estimated State Aid:

CNTY 19,991,024

TOWN 144,476

PROPERTY TAXPAYER'S BILL OF RIGHTS

The Total Assessed Value of this property is:

The **Uniform Percentage of Value** used to establish assessments in your municipality was: The assessor estimates the **Full Market Value** of this property **as of July 1, 2012 was:**

If you feel your assessment is too high, you have the right to seek a reduction in the future. For further information, please talk to your assessor or go to www.cattco.org/real_property. Please note that the period for filing complaints on the charge agreement has pessed

on the above assessment has passed.

Exemption	Value	Tax Purpose	Full Value Estimate	Exemption	Value	Tax Purpose	Full Value Estimate
Exchiption	v aruc	Tux Turpose	I dii value Estillate	Excliption	v aruc	Tax Turpose	Tull value Estillate

PROPERTY TAXES Taxing Purpose	<u>S</u>	Total Tax Levy	% Change From <u>Prior Year</u>	Taxable Assessed Value or Units	Rates per \$1000 or per Unit	Tax Amount	
County Tax - 2014		1,022,579	5.0	50,000.00	13.406789	670.34	
Medicaid		600,078	-2.0	50,000.00	7.867488	393.37	
Town Tax - 2014		414,872	36.5	50,000.00	5.419489	270.97	
West Valley Fire	TOTAL	167,093	0.0	50,000.00	2.094571	104.73	
If 65 or over, and this	is your prima	ary residence, you may be					
eligible for a Sr. Citiz	en exemption	. You must apply by 3/1.					
For more information, call your assessor at 716/942-6016							
Town Clerk/Tax Colle	ector Office h	as been moved to the					

Property description(s): 14 05 06

Front of the building. Please use front door.

PENALTY SCHEDULE	Penalty/Interest	Amount	Total Due
Due By: 01/31/2014	0.00	1,439.41	1,439.41
02/28/2014	14.39	1,439.41	1,453.80
03/31/2014	28.79	1.439.41	1,468,20

TOTAL TAXES DUE

\$1,439.41

Apply For Third Party Notification By: 11/30/2014

Taxes paid by _____CA CH

CHECK BOX [] AND RETURN ENTIRE BILL FOR RECEIPT

Bill No. 000728 2014 TOWN & COUNTY TAXES 042200 29.002-1-1.2 RECEIVER'S STUB Ashford Town of: Pay By: 01/31/2014 **Bank Code** 0.00 1,439,41 1,439,41 School: West Valley Central 02/28/2014 14.39 1,439.41 1,453.80 Property Address: 5345 Felton Hill Rd TOTAL TAXES DUE 03/31/2014 28.79 1,439.41 1,468.20 \$1,439.41

Krause Gregory S 12759 Pratham Rd East Concord, NY 14055



* For Fiscal Year 01/01/2014 to 12/31/2014

* Warrant Date 12/11/2013

Bill No. Sequence No.

000731 643

Page No.

1 of 1

MAKE CHECKS PAYABLE TO:

Patricia R Dashnaw, Tax Coll PO Box 306

West Valley, NY 14171

716-942-6016 ext 8

TO PAY IN PERSON

Ashford Community Center 9377 Route 240 West Valley Jan Tu/Th 8-5 W 5-7 Sat 9-11 Feb Tu 8-2 Th 12-5 Mar Tu 8-2 Th 12-5

Krawczyk Justine Ann Krawczyk Leonard 27 Tudor Ct Getzville, NY 14068

SWIS S/B/L ADDRESS & LEGAL DESCRIPTION & CK DIGIT

29.001-2-20 042200 Address: Town Line Rd Town of: Ashford

West Valley Central School:

NYS Tax & Finance School District Code:

26,500

62.00

42,742

260 - Seasonal res Roll Sect. 1 **Parcel Dimensions:** 145.00 X 117.00

Account No.

Bank Code

Estimated State Aid:

CNTY 19,991,024

TOWN 144,476

PROPERTY TAXPAYER'S BILL OF RIGHTS The Total Assessed Value of this property is:

The Uniform Percentage of Value used to establish assessments in your municipality was: The assessor estimates the Full Market Value of this property as of July 1, 2012 was:

If you feel your assessment is too high, you have the right to seek a reduction in the future. For further information, please talk to your assessor or go to www.cattco.org/real_property. Please note that the period for filing complaints

on the above assessment has passed.

Exemption	<u>Value</u>	Tax Purpose	Full Value Estimate	Exemption	Value	Tax Purpose	Full Value Estimate
------------------	--------------	-------------	---------------------	------------------	-------	-------------	---------------------

PROPERTY TAXES Taxing Purpose	Total Tax Levy	% Change From <u>Prior Year</u>	Taxable Assessed Value or Units	Rates per \$1000 or per Unit	Tax Amount
County Tax - 2014	1,022,579	5.0	26,500.00	13.406789	355.28
Medicaid	600,078	-2.0	26,500.00	7.867488	208.49
Town Tax - 2014	414,872	36.5	26,500.00	5.419489	143.62
West Valley Fire TO	OTAL 167,093	0.0	26,500.00	2.094571	55.51
If 65 or over, and this is ye	our primary residence, you may be				
eligible for a Sr. Citizen ex	xemption. You must apply by 3/1.				
For more information, call your assessor at 716/942-6016					
Town Clerk/Tax Collector Office has been moved to the					
Front of the building. Plea	se use front door.				

Property description(s): 29 05 06

PENALTY SCHEDULE	Penaity/Interest	Amount	<u> 1 otal Due</u>	TOTAL TAVECDIE
Due By: 01/31/2014	0.00	762.90	762.90	TOTAL TAXES DUE
02/28/2014	7.63	762.90	770.53	
03/31/2014	15.26	762.90	778.16	

\$762.90

Apply For Third Party Notification By: 11/30/2014

CHECK BOX [] AND RETURN ENTIRE BILL FOR RECEIPT

Bill No. 000731 2014 TOWN & COUNTY TAXES 042200 RECEIVER'S STUB 29.001-2-20 Ashford Town of: 762.90 Bank Code Pay By: 01/31/2014 0.00 762.90 School: West Valley Central 02/28/2014 7.63 762.90 770.53 Property Address: Town Line Rd TOTAL TAXES DUE 03/31/2014 762.90 778.16 15.26 \$762.90

Krawczyk Justine Ann Krawczyk Leonard 27 Tudor Ct Getzville, NY 14068



* For Fiscal Year 01/01/2014 to 12/31/2014

* Warrant Date 12/11/2013

Bill No. Sequence No.

000732

Page No.

644 1 of 1

MAKE CHECKS PAYABLE TO:

Patricia R Dashnaw, Tax Coll PO Box 306

716-942-6016 ext 8

West Valley, NY 14171

TO PAY IN PERSON

Ashford Community Center 9377 Route 240 West Valley Jan Tu/Th 8-5 W 5-7 Sat 9-11

Feb Tu 8-2 Th 12-5 Mar Tu 8-2 Th 12-5

Krawczyk Justine Ann Krawczyk Leonard 27 Tudor Ct Getzville, NY 14068

SWIS S/B/L ADDRESS & LEGAL DESCRIPTION & CK DIGIT

29.001-2-21.2 042200 Address: Town Line Rd Town of: Ashford

West Valley Central School:

NYS Tax & Finance School District Code:

322 - Rural vac>10 Roll Sect. 1 Parcel Acreage: 12.50

Account No. 1090

Bank Code

CNTY 19,991,024 **Estimated State Aid:**

10,000

62.00

16,129

TOWN 144,476

PROPERTY TAXPAYER'S BILL OF RIGHTS

The Total Assessed Value of this property is:

The Uniform Percentage of Value used to establish assessments in your municipality was: The assessor estimates the Full Market Value of this property as of July 1, 2012 was:

If you feel your assessment is too high, you have the right to seek a reduction in the future. For further information, please talk to your assessor or go to www.cattco.org/real_property. Please note that the period for filing complaints

on the above assessment has passed.

For more information, call your assessor at 716/942-6016 Town Clerk/Tax Collector Office has been moved to the

Value Tax Purpose Full Value Estimate Value Exemption Exemption Tax Purpose Full Value Estimate

PROPERTY TAXES	<u>S</u>		% Change From	Taxable Assessed Value or Units	Rates per \$1000	
Taxing Purpose		Total Tax Levy	Prior Year		or per Unit	Tax Amount
County Tax - 2014		1,022,579	5.0	10,000.00	13.406789	134.07
Medicaid		600,078	-2.0	10,000.00	7.867488	78.67
Town Tax - 2014		414,872	36.5	10,000.00	5.419489	54.19
West Valley Fire	TOTAL	167,093	0.0	10,000.00	2.094571	20.95
If 65 or over, and this is your primary residence, you may be						
eligible for a Sr. Citizen exemption. You must apply by 3/1.						

Property description(s): 29 05 06

Front of the building. Please use front door.

PENALTY SCHEDULE	Penaity/Interest	<u>Amount</u>	Total Due	
Due By: 01/31/2014	0.00	287.88	287.88	
02/28/2014	2.88	287.88	290.76	
03/31/2014	5.76	287.88	293.64	

TOTAL TAXES DUE

\$287.88

Apply For Third Party Notification By: 11/30/2014

CHECK BOX [] AND RETURN ENTIRE BILL FOR RECEIPT

Bill No. 000732 2014 TOWN & COUNTY TAXES 042200 29.001-2-21.2 RECEIVER'S STUB Ashford Town of: Pay By: 01/31/2014 **Bank Code** 0.00 287.88 287.88 School: West Valley Central 02/28/2014 2.88 287.88 290.76 Property Address: Town Line Rd TOTAL TAXES DUE 03/31/2014 5.76 287.88 293.64 \$287.88

Krawczyk Justine Ann Krawczyk Leonard 27 Tudor Ct Getzville, NY 14068



* For Fiscal Year 01/01/2014 to 12/31/2014

* Warrant Date 12/11/2013

Bill No. Sequence No.

000733 645 1 of 1

Page No.

MAKE CHECKS PAYABLE TO:

Patricia R Dashnaw, Tax Coll PO Box 306

West Valley, NY 14171

716-942-6016 ext 8

TO PAY IN PERSON

Ashford Community Center 9377 Route 240 West Valley Jan Tu/Th 8-5 W 5-7 Sat 9-11

Feb Tu 8-2 Th 12-5 Mar Tu 8-2 Th 12-5

Krawczyk Justine Ann Krawczyk Leonard 27 Tudor Ct Getzville, NY 14068

SWIS S/B/L ADDRESS & LEGAL DESCRIPTION & CK DIGIT

29.001-2-21.3 042200

Address: Ashford Hollow Rd

Town of: Ashford

West Valley Central School:

NYS Tax & Finance School District Code:

322 - Rural vac>10 Roll Sect. 1

65.70

Parcel Acreage: Account No.

Bank Code

CNTY 19,991,024 **Estimated State Aid:**

29,400

62.00

47,419

TOWN 144,476

PROPERTY TAXPAYER'S BILL OF RIGHTS The Total Assessed Value of this property is:

The Uniform Percentage of Value used to establish assessments in your municipality was: The assessor estimates the Full Market Value of this property as of July 1, 2012 was:

If you feel your assessment is too high, you have the right to seek a reduction in the future. For further information, please talk to your assessor or go to www.cattco.org/real_property. Please note that the period for filing complaints

on the above assessment has passed.

Value Tax Purpose Full Value Estimate Value Exemption Exemption Tax Purpose Full Value Estimate

PROPERTY TAXES Taxing Purpose	Total Tax Levy	% Change From <u>Prior Year</u>	Taxable Assessed Value or Units	Rates per \$1000 or per Unit	Tax Amount		
County Tax - 2014	1,022,579	5.0	29,400.00	13.406789	394.16		
Medicaid	600,078	-2.0	29,400.00	7.867488	231.30		
Town Tax - 2014	414,872	36.5	29,400.00	5.419489	159.33		
West Valley Fire TOTAL	167,093	0.0	29,400.00	2.094571	61.58		
If 65 or over, and this is your primar	y residence, you may be						
eligible for a Sr. Citizen exemption. You must apply by 3/1.							

Front of the building. Please use front door.

For more information, call your assessor at 716/942-6016 Town Clerk/Tax Collector Office has been moved to the

Property description(s): 29 05 06

PENALTY SCHEDULE	Penalty/Interest	Amount	Total Due
Due By: 01/31/2014	0.00	846.37	846.37
02/28/2014	8.46	846.37	854.83
03/31/2014	16.93	846.37	863.30

TOTAL TAXES DUE

\$846.37

Apply For Third Party Notification By: 11/30/2014

West Valley Central

Ashford Hollow Rd

CHECK BOX [] AND RETURN ENTIRE BILL FOR RECEIPT

2014 TOWN & COUNTY TAXES RECEIVER'S STUB Ashford Town of:

Pay By: 01/31/2014 0.00 02/28/2014 8.46

16.93

03/31/2014

846.37 846.37 846.37

Bill No. 042200 29.001-2-21.3

Bank Code

846.37 854.83

863.30

TOTAL TAXES DUE \$846.37

000733

Krawczyk Justine Ann Krawczyk Leonard 27 Tudor Ct Getzville, NY 14068

School:



* For Fiscal Year 01/01/2014 to 12/31/2014

* Warrant Date 12/11/2013

Bill No. Sequence No.

5.00

000735

Page No.

646 1 of 1

MAKE CHECKS PAYABLE TO:

Patricia R Dashnaw, Tax Coll PO Box 306

West Valley, NY 14171

716-942-6016 ext 8

TO PAY IN PERSON

Ashford Community Center 9377 Route 240 West Valley Jan Tu/Th 8-5 W 5-7 Sat 9-11 Feb Tu 8-2 Th 12-5

Mar Tu 8-2 Th 12-5

Kravski Rose A 37 Wendover Ave Buffalo, NY 14223

SWIS S/B/L ADDRESS & LEGAL DESCRIPTION & CK DIGIT

19.001-2-16 042200

Address: Us Rte 219 (Off)

Town of: Ashford

School: West Valley Central

NYS Tax & Finance School District Code:

16,400

62.00

26,452

260 - Seasonal res Roll Sect. 1

Parcel Acreage:

Account No.

Estimated State Aid:

Bank Code

CNTY 19,991,024

TOWN 144,476

PROPERTY TAXPAYER'S BILL OF RIGHTS

The Total Assessed Value of this property is:

The Uniform Percentage of Value used to establish assessments in your municipality was:

The assessor estimates the Full Market Value of this property as of July 1, 2012 was:

If you feel your assessment is too high, you have the right to seek a reduction in the future. For further information, please talk to your assessor or go to www.cattco.org/real_property. Please note that the period for filing complaints on the above assessment has passed.

Value Tax Purpose Full Value Estimate Value Exemption Exemption Tax Purpose Full Value Estimate

PROPERTY TAXES		% Change From	Taxable Assessed Value or Units	Rates per \$1000		
Taxing Purpose	Total Tax Levy	Prior Year		or per Unit	Tax Amount	
County Tax - 2014	1,022,579	5.0	16,400.00	13.406789	219.87	
Medicaid	600,078	-2.0	16,400.00	7.867488	129.03	
Town Tax - 2014	414,872	36.5	16,400.00	5.419489	88.88	
West Valley Fire TOTAL	167,093	0.0	16,400.00	2.094571	34.35	
If 65 or over, and this is your primary residence, you may be						
1: 11.1 6 6 61.2	37 . 1 1 0/1					

eligible for a Sr. Citizen exemption. You must apply by 3/1. For more information, call your assessor at 716/942-6016 Town Clerk/Tax Collector Office has been moved to the Front of the building. Please use front door.

Property description(s): 10 06 07 NRF

PENALTY SCHEDULE	Penalty/Interest	<u>Amount</u>	Total Due
Due By: 01/31/2014	0.00	472.13	472.13
02/28/2014	4.72	472.13	476.85
03/31/2014	9.44	472.13	481.57

TOTAL TAXES DUE

\$472.13

Apply For Third Party Notification By: 11/30/2014

West Valley Central

Us Rte 219 (Off)

CHECK BOX [] AND RETURN ENTIRE BILL FOR RECEIPT

2014 TOWN & COUNTY TAXES RECEIVER'S STUB Ashford Town of:

Pay By: 01/31/2014 0.00

02/28/2014

03/31/2014

472.13 4.72 472.13 9.44 472.13

Bill No.

472.13

476.85

481.57

000735 042200 19.001-2-16

Bank Code

TOTAL TAXES DUE

\$472.13

Krayski Rose A 37 Wendover Ave Buffalo, NY 14223

Property Address:

School:



* For Fiscal Year 01/01/2014 to 12/31/2014

* Warrant Date 12/11/2013

Bill No. Sequence No.

000737

Page No. 1 of 1

647

MAKE CHECKS PAYABLE TO:

Patricia R Dashnaw, Tax Coll PO Box 306

West Valley, NY 14171

716-942-6016 ext 8

TO PAY IN PERSON

Ashford Community Center 9377 Route 240 West Valley Jan Tu/Th 8-5 W 5-7 Sat 9-11

Feb Tu 8-2 Th 12-5 Mar Tu 8-2 Th 12-5

Kruse Harry Kruse Carol F 9356 Nys Rte 240

West Valley, NY 14171-0142

SWIS S/B/L ADDRESS & LEGAL DESCRIPTION & CK DIGIT

29.011-2-49 042200

Address: 9356 Nys Rte 240

Town of: Ashford

School: West Valley Central

NYS Tax & Finance School District Code:

210 - 1 Family Res Roll Sect. 1

Account No.

40.00 X 230.00

Parcel Dimensions:

Bank Code

CNTY 19,991,024 **Estimated State Aid:**

38.500

62.00

TOWN 144,476

PROPERTY TAXPAYER'S BILL OF RIGHTS

The Total Assessed Value of this property is:

The Uniform Percentage of Value used to establish assessments in your municipality was: The assessor estimates the Full Market Value of this property as of July 1, 2012 was:

62,097 If you feel your assessment is too high, you have the right to seek a reduction in the future. For further information, please talk to your assessor or go to www.cattco.org/real_property. Please note that the period for filing complaints

on the above assessment has passed.

Value Tax Purpose Full Value Estimate Value Exemption Exemption Tax Purpose Full Value Estimate 5,775 COUNTY/TOWN Wvet C/t 9,315

PROPERTY TAXE	<u>S</u>		% Change From	Taxable Assessed Value or Units	Rates per \$1000	
Taxing Purpose		Total Tax Levy	Prior Year		or per Unit	Tax Amount
County Tax - 2014		1,022,579	5.0	32,725.00	13.406789	438.74
Medicaid		600,078	-2.0	32,725.00	7.867488	257.46
Town Tax - 2014		414,872	36.5	32,725.00	5.419489	177.35
West Valley Fire	TOTAL	167,093	0.0	38,500.00	2.094571	80.64
West Valley Light	TOTAL	9,239	0.0	38,500.00	.743235	28.61
If 65 or over and this	s is vour nrima	ry residence, you may be				

If 65 or over, and this is your primary residence, you may be eligible for a Sr. Citizen exemption. You must apply by 3/1. For more information, call your assessor at 716/942-6016 Town Clerk/Tax Collector Office has been moved to the Front of the building. Please use front door.

Property description(s): 14 05 06

PENALTY SCHEDULE	Penalty/Interest	Amount	Total Due	TOTAL TAVECDIE
Due By: 01/31/2014	0.00	982.80	982.80	TOTAL TAXES DUE
02/28/2014	9.83	982.80	992.63	
03/31/2014	19.66	982.80	1,002.46	

\$982.80

Apply For Third Party Notification By: 11/30/2014

West Valley Central

9356 Nys Rte 240

CHECK BOX [] AND RETURN ENTIRE BILL FOR RECEIPT

2014 TOWN & COUNTY TAXES RECEIVER'S STUB Ashford Town of:

Pay By: 01/31/2014 0.00 982.80 982.80 02/28/2014 9.83 982.80 992.63 19.66 03/31/2014 982.80 1,002.46

TOTAL TAXES DUE

Bill No.

042200

Bank Code

\$982.80

000737

29.011-2-49

Kruse Harry Kruse Carol F 9356 Nys Rte 240 West Valley, NY 14171-0142

School:



* For Fiscal Year 01/01/2014 to 12/31/2014

* Warrant Date 12/11/2013

Bill No. Sequence No.

000738

648 Page No. 1 of 1

MAKE CHECKS PAYABLE TO:

Patricia R Dashnaw, Tax Coll PO Box 306

West Valley, NY 14171

716-942-6016 ext 8

TO PAY IN PERSON

Ashford Community Center 9377 Route 240 West Valley Jan Tu/Th 8-5 W 5-7 Sat 9-11 Feb Tu 8-2 Th 12-5

Mar Tu 8-2 Th 12-5

Kruse Stephen L Kruse Ann 9521 NYS Rte 240 West Valley, NY 14171

SWIS S/B/L ADDRESS & LEGAL DESCRIPTION & CK DIGIT

042200 29.007-1-38

Address: 9521 Nys Rte 240

Town of: Ashford

West Valley Central School:

NYS Tax & Finance School District Code:

40,000

62.00

64.516

210 - 1 Family Res Roll Sect. 1

Parcel Dimensions:

107.00 X 175.00

Account No.

Bank Code

Estimated State Aid:

CNTY 19,991,024

TOWN 144,476

PROPERTY TAXPAYER'S BILL OF RIGHTS

The Total Assessed Value of this property is:

The Uniform Percentage of Value used to establish assessments in your municipality was: The assessor estimates the Full Market Value of this property as of July 1, 2012 was:

If you feel your assessment is too high, you have the right to seek a reduction in the future. For further information, please talk to your assessor or go to www.cattco.org/real_property. Please note that the period for filing complaints on the above assessment has passed.

Value Tax Purpose Full Value Estimate Value Exemption Exemption Tax Purpose Full Value Estimate

PROPERTY TAXES Taxing Purpose	Total Tax Levy	% Change From <u>Prior Year</u>	Taxable Assessed Value or Units	Rates per \$1000 or per Unit	Tax Amount	
County Tax - 2014	1,022,579	5.0	40,000.00	13.406789	536.27	
Medicaid	600,078	-2.0	40,000.00	7.867488	314.70	
Town Tax - 2014	414,872	36.5	40,000.00	5.419489	216.78	
West Valley Fire TO	ΓAL 167,093	0.0	40,000.00	2.094571	83.78	
West Valley Light TO	ΓAL 9,239	0.0	40,000.00	.743235	29.73	
If 65 or over, and this is your primary residence, you may be						

eligible for a Sr. Citizen exemption. You must apply by 3/1. For more information, call your assessor at 716/942-6016 Town Clerk/Tax Collector Office has been moved to the Front of the building. Please use front door.

Property description(s): 22 05 06

PENALTY SCHEDULE	Penalty/Interest	Amount	Total Due	TOTAL TAXES DIE	¢1 101 37
Due By: 01/31/2014	0.00	1,181.26	1,181.26	TOTAL TAXES DUE	\$1,181.26
02/28/2014	11.81	1,181.26	1,193.07		
03/31/2014	23.63	1,181.26	1,204.89		

Apply For Third Party Notification By: 11/30/2014

CHECK BOX [] AND RETURN ENTIRE BILL FOR RECEIPT

		2014 TOWN	& COUNTY TA	AXES		Bill No.	000738
Town of:	Ashford	RECEIVE	R'S STUB			042200	29.007-1-38
School:	West Valley Central	Pay By: 01/31/2014	0.00	1,181.26	1,181.26	Bank Code	•
Property Address:	9521 Nys Rte 240	02/28/2014	11.81	1,181.26	1,193.07	TOTAL T	TAXES DUE
	Ž	03/31/2014	23.63	1,181.26	1,204.89		\$1,181.26

Kruse Stephen L Kruse Ann 9521 NYS Rte 240 West Valley, NY 14171



* For Fiscal Year 01/01/2014 to 12/31/2014

* Warrant Date 12/11/2013

Bill No. Sequence No.

11.35

000739 649

Page No.

1 of 1

MAKE CHECKS PAYABLE TO:

Patricia R Dashnaw, Tax Coll PO Box 306

West Valley, NY 14171

716-942-6016 ext 8

TO PAY IN PERSON

Ashford Community Center 9377 Route 240 West Valley Jan Tu/Th 8-5 W 5-7 Sat 9-11 Feb Tu 8-2 Th 12-5

Mar Tu 8-2 Th 12-5

Krzemien Jeremy 10708 Rock Springs Rd West Valley, NY 14171

SWIS S/B/L ADDRESS & LEGAL DESCRIPTION & CK DIGIT

10.004-1-76.1 042200

Address: 10708 Rock Springs Rd

Town of: Ashford

Griffith Institute School:

NYS Tax & Finance School District Code:

91,100

62.00

146,935

240 - Rural res Roll Sect. 1

Parcel Acreage:

Account No. 0959

Estimated State Aid:

Bank Code

CNTY 19,991,024

TOWN 144,476

PROPERTY TAXPAYER'S BILL OF RIGHTS

The Total Assessed Value of this property is:

For more information, call your assessor at 716/942-6016 Town Clerk/Tax Collector Office has been moved to the

The Uniform Percentage of Value used to establish assessments in your municipality was:

The assessor estimates the Full Market Value of this property as of July 1, 2012 was:

If you feel your assessment is too high, you have the right to seek a reduction in the future. For further information, please talk to your assessor or go to www.cattco.org/real_property. Please note that the period for filing complaints on the above assessment has passed.

Value Tax Purpose Full Value Estimate Value Exemption Exemption Tax Purpose Full Value Estimate

PROPERTY TAXES	<u>S</u>		% Change From	Taxable Assessed Value or Units	Rates per \$1000	
Taxing Purpose		Total Tax Levy	Prior Year		or per Unit	Tax Amount
County Tax - 2014		1,022,579	5.0	91,100.00	13.406789	1,221.36
Medicaid		600,078	-2.0	91,100.00	7.867488	716.73
Town Tax - 2014		414,872	36.5	91,100.00	5.419489	493.72
West Valley Fire	TOTAL	167,093	0.0	91,100.00	2.094571	190.82
If 65 or over, and this is your primary residence, you may be						
eligible for a Sr. Citizen exemption. You must apply by 3/1.						

Property description(s): 74 06 06

Front of the building. Please use front door.

renaity/interest	Amount	1 otal Due
0.00	2,622.63	2,622.63
26.23	2,622.63	2,648.86
52.45	2,622.63	2,675.08
	0.00 26.23	0.00 2,622.63 26.23 2,622.63

TOTAL TAXES DUE

\$2,622.63

Apply For Third Party Notification By: 11/30/2014

2,622.63

2,648.86

2,675.08

CHECK BOX [] AND RETURN ENTIRE BILL FOR RECEIPT

2014 TOWN & COUNTY TAXES RECEIVER'S STUB

Pay By: 01/31/2014 0.00

2,622,63 02/28/2014 26.23 2,622.63 03/31/2014 2,622.63 52.45

Bill No. 000739 042200 10.004-1-76.1

Bank Code

TOTAL TAXES DUE

\$2,622.63

Krzemien Jeremy 10708 Rock Springs Rd West Valley, NY 14171

Town of:

School:

Property Address:

Ashford

Griffith Institute

10708 Rock Springs Rd



* For Fiscal Year 01/01/2014 to 12/31/2014

* Warrant Date 12/11/2013

Bill No. Sequence No. Page No.

000741

1 of 1

650

MAKE CHECKS PAYABLE TO:

Patricia R Dashnaw, Tax Coll

PO Box 306

West Valley, NY 14171

716-942-6016 ext 8

TO PAY IN PERSON

Ashford Community Center 9377 Route 240 West Valley Jan Tu/Th 8-5 W 5-7 Sat 9-11

Feb Tu 8-2 Th 12-5 Mar Tu 8-2 Th 12-5

Kujawa Joseph F Kujawa Kathryn J 11101 Nys Rte 240 West Valley, NY 14171 SWIS S/B/L ADDRESS & LEGAL DESCRIPTION & CK DIGIT

042200 11.001-1-33.1

Address: 11101 Nys Rte 240

Town of: Ashford

Griffith Institute **School:**

NYS Tax & Finance School District Code:

147,200

62.00

240 - Rural res Roll Sect. 1 Parcel Acreage:

16.53

Account No. 0635

Bank Code

CNTY 19,991,024 **Estimated State Aid:**

TOWN 144,476

PROPERTY TAXPAYER'S BILL OF RIGHTS The Total Assessed Value of this property is:

The Uniform Percentage of Value used to establish assessments in your municipality was: The assessor estimates the Full Market Value of this property as of July 1, 2012 was:

237,419 If you feel your assessment is too high, you have the right to seek a reduction in the future. For further information,

please talk to your assessor or go to www.cattco.org/real_property. Please note that the period for filing complaints on the above assessment has passed.

Value Tax Purpose Full Value Estimate Value Exemption Exemption Tax Purpose Full Value Estimate

PROPERTY TAXES		% Change From Taxable Assessed Value or Units		Rates per \$1000		
Taxing Purpose	Total Tax Levy	Prior Year		or per Unit	Tax Amount	
County Tax - 2014	1,022,579	5.0	147,200.00	13.406789	1,973.48	
Medicaid	600,078	-2.0	147,200.00	7.867488	1,158.09	
Town Tax - 2014	414,872	36.5	147,200.00	5.419489	797.75	
West Valley Fire TOTAL	167,093	0.0	147,200.00	2.094571	308.32	
If 65 or over, and this is your primary residence, you may be						
eligible for a Sr. Citizen exemption	You must apply by 3/1					

eligible for a Sr. Citizen exemption. You must apply by 3/1. For more information, call your assessor at 716/942-6016 Town Clerk/Tax Collector Office has been moved to the Front of the building. Please use front door.

Property description(s): 65 06 06

PENALTY SCHEDULE	Penalty/Interest	Amount	Total Due	TOTAL TAVES DUE
Due By: 01/31/2014	0.00	4,237.64	4,237.64	TOTAL TAXES DUE
02/28/2014	42.38	4,237.64	4,280.02	
03/31/2014	84.75	4,237.64	4,322.39	

\$4,237.64

000741

\$4,237.64

Apply For Third Party Notification By: 11/30/2014

4,322.39

CHECK BOX [] AND RETURN ENTIRE BILL FOR RECEIPT

Bill No. 2014 TOWN & COUNTY TAXES 042200 11.001-1-33.1 RECEIVER'S STUB Ashford Town of: Pay By: 01/31/2014 **Bank Code** 0.00 4,237,64 4,237.64 School: Griffith Institute 02/28/2014 42.38 4,237.64 4,280.02 Property Address: 11101 Nys Rte 240 TOTAL TAXES DUE

03/31/2014

Kujawa Joseph F Kujawa Kathryn J 11101 Nvs Rte 240 West Valley, NY 14171



4.237.64

84.75

* For Fiscal Year 01/01/2014 to 12/31/2014

* Warrant Date 12/11/2013

Bill No. Sequence No.

000742

Page No.

651 1 of 1

MAKE CHECKS PAYABLE TO:

Patricia R Dashnaw, Tax Coll

PO Box 306

West Valley, NY 14171

716-942-6016 ext 8

TO PAY IN PERSON

Ashford Community Center 9377 Route 240 West Valley Jan Tu/Th 8-5 W 5-7 Sat 9-11

Feb Tu 8-2 Th 12-5 Mar Tu 8-2 Th 12-5

Kulczyk David B 6814 Peters Rd Springville, NY 14141 SWIS S/B/L ADDRESS & LEGAL DESCRIPTION & CK DIGIT

10.004-1-39.2 042200 Address: 6814 Peters Rd

Town of: Ashford Griffith Institute School:

NYS Tax & Finance School District Code:

210 - 1 Family Res Roll Sect. 1

Parcel Acreage: 1.20

Account No.

Bank Code

CNTY 19,991,024 **Estimated State Aid:** 52,600

62.00

84.839

TOWN 144,476

PROPERTY TAXPAYER'S BILL OF RIGHTS

The Total Assessed Value of this property is:

The Uniform Percentage of Value used to establish assessments in your municipality was: The assessor estimates the Full Market Value of this property as of July 1, 2012 was:

If you feel your assessment is too high, you have the right to seek a reduction in the future. For further information, please talk to your assessor or go to www.cattco.org/real_property. Please note that the period for filing complaints on the above assessment has passed.

For more information, call your assessor at 716/942-6016 Town Clerk/Tax Collector Office has been moved to the

Full Value Estimate Value Exemption <u>Value</u> <u>Tax Purpose</u> Exemption Tax Purpose Full Value Estimate Cvet C/t 12,400 COUNTY/TOWN 20,000

PROPERTY TAXES		% Change From	Taxable Assessed Value or Units	Rates per \$1000		
Taxing Purpose	Total Tax Levy	Prior Year		or per Unit	Tax Amount	
County Tax - 2014	1,022,579	5.0	40,200.00	13.406789	538.95	
Medicaid	600,078	-2.0	40,200.00	7.867488	316.27	
Town Tax - 2014	414,872	36.5	40,200.00	5.419489	217.86	
West Valley Fire TOTAL	167,093	0.0	52,600.00	2.094571	110.17	
If 65 or over, and this is your primary residence, you may be						
eligible for a Sr. Citizen exemption. You must apply by 3/1.						

Property description(s): 73/77 06 06

Front of the building. Please use front door.

PENALTY SCHEDULE	Penaity/Interest	<u>Amount</u>	Total Due
Due By: 01/31/2014	0.00	1,183.25	1,183.25
02/28/2014	11.83	1,183.25	1,195.08
03/31/2014	23.67	1,183.25	1,206.92

TOTAL TAXES DUE

\$1,183.25

Apply For Third Party Notification By: 11/30/2014

CHECK BOX [] AND RETURN ENTIRE BILL FOR RECEIPT

Bill No. 000742 2014 TOWN & COUNTY TAXES 042200 10.004-1-39.2 RECEIVER'S STUB Ashford Town of: Pay By: 01/31/2014 **Bank Code** 0.00 1.183.25 1.183.25 School: Griffith Institute 02/28/2014 11.83 1,183.25 1,195.08 Property Address: 6814 Peters Rd TOTAL TAXES DUE 03/31/2014 1,183.25 1,206.92 23.67 \$1,183.25

Kulczyk David B 6814 Peters Rd Springville, NY 14141



* For Fiscal Year 01/01/2014 to 12/31/2014

* Warrant Date 12/11/2013

Bill No. Sequence No.

000743 652

Page No. 1 of 1

MAKE CHECKS PAYABLE TO:

Patricia R Dashnaw, Tax Coll PO Box 306

West Valley, NY 14171

716-942-6016 ext 8

TO PAY IN PERSON

Ashford Community Center 9377 Route 240 West Valley Jan Tu/Th 8-5 W 5-7 Sat 9-11

Feb Tu 8-2 Th 12-5 Mar Tu 8-2 Th 12-5

Kupka Jay J Kupka Debbie L 10584 Edies Rd Springville, NY 14141 SWIS S/B/L ADDRESS & LEGAL DESCRIPTION & CK DIGIT

10.004-1-38.1 042200 Address: 10584 Edies Rd

Town of: Ashford Griffith Institute School:

NYS Tax & Finance School District Code:

110,600

178,387

62.00

240 - Rural res Roll Sect. 1

21.04

Parcel Acreage: Account No. 0185

Bank Code

Estimated State Aid:

CNTY 19,991,024

TOWN 144,476

PROPERTY TAXPAYER'S BILL OF RIGHTS

The Total Assessed Value of this property is:

The Uniform Percentage of Value used to establish assessments in your municipality was:

The assessor estimates the Full Market Value of this property as of July 1, 2012 was:

If you feel your assessment is too high, you have the right to seek a reduction in the future. For further information, please talk to your assessor or go to www.cattco.org/real_property. Please note that the period for filing complaints on the above assessment has passed.

Value Tax Purpose Full Value Estimate Value Exemption Exemption Tax Purpose Full Value Estimate

PROPERTY TAXES <u>Taxing Purpose</u>	Total Tax Levy	% Change From <u>Prior Year</u>	Taxable Assessed Value or Units	Rates per \$1000 or per Unit	Tax Amount	
County Tax - 2014	1,022,579	5.0	110,600.00	13.406789	1,482.79	
Medicaid	600,078	-2.0	110,600.00	7.867488	870.14	
Town Tax - 2014	414,872	36.5	110,600.00	5.419489	599.40	
West Valley Fire TOTAL	167,093	0.0	110,600.00	2.094571	231.66	
If 65 or over, and this is your primary residence, you may be						

eligible for a Sr. Citizen exemption. You must apply by 3/1. For more information, call your assessor at 716/942-6016 Town Clerk/Tax Collector Office has been moved to the Front of the building. Please use front door.

Property description(s): 73/77 06 06

Penalty/Interest	<u>Amount</u>	Total Due
0.00	3,183.99	3,183.99
31.84	3,183.99	3,215.83
63.68	3,183.99	3,247.67
	0.00 31.84	0.00 3,183.99 31.84 3,183.99

TOTAL TAXES DUE

\$3,183.99

Apply For Third Party Notification By: 11/30/2014

10584 Edies Rd

CHECK BOX [] AND RETURN ENTIRE BILL FOR RECEIPT

2014 TOWN & COUNTY TAXES RECEIVER'S STUB Ashford Town of: School: Griffith Institute

Pay By: 01/31/2014 0.00 3.183.99 3.183.99 02/28/2014 31.84 3,183.99 03/31/2014 3,183.99 63.68

3,215.83 3,247.67

Bill No.

Bank Code

TOTAL TAXES DUE \$3,183.99

042200 10.004-1-38.1

000743

Kupka Jay J Kupka Debbie L 10584 Edies Rd Springville, NY 14141



* For Fiscal Year 01/01/2014 to 12/31/2014

* Warrant Date 12/11/2013

Bill No. Sequence No.

000744

Page No.

653 1 of 1

MAKE CHECKS PAYABLE TO:

Patricia R Dashnaw, Tax Coll PO Box 306

West Valley, NY 14171

716-942-6016 ext 8

TO PAY IN PERSON

Ashford Community Center 9377 Route 240 West Valley Jan Tu/Th 8-5 W 5-7 Sat 9-11 Feb Tu 8-2 Th 12-5

Mar Tu 8-2 Th 12-5

Lacosse Steven 9692 Rte 219 West Valley, NY 14171

SWIS S/B/L ADDRESS & LEGAL DESCRIPTION & CK DIGIT

19.004-1-10 042200

Address: 9692 Us Rte 219

Town of: Ashford

West Valley Central School:

NYS Tax & Finance School District Code:

210 - 1 Family Res Roll Sect. 1

Parcel Dimensions: 93.00 X 173.00

48,700

62.00

78.548

Account No.

Bank Code

Estimated State Aid:

CNTY 19,991,024

TOWN 144,476

PROPERTY TAXPAYER'S BILL OF RIGHTS

The Total Assessed Value of this property is:

The Uniform Percentage of Value used to establish assessments in your municipality was:

The assessor estimates the Full Market Value of this property as of July 1, 2012 was:

If you feel your assessment is too high, you have the right to seek a reduction in the future. For further information, please talk to your assessor or go to www.cattco.org/real_property. Please note that the period for filing complaints on the above assessment has passed.

Value Tax Purpose Full Value Estimate Value Exemption Exemption Tax Purpose Full Value Estimate

PROPERTY TAXES Taxing Purpose	Total Tax Levy	% Change From Prior Year	Taxable Assessed Value or Units	Rates per \$1000 or per Unit	Tax Amount	
Turning Turpose		11101 1 0111		or per cine		
County Tax - 2014	1,022,579	5.0	48,700.00	13.406789	652.91	
Medicaid	600,078	-2.0	48,700.00	7.867488	383.15	
Town Tax - 2014	414,872	36.5	48,700.00	5.419489	263.93	
West Valley Fire TOTAL	167,093	0.0	48,700.00	2.094571	102.01	
If 65 or over, and this is your primary residence, you may be						
eligible for a Sr. Citizen exemption	n You must apply by 3/1					

eligible for a Sr. Citizen exemption. You must apply by 3/1. For more information, call your assessor at 716/942-6016 Town Clerk/Tax Collector Office has been moved to the Front of the building. Please use front door.

Property description(s): 63 05 06

PENALTY SCHEDULE	Penalty/Interest	Amount	Total Due	TOTAL TA
Due By: 01/31/2014	0.00	1,402.00	1,402.00	TOTAL TA
02/28/2014	14.02	1,402.00	1,416.02	
03/31/2014	28.04	1,402.00	1,430.04	

AXES DUE

\$1,402.00

000744

\$1,402.00

19.004-1-10

Apply For Third Party Notification By: 11/30/2014

CHECK BOX [] AND RETURN ENTIRE BILL FOR RECEIPT

2014 TOWN & COUNTY TAXES RECEIVER'S STUB

Pay By: 01/31/2014 0.00 1,402.00

1,402.00 02/28/2014 14.02 1,402.00 1,416.02 03/31/2014 28.04 1,402.00 1,430.04

Bank Code TOTAL TAXES DUE

Bill No.

042200

Lacosse Steven 9692 Rte 219 West Valley, NY 14171

Town of:

School:

Property Address:

Ashford

West Valley Central

9692 Us Rte 219



* For Fiscal Year 01/01/2014 to 12/31/2014

* Warrant Date 12/11/2013

Bill No. Sequence No.

000745 654 1 of 1

Page No.

MAKE CHECKS PAYABLE TO:

Patricia R Dashnaw, Tax Coll PO Box 306

West Valley, NY 14171

716-942-6016 ext 8

TO PAY IN PERSON

Ashford Community Center 9377 Route 240 West Valley Jan Tu/Th 8-5 W 5-7 Sat 9-11

Feb Tu 8-2 Th 12-5 Mar Tu 8-2 Th 12-5

Lacrego Darren A Lacrego Tracy 3643 Bowen Rd Lancaster, NY 14086 SWIS S/B/L ADDRESS & LEGAL DESCRIPTION & CK DIGIT

042200 11.001-1-24.2

Address: 11318 Beech Tree Rd

Town of: Ashford

School: Griffith Institute

NYS Tax & Finance School District Code:

240 - Rural res Roll Sect. 1

28.80

Parcel Acreage:

Account No. 1491

Bank Code

Estimated State Aid: CNTY 19,991,024

87,600

62.00

141.290

TOWN 144,476

PROPERTY TAXPAYER'S BILL OF RIGHTS

The Total Assessed Value of this property is:

Town Clerk/Tax Collector Office has been moved to the

Front of the building. Please use front door.

The **Uniform Percentage of Value** used to establish assessments in your municipality was: The assessor estimates the **Full Market Value** of this property **as of July 1, 2012 was:**

If you feel your assessment is too high, you have the right to seek a reduction in the future. For further information,

please talk to your assessment is too high, you have the right to seek a reduction in the future. For further information, please talk to your assessor or go to www.cattco.org/real_property. Please note that the period for filing complaints on the above assessment has passed.

Exemption Value Tax Purpose Full Value Estimate **Exemption** Value Tax Purpose Full Value Estimate

PROPERTY TAXES <u>Taxing Purpose</u>	Total Tax Levy	% Change From <u>Prior Year</u>	Taxable Assessed Value or Units	Rates per \$1000 or per Unit	Tax Amount
County Tax - 2014	1,022,579	5.0	87,600.00	13.406789	1,174.43
Medicaid	600,078	-2.0	87,600.00	7.867488	689.19
Town Tax - 2014	414,872	36.5	87,600.00	5.419489	474.75
West Valley Fire TOTAL	167,093	0.0	87,600.00	2.094571	183.48
If 65 or over, and this is your pr	imary residence, you may be				
eligible for a Sr. Citizen exempt	ion. You must apply by 3/1.				
For more information, call your	assessor at 716/942-6016				

Property description(s): 54 06 06

Penalty/Interest	Amount	<u> 1 otal Due</u>
0.00	2,521.85	2,521.85
25.22	2,521.85	2,547.07
50.44	2,521.85	2,572.29
	0.00 25.22	0.00 2,521.85 25.22 2,521.85

TOTAL TAXES DUE

\$2,521.85

\$2,521.85

Apply For Third Party Notification By: 11/30/2014

Taxes paid by _____CA CI

CHECK BOX [] AND RETURN ENTIRE BILL FOR RECEIPT

Bill No. 000745 2014 TOWN & COUNTY TAXES 042200 11.001-1-24.2 RECEIVER'S STUB Ashford Town of: Pay By: 01/31/2014 **Bank Code** 0.00 2,521.85 2,521.85 School: Griffith Institute 02/28/2014 25.22 2,521.85 2,547.07 Property Address: 11318 Beech Tree Rd TOTAL TAXES DUE 03/31/2014 50.44 2,521.85 2,572.29

Lacrego Darren A Lacrego Tracy 3643 Bowen Rd Lancaster, NY 14086



* For Fiscal Year 01/01/2014 to 12/31/2014

* Warrant Date 12/11/2013

Bill No. Sequence No.

000748 655

Page No.

1 of 1

MAKE CHECKS PAYABLE TO:

Patricia R Dashnaw, Tax Coll

PO Box 306 West Valley, NY 14171

716-942-6016 ext 8

TO PAY IN PERSON

Ashford Community Center 9377 Route 240 West Valley Jan Tu/Th 8-5 W 5-7 Sat 9-11

Feb Tu 8-2 Th 12-5 Mar Tu 8-2 Th 12-5

Lamphier Mary Ellen 10451 Edies Rd Springville, NY 14141 SWIS S/B/L ADDRESS & LEGAL DESCRIPTION & CK DIGIT

10.004-1-46 042200 Address: 10451 Edies Rd

Town of: Ashford

Griffith Institute School:

NYS Tax & Finance School District Code:

240 - Rural res Roll Sect. 1 14.54

Parcel Acreage: Account No. 0463

Bank Code

CNTY 19,991,024 **Estimated State Aid:** 44,600

62.00

71.935

TOWN 144,476

PROPERTY TAXPAYER'S BILL OF RIGHTS

The Total Assessed Value of this property is:

The Uniform Percentage of Value used to establish assessments in your municipality was: The assessor estimates the Full Market Value of this property as of July 1, 2012 was:

If you feel your assessment is too high, you have the right to seek a reduction in the future. For further information, please talk to your assessor or go to www.cattco.org/real_property. Please note that the period for filing complaints

on the above assessment has passed.

For more information, call your assessor at 716/942-6016 Town Clerk/Tax Collector Office has been moved to the

Value Tax Purpose Full Value Estimate Value Exemption Exemption Tax Purpose Full Value Estimate Aged C 13,380 COUNTY 21,581

PROPERTY TAXES Taxing Purpose	Total Tax Levy	% Change From <u>Prior Year</u>	Taxable Assessed Value or Units	Rates per \$1000 or per Unit	Tax Amount
County Tax - 2014	1,022,579	5.0	31,220.00	13.406789	418.56
Medicaid	600,078	-2.0	31,220.00	7.867488	245.62
Town Tax - 2014	414,872	36.5	44,600.00	5.419489	241.71
West Valley Fire TOTAL	167,093	0.0	44,600.00	2.094571	93.42
If 65 or over, and this is your prin	nary residence, you may be				
eligible for a Sr. Citizen exemption	on. You must apply by 3/1.				

Property description(s): 73/77 06 06

Front of the building. Please use front door.

PENALTY SCHEDULE	Penaity/Interest	<u>Amount</u>	Total Due
Due By: 01/31/2014	0.00	999.31	999.31
02/28/2014	9.99	999.31	1,009.30
03/31/2014	19.99	999.31	1,019.30

TOTAL TAXES DUE

\$999.31

Apply For Third Party Notification By: 11/30/2014

CHECK BOX [] AND RETURN ENTIRE BILL FOR RECEIPT

Bill No. 000748 2014 TOWN & COUNTY TAXES 042200 RECEIVER'S STUB 10.004-1-46 Ashford Town of: Pay By: 01/31/2014 **Bank Code** 0.00 999.31 999.31 School: Griffith Institute 02/28/2014 9.99 999.31 1,009.30 Property Address: 10451 Edies Rd TOTAL TAXES DUE 03/31/2014 19.99 999.31 1,019.30 \$999.31

Lamphier Mary Ellen 10451 Edies Rd Springville, NY 14141



* For Fiscal Year 01/01/2014 to 12/31/2014

* Warrant Date 12/11/2013

Bill No. Sequence No.

Page No.

000750

657 1 of 1

MAKE CHECKS PAYABLE TO:

Patricia R Dashnaw, Tax Coll PO Box 306

716-942-6016 ext 8

West Valley, NY 14171

TO PAY IN PERSON

Ashford Community Center 9377 Route 240 West Valley Jan Tu/Th 8-5 W 5-7 Sat 9-11 Feb Tu 8-2 Th 12-5 Mar Tu 8-2 Th 12-5

Landsiedel Marvrose 11751 Bolton Rd Springville, NY 14141

SWIS S/B/L ADDRESS & LEGAL DESCRIPTION & CK DIGIT

3.004-2-3.2 042200

Address: 11751 Bolton Rd

Town of: Ashford Griffith Institute School:

NYS Tax & Finance School District Code:

210 - 1 Family Res Roll Sect. 1

Parcel Acreage: 1.65

Account No.

Bank Code

CNTY 19,991,024 **Estimated State Aid:**

49,500

62.00

79,839

TOWN 144,476

PROPERTY TAXPAYER'S BILL OF RIGHTS

The Total Assessed Value of this property is:

The Uniform Percentage of Value used to establish assessments in your municipality was: The assessor estimates the Full Market Value of this property as of July 1, 2012 was:

If you feel your assessment is too high, you have the right to seek a reduction in the future. For further information, please talk to your assessor or go to www.cattco.org/real_property. Please note that the period for filing complaints

on the above assessment has passed.

Exemption	Value	Tax Purpose	Full Value Estimate	Exemption	Value	Tax Purpose	Full Value Estimate
Exchiption	V arac	Tax Turpose	I dil Valde Estillate	Excliption	v aruc	Tax Turpose	Tull value Estillate

PROPERTY TAXES			% Change From	Taxable Assessed Value or Units	Rates per \$1000	
Taxing Purpose	<u>Tot</u>	al Tax Levy	Prior Year		or per Unit	Tax Amount
County Tax - 2014		1,022,579	5.0	49,500.00	13.406789	663.64
Medicaid		600,078	-2.0	49,500.00	7.867488	389.44
Town Tax - 2014		414,872	36.5	49,500.00	5.419489	268.26
West Valley Fire	TOTAL	167,093	0.0	49,500.00	2.094571	103.68
If 65 or over, and this is your primary residence, you may be						
eligible for a Sr. Citizen	exemption. You n	nust apply by 3/1.				
For more information, call your assessor at 716/942-6016						
Town Clerk/Tax Collector Office has been moved to the						

Property description(s): 41 06 06

Front of the building. Please use front door.

PENALTY SCHEDULE	Penalty/Interest	Amount	Total Due	TOTAT
Due By: 01/31/2014	0.00	1,425.02	1,425.02	TOTAL
02/28/2014	14.25	1,425.02	1,439.27	
03/31/2014	28.50	1,425.02	1,453.52	

L TAXES DUE

\$1,425.02

Apply For Third Party Notification By: 11/30/2014

CHECK BOX [] AND RETURN ENTIRE BILL FOR RECEIPT

Bill No. 000750 2014 TOWN & COUNTY TAXES 042200 RECEIVER'S STUB 3.004-2-3.2 Ashford Town of: Pay By: 01/31/2014 **Bank Code** 0.00 1,425.02 1,425.02 School: Griffith Institute 02/28/2014 14.25 1,425.02 1,439.27 Property Address: 11751 Bolton Rd TOTAL TAXES DUE 03/31/2014 28.50 1,425.02 1,453.52 \$1,425.02

Landsiedel Maryrose 11751 Bolton Rd Springville, NY 14141



* For Fiscal Year 01/01/2014 to 12/31/2014

* Warrant Date 12/11/2013

Bill No. Sequence No.

000751

658

Page No. 1 of 1

MAKE CHECKS PAYABLE TO:

Patricia R Dashnaw, Tax Coll

PO Box 306

West Valley, NY 14171

716-942-6016 ext 8

TO PAY IN PERSON

Ashford Community Center 9377 Route 240 West Valley Jan Tu/Th 8-5 W 5-7 Sat 9-11

Feb Tu 8-2 Th 12-5 Mar Tu 8-2 Th 12-5

Landsiedel Timothy J Landsiedel William J 11751 Bolton Rd Springville, NY 14141 SWIS S/B/L ADDRESS & LEGAL DESCRIPTION & CK DIGIT

3.004-2-3.1 042200

Address: Bolton Rd Town of: Ashford

Griffith Institute School:

NYS Tax & Finance School District Code:

15,200

62.00

24.516

322 - Rural vac>10 Roll Sect. 1

Parcel Acreage: 0249

Account No.

Bank Code

CNTY 19,991,024 **Estimated State Aid:**

17.75

TOWN 144,476

PROPERTY TAXPAYER'S BILL OF RIGHTS

The Total Assessed Value of this property is:

The Uniform Percentage of Value used to establish assessments in your municipality was:

The assessor estimates the Full Market Value of this property as of July 1, 2012 was:

If you feel your assessment is too high, you have the right to seek a reduction in the future. For further information, please talk to your assessor or go to www.cattco.org/real_property. Please note that the period for filing complaints

on the above assessment has passed.

Value Tax Purpose Full Value Estimate Value Exemption Exemption Tax Purpose Full Value Estimate

PROPERTY TAXES		% Change From	Taxable Assessed Value or Units	Rates per \$1000			
Taxing Purpose	Total Tax Levy	Prior Year		or per Unit	Tax Amount		
County Tax - 2014	1,022,579	5.0	15,200.00	13.406789	203.78		
Medicaid	600,078	-2.0	15,200.00	7.867488	119.59		
Town Tax - 2014	414,872	36.5	15,200.00	5.419489	82.38		
West Valley Fire TOTAL	167,093	0.0	15,200.00	2.094571	31.84		
If 65 or over, and this is your primary residence, you may be							
11 11 1 0 0 012	37 . 1 1 0/1						

eligible for a Sr. Citizen exemption. You must apply by 3/1. For more information, call your assessor at 716/942-6016 Town Clerk/Tax Collector Office has been moved to the Front of the building. Please use front door.

Property description(s): 41 06 06

PENALTY SCHEDULE	Penalty/Interest	Amount	Total Due	,
Due By: 01/31/2014	0.00	437.59	437.59	
02/28/2014	4.38	437.59	441.97	
03/31/2014	8.75	437.59	446.34	

TOTAL TAXES DUE

\$437.59

000751

\$437.59

3.004-2-3.1

TOTAL TAXES DUE

Apply For Third Party Notification By: 11/30/2014

Bill No.

042200

Bank Code

CHECK BOX [] AND RETURN ENTIRE BILL FOR RECEIPT

2014 TOWN & COUNTY TAXES RECEIVER'S STUB Ashford Town of: Griffith Institute School:

Pay By: 01/31/2014 0.00 437.59 437.59 02/28/2014 4.38 437.59 441.97 03/31/2014 8.75 437.59 446.34

Landsiedel Timothy J Landsiedel William J 11751 Bolton Rd Springville, NY 14141

Bolton Rd

Property Address:



* For Fiscal Year 01/01/2014 to 12/31/2014

Larson Ronald W

Larson Lorraine I 7298 Henrietta Rd

PROPERTY TAXPAYER'S BILL OF RIGHTS

Springville, NY 14141

* Warrant Date 12/11/2013

Bill No. Sequence No.

000752

659 1 of 1

Page No.

MAKE CHECKS PAYABLE TO:

Patricia R Dashnaw, Tax Coll

PO Box 306

West Valley, NY 14171

716-942-6016 ext 8

TO PAY IN PERSON

Ashford Community Center 9377 Route 240 West Valley Jan Tu/Th 8-5 W 5-7 Sat 9-11

Feb Tu 8-2 Th 12-5

Mar Tu 8-2 Th 12-5

10.003-2-9 042200 Address: 7298 Henrietta Rd

Town of: Ashford

Griffith Institute School:

NYS Tax & Finance School District Code:

210 - 1 Family Res Roll Sect. 1

1.27

SWIS S/B/L ADDRESS & LEGAL DESCRIPTION & CK DIGIT

Parcel Acreage: Account No.

Bank Code

CNTY 19,991,024 **Estimated State Aid:**

TOWN 144,476 53,000

The Total Assessed Value of this property is: The Uniform Percentage of Value used to establish assessments in your municipality was: 62.00 The assessor estimates the Full Market Value of this property as of July 1, 2012 was: 85,484

If you feel your assessment is too high, you have the right to seek a reduction in the future. For further information, please talk to your assessor or go to www.cattco.org/real_property. Please note that the period for filing complaints

on the above assessment has passed.

Town Clerk/Tax Collector Office has been moved to the

Front of the building. Please use front door.

Value Tax Purpose Full Value Estimate Value Exemption Exemption Tax Purpose Full Value Estimate Wvet C/t 7,440 COUNTY/TOWN 12,000

PROPERTY TAXES Taxing Purpose	<u>S</u>	Total Tax Levy	% Change From <u>Prior Year</u>	Taxable Assessed Value or Units	Rates per \$1000 or per Unit	Tax Amount		
County Tax - 2014		1,022,579	5.0	45,560.00	13.406789	610.81		
Medicaid		600,078	-2.0	45,560.00	7.867488	358.44		
Town Tax - 2014		414,872	36.5	45,560.00	5.419489	246.91		
West Valley Fire	TOTAL	167,093	0.0	53,000.00	2.094571	111.01		
If 65 or over, and this	If 65 or over, and this is your primary residence, you may be							
eligible for a Sr. Citizen exemption. You must apply by 3/1.								
For more information	, call your ass	essor at 716/942-6016						

Property description(s): 54 06 07

renaity/interest	Amount	1 otal Due	n
0.00	1,327.17	1,327.17	_
13.27	1,327.17	1,340.44	
26.54	1,327.17	1,353.71	
	0.00 13.27	0.00 1,327.17 13.27 1,327.17	0.00 1,327.17 1,327.17 13.27 1,327.17 1,340.44

TOTAL TAXES DUE

\$1,327.17

Apply For Third Party Notification By: 11/30/2014

CHECK BOX [] AND RETURN ENTIRE BILL FOR RECEIPT

Bill No. 000752 2014 TOWN & COUNTY TAXES 042200 RECEIVER'S STUB 10.003-2-9 Ashford Town of: Pay By: 01/31/2014 **Bank Code** 0.00 1.327.17 1.327.17 School: Griffith Institute 02/28/2014 13.27 1,327.17 1,340.44 Property Address: TOTAL TAXES DUE 7298 Henrietta Rd 03/31/2014 26.54 1,327.17 1,353.71 \$1,327.17

Larson Ronald W Larson Lorraine I 7298 Henrietta Rd Springville, NY 14141



* For Fiscal Year 01/01/2014 to 12/31/2014

* Warrant Date 12/11/2013

Bill No. Sequence No.

5.65

000753 660

Page No.

1 of 1

MAKE CHECKS PAYABLE TO:

Patricia R Dashnaw, Tax Coll PO Box 306

West Valley, NY 14171

716-942-6016 ext 8

TO PAY IN PERSON

Ashford Community Center 9377 Route 240 West Valley Jan Tu/Th 8-5 W 5-7 Sat 9-11 Feb Tu 8-2 Th 12-5 Mar Tu 8-2 Th 12-5

Laskay Charles 3272 Southway Dr Sanborn, NY 14132

SWIS S/B/L ADDRESS & LEGAL DESCRIPTION & CK DIGIT

20.002-2-11.1 042200

Address: 10021 McLaughlin Rd

Town of: Ashford

School: West Valley Central

NYS Tax & Finance School District Code:

42,900

62.00

69.194

271 - Mfg housings Roll Sect. 1

Parcel Acreage:

Account No.

Bank Code

Estimated State Aid:

CNTY 19,991,024

TOWN 144,476

PROPERTY TAXPAYER'S BILL OF RIGHTS

The Total Assessed Value of this property is:

The Uniform Percentage of Value used to establish assessments in your municipality was: The assessor estimates the Full Market Value of this property as of July 1, 2012 was:

If you feel your assessment is too high, you have the right to seek a reduction in the future. For further information, please talk to your assessor or go to www.cattco.org/real_property. Please note that the period for filing complaints

on the above assessment has passed.

Exemption	Value	Tax Purpose	Full Value Estimate	Exemption	Value	Tax Purpose	Full Value Estimate
Exchiption	v aruc	Tux Turpose	I dii value Estillate	Excliption	v aruc	Tax Turpose	Tull value Estillate

PROPERTY TAXES	<u>S</u>		% Change From	Taxable Assessed Value or Units	Rates per \$1000	
Taxing Purpose	Tot	tal Tax Levy	Prior Year		or per Unit	Tax Amount
County Tax - 2014		1,022,579	5.0	42,900.00	13.406789	575.15
Medicaid		600,078	-2.0	42,900.00	7.867488	337.52
Town Tax - 2014		414,872	36.5	42,900.00	5.419489	232.50
West Valley Fire	TOTAL	167,093	0.0	42,900.00	2.094571	89.86
If 65 or over, and this	is your primary resid	lence, you may be				
eligible for a Sr. Citize	en exemption. You r	nust apply by 3/1.				
For more information, call your assessor at 716/942-6016						
Town Clerk/Tax Colle	ector Office has been	moved to the				
Front of the building.	Please use front door	:				

Property description(s): 35 06 06

Penalty/Interest	Amount	<u> 1 otal Due</u>
0.00	1,235.03	1,235.03
12.35	1,235.03	1,247.38
24.70	1,235.03	1,259.73
	0.00 12.35	0.00 1,235.03 12.35 1,235.03

TOTAL TAXES DUE

\$1,235.03

Apply For Third Party Notification By: 11/30/2014

CHECK BOX [] AND RETURN ENTIRE BILL FOR RECEIPT

Bill No. 000753 2014 TOWN & COUNTY TAXES 042200 20.002-2-11.1 RECEIVER'S STUB Ashford Town of: Pay By: 01/31/2014 **Bank Code** 0.00 1.235.03 1,235.03 School: West Valley Central 02/28/2014 12.35 1,235.03 1,247.38 Property Address: 10021 McLaughlin Rd TOTAL TAXES DUE 03/31/2014 24.70 1,235.03 1,259.73 \$1,235.03

Laskay Charles 3272 Southway Dr Sanborn, NY 14132



* For Fiscal Year 01/01/2014 to 12/31/2014

* Warrant Date 12/11/2013

Bill No. Sequence No.

000754 661

Page No.

1 of 1

MAKE CHECKS PAYABLE TO:

Patricia R Dashnaw, Tax Coll PO Box 306

West Valley, NY 14171

716-942-6016 ext 8

TO PAY IN PERSON

Ashford Community Center 9377 Route 240 West Valley Jan Tu/Th 8-5 W 5-7 Sat 9-11 Feb Tu 8-2 Th 12-5

Mar Tu 8-2 Th 12-5

Latona Joseph Jr 10289 Nys Rte 240 West Valley, NY 14171

SWIS S/B/L ADDRESS & LEGAL DESCRIPTION & CK DIGIT

20.001-1-8 042200

Address: 10289 Nys Rte 240

Town of: Ashford

School: West Valley Central

NYS Tax & Finance School District Code:

63,400

62.00

102,258

240 - Rural res Roll Sect. 1

28.97

Parcel Acreage: 0468

Account No.

Estimated State Aid:

Bank Code

CNTY 19,991,024

TOWN 144,476

PROPERTY TAXPAYER'S BILL OF RIGHTS

The Total Assessed Value of this property is:

The Uniform Percentage of Value used to establish assessments in your municipality was:

The assessor estimates the Full Market Value of this property as of July 1, 2012 was:

If you feel your assessment is too high, you have the right to seek a reduction in the future. For further information, please talk to your assessor or go to www.cattco.org/real_property. Please note that the period for filing complaints

on the above assessment has passed.

For more information, call your assessor at 716/942-6016 Town Clerk/Tax Collector Office has been moved to the

Value Tax Purpose Full Value Estimate Value Exemption Exemption Tax Purpose Full Value Estimate Wvet C/t 7,440 COUNTY/TOWN 12,000

PROPERTY TAXE	<u>S</u>		% Change From	Taxable Assessed Value or Units	Rates per \$1000	
Taxing Purpose		Total Tax Levy	Prior Year		or per Unit	Tax Amount
County Tax - 2014		1,022,579	5.0	55,960.00	13.406789	750.24
Medicaid		600,078	-2.0	55,960.00	7.867488	440.26
Town Tax - 2014		414,872	36.5	55,960.00	5.419489	303.27
West Valley Fire	TOTAL	167,093	0.0	63,400.00	2.094571	132.80
If 65 or over, and this is your primary residence, you may be						
eligible for a Sr. Citiz	zen exemption.	You must apply by 3/1.				

Property description(s): 50 06 06

Front of the building. Please use front door.

PENALTY SCHEDULE	Penaity/Interest	<u>Amount</u>	Total Due
Due By: 01/31/2014	0.00	1,626.57	1,626.57
02/28/2014	16.27	1,626.57	1,642.84
03/31/2014	32.53	1,626.57	1,659.10

TOTAL TAXES DUE

\$1,626.57

000754

20.001-1-8

Apply For Third Party Notification By: 11/30/2014

West Valley Central

10289 Nys Rte 240

CHECK BOX [] AND RETURN ENTIRE BILL FOR RECEIPT

2014 TOWN & COUNTY TAXES RECEIVER'S STUB Ashford

Pay By: 01/31/2014 0.00 1,626.57 1,626.57 02/28/2014 16.27 1,626.57 1,642.84 03/31/2014 1,626.57 1,659.10 32.53

TOTAL TAXES DUE \$1,626.57

Bill No.

042200

Bank Code

Latona Joseph Jr 10289 Nys Rte 240 West Valley, NY 14171

Town of:

School:

Property Address:



* For Fiscal Year 01/01/2014 to 12/31/2014

* Warrant Date 12/11/2013

Bill No. Sequence No.

4.55

000756 662 1 of 1

Page No.

MAKE CHECKS PAYABLE TO:

Patricia R Dashnaw, Tax Coll PO Box 306

West Valley, NY 14171

716-942-6016 ext 8

Ashford Community Center 9377 Route 240 West Valley Jan Tu/Th 8-5 W 5-7 Sat 9-11

TO PAY IN PERSON

Feb Tu 8-2 Th 12-5 Mar Tu 8-2 Th 12-5

Lawton Paul I Lawton Marie D PO Box 239O

Springville, NY 14141-0239

SWIS S/B/L ADDRESS & LEGAL DESCRIPTION & CK DIGIT

3.004-2-5 042200

Address: 11655 Bolton Rd

Town of: Ashford

Griffith Institute School:

NYS Tax & Finance School District Code:

97,600

62.00

157,419

210 - 1 Family Res Roll Sect. 1

Parcel Acreage: Account No.

Bank Code

Estimated State Aid:

CNTY 19,991,024

TOWN 144,476

PROPERTY TAXPAYER'S BILL OF RIGHTS

The Total Assessed Value of this property is:

The Uniform Percentage of Value used to establish assessments in your municipality was: The assessor estimates the Full Market Value of this property as of July 1, 2012 was:

If you feel your assessment is too high, you have the right to seek a reduction in the future. For further information, please talk to your assessor or go to www.cattco.org/real_property. Please note that the period for filing complaints on the above assessment has passed.

Value Tax Purpose Full Value Estimate Value Exemption Exemption Tax Purpose Full Value Estimate

PROPERTY TAXE <u>Taxing Purpose</u>	<u>S</u>	Total Tax Levy	% Change From <u>Prior Year</u>	Taxable Assessed Value or Units	Rates per \$1000 or per Unit	Tax Amount
County Tax - 2014		1,022,579	5.0	97,600.00	13.406789	1,308.50
Medicaid		600,078	-2.0	97,600.00	7.867488	767.87
Town Tax - 2014		414,872	36.5	97,600.00	5.419489	528.94
West Valley Fire	TOTAL	167,093	0.0	97,600.00	2.094571	204.43
If 65 or over, and this is your primary residence, you may be						

eligible for a Sr. Citizen exemption. You must apply by 3/1. For more information, call your assessor at 716/942-6016 Town Clerk/Tax Collector Office has been moved to the Front of the building. Please use front door.

Property description(s): 41 06 06

PENALTY SCHEDULE	Penaity/Interest	Amount	<u> 1 otal Due</u>	T
Due By: 01/31/2014	0.00	2,809.74	2,809.74	T(
02/28/2014	28.10	2,809.74	2,837.84	
03/31/2014	56.19	2,809.74	2,865.93	

OTAL TAXES DUE

\$2,809.74

Apply For Third Party Notification By: 11/30/2014

CHECK BOX [] AND RETURN ENTIRE BILL FOR RECEIPT

2014 TOWN & COUNTY TAXES

RECEIVER'S STUB Pay By: 01/31/2014 0.00

2,809.74 28.10 56.19

Bank Code 2,809,74

Bill No.

042200

000756 3.004-2-5

Griffith Institute Property Address: 11655 Bolton Rd

02/28/2014 03/31/2014 2,809.74 2,837.84 2,809.74 2,865.93

TOTAL TAXES DUE

\$2,809.74

Lawton Paul I Lawton Marie D PO Box 2390 Springville, NY 14141-0239

Town of:

School:

Ashford



* For Fiscal Year 01/01/2014 to 12/31/2014

* Warrant Date 12/11/2013

Bill No. Sequence No.

000757 663

Page No.

1 of 1

MAKE CHECKS PAYABLE TO:

Patricia R Dashnaw, Tax Coll PO Box 306

West Valley, NY 14171

716-942-6016 ext 8

TO PAY IN PERSON

Ashford Community Center 9377 Route 240 West Valley Jan Tu/Th 8-5 W 5-7 Sat 9-11 Feb Tu 8-2 Th 12-5

Mar Tu 8-2 Th 12-5

Leggio Mark A 293 Cindy Dr Williamsville, NY 14221

SWIS S/B/L ADDRESS & LEGAL DESCRIPTION & CK DIGIT

11.002-2-2.2 042200 Address: Folts Rd Town of: Ashford

West Valley Central School:

NYS Tax & Finance School District Code:

260 - Seasonal res Roll Sect. 1

Parcel Acreage: 134.15 Account No. 1277

Bank Code

Estimated State Aid:

67,900

62.00

109,516

CNTY 19,991,024

TOWN 144,476

PROPERTY TAXPAYER'S BILL OF RIGHTS

The Total Assessed Value of this property is:

Town Clerk/Tax Collector Office has been moved to the

Front of the building. Please use front door.

The Uniform Percentage of Value used to establish assessments in your municipality was: The assessor estimates the Full Market Value of this property as of July 1, 2012 was:

If you feel your assessment is too high, you have the right to seek a reduction in the future. For further information, please talk to your assessor or go to www.cattco.org/real_property. Please note that the period for filing complaints on the above assessment has passed.

Value Tax Purpose Full Value Estimate Value Exemption Exemption Tax Purpose Full Value Estimate

PROPERTY TAXES Taxing Purpose		Total Tax Levy	% Change From Prior Year	Taxable Assessed Value or Units	Rates per \$1000 or per Unit	Tax Amount
Taxing I ut pose		Total Tax Levy	11101 1 Ca1		or per cint	1 ax Amount
County Tax - 2014		1,022,579	5.0	67,900.00	13.406789	910.32
Medicaid		600,078	-2.0	67,900.00	7.867488	534.20
Town Tax - 2014		414,872	36.5	67,900.00	5.419489	367.98
West Valley Fire	TOTAL	167,093	0.0	67,900.00	2.094571	142.22
If 65 or over, and this is your primary residence, you may be						
eligible for a Sr. Citizen exemption. You must apply by 3/1.						
For more information, o	call your asse	essor at 716/942-6016				

Property description(s): 39/06 06

PENALTY SCHEDULE	Penalty/Interest	<u>Amount</u>	Total Due	TOTAL TAYED DIE
Due By: 01/31/2014	0.00	1,954.72	1,954.72	TOTAL TAXES DUE
02/28/2014	19.55	1,954.72	1,974.27	
03/31/2014	39.09	1.954.72	1,993.81	

\$1,954.72

Apply For Third Party Notification By: 11/30/2014

CHECK BOX [] AND RETURN ENTIRE BILL FOR RECEIPT

Bill No. 000757 2014 TOWN & COUNTY TAXES 042200 11.002-2-2.2 RECEIVER'S STUB Ashford Town of: Pay By: 01/31/2014 **Bank Code** 0.00 1.954.72 1.954.72 School: West Valley Central 02/28/2014 19.55 1,954.72 1,974.27 Property Address: Folts Rd TOTAL TAXES DUE 1,954.72 03/31/2014 39.09 1,993.81 \$1,954.72

Leggio Mark A 293 Cindy Dr Williamsville, NY 14221



* For Fiscal Year 01/01/2014 to 12/31/2014

* Warrant Date 12/11/2013

Bill No. Sequence No.

000758 664

Page No.

1 of 1

MAKE CHECKS PAYABLE TO:

Patricia R Dashnaw, Tax Coll PO Box 306

716-942-6016 ext 8

West Valley, NY 14171

TO PAY IN PERSON

Ashford Community Center 9377 Route 240 West Valley Jan Tu/Th 8-5 W 5-7 Sat 9-11

Feb Tu 8-2 Th 12-5 Mar Tu 8-2 Th 12-5

Lehman Henry S Lehman Arthur E 5251 Folts Rd Springville, NY 14141 SWIS S/B/L ADDRESS & LEGAL DESCRIPTION & CK DIGIT

11.004-2-4 042200 Address: 5251 Folts Rd Town of: Ashford

West Valley Central School:

NYS Tax & Finance School District Code:

107,600

173.548

62.00

240 - Rural res Roll Sect. 1

231.35

Parcel Acreage:

Account No. 0469

Bank Code

Estimated State Aid:

CNTY 19,991,024

TOWN 144,476

PROPERTY TAXPAYER'S BILL OF RIGHTS

The Total Assessed Value of this property is:

The Uniform Percentage of Value used to establish assessments in your municipality was: The assessor estimates the Full Market Value of this property as of July 1, 2012 was:

If you feel your assessment is too high, you have the right to seek a reduction in the future. For further information, please talk to your assessor or go to www.cattco.org/real_property. Please note that the period for filing complaints

on the above assessment has passed.

For more information, call your assessor at 716/942-6016 Town Clerk/Tax Collector Office has been moved to the

Value Tax Purpose Full Value Estimate Value Exemption Exemption Tax Purpose Full Value Estimate

PROPERTY TAXES <u>Taxing Purpose</u>	Total Tax Levy	% Change From <u>Prior Year</u>	Taxable Assessed Value or Units	Rates per \$1000 or per Unit	Tax Amount	
County Tax - 2014	1,022,579	5.0	107,600.00	13.406789	1,442.57	
Medicaid	600,078	-2.0	107,600.00	7.867488	846.54	
Town Tax - 2014	414,872	36.5	107,600.00	5.419489	583.14	
West Valley Fire TOTAL	167,093	0.0	107,600.00	2.094571	225.38	
If 65 or over, and this is your primary residence, you may be						
eligible for a Sr. Citizen exemption.	You must apply by 3/1.					

Property description(s): 38/39 06 06

Front of the building. Please use front door.

PENALTY SCHEDULE	Penalty/Interest	Amount	Total Due
Due By: 01/31/2014	0.00	3,097.63	3,097.63
02/28/2014	30.98	3,097.63	3,128.61
03/31/2014	61.95	3,097.63	3,159.58

TOTAL TAXES DUE

\$3,097.63

Apply For Third Party Notification By: 11/30/2014

CHECK BOX [] AND RETURN ENTIRE BILL FOR RECEIPT

Bill No. 000758 2014 TOWN & COUNTY TAXES 042200 RECEIVER'S STUB 11.004-2-4 Ashford Town of: Pay By: 01/31/2014 **Bank Code** 0.00 3.097.63 3.097.63 School: West Valley Central 02/28/2014 30.98 3,097.63 3,128.61 Property Address: 5251 Folts Rd TOTAL TAXES DUE 03/31/2014 61.95 3,097.63 3,159.58 \$3,097.63

Lehman Henry S Lehman Arthur E 5251 Folts Rd Springville, NY 14141



* For Fiscal Year 01/01/2014 to 12/31/2014

* Warrant Date 12/11/2013

Bill No. Sequence No.

000760 665

Page No.

1 of 1

MAKE CHECKS PAYABLE TO:

Patricia R Dashnaw, Tax Coll PO Box 306

West Valley, NY 14171

716-942-6016 ext 8

TO PAY IN PERSON

Ashford Community Center 9377 Route 240 West Valley Jan Tu/Th 8-5 W 5-7 Sat 9-11

Feb Tu 8-2 Th 12-5 Mar Tu 8-2 Th 12-5

Lembek Donald M 811 Thomas Fox West North Tonawanda, NY 14120

SWIS S/B/L ADDRESS & LEGAL DESCRIPTION & CK DIGIT

20.003-1-13.2 042200 Address: Stady Rd (Off)

Town of: Ashford

School: West Valley Central

NYS Tax & Finance School District Code:

17,600

62.00

28,387

322 - Rural vac>10 Roll Sect. 1 Parcel Acreage: 25.00

Account No.

Estimated State Aid:

Bank Code

CNTY 19,991,024

TOWN 144,476

PROPERTY TAXPAYER'S BILL OF RIGHTS

The Total Assessed Value of this property is:

Town Clerk/Tax Collector Office has been moved to the

Front of the building. Please use front door.

The Uniform Percentage of Value used to establish assessments in your municipality was:

The assessor estimates the Full Market Value of this property as of July 1, 2012 was:

If you feel your assessment is too high, you have the right to seek a reduction in the future. For further information, please talk to your assessor or go to www.cattco.org/real_property. Please note that the period for filing complaints on the above assessment has passed.

Value Tax Purpose Full Value Estimate Value Exemption Exemption Tax Purpose Full Value Estimate

PROPERTY TAXES Taxing Purpose		Total Tax Levy	% Change From <u>Prior Year</u>	Taxable Assessed Value or Units	Rates per \$1000 or per Unit	Tax Amount
County Tax - 2014		1,022,579	5.0	17,600.00	13.406789	235.96
Medicaid		600,078	-2.0	17,600.00	7.867488	138.47
Town Tax - 2014		414,872	36.5	17,600.00	5.419489	95.38
West Valley Fire	TOTAL	167,093	0.0	17,600.00	2.094571	36.86
If 65 or over, and this is your primary residence, you may be						
eligible for a Sr. Citizer	n exemption.	You must apply by 3/1.				
For more information	call your asse	ssor at 716/942-6016				

Property description(s): 31 05 06

PENALTY SCHEDULE	Penalty/Interest	<u>Amount</u>	Total Due
Due By: 01/31/2014	0.00	506.67	506.67
02/28/2014	5.07	506.67	511.74
03/31/2014	10.13	506.67	516.80

TOTAL TAXES DUE

\$506.67

000760

042200 20.003-1-13.2

Apply For Third Party Notification By: 11/30/2014

Bill No.

Bank Code

CHECK BOX [] AND RETURN ENTIRE BILL FOR RECEIPT

2014 TOWN & COUNTY TAXES RECEIVER'S STUB Ashford Pay By: 01/31/2014 West Valley Central

0.00 506.67 506.67 02/28/2014 5.07 506.67 511.74 506.67 03/31/2014 10.13

TOTAL TAXES DUE 516.80 \$506.67



Town of:

School: Property Address: Stady Rd (Off)

Lembek Donald M 811 Thomas Fox West North Tonawanda, NY 14120

* For Fiscal Year 01/01/2014 to 12/31/2014

* Warrant Date 12/11/2013

Bill No. Sequence No. Page No.

000761 666

1 of 1

MAKE CHECKS PAYABLE TO:

Patricia R Dashnaw, Tax Coll PO Box 306

West Valley, NY 14171

716-942-6016 ext 8

TO PAY IN PERSON

Ashford Community Center 9377 Route 240 West Valley Jan Tu/Th 8-5 W 5-7 Sat 9-11 Feb Tu 8-2 Th 12-5

Mar Tu 8-2 Th 12-5

Lembke Donald 811 Thomas Fox Dr W N Tonawanda, NY 14120

SWIS S/B/L ADDRESS & LEGAL DESCRIPTION & CK DIGIT

29.001-1-5.2 042200 Address: Stady Rd Town of: Ashford

School: West Valley Central

NYS Tax & Finance School District Code:

23,100

62.00

37.258

105 - Vac farmland Roll Sect. 1

39.25

Parcel Acreage:

Account No. 1136

Bank Code

Estimated State Aid:

CNTY 19,991,024

TOWN 144,476

PROPERTY TAXPAYER'S BILL OF RIGHTS

The Total Assessed Value of this property is:

The Uniform Percentage of Value used to establish assessments in your municipality was: The assessor estimates the Full Market Value of this property as of July 1, 2012 was:

If you feel your assessment is too high, you have the right to seek a reduction in the future. For further information, please talk to your assessor or go to www.cattco.org/real_property. Please note that the period for filing complaints

on the above assessment has passed.

Town Clerk/Tax Collector Office has been moved to the

Front of the building. Please use front door.

Value Tax Purpose Full Value Estimate Value Exemption Exemption Tax Purpose Full Value Estimate

PROPERTY TAXES <u>Taxing Purpose</u>	Total Tax Levy	% Change From <u>Prior Year</u>	Taxable Assessed Value or Units	Rates per \$1000 or per Unit	Tax Amount
County Tax - 2014	1,022,579	5.0	23,100.00	13.406789	309.70
Medicaid	600,078	-2.0	23,100.00	7.867488	181.74
Town Tax - 2014	414,872	36.5	23,100.00	5.419489	125.19
West Valley Fire TOTAL	167,093	0.0	23,100.00	2.094571	48.38
If 65 or over, and this is your prima	ary residence, you may be				
eligible for a Sr. Citizen exemption	. You must apply by 3/1.				
For more information, call your ass	essor at 716/942-6016				

MAY BE SUBJECT TO PAYMENT UNDER AG DIST LAW UNTIL 2016

Property description(s): 30 05 06

PENALTY SCHEDULE	Penaity/Interest	Amount	<u> 1 otai Due</u>
Due By: 01/31/2014	0.00	665.01	665.01
02/28/2014	6.65	665.01	671.66
03/31/2014	13.30	665.01	678.31

TOTAL TAXES DUE

\$665.01

Apply For Third Party Notification By: 11/30/2014

CHECK BOX [] AND RETURN ENTIRE BILL FOR RECEIPT

2014 TOWN & COUNTY TAXES RECEIVER'S STUB Ashford Town of: School: West Valley Central

Pay By: 01/31/2014 0.00 665.01 665.01 02/28/2014 6.65 665.01 671.66 03/31/2014 665.01 678.31 13.30

TOTAL TAXES DUE

042200 29.001-1-5.2

Bill No.

Bank Code

\$665.01

000761

Lembke Donald 811 Thomas Fox Dr W N Tonawanda, NY 14120

Stady Rd

Property Address:



* For Fiscal Year 01/01/2014 to 12/31/2014

* Warrant Date 12/11/2013

Bill No. Sequence No.

000762

667

Page No. 1 of 1

MAKE CHECKS PAYABLE TO:

Patricia R Dashnaw, Tax Coll PO Box 306

West Valley, NY 14171 716-942-6016 ext 8

TO PAY IN PERSON

Ashford Community Center 9377 Route 240 West Valley Jan Tu/Th 8-5 W 5-7 Sat 9-11 Feb Tu 8-2 Th 12-5 Mar Tu 8-2 Th 12-5

Lembke Donald M 811 W Thomas Fox Dr No Tonawanda, NY 14120

SWIS S/B/L ADDRESS & LEGAL DESCRIPTION & CK DIGIT

20.003-1-10.4 042200 Address: Fox Valley Rd

Town of: Ashford

School: West Valley Central

NYS Tax & Finance School District Code:

322 - Rural vac>10 Roll Sect. 1

22.35

Parcel Acreage: Account No.

Bank Code

CNTY 19,991,024 **Estimated State Aid:**

10,700

62.00

17.258

TOWN 144,476

PROPERTY TAXPAYER'S BILL OF RIGHTS

The Total Assessed Value of this property is:

Town Clerk/Tax Collector Office has been moved to the

Front of the building. Please use front door.

The Uniform Percentage of Value used to establish assessments in your municipality was: The assessor estimates the Full Market Value of this property as of July 1, 2012 was:

If you feel your assessment is too high, you have the right to seek a reduction in the future. For further information, please talk to your assessor or go to www.cattco.org/real_property. Please note that the period for filing complaints on the above assessment has passed.

Value Tax Purpose Full Value Estimate Value Exemption Exemption Tax Purpose Full Value Estimate

PROPERTY TAXES			% Change From	Taxable Assessed Value or Units	Rates per \$1000	
Taxing Purpose		Total Tax Levy	Prior Year		<u>or per Unit</u>	Tax Amount
County Tax - 2014		1,022,579	5.0	10,700.00	13.406789	143.45
Medicaid		600,078	-2.0	10,700.00	7.867488	84.18
Town Tax - 2014		414,872	36.5	10,700.00	5.419489	57.99
West Valley Fire	TOTAL	167,093	0.0	10,700.00	2.094571	22.41
If 65 or over, and this is your primary residence, you may be						
eligible for a Sr. Citizen exemption. You must apply by 3/1.						
For more information,	call your asse	essor at 716/942-6016				

Property description(s): 31,5,6

Penaity/Interest	Amount	1 otal Due
0.00	308.03	308.03
3.08	308.03	311.11
6.16	308.03	314.19
	0.00 3.08	0.00 308.03 3.08 308.03

TOTAL TAXES DUE

\$308.03

Apply For Third Party Notification By: 11/30/2014

CHECK BOX [] AND RETURN ENTIRE BILL FOR RECEIPT

Bill No. 2014 TOWN & COUNTY TAXES 000762 042200 20.003-1-10.4 RECEIVER'S STUB Ashford Town of: 308.03 Bank Code Pay By: 01/31/2014 0.00 308.03 School: West Valley Central 02/28/2014 3.08 308.03 311.11 Property Address: Fox Valley Rd TOTAL TAXES DUE 03/31/2014 308.03 314.19 6.16 \$308.03

Lembke Donald M 811 W Thomas Fox Dr No Tonawanda, NY 14120



* For Fiscal Year 01/01/2014 to 12/31/2014

* Warrant Date 12/11/2013

Bill No. Sequence No.

69.55

000763 1 of 1

Page No.

668

MAKE CHECKS PAYABLE TO:

Patricia R Dashnaw, Tax Coll PO Box 306

West Valley, NY 14171

716-942-6016 ext 8

Ashford Community Center 9377 Route 240 West Valley Jan Tu/Th 8-5 W 5-7 Sat 9-11

TO PAY IN PERSON

Feb Tu 8-2 Th 12-5 Mar Tu 8-2 Th 12-5

Lembke Donald M 811 Thomas Fox West N Tonawanda, NY 14120 SWIS S/B/L ADDRESS & LEGAL DESCRIPTION & CK DIGIT

20.003-1-15.1 042200

Address: Stady Rd Town of: Ashford

School: West Valley Central

NYS Tax & Finance School District Code:

75,700

62.00

122,097

270 - Mfg housing Roll Sect. 1

Parcel Acreage:

Account No. 0601

Estimated State Aid:

Bank Code

CNTY 19,991,024

TOWN 144,476

PROPERTY TAXPAYER'S BILL OF RIGHTS

The Total Assessed Value of this property is:

The Uniform Percentage of Value used to establish assessments in your municipality was:

The assessor estimates the Full Market Value of this property as of July 1, 2012 was:

If you feel your assessment is too high, you have the right to seek a reduction in the future. For further information, please talk to your assessor or go to www.cattco.org/real_property. Please note that the period for filing complaints

on the above assessment has passed.

For more information, call your assessor at 716/942-6016 Town Clerk/Tax Collector Office has been moved to the

Value Tax Purpose Full Value Estimate Value Exemption Exemption Tax Purpose Full Value Estimate

PROPERTY TAXE	<u>S</u>		% Change From	Taxable Assessed Value or Units	Rates per \$1000	
Taxing Purpose		Total Tax Levy	Prior Year		or per Unit	Tax Amount
County Tax - 2014		1,022,579	5.0	75,700.00	13.406789	1,014.89
Medicaid		600,078	-2.0	75,700.00	7.867488	595.57
Town Tax - 2014		414,872	36.5	75,700.00	5.419489	410.26
West Valley Fire	TOTAL	167,093	0.0	75,700.00	2.094571	158.56
If 65 or over, and this is your primary residence, you may be						
eligible for a Sr. Citiz	zen exemption.	You must apply by 3/1.				

Property description(s): 30/31 05 06

Front of the building. Please use front door.

Penalty/Interest	<u>Amount</u>	Total Due
0.00	2,179.28	2,179.28
21.79	2,179.28	2,201.07
43.59	2,179.28	2,222.87
	0.00 21.79	0.00 2,179.28 21.79 2,179.28

TOTAL TAXES DUE

\$2,179.28

000763

\$2,179.28

042200 20.003-1-15.1

TOTAL TAXES DUE

Bill No.

Bank Code

Apply For Third Party Notification By: 11/30/2014

CHECK BOX [] AND RETURN ENTIRE BILL FOR RECEIPT

2014 TOWN & COUNTY TAXES RECEIVER'S STUB Ashford Town of: School: West Valley Central

Pay By: 01/31/2014 0.00 2.179.28 2.179.28 02/28/2014 21.79 2,179.28 2,201.07 03/31/2014 43.59 2,179.28 2,222.87

Lembke Donald M 811 Thomas Fox West N Tonawanda, NY 14120

Stady Rd

Property Address:



* For Fiscal Year 01/01/2014 to 12/31/2014

* Warrant Date 12/11/2013

Bill No. Sequence No.

000764

Page No.

669

1 of 1

MAKE CHECKS PAYABLE TO:

Patricia R Dashnaw, Tax Coll PO Box 306

West Valley, NY 14171

716-942-6016 ext 8

TO PAY IN PERSON

Ashford Community Center 9377 Route 240 West Valley Jan Tu/Th 8-5 W 5-7 Sat 9-11 Feb Tu 8-2 Th 12-5

Mar Tu 8-2 Th 12-5

Lemere Jeffrev D Lemere Robert F 210 Long Ave Hamburg, NY 14075

SWIS S/B/L ADDRESS & LEGAL DESCRIPTION & CK DIGIT

28.004-2-21 042200 Address: Us Rte 219 Town of: Ashford

West Valley Central School:

NYS Tax & Finance School District Code:

33,700

62.00

54.355

260 - Seasonal res Roll Sect. 1

31.05

Parcel Acreage: Account No.

Bank Code

Estimated State Aid:

CNTY 19,991,024

TOWN 144,476

PROPERTY TAXPAYER'S BILL OF RIGHTS

The Total Assessed Value of this property is:

The Uniform Percentage of Value used to establish assessments in your municipality was: The assessor estimates the Full Market Value of this property as of July 1, 2012 was:

If you feel your assessment is too high, you have the right to seek a reduction in the future. For further information, please talk to your assessor or go to www.cattco.org/real_property. Please note that the period for filing complaints

on the above assessment has passed.

Exemption	Value	Tax Purpose	Full Value Estimate	Exemption	Value	Tax Purpose	Full Value Estimate
Exchiption	v aruc	Tux Turpose	I dii value Estillate	Excliption	v aruc	Tax Turpose	Tull value Estillate

PROPERTY TAXES <u>Taxing Purpose</u>	Total Tax Levy	% Change From <u>Prior Year</u>	Taxable Assessed Value or Units	Rates per \$1000 or per Unit	Tax Amount
County Tax - 2014	1,022,579	5.0	33,700.00	13.406789	451.81
Medicaid	600,078	-2.0	33,700.00	7.867488	265.13
Town Tax - 2014	414,872	36.5	33,700.00	5.419489	182.64
School Relevy					1,427.63
West Valley Fire TO	OTAL 167,093	0.0	33,700.00	2.094571	70.59
If 65 or over, and this is y	our primary residence, you may be				
eligible for a Sr. Citizen e	exemption. You must apply by 3/1.				
For more information, call your assessor at 716/942-6016					
Town Clerk/Tax Collector Office has been moved to the					
Front of the building, Plea	ase use front door.				

Property description(s): 44 05 06

PENALTY SCHEDULE	Penalty/Interest	Amount	Total Due	TOTAL TAXES DIE
Due By: 01/31/2014	0.00	2,397.80	2,397.80	TOTAL TAXES DUE
02/28/2014	23.98	2,397.80	2,421.78	
03/31/2014	47.96	2,397.80	2,445.76	

\$2,397.80

Apply For Third Party Notification By: 11/30/2014

CHECK BOX [] AND RETURN ENTIRE BILL FOR RECEIPT

Bill No. 000764 2014 TOWN & COUNTY TAXES 042200 RECEIVER'S STUB 28.004-2-21 Town of: Ashford Pay By: 01/31/2014 **Bank Code** 0.00 2,397.80 2,397.80 School: West Valley Central 02/28/2014 23.98 2,397.80 2,421.78 Property Address: Us Rte 219 TOTAL TAXES DUE 03/31/2014 47.96 2,397.80 2,445.76 \$2,397.80

Lemere Jeffrey D Lemere Robert F 210 Long Ave Hamburg, NY 14075



* For Fiscal Year 01/01/2014 to 12/31/2014

* Warrant Date 12/11/2013

Bill No. Sequence No.

000765 670

Page No.

1 of 1

MAKE CHECKS PAYABLE TO:

Patricia R Dashnaw, Tax Coll PO Box 306

West Valley, NY 14171

716-942-6016 ext 8

TO PAY IN PERSON

Ashford Community Center 9377 Route 240 West Valley Jan Tu/Th 8-5 W 5-7 Sat 9-11 Feb Tu 8-2 Th 12-5

Mar Tu 8-2 Th 12-5

Levan Jerome 84 Fair Oak Ln Cheektowaga, NY 14227

SWIS S/B/L ADDRESS & LEGAL DESCRIPTION & CK DIGIT

11.003-1-25 042200 Address: Nys Rte 240 Town of: Ashford

Griffith Institute School:

NYS Tax & Finance School District Code:

314 - Rural vac<10 Roll Sect. 1 Parcel Acreage: 7.74

10,800

62.00

17,419

Account No.

Bank Code

Estimated State Aid:

CNTY 19,991,024

TOWN 144,476

PROPERTY TAXPAYER'S BILL OF RIGHTS

The Total Assessed Value of this property is:

The Uniform Percentage of Value used to establish assessments in your municipality was: The assessor estimates the Full Market Value of this property as of July 1, 2012 was:

If you feel your assessment is too high, you have the right to seek a reduction in the future. For further information, please talk to your assessor or go to www.cattco.org/real_property. Please note that the period for filing complaints on the above assessment has passed.

Exemption	<u>Value</u>	Tax Purpose	Full Value Estimate	Exemption	Value	Tax Purpose	Full Value Estimate
------------------	--------------	-------------	---------------------	------------------	-------	-------------	---------------------

PROPERTY TAXES Taxing Purpose		Total Tax Levy	% Change From <u>Prior Year</u>	Taxable Assessed Value or Units	Rates per \$1000 or per Unit	Tax Amount
County Tax - 2014		1,022,579	5.0	10,800.00	13.406789	144.79
Medicaid		600,078	-2.0	10,800.00	7.867488	84.97
Town Tax - 2014		414,872	36.5	10,800.00	5.419489	58.53
West Valley Fire	TOTAL	167,093	0.0	10,800.00	2.094571	22.62
If 65 or over, and this is	s your primary	residence, you may be				
eligible for a Sr. Citizen exemption. You must apply by 3/1.						
For more information, o	call your assess	or at 716/942-6016				
Town Clerk/Tax Collec	ctor Office has l	been moved to the				

Property description(s): 59 06 06

Front of the building. Please use front door.

PENALTY SCHEDULE	Penaity/Interest	<u>Amount</u>	Total Due
Due By: 01/31/2014	0.00	310.91	310.91
02/28/2014	3.11	310.91	314.02
03/31/2014	6.22	310.91	317.13

TOTAL TAXES DUE

\$310.91

Apply For Third Party Notification By: 11/30/2014

CHECK BOX [] AND RETURN ENTIRE BILL FOR RECEIPT

Bill No. 2014 TOWN & COUNTY TAXES 000765 042200 11.003-1-25 RECEIVER'S STUB Ashford Town of: 310.91 Bank Code Pay By: 01/31/2014 0.00 310.91 School: Griffith Institute 02/28/2014 3.11 310.91 314.02 Property Address: TOTAL TAXES DUE Nys Rte 240 03/31/2014 310.91 317.13 6.22 \$310.91

Levan Jerome 84 Fair Oak Ln Cheektowaga, NY 14227



* For Fiscal Year 01/01/2014 to 12/31/2014

* Warrant Date 12/11/2013

Bill No. Sequence No.

000767

Page No.

671 1 of 1

MAKE CHECKS PAYABLE TO:

Patricia R Dashnaw, Tax Coll PO Box 306

West Valley, NY 14171

716-942-6016 ext 8

TO PAY IN PERSON

Ashford Community Center 9377 Route 240 West Valley Jan Tu/Th 8-5 W 5-7 Sat 9-11

Feb Tu 8-2 Th 12-5

Mar Tu 8-2 Th 12-5

Lillis Jovce

1207 22Nd Ave West Ave Palmetto, FL 34221

SWIS S/B/L ADDRESS & LEGAL DESCRIPTION & CK DIGIT

19.004-1-17 042200 Address: Us Rte 219 Town of: Ashford

West Valley Central School:

NYS Tax & Finance School District Code:

5,700

62.00

314 - Rural vac<10 Roll Sect. 1

3.95

Parcel Acreage:

Account No. 0267

Estimated State Aid:

Bank Code

CNTY 19,991,024

TOWN 144,476

PROPERTY TAXPAYER'S BILL OF RIGHTS

The Total Assessed Value of this property is:

The Uniform Percentage of Value used to establish assessments in your municipality was:

The assessor estimates the Full Market Value of this property as of July 1, 2012 was:

9,194 If you feel your assessment is too high, you have the right to seek a reduction in the future. For further information, please talk to your assessor or go to www.cattco.org/real_property. Please note that the period for filing complaints

on the above assessment has passed.

Exemption	Value	Tax Purpose	Full Value Estimate	Exemption	Value	Tax Purpose	Full Value Estimate
Exchiption	v aruc	Tux Turpose	I dii value Estillate	Excliption	v aruc	Tax Turpose	Tull value Estillate

PROPERTY TAXES <u>Taxing Purpose</u>	Total Tax Levy	% Change From <u>Prior Year</u>	Taxable Assessed Value or Units	Rates per \$1000 or per Unit	Tax Amount
County Tax - 2014	1,022,579	5.0	5,700.00	13.406789	76.42
Medicaid	600,078	-2.0	5,700.00	7.867488	44.84
Town Tax - 2014	414,872	36.5	5,700.00	5.419489	30.89
School Relevy					241.47
West Valley Fire TO	TAL 167,093	0.0	5,700.00	2.094571	11.94
If 65 or over, and this is yo	ur primary residence, you may be				
eligible for a Sr. Citizen ex	emption. You must apply by 3/1.				
For more information, call your assessor at 716/942-6016					
Town Clerk/Tax Collector Office has been moved to the					
Front of the building. Pleas	e use front door.				

Property description(s): 63

PENALTY SCHEDULE	Penaity/Interest	<u>Amount</u>	Total Due
Due By: 01/31/2014	0.00	405.56	405.56
02/28/2014	4.06	405.56	409.62
03/31/2014	8.11	405.56	413.67

TOTAL TAXES DUE

\$405.56

Apply For Third Party Notification By: 11/30/2014

CHECK BOX [] AND RETURN ENTIRE BILL FOR RECEIPT

2014 TOWN & COUNTY TAXES RECEIVER'S STUB

Pay By: 01/31/2014 0.00 405.56 405.56 02/28/2014 4.06 405.56 409.62 03/31/2014 405.56 413.67 8.11

Bill No. 000767 042200 19.004-1-17

Bank Code

TOTAL TAXES DUE

\$405.56

Lillis Joyce 1207 22Nd Ave West Ave Palmetto, FL 34221

Town of:

School:

Property Address:

Ashford

Us Rte 219

West Valley Central



* For Fiscal Year 01/01/2014 to 12/31/2014

* Warrant Date 12/11/2013

Bill No. Sequence No.

000768

Page No.

MAKE CHECKS PAYABLE TO:

Patricia R Dashnaw, Tax Coll PO Box 306

716-942-6016 ext 8

West Valley, NY 14171

TO PAY IN PERSON

Ashford Community Center 9377 Route 240 West Valley Jan Tu/Th 8-5 W 5-7 Sat 9-11 Feb Tu 8-2 Th 12-5 Mar Tu 8-2 Th 12-5

Lindstrom Kenneth 7314 Boston State Rd Hamburg, NY 14075

SWIS S/B/L ADDRESS & LEGAL DESCRIPTION & CK DIGIT

19.002-1-4.24 042200 Address: Us Rte 219 Town of: Ashford

West Valley Central School:

NYS Tax & Finance School District Code:

323 - Vacant rural Roll Sect. 1

11.43

Parcel Acreage: Account No.

Bank Code

CNTY 19,991,024 **Estimated State Aid:** 4,000

62.00

6,452

TOWN 144,476

PROPERTY TAXPAYER'S BILL OF RIGHTS

The Total Assessed Value of this property is:

The Uniform Percentage of Value used to establish assessments in your municipality was: The assessor estimates the Full Market Value of this property as of July 1, 2012 was:

If you feel your assessment is too high, you have the right to seek a reduction in the future. For further information, please talk to your assessor or go to www.cattco.org/real_property. Please note that the period for filing complaints on the above assessment has passed.

Value Tax Purpose Full Value Estimate Value Exemption Exemption Tax Purpose Full Value Estimate Ag Dist 860 CO/TOWN/SCH 1,387

PROPERTY TAXES <u>Taxing Purpose</u>	Total Tax Levy	% Change From <u>Prior Year</u>	Taxable Assessed Value or Units	Rates per \$1000 or per Unit	Tax Amount
County Tax - 2014	1,022,579	5.0	3,140.00	13.406789	42.10
Medicaid	600,078	-2.0	3,140.00	7.867488	24.70
Town Tax - 2014	414,872	36.5	3,140.00	5.419489	17.02
If 65 or over, and this is your pri	imary residence, you may be				
eligible for a Sr. Citizen exempt	ion. You must apply by 3/1.				
For more information, call your	assessor at 716/942-6016				
Town Clerk/Tax Collector Offic	e has been moved to the				

MAY BE SUBJECT TO PAYMENT UNDER AG DIST LAW UNTIL 2017

Property description(s): 75,76-6-6

Front of the building. Please use front door.

PENALTY SCHEDULE	Penalty/Interest	Amount	Total Due	TOTAL TAXES DIE
Due By: 01/31/2014	0.00	83.82	83.82	TOTAL TAXES DUE
02/28/2014	0.84	83.82	84.66	
03/31/2014	1.68	83.82	85.50	

\$83.82

Apply For Third Party Notification By: 11/30/2014

CHECK BOX [] AND RETURN ENTIRE BILL FOR RECEIPT

Bill No. 000768 2014 TOWN & COUNTY TAXES 042200 19.002-1-4.24 RECEIVER'S STUB Ashford Town of: 83.82 Bank Code Pay By: 01/31/2014 0.00 83.82 School: West Valley Central 02/28/2014 0.84 83.82 84.66 Property Address: Us Rte 219 TOTAL TAXES DUE 03/31/2014 83.82 85.50 1.68 \$83.82

Lindstrom Kenneth 7314 Boston State Rd Hamburg, NY 14075



* For Fiscal Year 01/01/2014 to 12/31/2014

* Warrant Date 12/11/2013

Bill No. Sequence No.

000769 673

Page No.

1 of 1

MAKE CHECKS PAYABLE TO:

Patricia R Dashnaw, Tax Coll PO Box 306

West Valley, NY 14171

716-942-6016 ext 8

TO PAY IN PERSON

Ashford Community Center 9377 Route 240 West Valley Jan Tu/Th 8-5 W 5-7 Sat 9-11

Feb Tu 8-2 Th 12-5 Mar Tu 8-2 Th 12-5

Lindstrom Kenneth 7314 Boston State Rd Hamburg, NY 14075

SWIS S/B/L ADDRESS & LEGAL DESCRIPTION & CK DIGIT

19.002-1-4.25 042200 Address: Us Rte 219 Town of: Ashford

West Valley Central School:

NYS Tax & Finance School District Code:

314 - Rural vac<10 Roll Sect. 1

Parcel Acreage: 9.35

Account No.

Bank Code

CNTY 19,991,024 **Estimated State Aid:** 7,900

62.00

12,742

TOWN 144,476

PROPERTY TAXPAYER'S BILL OF RIGHTS

The Total Assessed Value of this property is:

The Uniform Percentage of Value used to establish assessments in your municipality was: The assessor estimates the Full Market Value of this property as of July 1, 2012 was:

If you feel your assessment is too high, you have the right to seek a reduction in the future. For further information, please talk to your assessor or go to www.cattco.org/real_property. Please note that the period for filing complaints on the above assessment has passed.

Town Clerk/Tax Collector Office has been moved to the

Front of the building. Please use front door.

Value Tax Purpose Full Value Estimate Value Exemption Exemption Tax Purpose Full Value Estimate Ag Dist 4,394 CO/TOWN/SCH 7,087

PROPERTY TAXES		% Change From	Taxable Assessed Value or Units	Rates per \$1000		
Taxing Purpose	Total Tax Levy	Prior Year		or per Unit	Tax Amount	
County Tax - 2014	1,022,579	5.0	3,506.00	13.406789	47.00	
Medicaid	600,078	-2.0	3,506.00	7.867488	27.58	
Town Tax - 2014	414,872	36.5	3,506.00	5.419489	19.00	
If 65 or over, and this is your prima	ary residence, you may be					
eligible for a Sr. Citizen exemption. You must apply by 3/1.						
For more information, call your ass	essor at 716/942-6016					

MAY BE SUBJECT TO PAYMENT UNDER AG DIST LAW UNTIL 2017

Property description(s): 75,76-6-6

PENALTY SCHEDULE	Penalty/Interest	Amount	Total Due	TOTAL TAVES DUE
Due By: 01/31/2014	0.00	93.58	93.58	TOTAL TAXES DUE
02/28/2014	0.94	93.58	94.52	
03/31/2014	1.87	93.58	95.45	

\$93.58

Apply For Third Party Notification By: 11/30/2014

CHECK BOX [] AND RETURN ENTIRE BILL FOR RECEIPT

Bill No. 000769 2014 TOWN & COUNTY TAXES 042200 19.002-1-4.25 RECEIVER'S STUB Ashford Town of: Pay By: 01/31/2014 Bank Code 0.00 93.58 93.58 School: West Valley Central 02/28/2014 0.94 93.58 94.52 Property Address: Us Rte 219 TOTAL TAXES DUE 95.45 03/31/2014 1.87 93.58 \$93.58

Lindstrom Kenneth 7314 Boston State Rd Hamburg, NY 14075



* For Fiscal Year 01/01/2014 to 12/31/2014

* Warrant Date 12/11/2013

Bill No. Sequence No.

9.00

000770

Page No.

674 1 of 2

MAKE CHECKS PAYABLE TO:

Patricia R Dashnaw, Tax Coll

PO Box 306

716-942-6016 ext 8

West Valley, NY 14171

TO PAY IN PERSON

Ashford Community Center 9377 Route 240 West Valley Jan Tu/Th 8-5 W 5-7 Sat 9-11

Feb Tu 8-2 Th 12-5 Mar Tu 8-2 Th 12-5

Lingenfelter Dwight J Lingenfelter Connie 4570 N Penn Ave

Independence, KS 67301-5906

SWIS S/B/L ADDRESS & LEGAL DESCRIPTION & CK DIGIT

042200 29.002-1-28

Address: 5373 Ashford Hollow Rd

Town of: Ashford

West Valley Central School:

NYS Tax & Finance School District Code:

65,200

62.00

105,161

210 - 1 Family Res Roll Sect. 1

Parcel Acreage: Account No.

Bank Code

Estimated State Aid:

CNTY 19,991,024

TOWN 144,476

PROPERTY TAXPAYER'S BILL OF RIGHTS

The Total Assessed Value of this property is:

The Uniform Percentage of Value used to establish assessments in your municipality was: The assessor estimates the Full Market Value of this property as of July 1, 2012 was:

If you feel your assessment is too high, you have the right to seek a reduction in the future. For further information, please talk to your assessor or go to www.cattco.org/real_property. Please note that the period for filing complaints

on the above assessment has passed. Value Tax Purnose Exemption

_	on the above abbed	,,,,,,,,,,,,,,,,,,,,,,,,,,,,,,,,,,,,,,,	is pussed.					
_	Exemption	Value	Tax Purpose	Full Value Estimate	<u>Exemption</u>	Value	Tax Purpose	Full Value Estimate

PROPERTY TAXE <u>Taxing Purpose</u>	<u> </u>	Total Tax Levy	% Change From <u>Prior Year</u>	Taxable Assessed Value or Units	Rates per \$1000 or per Unit	Tax Amount
County Tax - 2014		1,022,579	5.0	65,200.00	13.406789	874.12
Medicaid		600,078	-2.0	65,200.00	7.867488	512.96
Town Tax - 2014		414,872	36.5	65,200.00	5.419489	353.35
School Relevy						2,762.06
West Valley Fire	TOTAL	167,093	0.0	65,200.00	2.094571	136.57
West Valley Light	TOTAL	9,239	0.0	45,640.00	.743235	33.92

If 65 or over, and this is your primary residence, you may be eligible for a Sr. Citizen exemption. You must apply by 3/1. For more information, call your assessor at 716/942-6016

Town Clerk/Tax Collector Office has been moved to the

Front of the building. Please use front door.

Taxes from one or more prior levies remain due and owing as of 12/10/12. For payment information contact the County Treasurers

Property description(s): 13 05 06

PENALTY SCHEDULE Penalty/Interest Amount **Total Due**

Due By:

Apply For Third Party Notification By: 11/30/2014

CHECK BOX [] AND RETURN ENTIRE BILL FOR RECEIPT

2014 TOWN & COUNTY TAXES RECEIVER'S STUB

Ashford Town of:

School: West Valley Central Property Address: 5373 Ashford Hollow Rd

Lingenfelter Dwight J Lingenfelter Connie 4570 N Penn Ave Independence, KS 67301-5906 Pay By:

Bill No. 000770 042200 29.002-1-28

Bank Code

TOTAL TAXES DUE \$4,672.98

** Prior Taxes Due **



* For Fiscal Year 01/01/2014 to 12/31/2014

* Warrant Date 12/11/2013

Bill No. Sequence No.

000770 675

Page No. 2 of 2

MAKE CHECKS PAYABLE TO:

Patricia R Dashnaw, Tax Coll

PO Box 306

West Valley, NY 14171

716-942-6016 ext 8

TO PAY IN PERSON

Ashford Community Center 9377 Route 240 West Valley Jan Tu/Th 8-5 W 5-7 Sat 9-11

Feb Tu 8-2 Th 12-5 Mar Tu 8-2 Th 12-5

Lingenfelter Dwight J Lingenfelter Connie 4570 N Penn Ave

Independence, KS 67301-5906

SWIS S/B/L ADDRESS & LEGAL DESCRIPTION & CK DIGIT

29.002-1-28 042200

Address: 5373 Ashford Hollow Rd

Town of: Ashford

West Valley Central School:

NYS Tax & Finance School District Code:

65,200

62.00

105,161

210 - 1 Family Res Roll Sect. 1 Parcel Acreage: 9.00

Account No.

Bank Code

Estimated State Aid:

CNTY 19,991,024

TOWN 144,476

PROPERTY TAXPAYER'S BILL OF RIGHTS

The Total Assessed Value of this property is:

The Uniform Percentage of Value used to establish assessments in your municipality was: The assessor estimates the Full Market Value of this property as of July 1, 2012 was:

If you feel your assessment is too high, you have the right to seek a reduction in the future. For further information, please talk to your assessor or go to www.cattco.org/real_property. Please note that the period for filing complaints

on the above assessment has passed.

Value Tax Purpose Full Value Estimate Value Exemption Exemption Tax Purpose

PROPERTY TAXES

Taxing Purpose Total Tax Levy % Change From **Prior Year**

Taxable Assessed Value or Units

Rates per \$1000 or per Unit

Tax Amount

Full Value Estimate

Property description(s): 13 05 06

PENALTY SCHEDULE	Penalty/Interest	Amount	Total Due
Due By: 01/31/2014	0.00	4,672.98	4,672.98
02/28/2014	46.73	4,672.98	4,719.71
03/31/2014	93.46	4,672.98	4,766.44

TOTAL TAXES DUE

\$4,672.98

Apply For Third Party Notification By: 11/30/2014

CHECK BOX [] AND RETURN ENTIRE BILL FOR RECEIPT

2014 TOWN & COUNTY TAXES

RECEIVER'S STUB

Pay By: 01/31/2014 0.00 02/28/2014

03/31/2014

46.73 93.46 4,672,98 4.672.98 4,672.98 4,719.71 4,672.98 4,766.44

Bill No. 042200

000770 29.002-1-28

Bank Code

TOTAL TAXES DUE \$4,672.98

** Prior Taxes Due **

Lingenfelter Dwight J Lingenfelter Connie 4570 N Penn Ave Independence, KS 67301-5906

Town of:

School:

Property Address:

Ashford

West Valley Central

5373 Ashford Hollow Rd



* For Fiscal Year 01/01/2014 to 12/31/2014

* Warrant Date 12/11/2013

Bill No. Sequence No.

000771

676

Page No. 1 of 1

MAKE CHECKS PAYABLE TO:

Patricia R Dashnaw, Tax Coll PO Box 306

716-942-6016 ext 8

West Valley, NY 14171

TO PAY IN PERSON

Ashford Community Center 9377 Route 240 West Valley Jan Tu/Th 8-5 W 5-7 Sat 9-11 Feb Tu 8-2 Th 12-5 Mar Tu 8-2 Th 12-5

Lipka Donald J Springville, NY 14141

Lipka Connie M 5119 Folts Rd

SWIS S/B/L ADDRESS & LEGAL DESCRIPTION & CK DIGIT

11.002-2-13 042200 Address: 5119 Folts Rd Town of: Ashford

West Valley Central School:

NYS Tax & Finance School District Code:

23,800

62.00

38,387

270 - Mfg housing Roll Sect. 1 **Parcel Dimensions:** 80.00 X 275.00

Account No.

Bank Code

Estimated State Aid:

CNTY 19,991,024

TOWN 144,476

PROPERTY TAXPAYER'S BILL OF RIGHTS

The Total Assessed Value of this property is: The Uniform Percentage of Value used to establish assessments in your municipality was:

The assessor estimates the Full Market Value of this property as of July 1, 2012 was:

If you feel your assessment is too high, you have the right to seek a reduction in the future. For further information, please talk to your assessor or go to www.cattco.org/real_property. Please note that the period for filing complaints on the above assessment has passed.

Exemption	<u>Value</u>	Tax Purpose	Full Value Estimate	<u>Exemption</u>	<u>Value</u>	Tax Purpose	Full Value Estimate

PROPERTY TAXES <u>Taxing Purpose</u>	Total Tax Levy	% Change From <u>Prior Year</u>	Taxable Assessed Value or Units	Rates per \$1000 or per Unit	Tax Amount
County Tax - 2014	1,022,579	5.0	23,800.00	13.406789	319.08
Medicaid	600,078	-2.0	23,800.00	7.867488	187.25
Town Tax - 2014	414,872	36.5	23,800.00	5.419489	128.98
West Valley Fire TOTAL	167,093	0.0	23,800.00	2.094571	49.85
If 65 or over, and this is your prin	nary residence, you may be				
eligible for a Sr. Citizen exemption	on. You must apply by 3/1.				
For more information, call your a	ssessor at 716/042 6016				

For more information, call your assessor at 716/942-6016 Town Clerk/Tax Collector Office has been moved to the

Front of the building. Please use front door. Taxes from one or more prior levies remain due and owing as of

12/10/12. For payment information contact the County Treasurers

Office at 716/701-3296 or 716/938-2290.

CONTINUED FAILURE TO PAY ALL OF THE TAXES LEVIED AGAINST THE

Property description(s): 39 06 06

PENALTY SCHEDULE	Penalty/Interest	<u>Amount</u>	Total Due
Due By: 01/31/2014	0.00	685.16	685.16
02/28/2014	6.85	685.16	692.01
03/31/2014	13.70	685.16	698.86

TOTAL TAXES DUE

\$685.16

Apply For Third Party Notification By: 11/30/2014

CHECK BOX [] AND RETURN ENTIRE BILL FOR RECEIPT

2014 TOWN & COUNTY TAXES RECEIVER'S STUB Ashford Town of:

School: West Valley Central Property Address: 5119 Folts Rd

Lipka Donald J Lipka Connie M 5119 Folts Rd Springville, NY 14141 Pay By: 01/31/2014 0.00 685.16 685.16 02/28/2014 6.85 685.16 692.01 03/31/2014 13.70 685.16 698.86

Bill No. 000771 042200 11.002-2-13 **Bank Code**

TOTAL TAXES DUE \$685.16

** Prior Taxes Due **



* For Fiscal Year 01/01/2014 to 12/31/2014

* Warrant Date 12/11/2013

Bill No. Sequence No.

000773

Page No.

677 1 of 1

MAKE CHECKS PAYABLE TO:

Patricia R Dashnaw, Tax Coll PO Box 306

West Valley, NY 14171

716-942-6016 ext 8

TO PAY IN PERSON

Ashford Community Center 9377 Route 240 West Valley Jan Tu/Th 8-5 W 5-7 Sat 9-11 Feb Tu 8-2 Th 12-5

Mar Tu 8-2 Th 12-5

Lloyd Barbara Lloyd Deborah A 10028 Dutch Hill Rd West Valley, NY 14171

SWIS S/B/L ADDRESS & LEGAL DESCRIPTION & CK DIGIT

19.002-1-26.3 042200

Address: 10028 Dutch Hill Rd

Town of: Ashford

West Valley Central School:

NYS Tax & Finance School District Code:

15.000

62.00

24,194

270 - Mfg housing Roll Sect. 1

Parcel Acreage: Account No.

Bank Code

CNTY 19,991,024 **Estimated State Aid:**

5.80

TOWN 144,476

PROPERTY TAXPAYER'S BILL OF RIGHTS

The Total Assessed Value of this property is:

Town Clerk/Tax Collector Office has been moved to the

Front of the building. Please use front door.

The Uniform Percentage of Value used to establish assessments in your municipality was:

The assessor estimates the Full Market Value of this property as of July 1, 2012 was:

If you feel your assessment is too high, you have the right to seek a reduction in the future. For further information,

please talk to your assessor or go to www.cattco.org/real_property. Please note that the period for filing complaints on the above assessment has passed.

Exemption	<u>Value</u> <u>Tax Purpose</u>	Full Value Estimate	<u>Exemption</u>	Value	Tax Purpose	Full Value Estimate
Aged C	6,000 COUNTY	9,677				

PROPERTY TAXES Taxing Purpose	Total Tax Levy	% Change From Prior Year	Taxable Assessed Value or Units	Rates per \$1000 or per Unit	Tax Amount	
		<u> </u>				
County Tax - 2014	1,022,579	5.0	9,000.00	13.406789	120.66	
Medicaid	600,078	-2.0	9,000.00	7.867488	70.81	
Town Tax - 2014	414,872	36.5	15,000.00	5.419489	81.29	
West Valley Fire TOTAL	L 167,093	0.0	15,000.00	2.094571	31.42	
If 65 or over, and this is your primary residence, you may be						
eligible for a Sr. Citizen exemp	otion. You must apply by 3/1.					
For more information, call you	r assessor at 716/942-6016					

Property description(s): 71 06 06

PENALTY SCHEDULE	Penalty/Interest	<u>Amount</u>	Total Due
Due By: 01/31/2014	0.00	304.18	304.18
02/28/2014	3.04	304.18	307.22
03/31/2014	6.08	304.18	310.26

TOTAL TAXES DUE

\$304.18

Apply For Third Party Notification By: 11/30/2014

CHECK BOX [] AND RETURN ENTIRE BILL FOR RECEIPT

Bill No. 000773 2014 TOWN & COUNTY TAXES 042200 19.002-1-26.3 RECEIVER'S STUB Town of: Ashford Pay By: 01/31/2014 **Bank Code** 0.00 304.18 304.18 School: West Valley Central 02/28/2014 3.04 304.18 307.22 Property Address: 10028 Dutch Hill Rd TOTAL TAXES DUE 03/31/2014 304.18 310.26 6.08 \$304.18

Lloyd Barbara Lloyd Deborah A 10028 Dutch Hill Rd West Valley, NY 14171



* For Fiscal Year 01/01/2014 to 12/31/2014

* Warrant Date 12/11/2013

Bill No. Sequence No.

000774 678

Page No. 1 of 1

MAKE CHECKS PAYABLE TO:

Patricia R Dashnaw, Tax Coll PO Box 306

West Valley, NY 14171

716-942-6016 ext 8

TO PAY IN PERSON

Ashford Community Center 9377 Route 240 West Valley Jan Tu/Th 8-5 W 5-7 Sat 9-11

Feb Tu 8-2 Th 12-5 Mar Tu 8-2 Th 12-5

Locicero Jovce 8961 Nys 240

West Valley, NY 14171

SWIS S/B/L ADDRESS & LEGAL DESCRIPTION & CK DIGIT

29.004-1-1.2 042200

Address: 8961 Nys Rte 240

Town of: Ashford

School: West Valley Central

NYS Tax & Finance School District Code:

113,700

183.387

62.00

210 - 1 Family Res Roll Sect. 1

Parcel Acreage:

Account No.

Bank Code

CNTY 19,991,024 **Estimated State Aid:**

2.00

TOWN 144,476

PROPERTY TAXPAYER'S BILL OF RIGHTS

The Total Assessed Value of this property is:

Town Clerk/Tax Collector Office has been moved to the

Front of the building. Please use front door.

The Uniform Percentage of Value used to establish assessments in your municipality was:

The assessor estimates the Full Market Value of this property as of July 1, 2012 was:

If you feel your assessment is too high, you have the right to seek a reduction in the future. For further information, please talk to your assessor or go to www.cattco.org/real_property. Please note that the period for filing complaints on the above assessment has passed.

Value Tax Purpose Full Value Estimate Value Exemption Exemption Tax Purpose Full Value Estimate

PROPERTY TAXES		% Change From	Taxable Assessed Value or Units	Rates per \$1000	
Taxing Purpose	Total Tax Levy	Prior Year		or per Unit	Tax Amount
County Tax - 2014	1,022,579	5.0	113,700.00	13.406789	1,524.35
Medicaid	600,078	-2.0	113,700.00	7.867488	894.53
Town Tax - 2014	414,872	36.5	113,700.00	5.419489	616.20
West Valley Fire TOTAL	167,093	0.0	113,700.00	2.094571	238.15
If 65 or over, and this is your pri	mary residence, you may be				
eligible for a Sr. Citizen exempti	ion. You must apply by 3/1.				
For more information, call your	assessor at 716/942-6016				

Property description(s): 12 05 06

PENALTY SCHEDULE	Penalty/Interest	Amount	Total Due
Due By: 01/31/2014	0.00	3,273.23	3,273.23
02/28/2014	32.73	3,273.23	3,305.96
03/31/2014	65.46	3,273,23	3,338,69

TOTAL TAXES DUE

\$3,273.23

Apply For Third Party Notification By: 11/30/2014

8961 Nys Rte 240

CHECK BOX [] AND RETURN ENTIRE BILL FOR RECEIPT

2014 TOWN & COUNTY TAXES RECEIVER'S STUB Ashford Town of: School: West Valley Central

Pay By: 01/31/2014 0.00 3,273,23 3,273,23 02/28/2014 32.73 3,273.23 03/31/2014

3,305.96 TOTAL TAXES DUE 65.46 3,338.69 3.273.23

\$3,273.23

042200 29.004-1-1.2

000774

Bill No.

Bank Code

Locicero Joyce 8961 Nys 240 West Valley, NY 14171

Property Address:



* For Fiscal Year 01/01/2014 to 12/31/2014

* Warrant Date 12/11/2013

Bill No. Sequence No.

000775 679

Page No. 1 of 1

MAKE CHECKS PAYABLE TO:

Patricia R Dashnaw, Tax Coll PO Box 306

West Valley, NY 14171

716-942-6016 ext 8

TO PAY IN PERSON

Mar Tu 8-2 Th 12-5

Ashford Community Center 9377 Route 240 West Valley Jan Tu/Th 8-5 W 5-7 Sat 9-11 Feb Tu 8-2 Th 12-5

Lockard Marlene D Springville, NY 14141

6779 Cross Rd

SWIS S/B/L ADDRESS & LEGAL DESCRIPTION & CK DIGIT

19.002-1-7.1 042200 Address: 6779 Cross Rd Town of: Ashford

West Valley Central School:

NYS Tax & Finance School District Code:

54,000

62.00

87.097

210 - 1 Family Res Roll Sect. 1 2.10

Parcel Acreage: Account No.

Bank Code

Estimated State Aid:

CNTY 19,991,024

TOWN 144,476

PROPERTY TAXPAYER'S BILL OF RIGHTS

The Total Assessed Value of this property is:

The Uniform Percentage of Value used to establish assessments in your municipality was: The assessor estimates the Full Market Value of this property as of July 1, 2012 was:

If you feel your assessment is too high, you have the right to seek a reduction in the future. For further information, please talk to your assessor or go to www.cattco.org/real_property. Please note that the period for filing complaints on the above assessment has passed.

Exemption	Value	Tax Purpose	Full Value Estimate	Exemption	Value	Tax Purpose	Full Value Estimate
Exchiption	v aruc	Tux Turpose	I dii value Estillate	Excliption	v aruc	Tax Turpose	Tull value Estillate

PROPERTY TAXES			% Change From	Taxable Assessed Value or Units	Rates per \$1000	
Taxing Purpose		Total Tax Levy	<u>Prior Year</u>		<u>or per Unit</u>	Tax Amount
County Tax - 2014		1,022,579	5.0	54,000.00	13.406789	723.97
Medicaid		600,078	-2.0	54,000.00	7.867488	424.84
Town Tax - 2014		414,872	36.5	54,000.00	5.419489	292.65
West Valley Fire	TOTAL	167,093	0.0	54,000.00	2.094571	113.11
If 65 or over, and this is your primary residence, you may be						
eligible for a Sr. Citizen exemption. You must apply by 3/1.						
For more information, call your assessor at 716/942-6016						
Town Clerk/Tax Collec	tor Office has	been moved to the				

Property description(s): 72/76/77 06 06

Front of the building. Please use front door.

Penaity/Interest	Amount	<u> 1 otal Due</u>
0.00	1,554.57	1,554.57
15.55	1,554.57	1,570.12
31.09	1,554.57	1,585.66
	0.00 15.55	0.00 1,554.57 15.55 1,554.57

TOTAL TAXES DUE

\$1,554.57

Apply For Third Party Notification By: 11/30/2014

CHECK BOX [] AND RETURN ENTIRE BILL FOR RECEIPT

Bill No. 000775 2014 TOWN & COUNTY TAXES 042200 19.002-1-7.1 RECEIVER'S STUB Ashford Town of: Pay By: 01/31/2014 **Bank Code** 0.00 1.554.57 1,554.57 School: West Valley Central 02/28/2014 15.55 1,554.57 1,570.12 Property Address: 6779 Cross Rd TOTAL TAXES DUE 03/31/2014 31.09 1,554.57 1,585.66 \$1,554.57

Lockard Marlene D 6779 Cross Rd Springville, NY 14141



* For Fiscal Year 01/01/2014 to 12/31/2014

* Warrant Date 12/11/2013

Bill No. Sequence No.

17.55

000777

Page No.

680 1 of 1

MAKE CHECKS PAYABLE TO:

Patricia R Dashnaw, Tax Coll PO Box 306

West Valley, NY 14171

716-942-6016 ext 8

TO PAY IN PERSON

Ashford Community Center 9377 Route 240 West Valley Jan Tu/Th 8-5 W 5-7 Sat 9-11

Feb Tu 8-2 Th 12-5 Mar Tu 8-2 Th 12-5

Lugo Evelyn 15 Claire St Buffalo, NY 14210 SWIS S/B/L ADDRESS & LEGAL DESCRIPTION & CK DIGIT

042200 29.003-1-22.1 Address: Hebdon Rd **Town of:** Ashford

School: West Valley Central

NYS Tax & Finance School District Code:

22,300

62.00

35.968

312 - Vac w/imprv Roll Sect. 1

Parcel Acreage: Account No. 0599

Account No. 0399

Bank Code

Estimated State Aid:

CNTY 19,991,024

TOWN 144,476

PROPERTY TAXPAYER'S BILL OF RIGHTS

The Total Assessed Value of this property is:

The **Uniform Percentage of Value** used to establish assessments in your municipality was:

The assessor estimates the **Full Market Value** of this property **as of July 1, 2012 was:**

If you feel your assessment is too high, you have the right to seek a reduction in the future. For further information, please talk to your assessor or go to www.cattco.org/real_property. Please note that the period for filing complaints

on the above assessment has passed.

Exemption	Value	Tax Purpose	Full Value Estimate	Exemption	Value	Tax Purpose	Full Value Estimate
Exchiption	v aruc	Tux Turpose	I dii value Estillate	Excliption	v aruc	Tax Turpose	Tull value Estillate

PROPERTY TAXES	<u> </u>		% Change From	Taxable Assessed Value or Units	Rates per \$1000	
Taxing Purpose		Total Tax Levy	Prior Year		or per Unit	Tax Amount
County Tax - 2014		1,022,579	5.0	22,300.00	13.406789	298.97
Medicaid		600,078	-2.0	22,300.00	7.867488	175.44
Town Tax - 2014		414,872	36.5	22,300.00	5.419489	120.85
West Valley Fire	TOTAL	167,093	0.0	22,300.00	2.094571	46.71
If 65 or over, and this	is your primary i	residence, you may be				
eligible for a Sr. Citize	en exemption. Y	ou must apply by 3/1.				
For more information, call your assessor at 716/942-6016						
Town Clerk/Tax Collector Office has been moved to the						
Front of the building.	Please use front	door.				

Property description(s): 36 05 06

PENALTY SCHEDULE	Penalty/Interest	Amount	Total Due	TOTAL TAYES DIE
Due By: 01/31/2014	0.00	641.97	641.97	TOTAL TAXES DUE
02/28/2014	6.42	641.97	648.39	
03/31/2014	12.84	641.97	654.81	

\$641.97

Apply For Third Party Notification By: 11/30/2014

Taxes paid by _____CA CH

CHECK BOX [] AND RETURN ENTIRE BILL FOR RECEIPT

Bill No. 000777 2014 TOWN & COUNTY TAXES 042200 29.003-1-22.1 RECEIVER'S STUB Ashford Town of: Pay By: 01/31/2014 **Bank Code** 0.00 641.97 641.97 School: West Valley Central 02/28/2014 6.42 641.97 648.39 Property Address: Hebdon Rd TOTAL TAXES DUE 03/31/2014 12.84 641.97 654.81 \$641.97

Lugo Evelyn 15 Claire St Buffalo, NY 14210



* For Fiscal Year 01/01/2014 to 12/31/2014

* Warrant Date 12/11/2013

Bill No. Sequence No.

000778 681

Page No.

1 of 1

MAKE CHECKS PAYABLE TO:

Patricia R Dashnaw, Tax Coll PO Box 306

West Valley, NY 14171

716-942-6016 ext 8

TO PAY IN PERSON

Ashford Community Center 9377 Route 240 West Valley Jan Tu/Th 8-5 W 5-7 Sat 9-11

Feb Tu 8-2 Th 12-5 Mar Tu 8-2 Th 12-5

Lukowski Robert J 9106 Nys Rte 240 West Valley, NY 14171

SWIS S/B/L ADDRESS & LEGAL DESCRIPTION & CK DIGIT

29.002-1-16.4 042200

Address: 9106 Nys Rte 240

Town of: Ashford

School: West Valley Central

NYS Tax & Finance School District Code:

88,700

62.00

143.065

240 - Rural res Roll Sect. 1

Parcel Acreage: 1280

Account No.

Bank Code

CNTY 19,991,024 **Estimated State Aid:**

15.85

TOWN 144,476

PROPERTY TAXPAYER'S BILL OF RIGHTS

The Total Assessed Value of this property is:

The Uniform Percentage of Value used to establish assessments in your municipality was: The assessor estimates the Full Market Value of this property as of July 1, 2012 was:

If you feel your assessment is too high, you have the right to seek a reduction in the future. For further information, please talk to your assessor or go to www.cattco.org/real_property. Please note that the period for filing complaints on the above assessment has passed.

Value Tax Purpose Full Value Estimate Value Exemption Exemption Tax Purpose Full Value Estimate Wvet C/t 7,440 COUNTY/TOWN 12,000

PROPERTY TAXES	<u>S</u>		% Change From	Taxable Assessed Value or Units	Rates per \$1000	
Taxing Purpose		Total Tax Levy	Prior Year	Tunuse Tassessed Value of Chills	or per Unit	Tax Amount
County Tax - 2014		1,022,579	5.0	81,260.00	13.406789	1,089.44
Medicaid		600,078	-2.0	81,260.00	7.867488	639.31
Town Tax - 2014		414,872	36.5	81,260.00	5.419489	440.39
West Valley Fire	TOTAL	167,093	0.0	88,700.00	2.094571	185.79
West Valley Light	TOTAL	9,239	0.0	88,700.00	.743235	65.92
If 65 or over, and this	is your prima	ry residence, you may be				
aliaible for a Cr. Citia	on oxometica	V				

eligible for a Sr. Citizen exemption. You must apply by 3/1. For more information, call your assessor at 716/942-6016 Town Clerk/Tax Collector Office has been moved to the Front of the building. Please use front door.

Property description(s): 13 05 06

PENALTY SCHEDULE	Penalty/Interest	Amount	Total Due	TOTAL TAVES DUE
Due By: 01/31/2014	0.00	2,420.85	2,420.85	TOTAL TAXES DUE
02/28/2014	24.21	2,420.85	2,445.06	
03/31/2014	48.42	2,420.85	2,469.27	

\$2,420.85

Apply For Third Party Notification By: 11/30/2014

CHECK BOX [] AND RETURN ENTIRE BILL FOR RECEIPT

Bill No. 000778 2014 TOWN & COUNTY TAXES 042200 29.002-1-16.4 RECEIVER'S STUB Ashford Town of: Pay By: 01/31/2014 **Bank Code** 0.00 2,420.85 2,420.85 School: West Valley Central 02/28/2014 24.21 2,420.85 2,445.06 Property Address: 9106 Nys Rte 240 TOTAL TAXES DUE 03/31/2014 48.42 2,420.85 2,469.27 \$2,420.85

Lukowski Robert J 9106 Nys Rte 240 West Valley, NY 14171



* For Fiscal Year 01/01/2014 to 12/31/2014

* Warrant Date 12/11/2013

Bill No. Sequence No.

000781

Page No.

682 1 of 1

MAKE CHECKS PAYABLE TO:

Patricia R Dashnaw, Tax Coll PO Box 306

West Valley, NY 14171

716-942-6016 ext 8

TO PAY IN PERSON

Ashford Community Center 9377 Route 240 West Valley Jan Tu/Th 8-5 W 5-7 Sat 9-11

Feb Tu 8-2 Th 12-5 Mar Tu 8-2 Th 12-5

Lux Dolores E 9152 Nys Rte 240 PO Box 234

West Valley, NY 14171

SWIS S/B/L ADDRESS & LEGAL DESCRIPTION & CK DIGIT

29.002-1-23 042200

Address: 9152 Nys Rte 240

Town of: Ashford

School: West Valley Central

NYS Tax & Finance School District Code:

210 - 1 Family Res Roll Sect. 1 **Parcel Dimensions:** 150.00 X 210.00

Account No.

Bank Code

Estimated State Aid:

46,000

62.00

74.194

CNTY 19,991,024

TOWN 144,476

PROPERTY TAXPAYER'S BILL OF RIGHTS The Total Assessed Value of this property is:

The Uniform Percentage of Value used to establish assessments in your municipality was:

The assessor estimates the Full Market Value of this property as of July 1, 2012 was:

If you feel your assessment is too high, you have the right to seek a reduction in the future. For further information, please talk to your assessor or go to www.cattco.org/real_property. Please note that the period for filing complaints

on the above assessment has passed.

Value Tax Purpose Full Value Estimate Value Exemption Exemption Tax Purpose Full Value Estimate Wvet C/t 6,900 COUNTY/TOWN 11.129

PROPERTY TAXES Taxing Purpose	Total Tax Levy	% Change From <u>Prior Year</u>	Taxable Assessed Value or Units	Rates per \$1000 or per Unit	Tax Amount
County Tax - 2014	1,022,579	5.0	39,100.00	13.406789	524.21
Medicaid	600,078	-2.0	39,100.00	7.867488	307.62
Town Tax - 2014	414,872	36.5	39,100.00	5.419489	211.90
West Valley Fire TOTAL	167,093	0.0	46,000.00	2.094571	96.35
West Valley Light TOTAL	9,239	0.0	46,000.00	.743235	34.19
If 65 or over, and this is your primary	residence, vou may be				

eligible for a Sr. Citizen exemption. You must apply by 3/1. For more information, call your assessor at 716/942-6016 Town Clerk/Tax Collector Office has been moved to the Front of the building. Please use front door.

Property description(s): 13 05 06

PENALTY SCHEDULE	Penalty/Interest	Amount	Total Due	TOTAL TAYED DIE
Due By: 01/31/2014	0.00	1,174.27	1,174.27	TOTAL TAXES DUE
02/28/2014	11.74	1,174.27	1,186.01	
03/31/2014	23.49	1,174.27	1,197.76	

\$1,174.27

Apply For Third Party Notification By: 11/30/2014

CHECK BOX [] AND RETURN ENTIRE BILL FOR RECEIPT

Bill No. 000781 2014 TOWN & COUNTY TAXES 042200 RECEIVER'S STUB 29.002-1-23 Ashford Town of: Pay By: 01/31/2014 **Bank Code** 0.00 1.174.27 1.174.27 School: West Valley Central 02/28/2014 11.74 1,174.27 1,186.01 Property Address: 9152 Nys Rte 240 TOTAL TAXES DUE 03/31/2014 1,174.27 1,197.76 23.49 \$1,174.27

Lux Dolores E 9152 Nys Rte 240 PO Box 234 West Valley, NY 14171



* For Fiscal Year 01/01/2014 to 12/31/2014

* Warrant Date 12/11/2013

Bill No. Sequence No.

000784 683

Page No.

1 of 1

MAKE CHECKS PAYABLE TO:

Patricia R Dashnaw, Tax Coll

PO Box 306 West Valley, NY 14171

716-942-6016 ext 8

TO PAY IN PERSON

Ashford Community Center 9377 Route 240 West Valley Jan Tu/Th 8-5 W 5-7 Sat 9-11

Feb Tu 8-2 Th 12-5

Mar Tu 8-2 Th 12-5

Maclaughlin Charlotte Maclaughlin Daniel 5340 Gooseneck Rd West Valley, NY 14171 SWIS S/B/L ADDRESS & LEGAL DESCRIPTION & CK DIGIT

20.002-3-5 042200

Address: 5340 Gooseneck Rd

Town of: Ashford

West Valley Central School:

NYS Tax & Finance School District Code:

66,600

62.00

107,419

210 - 1 Family Res Roll Sect. 1

Parcel Acreage:

Account No.

Bank Code

CNTY 19,991,024 **Estimated State Aid:**

2.85

TOWN 144,476

PROPERTY TAXPAYER'S BILL OF RIGHTS

The Total Assessed Value of this property is:

The Uniform Percentage of Value used to establish assessments in your municipality was:

The assessor estimates the Full Market Value of this property as of July 1, 2012 was:

If you feel your assessment is too high, you have the right to seek a reduction in the future. For further information, please talk to your assessor or go to www.cattco.org/real_property. Please note that the period for filing complaints

on the above assessment has passed.

Town Clerk/Tax Collector Office has been moved to the

Front of the building. Please use front door.

Exemption	<u>Value Tax Purpose Full Value Estimate</u>	<u>Exemption</u>	<u>Value Tax Purpose Full Value Estimate</u>
Wvet C/t	7,440 COUNTY/TOWN 12,000	Dvet C/t	9,990 COUNTY/TOWN 16,113
Aged C	12,293 COUNTY 19,827		

PROPERTY TAXES Taxing Purpose		Total Tax Levy	% Change From <u>Prior Year</u>	Taxable Assessed Value or Units	Rates per \$1000 or per Unit	Tax Amount
County Tax - 2014		1,022,579	5.0	36,877.00	13.406789	494.40
Medicaid		600,078	-2.0	36,877.00	7.867488	290.13
Town Tax - 2014		414,872	36.5	49,170.00	5.419489	266.48
West Valley Fire 7	ΓΟΤΑL	167,093	0.0	66,600.00	2.094571	139.50
If 65 or over, and this is your primary residence, you may be						
eligible for a Sr. Citizen exemption. You must apply by 3/1.						
For more information, call your assessor at 716/942-6016						

Property description(s): 43 06 06

PENALTY SCHEDULE	renaity/interest	Amount	1 otal Due
Due By: 01/31/2014	0.00	1,190.51	1,190.51
02/28/2014	11.91	1,190.51	1,202.42
03/31/2014	23.81	1,190.51	1,214.32

TOTAL TAXES DUE

\$1,190.51

Apply For Third Party Notification By: 11/30/2014

CHECK BOX [] AND RETURN ENTIRE BILL FOR RECEIPT

Bill No. 000784 2014 TOWN & COUNTY TAXES 042200 RECEIVER'S STUB 20.002-3-5 Town of: Ashford Pay By: 01/31/2014 **Bank Code** 0.00 1.190.51 1.190.51 School: West Valley Central 02/28/2014 11.91 1,190.51 1,202.42 TOTAL TAXES DUE Property Address: 5340 Gooseneck Rd 03/31/2014 1,190.51 1,214.32 23.81 \$1,190.51

Maclaughlin Charlotte Maclaughlin Daniel 5340 Gooseneck Rd West Valley, NY 14171



* For Fiscal Year 01/01/2014 to 12/31/2014

* Warrant Date 12/11/2013

Bill No. Sequence No.

10.35

000786 684

Page No. 1 of 1

MAKE CHECKS PAYABLE TO:

Patricia R Dashnaw, Tax Coll PO Box 306

West Valley, NY 14171

716-942-6016 ext 8

Exemption

TO PAY IN PERSON

Ashford Community Center 9377 Route 240 West Valley Jan Tu/Th 8-5 W 5-7 Sat 9-11 Feb Tu 8-2 Th 12-5

Mar Tu 8-2 Th 12-5

Magliette Frank Magliette Rosalie A 10430 Beechtree Rd West Valley, NY 14171

SWIS S/B/L ADDRESS & LEGAL DESCRIPTION & CK DIGIT

20.002-3-10.5 042200

Address: 10430 Beech Tree Rd

Town of: Ashford

West Valley Central School:

NYS Tax & Finance School District Code:

240 - Rural res Roll Sect. 1

Parcel Acreage: Account No. 1257

Bank Code

Estimated State Aid:

Value

CNTY 19,991,024

TOWN 144,476

PROPERTY TAXPAYER'S BILL OF RIGHTS

The Total Assessed Value of this property is:

The Uniform Percentage of Value used to establish assessments in your municipality was:

The assessor estimates the Full Market Value of this property as of July 1, 2012 was:

If you feel your assessment is too high, you have the right to seek a reduction in the future. For further information, please talk to your assessor or go to www.cattco.org/real_property. Please note that the period for filing complaints

Full Value Estimate

on the above assessment has passed. Value Tax Purpose

For more information, call your assessor at 716/942-6016 Town Clerk/Tax Collector Office has been moved to the

78,200

62.00 126,129

Tax Purpose

Full Value Estimate

PROPERTY TAXES		% Change From	Taxable Assessed Value or Units	Rates per \$1000		
Taxing Purpose	Total Tax Levy	Prior Year		or per Unit	Tax Amount	
County Tax - 2014	1,022,579	5.0	78,200.00	13.406789	1,048.41	
Medicaid	600,078	-2.0	78,200.00	7.867488	615.24	
Town Tax - 2014	414,872	36.5	78,200.00	5.419489	423.80	
West Valley Fire TO	TAL 167,093	0.0	78,200.00	2.094571	163.80	
If 65 or over, and this is your primary residence, you may be						
eligible for a Sr. Citizen exemption. You must apply by 3/1.						

Property description(s): 43 06 06

Front of the building. Please use front door.

PENALTY SCHEDULE	Penalty/Interest	Amount	Total Due
Due By: 01/31/2014	0.00	2,251.25	2,251.25
02/28/2014	22.51	2,251.25	2,273.76
03/31/2014	45.03	2,251.25	2,296.28

TOTAL TAXES DUE

45.03

Exemption

\$2,251.25

000786

\$2,251.25

Apply For Third Party Notification By: 11/30/2014

2,296.28

CHECK BOX [] AND RETURN ENTIRE BILL FOR RECEIPT

Bill No. 2014 TOWN & COUNTY TAXES 042200 20.002-3-10.5 RECEIVER'S STUB Ashford Town of: Pay By: 01/31/2014 **Bank Code** 0.00 2.251.25 2,251,25 School: West Valley Central 02/28/2014 22.51 2,251.25 2,273.76 Property Address: 10430 Beech Tree Rd TOTAL TAXES DUE

03/31/2014

Magliette Frank Magliette Rosalie A 10430 Beechtree Rd West Valley, NY 14171



2.251.25

* For Fiscal Year 01/01/2014 to 12/31/2014

* Warrant Date 12/11/2013

Bill No. Sequence No.

000787

Page No.

685 1 of 1

MAKE CHECKS PAYABLE TO:

Patricia R Dashnaw, Tax Coll PO Box 306

West Valley, NY 14171

716-942-6016 ext 8

TO PAY IN PERSON

Ashford Community Center 9377 Route 240 West Valley Jan Tu/Th 8-5 W 5-7 Sat 9-11

Feb Tu 8-2 Th 12-5 Mar Tu 8-2 Th 12-5

Magney Lois V 11173 Beech Tree Rd Springville, NY 14141 SWIS S/B/L ADDRESS & LEGAL DESCRIPTION & CK DIGIT

11.002-2-30 042200

Address: 11173 Beech Tree Rd

Town of: Ashford

West Valley Central School:

NYS Tax & Finance School District Code:

100.500

62.00

240 - Rural res Roll Sect. 1

52.31

Parcel Acreage:

Account No. 0511

Bank Code

Estimated State Aid:

CNTY 19,991,024

TOWN 144,476

PROPERTY TAXPAYER'S BILL OF RIGHTS

The Total Assessed Value of this property is:

The Uniform Percentage of Value used to establish assessments in your municipality was: The assessor estimates the Full Market Value of this property as of July 1, 2012 was:

162,097 If you feel your assessment is too high, you have the right to seek a reduction in the future. For further information, please talk to your assessor or go to www.cattco.org/real_property. Please note that the period for filing complaints

on the above assessment has passed.

Exemption	<u>Value</u> <u>Tax Purpose</u> <u>Full Value Est</u>	<u>imate</u> <u>Exemption</u>	<u>Value</u> <u>Tax Purpose</u>	Full Value Estimate
Cvet C/t	12,400 COUNTY/TOWN 20,000	Aged C	23,816 COUNTY	38,413

PROPERTY TAXES <u>Taxing Purpose</u>	Total Tax Levy	% Change From <u>Prior Year</u>	Taxable Assessed Value or Units	Rates per \$1000 or per Unit	Tax Amount
County Tax - 2014	1,022,579	5.0	64,284.00	13.406789	861.84
Medicaid	600,078	-2.0	64,284.00	7.867488	505.75
Town Tax - 2014	414,872	36.5	88,100.00	5.419489	477.46
School Relevy					2,677.04
West Valley Fire TOTA	L 167,093	0.0	100,500.00	2.094571	210.50
If 65 or over, and this is your	primary residence, you may be				
eligible for a Sr. Citizen exem	nption. You must apply by 3/1.				
For more information, call your assessor at 716/942-6016					
Town Clerk/Tax Collector Office has been moved to the					
Front of the building. Please u	use front door.				

Property description(s): 46 06 06

PENALTY SCHEDULE	renaity/interest	Amount	Total Due
Due By: 01/31/2014	0.00	4,732.59	4,732.59
02/28/2014	47.33	4,732.59	4,779.92
03/31/2014	94.65	4,732.59	4,827.24

TOTAL TAXES DUE

\$4,732.59

000787

Apply For Third Party Notification By: 11/30/2014

CHECK BOX [] AND RETURN ENTIRE BILL FOR RECEIPT

2014 TOWN & COUNTY TAXES RECEIVER'S STUB

Pay By: 01/31/2014 0.00 4,732.59 4.732.59 02/28/2014 47.33 4,732.59 4,779.92 03/31/2014 94.65 4,827.24 4.732.59

TOTAL TAXES DUE \$4,732.59

042200 11.002-2-30

Bill No.

Bank Code

Magney Lois V 11173 Beech Tree Rd Springville, NY 14141

Town of:

School:

Property Address:

Ashford

West Valley Central

11173 Beech Tree Rd



* For Fiscal Year 01/01/2014 to 12/31/2014

* Warrant Date 12/11/2013

Bill No. Sequence No.

000788 686 1 of 1

Page No.

MAKE CHECKS PAYABLE TO:

Patricia R Dashnaw, Tax Coll PO Box 306

West Valley, NY 14171

716-942-6016 ext 8

TO PAY IN PERSON

Ashford Community Center 9377 Route 240 West Valley Jan Tu/Th 8-5 W 5-7 Sat 9-11

Feb Tu 8-2 Th 12-5 Mar Tu 8-2 Th 12-5

Magyar Henry M Magyar Michael D 5058 Woodway Ct Hamburg, NY 14075 SWIS S/B/L ADDRESS & LEGAL DESCRIPTION & CK DIGIT

20.001-1-34.4 042200 Address: Buttermilk Rd

Town of: Ashford

West Valley Central School:

NYS Tax & Finance School District Code:

7,000

62.00

11.290

314 - Rural vac<10 Roll Sect. 1

4.05

Parcel Acreage:

Account No.

Bank Code

Estimated State Aid:

CNTY 19,991,024

TOWN 144,476

PROPERTY TAXPAYER'S BILL OF RIGHTS

The Total Assessed Value of this property is:

For more information, call your assessor at 716/942-6016 Town Clerk/Tax Collector Office has been moved to the

The Uniform Percentage of Value used to establish assessments in your municipality was:

The assessor estimates the Full Market Value of this property as of July 1, 2012 was:

If you feel your assessment is too high, you have the right to seek a reduction in the future. For further information, please talk to your assessor or go to www.cattco.org/real_property. Please note that the period for filing complaints on the above assessment has passed.

Value Tax Purpose Full Value Estimate Value Exemption Exemption Tax Purpose Full Value Estimate

PROPERTY TAXES <u>Taxing Purpose</u>	Total Tax Levy	% Change From <u>Prior Year</u>	Taxable Assessed Value or Units	Rates per \$1000 or per Unit	Tax Amount	
County Tax - 2014	1,022,579	5.0	7,000.00	13.406789	93.85	
Medicaid	600,078	-2.0	7,000.00	7.867488	55.07	
Town Tax - 2014	414,872	36.5	7,000.00	5.419489	37.94	
West Valley Fire TOTAL	167,093	0.0	7,000.00	2.094571	14.66	
If 65 or over, and this is your primary residence, you may be						
eligible for a Sr. Citizen exemption. You must apply by 3/1.						

Property description(s): 49/55 06 06

Front of the building. Please use front door.

PENALTY SCHEDULE	Penalty/Interest	Amount	Total Due	TOTAL TAVES DIE
Due By: 01/31/2014	0.00	201.52	201.52	TOTAL TAXES DUE
02/28/2014	2.02	201.52	203.54	
03/31/2014	4.03	201.52	205.55	

\$201.52

Apply For Third Party Notification By: 11/30/2014

CHECK BOX [] AND RETURN ENTIRE BILL FOR RECEIPT

Bill No. 000788 2014 TOWN & COUNTY TAXES 042200 20.001-1-34.4 RECEIVER'S STUB Ashford Town of: Pay By: 01/31/2014 **Bank Code** 0.00 201.52 201.52 School: West Valley Central 02/28/2014 2.02 201.52 203.54 Property Address: Buttermilk Rd TOTAL TAXES DUE 03/31/2014 4.03 201.52 205.55 \$201.52

Magyar Henry M Magyar Michael D 5058 Woodway Ct Hamburg, NY 14075



* For Fiscal Year 01/01/2014 to 12/31/2014

* Warrant Date 12/11/2013

Bill No. Sequence No.

000789

687 1 of 1

Page No.

MAKE CHECKS PAYABLE TO:

Patricia R Dashnaw, Tax Coll PO Box 306

West Valley, NY 14171

716-942-6016 ext 8

TO PAY IN PERSON

Ashford Community Center 9377 Route 240 West Valley Jan Tu/Th 8-5 W 5-7 Sat 9-11 Feb Tu 8-2 Th 12-5

Mar Tu 8-2 Th 12-5

Magyar Henry M Magyar Michael D 5058 Woodway Ct Hamburg, NY 14075

SWIS S/B/L ADDRESS & LEGAL DESCRIPTION & CK DIGIT

20.001-1-34.5 042200 Address: Buttermilk Rd

Town of: Ashford

West Valley Central School:

NYS Tax & Finance School District Code:

Roll Sect. 1 314 - Rural vac<10 6.75

Parcel Acreage: Account No.

Bank Code

CNTY 19,991,024 **Estimated State Aid:**

5,000

62.00

8,065

TOWN 144,476

PROPERTY TAXPAYER'S BILL OF RIGHTS

The Total Assessed Value of this property is:

Town Clerk/Tax Collector Office has been moved to the

Front of the building. Please use front door.

The Uniform Percentage of Value used to establish assessments in your municipality was:

The assessor estimates the Full Market Value of this property as of July 1, 2012 was:

If you feel your assessment is too high, you have the right to seek a reduction in the future. For further information, please talk to your assessor or go to www.cattco.org/real_property. Please note that the period for filing complaints on the above assessment has passed.

Value Tax Purpose Full Value Estimate Value Exemption Exemption Tax Purpose Full Value Estimate

PROPERTY TAXES		% Change From	Taxable Assessed Value or Units	Rates per \$1000		
Taxing Purpose	Total Tax Levy	<u>Prior Year</u>		<u>or per Unit</u>	Tax Amount	
County Tax - 2014	1,022,579	5.0	5,000.00	13.406789	67.03	
Medicaid	600,078	-2.0	5,000.00	7.867488	39.34	
Town Tax - 2014	414,872	36.5	5,000.00	5.419489	27.10	
West Valley Fire TOTA	L 167,093	0.0	5,000.00	2.094571	10.47	
If 65 or over, and this is your primary residence, you may be						
eligible for a Sr. Citizen exemption. You must apply by 3/1.						
For more information, call your assessor at 716/942-6016						

Property description(s): 49,6,6

PENALTY SCHEDULE	Penalty/Interest	Amount	Total Due	TOTAL TAVECDIE
Due By: 01/31/2014	0.00	143.94	143.94	TOTAL TAXES DUE
02/28/2014	1.44	143.94	145.38	
03/31/2014	2.88	143.94	146.82	

\$143.94

Apply For Third Party Notification By: 11/30/2014

CHECK BOX [] AND RETURN ENTIRE BILL FOR RECEIPT

		2014 TOWN & 0		XES		Bill No. 000789
Town of:	Ashford	RECEIVER'S	S STUB			042200 20.001-1-34.5
School:	West Valley Central	Pay By: 01/31/2014	0.00	143.94	143.94	Bank Code
Property Address:	Buttermilk Rd	02/28/2014	1.44	143.94	145.38	TOTAL TAXES DUE
Dutterlink Ru	03/31/2014	2.88	143.94	146.82	\$1/3 0/	

Magyar Henry M Magyar Michael D 5058 Woodway Ct Hamburg, NY 14075



* For Fiscal Year 01/01/2014 to 12/31/2014

* Warrant Date 12/11/2013

Bill No. Sequence No.

10.40

000790 688

Page No.

1 of 1

MAKE CHECKS PAYABLE TO:

Patricia R Dashnaw, Tax Coll PO Box 306

West Valley, NY 14171

716-942-6016 ext 8

TO PAY IN PERSON

Ashford Community Center 9377 Route 240 West Valley Jan Tu/Th 8-5 W 5-7 Sat 9-11 Feb Tu 8-2 Th 12-5

Mar Tu 8-2 Th 12-5

Magyar Henry M Magyar Michael D 5058 Woodway Ct Hamburg, NY 14075

SWIS S/B/L ADDRESS & LEGAL DESCRIPTION & CK DIGIT

20.001-1-34.6 042200 Address: Fox Valley Rd

Town of: Ashford

School: West Valley Central

NYS Tax & Finance School District Code:

322 - Rural vac>10 Roll Sect. 1

Parcel Acreage: Account No.

14,300

62.00

23.065

Bank Code

Estimated State Aid:

CNTY 19,991,024

TOWN 144,476

PROPERTY TAXPAYER'S BILL OF RIGHTS

The Total Assessed Value of this property is:

For more information, call your assessor at 716/942-6016 Town Clerk/Tax Collector Office has been moved to the

Front of the building. Please use front door.

The Uniform Percentage of Value used to establish assessments in your municipality was: The assessor estimates the Full Market Value of this property as of July 1, 2012 was:

If you feel your assessment is too high, you have the right to seek a reduction in the future. For further information, please talk to your assessor or go to www.cattco.org/real_property. Please note that the period for filing complaints on the above assessment has passed.

Value Tax Purpose Full Value Estimate Value Exemption Exemption Tax Purpose Full Value Estimate

PROPERTY TAXES		% Change From	Taxable Assessed Value or Units	Rates per \$1000		
Taxing Purpose	Total Tax Levy	Prior Year		or per Unit	Tax Amount	
County Tax - 2014	1,022,579	5.0	14,300.00	13.406789	191.72	
Medicaid	600,078	-2.0	14,300.00	7.867488	112.51	
Town Tax - 2014	414,872	36.5	14,300.00	5.419489	77.50	
West Valley Fire TOTAL	167,093	0.0	14,300.00	2.094571	29.95	
If 65 or over, and this is your primary residence, you may be						
eligible for a Sr. Citizen exemption. You must apply by 3/1.						

Property description(s): 49,6,6

PENALTY SCHEDULE	Penalty/Interest	Amount	Total Due	TOTAL TAVECDUE
Due By: 01/31/2014	0.00	411.68	411.68	TOTAL TAXES DUE
02/28/2014	4.12	411.68	415.80	
03/31/2014	8.23	411.68	419.91	

\$411.68

Apply For Third Party Notification By: 11/30/2014

CHECK BOX [] AND RETURN ENTIRE BILL FOR RECEIPT

		2014 TOWN & 0	COUNTY TA	XES		Bill No. 000790
Town of:	Ashford	RECEIVER'S	S STUB			042200 20.001-1-34.6
School:	West Valley Central	Pay By: 01/31/2014	0.00	411.68	411.68	Bank Code
Property Address:	Fox Valley Rd	02/28/2014	4.12	411.68	415.80	TOTAL TAXES DUE
Troperty Address.	Tox valley Rd	03/31/2014	8.23	411.68	419.91	\$411.68

Magyar Henry M Magyar Michael D 5058 Woodway Ct Hamburg, NY 14075



* For Fiscal Year 01/01/2014 to 12/31/2014

* Warrant Date 12/11/2013

Bill No. Sequence No.

000791

Page No.

689 1 of 1

MAKE CHECKS PAYABLE TO:

Patricia R Dashnaw, Tax Coll PO Box 306

West Valley, NY 14171

716-942-6016 ext 8

TO PAY IN PERSON

Ashford Community Center 9377 Route 240 West Valley Jan Tu/Th 8-5 W 5-7 Sat 9-11 Feb Tu 8-2 Th 12-5

Mar Tu 8-2 Th 12-5

Mahammed Ali 234 Jewett Ave Buffalo, NY 14214

SWIS S/B/L ADDRESS & LEGAL DESCRIPTION & CK DIGIT

11.004-2-24 042200 Address: Beech Tree Rd

Town of: Ashford

West Valley Central School:

NYS Tax & Finance School District Code:

12,900

62.00

20,806

321 - Abandoned ag Roll Sect. 1

Parcel Acreage:

Account No.

Bank Code

CNTY 19,991,024 **Estimated State Aid:**

20.50

TOWN 144,476

PROPERTY TAXPAYER'S BILL OF RIGHTS

The Total Assessed Value of this property is:

The Uniform Percentage of Value used to establish assessments in your municipality was:

The assessor estimates the Full Market Value of this property as of July 1, 2012 was:

If you feel your assessment is too high, you have the right to seek a reduction in the future. For further information, please talk to your assessor or go to www.cattco.org/real_property. Please note that the period for filing complaints

on the above assessment has passed.

Value Tax Purpose Full Value Estimate Value Exemption Exemption Tax Purpose Full Value Estimate

PROPERTY TAXES <u>Taxing Purpose</u>	Total Tax Levy	% Change From <u>Prior Year</u>	Taxable Assessed Value or Units	Rates per \$1000 or per Unit	Tax Amount	
County Tax - 2014	1,022,579	5.0	12,900.00	13.406789	172.95	
Medicaid	600,078	-2.0	12,900.00	7.867488	101.49	
Town Tax - 2014	414,872	36.5	12,900.00	5.419489	69.91	
West Valley Fire TOTAL	167,093	0.0	12,900.00	2.094571	27.02	
If 65 or over, and this is your primary residence, you may be						
-1:-:1-1- f C C:+:	V 2/1					

eligible for a Sr. Citizen exemption. You must apply by 3/1. For more information, call your assessor at 716/942-6016 Town Clerk/Tax Collector Office has been moved to the Front of the building. Please use front door.

Property description(s): 44 06 06

renaity/interest	Amount	1 otal Due	,
0.00	371.37	371.37	
3.71	371.37	375.08	
7.43	371.37	378.80	
	0.00 3.71	0.00 371.37 3.71 371.37	0.00 371.37 371.37 3.71 371.37 375.08

TOTAL TAXES DUE

\$371.37

000791

\$371.37

Bill No.

Apply For Third Party Notification By: 11/30/2014

Ashford

West Valley Central

Beech Tree Rd

378.80

CHECK BOX [] AND RETURN ENTIRE BILL FOR RECEIPT

2014 TOWN & COUNTY TAXES RECEIVER'S STUB

03/31/2014

042200 11.004-2-24 Pay By: 01/31/2014 **Bank Code** 0.00 371.37 371.37 02/28/2014 3.71 371.37 375.08 TOTAL TAXES DUE

7.43

Mahammed Ali 234 Jewett Ave Buffalo, NY 14214

Property Address:

Town of:

School:



371.37

* For Fiscal Year 01/01/2014 to 12/31/2014

* Warrant Date 12/11/2013

Bill No. Sequence No.

000792

Page No.

690

1 of 1

MAKE CHECKS PAYABLE TO:

Patricia R Dashnaw, Tax Coll PO Box 306

West Valley, NY 14171 716-942-6016 ext 8

TO PAY IN PERSON

Ashford Community Center 9377 Route 240 West Valley Jan Tu/Th 8-5 W 5-7 Sat 9-11 Feb Tu 8-2 Th 12-5 Mar Tu 8-2 Th 12-5

Mahl Family Limited 2307 Date St

St James City, FL 33956

SWIS S/B/L ADDRESS & LEGAL DESCRIPTION & CK DIGIT

10.003-2-21.1 042200 Address: Peters Rd Town of: Ashford

Griffith Institute School: NYS Tax & Finance School District Code:

240 - Rural res Roll Sect. 1

Parcel Acreage: 86.95

Account No. 0487

Bank Code

CNTY 19,991,024 **Estimated State Aid:** 177,800

62.00

286,774

TOWN 144,476

PROPERTY TAXPAYER'S BILL OF RIGHTS

The Total Assessed Value of this property is:

The Uniform Percentage of Value used to establish assessments in your municipality was: The assessor estimates the Full Market Value of this property as of July 1, 2012 was:

If you feel your assessment is too high, you have the right to seek a reduction in the future. For further information, please talk to your assessor or go to www.cattco.org/real_property. Please note that the period for filing complaints

on the above assessment has passed.

Exemption	Value	Tax Purpose	Full Value Estimate	Exemption	Value	Tax Purpose	Full Value Estimate
Exchiption	v aruc	Tux Turpose	I dii value Estillate	Excliption	v aruc	Tax Turpose	Tull value Estillate

PROPERTY TAXES	<u> </u>		% Change From	Taxable Assessed Value or Units	Rates per \$1000		
Taxing Purpose		Total Tax Levy	Prior Year		or per Unit	Tax Amount	
County Tax - 2014		1,022,579	5.0	177,800.00	13.406789	2,383.73	
Medicaid		600,078	-2.0	177,800.00	7.867488	1,398.84	
Town Tax - 2014		414,872	36.5	177,800.00	5.419489	963.59	
West Valley Fire	TOTAL	167,093	0.0	177,800.00	2.094571	372.41	
If 65 or over, and this	is your primary r	esidence, you may be					
eligible for a Sr. Citize	en exemption. Y	ou must apply by 3/1.					
For more information, call your assessor at 716/942-6016							
Town Clerk/Tax Collector Office has been moved to the							
Front of the building.	Please use front	door.					

Property description(s): 26 06 07

PENALTI SCHEDULE	r enaity/interest	Amount	Total Due	
Due By: 01/31/2014	0.00	5,118.57	5,118.57	
02/28/2014	51.19	5,118.57	5,169.76	
03/31/2014	102.37	5,118.57	5,220.94	

TOTAL TAXES DUE

\$5,118.57

Apply For Third Party Notification By: 11/30/2014

CHECK BOX [] AND RETURN ENTIRE BILL FOR RECEIPT

Bill No. 000792 2014 TOWN & COUNTY TAXES 042200 10.003-2-21.1 RECEIVER'S STUB Ashford Town of: Pay By: 01/31/2014 **Bank Code** 0.00 5.118.57 5.118.57 Griffith Institute School: 02/28/2014 51.19 5,118.57 5,169.76 Property Address: TOTAL TAXES DUE Peters Rd 03/31/2014 102.37 5,220.94 5.118.57 \$5,118.57

Mahl Family Limited 2307 Date St

St James City, FL 33956



* For Fiscal Year 01/01/2014 to 12/31/2014

* Warrant Date 12/11/2013

Bill No. Sequence No.

000793 691

Page No.

1 of 1

MAKE CHECKS PAYABLE TO:

Patricia R Dashnaw, Tax Coll PO Box 306

West Valley, NY 14171

716-942-6016 ext 8

TO PAY IN PERSON

Mar Tu 8-2 Th 12-5

Ashford Community Center 9377 Route 240 West Valley Jan Tu/Th 8-5 W 5-7 Sat 9-11 Feb Tu 8-2 Th 12-5

Mahl Family Limited 2307 Date St

St James City, FL 33956

SWIS S/B/L ADDRESS & LEGAL DESCRIPTION & CK DIGIT

10.003-2-22.2 042200

Address: Peters Rd Town of: Ashford

Griffith Institute School:

NYS Tax & Finance School District Code:

322 - Rural vac>10 Roll Sect. 1

13.95

Parcel Acreage: Account No. 1297

Bank Code

CNTY 19,991,024 **Estimated State Aid:** 5,600

62.00

9.032

TOWN 144,476

PROPERTY TAXPAYER'S BILL OF RIGHTS

The Total Assessed Value of this property is:

The Uniform Percentage of Value used to establish assessments in your municipality was:

The assessor estimates the Full Market Value of this property as of July 1, 2012 was:

If you feel your assessment is too high, you have the right to seek a reduction in the future. For further information, please talk to your assessor or go to www.cattco.org/real_property. Please note that the period for filing complaints on the above assessment has passed.

Value Tax Purpose Full Value Estimate Value Exemption Exemption Tax Purpose Full Value Estimate

PROPERTY TAXES Taxing Purpose	Total Tax Levy	% Change From Prior Year	Taxable Assessed Value or Units	Rates per \$1000 or per Unit	Tax Amount			
County Tax - 2014	1,022,579	5.0	5,600.00	13.406789	75.08			
Medicaid	600,078	-2.0	5,600.00	7.867488	44.06			
Town Tax - 2014	414,872	36.5	5,600.00	5.419489	30.35			
West Valley Fire TOT	AL 167,093	0.0	5,600.00	2.094571	11.73			
If 65 or over, and this is your primary residence, you may be								
eligible for a Sr. Citizen exemption. You must apply by 3/1.								
For more information, call your assessor at 716/942-6016								

Property description(s): 26 06 07 NRF

Town Clerk/Tax Collector Office has been moved to the

Front of the building. Please use front door.

Penalty/Interest	<u>Amount</u>	Total Due
0.00	161.22	161.22
1.61	161.22	162.83
3.22	161.22	164.44
	0.00 1.61	0.00 161.22 1.61 161.22

TOTAL TAXES DUE

\$161.22

Apply For Third Party Notification By: 11/30/2014

CHECK BOX [] AND RETURN ENTIRE BILL FOR RECEIPT

Bill No. 000793 2014 TOWN & COUNTY TAXES 042200 10.003-2-22.2 RECEIVER'S STUB Ashford Town of: Pay By: 01/31/2014 Bank Code 0.00 161.22 161.22 Griffith Institute School: 02/28/2014 1.61 161.22 162.83 Property Address: TOTAL TAXES DUE Peters Rd 03/31/2014 161.22 164.44 3.22 \$161.22

Mahl Family Limited 2307 Date St

St James City, FL 33956



* For Fiscal Year 01/01/2014 to 12/31/2014

* Warrant Date 12/11/2013

Bill No. Sequence No.

000794 692 1 of 1

Page No.

MAKE CHECKS PAYABLE TO:

Patricia R Dashnaw, Tax Coll PO Box 306

West Valley, NY 14171

716-942-6016 ext 8

TO PAY IN PERSON

Ashford Community Center 9377 Route 240 West Valley Jan Tu/Th 8-5 W 5-7 Sat 9-11

Feb Tu 8-2 Th 12-5 Mar Tu 8-2 Th 12-5

Mahl Family Limited

Mahl

2307 Date St

St James City, FL 33956

SWIS S/B/L ADDRESS & LEGAL DESCRIPTION & CK DIGIT

19.001-2-1 042200

Address: Peters Rd Town of: Ashford

Griffith Institute School:

NYS Tax & Finance School District Code:

19,200

62.00

30.968

322 - Rural vac>10 Roll Sect. 1

48.05

Parcel Acreage:

Account No. 0486

Estimated State Aid:

Bank Code

CNTY 19,991,024

TOWN 144,476

PROPERTY TAXPAYER'S BILL OF RIGHTS

The Total Assessed Value of this property is:

The Uniform Percentage of Value used to establish assessments in your municipality was:

The assessor estimates the Full Market Value of this property as of July 1, 2012 was:

If you feel your assessment is too high, you have the right to seek a reduction in the future. For further information,

please talk to your assessor or go to www.cattco.org/real_property. Please note that the period for filing complaints on the above assessment has passed.

Value Tax Purpose Full Value Estimate Value Exemption Exemption Tax Purpose Full Value Estimate

PROPERTY TAXE	<u>S</u>		% Change From	Taxable Assessed Value or Units	Rates per \$1000		
Taxing Purpose		Total Tax Levy	Prior Year		or per Unit	Tax Amount	
County Tax - 2014		1,022,579	5.0	19,200.00	13.406789	257.41	
Medicaid		600,078	-2.0	19,200.00	7.867488	151.06	
Town Tax - 2014		414,872	36.5	19,200.00	5.419489	104.05	
West Valley Fire	TOTAL	167,093	0.0	19,200.00	2.094571	40.22	
If 65 or over, and this is your primary residence, you may be							

eligible for a Sr. Citizen exemption. You must apply by 3/1. For more information, call your assessor at 716/942-6016 Town Clerk/Tax Collector Office has been moved to the Front of the building. Please use front door.

Property description(s): 26 06 07

Penaity/Interest	<u>Amount</u>	<u> 1 otai Due</u>
0.00	552.74	552.74
5.53	552.74	558.27
11.05	552.74	563.79
	0.00 5.53	0.00 552.74 5.53 552.74

TOTAL TAXES DUE

\$552.74

Apply For Third Party Notification By: 11/30/2014

CHECK BOX [] AND RETURN ENTIRE BILL FOR RECEIPT

2014 TOWN & COUNTY TAXES

RECEIVER'S STUB

Pay By: 01/31/2014 0.00

552.74 02/28/2014 5.53 552.74 03/31/2014 552.74 11.05

552.74 558.27 563.79

042200 19.001-2-1

000794

Bank Code

Bill No.

TOTAL TAXES DUE \$552.74

Mahl Family Limited Mahl

Ashford

Peters Rd

Griffith Institute

2307 Date St

Property Address:

Town of:

School:

St James City, FL 33956



* For Fiscal Year 01/01/2014 to 12/31/2014

* Warrant Date 12/11/2013

Bill No. Sequence No. Page No.

000795

1 of 1

693

MAKE CHECKS PAYABLE TO:

Patricia R Dashnaw, Tax Coll

PO Box 306

West Valley, NY 14171

716-942-6016 ext 8

TO PAY IN PERSON

Ashford Community Center 9377 Route 240 West Valley Jan Tu/Th 8-5 W 5-7 Sat 9-11

Feb Tu 8-2 Th 12-5 Mar Tu 8-2 Th 12-5

Mahl Family Lp 2307 Date St

St James City, FL 33956

SWIS S/B/L ADDRESS & LEGAL DESCRIPTION & CK DIGIT

10.003-2-23 042200 Address: Peters Rd

Town of: Ashford

Griffith Institute School:

NYS Tax & Finance School District Code:

1.900

62.00

3,065

314 - Rural vac<10 Roll Sect. 1

4.33

Parcel Acreage: Account No.

Bank Code

Estimated State Aid:

CNTY 19,991,024

TOWN 144,476

PROPERTY TAXPAYER'S BILL OF RIGHTS

The Total Assessed Value of this property is:

The Uniform Percentage of Value used to establish assessments in your municipality was:

The assessor estimates the Full Market Value of this property as of July 1, 2012 was:

If you feel your assessment is too high, you have the right to seek a reduction in the future. For further information, please talk to your assessor or go to www.cattco.org/real_property. Please note that the period for filing complaints

on the above assessment has passed.

Value Tax Purpose Full Value Estimate Value Exemption Exemption Tax Purpose Full Value Estimate

PROPERTY TAXES		% Change From	Taxable Assessed Value or Units	Rates per \$1000				
Taxing Purpose	Total Tax Levy			or per Unit	Tax Amount			
County Tax - 2014	1,022,579	5.0	1,900.00	13.406789	25.47			
Medicaid	600,078	-2.0	1,900.00	7.867488	14.95			
Town Tax - 2014	414,872	36.5	1,900.00	5.419489	10.30			
West Valley Fire TO	TAL 167,093	0.0	1,900.00	2.094571	3.98			
If 65 or over, and this is your primary residence, you may be								
eligible for a Sr. Citizen exemption. You must apply by 3/1								

For more information, call your assessor at 716/942-6016 Town Clerk/Tax Collector Office has been moved to the Front of the building. Please use front door.

NRF Property description(s): 40 06 07

PENALTY SCHEDULE	Penalty/Interest	Amount	Total Due	TOTAL TAXES DIE
Due By: 01/31/2014	0.00	54.70	54.70	TOTAL TAXES DUE
02/28/2014	0.55	54.70	55.25	
03/31/2014	1.09	54.70	55.79	

\$54.70

Apply For Third Party Notification By: 11/30/2014

Griffith Institute

Peters Rd

CHECK BOX [] AND RETURN ENTIRE BILL FOR RECEIPT

2014 TOWN & COUNTY TAXES RECEIVER'S STUB Ashford Town of:

Pay By: 01/31/2014 0.00 54.70 02/28/2014 0.55 54.70 03/31/2014 1.09 54.70

Mahl Family Lp 2307 Date Št St James City, FL 33956

School:

Property Address:

Bill No. 000795 042200 10.003-2-23

Bank Code 54.70

55.25

55.79

TOTAL TAXES DUE

\$54.70

* For Fiscal Year 01/01/2014 to 12/31/2014

* Warrant Date 12/11/2013

Bill No. Sequence No.

000796 694 1 of 1

Page No.

MAKE CHECKS PAYABLE TO:

Patricia R Dashnaw, Tax Coll PO Box 306

West Valley, NY 14171

716-942-6016 ext 8

TO PAY IN PERSON

Ashford Community Center 9377 Route 240 West Valley Jan Tu/Th 8-5 W 5-7 Sat 9-11

Feb Tu 8-2 Th 12-5 Mar Tu 8-2 Th 12-5

Mahl Jeffrev G 2307 Date Št

St James City, FL 33956-2022

SWIS S/B/L ADDRESS & LEGAL DESCRIPTION & CK DIGIT

10.003-2-28 042200 Address: 7218 Peters Rd

Town of: Ashford Griffith Institute School:

NYS Tax & Finance School District Code:

99,400

62.00

160.323

210 - 1 Family Res Roll Sect. 1

Parcel Acreage: 0.74

Account No. 1030

Bank Code

Estimated State Aid:

CNTY 19,991,024

TOWN 144,476

PROPERTY TAXPAYER'S BILL OF RIGHTS

The Total Assessed Value of this property is:

The Uniform Percentage of Value used to establish assessments in your municipality was: The assessor estimates the Full Market Value of this property as of July 1, 2012 was:

If you feel your assessment is too high, you have the right to seek a reduction in the future. For further information, please talk to your assessor or go to www.cattco.org/real_property. Please note that the period for filing complaints on the above assessment has passed.

Value Tax Purpose Full Value Estimate Value Exemption Exemption Tax Purpose Full Value Estimate

PROPERTY TAXES	<u>s</u>		% Change From	Taxable Assessed Value or Units	Rates per \$1000	
Taxing Purpose		Total Tax Levy	Prior Year		or per Unit	Tax Amount
County Tax - 2014		1,022,579	5.0	99,400.00	13.406789	1,332.63
Medicaid		600,078	-2.0	99,400.00	7.867488	782.03
Town Tax - 2014		414,872	36.5	99,400.00	5.419489	538.70
West Valley Fire	TOTAL	167,093	0.0	99,400.00	2.094571	208.20
If 65 or over, and this is your primary residence, you may be						
eligible for a Sr. Citiz	en exemption.	You must apply by 3/1.				

Property description(s): 26 06 07 NRF

Front of the building. Please use front door.

For more information, call your assessor at 716/942-6016 Town Clerk/Tax Collector Office has been moved to the

PENALTY SCHEDULE	Penaity/Interest	<u>Amount</u>	Total Due
Due By: 01/31/2014	0.00	2,861.56	2,861.56
02/28/2014	28.62	2,861.56	2,890.18
03/31/2014	57.23	2,861.56	2,918.79

TOTAL TAXES DUE

57.23

\$2,861.56

000796

\$2,861.56

10.003-2-28

Apply For Third Party Notification By: 11/30/2014

2,918.79

CHECK BOX [] AND RETURN ENTIRE BILL FOR RECEIPT

Bill No. 2014 TOWN & COUNTY TAXES 042200 RECEIVER'S STUB Ashford Town of: Pay By: 01/31/2014 **Bank Code** 0.00 2.861.56 2.861.56 School: Griffith Institute 02/28/2014 28.62 2,861.56 2,890.18 Property Address: 7218 Peters Rd TOTAL TAXES DUE

03/31/2014

Mahl Jeffrey G 2307 Date Št St James City, FL 33956-2022



2,861.56

* For Fiscal Year 01/01/2014 to 12/31/2014

* Warrant Date 12/11/2013

Bill No. Sequence No. Page No.

000797

1 of 1

695

MAKE CHECKS PAYABLE TO:

Patricia R Dashnaw, Tax Coll PO Box 306

West Valley, NY 14171

716-942-6016 ext 8

TO PAY IN PERSON Ashford Community Center

9377 Route 240 West Valley Jan Tu/Th 8-5 W 5-7 Sat 9-11

Feb Tu 8-2 Th 12-5 Mar Tu 8-2 Th 12-5

Mahl Matthew Mahl Elizabeth 2283 Date St

St James City, FL 33956-2022

SWIS S/B/L ADDRESS & LEGAL DESCRIPTION & CK DIGIT

10.003-2-20.1 042200 Address: 7186 Peters Rd

Town of: Ashford Griffith Institute School:

NYS Tax & Finance School District Code:

142,400

229,677

62.00

240 - Rural res Roll Sect. 1

14.73

Parcel Acreage:

Account No. 0046

Bank Code

Estimated State Aid:

CNTY 19,991,024

TOWN 144,476

PROPERTY TAXPAYER'S BILL OF RIGHTS

The Total Assessed Value of this property is:

The Uniform Percentage of Value used to establish assessments in your municipality was: The assessor estimates the Full Market Value of this property as of July 1, 2012 was:

If you feel your assessment is too high, you have the right to seek a reduction in the future. For further information, please talk to your assessor or go to www.cattco.org/real_property. Please note that the period for filing complaints

on the above assessment has passed.

Value Tax Purpose Full Value Estimate Value Exemption Exemption Tax Purpose Full Value Estimate

Total Tax Levy	% Change From <u>Prior Year</u>	Taxable Assessed Value or Units	Rates per \$1000 or per Unit	Tax Amount
1,022,579	5.0	142,400.00	13.406789	1,909.13
600,078	-2.0	142,400.00	7.867488	1,120.33
414,872	36.5	142,400.00	5.419489	771.74
167,093	0.0	142,400.00	2.094571	298.27
residence, you may be				
	1,022,579 600,078 414,872 167,093	Total Tax Levy Prior Year 1,022,579 5.0 600,078 -2.0 414,872 36.5 167,093 0.0	Total Tax Levy Prior Year 1,022,579 5.0 142,400.00 600,078 -2.0 142,400.00 414,872 36.5 142,400.00 167,093 0.0 142,400.00	Total Tax Levy Prior Year or per Unit 1,022,579 5.0 142,400.00 13.406789 600,078 -2.0 142,400.00 7.867488 414,872 36.5 142,400.00 5.419489 167,093 0.0 142,400.00 2.094571

eligible for a Sr. Citizen exemption. You must apply by 3/1. For more information, call your assessor at 716/942-6016 Town Clerk/Tax Collector Office has been moved to the Front of the building. Please use front door.

Property description(s): 25 06 07

PENALTY SO	HEDULE	Penalty/Interest	Amount	Total Due
Due By: 01/3	1/2014	0.00	4,099.47	4,099.47
02/2	8/2014	40.99	4,099.47	4,140.46
03/3	1/2014	81.99	4,099.47	4,181.46

TOTAL TAXES DUE

\$4,099.47

Apply For Third Party Notification By: 11/30/2014

CHECK BOX [] AND RETURN ENTIRE BILL FOR RECEIPT

2014 TOWN & COUNTY TAXES

RECEIVER'S STUB

Pay By: 01/31/2014 0.00 02/28/2014

03/31/2014

4.099.47 40.99 4,099.47 81.99 4,099.47

4.099.47 4,140.46 4,181.46

Bill No. 000797 042200 10.003-2-20.1

Bank Code

TOTAL TAXES DUE

\$4,099.47

Mahl Matthew Mahl Elizabeth 2283 Date St St James City, FL 33956-2022

Town of:

School:

Property Address:

Ashford

Griffith Institute

7186 Peters Rd



* For Fiscal Year 01/01/2014 to 12/31/2014

* Warrant Date 12/11/2013

Bill No. Sequence No.

10.00

000798

696

Page No. 1 of 1

MAKE CHECKS PAYABLE TO:

Patricia R Dashnaw, Tax Coll PO Box 306

West Valley, NY 14171

TO PAY IN PERSON Ashford Community Center 9377 Route 240 West Valley Jan Tu/Th 8-5 W 5-7 Sat 9-11 Feb Tu 8-2 Th 12-5

Mar Tu 8-2 Th 12-5

716-942-6016 ext 8

Mahl Matthew J Mahl Elizabeth 2283 Date St

St James City, FL 33956-2022

SWIS S/B/L ADDRESS & LEGAL DESCRIPTION & CK DIGIT

10.003-2-21.2 042200 Address: Peters Rd Town of: Ashford

Griffith Institute School:

NYS Tax & Finance School District Code:

43,900

62.00

70,806

240 - Rural res Roll Sect. 1

Parcel Acreage: Account No. 1360

Bank Code

Estimated State Aid:

CNTY 19,991,024

TOWN 144,476

PROPERTY TAXPAYER'S BILL OF RIGHTS

The Total Assessed Value of this property is:

The Uniform Percentage of Value used to establish assessments in your municipality was: The assessor estimates the Full Market Value of this property as of July 1, 2012 was:

If you feel your assessment is too high, you have the right to seek a reduction in the future. For further information, please talk to your assessor or go to www.cattco.org/real_property. Please note that the period for filing complaints

on the above assessment has passed.

Value Tax Purpose Full Value Estimate Value Exemption Exemption Tax Purpose Full Value Estimate

PROPERTY TAXES		% Change From	Taxable Assessed Value or Units	Rates per \$1000		
Taxing Purpose	Total Tax Levy	Prior Year		or per Unit	Tax Amount	
County Tax - 2014	1,022,579	5.0	43,900.00	13.406789	588.56	
Medicaid	600,078	-2.0	43,900.00	7.867488	345.38	
Town Tax - 2014	414,872	36.5	43,900.00	5.419489	237.92	
West Valley Fire TOTAL	167,093	0.0	43,900.00	2.094571	91.95	
If 65 or over, and this is your primary residence, you may be						
11 11 1 0 0 01 1	** 1 1 2/1					

eligible for a Sr. Citizen exemption. You must apply by 3/1. For more information, call your assessor at 716/942-6016 Town Clerk/Tax Collector Office has been moved to the Front of the building. Please use front door.

Property description(s): 26 06 07

PENALTY SCHEDULE	Penalty/Interest	<u>Amount</u>	Total Due
Due By: 01/31/2014	0.00	1,263.81	1,263.81
02/28/2014	12.64	1,263.81	1,276.45
03/31/2014	25.28	1.263.81	1.289.09

TOTAL TAXES DUE

\$1,263.81

Apply For Third Party Notification By: 11/30/2014

CHECK BOX [] AND RETURN ENTIRE BILL FOR RECEIPT

2014 TOWN & COUNTY TAXES RECEIVER'S STUB

Pay By: 01/31/2014 0.00 1.263.81 02/28/2014 12.64 1,263.81 03/31/2014 25.28 1,263.81 1,289.09

1.263.81 1,276.45

000798 042200 10.003-2-21.2

Bank Code

Bill No.

TOTAL TAXES DUE \$1,263.81

Mahl Matthew J Mahl Elizabeth 2283 Date St St James City, FL 33956-2022

Town of:

School:

Property Address:

Ashford

Peters Rd

Griffith Institute



* For Fiscal Year 01/01/2014 to 12/31/2014

* Warrant Date 12/11/2013

Bill No. Sequence No.

000802

Page No.

4.06

MAKE CHECKS PAYABLE TO:

Patricia R Dashnaw, Tax Coll

PO Box 306

716-942-6016 ext 8

West Valley, NY 14171

TO PAY IN PERSON

Ashford Community Center 9377 Route 240 West Valley Jan Tu/Th 8-5 W 5-7 Sat 9-11

Feb Tu 8-2 Th 12-5

Mar Tu 8-2 Th 12-5

Maltby James A

6445 Ashfrod Hollow Rd West Valley, NY 14171

SWIS S/B/L ADDRESS & LEGAL DESCRIPTION & CK DIGIT

28.002-2-16 042200

Address: 6445 Ashford Hollow Rd

Town of: Ashford

West Valley Central School:

NYS Tax & Finance School District Code:

43,600

62.00

210 - 1 Family Res Roll Sect. 1

Parcel Acreage: Account No.

Bank Code

Estimated State Aid:

CNTY 19,991,024

TOWN 144,476

PROPERTY TAXPAYER'S BILL OF RIGHTS

The Total Assessed Value of this property is:

Town Clerk/Tax Collector Office has been moved to the

Front of the building. Please use front door.

The Uniform Percentage of Value used to establish assessments in your municipality was:

The assessor estimates the Full Market Value of this property as of July 1, 2012 was: 70,323 If you feel your assessment is too high, you have the right to seek a reduction in the future. For further information,

please talk to your assessor or go to www.cattco.org/real_property. Please note that the period for filing complaints on the above assessment has passed.

Value Tax Purpose Full Value Estimate Value Exemption Exemption Tax Purpose Full Value Estimate Cvet C/t 10,900 COUNTY/TOWN 17,581

PROPERTY TAXES Taxing Purpose	Total Tax Levy	% Change From <u>Prior Year</u>	Taxable Assessed Value or Units	Rates per \$1000 or per Unit	Tax Amount	
County Tax - 2014	1,022,579	5.0	32.700.00	13.406789	438.40	
Medicaid	600,078	-2.0	32,700.00	7.867488	257.27	
Town Tax - 2014	414,872	36.5	32,700.00	5.419489	177.22	
West Valley Fire TOTAL	167,093	0.0	43,600.00	2.094571	91.32	
If 65 or over, and this is your primary residence, you may be						
eligible for a Sr. Citizen exemption. You must apply by 3/1.						
For more information, call your	assessor at 716/942-6016					

Property description(s): 45 05 06

PENALTY SCHEDULE	Penalty/Interest	Amount	Total Due
Due By: 01/31/2014	0.00	964.21	964.21
02/28/2014	9.64	964.21	973.85
03/31/2014	19.28	964.21	983.49

TOTAL TAXES DUE

\$964.21

Apply For Third Party Notification By: 11/30/2014

CHECK BOX [] AND RETURN ENTIRE BILL FOR RECEIPT

Bill No. 000802 2014 TOWN & COUNTY TAXES 042200 RECEIVER'S STUB 28.002-2-16 Ashford Town of: Pay By: 01/31/2014 **Bank Code** 0.00 964.21 964.21 School: West Valley Central 02/28/2014 9.64 964.21 973.85 Property Address: 6445 Ashford Hollow Rd TOTAL TAXES DUE 03/31/2014 19.28 964.21 983.49 \$964.21

Maltby James A 6445 Ashfrod Hollow Rd West Valley, NY 14171



* For Fiscal Year 01/01/2014 to 12/31/2014

* Warrant Date 12/11/2013

Bill No. Sequence No.

000804 698

Page No.

1 of 1

MAKE CHECKS PAYABLE TO:

Patricia R Dashnaw, Tax Coll PO Box 306

West Valley, NY 14171

716-942-6016 ext 8

TO PAY IN PERSON

Ashford Community Center 9377 Route 240 West Valley Jan Tu/Th 8-5 W 5-7 Sat 9-11 Feb Tu 8-2 Th 12-5 Mar Tu 8-2 Th 12-5

Manaher James M Sr Manaher Barbara L 9682 Us Rte 219 West Valley, NY 14171

SWIS S/B/L ADDRESS & LEGAL DESCRIPTION & CK DIGIT

19.004-1-11 042200 Address: 9664 Us Rte 219

Town of: Ashford

West Valley Central School:

NYS Tax & Finance School District Code:

6,000

62.00

9,677

270 - Mfg housing Roll Sect. 1 **Parcel Dimensions:** 100.00 X 436.00

Account No.

Bank Code

Estimated State Aid:

CNTY 19,991,024

TOWN 144,476

PROPERTY TAXPAYER'S BILL OF RIGHTS

The Total Assessed Value of this property is:

The Uniform Percentage of Value used to establish assessments in your municipality was:

The assessor estimates the Full Market Value of this property as of July 1, 2012 was:

If you feel your assessment is too high, you have the right to seek a reduction in the future. For further information, please talk to your assessor or go to www.cattco.org/real_property. Please note that the period for filing complaints on the above assessment has passed.

Exemption	<u>Value</u>	Tax Purpose	Full Value Estimate	Exemption	Value	Tax Purpose	Full Value Estimate
------------------	--------------	-------------	---------------------	------------------	-------	-------------	---------------------

PROPERTY TAXES Taxing Purpose	Total Tax Levy	% Change From <u>Prior Year</u>	Taxable Assessed Value or Units	Rates per \$1000 or per Unit	Tax Amount	
County Tax - 2014	1,022,579	5.0	6,000.00	13.406789	80.44	
Medicaid	600,078	-2.0	6,000.00	7.867488	47.20	
Town Tax - 2014	414,872	36.5	6,000.00	5.419489	32.52	
School Relevy					254.18	
West Valley Fire TOTAL	167,093	0.0	6,000.00	2.094571	12.57	
If 65 or over, and this is your primary residence, you may be						
eligible for a Sr. Citizen exemption. You must apply by 3/1.						

For more information, call your assessor at 716/942-6016 Town Clerk/Tax Collector Office has been moved to the

Front of the building. Please use front door.

Taxes from one or more prior levies remain due and owing as of 12/10/12. For payment information contact the County Treasurers Office at 716/701-3296 or 716/938-2290.

Property description(s): 63 -05 -06

Penalty/Interest	<u>Amount</u>	Total Due
0.00	426.91	426.91
4.27	426.91	431.18
8.54	426.91	435.45
	0.00 4.27	0.00 426.91 4.27 426.91

TOTAL TAXES DUE

\$426.91

000804

Apply For Third Party Notification By: 11/30/2014

CHECK BOX [] AND RETURN ENTIRE BILL FOR RECEIPT

2014 TOWN & COUNTY TAXES RECEIVER'S STUB Ashford Town of: Pay By: 01/31/2014 0.00 426.91 School: West Valley Central 02/28/2014 4.27 426.91 Property Address: 9664 Us Rte 219

Manaher James M Sr Manaher Barbara L 9682 Us Rte 219 West Valley, NY 14171

426.91 431.18 03/31/2014 8.54 426.91 435.45

TOTAL TAXES DUE \$426.91

042200 19.004-1-11

** Prior Taxes Due **

Bill No.

Bank Code



* For Fiscal Year 01/01/2014 to 12/31/2014

* Warrant Date 12/11/2013

Bill No. Sequence No.

Page No.

MAKE CHECKS PAYABLE TO:

Patricia R Dashnaw, Tax Coll PO Box 306

West Valley, NY 14171

716-942-6016 ext 8

TO PAY IN PERSON

Ashford Community Center 9377 Route 240 West Valley Jan Tu/Th 8-5 W 5-7 Sat 9-11

Feb Tu 8-2 Th 12-5 Mar Tu 8-2 Th 12-5

Manchester Alan V Manchester Joyce 614 E Main St Springville, NY 14141 SWIS S/B/L ADDRESS & LEGAL DESCRIPTION & CK DIGIT

11.003-1-4.2 042200

Address: Thomas Corners Rd

Town of: Ashford

Griffith Institute School:

NYS Tax & Finance School District Code:

170 - Nursery Roll Sect. 1 8.26

6,600

62.00

10,645

Parcel Acreage: Account No.

Estimated State Aid:

Bank Code

CNTY 19,991,024

TOWN 144,476

PROPERTY TAXPAYER'S BILL OF RIGHTS

The Total Assessed Value of this property is:

The Uniform Percentage of Value used to establish assessments in your municipality was:

The assessor estimates the Full Market Value of this property as of July 1, 2012 was:

If you feel your assessment is too high, you have the right to seek a reduction in the future. For further information, please talk to your assessor or go to www.cattco.org/real_property. Please note that the period for filing complaints on the above assessment has passed.

Value Tax Purpose Full Value Estimate Value Exemption Exemption Tax Purpose Full Value Estimate

PROPERTY TAXES		% Change From	Taxable Assessed Value or Units	Rates per \$1000		
Taxing Purpose	Total Tax Levy	Prior Year		or per Unit	Tax Amount	
County Tax - 2014	1,022,579	5.0	6,600.00	13.406789	88.48	
Medicaid	600,078	-2.0	6,600.00	7.867488	51.93	
Town Tax - 2014	414,872	36.5	6,600.00	5.419489	35.77	
West Valley Fire TOTAL	167,093	0.0	6,600.00	2.094571	13.82	
If 65 or over, and this is your primary residence, you may be						
11 11 1 0 0 012	77 . 1 1 0/1					

eligible for a Sr. Citizen exemption. You must apply by 3/1. For more information, call your assessor at 716/942-6016 Town Clerk/Tax Collector Office has been moved to the Front of the building. Please use front door.

MAY BE SUBJECT TO PAYMENT UNDER AG DIST LAW UNTIL 2016

Property description(s): 65 06 06

PENALTY SCHEDULE	Penalty/Interest	Amount	Total Due
Due By: 01/31/2014	0.00	190.00	190.00
02/28/2014	1.90	190.00	191.90
03/31/2014	3.80	190.00	193.80

TOTAL TAXES DUE

3.80

\$190.00

000805

\$190.00

Apply For Third Party Notification By: 11/30/2014

193.80

CHECK BOX [] AND RETURN ENTIRE BILL FOR RECEIPT

Bill No. 2014 TOWN & COUNTY TAXES 042200 11.003-1-4.2 RECEIVER'S STUB Ashford Town of: Pay By: 01/31/2014 Bank Code 0.00 190.00 190.00 School: Griffith Institute 02/28/2014 1.90 190.00 191.90 Property Address: Thomas Corners Rd TOTAL TAXES DUE

03/31/2014

Manchester Alan V Manchester Jovce 614 E Main St Springville, NY 14141



190.00

* For Fiscal Year 01/01/2014 to 12/31/2014

* Warrant Date 12/11/2013

Bill No. Sequence No.

000806

Page No.

700

1 of 1

MAKE CHECKS PAYABLE TO:

Patricia R Dashnaw, Tax Coll PO Box 306

West Valley, NY 14171

716-942-6016 ext 8

TO PAY IN PERSON

Ashford Community Center 9377 Route 240 West Valley Jan Tu/Th 8-5 W 5-7 Sat 9-11

Feb Tu 8-2 Th 12-5 Mar Tu 8-2 Th 12-5

Manchester Alan V Manchester Joyce A 614 East Main St Sprngville, NY 14141

SWIS S/B/L ADDRESS & LEGAL DESCRIPTION & CK DIGIT

11.003-1-4.4 042200

Address: 6087 Thomas Corners Rd

Town of: Ashford

Griffith Institute School:

NYS Tax & Finance School District Code:

65.500

62.00

105.645

240 - Rural res Roll Sect. 1 Parcel Acreage: 69.50

Account No. 1462

Bank Code

Estimated State Aid:

CNTY 19,991,024

TOWN 144,476

PROPERTY TAXPAYER'S BILL OF RIGHTS

The Total Assessed Value of this property is:

The Uniform Percentage of Value used to establish assessments in your municipality was:

The assessor estimates the Full Market Value of this property as of July 1, 2012 was:

If you feel your assessment is too high, you have the right to seek a reduction in the future. For further information, please talk to your assessor or go to www.cattco.org/real_property. Please note that the period for filing complaints on the above assessment has passed.

Exemption	Value	Tax Purpose	Full Value Estimate	Exemption	Value	Tax Purpose	Full Value Estimate
Exchiption	v aruc	Tux Turpose	I dii value Estillate	Excliption	v aruc	Tax Turpose	Tull value Estillate

PROPERTY TAXES <u>Taxing Purpose</u>	Total Tax Levy	% Change From <u>Prior Year</u>	Taxable Assessed Value or Units	Rates per \$1000 or per Unit	Tax Amount			
County Tax - 2014	1,022,579	5.0	65,500.00	13.406789	878.14			
Medicaid	600,078	-2.0	65,500.00	7.867488	515.32			
Town Tax - 2014	414,872	36.5	65,500.00	5.419489	354.98			
School Relevy					2,324.02			
West Valley Fire TOTAL	167,093	0.0	65,500.00	2.094571	137.19			
If 65 or over, and this is your prima	ry residence, you may be							
eligible for a Sr. Citizen exemption.	You must apply by 3/1.							
For more information, call your assessor at 716/942-6016								
Town Clerk/Tax Collector Office ha	Town Clerk/Tax Collector Office has been moved to the							
Front of the building. Please use fro	ont door.							

MAY BE SUBJECT TO PAYMENT UNDER AG DIST LAW UNTIL 2016

PENALTY SCHEDULE	Penalty/Interest	Amount	Total Due	TOTAL TAXES DUE	\$4,209.65
Due By: 01/31/2014	0.00	4,209.65	4,209.65	IOIAL IAXES DUE	\$4,209.05
02/28/2014	42.10	4,209.65	4,251.75		
03/31/2014	8/110	4 209 65	1 203 81		

Apply For Third Party Notification By: 11/30/2014

CHECK BOX [] AND RETURN ENTIRE BILL FOR RECEIPT

Bill No. 000806 2014 TOWN & COUNTY TAXES 042200 11.003-1-4.4 RECEIVER'S STUB Ashford Town of: Pay By: 01/31/2014 4,209.65 Bank Code 0.00 4.209.65 School: Griffith Institute 02/28/2014 42.10 4,209.65 4,251.75 Property Address: 6087 Thomas Corners Rd TOTAL TAXES DUE 03/31/2014 84.19 4,209.65 4,293.84 \$4,209.65

Manchester Alan V Manchester Joyce A 614 East Main St Sprngville, NY 14141



* For Fiscal Year 01/01/2014 to 12/31/2014

* Warrant Date 12/11/2013

Bill No. Sequence No.

000807 701

Page No. 1 of 1

MAKE CHECKS PAYABLE TO:

Patricia R Dashnaw, Tax Coll PO Box 306

West Valley, NY 14171

716-942-6016 ext 8

TO PAY IN PERSON

Ashford Community Center 9377 Route 240 West Valley Jan Tu/Th 8-5 W 5-7 Sat 9-11 Feb Tu 8-2 Th 12-5 Mar Tu 8-2 Th 12-5

Mangus George J 17 Progressive Ave Buffalo, NY 14207

SWIS S/B/L ADDRESS & LEGAL DESCRIPTION & CK DIGIT

10.004-1-29.3 042200

Address: 6729 Schwartz Rd

Town of: Ashford

Griffith Institute School:

NYS Tax & Finance School District Code:

92,200

62.00

148,710

240 - Rural res Roll Sect. 1 Parcel Acreage: 15.00

Account No. 1106

Bank Code

Estimated State Aid:

CNTY 19,991,024

TOWN 144,476

PROPERTY TAXPAYER'S BILL OF RIGHTS

The Total Assessed Value of this property is:

The Uniform Percentage of Value used to establish assessments in your municipality was:

The assessor estimates the Full Market Value of this property as of July 1, 2012 was:

If you feel your assessment is too high, you have the right to seek a reduction in the future. For further information,

please talk to your assessor or go to www.cattco.org/real_property. Please note that the period for filing complaints

on the above assessment has passed.

Town Clerk/Tax Collector Office has been moved to the

Front of the building. Please use front door.

Exemption	Value	Tax Purpose	Full Value Estimate	Exemption	Value	Tax Purpose	Full Value Estimate
Exchiption	v aruc	Tux Turpose	I dii value Estillate	Excliption	v aruc	Tax Turpose	Tull value Estillate

PROPERTY TAXES Taxing Purpose	<u>s</u>	Total Tax Levy	% Change From <u>Prior Year</u>	Taxable Assessed Value or Units	Rates per \$1000 or per Unit	Tax Amount	
County Tax - 2014		1,022,579	5.0	92,200.00	13.406789	1,236.11	
Medicaid		600,078	-2.0	92,200.00	7.867488	725.38	
Town Tax - 2014		414,872	36.5	92,200.00	5.419489	499.68	
West Valley Fire	TOTAL	167,093	0.0	92,200.00	2.094571	193.12	
If 65 or over, and this is your primary residence, you may be							
eligible for a Sr. Citizen exemption. You must apply by 3/1.							
For more information	, call your ass	sessor at 716/942-6016					

Property description(s): 74 06 06

PENALTY SCHEDUL	E Penalty/Interest	<u>Amount</u>	Total Due
Due By: 01/31/2014	0.00	2,654.29	2,654.29
02/28/2014	26.54	2,654.29	2,680.83
03/31/2014	53.09	2,654.29	2,707.38

TOTAL TAXES DUE

\$2,654.29

Apply For Third Party Notification By: 11/30/2014

CHECK BOX [] AND RETURN ENTIRE BILL FOR RECEIPT

Bill No. 000807 2014 TOWN & COUNTY TAXES 042200 10.004-1-29.3 RECEIVER'S STUB Ashford Town of: Pay By: 01/31/2014 **Bank Code** 0.00 2,654.29 2,654.29 School: Griffith Institute 02/28/2014 26.54 2,654.29 2,680.83 Property Address: 6729 Schwartz Rd TOTAL TAXES DUE 03/31/2014 53.09 2,654.29 2,707.38 \$2,654.29

Mangus George J 17 Progressive Ave Buffalo, NY 14207



* For Fiscal Year 01/01/2014 to 12/31/2014

* Warrant Date 12/11/2013

Bill No. Sequence No.

000808 702

Page No.

1 of 1

SWIS S/B/L ADDRESS & LEGAL DESCRIPTION & CK DIGIT MAKE CHECKS PAYABLE TO: TO PAY IN PERSON

Patricia R Dashnaw, Tax Coll

PO Box 306

West Valley, NY 14171

716-942-6016 ext 8

Ashford Community Center 9377 Route 240 West Valley Jan Tu/Th 8-5 W 5-7 Sat 9-11 Feb Tu 8-2 Th 12-5

Mar Tu 8-2 Th 12-5

042200

Address:

Town of:

Ashford West Valley Central School:

29.002-1-3

NYS Tax & Finance School District Code:

Felton Hill Rd

322 - Rural vac>10 Roll Sect. 1

25,968

Parcel Acreage:

15.80

Account No.

Bank Code

Estimated State Aid:

CNTY 19,991,024

TOWN 144,476

PROPERTY TAXPAYER'S BILL OF RIGHTS

Manning Kenneth A

Williamsville, NY 14221

Ruhland Gerald A 655 North Forest Rd

The Total Assessed Value of this property is:

The Uniform Percentage of Value used to establish assessments in your municipality was: The assessor estimates the Full Market Value of this property as of July 1, 2012 was:

16,100 62.00

If you feel your assessment is too high, you have the right to seek a reduction in the future. For further information, please talk to your assessor or go to www.cattco.org/real_property. Please note that the period for filing complaints

on the above assessment has passed.

Value Tax Purpose Full Value Estimate Value Exemption Exemption Tax Purpose Full Value Estimate

PROPERTY TAXES <u>Taxing Purpose</u>	Total Tax Levy	% Change From <u>Prior Year</u>	Taxable Assessed Value or Units	Rates per \$1000 or per Unit	Tax Amount	
County Tax - 2014	1,022,579	5.0	16,100.00	13.406789	215.85	
Medicaid	600,078	-2.0	16,100.00	7.867488	126.67	
Town Tax - 2014	414,872	36.5	16,100.00	5.419489	87.25	
West Valley Fire TOTAL	167,093	0.0	16,100.00	2.094571	33.72	
If 65 or over, and this is your primary residence, you may be						
eligible for a Sr Citizen exemption	You must apply by 3/1					

eligible for a Sr. Citizen exemption. You must apply by 3/1. For more information, call your assessor at 716/942-6016 Town Clerk/Tax Collector Office has been moved to the Front of the building. Please use front door.

Property description(s): 14 05 06 NRF

Total Due
463.49
468.12
472.76

TOTAL TAXES DUE

\$463.49

Apply For Third Party Notification By: 11/30/2014

CHECK BOX [] AND RETURN ENTIRE BILL FOR RECEIPT

Bill No. 2014 TOWN & COUNTY TAXES 000808 042200 RECEIVER'S STUB 29.002-1-3 Ashford Town of: Pay By: 01/31/2014 **Bank Code** 0.00 463.49 463.49 West Valley Central School: 02/28/2014 4.63 463.49 468.12 Property Address: Felton Hill Rd TOTAL TAXES DUE 03/31/2014 9.27 463.49 472.76 \$463.49

Manning Kenneth A Ruhland Gerald A 655 North Forest Rd Williamsville, NY 14221



* For Fiscal Year 01/01/2014 to 12/31/2014

* Warrant Date 12/11/2013

Bill No. Sequence No.

15.90

000809 703

Page No.

1 of 1

MAKE CHECKS PAYABLE TO:

Patricia R Dashnaw, Tax Coll PO Box 306

West Valley, NY 14171

716-942-6016 ext 8

TO PAY IN PERSON

Ashford Community Center 9377 Route 240 West Valley Jan Tu/Th 8-5 W 5-7 Sat 9-11 Feb Tu 8-2 Th 12-5 Mar Tu 8-2 Th 12-5

Manning Kenneth A Ruhland Gerald A 655 North Forest Rd Williamsville, NY 14221

SWIS S/B/L ADDRESS & LEGAL DESCRIPTION & CK DIGIT

29.002-1-5 042200 Address: Felton Hill Rd Town of: Ashford

West Valley Central School:

NYS Tax & Finance School District Code:

41,700

62.00

67.258

260 - Seasonal res Roll Sect. 1

Parcel Acreage:

Account No. 0244

Bank Code

Estimated State Aid:

CNTY 19,991,024

TOWN 144,476

PROPERTY TAXPAYER'S BILL OF RIGHTS

The Total Assessed Value of this property is: The Uniform Percentage of Value used to establish assessments in your municipality was:

The assessor estimates the Full Market Value of this property as of July 1, 2012 was:

If you feel your assessment is too high, you have the right to seek a reduction in the future. For further information, please talk to your assessor or go to www.cattco.org/real_property. Please note that the period for filing complaints on the above assessment has passed.

Exemption	<u>Value</u>	Tax Purpose	Full Value Estimate	Exemption	Value	Tax Purpose	Full Value Estimate
------------------	--------------	-------------	---------------------	------------------	-------	-------------	---------------------

PROPERTY TAXES		% Change From	Taxable Assessed Value or Units	Rates per \$1000			
Taxing Purpose	Total Tax Levy	Prior Year	Tunus Tabbesseu Vunue of Chins	or per Unit	Tax Amount		
County Tax - 2014	1,022,579	5.0	41,700.00	13.406789	559.06		
Medicaid	600,078	-2.0	41,700.00	7.867488	328.07		
Town Tax - 2014	414,872	36.5	41,700.00	5.419489	225.99		
West Valley Fire TOTA	AL 167,093	0.0	41,700.00	2.094571	87.34		
If 65 or over, and this is your	primary residence, you may be						
eligible for a Sr. Citizen exemption. You must apply by 3/1.							
For more information, call your assessor at 716/942-6016							
Town Clerk/Tax Collector O	ffice has been moved to the						

Property description(s): 14 05 06 NRF

Front of the building. Please use front door.

PENALTY SCHEDULE	Penaity/Interest	<u>Amount</u>	Total Due
Due By: 01/31/2014	0.00	1,200.46	1,200.46
02/28/2014	12.00	1,200.46	1,212.46
03/31/2014	24.01	1,200.46	1,224.47

TOTAL TAXES DUE

\$1,200.46

Apply For Third Party Notification By: 11/30/2014

CHECK BOX [] AND RETURN ENTIRE BILL FOR RECEIPT

Bill No. 2014 TOWN & COUNTY TAXES 000809 042200 RECEIVER'S STUB 29.002-1-5 Ashford Town of: Pay By: 01/31/2014 **Bank Code** 0.00 1.200.46 1,200,46 School: West Valley Central 02/28/2014 12.00 1,200.46 1,212.46 Property Address: Felton Hill Rd TOTAL TAXES DUE 03/31/2014 24.01 1,200.46 1,224.47 \$1,200.46

Manning Kenneth A Ruhland Gerald A 655 North Forest Rd Williamsville, NY 14221



* For Fiscal Year 01/01/2014 to 12/31/2014

* Warrant Date 12/11/2013

Bill No. Sequence No.

16.00

000810

Page No.

704

1 of 1

MAKE CHECKS PAYABLE TO:

Patricia R Dashnaw, Tax Coll PO Box 306

West Valley, NY 14171

716-942-6016 ext 8

TO PAY IN PERSON

Ashford Community Center 9377 Route 240 West Valley Jan Tu/Th 8-5 W 5-7 Sat 9-11 Feb Tu 8-2 Th 12-5

Mar Tu 8-2 Th 12-5

Manning Kenneth A Ruhland Gerald A 655 North Forest Rd Williamsville, NY 14221

SWIS S/B/L ADDRESS & LEGAL DESCRIPTION & CK DIGIT

29.002-1-6 042200 Address: Felton Hill Rd Town of: Ashford

West Valley Central School:

NYS Tax & Finance School District Code:

12,000

62.00

19.355

314 - Rural vac<10 Roll Sect. 1

Parcel Acreage:

Account No.

Bank Code

Estimated State Aid:

CNTY 19,991,024

TOWN 144,476

PROPERTY TAXPAYER'S BILL OF RIGHTS

The Total Assessed Value of this property is:

The Uniform Percentage of Value used to establish assessments in your municipality was:

The assessor estimates the Full Market Value of this property as of July 1, 2012 was:

If you feel your assessment is too high, you have the right to seek a reduction in the future. For further information, please talk to your assessor or go to www.cattco.org/real_property. Please note that the period for filing complaints on the above assessment has passed.

Value Tax Purpose Full Value Estimate Value Exemption Exemption Tax Purpose Full Value Estimate

PROPERTY TAXES		% Change From	Taxable Assessed Value or Units	Rates per \$1000		
Taxing Purpose	Total Tax Levy	Prior Year		or per Unit	Tax Amount	
County Tax - 2014	1,022,579	5.0	12,000.00	13.406789	160.88	
Medicaid	600,078	-2.0	12,000.00	7.867488	94.41	
Town Tax - 2014	414,872	36.5	12,000.00	5.419489	65.03	
West Valley Fire TOTAL	167,093	0.0	12,000.00	2.094571	25.13	
If 65 or over, and this is your primary residence, you may be						
eligible for a Sr. Citizen exemption. You must apply by 3/1.						

Property description(s): 14 05 06 NRF

Front of the building. Please use front door.

For more information, call your assessor at 716/942-6016 Town Clerk/Tax Collector Office has been moved to the

Total Due
345.45
348.90
352.36

TOTAL TAXES DUE

\$345.45

Apply For Third Party Notification By: 11/30/2014

CHECK BOX [] AND RETURN ENTIRE BILL FOR RECEIPT

Bill No. 2014 TOWN & COUNTY TAXES 000810 042200 RECEIVER'S STUB 29.002-1-6 Ashford Town of: Pay By: 01/31/2014 **Bank Code** 0.00 345.45 345.45 School: West Valley Central 02/28/2014 3.45 345.45 348.90 Property Address: Felton Hill Rd TOTAL TAXES DUE 03/31/2014 6.91 345.45 352.36 \$345.45

Manning Kenneth A Ruhland Gerald A 655 North Forest Rd Williamsville, NY 14221



* For Fiscal Year 01/01/2014 to 12/31/2014

* Warrant Date 12/11/2013

Bill No. Sequence No.

18.95

000811 705

Page No. 1 of 1

Roll Sect. 1

MAKE CHECKS PAYABLE TO:

Patricia R Dashnaw, Tax Coll PO Box 306

West Valley, NY 14171

716-942-6016 ext 8

TO PAY IN PERSON

Mar Tu 8-2 Th 12-5

Ashford Community Center 9377 Route 240 West Valley Jan Tu/Th 8-5 W 5-7 Sat 9-11 Feb Tu 8-2 Th 12-5

Manning Robert L Manning Sally 10314 Dutch Hill Rd West Valley, NY 14171

SWIS S/B/L ADDRESS & LEGAL DESCRIPTION & CK DIGIT

19.002-1-18.1 042200

Address: 10314 Dutch Hill Rd

Town of: Ashford

Griffith Institute School:

NYS Tax & Finance School District Code:

270 - Mfg housing

Parcel Acreage:

Account No. 0251

Bank Code

CNTY 19,991,024 **Estimated State Aid:**

36,100

62.00

58,226

TOWN 144,476

PROPERTY TAXPAYER'S BILL OF RIGHTS

The Total Assessed Value of this property is:

The Uniform Percentage of Value used to establish assessments in your municipality was: The assessor estimates the Full Market Value of this property as of July 1, 2012 was:

If you feel your assessment is too high, you have the right to seek a reduction in the future. For further information, please talk to your assessor or go to www.cattco.org/real_property. Please note that the period for filing complaints on the above assessment has passed.

Town Clerk/Tax Collector Office has been moved to the

Front of the building. Please use front door.

Value Tax Purpose Full Value Estimate Value Exemption Exemption Tax Purpose Full Value Estimate 5,415 COUNTY/TOWN Wvet C/t 8,734

PROPERTY TAXES Taxing Purpose	<u>s</u>	Total Tax Levy	% Change From <u>Prior Year</u>	Taxable Assessed Value or Units	Rates per \$1000 or per Unit	Tax Amount
County Tax - 2014		1,022,579	5.0	30,685.00	13.406789	411.39
Medicaid		600,078	-2.0	30,685.00	7.867488	241.41
Town Tax - 2014		414,872	36.5	30,685.00	5.419489	166.30
West Valley Fire	TOTAL	167,093	0.0	36,100.00	2.094571	75.61
If 65 or over, and this is your primary residence, you may be						
eligible for a Sr. Citizen exemption. You must apply by 3/1.						
For more information, call your assessor at 716/942-6016						

Property description(s): 72 06 06

PENALTY SCHEDULE	Penalty/Interest	<u>Amount</u>	Total Due	TOTAL TAYED DIE
Due By: 01/31/2014	0.00	894.71	894.71	TOTAL TAXES DUE
02/28/2014	8.95	894.71	903.66	
03/31/2014	17.89	894.71	912.60	

\$894.71

Apply For Third Party Notification By: 11/30/2014

CHECK BOX [] AND RETURN ENTIRE BILL FOR RECEIPT

Bill No. 000811 2014 TOWN & COUNTY TAXES 042200 19.002-1-18.1 RECEIVER'S STUB Ashford Town of: Pay By: 01/31/2014 **Bank Code** 0.00 894.71 894.71 School: Griffith Institute 02/28/2014 8.95 894.71 903.66 Property Address: 10314 Dutch Hill Rd TOTAL TAXES DUE 03/31/2014 17.89 894.71 912.60 \$894.71

Manning Robert L Manning Sally 10314 Dutch Hill Rd West Valley, NY 14171



* For Fiscal Year 01/01/2014 to 12/31/2014

* Warrant Date 12/11/2013

Bill No. Sequence No.

1.72

000812 706

Page No.

1 of 1

MAKE CHECKS PAYABLE TO:

Patricia R Dashnaw, Tax Coll PO Box 306

West Valley, NY 14171

716-942-6016 ext 8

TO PAY IN PERSON

Ashford Community Center 9377 Route 240 West Valley Jan Tu/Th 8-5 W 5-7 Sat 9-11 Feb Tu 8-2 Th 12-5 Mar Tu 8-2 Th 12-5

Mansell John T 9592 Us Rte 219 West Valley, NY 14171

SWIS S/B/L ADDRESS & LEGAL DESCRIPTION & CK DIGIT

19.004-1-14 042200 Address: 9592 Us Rte 219

Town of: Ashford

West Valley Central School:

NYS Tax & Finance School District Code:

210 - 1 Family Res Roll Sect. 1

Parcel Acreage: Account No.

Bank Code

CNTY 19,991,024 **Estimated State Aid:**

43,300

62.00

69.839

TOWN 144,476

PROPERTY TAXPAYER'S BILL OF RIGHTS

The Total Assessed Value of this property is:

The Uniform Percentage of Value used to establish assessments in your municipality was: The assessor estimates the Full Market Value of this property as of July 1, 2012 was:

If you feel your assessment is too high, you have the right to seek a reduction in the future. For further information, please talk to your assessor or go to www.cattco.org/real_property. Please note that the period for filing complaints on the above assessment has passed.

Town Clerk/Tax Collector Office has been moved to the

Exemption	<u>Value Tax Purpose</u> <u>Full Value Estimate</u>	Exemption	Value Tax Purpose	Full Value Estimate
Cvet C/t	10,825 COUNTY/TOWN 17,460	Aged C/t/s	16,238 COUNTY	26,190
Aged C/t/s	16,238 TOWN 26,190			

PROPERTY TAXES <u>Taxing Purpose</u>	Total Tax Levy	% Change From <u>Prior Year</u>	Taxable Assessed Value or Units	Rates per \$1000 or per Unit	Tax Amount	
County Tax - 2014	1,022,579	5.0	16,237.00	13.406789	217.69	
Medicaid	600,078	-2.0	16,237.00	7.867488	127.74	
Town Tax - 2014	414,872	36.5	16,237.00	5.419489	88.00	
West Valley Fire TOTAL	167,093	0.0	43,300.00	2.094571	90.69	
If 65 or over, and this is your primary residence, you may be						
eligible for a Sr. Citizen exemption. You must apply by 3/1.						
For more information, call your assessor at 716/942-6016						

Property description(s): 63 -05 -06

Front of the building. Please use front door.

Penalty/Interest	Amount	<u> 1 otal Due</u>
0.00	524.12	524.12
5.24	524.12	529.36
10.48	524.12	534.60
	0.00 5.24	0.00 524.12 5.24 524.12

TOTAL TAXES DUE

\$524.12

Apply For Third Party Notification By: 11/30/2014

CHECK BOX [] AND RETURN ENTIRE BILL FOR RECEIPT

Bill No. 000812 2014 TOWN & COUNTY TAXES 042200 19.004-1-14 RECEIVER'S STUB Ashford Town of: 524.12 Bank Code Pay By: 01/31/2014 0.00 524.12 School: West Valley Central 02/28/2014 5.24 524.12 529.36 Property Address: 9592 Us Rte 219 TOTAL TAXES DUE 03/31/2014 10.48 524.12 534.60 \$524.12

Mansell John T 9592 Us Rte 219 West Valley, NY 14171



* For Fiscal Year 01/01/2014 to 12/31/2014

* Warrant Date 12/11/2013

Bill No. Sequence No.

000813

Page No.

707 1 of 1

MAKE CHECKS PAYABLE TO:

Patricia R Dashnaw, Tax Coll PO Box 306

West Valley, NY 14171

716-942-6016 ext 8

TO PAY IN PERSON

Ashford Community Center 9377 Route 240 West Valley Jan Tu/Th 8-5 W 5-7 Sat 9-11

Feb Tu 8-2 Th 12-5 Mar Tu 8-2 Th 12-5

Mansfield James Mansfield Kimberly 11335 Bolton Rd Springville, NY 14141 SWIS S/B/L ADDRESS & LEGAL DESCRIPTION & CK DIGIT

11.002-2-8 042200

Address: 11335 Bolton Rd

Town of: Ashford

Griffith Institute School:

NYS Tax & Finance School District Code:

106,100

171.129

62.00

210 - 1 Family Res Roll Sect. 1 9.85

Parcel Acreage: Account No.

Bank Code

Estimated State Aid:

CNTY 19,991,024

TOWN 144,476

PROPERTY TAXPAYER'S BILL OF RIGHTS

The Total Assessed Value of this property is:

The Uniform Percentage of Value used to establish assessments in your municipality was: The assessor estimates the Full Market Value of this property as of July 1, 2012 was:

If you feel your assessment is too high, you have the right to seek a reduction in the future. For further information, please talk to your assessor or go to www.cattco.org/real_property. Please note that the period for filing complaints

on the above assessment has passed.

Value Tax Purpose Full Value Estimate Value Exemption Exemption Tax Purpose Full Value Estimate

PROPERTY TAXES <u>Taxing Purpose</u>	Total Tax Levy	% Change From <u>Prior Year</u>	Taxable Assessed Value or Units	Rates per \$1000 or per Unit	Tax Amount
County Tax - 2014	1,022,579	5.0	106,100.00	13.406789	1,422.46
Medicaid	600,078	-2.0	106,100.00	7.867488	834.74
Town Tax - 2014	414,872	36.5	106,100.00	5.419489	575.01
West Valley Fire TOTAL	167,093	0.0	106,100.00	2.094571	222.23
If 65 or over, and this is your primar	ry residence, you may be				
1' '11 C C C''.'	37 4 1 1 2/1				

eligible for a Sr. Citizen exemption. You must apply by 3/1. For more information, call your assessor at 716/942-6016 Town Clerk/Tax Collector Office has been moved to the Front of the building. Please use front door.

Property description(s): 40 06 06

PENALTY SCHEDULE	Penalty/Interest	Amount	Total Due	TOTAL TAVECDIE
Due By: 01/31/2014	0.00	3,054.44	3,054.44	TOTAL TAXES DUE
02/28/2014	30.54	3,054.44	3,084.98	
03/31/2014	61.09	3,054.44	3,115.53	

\$3,054.44

\$3,054.44

Apply For Third Party Notification By: 11/30/2014

CHECK BOX [] AND RETURN ENTIRE BILL FOR RECEIPT

Bill No. 000813 2014 TOWN & COUNTY TAXES 042200 RECEIVER'S STUB 11.002-2-8 Ashford Town of: Pay By: 01/31/2014 **Bank Code** 0.00 3.054.44 3.054.44 School: Griffith Institute 02/28/2014 30.54 3,054.44 3,084.98 Property Address: 11335 Bolton Rd TOTAL TAXES DUE 03/31/2014 61.09 3,054.44 3,115.53

Mansfield James Mansfield Kimberly 11335 Bolton Rd Springville, NY 14141



* For Fiscal Year 01/01/2014 to 12/31/2014

* Warrant Date 12/11/2013

Bill No. Sequence No.

000814

Page No.

708 1 of 1

MAKE CHECKS PAYABLE TO:

Patricia R Dashnaw, Tax Coll PO Box 306

716-942-6016 ext 8

West Valley, NY 14171

TO PAY IN PERSON

Ashford Community Center 9377 Route 240 West Valley Jan Tu/Th 8-5 W 5-7 Sat 9-11 Feb Tu 8-2 Th 12-5 Mar Tu 8-2 Th 12-5

Mansfield James M Mansfield Kimberley J 11335 Bolton Rd Springville, NY 14141

SWIS S/B/L ADDRESS & LEGAL DESCRIPTION & CK DIGIT

11.002-2-9 042200 Address: Bolton Rd Town of: Ashford Griffith Institute School:

NYS Tax & Finance School District Code:

321 - Abandoned ag Roll Sect. 1 Parcel Acreage: 9.85

Account No.

Bank Code

Estimated State Aid:

CNTY 19,991,024

TOWN 144,476

PROPERTY TAXPAYER'S BILL OF RIGHTS The Total Assessed Value of this property is:

14.500 The Uniform Percentage of Value used to establish assessments in your municipality was: 62.00 The assessor estimates the Full Market Value of this property as of July 1, 2012 was: 23,387

If you feel your assessment is too high, you have the right to seek a reduction in the future. For further information, please talk to your assessor or go to www.cattco.org/real_property. Please note that the period for filing complaints on the above assessment has passed.

Exemption	<u>Value</u>	Tax Purpose	Full Value Estimate	Exemption	<u>Value</u>	Tax Purpose	Full Value Estimate
-----------	--------------	-------------	---------------------	------------------	--------------	-------------	---------------------

PROPERTY TAXES Taxing Purpose	<u>Total Tax Levy</u>	% Change From <u>Prior Year</u>	Taxable Assessed Value or Units	Rates per \$1000 or per Unit	Tax Amount
County Tax - 2014	1,022,579	5.0	14,500.00	13.406789	194.40
Medicaid	600,078	-2.0	14,500.00	7.867488	114.08
Town Tax - 2014	414,872	36.5	14,500.00	5.419489	78.58
West Valley Fire TOT	TAL 167,093	0.0	14,500.00	2.094571	30.37
If 65 or over, and this is your primary residence, you may be					
eligible for a Sr. Citizen exemption. You must apply by 3/1.					
For more information, call your assessor at 716/942-6016					
Town Clerk/Tax Collector C	Office has been moved to the				

Property description(s): 40 06 06

Front of the building. Please use front door.

PENALTY SCHEDULE	Penaity/Interest	Amount	<u> 1 otai Due</u>	TOTAT
Due By: 01/31/2014	0.00	417.43	417.43	TOTAL
02/28/2014	4.17	417.43	421.60	
03/31/2014	8.35	417.43	425.78	

L TAXES DUE

\$417.43

Apply For Third Party Notification By: 11/30/2014

CHECK BOX [] AND RETURN ENTIRE BILL FOR RECEIPT

Bill No. 000814 2014 TOWN & COUNTY TAXES 042200 RECEIVER'S STUB 11.002-2-9 Ashford Town of: Pay By: 01/31/2014 **Bank Code** 0.00 417.43 417.43 Griffith Institute School: 02/28/2014 4.17 417.43 421.60 Property Address: Bolton Rd TOTAL TAXES DUE 03/31/2014 417.43 425.78 8.35 \$417.43

Mansfield James M Mansfield Kimberley J 11335 Bolton Rd Springville, NY 14141



* For Fiscal Year 01/01/2014 to 12/31/2014

* Warrant Date 12/11/2013

Bill No. Sequence No.

000815

Page No.

709 1 of 1

MAKE CHECKS PAYABLE TO:

Patricia R Dashnaw, Tax Coll PO Box 306

West Valley, NY 14171

716-942-6016 ext 8

TO PAY IN PERSON

Ashford Community Center 9377 Route 240 West Valley Jan Tu/Th 8-5 W 5-7 Sat 9-11

Feb Tu 8-2 Th 12-5 Mar Tu 8-2 Th 12-5

Mansfield John C Mansfield Karona K

PO Box 154

Wilmington, NY 12997-0154

SWIS S/B/L ADDRESS & LEGAL DESCRIPTION & CK DIGIT

29.001-2-16.2 042200

Address: 8940 Simmons Rd

Town of: Ashford

School: West Valley Central

NYS Tax & Finance School District Code:

132,500

62.00

213,710

240 - Rural res Roll Sect. 1

Parcel Acreage: Account No. 1551

Bank Code

CNTY 19,991,024 **Estimated State Aid:**

22.15

TOWN 144,476

PROPERTY TAXPAYER'S BILL OF RIGHTS

The Total Assessed Value of this property is:

The Uniform Percentage of Value used to establish assessments in your municipality was:

The assessor estimates the Full Market Value of this property as of July 1, 2012 was:

If you feel your assessment is too high, you have the right to seek a reduction in the future. For further information, please talk to your assessor or go to www.cattco.org/real_property. Please note that the period for filing complaints on the above assessment has passed.

Value Tax Purpose Full Value Estimate Value Exemption Exemption Tax Purpose Full Value Estimate

PROPERTY TAXES		% Change From	Taxable Assessed Value or Units	Rates per \$1000		
Taxing Purpose	Total Tax Levy	Prior Year		or per Unit	Tax Amount	
County Tax - 2014	1,022,579	5.0	132,500.00	13.406789	1,776.40	
Medicaid	600,078	-2.0	132,500.00	7.867488	1,042.44	
Town Tax - 2014	414,872	36.5	132,500.00	5.419489	718.08	
West Valley Fire TOTAL	167,093	0.0	132,500.00	2.094571	277.53	
If 65 or over, and this is your prin	mary residence, you may be					
eligible for a Sr. Citizen exempti	on. You must apply by 3/1.					

Town Clerk/Tax Collector Office has been moved to the Front of the building. Please use front door.

For more information, call your assessor at 716/942-6016

Property description(s): 21/29 05 06

Penalty/Interest	<u>Amount</u>	Total Due	
0.00	3,814.45	3,814.45	
38.14	3,814.45	3,852.59	
76.29	3,814.45	3,890.74	
	0.00 38.14	0.00 3,814.45 38.14 3,814.45	0.00 3,814.45 3,814.45 38.14 3,814.45 3,852.59

TOTAL TAXES DUE

\$3,814.45

Apply For Third Party Notification By: 11/30/2014

CHECK BOX [] AND RETURN ENTIRE BILL FOR RECEIPT

2014 TOWN & COUNTY TAXES RECEIVER'S STUB

Pay By: 01/31/2014 0.00 3.814.45 3.814.45 02/28/2014 38.14 3,814.45 3,852.59 03/31/2014 76.29 3,814.45 3,890.74

Bank Code

Bill No.

TOTAL TAXES DUE

042200 29.001-2-16.2

\$3,814.45

000815

Mansfield John C Mansfield Karona K PO Box 154 Wilmington, NY 12997-0154

Town of:

School:

Property Address:

Ashford

West Valley Central

8940 Simmons Rd



* For Fiscal Year 01/01/2014 to 12/31/2014

* Warrant Date 12/11/2013

Bill No. Sequence No.

SWIS S/B/L ADDRESS & LEGAL DESCRIPTION & CK DIGIT

9942 Nys Rte 240

West Valley Central

48,300

62.00

77,903

000816 710

Page No.

1 of 1

MAKE CHECKS PAYABLE TO:

Patricia R Dashnaw, Tax Coll PO Box 306

West Valley, NY 14171

716-942-6016 ext 8

TO PAY IN PERSON

Ashford Community Center 9377 Route 240 West Valley Jan Tu/Th 8-5 W 5-7 Sat 9-11

Feb Tu 8-2 Th 12-5 Mar Tu 8-2 Th 12-5

Martin Richard D Martin JoAnn M Shawn P Martin Executor 2611 Seneca St

West Seneca, NY 14224

NYS Tax & Finance School District Code: 260 - Seasonal res

042200

Address:

Town of:

School:

Roll Sect. 1

14.36

Parcel Acreage: Account No.

20.003-2-1

Ashford

Estimated State Aid:

Bank Code

CNTY 19,991,024

TOWN 144,476

PROPERTY TAXPAYER'S BILL OF RIGHTS

The Total Assessed Value of this property is:

The Uniform Percentage of Value used to establish assessments in your municipality was: The assessor estimates the Full Market Value of this property as of July 1, 2012 was:

If you feel your assessment is too high, you have the right to seek a reduction in the future. For further information, please talk to your assessor or go to www.cattco.org/real_property. Please note that the period for filing complaints

on the above assessment has passed.

Value Tax Purpose Full Value Estimate Value Exemption Exemption Tax Purpose Full Value Estimate

PROPERTY TAXES <u>Taxing Purpose</u>	Total Tax Levy	% Change From <u>Prior Year</u>	Taxable Assessed Value or Units	Rates per \$1000 or per Unit	Tax Amount
County Tax - 2014	1,022,579	5.0	48,300.00	13.406789	647.55
Medicaid	600,078	-2.0	48,300.00	7.867488	380.00
Town Tax - 2014	414,872	36.5	48,300.00	5.419489	261.76
West Valley Fire TOTAL	167,093	0.0	48,300.00	2.094571	101.17
If 65 or over, and this is your prima	ry residence, you may be				
eligible for a Sr Citizen exemption	You must apply by 3/1				

eligible for a Sr. Citizen exemption. You must apply by 3/1. For more information, call your assessor at 716/942-6016 Town Clerk/Tax Collector Office has been moved to the Front of the building. Please use front door.

Property description(s): 24 05 06

PENALTY SCHEDULE	Penalty/Interest	Amount	Total Due	TOTAL TAVECDIE
Due By: 01/31/2014	0.00	1,390.48	1,390.48	TOTAL TAXES DUE
02/28/2014	13.90	1,390.48	1,404.38	
03/31/2014	27.81	1,390.48	1,418.29	

\$1,390.48

Apply For Third Party Notification By: 11/30/2014

CHECK BOX [] AND RETURN ENTIRE BILL FOR RECEIPT

		2014 TOWN & (COUNTY TA	AXES		Bill No.	000816
Town of:	Ashford	RECEIVER'S	S STUB			042200	20.003-2-1
School:	West Valley Central	Pay By: 01/31/2014	0.00	1,390.48	1,390.48	Bank Code	
Property Address:	9942 Nys Rte 240	02/28/2014	13.90	1,390.48	1,404.38	TOTAL T	AXES DUE
	, 	03/31/2014	27.81	1,390.48	1,418.29	_ = = = = = = = = = = = = = = = = = = =	\$1,390.48

Martin Richard D Martin JoAnn M Shawn P Martin Executor 2611 Seneca St West Seneca, NY 14224



* For Fiscal Year 01/01/2014 to 12/31/2014

* Warrant Date 12/11/2013

Bill No. Sequence No.

000817 711

Page No.

1 of 1

MAKE CHECKS PAYABLE TO:

Patricia R Dashnaw, Tax Coll PO Box 306

West Valley, NY 14171

716-942-6016 ext 8

TO PAY IN PERSON

Ashford Community Center 9377 Route 240 West Valley Jan Tu/Th 8-5 W 5-7 Sat 9-11 Feb Tu 8-2 Th 12-5 Mar Tu 8-2 Th 12-5

Martin Thomas J Martin Diane I 11452 Watson Rd Springville, NY 14141

SWIS S/B/L ADDRESS & LEGAL DESCRIPTION & CK DIGIT

11.001-1-19 042200 Address: Watson Rd Town of: Ashford Griffith Institute School:

NYS Tax & Finance School District Code:

18,000

62.00

270 - Mfg housing Roll Sect. 1 Parcel Acreage: 2.42

Account No. 0850

Bank Code

Estimated State Aid:

CNTY 19,991,024

TOWN 144,476

PROPERTY TAXPAYER'S BILL OF RIGHTS

The Total Assessed Value of this property is:

The Uniform Percentage of Value used to establish assessments in your municipality was: The assessor estimates the Full Market Value of this property as of July 1, 2012 was:

29,032 If you feel your assessment is too high, you have the right to seek a reduction in the future. For further information, please talk to your assessor or go to www.cattco.org/real_property. Please note that the period for filing complaints

on the above assessment has passed.

Exemption	<u>Value</u>	Tax Purpose	Full Value Estimate	Exemption	Value	Tax Purpose	Full Value Estimate
------------------	--------------	-------------	---------------------	------------------	-------	-------------	---------------------

PROPERTY TAXES	m . 1 m . x	% Change From	Taxable Assessed Value or Units	Rates per \$1000	
Taxing Purpose	Total Tax Levy	<u>Prior Year</u>		<u>or per Unit</u>	Tax Amount
County Tax - 2014	1,022,579	5.0	18,000.00	13.406789	241.32
Medicaid	600,078	-2.0	18,000.00	7.867488	141.61
Town Tax - 2014	414,872	36.5	18,000.00	5.419489	97.55
West Valley Fire TO	TAL 167,093	0.0	18,000.00	2.094571	37.70
If 65 or over, and this is yo	ur primary residence, you may be				
eligible for a Sr. Citizen ex	emption. You must apply by 3/1.				
For more information, call	your assessor at 716/942-6016				
Town Clerk/Tax Collector	Office has been moved to the				

Property description(s): 60 06 06

Front of the building. Please use front door.

Penaity/Interest	<u>Amount</u>	<u> 1 otai Due</u>
0.00	518.18	518.18
5.18	518.18	523.36
10.36	518.18	528.54
	0.00 5.18	0.00 518.18 5.18 518.18

TOTAL TAXES DUE

\$518.18

Apply For Third Party Notification By: 11/30/2014

CHECK BOX [] AND RETURN ENTIRE BILL FOR RECEIPT

Bill No. 000817 2014 TOWN & COUNTY TAXES 042200 11.001-1-19 RECEIVER'S STUB Ashford Town of: 518.18 Bank Code Pay By: 01/31/2014 0.00 518.18 School: Griffith Institute 02/28/2014 5.18 518.18 523.36 Property Address: Watson Rd TOTAL TAXES DUE 03/31/2014 10.36 528.54 518.18 \$518.18

Martin Thomas J Martin Diane I 11452 Watson Rd Springville, NY 14141



* For Fiscal Year 01/01/2014 to 12/31/2014

* Warrant Date 12/11/2013

Bill No. Sequence No.

000818

Page No.

712 1 of 1

MAKE CHECKS PAYABLE TO:

Patricia R Dashnaw, Tax Coll PO Box 306

West Valley, NY 14171

716-942-6016 ext 8

Exemption

TO PAY IN PERSON

Ashford Community Center 9377 Route 240 West Valley Jan Tu/Th 8-5 W 5-7 Sat 9-11

Feb Tu 8-2 Th 12-5 Mar Tu 8-2 Th 12-5

Martin Thomas J Martin Diane I 11452 Watson Rd Springville, NY 14141

SWIS S/B/L ADDRESS & LEGAL DESCRIPTION & CK DIGIT

11.001-1-20 042200

Address: 11452 Watson Rd

Town of: Ashford

Griffith Institute School:

NYS Tax & Finance School District Code:

314 - Rural vac<10 Roll Sect. 1 **Parcel Dimensions:** 200.00 X 230.00

Account No.

Bank Code

Estimated State Aid:

CNTY 19,991,024

TOWN 144,476

PROPERTY TAXPAYER'S BILL OF RIGHTS

The Total Assessed Value of this property is:

The Uniform Percentage of Value used to establish assessments in your municipality was: The assessor estimates the Full Market Value of this property as of July 1, 2012 was:

If you feel your assessment is too high, you have the right to seek a reduction in the future. For further information, please talk to your assessor or go to www.cattco.org/real_property. Please note that the period for filing complaints

Full Value Estimate

on the above assessment has passed.

Town Clerk/Tax Collector Office has been moved to the

Front of the building. Please use front door.

Value

Tax Purpose

3,000

4.839

62.00

Value Tax Purpose Full Value Estimate

PROPERTY TAXES Taxing Purpose		Total Tax Levy	% Change From <u>Prior Year</u>	Taxable Assessed Value or Units	Rates per \$1000 or per Unit	Tax Amount
County Tax - 2014		1,022,579	5.0	3,000.00	13.406789	40.22
Medicaid		600,078	-2.0	3,000.00	7.867488	23.60
Town Tax - 2014		414,872	36.5	3,000.00	5.419489	16.26
West Valley Fire	TOTAL	167,093	0.0	3,000.00	2.094571	6.28
If 65 or over, and this is	s your primai	ry residence, you may be				
eligible for a Sr. Citizer	n exemption.	You must apply by 3/1.				
For more information, o	call your asse	essor at 716/942-6016				

Property description(s): 60 06 06

PENALTY SCHEDULE	Penalty/Interest	Amount	Total Due
Due By: 01/31/2014	0.00	86.36	86.36
02/28/2014	0.86	86.36	87.22
03/31/2014	1.73	86.36	88.09

TOTAL TAXES DUE

Exemption

\$86.36

\$86.36

Apply For Third Party Notification By: 11/30/2014

CHECK BOX [] AND RETURN ENTIRE BILL FOR RECEIPT

Bill No. 000818 2014 TOWN & COUNTY TAXES 042200 11.001-1-20 RECEIVER'S STUB Ashford Town of: Pay By: 01/31/2014 **Bank Code** 0.00 86.36 86.36 School: Griffith Institute 02/28/2014 0.86 86.36 87.22 Property Address: 11452 Watson Rd TOTAL TAXES DUE 03/31/2014 88.09 1.73 86.36

Martin Thomas J Martin Diane I 11452 Watson Rd Springville, NY 14141



* For Fiscal Year 01/01/2014 to 12/31/2014

* Warrant Date 12/11/2013

Bill No. Sequence No.

000820 713

Page No.

1 of 1

MAKE CHECKS PAYABLE TO:

Patricia R Dashnaw, Tax Coll PO Box 306

West Valley, NY 14171

716-942-6016 ext 8

TO PAY IN PERSON

Ashford Community Center 9377 Route 240 West Valley Jan Tu/Th 8-5 W 5-7 Sat 9-11 Feb Tu 8-2 Th 12-5

Mar Tu 8-2 Th 12-5

Mathews Warren P Aubin Timothy Kent 248 Holly St Buffalo, NY 14206

SWIS S/B/L ADDRESS & LEGAL DESCRIPTION & CK DIGIT

19.002-1-4.2 042200 Address: Edies Rd Town of: Ashford

West Valley Central School:

NYS Tax & Finance School District Code:

321 - Abandoned ag Roll Sect. 1

6.15

Parcel Acreage:

Account No.

Bank Code

CNTY 19,991,024 **Estimated State Aid:**

12,200

62.00

TOWN 144,476

PROPERTY TAXPAYER'S BILL OF RIGHTS

The Total Assessed Value of this property is:

The Uniform Percentage of Value used to establish assessments in your municipality was: The assessor estimates the Full Market Value of this property as of July 1, 2012 was:

19,677 If you feel your assessment is too high, you have the right to seek a reduction in the future. For further information, please talk to your assessor or go to www.cattco.org/real_property. Please note that the period for filing complaints

on the above assessment has passed.

Value Tax Purpose Full Value Estimate Value Exemption Exemption Tax Purpose Full Value Estimate

PROPERTY TAXES Taxing Purpose	<u>Total Tax Levy</u>	% Change From <u>Prior Year</u>	Taxable Assessed Value or Units	Rates per \$1000 or per Unit	Tax Amount
County Tax - 2014	1,022,579	5.0	12,200.00	13.406789	163.56
Medicaid	600,078	-2.0	12,200.00	7.867488	95.98
Town Tax - 2014	414,872	36.5	12,200.00	5.419489	66.12
West Valley Fire TOTAL	167,093	0.0	12,200.00	2.094571	25.55
If 65 or over, and this is your pri	mary residence, you may be				
eligible for a Sr. Citizen exempti	on. You must apply by 3/1.				

For more information, call your assessor at 716/942-6016 Town Clerk/Tax Collector Office has been moved to the Front of the building. Please use front door.

Property description(s): 76 06 06

TOTAL TA	Total Due	Amount	Penalty/Interest	PENALTY SCHEDULE
TOTAL TA	351.21	351.21	0.00	Due By: 01/31/2014
	354.72	351.21	3.51	02/28/2014
	358.23	351.21	7.02	03/31/2014

AXES DUE

\$351.21

000820

\$351.21

042200 19.002-1-4.2

TOTAL TAXES DUE

Bill No.

Bank Code

Apply For Third Party Notification By: 11/30/2014

West Valley Central

Edies Rd

CHECK BOX [] AND RETURN ENTIRE BILL FOR RECEIPT

2014 TOWN & COUNTY TAXES RECEIVER'S STUB Ashford Town of:

Pay By: 01/31/2014 0.00 351.21 351.21 02/28/2014 3.51 351.21 354.72 03/31/2014 7.02 351.21 358.23

Mathews Warren P Aubin Timothy Kent 248 Holly St Buffalo, NY 14206

School:

Property Address:



* For Fiscal Year 01/01/2014 to 12/31/2014

* Warrant Date 12/11/2013

Bill No. Sequence No.

6.20

000821 714 1 of 1

Page No.

MAKE CHECKS PAYABLE TO:

Patricia R Dashnaw, Tax Coll PO Box 306

716-942-6016 ext 8

West Valley, NY 14171

TO PAY IN PERSON

Ashford Community Center 9377 Route 240 West Valley Jan Tu/Th 8-5 W 5-7 Sat 9-11 Feb Tu 8-2 Th 12-5 Mar Tu 8-2 Th 12-5

Mathews Warren P Aubin Timothy Kent 248 Holly St Buffalo, NY 14206

SWIS S/B/L ADDRESS & LEGAL DESCRIPTION & CK DIGIT

19.002-1-5 042200 Address: Edies Rd Town of: Ashford

West Valley Central School:

NYS Tax & Finance School District Code:

15,200

62.00

260 - Seasonal res Roll Sect. 1

Parcel Acreage: Account No.

Bank Code

Estimated State Aid:

CNTY 19,991,024

TOWN 144,476

PROPERTY TAXPAYER'S BILL OF RIGHTS

The Total Assessed Value of this property is:

Town Clerk/Tax Collector Office has been moved to the

Front of the building. Please use front door.

The Uniform Percentage of Value used to establish assessments in your municipality was:

The assessor estimates the Full Market Value of this property as of July 1, 2012 was:

24.516 If you feel your assessment is too high, you have the right to seek a reduction in the future. For further information, please talk to your assessor or go to www.cattco.org/real_property. Please note that the period for filing complaints

on the above assessment has passed. Value Tax Purpose Full Value Estimate Exemption

Value Exemption Tax Purpose Full Value Estimate

PROPERTY TAXES Taxing Purpose	<u>Total Tax Levy</u>	% Change From <u>Prior Year</u>	Taxable Assessed Value or Units	Rates per \$1000 or per Unit	Tax Amount	
County Tax - 2014	1,022,579	5.0	15,200.00	13.406789	203.78	
Medicaid	600,078	-2.0	15,200.00	7.867488	119.59	
Town Tax - 2014	414,872	36.5	15,200.00	5.419489	82.38	
West Valley Fire TOTA	L 167,093	0.0	15,200.00	2.094571	31.84	
If 65 or over, and this is your primary residence, you may be						
eligible for a Sr. Citizen exemption. You must apply by 3/1.						
For more information, call you	ır assessor at 716/942-6016					

Property description(s): 76 06 06

Penalty/Interest	<u>Amount</u>	Total Due
0.00	437.59	437.59
4.38	437.59	441.97
8.75	437.59	446.34
	0.00 4.38	0.00 437.59 4.38 437.59

TOTAL TAXES DUE

\$437.59

Apply For Third Party Notification By: 11/30/2014

West Valley Central

Edies Rd

CHECK BOX [] AND RETURN ENTIRE BILL FOR RECEIPT

2014 TOWN & COUNTY TAXES RECEIVER'S STUB Ashford Town of:

Pay By: 01/31/2014 0.00 437.59 02/28/2014 4.38 437.59 03/31/2014 8.75

437.59 441.97 437.59 446.34

Bill No. 000821 042200 19.002-1-5

Bank Code

TOTAL TAXES DUE

\$437.59

Mathews Warren P Aubin Timothy Kent 248 Holly St Buffalo, NY 14206

School:

Property Address:



* For Fiscal Year 01/01/2014 to 12/31/2014

* Warrant Date 12/11/2013

Bill No. Sequence No.

000822

715 Page No. 1 of 1

MAKE CHECKS PAYABLE TO:

Patricia R Dashnaw, Tax Coll PO Box 306

West Valley, NY 14171

716-942-6016 ext 8

TO PAY IN PERSON

Ashford Community Center 9377 Route 240 West Valley Jan Tu/Th 8-5 W 5-7 Sat 9-11

Feb Tu 8-2 Th 12-5 Mar Tu 8-2 Th 12-5

Mathien David M 10299 Rte 240

West Valley, NY 14171

SWIS S/B/L ADDRESS & LEGAL DESCRIPTION & CK DIGIT

20.001-1-7.1 042200 Address: Nys Rte 240 Town of: Ashford

School: West Valley Central

NYS Tax & Finance School District Code:

16,800

62.00

27,097

312 - Vac w/imprv Roll Sect. 1 1.10

Parcel Acreage: Account No.

Estimated State Aid:

Bank Code

CNTY 19,991,024

TOWN 144,476

PROPERTY TAXPAYER'S BILL OF RIGHTS

The Total Assessed Value of this property is:

The Uniform Percentage of Value used to establish assessments in your municipality was: The assessor estimates the Full Market Value of this property as of July 1, 2012 was:

If you feel your assessment is too high, you have the right to seek a reduction in the future. For further information, please talk to your assessor or go to www.cattco.org/real_property. Please note that the period for filing complaints

on the above assessment has passed.

Town Clerk/Tax Collector Office has been moved to the

Front of the building. Please use front door.

Value Tax Purpose Full Value Estimate Value Exemption Exemption Tax Purpose Full Value Estimate

PROPERTY TAXE	<u>s</u>		% Change From	Taxable Assessed Value or Units	Rates per \$1000		
Taxing Purpose		Total Tax Levy	Prior Year		or per Unit	Tax Amount	
County Tax - 2014		1,022,579	5.0	16,800.00	13.406789	225.23	
Medicaid		600,078	-2.0	16,800.00	7.867488	132.17	
Town Tax - 2014		414,872	36.5	16,800.00	5.419489	91.05	
West Valley Fire	TOTAL	167,093	0.0	16,800.00	2.094571	35.19	
If 65 or over, and this is your primary residence, you may be							
eligible for a Sr. Citizen exemption. You must apply by 3/1.							
For more information	For more information, call your assessor at 716/942-6016						

Property description(s): 50 06 06

Penaity/Interest	Amount	<u> 1 otal Due</u>	7
0.00	483.64	483.64	_
4.84	483.64	488.48	
9.67	483.64	493.31	
	0.00 4.84	0.00 483.64 4.84 483.64	0.00 483.64 483.64 4.84 483.64 488.48

TOTAL TAXES DUE

\$483.64

Apply For Third Party Notification By: 11/30/2014

CHECK BOX [] AND RETURN ENTIRE BILL FOR RECEIPT

Bill No. 000822 2014 TOWN & COUNTY TAXES 042200 20.001-1-7.1 RECEIVER'S STUB Ashford Town of: Pay By: 01/31/2014 **Bank Code** 0.00 483.64 483.64 School: West Valley Central 02/28/2014 4.84 483.64 488.48 Property Address: Nys Rte 240 TOTAL TAXES DUE 03/31/2014 9.67 483.64 493.31 \$483.64

Mathien David M 10299 Rte 240 West Valley, NY 14171



* For Fiscal Year 01/01/2014 to 12/31/2014

* Warrant Date 12/11/2013

Bill No. Sequence No.

1.83

000823 716

Page No.

1 of 1

MAKE CHECKS PAYABLE TO:

Patricia R Dashnaw, Tax Coll PO Box 306

716-942-6016 ext 8

West Valley, NY 14171

TO PAY IN PERSON

Ashford Community Center 9377 Route 240 West Valley Jan Tu/Th 8-5 W 5-7 Sat 9-11 Feb Tu 8-2 Th 12-5

Mar Tu 8-2 Th 12-5

Mathien David M 10299 Rte 240 West Valley, NY 14171

SWIS S/B/L ADDRESS & LEGAL DESCRIPTION & CK DIGIT

20.001-1-7.2 042200

Address: 10299 Nys Rte 240

Town of: Ashford

School: West Valley Central

NYS Tax & Finance School District Code:

210 - 1 Family Res Roll Sect. 1

Parcel Acreage:

Account No.

Bank Code

CNTY 19,991,024 **Estimated State Aid:** 65,000

62.00

104.839

TOWN 144,476

PROPERTY TAXPAYER'S BILL OF RIGHTS

The Total Assessed Value of this property is:

Town Clerk/Tax Collector Office has been moved to the

Front of the building. Please use front door.

The Uniform Percentage of Value used to establish assessments in your municipality was: The assessor estimates the Full Market Value of this property as of July 1, 2012 was:

If you feel your assessment is too high, you have the right to seek a reduction in the future. For further information, please talk to your assessor or go to www.cattco.org/real_property. Please note that the period for filing complaints on the above assessment has passed.

Value Tax Purpose Full Value Estimate Value Exemption Exemption Tax Purpose Full Value Estimate

PROPERTY TAXES		% Change From	Taxable Assessed Value or Units	Rates per \$1000		
Taxing Purpose	Total Tax Levy	Prior Year	Tunus Tabbesseu Vuide 62 Cinus	or per Unit	Tax Amount	
County Tax - 2014	1,022,579	5.0	65,000.00	13.406789	871.44	
Medicaid	600,078	-2.0	65,000.00	7.867488	511.39	
Town Tax - 2014	414,872	36.5	65,000.00	5.419489	352.27	
West Valley Fire TOTAL	167,093	0.0	65,000.00	2.094571	136.15	
If 65 or over, and this is your primary residence, you may be						
eligible for a Sr. Citizen exemption. You must apply by 3/1.						
For more information, call your assessor at 716/942-6016						

Property description(s): 50 06 06

PENALTY SCHEDULE	renaity/interest	Amount	<u> 1 otai Due</u>
Due By: 01/31/2014	0.00	1,871.25	1,871.25
02/28/2014	18.71	1,871.25	1,889.96
03/31/2014	37.43	1,871.25	1,908.68

TOTAL TAXES DUE

\$1,871.25

Apply For Third Party Notification By: 11/30/2014

CHECK BOX [] AND RETURN ENTIRE BILL FOR RECEIPT

Bill No. 000823 2014 TOWN & COUNTY TAXES 042200 20.001-1-7.2 RECEIVER'S STUB Ashford Town of: Pay By: 01/31/2014 **Bank Code** 0.00 1.871.25 1.871.25 School: West Valley Central 02/28/2014 18.71 1,871.25 1,889.96 Property Address: 10299 Nys Rte 240 TOTAL TAXES DUE 1,871.25 03/31/2014 37.43 1,908.68 \$1,871.25

Mathien David M 10299 Rte 240 West Valley, NY 14171



* For Fiscal Year 01/01/2014 to 12/31/2014

* Warrant Date 12/11/2013

Bill No. Sequence No.

000824

717

Page No. 1 of 1

MAKE CHECKS PAYABLE TO:

Patricia R Dashnaw, Tax Coll PO Box 306

West Valley, NY 14171

716-942-6016 ext 8

TO PAY IN PERSON

Ashford Community Center 9377 Route 240 West Valley Jan Tu/Th 8-5 W 5-7 Sat 9-11

Feb Tu 8-2 Th 12-5 Mar Tu 8-2 Th 12-5

May Elizabeth C May George T 5447 Ashford Hollow Rd West Valley, NY 14171

SWIS S/B/L ADDRESS & LEGAL DESCRIPTION & CK DIGIT

29.001-2-8.2 042200

Address: 5447 Ashford Hollow Rd

Town of: Ashford

West Valley Central School:

NYS Tax & Finance School District Code:

79,300

62.00

210 - 1 Family Res Roll Sect. 1 **Parcel Dimensions:** 165.00 X 215.00

Account No.

Bank Code

Estimated State Aid:

CNTY 19,991,024

TOWN 144,476

PROPERTY TAXPAYER'S BILL OF RIGHTS

The Total Assessed Value of this property is:

For more information, call your assessor at 716/942-6016 Town Clerk/Tax Collector Office has been moved to the

The Uniform Percentage of Value used to establish assessments in your municipality was: The assessor estimates the Full Market Value of this property as of July 1, 2012 was:

127,903

If you feel your assessment is too high, you have the right to seek a reduction in the future. For further information, please talk to your assessor or go to www.cattco.org/real_property. Please note that the period for filing complaints on the above assessment has passed.

Exemption	<u>Value Tax Purpose</u> <u>Full Value Estimate</u>	Exemption	<u>Value</u> <u>Tax Purpose</u> <u>Full Value Estimate</u>
Wvet C/t	7,440 COUNTY/TOWN 12,000	Dvet C/t	11,895 COUNTY/TOWN 19,185

PROPERTY TAXES Taxing Purpose	Total Tax Levy	% Change From Prior Year	Taxable Assessed Value or Units	Rates per \$1000 or per Unit	Tax Amount
Taxing Turpose	Total Tax Devy	THOI Tear		or per cint	Tux Amount
County Tax - 2014	1,022,579	5.0	59,965.00	13.406789	803.94
Medicaid	600,078	-2.0	59,965.00	7.867488	471.77
Town Tax - 2014	414,872	36.5	59,965.00	5.419489	324.98
West Valley Fire TOT	AL 167,093	0.0	79,300.00	2.094571	166.10
West Valley Light TOT	AL 9,239	0.0	79,300.00	.743235	58.94
If 65 or over, and this is you	r primary residence, you may be				
eligible for a Sr. Citizen exe	nption. You must apply by 3/1.				

Property description(s): 21 05 06

Front of the building. Please use front door.

PENALTY SCHEDULE	renaity/interest	Amount	<u> 1 otai Due</u>
Due By: 01/31/2014	0.00	1,825.73	1,825.73
02/28/2014	18.26	1,825.73	1,843.99
03/31/2014	36.51	1,825.73	1,862.24

TOTAL TAXES DUE

\$1,825.73

Apply For Third Party Notification By: 11/30/2014

CHECK BOX [] AND RETURN ENTIRE BILL FOR RECEIPT

Bill No. 000824 2014 TOWN & COUNTY TAXES 042200 29.001-2-8.2 RECEIVER'S STUB Town of: Ashford **Bank Code** Pay By: 01/31/2014 0.00 1.825.73 1.825.73 School: West Valley Central 02/28/2014 18.26 1,825.73 1,843.99 Property Address: 5447 Ashford Hollow Rd TOTAL TAXES DUE 03/31/2014 1,825.73 1,862.24 36.51 \$1,825.73

May Elizabeth C May George T 5447 Ashford Hollow Rd West Valley, NY 14171



* For Fiscal Year 01/01/2014 to 12/31/2014

* Warrant Date 12/11/2013

Bill No. Sequence No.

000825

Page No.

718 1 of 1

MAKE CHECKS PAYABLE TO:

Patricia R Dashnaw, Tax Coll PO Box 306

716-942-6016 ext 8

West Valley, NY 14171

TO PAY IN PERSON

Ashford Community Center 9377 Route 240 West Valley Jan Tu/Th 8-5 W 5-7 Sat 9-11 Feb Tu 8-2 Th 12-5 Mar Tu 8-2 Th 12-5

May Robert A 5222 Folts Rd

Springville, NY 14141

SWIS S/B/L ADDRESS & LEGAL DESCRIPTION & CK DIGIT

11.002-2-19 042200 Address: 5222 Folts Rd Town of: Ashford

West Valley Central School:

NYS Tax & Finance School District Code:

240 - Rural res Roll Sect. 1 Parcel Acreage: 10.66

84,200

Account No. 0458

Bank Code

Estimated State Aid:

CNTY 19,991,024

TOWN 144,476

PROPERTY TAXPAYER'S BILL OF RIGHTS

The Total Assessed Value of this property is:

The Uniform Percentage of Value used to establish assessments in your municipality was: 62.00 The assessor estimates the Full Market Value of this property as of July 1, 2012 was: 135,806

If you feel your assessment is too high, you have the right to seek a reduction in the future. For further information, please talk to your assessor or go to www.cattco.org/real_property. Please note that the period for filing complaints

on the above assessment has passed.

Exemption	<u>Value</u>	Tax Purpose	Full Value Estimate	Exemption	<u>Value</u>	Tax Purpose	Full Value Estimate
-----------	--------------	-------------	---------------------	------------------	--------------	-------------	---------------------

PROPERTY TAXES <u>Taxing Purpose</u>	Total Tax Levy	% Change From <u>Prior Year</u>	Taxable Assessed Value or Units	Rates per \$1000 or per Unit	Tax Amount
County Tax - 2014	1,022,579	5.0	84,200.00	13.406789	1,128.85
Medicaid	600,078	-2.0	84,200.00	7.867488	662.44
Town Tax - 2014	414,872	36.5	84,200.00	5.419489	456.32
West Valley Fire TOTAL	167,093	0.0	84,200.00	2.094571	176.36
If 65 or over, and this is your primary residence, you may be					
eligible for a Sr. Citizen exemption. You must apply by 3/1.					
For more information, call your assessor at 716/942-6016					
Town Clerk/Tax Collector Offic	e has been moved to the				

Property description(s): 39 06 06

Front of the building. Please use front door.

renaity/interest	Amount	Total Due
0.00	2,423.97	2,423.97
24.24	2,423.97	2,448.21
48.48	2,423.97	2,472.45
	24.24	0.00 2,423.97 24.24 2,423.97

TOTAL TAXES DUE

\$2,423.97

Apply For Third Party Notification By: 11/30/2014

CHECK BOX [] AND RETURN ENTIRE BILL FOR RECEIPT

Bill No. 000825 2014 TOWN & COUNTY TAXES 042200 11.002-2-19 RECEIVER'S STUB Ashford Town of: Pay By: 01/31/2014 **Bank Code** 0.00 2,423,97 2,423,97 School: West Valley Central 02/28/2014 24.24 2,423.97 2,448.21 Property Address: 5222 Folts Rd TOTAL TAXES DUE 03/31/2014 48.48 2,423.97 2,472.45 \$2,423.97

May Robert A 5222 Folts Rd Springville, NY 14141



* For Fiscal Year 01/01/2014 to 12/31/2014

* Warrant Date 12/11/2013

Bill No. Sequence No.

4.17

000826 719

Page No.

1 of 1

MAKE CHECKS PAYABLE TO:

Patricia R Dashnaw, Tax Coll PO Box 306

West Valley, NY 14171

716-942-6016 ext 8

TO PAY IN PERSON

Ashford Community Center 9377 Route 240 West Valley Jan Tu/Th 8-5 W 5-7 Sat 9-11

Feb Tu 8-2 Th 12-5 Mar Tu 8-2 Th 12-5

Mc Cabe James H 9857 Burns Hill Rd West Valley, NY 14171 SWIS S/B/L ADDRESS & LEGAL DESCRIPTION & CK DIGIT

20.004-1-7 042200

Address: 9857 Burns Hill Rd

Town of: Ashford

West Valley Central School:

NYS Tax & Finance School District Code:

56,100

62.00

90,484

210 - 1 Family Res Roll Sect. 1

Parcel Acreage: Account No.

Bank Code

Estimated State Aid:

CNTY 19,991,024

TOWN 144,476

PROPERTY TAXPAYER'S BILL OF RIGHTS

The Total Assessed Value of this property is:

The Uniform Percentage of Value used to establish assessments in your municipality was:

The assessor estimates the Full Market Value of this property as of July 1, 2012 was:

If you feel your assessment is too high, you have the right to seek a reduction in the future. For further information, please talk to your assessor or go to www.cattco.org/real_property. Please note that the period for filing complaints

on the above assessment has passed.

Value Tax Purpose Full Value Estimate Value Exemption Exemption Tax Purpose Full Value Estimate Cvet C/t 12,400 COUNTY/TOWN 20,000

PROPERTY TAXES Taxing Purpose	Total Tax Levy	% Change From <u>Prior Year</u>	Taxable Assessed Value or Units	Rates per \$1000 or per Unit	Tax Amount
County Tax - 2014	1,022,579	5.0	43,700.00	13.406789	585.88
Medicaid	600,078	-2.0	43,700.00	7.867488	343.81
Town Tax - 2014	414,872	36.5	43,700.00	5.419489	236.83
West Valley Fire TOTAL	167,093	0.0	56,100.00	2.094571	117.51
If 65 or over, and this is your primary residence, you may be					
aliaible for a Cr. Citizan arametian	V 2/1				

eligible for a Sr. Citizen exemption. You must apply by 3/1. For more information, call your assessor at 716/942-6016 Town Clerk/Tax Collector Office has been moved to the Front of the building. Please use front door.

Property description(s): 16 05 06

PENALTY SCHEDULE	Penalty/Interest	Amount	Total Due
Due By: 01/31/2014	0.00	1,284.03	1,284.03
02/28/2014	12.84	1,284.03	1,296.87
03/31/2014	25.68	1.284.03	1.309.71

TOTAL TAXES DUE

\$1,284.03

Apply For Third Party Notification By: 11/30/2014

CHECK BOX [] AND RETURN ENTIRE BILL FOR RECEIPT

2014 TOWN & COUNTY TAXES

RECEIVER'S STUB Pay By: 01/31/2014

02/28/2014

03/31/2014

0.00 1.284.03 12.84 1,284.03 25.68 1,284.03 1.284.03 1,296.87 1,309.71

Bill No. 000826 042200 20.004-1-7

Bank Code

TOTAL TAXES DUE

\$1,284.03

Mc Cabe James H 9857 Burns Hill Rd West Valley, NY 14171

Town of:

School:

Property Address:

Ashford

West Valley Central

9857 Burns Hill Rd



* For Fiscal Year 01/01/2014 to 12/31/2014

* Warrant Date 12/11/2013

Bill No. Sequence No.

94.59

Page No.

000827

720 1 of 1

MAKE CHECKS PAYABLE TO: TO PAY IN PERSON

Mc Clellan Raymond L Jr

Patricia R Dashnaw, Tax Coll PO Box 306

West Valley, NY 14171

716-942-6016 ext 8

Ashford Community Center 9377 Route 240 West Valley Jan Tu/Th 8-5 W 5-7 Sat 9-11 Feb Tu 8-2 Th 12-5 Mar Tu 8-2 Th 12-5

School: West Valley Central

NYS Tax & Finance School District Code:

260 - Seasonal res Roll Sect. 1

SWIS S/B/L ADDRESS & LEGAL DESCRIPTION & CK DIGIT

28.002-1-12

Neff Rd

Ashford

Parcel Acreage:

Account No.

Bank Code

042200

Address:

Town of:

Estimated State Aid:

57,000

CNTY 19,991,024 TOWN 144,476

PROPERTY TAXPAYER'S BILL OF RIGHTS

69 Macamley St Buffalo, NY 14220

The Total Assessed Value of this property is:

Town Clerk/Tax Collector Office has been moved to the

Front of the building. Please use front door.

The Uniform Percentage of Value used to establish assessments in your municipality was:

62.00 The assessor estimates the Full Market Value of this property as of July 1, 2012 was: 91.935

If you feel your assessment is too high, you have the right to seek a reduction in the future. For further information, please talk to your assessor or go to www.cattco.org/real_property. Please note that the period for filing complaints on the above assessment has passed.

Value Tax Purpose Full Value Estimate Value Exemption Exemption Tax Purpose Full Value Estimate

PROPERTY TAXES	<u>S</u>	T-4-1 T I	% Change From	Taxable Assessed Value or Units	Rates per \$1000	Т А4
Taxing Purpose		Total Tax Levy	Prior Year		<u>or per Unit</u>	Tax Amount
County Tax - 2014		1,022,579	5.0	57,000.00	13.406789	764.19
Medicaid		600,078	-2.0	57,000.00	7.867488	448.45
Town Tax - 2014		414,872	36.5	57,000.00	5.419489	308.91
West Valley Fire	TOTAL	167,093	0.0	57,000.00	2.094571	119.39
If 65 or over, and this is your primary residence, you may be						
eligible for a Sr. Citizen exemption. You must apply by 3/1.						
For more information	, call your as	sessor at 716/942-6016				

Property description(s): 54 05 06

Penalty/Interest	<u>Amount</u>	Total Due
0.00	1,640.94	1,640.94
16.41	1,640.94	1,657.35
32.82	1,640.94	1,673.76
	0.00 16.41	0.00 1,640.94 16.41 1,640.94

TOTAL TAXES DUE

\$1,640.94

000827

28.002-1-12

Apply For Third Party Notification By: 11/30/2014

1,673.76

CHECK BOX [] AND RETURN ENTIRE BILL FOR RECEIPT

2014 TOWN & COUNTY TAXES RECEIVER'S STUB

03/31/2014

Pay By: 01/31/2014 0.00 1,640,94 1,640,94 02/28/2014 16.41 1,640.94 1,657.35 1,640.94

32.82

TOTAL TAXES DUE \$1,640.94

Bill No.

042200

Bank Code

Mc Clellan Raymond L Jr 69 Macamley St Buffalo, NY 14220

Ashford

Neff Rd

West Valley Central

Town of:

School:

Property Address:



* For Fiscal Year 01/01/2014 to 12/31/2014

* Warrant Date 12/11/2013

Bill No. Sequence No.

000828 721

Page No.

1 of 1

MAKE CHECKS PAYABLE TO:

Patricia R Dashnaw, Tax Coll PO Box 306

West Valley, NY 14171

716-942-6016 ext 8

TO PAY IN PERSON

Ashford Community Center 9377 Route 240 West Valley Jan Tu/Th 8-5 W 5-7 Sat 9-11 Feb Tu 8-2 Th 12-5 Mar Tu 8-2 Th 12-5

Mc Cool Karen L 11482 NYS Rte 240 Springville, NY 14141

SWIS S/B/L ADDRESS & LEGAL DESCRIPTION & CK DIGIT

11.001-1-9.2 042200

Address: 11482 Nys Rte 240

Town of: Ashford

Griffith Institute School:

NYS Tax & Finance School District Code:

32,100

62.00

51.774

270 - Mfg housing Roll Sect. 1 **Parcel Dimensions:** 125.00 X 160.00

Account No. 0286

Bank Code

CNTY 19,991,024 **Estimated State Aid:**

TOWN 144,476

PROPERTY TAXPAYER'S BILL OF RIGHTS

The Total Assessed Value of this property is:

The Uniform Percentage of Value used to establish assessments in your municipality was:

The assessor estimates the Full Market Value of this property as of July 1, 2012 was:

If you feel your assessment is too high, you have the right to seek a reduction in the future. For further information,

please talk to your assessor or go to www.cattco.org/real_property. Please note that the period for filing complaints on the above assessment has passed.

Value Tax Purpose Full Value Estimate Value Exemption Exemption Tax Purpose Full Value Estimate

PROPERTY TAXES		% Change From	Taxable Assessed Value or Units	Rates per \$1000	
Taxing Purpose	Total Tax Levy	Prior Year		<u>or per Unit</u>	Tax Amount
County Tax - 2014	1,022,579	5.0	32,100.00	13.406789	430.36
Medicaid	600,078	-2.0	32,100.00	7.867488	252.55
Town Tax - 2014	414,872	36.5	32,100.00	5.419489	173.97
West Valley Fire TC	OTAL 167,093	0.0	32,100.00	2.094571	67.24
If 65 or over, and this is your primary residence, you may be					
eligible for a Sr. Citizen exemption. You must apply by 3/1.					
For more information, call	l your assessor at 716/942-601	6			

Property description(s): 60/65 06 06

Front of the building. Please use front door.

Town Clerk/Tax Collector Office has been moved to the

Penaity/Interest	Amount	<u> 1 otai Due</u>
0.00	924.12	924.12
9.24	924.12	933.36
18.48	924.12	942.60
	0.00 9.24	0.00 924.12 9.24 924.12

TOTAL TAXES DUE

\$924.12

Apply For Third Party Notification By: 11/30/2014

CHECK BOX [] AND RETURN ENTIRE BILL FOR RECEIPT

Bill No. 000828 2014 TOWN & COUNTY TAXES 042200 11.001-1-9.2 RECEIVER'S STUB Ashford Town of: 924.12 Bank Code Pay By: 01/31/2014 0.00 924.12 School: Griffith Institute 02/28/2014 9.24 924.12 933.36 Property Address: 11482 Nys Rte 240 TOTAL TAXES DUE 03/31/2014 18.48 924.12 942.60 \$924.12

Mc Cool Karen L 11482 NYS Rte 240 Springville, NY 14141



* For Fiscal Year 01/01/2014 to 12/31/2014

* Warrant Date 12/11/2013

Bill No. Sequence No.

000829 722

Page No.

1 of 1

MAKE CHECKS PAYABLE TO:

Patricia R Dashnaw, Tax Coll PO Box 306

West Valley, NY 14171 716-942-6016 ext 8

TO PAY IN PERSON

Ashford Community Center 9377 Route 240 West Valley Jan Tu/Th 8-5 W 5-7 Sat 9-11 Feb Tu 8-2 Th 12-5 Mar Tu 8-2 Th 12-5

Mc Ewan Dean M Mc Ewan Mary E 11696 Glenwood Rd East Concord, NY 14055

SWIS S/B/L ADDRESS & LEGAL DESCRIPTION & CK DIGIT

042200 11.004-2-6 Address: Bigelow Rd Town of: Ashford

West Valley Central School:

NYS Tax & Finance School District Code:

20,400

62.00

32,903

321 - Abandoned ag Roll Sect. 1

54.59

Parcel Acreage:

Account No.

Bank Code

Estimated State Aid:

CNTY 19,991,024

TOWN 144,476

PROPERTY TAXPAYER'S BILL OF RIGHTS

The Total Assessed Value of this property is:

The Uniform Percentage of Value used to establish assessments in your municipality was: The assessor estimates the Full Market Value of this property as of July 1, 2012 was:

If you feel your assessment is too high, you have the right to seek a reduction in the future. For further information, please talk to your assessor or go to www.cattco.org/real_property. Please note that the period for filing complaints on the above assessment has passed.

Value Tax Purpose Full Value Estimate Value Exemption Exemption Tax Purpose Full Value Estimate

PROPERTY TAXES		% Change From	Taxable Assessed Value or Units	Rates per \$1000	
Taxing Purpose	Total Tax Levy	Prior Year		or per Unit	Tax Amount
County Tax - 2014	1,022,579	5.0	20,400.00	13.406789	273.50
Medicaid	600,078	-2.0	20,400.00	7.867488	160.50
Town Tax - 2014	414,872	36.5	20,400.00	5.419489	110.56
West Valley Fire TOTAL	167,093	0.0	20,400.00	2.094571	42.73
If 65 or over, and this is your primar	y residence, you may be				
eligible for a Sr. Citizen exemption.	You must apply by 3/1.				

Front of the building. Please use front door.

For more information, call your assessor at 716/942-6016 Town Clerk/Tax Collector Office has been moved to the

Property description(s): 38 06 06

PENALTY SCHEDULE		Penalty/Interest	Amount	Total Due	
Due By:	01/31/2014	0.00	587.29	587.29	
	02/28/2014	5.87	587.29	593.16	
	03/31/2014	11.75	587.29	599.04	

TOTAL TAXES DUE

\$587.29

\$587.29

Apply For Third Party Notification By: 11/30/2014

CHECK BOX [] AND RETURN ENTIRE BILL FOR RECEIPT

Bill No. 2014 TOWN & COUNTY TAXES 000829 042200 RECEIVER'S STUB 11.004-2-6 Ashford Town of: Pay By: 01/31/2014 **Bank Code** 0.00 587.29 587.29 School: West Valley Central 02/28/2014 5.87 587.29 593.16 Property Address: Bigelow Rd TOTAL TAXES DUE 03/31/2014 11.75 587.29 599.04

Mc Ewan Dean M Mc Ewan Marv E 11696 Glenwood Rd East Concord, NY 14055



* For Fiscal Year 01/01/2014 to 12/31/2014

* Warrant Date 12/11/2013

Bill No. Sequence No.

14.60

000830 723

Page No.

1 of 1

MAKE CHECKS PAYABLE TO:

Patricia R Dashnaw, Tax Coll PO Box 306

West Valley, NY 14171

716-942-6016 ext 8

TO PAY IN PERSON

Ashford Community Center 9377 Route 240 West Valley Jan Tu/Th 8-5 W 5-7 Sat 9-11

Feb Tu 8-2 Th 12-5 Mar Tu 8-2 Th 12-5

Mc Ewan Dean M Mc Ewan Mary E 10696 Glenwood Rd East Concord, NY 14055 SWIS S/B/L ADDRESS & LEGAL DESCRIPTION & CK DIGIT

11.004-2-7 042200 Address: Bigelow Rd Town of: Ashford

West Valley Central School:

NYS Tax & Finance School District Code:

10,800

62.00

17,419

321 - Abandoned ag Roll Sect. 1

Parcel Acreage: Account No.

Bank Code

Estimated State Aid:

CNTY 19,991,024

TOWN 144,476

PROPERTY TAXPAYER'S BILL OF RIGHTS

The Total Assessed Value of this property is:

Town Clerk/Tax Collector Office has been moved to the

Front of the building. Please use front door.

The Uniform Percentage of Value used to establish assessments in your municipality was: The assessor estimates the Full Market Value of this property as of July 1, 2012 was:

If you feel your assessment is too high, you have the right to seek a reduction in the future. For further information, please talk to your assessor or go to www.cattco.org/real_property. Please note that the period for filing complaints on the above assessment has passed.

Value Tax Purpose Full Value Estimate Value Exemption Exemption Tax Purpose Full Value Estimate

PROPERTY TAXES Taxing Purpose	<u>Total T</u>		% Change From <u>Prior Year</u>	Taxable Assessed Value or Units	Rates per \$1000 or per Unit	Tax Amount
County Tax - 2014	1.	,022,579	5.0	10,800.00	13.406789	144.79
Medicaid		600,078	-2.0	10,800.00	7.867488	84.97
Town Tax - 2014		414,872	36.5	10,800.00	5.419489	58.53
West Valley Fire TO	OTAL	167,093	0.0	10,800.00	2.094571	22.62
If 65 or over, and this is your primary residence, you may be						
eligible for a Sr. Citizen exemption. You must apply by 3/1.						
For more information, cal	l your assessor at 716/	942-6016				

Property description(s): 37 06 06

PENALI	Y SCHEDULE	Penaity/Interest	<u>Amount</u>	Total Due
Due By:	01/31/2014	0.00	310.91	310.91
	02/28/2014	3.11	310.91	314.02
	03/31/2014	6.22	310.91	317.13

TOTAL TAXES DUE

\$310.91

Apply For Third Party Notification By: 11/30/2014

CHECK BOX [] AND RETURN ENTIRE BILL FOR RECEIPT

Bill No. 000830 2014 TOWN & COUNTY TAXES 042200 RECEIVER'S STUB 11.004-2-7 Ashford Town of: Pay By: 01/31/2014 **Bank Code** 0.00 310.91 310.91 School: West Valley Central 02/28/2014 3.11 310.91 314.02 Property Address: Bigelow Rd TOTAL TAXES DUE 03/31/2014 310.91 317.13 6.22 \$310.91

Mc Ewan Dean M Mc Ewan Marv E 10696 Glenwood Rd East Concord, NY 14055



* For Fiscal Year 01/01/2014 to 12/31/2014

* Warrant Date 12/11/2013

Bill No. Sequence No.

000831 724

Page No.

1 of 1

MAKE CHECKS PAYABLE TO:

Patricia R Dashnaw, Tax Coll PO Box 306

West Valley, NY 14171

716-942-6016 ext 8

TO PAY IN PERSON

Ashford Community Center 9377 Route 240 West Valley Jan Tu/Th 8-5 W 5-7 Sat 9-11 Feb Tu 8-2 Th 12-5

Mar Tu 8-2 Th 12-5

McCarthy John 7140 Connoisarauley Rd West Valley, NY 14171

SWIS S/B/L ADDRESS & LEGAL DESCRIPTION & CK DIGIT

19.001-2-21.8 042200

Address: Connoisarauley Rd

Town of: Ashford

School: West Valley Central

NYS Tax & Finance School District Code:

42,000

62.00

67,742

260 - Seasonal res Roll Sect. 1

Parcel Acreage: 24.10

Account No. 1132

Bank Code

Estimated State Aid:

CNTY 19,991,024

TOWN 144,476

PROPERTY TAXPAYER'S BILL OF RIGHTS

The Total Assessed Value of this property is:

Town Clerk/Tax Collector Office has been moved to the

Front of the building. Please use front door.

The Uniform Percentage of Value used to establish assessments in your municipality was:

The assessor estimates the Full Market Value of this property as of July 1, 2012 was:

If you feel your assessment is too high, you have the right to seek a reduction in the future. For further information, please talk to your assessor or go to www.cattco.org/real_property. Please note that the period for filing complaints on the above assessment has passed.

Value Tax Purpose Full Value Estimate Value Exemption Exemption Tax Purpose Full Value Estimate

PROPERTY TAXES Taxing Purpose	<u>Total Tax Levy</u>	% Change From <u>Prior Year</u>	Taxable Assessed Value or Units	Rates per \$1000 or per Unit	Tax Amount
County Tax - 2014	1,022,579	5.0	42,000.00	13.406789	563.09
Medicaid	600,078	-2.0	42,000.00	7.867488	330.43
Town Tax - 2014	414,872	36.5	42,000.00	5.419489	227.62
West Valley Fire TOTAL	167,093	0.0	42,000.00	2.094571	87.97
If 65 or over, and this is your primary residence, you may be					
eligible for a Sr. Citizen exemption. You must apply by 3/1.					
For more information, call your	assessor at 716/942-6016				

Property description(s): 10 06 07

renaity/interest	Amount	Total Due
0.00	1,209.11	1,209.11
12.09	1,209.11	1,221.20
24.18	1,209.11	1,233.29
	0.00 12.09	0.00 1,209.11 12.09 1,209.11

TOTAL TAXES DUE

24.18

\$1,209.11

000831

\$1,209.11

Apply For Third Party Notification By: 11/30/2014

1,233.29

CHECK BOX [] AND RETURN ENTIRE BILL FOR RECEIPT

Bill No. 2014 TOWN & COUNTY TAXES 042200 19.001-2-21.8 RECEIVER'S STUB Ashford Town of: Pay By: 01/31/2014 **Bank Code** 0.00 1,209,11 1,209,11 School: West Valley Central 02/28/2014 12.09 1,209.11 1,221.20 Property Address: TOTAL TAXES DUE Connoisarauley Rd

03/31/2014

McCarthy John 7140 Connoisarauley Rd West Valley, NY 14171



1,209.11

* For Fiscal Year 01/01/2014 to 12/31/2014

* Warrant Date 12/11/2013

Bill No. Sequence No.

000832 725

Page No.

1 of 1

MAKE CHECKS PAYABLE TO:

Patricia R Dashnaw, Tax Coll PO Box 306

West Valley, NY 14171

716-942-6016 ext 8

TO PAY IN PERSON

Ashford Community Center 9377 Route 240 West Valley Jan Tu/Th 8-5 W 5-7 Sat 9-11 Feb Tu 8-2 Th 12-5

Mar Tu 8-2 Th 12-5

McCarthy John P 7140 Connoisarauley Rd West Valley, NY 14171

SWIS S/B/L ADDRESS & LEGAL DESCRIPTION & CK DIGIT

19.001-2-21.4 042200

Address: 7140 Connoisarauley Rd

Town of: Ashford

School: West Valley Central

NYS Tax & Finance School District Code:

85,700

62.00

138,226

240 - Rural res Roll Sect. 1

Parcel Acreage: 13.89

Account No. 0985

Bank Code

Estimated State Aid:

CNTY 19,991,024

TOWN 144,476

PROPERTY TAXPAYER'S BILL OF RIGHTS

The Total Assessed Value of this property is:

Town Clerk/Tax Collector Office has been moved to the

Front of the building. Please use front door.

The Uniform Percentage of Value used to establish assessments in your municipality was: The assessor estimates the Full Market Value of this property as of July 1, 2012 was:

If you feel your assessment is too high, you have the right to seek a reduction in the future. For further information, please talk to your assessor or go to www.cattco.org/real_property. Please note that the period for filing complaints on the above assessment has passed.

Value Tax Purpose Full Value Estimate Value Exemption Exemption Tax Purpose Full Value Estimate

PROPERTY TAXES		% Change From	Taxable Assessed Value or Units	Rates per \$1000	
Taxing Purpose	Total Tax Levy	<u>Prior Year</u>		<u>or per Unit</u>	Tax Amount
County Tax - 2014	1,022,579	5.0	85,700.00	13.406789	1,148.96
Medicaid	600,078	-2.0	85,700.00	7.867488	674.24
Town Tax - 2014	414,872	36.5	85,700.00	5.419489	464.45
West Valley Fire TOTA	L 167,093	0.0	85,700.00	2.094571	179.50
If 65 or over, and this is your	primary residence, you may be				
eligible for a Sr. Citizen exem	ption. You must apply by 3/1.				
For more information, call yo	ur assessor at 716/942-6016				

Property description(s): 10 06 07

PENALTY SCHEDULE	Penaity/Interest	<u>Amount</u>	Total Due
Due By: 01/31/2014	0.00	2,467.15	2,467.15
02/28/2014	24.67	2,467.15	2,491.82
03/31/2014	49.34	2,467.15	2,516.49

TOTAL TAXES DUE

49.34

\$2,467.15

000832

\$2,467.15

Apply For Third Party Notification By: 11/30/2014

2,516.49

CHECK BOX [] AND RETURN ENTIRE BILL FOR RECEIPT

Bill No. 2014 TOWN & COUNTY TAXES 042200 19.001-2-21.4 RECEIVER'S STUB Ashford Town of: Pay By: 01/31/2014 **Bank Code** 0.00 2,467.15 2,467.15 School: West Valley Central 02/28/2014 24.67 2,467.15 2,491.82 Property Address: 7140 Connoisarauley Rd TOTAL TAXES DUE

03/31/2014

McCarthy John P 7140 Connoisarauley Rd West Valley, NY 14171

2,467.15

* For Fiscal Year 01/01/2014 to 12/31/2014

* Warrant Date 12/11/2013

Bill No. Sequence No.

000833

Page No.

726 1 of 1

MAKE CHECKS PAYABLE TO:

Patricia R Dashnaw, Tax Coll

PO Box 306 West Valley, NY 14171

716-942-6016 ext 8

TO PAY IN PERSON

Mar Tu 8-2 Th 12-5

Ashford Community Center 9377 Route 240 West Valley Jan Tu/Th 8-5 W 5-7 Sat 9-11 Feb Tu 8-2 Th 12-5

McCarthy John P 7140 Connoisarauley Rd West Valley, NY 14215

SWIS S/B/L ADDRESS & LEGAL DESCRIPTION & CK DIGIT

19.001-2-28 042200

Address: Connoisarauley Rd

Town of: Ashford

School: West Valley Central

NYS Tax & Finance School District Code:

322 - Rural vac>10 Roll Sect. 1

Parcel Acreage:

Account No. 0855

Bank Code

CNTY 19,991,024 **Estimated State Aid:**

8,700

62.00

14,032

17.43

TOWN 144,476

PROPERTY TAXPAYER'S BILL OF RIGHTS

For more information, call your assessor at 716/942-6016 Town Clerk/Tax Collector Office has been moved to the

The Total Assessed Value of this property is:

The Uniform Percentage of Value used to establish assessments in your municipality was: The assessor estimates the Full Market Value of this property as of July 1, 2012 was:

If you feel your assessment is too high, you have the right to seek a reduction in the future. For further information, please talk to your assessor or go to www.cattco.org/real_property. Please note that the period for filing complaints on the above assessment has passed.

Value Tax Purpose Full Value Estimate Value Exemption Exemption Tax Purpose Full Value Estimate

PROPERTY TAXES		% Change From	Taxable Assessed Value or Units	Rates per \$1000	
Taxing Purpose	Total Tax Levy	Prior Year	Tunus Tabbesseu Vuide 62 Cinus	or per Unit	Tax Amount
County Tax - 2014	1,022,579	5.0	8,700.00	13.406789	116.64
Medicaid	600,078	-2.0	8,700.00	7.867488	68.45
Town Tax - 2014	414,872	36.5	8,700.00	5.419489	47.15
West Valley Fire TOTAL	167,093	0.0	8,700.00	2.094571	18.22
If 65 or over, and this is your pri	mary residence, you may be				
eligible for a Sr. Citizen exempti	on. You must apply by 3/1.				

Property description(s): 11 06 07

Front of the building. Please use front door.

PENALTY SCHEDULE	Penaity/Interest	<u>Amount</u>	Total Due
Due By: 01/31/2014	0.00	250.46	250.46
02/28/2014	2.50	250.46	252.96
03/31/2014	5.01	250.46	255.47

TOTAL TAXES DUE

\$250.46

Apply For Third Party Notification By: 11/30/2014

CHECK BOX [] AND RETURN ENTIRE BILL FOR RECEIPT

Bill No. 000833 2014 TOWN & COUNTY TAXES 042200 RECEIVER'S STUB 19.001-2-28 Ashford Town of: Pay By: 01/31/2014 Bank Code 0.00 250.46 250.46 School: West Valley Central 02/28/2014 2.50 250.46 252.96 Property Address: TOTAL TAXES DUE Connoisarauley Rd 03/31/2014 5.01 250.46 255.47 \$250.46

McCarthy John P 7140 Connoisarauley Rd West Valley, NY 14215



* For Fiscal Year 01/01/2014 to 12/31/2014

* Warrant Date 12/11/2013

Bill No. Sequence No.

000834 727

Page No. 1 of 1

MAKE CHECKS PAYABLE TO:

Patricia R Dashnaw, Tax Coll

PO Box 306

West Valley, NY 14171

716-942-6016 ext 8

TO PAY IN PERSON

Ashford Community Center 9377 Route 240 West Valley Jan Tu/Th 8-5 W 5-7 Sat 9-11

Feb Tu 8-2 Th 12-5

Mar Tu 8-2 Th 12-5

McCauley Joint Rev Tr McCauley Dennis PO Box 215

West Valley, NY 14171

SWIS S/B/L ADDRESS & LEGAL DESCRIPTION & CK DIGIT

29.001-2-1.2 042200

Address: 6220 Ashford Hollow Rd

Town of: Ashford

West Valley Central School:

NYS Tax & Finance School District Code:

240 - Rural res Roll Sect. 1

Parcel Acreage: 28.15

Account No. 1537

Bank Code

CNTY 19,991,024 **Estimated State Aid:** 170,000

62.00

274,194

TOWN 144,476

PROPERTY TAXPAYER'S BILL OF RIGHTS The Total Assessed Value of this property is:

The Uniform Percentage of Value used to establish assessments in your municipality was: The assessor estimates the Full Market Value of this property as of July 1, 2012 was:

If you feel your assessment is too high, you have the right to seek a reduction in the future. For further information, please talk to your assessor or go to www.cattco.org/real_property. Please note that the period for filing complaints on the above assessment has passed.

Value Tax Purpose Full Value Estimate Value Exemption Exemption Tax Purpose Full Value Estimate

PROPERTY TAXES		% Change From	Taxable Assessed Value or Units	Rates per \$1000	
Taxing Purpose	Total Tax Levy	Prior Year		or per Unit	Tax Amount
County Tax - 2014	1,022,579	5.0	170,000.00	13.406789	2,279.15
Medicaid	600,078	-2.0	170,000.00	7.867488	1,337.47
Town Tax - 2014	414,872	36.5	170,000.00	5.419489	921.31
West Valley Fire TOTAL	167,093	0.0	170,000.00	2.094571	356.08
If 65 or over, and this is your prim	ary residence, you may be				
11 11 1 0 0 01 1	** 1 1 2/1				

eligible for a Sr. Citizen exemption. You must apply by 3/1. For more information, call your assessor at 716/942-6016 Town Clerk/Tax Collector Office has been moved to the Front of the building. Please use front door.

Property description(s): 37 05 06

PENALTY SCHEDULE	Penalty/Interest	Amount	Total Due	
Due By: 01/31/2014	0.00	4,894.01	4,894.01	
02/28/2014	48.94	4,894.01	4,942.95	
03/31/2014	97.88	4,894.01	4,991.89	

TOTAL TAXES DUE

\$4,894.01

Apply For Third Party Notification By: 11/30/2014

CHECK BOX [] AND RETURN ENTIRE BILL FOR RECEIPT

2014 TOWN & COUNTY TAXES RECEIVER'S STUB

Pay By: 01/31/2014

02/28/2014

03/31/2014

0.00 4.894.01 48.94 4,894.01 97.88 4,894.01

4.894.01 4,942.95 4,991.89

Bill No. 000834 042200 29.001-2-1.2

Bank Code

TOTAL TAXES DUE

\$4,894.01

McCauley Joint Rev Tr McCauley Dennis PO Box 215 West Valley, NY 14171

Town of:

School:

Property Address:

Ashford

West Valley Central

6220 Ashford Hollow Rd



* For Fiscal Year 01/01/2014 to 12/31/2014

* Warrant Date 12/11/2013

Bill No. Sequence No.

1.30

000835

728

Page No. 1 of 1

MAKE CHECKS PAYABLE TO:

Patricia R Dashnaw, Tax Coll PO Box 306

West Valley, NY 14171

716-942-6016 ext 8

TO PAY IN PERSON

Ashford Community Center 9377 Route 240 West Valley Jan Tu/Th 8-5 W 5-7 Sat 9-11

Feb Tu 8-2 Th 12-5 Mar Tu 8-2 Th 12-5

McCool Dale

6008 Thomas Corners Rd West Valley, NY 14171

SWIS S/B/L ADDRESS & LEGAL DESCRIPTION & CK DIGIT

11.001-1-33.2 042200

Address: 6008 Thomas Corners Rd

Town of: Ashford

Griffith Institute School:

NYS Tax & Finance School District Code:

47,800

62.00

77.097

210 - 1 Family Res Roll Sect. 1

Parcel Acreage:

Account No.

Estimated State Aid:

Bank Code

CNTY 19,991,024

TOWN 144,476

PROPERTY TAXPAYER'S BILL OF RIGHTS

The Total Assessed Value of this property is:

The Uniform Percentage of Value used to establish assessments in your municipality was:

The assessor estimates the Full Market Value of this property as of July 1, 2012 was:

If you feel your assessment is too high, you have the right to seek a reduction in the future. For further information, please talk to your assessor or go to www.cattco.org/real_property. Please note that the period for filing complaints

on the above assessment has passed.

Value Tax Purpose Full Value Estimate Value Exemption Exemption Tax Purpose Full Value Estimate

PROPERTY TAXES		% Change From	Taxable Assessed Value or Units	Rates per \$1000	
Taxing Purpose	Total Tax Levy	Prior Year		or per Unit	Tax Amount
County Tax - 2014	1,022,579	5.0	47,800.00	13.406789	640.84
Medicaid	600,078	-2.0	47,800.00	7.867488	376.07
Town Tax - 2014	414,872	36.5	47,800.00	5.419489	259.05
West Valley Fire TOTAL	167,093	0.0	47,800.00	2.094571	100.12
If 65 or over, and this is your prin	nary residence, you may be				
11 11 1 0 0 011	37 4 1 1 2/1				

eligible for a Sr. Citizen exemption. You must apply by 3/1. For more information, call your assessor at 716/942-6016 Town Clerk/Tax Collector Office has been moved to the Front of the building. Please use front door.

Property description(s): 65 06 06

Penaity/Interest	<u>Amount</u>	<u> 1 otai Due</u>
0.00	1,376.08	1,376.08
13.76	1,376.08	1,389.84
27.52	1,376.08	1,403.60
	0.00 13.76	0.00 1,376.08 13.76 1,376.08

TOTAL TAXES DUE

\$1,376.08

Apply For Third Party Notification By: 11/30/2014

CHECK BOX [] AND RETURN ENTIRE BILL FOR RECEIPT

2014 TOWN & COUNTY TAXES RECEIVER'S STUB

Pay By: 01/31/2014 0.00

1.376.08 02/28/2014 13.76 1,376.08 03/31/2014 27.52 1,376.08 1.376.08 1,389.84 1,403.60

Bill No. 000835 042200 11.001-1-33.2

Bank Code

TOTAL TAXES DUE

\$1,376.08

McCool Dale 6008 Thomas Corners Rd West Valley, NY 14171

Town of:

School:

Property Address:

Ashford

Griffith Institute

6008 Thomas Corners Rd



* For Fiscal Year 01/01/2014 to 12/31/2014

* Warrant Date 12/11/2013

Bill No. Sequence No.

000837 729

Page No. 1 of 1

MAKE CHECKS PAYABLE TO:

Patricia R Dashnaw, Tax Coll PO Box 306

West Valley, NY 14171

716-942-6016 ext 8

TO PAY IN PERSON

Ashford Community Center 9377 Route 240 West Valley Jan Tu/Th 8-5 W 5-7 Sat 9-11

Feb Tu 8-2 Th 12-5 Mar Tu 8-2 Th 12-5

McCormick Farms, Inc. 4189 Route 78 Bliss, NY 14127

SWIS S/B/L ADDRESS & LEGAL DESCRIPTION & CK DIGIT

10.002-1-5.1 042200

Address: Thomas Corners Rd

Town of: Ashford

Griffith Institute School:

NYS Tax & Finance School District Code:

97,200

62.00

105 - Vac farmland Roll Sect. 1

Parcel Acreage: 170.00

Account No. 0765

Estimated State Aid:

Bank Code

CNTY 19,991,024

TOWN 144,476

PROPERTY TAXPAYER'S BILL OF RIGHTS

The Total Assessed Value of this property is:

The Uniform Percentage of Value used to establish assessments in your municipality was:

The assessor estimates the Full Market Value of this property as of July 1, 2012 was:

156,774 If you feel your assessment is too high, you have the right to seek a reduction in the future. For further information, please talk to your assessor or go to www.cattco.org/real_property. Please note that the period for filing complaints

on the above assessment has passed. Value Tax Purpose Full Value Estimate Value Exemption Exemption Tax Purpose Full Value Estimate

PROPERTY TAXES Taxing Purpose	Total Tax Levy	% Change From <u>Prior Year</u>	Taxable Assessed Value or Units	Rates per \$1000 or per Unit	Tax Amount
County Tax - 2014	1,022,579	5.0	97,200.00	13.406789	1,303.14
Medicaid	600,078	-2.0	97,200.00	7.867488	764.72
Town Tax - 2014	414,872	36.5	97,200.00	5.419489	526.77
West Valley Fire TOTAL	167,093	0.0	97,200.00	2.094571	203.59
If 65 or over, and this is your primary	y residence, you may be				
eligible for a Sr. Citizen exemption.	You must apply by 3/1.				

For more information, call your assessor at 716/942-6016 Town Clerk/Tax Collector Office has been moved to the Front of the building. Please use front door.

MAY BE SUBJECT TO PAYMENT UNDER AG DIST LAW UNTIL 2016

Property description(s): 70 06 06

Penalty/Interest	<u>Amount</u>	Total Due
0.00	2,798.22	2,798.22
27.98	2,798.22	2,826.20
55.96	2,798.22	2,854.18
	27.98	0.00 2,798.22 27.98 2,798.22

TOTAL TAXES DUE

\$2,798.22

Apply For Third Party Notification By: 11/30/2014

CHECK BOX [] AND RETURN ENTIRE BILL FOR RECEIPT

2014 TOWN & COUNTY TAXES RECEIVER'S STUB

Pay By: 01/31/2014 0.00

02/28/2014 27.98 03/31/2014 55.96 2,798.22 2,798,22 2,798.22 2,826.20 2,798.22 2,854.18

Bill No. 000837 042200 10.002-1-5.1

Bank Code

TOTAL TAXES DUE

\$2,798.22

McCormick Farms, Inc. 4189 Route 78 Bliss, NY 14127

Town of:

School:

Property Address:

Ashford

Griffith Institute

Thomas Corners Rd



* For Fiscal Year 01/01/2014 to 12/31/2014

* Warrant Date 12/11/2013

Bill No. Sequence No.

000840 730

Page No.

1 of 1

MAKE CHECKS PAYABLE TO:

Patricia R Dashnaw, Tax Coll PO Box 306

West Valley, NY 14171

716-942-6016 ext 8

TO PAY IN PERSON

Ashford Community Center 9377 Route 240 West Valley Jan Tu/Th 8-5 W 5-7 Sat 9-11

Feb Tu 8-2 Th 12-5 Mar Tu 8-2 Th 12-5

McCormick Farms, Inc. 4189 Route 78 Bliss, NY 14127

SWIS S/B/L ADDRESS & LEGAL DESCRIPTION & CK DIGIT

11.001-1-30.2 042200

Address: 11218 Nys Rte 240

Town of: Ashford

Griffith Institute School:

NYS Tax & Finance School District Code:

45,500

62.00

73,387

410 - Living accom Roll Sect. 1

Parcel Acreage: Account No.

Bank Code

CNTY 19,991,024 **Estimated State Aid:**

5.37

TOWN 144,476

PROPERTY TAXPAYER'S BILL OF RIGHTS

The Total Assessed Value of this property is:

The Uniform Percentage of Value used to establish assessments in your municipality was:

The assessor estimates the Full Market Value of this property as of July 1, 2012 was:

If you feel your assessment is too high, you have the right to seek a reduction in the future. For further information, please talk to your assessor or go to www.cattco.org/real_property. Please note that the period for filing complaints on the above assessment has passed.

Value Tax Purpose Full Value Estimate Value Exemption Exemption Tax Purpose Full Value Estimate Labor Camp 45,500 CO/TOWN/SCH 73,387

PROPERTY TAXES <u>Taxing Purpose</u>	Total Tax Levy	% Change From <u>Prior Year</u>	Taxable Assessed Value or Units	Rates per \$1000 or per Unit	Tax Amount		
County Tax - 2014	1,022,579	5.0	0.00	13.406789	0.00		
Medicaid	600,078	-2.0	0.00	7.867488	0.00		
Town Tax - 2014	414,872	36.5	0.00	5.419489	0.00		
If 65 or over, and this is your prin	mary residence, you may be						
eligible for a Sr. Citizen exempti	on. You must apply by 3/1.						
For more information, call your a	For more information, call your assessor at 716/942-6016						
Town Clerk/Tax Collector Office	e has been moved to the						
Front of the building. Please use	front door.						

Property description(s): 60 06 06

PENALTY SCHEDULE Penalty/Interest

Due By:

Total Due

TOTAL TAXES DUE

\$0.00

Apply For Third Party Notification By: 11/30/2014

CHECK BOX [] AND RETURN ENTIRE BILL FOR RECEIPT

NRF

Amount

2014 TOWN & COUNTY TAXES RECEIVER'S STUB

Ashford Town of: School: Griffith Institute

Property Address: 11218 Nys Rte 240 Pay By:


Bill No. 000840 042200 11.001-1-30.2

Bank Code

TOTAL TAXES DUE

\$0.00

McCormick Farms, Inc. 4189 Route 78 Bliss, NY 14127



* For Fiscal Year 01/01/2014 to 12/31/2014

* Warrant Date 12/11/2013

Bill No. Sequence No. Page No.

000842

731 1 of 1

SWIS S/B/L ADDRESS & LEGAL DESCRIPTION & CK DIGIT

MAKE CHECKS PAYABLE TO:

Patricia R Dashnaw, Tax Coll PO Box 306

West Valley, NY 14171

716-942-6016 ext 8

TO PAY IN PERSON Ashford Community Center 9377 Route 240 West Valley Jan Tu/Th 8-5 W 5-7 Sat 9-11

Feb Tu 8-2 Th 12-5 Mar Tu 8-2 Th 12-5

McDonough David R Apt 3 10 Losson Garden Dr

Cheektowaga, NY 14227-2327

11.003-1-19.4 042200

Address: 5636 Cole Rd Town of: Ashford Griffith Institute School:

NYS Tax & Finance School District Code:

312 - Vac w/imprv Roll Sect. 1 Parcel Acreage: 1.70

9,800

Account No. 1134

Bank Code

CNTY 19,991,024 **Estimated State Aid:**

TOWN 144,476

PROPERTY TAXPAYER'S BILL OF RIGHTS The Total Assessed Value of this property is:

The Uniform Percentage of Value used to establish assessments in your municipality was: 62.00 The assessor estimates the Full Market Value of this property as of July 1, 2012 was: 15,806

If you feel your assessment is too high, you have the right to seek a reduction in the future. For further information, please talk to your assessor or go to www.cattco.org/real_property. Please note that the period for filing complaints on the above assessment has passed.

Value Tax Purpose Full Value Estimate Value Exemption Exemption Tax Purpose Full Value Estimate

PROPERTY TAXES		% Change From	Taxable Assessed Value or Units	Rates per \$1000				
Taxing Purpose	Total Tax Levy	Prior Year		or per Unit	Tax Amount			
County Tax - 2014	1,022,579	5.0	9,800.00	13.406789	131.39			
Medicaid	600,078	-2.0	9,800.00	7.867488	77.10			
Town Tax - 2014	414,872	36.5	9,800.00	5.419489	53.11			
West Valley Fire TOTAL	167,093	0.0	9,800.00	2.094571	20.53			
If 65 or over, and this is your prir	If 65 or over, and this is your primary residence, you may be							
11 11 1 0 0 01.1	37 . 1 1 0/1							

eligible for a Sr. Citizen exemption. You must apply by 3/1. For more information, call your assessor at 716/942-6016 Town Clerk/Tax Collector Office has been moved to the Front of the building. Please use front door.

Property description(s): 53 06 06

PENALTY SCHEDULE	Penalty/Interest	Amount	Total Due	TOTAL TAXES DIE
Due By: 01/31/2014	0.00	282.13	282.13	TOTAL TAXES DUE
02/28/2014	2.82	282.13	284.95	
03/31/2014	5.64	282.13	287.77	

\$282.13

Apply For Third Party Notification By: 11/30/2014

CHECK BOX [] AND RETURN ENTIRE BILL FOR RECEIPT

Bill No. 000842 2014 TOWN & COUNTY TAXES 042200 11.003-1-19.4 RECEIVER'S STUB Ashford Town of: Pay By: 01/31/2014 **Bank Code** 0.00 282.13 282.13 School: Griffith Institute 02/28/2014 2.82 282.13 284.95 Property Address: 5636 Cole Rd TOTAL TAXES DUE 03/31/2014 282.13 287.77 5.64 \$282.13

McDonough David R Apt 3 10 Losson Garden Dr Cheektowaga, NY 14227-2327



* For Fiscal Year 01/01/2014 to 12/31/2014

* Warrant Date 12/11/2013

Bill No. Sequence No. Page No.

000843

1 of 1

732

MAKE CHECKS PAYABLE TO:

Patricia R Dashnaw, Tax Coll PO Box 306

716-942-6016 ext 8

West Valley, NY 14171

TO PAY IN PERSON

Ashford Community Center 9377 Route 240 West Valley Jan Tu/Th 8-5 W 5-7 Sat 9-11 Feb Tu 8-2 Th 12-5 Mar Tu 8-2 Th 12-5

McDonough Leanne Apt #3

10 Losson Garden Dr Cheektowaga, NY 14227

SWIS S/B/L ADDRESS & LEGAL DESCRIPTION & CK DIGIT

11.003-1-19.3 042200

Address: Cole Rd Town of: Ashford

Griffith Institute School:

NYS Tax & Finance School District Code:

314 - Rural vac<10 Roll Sect. 1

1.65

Parcel Acreage: Account No.

Bank Code

CNTY 19,991,024 **Estimated State Aid:**

4,200

62.00

6,774

TOWN 144,476

PROPERTY TAXPAYER'S BILL OF RIGHTS The Total Assessed Value of this property is:

The Uniform Percentage of Value used to establish assessments in your municipality was: The assessor estimates the Full Market Value of this property as of July 1, 2012 was:

If you feel your assessment is too high, you have the right to seek a reduction in the future. For further information, please talk to your assessor or go to www.cattco.org/real_property. Please note that the period for filing complaints

on the above assessment has passed.

For more information, call your assessor at 716/942-6016 Town Clerk/Tax Collector Office has been moved to the

Value Tax Purpose Full Value Estimate Value Exemption Exemption Tax Purpose Full Value Estimate

PROPERTY TAXES Taxing Purpose	Total Tax Levy	% Change From Prior Year	Taxable Assessed Value or Units	Rates per \$1000 or per Unit	Tax Amount		
Taxing I ut pose	Total Tax Levy	11101 I cal		or per cint	1 ax Amount		
County Tax - 2014	1,022,579	5.0	4,200.00	13.406789	56.31		
Medicaid	600,078	-2.0	4,200.00	7.867488	33.04		
Town Tax - 2014	414,872	36.5	4,200.00	5.419489	22.76		
West Valley Fire TOTAL	167,093	0.0	4,200.00	2.094571	8.80		
If 65 or over, and this is your primary residence, you may be							
eligible for a Sr. Citizen exemption.	You must apply by 3/1.						

Property description(s): 53 06 06

Front of the building. Please use front door.

PENALTY SCHEDULE	Penalty/Interest	Amount	Total Due	TOTAL TAVECDIE
Due By: 01/31/2014	0.00	120.91	120.91	TOTAL TAXES DUE
02/28/2014	1.21	120.91	122.12	
03/31/2014	2.42	120.91	123.33	

\$120.91

Apply For Third Party Notification By: 11/30/2014

CHECK BOX [] AND RETURN ENTIRE BILL FOR RECEIPT

Bill No. 000843 2014 TOWN & COUNTY TAXES 042200 11.003-1-19.3 RECEIVER'S STUB Ashford Town of: Pay By: 01/31/2014 Bank Code 0.00 120.91 120.91 Griffith Institute School: 02/28/2014 1.21 120.91 122.12 Property Address: Cole Rd TOTAL TAXES DUE 03/31/2014 2.42 120.91 123.33 \$120.91

McDonough Leanne Apt #3 10 Losson Garden Dr Cheektowaga, NY 14227



* For Fiscal Year 01/01/2014 to 12/31/2014

* Warrant Date 12/11/2013

Bill No. Sequence No.

000847 733

Page No. 1 of 1

MAKE CHECKS PAYABLE TO:

Patricia R Dashnaw, Tax Coll PO Box 306

West Valley, NY 14171

716-942-6016 ext 8

TO PAY IN PERSON

Ashford Community Center 9377 Route 240 West Valley Jan Tu/Th 8-5 W 5-7 Sat 9-11

Feb Tu 8-2 Th 12-5 Mar Tu 8-2 Th 12-5

McGurrin Jav 407 Porter Ave Buffalo, NY 14720

SWIS S/B/L ADDRESS & LEGAL DESCRIPTION & CK DIGIT

28.004-2-18 042200 Address: Us Rte 219 Town of: Ashford

West Valley Central School:

NYS Tax & Finance School District Code:

314 - Rural vac<10 Roll Sect. 1 3.94

4,400

62.00

7,097

Parcel Acreage: Account No.

Bank Code

CNTY 19,991,024 **Estimated State Aid:**

TOWN 144,476

PROPERTY TAXPAYER'S BILL OF RIGHTS

The Total Assessed Value of this property is:

The Uniform Percentage of Value used to establish assessments in your municipality was:

The assessor estimates the Full Market Value of this property as of July 1, 2012 was:

If you feel your assessment is too high, you have the right to seek a reduction in the future. For further information, please talk to your assessor or go to www.cattco.org/real_property. Please note that the period for filing complaints

on the above assessment has passed.

Exemption	Value	Tax Purpose	Full Value Estimate	Exemption	Value	Tax Purpose	Full Value Estimate

PROPERTY TAXES Taxing Purpose	Total Tax Levy	% Change From <u>Prior Year</u>	Taxable Assessed Value or Units	Rates per \$1000 or per Unit	Tax Amount
County Tax - 2014	1,022,579	5.0	4,400.00	13.406789	58.99
Medicaid	600,078	-2.0	4,400.00	7.867488	34.62
Town Tax - 2014	414,872	36.5	4,400.00	5.419489	23.85
School Relevy					186.39
West Valley Fire TOTAL	167,093	0.0	4,400.00	2.094571	9.22
If 65 or over, and this is your pr	rimary residence, you may be				
1: 11.1 6 0 00:					

eligible for a Sr. Citizen exemption. You must apply by 3/1. For more information, call your assessor at 716/942-6016 Town Clerk/Tax Collector Office has been moved to the

Front of the building. Please use front door.

Taxes from one or more prior levies remain due and owing as of 12/10/12. For payment information contact the County Treasurers

Office at 716/701-3296 or 716/938-2290.

Property description(s): 44	05 06	NRF
-----------------------------	-------	-----

PENALTY SCHEDULE	Penalty/Interest	<u>Amount</u>	Total Due	TOTAT
Due By: 01/31/2014	0.00	313.07	313.07	TOTAL
02/28/2014	3.13	313.07	316.20	
03/31/2014	6.26	313.07	319.33	

TAXES DUE

\$313.07

000847

28.004-2-18

Apply For Third Party Notification By: 11/30/2014

West Valley Central

Us Rte 219

CHECK BOX [] AND RETURN ENTIRE BILL FOR RECEIPT

2014 TOWN & COUNTY TAXES RECEIVER'S STUB Ashford Town of:

Pay By: 01/31/2014 0.00 313.07 313.07 02/28/2014 3.13 313.07 316.20 03/31/2014 319.33 6.26 313.07

\$313.07 ** Prior Taxes Due **

TOTAL TAXES DUE

Bill No.

042200

Bank Code

McGurrin Jay 407 Porter Ave Buffalo, NY 14720

School:

Property Address:



* For Fiscal Year 01/01/2014 to 12/31/2014

* Warrant Date 12/11/2013

Bill No. Sequence No.

37.00

000849 734

Page No.

1 of 1

MAKE CHECKS PAYABLE TO:

Patricia R Dashnaw, Tax Coll PO Box 306

West Valley, NY 14171

716-942-6016 ext 8

TO PAY IN PERSON

Ashford Community Center 9377 Route 240 West Valley Jan Tu/Th 8-5 W 5-7 Sat 9-11

Feb Tu 8-2 Th 12-5 Mar Tu 8-2 Th 12-5

McHugh Patrick M McHugh Janet G 5668 Townline Rd West Valley, NY 14171 SWIS S/B/L ADDRESS & LEGAL DESCRIPTION & CK DIGIT

29.003-1-11.2 042200

Address: 5668 Town Line Rd

Town of: Ashford

West Valley Central School:

NYS Tax & Finance School District Code:

240 - Rural res Roll Sect. 1

Parcel Acreage:

Account No. 1338

Bank Code

Estimated State Aid:

113,400

182,903

62.00

CNTY 19,991,024

TOWN 144,476

PROPERTY TAXPAYER'S BILL OF RIGHTS

The Total Assessed Value of this property is:

The Uniform Percentage of Value used to establish assessments in your municipality was:

The assessor estimates the Full Market Value of this property as of July 1, 2012 was:

If you feel your assessment is too high, you have the right to seek a reduction in the future. For further information, please talk to your assessor or go to www.cattco.org/real_property. Please note that the period for filing complaints on the above assessment has passed.

Value Tax Purpose Full Value Estimate Value Exemption Exemption Tax Purpose Full Value Estimate 1,500 CO/TOWN/SCH Clergy 2,419

PROPERTY TAXES <u>Taxing Purpose</u>	Total Tax Levy	% Change From <u>Prior Year</u>	Taxable Assessed Value or Units	Rates per \$1000 or per Unit	Tax Amount				
County Tax - 2014	1,022,579	5.0	111,900.00	13.406789	1,500.22				
Medicaid	600,078	-2.0	111,900.00	7.867488	880.37				
Town Tax - 2014	414,872	36.5	111,900.00	5.419489	606.44				
School Relevy					3,953.50				
West Valley Fire TOTAL	167,093	0.0	113,400.00	2.094571	237.52				
If 65 or over, and this is your prin	If 65 or over, and this is your primary residence, you may be								
eligible for a Sr. Citizen exempti	on You must apply by 3/1								

For more information, call your assessor at 716/942-6016 Town Clerk/Tax Collector Office has been moved to the Front of the building. Please use front door.

MAY BE SUBJECT TO PAYMENT UNDER AG DIST LAW UNTIL 2016

Property description(s): 20 05 06

PENALTY SCHEDULE	Penalty/Interest	Amount	Total Due	TO
Due By: 01/31/2014	0.00	7,178.05	7,178.05	TO
02/28/2014	71.78	7,178.05	7,249.83	
03/31/2014	143.56	7,178.05	7,321.61	

TAL TAXES DUE

\$7,178.05

Apply For Third Party Notification By: 11/30/2014

CHECK BOX [] AND RETURN ENTIRE BILL FOR RECEIPT

2014 TOWN & COUNTY TAXES RECEIVER'S STUB

Pay By: 01/31/2014 0.00

02/28/2014

03/31/2014

7.178.05 71.78 7,178.05 143.56 7,178.05 7.178.05 7,249.83 7,321.61

Bill No. 000849 042200 29.003-1-11.2

Bank Code

TOTAL TAXES DUE

\$7,178.05

McHugh Patrick M McHugh Janet G 5668 Townline Rd West Valley, NY 14171

Town of:

School:

Property Address:

Ashford

West Valley Central

5668 Town Line Rd



* For Fiscal Year 01/01/2014 to 12/31/2014

* Warrant Date 12/11/2013

Bill No. Sequence No.

000850 735 1 of 1

Page No.

MAKE CHECKS PAYABLE TO:

Patricia R Dashnaw, Tax Coll PO Box 306

West Valley, NY 14171

716-942-6016 ext 8

TO PAY IN PERSON

Ashford Community Center 9377 Route 240 West Valley Jan Tu/Th 8-5 W 5-7 Sat 9-11 Feb Tu 8-2 Th 12-5 Mar Tu 8-2 Th 12-5

McHugh Ryan 5668 Townline Rd West Valley, NY 14171

SWIS S/B/L ADDRESS & LEGAL DESCRIPTION & CK DIGIT

29.003-1-11.3 042200 Address: Town Line Rd Town of: Ashford

West Valley Central School:

NYS Tax & Finance School District Code:

6,100

62.00

9,839

314 - Rural vac<10 Roll Sect. 1

2.02

Parcel Acreage: Account No.

Bank Code

CNTY 19,991,024 **Estimated State Aid:**

TOWN 144,476

PROPERTY TAXPAYER'S BILL OF RIGHTS

The Total Assessed Value of this property is:

The Uniform Percentage of Value used to establish assessments in your municipality was: The assessor estimates the Full Market Value of this property as of July 1, 2012 was:

If you feel your assessment is too high, you have the right to seek a reduction in the future. For further information, please talk to your assessor or go to www.cattco.org/real_property. Please note that the period for filing complaints on the above assessment has passed.

Value Tax Purpose Full Value Estimate Value Exemption Exemption Tax Purpose Full Value Estimate

PROPERTY TAXES <u>Taxing Purpose</u>	Total Tax Levy	% Change From <u>Prior Year</u>	Taxable Assessed Value or Units	Rates per \$1000 or per Unit	Tax Amount
County Tax - 2014	1,022,579	5.0	6,100.00	13.406789	81.78
Medicaid	600,078	-2.0	6,100.00	7.867488	47.99
Town Tax - 2014	414,872	36.5	6,100.00	5.419489	33.06
School Relevy					258.41
West Valley Fire TOTAL	167,093	0.0	6,100.00	2.094571	12.78
If 65 or over, and this is your pr	rimary residence, you may be				
eligible for a Sr. Citizen exemp	tion. You must apply by 3/1.				
For more information, call your	assessor at 716/942-6016				

Property description(s): 20 05 06

Town Clerk/Tax Collector Office has been moved to the

Front of the building. Please use front door.

Penaity/Interest	<u>Amount</u>	<u> 1 otai Due</u>
0.00	434.02	434.02
4.34	434.02	438.36
8.68	434.02	442.70
	0.00 4.34	0.00 434.02 4.34 434.02

TOTAL TAXES DUE

\$434.02

Apply For Third Party Notification By: 11/30/2014

CHECK BOX [] AND RETURN ENTIRE BILL FOR RECEIPT

Bill No. 000850 2014 TOWN & COUNTY TAXES 042200 29.003-1-11.3 RECEIVER'S STUB Ashford Town of: 434.02 Bank Code Pay By: 01/31/2014 0.00 434.02 School: West Valley Central 02/28/2014 4.34 434.02 438.36 Property Address: Town Line Rd TOTAL TAXES DUE 03/31/2014 434.02 442.70 8.68 \$434.02

McHugh Ryan 5668 Townline Rd West Valley, NY 14171



* For Fiscal Year 01/01/2014 to 12/31/2014

* Warrant Date 12/11/2013

Bill No. Sequence No.

000852 736

Page No.

1 of 1

MAKE CHECKS PAYABLE TO:

Patricia R Dashnaw, Tax Coll PO Box 306

West Valley, NY 14171

716-942-6016 ext 8

TO PAY IN PERSON

Ashford Community Center 9377 Route 240 West Valley Jan Tu/Th 8-5 W 5-7 Sat 9-11

Feb Tu 8-2 Th 12-5 Mar Tu 8-2 Th 12-5

McNulty William McNulty Donna 10320 Čonnoisauauley Rd West Valley, NY 14171

SWIS S/B/L ADDRESS & LEGAL DESCRIPTION & CK DIGIT

19.001-2-25.2 042200

Address: 10320 Connoisarauley Rd

Town of: Ashford

West Valley Central School:

NYS Tax & Finance School District Code:

56,000

62.00

90.323

210 - 1 Family Res Roll Sect. 1

3.65

Parcel Acreage:

Account No.

Estimated State Aid:

Bank Code

CNTY 19,991,024

TOWN 144,476

PROPERTY TAXPAYER'S BILL OF RIGHTS

The Total Assessed Value of this property is:

The Uniform Percentage of Value used to establish assessments in your municipality was:

The assessor estimates the Full Market Value of this property as of July 1, 2012 was:

If you feel your assessment is too high, you have the right to seek a reduction in the future. For further information, please talk to your assessor or go to www.cattco.org/real_property. Please note that the period for filing complaints on the above assessment has passed.

Value Tax Purpose Full Value Estimate Value Exemption Exemption Tax Purpose Full Value Estimate Wvet C/t 7,440 COUNTY/TOWN 12,000

PROPERTY TAXES <u>Taxing Purpose</u>	Total Tax Levy	% Change From <u>Prior Year</u>	Taxable Assessed Value or Units	Rates per \$1000 or per Unit	Tax Amount		
County Tax - 2014	1,022,579	5.0	48,560.00	13.406789	651.03		
Medicaid	600,078	-2.0	48,560.00	7.867488	382.05		
Town Tax - 2014	414,872	36.5	48,560.00	5.419489	263.17		
West Valley Fire TOTAL	167,093	0.0	56,000.00	2.094571	117.30		
If 65 or over, and this is your primary residence, you may be							
eligible for a Sr. Citizen exemption. You must apply by 3/1.							
For more information, call your ass	sessor at 716/942-6016						

Property description(s): 01/02/11 06 07

Front of the building. Please use front door.

Town Clerk/Tax Collector Office has been moved to the

PENALTY SCHEDULE	Penaity/Interest	<u>Amount</u>	Total Due
Due By: 01/31/2014	0.00	1,413.55	1,413.55
02/28/2014	14.14	1,413.55	1,427.69
03/31/2014	28.27	1,413.55	1,441.82

TOTAL TAXES DUE

\$1,413.55

Apply For Third Party Notification By: 11/30/2014

CHECK BOX [] AND RETURN ENTIRE BILL FOR RECEIPT

Bill No. 000852 2014 TOWN & COUNTY TAXES 042200 19.001-2-25.2 RECEIVER'S STUB Ashford Town of: Pay By: 01/31/2014 **Bank Code** 0.00 1.413.55 1,413.55 School: West Valley Central 02/28/2014 14.14 1,413.55 1,427.69 Property Address: 10320 Connoisarauley Rd TOTAL TAXES DUE 03/31/2014 28.27 1,413.55 1,441.82 \$1,413.55

McNulty William McNulty Donna 10320 Connoisauauley Rd West Valley, NY 14171



* For Fiscal Year 01/01/2014 to 12/31/2014

* Warrant Date 12/11/2013

Bill No. Sequence No.

000855 737

Page No.

1 of 1

MAKE CHECKS PAYABLE TO:

Patricia R Dashnaw, Tax Coll

West Valley, NY 14171

716-942-6016 ext 8

PO Box 306

TO PAY IN PERSON

Ashford Community Center 9377 Route 240 West Valley Jan Tu/Th 8-5 W 5-7 Sat 9-11

Feb Tu 8-2 Th 12-5

Mar Tu 8-2 Th 12-5

Mellon Andrea Lvnn 9877 Burns Hill Åd West Valley, NY 14171 SWIS S/B/L ADDRESS & LEGAL DESCRIPTION & CK DIGIT

20.004-1-6.2 042200

Address: 9877 Burns Hill Rd

Town of: Ashford

West Valley Central School:

NYS Tax & Finance School District Code:

210 - 1 Family Res Roll Sect. 1

Parcel Acreage: 4.20

Account No.

Bank Code

CNTY 19,991,024 **Estimated State Aid:**

116,900

188,548

62.00

TOWN 144,476

PROPERTY TAXPAYER'S BILL OF RIGHTS

The Total Assessed Value of this property is:

The Uniform Percentage of Value used to establish assessments in your municipality was:

The assessor estimates the Full Market Value of this property as of July 1, 2012 was:

If you feel your assessment is too high, you have the right to seek a reduction in the future. For further information, please talk to your assessor or go to www.cattco.org/real_property. Please note that the period for filing complaints

on the above assessment has passed.

Exemption	<u>Value</u>	Tax Purpose	Full Value Estimate	Exemption	Value	Tax Purpose	Full Value Estimate
------------------	--------------	-------------	---------------------	------------------	-------	-------------	---------------------

PROPERTY TAXES			% Change From	Taxable Assessed Value or Units	Rates per \$1000			
Taxing Purpose		Total Tax Levy	Prior Year		<u>or per Unit</u>	Tax Amount		
County Tax - 2014		1,022,579	5.0	116,900.00	13.406789	1,567.25		
Medicaid		600,078	-2.0	116,900.00	7.867488	919.71		
Town Tax - 2014		414,872	36.5	116,900.00	5.419489	633.54		
West Valley Fire	TOTAL	167,093	0.0	116,900.00	2.094571	244.86		
If 65 or over, and this is	s your primary	residence, you may be						
eligible for a Sr. Citizer	eligible for a Sr. Citizen exemption. You must apply by 3/1.							
For more information, call your assessor at 716/942-6016								
Town Clerk/Tax Collect	ctor Office has	been moved to the						

Property description(s): 16 05 06

Front of the building. Please use front door.

PENALTY SCHEDULE	renaity/interest	Amount	10tai Due	TOTA
Due By: 01/31/2014	0.00	3,365.36	3,365.36	TOTA
02/28/2014	33.65	3,365.36	3,399.01	
03/31/2014	67.31	3,365.36	3,432.67	

AL TAXES DUE

\$3,365.36

Apply For Third Party Notification By: 11/30/2014

CHECK BOX [] AND RETURN ENTIRE BILL FOR RECEIPT

Bill No. 000855 2014 TOWN & COUNTY TAXES 042200 20.004-1-6.2 RECEIVER'S STUB Ashford Town of: Pay By: 01/31/2014 **Bank Code** 0.00 3.365.36 3,365,36 School: West Valley Central 02/28/2014 33.65 3,365.36 3,399.01 Property Address: 9877 Burns Hill Rd TOTAL TAXES DUE 03/31/2014 67.31 3,365.36 3,432,67 \$3,365.36

Mellon Andrea Lynn 9877 Burns Hill Rd West Valley, NY 14171



* For Fiscal Year 01/01/2014 to 12/31/2014

* Warrant Date 12/11/2013

Bill No. Sequence No.

000856

Page No.

738 1 of 1

MAKE CHECKS PAYABLE TO:

Patricia R Dashnaw, Tax Coll PO Box 306

West Valley, NY 14171 716-942-6016 ext 8

TO PAY IN PERSON

Ashford Community Center 9377 Route 240 West Valley Jan Tu/Th 8-5 W 5-7 Sat 9-11 Feb Tu 8-2 Th 12-5 Mar Tu 8-2 Th 12-5

Mellon Andrea Lvnn 9877 Burns Hill Åd West Valley, NY 14171

SWIS S/B/L ADDRESS & LEGAL DESCRIPTION & CK DIGIT

20.004-1-6.3 042200 Address: Burns Hill Rd Town of: Ashford

West Valley Central School:

NYS Tax & Finance School District Code:

4,500

62.00

7.258

314 - Rural vac<10 Roll Sect. 1

5.45

Parcel Acreage: Account No.

Bank Code

Estimated State Aid:

CNTY 19,991,024

TOWN 144,476

PROPERTY TAXPAYER'S BILL OF RIGHTS

The Total Assessed Value of this property is:

The Uniform Percentage of Value used to establish assessments in your municipality was:

The assessor estimates the Full Market Value of this property as of July 1, 2012 was:

If you feel your assessment is too high, you have the right to seek a reduction in the future. For further information, please talk to your assessor or go to www.cattco.org/real_property. Please note that the period for filing complaints

on the above assessment has passed.

Exemption	Value	Tax Purpose	Full Value Estimate	Exemption	Value	Tax Purpose	Full Value Estimate
Exchiption	v aruc	Tux Turpose	I dii value Estillate	Excliption	v aruc	Tax Turpose	Tull value Estillate

PROPERTY TAXES			% Change From	Taxable Assessed Value or Units	Rates per \$1000	
Taxing Purpose	<u>To</u>	tal Tax Levy	Prior Year		or per Unit	Tax Amount
County Tax - 2014		1,022,579	5.0	4,500.00	13.406789	60.33
Medicaid		600,078	-2.0	4,500.00	7.867488	35.40
Town Tax - 2014		414,872	36.5	4,500.00	5.419489	24.39
West Valley Fire	TOTAL	167,093	0.0	4,500.00	2.094571	9.43
If 65 or over, and this	is your primary resid	dence, you may be				
eligible for a Sr. Citize	en exemption. You	must apply by 3/1.				
For more information, call your assessor at 716/942-6016						
Town Clerk/Tax Colle	ctor Office has been	moved to the				
Front of the building.	Please use front door	r.				

PENALTY SCHEDULE	Penalty/Interest	Amount	Total Due	TOTAL TAVES DUE	\$129.55
Due By: 01/31/2014	0.00	129.55	129.55	TOTAL TAXES DUE	\$129.55
02/28/2014	1.30	129.55	130.85		
03/31/2014	2.50	120.55	132 14		

Apply For Third Party Notification By: 11/30/2014

CHECK BOX [] AND RETURN ENTIRE BILL FOR RECEIPT

Bill No. 000856 2014 TOWN & COUNTY TAXES 042200 20.004-1-6.3 RECEIVER'S STUB Ashford Town of: Pay By: 01/31/2014 **Bank Code** 0.00 129.55 129.55 West Valley Central School: 02/28/2014 1.30 129.55 130.85 Property Address: Burns Hill Rd TOTAL TAXES DUE 03/31/2014 2.59 129.55 132.14 \$129.55

Mellon Andrea Lynn 9877 Burns Hill Åd West Valley, NY 14171



* For Fiscal Year 01/01/2014 to 12/31/2014

* Warrant Date 12/11/2013

Bill No. Sequence No.

000858

739 1 of 1

Page No. SWIS S/B/L ADDRESS & LEGAL DESCRIPTION & CK DIGIT

MAKE CHECKS PAYABLE TO:

Patricia R Dashnaw, Tax Coll PO Box 306

West Valley, NY 14171

716-942-6016 ext 8

TO PAY IN PERSON

Ashford Community Center 9377 Route 240 West Valley Jan Tu/Th 8-5 W 5-7 Sat 9-11

Feb Tu 8-2 Th 12-5 Mar Tu 8-2 Th 12-5

Mellon Owen C Mellon Janet G 5390 Williams St West Valley, NY 14171

29.007-1-2 042200 Address: 5390 Williams St

Town of: Ashford

West Valley Central School:

NYS Tax & Finance School District Code:

67,100

62.00

108,226

210 - 1 Family Res Roll Sect. 1 **Parcel Dimensions:** 100.00 X 159.00

Account No.

Bank Code

Estimated State Aid:

CNTY 19,991,024

TOWN 144,476

PROPERTY TAXPAYER'S BILL OF RIGHTS

The Total Assessed Value of this property is:

The Uniform Percentage of Value used to establish assessments in your municipality was: The assessor estimates the Full Market Value of this property as of July 1, 2012 was:

If you feel your assessment is too high, you have the right to seek a reduction in the future. For further information, please talk to your assessor or go to www.cattco.org/real_property. Please note that the period for filing complaints

on the above assessment has passed.

For more information, call your assessor at 716/942-6016 Town Clerk/Tax Collector Office has been moved to the

Exemption	Value	Tax Purpose	Full Value Estimate	Exemption	Value	Tax Purpose	Full Value Estimate
Exchiption	v aruc	Tux Turpose	I dii value Estillate	Excliption	v aruc	Tax Turpose	Tull value Estillate

PROPERTY TAXES		% Change From	Taxable Assessed Value or Units	Rates per \$1000				
Taxing Purpose	Total Tax Levy	Prior Year		or per Unit	Tax Amount			
County Tax - 2014	1,022,579	5.0	67,100.00	13.406789	899.60			
Medicaid	600,078	-2.0	67,100.00	7.867488	527.91			
Town Tax - 2014	414,872	36.5	67,100.00	5.419489	363.65			
West Valley Fire TOTAL	167,093	0.0	67,100.00	2.094571	140.55			
West Valley Light TOTAL	9,239	0.0	67,100.00	.743235	49.87			
If 65 or over, and this is your primary residence, you may be								
eligible for a Sr. Citizen exempt	eligible for a Sr. Citizen exemption. You must apply by 3/1.							

Property description(s): 15 05 06

Front of the building. Please use front door.

PENALTY SCHEDULE	Penalty/Interest	Amount	Total Due
Due By: 01/31/2014	0.00	1,981.58	1,981.58
02/28/2014	19.82	1,981.58	2,001.40
03/31/2014	39.63	1,981.58	2,021.21

TOTAL TAXES DUE

\$1,981.58

Apply For Third Party Notification By: 11/30/2014

CHECK BOX [] AND RETURN ENTIRE BILL FOR RECEIPT

Bill No. 000858 2014 TOWN & COUNTY TAXES 042200 RECEIVER'S STUB 29.007-1-2 Ashford Town of: Pay By: 01/31/2014 **Bank Code** 0.00 1.981.58 1.981.58 School: West Valley Central 02/28/2014 19.82 1,981.58 2,001.40 Property Address: 5390 Williams St TOTAL TAXES DUE 03/31/2014 39.63 1,981.58 2,021.21 \$1,981.58

Mellon Owen C Mellon Janet G 5390 Williams St West Valley, NY 14171



* For Fiscal Year 01/01/2014 to 12/31/2014

* Warrant Date 12/11/2013

Bill No. Sequence No.

000859 740

Page No.

740 1 of 1

MAKE CHECKS PAYABLE TO:

Patricia R Dashnaw, Tax Coll PO Box 306

716-942-6016 ext 8

West Valley, NY 14171

TO PAY IN PERSON

Ashford Community Center 9377 Route 240 West Valley Jan Tu/Th 8-5 W 5-7 Sat 9-11 Feb Tu 8-2 Th 12-5 Mar Tu 8-2 Th 12-5

Mest Deborah R 11404 Beech Tree Rd Springville, NY 14141

SWIS S/B/L ADDRESS & LEGAL DESCRIPTION & CK DIGIT

042200 10.003-2-8
Address: Henrietta Rd
Town of: Ashford
School: Griffith Institute

Griffith Institute

NYS Tax & Finance School District Code: 314 - Rural vac<10 Roll Sect. 1

2,000

62.00

3,226

Parcel Dimensions: 140.00 X 180.00

Account No. 0279

Bank Code

Estimated State Aid:

CNTY 19,991,024

TOWN 144,476

PROPERTY TAXPAYER'S BILL OF RIGHTS

The Total Assessed Value of this property is:

Town Clerk/Tax Collector Office has been moved to the

Front of the building. Please use front door.

The Uniform Percentage of Value used to establish assessments in your municipality was:

The assessor estimates the Full Market Value of this property as of July 1, 2012 was:

If you feel your assessment is too high, you have the right to seek a reduction in the future. For further information, please talk to your assessor or go to www.cattco.org/real_property. Please note that the period for filing complaints on the above assessment has passed.

Exemption Value Tax Purpose Full Value Estimate Exemption Value Tax Purpose Full Value Estimate

PROPERTY TAXES Taxing Purpose	<u>3</u>	Total Tax Levy	% Change From <u>Prior Year</u>	Taxable Assessed Value or Units	Rates per \$1000 or per Unit	Tax Amount
County Tax - 2014		1,022,579	5.0	2,000.00	13.406789	26.81
Medicaid		600,078	-2.0	2,000.00	7.867488	15.73
Town Tax - 2014		414,872	36.5	2,000.00	5.419489	10.84
West Valley Fire	TOTAL	167,093	0.0	2,000.00	2.094571	4.19
If 65 or over, and this is your primary residence, you may be						
eligible for a Sr. Citize	en exemption	. You must apply by 3/1.				
For more information.	call your ass	essor at 716/942-6016				

Property description(s): 55 06 07

PENALTY SCHEDULE	Penaity/Interest	<u>Amount</u>	Total Due
Due By: 01/31/2014	0.00	57.57	57.57
02/28/2014	0.58	57.57	58.15
03/31/2014	1.15	57.57	58.72

TOTAL TAXES DUE

\$57.57

Apply For Third Party Notification By: 11/30/2014

Taxes paid by______CA

CHECK BOX [] AND RETURN ENTIRE BILL FOR RECEIPT

		2014 TOWN & 0	COUNTY TA	XES		Bill No.	000859
Town of:	Ashford	RECEIVER'S	S STUB			042200	10.003-2-8
School:	Griffith Institute	Pay By: 01/31/2014	0.00	57.57	57.57	Bank Code	
Property Address:	Henrietta Rd	02/28/2014	0.58	57.57	58.15	TOTAL T	AXES DUE
Tomicia Ra	110111101111111111111111111111111111111	03/31/2014	1.15	57.57	58.72	1011121	\$57.57

Mest Deborah R 11404 Beech Tree Rd Springville, NY 14141



* For Fiscal Year 01/01/2014 to 12/31/2014

* Warrant Date 12/11/2013

Bill No. Sequence No. Page No.

000860 741

1 of 1

SWIS S/B/L ADDRESS & LEGAL DESCRIPTION & CK DIGIT

MAKE CHECKS PAYABLE TO:

Patricia R Dashnaw, Tax Coll

PO Box 306 West Valley, NY 14171

716-942-6016 ext 8

TO PAY IN PERSON

Ashford Community Center 9377 Route 240 West Valley Jan Tu/Th 8-5 W 5-7 Sat 9-11

Feb Tu 8-2 Th 12-5 Mar Tu 8-2 Th 12-5

Mest Deborah R 11404 Beech Tree Rd Springville, NY 14141

11.001-1-18 042200

Address: 11404 Beech Tree Rd

Town of: Ashford

Griffith Institute School:

NYS Tax & Finance School District Code:

48,300

62.00

77.903

270 - Mfg housing Roll Sect. 1

25.64

Parcel Acreage: Account No. 0283

Bank Code

Estimated State Aid:

CNTY 19,991,024

TOWN 144,476

PROPERTY TAXPAYER'S BILL OF RIGHTS

The Total Assessed Value of this property is:

The Uniform Percentage of Value used to establish assessments in your municipality was:

The assessor estimates the Full Market Value of this property as of July 1, 2012 was:

If you feel your assessment is too high, you have the right to seek a reduction in the future. For further information, please talk to your assessor or go to www.cattco.org/real_property. Please note that the period for filing complaints on the above assessment has passed.

Value Tax Purpose Full Value Estimate Value Exemption Exemption Tax Purpose Full Value Estimate

PROPERTY TAXES Taxing Purpose	Total Tax Levy	% Change From Prior Year	Taxable Assessed Value or Units	Rates per \$1000 or per Unit	Tax Amount	
1 axing 1 til pose	Total Tax Levy	11101 Tear		or per Cint	1 ax Amount	
County Tax - 2014	1,022,579	5.0	48,300.00	13.406789	647.55	
Medicaid	600,078	-2.0	48,300.00	7.867488	380.00	
Town Tax - 2014	414,872	36.5	48,300.00	5.419489	261.76	
West Valley Fire TO	TAL 167,093	0.0	48,300.00	2.094571	101.17	
If 65 or over, and this is your primary residence, you may be						
eligible for a Sr. Citizen exemption. You must apply by 3/1.						
For more information, call your assessor at 716/942-6016						

Property description(s): 54/60 06 06

Front of the building. Please use front door.

Town Clerk/Tax Collector Office has been moved to the

PENALTY SCHEDULE	Penalty/Interest	Amount	Total Due	TOTAL
Due By: 01/31/2014	0.00	1,390.48	1,390.48	TOTAL
02/28/2014	13.90	1,390.48	1,404.38	
03/31/2014	27.81	1,390.48	1,418.29	

\$1,390.48

Apply For Third Party Notification By: 11/30/2014

TAXES DUE

CHECK BOX [] AND RETURN ENTIRE BILL FOR RECEIPT

Bill No. 000860 2014 TOWN & COUNTY TAXES 042200 RECEIVER'S STUB 11.001-1-18 Ashford Town of: Pay By: 01/31/2014 **Bank Code** 0.00 1.390.48 1,390.48 School: Griffith Institute 02/28/2014 13.90 1,390.48 1,404.38 Property Address: 11404 Beech Tree Rd TOTAL TAXES DUE 1,390.48 03/31/2014 27.81 1,418.29 \$1,390.48

Mest Deborah R 11404 Beech Tree Rd Springville, NY 14141



* For Fiscal Year 01/01/2014 to 12/31/2014

* Warrant Date 12/11/2013

Bill No. Sequence No.

SWIS S/B/L ADDRESS & LEGAL DESCRIPTION & CK DIGIT

West Valley Central

NYS Tax & Finance School District Code:

35,000

Tax Purpose

Dutch Hill Rd & Cemetery

19.004-2-5.1

Ashford

000861 742

Roll Sect. 1

Full Value Estimate

Page No. 1 of 1

MAKE CHECKS PAYABLE TO:

Patricia R Dashnaw, Tax Coll PO Box 306

West Valley, NY 14171

716-942-6016 ext 8

TO PAY IN PERSON

Ashford Community Center 9377 Route 240 West Valley Jan Tu/Th 8-5 W 5-7 Sat 9-11

Feb Tu 8-2 Th 12-5 Mar Tu 8-2 Th 12-5

Meyer Franklin H Nagel Linda

8014 Gowanda State Rd Eden. NY 14057

Value

105 - Vac farmland

Parcel Acreage:

CNTY 19,991,024

91.70

Estimated State Aid:

Account No.

Bank Code

042200

Address:

Town of:

School:

TOWN 144,476

PROPERTY TAXPAYER'S BILL OF RIGHTS The Total Assessed Value of this property is:

The Uniform Percentage of Value used to establish assessments in your municipality was: 62.00 The assessor estimates the Full Market Value of this property as of July 1, 2012 was: 56,452

Full Value Estimate

If you feel your assessment is too high, you have the right to seek a reduction in the future. For further information, please talk to your assessor or go to www.cattco.org/real_property. Please note that the period for filing complaints on the above assessment has passed.

Value Tax Purpose Exemption

PROPERTY TAXES		% Change From	Taxable Assessed Value or Units	Rates per \$1000	
Taxing Purpose	Total Tax Levy	Prior Year		or per Unit	Tax Amount
County Tax - 2014	1,022,579	5.0	35,000.00	13.406789	469.24
Medicaid	600,078	-2.0	35,000.00	7.867488	275.36
Town Tax - 2014	414,872	36.5	35,000.00	5.419489	189.68
West Valley Fire TOT	AL 167,093	0.0	35,000.00	2.094571	73.31
If 65 or over, and this is your primary residence, you may be					
eligible for a Sr. Citizen exemption. You must apply by 3/1.					
For more information, call your assessor at 716/942-6016					
Town Clerk/Tax Collector Office has been moved to the					

Property description(s): 48 05 06

Front of the building. Please use front door.

PENALTY SCHEDULE	renaity/interest	Amount	Total Due
Due By: 01/31/2014	0.00	1,007.59	1,007.59
02/28/2014	10.08	1,007.59	1,017.67
03/31/2014	20.15	1,007.59	1,027.74

TOTAL TAXES DUE

Exemption

\$1,007.59

Apply For Third Party Notification By: 11/30/2014

CHECK BOX [] AND RETURN ENTIRE BILL FOR RECEIPT

Bill No. 000861 2014 TOWN & COUNTY TAXES 042200 19.004-2-5.1 RECEIVER'S STUB Ashford Town of: Pay By: 01/31/2014 **Bank Code** 0.00 1.007.59 1.007.59 School: West Valley Central 02/28/2014 10.08 1,007.59 1,017.67 Property Address: Dutch Hill Rd & Cemetery TOTAL TAXES DUE 03/31/2014 20.15 1,007.59 1,027.74 \$1,007.59

Meyer Franklin H Nagel Linda 8014 Gowanda State Rd Eden, NY 14057



* For Fiscal Year 01/01/2014 to 12/31/2014

* Warrant Date 12/11/2013

Bill No. Sequence No.

54.70

000862 743

Page No. 1 of 1

MAKE CHECKS PAYABLE TO:

Patricia R Dashnaw, Tax Coll PO Box 306

West Valley, NY 14171

716-942-6016 ext 8

TO PAY IN PERSON

Ashford Community Center 9377 Route 240 West Valley Jan Tu/Th 8-5 W 5-7 Sat 9-11

Feb Tu 8-2 Th 12-5 Mar Tu 8-2 Th 12-5

Miklas Raymond Miklas Mary Jane 6034 Fox Valley Rd West Valley, NY 14171 SWIS S/B/L ADDRESS & LEGAL DESCRIPTION & CK DIGIT

20.003-1-20 042200

Address: 6034 Fox Valley Rd

Town of: Ashford

School: West Valley Central

NYS Tax & Finance School District Code:

240 - Rural res Roll Sect. 1

Parcel Acreage: 0512

Account No.

Bank Code

CNTY 19,991,024 **Estimated State Aid:**

69,300

62.00

111,774

TOWN 144,476

PROPERTY TAXPAYER'S BILL OF RIGHTS

The Total Assessed Value of this property is:

The Uniform Percentage of Value used to establish assessments in your municipality was:

The assessor estimates the Full Market Value of this property as of July 1, 2012 was:

If you feel your assessment is too high, you have the right to seek a reduction in the future. For further information, please talk to your assessor or go to www.cattco.org/real_property. Please note that the period for filing complaints on the above assessment has passed.

Value Tax Purpose Full Value Estimate Value Exemption Exemption Tax Purpose Full Value Estimate

PROPERTY TAXES Taxing Purpose	<u>S</u>	Total Tax Levy	% Change From <u>Prior Year</u>	Taxable Assessed Value or Units	Rates per \$1000 or per Unit	Tax Amount
County Tax - 2014		1,022,579	5.0	69,300.00	13.406789	929.09
Medicaid		600,078	-2.0	69,300.00	7.867488	545.22
Town Tax - 2014		414,872	36.5	69,300.00	5.419489	375.57
West Valley Fire	TOTAL	167,093	0.0	69,300.00	2.094571	145.15
If 65 or over, and this is your primary residence, you may be						

eligible for a Sr. Citizen exemption. You must apply by 3/1. For more information, call your assessor at 716/942-6016 Town Clerk/Tax Collector Office has been moved to the Front of the building. Please use front door.

Property description(s): 31,39,05 06

PENALTY SCHEDULE	Penalty/Interest	Amount	Total Due	TOTAL TAVECDIE
Due By: 01/31/2014	0.00	1,995.03	1,995.03	TOTAL TAXES DUE
02/28/2014	19.95	1,995.03	2,014.98	
03/31/2014	39.90	1,995.03	2,034.93	

\$1,995.03

Apply For Third Party Notification By: 11/30/2014

CHECK BOX [] AND RETURN ENTIRE BILL FOR RECEIPT

2014 TOWN & COUNTY TAXES RECEIVER'S STUB

03/31/2014

Pay By: 01/31/2014 0.00 1,995.03 02/28/2014 19.95 1,995.03

39.90

1.995.03 2,014.98 1,995.03 2,034.93

Bill No. 000862 042200 20.003-1-20

Bank Code

TOTAL TAXES DUE

\$1,995.03

Miklas Raymond Miklas Mary Jane 6034 Fox Valley Rd West Valley, NY 14171

Town of:

School:

Property Address:

Ashford

West Valley Central

6034 Fox Valley Rd



* For Fiscal Year 01/01/2014 to 12/31/2014

* Warrant Date 12/11/2013

Bill No. Sequence No.

000863 744

Page No.

1 of 1

MAKE CHECKS PAYABLE TO:

Patricia R Dashnaw, Tax Coll PO Box 306

West Valley, NY 14171

716-942-6016 ext 8

TO PAY IN PERSON

Ashford Community Center 9377 Route 240 West Valley Jan Tu/Th 8-5 W 5-7 Sat 9-11

Feb Tu 8-2 Th 12-5 Mar Tu 8-2 Th 12-5

Miller Anna M 9729 Rte 219

West Valley, NY 14171

SWIS S/B/L ADDRESS & LEGAL DESCRIPTION & CK DIGIT

19.004-1-22 042200

Address: Us Rte 219 & E Otto Rd Rd

Town of: Ashford

West Valley Central School:

NYS Tax & Finance School District Code:

312 - Vac w/imprv Roll Sect. 1 2.75

Parcel Acreage: Account No.

Bank Code

CNTY 19,991,024 **Estimated State Aid:**

4,700

62.00

7.581

TOWN 144,476

PROPERTY TAXPAYER'S BILL OF RIGHTS

The Total Assessed Value of this property is:

The Uniform Percentage of Value used to establish assessments in your municipality was:

The assessor estimates the Full Market Value of this property as of July 1, 2012 was:

If you feel your assessment is too high, you have the right to seek a reduction in the future. For further information, please talk to your assessor or go to www.cattco.org/real_property. Please note that the period for filing complaints on the above assessment has passed.

For more information, call your assessor at 716/942-6016 Town Clerk/Tax Collector Office has been moved to the

Value Tax Purpose Full Value Estimate Value Exemption Exemption Tax Purpose Full Value Estimate

PROPERTY TAXES Taxing Purpose	Total Tax Levy	% Change From Prior Year	Taxable Assessed Value or Units	Rates per \$1000 or per Unit	Tax Amount
					
County Tax - 2014	1,022,579	5.0	4,700.00	13.406789	63.01
Medicaid	600,078	-2.0	4,700.00	7.867488	36.98
Town Tax - 2014	414,872	36.5	4,700.00	5.419489	25.47
West Valley Fire TOTAL	167,093	0.0	4,700.00	2.094571	9.84
If 65 or over, and this is your primary residence, you may be					
eligible for a Sr. Citizen exemption	on. You must apply by 3/1.				

Property description(s): 63 05 06

Front of the building. Please use front door.

PENALTY SCHEDULE	renaity/interest	Amount	Total Due
Due By: 01/31/2014	0.00	135.30	135.30
02/28/2014	1.35	135.30	136.65
03/31/2014	2.71	135.30	138.01

TOTAL TAXES DUE

\$135.30

Apply For Third Party Notification By: 11/30/2014

CHECK BOX [] AND RETURN ENTIRE BILL FOR RECEIPT

Bill No. 000863 2014 TOWN & COUNTY TAXES 042200 RECEIVER'S STUB 19.004-1-22 Ashford Town of: Pay By: 01/31/2014 **Bank Code** 0.00 135.30 135.30 School: West Valley Central 02/28/2014 1.35 135.30 136.65 Property Address: Us Rte 219 & E Otto Rd Rd TOTAL TAXES DUE 03/31/2014 2.71 135.30 138.01 \$135.30

Miller Anna M 9729 Rte 219 West Valley, NY 14171



* For Fiscal Year 01/01/2014 to 12/31/2014

* Warrant Date 12/11/2013

Bill No. Sequence No. Page No.

000864

1 of 1

745

MAKE CHECKS PAYABLE TO:

Patricia R Dashnaw, Tax Coll PO Box 306

West Valley, NY 14171 716-942-6016 ext 8

TO PAY IN PERSON

Ashford Community Center 9377 Route 240 West Valley Jan Tu/Th 8-5 W 5-7 Sat 9-11 Feb Tu 8-2 Th 12-5 Mar Tu 8-2 Th 12-5

Miller Sherwood Miller Willard 9325 Monk Hill Rd East Otto, NY 14729

SWIS S/B/L ADDRESS & LEGAL DESCRIPTION & CK DIGIT

19.004-1-15 042200 Address: Us Rte 219 Town of: Ashford

West Valley Central School:

NYS Tax & Finance School District Code:

44,500

240 - Rural res Roll Sect. 1

Parcel Acreage: Account No. 0514

Bank Code

CNTY 19,991,024 **Estimated State Aid:**

36.20

TOWN 144,476

PROPERTY TAXPAYER'S BILL OF RIGHTS

The Total Assessed Value of this property is:

The Uniform Percentage of Value used to establish assessments in your municipality was: 62.00 The assessor estimates the Full Market Value of this property as of July 1, 2012 was: 71,774

If you feel your assessment is too high, you have the right to seek a reduction in the future. For further information, please talk to your assessor or go to www.cattco.org/real_property. Please note that the period for filing complaints on the above assessment has passed.

Value Tax Purpose Full Value Estimate Value Exemption Exemption Tax Purpose Full Value Estimate

PROPERTY TAXES Taxing Purpose	<u>T</u>	otal Tax Levy	% Change From <u>Prior Year</u>	Taxable Assessed Value or Units	Rates per \$1000 or per Unit	Tax Amount
County Tax - 2014		1,022,579	5.0	44,500.00	13.406789	596.60
Medicaid		600,078	-2.0	44,500.00	7.867488	350.10
Town Tax - 2014		414,872	36.5	44,500.00	5.419489	241.17
West Valley Fire TO	OTAL	167,093	0.0	44,500.00	2.094571	93.21
If 65 or over, and this is your primary residence, you may be						
eligible for a Sr. Citizen exemption. You must apply by 3/1.						
For more information, cal	ll your assessor a	at 716/942-6016				

Property description(s): 63 05 06

Town Clerk/Tax Collector Office has been moved to the

Front of the building. Please use front door.

1 charty/interest	Amount	1 otal Due	,
0.00	1,281.08	1,281.08	
12.81	1,281.08	1,293.89	
25.62	1,281.08	1,306.70	
	12.81	0.00 1,281.08 12.81 1,281.08	0.00 1,281.08 1,281.08 12.81 1,281.08 1,293.89

TOTAL TAXES DUE

\$1,281.08

Apply For Third Party Notification By: 11/30/2014

CHECK BOX [] AND RETURN ENTIRE BILL FOR RECEIPT

Bill No. 000864 2014 TOWN & COUNTY TAXES 042200 RECEIVER'S STUB 19.004-1-15 Town of: Ashford Pay By: 01/31/2014 **Bank Code** 0.00 1.281.08 1.281.08 School: West Valley Central 02/28/2014 12.81 1,281.08 1,293.89 Property Address: Us Rte 219 TOTAL TAXES DUE 03/31/2014 25.62 1,281.08 1,306.70 \$1,281.08

Miller Sherwood Miller Willard 9325 Monk Hill Rd East Otto, NY 14729



* For Fiscal Year 01/01/2014 to 12/31/2014

* Warrant Date 12/11/2013

Bill No. Sequence No. Page No.

000865 746

1 of 1

MAKE CHECKS PAYABLE TO:

Patricia R Dashnaw, Tax Coll

PO Box 306 West Valley, NY 14171

716-942-6016 ext 8

TO PAY IN PERSON

Ashford Community Center 9377 Route 240 West Valley Jan Tu/Th 8-5 W 5-7 Sat 9-11

Feb Tu 8-2 Th 12-5 Mar Tu 8-2 Th 12-5

Miller Todd 8785 Route 219 West Valley, NY 14171

SWIS S/B/L ADDRESS & LEGAL DESCRIPTION & CK DIGIT

28.004-2-23.1 042200 Address: 8559 Us Rte 219

Town of: Ashford

West Valley Central School:

NYS Tax & Finance School District Code:

21.500

62.00

34,677

240 - Rural res Roll Sect. 1

Parcel Acreage: 0403

11.37

Account No.

Bank Code

Estimated State Aid:

CNTY 19,991,024

TOWN 144,476

PROPERTY TAXPAYER'S BILL OF RIGHTS

The Total Assessed Value of this property is:

The Uniform Percentage of Value used to establish assessments in your municipality was: The assessor estimates the Full Market Value of this property as of July 1, 2012 was:

If you feel your assessment is too high, you have the right to seek a reduction in the future. For further information, please talk to your assessor or go to www.cattco.org/real_property. Please note that the period for filing complaints on the above assessment has passed.

Value Tax Purpose Full Value Estimate Value Exemption Exemption Tax Purpose Full Value Estimate

PROPERTY TAXES		% Change From	Taxable Assessed Value or Units	Rates per \$1000	
Taxing Purpose	Total Tax Levy	Prior Year		<u>or per Unit</u>	Tax Amount
County Tax - 2014	1,022,579	5.0	21,500.00	13.406789	288.25
Medicaid	600,078	-2.0	21,500.00	7.867488	169.15
Town Tax - 2014	414,872	36.5	21,500.00	5.419489	116.52
School Relevy					123.90
West Valley Fire TOTAL	167,093	0.0	21,500.00	2.094571	45.03
If 65 or over, and this is your pri	mary residence, you may be				
eligible for a Sr. Citizen exemption. You must apply by 3/1.					
For more information, call your assessor at 716/942-6016					
Town Clerk/Tax Collector Office	e has been moved to the				

Property description(s): 44 05 06

Front of the building. Please use front door.

PENALTY SCHEDULE	Penaity/Interest	Amount	Total Due
Due By: 01/31/2014	0.00	742.85	742.85
02/28/2014	7.43	742.85	750.28
03/31/2014	14.86	742.85	757.71

TOTAL TAXES DUE

\$742.85

Apply For Third Party Notification By: 11/30/2014

CHECK BOX [] AND RETURN ENTIRE BILL FOR RECEIPT

Bill No. 2014 TOWN & COUNTY TAXES 000865 042200 28.004-2-23.1 RECEIVER'S STUB Ashford Town of: Pay By: 01/31/2014 **Bank Code** 0.00 742.85 742.85 School: West Valley Central 02/28/2014 7.43 742.85 750.28 Property Address: 8559 Us Rte 219 TOTAL TAXES DUE 03/31/2014 742.85 757.71 14.86 \$742.85

Miller Todd 8785 Route 219 West Valley, NY 14171



* For Fiscal Year 01/01/2014 to 12/31/2014

* Warrant Date 12/11/2013

Bill No. Sequence No.

000866 747

Page No. 1 of 1

MAKE CHECKS PAYABLE TO:

Patricia R Dashnaw, Tax Coll PO Box 306

West Valley, NY 14171

716-942-6016 ext 8

TO PAY IN PERSON

Ashford Community Center 9377 Route 240 West Valley Jan Tu/Th 8-5 W 5-7 Sat 9-11 Feb Tu 8-2 Th 12-5

Mar Tu 8-2 Th 12-5

Miller Tom A 9729 Rte 219 West Valley, NY 14171

SWIS S/B/L ADDRESS & LEGAL DESCRIPTION & CK DIGIT

19.004-1-24 042200

Address: Us Rte 219 & E Otto Rd Rd

Town of: Ashford

West Valley Central School:

NYS Tax & Finance School District Code:

37,100

62.00

59.839

105 - Vac farmland Roll Sect. 1

Parcel Acreage:

33.50

Account No. 1321

Bank Code

Estimated State Aid:

CNTY 19,991,024

TOWN 144,476

PROPERTY TAXPAYER'S BILL OF RIGHTS

The Total Assessed Value of this property is:

The Uniform Percentage of Value used to establish assessments in your municipality was:

The assessor estimates the Full Market Value of this property as of July 1, 2012 was:

If you feel your assessment is too high, you have the right to seek a reduction in the future. For further information, please talk to your assessor or go to www.cattco.org/real_property. Please note that the period for filing complaints on the above assessment has passed.

Value Tax Purpose Full Value Estimate Value Exemption Exemption Tax Purpose Full Value Estimate

PROPERTY TAXES		% Change From	Taxable Assessed Value or Units	Rates per \$1000		
Taxing Purpose	Total Tax Levy	<u>Prior Year</u>		<u>or per Unit</u>	Tax Amount	
County Tax - 2014	1,022,579	5.0	37,100.00	13.406789	497.39	
Medicaid	600,078	-2.0	37,100.00	7.867488	291.88	
Town Tax - 2014	414,872	36.5	37,100.00	5.419489	201.06	
West Valley Fire TO	TAL 167,093	0.0	37,100.00	2.094571	77.71	
If 65 or over, and this is your primary residence, you may be						
eligible for a Sr. Citizen exemption. You must apply by 3/1.						
For more information, call	your assessor at 716/942-6016					

Property description(s): 08/63/64 05 06

Ashford

West Valley Central

Us Rte 219 & E Otto Rd Rd

Front of the building. Please use front door.

Town Clerk/Tax Collector Office has been moved to the

PENALTY SCHEDULE	Penalty/Interest	<u>Amount</u>	Total Due
Due By: 01/31/2014	0.00	1,068.04	1,068.04
02/28/2014	10.68	1,068.04	1,078.72
03/31/2014	21.36	1,068.04	1,089.40
		,	,

TOTAL TAXES DUE

\$1,068.04

Apply For Third Party Notification By: 11/30/2014

CHECK BOX [] AND RETURN ENTIRE BILL FOR RECEIPT

2014 TOWN & COUNTY TAXES RECEIVER'S STUB

Pay By: 01/31/2014

02/28/2014

03/31/2014

0.00

10.68

21.36

1.068.04 1,068.04 1,068.04 1.068.04 1,078.72 1,089.40

Bill No. 000866 042200 19.004-1-24

Bank Code

TOTAL TAXES DUE

\$1,068.04

Miller Tom A 9729 Rte 219 West Valley, NY 14171

Town of:

School:

Property Address:



* For Fiscal Year 01/01/2014 to 12/31/2014

* Warrant Date 12/11/2013

Bill No. Sequence No.

000867

748

Page No. 1 of 1

MAKE CHECKS PAYABLE TO:

Patricia R Dashnaw, Tax Coll PO Box 306

West Valley, NY 14171 716-942-6016 ext 8

TO PAY IN PERSON

Ashford Community Center 9377 Route 240 West Valley Jan Tu/Th 8-5 W 5-7 Sat 9-11 Feb Tu 8-2 Th 12-5

Mar Tu 8-2 Th 12-5

Miller Willard W Miller Anna M 9729 Rte 219 West Valley, NY 14171

SWIS S/B/L ADDRESS & LEGAL DESCRIPTION & CK DIGIT

10.004-1-38.2 042200 Address: Peters Rd Town of: Ashford Griffith Institute School:

NYS Tax & Finance School District Code:

322 - Rural vac>10 Roll Sect. 1

48.87

Parcel Acreage: Account No.

Bank Code

Estimated State Aid:

CNTY 19,991,024

TOWN 144,476

PROPERTY TAXPAYER'S BILL OF RIGHTS

The Total Assessed Value of this property is: 27,600 The Uniform Percentage of Value used to establish assessments in your municipality was: 62.00 The assessor estimates the Full Market Value of this property as of July 1, 2012 was: 44.516

If you feel your assessment is too high, you have the right to seek a reduction in the future. For further information, please talk to your assessor or go to www.cattco.org/real_property. Please note that the period for filing complaints on the above assessment has passed.

<u>Exemption</u>	Value	Tax Purpose	Full Value Estimate	<u>Exemption</u>	Value	Tax Purpose	Full Value Estimate

PROPERTY TAXES Taxing Purpose	Total Tax Levy	% Change From <u>Prior Year</u>	Taxable Assessed Value or Units	Rates per \$1000 or per Unit	Tax Amount		
County Tax - 2014	1,022,579	5.0	27,600.00	13.406789	370.03		
Medicaid	600,078	-2.0	27,600.00	7.867488	217.14		
Town Tax - 2014	414,872	36.5	27,600.00	5.419489	149.58		
West Valley Fire TOTA	AL 167,093	0.0	27,600.00	2.094571	57.81		
If 65 or over, and this is your	primary residence, you may be						
eligible for a Sr. Citizen exer	eligible for a Sr. Citizen exemption. You must apply by 3/1.						
For more information, call your assessor at 716/942-6016							
Town Clerk/Tax Collector O	ffice has been moved to the						

Property description(s): 73/77 06 06

Front of the building. Please use front door.

PENALTY SCHEDULE	Penaity/Interest	<u>Amount</u>	Total Due	,
Due By: 01/31/2014	0.00	794.56	794.56	
02/28/2014	7.95	794.56	802.51	
03/31/2014	15.89	794.56	810.45	

TOTAL TAXES DUE

\$794.56

Apply For Third Party Notification By: 11/30/2014

CHECK BOX [] AND RETURN ENTIRE BILL FOR RECEIPT

Town of:	Ashford	20	14 TOWN & (RECEIVER')		XES		Bill No. 042200	000867 10.004-1-38.2
School:	Griffith Institute	Pay By:	01/31/2014	0.00	794.56	794.56	Bank Cod	le
Property Address:	Peters Rd		02/28/2014	7.95	794.56	802.51	TOTAL	TAXES DUE
			03/31/2014	15.89	794.56	810.45		\$794.56



* For Fiscal Year 01/01/2014 to 12/31/2014

* Warrant Date 12/11/2013

Bill No. Sequence No.

000868 749

Page No.

749 1 of 1

MAKE CHECKS PAYABLE TO:

Patricia R Dashnaw, Tax Coll

West Valley, NY 14171

716-942-6016 ext 8

PO Box 306

TO PAY IN PERSON

Ashford Community Center 9377 Route 240 West Valley Jan Tu/Th 8-5 W 5-7 Sat 9-11

Feb Tu 8-2 Th 12-5 Mar Tu 8-2 Th 12-5

Miller Willard W Miller Anna M 9729 Rte 219 West Valley, NY 14171 SWIS S/B/L ADDRESS & LEGAL DESCRIPTION & CK DIGIT

042200 10.004-1-49.1 Address: Us Rte 219 **Town of:** Ashford

School: Griffith Institute

NYS Tax & Finance School District Code: 105 - Vac farmland Roll Sect. 1

7,800

62.00

12.581

Parcel Acreage:

Account No. 0466

Bank Code

Estimated State Aid: CNTY 19,991,024

15.77

TOWN 144,476

PROPERTY TAXPAYER'S BILL OF RIGHTS

The Total Assessed Value of this property is:

The **Uniform Percentage of Value** used to establish assessments in your municipality was: The assessor estimates the **Full Market Value** of this property **as of July 1, 2012 was:**

If you feel your assessment is too high, you have the right to seek a reduction in the future. For further information, please talk to your assessor or go to www.cattco.org/real_property. Please note that the period for filing complaints

on the above assessment has passed.

Town Clerk/Tax Collector Office has been moved to the

Exemption Value Tax Purpose Full Value Estimate **Exemption** Value Tax Purpose Full Value Estimate

PROPERTY TAXES Taxing Purpose	Total Tax Levy	% Change From <u>Prior Year</u>	Taxable Assessed Value or Units	Rates per \$1000 or per Unit	Tax Amount	
County Tax - 2014	1,022,579	5.0	7,800.00	13.406789	104.57	
Medicaid	600,078	-2.0	7,800.00	7.867488	61.37	
Town Tax - 2014	414,872	36.5	7,800.00	5.419489	42.27	
West Valley Fire TOTAL	167,093	0.0	7,800.00	2.094571	16.34	
If 65 or over, and this is your primary residence, you may be						
eligible for a Sr. Citizen exemption. You must apply by 3/1.						
For more information, call your	assessor at 716/942-6016					

Property description(s): 25/77 06 06/07

Front of the building. Please use front door.

PENALTY SCHEDUI	LE <u>Penalty/Interest</u>	<u>Amount</u>	Total Due
Due By: 01/31/2014	0.00	224.55	224.55
02/28/2014	2.25	224.55	226.80
03/31/2014	4.49	224.55	229.04

TOTAL TAXES DUE

\$224.55

Apply For Third Party Notification By: 11/30/2014

Taxes paid by _____CA CH

CHECK BOX [] AND RETURN ENTIRE BILL FOR RECEIPT

Bill No. 000868 2014 TOWN & COUNTY TAXES 042200 10.004-1-49.1 RECEIVER'S STUB Ashford Town of: Pay By: 01/31/2014 **Bank Code** 0.00 224.55 224.55 School: Griffith Institute 02/28/2014 2.25 224.55 226.80 Property Address: TOTAL TAXES DUE Us Rte 219 03/31/2014 4.49 224.55 229.04 \$224.55



* For Fiscal Year 01/01/2014 to 12/31/2014

* Warrant Date 12/11/2013

Bill No. Sequence No.

58.84

000869

Page No.

750 1 of 1

MAKE CHECKS PAYABLE TO:

Patricia R Dashnaw, Tax Coll PO Box 306

West Valley, NY 14171

716-942-6016 ext 8

TO PAY IN PERSON

Ashford Community Center 9377 Route 240 West Valley Jan Tu/Th 8-5 W 5-7 Sat 9-11

Feb Tu 8-2 Th 12-5 Mar Tu 8-2 Th 12-5

Miller Willard W Miller Anna M 9729 Rte 219 West Valley, NY 14171

SWIS S/B/L ADDRESS & LEGAL DESCRIPTION & CK DIGIT

10.004-1-50.1 042200 Address: 9729 Us Rte 219

Town of: Ashford

Griffith Institute School:

NYS Tax & Finance School District Code:

112 - Dairy farm Roll Sect. 1

Parcel Acreage: Account No.

Bank Code

CNTY 19,991,024 **Estimated State Aid:**

60,800

62.00

98.065

TOWN 144,476

PROPERTY TAXPAYER'S BILL OF RIGHTS

The Total Assessed Value of this property is:

The Uniform Percentage of Value used to establish assessments in your municipality was: The assessor estimates the Full Market Value of this property as of July 1, 2012 was:

If you feel your assessment is too high, you have the right to seek a reduction in the future. For further information, please talk to your assessor or go to www.cattco.org/real_property. Please note that the period for filing complaints on the above assessment has passed.

Value Tay Purnose

Town Clerk/Tax Collector Office has been moved to the

on the above ass	cosment nas passeu.					
Exemption	Value Tax Purpose	Full Value Estimate	Exemption	<u>Value</u>	Tax Purpose	Full Value Estimate

PROPERTY TAXES		% Change From	Taxable Assessed Value or Units	Rates per \$1000			
Taxing Purpose	Total Tax Levy	Prior Year	Tunus Tabbesseu Vuide 62 Cinus	or per Unit	Tax Amount		
County Tax - 2014	1,022,579	5.0	60,800.00	13.406789	815.13		
Medicaid	600,078	-2.0	60,800.00	7.867488	478.34		
Town Tax - 2014	414,872	36.5	60,800.00	5.419489	329.50		
West Valley Fire TOTAL	167,093	0.0	60,800.00	2.094571	127.35		
If 65 or over, and this is your primary residence, you may be							
eligible for a Sr. Citizen exemption. You must apply by 3/1.							
For more information, call your assessor at 716/942-6016							

Property description(s): 25/77 06 06/07

Front of the building. Please use front door.

Penalty/Interest	<u>Amount</u>	Total Due
0.00	1,750.32	1,750.32
17.50	1,750.32	1,767.82
35.01	1,750.32	1,785.33
	0.00 17.50	0.00 1,750.32 17.50 1,750.32

TOTAL TAXES DUE

\$1,750.32

Apply For Third Party Notification By: 11/30/2014

CHECK BOX [] AND RETURN ENTIRE BILL FOR RECEIPT

Bill No. 000869 2014 TOWN & COUNTY TAXES 042200 10.004-1-50.1 RECEIVER'S STUB Ashford Town of: 1,750.32 Bank Code Pay By: 01/31/2014 0.00 1.750.32 School: Griffith Institute 02/28/2014 17.50 1,750.32 1,767.82 9729 Us Rte 219 Property Address: TOTAL TAXES DUE 03/31/2014 1,750.32 1,785.33 35.01 \$1,750.32



* For Fiscal Year 01/01/2014 to 12/31/2014

* Warrant Date 12/11/2013

Bill No. Sequence No.

000870 751

Page No.

1 of 1

MAKE CHECKS PAYABLE TO:

Patricia R Dashnaw, Tax Coll PO Box 306

West Valley, NY 14171 716-942-6016 ext 8

TO PAY IN PERSON

Ashford Community Center 9377 Route 240 West Valley Jan Tu/Th 8-5 W 5-7 Sat 9-11 Feb Tu 8-2 Th 12-5 Mar Tu 8-2 Th 12-5

Miller Willard W Miller Anna M 9729 Rte 219 West Valley, NY 14171

SWIS S/B/L ADDRESS & LEGAL DESCRIPTION & CK DIGIT

10.004-1-51.1 042200 Address: Forks Rd Town of: Ashford Griffith Institute School:

NYS Tax & Finance School District Code:

322 - Rural vac>10 Roll Sect. 1 27.45

18,100

62.00

29,194

Parcel Acreage: Account No. 0186

Estimated State Aid:

Bank Code

CNTY 19,991,024

TOWN 144,476

PROPERTY TAXPAYER'S BILL OF RIGHTS

The Total Assessed Value of this property is:

Town Clerk/Tax Collector Office has been moved to the

Front of the building. Please use front door.

The Uniform Percentage of Value used to establish assessments in your municipality was: The assessor estimates the Full Market Value of this property as of July 1, 2012 was:

If you feel your assessment is too high, you have the right to seek a reduction in the future. For further information, please talk to your assessor or go to www.cattco.org/real_property. Please note that the period for filing complaints on the above assessment has passed.

Value Tax Purpose Full Value Estimate Value Exemption Exemption Tax Purpose Full Value Estimate

PROPERTY TAXES <u>Taxing Purpose</u>		Total Tax Levy	% Change From <u>Prior Year</u>	Taxable Assessed Value or Units	Rates per \$1000 or per Unit	Tax Amount	
County Tax - 2014		1,022,579	5.0	18,100.00	13.406789	242.66	
Medicaid		600,078	-2.0	18,100.00	7.867488	142.40	
Town Tax - 2014		414,872	36.5	18,100.00	5.419489	98.09	
West Valley Fire T	OTAL	167,093	0.0	18,100.00	2.094571	37.91	
If 65 or over, and this is your primary residence, you may be							
eligible for a Sr. Citizen exemption. You must apply by 3/1.							
For more information, call your assessor at 716/942-6016							

Property description(s): 77 06 06

Penalty/Interest	<u>Amount</u>	Total Due
0.00	521.06	521.06
5.21	521.06	526.27
10.42	521.06	531.48
	0.00 5.21	0.00 521.06 5.21 521.06

TOTAL TAXES DUE

\$521.06

Apply For Third Party Notification By: 11/30/2014

CHECK BOX [] AND RETURN ENTIRE BILL FOR RECEIPT

2014 TOWN & COUNTY TAXES Ashford Town of: Pay By: 01/31/2014 Griffith Institute School: Property Address: Forks Rd

RECEIVER'S STUB 0.00 02/28/2014 5.21

03/31/2014

521.06 521.06 521.06

10.42

521.06 526.27 531.48

Bill No. 000870 042200 10.004-1-51.1

Bank Code

TOTAL TAXES DUE \$521.06



* For Fiscal Year 01/01/2014 to 12/31/2014

* Warrant Date 12/11/2013

Bill No. Sequence No.

000871

752

Page No. 1 of 1

MAKE CHECKS PAYABLE TO:

Patricia R Dashnaw, Tax Coll PO Box 306

West Valley, NY 14171 716-942-6016 ext 8

TO PAY IN PERSON

Ashford Community Center 9377 Route 240 West Valley Jan Tu/Th 8-5 W 5-7 Sat 9-11

Feb Tu 8-2 Th 12-5 Mar Tu 8-2 Th 12-5

Miller Willard W 9729 Rte 219

West Valley, NY 14171

SWIS S/B/L ADDRESS & LEGAL DESCRIPTION & CK DIGIT

19.004-1-8.1 042200 Address: Us Rte 219 Town of: Ashford

West Valley Central School:

NYS Tax & Finance School District Code:

105 - Vac farmland Roll Sect. 1

74.43

Parcel Acreage: 0518

Account No.

Bank Code

CNTY 19,991,024 **Estimated State Aid:**

33.800

62.00

54.516

TOWN 144,476

PROPERTY TAXPAYER'S BILL OF RIGHTS

The Total Assessed Value of this property is:

The Uniform Percentage of Value used to establish assessments in your municipality was: The assessor estimates the Full Market Value of this property as of July 1, 2012 was:

If you feel your assessment is too high, you have the right to seek a reduction in the future. For further information, please talk to your assessor or go to www.cattco.org/real_property. Please note that the period for filing complaints on the above assessment has passed.

Value Tax Purpose Full Value Estimate Value Exemption Exemption Tax Purpose Full Value Estimate

PROPERTY TAXES Taxing Purpose	Total Tax Levy	% Change From <u>Prior Year</u>	Taxable Assessed Value or Units	Rates per \$1000 or per Unit	Tax Amount	
County Tax - 2014	1,022,579	5.0	33,800.00	13.406789	453.15	
Medicaid	600,078	-2.0	33,800.00	7.867488	265.92	
Town Tax - 2014	414,872	36.5	33,800.00	5.419489	183.18	
West Valley Fire TOTAL	167,093	0.0	33,800.00	2.094571	70.80	
If 65 or over, and this is your p	rimary residence, you may be					
eligible for a Sr. Citizen exemption. You must apply by 3/1.						
For more information, call your assessor at 716/942-6016						
Town Clerk/Tax Collector Offi	ce has been moved to the					

Property description(s): 63/64 05 06

Front of the building. Please use front door.

Penalty/Interest	Amount	Total Due
0.00	973.05	973.05
9.73	973.05	982.78
19.46	973.05	992.51
	0.00 9.73	0.00 973.05 9.73 973.05

TOTAL TAXES DUE

\$973.05

Apply For Third Party Notification By: 11/30/2014



CHECK BOX [] AND RETURN ENTIRE BILL FOR RECEIPT

Bill No. 000871 2014 TOWN & COUNTY TAXES 042200 19.004-1-8.1 RECEIVER'S STUB Ashford Town of: Pay By: 01/31/2014 **Bank Code** 0.00 973.05 973.05 School: West Valley Central 02/28/2014 9.73 973.05 982.78 Property Address: Us Rte 219 TOTAL TAXES DUE 973.05 03/31/2014 19.46 992.51 \$973.05

Miller Willard W 9729 Rte 219 West Valley, NY 14171



* For Fiscal Year 01/01/2014 to 12/31/2014

* Warrant Date 12/11/2013

Bill No. Sequence No.

000872

Page No.

753 1 of 1

MAKE CHECKS PAYABLE TO:

Patricia R Dashnaw, Tax Coll PO Box 306

West Valley, NY 14171

716-942-6016 ext 8

TO PAY IN PERSON

Ashford Community Center 9377 Route 240 West Valley Jan Tu/Th 8-5 W 5-7 Sat 9-11 Feb Tu 8-2 Th 12-5

Mar Tu 8-2 Th 12-5

Miller Willard W 9729 Rte 219 West Valley, NY 14171

SWIS S/B/L ADDRESS & LEGAL DESCRIPTION & CK DIGIT

19.004-1-21 042200 Address: 9729 Us Rte 219

Town of: Ashford

West Valley Central School:

NYS Tax & Finance School District Code:

71.900

62.00

115.968

240 - Rural res Roll Sect. 1

14.37

Parcel Acreage:

Account No. 0517

Bank Code

Estimated State Aid:

CNTY 19,991,024

TOWN 144,476

PROPERTY TAXPAYER'S BILL OF RIGHTS

The Total Assessed Value of this property is:

Town Clerk/Tax Collector Office has been moved to the

Front of the building. Please use front door.

The Uniform Percentage of Value used to establish assessments in your municipality was:

The assessor estimates the Full Market Value of this property as of July 1, 2012 was:

If you feel your assessment is too high, you have the right to seek a reduction in the future. For further information, please talk to your assessor or go to www.cattco.org/real_property. Please note that the period for filing complaints on the above assessment has passed.

Value Tax Purpose Full Value Estimate Value Exemption Exemption Tax Purpose Full Value Estimate

PROPERTY TAXES	<u>S</u>		% Change From	Taxable Assessed Value or Units	Rates per \$1000		
Taxing Purpose		Total Tax Levy	Prior Year	Tulius i Issessed Value of Claus	or per Unit	Tax Amount	
County Tax - 2014		1,022,579	5.0	71,900.00	13.406789	963.95	
Medicaid		600,078	-2.0	71,900.00	7.867488	565.67	
Town Tax - 2014		414,872	36.5	71,900.00	5.419489	389.66	
West Valley Fire	TOTAL	167,093	0.0	71,900.00	2.094571	150.60	
If 65 or over, and this is your primary residence, you may be							
eligible for a Sr. Citizen exemption. You must apply by 3/1.							
For more information, call your assessor at 716/942-6016							

Property description(s): 63 05 06

PENALTY SCH	EDULE <u>Penalty/Ir</u>	<u>iterest</u> <u>Amou</u>	i <u>nt</u> Tota	al Due
Due By: 01/31/20	014	.00 2,0	69.88 2,	,069.88
02/28/20	014 20	.70 2,0	69.88 2.	,090.58
03/31/20	014 41	.40 2,0	69.88 2.	,111.28

TOTAL TAXES DUE

\$2,069.88

Apply For Third Party Notification By: 11/30/2014

2,069.88

CHECK BOX [] AND RETURN ENTIRE BILL FOR RECEIPT

2014 TOWN & COUNTY TAXES RECEIVER'S STUB

Pay By: 01/31/2014 0.00 2,069.88 02/28/2014 20.70 2,069.88 03/31/2014 41.40

2,090.58 2,069.88 2,111.28 Bill No. 000872 042200 19.004-1-21

Bank Code

TOTAL TAXES DUE

\$2,069.88

Miller Willard W 9729 Rte 219 West Valley, NY 14171

Town of:

School:

Property Address:

Ashford

West Valley Central

9729 Us Rte 219



* For Fiscal Year 01/01/2014 to 12/31/2014

MAKE CHECKS PAYABLE TO:

Patricia R Dashnaw, Tax Coll

West Valley, NY 14171

716-942-6016 ext 8

PO Box 306

* Warrant Date 12/11/2013

Bill No. Sequence No.

000873

Page No.

754 1 of 1

SWIS S/B/L ADDRESS & LEGAL DESCRIPTION & CK DIGIT TO PAY IN PERSON

Ashford Community Center

9377 Route 240 West Valley Jan Tu/Th 8-5 W 5-7 Sat 9-11

Feb Tu 8-2 Th 12-5

Mar Tu 8-2 Th 12-5

Miner Rosemary & Milton 5067 Townline Rd Delevan, NY 14042

20.002-2-10 042200

Address: 5067 Lindsley Rd

Town of: Ashford

School: West Valley Central

NYS Tax & Finance School District Code:

610 - Education Roll Sect. 1

Parcel Acreage: 53.60 Account No. 0480

Bank Code

Estimated State Aid:

CNTY 19,991,024

TOWN 144,476

PROPERTY TAXPAYER'S BILL OF RIGHTS

The Total Assessed Value of this property is:

276,100 The Uniform Percentage of Value used to establish assessments in your municipality was: 62.00

The assessor estimates the Full Market Value of this property as of July 1, 2012 was: 445,323 If you feel your assessment is too high, you have the right to seek a reduction in the future. For further information, please talk to your assessor or go to www.cattco.org/real_property. Please note that the period for filing complaints

on the above assessment has passed.

Value Tax Purpose Full Value Estimate Value Exemption Exemption Tax Purpose Full Value Estimate Non-profit 276,100 CO/TOWN/SCH 445,323

PROPERTY TAXES <u>Taxing Purpose</u>		Total Tax Levy	% Change From <u>Prior Year</u>	Taxable Assessed Value or Units	Rates per \$1000 or per Unit	Tax Amount
County Tax - 2014		1,022,579	5.0	0.00	13.406789	0.00
Medicaid		600,078	-2.0	0.00	7.867488	0.00
Town Tax - 2014		414,872	36.5	0.00	5.419489	0.00
West Valley Fire	TOTAL	167,093	0.0	0.00	2.094571	0.00
If 65 or over, and this is your primary residence, you may be						
eligible for a Sr. Citizen exemption. You must apply by 3/1.						
For more information, call your assessor at 716/942-6016						

Property description(s): 35 06 06

PENALTY SCHEDULE Penalty/Interest

Front of the building. Please use front door.

Town Clerk/Tax Collector Office has been moved to the

Due By:

Amount

Total Due

TOTAL TAXES DUE

\$0.00

Apply For Third Party Notification By: 11/30/2014

CHECK BOX [] AND RETURN ENTIRE BILL FOR RECEIPT

2014 TOWN & COUNTY TAXES RECEIVER'S STUB

Ashford Town of:

School: West Valley Central Property Address: 5067 Lindsley Rd

Pay By:

042200

20.002-2-10

Bank Code

Bill No.

TOTAL TAXES DUE

\$0.00

000873

Miner Rosemary & Milton 5067 Townline Rd Delevan, NY 14042



* For Fiscal Year 01/01/2014 to 12/31/2014

* Warrant Date 12/11/2013

Bill No. Sequence No.

000874 755

Page No.

1 of 1

MAKE CHECKS PAYABLE TO:

Patricia R Dashnaw, Tax Coll

PO Box 306

West Valley, NY 14171 716-942-6016 ext 8

TO PAY IN PERSON

Ashford Community Center 9377 Route 240 West Valley Jan Tu/Th 8-5 W 5-7 Sat 9-11 Feb Tu 8-2 Th 12-5 Mar Tu 8-2 Th 12-5

Mitchell Darin R 5080 Gooseneck Rd Delevan, NY 14042

SWIS S/B/L ADDRESS & LEGAL DESCRIPTION & CK DIGIT

20.002-2-3.2 042200

Address: 5080 Gooseneck Rd

Town of: Ashford

West Valley Central School:

NYS Tax & Finance School District Code:

111.000

179.032

62.00

210 - 1 Family Res Roll Sect. 1

14.53

Parcel Acreage: Account No.

Bank Code

CNTY 19,991,024 **Estimated State Aid:**

TOWN 144,476

PROPERTY TAXPAYER'S BILL OF RIGHTS

The Total Assessed Value of this property is:

The Uniform Percentage of Value used to establish assessments in your municipality was:

The assessor estimates the Full Market Value of this property as of July 1, 2012 was:

If you feel your assessment is too high, you have the right to seek a reduction in the future. For further information, please talk to your assessor or go to www.cattco.org/real_property. Please note that the period for filing complaints

on the above assessment has passed.

Value Tax Purpose Full Value Estimate Value Exemption Exemption Tax Purpose Full Value Estimate

PROPERTY TAXES			% Change From	Taxable Assessed Value or Units	Rates per \$1000		
Taxing Purpose		Total Tax Levy	Prior Year		or per Unit	Tax Amount	
County Tax - 2014		1,022,579	5.0	111,000.00	13.406789	1,488.15	
Medicaid		600,078	-2.0	111,000.00	7.867488	873.29	
Town Tax - 2014		414,872	36.5	111,000.00	5.419489	601.56	
West Valley Fire	TOTAL	167,093	0.0	111,000.00	2.094571	232.50	
If 65 or over, and this is your primary residence, you may be							
eligible for a Sr. Citizen exemption. You must apply by 3/1.							

For more information, call your assessor at 716/942-6016 Town Clerk/Tax Collector Office has been moved to the Front of the building. Please use front door.

Property description(s): 36 06 06 97 B0R

PENALTY SCHEDULE	Penalty/Interest	<u>Amount</u>	Total Due	TOTAL TAYES DIE
Due By: 01/31/2014	0.00	3,195.50	3,195.50	TOTAL TAXES DUE
02/28/2014	31.96	3,195.50	3,227.46	
03/31/2014	63.91	3.195.50	3.259.41	

\$3,195.50

Apply For Third Party Notification By: 11/30/2014

CHECK BOX [] AND RETURN ENTIRE BILL FOR RECEIPT

Bill No. 000874 2014 TOWN & COUNTY TAXES 042200 20.002-2-3.2 RECEIVER'S STUB Ashford Town of: **Bank Code** Pay By: 01/31/2014 0.00 3.195.50 3.195.50 School: West Valley Central 02/28/2014 31.96 3,195.50 3,227.46 Property Address: 5080 Gooseneck Rd TOTAL TAXES DUE 03/31/2014 63.91 3,195.50 3,259.41 \$3,195.50

Mitchell Darin R 5080 Gooseneck Rd Delevan, NY 14042



* For Fiscal Year 01/01/2014 to 12/31/2014

* Warrant Date 12/11/2013

Bill No. Sequence No.

7.50

000875 756

Page No.

756 1 of 1

MAKE CHECKS PAYABLE TO:

Patricia R Dashnaw, Tax Coll PO Box 306

West Valley, NY 14171

716-942-6016 ext 8

TO PAY IN PERSON

Ashford Community Center 9377 Route 240 West Valley Jan Tu/Th 8-5 W 5-7 Sat 9-11

Feb Tu 8-2 Th 12-5 Mar Tu 8-2 Th 12-5

Mitchell Darin R 5080 Gooseneck Rd Delevan, NY 14042 SWIS S/B/L ADDRESS & LEGAL DESCRIPTION & CK DIGIT

042200 20.002-2-4.1 Address: Gooseneck Rd

Town of: Ashford

School: West Valley Central

NYS Tax & Finance School District Code:

11.100

62.00

17,903

314 - Rural vac<10 **Roll Sect.** 1

Parcel Acreage: Account No. 0140

Bank Code

Estimated State Aid:

CNTY 19,991,024

TOWN 144,476

PROPERTY TAXPAYER'S BILL OF RIGHTS

The Total Assessed Value of this property is:

The **Uniform Percentage of Value** used to establish assessments in your municipality was: The assessor estimates the **Full Market Value** of this property **as of July 1, 2012 was:**

If you feel your assessment is too high, you have the right to seek a reduction in the future. For further information, please talk to your assessor or go to www.cattco.org/real_property. Please note that the period for filing complaints

on the above assessment has passed.

<u>Exemption</u> <u>Value Tax Purpose</u> <u>Full Value Estimate</u> <u>Exemption</u> <u>Value Tax Purpose</u> <u>Full Value Estimate</u>

PROPERTY TAXES Taxing Purpose	Total Tax Levy	% Change From <u>Prior Year</u>	Taxable Assessed Value or Units	Rates per \$1000 or per Unit	Tax Amount
County Tax - 2014	1,022,579	5.0	11,100.00	13.406789	148.82
Medicaid	600,078	-2.0	11,100.00	7.867488	87.33
Town Tax - 2014	414,872	36.5	11,100.00	5.419489	60.16
West Valley Fire TOTAL	167,093	0.0	11,100.00	2.094571	23.25
If 65 or over, and this is your primar	y residence, you may be				
eligible for a Sr. Citizen exemption.	You must apply by 3/1.				

Property description(s): 36 06 06 BOA 1996

For more information, call your assessor at 716/942-6016 Town Clerk/Tax Collector Office has been moved to the

Front of the building. Please use front door.

PENALTY SCHEDULE	Penaity/Interest	<u>Amount</u>	Total Due
Due By: 01/31/2014	0.00	319.56	319.56
02/28/2014	3.20	319.56	322.76
03/31/2014	6.39	319.56	325.95

TOTAL TAXES DUE

\$319.56

Apply For Third Party Notification By: 11/30/2014

Taxes paid by _____CA CH

CHECK BOX [] AND RETURN ENTIRE BILL FOR RECEIPT

Bill No. 2014 TOWN & COUNTY TAXES 000875 042200 20.002-2-4.1 RECEIVER'S STUB Ashford Town of: Pay By: 01/31/2014 **Bank Code** 0.00 319.56 319.56 School: West Valley Central 02/28/2014 3.20 319.56 322.76 Property Address: Gooseneck Rd TOTAL TAXES DUE 03/31/2014 319.56 325.95 6.39 \$319.56

Mitchell Darin R 5080 Gooseneck Rd Delevan, NY 14042



* For Fiscal Year 01/01/2014 to 12/31/2014

* Warrant Date 12/11/2013

Bill No. Sequence No.

000876

757

Page No. 1 of 1

MAKE CHECKS PAYABLE TO:

Patricia R Dashnaw, Tax Coll PO Box 306

West Valley, NY 14171

716-942-6016 ext 8

TO PAY IN PERSON

Ashford Community Center 9377 Route 240 West Valley Jan Tu/Th 8-5 W 5-7 Sat 9-11 Feb Tu 8-2 Th 12-5

Mar Tu 8-2 Th 12-5

Mitchell Denise 8109 Dennis Rd Angola, NY 14006

SWIS S/B/L ADDRESS & LEGAL DESCRIPTION & CK DIGIT

20.001-1-3.4 042200

Address: Heinz Rd & Co Rd 32 Rds

Town of: Ashford

West Valley Central School:

NYS Tax & Finance School District Code:

49,400

62.00

79,677

210 - 1 Family Res Roll Sect. 1 4.00

Parcel Acreage: Account No.

Bank Code

Estimated State Aid:

CNTY 19,991,024

TOWN 144,476

PROPERTY TAXPAYER'S BILL OF RIGHTS

The Total Assessed Value of this property is:

The Uniform Percentage of Value used to establish assessments in your municipality was:

The assessor estimates the Full Market Value of this property as of July 1, 2012 was:

If you feel your assessment is too high, you have the right to seek a reduction in the future. For further information, please talk to your assessor or go to www.cattco.org/real_property. Please note that the period for filing complaints on the above assessment has passed.

Value Tax Purpose Full Value Estimate Exemption

Value Exemption Tax Purpose Full Value Estimate

PROPERTY TAXES <u>Taxing Purpose</u>		Total Tax Levy	% Change From <u>Prior Year</u>	Taxable Assessed Value or Units	Rates per \$1000 or per Unit	Tax Amount
County Tax - 2014		1,022,579	5.0	49,400.00	13.406789	662.30
Medicaid		600,078	-2.0	49,400.00	7.867488	388.65
Town Tax - 2014		414,872	36.5	49,400.00	5.419489	267.72
School Relevy						2,092.73
West Valley Fire	TOTAL	167,093	0.0	49,400.00	2.094571	103.47
If 65 or over, and this is	your primar	y residence, you may be				
11 11 1 0 0 01.1		37 . 1 1 0/1				

eligible for a Sr. Citizen exemption. You must apply by 3/1. For more information, call your assessor at 716/942-6016 Town Clerk/Tax Collector Office has been moved to the Front of the building. Please use front door.

Property description(s): 50 06 06

PENALTY SCHEDULE	Penalty/Interest	Amount	Total Due	TOTA
Due By: 01/31/2014	0.00	3,514.87	3,514.87	TOTA
02/28/2014	35.15	3,514.87	3,550.02	
03/31/2014	70.30	3,514.87	3,585,17	

AL TAXES DUE

\$3,514.87

Apply For Third Party Notification By: 11/30/2014

Ashford

West Valley Central

Heinz Rd & Co Rd 32 Rds

CHECK BOX [] AND RETURN ENTIRE BILL FOR RECEIPT

2014 TOWN & COUNTY TAXES RECEIVER'S STUB

Pay By: 01/31/2014 0.00 3.514.87 3.514.87 02/28/2014 35.15 3,514.87

3,550.02 03/31/2014 70.30 3,514.87 3,585.17

TOTAL TAXES DUE \$3,514.87

042200 20.001-1-3.4

000876

Bill No.

Bank Code

Mitchell Denise 8109 Dennis Rd Angola, NY 14006

Town of:

School:

Property Address:



* For Fiscal Year 01/01/2014 to 12/31/2014

* Warrant Date 12/11/2013

Bill No. Sequence No.

1.13

000877

Page No.

758 1 of 1

MAKE CHECKS PAYABLE TO:

Patricia R Dashnaw, Tax Coll PO Box 306

West Valley, NY 14171

716-942-6016 ext 8

TO PAY IN PERSON

Ashford Community Center 9377 Route 240 West Valley Jan Tu/Th 8-5 W 5-7 Sat 9-11

Feb Tu 8-2 Th 12-5 Mar Tu 8-2 Th 12-5

Mizell David E Mizell Kimberly A 9265 Nys Rte 240 West Valley, NY 14171

SWIS S/B/L ADDRESS & LEGAL DESCRIPTION & CK DIGIT

042200 29.011-2-29

Address: 9265 Nys Rte 240

Town of: Ashford

School: West Valley Central

NYS Tax & Finance School District Code:

37,800

62.00

60.968

210 - 1 Family Res Roll Sect. 1

Parcel Acreage: Account No.

Estimated State Aid:

Bank Code

CNTY 19,991,024

TOWN 144,476

PROPERTY TAXPAYER'S BILL OF RIGHTS

The Total Assessed Value of this property is:

The Uniform Percentage of Value used to establish assessments in your municipality was:

The assessor estimates the Full Market Value of this property as of July 1, 2012 was:

If you feel your assessment is too high, you have the right to seek a reduction in the future. For further information, please talk to your assessor or go to www.cattco.org/real_property. Please note that the period for filing complaints

on the above assessment has passed.

For more information, call your assessor at 716/942-6016 Town Clerk/Tax Collector Office has been moved to the

Exemption	<u>Value</u> <u>Tax Purpose</u>	Full Value Estimate	<u>Exemption</u>	<u>Value</u> <u>Tax Purpose</u>	Full Value Estimate
Cw_15_vet/	5,670 COUNTY/TOW	N 9,145	Cw_disbld_	15,120 COUNTY/TO	WN 24,387

PROPERTY TAXES Taxing Purpose	<u> </u>	Total Tax Levy	% Change From <u>Prior Year</u>	Taxable Assessed Value or Units	Rates per \$1000 or per Unit	Tax Amount
County Tax - 2014		1,022,579	5.0	17,010.00	13.406789	228.05
Medicaid		600,078	-2.0	17,010.00	7.867488	133.83
Town Tax - 2014		414,872	36.5	17,010.00	5.419489	92.19
School Relevy						814.41
West Valley Fire	TOTAL	167,093	0.0	37,800.00	2.094571	79.17
West Valley Light	TOTAL	9,239	0.0	37,800.00	.743235	28.09
If 65 or over, and this	is your prima	ry residence, you may be				
eligible for a Sr. Citize	en exemption.	You must apply by 3/1.				

Property description(s): 14 05 06

Front of the building. Please use front door.

PENALTY SCHEDULE	Penalty/Interest	Amount	Total Due
Due By: 01/31/2014	0.00	1,375.74	1,375.74
02/28/2014	13.76	1,375.74	1,389.50
03/31/2014	27.51	1,375.74	1,403.25

TOTAL TAXES DUE

\$1,375.74

Apply For Third Party Notification By: 11/30/2014

CHECK BOX [] AND RETURN ENTIRE BILL FOR RECEIPT

Bill No. 000877 2014 TOWN & COUNTY TAXES 042200 RECEIVER'S STUB 29.011-2-29 Ashford Town of: Pay By: 01/31/2014 **Bank Code** 0.00 1,375.74 1,375.74 School: West Valley Central 02/28/2014 13.76 1,375.74 1,389.50 Property Address: 9265 Nys Rte 240 TOTAL TAXES DUE 03/31/2014 27.51 1,375.74 1,403.25 \$1,375.74

Mizell David E Mizell Kimberly A 9265 Nys Rte 240 West Valley, NY 14171



* For Fiscal Year 01/01/2014 to 12/31/2014

* Warrant Date 12/11/2013

Bill No. Sequence No.

000878 759

Page No.

1 of 1

MAKE CHECKS PAYABLE TO:

Patricia R Dashnaw, Tax Coll

West Valley, NY 14171

716-942-6016 ext 8

PO Box 306

TO PAY IN PERSON

Ashford Community Center 9377 Route 240 West Valley Jan Tu/Th 8-5 W 5-7 Sat 9-11

Feb Tu 8-2 Th 12-5

Mar Tu 8-2 Th 12-5

Moffatt Lee

13650 N Frontage Rd 113

Yuma, AZ 85367

SWIS S/B/L ADDRESS & LEGAL DESCRIPTION & CK DIGIT

10.004-1-16.2 042200

Address: 10493 Rock Springs Rd

Town of: Ashford

Griffith Institute School:

NYS Tax & Finance School District Code:

46,500

62.00

75,000

210 - 1 Family Res Roll Sect. 1

Parcel Acreage:

Account No.

Bank Code

CNTY 19,991,024 **Estimated State Aid:**

3.35

TOWN 144,476

PROPERTY TAXPAYER'S BILL OF RIGHTS

The Total Assessed Value of this property is:

The Uniform Percentage of Value used to establish assessments in your municipality was:

The assessor estimates the Full Market Value of this property as of July 1, 2012 was:

If you feel your assessment is too high, you have the right to seek a reduction in the future. For further information, please talk to your assessor or go to www.cattco.org/real_property. Please note that the period for filing complaints

on the above assessment has passed.

Value Tax Purpose Full Value Estimate Value Exemption Exemption Tax Purpose Full Value Estimate

PROPERTY TAXES <u>Taxing Purpose</u>	Total Tax Levy	% Change From <u>Prior Year</u>	Taxable Assessed Value or Units	Rates per \$1000 or per Unit	Tax Amount
County Tax - 2014	1,022,579	5.0	46,500.00	13.406789	623.42
Medicaid	600,078	-2.0	46,500.00	7.867488	365.84
Town Tax - 2014	414,872	36.5	46,500.00	5.419489	252.01
West Valley Fire TOTAL	167,093	0.0	46,500.00	2.094571	97.40
If 65 or over, and this is your prim	ary residence, you may be				
eligible for a Sr. Citizen exemption	1. You must apply by 3/1.				

For more information, call your assessor at 716/942-6016 Town Clerk/Tax Collector Office has been moved to the Front of the building. Please use front door.

Property description(s): 68 -06 -06 PENALTY SCHEDIILE

TENALI I SCHEDULE	1 charty/interest	Amount	Total Due
Due By: 01/31/2014	0.00	1,338.67	1,338.67
02/28/2014	13.39	1,338.67	1,352.06
03/31/2014	26.77	1,338.67	1,365.44

TOTAL TAXES DUE

\$1,338.67

Apply For Third Party Notification By: 11/30/2014

CHECK BOX [] AND RETURN ENTIRE BILL FOR RECEIPT

2014 TOWN & COUNTY TAXES RECEIVER'S STUB

Pay By: 01/31/2014 0.00 1.338.67 1,338.67 02/28/2014 13.39 1,338.67 03/31/2014 26.77 1,338.67

1,352.06 1,365.44 Bill No. 000878 042200 10.004-1-16.2

Bank Code

TOTAL TAXES DUE \$1,338.67

Property Address: Moffatt Lee

Town of:

School:

13650 N Frontage Rd 113 Yuma, AZ 85367

Ashford

Griffith Institute

10493 Rock Springs Rd



The Uniform Percentage of Value used to establish assessments in your municipality was:

The assessor estimates the Full Market Value of this property as of July 1, 2012 was:

* For Fiscal Year 01/01/2014 to 12/31/2014

Morga Michael

PROPERTY TAXPAYER'S BILL OF RIGHTS

The Total Assessed Value of this property is:

120 Johnson Park Rear Buffalo, NY 14201

MAKE CHECKS PAYABLE TO:

Patricia R Dashnaw, Tax Coll

West Valley, NY 14171

716-942-6016 ext 8

PO Box 306

* Warrant Date 12/11/2013

TO PAY IN PERSON

Ashford Community Center

9377 Route 240 West Valley

Feb Tu 8-2 Th 12-5

Mar Tu 8-2 Th 12-5

Jan Tu/Th 8-5 W 5-7 Sat 9-11

Bill No. Sequence No.

000879 760

Page No.

1 of 1

SWIS S/B/L ADDRESS & LEGAL DESCRIPTION & CK DIGIT

11.002-2-18 042200 Address: Folts Rd

Town of: Ashford West Valley Central School:

NYS Tax & Finance School District Code:

321 - Abandoned ag Roll Sect. 1

Parcel Acreage:

Account No.

Bank Code

CNTY 19,991,024 **Estimated State Aid:**

44.66

TOWN 144,476

17.500

62.00 28,226

If you feel your assessment is too high, you have the right to seek a reduction in the future. For further information, please talk to your assessor or go to www.cattco.org/real_property. Please note that the period for filing complaints

on the above assessment has passed.

Value Tax Purpose Full Value Estimate Value Exemption Exemption Tax Purpose Full Value Estimate

PROPERTY TAXES Taxing Purpose	Total Tax Levy	% Change From <u>Prior Year</u>	Taxable Assessed Value or Units	Rates per \$1000 or per Unit	Tax Amount
County Tax - 2014	1,022,579	5.0	17,500.00	13.406789	234.62
Medicaid	600,078	-2.0	17,500.00	7.867488	137.68
Town Tax - 2014	414,872	36.5	17,500.00	5.419489	94.84
School Relevy					741.35
West Valley Fire TOTAL	167,093	0.0	17,500.00	2.094571	36.65
If 65 or over, and this is your primary	residence, you may be				
eligible for a Sr. Citizen exemption.	You must apply by 3/1.				
For more information, call your assess	sor at 716/942-6016				
Town Clerk/Tax Collector Office has	been moved to the				

Property description(s): 39 06 06 NRF

Front of the building. Please use front door.

Penaity/Interest	Amount	<u> 1 otai Due</u>
0.00	1,245.14	1,245.14
12.45	1,245.14	1,257.59
24.90	1,245.14	1,270.04
	0.00 12.45	0.00 1,245.14 12.45 1,245.14

TOTAL TAXES DUE \$1,245.14

Apply For Third Party Notification By: 11/30/2014

CHECK BOX [] AND RETURN ENTIRE BILL FOR RECEIPT

Bill No. 2014 TOWN & COUNTY TAXES 000879 042200 RECEIVER'S STUB 11.002-2-18 Ashford Town of: Pay By: 01/31/2014 **Bank Code** 0.00 1.245.14 1,245.14 School: West Valley Central 02/28/2014 12.45 1,245.14 1,257.59 Property Address: Folts Rd TOTAL TAXES DUE 03/31/2014 24.90 1,245.14 1,270.04 \$1,245.14

Morga Michael 120 Johnson Park Rear Buffalo, NY 14201



* For Fiscal Year 01/01/2014 to 12/31/2014

* Warrant Date 12/11/2013

Bill No. Sequence No.

000880 761

Page No.

1 of 1

MAKE CHECKS PAYABLE TO:

Patricia R Dashnaw, Tax Coll PO Box 306

West Valley, NY 14171

716-942-6016 ext 8

TO PAY IN PERSON

Ashford Community Center 9377 Route 240 West Valley Jan Tu/Th 8-5 W 5-7 Sat 9-11 Feb Tu 8-2 Th 12-5 Mar Tu 8-2 Th 12-5

Morkos Nora 56 Willow Ave Somerset, NJ 08873

SWIS S/B/L ADDRESS & LEGAL DESCRIPTION & CK DIGIT

042200 20.004-1-39 Address: Felton Hill Rd Town of: Ashford

West Valley Central School:

NYS Tax & Finance School District Code:

4,400

62.00

7.097

314 - Rural vac<10 Roll Sect. 1 **Parcel Dimensions:** 200.00 X 270.00

Account No.

Bank Code

Estimated State Aid:

CNTY 19,991,024

TOWN 144,476

PROPERTY TAXPAYER'S BILL OF RIGHTS

The Total Assessed Value of this property is:

The Uniform Percentage of Value used to establish assessments in your municipality was: The assessor estimates the Full Market Value of this property as of July 1, 2012 was:

If you feel your assessment is too high, you have the right to seek a reduction in the future. For further information, please talk to your assessor or go to www.cattco.org/real_property. Please note that the period for filing complaints on the above assessment has passed.

Exemption	<u>Value</u>	Tax Purpose	Full Value Estimate	Exemption	Value	Tax Purpose	Full Value Estimate
------------------	--------------	-------------	---------------------	------------------	-------	-------------	---------------------

PROPERTY TAXES		% Change From	Taxable Assessed Value or Units	Rates per \$1000	
Taxing Purpose	Total Tax Levy	Prior Year		or per Unit	Tax Amount
County Tax - 2014	1,022,579	5.0	4,400.00	13.406789	58.99
Medicaid	600,078	-2.0	4,400.00	7.867488	34.62
Town Tax - 2014	414,872	36.5	4,400.00	5.419489	23.85
School Relevy					186.39
West Valley Fire TOTAL	167,093	0.0	4,400.00	2.094571	9.22
If 65 or over, and this is your prima	ary residence, you may be				
eligible for a Sr. Citizen exemption	You must apply by 3/1.				

For more information, call your assessor at 716/942-6016 Town Clerk/Tax Collector Office has been moved to the

Front of the building. Please use front door.

Taxes from one or more prior levies remain due and owing as of 12/10/12. For payment information contact the County Treasurers Office at 716/701-3296 or 716/938-2290.

Property description(s): 15 05 06

PENALTY SCHEDULE	Penalty/Interest	Amount	Total Due	TOTAL TAVECDIE
Due By: 01/31/2014	0.00	313.07	313.07	TOTAL TAXES DUE
02/28/2014	3.13	313.07	316.20	
03/31/2014	6.26	313.07	319.33	

\$313.07

Apply For Third Party Notification By: 11/30/2014



CHECK BOX [] AND RETURN ENTIRE BILL FOR RECEIPT

		2014 TOWN &	COUNTY TA	XES		Bill No. 000880
Town of:	Ashford	RECEIVER'	S STUB			042200 20.004-1-39
School:	West Valley Central	Pay By: 01/31/2014	0.00	313.07	313.07	Bank Code
Property Address:	Felton Hill Rd	02/28/2014	3.13	313.07	316.20	TOTAL TAXES DUE
1 2	TORON TIM INC	03/31/2014	6.26	313.07	319.33	\$313.07
Morkos Nora						** Prior Taxes Due **

56 Willow Ave Somerset, NJ 08873



* For Fiscal Year 01/01/2014 to 12/31/2014

* Warrant Date 12/11/2013

Bill No. Sequence No.

000881 762

Page No.

1 of 1

MAKE CHECKS PAYABLE TO:

Patricia R Dashnaw, Tax Coll PO Box 306

West Valley, NY 14171

716-942-6016 ext 8

TO PAY IN PERSON

Ashford Community Center 9377 Route 240 West Valley Jan Tu/Th 8-5 W 5-7 Sat 9-11

Feb Tu 8-2 Th 12-5 Mar Tu 8-2 Th 12-5

Morrow Morrow Norman 6415 Cole Rd

Orchard Park, NY 14127

SWIS S/B/L ADDRESS & LEGAL DESCRIPTION & CK DIGIT

28.004-2-11 042200 Address: Us Rte 219 Town of: Ashford

West Valley Central School:

NYS Tax & Finance School District Code:

314 - Rural vac<10 Roll Sect. 1 Parcel Acreage: 9.74

10,500

62.00

16.935

Account No.

Bank Code

Estimated State Aid:

CNTY 19,991,024

TOWN 144,476

PROPERTY TAXPAYER'S BILL OF RIGHTS

The Total Assessed Value of this property is:

The Uniform Percentage of Value used to establish assessments in your municipality was: The assessor estimates the Full Market Value of this property as of July 1, 2012 was:

If you feel your assessment is too high, you have the right to seek a reduction in the future. For further information, please talk to your assessor or go to www.cattco.org/real_property. Please note that the period for filing complaints

on the above assessment has passed.

Value Tax Purpose Full Value Estimate Value Exemption Exemption Tax Purpose Full Value Estimate

PROPERTY TAXE	<u>S</u>		% Change From	Taxable Assessed Value or Units	Rates per \$1000		
Taxing Purpose		Total Tax Levy	Prior Year		or per Unit	Tax Amount	
County Tax - 2014		1,022,579	5.0	10,500.00	13.406789	140.77	
Medicaid		600,078	-2.0	10,500.00	7.867488	82.61	
Town Tax - 2014		414,872	36.5	10,500.00	5.419489	56.90	
West Valley Fire	TOTAL	167,093	0.0	10,500.00	2.094571	21.99	
If 65 or over, and this is your primary residence, you may be							
eligible for a Sr. Citiz	eligible for a Sr. Citizen exemption. You must apply by 3/1.						

Property description(s): 44/45 05 06

For more information, call your assessor at 716/942-6016 Town Clerk/Tax Collector Office has been moved to the

Front of the building. Please use front door.

renaity/interest	Amount	1 otal Due
0.00	302.27	302.27
3.02	302.27	305.29
6.05	302.27	308.32
	0.00 3.02	0.00 302.27 3.02 302.27

TOTAL TAXES DUE

\$302.27

Apply For Third Party Notification By: 11/30/2014

CHECK BOX [] AND RETURN ENTIRE BILL FOR RECEIPT

Bill No. 000881 2014 TOWN & COUNTY TAXES 042200 RECEIVER'S STUB 28.004-2-11 Town of: Ashford Pay By: 01/31/2014 **Bank Code** 0.00 302.27 302.27 School: West Valley Central 02/28/2014 3.02 302.27 305.29 Property Address: Us Rte 219 TOTAL TAXES DUE 03/31/2014 308.32 6.05 302.27 \$302.27

Morrow Morrow Norman 6415 Cole Rd Orchard Park, NY 14127



* For Fiscal Year 01/01/2014 to 12/31/2014

* Warrant Date 12/11/2013

Bill No. Sequence No.

4.10

000882

Page No.

763 1 of 1

MAKE CHECKS PAYABLE TO:

Patricia R Dashnaw, Tax Coll PO Box 306

West Valley, NY 14171

716-942-6016 ext 8

TO PAY IN PERSON

Ashford Community Center 9377 Route 240 West Valley Jan Tu/Th 8-5 W 5-7 Sat 9-11

Feb Tu 8-2 Th 12-5 Mar Tu 8-2 Th 12-5

Morse Warren L Morse Janice M 10323 NYS Rte 240 West Valley, NY 14171 SWIS S/B/L ADDRESS & LEGAL DESCRIPTION & CK DIGIT

20.001-1-3.10 042200

Address: 10323 Nys Rte 240

Town of: Ashford

School: West Valley Central

NYS Tax & Finance School District Code:

65,800

62.00

106,129

210 - 1 Family Res Roll Sect. 1

Parcel Acreage:

Account No.

Estimated State Aid:

Bank Code

CNTY 19,991,024

TOWN 144,476

PROPERTY TAXPAYER'S BILL OF RIGHTS

The Total Assessed Value of this property is:

The Uniform Percentage of Value used to establish assessments in your municipality was:

The assessor estimates the Full Market Value of this property as of July 1, 2012 was:

If you feel your assessment is too high, you have the right to seek a reduction in the future. For further information, please talk to your assessor or go to www.cattco.org/real_property. Please note that the period for filing complaints

on the above assessment has passed.

Value Tax Purpose Full Value Estimate Value Exemption Exemption Tax Purpose Full Value Estimate

PROPERTY TAXES Taxing Purpose	<u>S</u>	Total Tax Levy	% Change From <u>Prior Year</u>	Taxable Assessed Value or Units	Rates per \$1000 or per Unit	Tax Amount
County Tax - 2014		1,022,579	5.0	65,800.00	13.406789	882.17
Medicaid		600,078	-2.0	65,800.00	7.867488	517.68
Town Tax - 2014		414,872	36.5	65,800.00	5.419489	356.60
West Valley Fire	TOTAL	167,093	0.0	65,800.00	2.094571	137.82
If 65 or over, and this is your primary residence, you may be						

eligible for a Sr. Citizen exemption. You must apply by 3/1. For more information, call your assessor at 716/942-6016 Town Clerk/Tax Collector Office has been moved to the Front of the building. Please use front door.

Property description(s): 50-06-06

PENALTY SCHEDULE	Penalty/Interest	Amount	Total Due	TOTAL TAVECDIE
Due By: 01/31/2014	0.00	1,894.27	1,894.27	TOTAL TAXES DUE
02/28/2014	18.94	1,894.27	1,913.21	
03/31/2014	37.89	1,894.27	1,932.16	

\$1,894.27

000882

Apply For Third Party Notification By: 11/30/2014

CHECK BOX [] AND RETURN ENTIRE BILL FOR RECEIPT

2014 TOWN & COUNTY TAXES RECEIVER'S STUB

Pay By: 01/31/2014 0.00 1.894.27 1.894.27 02/28/2014 18.94 1,894.27 1,913.21 03/31/2014 37.89 1,894.27 1,932.16

TOTAL TAXES DUE \$1,894.27

042200 20.001-1-3.10

Bill No.

Bank Code

Morse Warren L Morse Janice M 10323 NYS Rte 240 West Valley, NY 14171

Town of:

School:

Property Address:

Ashford

West Valley Central

10323 Nys Rte 240



* For Fiscal Year 01/01/2014 to 12/31/2014

* Warrant Date 12/11/2013

Bill No. Sequence No.

000885 764

1 of 1

Page No.

MAKE CHECKS PAYABLE TO:

Patricia R Dashnaw, Tax Coll PO Box 306

West Valley, NY 14171

716-942-6016 ext 8

TO PAY IN PERSON

Ashford Community Center 9377 Route 240 West Valley Jan Tu/Th 8-5 W 5-7 Sat 9-11 Feb Tu 8-2 Th 12-5 Mar Tu 8-2 Th 12-5

Moustapha Ali E Moustapha Kathleen A 10498 Beech Tree Rd West Valley, NY 14171

SWIS S/B/L ADDRESS & LEGAL DESCRIPTION & CK DIGIT

11.004-2-20.2 042200 Address: Beech Tree Rd Town of: Ashford

West Valley Central School:

NYS Tax & Finance School District Code:

314 - Rural vac<10 Roll Sect. 1

4,900

62.00

7,903

Parcel Acreage: 4.00

Account No.

Bank Code

Estimated State Aid:

CNTY 19,991,024

TOWN 144,476

PROPERTY TAXPAYER'S BILL OF RIGHTS

The Total Assessed Value of this property is:

The Uniform Percentage of Value used to establish assessments in your municipality was: The assessor estimates the Full Market Value of this property as of July 1, 2012 was:

If you feel your assessment is too high, you have the right to seek a reduction in the future. For further information, please talk to your assessor or go to www.cattco.org/real_property. Please note that the period for filing complaints on the above assessment has passed.

Value Tax Purpose Full Value Estimate Value Exemption Exemption Tax Purpose Full Value Estimate

PROPERTY TAXES <u>Taxing Purpose</u>	Total Tax Levy	% Change From <u>Prior Year</u>	Taxable Assessed Value or Units	Rates per \$1000 or per Unit	Tax Amount
County Tax - 2014	1,022,579	5.0	4,900.00	13.406789	65.69
Medicaid	600,078	-2.0	4,900.00	7.867488	38.55
Town Tax - 2014	414,872	36.5	4,900.00	5.419489	26.56
School Relevy					207.58
West Valley Fire TOTAL	167,093	0.0	4,900.00	2.094571	10.26
If 65 or over, and this is your pri	mary residence, you may be				

eligible for a Sr. Citizen exemption. You must apply by 3/1. For more information, call your assessor at 716/942-6016 Town Clerk/Tax Collector Office has been moved to the

Front of the building. Please use front door.

Taxes from one or more prior levies remain due and owing as of 12/10/12. For payment information contact the County Treasurers Office at 716/701-3296 or 716/938-2290.

Property description(s): 44 06 06

PENALTY SCHEDULE	Penaity/Interest	<u>Amount</u>	Total Due
Due By: 01/31/2014	0.00	348.64	348.64
02/28/2014	3.49	348.64	352.13
03/31/2014	6.97	348.64	355.61

TOTAL TAXES DUE

\$348.64

Apply For Third Party Notification By: 11/30/2014

CHECK BOX [] AND RETURN ENTIRE BILL FOR RECEIPT

2014 TOWN & COUNTY TAXES RECEIVER'S STUB Ashford Town of: Pay By: 01/31/2014 0.00 348.64 348.64 School: West Valley Central 02/28/2014 3.49 348.64 352.13 Property Address: Beech Tree Rd 03/31/2014 6.97 348.64 355.61

Moustapha Ali E Moustapha Kathleen A 10498 Beech Tree Rd West Valley, NY 14171

Bill No. 000885 042200 11.004-2-20.2

Bank Code

TOTAL TAXES DUE \$348.64

** Prior Taxes Due **

* For Fiscal Year 01/01/2014 to 12/31/2014

* Warrant Date 12/11/2013

Bill No. Sequence No.

1.69

000886 765

Page No.

1 of 1

MAKE CHECKS PAYABLE TO:

Patricia R Dashnaw, Tax Coll

West Valley, NY 14171

716-942-6016 ext 8

PO Box 306

TO PAY IN PERSON

Ashford Community Center 9377 Route 240 West Valley Jan Tu/Th 8-5 W 5-7 Sat 9-11

Feb Tu 8-2 Th 12-5

Mar Tu 8-2 Th 12-5

Moxham Robert F Sr 8974 Rte 240

West Valley, NY 14171

SWIS S/B/L ADDRESS & LEGAL DESCRIPTION & CK DIGIT

29.004-1-2 042200

Address: 8974 Nys Rte 240

Town of: Ashford

School: West Valley Central

NYS Tax & Finance School District Code:

210 - 1 Family Res Roll Sect. 1

Parcel Acreage: Account No.

Bank Code

CNTY 19,991,024 **Estimated State Aid:**

64,600

62.00

104,194

TOWN 144,476

PROPERTY TAXPAYER'S BILL OF RIGHTS

The Total Assessed Value of this property is:

Town Clerk/Tax Collector Office has been moved to the

Front of the building. Please use front door.

The Uniform Percentage of Value used to establish assessments in your municipality was:

The assessor estimates the Full Market Value of this property as of July 1, 2012 was: If you feel your assessment is too high, you have the right to seek a reduction in the future. For further information,

please talk to your assessor or go to www.cattco.org/real_property. Please note that the period for filing complaints on the above assessment has passed.

Value Tax Purpose Full Value Estimate Value Tax Purpose Exemption Exemption Full Value Estimate Aged C/t/s 32,300 COUNTY 52,097 Aged C/t/s 32.300 TOWN 52,097

PROPERTY TAXES		% Change From	Taxable Assessed Value or Units	Rates per \$1000	
Taxing Purpose	Total Tax Levy	Prior Year	14.14.0 12.55.55.0 V 4.14.0 02 01.14.5	or per Unit	Tax Amount
County Tax - 2014	1,022,579	5.0	32,300.00	13.406789	433.04
Medicaid	600,078	-2.0	32,300.00	7.867488	254.12
Town Tax - 2014	414,872	36.5	32,300.00	5.419489	175.05
West Valley Fire TO	TAL 167,093	0.0	64,600.00	2.094571	135.31
If 65 or over, and this is you	ur primary residence, you may be				
eligible for a Sr. Citizen exemption. You must apply by 3/1.					
For more information, call	your assessor at 716/942-6016				

Property description(s): 12 05 06

Penalty/Interest	Amount	<u> 1 otal Due</u>
0.00	997.52	997.52
9.98	997.52	1,007.50
19.95	997.52	1,017.47
	0.00 9.98	0.00 997.52 9.98 997.52

TOTAL TAXES DUE

\$997.52

Apply For Third Party Notification By: 11/30/2014

CHECK BOX [] AND RETURN ENTIRE BILL FOR RECEIPT

Bill No. 2014 TOWN & COUNTY TAXES 000886 042200 RECEIVER'S STUB 29.004-1-2 Ashford Town of: Pay By: 01/31/2014 **Bank Code** 0.00 997.52 997.52 School: West Valley Central 02/28/2014 9.98 997.52 1,007.50 Property Address: 8974 Nys Rte 240 TOTAL TAXES DUE 997.52 03/31/2014 19.95 1,017.47 \$997.52

Moxham Robert F Sr 8974 Rte 240 West Valley, NY 14171



* For Fiscal Year 01/01/2014 to 12/31/2014

* Warrant Date 12/11/2013

Bill No. Sequence No.

000887

Page No.

766 1 of 1

MAKE CHECKS PAYABLE TO:

Patricia R Dashnaw, Tax Coll PO Box 306

West Valley, NY 14171

716-942-6016 ext 8

TO PAY IN PERSON

Ashford Community Center 9377 Route 240 West Valley Jan Tu/Th 8-5 W 5-7 Sat 9-11

Feb Tu 8-2 Th 12-5 Mar Tu 8-2 Th 12-5

Moyer Philip C Moyer Diane M PO Box 424 Salamanca, NY 14779 SWIS S/B/L ADDRESS & LEGAL DESCRIPTION & CK DIGIT

20.003-1-2.1 042200 Address: Thornwood Dr

Town of: Ashford

West Valley Central School:

NYS Tax & Finance School District Code:

9,400

62.00

15,161

105 - Vac farmland Roll Sect. 1

27.10

Parcel Acreage: Account No. 0515

Bank Code

Estimated State Aid:

CNTY 19,991,024

TOWN 144,476

PROPERTY TAXPAYER'S BILL OF RIGHTS

The Total Assessed Value of this property is:

The Uniform Percentage of Value used to establish assessments in your municipality was: The assessor estimates the Full Market Value of this property as of July 1, 2012 was:

If you feel your assessment is too high, you have the right to seek a reduction in the future. For further information, please talk to your assessor or go to www.cattco.org/real_property. Please note that the period for filing complaints on the above assessment has passed.

Value Tax Purpose Full Value Estimate Value Exemption Exemption Tax Purpose Full Value Estimate

PROPERTY TAXES <u>Taxing Purpose</u>	<u>S</u>	Total Tax Levy	% Change From <u>Prior Year</u>	Taxable Assessed Value or Units	Rates per \$1000 or per Unit	Tax Amount
County Tax - 2014		1,022,579	5.0	9,400.00	13.406789	126.02
Medicaid		600,078	-2.0	9,400.00	7.867488	73.95
Town Tax - 2014		414,872	36.5	9,400.00	5.419489	50.94
West Valley Fire	TOTAL	167,093	0.0	9,400.00	2.094571	19.69
If 65 or over, and this is your primary residence, you may be						
eligible for a Sr. Citizen exemption. You must apply by 3/1.						
For more information	, call your as	sessor at 716/942-6016				

Property description(s): 32/55 05/06 06

Front of the building. Please use front door.

Town Clerk/Tax Collector Office has been moved to the

PENALTY SCHEDULE	renaity/interest	Amount	1 otal Due
Due By: 01/31/2014	0.00	270.60	270.60
02/28/2014	2.71	270.60	273.31
03/31/2014	5.41	270.60	276.01

TOTAL TAXES DUE

\$270.60

Apply For Third Party Notification By: 11/30/2014

CHECK BOX [] AND RETURN ENTIRE BILL FOR RECEIPT

Bill No. 2014 TOWN & COUNTY TAXES 000887 042200 20.003-1-2.1 RECEIVER'S STUB Ashford Town of: Pay By: 01/31/2014 **Bank Code** 0.00 270.60 270.60 School: West Valley Central 02/28/2014 2.71 270.60 273.31 Property Address: Thornwood Dr TOTAL TAXES DUE 03/31/2014 270.60 276.01 5.41 \$270.60

Moyer Philip C Mover Diane M PO Box 424 Salamanca, NY 14779



* For Fiscal Year 01/01/2014 to 12/31/2014

* Warrant Date 12/11/2013

Bill No. Sequence No.

5.42

000888 767

). 7

Page No.

767 1 of 1

MAKE CHECKS PAYABLE TO:

Patricia R Dashnaw, Tax Coll PO Box 306

West Valley, NY 14171

716-942-6016 ext 8

TO PAY IN PERSON

Ashford Community Center 9377 Route 240 West Valley Jan Tu/Th 8-5 W 5-7 Sat 9-11 Feb Tu 8-2 Th 12-5 Mar Tu 8-2 Th 12-5

Mueller Charles 10086 Dutch Hill Rd West Valley, NY 14171

SWIS S/B/L ADDRESS & LEGAL DESCRIPTION & CK DIGIT

042200 19.002-1-27.1 Address: Dutch Hill Rd **Town of:** Ashford

School: West Valley Central

NYS Tax & Finance School District Code:

15,600

62.00

25.161

312 - Vac w/imprv Roll Sect. 1

Parcel Acreage:

Account No. 0966

Estimated State Aid:

Bank Code

CNTY 19,991,024

TOWN 144,476

PROPERTY TAXPAYER'S BILL OF RIGHTS

The Total Assessed Value of this property is:

The Uniform Percentage of Value used to establish assessments in your municipality was:

The assessor estimates the Full Market Value of this property as of July 1, 2012 was:

If you feel your assessment is too high, you have the right to seek a reduction in the future. For further information, please talk to your assessor or go to www.cattco.org/real_property. Please note that the period for filing complaints on the above assessment has passed.

<u>Exemption</u> <u>Value</u> <u>Tax Purpose</u> <u>Full Value Estimate</u> <u>Exemption</u> <u>Value</u> <u>Tax Purpose</u> <u>Full Value Estimate</u>

PROPERTY TAXES		% Change From	Taxable Assessed Value or Units	Rates per \$1000	
Taxing Purpose	Total Tax Levy	Prior Year		or per Unit	Tax Amount
County Tax - 2014	1,022,579	5.0	15,600.00	13.406789	209.15
Medicaid	600,078	-2.0	15,600.00	7.867488	122.73
Town Tax - 2014	414,872	36.5	15,600.00	5.419489	84.54
West Valley Fire TO	OTAL 167,093	0.0	15,600.00	2.094571	32.68
If 65 or over, and this is your primary residence, you may be					
eligible for a Sr. Citizen exemption. You must apply by 3/1.					
For more information, call your assessor at 716/942-6016					
Town Clerk/Tax Collector	Office has been moved to the				

Property description(s): 71 06 06

Front of the building. Please use front door.

Penalty/Interest	<u>Amount</u>	<u> 1 otai Due</u>
0.00	449.10	449.10
4.49	449.10	453.59
8.98	449.10	458.08
	0.00 4.49	0.00 449.10 4.49 449.10

TOTAL TAXES DUE

\$449.10

Apply For Third Party Notification By: 11/30/2014

Taxes paid by _____CA CH

CHECK BOX [] AND RETURN ENTIRE BILL FOR RECEIPT

Bill No. 000888 2014 TOWN & COUNTY TAXES 042200 19.002-1-27.1 RECEIVER'S STUB Ashford Town of: Pay By: 01/31/2014 **Bank Code** 0.00 449.10 449.10 School: West Valley Central 02/28/2014 4.49 449.10 453.59 Property Address: Dutch Hill Rd TOTAL TAXES DUE 03/31/2014 8.98 449.10 458.08 \$449.10

Mueller Charles 10086 Dutch Hill Rd West Valley, NY 14171



* For Fiscal Year 01/01/2014 to 12/31/2014

* Warrant Date 12/11/2013

Bill No. Sequence No.

5.42

000889

Page No.

768

1 of 1

MAKE CHECKS PAYABLE TO:

Patricia R Dashnaw, Tax Coll PO Box 306

West Valley, NY 14171

716-942-6016 ext 8

Exemption

TO PAY IN PERSON

Ashford Community Center 9377 Route 240 West Valley Jan Tu/Th 8-5 W 5-7 Sat 9-11 Feb Tu 8-2 Th 12-5

Mar Tu 8-2 Th 12-5

Mueller Charles 10086 Dutch Hill Rd West Valley, NY 14171

SWIS S/B/L ADDRESS & LEGAL DESCRIPTION & CK DIGIT

19.002-1-27.3 042200

Address: 10086 Dutch Hill Rd

Town of: Ashford

West Valley Central School:

NYS Tax & Finance School District Code:

71,100

62.00

114,677

210 - 1 Family Res Roll Sect. 1

Parcel Acreage: Account No.

Bank Code

Estimated State Aid:

CNTY 19,991,024

TOWN 144,476

Full Value Estimate

PROPERTY TAXPAYER'S BILL OF RIGHTS

The Total Assessed Value of this property is:

The Uniform Percentage of Value used to establish assessments in your municipality was: The assessor estimates the Full Market Value of this property as of July 1, 2012 was:

If you feel your assessment is too high, you have the right to seek a reduction in the future. For further information,

Full Value Estimate

on the above assessment has passed.

Town Clerk/Tax Collector Office has been moved to the

Front of the building. Please use front door.

Value

Tax Purpose

please talk to your assessor or go to www.cattco.org/real_property. Please note that the period for filing complaints

Tax Purpose

Value

PROPERTY TAXES	<u> </u>		% Change From	Taxable Assessed Value or Units	Rates per \$1000	
Taxing Purpose		Total Tax Levy	Prior Year		or per Unit	Tax Amount
County Tax - 2014		1,022,579	5.0	71,100.00	13.406789	953.22
Medicaid		600,078	-2.0	71,100.00	7.867488	559.38
Town Tax - 2014		414,872	36.5	71,100.00	5.419489	385.33
West Valley Fire	TOTAL	167,093	0.0	71,100.00	2.094571	148.92
If 65 or over, and this is your primary residence, you may be						
eligible for a Sr. Citizen exemption. You must apply by 3/1.						
For more information,	call your asse	ssor at 716/942-6016				

Property description(s): 71 06 06

<u>Due</u>
16.85
57.32
37.79
(

TOTAL TAXES DUE

Exemption

\$2,046.85

Apply For Third Party Notification By: 11/30/2014

10086 Dutch Hill Rd

CHECK BOX [] AND RETURN ENTIRE BILL FOR RECEIPT

2014 TOWN & COUNTY TAXES RECEIVER'S STUB Ashford Town of: 0.00 School: West Valley Central

Pay By: 01/31/2014 02/28/2014

03/31/2014

2.046.85 2,046.85 2,046.85

20.47

40.94

2.046.85 2,067.32 2,087.79

Bill No. 000889 042200 19.002-1-27.3

Bank Code

TOTAL TAXES DUE

\$2,046.85

Mueller Charles 10086 Dutch Hill Rd West Valley, NY 14171

Property Address:



* For Fiscal Year 01/01/2014 to 12/31/2014

* Warrant Date 12/11/2013

Bill No. Sequence No.

000890 769

Page No.

1 of 1

MAKE CHECKS PAYABLE TO:

Patricia R Dashnaw, Tax Coll PO Box 306

West Valley, NY 14171

716-942-6016 ext 8

TO PAY IN PERSON

Ashford Community Center 9377 Route 240 West Valley Jan Tu/Th 8-5 W 5-7 Sat 9-11

Feb Tu 8-2 Th 12-5 Mar Tu 8-2 Th 12-5

Mulligan Favne 9917 Burns Hill Rd West Valley, NY 14171 SWIS S/B/L ADDRESS & LEGAL DESCRIPTION & CK DIGIT

20.004-1-5 042200

Address: 9917 Burns Hill Rd

Town of: Ashford

West Valley Central School:

NYS Tax & Finance School District Code:

40,500

62.00

65.323

210 - 1 Family Res Roll Sect. 1 Parcel Acreage: 4.69

Account No.

Bank Code

CNTY 19,991,024 **Estimated State Aid:**

TOWN 144,476

PROPERTY TAXPAYER'S BILL OF RIGHTS

The Total Assessed Value of this property is:

The Uniform Percentage of Value used to establish assessments in your municipality was:

The assessor estimates the Full Market Value of this property as of July 1, 2012 was:

If you feel your assessment is too high, you have the right to seek a reduction in the future. For further information, please talk to your assessor or go to www.cattco.org/real_property. Please note that the period for filing complaints on the above assessment has passed.

Value Tax Purpose Full Value Estimate Value Exemption Exemption Tax Purpose Full Value Estimate

PROPERTY TAXES Taxing Purpose	Total Tax Levy	% Change From <u>Prior Year</u>	Taxable Assessed Value or Units	Rates per \$1000 or per Unit	Tax Amount
County Tax - 2014	1,022,579	5.0	40,500.00	13.406789	542.97
Medicaid	600,078	-2.0	40,500.00	7.867488	318.63
Town Tax - 2014	414,872	36.5	40,500.00	5.419489	219.49
West Valley Fire TOTA	AL 167,093	0.0	40,500.00	2.094571	84.83
•	primary residence, you may be				

eligible for a Sr. Citizen exemption. You must apply by 3/1. For more information, call your assessor at 716/942-6016 Town Clerk/Tax Collector Office has been moved to the Front of the building. Please use front door.

Property description(s): 16 05 06

PENALTY SCHEDULE	Penalty/Interest	Amount	Total Due	TOTAL TAVECDUE
Due By: 01/31/2014	0.00	1,165.92	1,165.92	TOTAL TAXES DUE
02/28/2014	11.66	1,165.92	1,177.58	
03/31/2014	23.32	1,165.92	1,189.24	

\$1,165.92

000890

20.004-1-5

\$1,165.92

Apply For Third Party Notification By: 11/30/2014

1,189.24

CHECK BOX [] AND RETURN ENTIRE BILL FOR RECEIPT

Bill No. 2014 TOWN & COUNTY TAXES 042200 RECEIVER'S STUB Ashford Town of: Pay By: 01/31/2014 **Bank Code** 0.00 1.165.92 1.165.92 School: West Valley Central 02/28/2014 11.66 1,165.92 1,177.58 Property Address: 9917 Burns Hill Rd TOTAL TAXES DUE

03/31/2014

Mulligan Fayne 9917 Burns Hill Rd West Valley, NY 14171



1,165.92

23.32

* For Fiscal Year 01/01/2014 to 12/31/2014

* Warrant Date 12/11/2013

Bill No. Sequence No.

Page No.

000891 770

1 of 1

MAKE CHECKS PAYABLE TO:

Patricia R Dashnaw, Tax Coll PO Box 306

West Valley, NY 14171

716-942-6016 ext 8

TO PAY IN PERSON

Ashford Community Center 9377 Route 240 West Valley Jan Tu/Th 8-5 W 5-7 Sat 9-11 Feb Tu 8-2 Th 12-5

Mar Tu 8-2 Th 12-5

Mumbach John A. Mumbach Roseann 6662 Taylor Rd Hamburg, NY 14075

SWIS S/B/L ADDRESS & LEGAL DESCRIPTION & CK DIGIT

29.007-2-9 042200 Address: 5334 Depot St Town of: Ashford

School: West Valley Central

NYS Tax & Finance School District Code:

49,900

62.00

80,484

210 - 1 Family Res Roll Sect. 1 **Parcel Dimensions:** 66.00 X 305.00

Account No.

Bank Code

Estimated State Aid:

CNTY 19,991,024

TOWN 144,476

PROPERTY TAXPAYER'S BILL OF RIGHTS

The Total Assessed Value of this property is:

The Uniform Percentage of Value used to establish assessments in your municipality was: The assessor estimates the Full Market Value of this property as of July 1, 2012 was:

If you feel your assessment is too high, you have the right to seek a reduction in the future. For further information, please talk to your assessor or go to www.cattco.org/real_property. Please note that the period for filing complaints

on the above assessment has passed.

Value Tax Purpose Full Value Estimate Value Exemption Exemption Tax Purpose Full Value Estimate

PROPERTY TAXES Taxing Purpose	Total Tax Levy	% Change From <u>Prior Year</u>	Taxable Assessed Value or Units	Rates per \$1000 or per Unit	Tax Amount
County Tax - 2014	1,022,579	5.0	49,900.00	13.406789	669.00
Medicaid	600,078	-2.0	49,900.00	7.867488	392.59
Town Tax - 2014	414,872	36.5	49,900.00	5.419489	270.43
West Valley Fire TOT	ΓAL 167,093	0.0	49,900.00	2.094571	104.52
West Valley Light TOT	ΓAL 9,239	0.0	42,415.00	.743235	31.52
If 65 or over, and this is you	ır primary residence, you may be				

eligible for a Sr. Citizen exemption. You must apply by 3/1. For more information, call your assessor at 716/942-6016 Town Clerk/Tax Collector Office has been moved to the Front of the building. Please use front door.

Property description(s): 14 05 06

PENALTY SCHEDULE	Penalty/Interest	Amount	Total Due	TOTAL TAYES DIE
Due By: 01/31/2014	0.00	1,468.06	1,468.06	TOTAL TAXES DUE
02/28/2014	14.68	1,468.06	1,482.74	
03/31/2014	29.36	1,468.06	1,497.42	

\$1,468.06

Apply For Third Party Notification By: 11/30/2014

CHECK BOX [] AND RETURN ENTIRE BILL FOR RECEIPT

Bill No. 000891 2014 TOWN & COUNTY TAXES 042200 RECEIVER'S STUB 29.007-2-9 Ashford Town of: Pay By: 01/31/2014 **Bank Code** 0.00 1,468.06 1,468.06 School: West Valley Central 02/28/2014 14.68 1,468.06 1,482.74 Property Address: 5334 Depot St TOTAL TAXES DUE 03/31/2014 29.36 1,468.06 1,497.42 \$1,468.06

Mumbach John A. Mumbach Roseann 6662 Taylor Rd Hamburg, NY 14075



* For Fiscal Year 01/01/2014 to 12/31/2014

* Warrant Date 12/11/2013

Bill No. Sequence No.

1.47

000892 771

Page No.

1 of 1

MAKE CHECKS PAYABLE TO:

Patricia R Dashnaw, Tax Coll PO Box 306

West Valley, NY 14171

716-942-6016 ext 8

TO PAY IN PERSON

Ashford Community Center 9377 Route 240 West Valley Jan Tu/Th 8-5 W 5-7 Sat 9-11 Feb Tu 8-2 Th 12-5

Mar Tu 8-2 Th 12-5

Mumbach Thomas M Mumbach Jacquelyn D 5205 Riceville Rd West Valley, NY 14171

SWIS S/B/L ADDRESS & LEGAL DESCRIPTION & CK DIGIT

20.002-3-14 042200

Address: 5205 Riceville Rd

Town of: Ashford

West Valley Central School:

NYS Tax & Finance School District Code:

68,200

62.00

110,000

210 - 1 Family Res Roll Sect. 1

Parcel Acreage:

Account No.

Bank Code

Estimated State Aid:

CNTY 19,991,024

TOWN 144,476

PROPERTY TAXPAYER'S BILL OF RIGHTS

The Total Assessed Value of this property is:

The Uniform Percentage of Value used to establish assessments in your municipality was:

The assessor estimates the Full Market Value of this property as of July 1, 2012 was:

If you feel your assessment is too high, you have the right to seek a reduction in the future. For further information, please talk to your assessor or go to www.cattco.org/real_property. Please note that the period for filing complaints on the above assessment has passed.

Value Tax Purpose Full Value Estimate Value Exemption Exemption Tax Purpose Full Value Estimate

PROPERTY TAXES		% Change From	Taxable Assessed Value or Units	Rates per \$1000	
Taxing Purpose	Total Tax Levy	Prior Year		or per Unit	Tax Amount
County Tax - 2014	1,022,579	5.0	68,200.00	13.406789	914.34
Medicaid	600,078	-2.0	68,200.00	7.867488	536.56
Town Tax - 2014	414,872	36.5	68,200.00	5.419489	369.61
West Valley Fire TOTAL	167,093	0.0	68,200.00	2.094571	142.85
If 65 or over, and this is your prima	ry residence, you may be				
eligible for a Sr. Citizen exemption	You must apply by 3/1.				

For more information, call your assessor at 716/942-6016 Town Clerk/Tax Collector Office has been moved to the Front of the building. Please use front door.

Property description(s): 36/43 06 06

PENALTY SCHEDULE	Penalty/Interest	Amount	Total Due
Due By: 01/31/2014	0.00	1,963.36	1,963.36
02/28/2014	19.63	1,963.36	1,982.99
03/31/2014	39.27	1,963.36	2,002.63

TOTAL TAXES DUE

\$1,963.36

Apply For Third Party Notification By: 11/30/2014

CHECK BOX [] AND RETURN ENTIRE BILL FOR RECEIPT

2014 TOWN & COUNTY TAXES RECEIVER'S STUB

Pay By: 01/31/2014 0.00 1.963.36 1.963.36 02/28/2014 19.63 1,963.36 03/31/2014 39.27 1,963.36 2,002.63

Bank Code 1,982.99

Bill No.

042200

TOTAL TAXES DUE

\$1,963.36

000892

20.002-3-14

Mumbach Thomas M Mumbach Jacquelyn D 5205 Riceville Rd West Valley, NY 14171

Town of:

School:

Property Address:

Ashford

West Valley Central

5205 Riceville Rd



* For Fiscal Year 01/01/2014 to 12/31/2014

* Warrant Date 12/11/2013

Bill No. Sequence No.

1.86

000893 772

Page No.

1 of 1

MAKE CHECKS PAYABLE TO:

Patricia R Dashnaw, Tax Coll

PO Box 306

West Valley, NY 14171

716-942-6016 ext 8

TO PAY IN PERSON

Ashford Community Center 9377 Route 240 West Valley Jan Tu/Th 8-5 W 5-7 Sat 9-11

Feb Tu 8-2 Th 12-5 Mar Tu 8-2 Th 12-5

Muniz Patricia E Muniz Damian J 5164 Felton Hill Rd West Valley, NY 14171

SWIS S/B/L ADDRESS & LEGAL DESCRIPTION & CK DIGIT

20.004-1-26 042200

Address: 5164 Felton Hill Rd

Town of: Ashford

West Valley Central School:

NYS Tax & Finance School District Code:

210 - 1 Family Res Roll Sect. 1

Parcel Acreage: Account No.

Bank Code

CNTY 19,991,024 **Estimated State Aid:**

59,500

62.00

95,968

TOWN 144,476

PROPERTY TAXPAYER'S BILL OF RIGHTS

The Total Assessed Value of this property is:

The Uniform Percentage of Value used to establish assessments in your municipality was: The assessor estimates the Full Market Value of this property as of July 1, 2012 was:

If you feel your assessment is too high, you have the right to seek a reduction in the future. For further information, please talk to your assessor or go to www.cattco.org/real_property. Please note that the period for filing complaints

on the above assessment has passed.

Value Tax Purpose Full Value Estimate Value Exemption Exemption Tax Purpose Full Value Estimate

PROPERTY TAXES			% Change From	Taxable Assessed Value or Units	Rates per \$1000			
Taxing Purpose		Total Tax Levy	Prior Year		or per Unit	Tax Amount		
County Tax - 2014		1,022,579	5.0	59,500.00	13.406789	797.70		
Medicaid		600,078	-2.0	59,500.00	7.867488	468.12		
Town Tax - 2014		414,872	36.5	59,500.00	5.419489	322.46		
West Valley Fire	TOTAL	167,093	0.0	59,500.00	2.094571	124.63		
If 65 or over, and this is your primary residence, you may be								
eligible for a Sr. Citize	eligible for a Sr. Citizen exemption. You must apply by 3/1							

For more information, call your assessor at 716/942-6016 Town Clerk/Tax Collector Office has been moved to the Front of the building. Please use front door.

Property description(s): 07 05 06 SUB LOT 7 HIGH PINES DR

PENALTI SCHEDULE	r enalty/interest	Amount	Total Due
Due By: 01/31/2014	0.00	1,712.91	1,712.91
02/28/2014	17.13	1,712.91	1,730.04
03/31/2014	34.26	1,712.91	1,747.17

TOTAL TAXES DUE

\$1,712.91

Apply For Third Party Notification By: 11/30/2014

CHECK BOX [] AND RETURN ENTIRE BILL FOR RECEIPT

2014 TOWN & COUNTY TAXES RECEIVER'S STUB

Pay By: 01/31/2014 0.00 1.712.91 1.712.91 02/28/2014 17.13 1,712.91 03/31/2014 34.26 1,712.91 1,747.17

Bank Code 1,730.04

Bill No.

042200

TOTAL TAXES DUE

\$1,712.91

000893

20.004-1-26

Muniz Patricia E Muniz Damian J 5164 Felton Hill Rd West Valley, NY 14171

Town of:

School:

Property Address:

Ashford

West Valley Central

5164 Felton Hill Rd



* For Fiscal Year 01/01/2014 to 12/31/2014

* Warrant Date 12/11/2013

Bill No. Sequence No.

000894 773

Page No.

1 of 1

MAKE CHECKS PAYABLE TO:

Patricia R Dashnaw, Tax Coll PO Box 306

West Valley, NY 14171

716-942-6016 ext 8

TO PAY IN PERSON

Ashford Community Center 9377 Route 240 West Valley Jan Tu/Th 8-5 W 5-7 Sat 9-11

Feb Tu 8-2 Th 12-5 Mar Tu 8-2 Th 12-5

Munson Arthur

Munson Susan 6057 Ashford Hollow Rd West Valley, NY 14171

SWIS S/B/L ADDRESS & LEGAL DESCRIPTION & CK DIGIT

29.003-1-3.7 042200

Address: 6057 Ashford Hollow Rd

Town of: Ashford

West Valley Central School:

NYS Tax & Finance School District Code:

144,500

233.065

62.00

240 - Rural res Roll Sect. 1

Parcel Acreage: 11.40

Account No.

Estimated State Aid:

Bank Code

CNTY 19,991,024

TOWN 144,476

PROPERTY TAXPAYER'S BILL OF RIGHTS

The Total Assessed Value of this property is:

For more information, call your assessor at 716/942-6016 Town Clerk/Tax Collector Office has been moved to the

Front of the building. Please use front door.

The Uniform Percentage of Value used to establish assessments in your municipality was:

The assessor estimates the Full Market Value of this property as of July 1, 2012 was:

If you feel your assessment is too high, you have the right to seek a reduction in the future. For further information,

please talk to your assessor or go to www.cattco.org/real_property. Please note that the period for filing complaints on the above assessment has passed.

Value Tax Purpose Full Value Estimate Value Exemption Exemption Tax Purpose Full Value Estimate Wvet C/t 7,440 COUNTY/TOWN 12,000

PROPERTY TAXES	Total Tax Levy	% Change From	Taxable Assessed Value or Units	Rates per \$1000	Tor Amount
Taxing Purpose	Total Tax Levy	Prior Year		<u>or per Unit</u>	Tax Amount
County Tax - 2014	1,022,579	5.0	137,060.00	13.406789	1,837.53
Medicaid	600,078	-2.0	137,060.00	7.867488	1,078.32
Town Tax - 2014	414,872	36.5	137,060.00	5.419489	742.80
West Valley Fire TOTAL	167,093	0.0	144,500.00	2.094571	302.67
If 65 or over, and this is your primary residence, you may be					
eligible for a Sr. Citizen exemption.	You must apply by 3/1.				

Property description(s): 37 05 06

r enaity/interest	Amount	<u> 1 otai Due</u>
0.00	3,961.32	3,961.32
39.61	3,961.32	4,000.93
79.23	3,961.32	4,040.55
	0.00 39.61	39.61 3,961.32

TOTAL TAXES DUE

\$3,961.32

Apply For Third Party Notification By: 11/30/2014

West Valley Central

6057 Ashford Hollow Rd

CHECK BOX [] AND RETURN ENTIRE BILL FOR RECEIPT

2014 TOWN & COUNTY TAXES RECEIVER'S STUB Ashford Town of:

Pay By: 01/31/2014 0.00 3.961.32 02/28/2014 39.61 3,961.32

3,961,32 4,000.93 03/31/2014 79.23 3,961.32 4,040.55

Bill No. 000894 042200 29.003-1-3.7

Bank Code

TOTAL TAXES DUE

\$3,961.32

Munson Arthur Munson Susan 6057 Ashford Hollow Rd West Valley, NY 14171

School:

Property Address:



* For Fiscal Year 01/01/2014 to 12/31/2014

Patricia R Dashnaw, Tax Coll

West Valley, NY 14171

716-942-6016 ext 8

PO Box 306

* Warrant Date 12/11/2013

Bill No. Sequence No.

000895

Page No.

774 1 of 1

SWIS S/B/L ADDRESS & LEGAL DESCRIPTION & CK DIGIT MAKE CHECKS PAYABLE TO: TO PAY IN PERSON

> Ashford Community Center 9377 Route 240 West Valley Jan Tu/Th 8-5 W 5-7 Sat 9-11

> > Feb Tu 8-2 Th 12-5 Mar Tu 8-2 Th 12-5

School:

Griffith Institute NYS Tax & Finance School District Code:

10.004-1-68

Ashford

210 - 1 Family Res Roll Sect. 1 2.57

10742 Autumn View Trl

Parcel Acreage: Account No.

Bank Code

042200

Address:

Town of:

CNTY 19,991,024 **Estimated State Aid:** TOWN 144,476

79,400

The Uniform Percentage of Value used to establish assessments in your municipality was: 62.00 The assessor estimates the Full Market Value of this property as of July 1, 2012 was: 128.065

If you feel your assessment is too high, you have the right to seek a reduction in the future. For further information, please talk to your assessor or go to www.cattco.org/real_property. Please note that the period for filing complaints

on the above assessment has passed.

Town Clerk/Tax Collector Office has been moved to the

Front of the building. Please use front door.

PROPERTY TAXPAYER'S BILL OF RIGHTS

The Total Assessed Value of this property is:

Murphy Paul D

Murphy Donna L 10742 Autumn View Trl

West Valley, NY 14171

Value Tax Purpose Full Value Estimate Value Exemption Exemption Tax Purpose Full Value Estimate Wvet C/t 7,440 COUNTY/TOWN 12,000

PROPERTY TAXES	<u>S</u>		% Change From	Taxable Assessed Value or Units	Rates per \$1000		
Taxing Purpose		Total Tax Levy	Prior Year	Tunus Tabbesseu Vunue of Chins	or per Unit	Tax Amount	
County Tax - 2014		1,022,579	5.0	71,960.00	13.406789	964.75	
Medicaid		600,078	-2.0	71,960.00	7.867488	566.14	
Town Tax - 2014		414,872	36.5	71,960.00	5.419489	389.99	
West Valley Fire	TOTAL	167,093	0.0	79,400.00	2.094571	166.31	
If 65 or over, and this is your primary residence, you may be							
eligible for a Sr. Citizen exemption. You must apply by 3/1.							
For more information, call your assessor at 716/942-6016							

Property description(s): 69 06 06 AUTUMN VIEW SUB LOT 4

TENALI I SCHEDULE	1 charty/interest	Amount	Total Due	
Due By: 01/31/2014	0.00	2,087.19	2,087.19	
02/28/2014	20.87	2,087.19	2,108.06	
03/31/2014	41.74	2,087.19	2,128.93	

TOTAL TAXES DUE

\$2,087.19

Apply For Third Party Notification By: 11/30/2014

CHECK BOX [] AND RETURN ENTIRE BILL FOR RECEIPT

Bill No. 000895 2014 TOWN & COUNTY TAXES 042200 RECEIVER'S STUB 10.004-1-68 Ashford Town of: Pay By: 01/31/2014 **Bank Code** 0.00 2.087.19 2.087.19 School: Griffith Institute 02/28/2014 20.87 2,087.19 2,108.06 Property Address: TOTAL TAXES DUE 10742 Autumn View Trl 03/31/2014 41.74 2,087.19 2,128.93 \$2,087.19

Murphy Paul D Murphy Donna L 10742 Autumn View Trl West Valley, NY 14171



* For Fiscal Year 01/01/2014 to 12/31/2014

* Warrant Date 12/11/2013

Bill No. Sequence No.

2.56

000896

Page No.

775

1 of 1

MAKE CHECKS PAYABLE TO:

Patricia R Dashnaw, Tax Coll

West Valley, NY 14171

716-942-6016 ext 8

PO Box 306

TO PAY IN PERSON

Ashford Community Center 9377 Route 240 West Valley Jan Tu/Th 8-5 W 5-7 Sat 9-11 Feb Tu 8-2 Th 12-5 Mar Tu 8-2 Th 12-5

Murphy Paul D Murphy Donna L 10742 Autumn View Trl West Valley, NY 14171

SWIS S/B/L ADDRESS & LEGAL DESCRIPTION & CK DIGIT

10.004-1-69 042200

Address: Autumn View Trl

Town of: Ashford

Griffith Institute School:

NYS Tax & Finance School District Code:

314 - Rural vac<10 Roll Sect. 1

6,700

62.00

10,806

Parcel Acreage:

Account No.

Bank Code

Estimated State Aid:

CNTY 19,991,024

TOWN 144,476

PROPERTY TAXPAYER'S BILL OF RIGHTS

The Total Assessed Value of this property is:

The Uniform Percentage of Value used to establish assessments in your municipality was: The assessor estimates the Full Market Value of this property as of July 1, 2012 was:

If you feel your assessment is too high, you have the right to seek a reduction in the future. For further information, please talk to your assessor or go to www.cattco.org/real_property. Please note that the period for filing complaints

on the above assessment has passed.

For more information, call your assessor at 716/942-6016 Town Clerk/Tax Collector Office has been moved to the

Front of the building. Please use front door.

Value Tax Purpose Full Value Estimate Value Exemption Exemption Tax Purpose Full Value Estimate

PROPERTY TAXES		% Change From	Taxable Assessed Value or Units	Rates per \$1000			
Taxing Purpose	Total Tax Levy	Prior Year	Tunus Tabbesseu Vunue of Chins	or per Unit	Tax Amount		
County Tax - 2014	1,022,579	5.0	6,700.00	13.406789	89.83		
Medicaid	600,078	-2.0	6,700.00	7.867488	52.71		
Town Tax - 2014	414,872	36.5	6,700.00	5.419489	36.31		
West Valley Fire TOTAL	167,093	0.0	6,700.00	2.094571	14.03		
If 65 or over, and this is your primary residence, you may be							
eligible for a Sr. Citizen exemption. You must apply by 3/1.							

Property description(s): 69 06 06 AUTUMN VIEW SUB LOT 5

Penalty/Interest	Amount	<u> 1 otal Due</u>
0.00	192.88	192.88
1.93	192.88	194.81
3.86	192.88	196.74
	0.00 1.93	0.00 192.88 1.93 192.88

TOTAL TAXES DUE

\$192.88

Apply For Third Party Notification By: 11/30/2014

CHECK BOX [] AND RETURN ENTIRE BILL FOR RECEIPT

Bill No. 000896 2014 TOWN & COUNTY TAXES 042200 RECEIVER'S STUB 10.004-1-69 Ashford Town of: Pay By: 01/31/2014 **Bank Code** 0.00 192.88 192.88 School: Griffith Institute 02/28/2014 1.93 192.88 194.81 Property Address: Autumn View Trl TOTAL TAXES DUE 03/31/2014 192.88 196.74 3.86 \$192.88

Murphy Paul D Murphy Donna L 10742 Autumn View Trl West Valley, NY 14171



* For Fiscal Year 01/01/2014 to 12/31/2014

* Warrant Date 12/11/2013

Bill No. Sequence No.

1.50

000897 776

Page No.

1 of 1

MAKE CHECKS PAYABLE TO:

Patricia R Dashnaw, Tax Coll PO Box 306

West Valley, NY 14171

716-942-6016 ext 8

TO PAY IN PERSON

Ashford Community Center 9377 Route 240 West Valley Jan Tu/Th 8-5 W 5-7 Sat 9-11

Feb Tu 8-2 Th 12-5 Mar Tu 8-2 Th 12-5

Murray Kevin B Murray Susan M 5801 Šchumacher Rd West Valley, NY 14171 SWIS S/B/L ADDRESS & LEGAL DESCRIPTION & CK DIGIT

042200 29.003-1-8.2

Address: 5801 Schumacher Rd

Town of: Ashford

West Valley Central School:

NYS Tax & Finance School District Code:

63,400

62.00

Roll Sect. 1 210 - 1 Family Res

Parcel Acreage: Account No.

Bank Code

Estimated State Aid:

CNTY 19,991,024

TOWN 144,476

PROPERTY TAXPAYER'S BILL OF RIGHTS

The Total Assessed Value of this property is:

The Uniform Percentage of Value used to establish assessments in your municipality was:

The assessor estimates the Full Market Value of this property as of July 1, 2012 was:

102,258 If you feel your assessment is too high, you have the right to seek a reduction in the future. For further information, please talk to your assessor or go to www.cattco.org/real_property. Please note that the period for filing complaints

on the above assessment has passed.

Value Tax Purpose Full Value Estimate Value Exemption Exemption Tax Purpose Full Value Estimate

PROPERTY TAXES		% Change From	Taxable Assessed Value or Units	Rates per \$1000		
Taxing Purpose	Total Tax Levy	Prior Year		or per Unit	Tax Amount	
County Tax - 2014	1,022,579	5.0	63,400.00	13.406789	849.99	
Medicaid	600,078	-2.0	63,400.00	7.867488	498.80	
Town Tax - 2014	414,872	36.5	63,400.00	5.419489	343.60	
West Valley Fire TOTA	L 167,093	0.0	63,400.00	2.094571	132.80	
If 65 or over, and this is your primary residence, you may be						
eligible for a Sr. Citizen even	ention. You must apply by 3/1					

eligible for a Sr. Citizen exemption. You must apply by 3/1. For more information, call your assessor at 716/942-6016 Town Clerk/Tax Collector Office has been moved to the Front of the building. Please use front door.

Property description(s): 28 05 06

PENALTY SCHEDULE	Penalty/Interest	Amount	Total Due	TOTAL TAYED DIE
Due By: 01/31/2014	0.00	1,825.19	1,825.19	TOTAL TAXES DUE
02/28/2014	18.25	1,825.19	1,843.44	
03/31/2014	36.50	1,825.19	1,861.69	

\$1,825.19

Apply For Third Party Notification By: 11/30/2014

CHECK BOX [] AND RETURN ENTIRE BILL FOR RECEIPT

		2014 TOWN & (RECEIVER'S		AXES		Bill No. 042200	000897 29.003-1-8.2
Town of: School:	Ashford West Valley Central	Pay By: 01/31/2014	0.00	1,825.19	1,825.19	D 1 G 1	
Property Address:	5801 Schumacher Rd	02/28/2014 03/31/2014	18.25 36.50	1,825.19 1.825.19	1,843.44 1.861.69	TOTAL 7	TAXES DUE
				,	,		\$1,825.19

Murray Kevin B Murray Susan M 5801 Schumacher Rd West Valley, NY 14171



* For Fiscal Year 01/01/2014 to 12/31/2014

MAKE CHECKS PAYABLE TO:

* Warrant Date 12/11/2013

Bill No. Sequence No.

SWIS S/B/L ADDRESS & LEGAL DESCRIPTION & CK DIGIT

West Valley Central

NYS Tax & Finance School District Code:

19.002-1-26.5

Ashford

Dutch Hill Rd

000898

Page No.

777 1 of 1

Roll Sect. 1

TO PAY IN PERSON

Patricia R Dashnaw, Tax Coll PO Box 306

West Valley, NY 14171

716-942-6016 ext 8

Mvers Daniel J PÓ Box 204 West Valley, NY 14171 Ashford Community Center 9377 Route 240 West Valley Jan Tu/Th 8-5 W 5-7 Sat 9-11 Feb Tu 8-2 Th 12-5 Mar Tu 8-2 Th 12-5

042200

Address:

Town of:

School:

CNTY 19,991,024

Account No. **Bank Code**

314 - Rural vac<10

Parcel Acreage:

Estimated State Aid:

TOWN 144,476 7,500

6.85

The Total Assessed Value of this property is: The Uniform Percentage of Value used to establish assessments in your municipality was: 62.00 The assessor estimates the Full Market Value of this property as of July 1, 2012 was: 12.097

If you feel your assessment is too high, you have the right to seek a reduction in the future. For further information, please talk to your assessor or go to www.cattco.org/real_property. Please note that the period for filing complaints on the above assessment has passed.

Town Clerk/Tax Collector Office has been moved to the

Front of the building. Please use front door.

PROPERTY TAXPAYER'S BILL OF RIGHTS

Value Tax Purpose Full Value Estimate Value Exemption Exemption Tax Purpose Full Value Estimate

PROPERTY TAXES Taxing Purpose	 <u> </u>	Total Tax Levy	% Change From <u>Prior Year</u>	Taxable Assessed Value or Units	Rates per \$1000 or per Unit	Tax Amount	
County Tax - 2014		1,022,579	5.0	7,500.00	13.406789	100.55	
Medicaid		600,078	-2.0	7,500.00	7.867488	59.01	
Town Tax - 2014		414,872	36.5	7,500.00	5.419489	40.65	
West Valley Fire	TOTAL	167,093	0.0	7,500.00	2.094571	15.71	
If 65 or over, and this is your primary residence, you may be							
eligible for a Sr. Citizen exemption. You must apply by 3/1.							
For more information, call your assessor at 716/942-6016							

Property description(s): 71 06 06

PENALTY SCHEDULE	Penalty/Interest	<u>Amount</u>	Total Due
Due By: 01/31/2014	0.00	215.92	215.92
02/28/2014	2.16	215.92	218.08
03/31/2014	4.32	215.92	220.24

TOTAL TAXES DUE

\$215.92

Apply For Third Party Notification By: 11/30/2014

CHECK BOX [] AND RETURN ENTIRE BILL FOR RECEIPT

Bill No. 000898 2014 TOWN & COUNTY TAXES 042200 19.002-1-26.5 RECEIVER'S STUB Ashford Town of: Pay By: 01/31/2014 **Bank Code** 0.00 215.92 215.92 School: West Valley Central 02/28/2014 2.16 215.92 218.08 Property Address: Dutch Hill Rd TOTAL TAXES DUE 03/31/2014 215.92 220.24 4.32 \$215.92

Myers Daniel J PO Box 204 West Valley, NY 14171



* For Fiscal Year 01/01/2014 to 12/31/2014

* Warrant Date 12/11/2013

Bill No. Sequence No.

000899

778

Page No. 1 of 1

MAKE CHECKS PAYABLE TO:

Patricia R Dashnaw, Tax Coll PO Box 306

West Valley, NY 14171

716-942-6016 ext 8

TO PAY IN PERSON

Ashford Community Center 9377 Route 240 West Valley Jan Tu/Th 8-5 W 5-7 Sat 9-11 Feb Tu 8-2 Th 12-5

Mar Tu 8-2 Th 12-5

Mvers Daniel J PO Box 204

West Valley, NY 14171

SWIS S/B/L ADDRESS & LEGAL DESCRIPTION & CK DIGIT

19.002-1-28.1 042200

Address: 10087 Dutch Hill Rd

Town of: Ashford

School: West Valley Central

NYS Tax & Finance School District Code:

123,900

199.839

62.00

240 - Rural res Roll Sect. 1

Parcel Acreage: 67.90

Account No. 0450

Bank Code

CNTY 19,991,024 **Estimated State Aid:**

TOWN 144,476

PROPERTY TAXPAYER'S BILL OF RIGHTS

The Total Assessed Value of this property is:

For more information, call your assessor at 716/942-6016 Town Clerk/Tax Collector Office has been moved to the

Front of the building. Please use front door.

The Uniform Percentage of Value used to establish assessments in your municipality was: The assessor estimates the Full Market Value of this property as of July 1, 2012 was:

If you feel your assessment is too high, you have the right to seek a reduction in the future. For further information, please talk to your assessor or go to www.cattco.org/real_property. Please note that the period for filing complaints on the above assessment has passed.

Value Tax Purpose Full Value Estimate Value Exemption Exemption Tax Purpose Full Value Estimate

PROPERTY TAXES <u>Taxing Purpose</u>	Total Tax Levy	% Change From <u>Prior Year</u>	Taxable Assessed Value or Units	Rates per \$1000 or per Unit	Tax Amount			
County Tax - 2014	1,022,579	5.0	123,900.00	13.406789	1,661.10			
Medicaid	600,078	-2.0	123,900.00	7.867488	974.78			
Town Tax - 2014	414,872	36.5	123,900.00	5.419489	671.47			
West Valley Fire TOTAL	167,093	0.0	123,900.00	2.094571	259.52			
If 65 or over, and this is your primary residence, you may be								
eligible for a Sr. Citizen exemption	eligible for a Sr. Citizen exemption. You must apply by 3/1.							

Property description(s): 71 06 06

PENALTY SCHEDULE	renaity/interest	Amount	1 otal Due
Due By: 01/31/2014	0.00	3,566.87	3,566.87
02/28/2014	35.67	3,566.87	3,602.54
03/31/2014	71.34	3,566.87	3,638.21

TOTAL TAXES DUE

71.34

\$3,566.87

000899

\$3,566.87

Apply For Third Party Notification By: 11/30/2014

3,638.21

CHECK BOX [] AND RETURN ENTIRE BILL FOR RECEIPT

Bill No. 2014 TOWN & COUNTY TAXES 042200 19.002-1-28.1 RECEIVER'S STUB Ashford Town of: Pay By: 01/31/2014 **Bank Code** 0.00 3.566.87 3,566.87 School: West Valley Central 02/28/2014 35.67 3,566.87 3,602.54 Property Address: 10087 Dutch Hill Rd TOTAL TAXES DUE

03/31/2014

Myers Daniel J PO Box 204 West Valley, NY 14171



3.566.87

* For Fiscal Year 01/01/2014 to 12/31/2014

* Warrant Date 12/11/2013

Bill No. Sequence No.

000900 779

Page No.

1 of 1

MAKE CHECKS PAYABLE TO:

Patricia R Dashnaw, Tax Coll PO Box 306

West Valley, NY 14171

716-942-6016 ext 8

TO PAY IN PERSON

Ashford Community Center 9377 Route 240 West Valley Jan Tu/Th 8-5 W 5-7 Sat 9-11

Feb Tu 8-2 Th 12-5 Mar Tu 8-2 Th 12-5

Nagel Larry J Button Dorothy A 9746 Route 240 PO Box 143 West Valley, NY 14171 SWIS S/B/L ADDRESS & LEGAL DESCRIPTION & CK DIGIT

042200 20.004-1-63

Address: 9746 Nys Rte 240

Town of: Ashford

School: West Valley Central

NYS Tax & Finance School District Code:

66,700

62.00

107.581

210 - 1 Family Res Roll Sect. 1 **Parcel Dimensions:** 160.00 X 175.00

Account No.

Bank Code

Estimated State Aid:

CNTY 19,991,024

TOWN 144,476

PROPERTY TAXPAYER'S BILL OF RIGHTS The Total Assessed Value of this property is:

The Uniform Percentage of Value used to establish assessments in your municipality was: The assessor estimates the Full Market Value of this property as of July 1, 2012 was:

If you feel your assessment is too high, you have the right to seek a reduction in the future. For further information, please talk to your assessor or go to www.cattco.org/real_property. Please note that the period for filing complaints on the above assessment has passed.

eligible for a Sr. Citizen exemption. You must apply by 3/1. For more information, call your assessor at 716/942-6016 Town Clerk/Tax Collector Office has been moved to the

Value Tax Purpose Full Value Estimate Value Exemption Exemption Tax Purpose Full Value Estimate 7,440 COUNTY/TOWN Wvet C/t 12,000

PROPERTY TAXES <u>Taxing Purpose</u>	Total Tax Levy	% Change From <u>Prior Year</u>	Taxable Assessed Value or Units	Rates per \$1000 or per Unit	Tax Amount		
County Tax - 2014	1,022,579	5.0	59,260.00	13.406789	794.49		
Medicaid	600,078	-2.0	59,260.00	7.867488	466.23		
Town Tax - 2014	414,872	36.5	59,260.00	5.419489	321.16		
West Valley Fire TOTAL	167,093	0.0	66,700.00	2.094571	139.71		
West Valley Light TOTAL	9,239	0.0	66,700.00	.743235	49.57		
If 65 or over, and this is your primary residence, you may be							

Property description(s): 15 05 06

Front of the building. Please use front door.

PENALTY SCHEDULE	Penaity/Interest	<u>Amount</u>	Total Due
Due By: 01/31/2014	0.00	1,771.16	1,771.16
02/28/2014	17.71	1,771.16	1,788.87
03/31/2014	35.42	1,771.16	1,806.58

TOTAL TAXES DUE

\$1,771.16

Apply For Third Party Notification By: 11/30/2014

CHECK BOX [] AND RETURN ENTIRE BILL FOR RECEIPT

Bill No. 000900 2014 TOWN & COUNTY TAXES 042200 RECEIVER'S STUB 20.004-1-63 Ashford Town of: Pay By: 01/31/2014 **Bank Code** 0.00 1,771.16 1,771.16 School: West Valley Central 02/28/2014 17.71 1,771.16 1,788.87 Property Address: 9746 Nys Rte 240 TOTAL TAXES DUE 1,771.16 03/31/2014 35.42 1,806.58 \$1,771.16

Nagel Larry J Button Dorothy A 9746 Route 240 PO Box 143 West Valley, NY 14171



* For Fiscal Year 01/01/2014 to 12/31/2014

* Warrant Date 12/11/2013

Bill No. Sequence No.

000901 780

Page No.

780 1 of 1

MAKE CHECKS PAYABLE TO:

Patricia R Dashnaw, Tax Coll

PO Box 306

West Valley, NY 14171

716-942-6016 ext 8

TO PAY IN PERSON

Ashford Community Center 9377 Route 240 West Valley Jan Tu/Th 8-5 W 5-7 Sat 9-11

Feb Tu 8-2 Th 12-5 Mar Tu 8-2 Th 12-5

Nagel William G Nagel Sharon 6614 Cross Rd Springville, NY 14141 SWIS S/B/L ADDRESS & LEGAL DESCRIPTION & CK DIGIT

042200 19.002-1-15.2 Address: 6614 Cross Rd **Town of:** Ashford

School: Griffith Institute

NYS Tax & Finance School District Code:

270 - Mfg housing Roll Sect. 1
Parcel Acreage: 1.31

33,100

62.00

53.387

Account No. 0986

Bank Code

Estimated State Aid:

CNTY 19,991,024

TOWN 144,476

PROPERTY TAXPAYER'S BILL OF RIGHTS

The Total Assessed Value of this property is:

The **Uniform Percentage of Value** used to establish assessments in your municipality was:

The assessor estimates the **Full Market Value** of this property **as of July 1, 2012 was:**

If you feel your assessment is too high, you have the right to seek a reduction in the future. For further information, please talk to your assessor or go to www.cattco.org/real_property. Please note that the period for filing complaints

on the above assessment has passed.

For more information, call your assessor at 716/942-6016 Town Clerk/Tax Collector Office has been moved to the

<u>Exemption</u> <u>Value Tax Purpose</u> <u>Full Value Estimate</u> <u>Exemption</u> <u>Value Tax Purpose</u> <u>Full Value Estimate</u>

PROPERTY TAXES	m	% Change From	Taxable Assessed Value or Units	Rates per \$1000				
<u>Taxing Purpose</u>	Total Tax Levy	Prior Year		<u>or per Unit</u>	Tax Amount			
County Tax - 2014	1,022,579	5.0	33,100.00	13.406789	443.76			
Medicaid	600,078	-2.0	33,100.00	7.867488	260.41			
Town Tax - 2014	414,872	36.5	33,100.00	5.419489	179.39			
School Relevy					514.48			
West Valley Fire TOTAL	167,093	0.0	33,100.00	2.094571	69.33			
If 65 or over, and this is your primary residence, you may be								
eligible for a Sr. Citizen exemption	eligible for a Sr. Citizen exemption. You must apply by 3/1.							

Property description(s): 72 06 06

Front of the building. Please use front door.

PENALTY SCHEDULE	Penalty/Interest	Amount	Total Due
Due By: 01/31/2014	0.00	1,467.37	1,467.37
02/28/2014	14.67	1,467.37	1,482.04
03/31/2014	29.35	1.467.37	1,496,72

TOTAL TAXES DUE

\$1,467.37

Apply For Third Party Notification By: 11/30/2014

Taxes paid by _____CA CH

CHECK BOX [] AND RETURN ENTIRE BILL FOR RECEIPT

Bill No. 000901 2014 TOWN & COUNTY TAXES 042200 19.002-1-15.2 RECEIVER'S STUB Ashford Town of: Pay By: 01/31/2014 **Bank Code** 0.00 1,467,37 1,467.37 School: Griffith Institute 02/28/2014 14.67 1,467.37 1,482.04 Property Address: 6614 Cross Rd TOTAL TAXES DUE 03/31/2014 29.35 1,467.37 1,496.72 \$1,467.37

Nagel William G Nagel Sharon 6614 Cross Rd Springville, NY 14141



* For Fiscal Year 01/01/2014 to 12/31/2014

* Warrant Date 12/11/2013

Bill No. Sequence No.

000902

781 Page No. 1 of 1

TO PAY IN PERSON

MAKE CHECKS PAYABLE TO: Patricia R Dashnaw, Tax Coll

PO Box 306

West Valley, NY 14171

716-942-6016 ext 8

Ashford Community Center 9377 Route 240 West Valley Jan Tu/Th 8-5 W 5-7 Sat 9-11

Feb Tu 8-2 Th 12-5

Mar Tu 8-2 Th 12-5

Nappo Dale M 275 Idlewood

Tonawanda, NY 14150

SWIS S/B/L ADDRESS & LEGAL DESCRIPTION & CK DIGIT

10.004-1-47.2 042200

Address: Edies Rd Town of: Ashford

Griffith Institute School:

NYS Tax & Finance School District Code:

314 - Rural vac<10 Roll Sect. 1

7.75

Parcel Acreage: Account No.

Bank Code

CNTY 19,991,024 **Estimated State Aid:** 6,700

62.00

10,806

TOWN 144,476

PROPERTY TAXPAYER'S BILL OF RIGHTS The Total Assessed Value of this property is:

The Uniform Percentage of Value used to establish assessments in your municipality was: The assessor estimates the Full Market Value of this property as of July 1, 2012 was:

If you feel your assessment is too high, you have the right to seek a reduction in the future. For further information, please talk to your assessor or go to www.cattco.org/real_property. Please note that the period for filing complaints on the above assessment has passed.

Value Tax Purpose Full Value Estimate Value Exemption Exemption Tax Purpose Full Value Estimate

PROPERTY TAXES Taxing Purpose	<u>S</u>	Total Tax Levy	% Change From <u>Prior Year</u>	Taxable Assessed Value or Units	Rates per \$1000 or per Unit	Tax Amount
County Tax - 2014		1,022,579	5.0	6,700.00	13.406789	89.83
Medicaid		600,078	-2.0	6,700.00	7.867488	52.71
Town Tax - 2014		414,872	36.5	6,700.00	5.419489	36.31
School Relevy						237.72
West Valley Fire	TOTAL	167,093	0.0	6,700.00	2.094571	14.03
If 65 or over, and this	is your primary	residence, you may be				

eligible for a Sr. Citizen exemption. You must apply by 3/1. For more information, call your assessor at 716/942-6016 Town Clerk/Tax Collector Office has been moved to the

Front of the building. Please use front door.

Taxes from one or more prior levies remain due and owing as of 12/10/12. For payment information contact the County Treasurers Office at 716/701-3296 or 716/938-2290.

Property description(s): 77 06 06

PENALTY SCHEDULE	Penalty/Interest	Amount	Total Due	TOTAL TAXES
Due By: 01/31/2014	0.00	430.60	430.60	TOTAL TAXES
02/28/2014	4.31	430.60	434.91	
03/31/2014	8.61	430.60	439.21	

DUE

\$430.60

000902

\$430.60

Apply For Third Party Notification By: 11/30/2014

CHECK BOX [] AND RETURN ENTIRE BILL FOR RECEIPT

RECEIVER'S STUB Ashford Town of: Pay By: 01/31/2014 0.00 430.60 Griffith Institute School: 02/28/2014 4.31 430.60 Property Address: Edies Rd

Nappo Dale M 275 Idlewood Tonawanda, NY 14150

430.60 434.91 03/31/2014 430.60 439.21 8.61

2014 TOWN & COUNTY TAXES

Bank Code TOTAL TAXES DUE

042200 10.004-1-47.2

Bill No.

** Prior Taxes Due **



* For Fiscal Year 01/01/2014 to 12/31/2014

* Warrant Date 12/11/2013

Bill No. Sequence No.

000903

Page No.

782 1 of 1

MAKE CHECKS PAYABLE TO:

Patricia R Dashnaw, Tax Coll PO Box 306

West Valley, NY 14171

716-942-6016 ext 8

TO PAY IN PERSON

Ashford Community Center 9377 Route 240 West Valley Jan Tu/Th 8-5 W 5-7 Sat 9-11

Feb Tu 8-2 Th 12-5 Mar Tu 8-2 Th 12-5

Nason Gerald R Nason Rosemary 4871 Creek Rd Springville, NY 14141 SWIS S/B/L ADDRESS & LEGAL DESCRIPTION & CK DIGIT

11.002-2-2.1 042200 Address: Folts Rd Town of: Ashford

West Valley Central School:

NYS Tax & Finance School District Code:

105 - Vac farmland Roll Sect. 1 Parcel Acreage: 34.55

21,200

62.00

34.194

Account No.

Bank Code

Estimated State Aid:

CNTY 19,991,024

TOWN 144,476

PROPERTY TAXPAYER'S BILL OF RIGHTS

The Total Assessed Value of this property is:

The Uniform Percentage of Value used to establish assessments in your municipality was: The assessor estimates the Full Market Value of this property as of July 1, 2012 was:

If you feel your assessment is too high, you have the right to seek a reduction in the future. For further information, please talk to your assessor or go to www.cattco.org/real_property. Please note that the period for filing complaints

on the above assessment has passed.

Town Clerk/Tax Collector Office has been moved to the

Front of the building. Please use front door.

Value Tax Purpose Full Value Estimate Value Exemption Exemption Tax Purpose Full Value Estimate Ag Dist 12,363 CO/TOWN/SCH 19,940

PROPERTY TAXES		% Change From	Taxable Assessed Value or Units	Rates per \$1000		
Taxing Purpose	Total Tax Levy	Prior Year	Tunus Tabbesseu Vuide 62 Cinus	or per Unit	Tax Amount	
County Tax - 2014	1,022,579	5.0	8,837.00	13.406789	118.48	
Medicaid	600,078	-2.0	8,837.00	7.867488	69.52	
Town Tax - 2014	414,872	36.5	8,837.00	5.419489	47.89	
West Valley Fire TOTA	L 167,093	0.0	21,200.00	2.094571	44.40	
If 65 or over, and this is your primary residence, you may be						
eligible for a Sr. Citizen exemption. You must apply by 3/1.						
For more information, call you	r assessor at 716/942-6016					

MAY BE SUBJECT TO PAYMENT UNDER AG DIST LAW UNTIL 2017

Property description(s): 39 06 06

PENALTY SCHEDULE	Penalty/Interest	Amount	Total Due	TC
Due By: 01/31/2014	0.00	280.29	280.29	TC
02/28/2014	2.80	280.29	283.09	
03/31/2014	5.61	280.29	285.90	

OTAL TAXES DUE

\$280.29

Apply For Third Party Notification By: 11/30/2014

CHECK BOX [] AND RETURN ENTIRE BILL FOR RECEIPT

Bill No. 000903 2014 TOWN & COUNTY TAXES 042200 11.002-2-2.1 RECEIVER'S STUB Ashford Town of: Pay By: 01/31/2014 **Bank Code** 0.00 280.29 280.29 School: West Valley Central 02/28/2014 2.80 280.29 283.09 Property Address: Folts Rd TOTAL TAXES DUE 03/31/2014 280.29 285.90 5.61 \$280.29

Nason Gerald R Nason Rosemary 4871 Creek Rd Springville, NY 14141



* For Fiscal Year 01/01/2014 to 12/31/2014

* Warrant Date 12/11/2013

Bill No. Sequence No.

000906

783

Page No. 1 of 1

MAKE CHECKS PAYABLE TO:

Patricia R Dashnaw, Tax Coll PO Box 306

716-942-6016 ext 8

Exemption

West Valley, NY 14171

TO PAY IN PERSON

Ashford Community Center 9377 Route 240 West Valley Jan Tu/Th 8-5 W 5-7 Sat 9-11 Feb Tu 8-2 Th 12-5 Mar Tu 8-2 Th 12-5

Neamon Eugene F Neamon Wife 5366 Williams St West Valley, NY 14171

SWIS S/B/L ADDRESS & LEGAL DESCRIPTION & CK DIGIT

29.007-1-6 042200 Address: 5366 Williams St

Town of: Ashford

West Valley Central School:

NYS Tax & Finance School District Code:

210 - 1 Family Res Roll Sect. 1 **Parcel Dimensions:**

Account No.

100.00 X 159.00

Bank Code

Estimated State Aid:

Value

CNTY 19,991,024

TOWN 144,476

PROPERTY TAXPAYER'S BILL OF RIGHTS

The Total Assessed Value of this property is:

The Uniform Percentage of Value used to establish assessments in your municipality was:

The assessor estimates the Full Market Value of this property as of July 1, 2012 was:

If you feel your assessment is too high, you have the right to seek a reduction in the future. For further information,

Full Value Estimate

please talk to your assessor or go to www.cattco.org/real_property. Please note that the period for filing complaints on the above assessment has passed.

Tax Purpose

Value

55.800

90,000

Tax Purpose

62.00

Full Value Estimate

PROPERTY TAXES Taxing Purpose		Total Tax Levy	% Change From <u>Prior Year</u>	Taxable Assessed Value or Units	Rates per \$1000 or per Unit	Tax Amount
County Tax - 2014		1,022,579	5.0	55,800.00	13.406789	748.10
Medicaid		600,078	-2.0	55,800.00	7.867488	439.01
Town Tax - 2014		414,872	36.5	55,800.00	5.419489	302.41
West Valley Light TO	OTAL	9,239	0.0	55,800.00	.743235	41.47
If 65 or over, and this is your primary residence, you may be						

eligible for a Sr. Citizen exemption. You must apply by 3/1. For more information, call your assessor at 716/942-6016 Town Clerk/Tax Collector Office has been moved to the Front of the building. Please use front door.

Property description(s): 15 05 06

PENALTY SCHEDULE	Penalty/Interest	Amount	Total Due	
Due By: 01/31/2014	0.00	1,530.99	1,530.99	
02/28/2014	15.31	1,530.99	1,546.30	
03/31/2014	30.62	1,530.99	1,561.61	

TOTAL TAXES DUE

Exemption

\$1,530.99

Apply For Third Party Notification By: 11/30/2014

West Valley Central

5366 Williams St

CHECK BOX [] AND RETURN ENTIRE BILL FOR RECEIPT

2014 TOWN & COUNTY TAXES RECEIVER'S STUB Ashford

Pay By: 01/31/2014 0.00 1,530.99 1,530.99 02/28/2014 15.31 1,530.99 03/31/2014 30.62 1,530.99

1,546.30 1,561.61

Bank Code TOTAL TAXES DUE

Bill No.

042200

\$1,530.99

29.007-1-6

000906

Neamon Eugene F Neamon Wife 5366 Williams St West Valley, NY 14171

Town of:

School:

Property Address:



* For Fiscal Year 01/01/2014 to 12/31/2014

* Warrant Date 12/11/2013

Bill No. Sequence No.

000907 784

Page No.

1 of 1

MAKE CHECKS PAYABLE TO:

Patricia R Dashnaw, Tax Coll PO Box 306

West Valley, NY 14171

716-942-6016 ext 8

TO PAY IN PERSON

Ashford Community Center 9377 Route 240 West Valley Jan Tu/Th 8-5 W 5-7 Sat 9-11

Feb Tu 8-2 Th 12-5 Mar Tu 8-2 Th 12-5

Needham Marian V 158 Alabama St Buffalo, NY 14204

SWIS S/B/L ADDRESS & LEGAL DESCRIPTION & CK DIGIT

29.003-1-21.2 042200 Address: Hebdon Rd Town of: Ashford

West Valley Central School:

NYS Tax & Finance School District Code:

30,300

62.00

48.871

312 - Vac w/imprv Roll Sect. 1 26.60

Parcel Acreage: Account No.

Bank Code

Estimated State Aid:

CNTY 19,991,024

TOWN 144,476

PROPERTY TAXPAYER'S BILL OF RIGHTS

The Total Assessed Value of this property is:

The Uniform Percentage of Value used to establish assessments in your municipality was: The assessor estimates the Full Market Value of this property as of July 1, 2012 was:

If you feel your assessment is too high, you have the right to seek a reduction in the future. For further information, please talk to your assessor or go to www.cattco.org/real_property. Please note that the period for filing complaints

on the above assessment has passed.

Town Clerk/Tax Collector Office has been moved to the

Front of the building. Please use front door.

Value Tax Purpose Full Value Estimate Value Exemption Exemption Tax Purpose Full Value Estimate

PROPERTY TAXES	<u>S</u>		% Change From	Taxable Assessed Value or Units	Rates per \$1000	
Taxing Purpose		Total Tax Levy	Prior Year	Tunus Tabbesseu Vuide 62 Cinus	or per Unit	Tax Amount
County Tax - 2014		1,022,579	5.0	30,300.00	13.406789	406.23
Medicaid		600,078	-2.0	30,300.00	7.867488	238.38
Town Tax - 2014		414,872	36.5	30,300.00	5.419489	164.21
West Valley Fire	TOTAL	167,093	0.0	30,300.00	2.094571	63.47
If 65 or over, and this is your primary residence, you may be						
eligible for a Sr. Citizen exemption. You must apply by 3/1.						
For more information, call your assessor at 716/942-6016						

Property description(s): 36 05 06

PENALTY SCHEDULE	renaity/interest	Amount	Total Due
Due By: 01/31/2014	0.00	872.29	872.29
02/28/2014	8.72	872.29	881.01
03/31/2014	17.45	872.29	889.74

TOTAL TAXES DUE

\$872.29

Apply For Third Party Notification By: 11/30/2014

CHECK BOX [] AND RETURN ENTIRE BILL FOR RECEIPT

Bill No. 000907 2014 TOWN & COUNTY TAXES 042200 29.003-1-21.2 RECEIVER'S STUB Ashford Town of: Pay By: 01/31/2014 **Bank Code** 0.00 872.29 872.29 School: West Valley Central 02/28/2014 8.72 872.29 881.01 Property Address: Hebdon Rd TOTAL TAXES DUE 03/31/2014 17.45 872.29 889.74 \$872.29

Needham Marian V 158 Alabama St Buffalo, NY 14204



* For Fiscal Year 01/01/2014 to 12/31/2014

* Warrant Date 12/11/2013

Bill No. Sequence No.

000908 785

Page No. 1 of 1

MAKE CHECKS PAYABLE TO:

Patricia R Dashnaw, Tax Coll PO Box 306

West Valley, NY 14171

716-942-6016 ext 8

TO PAY IN PERSON

Ashford Community Center 9377 Route 240 West Valley Jan Tu/Th 8-5 W 5-7 Sat 9-11 Feb Tu 8-2 Th 12-5

Mar Tu 8-2 Th 12-5

Nelson (L/U) Janet M Abramo Michael P 10695 NYS Rte 240 West Valley, NY 14171

SWIS S/B/L ADDRESS & LEGAL DESCRIPTION & CK DIGIT

11.003-2-18.3 042200

Address: 10695 Nys Rte 240

Town of: Ashford

Griffith Institute School:

NYS Tax & Finance School District Code:

240 - Rural res Roll Sect. 1

11.80

Parcel Acreage: Account No. 1574

Bank Code

CNTY 19,991,024 **Estimated State Aid:**

85,200

62.00

137,419

TOWN 144,476

PROPERTY TAXPAYER'S BILL OF RIGHTS

The Total Assessed Value of this property is:

The Uniform Percentage of Value used to establish assessments in your municipality was:

The assessor estimates the Full Market Value of this property as of July 1, 2012 was:

If you feel your assessment is too high, you have the right to seek a reduction in the future. For further information,

please talk to your assessor or go to www.cattco.org/real_property. Please note that the period for filing complaints on the above assessment has passed.

Exemption	<u>Value</u> <u>Tax Purpose</u>	Full Value Estimate	Exemption	<u>Value</u> <u>Tax Purpose</u>	Full Value Estimate
Wvet C/t	7,440 COUNTY/TOV	VN 12,000	Aged C	34,992 COUNTY	56,439

PROPERTY TAXES Taxing Purpose	<u>S</u>	Total Tax Levy	% Change From <u>Prior Year</u>	Taxable Assessed Value or Units	Rates per \$1000 or per Unit	Tax Amount
County Tax - 2014		1,022,579	5.0	42,768.00	13.406789	573.38
Medicaid		600,078	-2.0	42,768.00	7.867488	336.48
Town Tax - 2014		414,872	36.5	77,760.00	5.419489	421.42
West Valley Fire	TOTAL	167,093	0.0	85,200.00	2.094571	178.46
If 65 or over, and this	is your prima	ary residence, you may be				
eligible for a Sr. Citizen exemption. You must apply by 3/1.						
For more information, call your assessor at 716/942-6016						
Town Clerk/Tax Colle	ector Office h	as been moved to the				

Property description(s): 57/6/6

Front of the building. Please use front door.

renaity/interest	Amount	1 otai Due
0.00	1,509.74	1,509.74
15.10	1,509.74	1,524.84
30.19	1,509.74	1,539.93
	0.00 15.10	0.00 1,509.74 15.10 1,509.74

TOTAL TAXES DUE

\$1,509.74

Apply For Third Party Notification By: 11/30/2014

CHECK BOX [] AND RETURN ENTIRE BILL FOR RECEIPT

Bill No. 000908 2014 TOWN & COUNTY TAXES 042200 11.003-2-18.3 RECEIVER'S STUB Ashford Town of: Pay By: 01/31/2014 **Bank Code** 0.00 1,509,74 1,509.74 School: Griffith Institute 02/28/2014 15.10 1,509.74 1,524.84 Property Address: 10695 Nys Rte 240 TOTAL TAXES DUE 03/31/2014 30.19 1,509.74 1,539.93 \$1,509.74

Nelson (L/U) Janet M Abramo Michael P 10695 NYS Rte 240 West Valley, NY 14171



* For Fiscal Year 01/01/2014 to 12/31/2014

* Warrant Date 12/11/2013

Bill No. Sequence No.

000909

786 1 of 1

Page No.

153.91

MAKE CHECKS PAYABLE TO:

Patricia R Dashnaw, Tax Coll PO Box 306

West Valley, NY 14171

716-942-6016 ext 8

TO PAY IN PERSON

Ashford Community Center 9377 Route 240 West Valley Jan Tu/Th 8-5 W 5-7 Sat 9-11 Feb Tu 8-2 Th 12-5

Mar Tu 8-2 Th 12-5

Nelson David M 8567 Rte 240 Machias, NY 14101

SWIS S/B/L ADDRESS & LEGAL DESCRIPTION & CK DIGIT

11.003-2-4 042200 Address: Nys Rte 240 Town of: Ashford

School: West Valley Central

NYS Tax & Finance School District Code:

55,600

62.00

89,677

105 - Vac farmland Roll Sect. 1

Parcel Acreage: Account No. 0542

Bank Code

Estimated State Aid:

CNTY 19,991,024

TOWN 144,476

PROPERTY TAXPAYER'S BILL OF RIGHTS

The Total Assessed Value of this property is:

The Uniform Percentage of Value used to establish assessments in your municipality was: The assessor estimates the Full Market Value of this property as of July 1, 2012 was:

If you feel your assessment is too high, you have the right to seek a reduction in the future. For further information, please talk to your assessor or go to www.cattco.org/real_property. Please note that the period for filing complaints

on the above assessment has passed.

Town Clerk/Tax Collector Office has been moved to the

Front of the building. Please use front door.

Exemption	Value	Tax Purpose	Full Value Estimate	Exemption	Value	Tax Purpose	Full Value Estimate
Exchiption	v aruc	Tux Turpose	I dii value Estillate	Excliption	v aruc	Tax Turpose	Tull value Estillate

PROPERTY TAXES Taxing Purpose	<u>T</u>	<u> Cotal Tax Levy</u>	% Change From <u>Prior Year</u>	Taxable Assessed Value or Units	Rates per \$1000 or per Unit	Tax Amount
County Tax - 2014		1,022,579	5.0	55,600.00	13.406789	745.42
Medicaid		600,078	-2.0	55,600.00	7.867488	437.43
Town Tax - 2014		414,872	36.5	55,600.00	5.419489	301.32
West Valley Fire T	OTAL	167,093	0.0	55,600.00	2.094571	116.46
If 65 or over, and this is your primary residence, you may be						
eligible for a Sr. Citizen exemption. You must apply by 3/1.						
For more information, call your assessor at 716/942-6016						

Property description(s): 52 06 06

Penaity/Interest	Amount	<u> 1 otal Due</u>
0.00	1,600.63	1,600.63
16.01	1,600.63	1,616.64
32.01	1,600.63	1,632.64
	0.00 16.01	0.00 1,600.63 16.01 1,600.63

TOTAL TAXES DUE

\$1,600.63

Apply For Third Party Notification By: 11/30/2014

CHECK BOX [] AND RETURN ENTIRE BILL FOR RECEIPT

Bill No. 2014 TOWN & COUNTY TAXES RECEIVER'S STUB Ashford Town of: Pay By: 01/31/2014 **Bank Code** 0.00 1,600.63 1,600.63 School: West Valley Central Property Address: Nys Rte 240

02/28/2014 16.01 1,600.63 1,616.64 03/31/2014 1,600.63 1,632.64 32.01

TOTAL TAXES DUE

042200

\$1,600.63

000909

11.003-2-4

Nelson David M 8567 Rte 240 Machias, NY 14101



* For Fiscal Year 01/01/2014 to 12/31/2014

* Warrant Date 12/11/2013

Bill No. Sequence No. Page No.

1.35

000910 787

1 of 1

SWIS S/B/L ADDRESS & LEGAL DESCRIPTION & CK DIGIT MAKE CHECKS PAYABLE TO: TO PAY IN PERSON

Patricia R Dashnaw, Tax Coll PO Box 306

West Valley, NY 14171

716-942-6016 ext 8

Ashford Community Center 9377 Route 240 West Valley Jan Tu/Th 8-5 W 5-7 Sat 9-11 Feb Tu 8-2 Th 12-5

Mar Tu 8-2 Th 12-5

Nelson David M 8567 Rte 240 Machias, NY 14101

042200 11.003-2-18.2 Address: 10695 Nys Rte 240

Town of: Ashford

Griffith Institute School:

NYS Tax & Finance School District Code:

Roll Sect. 1 314 - Rural vac<10

Parcel Acreage:

Account No.

Bank Code

CNTY 19,991,024 **Estimated State Aid:**

900

TOWN 144,476

PROPERTY TAXPAYER'S BILL OF RIGHTS

The Total Assessed Value of this property is:

The Uniform Percentage of Value used to establish assessments in your municipality was: 62.00 The assessor estimates the Full Market Value of this property as of July 1, 2012 was: 1.452

If you feel your assessment is too high, you have the right to seek a reduction in the future. For further information, please talk to your assessor or go to www.cattco.org/real_property. Please note that the period for filing complaints

	assessment has passed.	cattco.org/rear_prop	erty. Flease note that the period	101 11111	ig compianits	
Exemption	<u>Value</u> <u>Tax Purpose</u>	Full Value Estimate	<u>Exemption</u>	<u>Value</u>	Tax Purpose	Full Value Estimate

PROPERTY TAXES <u>Taxing Purpose</u>	Total Tax Levy	% Change From <u>Prior Year</u>	Taxable Assessed Value or Units	Rates per \$1000 or per Unit	Tax Amount	
County Tax - 2014	1,022,579	5.0	900.00	13.406789	12.07	
Medicaid	600,078	-2.0	900.00	7.867488	7.08	
Town Tax - 2014	414,872	36.5	900.00	5.419489	4.88	
West Valley Fire TOTAL	167,093	0.0	900.00	2.094571	1.89	
If 65 or over, and this is your prin	nary residence, you may be					
eligible for a Sr. Citizen exemption. You must apply by 3/1.						
For more information, call your assessor at 716/942-6016						
Town Clerk/Tax Collector Office	has been moved to the					

Property description(s): 57 06 06

Front of the building. Please use front door.

PENALTY SCHEDULE	Penalty/Interest	Amount	Total Due	TOTAL TAVECDIE
Due By: 01/31/2014	0.00	25.92	25.92	TOTAL TAXES DUE
02/28/2014	0.26	25.92	26.18	
03/31/2014	0.52	25.92	26.44	

\$25.92

Apply For Third Party Notification By: 11/30/2014

CHECK BOX [] AND RETURN ENTIRE BILL FOR RECEIPT

Town of:	Ashford	2014 TOWN & COUNTY TAXES RECEIVER'S STUB				Bill No. 000910 042200 11.003-2-18.2	
School:	Griffith Institute	Pay By: 01/31/2014	0.00	25.92	25.92	Bank Code	
Property Address:	10695 Nys Rte 240	02/28/2014 03/31/2014	0.26 0.52	25.92 25.92	26.18 26.44	TOTAL TAXES DUE	

Nelson David M 8567 Rte 240 Machias, NY 14101



* For Fiscal Year 01/01/2014 to 12/31/2014

* Warrant Date 12/11/2013

Bill No. Sequence No.

000911

Page No.

788 1 of 1

MAKE CHECKS PAYABLE TO:

Patricia R Dashnaw, Tax Coll PO Box 306

West Valley, NY 14171

716-942-6016 ext 8

TO PAY IN PERSON

Ashford Community Center 9377 Route 240 West Valley Jan Tu/Th 8-5 W 5-7 Sat 9-11

Feb Tu 8-2 Th 12-5 Mar Tu 8-2 Th 12-5

Nelson John J 10696 Nys Rte 240

West Valley, NY 14171-9796

SWIS S/B/L ADDRESS & LEGAL DESCRIPTION & CK DIGIT

11.003-2-18.4 042200

Address: 10696 Nys Rte 240

Town of: Ashford

Griffith Institute School: NYS Tax & Finance School District Code:

43,200

62.00

69,677

240 - Rural res Roll Sect. 1

Parcel Acreage: 32.00

Account No. 1588

Estimated State Aid:

Bank Code

CNTY 19,991,024

TOWN 144,476

PROPERTY TAXPAYER'S BILL OF RIGHTS

The Total Assessed Value of this property is:

The Uniform Percentage of Value used to establish assessments in your municipality was:

The assessor estimates the Full Market Value of this property as of July 1, 2012 was:

If you feel your assessment is too high, you have the right to seek a reduction in the future. For further information, please talk to your assessor or go to www.cattco.org/real_property. Please note that the period for filing complaints

on the above assessment has passed.

Exemption	Value	Tax Purpose	Full Value Estimate	Exemption	Value	Tax Purpose	Full Value Estimate

PROPERTY TAXES <u>Taxing Purpose</u>	Total Tax Levy	% Change From <u>Prior Year</u>	Taxable Assessed Value or Units	Rates per \$1000 or per Unit	Tax Amount
County Tax - 2014	1,022,579	5.0	43,200.00	13.406789	579.17
Medicaid	600,078	-2.0	43,200.00	7.867488	339.88
Town Tax - 2014	414,872	36.5	43,200.00	5.419489	234.12
School Relevy					872.83
West Valley Fire TOTAL	167,093	0.0	43,200.00	2.094571	90.49
If 65 or over, and this is your prin	nary residence, you may be				

eligible for a Sr. Citizen exemption. You must apply by 3/1. For more information, call your assessor at 716/942-6016 Town Clerk/Tax Collector Office has been moved to the

Front of the building. Please use front door.

Taxes from one or more prior levies remain due and owing as of 12/10/12. For payment information contact the County Treasurers Office at 716/701-3296 or 716/938-2290.

Property description(s): 57-6-6

PENALTY SCHEDULE	Penalty/Interest	Amount	Total Due	TOTAL TAVES DIE
Due By: 01/31/2014	0.00	2,116.49	2,116.49	TOTAL TAXES DUE
02/28/2014	21.16	2,116.49	2,137.65	
03/31/2014	42.33	2,116.49	2,158.82	

\$2,116.49

000911

Apply For Third Party Notification By: 11/30/2014

CHECK BOX [] AND RETURN ENTIRE BILL FOR RECEIPT

RECEIVER'S STUB Ashford Town of: Pay By: 01/31/2014 0.00 2.116.49 School: Griffith Institute 02/28/2014 21.16 2,116.49 Property Address: 10696 Nys Rte 240

2.116.49 2,137.65 03/31/2014 42.33 2,116.49 2,158.82

2014 TOWN & COUNTY TAXES

TOTAL TAXES DUE \$2,116,49

042200 11.003-2-18.4

Bill No.

Bank Code

** Prior Taxes Due **

Nelson John J 10696 Nys Rte 240 West Valley, NY 14171-9796



* For Fiscal Year 01/01/2014 to 12/31/2014

* Warrant Date 12/11/2013

Bill No. Sequence No.

000912 789

Page No.

1 of 1

MAKE CHECKS PAYABLE TO:

Patricia R Dashnaw, Tax Coll

PO Box 306

West Valley, NY 14171

716-942-6016 ext 8

TO PAY IN PERSON

Ashford Community Center 9377 Route 240 West Valley Jan Tu/Th 8-5 W 5-7 Sat 9-11

Feb Tu 8-2 Th 12-5 Mar Tu 8-2 Th 12-5

Neudeck George Neudeck Jacqueline

PO Box 86

West Valley, NY 14171-0086

SWIS S/B/L ADDRESS & LEGAL DESCRIPTION & CK DIGIT

29.011-2-47 042200

Address: 9346 Nys Rte 240

Town of: Ashford

School: West Valley Central

NYS Tax & Finance School District Code:

64,900

62.00

210 - 1 Family Res Roll Sect. 1 **Parcel Dimensions:** 70.00 X 300.00

Account No.

Estimated State Aid:

Bank Code

CNTY 19,991,024

TOWN 144,476

PROPERTY TAXPAYER'S BILL OF RIGHTS

The Total Assessed Value of this property is:

The Uniform Percentage of Value used to establish assessments in your municipality was:

The assessor estimates the Full Market Value of this property as of July 1, 2012 was:

104,677 If you feel your assessment is too high, you have the right to seek a reduction in the future. For further information, please talk to your assessor or go to www.cattco.org/real_property. Please note that the period for filing complaints

on the above assessment has passed.

Value Tax Purpose Full Value Estimate Value Exemption Exemption Tax Purpose Full Value Estimate 7,440 COUNTY/TOWN Wvet C/t 12,000

PROPERTY TAXES Taxing Purpose	Total Tax Levy	% Change From <u>Prior Year</u>	Taxable Assessed Value or Units	Rates per \$1000 or per Unit	Tax Amount
County Tax - 2014	1,022,579	5.0	57,460.00	13.406789	770.35
Medicaid	600,078	-2.0	57,460.00	7.867488	452.07
Town Tax - 2014	414,872	36.5	57,460.00	5.419489	311.40
West Valley Fire TOTAL	167,093	0.0	64,900.00	2.094571	135.94
West Valley Light TOTAL	9,239	0.0	64,900.00	.743235	48.24
If 65 or over, and this is your prima	ary residence, you may be				

eligible for a Sr. Citizen exemption. You must apply by 3/1. For more information, call your assessor at 716/942-6016 Town Clerk/Tax Collector Office has been moved to the Front of the building. Please use front door.

Property description(s): 14 05 06

Penaity/Interest	<u>Amount</u>	<u> 1 otal Due</u>
0.00	1,718.00	1,718.00
17.18	1,718.00	1,735.18
34.36	1,718.00	1,752.36
	0.00 17.18	0.00 1,718.00 17.18 1,718.00

TOTAL TAXES DUE

\$1,718.00

000912

\$1,718.00

29.011-2-47

TOTAL TAXES DUE

Apply For Third Party Notification By: 11/30/2014

CHECK BOX [] AND RETURN ENTIRE BILL FOR RECEIPT

2014 TOWN & COUNTY TAXES RECEIVER'S STUB

> Pay By: 01/31/2014 0.00 1.718.00 1.718.00 02/28/2014 17.18 1,718.00 1,735.18 03/31/2014 34.36 1,718.00 1,752.36

Neudeck George Neudeck Jacqueline PO Box 86 West Valley, NY 14171-0086

Town of:

School:

Property Address:

Ashford

West Valley Central

9346 Nys Rte 240



042200

Bank Code

Bill No.

* For Fiscal Year 01/01/2014 to 12/31/2014

* Warrant Date 12/11/2013

Bill No. Sequence No.

5.18

000913

Page No.

790 1 of 1

MAKE CHECKS PAYABLE TO:

Patricia R Dashnaw, Tax Coll PO Box 306

West Valley, NY 14171

716-942-6016 ext 8

TO PAY IN PERSON

Ashford Community Center 9377 Route 240 West Valley Jan Tu/Th 8-5 W 5-7 Sat 9-11

Feb Tu 8-2 Th 12-5 Mar Tu 8-2 Th 12-5

Neuman David H 9012 Rte 219

West Valley, NY 14171

SWIS S/B/L ADDRESS & LEGAL DESCRIPTION & CK DIGIT

28.002-2-23 042200

Address: 9012 Us Rte 219

Town of: Ashford

West Valley Central School:

NYS Tax & Finance School District Code:

55.300

62.00

89,194

270 - Mfg housing Roll Sect. 1

Parcel Acreage:

Account No.

Bank Code

Estimated State Aid:

CNTY 19,991,024

TOWN 144,476

PROPERTY TAXPAYER'S BILL OF RIGHTS

The Total Assessed Value of this property is:

The Uniform Percentage of Value used to establish assessments in your municipality was:

The assessor estimates the Full Market Value of this property as of July 1, 2012 was:

If you feel your assessment is too high, you have the right to seek a reduction in the future. For further information, please talk to your assessor or go to www.cattco.org/real_property. Please note that the period for filing complaints

on the above assessment has passed.

Value Tax Purpose Full Value Estimate Value Exemption Exemption Tax Purpose Full Value Estimate

PROPERTY TAXES Taxing Purpose	Total Tax Le	% Change Fron <u>Prior Year</u>	m Taxable Assessed Value or Units	Rates per \$1000 or per Unit	Tax Amount
County Tax - 2014	1,022,5	79 5.0	55,300.00	13.406789	741.40
Medicaid	600,0	78 -2.0	55,300.00	7.867488	435.07
Town Tax - 2014	414,8	72 36.5	55,300.00	5.419489	299.70
West Valley Fire TO	OTAL 167,0	93 0.0	55,300.00	2.094571	115.83
Ashford Light TO	OTAL 2,3	11 0.0	55,300.00	.560332	30.99
If 65 or over, and this is yo	our primary residence, you	nay be			

eligible for a Sr. Citizen exemption. You must apply by 3/1. For more information, call your assessor at 716/942-6016 Town Clerk/Tax Collector Office has been moved to the Front of the building. Please use front door.

Property description(s): 45/53 05 06

PENALTY SCHEDULE	Penalty/Interest	Amount	Total Due	TOTAL TAXES DIE	¢1 (33 00
Due By: 01/31/2014	0.00	1,622.99	1,622.99	TOTAL TAXES DUE	\$1,622.99
02/28/2014	16.23	1,622.99	1,639.22		
03/31/2014	32.46	1,622.99	1,655.45		

Apply For Third Party Notification By: 11/30/2014

CHECK BOX [] AND RETURN ENTIRE BILL FOR RECEIPT

Bill No. 000913 2014 TOWN & COUNTY TAXES 042200 RECEIVER'S STUB 28.002-2-23 Ashford Town of: Pay By: 01/31/2014 **Bank Code** 0.00 1,622,99 1,622,99 School: West Valley Central 02/28/2014 16.23 1,622.99 1,639.22 Property Address: 9012 Us Rte 219 TOTAL TAXES DUE 03/31/2014 32.46 1,622.99 1,655.45 \$1,622.99

Neuman David H 9012 Rte 219 West Valley, NY 14171



* For Fiscal Year 01/01/2014 to 12/31/2014

* Warrant Date 12/11/2013

Bill No. Sequence No.

3.40

000914 791

Page No.

1 of 1

MAKE CHECKS PAYABLE TO:

Patricia R Dashnaw, Tax Coll PO Box 306

West Valley, NY 14171

716-942-6016 ext 8

TO PAY IN PERSON

Mar Tu 8-2 Th 12-5

Ashford Community Center 9377 Route 240 West Valley Jan Tu/Th 8-5 W 5-7 Sat 9-11 Feb Tu 8-2 Th 12-5

Neumann Richard L Neumann Susan M 10073 Rte 240 West Valley, NY 14171

SWIS S/B/L ADDRESS & LEGAL DESCRIPTION & CK DIGIT

20.001-1-27 042200

Address: 10057 Nys Rte 240

Town of: Ashford

School: West Valley Central

NYS Tax & Finance School District Code:

210 - 1 Family Res Roll Sect. 1

Parcel Acreage: Account No.

45,100

62.00

72,742

Estimated State Aid:

Bank Code

CNTY 19,991,024

TOWN 144,476

PROPERTY TAXPAYER'S BILL OF RIGHTS

The Total Assessed Value of this property is:

The Uniform Percentage of Value used to establish assessments in your municipality was:

The assessor estimates the Full Market Value of this property as of July 1, 2012 was:

If you feel your assessment is too high, you have the right to seek a reduction in the future. For further information, please talk to your assessor or go to www.cattco.org/real_property. Please note that the period for filing complaints

on the above assessment has passed.

Value Tax Purpose Full Value Estimate Value Exemption Exemption Tax Purpose Full Value Estimate

PROPERTY TAXES <u>Taxing Purpose</u>		Total Tax Levy	% Change From <u>Prior Year</u>	Taxable Assessed Value or Units	Rates per \$1000 or per Unit	Tax Amount
County Tax - 2014		1,022,579	5.0	45,100.00	13.406789	604.65
Medicaid		600,078	-2.0	45,100.00	7.867488	354.82
Town Tax - 2014		414,872	36.5	45,100.00	5.419489	244.42
School Relevy						1,910.56
West Valley Fire T	ΓΟΤΑL	167,093	0.0	45,100.00	2.094571	94.47
If 65 or over, and this is your primary residence, you may be						

eligible for a Sr. Citizen exemption. You must apply by 3/1. For more information, call your assessor at 716/942-6016 Town Clerk/Tax Collector Office has been moved to the

Front of the building. Please use front door.

Taxes from one or more prior levies remain due and owing as of 12/10/12. For payment information contact the County Treasurers Office at 716/701-3296 or 716/938-2290.

Property description(s): 49 06 06

PENALTY SCHEDULE	Penalty/Interest	Amount	Total Due
Due By: 01/31/2014	0.00	3,208.92	3,208.92
02/28/2014	32.09	3,208.92	3,241.01
03/31/2014	64.18	3,208.92	3,273.10

TOTAL TAXES DUE

\$3,208.92

Apply For Third Party Notification By: 11/30/2014

CHECK BOX [] AND RETURN ENTIRE BILL FOR RECEIPT

2014 TOWN & COUNTY TAXES RECEIVER'S STUB

Pay By: 01/31/2014 0.00 3,208,92 02/28/2014 32.09 3,208.92 03/31/2014 64.18

3,208,92 3,241.01 3,208.92 3,273.10

Bill No. 000914 042200 20.001-1-27

Bank Code

TOTAL TAXES DUE \$3,208.92

** Prior Taxes Due **

Neumann Richard L Neumann Susan M 10073 Rte 240 West Valley, NY 14171

Town of:

School:

Property Address:

Ashford

West Valley Central

10057 Nys Rte 240



* For Fiscal Year 01/01/2014 to 12/31/2014

Bill No. Sequence No.

000915

Page No.

792 1 of 2

MAKE CHECKS PAYABLE TO:

* Warrant Date 12/11/2013

Patricia R Dashnaw, Tax Coll PO Box 306

West Valley, NY 14171

716-942-6016 ext 8

TO PAY IN PERSON

Ashford Community Center 9377 Route 240 West Valley Jan Tu/Th 8-5 W 5-7 Sat 9-11

Feb Tu 8-2 Th 12-5 Mar Tu 8-2 Th 12-5

Neumann Richard L Sr Neumann Susan M 10073 Nys Rte 240 West Valley, NY 14171 SWIS S/B/L ADDRESS & LEGAL DESCRIPTION & CK DIGIT

20.001-1-28.2 042200

Address: Fox Valley & Nys Rte 240

Town of: Ashford

School: West Valley Central

NYS Tax & Finance School District Code:

322 - Rural vac>10 Roll Sect. 1

127.55

Parcel Acreage: Account No.

Bank Code

CNTY 19,991,024 **Estimated State Aid:**

56,700

62.00

91.452

TOWN 144,476

PROPERTY TAXPAYER'S BILL OF RIGHTS

The Total Assessed Value of this property is:

The Uniform Percentage of Value used to establish assessments in your municipality was:

The assessor estimates the Full Market Value of this property as of July 1, 2012 was:

If you feel your assessment is too high, you have the right to seek a reduction in the future. For further information, please talk to your assessor or go to www.cattco.org/real_property. Please note that the period for filing complaints

on the above assessment has passed.

Value Tax Purpose Full Value Estimate Value Exemption Exemption Tax Purpose Full Value Estimate Ag Dist CO/TOWN/SCH

PROPERTY TAXES <u>Taxing Purpose</u>	Total Tax Levy	% Change From <u>Prior Year</u>	Taxable Assessed Value or Units	Rates per \$1000 or per Unit	Tax Amount
County Tax - 2014	1,022,579	5.0	56,700.00	13.406789	760.16
Medicaid	600,078	-2.0	56,700.00	7.867488	446.09
Town Tax - 2014	414,872	36.5	56,700.00	5.419489	307.29
School Relevy					2,401.97
West Valley Fire TOTAL	167,093	0.0	56,700.00	2.094571	118.76
If 65 or over and this is your priv	marri racidanaa van may ba				

If 65 or over, and this is your primary residence, you may be eligible for a Sr. Citizen exemption. You must apply by 3/1. For more information, call your assessor at 716/942-6016

Town Clerk/Tax Collector Office has been moved to the

Front of the building. Please use front door.

Taxes from one or more prior levies remain due and owing as of 12/10/12. For payment information contact the County Treasurers

Office at 716/701-3296 or 716/938-2290.

Property description(s): 49 06 06

PENALTY SCHEDULE Penalty/Interest

Amount

Total Due

Due By:

Town of:

Property Address:

Apply For Third Party Notification By: 11/30/2014

CHECK BOX [] AND RETURN ENTIRE BILL FOR RECEIPT

2014 TOWN & COUNTY TAXES RECEIVER'S STUB

Ashford School: West Valley Central Fox Valley & Nys Rte 240

Pay By:

Bill No. 000915 042200 20.001-1-28.2

Bank Code

TOTAL TAXES DUE \$4,034,27

** Prior Taxes Due **

Neumann Richard L Sr Neumann Susan M 10073 Nvs Rte 240 West Valley, NY 14171



* For Fiscal Year 01/01/2014 to 12/31/2014

* Warrant Date 12/11/2013

Bill No. Sequence No.

000915 793

Page No. 2 of 2

MAKE CHECKS PAYABLE TO:

Patricia R Dashnaw, Tax Coll

PO Box 306

West Valley, NY 14171

716-942-6016 ext 8

TO PAY IN PERSON

Ashford Community Center 9377 Route 240 West Valley Jan Tu/Th 8-5 W 5-7 Sat 9-11

Feb Tu 8-2 Th 12-5 Mar Tu 8-2 Th 12-5

Neumann Richard L Sr Neumann Susan M 10073 Nys Rte 240 West Valley, NY 14171 SWIS S/B/L ADDRESS & LEGAL DESCRIPTION & CK DIGIT

20.001-1-28.2 042200

Address: Fox Valley & Nys Rte 240

Town of: Ashford

School: West Valley Central

NYS Tax & Finance School District Code:

322 - Rural vac>10 Roll Sect. 1

127.55

Parcel Acreage:

Account No.

Bank Code

CNTY 19,991,024 **Estimated State Aid:**

TOWN 144,476

PROPERTY TAXPAYER'S BILL OF RIGHTS

The Total Assessed Value of this property is:

The Uniform Percentage of Value used to establish assessments in your municipality was: The assessor estimates the Full Market Value of this property as of July 1, 2012 was:

If you feel your assessment is too high, you have the right to seek a reduction in the future. For further information, please talk to your assessor or go to www.cattco.org/real_property. Please note that the period for filing complaints

on the above assessment has passed.

Value Tax Purpose Exemption

Full Value Estimate

Exemption

Value Tax Purpose

56,700

62.00

91.452

Full Value Estimate

PROPERTY TAXES

Taxing Purpose

Total Tax Levy

% Change From **Prior Year**

Taxable Assessed Value or Units

Rates per \$1000 <u>or per Unit</u>

Tax Amount

MAY BE SUBJECT TO PAYMENT UNDER AG DIST LAW UNTIL 2017

Property description(s): 49 06 06

PENALTY SCHEDULE	Penalty/Interest	Amount	Total Due
Due By: 01/31/2014	0.00	4,034.27	4,034.27
02/28/2014	40.34	4,034.27	4,074.61
03/31/2014	80.69	4,034.27	4,114.96

TOTAL TAXES DUE

\$4,034.27

Apply For Third Party Notification By: 11/30/2014

CHECK BOX [] AND RETURN ENTIRE BILL FOR RECEIPT

2014 TOWN & COUNTY TAXES

RECEIVER'S STUB

Pay By: 01/31/2014 02/28/2014

03/31/2014

0.00 40.34 80.69

4.034.27 4,034.27 4,034.27

4.034.27 4,074.61 4,114.96

Bill No. 000915 042200 20.001-1-28.2

Bank Code

TOTAL TAXES DUE \$4,034,27

** Prior Taxes Due **

Neumann Richard L Sr Neumann Susan M 10073 Nvs Rte 240 West Valley, NY 14171

Town of:

School:

Property Address:

Ashford

West Valley Central

Fox Valley & Nys Rte 240



* For Fiscal Year 01/01/2014 to 12/31/2014

* Warrant Date 12/11/2013

Bill No. Sequence No.

000916 794 1 of 1

Page No.

MAKE CHECKS PAYABLE TO:

Patricia R Dashnaw, Tax Coll PO Box 306

West Valley, NY 14171 716-942-6016 ext 8

TO PAY IN PERSON

Ashford Community Center 9377 Route 240 West Valley Jan Tu/Th 8-5 W 5-7 Sat 9-11

Feb Tu 8-2 Th 12-5 Mar Tu 8-2 Th 12-5

Neumann Richard Lee 10073 Rte 240 West Valley, NY 14171

SWIS S/B/L ADDRESS & LEGAL DESCRIPTION & CK DIGIT

20.001-1-28.1 042200 Address: 10073 Nys Rte 240

Town of: Ashford

School: West Valley Central

NYS Tax & Finance School District Code:

64,200

210 - 1 Family Res Roll Sect. 1

Parcel Acreage:

Account No.

Bank Code

CNTY 19,991,024 **Estimated State Aid:**

5.90

TOWN 144,476

PROPERTY TAXPAYER'S BILL OF RIGHTS

The Total Assessed Value of this property is:

The Uniform Percentage of Value used to establish assessments in your municipality was: 62.00 The assessor estimates the Full Market Value of this property as of July 1, 2012 was: 103,548

If you feel your assessment is too high, you have the right to seek a reduction in the future. For further information, please talk to your assessor or go to www.cattco.org/real_property. Please note that the period for filing complaints on the above assessment has passed.

Exemption	<u>Value Tax Purpose</u> <u>Full Value Estimate</u>	<u>Exemption</u> V	<u>alue Tax Purpose</u> <u>Full Value Estimate</u>
Cvet C/t	12,400 COUNTY/TOWN 20,000	Dvet C/t	24,800 COUNTY/TOWN 40,000

PROPERTY TAXES Taxing Purpose	Total Tax Levy	% Change From <u>Prior Year</u>	Taxable Assessed Value or Units	Rates per \$1000 or per Unit	Tax Amount	
County Tax - 2014	1,022,579	5.0	27,000.00	13.406789	361.98	
Medicaid	600,078	-2.0	27,000.00	7.867488	212.42	
Town Tax - 2014	414,872	36.5	27,000.00	5.419489	146.33	
School Relevy					1,139.27	
West Valley Fire TOTA	L 167,093	0.0	64,200.00	2.094571	134.47	
If 65 or over, and this is your primary residence, you may be						
eligible for a Sr. Citizen exemption. You must apply by 3/1.						
For more information, call you	ur assessor at 716/942-6016					

Front of the building. Please use front door. Taxes from one or more prior levies remain due and owing as of 12/10/12. For payment information contact the County Treasurers Office at 716/701-3296 or 716/938-2290.

Town Clerk/Tax Collector Office has been moved to the

Property description(s): 24/4	19 05/06 06	LIFE EST	FF 390.00
PENALTY SCHEDULE	Penalty/Interest	Amount	Total Due
Due By: 01/31/2014	0.00	1,994.47	1,994.47
02/28/2014	19.94	1,994.47	2,014.41
03/31/2014	39.89	1,994.47	2,034.36

TOTAL TAXES DUE

\$1,994.47

000916

\$1,994.47

Apply For Third Party Notification By: 11/30/2014

CHECK BOX [] AND RETURN ENTIRE BILL FOR RECEIPT

042200 20.001-1-28.1 RECEIVER'S STUB Ashford Town of: Pay By: 01/31/2014 **Bank Code** 0.00 1,994,47 1.994.47 School: West Valley Central 02/28/2014 19.94 1,994.47 2,014.41 Property Address: 10073 Nys Rte 240 TOTAL TAXES DUE

2014 TOWN & COUNTY TAXES

Neumann Richard Lee 10073 Rte 240 West Valley, NY 14171

39.89 1,994.47 03/31/2014 2,034.36

** Prior Taxes Due **

Bill No.



* For Fiscal Year 01/01/2014 to 12/31/2014

* Warrant Date 12/11/2013

Bill No. Sequence No.

000917

Page No.

795 1 of 1

MAKE CHECKS PAYABLE TO:

Patricia R Dashnaw, Tax Coll PO Box 306

West Valley, NY 14171

716-942-6016 ext 8

TO PAY IN PERSON

Ashford Community Center 9377 Route 240 West Valley Jan Tu/Th 8-5 W 5-7 Sat 9-11 Feb Tu 8-2 Th 12-5

Mar Tu 8-2 Th 12-5

Neumann Richard Lee Jr 5577 Fox Valley Rd West Valley, NY 14171

SWIS S/B/L ADDRESS & LEGAL DESCRIPTION & CK DIGIT

20.001-1-29 042200

Address: 5577 Fox Valley Rd

Town of: Ashford

School: West Valley Central

NYS Tax & Finance School District Code:

4,900

62.00

7,903

314 - Rural vac<10 Roll Sect. 1 **Parcel Dimensions:** 255.00 X 164.00

Account No.

Bank Code

Estimated State Aid:

CNTY 19,991,024

TOWN 144,476

PROPERTY TAXPAYER'S BILL OF RIGHTS

The Total Assessed Value of this property is:

The Uniform Percentage of Value used to establish assessments in your municipality was:

The assessor estimates the Full Market Value of this property as of July 1, 2012 was:

If you feel your assessment is too high, you have the right to seek a reduction in the future. For further information, please talk to your assessor or go to www.cattco.org/real_property. Please note that the period for filing complaints on the above assessment has passed.

Value Tax Purpose Full Value Estimate Value Exemption Exemption Tax Purpose Full Value Estimate

PROPERTY TAXES Taxing Purpose	Total Tax Levy	% Change From <u>Prior Year</u>	Taxable Assessed Value or Units	Rates per \$1000 or per Unit	Tax Amount
County Tax - 2014	1,022,579	5.0	4,900.00	13.406789	65.69
Medicaid	600,078	-2.0	4,900.00	7.867488	38.55
Town Tax - 2014	414,872	36.5	4,900.00	5.419489	26.56
School Relevy					207.58
West Valley Fire TOTAL	167,093	0.0	4,900.00	2.094571	10.26
If 65 or over, and this is your prim	arv residence, you may be				

eligible for a Sr. Citizen exemption. You must apply by 3/1. For more information, call your assessor at 716/942-6016 Town Clerk/Tax Collector Office has been moved to the

Front of the building. Please use front door.

Taxes from one or more prior levies remain due and owing as of 12/10/12. For payment information contact the County Treasurers Office at 716/701-3296 or 716/938-2290.

Property description(s): 49 06 06

PENALTY SCHEDULE	Penaity/Interest	<u>Amount</u>	Total Due	•
Due By: 01/31/2014	0.00	348.64	348.64	
02/28/2014	3.49	348.64	352.13	
03/31/2014	6.97	348.64	355.61	

TOTAL TAXES DUE

\$348,64

000917

20.001-1-29

Apply For Third Party Notification By: 11/30/2014

5577 Fox Valley Rd

CHECK BOX [] AND RETURN ENTIRE BILL FOR RECEIPT

2014 TOWN & COUNTY TAXES RECEIVER'S STUB Ashford Town of: School: West Valley Central

Pay By: 01/31/2014 0.00 348.64 348.64 02/28/2014 3.49 348.64 352.13 03/31/2014 6.97 348.64 355.61

TOTAL TAXES DUE \$348.64

** Prior Taxes Due **

Bill No.

042200

Bank Code

Neumann Richard Lee Jr 5577 Fox Valley Rd West Valley, NY 14171

Property Address:



* For Fiscal Year 01/01/2014 to 12/31/2014

* Warrant Date 12/11/2013

Bill No. Sequence No.

000918 796

Page No.

1 of 1

MAKE CHECKS PAYABLE TO:

Patricia R Dashnaw, Tax Coll PO Box 306

West Valley, NY 14171

716-942-6016 ext 8

TO PAY IN PERSON

Ashford Community Center 9377 Route 240 West Valley Jan Tu/Th 8-5 W 5-7 Sat 9-11

Feb Tu 8-2 Th 12-5 Mar Tu 8-2 Th 12-5

Neumann Robert A Neumann Jennifer 9943 Nys Rte 240 West Valley, NY 14171

SWIS S/B/L ADDRESS & LEGAL DESCRIPTION & CK DIGIT

20.003-2-2.2 042200

Address: 9943 Nys Rte 240

Town of: Ashford

School: West Valley Central

NYS Tax & Finance School District Code: Roll Sect. 1

210 - 1 Family Res Parcel Acreage: 9.44

155,000

250,000

62.00

Estimated State Aid:

Account No.

Bank Code

CNTY 19,991,024

TOWN 144,476

PROPERTY TAXPAYER'S BILL OF RIGHTS

The Total Assessed Value of this property is:

The Uniform Percentage of Value used to establish assessments in your municipality was:

The assessor estimates the Full Market Value of this property as of July 1, 2012 was:

If you feel your assessment is too high, you have the right to seek a reduction in the future. For further information, please talk to your assessor or go to www.cattco.org/real_property. Please note that the period for filing complaints on the above assessment has passed.

Value Tax Purpose Full Value Estimate Value Exemption Exemption Tax Purpose Full Value Estimate

PROPERTY TAXES <u>Taxing Purpose</u>	Total Tax Levy	% Change From <u>Prior Year</u>	Taxable Assessed Value or Units	Rates per \$1000 or per Unit	Tax Amount	
County Tax - 2014	1,022,579	5.0	155,000.00	13.406789	2,078.05	
Medicaid	600,078	-2.0	155,000.00	7.867488	1,219.46	
Town Tax - 2014	414,872	36.5	155,000.00	5.419489	840.02	
School Relevy					5,779.33	
West Valley Fire TOTA	AL 167,093	0.0	155,000.00	2.094571	324.66	
If 65 or over, and this is your primary residence, you may be						
eligible for a Sr. Citizen exemption. You must apply by 3/1.						
For more information, call yo	our assessor at 716/942-6016					

Property description(s): 24 05 06

Town Clerk/Tax Collector Office has been moved to the

Front of the building. Please use front door.

Penalty/Interest	Amount	<u> 1 otal Due</u>
0.00	10,241.52	10,241.52
102.42	10,241.52	10,343.94
204.83	10,241.52	10,446.35
	0.00 102.42	0.00 10,241.52 102.42 10,241.52

TOTAL TAXES DUE

\$10,241.52

Apply For Third Party Notification By: 11/30/2014

West Valley Central

9943 Nys Rte 240

CHECK BOX [] AND RETURN ENTIRE BILL FOR RECEIPT

2014 TOWN & COUNTY TAXES RECEIVER'S STUB Ashford Town of:

Pay By: 01/31/2014 0.00

02/28/2014 102.42 03/31/2014 204.83 10.241.52 10.241.52 10,241.52 10,343.94 10,241.52 10,446.35

Bill No. 000918 042200 20.003-2-2.2

Bank Code

TOTAL TAXES DUE

\$10,241.52

Neumann Robert A Neumann Jennifer 9943 Nys Rte 240 West Valley, NY 14171

School:

Property Address:



* For Fiscal Year 01/01/2014 to 12/31/2014

* Warrant Date 12/11/2013

Bill No. Sequence No.

000919 797

Page No.

1 of 1

MAKE CHECKS PAYABLE TO:

Patricia R Dashnaw, Tax Coll PO Box 306

716-942-6016 ext 8

West Valley, NY 14171

TO PAY IN PERSON

Ashford Community Center 9377 Route 240 West Valley Jan Tu/Th 8-5 W 5-7 Sat 9-11 Feb Tu 8-2 Th 12-5 Mar Tu 8-2 Th 12-5

Neumann Robert A 9943 Nys Rte 240 West Valley, NY 14171

SWIS S/B/L ADDRESS & LEGAL DESCRIPTION & CK DIGIT

20.003-2-2.4 042200 Address: Nys Rte 240 Town of: Ashford

West Valley Central School:

NYS Tax & Finance School District Code:

10,900

323 - Vacant rural Roll Sect. 1

Parcel Acreage: Account No.

Value

Bank Code

CNTY 19,991,024 **Estimated State Aid:**

Tax Purpose

15.20

TOWN 144,476

Full Value Estimate

Tax Amount

146.13 85.76 59.07 461.76 22.83

PROPERTY TAXPAYER'S BILL OF RIGHTS

The Total Assessed Value of this property is:

The Uniform Percentage of Value used to establish assessments in your municipality was: 62.00 The assessor estimates the Full Market Value of this property as of July 1, 2012 was: 17.581

Full Value Estimate

If you feel your assessment is too high, you have the right to seek a reduction in the future. For further information, please talk to your assessor or go to www.cattco.org/real_property. Please note that the period for filing complaints on the above assessment has passed.

Value Tax Purpose Exemption

PROPERTY TAXES <u>Taxing Purpose</u>	Total Tax Levy	% Change From <u>Prior Year</u>	Taxable Assessed Value or Units	Rates per \$1000 or per Unit	
County Tax - 2014	1,022,579	5.0	10,900.00	13.406789	
Medicaid	600,078	-2.0	10,900.00	7.867488	
Town Tax - 2014	414,872	36.5	10,900.00	5.419489	
School Relevy					
West Valley Fire TOTAL	167,093	0.0	10,900.00	2.094571	
If 65 or over, and this is your prir	nary residence, you may be				
eligible for a Sr. Citizen exemption	on. You must apply by 3/1.				
For more information, call your a	ssessor at 716/942-6016				
Town Clerk/Tax Collector Office	has been moved to the				
Front of the building. Please use	front door.				

Taxes from one or more prior levies remain due and owing as of 12/10/12. For payment information contact the County Treasurers Office at 716/701-3296 or 716/938-2290.

Property description(s): 24,5,6

TC

OTAL TAXES DUE

Exemption

\$775.55

** Prior Taxes Due **

Apply For Third Party Notification By: 11/30/2014

CHECK BOX [] AND RETURN ENTIRE BILL FOR RECEIPT

Town of:	Ashford		2014 TOWN & COUNTY TAXES RECEIVER'S STUB			Bill No. 000919 042200 20.003-2-2.4
School:	West Valley Central	Pay By: 01/31/2014	0.00	775.55	775.55	Bank Code
Property Address:	Nvs Rte 240	02/28/2014	7.76	775.55	783.31	TOTAL TAXES DUE
Troperty Address.	11y3 Rte 240	03/31/2014	15.51	775.55	791.06	\$775.55

Neumann Robert A 9943 Nys Rte 240 West Valley, NY 14171

* For Fiscal Year 01/01/2014 to 12/31/2014

* Warrant Date 12/11/2013

Bill No. Sequence No.

000920 798

Page No.

1 of 1

MAKE CHECKS PAYABLE TO:

Patricia R Dashnaw, Tax Coll PO Box 306

West Valley, NY 14171

716-942-6016 ext 8

TO PAY IN PERSON

Ashford Community Center 9377 Route 240 West Valley Jan Tu/Th 8-5 W 5-7 Sat 9-11 Feb Tu 8-2 Th 12-5

Mar Tu 8-2 Th 12-5

Newkirk David J Newkirk Robin M 6026 Thomas Corners Rd West Valley, NY 14171

SWIS S/B/L ADDRESS & LEGAL DESCRIPTION & CK DIGIT

11.001-1-34 042200

Address: 6026 Thomas Corners Rd

Town of: Ashford

Griffith Institute School:

NYS Tax & Finance School District Code:

210 - 1 Family Res Roll Sect. 1 **Parcel Dimensions:** 100.00 X 275.00

Account No.

Bank Code

CNTY 19,991,024 **Estimated State Aid:**

52,500

62.00

84,677

TOWN 144,476

PROPERTY TAXPAYER'S BILL OF RIGHTS

The Total Assessed Value of this property is:

The Uniform Percentage of Value used to establish assessments in your municipality was:

The assessor estimates the Full Market Value of this property as of July 1, 2012 was:

If you feel your assessment is too high, you have the right to seek a reduction in the future. For further information, please talk to your assessor or go to www.cattco.org/real_property. Please note that the period for filing complaints on the above assessment has passed.

For more information, call your assessor at 716/942-6016 Town Clerk/Tax Collector Office has been moved to the

Value Tax Purpose Full Value Estimate Value Exemption Exemption Tax Purpose Full Value Estimate Wvet C/t 7,440 COUNTY/TOWN 12,000

PROPERTY TAXES		% Change From	Taxable Assessed Value or Units	Rates per \$1000	
Taxing Purpose	Total Tax Levy	Prior Year		or per Unit	Tax Amount
County Tax - 2014	1,022,579	5.0	45,060.00	13.406789	604.11
Medicaid	600,078	-2.0	45,060.00	7.867488	354.51
Town Tax - 2014	414,872	36.5	45,060.00	5.419489	244.20
West Valley Fire TOTAL	167,093	0.0	52,500.00	2.094571	109.96
If 65 or over, and this is your primar	y residence, you may be				
eligible for a Sr. Citizen exemption.	You must apply by 3/1.				

Property description(s): 65 06 06

Front of the building. Please use front door.

PENALTY SCHEDULE	renaity/interest	Amount	1 otal Due
Due By: 01/31/2014	0.00	1,312.78	1,312.78
02/28/2014	13.13	1,312.78	1,325.91
03/31/2014	26.26	1,312.78	1,339.04

TOTAL TAXES DUE

\$1,312.78

\$1,312.78

Apply For Third Party Notification By: 11/30/2014

CHECK BOX [] AND RETURN ENTIRE BILL FOR RECEIPT

Bill No. 000920 2014 TOWN & COUNTY TAXES 042200 RECEIVER'S STUB 11.001-1-34 Ashford Town of: Pay By: 01/31/2014 **Bank Code** 0.00 1.312.78 1.312.78 School: Griffith Institute 02/28/2014 13.13 1,312.78 1,325.91 Property Address: 6026 Thomas Corners Rd TOTAL TAXES DUE 03/31/2014 1,312.78 1,339.04 26.26

Newkirk David J Newkirk Robin M 6026 Thomas Corners Rd West Valley, NY 14171



* For Fiscal Year 01/01/2014 to 12/31/2014

* Warrant Date 12/11/2013

Bill No. Sequence No.

000922 799

Roll Sect. 1

Page No. 1 of 1

MAKE CHECKS PAYABLE TO:

Patricia R Dashnaw, Tax Coll

West Valley, NY 14171

716-942-6016 ext 8

PO Box 306

TO PAY IN PERSON

Ashford Community Center 9377 Route 240 West Valley Jan Tu/Th 8-5 W 5-7 Sat 9-11

Feb Tu 8-2 Th 12-5 Mar Tu 8-2 Th 12-5

Niemiec Rennie G Niemiec Deanna H 11491 Watson Rd Springville, NY 14141 SWIS S/B/L ADDRESS & LEGAL DESCRIPTION & CK DIGIT

11.001-1-12 042200

Address: 11491 Watson Rd

Town of: Ashford

Griffith Institute School:

NYS Tax & Finance School District Code:

280 - Res Multiple

75,000

62.00

120,968

Parcel Acreage: Account No.

17.20

Estimated State Aid:

Bank Code

CNTY 19,991,024

TOWN 144,476

PROPERTY TAXPAYER'S BILL OF RIGHTS

The Total Assessed Value of this property is:

The Uniform Percentage of Value used to establish assessments in your municipality was:

The assessor estimates the Full Market Value of this property as of July 1, 2012 was:

If you feel your assessment is too high, you have the right to seek a reduction in the future. For further information, please talk to your assessor or go to www.cattco.org/real_property. Please note that the period for filing complaints

on the above assessment has passed.

Exemption	<u>Value</u>	Tax Purpose	Full Value Estimate	<u>Exemption</u>	<u>Value</u>	Tax Purpose	Full Value Estimate

PROPERTY TAXES Taxing Purpose	Total Tax Levy	% Change From <u>Prior Year</u>	Taxable Assessed Value or Units	Rates per \$1000 or per Unit	Tax Amount
County Tax - 2014	1,022,579	5.0	75,000.00	13.406789	1,005.51
Medicaid	600,078	-2.0	75,000.00	7.867488	590.06
Town Tax - 2014	414,872	36.5	75,000.00	5.419489	406.46
School Relevy					2,001.12
West Valley Fire TOTAL	167,093	0.0	75,000.00	2.094571	157.09
If 65 or over, and this is your prin	nary residence, you may be				
eligible for a Sr. Citizen exemption	on. You must apply by 3/1.				

For more information, call your assessor at 716/942-6016 Town Clerk/Tax Collector Office has been moved to the Front of the building. Please use front door.

Taxes from one or more prior levies remain due and owing as of

12/10/12. For payment information contact the County Treasurers

Office at 716/701-3296 or 716/938-2290.

Property description(s): 60-06-06

PENALTY SCHEDULE	Penalty/Interest	Amount	Total Due	TOTAL TAYED DIE
Due By: 01/31/2014	0.00	4,160.24	4,160.24	TOTAL TAXES DUE
02/28/2014	41.60	4,160.24	4,201.84	
03/31/2014	83.20	4,160.24	4,243.44	

\$4,160.24

Apply For Third Party Notification By: 11/30/2014

CHECK BOX [] AND RETURN ENTIRE BILL FOR RECEIPT

RECEIVER'S STUB Ashford Town of: Pay By: 01/31/2014 0.00 4.160.24 4.160.24 School: Griffith Institute 02/28/2014 41.60 4,160.24 4,201.84 Property Address: 11491 Watson Rd 83.20 03/31/2014 4,160.24 4,243.44

2014 TOWN & COUNTY TAXES

Niemiec Rennie G Niemiec Deanna H 11491 Watson Rd Springville, NY 14141

Bill No. 000922 042200 11.001-1-12

Bank Code

TOTAL TAXES DUE

\$4,160.24

** Prior Taxes Due **

* For Fiscal Year 01/01/2014 to 12/31/2014

* Warrant Date 12/11/2013

Bill No. Sequence No.

000924 800

Page No.

1 of 1

MAKE CHECKS PAYABLE TO:

Patricia R Dashnaw, Tax Coll PO Box 306

716-942-6016 ext 8

West Valley, NY 14171

TO PAY IN PERSON

Ashford Community Center 9377 Route 240 West Valley Jan Tu/Th 8-5 W 5-7 Sat 9-11

Feb Tu 8-2 Th 12-5 Mar Tu 8-2 Th 12-5

Nigol Raemo Czapla Jonathan 34 Spring St Springville, NY 14141 SWIS S/B/L ADDRESS & LEGAL DESCRIPTION & CK DIGIT

29.004-1-14 042200

Address: 8817 Nys Rte 240

Town of: Ashford

School: West Valley Central

NYS Tax & Finance School District Code:

210 - 1 Family Res Roll Sect. 1

Parcel Acreage: Account No.

Bank Code

Estimated State Aid:

38,200

62.00

61.613

CNTY 19,991,024

TOWN 144,476

1.05

PROPERTY TAXPAYER'S BILL OF RIGHTS

The Total Assessed Value of this property is:

The Uniform Percentage of Value used to establish assessments in your municipality was:

The assessor estimates the Full Market Value of this property as of July 1, 2012 was:

If you feel your assessment is too high, you have the right to seek a reduction in the future. For further information, please talk to your assessor or go to www.cattco.org/real_property. Please note that the period for filing complaints

on the above assessment has passed.

Value Tax Purpose Full Value Estimate Value Exemption Exemption Tax Purpose Full Value Estimate

PROPERTY TAXES <u>Taxing Purpose</u>	<u> </u>	Total Tax Levy	% Change From <u>Prior Year</u>	Taxable Assessed Value or Units	Rates per \$1000 or per Unit	Tax Amount
County Tax - 2014		1,022,579	5.0	38,200.00	13.406789	512.14
Medicaid		600,078	-2.0	38,200.00	7.867488	300.54
Town Tax - 2014		414,872	36.5	38,200.00	5.419489	207.02
School Relevy						1,618.26
West Valley Fire	TOTAL	167,093	0.0	38,200.00	2.094571	80.01
If 65 or over, and this	is your primary	residence, you may be				

eligible for a Sr. Citizen exemption. You must apply by 3/1. For more information, call your assessor at 716/942-6016

Town Clerk/Tax Collector Office has been moved to the

Front of the building. Please use front door.

Taxes from one or more prior levies remain due and owing as of 12/10/12. For payment information contact the County Treasurers

Office at 716/701-3296 or 716/938-2290.

Property description(s): 12 05 06

RAEMO LAND CONTRACT

PENALTY SCHEDULE	Penalty/Interest	<u>Amount</u>	Total Due	TOTAL TAYED DIE
Due By: 01/31/2014	0.00	2,717.97	2,717.97	TOTAL TAXES DUE
02/28/2014	27.18	2,717.97	2,745.15	
03/31/2014	54.36	2,717.97	2,772.33	

\$2,717.97

000924

29.004-1-14

Apply For Third Party Notification By: 11/30/2014



8817 Nys Rte 240

CHECK BOX [] AND RETURN ENTIRE BILL FOR RECEIPT

2014 TOWN & COUNTY TAXES RECEIVER'S STUB Ashford Town of: School: West Valley Central

Pay By: 01/31/2014 0.00 2,717.97 2,717.97 02/28/2014 27.18 2,717.97 2,745.15 2,772.33 03/31/2014 54.36 2.717.97

TOTAL TAXES DUE \$2,717.97

** Prior Taxes Due **

Bill No.

042200

Bank Code

Nigol Raemo Czapla Jonathan 34 Spring St Springville, NY 14141

Property Address:



* For Fiscal Year 01/01/2014 to 12/31/2014

* Warrant Date 12/11/2013

Bill No. Sequence No.

000928

Page No.

801 1 of 1

MAKE CHECKS PAYABLE TO:

Patricia R Dashnaw, Tax Coll PO Box 306

West Valley, NY 14171

716-942-6016 ext 8

TO PAY IN PERSON

Ashford Community Center 9377 Route 240 West Valley Jan Tu/Th 8-5 W 5-7 Sat 9-11 Feb Tu 8-2 Th 12-5

Mar Tu 8-2 Th 12-5

Nowak David J 10500 Allen Rd

East Concord, NY 14055

SWIS S/B/L ADDRESS & LEGAL DESCRIPTION & CK DIGIT

29.001-2-16.1 042200 Address: Simmons Rd Town of: Ashford

West Valley Central School:

NYS Tax & Finance School District Code: 105 - Vac farmland Roll Sect. 1

Parcel Acreage: 43.35

23,700

62.00

38,226

Account No. 0205

Bank Code

Estimated State Aid:

CNTY 19,991,024

TOWN 144,476

PROPERTY TAXPAYER'S BILL OF RIGHTS

The Total Assessed Value of this property is:

The Uniform Percentage of Value used to establish assessments in your municipality was: The assessor estimates the Full Market Value of this property as of July 1, 2012 was:

If you feel your assessment is too high, you have the right to seek a reduction in the future. For further information, please talk to your assessor or go to www.cattco.org/real_property. Please note that the period for filing complaints on the above assessment has passed.

Exemption	<u>Value</u>	Tax Purpose	Full Value Estimate	Exemption	Value	Tax Purpose	Full Value Estimate
------------------	--------------	-------------	---------------------	------------------	-------	-------------	---------------------

PROPERTY TAXES Taxing Purpose	Total Tax Levy	% Change From <u>Prior Year</u>	Taxable Assessed Value or Units	Rates per \$1000 or per Unit	Tax Amount
County Tax - 2014	1,022,579	5.0	23,700.00	13.406789	317.74
Medicaid	600,078	-2.0	23,700.00	7.867488	186.46
Town Tax - 2014	414,872	36.5	23,700.00	5.419489	128.44
West Valley Fire TOTAL	167,093	0.0	23,700.00	2.094571	49.64
If 65 or over, and this is your prima	ary residence, you may be				
eligible for a Sr. Citizen exemption. You must apply by 3/1.					
For more information, call your ass	sessor at 716/942-6016				

Town Clerk/Tax Collector Office has been moved to the Front of the building. Please use front door.

MAY BE SUBJECT TO PAYMENT UNDER AG DIST LAW UNTIL 2016

Property description(s): 21/29 05 06

PENALTY SCHEDULE	Penaity/Interest	<u>Amount</u>	<u> 1 otai Due</u>	TOT
Due By: 01/31/2014	0.00	682.28	682.28	TOT
02/28/2014	6.82	682.28	689.10	
03/31/2014	13.65	682.28	695.93	

TAL TAXES DUE

\$682.28

000928

Apply For Third Party Notification By: 11/30/2014

CHECK BOX [] AND RETURN ENTIRE BILL FOR RECEIPT

2014 TOWN & COUNTY TAXES RECEIVER'S STUB Ashford Town of: School: West Valley Central

Pay By: 01/31/2014 0.00 682.28 02/28/2014 6.82 682.28

Bank Code 682.28 689.10 03/31/2014 682.28 695.93 13.65

TOTAL TAXES DUE \$682.28

042200 29.001-2-16.1

Bill No.

Nowak David J 10500 Allen Rd East Concord, NY 14055

Simmons Rd

Property Address:



* For Fiscal Year 01/01/2014 to 12/31/2014

* Warrant Date 12/11/2013

Bill No. Sequence No.

000929 802

Page No.

1 of 1

MAKE CHECKS PAYABLE TO:

Patricia R Dashnaw, Tax Coll PO Box 306

West Valley, NY 14171

716-942-6016 ext 8

TO PAY IN PERSON

Ashford Community Center 9377 Route 240 West Valley Jan Tu/Th 8-5 W 5-7 Sat 9-11 Feb Tu 8-2 Th 12-5

Mar Tu 8-2 Th 12-5

Nowak Thomas W Nowak Suzanne M 5436 Pinecliff Dr West Valley, NY 14171

SWIS S/B/L ADDRESS & LEGAL DESCRIPTION & CK DIGIT

29.001-1-11.5 042200

Address: Nys Rte 240 (Off)

Town of: Ashford

School: West Valley Central

NYS Tax & Finance School District Code:

Roll Sect. 1 322 - Rural vac>10

25.00

Parcel Acreage: Account No.

Bank Code

CNTY 19,991,024 **Estimated State Aid:**

11.200

TOWN 144,476

PROPERTY TAXPAYER'S BILL OF RIGHTS The Total Assessed Value of this property is:

The Uniform Percentage of Value used to establish assessments in your municipality was: 62.00 The assessor estimates the Full Market Value of this property as of July 1, 2012 was: 18.065

If you feel your assessment is too high, you have the right to seek a reduction in the future. For further information, please talk to your assessor or go to www.cattco.org/real_property. Please note that the period for filing complaints on the above assessment has passed.

Exemption	Value	Tax Purpose	Full Value Estimate	<u>Exemption</u>	Value	Tax Purpose	Full Value Estimate
-----------	-------	-------------	---------------------	------------------	-------	-------------	---------------------

PROPERTY TAXES Taxing Purpose	<u>Total Tax Levy</u>	% Change From <u>Prior Year</u>	Taxable Assessed Value or Units	Rates per \$1000 or per Unit	Tax Amount	
County Tax - 2014	1,022,579	5.0	11,200.00	13.406789	150.16	
Medicaid	600,078	-2.0	11,200.00	7.867488	88.12	
Town Tax - 2014	414,872	36.5	11,200.00	5.419489	60.70	
West Valley Fire TOTAL	167,093	0.0	11,200.00	2.094571	23.46	
If 65 or over, and this is your primary residence, you may be						
eligible for a Sr. Citizen exemption. You must apply by 3/1.						
For more information, call your assessor at 716/942-6016						
Town Clerk/Tax Collector Office	e has been moved to the					

Property description(s): 22 05 06

Front of the building. Please use front door.

PENALTY SCHEDULE	Penalty/Interest	Amount	Total Due	TOTAL TAVECDUE
Due By: 01/31/2014	0.00	322.44	322.44	TOTAL TAXES DUE
02/28/2014	3.22	322.44	325.66	
03/31/2014	6.45	322.44	328.89	

\$322.44

Apply For Third Party Notification By: 11/30/2014

CHECK BOX [] AND RETURN ENTIRE BILL FOR RECEIPT

Town of:	Ashford	2014 TOWN & COUNTY TAXES RECEIVER'S STUB				Bill No. 000929 042200 29.001-1-11.5
School:	West Valley Central	Pay By: 01/31/2014	0.00	322.44	322.44	Bank Code
Property Address:	Nys Rte 240 (Off)	02/28/2014 03/31/2014	3.22 6.45	322.44 322.44	325.66 328.89	TOTAL TAXES DUE \$322.44

Nowak Thomas W Nowak Suzanne M 5436 Pinecliff Dr West Valley, NY 14171



* For Fiscal Year 01/01/2014 to 12/31/2014

* Warrant Date 12/11/2013

Bill No. Sequence No.

000930

Page No.

803 1 of 1

MAKE CHECKS PAYABLE TO:

Patricia R Dashnaw, Tax Coll PO Box 306

West Valley, NY 14171

716-942-6016 ext 8

TO PAY IN PERSON

Ashford Community Center 9377 Route 240 West Valley Jan Tu/Th 8-5 W 5-7 Sat 9-11

Feb Tu 8-2 Th 12-5 Mar Tu 8-2 Th 12-5

Nowak Thomas W Nowak Suzanne M 5436 Pine Cliff Dr West Valley, NY 14171 SWIS S/B/L ADDRESS & LEGAL DESCRIPTION & CK DIGIT

29.001-1-11.7 042200 Address: Nys Rte 240 Town of: Ashford

School: West Valley Central

NYS Tax & Finance School District Code:

9,000

62.00

14,516

322 - Rural vac>10 Roll Sect. 1 Parcel Acreage: 17.90

Account No. 1504

Bank Code

Estimated State Aid:

CNTY 19,991,024

TOWN 144,476

PROPERTY TAXPAYER'S BILL OF RIGHTS

The Total Assessed Value of this property is:

The Uniform Percentage of Value used to establish assessments in your municipality was: The assessor estimates the Full Market Value of this property as of July 1, 2012 was:

If you feel your assessment is too high, you have the right to seek a reduction in the future. For further information, please talk to your assessor or go to www.cattco.org/real_property. Please note that the period for filing complaints on the above assessment has passed.

For more information, call your assessor at 716/942-6016 Town Clerk/Tax Collector Office has been moved to the

Front of the building. Please use front door.

Value Tax Purpose Full Value Estimate Value Exemption Exemption Tax Purpose Full Value Estimate

PROPERTY TAXES <u>Taxing Purpose</u>	Total Tax Levy	% Change From <u>Prior Year</u>	Taxable Assessed Value or Units	Rates per \$1000 or per Unit	Tax Amount	
County Tax - 2014	1,022,579	5.0	9,000.00	13.406789	120.66	
Medicaid	600,078	-2.0	9,000.00	7.867488	70.81	
Town Tax - 2014	414,872	36.5	9,000.00	5.419489	48.78	
West Valley Fire TOTAL	167,093	0.0	9,000.00	2.094571	18.85	
If 65 or over, and this is your primary residence, you may be						
eligible for a Sr. Citizen exemption	. You must apply by 3/1.					

Property description(s): 22-05-06

T

ΓOTAL TAXES DUE

\$259.10

Apply For Third Party Notification By: 11/30/2014

CHECK BOX [] AND RETURN ENTIRE BILL FOR RECEIPT

Bill No. 000930 2014 TOWN & COUNTY TAXES 042200 29.001-1-11.7 RECEIVER'S STUB Ashford Town of: 259.10 Bank Code Pay By: 01/31/2014 0.00 259.10 School: West Valley Central 02/28/2014 2.59 259.10 261.69 Property Address: Nys Rte 240 TOTAL TAXES DUE 03/31/2014 259.10 264.28 5.18 \$259.10

Nowak Thomas W Nowak Suzanne M 5436 Pine Cliff Dr West Valley, NY 14171



* For Fiscal Year 01/01/2014 to 12/31/2014

* Warrant Date 12/11/2013

Bill No. Sequence No.

000931 804

Page No.

1 of 1

MAKE CHECKS PAYABLE TO:

Patricia R Dashnaw, Tax Coll

West Valley, NY 14171

716-942-6016 ext 8

PO Box 306

TO PAY IN PERSON Ashford Community Center

9377 Route 240 West Valley

Feb Tu 8-2 Th 12-5

Mar Tu 8-2 Th 12-5

Jan Tu/Th 8-5 W 5-7 Sat 9-11

Address: 5436 Pinecliff Dr

Town of: Ashford

042200

West Valley Central School:

29.001-1-12.2

NYS Tax & Finance School District Code:

SWIS S/B/L ADDRESS & LEGAL DESCRIPTION & CK DIGIT

240 - Rural res Roll Sect. 1 Parcel Acreage: 17.63

137.500

62.00

221,774

Account No. 1271

Bank Code

Estimated State Aid:

CNTY 19,991,024

TOWN 144,476

5436 Pinecliff Dr West Valley, NY 14171

PROPERTY TAXPAYER'S BILL OF RIGHTS

The Total Assessed Value of this property is:

Nowak Thomas W

Nowak Suzanne M

The Uniform Percentage of Value used to establish assessments in your municipality was: The assessor estimates the Full Market Value of this property as of July 1, 2012 was:

If you feel your assessment is too high, you have the right to seek a reduction in the future. For further information,

please talk to your assessor or go to www.cattco.org/real_property. Please note that the period for filing complaints on the above assessment has passed.

Value Tax Purpose Full Value Estimate Value Exemption Exemption Tax Purpose Full Value Estimate

PROPERTY TAXES <u>Taxing Purpose</u>	Total Tax Levy	% Change From <u>Prior Year</u>	Taxable Assessed Value or Units	Rates per \$1000 or per Unit	Tax Amount	
County Tax - 2014	1,022,579	5.0	137,500.00	13.406789	1,843.43	
Medicaid	600,078	-2.0	137,500.00	7.867488	1,081.78	
Town Tax - 2014	414,872	36.5	137,500.00	5.419489	745.18	
West Valley Fire TO	OTAL 167,093	0.0	137,500.00	2.094571	288.00	
West Valley Light TO	OTAL 9,239	0.0	20,625.00	.743235	15.33	
If 65 or over, and this is your primary residence, you may be						

eligible for a Sr. Citizen exemption. You must apply by 3/1. For more information, call your assessor at 716/942-6016 Town Clerk/Tax Collector Office has been moved to the Front of the building. Please use front door.

Property description(s): 22 05 06

PENALTY SCHEDULE	Penalty/Interest	Amount	Total Due	TOTAL TAXES DIE
Due By: 01/31/2014	0.00	3,973.72	3,973.72	TOTAL TAXES DUE
02/28/2014	39.74	3,973.72	4,013.46	
03/31/2014	79.47	3,973.72	4,053.19	

\$3,973.72

Apply For Third Party Notification By: 11/30/2014

CHECK BOX [] AND RETURN ENTIRE BILL FOR RECEIPT

Bill No. 000931 2014 TOWN & COUNTY TAXES 042200 29.001-1-12.2 RECEIVER'S STUB Ashford Town of: Pay By: 01/31/2014 **Bank Code** 0.00 3.973.72 3,973,72 School: West Valley Central 02/28/2014 39.74 3,973.72 4,013.46 Property Address: 5436 Pinecliff Dr TOTAL TAXES DUE 03/31/2014 79.47 3,973.72 4,053.19 \$3,973.72

Nowak Thomas W Nowak Suzanne M 5436 Pinecliff Dr West Valley, NY 14171



* For Fiscal Year 01/01/2014 to 12/31/2014

* Warrant Date 12/11/2013

Bill No. Sequence No. Page No.

000932 805

1 of 1

Roll Sect. 1

MAKE CHECKS PAYABLE TO:

Patricia R Dashnaw, Tax Coll PO Box 306

West Valley, NY 14171

716-942-6016 ext 8

TO PAY IN PERSON

Ashford Community Center 9377 Route 240 West Valley Jan Tu/Th 8-5 W 5-7 Sat 9-11 Feb Tu 8-2 Th 12-5

Mar Tu 8-2 Th 12-5

Noziglia Richard J 5245 Riceville Rd West Valley, NY 14171

SWIS S/B/L ADDRESS & LEGAL DESCRIPTION & CK DIGIT

20.002-3-16.1 042200 Address: 5245 Riceville Rd

Town of: Ashford

West Valley Central School:

NYS Tax & Finance School District Code:

210 - 1 Family Res Parcel Acreage: 4.60

64,100

62.00

103.387

Account No.

Bank Code

Estimated State Aid:

CNTY 19,991,024

TOWN 144,476

PROPERTY TAXPAYER'S BILL OF RIGHTS

The Total Assessed Value of this property is:

The Uniform Percentage of Value used to establish assessments in your municipality was:

The assessor estimates the Full Market Value of this property as of July 1, 2012 was:

If you feel your assessment is too high, you have the right to seek a reduction in the future. For further information,

please talk to your assessor or go to www.cattco.org/real_property. Please note that the period for filing complaints on the above assessment has passed.

Value Tax Purpose Full Value Estimate Value Exemption Exemption Tax Purpose Full Value Estimate

PROPERTY TAXES Taxing Purpose	Total Tax Levy	% Change From <u>Prior Year</u>	Taxable Assessed Value or Units	Rates per \$1000 or per Unit	Tax Amount		
County Tax - 2014	1,022,579	5.0	64,100.00	13.406789	859.38		
Medicaid	600,078	-2.0	64,100.00	7.867488	504.31		
Town Tax - 2014	414,872	36.5	64,100.00	5.419489	347.39		
West Valley Fire TOTAL	167,093	0.0	64,100.00	2.094571	134.26		
If 65 or over, and this is your primary residence, you may be							
eligible for a Sr. Citizen exemption. You must apply by 3/1.							

Property description(s): 43 06 06 FF 180.00

For more information, call your assessor at 716/942-6016 Town Clerk/Tax Collector Office has been moved to the

Front of the building. Please use front door.

PENALTY SCHEDULE		Penalty/Interest	<u>Amount</u>	<u>Total Due</u>	
Due By: 01	/31/2014	0.00	1,845.34	1,845.34	
02	/28/2014	18.45	1,845.34	1,863.79	
03	/31/2014	36.91	1,845.34	1,882.25	

TOTAL TAXES DUE

\$1,845.34

Apply For Third Party Notification By: 11/30/2014

CHECK BOX [] AND RETURN ENTIRE BILL FOR RECEIPT

Bill No. 000932 2014 TOWN & COUNTY TAXES 042200 20.002-3-16.1 RECEIVER'S STUB Ashford Town of: Pay By: 01/31/2014 **Bank Code** 0.00 1.845.34 1.845.34 School: West Valley Central 02/28/2014 18.45 1,845.34 1,863.79 Property Address: 5245 Riceville Rd TOTAL TAXES DUE 03/31/2014 1,845.34 1,882.25 36.91 \$1,845.34

Noziglia Richard J 5245 Riceville Rd West Valley, NY 14171



* For Fiscal Year 01/01/2014 to 12/31/2014

* Warrant Date 12/11/2013

Bill No. Sequence No.

17.50

000934

Page No.

806 1 of 1

MAKE CHECKS PAYABLE TO:

Patricia R Dashnaw, Tax Coll PO Box 306

West Valley, NY 14171

716-942-6016 ext 8

TO PAY IN PERSON

Ashford Community Center 9377 Route 240 West Valley Jan Tu/Th 8-5 W 5-7 Sat 9-11 Feb Tu 8-2 Th 12-5

Mar Tu 8-2 Th 12-5

Nunweiler James R Nunweiler Sherry C 9836 Sisson Hwy Eden, NY 14057

SWIS S/B/L ADDRESS & LEGAL DESCRIPTION & CK DIGIT

29.004-1-4 042200 Address: Nys Rte 240 Town of: Ashford

School: West Valley Central

NYS Tax & Finance School District Code:

6,900

62.00

11.129

105 - Vac farmland Roll Sect. 1

Parcel Acreage: Account No.

Estimated State Aid:

Bank Code

CNTY 19,991,024

TOWN 144,476

PROPERTY TAXPAYER'S BILL OF RIGHTS

The Total Assessed Value of this property is:

Town Clerk/Tax Collector Office has been moved to the

Front of the building. Please use front door.

The Uniform Percentage of Value used to establish assessments in your municipality was:

The assessor estimates the Full Market Value of this property as of July 1, 2012 was:

If you feel your assessment is too high, you have the right to seek a reduction in the future. For further information, please talk to your assessor or go to www.cattco.org/real_property. Please note that the period for filing complaints on the above assessment has passed.

Value Tax Purpose Full Value Estimate Value Exemption Exemption Tax Purpose Full Value Estimate

PROPERTY TAXES			% Change From	Taxable Assessed Value or Units	Rates per \$1000		
Taxing Purpose		Total Tax Levy	Prior Year	Tallante rappessed value of Carles	or per Unit	Tax Amount	
County Tax - 2014		1,022,579	5.0	6,900.00	13.406789	92.51	
Medicaid		600,078	-2.0	6,900.00	7.867488	54.29	
Town Tax - 2014		414,872	36.5	6,900.00	5.419489	37.39	
West Valley Fire	TOTAL	167,093	0.0	6,900.00	2.094571	14.45	
If 65 or over, and this is your primary residence, you may be							
eligible for a Sr. Citizen exemption. You must apply by 3/1.							
For more information, call your assessor at 716/942-6016							

Property description(s): 12 05 06

PENALTY SCHEDULE	Penalty/Interest	<u>Amount</u>	Total Due
Due By: 01/31/2014	0.00	198.64	198.64
02/28/2014	1.99	198.64	200.63
03/31/2014	3.97	198.64	202.61

TOTAL TAXES DUE

\$198.64

Apply For Third Party Notification By: 11/30/2014

CHECK BOX [] AND RETURN ENTIRE BILL FOR RECEIPT

Bill No. 000934 2014 TOWN & COUNTY TAXES 042200 RECEIVER'S STUB 29.004-1-4 Ashford Town of: Pay By: 01/31/2014 **Bank Code** 0.00 198.64 198.64 School: West Valley Central 02/28/2014 1.99 198.64 200.63 Property Address: Nys Rte 240 TOTAL TAXES DUE 03/31/2014 3.97 198.64 202.61 \$198.64

Nunweiler James R Nunweiler Sherry C 9836 Sisson Hwy Eden, NY 14057



* For Fiscal Year 01/01/2014 to 12/31/2014

* Warrant Date 12/11/2013

Bill No. Sequence No.

000936 807

Page No.

1 of 1

MAKE CHECKS PAYABLE TO:

Patricia R Dashnaw, Tax Coll PO Box 306

716-942-6016 ext 8

West Valley, NY 14171

TO PAY IN PERSON

Ashford Community Center 9377 Route 240 West Valley Jan Tu/Th 8-5 W 5-7 Sat 9-11 Feb Tu 8-2 Th 12-5 Mar Tu 8-2 Th 12-5

O'Brien William O'Brian William II 10298 US Route 219 Springville, NY 14141

SWIS S/B/L ADDRESS & LEGAL DESCRIPTION & CK DIGIT

19.002-1-4.4 042200 Address: 10298 Us Rte 219

Town of: Ashford

West Valley Central School:

NYS Tax & Finance School District Code:

21,600

62.00

34.839

312 - Vac w/imprv Roll Sect. 1 4.29

Parcel Acreage: Account No.

Bank Code

Estimated State Aid:

CNTY 19,991,024

TOWN 144,476

PROPERTY TAXPAYER'S BILL OF RIGHTS

Town Clerk/Tax Collector Office has been moved to the

Front of the building. Please use front door.

The Total Assessed Value of this property is: The Uniform Percentage of Value used to establish assessments in your municipality was:

The assessor estimates the Full Market Value of this property as of July 1, 2012 was:

If you feel your assessment is too high, you have the right to seek a reduction in the future. For further information, please talk to your assessor or go to www.cattco.org/real_property. Please note that the period for filing complaints on the above assessment has passed.

Value Tax Purpose Full Value Estimate Value Exemption Exemption Tax Purpose Full Value Estimate

PROPERTY TAXES			% Change From	Taxable Assessed Value or Units	Rates per \$1000		
Taxing Purpose	<u>Te</u>	otal Tax Levy	Prior Year		or per Unit	Tax Amount	
County Tax - 2014		1,022,579	5.0	21,600.00	13.406789	289.59	
Medicaid		600,078	-2.0	21,600.00	7.867488	169.94	
Town Tax - 2014		414,872	36.5	21,600.00	5.419489	117.06	
West Valley Fire To	OTAL	167,093	0.0	21,600.00	2.094571	45.24	
If 65 or over, and this is your primary residence, you may be							
eligible for a Sr. Citizen exemption. You must apply by 3/1.							
For more information, call your assessor at 716/942-6016							

Property description(s): 10-06-07

PENALTY SCHEDULE	Penaity/Interest	<u>Amount</u>	Total Due
Due By: 01/31/2014	0.00	621.83	621.83
02/28/2014	6.22	621.83	628.05
03/31/2014	12.44	621.83	634.27

TOTAL TAXES DUE

\$621.83

Apply For Third Party Notification By: 11/30/2014

CHECK BOX [] AND RETURN ENTIRE BILL FOR RECEIPT

Bill No. 000936 2014 TOWN & COUNTY TAXES 042200 19.002-1-4.4 RECEIVER'S STUB Ashford Town of: Pay By: 01/31/2014 **Bank Code** 0.00 621.83 621.83 School: West Valley Central 02/28/2014 6.22 621.83 628.05 Property Address: 10298 Us Rte 219 TOTAL TAXES DUE 03/31/2014 12.44 634.27 621.83 \$621.83

O'Brien William O'Brian William II 10298 US Route 219 Springville, NY 14141



* For Fiscal Year 01/01/2014 to 12/31/2014

* Warrant Date 12/11/2013

Bill No. Sequence No.

7.15

000937 808

Page No. 1 of 1

MAKE CHECKS PAYABLE TO:

Patricia R Dashnaw, Tax Coll PO Box 306

716-942-6016 ext 8

West Valley, NY 14171

TO PAY IN PERSON

Ashford Community Center 9377 Route 240 West Valley Jan Tu/Th 8-5 W 5-7 Sat 9-11 Feb Tu 8-2 Th 12-5 Mar Tu 8-2 Th 12-5

O'Brien William P O'Brien Barbara A 10610 Dutch Hill Rd West Valley, NY 14171

SWIS S/B/L ADDRESS & LEGAL DESCRIPTION & CK DIGIT

10.004-1-15.4 042200

Address: 10610 Dutch Hill Rd

Town of: Ashford

Griffith Institute School:

NYS Tax & Finance School District Code:

79,900

62.00

128.871

210 - 1 Family Res Roll Sect. 1

Parcel Acreage:

Account No.

Bank Code

Estimated State Aid:

CNTY 19,991,024

TOWN 144,476

PROPERTY TAXPAYER'S BILL OF RIGHTS

The Total Assessed Value of this property is:

For more information, call your assessor at 716/942-6016 Town Clerk/Tax Collector Office has been moved to the

The Uniform Percentage of Value used to establish assessments in your municipality was: The assessor estimates the Full Market Value of this property as of July 1, 2012 was:

If you feel your assessment is too high, you have the right to seek a reduction in the future. For further information, please talk to your assessor or go to www.cattco.org/real_property. Please note that the period for filing complaints on the above assessment has passed.

Value Tax Purpose Full Value Estimate Value Exemption Exemption Tax Purpose Full Value Estimate Cvet C/t 12,400 COUNTY/TOWN 20,000

PROPERTY TAXES Taxing Purpose	Total Tax Levy	% Change From <u>Prior Year</u>	Taxable Assessed Value or Units	Rates per \$1000 or per Unit	Tax Amount		
County Tax - 2014	1,022,579	5.0	67,500.00	13.406789	904.96		
Medicaid	600,078	-2.0	67,500.00	7.867488	531.06		
Town Tax - 2014	414,872	36.5	67,500.00	5.419489	365.82		
West Valley Fire TOTAL	167,093	0.0	79,900.00	2.094571	167.36		
If 65 or over, and this is your primary residence, you may be							
eligible for a Sr. Citizen exemption. You must apply by 3/1.							

Property description(s): 73 06 06

Front of the building. Please use front door.

Penaity/Interest	Amount	<u> 1 otai Due</u>
0.00	1,969.20	1,969.20
19.69	1,969.20	1,988.89
39.38	1,969.20	2,008.58
	0.00 19.69	0.00 1,969.20 19.69 1,969.20

TOTAL TAXES DUE

\$1,969.20

Apply For Third Party Notification By: 11/30/2014

CHECK BOX [] AND RETURN ENTIRE BILL FOR RECEIPT

Bill No. 000937 2014 TOWN & COUNTY TAXES 042200 10.004-1-15.4 RECEIVER'S STUB Ashford Town of: Pay By: 01/31/2014 **Bank Code** 0.00 1,969,20 1.969.20 School: Griffith Institute 02/28/2014 19.69 1,969.20 1,988.89 Property Address: 10610 Dutch Hill Rd TOTAL TAXES DUE 03/31/2014 39.38 1,969.20 2,008.58 \$1,969.20

O'Brien William P O'Brien Barbara A 10610 Dutch Hill Rd West Valley, NY 14171



* For Fiscal Year 01/01/2014 to 12/31/2014

* Warrant Date 12/11/2013

Bill No. Sequence No.

Page No.

MAKE CHECKS PAYABLE TO:

Patricia R Dashnaw, Tax Coll PO Box 306

West Valley, NY 14171 716-942-6016 ext 8

TO PAY IN PERSON

Ashford Community Center 9377 Route 240 West Valley Jan Tu/Th 8-5 W 5-7 Sat 9-11 Feb Tu 8-2 Th 12-5 Mar Tu 8-2 Th 12-5

O'Reilly Barbara C Burton Harold W 383 Springville Ave Amherst, NY 14226

SWIS S/B/L ADDRESS & LEGAL DESCRIPTION & CK DIGIT

29.001-2-21.5 042200

Address: 5870 Ashford Hollow Rd

Town of: Ashford

West Valley Central School:

NYS Tax & Finance School District Code:

312 - Vac w/imprv Roll Sect. 1

8.05

Account No.

Bank Code

Parcel Acreage:

CNTY 19,991,024 **Estimated State Aid:**

19,400

TOWN 144,476

PROPERTY TAXPAYER'S BILL OF RIGHTS

The Total Assessed Value of this property is:

The Uniform Percentage of Value used to establish assessments in your municipality was: 62.00 The assessor estimates the Full Market Value of this property as of July 1, 2012 was: 31.290

If you feel your assessment is too high, you have the right to seek a reduction in the future. For further information, please talk to your assessor or go to www.cattco.org/real_property. Please note that the period for filing complaints on the above assessment has passed.

Value Tax Purpose Full Value Estimate Value Exemption Exemption Tax Purpose Full Value Estimate

PROPERTY TAXES Taxing Purpose	Total Tax Levy	% Change From Prior Year	Taxable Assessed Value or Units	Rates per \$1000 or per Unit	Tax Amount		
County Tax - 2014	1,022,579	5.0	19,400.00	13.406789	260.09		
Medicaid	600,078	-2.0	19,400.00	7.867488	152.63		
Town Tax - 2014	414,872	36.5	19,400.00	5.419489	105.14		
West Valley Fire TOT	AL 167,093	0.0	19,400.00	2.094571	40.63		
If 65 or over, and this is your primary residence, you may be							
eligible for a Sr. Citizen exemption. You must apply by 3/1.							
For more information, call your assessor at 716/942-6016							

Town Clerk/Tax Collector Office has been moved to the Front of the building. Please use front door.

Property description(s): 29 05 06

PENALTY SCHEDULE	Penalty/Interest	Amount	Total Due	TOT
Due By: 01/31/2014	0.00	558.49	558.49	TOT
02/28/2014	5.58	558.49	564.07	
03/31/2014	11.17	558.49	569.66	

TAL TAXES DUE

\$558.49

Apply For Third Party Notification By: 11/30/2014

CHECK BOX [] AND RETURN ENTIRE BILL FOR RECEIPT

Bill No. 000938 2014 TOWN & COUNTY TAXES 042200 29.001-2-21.5 RECEIVER'S STUB Ashford Town of: Pay By: 01/31/2014 **Bank Code** 0.00 558.49 558.49 School: West Valley Central 02/28/2014 5.58 558.49 564.07 Property Address: 5870 Ashford Hollow Rd TOTAL TAXES DUE 03/31/2014 11.17 558.49 569.66 \$558.49

O'Reilly Barbara C Burton Harold W 383 Springville Ave Amherst, NY 14226



* For Fiscal Year 01/01/2014 to 12/31/2014

* Warrant Date 12/11/2013

Bill No. Sequence No.

000939 810

Page No. 810

MAKE CHECKS PAYABLE TO:

Patricia R Dashnaw, Tax Coll PO Box 306

West Valley, NY 14171

716-942-6016 ext 8

Exemption

TO PAY IN PERSON

Ashford Community Center 9377 Route 240 West Valley Jan Tu/Th 8-5 W 5-7 Sat 9-11 Feb Tu 8-2 Th 12-5

Mar Tu 8-2 Th 12-5

Occhiuto Pasquale Occhiuto Frank 97 Maple Leaf Dr Amherst, NY 14221

Value

SWIS S/B/L ADDRESS & LEGAL DESCRIPTION & CK DIGIT

042200 28.002-1-16.1

Address: Us Rte 219 & Rock Springs

Town of: Ashford

School: West Valley Central

NYS Tax & Finance School District Code:

27,200

62.00

Tax Purpose

323 - Vacant rural Roll Sect. 1

Parcel Acreage: Account No. 0764

91.65

Bank Code

Estimated State Aid:

Value

CNTY 19,991,024

Full Value Estimate

TOWN 144,476

PROPERTY TAXPAYER'S BILL OF RIGHTS

The Total Assessed Value of this property is:

The **Uniform Percentage of Value** used to establish assessments in your municipality was:

The assessor estimates the **Full Market Value** of this property as of July 1, 2012 was:

Tax Purpose

The assessor estimates the **Full Market Value** of this property **as of July 1, 2012 was:** 43,871

If you feel your assessment is too high, you have the right to seek a reduction in the future. For further information,

Full Value Estimate

please talk to your assessment has passed.

PROPERTY TAXI Taxing Purpose	<u>ES</u>	Total Tax Levy	% Change From <u>Prior Year</u>	Taxable Assessed Value or Units	Rates per \$1000 or per Unit	Tax Amount
County Tax - 2014		1,022,579	5.0	27,200.00	13.406789	364.66
Medicaid		600,078	-2.0	27,200.00	7.867488	214.00
Town Tax - 2014		414,872	36.5	27,200.00	5.419489	147.41
West Valley Fire	TOTAL	167,093	0.0	27,200.00	2.094571	56.97
Ashford Light	TOTAL	2,311	0.0	27,200.00	.560332	15.24
If 65 or over, and the	is is your prima	ry residence, you may be				
eligible for a Sr. Citi	izen exemption	You must apply by 3/1.				

For more information, call your assessor at 716/942-6016 Town Clerk/Tax Collector Office has been moved to the Front of the building. Please use front door.

Property description(s): 53/54 05 06

PENALTY SCHEDULE	Penalty/Interest	<u>Amount</u>	Total Due	r
Due By: 01/31/2014	0.00	798.28	798.28	-
02/28/2014	7.98	798.28	806.26	
03/31/2014	15.97	798.28	814.25	

TOTAL TAXES DUE

15.97

Exemption

\$798.28

\$798.28

Apply For Third Party Notification By: 11/30/2014

Taxes paid by _____CA CH

814.25

CHECK BOX [] AND RETURN ENTIRE BILL FOR RECEIPT

Bill No. 000939 2014 TOWN & COUNTY TAXES 042200 28.002-1-16.1 RECEIVER'S STUB Ashford Town of: Pay By: 01/31/2014 **Bank Code** 0.00 798.28 798.28 School: West Valley Central 02/28/2014 7.98 798.28 806.26 Property Address: Us Rte 219 & Rock Springs TOTAL TAXES DUE

03/31/2014

Occhiuto Pasquale Occhiuto Frank 97 Maple Leaf Dr Amherst, NY 14221



798.28

* For Fiscal Year 01/01/2014 to 12/31/2014

* Warrant Date 12/11/2013

Bill No. Sequence No.

000940

Page No. 1 of 1

811

MAKE CHECKS PAYABLE TO:

Patricia R Dashnaw, Tax Coll PO Box 306

West Valley, NY 14171 716-942-6016 ext 8

TO PAY IN PERSON

Ashford Community Center 9377 Route 240 West Valley Jan Tu/Th 8-5 W 5-7 Sat 9-11

Feb Tu 8-2 Th 12-5 Mar Tu 8-2 Th 12-5

Offerbeck James H 5912 Cole Rd West Valley, NY 14171 SWIS S/B/L ADDRESS & LEGAL DESCRIPTION & CK DIGIT

11.003-1-8 042200 Address: 5912 Cole Rd Town of: Ashford Griffith Institute School:

NYS Tax & Finance School District Code:

55,600

62.00

210 - 1 Family Res Roll Sect. 1

Parcel Acreage: 1.87 Account No.

Bank Code

Estimated State Aid:

CNTY 19,991,024

TOWN 144,476

PROPERTY TAXPAYER'S BILL OF RIGHTS

The Total Assessed Value of this property is:

The Uniform Percentage of Value used to establish assessments in your municipality was: The assessor estimates the Full Market Value of this property as of July 1, 2012 was:

89,677 If you feel your assessment is too high, you have the right to seek a reduction in the future. For further information, please talk to your assessor or go to www.cattco.org/real_property. Please note that the period for filing complaints

on the above assessment has passed.

Value Tax Purpose Full Value Estimate Value Exemption Exemption Tax Purpose Full Value Estimate

PROPERTY TAXES	<u>S</u>		% Change From	Taxable Assessed Value or Units	Rates per \$1000		
Taxing Purpose		Total Tax Levy	Prior Year		or per Unit	Tax Amount	
County Tax - 2014		1,022,579	5.0	55,600.00	13.406789	745.42	
Medicaid		600,078	-2.0	55,600.00	7.867488	437.43	
Town Tax - 2014		414,872	36.5	55,600.00	5.419489	301.32	
West Valley Fire	TOTAL	167,093	0.0	55,600.00	2.094571	116.46	
If 65 or over, and this is your primary residence, you may be							
eligible for a Sr. Citizen exemption. You must apply by 3/1.							

For more information, call your assessor at 716/942-6016 Town Clerk/Tax Collector Office has been moved to the Front of the building. Please use front door.

Property description(s): 59 06 06

PENALTY SCHEDULE	Penalty/Interest	Amount	Total Due	TOTAL TAXECDIE
Due By: 01/31/2014	0.00	1,600.63	1,600.63	TOTAL TAXES DUE
02/28/2014	16.01	1,600.63	1,616.64	
03/31/2014	32.01	1,600.63	1,632.64	

\$1,600.63

Apply For Third Party Notification By: 11/30/2014

CHECK BOX [] AND RETURN ENTIRE BILL FOR RECEIPT

Bill No. 000940 2014 TOWN & COUNTY TAXES 042200 RECEIVER'S STUB 11.003-1-8 Ashford Town of: Pay By: 01/31/2014 **Bank Code** 0.00 1,600.63 1,600.63 School: Griffith Institute 02/28/2014 16.01 1,600.63 1,616.64 Property Address: 5912 Cole Rd TOTAL TAXES DUE 03/31/2014 1,600.63 1,632.64 32.01 \$1,600.63

Offerbeck James H 5912 Cole Rd West Valley, NY 14171



* For Fiscal Year 01/01/2014 to 12/31/2014

* Warrant Date 12/11/2013

Bill No. Sequence No.

000941

Page No.

812

1 of 1

MAKE CHECKS PAYABLE TO:

Patricia R Dashnaw, Tax Coll

PO Box 306 West Valley, NY 14171

716-942-6016 ext 8

TO PAY IN PERSON

Ashford Community Center 9377 Route 240 West Valley Jan Tu/Th 8-5 W 5-7 Sat 9-11 Feb Tu 8-2 Th 12-5 Mar Tu 8-2 Th 12-5

Oleiniczak Joseph J Olejniczak Julianna 906 Dick Rd Cheektowaga, NY 14225

SWIS S/B/L ADDRESS & LEGAL DESCRIPTION & CK DIGIT

11.004-2-13.2 042200 Address: Bigelow Rd Town of: Ashford

School: West Valley Central

NYS Tax & Finance School District Code:

20,300

62.00

32,742

270 - Mfg housing Roll Sect. 1 Parcel Acreage: 15.45

Account No.

Bank Code

Estimated State Aid:

CNTY 19,991,024

TOWN 144,476

PROPERTY TAXPAYER'S BILL OF RIGHTS

The Total Assessed Value of this property is: The Uniform Percentage of Value used to establish assessments in your municipality was: The assessor estimates the Full Market Value of this property as of July 1, 2012 was:

If you feel your assessment is too high, you have the right to seek a reduction in the future. For further information, please talk to your assessor or go to www.cattco.org/real_property. Please note that the period for filing complaints on the above assessment has passed.

Value Tax Purpose Full Value Estimate Value Exemption Exemption Tax Purpose Full Value Estimate

PROPERTY TAXES			% Change From	Taxable Assessed Value or Units	Rates per \$1000		
Taxing Purpose	1	<u> Fotal Tax Levy</u>	Prior Year	74.14070 72000000 V 4.140 07 C 11.16	or per Unit	Tax Amount	
County Tax - 2014		1,022,579	5.0	20,300.00	13.406789	272.16	
Medicaid		600,078	-2.0	20,300.00	7.867488	159.71	
Town Tax - 2014		414,872	36.5	20,300.00	5.419489	110.02	
West Valley Fire T	OTAL	167,093	0.0	20,300.00	2.094571	42.52	
If 65 or over, and this is your primary residence, you may be							
eligible for a Sr. Citizen exemption. You must apply by 3/1.							
For more information, call your assessor at 716/942-6016							

Property description(s): 37 06 06

Town Clerk/Tax Collector Office has been moved to the

Front of the building. Please use front door.

84.41
90.25
96.10

TOTAL TAXES DUE

\$584.41

Apply For Third Party Notification By: 11/30/2014

CHECK BOX [] AND RETURN ENTIRE BILL FOR RECEIPT

Bill No. 000941 2014 TOWN & COUNTY TAXES 042200 11.004-2-13.2 RECEIVER'S STUB Ashford Town of: Pay By: 01/31/2014 **Bank Code** 0.00 584.41 584.41 School: West Valley Central 02/28/2014 5.84 584.41 590.25 Property Address: Bigelow Rd TOTAL TAXES DUE 03/31/2014 11.69 584.41 596.10 \$584.41

Olejniczak Joseph J Olejniczak Julianna 906 Dick Rd Cheektowaga, NY 14225



* For Fiscal Year 01/01/2014 to 12/31/2014

* Warrant Date 12/11/2013

Bill No. Sequence No.

000942

Page No.

813 1 of 1

MAKE CHECKS PAYABLE TO:

Patricia R Dashnaw, Tax Coll PO Box 306

West Valley, NY 14171

716-942-6016 ext 8

TO PAY IN PERSON

Ashford Community Center 9377 Route 240 West Valley Jan Tu/Th 8-5 W 5-7 Sat 9-11

Feb Tu 8-2 Th 12-5 Mar Tu 8-2 Th 12-5

Oleiniczak Randolph 5071 Bigelow Rd West Valley, NY 14171 SWIS S/B/L ADDRESS & LEGAL DESCRIPTION & CK DIGIT

11.004-2-13.3 042200

Address: Bigelow Rd Town of: Ashford

School: West Valley Central

NYS Tax & Finance School District Code:

314 - Rural vac<10 Roll Sect. 1

Parcel Dimensions: 20.30 X 346.00

800

62.00

1.290

Account No. 1592

Bank Code

Estimated State Aid:

CNTY 19,991,024

TOWN 144,476

PROPERTY TAXPAYER'S BILL OF RIGHTS

The Total Assessed Value of this property is:

The Uniform Percentage of Value used to establish assessments in your municipality was: The assessor estimates the Full Market Value of this property as of July 1, 2012 was:

If you feel your assessment is too high, you have the right to seek a reduction in the future. For further information, please talk to your assessor or go to www.cattco.org/real_property. Please note that the period for filing complaints

on the above assessment has passed.

Value Tax Purpose Full Value Estimate Value Exemption Exemption Tax Purpose Full Value Estimate

PROPERTY TAXES Taxing Purpose	Total Tax Levy	% Change From <u>Prior Year</u>	Taxable Assessed Value or Units	Rates per \$1000 or per Unit	Tax Amount
County Tax - 2014	1,022,579	5.0	800.00	13.406789	10.73
Medicaid	600,078	-2.0	800.00	7.867488	6.29
Town Tax - 2014	414,872	36.5	800.00	5.419489	4.34
West Valley Fire TOTA	AL 167,093	0.0	800.00	2.094571	1.68
If 65 or over, and this is your	primary residence, you may be				
eligible for a Sr. Citizen exen	nption. You must apply by 3/1.				
For more information, call vo	our assessor at 716/042 6016				

For more information, call your assessor at 716/942-6016 Town Clerk/Tax Collector Office has been moved to the Front of the building. Please use front door.

Property description(s): 37-6-6

PENALTY SCHEDULE	Penalty/Interest	Amount	Total Due	TOTAL TAYED DIE
Due By: 01/31/2014	0.00	23.04	23.04	TOTAL TAXES DUE
02/28/2014	0.23	23.04	23.27	
03/31/2014	0.46	23.04	23.50	

\$23.04

Apply For Third Party Notification By: 11/30/2014

CHECK BOX [] AND RETURN ENTIRE BILL FOR RECEIPT

Bill No. 000942 2014 TOWN & COUNTY TAXES 042200 11.004-2-13.3 RECEIVER'S STUB Ashford Town of: Pay By: 01/31/2014 Bank Code 0.00 23.04 23.04 School: West Valley Central 02/28/2014 0.23 23.04 23.27 Property Address: Bigelow Rd TOTAL TAXES DUE 03/31/2014 0.46 23.04 23.50 \$23.04

Olejniczak Randolph 5071 Bigelow Rd West Valley, NY 14171



* For Fiscal Year 01/01/2014 to 12/31/2014

* Warrant Date 12/11/2013

Bill No. Sequence No.

000943 814

Page No.

1 of 1

MAKE CHECKS PAYABLE TO:

Patricia R Dashnaw, Tax Coll PO Box 306

West Valley, NY 14171

716-942-6016 ext 8

TO PAY IN PERSON

Ashford Community Center 9377 Route 240 West Valley Jan Tu/Th 8-5 W 5-7 Sat 9-11

Feb Tu 8-2 Th 12-5 Mar Tu 8-2 Th 12-5

Oleiniczak Randolph M 5071 Bigelow Rd West Valley, NY 14171 SWIS S/B/L ADDRESS & LEGAL DESCRIPTION & CK DIGIT

11.004-2-14 042200

Address: 5071 Bigelow Rd

Town of: Ashford

School: West Valley Central

NYS Tax & Finance School District Code:

270 - Mfg housing Roll Sect. 1 2.79

28,100

62.00

45.323

Parcel Acreage: Account No. 0560

Bank Code

Estimated State Aid:

CNTY 19,991,024

TOWN 144,476

PROPERTY TAXPAYER'S BILL OF RIGHTS

The Total Assessed Value of this property is:

Town Clerk/Tax Collector Office has been moved to the

Front of the building. Please use front door.

The Uniform Percentage of Value used to establish assessments in your municipality was: The assessor estimates the Full Market Value of this property as of July 1, 2012 was:

If you feel your assessment is too high, you have the right to seek a reduction in the future. For further information, please talk to your assessor or go to www.cattco.org/real_property. Please note that the period for filing complaints on the above assessment has passed.

Value Tax Purpose Full Value Estimate Value Exemption Exemption Tax Purpose Full Value Estimate

PROPERTY TAXES Taxing Purpose	<u>s</u>	Total Tax Levy	% Change From <u>Prior Year</u>	Taxable Assessed Value or Units	Rates per \$1000 or per Unit	Tax Amount
County Tax - 2014		1,022,579	5.0	28,100.00	13.406789	376.73
Medicaid		600,078	-2.0	28,100.00	7.867488	221.08
Town Tax - 2014		414,872	36.5	28,100.00	5.419489	152.29
West Valley Fire	TOTAL	167,093	0.0	28,100.00	2.094571	58.86
If 65 or over, and this is your primary residence, you may be						
eligible for a Sr. Citizen exemption. You must apply by 3/1.						
For more information	, call your ass	essor at 716/942-6016				

Property description(s): 37 06 06

tal Due
808.96
817.05
825.14

TOTAL TAXES DUE

\$808.96

Apply For Third Party Notification By: 11/30/2014

CHECK BOX [] AND RETURN ENTIRE BILL FOR RECEIPT

Bill No. 000943 2014 TOWN & COUNTY TAXES 042200 11.004-2-14 RECEIVER'S STUB Ashford Town of: Pay By: 01/31/2014 **Bank Code** 0.00 808.96 808.96 School: West Valley Central 02/28/2014 8.09 808.96 817.05 Property Address: 5071 Bigelow Rd TOTAL TAXES DUE 03/31/2014 808.96 825.14 16.18 \$808.96

Olejniczak Randolph M 5071 Bigelow Rd West Valley, NY 14171



* For Fiscal Year 01/01/2014 to 12/31/2014

* Warrant Date 12/11/2013

Bill No. Sequence No.

20.04

000944

Page No.

815 1 of 1

MAKE CHECKS PAYABLE TO:

Patricia R Dashnaw, Tax Coll PO Box 306

West Valley, NY 14171

716-942-6016 ext 8

TO PAY IN PERSON

Ashford Community Center 9377 Route 240 West Valley Jan Tu/Th 8-5 W 5-7 Sat 9-11

Feb Tu 8-2 Th 12-5 Mar Tu 8-2 Th 12-5

Oleiniczak Randolph M 5071 Bigelow Rd West Valley, NY 14171 SWIS S/B/L ADDRESS & LEGAL DESCRIPTION & CK DIGIT

11.004-2-15 042200 Address: Bigelow Rd Town of: Ashford

School: West Valley Central

NYS Tax & Finance School District Code:

323 - Vacant rural Roll Sect. 1

Parcel Acreage:

Account No.

Bank Code

CNTY 19,991,024 **Estimated State Aid:** 11.000

62.00

17,742

TOWN 144,476

PROPERTY TAXPAYER'S BILL OF RIGHTS

The Total Assessed Value of this property is:

Town Clerk/Tax Collector Office has been moved to the

Front of the building. Please use front door.

The Uniform Percentage of Value used to establish assessments in your municipality was: The assessor estimates the Full Market Value of this property as of July 1, 2012 was:

If you feel your assessment is too high, you have the right to seek a reduction in the future. For further information, please talk to your assessor or go to www.cattco.org/real_property. Please note that the period for filing complaints on the above assessment has passed.

Value Tax Purpose Full Value Estimate Value Exemption Exemption Tax Purpose Full Value Estimate

PROPERTY TAXES <u>Taxing Purpose</u>	<u>Total Tax Levy</u>	% Change From <u>Prior Year</u>	Taxable Assessed Value or Units	Rates per \$1000 or per Unit	Tax Amount	
County Tax - 2014	1,022,579	5.0	11,000.00	13.406789	147.47	
Medicaid	600,078	-2.0	11,000.00	7.867488	86.54	
Town Tax - 2014	414,872	36.5	11,000.00	5.419489	59.61	
West Valley Fire TOTAL	L 167,093	0.0	11,000.00	2.094571	23.04	
If 65 or over, and this is your p	orimary residence, you may be					
eligible for a Sr. Citizen exemption. You must apply by 3/1.						
For more information, call you	r assessor at 716/942-6016					

Property description(s): 37 06 06

Penaity/Interest	<u>Amount</u>	<u> 1 otal Due</u>
0.00	316.66	316.66
3.17	316.66	319.83
6.33	316.66	322.99
	0.00 3.17	0.00 316.66 3.17 316.66

TOTAL TAXES DUE

\$316.66

Apply For Third Party Notification By: 11/30/2014

CHECK BOX [] AND RETURN ENTIRE BILL FOR RECEIPT

Bill No. 000944 2014 TOWN & COUNTY TAXES 042200 11.004-2-15 RECEIVER'S STUB Ashford Town of: Pay By: 01/31/2014 **Bank Code** 0.00 316.66 316.66 School: West Valley Central 02/28/2014 3.17 316.66 319.83 Property Address: Bigelow Rd TOTAL TAXES DUE 03/31/2014 322.99 6.33 316.66 \$316.66

Olejniczak Randolph M 5071 Bigelow Rd West Valley, NY 14171



* For Fiscal Year 01/01/2014 to 12/31/2014

* Warrant Date 12/11/2013

Bill No. Sequence No.

4.44

000945 816

Page No.

1 of 1

MAKE CHECKS PAYABLE TO:

Patricia R Dashnaw, Tax Coll PO Box 306

West Valley, NY 14171

716-942-6016 ext 8

TO PAY IN PERSON

Ashford Community Center 9377 Route 240 West Valley Jan Tu/Th 8-5 W 5-7 Sat 9-11

Feb Tu 8-2 Th 12-5 Mar Tu 8-2 Th 12-5

Oliver John A Oliver Darlene J Apt 1 40 Eagan Dr

Lackawana, NY 14218

SWIS S/B/L ADDRESS & LEGAL DESCRIPTION & CK DIGIT

10.004-1-63 042200

Address: Autumn View Trl

Town of: Ashford

Griffith Institute School:

NYS Tax & Finance School District Code:

314 - Rural vac<10 Roll Sect. 1

8,800

62.00

14,194

Parcel Acreage:

Account No.

Bank Code

Estimated State Aid:

CNTY 19,991,024

TOWN 144,476

PROPERTY TAXPAYER'S BILL OF RIGHTS The Total Assessed Value of this property is:

The Uniform Percentage of Value used to establish assessments in your municipality was: The assessor estimates the Full Market Value of this property as of July 1, 2012 was:

If you feel your assessment is too high, you have the right to seek a reduction in the future. For further information, please talk to your assessor or go to www.cattco.org/real_property. Please note that the period for filing complaints

on the above assessment has passed.

Value Tax Purpose Full Value Estimate Value Exemption Exemption Tax Purpose Full Value Estimate

PROPERTY TAXES <u>Taxing Purpose</u>	Total Tax Levy	% Change From <u>Prior Year</u>	Taxable Assessed Value or Units	Rates per \$1000 or per Unit	Tax Amount
County Tax - 2014	1,022,579	5.0	8,800.00	13.406789	117.98
Medicaid	600,078	-2.0	8,800.00	7.867488	69.23
Town Tax - 2014	414,872	36.5	8,800.00	5.419489	47.69
School Relevy					312.23
West Valley Fire TOTAL	L 167,093	0.0	8,800.00	2.094571	18.43
If 65 or over, and this is your r	primary residence, you may be				

eligible for a Sr. Citizen exemption. You must apply by 3/1. For more information, call your assessor at 716/942-6016

Town Clerk/Tax Collector Office has been moved to the

Front of the building. Please use front door.

Taxes from one or more prior levies remain due and owing as of 12/10/12. For payment information contact the County Treasurers

Office at 716/701-3296 or 716/938-2290.

Property description(s): 69/74 06 06 AUTUMN VIEW SUB LOT 7

Penalty/Interest	<u>Amount</u>	Total Due
0.00	565.56	565.56
5.66	565.56	571.22
11.31	565.56	576.87
	0.00 5.66	0.00 565.56 5.66 565.56

TOTAL TAXES DUE

\$565.56

Apply For Third Party Notification By: 11/30/2014

CHECK BOX [] AND RETURN ENTIRE BILL FOR RECEIPT

2014 TOWN & COUNTY TAXES RECEIVER'S STUB

Pay By: 01/31/2014 0.00 565.56 565.56 02/28/2014 5.66 565.56 571.22 03/31/2014 565.56 576.87 11.31

000945 042200 10.004-1-63 Bank Code

Bill No.

TOTAL TAXES DUE \$565.56

** Prior Taxes Due **

Oliver John A Oliver Darlene J Apt 1 40 Eagan Dr Lackawana, NY 14218

Town of:

School:

Property Address:

Ashford

Griffith Institute

Autumn View Trl



* For Fiscal Year 01/01/2014 to 12/31/2014

* Warrant Date 12/11/2013

Bill No. Sequence No.

000946

Page No.

817 1 of 1

MAKE CHECKS PAYABLE TO:

Patricia R Dashnaw, Tax Coll

PO Box 306 West Valley, NY 14171

716-942-6016 ext 8

TO PAY IN PERSON

Ashford Community Center 9377 Route 240 West Valley Jan Tu/Th 8-5 W 5-7 Sat 9-11

Feb Tu 8-2 Th 12-5 Mar Tu 8-2 Th 12-5

Orsolits Norbert F PO Box 91

Springville, NY 14141

SWIS S/B/L ADDRESS & LEGAL DESCRIPTION & CK DIGIT

3.004-2-6.3 042200

Address: Bolton Rd Town of: Ashford

Griffith Institute School:

NYS Tax & Finance School District Code:

314 - Rural vac<10 Roll Sect. 1 **Parcel Dimensions:** 360.00 X 50.00

600

968

62.00

Account No.

Bank Code

Estimated State Aid:

CNTY 19,991,024

TOWN 144,476

PROPERTY TAXPAYER'S BILL OF RIGHTS

The Total Assessed Value of this property is:

The Uniform Percentage of Value used to establish assessments in your municipality was: The assessor estimates the Full Market Value of this property as of July 1, 2012 was:

If you feel your assessment is too high, you have the right to seek a reduction in the future. For further information, please talk to your assessor or go to www.cattco.org/real_property. Please note that the period for filing complaints

on the above assessment has passed.

Value Tax Purpose Full Value Estimate Value Exemption Exemption Tax Purpose Full Value Estimate

PROPERTY TAXES Taxing Purpose	Total Tax Levy	% Change From <u>Prior Year</u>	Taxable Assessed Value or Units	Rates per \$1000 or per Unit	Tax Amount
County Tax - 2014	1,022,579	5.0	600.00	13.406789	8.04
Medicaid	600,078	-2.0	600.00	7.867488	4.72
Town Tax - 2014	414,872	36.5	600.00	5.419489	3.25
West Valley Fire TOTAL	167,093	0.0	600.00	2.094571	1.26
If 65 or over, and this is your p	rimary residence, you may be				
eligible for a Sr. Citizen exemp	otion. You must apply by 3/1.				

For more information, call your assessor at 716/942-6016 Town Clerk/Tax Collector Office has been moved to the Front of the building. Please use front door.

Property description(s): 41 06 06

PENALTY SCHEDULE	Penalty/Interest	Amount	Total Due	TOTAL TAVEC DIE
Due By: 01/31/2014	0.00	17.27	17.27	TOTAL TAXES DUE
02/28/2014	0.17	17.27	17.44	
03/31/2014	0.35	17.27	17.62	

\$17.27

Apply For Third Party Notification By: 11/30/2014

CHECK BOX [] AND RETURN ENTIRE BILL FOR RECEIPT

		2014 TOWN & (COUNTY TA	XES		Bill No.	000946
Town of:	Ashford	RECEIVER'S	STUB			042200	3.004-2-6.3
School:	Griffith Institute	Pay By: 01/31/2014	0.00	17.27	17.27	Bank Code	
Property Address:	Bolton Rd	02/28/2014	0.17	17.27	17.44	TOTAL T	AXES DUE
		03/31/2014	0.35	17.27	17.62	-	\$17.27

Orsolits Norbert F PO Box 91 Springville, NY 14141



* For Fiscal Year 01/01/2014 to 12/31/2014

* Warrant Date 12/11/2013

Bill No. Sequence No. Page No.

000948

818 1 of 1

MAKE CHECKS PAYABLE TO:

Patricia R Dashnaw, Tax Coll PO Box 306

West Valley, NY 14171

716-942-6016 ext 8

TO PAY IN PERSON

Ashford Community Center 9377 Route 240 West Valley Jan Tu/Th 8-5 W 5-7 Sat 9-11 Feb Tu 8-2 Th 12-5

Mar Tu 8-2 Th 12-5

Osborne Bradley T 9404 NYS Rte 240 West Valley, NY 14171

SWIS S/B/L ADDRESS & LEGAL DESCRIPTION & CK DIGIT

29.007-2-21 042200

Address: 9404 Nys Rte 240

Town of: Ashford

School: West Valley Central

NYS Tax & Finance School District Code:

43,100

62.00

69.516

270 - Mfg housing Roll Sect. 1

Parcel Dimensions: 100.00 X 150.00

Account No. 1254

Bank Code

Estimated State Aid:

CNTY 19,991,024

TOWN 144,476

PROPERTY TAXPAYER'S BILL OF RIGHTS

The Total Assessed Value of this property is:

For more information, call your assessor at 716/942-6016 Town Clerk/Tax Collector Office has been moved to the

Front of the building. Please use front door.

The Uniform Percentage of Value used to establish assessments in your municipality was:

The assessor estimates the Full Market Value of this property as of July 1, 2012 was:

If you feel your assessment is too high, you have the right to seek a reduction in the future. For further information, please talk to your assessor or go to www.cattco.org/real_property. Please note that the period for filing complaints on the above assessment has passed.

Value Tax Purpose Full Value Estimate Value Exemption Exemption Tax Purpose Full Value Estimate

PROPERTY TAXES			% Change From	Taxable Assessed Value or Units	Rates per \$1000	
Taxing Purpose		Total Tax Levy	Prior Year	14.14.70 125505504 V 4.140 02 C 12.145	or per Unit	Tax Amount
County Tax - 2014		1,022,579	5.0	43,100.00	13.406789	577.83
Medicaid		600,078	-2.0	43,100.00	7.867488	339.09
Town Tax - 2014		414,872	36.5	43,100.00	5.419489	233.58
West Valley Fire	TOTAL	167,093	0.0	43,100.00	2.094571	90.28
West Valley Light	TOTAL	9,239	0.0	43,100.00	.743235	32.03
If 65 or over, and this is your primary residence, you may be						
eligible for a Sr. Citizen exemption. You must apply by 3/1.						

Property description(s): 14-05-06

PENALTY SCHEDULE	renaity/interest	Amount	Total Due
Due By: 01/31/2014	0.00	1,272.81	1,272.81
02/28/2014	12.73	1,272.81	1,285.54
03/31/2014	25.46	1,272.81	1,298.27

TOTAL TAXES DUE

\$1,272.81

000948

29.007-2-21

Apply For Third Party Notification By: 11/30/2014

CHECK BOX [] AND RETURN ENTIRE BILL FOR RECEIPT

2014 TOWN & COUNTY TAXES RECEIVER'S STUB

Pay By: 01/31/2014 0.00 1,272,81 1,272.81 02/28/2014 12.73 1,272.81 1,285.54 03/31/2014 25.46 1,272.81 1,298.27

TOTAL TAXES DUE \$1,272.81

Bill No.

042200

Bank Code

Osborne Bradley T 9404 NYS Rte 240 West Valley, NY 14171

Town of:

School:

Property Address:

Ashford

West Valley Central

9404 Nys Rte 240



* For Fiscal Year 01/01/2014 to 12/31/2014

* Warrant Date 12/11/2013

Bill No. Sequence No.

000949 819

Page No.

1 of 1

MAKE CHECKS PAYABLE TO:

Patricia R Dashnaw, Tax Coll PO Box 306

West Valley, NY 14171

716-942-6016 ext 8

TO PAY IN PERSON

Ashford Community Center 9377 Route 240 West Valley Jan Tu/Th 8-5 W 5-7 Sat 9-11 Feb Tu 8-2 Th 12-5

Mar Tu 8-2 Th 12-5

Osborne Clayton Osborne Janice 5356 Depot St West Valley, NY 14171

SWIS S/B/L ADDRESS & LEGAL DESCRIPTION & CK DIGIT

29.007-2-14 042200 Address: 5356 Depot St Town of: Ashford

School: West Valley Central

NYS Tax & Finance School District Code:

69,600

62.00

210 - 1 Family Res Roll Sect. 1 **Parcel Dimensions:** 54.00 X 320.00

Account No.

Bank Code

Estimated State Aid:

CNTY 19,991,024

TOWN 144,476

PROPERTY TAXPAYER'S BILL OF RIGHTS

The Total Assessed Value of this property is:

The Uniform Percentage of Value used to establish assessments in your municipality was: The assessor estimates the Full Market Value of this property as of July 1, 2012 was:

112,258 If you feel your assessment is too high, you have the right to seek a reduction in the future. For further information, please talk to your assessor or go to www.cattco.org/real_property. Please note that the period for filing complaints

on the above assessment has passed.

Value Tax Purpose Full Value Estimate Value Exemption Exemption Tax Purpose Full Value Estimate

PROPERTY TAXES Taxing Purpose		Total Tax Levy	% Change From <u>Prior Year</u>	Taxable Assessed Value or Units	Rates per \$1000 or per Unit	Tax Amount
County Tax - 2014		1,022,579	5.0	69,600.00	13.406789	933.11
Medicaid		600,078	-2.0	69,600.00	7.867488	547.58
Town Tax - 2014		414,872	36.5	69,600.00	5.419489	377.20
West Valley Fire TO	OTAL	167,093	0.0	69,600.00	2.094571	145.78
West Valley Light TO	OTAL	9,239	0.0	69,600.00	.743235	51.73
If 65 or over, and this is your primary residence, you may be						

eligible for a Sr. Citizen exemption. You must apply by 3/1. For more information, call your assessor at 716/942-6016 Town Clerk/Tax Collector Office has been moved to the Front of the building. Please use front door.

Property description(s): 14 05 06

PENALTY SCHEDULE	Penalty/Interest	Amount	Total Due	TOTAL TAXES DIE
Due By: 01/31/2014	0.00	2,055.40	2,055.40	TOTAL TAXES DUE
02/28/2014	20.55	2,055.40	2,075.95	
03/31/2014	41.11	2,055.40	2,096.51	

\$2,055.40

Apply For Third Party Notification By: 11/30/2014

CHECK BOX [] AND RETURN ENTIRE BILL FOR RECEIPT

Bill No. 000949 2014 TOWN & COUNTY TAXES 042200 RECEIVER'S STUB 29.007-2-14 Ashford Town of: Pay By: 01/31/2014 **Bank Code** 0.00 2.055.40 2,055,40 School: West Valley Central 02/28/2014 20.55 2,055.40 2,075.95 Property Address: 5356 Depot St TOTAL TAXES DUE 03/31/2014 41.11 2,055.40 2,096.51 \$2,055.40

Osborne Clayton Osborne Janice 5356 Depot St West Valley, NY 14171



* For Fiscal Year 01/01/2014 to 12/31/2014

* Warrant Date 12/11/2013

Bill No. Sequence No.

000950

Page No.

820 1 of 1

MAKE CHECKS PAYABLE TO:

Patricia R Dashnaw, Tax Coll PO Box 306

West Valley, NY 14171 716-942-6016 ext 8

TO PAY IN PERSON

Ashford Community Center 9377 Route 240 West Valley Jan Tu/Th 8-5 W 5-7 Sat 9-11 Feb Tu 8-2 Th 12-5 Mar Tu 8-2 Th 12-5

Ott-Vedder Geraldine 10512 Edies Rd Springville, NY 14141

SWIS S/B/L ADDRESS & LEGAL DESCRIPTION & CK DIGIT

10.004-1-42 042200 Address: 10512 Edies Rd Town of: Ashford

Griffith Institute School:

NYS Tax & Finance School District Code:

58,900

62.00

95,000

210 - 1 Family Res Roll Sect. 1 Parcel Acreage: 8.54

Account No.

Bank Code

Estimated State Aid:

CNTY 19,991,024

TOWN 144,476

PROPERTY TAXPAYER'S BILL OF RIGHTS

The Total Assessed Value of this property is:

Town Clerk/Tax Collector Office has been moved to the

Front of the building. Please use front door.

The Uniform Percentage of Value used to establish assessments in your municipality was: The assessor estimates the Full Market Value of this property as of July 1, 2012 was:

If you feel your assessment is too high, you have the right to seek a reduction in the future. For further information, please talk to your assessor or go to www.cattco.org/real_property. Please note that the period for filing complaints on the above assessment has passed.

Value Tax Purpose Full Value Estimate Value Exemption Exemption Tax Purpose Full Value Estimate

PROPERTY TAXES			% Change From	Taxable Assessed Value or Units	Rates per \$1000	
Taxing Purpose	<u>T</u>	otal Tax Levy	Prior Year		or per Unit	Tax Amount
County Tax - 2014		1,022,579	5.0	58,900.00	13.406789	789.66
Medicaid		600,078	-2.0	58,900.00	7.867488	463.40
Town Tax - 2014		414,872	36.5	58,900.00	5.419489	319.21
West Valley Fire To	OTAL	167,093	0.0	58,900.00	2.094571	123.37
If 65 or over, and this is your primary residence, you may be						
eligible for a Sr. Citizen exemption. You must apply by 3/1.						
For more information, call your assessor at 716/942-6016						

Property description(s): 73 06 06

PENALTY SCHEDULE	Penaity/Interest	<u>Amount</u>	Total Due
Due By: 01/31/2014	0.00	1,695.64	1,695.64
02/28/2014	16.96	1,695.64	1,712.60
03/31/2014	33.91	1,695.64	1,729.55

TOTAL TAXES DUE

\$1,695.64

Apply For Third Party Notification By: 11/30/2014

CHECK BOX [] AND RETURN ENTIRE BILL FOR RECEIPT

Bill No. 000950 2014 TOWN & COUNTY TAXES 042200 RECEIVER'S STUB 10.004-1-42 Ashford Town of: Pay By: 01/31/2014 **Bank Code** 0.00 1,695,64 1,695.64 School: Griffith Institute 02/28/2014 16.96 1,695.64 1,712.60 Property Address: 10512 Edies Rd TOTAL TAXES DUE 33.91 03/31/2014 1,695.64 1,729.55 \$1,695.64

Ott-Vedder Geraldine 10512 Edies Rd Springville, NY 14141



* For Fiscal Year 01/01/2014 to 12/31/2014

* Warrant Date 12/11/2013

Bill No. Sequence No.

000951 821

Page No. 1 of 1

2.90

MAKE CHECKS PAYABLE TO:

Patricia R Dashnaw, Tax Coll PO Box 306

West Valley, NY 14171

716-942-6016 ext 8

TO PAY IN PERSON

Ashford Community Center 9377 Route 240 West Valley Jan Tu/Th 8-5 W 5-7 Sat 9-11

Feb Tu 8-2 Th 12-5 Mar Tu 8-2 Th 12-5

Ottaviano Camillo Ottaviano Janet 10740 Rte 240 West Valley, NY 14171 SWIS S/B/L ADDRESS & LEGAL DESCRIPTION & CK DIGIT

11.003-2-19 042200

Address: 10740 Nys Rte 240

Town of: Ashford

Griffith Institute School:

NYS Tax & Finance School District Code:

210 - 1 Family Res Roll Sect. 1

49,600

62.00

Parcel Acreage: 0136

Account No.

Bank Code

Estimated State Aid:

CNTY 19,991,024

TOWN 144,476

PROPERTY TAXPAYER'S BILL OF RIGHTS

The Total Assessed Value of this property is:

The Uniform Percentage of Value used to establish assessments in your municipality was:

The assessor estimates the Full Market Value of this property as of July 1, 2012 was:

80,000 If you feel your assessment is too high, you have the right to seek a reduction in the future. For further information, please talk to your assessor or go to www.cattco.org/real_property. Please note that the period for filing complaints

on the above assessment has passed.

Value Tax Purpose Full Value Estimate Value Exemption Exemption Tax Purpose Full Value Estimate

PROPERTY TAXES <u>Taxing Purpose</u>	Total Tax Levy	% Change From <u>Prior Year</u>	Taxable Assessed Value or Units	Rates per \$1000 or per Unit	Tax Amount
County Tax - 2014	1,022,579	5.0	49,600.00	13.406789	664.98
Medicaid	600,078	-2.0	49,600.00	7.867488	390.23
Town Tax - 2014	414,872	36.5	49,600.00	5.419489	268.81
West Valley Fire TOTAL	167,093	0.0	49,600.00	2.094571	103.89
If 65 or over, and this is your prima	ry residence, you may be				
-1: -: 1-1 - f C - C: t:	V2/1				

eligible for a Sr. Citizen exemption. You must apply by 3/1. For more information, call your assessor at 716/942-6016 Town Clerk/Tax Collector Office has been moved to the Front of the building. Please use front door.

Property description(s): 58 06 06

PENALTY SCHEDULE	Penalty/Interest	Amount	Total Due	TO
Due By: 01/31/2014	0.00	1,427.91	1,427.91	TO
02/28/2014	14.28	1,427.91	1,442.19	
03/31/2014	28.56	1.427.91	1.456.47	

TAL TAXES DUE

\$1,427.91

Apply For Third Party Notification By: 11/30/2014

CHECK BOX [] AND RETURN ENTIRE BILL FOR RECEIPT

2014 TOWN & COUNTY TAXES

03/31/2014

RECEIVER'S STUB Pay By: 01/31/2014 0.00 1,427,91 02/28/2014 14.28

28.56

1,427,91 1,427.91 1,442.19 1,427.91 1,456.47

Bill No. 000951 042200 11.003-2-19

Bank Code

TOTAL TAXES DUE

\$1,427.91

Ottaviano Camillo Ottaviano Janet 10740 Rte 240 West Valley, NY 14171

Town of:

School:

Property Address:

Ashford

Griffith Institute

10740 Nys Rte 240



* For Fiscal Year 01/01/2014 to 12/31/2014

* Warrant Date 12/11/2013

Bill No. Sequence No.

9.85

000954

Page No.

822 1 of 1

MAKE CHECKS PAYABLE TO:

Patricia R Dashnaw, Tax Coll PO Box 306

West Valley, NY 14171

716-942-6016 ext 8

TO PAY IN PERSON

Ashford Community Center 9377 Route 240 West Valley Jan Tu/Th 8-5 W 5-7 Sat 9-11

Feb Tu 8-2 Th 12-5 Mar Tu 8-2 Th 12-5

Pangborn Richard Pangborn Jennifer 11375 Bolton Rd Springville, NY 14141

SWIS S/B/L ADDRESS & LEGAL DESCRIPTION & CK DIGIT

11.002-2-5 042200

Address: 11375 Bolton Rd

Town of: Ashford

Griffith Institute School:

NYS Tax & Finance School District Code:

83,900

62.00

135.323

210 - 1 Family Res Roll Sect. 1

Parcel Acreage: Account No.

Bank Code

Estimated State Aid:

CNTY 19,991,024

TOWN 144,476

PROPERTY TAXPAYER'S BILL OF RIGHTS

The Total Assessed Value of this property is:

The Uniform Percentage of Value used to establish assessments in your municipality was:

The assessor estimates the Full Market Value of this property as of July 1, 2012 was:

If you feel your assessment is too high, you have the right to seek a reduction in the future. For further information, please talk to your assessor or go to www.cattco.org/real_property. Please note that the period for filing complaints on the above assessment has passed.

Value Tax Purpose Full Value Estimate Value Exemption Exemption Tax Purpose Full Value Estimate

PROPERTY TAXES <u>Taxing Purpose</u>	Total Tax Levy	% Change From <u>Prior Year</u>	Taxable Assessed Value or Units	Rates per \$1000 or per Unit	Tax Amount
County Tax - 2014	1,022,579	5.0	83,900.00	13.406789	1,124.83
Medicaid	600,078	-2.0	83,900.00	7.867488	660.08
Town Tax - 2014	414,872	36.5	83,900.00	5.419489	454.70
West Valley Fire TOTAL	167,093	0.0	83,900.00	2.094571	175.73
If 65 or over, and this is your primary residence, you may be					
eligible for a Sr. Citizen exemption.	You must apply by 3/1.				

For more information, call your assessor at 716/942-6016 Town Clerk/Tax Collector Office has been moved to the Front of the building. Please use front door.

Property description(s): 40 06 06

PENALTY SCHEDULE	Penaity/Interest	Amount	<u> 1 otal Due</u>	$T \cap T$
Due By: 01/31/2014	0.00	2,415.34	2,415.34	TOTA
02/28/2014	24.15	2,415.34	2,439.49	
03/31/2014	48.31	2,415.34	2,463.65	

AL TAXES DUE

48.31

\$2,415.34

000954

11.002-2-5

\$2,415.34

Apply For Third Party Notification By: 11/30/2014

2,463.65

CHECK BOX [] AND RETURN ENTIRE BILL FOR RECEIPT

Bill No. 2014 TOWN & COUNTY TAXES 042200 RECEIVER'S STUB Ashford Town of: Pay By: 01/31/2014 **Bank Code** 0.00 2,415.34 2,415.34 School: Griffith Institute 02/28/2014 24.15 2,415.34 2,439.49 Property Address: 11375 Bolton Rd TOTAL TAXES DUE

03/31/2014

Pangborn Richard Pangborn Jennifer 11375 Bolton Rd Springville, NY 14141



2,415.34

* For Fiscal Year 01/01/2014 to 12/31/2014

* Warrant Date 12/11/2013

Bill No. Sequence No.

000955 823

Page No. 1 of 1

MAKE CHECKS PAYABLE TO:

Patricia R Dashnaw, Tax Coll PO Box 306

West Valley, NY 14171

716-942-6016 ext 8

TO PAY IN PERSON

Ashford Community Center 9377 Route 240 West Valley Jan Tu/Th 8-5 W 5-7 Sat 9-11 Feb Tu 8-2 Th 12-5

Mar Tu 8-2 Th 12-5

Panus Timothy J 10858 NYS Rte 240 West Valley, NY 14171

SWIS S/B/L ADDRESS & LEGAL DESCRIPTION & CK DIGIT

11.003-2-3.3 042200 Address: Nys Rte 240 Town of: Ashford Griffith Institute School:

NYS Tax & Finance School District Code:

57,300

62.00

92,419

312 - Vac w/imprv Roll Sect. 1

29.90

Parcel Acreage: Account No. 1638

Bank Code

Estimated State Aid:

CNTY 19,991,024

TOWN 144,476

PROPERTY TAXPAYER'S BILL OF RIGHTS

The Total Assessed Value of this property is:

The Uniform Percentage of Value used to establish assessments in your municipality was:

The assessor estimates the Full Market Value of this property as of July 1, 2012 was:

If you feel your assessment is too high, you have the right to seek a reduction in the future. For further information, please talk to your assessor or go to www.cattco.org/real_property. Please note that the period for filing complaints on the above assessment has passed.

Value Tax Purpose Full Value Estimate Value Exemption Exemption Tax Purpose Full Value Estimate

PROPERTY TAXES <u>Taxing Purpose</u>	Total Tax Levy	% Change From <u>Prior Year</u>	Taxable Assessed Value or Units	Rates per \$1000 or per Unit	Tax Amount	
County Tax - 2014	1,022,579	5.0	57,300.00	13.406789	768.21	
Medicaid	600,078	-2.0	57,300.00	7.867488	450.81	
Town Tax - 2014	414,872	36.5	57,300.00	5.419489	310.54	
If 65 or over, and this is your pri	imary residence, you may be					
eligible for a Sr. Citizen exemption. You must apply by 3/1.						
For more information, call your assessor at 716/942-6016						
Town Clerk/Tax Collector Office has been moved to the						

Property description(s): 58-6-6

Front of the building. Please use front door.

PENALTY SCHEDULE	Penaity/Interest	<u>Amount</u>	<u> 1 otai Due</u>
Due By: 01/31/2014	0.00	1,529.56	1,529.56
02/28/2014	15.30	1,529.56	1,544.86
03/31/2014	30.59	1,529.56	1,560.15

TOTAL TAXES DUE

\$1,529.56

Apply For Third Party Notification By: 11/30/2014

CHECK BOX [] AND RETURN ENTIRE BILL FOR RECEIPT

Bill No. 000955 2014 TOWN & COUNTY TAXES 042200 11.003-2-3.3 RECEIVER'S STUB Ashford Town of: Pay By: 01/31/2014 **Bank Code** 0.00 1,529,56 1,529.56 School: Griffith Institute 02/28/2014 15.30 1,529.56 1,544.86 Property Address: TOTAL TAXES DUE Nys Rte 240 03/31/2014 30.59 1,529.56 1,560.15 \$1,529.56

Panus Timothy J 10858 NYS Rte 240 West Valley, NY 14171



* For Fiscal Year 01/01/2014 to 12/31/2014

* Warrant Date 12/11/2013

Bill No. Sequence No.

19.95

000956 824

1 of 1

Page No.

MAKE CHECKS PAYABLE TO:

Patricia R Dashnaw, Tax Coll PO Box 306

West Valley, NY 14171

716-942-6016 ext 8

TO PAY IN PERSON

Ashford Community Center 9377 Route 240 West Valley Jan Tu/Th 8-5 W 5-7 Sat 9-11

Feb Tu 8-2 Th 12-5 Mar Tu 8-2 Th 12-5

Panus Timothy J Kowalski Jill M 10858 Nys Rte 240 West Valley, NY 14171

SWIS S/B/L ADDRESS & LEGAL DESCRIPTION & CK DIGIT

11.003-2-3.4 042200 Address: Nys Rte 240 Town of: Ashford

School: West Valley Central

NYS Tax & Finance School District Code:

322 - Rural vac>10 Roll Sect. 1

Parcel Acreage:

Account No. 1660

Bank Code

Estimated State Aid: 10,500

62.00

16.935

CNTY 19,991,024

TOWN 144,476

PROPERTY TAXPAYER'S BILL OF RIGHTS

The Total Assessed Value of this property is:

The Uniform Percentage of Value used to establish assessments in your municipality was: The assessor estimates the Full Market Value of this property as of July 1, 2012 was:

If you feel your assessment is too high, you have the right to seek a reduction in the future. For further information, please talk to your assessor or go to www.cattco.org/real_property. Please note that the period for filing complaints

on the above assessment has passed.

Value Tax Purpose Full Value Estimate Value Exemption Exemption Tax Purpose Full Value Estimate

PROPERTY TAXES <u>Taxing Purpose</u>	Total Tax Levy	% Change From <u>Prior Year</u>	Taxable Assessed Value or Units	Rates per \$1000 or per Unit	Tax Amount
County Tax - 2014	1,022,579	5.0	10,500.00	13.406789	140.77
Medicaid	600,078	-2.0	10,500.00	7.867488	82.61
Town Tax - 2014	414,872	36.5	10,500.00	5.419489	56.90
West Valley Fire TOTAL	167,093	0.0	10,500.00	2.094571	21.99
If 65 or over, and this is your primar	ry residence, you may be				
1' '11 C C C'.'	37 4 1 1 2/1				

eligible for a Sr. Citizen exemption. You must apply by 3/1. For more information, call your assessor at 716/942-6016 Town Clerk/Tax Collector Office has been moved to the Front of the building. Please use front door.

Property description(s): 58,6,6

PENALTY SCHEDULE	Penalty/Interest	Amount	Total Due	TOTAL TAVECDIE
Due By: 01/31/2014	0.00	302.27	302.27	TOTAL TAXES DUE
02/28/2014	3.02	302.27	305.29	
03/31/2014	6.05	302.27	308.32	

\$302.27

000956

042200 11.003-2-3.4

Apply For Third Party Notification By: 11/30/2014

CHECK BOX [] AND RETURN ENTIRE BILL FOR RECEIPT

Bill No. 2014 TOWN & COUNTY TAXES RECEIVER'S STUB Ashford Town of: Pay By: 01/31/2014 **Bank Code** 0.00 302.27 302.27 School: West Valley Central 02/28/2014 3.02 302.27 Property Address: Nys Rte 240

03/31/2014

Panus Timothy J Kowalski Jill M 10858 Nvs Rte 240 West Valley, NY 14171



302.27

6.05

305.29 TOTAL TAXES DUE 308.32 \$302.27

* For Fiscal Year 01/01/2014 to 12/31/2014

* Warrant Date 12/11/2013

Bill No. Sequence No. Page No.

39.80

000957

825 1 of 1

SWIS S/B/L ADDRESS & LEGAL DESCRIPTION & CK DIGIT

MAKE CHECKS PAYABLE TO:

Patricia R Dashnaw, Tax Coll

PO Box 306

West Valley, NY 14171

716-942-6016 ext 8

TO PAY IN PERSON Ashford Community Center

9377 Route 240 West Valley Jan Tu/Th 8-5 W 5-7 Sat 9-11

Feb Tu 8-2 Th 12-5 Mar Tu 8-2 Th 12-5

Paolini Tara 38 Livingston Pkwy Amherst, NY 14226

11.003-2-3.2 042200

Address: 10766 Nys Rte 240

Town of: Ashford Griffith Institute School:

NYS Tax & Finance School District Code:

240 - Rural res Roll Sect. 1

42,200

62.00

68.065

Parcel Acreage:

Account No. 1205

Estimated State Aid:

Bank Code

CNTY 19,991,024

TOWN 144,476

PROPERTY TAXPAYER'S BILL OF RIGHTS

The Total Assessed Value of this property is:

The Uniform Percentage of Value used to establish assessments in your municipality was:

The assessor estimates the Full Market Value of this property as of July 1, 2012 was:

If you feel your assessment is too high, you have the right to seek a reduction in the future. For further information, please talk to your assessor or go to www.cattco.org/real_property. Please note that the period for filing complaints on the above assessment has passed.

Exemption	<u>Value</u>	Tax Purpose	Full Value Estimate	Exemption	Value	Tax Purpose	Full Value Estimate
------------------	--------------	-------------	---------------------	------------------	-------	-------------	---------------------

PROPERTY TAXES Taxing Purpose	<u>Total Tax Levy</u>	% Change From <u>Prior Year</u>	Taxable Assessed Value or Units	Rates per \$1000 or per Unit	Tax Amount	
County Tax - 2014	1,022,579	5.0	42,200.00	13.406789	565.77	
Medicaid	600,078	-2.0	42,200.00	7.867488	332.01	
Town Tax - 2014	414,872	36.5	42,200.00	5.419489	228.70	
West Valley Fire TOTA	AL 167,093	0.0	42,200.00	2.094571	88.39	
If 65 or over, and this is your	primary residence, you may be					
eligible for a Sr. Citizen exemption. You must apply by 3/1.						
For more information, call your assessor at 716/942-6016						
Town Clerk/Tax Collector Of	fice has been moved to the					

Property description(s): 58 06 06

Front of the building. Please use front door.

PENALTY SCHEDULE	Penalty/Interest	Amount	Total Due	TOTAL TAVECDIE
Due By: 01/31/2014	0.00	1,214.87	1,214.87	TOTAL TAXES DUE
02/28/2014	12.15	1,214.87	1,227.02	
03/31/2014	24.30	1.214.87	1,239.17	

\$1,214.87

Apply For Third Party Notification By: 11/30/2014

CHECK BOX [] AND RETURN ENTIRE BILL FOR RECEIPT

		2014 TOWN & (COUNTY TA	AXES		Bill No.	000957
Town of:	Ashford	RECEIVER'S	S STUB			042200	11.003-2-3.2
School:	Griffith Institute	Pay By: 01/31/2014	0.00	1,214.87	1,214.87	Bank Cod	e
Property Address:	10766 Nys Rte 240	02/28/2014	12.15	1,214.87	1,227.02	TOTAL	TAXES DUE
	·	03/31/2014	24.30	1,214.87	1,239.17		\$1,214.87

Paolini Tara 38 Livingston Pkwy Amherst, NY 14226



* For Fiscal Year 01/01/2014 to 12/31/2014

* Warrant Date 12/11/2013

Bill No. Sequence No.

50.50

000958

Page No.

826 1 of 1

MAKE CHECKS PAYABLE TO:

Patricia R Dashnaw, Tax Coll

PO Box 306

West Valley, NY 14171

716-942-6016 ext 8

TO PAY IN PERSON

Ashford Community Center 9377 Route 240 West Valley Jan Tu/Th 8-5 W 5-7 Sat 9-11

Feb Tu 8-2 Th 12-5 Mar Tu 8-2 Th 12-5

Paolini Tara

38 Livingston Parkway Pkwy

Amherst, NY 14226

SWIS S/B/L ADDRESS & LEGAL DESCRIPTION & CK DIGIT

11.003-2-20.2 042200

Address: 10767 Nys Rte 240

Town of: Ashford

Griffith Institute School:

NYS Tax & Finance School District Code:

240 - Rural res Roll Sect. 1

Parcel Acreage: Account No. 1115

Bank Code

CNTY 19,991,024 **Estimated State Aid:** 129,200

62.00

208.387

TOWN 144,476

PROPERTY TAXPAYER'S BILL OF RIGHTS The Total Assessed Value of this property is:

The Uniform Percentage of Value used to establish assessments in your municipality was: The assessor estimates the Full Market Value of this property as of July 1, 2012 was:

If you feel your assessment is too high, you have the right to seek a reduction in the future. For further information, please talk to your assessor or go to www.cattco.org/real_property. Please note that the period for filing complaints

on the above assessment has passed.

Value Tax Purpose Full Value Estimate Value Exemption Exemption Tax Purpose Full Value Estimate

PROPERTY TAXES		% Change From	Taxable Assessed Value or Units	Rates per \$1000	
Taxing Purpose	Total Tax Levy	Prior Year		or per Unit	Tax Amount
County Tax - 2014	1,022,579	5.0	129,200.00	13.406789	1,732.16
Medicaid	600,078	-2.0	129,200.00	7.867488	1,016.48
Town Tax - 2014	414,872	36.5	129,200.00	5.419489	700.20
West Valley Fire TOTAL	167,093	0.0	129,200.00	2.094571	270.62
If 65 or over, and this is your primar	ry residence, you may be				

eligible for a Sr. Citizen exemption. You must apply by 3/1. For more information, call your assessor at 716/942-6016 Town Clerk/Tax Collector Office has been moved to the Front of the building. Please use front door.

Property description(s): 58/64 06 06

Penalty/Interest	<u>Amount</u>	Total Due
0.00	3,719.46	3,719.46
37.19	3,719.46	3,756.65
74.39	3,719.46	3,793.85
	0.00 37.19	0.00 3,719.46 37.19 3,719.46

TOTAL TAXES DUE

\$3,719.46

Apply For Third Party Notification By: 11/30/2014

CHECK BOX [] AND RETURN ENTIRE BILL FOR RECEIPT

2014 TOWN & COUNTY TAXES RECEIVER'S STUB

Pay By: 01/31/2014 0.00 3.719.46 3,719,46 02/28/2014 37.19 3,719.46 3,756.65 03/31/2014 74.39 3,719.46 3,793.85

Bill No. 000958 042200 11.003-2-20.2

Bank Code

TOTAL TAXES DUE

\$3,719.46

Paolini Tara 38 Livingston Parkway Pkwy Amherst, NY 14226

Town of:

School:

Property Address:

Ashford

Griffith Institute

10767 Nys Rte 240



* For Fiscal Year 01/01/2014 to 12/31/2014

* Warrant Date 12/11/2013

Bill No. Sequence No. Page No.

3.45

000959 827

1 of 1

MAKE CHECKS PAYABLE TO:

Patricia R Dashnaw, Tax Coll

PO Box 306 West Valley, NY 14171

716-942-6016 ext 8

TO PAY IN PERSON

Ashford Community Center 9377 Route 240 West Valley Jan Tu/Th 8-5 W 5-7 Sat 9-11

Feb Tu 8-2 Th 12-5 Mar Tu 8-2 Th 12-5

Papp Joseph 10003 McLaughlin Rd West Valley, NY 14171

SWIS S/B/L ADDRESS & LEGAL DESCRIPTION & CK DIGIT

20.002-2-11.3 042200

Address: 10003 McLaughlin Rd

Town of: Ashford

School: West Valley Central

NYS Tax & Finance School District Code:

64,000

62.00

103,226

210 - 1 Family Res Roll Sect. 1

Parcel Acreage:

Estimated State Aid:

Account No.

Bank Code

CNTY 19,991,024

TOWN 144,476

PROPERTY TAXPAYER'S BILL OF RIGHTS

The Total Assessed Value of this property is:

Town Clerk/Tax Collector Office has been moved to the

Front of the building. Please use front door.

The Uniform Percentage of Value used to establish assessments in your municipality was:

The assessor estimates the Full Market Value of this property as of July 1, 2012 was:

If you feel your assessment is too high, you have the right to seek a reduction in the future. For further information, please talk to your assessor or go to www.cattco.org/real_property. Please note that the period for filing complaints on the above assessment has passed.

Value Tax Purpose Full Value Estimate Value Exemption Exemption Tax Purpose Full Value Estimate

PROPERTY TAXES		% Change From	Taxable Assessed Value or Units	Rates per \$1000		
Taxing Purpose	Total Tax Levy	Prior Year		or per Unit	Tax Amount	
County Tax - 2014	1,022,579	5.0	64,000.00	13.406789	858.03	
Medicaid	600,078	-2.0	64,000.00	7.867488	503.52	
Town Tax - 2014	414,872	36.5	64,000.00	5.419489	346.85	
West Valley Fire TOTAL	167,093	0.0	64,000.00	2.094571	134.05	
If 65 or over, and this is your primary residence, you may be						
eligible for a Sr. Citizen exemp	tion. You must apply by 3/1.					
For more information, call your	assessor at 716/942-6016					

Property description(s): 35 06 06

PENALTY SCHEDULE	Penalty/Interest	<u>Amount</u>	Total Due
Due By: 01/31/2014	0.00	1,842.45	1,842.45
02/28/2014	18.42	1,842.45	1,860.87
03/31/2014	36.85	1,842.45	1,879.30

TOTAL TAXES DUE

\$1,842.45

000959

Apply For Third Party Notification By: 11/30/2014

CHECK BOX [] AND RETURN ENTIRE BILL FOR RECEIPT

2014 TOWN & COUNTY TAXES RECEIVER'S STUB

Pay By: 01/31/2014 0.00 1.842.45 1.842.45 02/28/2014 18.42 1,842.45 1,860.87 03/31/2014 1,842.45 1,879.30 36.85

TOTAL TAXES DUE \$1,842.45

042200 20.002-2-11.3

Bill No.

Bank Code

Papp Joseph 10003 McLaughlin Rd West Valley, NY 14171

Town of:

School:

Property Address:

Ashford

West Valley Central

10003 McLaughlin Rd



* For Fiscal Year 01/01/2014 to 12/31/2014

* Warrant Date 12/11/2013

Bill No. Sequence No.

000960 828

Page No.

1 of 1

MAKE CHECKS PAYABLE TO:

Patricia R Dashnaw, Tax Coll PO Box 306

West Valley, NY 14171

716-942-6016 ext 8

TO PAY IN PERSON

Ashford Community Center 9377 Route 240 West Valley Jan Tu/Th 8-5 W 5-7 Sat 9-11

Feb Tu 8-2 Th 12-5 Mar Tu 8-2 Th 12-5

Papp Joseph

10003 McLaughlin Rd West Valley, NY 14171 SWIS S/B/L ADDRESS & LEGAL DESCRIPTION & CK DIGIT

20.002-2-12.4 042200 Address: Riceville Rd Town of: Ashford

West Valley Central School:

NYS Tax & Finance School District Code:

1.000

62.00

1.613

314 - Rural vac<10 Roll Sect. 1

3.20

Parcel Acreage: Account No. 1662

Bank Code

Estimated State Aid:

CNTY 19,991,024

TOWN 144,476

PROPERTY TAXPAYER'S BILL OF RIGHTS

The Total Assessed Value of this property is:

The Uniform Percentage of Value used to establish assessments in your municipality was: The assessor estimates the Full Market Value of this property as of July 1, 2012 was:

If you feel your assessment is too high, you have the right to seek a reduction in the future. For further information, please talk to your assessor or go to www.cattco.org/real_property. Please note that the period for filing complaints

on the above assessment has passed.

Town Clerk/Tax Collector Office has been moved to the

Front of the building. Please use front door.

Value Tax Purpose Full Value Estimate Value Exemption Exemption Tax Purpose Full Value Estimate

PROPERTY TAXES		% Change From	Taxable Assessed Value or Units	Rates per \$1000		
Taxing Purpose	Total Tax Levy	Prior Year		or per Unit	Tax Amount	
County Tax - 2014	1,022,579	5.0	1,000.00	13.406789	13.41	
Medicaid	600,078	-2.0	1,000.00	7.867488	7.87	
Town Tax - 2014	414,872	36.5	1,000.00	5.419489	5.42	
West Valley Fire TOTAL	167,093	0.0	1,000.00	2.094571	2.09	
If 65 or over, and this is your primary residence, you may be						
eligible for a Sr. Citizen exemption. You must apply by 3/1.						
For more information, call you	r assessor at 716/942-6016					

Property description(s): 35,6,6

PENALTY SCHEDULE	Penalty/Interest	Amount	Total Due	TOTAL TAVECDIE
Due By: 01/31/2014	0.00	28.79	28.79	TOTAL TAXES DUE
02/28/2014	0.29	28.79	29.08	
03/31/2014	0.58	28.79	29.37	

\$28.79

Apply For Third Party Notification By: 11/30/2014

CHECK BOX [] AND RETURN ENTIRE BILL FOR RECEIPT

Bill No. 000960 2014 TOWN & COUNTY TAXES 042200 20.002-2-12.4 RECEIVER'S STUB Ashford Town of: Pay By: 01/31/2014 **Bank Code** 0.00 28.79 28.79 School: West Valley Central 02/28/2014 0.29 28.79 29.08 Property Address: Riceville Rd TOTAL TAXES DUE 03/31/2014 0.58 28.79 29.37 \$28.79

Papp Joseph 10003 McLaughlin Rd West Valley, NY 14171



* For Fiscal Year 01/01/2014 to 12/31/2014

* Warrant Date 12/11/2013

Bill No. Sequence No.

000961 829

Page No.

1 of 1

MAKE CHECKS PAYABLE TO:

Patricia R Dashnaw, Tax Coll PO Box 306

West Valley, NY 14171

716-942-6016 ext 8

TO PAY IN PERSON

Ashford Community Center 9377 Route 240 West Valley Jan Tu/Th 8-5 W 5-7 Sat 9-11 Feb Tu 8-2 Th 12-5

Mar Tu 8-2 Th 12-5

Paradowski Garv Paradowski Letina Sally 10888 Nys Rte 240 West Valley, NY 14171

SWIS S/B/L ADDRESS & LEGAL DESCRIPTION & CK DIGIT

11.003-1-21.8 042200

Address: 10888 Nys Rte 240

Town of: Ashford Griffith Institute

School:

NYS Tax & Finance School District Code:

210 - 1 Family Res Roll Sect. 1

Parcel Acreage: 4.75

Account No.

Bank Code

Estimated State Aid:

55.800

62.00

90,000

CNTY 19,991,024 TOWN 144,476

PROPERTY TAXPAYER'S BILL OF RIGHTS

The Total Assessed Value of this property is:

The Uniform Percentage of Value used to establish assessments in your municipality was:

The assessor estimates the Full Market Value of this property as of July 1, 2012 was:

If you feel your assessment is too high, you have the right to seek a reduction in the future. For further information, please talk to your assessor or go to www.cattco.org/real_property. Please note that the period for filing complaints

on the above assessment has passed.

Value Tax Purpose Full Value Estimate Value Exemption Exemption Tax Purpose Full Value Estimate

PROPERTY TAXES <u>Taxing Purpose</u>	Total Tax Levy	% Change From <u>Prior Year</u>	Taxable Assessed Value or Units	Rates per \$1000 or per Unit	Tax Amount
County Tax - 2014	1,022,579	5.0	55,800.00	13.406789	748.10
Medicaid	600,078	-2.0	55,800.00	7.867488	439.01
Town Tax - 2014	414,872	36.5	55,800.00	5.419489	302.41
West Valley Fire TOTAL	167,093	0.0	55,800.00	2.094571	116.88
If 65 or over, and this is your prima	ry residence, you may be				
-1: -: 1-1 - f C - C: t:	V2/1				

eligible for a Sr. Citizen exemption. You must apply by 3/1. For more information, call your assessor at 716/942-6016 Town Clerk/Tax Collector Office has been moved to the Front of the building. Please use front door.

FF 402.00 Property description(s): 58 06 06

PENALTY SCHEDULE	Penalty/Interest	Amount	Total Due
Due By: 01/31/2014	0.00	1,606.40	1,606.40
02/28/2014	16.06	1,606.40	1,622.46
03/31/2014	32.13	1,606.40	1,638.53

TOTAL TAXES DUE

\$1,606.40

Apply For Third Party Notification By: 11/30/2014

CHECK BOX [] AND RETURN ENTIRE BILL FOR RECEIPT

2014 TOWN & COUNTY TAXES RECEIVER'S STUB

Pay By: 01/31/2014 0.00 1,606,40 1,606.40 02/28/2014 16.06 1,606.40 1,622.46 03/31/2014 32.13 1,606.40 1,638.53

Bank Code

Bill No.

TOTAL TAXES DUE

042200 11.003-1-21.8

\$1,606.40

000961

Paradowski Gary Paradowski Letina Sally 10888 Nvs Rte 240 West Valley, NY 14171

Town of:

School:

Property Address:

Ashford

Griffith Institute

10888 Nys Rte 240



* For Fiscal Year 01/01/2014 to 12/31/2014

* Warrant Date 12/11/2013

Bill No. Sequence No.

000963

Page No.

830 1 of 1

MAKE CHECKS PAYABLE TO:

Patricia R Dashnaw, Tax Coll PO Box 306

West Valley, NY 14171

716-942-6016 ext 8

TO PAY IN PERSON

Ashford Community Center 9377 Route 240 West Valley Jan Tu/Th 8-5 W 5-7 Sat 9-11

Feb Tu 8-2 Th 12-5 Mar Tu 8-2 Th 12-5

Parker Lois A Tr 305 Dundee Rd

Ft Meyers Beach, FL 33931

SWIS S/B/L ADDRESS & LEGAL DESCRIPTION & CK DIGIT

20.004-1-38 042200

Address: 5298 Felton Hill Rd

Town of: Ashford

West Valley Central School:

NYS Tax & Finance School District Code:

34,400

62.00

55,484

270 - Mfg housing Roll Sect. 1 Parcel Acreage: 9.47

Account No.

Bank Code

Estimated State Aid:

CNTY 19,991,024

TOWN 144,476

PROPERTY TAXPAYER'S BILL OF RIGHTS

The Total Assessed Value of this property is:

The Uniform Percentage of Value used to establish assessments in your municipality was:

The assessor estimates the Full Market Value of this property as of July 1, 2012 was:

If you feel your assessment is too high, you have the right to seek a reduction in the future. For further information, please talk to your assessor or go to www.cattco.org/real_property. Please note that the period for filing complaints on the above assessment has passed.

Town Clerk/Tax Collector Office has been moved to the

Front of the building. Please use front door.

Exemption	Value	Tax Purpose	Full Value Estimate	Exemption	Value	Tax Purpose	Full Value Estimate
Exchiption	v aruc	Tux Turpose	I dii value Estillate	Excliption	v aruc	Tax Turpose	Tull value Estillate

PROPERTY TAXES	<u>s</u>		% Change From	Taxable Assessed Value or Units	Rates per \$1000	
Taxing Purpose		Total Tax Levy	Prior Year		or per Unit	Tax Amount
County Tax - 2014		1,022,579	5.0	34,400.00	13.406789	461.19
Medicaid		600,078	-2.0	34,400.00	7.867488	270.64
Town Tax - 2014		414,872	36.5	34,400.00	5.419489	186.43
West Valley Fire	TOTAL	167,093	0.0	34,400.00	2.094571	72.05
If 65 or over, and this is your primary residence, you may be						
eligible for a Sr. Citiz	en exemption	n. You must apply by 3/1.				
For more information	, call your as:	sessor at 716/942-6016				

Property description(s): 15 05 06

PENALTY SCHEDULE	Penaity/Interest	<u>Amount</u>	Total Due
Due By: 01/31/2014	0.00	990.31	990.31
02/28/2014	9.90	990.31	1,000.21
03/31/2014	19.81	990.31	1,010.12

TOTAL TAXES DUE

\$990.31

Apply For Third Party Notification By: 11/30/2014

CHECK BOX [] AND RETURN ENTIRE BILL FOR RECEIPT

2014 TOWN & COUNTY TAXES RECEIVER'S STUB

Pay By: 01/31/2014 0.00 990.31 990.31 02/28/2014 9.90 990.31 03/31/2014 19.81 990.31

1,000.21 1,010.12 042200 20.004-1-38

Bank Code

Bill No.

TOTAL TAXES DUE

\$990.31

000963

Parker Lois A Tr 305 Dundee Rd Ft Meyers Beach, FL 33931

Town of:

School:

Property Address:

Ashford

West Valley Central

5298 Felton Hill Rd



* For Fiscal Year 01/01/2014 to 12/31/2014

* Warrant Date 12/11/2013

Bill No. Sequence No.

000964 831

Page No. 1 of 1

MAKE CHECKS PAYABLE TO:

Patricia R Dashnaw, Tax Coll PO Box 306

West Valley, NY 14171

716-942-6016 ext 8

TO PAY IN PERSON

Ashford Community Center 9377 Route 240 West Valley Jan Tu/Th 8-5 W 5-7 Sat 9-11

Feb Tu 8-2 Th 12-5

Mar Tu 8-2 Th 12-5

Patti Joseph J Patti Susan L 77 Yacht Club Dr Machias, NY 14104 SWIS S/B/L ADDRESS & LEGAL DESCRIPTION & CK DIGIT

20.004-1-13.2 042200 Address: Felton Hill Rd

Town of: Ashford

West Valley Central School:

NYS Tax & Finance School District Code:

322 - Rural vac>10 Roll Sect. 1

Parcel Acreage:

Account No. 1266

Bank Code

CNTY 19,991,024 **Estimated State Aid:**

TOWN 144,476

PROPERTY TAXPAYER'S BILL OF RIGHTS

The Total Assessed Value of this property is:

The Uniform Percentage of Value used to establish assessments in your municipality was:

The assessor estimates the Full Market Value of this property as of July 1, 2012 was:

If you feel your assessment is too high, you have the right to seek a reduction in the future. For further information,

on the above assessment has passed.

For more information, call your assessor at 716/942-6016 Town Clerk/Tax Collector Office has been moved to the

Front of the building. Please use front door.

23,900

38.548

62.00

31.26

please talk to your assessor or go to www.cattco.org/real_property. Please note that the period for filing complaints

Value Tax Purpose Full Value Estimate Value Exemption Exemption Tax Purpose Full Value Estimate

PROPERTY TAXES Taxing Purpose	<u>S</u>	Total Tax Levy	% Change From <u>Prior Year</u>	Taxable Assessed Value or Units	Rates per \$1000 or per Unit	Tax Amount
County Tax - 2014		1,022,579	5.0	23,900.00	13.406789	320.42
Medicaid		600,078	-2.0	23,900.00	7.867488	188.03
Town Tax - 2014		414,872	36.5	23,900.00	5.419489	129.53
West Valley Fire	TOTAL	167,093	0.0	23,900.00	2.094571	50.06
If 65 or over, and this is your primary residence, you may be eligible for a Sr. Citizen exemption. You must apply by 3/1.						

Property description(s): 07 05 06

PENALTY SCHEDULE	Penalty/Interest	Amount	Total Due	TOTAL TAVECDUE
Due By: 01/31/2014	0.00	688.04	688.04	TOTAL TAXES DUE
02/28/2014	6.88	688.04	694.92	
03/31/2014	13.76	688.04	701.80	

\$688.04

Apply For Third Party Notification By: 11/30/2014

CHECK BOX [] AND RETURN ENTIRE BILL FOR RECEIPT

Bill No. 000964 2014 TOWN & COUNTY TAXES 042200 20.004-1-13.2 RECEIVER'S STUB Ashford Town of: Pay By: 01/31/2014 **Bank Code** 0.00 688.04 688.04 West Valley Central School: 02/28/2014 6.88 688.04 694.92 Property Address: Felton Hill Rd TOTAL TAXES DUE 03/31/2014 13.76 688.04 701.80 \$688.04

Patti Joseph J Patti Susan L 77 Yacht Club Dr Machias, NY 14104



* For Fiscal Year 01/01/2014 to 12/31/2014

* Warrant Date 12/11/2013

Bill No. Sequence No.

000965

Page No. 1 of 1

832

TO PAY IN PERSON

MAKE CHECKS PAYABLE TO:

Patricia R Dashnaw, Tax Coll PO Box 306

West Valley, NY 14171

716-942-6016 ext 8

Ashford Community Center 9377 Route 240 West Valley Jan Tu/Th 8-5 W 5-7 Sat 9-11

Feb Tu 8-2 Th 12-5 Mar Tu 8-2 Th 12-5

Patti Joseph J 77 Yacht Club Dr Machias, NY 14101 SWIS S/B/L ADDRESS & LEGAL DESCRIPTION & CK DIGIT

29.011-2-48 042200

Address: 9354 Nys Rte 240

Town of: Ashford

School: West Valley Central

NYS Tax & Finance School District Code:

482 - Det row bldg Roll Sect. 1 **Parcel Dimensions:** 64.00 X 300.00

Account No.

Bank Code

CNTY 19,991,024 **Estimated State Aid:** 55,600

62.00

89,677

TOWN 144,476

PROPERTY TAXPAYER'S BILL OF RIGHTS

The Total Assessed Value of this property is:

The Uniform Percentage of Value used to establish assessments in your municipality was:

The assessor estimates the Full Market Value of this property as of July 1, 2012 was:

If you feel your assessment is too high, you have the right to seek a reduction in the future. For further information, please talk to your assessor or go to www.cattco.org/real_property. Please note that the period for filing complaints

on the above assessment has passed.

Value Tax Purpose Full Value Estimate Value Exemption Exemption Tax Purpose Full Value Estimate

PROPERTY TAXES Taxing Purpose	Total Tax Levy	% Change From <u>Prior Year</u>	Taxable Assessed Value or Units	Rates per \$1000 or per Unit	Tax Amount
County Tax - 2014	1,022,579	5.0	55,600.00	13.406789	745.42
Medicaid	600,078	-2.0	55,600.00	7.867488	437.43
Town Tax - 2014	414,872	36.5	55,600.00	5.419489	301.32
West Valley Fire TOTAL	167,093	0.0	55,600.00	2.094571	116.46
West Valley Light TOTAL	9,239	0.0	55,600.00	.743235	41.32
If 65 or over, and this is your pr	imary residence, you may be				

eligible for a Sr. Citizen exemption. You must apply by 3/1. For more information, call your assessor at 716/942-6016 Town Clerk/Tax Collector Office has been moved to the Front of the building. Please use front door.

Property description(s): 14 05 06

PENALTY SCHEDULE	Penaity/Interest	<u>Amount</u>	Total Due	,
Due By: 01/31/2014	0.00	1,641.95	1,641.95	
02/28/2014	16.42	1,641.95	1,658.37	
03/31/2014	32.84	1,641.95	1,674.79	

TOTAL TAXES DUE

\$1,641.95

000965

\$1,641.95

29.011-2-48

TOTAL TAXES DUE

Bill No.

042200

Bank Code

Apply For Third Party Notification By: 11/30/2014

West Valley Central

9354 Nys Rte 240

CHECK BOX [] AND RETURN ENTIRE BILL FOR RECEIPT

2014 TOWN & COUNTY TAXES RECEIVER'S STUB Ashford

Pay By: 01/31/2014 0.00 1.641.95 1.641.95 02/28/2014 16.42 1,641.95 1,658.37 03/31/2014 32.84 1.641.95 1,674.79

Patti Joseph J 77 Yacht Club Dr Machias, NY 14101

Town of:

School:

Property Address:

* For Fiscal Year 01/01/2014 to 12/31/2014

* Warrant Date 12/11/2013

Bill No. Sequence No.

26.70

000966 833

Page No.

1 of 1

MAKE CHECKS PAYABLE TO:

Patricia R Dashnaw, Tax Coll PO Box 306

West Valley, NY 14171 716-942-6016 ext 8

TO PAY IN PERSON

Mar Tu 8-2 Th 12-5

Ashford Community Center 9377 Route 240 West Valley Jan Tu/Th 8-5 W 5-7 Sat 9-11 Feb Tu 8-2 Th 12-5

Pawlik Stephen R Pawlik Louise

1537 Old Spring House Ln Dunwoody, GA 30338

SWIS S/B/L ADDRESS & LEGAL DESCRIPTION & CK DIGIT

10.003-2-1 042200 Address: Henrietta Rd Town of: Ashford

Griffith Institute School:

NYS Tax & Finance School District Code:

29,200

62.00

47.097

260 - Seasonal res Roll Sect. 1

Parcel Acreage: Account No.

Bank Code

Estimated State Aid:

CNTY 19,991,024

TOWN 144,476

PROPERTY TAXPAYER'S BILL OF RIGHTS

The Total Assessed Value of this property is:

The Uniform Percentage of Value used to establish assessments in your municipality was: The assessor estimates the Full Market Value of this property as of July 1, 2012 was:

If you feel your assessment is too high, you have the right to seek a reduction in the future. For further information, please talk to your assessor or go to www.cattco.org/real_property. Please note that the period for filing complaints

on the above assessment has passed.

For more information, call your assessor at 716/942-6016 Town Clerk/Tax Collector Office has been moved to the

Value Tax Purpose Full Value Estimate Value Exemption Exemption Tax Purpose Full Value Estimate

PROPERTY TAXES <u>Taxing Purpose</u>	Total Tax Levy	% Change From <u>Prior Year</u>	Taxable Assessed Value or Units	Rates per \$1000 or per Unit	Tax Amount
County Tax - 2014	1,022,579	5.0	29,200.00	13.406789	391.48
Medicaid	600,078	-2.0	29,200.00	7.867488	229.73
Town Tax - 2014	414,872	36.5	29,200.00	5.419489	158.25
West Valley Fire TOTAL	167,093	0.0	29,200.00	2.094571	61.16
If 65 or over, and this is your primary residence, you may be					
eligible for a Sr. Citizen exempt	tion. You must apply by 3/1.				

Property description(s): 43 06 07

Front of the building. Please use front door.

PENALTY SCHEDULE	Penaity/Interest	<u>Amount</u>	Total Due
Due By: 01/31/2014	0.00	840.62	840.62
02/28/2014	8.41	840.62	849.03
03/31/2014	16.81	840.62	857.43

TOTAL TAXES DUE

\$840.62

Apply For Third Party Notification By: 11/30/2014

CHECK BOX [] AND RETURN ENTIRE BILL FOR RECEIPT

Bill No. 000966 2014 TOWN & COUNTY TAXES RECEIVER'S STUB 042200 10.003-2-1 Ashford Town of: Pay By: 01/31/2014 **Bank Code** 0.00 840.62 840.62 School: Griffith Institute 02/28/2014 8.41 840.62 849.03 Henrietta Rd Property Address: TOTAL TAXES DUE 840.62 03/31/2014 857.43 16.81 \$840.62

Pawlik Stephen R Pawlik Louise 1537 Old Spring House Ln Dunwoody, GA 30338



* For Fiscal Year 01/01/2014 to 12/31/2014

* Warrant Date 12/11/2013

Bill No. Sequence No.

000967 834

Page No.

1 of 1

MAKE CHECKS PAYABLE TO:

Patricia R Dashnaw, Tax Coll PO Box 306

West Valley, NY 14171

716-942-6016 ext 8

TO PAY IN PERSON

Ashford Community Center 9377 Route 240 West Valley Jan Tu/Th 8-5 W 5-7 Sat 9-11

Feb Tu 8-2 Th 12-5 Mar Tu 8-2 Th 12-5

Pawlowski Leonard Pawlowski Kay M PO Box 2

West Valley, NY 14171

SWIS S/B/L ADDRESS & LEGAL DESCRIPTION & CK DIGIT

042200 29.011-1-3.2

Address: 9365 Nys Rte 240

Town of: Ashford

School: West Valley Central

NYS Tax & Finance School District Code:

65,300

62.00

105.323

210 - 1 Family Res Roll Sect. 1 **Parcel Dimensions:**

Account No.

88.42 X 210.00

Bank Code

Estimated State Aid:

CNTY 19,991,024

TOWN 144,476

PROPERTY TAXPAYER'S BILL OF RIGHTS

The Total Assessed Value of this property is:

The Uniform Percentage of Value used to establish assessments in your municipality was:

The assessor estimates the Full Market Value of this property as of July 1, 2012 was:

If you feel your assessment is too high, you have the right to seek a reduction in the future. For further information, please talk to your assessor or go to www.cattco.org/real_property. Please note that the period for filing complaints

on the above assessment has passed.

Value Tax Purpose Full Value Estimate Value Exemption Exemption Tax Purpose Full Value Estimate

PROPERTY TAXE Taxing Purpose	<u>s</u>	Total Tax Levy	% Change From Prior Year	Taxable Assessed Value or Units	Rates per \$1000	Tor Amount
Taxing rurpose		10tal Tax Levy	rrior rear		<u>or per Unit</u>	Tax Amount
County Tax - 2014		1,022,579	5.0	65,300.00	13.406789	875.46
Medicaid		600,078	-2.0	65,300.00	7.867488	513.75
Town Tax - 2014		414,872	36.5	65,300.00	5.419489	353.89
West Valley Fire	TOTAL	167,093	0.0	65,300.00	2.094571	136.78
West Valley Light	TOTAL	9,239	0.0	65,300.00	.743235	48.53
If 65 or over, and this	s is your prima	ry residence, you may be				
eligible for a Sr. Citiz	zen exemption.	You must apply by 3/1.				

For more information, call your assessor at 716/942-6016 Town Clerk/Tax Collector Office has been moved to the Front of the building. Please use front door.

Property description(s): 22 05 06

PENALTY SCHEDULE	Penalty/Interest	Amount	Total Due	TOTAL TAVECDUE
Due By: 01/31/2014	0.00	1,928.41	1,928.41	TOTAL TAXES DUE
02/28/2014	19.28	1,928.41	1,947.69	
03/31/2014	38.57	1,928.41	1,966.98	

\$1,928.41

000967

\$1,928.41

042200 29.011-1-3.2

TOTAL TAXES DUE

Bill No.

Bank Code

Apply For Third Party Notification By: 11/30/2014

West Valley Central

9365 Nys Rte 240

CHECK BOX [] AND RETURN ENTIRE BILL FOR RECEIPT

2014 TOWN & COUNTY TAXES RECEIVER'S STUB Ashford

Pay By: 01/31/2014 0.00 1,928,41 1.928.41 02/28/2014 19.28 1,928.41 1,947.69 03/31/2014 38.57 1,928.41 1,966.98

Pawlowski Leonard Pawlowski Kay M PO Box 2 West Valley, NY 14171

Town of:

School:

Property Address:



* For Fiscal Year 01/01/2014 to 12/31/2014

* Warrant Date 12/11/2013

Bill No. Sequence No.

9.55

000968 835

Page No.

1 of 1

MAKE CHECKS PAYABLE TO:

Patricia R Dashnaw, Tax Coll PO Box 306

716-942-6016 ext 8

West Valley, NY 14171

TO PAY IN PERSON

Ashford Community Center 9377 Route 240 West Valley Jan Tu/Th 8-5 W 5-7 Sat 9-11 Feb Tu 8-2 Th 12-5 Mar Tu 8-2 Th 12-5

Pavne Max 136 Siegfried Dr Williamsville, NY 14221

SWIS S/B/L ADDRESS & LEGAL DESCRIPTION & CK DIGIT

19.004-2-4.1 042200 Address: Rock Springs Rd

Town of: Ashford

School: West Valley Central

NYS Tax & Finance School District Code:

13,700

62.00

22,097

314 - Rural vac<10 Roll Sect. 1

Parcel Acreage:

Account No.

Bank Code

Estimated State Aid:

CNTY 19,991,024

TOWN 144,476

PROPERTY TAXPAYER'S BILL OF RIGHTS

The Total Assessed Value of this property is:

Town Clerk/Tax Collector Office has been moved to the

Front of the building. Please use front door.

The Uniform Percentage of Value used to establish assessments in your municipality was: The assessor estimates the Full Market Value of this property as of July 1, 2012 was:

If you feel your assessment is too high, you have the right to seek a reduction in the future. For further information, please talk to your assessor or go to www.cattco.org/real_property. Please note that the period for filing complaints on the above assessment has passed.

Value Tax Purpose Full Value Estimate Value Exemption Exemption Tax Purpose Full Value Estimate

PROPERTY TAXES Taxing Purpose	<u> </u>	<u>Total Tax Levy</u>	% Change From <u>Prior Year</u>	Taxable Assessed Value or Units	Rates per \$1000 or per Unit	Tax Amount
County Tax - 2014		1,022,579	5.0	13,700.00	13.406789	183.67
Medicaid		600,078	-2.0	13,700.00	7.867488	107.78
Town Tax - 2014		414,872	36.5	13,700.00	5.419489	74.25
West Valley Fire	TOTAL	167,093	0.0	13,700.00	2.094571	28.70
If 65 or over, and this is your primary residence, you may be						
eligible for a Sr. Citizen exemption. You must apply by 3/1.						
For more information, call your assessor at 716/942-6016						

Property description(s): 48 05 06

PENALTY SCHEDULE	Penalty/Interest	<u>Amount</u>	Total Due
Due By: 01/31/2014	0.00	394.40	394.40
02/28/2014	3.94	394.40	398.34
03/31/2014	7.89	394.40	402.29

TOTAL TAXES DUE

\$394.40

Apply For Third Party Notification By: 11/30/2014

CHECK BOX [] AND RETURN ENTIRE BILL FOR RECEIPT

Bill No. 000968 2014 TOWN & COUNTY TAXES 042200 19.004-2-4.1 RECEIVER'S STUB Ashford Town of: Pay By: 01/31/2014 **Bank Code** 0.00 394.40 394.40 School: West Valley Central 02/28/2014 3.94 394.40 398.34 Property Address: Rock Springs Rd TOTAL TAXES DUE 03/31/2014 7.89 394.40 402.29 \$394.40

Payne Max 136 Siegfried Dr Williamsville, NY 14221



* For Fiscal Year 01/01/2014 to 12/31/2014

* Warrant Date 12/11/2013

Bill No. Sequence No.

000969

Page No.

836 1 of 1

MAKE CHECKS PAYABLE TO:

Patricia R Dashnaw, Tax Coll PO Box 306

West Valley, NY 14171

716-942-6016 ext 8

TO PAY IN PERSON Ashford Community Center 9377 Route 240 West Valley Jan Tu/Th 8-5 W 5-7 Sat 9-11 Feb Tu 8-2 Th 12-5

Mar Tu 8-2 Th 12-5

Perez Salomon S Perez Krystina 555 Barton St Stoney Creek Ontario Canada L8E551, Canada L8E551

SWIS S/B/L ADDRESS & LEGAL DESCRIPTION & CK DIGIT

28.004-2-8 042200 Address: 8959 Us Rte 219

Town of: Ashford

West Valley Central School:

NYS Tax & Finance School District Code:

260 - Seasonal res Roll Sect. 1

Parcel Acreage: 23.46

Account No.

Bank Code

CNTY 19,991,024 **Estimated State Aid:** 65,000

62.00

104.839

TOWN 144,476

PROPERTY TAXPAYER'S BILL OF RIGHTS

The Total Assessed Value of this property is:

Town Clerk/Tax Collector Office has been moved to the

Front of the building. Please use front door.

The Uniform Percentage of Value used to establish assessments in your municipality was:

The assessor estimates the Full Market Value of this property as of July 1, 2012 was:

If you feel your assessment is too high, you have the right to seek a reduction in the future. For further information, please talk to your assessor or go to www.cattco.org/real_property. Please note that the period for filing complaints on the above assessment has passed.

Value Tax Purpose Full Value Estimate Value Exemption Exemption Tax Purpose Full Value Estimate

PROPERTY TAXES		% Change From	Taxable Assessed Value or Units	Rates per \$1000		
Taxing Purpose	Total Tax Levy	Prior Year		or per Unit	Tax Amount	
County Tax - 2014	1,022,579	5.0	65,000.00	13.406789	871.44	
Medicaid	600,078	-2.0	65,000.00	7.867488	511.39	
Town Tax - 2014	414,872	36.5	65,000.00	5.419489	352.27	
West Valley Fire TOTAL	167,093	0.0	65,000.00	2.094571	136.15	
If 65 or over, and this is your primary residence, you may be						
eligible for a Sr. Citizen exemption. You must apply by 3/1.						
For more information, call your assessor at 716/942-6016						

Property description(s): 52 05 06

PENALTY SCHEDULE	renaity/interest	Amount	1 otai Due
Due By: 01/31/2014	0.00	1,871.25	1,871.25
02/28/2014	18.71	1,871.25	1,889.96
03/31/2014	37.43	1,871.25	1,908.68

TOTAL TAXES DUE

\$1,871.25

Apply For Third Party Notification By: 11/30/2014

CHECK BOX [] AND RETURN ENTIRE BILL FOR RECEIPT

Bill No. 000969 2014 TOWN & COUNTY TAXES 042200 RECEIVER'S STUB 28.004-2-8 Ashford Town of: Pay By: 01/31/2014 **Bank Code** 0.00 1.871.25 1.871.25 School: West Valley Central 02/28/2014 18.71 1,871.25 1,889.96 Property Address: 8959 Us Rte 219 TOTAL TAXES DUE 03/31/2014 37.43 1,871.25 1,908.68 \$1,871.25

Perez Salomon S Perez Krystina 555 Barton St Stoney Creek Ontario Canada L8E551, Canada L8E551



* For Fiscal Year 01/01/2014 to 12/31/2014

* Warrant Date 12/11/2013

Bill No. Sequence No.

000971

Page No.

837 1 of 1

MAKE CHECKS PAYABLE TO:

Patricia R Dashnaw, Tax Coll PO Box 306

West Valley, NY 14171

716-942-6016 ext 8

TO PAY IN PERSON

Ashford Community Center 9377 Route 240 West Valley Jan Tu/Th 8-5 W 5-7 Sat 9-11

Feb Tu 8-2 Th 12-5 Mar Tu 8-2 Th 12-5

Perkins Diane K 5317 Depot St

West Valley, NY 14171

SWIS S/B/L ADDRESS & LEGAL DESCRIPTION & CK DIGIT

29.011-2-14 042200 Address: 5317 Depot St Town of: Ashford

School: West Valley Central

NYS Tax & Finance School District Code:

40,200

62.00

64.839

210 - 1 Family Res Roll Sect. 1 **Parcel Dimensions:** 110.00 X 395.00

Account No.

Bank Code

Estimated State Aid:

CNTY 19,991,024

TOWN 144,476

PROPERTY TAXPAYER'S BILL OF RIGHTS

The Total Assessed Value of this property is:

The Uniform Percentage of Value used to establish assessments in your municipality was: The assessor estimates the Full Market Value of this property as of July 1, 2012 was:

If you feel your assessment is too high, you have the right to seek a reduction in the future. For further information, please talk to your assessor or go to www.cattco.org/real_property. Please note that the period for filing complaints

on the above assessment has passed.

Value Tax Purpose Full Value Estimate Value Exemption Exemption Tax Purpose Full Value Estimate

PROPERTY TAXE Taxing Purpose	<u>S</u>	Total Tax Levy	% Change From <u>Prior Year</u>	Taxable Assessed Value or Units	Rates per \$1000 or per Unit	Tax Amount
County Tax - 2014		1,022,579	5.0	40,200.00	13.406789	538.95
Medicaid		600,078	-2.0	40,200.00	7.867488	316.27
Town Tax - 2014		414,872	36.5	40,200.00	5.419489	217.86
School Relevy						122.58
West Valley Fire	TOTAL	167,093	0.0	40,200.00	2.094571	84.20
West Valley Light	TOTAL	9,239	0.0	40,200.00	.743235	29.88
If 65 or over, and thi	s is your prima	ry residence, you may be				

eligible for a Sr. Citizen exemption. You must apply by 3/1. For more information, call your assessor at 716/942-6016 Town Clerk/Tax Collector Office has been moved to the Front of the building. Please use front door.

Property description(s): 14 05 06

PENALTY SCHEDULE	Penalty/Interest	Amount	Total Due	TOTAL TAVES DUE
Due By: 01/31/2014	0.00	1,309.74	1,309.74	TOTAL TAXES DUE
02/28/2014	13.10	1,309.74	1,322.84	
03/31/2014	26.19	1,309.74	1,335.93	

\$1,309.74

Apply For Third Party Notification By: 11/30/2014

CHECK BOX [] AND RETURN ENTIRE BILL FOR RECEIPT

Bill No. 000971 2014 TOWN & COUNTY TAXES 042200 29.011-2-14 RECEIVER'S STUB Ashford Town of: Pay By: 01/31/2014 **Bank Code** 0.00 1,309,74 1,309,74 School: West Valley Central 02/28/2014 13.10 1,309.74 1,322.84 Property Address: 5317 Depot St TOTAL TAXES DUE 03/31/2014 26.19 1,309.74 1,335.93 \$1,309.74

Perkins Diane K 5317 Depot St West Valley, NY 14171



* For Fiscal Year 01/01/2014 to 12/31/2014

* Warrant Date 12/11/2013

Bill No. Sequence No.

39.80

000972 838

1 of 1

Page No.

MAKE CHECKS PAYABLE TO:

Patricia R Dashnaw, Tax Coll PO Box 306

West Valley, NY 14171

716-942-6016 ext 8

TO PAY IN PERSON

Ashford Community Center 9377 Route 240 West Valley Jan Tu/Th 8-5 W 5-7 Sat 9-11 Feb Tu 8-2 Th 12-5

Mar Tu 8-2 Th 12-5

Perkins Donald J 5679 Thornwood Dr West Valley, NY 14171

SWIS S/B/L ADDRESS & LEGAL DESCRIPTION & CK DIGIT

042200 20.003-1-9.5 Address: Thornwood Dr

Town of: Ashford

West Valley Central School:

NYS Tax & Finance School District Code:

27,700

Roll Sect. 1 322 - Rural vac>10

Parcel Acreage: Account No. 1515

Estimated State Aid:

Bank Code

CNTY 19,991,024 TOWN 144,476

PROPERTY TAXPAYER'S BILL OF RIGHTS

The Total Assessed Value of this property is:

The Uniform Percentage of Value used to establish assessments in your municipality was:

62.00 The assessor estimates the Full Market Value of this property as of July 1, 2012 was: 44,677

If you feel your assessment is too high, you have the right to seek a reduction in the future. For further information, please talk to your assessor or go to www.cattco.org/real_property. Please note that the period for filing complaints on the above assessment has passed.

Exemption	<u>Value</u> <u>Tax Purpose</u> <u>Full Value Estimate</u>	Exemption Value	<u>Tax Purpose</u> <u>Full Value Estimate</u>
Ag Dist	17,561 CO/TOWN/SCH 28,324		

PROPERTY TAXES Taxing Purpose	Total Tax Levy	% Change From Prior Year	Taxable Assessed Value or Units	Rates per \$1000 or per Unit	Tax Amount	
County Tax - 2014	1,022,579	5.0	10.139.00	13.406789	135.93	
Medicaid	600,078	-2.0	10,139.00	7.867488	79.77	
Town Tax - 2014	414,872	36.5	10,139.00	5.419489	54.95	
West Valley Fire TOTAL	167,093	0.0	27,700.00	2.094571	58.02	
If 65 or over, and this is your primary residence, you may be						
eligible for a Sr. Citizen exempt						
For more information, call your	assessor at 716/942-6016					

MAY BE SUBJECT TO PAYMENT UNDER AG DIST LAW UNTIL 2017

Town Clerk/Tax Collector Office has been moved to the

Front of the building. Please use front door.

Property description(s): 31,32,5,6

PENALTY SCHEDULE	Penalty/Interest	Amount	Total Due	TOTAL TAXECDIE	\$220 <i>(</i> 7
Due By: 01/31/2014	0.00	328.67	328.67	TOTAL TAXES DUE	\$328.67
02/28/2014	3.29	328.67	331.96		
03/31/2014	6.57	328.67	335.24		

Apply For Third Party Notification By: 11/30/2014

CHECK BOX [] AND RETURN ENTIRE BILL FOR RECEIPT

			4 TOWN & C RECEIVER'S	COUNTY TAX STUR	KES		Bill No. 042200	000972 20.003-1-9.5
Town of: School:	Ashford West Valley Central	Pay By: 0	1/31/2014	0.00	328.67	328.67	Bank Code	
Property Address:	Thornwood Dr	**	2/28/2014 3/31/2014	3.29 6.57	328.67 328.67	331.96 335.24	TOTAL	FAXES DUE \$328.67

Perkins Donald J 5679 Thornwood Dr West Valley, NY 14171



* For Fiscal Year 01/01/2014 to 12/31/2014

* Warrant Date 12/11/2013

Bill No. Sequence No.

1.95

000974 839

Page No.

1 of 1

MAKE CHECKS PAYABLE TO:

Patricia R Dashnaw, Tax Coll PO Box 306

West Valley, NY 14171

716-942-6016 ext 8

TO PAY IN PERSON

Ashford Community Center 9377 Route 240 West Valley Jan Tu/Th 8-5 W 5-7 Sat 9-11

Feb Tu 8-2 Th 12-5 Mar Tu 8-2 Th 12-5

Perkins Richard 11045 Rte 240

West Valley, NY 14171

SWIS S/B/L ADDRESS & LEGAL DESCRIPTION & CK DIGIT

042200 20.004-1-9

Address: 9822 Burns Hill Rd

Town of: Ashford

West Valley Central School:

NYS Tax & Finance School District Code:

210 - 1 Family Res Roll Sect. 1

Parcel Acreage: Account No.

Bank Code

CNTY 19,991,024 **Estimated State Aid:** 67,600

62.00

109.032

TOWN 144,476

PROPERTY TAXPAYER'S BILL OF RIGHTS

The Total Assessed Value of this property is:

The Uniform Percentage of Value used to establish assessments in your municipality was:

The assessor estimates the Full Market Value of this property as of July 1, 2012 was:

If you feel your assessment is too high, you have the right to seek a reduction in the future. For further information, please talk to your assessor or go to www.cattco.org/real_property. Please note that the period for filing complaints

on the above assessment has passed.

Front of the building. Please use front door.

Value Tax Purpose Full Value Estimate Value Exemption Exemption Tax Purpose Full Value Estimate

PROPERTY TAXES Taxing Purpose	Total Tax Levy	% Change From <u>Prior Year</u>	Taxable Assessed Value or Units	Rates per \$1000 or per Unit	Tax Amount
County Tax - 2014	1,022,579	5.0	67,600.00	13.406789	906.30
Medicaid	600,078	-2.0	67,600.00	7.867488	531.84
Town Tax - 2014	414,872	36.5	67,600.00	5.419489	366.36
School Relevy					2,076.82
West Valley Fire TOTAL	167,093	0.0	67,600.00	2.094571	141.59
If 65 or over, and this is your pri	mary residence, you may be				
eligible for a Sr. Citizen exempti	ion. You must apply by 3/1.				
For more information, call your	assessor at 716/942-6016				
Town Clerk/Tax Collector Office	e has been moved to the				

Property description(s): 16 05 06 SHERMARIE RIVERA (STAR)

PENALTY SCHEDULE	Penaity/Interest	<u>Amount</u>	Total Due
Due By: 01/31/2014	0.00	4,022.91	4,022.91
02/28/2014	40.23	4,022.91	4,063.14
03/31/2014	80.46	4,022.91	4,103.37

TOTAL TAXES DUE

\$4,022.91

Apply For Third Party Notification By: 11/30/2014

CHECK BOX [] AND RETURN ENTIRE BILL FOR RECEIPT

2014 TOWN & COUNTY TAXES RECEIVER'S STUB

03/31/2014

Pay By: 01/31/2014 0.00 4.022.91 02/28/2014 40.23

4.022.91 4,022.91 4,063.14 80.46 4,022.91 4,103.37

Bill No. 000974 042200 20.004-1-9

Bank Code

TOTAL TAXES DUE

\$4,022.91

Perkins Richard 11045 Rte 240 West Valley, NY 14171

Ashford

West Valley Central

9822 Burns Hill Rd

Town of:

School:

Property Address:



* For Fiscal Year 01/01/2014 to 12/31/2014

* Warrant Date 12/11/2013

Bill No. Sequence No.

000975

Page No.

840 1 of 1

MAKE CHECKS PAYABLE TO:

Patricia R Dashnaw, Tax Coll PO Box 306

West Valley, NY 14171

716-942-6016 ext 8

TO PAY IN PERSON

Ashford Community Center 9377 Route 240 West Valley Jan Tu/Th 8-5 W 5-7 Sat 9-11 Feb Tu 8-2 Th 12-5

Mar Tu 8-2 Th 12-5

Perkins Richard D Jr 11045 Nys Rte 240 West Valley, NY 14171

SWIS S/B/L ADDRESS & LEGAL DESCRIPTION & CK DIGIT

11.003-1-5 042200

Address: 11045 Nys Rte 240

Town of: Ashford

School: Griffith Institute

NYS Tax & Finance School District Code:

52,400

62.00

84.516

210 - 1 Family Res Roll Sect. 1 1.84

Parcel Acreage: Account No. 0208

Estimated State Aid:

Bank Code

CNTY 19,991,024

TOWN 144,476

PROPERTY TAXPAYER'S BILL OF RIGHTS

The Total Assessed Value of this property is:

The Uniform Percentage of Value used to establish assessments in your municipality was:

The assessor estimates the Full Market Value of this property as of July 1, 2012 was:

If you feel your assessment is too high, you have the right to seek a reduction in the future. For further information, please talk to your assessor or go to www.cattco.org/real_property. Please note that the period for filing complaints on the above assessment has passed.

Town Clerk/Tax Collector Office has been moved to the

Exemption	<u>Value</u>	Tax Purpose	Full Value Estimate	Exemption	Value	Tax Purpose	Full Value Estimate
------------------	--------------	-------------	---------------------	------------------	-------	-------------	---------------------

PROPERTY TAXES		% Change From	Taxable Assessed Value or Units	Rates per \$1000	
Taxing Purpose	Total Tax Levy	Prior Year	Tunuo Tissesse value of Cinis	or per Unit	Tax Amount
County Tax - 2014	1,022,579	5.0	52,400.00	13.406789	702.52
Medicaid	600,078	-2.0	52,400.00	7.867488	412.26
Town Tax - 2014	414,872	36.5	52,400.00	5.419489	283.98
West Valley Fire TO	TAL 167,093	0.0	52,400.00	2.094571	109.76
If 65 or over, and this is yo	our primary residence, you may	be			
eligible for a Sr. Citizen ex	emption. You must apply by	3/1.			
For more information, call	your assessor at 716/942-6016	j.			

Property description(s): 59/65 06 06

Front of the building. Please use front door.

PENALTY SCHEDULE	Penalty/Interest	Amount	Total Due	TOTAL TAVECDIE
Due By: 01/31/2014	0.00	1,508.52	1,508.52	TOTAL TAXES DUE
02/28/2014	15.09	1,508.52	1,523.61	
03/31/2014	30.17	1,508.52	1,538.69	

\$1,508.52

000975

11.003-1-5

\$1,508.52

042200

Apply For Third Party Notification By: 11/30/2014

1,538.69

CHECK BOX [] AND RETURN ENTIRE BILL FOR RECEIPT

Bill No. 2014 TOWN & COUNTY TAXES RECEIVER'S STUB Ashford Town of: Pay By: 01/31/2014 **Bank Code** 0.00 1.508.52 1,508.52 School: Griffith Institute 02/28/2014 15.09 1,508.52 1,523.61 Property Address: TOTAL TAXES DUE 11045 Nys Rte 240

03/31/2014

Perkins Richard D Jr 11045 Nys Rte 240 West Valley, NY 14171



1,508.52

30.17

* For Fiscal Year 01/01/2014 to 12/31/2014

* Warrant Date 12/11/2013

Bill No. Sequence No. Page No.

000976

841 1 of 1

MAKE CHECKS PAYABLE TO:

Patricia R Dashnaw, Tax Coll PO Box 306

West Valley, NY 14171 716-942-6016 ext 8

TO PAY IN PERSON

Ashford Community Center 9377 Route 240 West Valley Jan Tu/Th 8-5 W 5-7 Sat 9-11 Feb Tu 8-2 Th 12-5 Mar Tu 8-2 Th 12-5

Petruno Leonard M Jr Petruno Maureen 9260 Rte 219 West Valley, NY 14171

SWIS S/B/L ADDRESS & LEGAL DESCRIPTION & CK DIGIT

28.007-1-1 042200 Address: 9260 Us Rte 219

Town of: Ashford

West Valley Central School:

NYS Tax & Finance School District Code:

45,000

62.00

72,581

210 - 1 Family Res Roll Sect. 1 **Parcel Dimensions:** 192.00 X 153.00

Account No.

Bank Code

Estimated State Aid:

CNTY 19,991,024

TOWN 144,476

PROPERTY TAXPAYER'S BILL OF RIGHTS

The Total Assessed Value of this property is:

The Uniform Percentage of Value used to establish assessments in your municipality was:

The assessor estimates the Full Market Value of this property as of July 1, 2012 was:

If you feel your assessment is too high, you have the right to seek a reduction in the future. For further information, please talk to your assessor or go to www.cattco.org/real_property. Please note that the period for filing complaints on the above assessment has passed.

Exemption	Value	Tax Purpose	Full Value Estimate	Exemption	Value	Tax Purpose	Full Value Estimate
Exchiption	v aruc	Tux Turpose	I dii value Estillate	Excliption	v aruc	Tax Turpose	Tull value Estillate

PROPERTY TAXE Taxing Purpose	<u>ES</u>	Total Tax Levy	% Change From <u>Prior Year</u>	Taxable Assessed Value or Units	Rates per \$1000 or per Unit	Tax Amount
County Tax - 2014		1,022,579	5.0	45,000.00	13.406789	603.31
Medicaid		600,078	-2.0	45,000.00	7.867488	354.04
Town Tax - 2014		414,872	36.5	45,000.00	5.419489	243.88
School Relevy						1,119.42
West Valley Fire	TOTAL	167,093	0.0	45,000.00	2.094571	94.26
Ashford Light	TOTAL	2,311	0.0	45,000.00	.560332	25.21
If 65 or over, and the	is is your prima	ry residence, you may be				
eligible for a Sr. Citi	izen exemption.	You must apply by 3/1.				

For more information, call your assessor at 716/942-6016 Town Clerk/Tax Collector Office has been moved to the Front of the building. Please use front door.

Property description(s): 62 05 06

PENALTY SCHEDULE	Penalty/Interest	Amount	Total Due	TOTAL TAVECDIE	đ
Due By: 01/31/2014	0.00	2,440.12	2,440.12	TOTAL TAXES DUE	7
02/28/2014	24.40	2,440.12	2,464.52		
03/31/2014	48.80	2,440.12	2,488.92		

\$2,440.12

Apply For Third Party Notification By: 11/30/2014

CHECK BOX [] AND RETURN ENTIRE BILL FOR RECEIPT

Bill No. 000976 2014 TOWN & COUNTY TAXES 042200 RECEIVER'S STUB 28.007-1-1 Ashford Town of: Pay By: 01/31/2014 **Bank Code** 0.00 2,440.12 2,440.12 School: West Valley Central 02/28/2014 24.40 2,440.12 2,464.52 Property Address: 9260 Us Rte 219 TOTAL TAXES DUE 03/31/2014 48.80 2,440.12 2,488.92 \$2,440.12

Petruno Leonard M Jr Petruno Maureen 9260 Rte 219 West Valley, NY 14171



* For Fiscal Year 01/01/2014 to 12/31/2014

* Warrant Date 12/11/2013

Bill No. Sequence No.

Page No.

MAKE CHECKS PAYABLE TO:

Patricia R Dashnaw, Tax Coll PO Box 306

West Valley, NY 14171

716-942-6016 ext 8

TO PAY IN PERSON

Ashford Community Center 9377 Route 240 West Valley Jan Tu/Th 8-5 W 5-7 Sat 9-11 Feb Tu 8-2 Th 12-5

Mar Tu 8-2 Th 12-5

Pfeffer Charles E Pfeffer Diane H 5415 Pinecliff Dr West Valley, NY 14171

SWIS S/B/L ADDRESS & LEGAL DESCRIPTION & CK DIGIT

29.007-3-9 042200 Address: 5415 Pinecliff Dr

Town of: Ashford

West Valley Central School:

NYS Tax & Finance School District Code:

66,500

62.00

107,258

210 - 1 Family Res Roll Sect. 1 **Parcel Dimensions:** 85.00 X 128.00

Account No.

Bank Code

Estimated State Aid:

CNTY 19,991,024

TOWN 144,476

PROPERTY TAXPAYER'S BILL OF RIGHTS

The Total Assessed Value of this property is:

The Uniform Percentage of Value used to establish assessments in your municipality was:

The assessor estimates the Full Market Value of this property as of July 1, 2012 was:

If you feel your assessment is too high, you have the right to seek a reduction in the future. For further information, please talk to your assessor or go to www.cattco.org/real_property. Please note that the period for filing complaints on the above assessment has passed.

Value Tax Purpose Full Value Estimate Value Exemption Exemption Tax Purpose Full Value Estimate

PROPERTY TAXE	<u>S</u>		% Change From	Taxable Assessed Value or Units	Rates per \$1000	
Taxing Purpose		Total Tax Levy	Prior Year		or per Unit	Tax Amount
County Tax - 2014		1,022,579	5.0	66,500.00	13.406789	891.55
Medicaid		600,078	-2.0	66,500.00	7.867488	523.19
Town Tax - 2014		414,872	36.5	66,500.00	5.419489	360.40
West Valley Fire	TOTAL	167,093	0.0	66,500.00	2.094571	139.29
West Valley Light	TOTAL	9,239	0.0	66,500.00	.743235	49.43
If 65 or over, and this is your primary residence, you may be						

eligible for a Sr. Citizen exemption. You must apply by 3/1. For more information, call your assessor at 716/942-6016 Town Clerk/Tax Collector Office has been moved to the Front of the building. Please use front door.

Property description(s): 22 05 06

PENALTY SCHEDULE	Penalty/Interest	<u>Amount</u>	Total Due	7
Due By: 01/31/2014	0.00	1,963.86	1,963.86	I
02/28/2014	19.64	1,963.86	1,983.50	
03/31/2014	39.28	1,963.86	2,003.14	

TOTAL TAXES DUE

\$1,963.86

Apply For Third Party Notification By: 11/30/2014

West Valley Central

5415 Pinecliff Dr

CHECK BOX [] AND RETURN ENTIRE BILL FOR RECEIPT

2014 TOWN & COUNTY TAXES RECEIVER'S STUB Ashford Town of:

Pay By: 01/31/2014 0.00 1.963.86 1.963.86 02/28/2014 19.64 1,963.86 03/31/2014 39.28 1,963.86

1,983.50 2,003.14 Bill No. 000978 042200 29.007-3-9

Bank Code

TOTAL TAXES DUE \$1,963.86

Pfeffer Charles E Pfeffer Diane H 5415 Pinecliff Dr West Valley, NY 14171

School:

Property Address:



* For Fiscal Year 01/01/2014 to 12/31/2014

* Warrant Date 12/11/2013

Bill No. Sequence No.

000979 843

Page No. 1 of 1

MAKE CHECKS PAYABLE TO:

Patricia R Dashnaw, Tax Coll PO Box 306

716-942-6016 ext 8

West Valley, NY 14171

TO PAY IN PERSON

Ashford Community Center 9377 Route 240 West Valley Jan Tu/Th 8-5 W 5-7 Sat 9-11 Feb Tu 8-2 Th 12-5 Mar Tu 8-2 Th 12-5

Pfeffer Charles E Pfeffer Diane H 5415 Pinecliff Dr West Valley, NY 14171

SWIS S/B/L ADDRESS & LEGAL DESCRIPTION & CK DIGIT

042200 29.007-3-10 Address: Pinecliff Dr Town of: Ashford

West Valley Central School:

NYS Tax & Finance School District Code:

312 - Vac w/imprv Roll Sect. 1 **Parcel Dimensions:** 133.00 X 153.00

Tax Purpose

Account No.

Bank Code

Estimated State Aid:

Value

CNTY 19,991,024

TOWN 144,476

Full Value Estimate

PROPERTY TAXPAYER'S BILL OF RIGHTS

The Total Assessed Value of this property is: 11.600 The Uniform Percentage of Value used to establish assessments in your municipality was: 62.00 The assessor estimates the Full Market Value of this property as of July 1, 2012 was: 18,710

Full Value Estimate

If you feel your assessment is too high, you have the right to seek a reduction in the future. For further information, please talk to your assessor or go to www.cattco.org/real_property. Please note that the period for filing complaints on the above assessment has passed.

Value Tax Purpose Exemption

For more information, call your assessor at 716/942-6016 Town Clerk/Tax Collector Office has been moved to the

PROPERTY TAXES Taxing Purpose	Total Tax Levy	% Change From Prior Year	Taxable Assessed Value or Units	Rates per \$1000 or per Unit	Tax Amount
		<u> </u>		<u></u>	
County Tax - 2014	1,022,579	5.0	11,600.00	13.406789	155.52
Medicaid	600,078	-2.0	11,600.00	7.867488	91.26
Town Tax - 2014	414,872	36.5	11,600.00	5.419489	62.87
West Valley Fire TOTAL	167,093	0.0	11,600.00	2.094571	24.30
West Valley Light TOTAL	9,239	0.0	11,600.00	.743235	8.62
If 65 or over, and this is your prin	nary residence, you may be				
eligible for a Sr. Citizen exemption	on. You must apply by 3/1.				

Property description(s): 22 05 06

Front of the building. Please use front door.

PENALTY SCHEDULE	Penalty/Interest	<u>Amount</u>	Total Due
Due By: 01/31/2014	0.00	342.57	342.57
02/28/2014	3.43	342.57	346.00
03/31/2014	6.85	342.57	349.42

TOTAL TAXES DUE

Exemption

\$342.57

Apply For Third Party Notification By: 11/30/2014

CHECK BOX [] AND RETURN ENTIRE BILL FOR RECEIPT

		2014 TOWN & 0		XES		Bill No.	000979
Town of:	Ashford	RECEIVER'S	S STUB			042200	29.007-3-10
School:	West Valley Central	Pay By: 01/31/2014	0.00	342.57	342.57	Bank Code	;
Property Address:	Pinecliff Dr	02/28/2014	3.43	342.57	346.00	TOTAL T	TAXES DUE
Troperty Address. Timeemi Di	1	03/31/2014	6.85	342.57	349.42	101112	\$342.57

Pfeffer Charles E Pfeffer Diane H 5415 Pinecliff Dr West Valley, NY 14171



* For Fiscal Year 01/01/2014 to 12/31/2014

* Warrant Date 12/11/2013

Bill No. Sequence No.

000982 844

Page No. 1 of 1

MAKE CHECKS PAYABLE TO:

Patricia R Dashnaw, Tax Coll PO Box 306

West Valley, NY 14171

716-942-6016 ext 8

TO PAY IN PERSON

Ashford Community Center 9377 Route 240 West Valley Jan Tu/Th 8-5 W 5-7 Sat 9-11

Feb Tu 8-2 Th 12-5 Mar Tu 8-2 Th 12-5

Pfeffer John E Pfeffer Diane 9687 Rte 240

West Valley, NY 14171

SWIS S/B/L ADDRESS & LEGAL DESCRIPTION & CK DIGIT

20.003-2-7 042200

Address: 9687 Nys Rte 240

Town of: Ashford

School: West Valley Central

NYS Tax & Finance School District Code:

210 - 1 Family Res Roll Sect. 1

Parcel Acreage: 9.54

Account No.

Bank Code

CNTY 19,991,024 **Estimated State Aid:** 94,300

62.00

152.097

TOWN 144,476

PROPERTY TAXPAYER'S BILL OF RIGHTS

The Total Assessed Value of this property is:

The Uniform Percentage of Value used to establish assessments in your municipality was:

The assessor estimates the Full Market Value of this property as of July 1, 2012 was:

If you feel your assessment is too high, you have the right to seek a reduction in the future. For further information, please talk to your assessor or go to www.cattco.org/real_property. Please note that the period for filing complaints on the above assessment has passed.

Value Tax Purpose Full Value Estimate Value Exemption Exemption Tax Purpose Full Value Estimate Wvet C/t 7,440 COUNTY/TOWN 12,000

PROPERTY TAXES <u>Taxing Purpose</u>	Total Tax Levy	% Change From <u>Prior Year</u>	Taxable Assessed Value or Units	Rates per \$1000 or per Unit	Tax Amount
County Tax - 2014	1,022,579	5.0	86,860.00	13.406789	1,164.51
Medicaid	600,078	-2.0	86,860.00	7.867488	683.37
Town Tax - 2014	414,872	36.5	86,860.00	5.419489	470.74
West Valley Fire TOTAL	167,093	0.0	94,300.00	2.094571	197.52
West Valley Light TOTAL	9,239	0.0	94,300.00	.743235	70.09
If 65 or over, and this is your primar	y residence, you may be				

eligible for a Sr. Citizen exemption. You must apply by 3/1. For more information, call your assessor at 716/942-6016 Town Clerk/Tax Collector Office has been moved to the Front of the building. Please use front door.

Property description(s): 23 05 06

PENALTY SCHEDULE	Penalty/Interest	Amount	Total Due	TOTAL TAYES DIE
Due By: 01/31/2014	0.00	2,586.23	2,586.23	TOTAL TAXES DUE
02/28/2014	25.86	2,586.23	2,612.09	
03/31/2014	51.72	2,586.23	2,637.95	

\$2,586.23

Apply For Third Party Notification By: 11/30/2014

CHECK BOX [] AND RETURN ENTIRE BILL FOR RECEIPT

2014 TOWN & COUNTY TAXES RECEIVER'S STUB

Pay By: 01/31/2014 0.00 2,586,23

2,586.23 02/28/2014 25.86 2,586.23 2,612.09 2,637.95 03/31/2014 51.72 2,586.23

Bank Code TOTAL TAXES DUE

Bill No.

042200

\$2,586.23

000982

20.003-2-7

Pfeffer John E Pfeffer Diane 9687 Rte 240 West Valley, NY 14171

Town of:

School:

Property Address:

Ashford

West Valley Central

9687 Nys Rte 240



* For Fiscal Year 01/01/2014 to 12/31/2014

* Warrant Date 12/11/2013

TO PAY IN PERSON

Ashford Community Center

9377 Route 240 West Valley

Feb Tu 8-2 Th 12-5

Mar Tu 8-2 Th 12-5

Jan Tu/Th 8-5 W 5-7 Sat 9-11

Bill No. Sequence No.

000983 845

Page No.

1 of 1

MAKE CHECKS PAYABLE TO:

Patricia R Dashnaw, Tax Coll PO Box 306

West Valley, NY 14171

716-942-6016 ext 8

Pfeffer John E Pfeffer Diane M 9687 Nys Rte 240 West Valley, NY 14171 SWIS S/B/L ADDRESS & LEGAL DESCRIPTION & CK DIGIT

20.004-1-17.4 042200 Address: Burns Hill Rd Town of: Ashford

West Valley Central School:

NYS Tax & Finance School District Code:

312 - Vac w/imprv Roll Sect. 1

Parcel Acreage: 7.30 Account No. 1562

Bank Code

CNTY 19,991,024 **Estimated State Aid:**

14,600

62.00

23.548

TOWN 144,476

PROPERTY TAXPAYER'S BILL OF RIGHTS

The Total Assessed Value of this property is:

The Uniform Percentage of Value used to establish assessments in your municipality was: The assessor estimates the Full Market Value of this property as of July 1, 2012 was:

If you feel your assessment is too high, you have the right to seek a reduction in the future. For further information, please talk to your assessor or go to www.cattco.org/real_property. Please note that the period for filing complaints on the above assessment has passed.

For more information, call your assessor at 716/942-6016 Town Clerk/Tax Collector Office has been moved to the

Front of the building. Please use front door.

Value Tax Purpose Full Value Estimate Value Exemption Exemption Tax Purpose Full Value Estimate

PROPERTY TAXES Taxing Purpose	Total Tax Levy	% Change From Prior Year	Taxable Assessed Value or Units	Rates per \$1000 or per Unit	Tax Amount	
Taxing Turpose	Total Tax Levy	11101 Ital		or per cint	1 ax Amount	
County Tax - 2014	1,022,579	5.0	14,600.00	13.406789	195.74	
Medicaid	600,078	-2.0	14,600.00	7.867488	114.87	
Town Tax - 2014	414,872	36.5	14,600.00	5.419489	79.12	
West Valley Fire TOTAL	167,093	0.0	14,600.00	2.094571	30.58	
If 65 or over, and this is your primary residence, you may be						
eligible for a Sr. Citizen exemption. You must apply by 3/1.						

Property description(s): 7,15/5/6

PENALTY SCHEDUL	E <u>Penaity/Interest</u>	<u>Amount</u>	Total Due
Due By: 01/31/2014	0.00	420.31	420.31
02/28/2014	4.20	420.31	424.51
03/31/2014	8.41	420.31	428.72

TOTAL TAXES DUE

\$420.31

Apply For Third Party Notification By: 11/30/2014

CHECK BOX [] AND RETURN ENTIRE BILL FOR RECEIPT

Bill No. 000983 2014 TOWN & COUNTY TAXES 042200 20.004-1-17.4 RECEIVER'S STUB Ashford Town of: Pay By: 01/31/2014 **Bank Code** 0.00 420.31 420.31 School: West Valley Central 02/28/2014 4.20 420.31 424.51 Property Address: Burns Hill Rd TOTAL TAXES DUE 03/31/2014 8.41 420.31 428.72 \$420.31

Pfeffer John E Pfeffer Diane M 9687 Nvs Rte 240 West Valley, NY 14171



* For Fiscal Year 01/01/2014 to 12/31/2014

* Warrant Date 12/11/2013

Bill No. Sequence No.

000984

Page No.

846 1 of 1

MAKE CHECKS PAYABLE TO:

Patricia R Dashnaw, Tax Coll PO Box 306

West Valley, NY 14171 716-942-6016 ext 8

TO PAY IN PERSON

Ashford Community Center 9377 Route 240 West Valley Jan Tu/Th 8-5 W 5-7 Sat 9-11 Feb Tu 8-2 Th 12-5 Mar Tu 8-2 Th 12-5

Phillips David W Phillips Rose M L//U 5059 Roszyk Hill Rd Machias, NY 14101

SWIS S/B/L ADDRESS & LEGAL DESCRIPTION & CK DIGIT

29.004-1-10.2 042200

Address: 5059 Roszyk Hill Rd

Town of: Ashford

School: West Valley Central

NYS Tax & Finance School District Code:

240 - Rural res Roll Sect. 1 24.50

Parcel Acreage: Account No. 1379

Bank Code

CNTY 19,991,024 **Estimated State Aid:**

84,100

62.00

135.645

TOWN 144,476

PROPERTY TAXPAYER'S BILL OF RIGHTS

The Total Assessed Value of this property is:

The Uniform Percentage of Value used to establish assessments in your municipality was: The assessor estimates the Full Market Value of this property as of July 1, 2012 was:

If you feel your assessment is too high, you have the right to seek a reduction in the future. For further information, please talk to your assessor or go to www.cattco.org/real_property. Please note that the period for filing complaints on the above assessment has passed.

Value Tax Purpose Full Value Estimate Value Exemption Exemption Tax Purpose Full Value Estimate

PROPERTY TAXES		% Change From	Taxable Assessed Value or Units	Rates per \$1000		
Taxing Purpose	Total Tax Levy	Prior Year		or per Unit	Tax Amount	
County Tax - 2014	1,022,579	5.0	84,100.00	13.406789	1,127.51	
Medicaid	600,078	-2.0	84,100.00	7.867488	661.66	
Town Tax - 2014	414,872	36.5	84,100.00	5.419489	455.78	
West Valley Fire TOTAL	167,093	0.0	84,100.00	2.094571	176.15	
If 65 or over, and this is your primary residence, you may be						
eligible for a Sr. Citizen exemption. You must apply by 3/1.						
For more information, call your	assessor at 716/942-6016					

Property description(s): 04/05 05 06

Front of the building. Please use front door.

Town Clerk/Tax Collector Office has been moved to the

PENALTY SCHEDULE	Penalty/Interest	Amount	Total Due	TOTAL TAVES DUE
Due By: 01/31/2014	0.00	2,421.10	2,421.10	TOTAL TAXES DUE
02/28/2014	24.21	2,421.10	2,445.31	
03/31/2014	48.42	2,421.10	2,469.52	

\$2,421.10

Apply For Third Party Notification By: 11/30/2014

CHECK BOX [] AND RETURN ENTIRE BILL FOR RECEIPT

Bill No. 000984 2014 TOWN & COUNTY TAXES 042200 29.004-1-10.2 RECEIVER'S STUB Ashford Town of: Pay By: 01/31/2014 **Bank Code** 0.00 2,421.10 2,421.10 School: West Valley Central 02/28/2014 24.21 2,421.10 2,445.31 Property Address: 5059 Roszyk Hill Rd TOTAL TAXES DUE 03/31/2014 48.42 2,421.10 2,469.52 \$2,421.10

Phillips David W Phillips Rose M L//U 5059 Roszyk Hill Rd Machias, NY 14101



* For Fiscal Year 01/01/2014 to 12/31/2014

* Warrant Date 12/11/2013

Bill No. Sequence No.

000985

847

Page No. 1 of 1

MAKE CHECKS PAYABLE TO:

Patricia R Dashnaw, Tax Coll

PO Box 306 West Valley, NY 14171

716-942-6016 ext 8

TO PAY IN PERSON

Ashford Community Center 9377 Route 240 West Valley Jan Tu/Th 8-5 W 5-7 Sat 9-11 Feb Tu 8-2 Th 12-5

Mar Tu 8-2 Th 12-5

Phillips George H 10381 Dutch Hill Rd West Valley, NY 14171

SWIS S/B/L ADDRESS & LEGAL DESCRIPTION & CK DIGIT

10.004-1-24 042200

Address: 10381 Dutch Hill Rd

Town of: Ashford

Griffith Institute School:

NYS Tax & Finance School District Code:

210 - 1 Family Res Roll Sect. 1

30,000

62.00

48,387

Parcel Acreage:

Account No.

Bank Code

CNTY 19,991,024 **Estimated State Aid:**

1.09

TOWN 144,476

PROPERTY TAXPAYER'S BILL OF RIGHTS

The Total Assessed Value of this property is:

The Uniform Percentage of Value used to establish assessments in your municipality was:

The assessor estimates the Full Market Value of this property as of July 1, 2012 was:

If you feel your assessment is too high, you have the right to seek a reduction in the future. For further information, please talk to your assessor or go to www.cattco.org/real_property. Please note that the period for filing complaints

on the above assessment has passed.

Value Tax Purpose Full Value Estimate Value Exemption Exemption Tax Purpose Full Value Estimate Wvet C/t 4,500 COUNTY/TOWN 7,258

PROPERTY TAXES	<u>5</u>		% Change From	Taxable Assessed Value or Units	Rates per \$1000		
Taxing Purpose		Total Tax Levy	Prior Year		or per Unit	Tax Amount	
County Tax - 2014		1,022,579	5.0	25,500.00	13.406789	341.87	
Medicaid		600,078	-2.0	25,500.00	7.867488	200.62	
Town Tax - 2014		414,872	36.5	25,500.00	5.419489	138.20	
West Valley Fire	TOTAL	167,093	0.0	30,000.00	2.094571	62.84	
If 65 or over, and this is your primary residence, you may be							
eligible for a Sr. Citizen exemption. You must apply by 3/1.							

For more information, call your assessor at 716/942-6016 Town Clerk/Tax Collector Office has been moved to the Front of the building. Please use front door.

Property description(s): 72/73 06 06

PENALTY SCHEDULE	Penalty/Interest	Amount	Total Due	TOTAL TAVES DUE
Due By: 01/31/2014	0.00	743.53	743.53	TOTAL TAXES DUE
02/28/2014	7.44	743.53	750.97	
03/31/2014	14.87	743.53	758.40	

\$743.53

Apply For Third Party Notification By: 11/30/2014

CHECK BOX [] AND RETURN ENTIRE BILL FOR RECEIPT

Bill No. 000985 2014 TOWN & COUNTY TAXES 042200 RECEIVER'S STUB 10.004-1-24 Ashford Town of: Pay By: 01/31/2014 **Bank Code** 0.00 743.53 743.53 School: Griffith Institute 02/28/2014 7.44 743.53 750.97 Property Address: 10381 Dutch Hill Rd TOTAL TAXES DUE 03/31/2014 14.87 743.53 758.40 \$743.53

Phillips George H 10381 Dutch Hill Rd West Valley, NY 14171



* For Fiscal Year 01/01/2014 to 12/31/2014

* Warrant Date 12/11/2013

Bill No. Sequence No. Page No.

7.45

000986 848

1 of 1

MAKE CHECKS PAYABLE TO:

Patricia R Dashnaw, Tax Coll PO Box 306

West Valley, NY 14171 716-942-6016 ext 8

TO PAY IN PERSON

Ashford Community Center 9377 Route 240 West Valley Jan Tu/Th 8-5 W 5-7 Sat 9-11 Feb Tu 8-2 Th 12-5 Mar Tu 8-2 Th 12-5

Phillips Ray E Phillips Doris M 8976 Gentner Rd Machias, NY 14101

SWIS S/B/L ADDRESS & LEGAL DESCRIPTION & CK DIGIT

29.004-1-9 042200 Address: 8976 Gentner Rd

Town of: Ashford

School:

West Valley Central NYS Tax & Finance School District Code:

> 210 - 1 Family Res Roll Sect. 1

Parcel Acreage: Account No.

Bank Code

CNTY 19,991,024 **Estimated State Aid:**

60,400

TOWN 144,476

PROPERTY TAXPAYER'S BILL OF RIGHTS

The Total Assessed Value of this property is:

The Uniform Percentage of Value used to establish assessments in your municipality was: 62.00 The assessor estimates the Full Market Value of this property as of July 1, 2012 was: 97,419

If you feel your assessment is too high, you have the right to seek a reduction in the future. For further information, please talk to your assessor or go to www.cattco.org/real_property. Please note that the period for filing complaints

on the above assessment has passed.

Value Tax Purpose Full Value Estimate Value Exemption Exemption Tax Purpose Full Value Estimate Ag Dist 9,001 CO/TOWN/SCH 14,518

PROPERTY TAXES Taxing Purpose	<u>S</u>	Total Tax Levy	% Change From <u>Prior Year</u>	Taxable Assessed Value or Units	Rates per \$1000 or per Unit	Tax Amount	
County Tax - 2014		1,022,579	5.0	51,399.00	13.406789	689.10	
Medicaid		600,078	-2.0	51,399.00	7.867488	404.38	
Town Tax - 2014		414,872	36.5	51,399.00	5.419489	278.56	
West Valley Fire	TOTAL	167,093	0.0	60,400.00	2.094571	126.51	
If 65 or over, and this is your primary residence, you may be							

eligible for a Sr. Citizen exemption. You must apply by 3/1. For more information, call your assessor at 716/942-6016 Town Clerk/Tax Collector Office has been moved to the Front of the building. Please use front door.

MAY BE SUBJECT TO PAYMENT UNDER AG DIST LAW UNTIL 2017

Property description(s): 04 05 06

PENALTY SCHEDULE	Penalty/Interest	Amount	Total Due
Due By: 01/31/2014	0.00	1,498.55	1,498.55
02/28/2014	14.99	1,498.55	1,513.54
03/31/2014	29.97	1,498.55	1,528.52

TOTAL TAXES DUE

\$1,498.55

000986

29.004-1-9

Apply For Third Party Notification By: 11/30/2014

Ashford

West Valley Central

8976 Gentner Rd

CHECK BOX [] AND RETURN ENTIRE BILL FOR RECEIPT

2014 TOWN & COUNTY TAXES RECEIVER'S STUB

> Pay By: 01/31/2014 0.00 1,498.55 1,498.55 02/28/2014 14.99 1,498.55 1,513.54 03/31/2014 29.97 1,498.55

Bank Code TOTAL TAXES DUE 1,528.52

Bill No.

042200

\$1,498.55

Phillips Ray E Phillips Doris M 8976 Gentner Rd Machias, NY 14101

Property Address:

Town of:

School:



* For Fiscal Year 01/01/2014 to 12/31/2014

* Warrant Date 12/11/2013

Bill No. Sequence No.

9.23

000987

Page No. 1 of 1

849

MAKE CHECKS PAYABLE TO:

Patricia R Dashnaw, Tax Coll PO Box 306

West Valley, NY 14171

716-942-6016 ext 8

TO PAY IN PERSON

Ashford Community Center 9377 Route 240 West Valley Jan Tu/Th 8-5 W 5-7 Sat 9-11

Feb Tu 8-2 Th 12-5 Mar Tu 8-2 Th 12-5

Phillips-Jackson Billi Jo L/U

Phillips Joseph D 8995 Rte 219

West Valley, NY 14171

SWIS S/B/L ADDRESS & LEGAL DESCRIPTION & CK DIGIT

28.004-2-5 042200 Address: 8995 Us Rte 219

Town of: Ashford

West Valley Central School:

NYS Tax & Finance School District Code:

34,700

62.00

55.968

210 - 1 Family Res Roll Sect. 1

Parcel Acreage: Account No.

Bank Code

Estimated State Aid:

CNTY 19,991,024

TOWN 144,476

PROPERTY TAXPAYER'S BILL OF RIGHTS

The Total Assessed Value of this property is:

The Uniform Percentage of Value used to establish assessments in your municipality was:

The assessor estimates the Full Market Value of this property as of July 1, 2012 was:

If you feel your assessment is too high, you have the right to seek a reduction in the future. For further information, please talk to your assessor or go to www.cattco.org/real_property. Please note that the period for filing complaints

on the above assessment has passed.

For more information, call your assessor at 716/942-6016 Town Clerk/Tax Collector Office has been moved to the

Value Tax Purpose Full Value Estimate Value Exemption Exemption Tax Purpose Full Value Estimate

PROPERTY TAXES	T-4-1 T I	% Change From	Taxable Assessed Value or Units	Rates per \$1000	T A		
Taxing Purpose	Total Tax Levy	Prior Year		or per Unit	Tax Amount		
County Tax - 2014	1,022,579	5.0	34,700.00	13.406789	465.22		
Medicaid	600,078	-2.0	34,700.00	7.867488	273.00		
Town Tax - 2014	414,872	36.5	34,700.00	5.419489	188.06		
School Relevy					683.09		
West Valley Fire TOTAL	167,093	0.0	34,700.00	2.094571	72.68		
If 65 or over, and this is your primary residence, you may be							
eligible for a Sr. Citizen exemption. You must apply by 3/1.							

Property description(s): 52/53 05 06

Front of the building. Please use front door.

PENALTY SCHEDULE	Penalty/Interest	Amount	Total Due
Due By: 01/31/2014	0.00	1,682.05	1,682.05
02/28/2014	16.82	1,682.05	1,698.87
03/31/2014	33.64	1,682.05	1,715.69

TOTAL TAXES DUE

\$1,682.05

Apply For Third Party Notification By: 11/30/2014

West Valley Central

8995 Us Rte 219

CHECK BOX [] AND RETURN ENTIRE BILL FOR RECEIPT

2014 TOWN & COUNTY TAXES RECEIVER'S STUB Ashford Town of:

Pay By: 01/31/2014 0.00 1,682.05

1.682.05 02/28/2014 16.82 1,682.05 1,698.87 03/31/2014 1,682.05 1,715.69 33.64

042200 28.004-2-5 **Bank Code**

000987

Bill No.

TOTAL TAXES DUE \$1,682.05

Phillips-Jackson Billi Jo L/U Phillips Joseph D 8995 Rte 219 West Valley, NY 14171

School:

Property Address:



* For Fiscal Year 01/01/2014 to 12/31/2014

* Warrant Date 12/11/2013

Bill No. Sequence No.

000989

Page No.

850 1 of 1

MAKE CHECKS PAYABLE TO:

Patricia R Dashnaw, Tax Coll PO Box 306

West Valley, NY 14171

716-942-6016 ext 8

TO PAY IN PERSON

Ashford Community Center 9377 Route 240 West Valley Jan Tu/Th 8-5 W 5-7 Sat 9-11

Feb Tu 8-2 Th 12-5 Mar Tu 8-2 Th 12-5

Piersa Edward Jr Piersa Karen 624 Pleasantview Dr Lancaster, NY 14086 SWIS S/B/L ADDRESS & LEGAL DESCRIPTION & CK DIGIT

11.002-2-14 042200

Address: Folts Rd Town of: Ashford

West Valley Central School:

NYS Tax & Finance School District Code:

25,500

62.00

41.129

321 - Abandoned ag Roll Sect. 1

30.03

Parcel Acreage:

Account No.

Estimated State Aid:

Bank Code

CNTY 19,991,024

TOWN 144,476

PROPERTY TAXPAYER'S BILL OF RIGHTS

The Total Assessed Value of this property is:

The Uniform Percentage of Value used to establish assessments in your municipality was:

The assessor estimates the Full Market Value of this property as of July 1, 2012 was:

If you feel your assessment is too high, you have the right to seek a reduction in the future. For further information, please talk to your assessor or go to www.cattco.org/real_property. Please note that the period for filing complaints

on the above assessment has passed.

Value Tax Purpose Full Value Estimate Value Exemption Exemption Tax Purpose

Full Value Estimate

PROPERTY TAXES		% Change From	Taxable Assessed Value or Units	Rates per \$1000		
Taxing Purpose	Total Tax Levy	Prior Year		or per Unit	Tax Amount	
County Tax - 2014	1,022,579	5.0	25,500.00	13.406789	341.87	
Medicaid	600,078	-2.0	25,500.00	7.867488	200.62	
Town Tax - 2014	414,872	36.5	25,500.00	5.419489	138.20	
West Valley Fire TOTAL	167,093	0.0	25,500.00	2.094571	53.41	
If 65 or over, and this is your primary residence, you may be						
eligible for a Sr. Citizen exemption	You must apply by 3/1.					

For more information, call your assessor at 716/942-6016 Town Clerk/Tax Collector Office has been moved to the Front of the building. Please use front door.

Property description(s): 39 06 06

PENALTY SCHEDULE	Penalty/Interest	Amount	Total Due	7
Due By: 01/31/2014	0.00	734.10	734.10	T
02/28/2014	7.34	734.10	741.44	
03/31/2014	14.68	734.10	748.78	

TOTAL TAXES DUE

\$734.10

000989

042200 11.002-2-14

Apply For Third Party Notification By: 11/30/2014

West Valley Central

Folts Rd

Bill No.

CHECK BOX [] AND RETURN ENTIRE BILL FOR RECEIPT

2014 TOWN & COUNTY TAXES RECEIVER'S STUB Ashford

734.10 Bank Code Pay By: 01/31/2014 0.00 734.10 02/28/2014 7.34 734.10 741.44

TOTAL TAXES DUE 748.78 03/31/2014 14.68 734.10 \$734.10

Piersa Edward Jr Piersa Karen 624 Pleasantview Dr Lancaster, NY 14086

Town of:

School:

Property Address:



* For Fiscal Year 01/01/2014 to 12/31/2014

* Warrant Date 12/11/2013

Bill No. Sequence No.

4.67

000990 851

Page No.

1 of 1

MAKE CHECKS PAYABLE TO:

Patricia R Dashnaw, Tax Coll

PO Box 306 West Valley, NY 14171

716-942-6016 ext 8

TO PAY IN PERSON

Ashford Community Center 9377 Route 240 West Valley Jan Tu/Th 8-5 W 5-7 Sat 9-11

Feb Tu 8-2 Th 12-5 Mar Tu 8-2 Th 12-5

Piniewski Sandra L 10723 Rock Springs Rd West Valley, NY 14171 SWIS S/B/L ADDRESS & LEGAL DESCRIPTION & CK DIGIT

10.004-1-75 042200

Address: 10723 Rock Springs Rd

Town of: Ashford

Griffith Institute School:

NYS Tax & Finance School District Code:

82,900

62.00

133,710

210 - 1 Family Res Roll Sect. 1

Parcel Acreage: Account No.

Bank Code

Estimated State Aid:

CNTY 19,991,024

TOWN 144,476

PROPERTY TAXPAYER'S BILL OF RIGHTS

The Total Assessed Value of this property is:

The Uniform Percentage of Value used to establish assessments in your municipality was:

The assessor estimates the Full Market Value of this property as of July 1, 2012 was:

If you feel your assessment is too high, you have the right to seek a reduction in the future. For further information,

please talk to your assessor or go to www.cattco.org/real_property. Please note that the period for filing complaints

on the above assessment has passed.

Value Tax Purpose Full Value Estimate Value Exemption Exemption Tax Purpose Full Value Estimate

PROPERTY TAXES Taxing Purpose	Total Tax Levy	% Change From <u>Prior Year</u>	Taxable Assessed Value or Units	Rates per \$1000 or per Unit	Tax Amount		
				<u></u>			
County Tax - 2014	1,022,579	5.0	82,900.00	13.406789	1,111.42		
Medicaid	600,078	-2.0	82,900.00	7.867488	652.21		
Town Tax - 2014	414,872	36.5	82,900.00	5.419489	449.28		
West Valley Fire TOTAL	167,093	0.0	82,900.00	2.094571	173.64		
If 65 or over, and this is your primary residence, you may be							
eligible for a Sr. Citizen exemption. You must apply by 3/1.							

For more information, call your assessor at 716/942-6016 Town Clerk/Tax Collector Office has been moved to the Front of the building. Please use front door.

Property description(s): 74 06 06 **AUTUMN VIEW SUB LOT 18**

Penaity/Interest	Amount	<u> 1 otai Due</u>
0.00	2,386.55	2,386.55
23.87	2,386.55	2,410.42
47.73	2,386.55	2,434.28
	23.87	0.00 2,386.55 23.87 2,386.55

TOTAL TAXES DUE

\$2,386.55

Apply For Third Party Notification By: 11/30/2014

CHECK BOX [] AND RETURN ENTIRE BILL FOR RECEIPT

2014 TOWN & COUNTY TAXES

RECEIVER'S STUB

Pay By: 01/31/2014 02/28/2014 03/31/2014

0.00 23.87 47.73 2.386.55 2,386.55 2,386.55 2,386.55 2,410.42 2,434.28

Bill No. 000990 042200 10.004-1-75

Bank Code

TOTAL TAXES DUE \$2,386.55

Piniewski Sandra L 10723 Rock Springs Rd West Valley, NY 14171

Town of:

School:

Property Address:

Ashford

Griffith Institute

10723 Rock Springs Rd



* For Fiscal Year 01/01/2014 to 12/31/2014

* Warrant Date 12/11/2013

Bill No. Sequence No.

000993 852

Page No.

1 of 1

MAKE CHECKS PAYABLE TO:

Patricia R Dashnaw, Tax Coll PO Box 306

West Valley, NY 14171

716-942-6016 ext 8

TO PAY IN PERSON

Ashford Community Center 9377 Route 240 West Valley Jan Tu/Th 8-5 W 5-7 Sat 9-11 Feb Tu 8-2 Th 12-5 Mar Tu 8-2 Th 12-5

Place Betty L Place Richard C Tr 7357 Vermont Hl Holland, NY 14080

SWIS S/B/L ADDRESS & LEGAL DESCRIPTION & CK DIGIT

11.001-1-22.1 042200

Address: 11331 Beech Tree Rd

Town of: Ashford

Griffith Institute School:

NYS Tax & Finance School District Code:

240 - Rural res Roll Sect. 1

40.10

Parcel Acreage: Account No. 0587

Bank Code

CNTY 19,991,024 **Estimated State Aid:**

64,700

62.00

104.355

TOWN 144,476

PROPERTY TAXPAYER'S BILL OF RIGHTS

The Total Assessed Value of this property is:

The Uniform Percentage of Value used to establish assessments in your municipality was: The assessor estimates the Full Market Value of this property as of July 1, 2012 was:

If you feel your assessment is too high, you have the right to seek a reduction in the future. For further information, please talk to your assessor or go to www.cattco.org/real_property. Please note that the period for filing complaints on the above assessment has passed.

Town Clerk/Tax Collector Office has been moved to the

<u>Exemption</u>	Value <u>Tax Purpose</u>	Full Value Estimate	<u>Exemption</u>	Value	Tax Purpose	Full Value Estimate
Cvet C/t	12,131 COUNTY/TOW	N 19,566				

PROPERTY TAXES <u>Taxing Purpose</u>	<u>Total Tax Levy</u>	% Change From <u>Prior Year</u>	Taxable Assessed Value or Units	Rates per \$1000 or per Unit	Tax Amount		
County Tax - 2014	1,022,579	5.0	52,569.00	13.406789	704.78		
Medicaid	600,078	-2.0	52,569.00	7.867488	413.59		
Town Tax - 2014	414,872	36.5	52,569.00	5.419489	284.90		
West Valley Fire TOTA	L 167,093	0.0	64,700.00	2.094571	135.52		
If 65 or over, and this is your primary residence, you may be							
eligible for a Sr. Citizen exemption. You must apply by 3/1.							
For more information, call your assessor at 716/942-6016							

Property description(s): 54/60 06 06

Front of the building. Please use front door.

PENALTY SCHEDULE	Penalty/Interest	Amount	Total Due	TOTAL TAVECDIE
Due By: 01/31/2014	0.00	1,538.79	1,538.79	TOTAL TAXES DUE
02/28/2014	15.39	1,538.79	1,554.18	
03/31/2014	30.78	1,538.79	1,569.57	

\$1,538.79

Apply For Third Party Notification By: 11/30/2014

CHECK BOX [] AND RETURN ENTIRE BILL FOR RECEIPT

		2014 TOWN &	COUNTY TA	AXES		Bill No.	000993
Town of:	Ashford	RECEIVER'	S STUB			042200	11.001-1-22.1
School:	Griffith Institute	Pay By: 01/31/2014	0.00	1,538.79	1,538.79	Bank Co	de
Property Address:	11331 Beech Tree Rd	02/28/2014	15.39	1,538.79	1,554.18	TOTAL	TAXES DUE
Troperty Address.	11331 Beech Tice Ru	03/31/2014	30.78	1,538.79	1,569.57	131111	\$1 538 70

Place Betty L Place Richard C Tr 7357 Vermont Hl Holland, NY 14080



* For Fiscal Year 01/01/2014 to 12/31/2014

* Warrant Date 12/11/2013

Bill No. Sequence No.

000994 853

Page No. 1 of 1

MAKE CHECKS PAYABLE TO:

Patricia R Dashnaw, Tax Coll PO Box 306

716-942-6016 ext 8

West Valley, NY 14171

TO PAY IN PERSON

Ashford Community Center 9377 Route 240 West Valley Jan Tu/Th 8-5 W 5-7 Sat 9-11

Feb Tu 8-2 Th 12-5 Mar Tu 8-2 Th 12-5

Place Joseph E 11349 Beech Tree Rd Springville, NY 14141 SWIS S/B/L ADDRESS & LEGAL DESCRIPTION & CK DIGIT

11.001-1-22.2 042200

Address: 11349 Beech Tree Rd

Town of: Ashford

Griffith Institute School:

NYS Tax & Finance School District Code:

270 - Mfg housing Roll Sect. 1

1.80

Parcel Acreage: Account No.

Bank Code

CNTY 19,991,024 **Estimated State Aid:**

37,700

62.00

60,806

TOWN 144,476

PROPERTY TAXPAYER'S BILL OF RIGHTS

The Total Assessed Value of this property is:

The Uniform Percentage of Value used to establish assessments in your municipality was:

The assessor estimates the Full Market Value of this property as of July 1, 2012 was:

If you feel your assessment is too high, you have the right to seek a reduction in the future. For further information, please talk to your assessor or go to www.cattco.org/real_property. Please note that the period for filing complaints

on the above assessment has passed.

Value Tax Purpose Full Value Estimate Value Exemption Exemption Tax Purpose Full Value Estimate

PROPERTY TAXES <u>Taxing Purpose</u>	Total Tax Levy	% Change From <u>Prior Year</u>	Taxable Assessed Value or Units	Rates per \$1000 or per Unit	Tax Amount
County Tax - 2014	1,022,579	5.0	37,700.00	13.406789	505.44
Medicaid	600,078	-2.0	37,700.00	7.867488	296.60
Town Tax - 2014	414,872	36.5	37,700.00	5.419489	204.31
West Valley Fire TOTAL	167,093	0.0	37,700.00	2.094571	78.97
If 65 or over, and this is your prim	ary residence, you may be				

eligible for a Sr. Citizen exemption. You must apply by 3/1. For more information, call your assessor at 716/942-6016 Town Clerk/Tax Collector Office has been moved to the Front of the building. Please use front door.

Property description(s): 54/60 06 06

Penalty/Interest	<u>Amount</u>	Total Due
0.00	1,085.32	1,085.32
10.85	1,085.32	1,096.17
21.71	1,085.32	1,107.03
	0.00 10.85	10.85 1,085.32

TOTAL TAXES DUE

\$1,085.32

Apply For Third Party Notification By: 11/30/2014

CHECK BOX [] AND RETURN ENTIRE BILL FOR RECEIPT

2014 TOWN & COUNTY TAXES RECEIVER'S STUB

Pay By: 01/31/2014 0.00 1.085.32 02/28/2014 10.85 1,085.32 03/31/2014 1,085.32 21.71

1.085.32 1,096.17 1,107.03

042200 11.001-1-22.2 **Bank Code**

Bill No.

TOTAL TAXES DUE

\$1,085.32

000994

Place Joseph E 11349 Beech Tree Rd Springville, NY 14141

Town of:

School:

Property Address:

Ashford

Griffith Institute

11349 Beech Tree Rd



* For Fiscal Year 01/01/2014 to 12/31/2014

* Warrant Date 12/11/2013

Bill No. Sequence No.

000995 854

Page No.

1 of 1

MAKE CHECKS PAYABLE TO:

Patricia R Dashnaw, Tax Coll PO Box 306

716-942-6016 ext 8

West Valley, NY 14171

TO PAY IN PERSON

Ashford Community Center 9377 Route 240 West Valley Jan Tu/Th 8-5 W 5-7 Sat 9-11 Feb Tu 8-2 Th 12-5 Mar Tu 8-2 Th 12-5

Place Jr Joseph E. 11350 Beech Tree Rd Springville, NY 14141

SWIS S/B/L ADDRESS & LEGAL DESCRIPTION & CK DIGIT

11.001-1-22.3 042200

Address: 11350 Beech Tree Rd

Town of: Ashford

Griffith Institute School:

NYS Tax & Finance School District Code:

74,800

62.00

210 - 1 Family Res Roll Sect. 1

1.60

Parcel Acreage:

Account No.

Estimated State Aid:

Bank Code

CNTY 19,991,024

TOWN 144,476

PROPERTY TAXPAYER'S BILL OF RIGHTS

The Total Assessed Value of this property is:

The Uniform Percentage of Value used to establish assessments in your municipality was: The assessor estimates the Full Market Value of this property as of July 1, 2012 was:

120,645 If you feel your assessment is too high, you have the right to seek a reduction in the future. For further information, please talk to your assessor or go to www.cattco.org/real_property. Please note that the period for filing complaints

on the above assessment has passed.

Value Tax Purpose Full Value Estimate Value Exemption Exemption Tax Purpose Full Value Estimate

PROPERTY TAXES Taxing Purpose	Total Tax Levy	% Change From Prior Year	Taxable Assessed Value or Units	Rates per \$1000 or per Unit	Tax Amount
County Tax - 2014	1,022,579	5.0	74,800.00	13.406789	1,002.83
Medicaid	600,078	-2.0	74,800.00	7.867488	588.49
Town Tax - 2014	414,872	36.5	74,800.00	5.419489	405.38
West Valley Fire TOTAL	167,093	0.0	74,800.00	2.094571	156.67
If 65 or over, and this is your prima	ry residence, you may be				
eligible for a Sr. Citizen exemption	You must apply by 3/1				

eligible for a Sr. Citizen exemption. You must apply by 3/1. For more information, call your assessor at 716/942-6016 Town Clerk/Tax Collector Office has been moved to the Front of the building. Please use front door.

Property description(s): 54-6-6

PENALTY SCHEDULE	Penalty/Interest	Amount	Total Due	TOTAL TAXES DIE	\$2.152.25
Due By: 01/31/2014	0.00	2,153.37	2,153.37	TOTAL TAXES DUE	\$2,153.37
02/28/2014	21.53	2,153.37	2,174.90		
03/31/2014	43.07	2,153.37	2,196.44		

Apply For Third Party Notification By: 11/30/2014

CHECK BOX [] AND RETURN ENTIRE BILL FOR RECEIPT

		2014 TOWN &	COUNTY TA	AXES		Bill No.	000995
Town of:	Ashford	RECEIVER'	S STUB			042200	11.001-1-22.3
School:	Griffith Institute	Pay By: 01/31/2014	0.00	2,153.37	2,153.37	Bank Coo	de
Property Address:	11350 Beech Tree Rd	02/28/2014	21.53	2,153.37	2,174.90	TOTAL	TAXES DUE
1 7		03/31/2014	43.07	2,153.37	2,196.44		\$2,153.37

Place Jr Joseph E. 11350 Beech Tree Rd Springville, NY 14141



* For Fiscal Year 01/01/2014 to 12/31/2014

* Warrant Date 12/11/2013

Bill No. Sequence No.

000996

Page No.

855 1 of 1

MAKE CHECKS PAYABLE TO:

Patricia R Dashnaw, Tax Coll PO Box 306

716-942-6016 ext 8

West Valley, NY 14171

TO PAY IN PERSON

Ashford Community Center 9377 Route 240 West Valley Jan Tu/Th 8-5 W 5-7 Sat 9-11 Feb Tu 8-2 Th 12-5 Mar Tu 8-2 Th 12-5

Place Richard C Place Susan K 9111 Us Rte 219 West Valley, NY 14171

SWIS S/B/L ADDRESS & LEGAL DESCRIPTION & CK DIGIT

28.002-1-24 042200 Address: 9111 Us Rte 219

Town of: Ashford

West Valley Central School:

NYS Tax & Finance School District Code:

270 - Mfg housing Roll Sect. 1 5.10

Parcel Acreage: Account No.

Bank Code

CNTY 19,991,024 **Estimated State Aid:** 30.500

TOWN 144,476

PROPERTY TAXPAYER'S BILL OF RIGHTS

The Total Assessed Value of this property is:

The Uniform Percentage of Value used to establish assessments in your municipality was: 62.00 The assessor estimates the Full Market Value of this property as of July 1, 2012 was: 49,194

If you feel your assessment is too high, you have the right to seek a reduction in the future. For further information, please talk to your assessor or go to www.cattco.org/real_property. Please note that the period for filing complaints on the above assessment has passed.

Value Tax Purpose Full Value Estimate Value Exemption Exemption Tax Purpose Full Value Estimate

PROPERTY TAXES <u>Taxing Purpose</u>	Total Tax Levy	% Change From <u>Prior Year</u>	Taxable Assessed Value or Units	Rates per \$1000 or per Unit	Tax Amount
County Tax - 2014	1,022,579	5.0	30,500.00	13.406789	408.91
Medicaid	600,078	-2.0	30,500.00	7.867488	239.96
Town Tax - 2014	414,872	36.5	30,500.00	5.419489	165.29
West Valley Fire TOTAL	167,093	0.0	30,500.00	2.094571	63.88
Ashford Light TOTAI	2,311	0.0	30,500.00	.560332	17.09
If 65 or over, and this is your p	rimary residence, you may be				

eligible for a Sr. Citizen exemption. You must apply by 3/1. For more information, call your assessor at 716/942-6016 Town Clerk/Tax Collector Office has been moved to the Front of the building. Please use front door.

Property description(s): 53 05 06

PENALTY SCHEDULE	Penalty/Interest	Amount	Total Due	тот
Due By: 01/31/2014	0.00	895.13	895.13	TOT
02/28/2014	8.95	895.13	904.08	
03/31/2014	17.90	895.13	913.03	

TAL TAXES DUE

\$895.13

Apply For Third Party Notification By: 11/30/2014

CHECK BOX [] AND RETURN ENTIRE BILL FOR RECEIPT

Bill No. 000996 2014 TOWN & COUNTY TAXES 042200 RECEIVER'S STUB 28.002-1-24 Ashford Town of: Pay By: 01/31/2014 Bank Code 0.00 895.13 895.13 School: West Valley Central 02/28/2014 8.95 895.13 904.08 Property Address: 9111 Us Rte 219 TOTAL TAXES DUE 03/31/2014 17.90 895.13 913.03 \$895.13

Place Richard C Place Susan K 9111 Us Rte 219 West Valley, NY 14171



* For Fiscal Year 01/01/2014 to 12/31/2014

* Warrant Date 12/11/2013

Bill No. Sequence No.

000997 856

Page No.

1 of 1

MAKE CHECKS PAYABLE TO:

Patricia R Dashnaw, Tax Coll PO Box 306

West Valley, NY 14171

716-942-6016 ext 8

TO PAY IN PERSON

Ashford Community Center 9377 Route 240 West Valley Jan Tu/Th 8-5 W 5-7 Sat 9-11 Feb Tu 8-2 Th 12-5

Mar Tu 8-2 Th 12-5

Plewucha Barbara D 82 S Nicholas Dr Tonawanda, NY 14150

SWIS S/B/L ADDRESS & LEGAL DESCRIPTION & CK DIGIT

19.001-2-30 042200

Address: Us Rte 219 (Off)

Town of: Ashford

School: West Valley Central

NYS Tax & Finance School District Code:

323 - Vacant rural Roll Sect. 1

34.75

Parcel Acreage: 0589

Account No.

Bank Code

CNTY 19,991,024 **Estimated State Aid:**

19,200

62.00

30.968

TOWN 144,476

PROPERTY TAXPAYER'S BILL OF RIGHTS

The Total Assessed Value of this property is:

The Uniform Percentage of Value used to establish assessments in your municipality was: The assessor estimates the Full Market Value of this property as of July 1, 2012 was:

If you feel your assessment is too high, you have the right to seek a reduction in the future. For further information, please talk to your assessor or go to www.cattco.org/real_property. Please note that the period for filing complaints

on the above assessment has passed.

Value Tax Purpose Full Value Estimate Value Exemption Exemption Tax Purpose Full Value Estimate

PROPERTY TAXES <u>Taxing Purpose</u>	Total Tax Levy	% Change From <u>Prior Year</u>	Taxable Assessed Value or Units	Rates per \$1000 or per Unit	Tax Amount			
County Tax - 2014	1,022,579	5.0	19,200.00	13.406789	257.41			
Medicaid	600,078	-2.0	19,200.00	7.867488	151.06			
Town Tax - 2014	414,872	36.5	19,200.00	5.419489	104.05			
West Valley Fire TOTAL	167,093	0.0	19,200.00	2.094571	40.22			
If 65 or over, and this is your primary residence, you may be								
eligible for a Sr. Citizen exemption.	You must apply by 3/1.							

Property description(s): 10/11 06 07

For more information, call your assessor at 716/942-6016 Town Clerk/Tax Collector Office has been moved to the

Front of the building. Please use front door.

Penaity/Interest	<u>Amount</u>	<u> 1 otai Due</u>
0.00	552.74	552.74
5.53	552.74	558.27
11.05	552.74	563.79
	0.00 5.53	0.00 552.74 5.53 552.74

TOTAL TAXES DUE

\$552.74

Apply For Third Party Notification By: 11/30/2014

CHECK BOX [] AND RETURN ENTIRE BILL FOR RECEIPT

Bill No. 000997 2014 TOWN & COUNTY TAXES 042200 19.001-2-30 RECEIVER'S STUB Ashford Town of: Pay By: 01/31/2014 Bank Code 0.00 552.74 552.74 School: West Valley Central 02/28/2014 5.53 552.74 558.27 Property Address: Us Rte 219 (Off) TOTAL TAXES DUE 03/31/2014 552.74 563.79 11.05 \$552.74

Plewucha Barbara D 82 S Nicholas Dr Tonawanda, NY 14150



* For Fiscal Year 01/01/2014 to 12/31/2014

* Warrant Date 12/11/2013

Bill No. Sequence No.

000998 857

Page No.

1 of 1

MAKE CHECKS PAYABLE TO:

Patricia R Dashnaw, Tax Coll PO Box 306

716-942-6016 ext 8

West Valley, NY 14171

TO PAY IN PERSON

Ashford Community Center 9377 Route 240 West Valley Jan Tu/Th 8-5 W 5-7 Sat 9-11 Feb Tu 8-2 Th 12-5 Mar Tu 8-2 Th 12-5

Ploetz Larry E 8211 Irish Hill Rd West Valley, NY 14171

SWIS S/B/L ADDRESS & LEGAL DESCRIPTION & CK DIGIT

19.002-1-30 042200 Address: Us Rte 219 Town of: Ashford

West Valley Central School:

NYS Tax & Finance School District Code:

482 - Det row bldg Roll Sect. 1

2.03

Parcel Acreage: Account No.

Bank Code

CNTY 19,991,024 **Estimated State Aid:**

126,000

TOWN 144,476

PROPERTY TAXPAYER'S BILL OF RIGHTS The Total Assessed Value of this property is:

The Uniform Percentage of Value used to establish assessments in your municipality was: 62.00 The assessor estimates the Full Market Value of this property as of July 1, 2012 was: 203,226

If you feel your assessment is too high, you have the right to seek a reduction in the future. For further information, please talk to your assessor or go to www.cattco.org/real_property. Please note that the period for filing complaints

on the above assessment has passed. Exemption Value Tax Purpose

Exemption	Value Tax Purpose Full Value Estimate		<u>Exemption</u>	Value	Tax Purpose	Full Value Estimate	

PROPERTY TAXES Taxing Purpose	<u>Total Tax Levy</u>	% Change From <u>Prior Year</u>	Taxable Assessed Value or Units	Rates per \$1000 or per Unit	Tax Amount
County Tax - 2014	1,022,579	5.0	126,000.00	13.406789	1,689.26
Medicaid	600,078	-2.0	126,000.00	7.867488	991.30
Town Tax - 2014	414,872	36.5	126,000.00	5.419489	682.86
West Valley Fire TOTA	AL 167,093	0.0	126,000.00	2.094571	263.92
If 65 or over, and this is your	primary residence, you may be				
eligible for a Sr. Citizen exen	nption. You must apply by 3/1.				
For more information, call yo					
Town Clerk/Tax Collector Of	ffice has been moved to the				

Property description(s): 75 06 06

Front of the building. Please use front door.

PENALTY SCHEDULE	renaity/interest	Amount	Total Due
Due By: 01/31/2014	0.00	3,627.34	3,627.34
02/28/2014	36.27	3,627.34	3,663.61
03/31/2014	72.55	3,627.34	3,699.89

TOTAL TAXES DUE

\$3,627.34

Apply For Third Party Notification By: 11/30/2014

CHECK BOX [] AND RETURN ENTIRE BILL FOR RECEIPT

Bill No. 000998 2014 TOWN & COUNTY TAXES 042200 RECEIVER'S STUB 19.002-1-30 Ashford Town of: Pay By: 01/31/2014 **Bank Code** 0.00 3,627,34 3,627.34 School: West Valley Central 02/28/2014 36.27 3,627.34 3,663.61 Property Address: Us Rte 219 TOTAL TAXES DUE 03/31/2014 3,627.34 3,699.89 72.55 \$3,627.34

Ploetz Larry E 8211 Irish Hill Rd West Valley, NY 14171



* For Fiscal Year 01/01/2014 to 12/31/2014

* Warrant Date 12/11/2013

Bill No. Sequence No.

001000 858

Page No. 1 of 1

MAKE CHECKS PAYABLE TO:

Patricia R Dashnaw, Tax Coll PO Box 306

West Valley, NY 14171 716-942-6016 ext 8

TO PAY IN PERSON

Ashford Community Center 9377 Route 240 West Valley Jan Tu/Th 8-5 W 5-7 Sat 9-11 Feb Tu 8-2 Th 12-5 Mar Tu 8-2 Th 12-5

Pohlman Donna M 4864 Clinton St

West Seneca, NY 14224

SWIS S/B/L ADDRESS & LEGAL DESCRIPTION & CK DIGIT

29.003-1-22.3 042200 Address: Hebdon Rd Town of: Ashford

West Valley Central School:

NYS Tax & Finance School District Code:

12,800

62.00

20,645

314 - Rural vac<10 Roll Sect. 1

8.15

Parcel Acreage:

Account No.

Estimated State Aid:

Bank Code

CNTY 19,991,024

TOWN 144,476

PROPERTY TAXPAYER'S BILL OF RIGHTS

The Total Assessed Value of this property is:

Town Clerk/Tax Collector Office has been moved to the

Front of the building. Please use front door.

The Uniform Percentage of Value used to establish assessments in your municipality was: The assessor estimates the Full Market Value of this property as of July 1, 2012 was:

If you feel your assessment is too high, you have the right to seek a reduction in the future. For further information, please talk to your assessor or go to www.cattco.org/real_property. Please note that the period for filing complaints on the above assessment has passed.

Value Tax Purpose Full Value Estimate Value Exemption Exemption Tax Purpose Full Value Estimate

PROPERTY TAXES <u>Taxing Purpose</u>	Total Tax Levy	% Change From <u>Prior Year</u>	Taxable Assessed Value or Units	Rates per \$1000 or per Unit	Tax Amount
County Tax - 2014	1,022,579	5.0	12,800.00	13.406789	171.61
Medicaid	600,078	-2.0	12,800.00	7.867488	100.70
Town Tax - 2014	414,872	36.5	12,800.00	5.419489	69.37
West Valley Fire TOTAL	167,093	0.0	12,800.00	2.094571	26.81
If 65 or over, and this is your prima	ary residence, you may be				
eligible for a Sr. Citizen exemption	n. You must apply by 3/1.				
For more information, call your ass	sessor at 716/942-6016				

Property description(s): 36 05 06

PENALTY SCHEDULE	Penalty/Interest	Amount	Total Due
Due By: 01/31/2014	0.00	368.49	368.49
02/28/2014	3.68	368.49	372.17
03/31/2014	7.37	368.49	375.86

TOTAL TAXES DUE

\$368.49

Apply For Third Party Notification By: 11/30/2014

CHECK BOX [] AND RETURN ENTIRE BILL FOR RECEIPT

Bill No. 001000 2014 TOWN & COUNTY TAXES 042200 29.003-1-22.3 RECEIVER'S STUB Ashford Town of: Pay By: 01/31/2014 **Bank Code** 0.00 368.49 368.49 School: West Valley Central 02/28/2014 3.68 368.49 372.17 Property Address: Hebdon Rd TOTAL TAXES DUE 03/31/2014 7.37 368.49 375.86 \$368.49

Pohlman Donna M 4864 Clinton St West Seneca, NY 14224



* For Fiscal Year 01/01/2014 to 12/31/2014

* Warrant Date 12/11/2013

Bill No. Sequence No.

001001

859

Page No. 1 of 1

MAKE CHECKS PAYABLE TO:

Patricia R Dashnaw, Tax Coll PO Box 306

West Valley, NY 14171

716-942-6016 ext 8

TO PAY IN PERSON

Ashford Community Center 9377 Route 240 West Valley Jan Tu/Th 8-5 W 5-7 Sat 9-11 Feb Tu 8-2 Th 12-5 Mar Tu 8-2 Th 12-5

Pokorski Alice J Pokorski Shawn S 6109 Bond Rd

West Valley, NY 14171

SWIS S/B/L ADDRESS & LEGAL DESCRIPTION & CK DIGIT

11.001-1-3 042200 Address: 6109 Bond Rd Town of: Ashford Griffith Institute School:

NYS Tax & Finance School District Code:

57,800

62.00

93,226

210 - 1 Family Res Roll Sect. 1 **Parcel Dimensions:** 190.00 X 220.00

Account No.

Bank Code

Estimated State Aid:

CNTY 19,991,024

TOWN 144,476

PROPERTY TAXPAYER'S BILL OF RIGHTS

The Total Assessed Value of this property is:

The Uniform Percentage of Value used to establish assessments in your municipality was: The assessor estimates the Full Market Value of this property as of July 1, 2012 was:

If you feel your assessment is too high, you have the right to seek a reduction in the future. For further information, please talk to your assessor or go to www.cattco.org/real_property. Please note that the period for filing complaints

on the above assessment has passed.

Town Clerk/Tax Collector Office has been moved to the

Front of the building. Please use front door.

Exemption	<u>Value</u>	Tax Purpose	Full Value Estimate	Exemption	Value	Tax Purpose	Full Value Estimate
------------------	--------------	-------------	---------------------	------------------	-------	-------------	---------------------

PROPERTY TAXES Taxing Purpose	<u>Total Tax Levy</u>	% Change From <u>Prior Year</u>	Taxable Assessed Value or Units	Rates per \$1000 or per Unit	Tax Amount
County Tax - 2014	1,022,579	5.0	57,800.00	13.406789	774.91
Medicaid	600,078	-2.0	57,800.00	7.867488	454.74
Town Tax - 2014	414,872	36.5	57,800.00	5.419489	313.25
West Valley Fire TO	OTAL 167,093	0.0	57,800.00	2.094571	121.07
If 65 or over, and this is yo	our primary residence, you may	be			
eligible for a Sr. Citizen ex	xemption. You must apply by 3	3/1.			
For more information, call	your assessor at 716/942-6016				

Property description(s): 65 06 06

PENALTY SCHEDULE	renaity/interest	Amount	1 otal Due	Т
Due By: 01/31/2014	0.00	1,663.97	1,663.97	I
02/28/2014	16.64	1,663.97	1,680.61	
03/31/2014	33.28	1,663.97	1,697.25	

FOTAL TAXES DUE

\$1,663.97

Apply For Third Party Notification By: 11/30/2014

CHECK BOX [] AND RETURN ENTIRE BILL FOR RECEIPT

Bill No. 001001 2014 TOWN & COUNTY TAXES 042200 RECEIVER'S STUB 11.001-1-3 Ashford Town of: Pay By: 01/31/2014 **Bank Code** 0.00 1,663.97 1.663.97 School: Griffith Institute 02/28/2014 16.64 1,663.97 1,680.61 6109 Bond Rd TOTAL TAXES DUE Property Address: 03/31/2014 1,663.97 1,697.25 33.28 \$1,663.97

Pokorski Alice J Pokorski Shawn S 6109 Bond Rd West Valley, NY 14171



* For Fiscal Year 01/01/2014 to 12/31/2014

* Warrant Date 12/11/2013

Bill No. Sequence No.

49.50

Page No.

001002

860 1 of 1

MAKE CHECKS PAYABLE TO:

Patricia R Dashnaw, Tax Coll PO Box 306

716-942-6016 ext 8

West Valley, NY 14171

TO PAY IN PERSON

Ashford Community Center 9377 Route 240 West Valley Jan Tu/Th 8-5 W 5-7 Sat 9-11 Feb Tu 8-2 Th 12-5 Mar Tu 8-2 Th 12-5

Pollinger Robert C Loretto Terry D 4690 Edgewood Ter Eden, NY 14057

SWIS S/B/L ADDRESS & LEGAL DESCRIPTION & CK DIGIT

28.004-2-19.2 042200 Address: 8985 Hebdon Rd

Town of: Ashford

West Valley Central School:

NYS Tax & Finance School District Code:

312 - Vac w/imprv Roll Sect. 1

Parcel Acreage:

Account No.

Bank Code

Estimated State Aid:

CNTY 19,991,024

TOWN 144,476

PROPERTY TAXPAYER'S BILL OF RIGHTS The Total Assessed Value of this property is:

23,700 The Uniform Percentage of Value used to establish assessments in your municipality was: 62.00 The assessor estimates the Full Market Value of this property as of July 1, 2012 was: 38,226

If you feel your assessment is too high, you have the right to seek a reduction in the future. For further information, please talk to your assessor or go to www.cattco.org/real_property. Please note that the period for filing complaints on the above assessment has passed.

Exemption	<u>Value</u>	Tax Purpose	Full Value Estimate	Exemption	Value	Tax Purpose	Full Value Estimate
------------------	--------------	-------------	---------------------	------------------	-------	-------------	---------------------

PROPERTY TAXES Taxing Purpose	<u>Total Tax Levy</u>	% Change From <u>Prior Year</u>	Taxable Assessed Value or Units	Rates per \$1000 or per Unit	Tax Amount
County Tax - 2014	1,022,579	5.0	23,700.00	13.406789	317.74
Medicaid	600,078	-2.0	23,700.00	7.867488	186.46
Town Tax - 2014	414,872	36.5	23,700.00	5.419489	128.44
West Valley Fire TOTAL	L 167,093	0.0	23,700.00	2.094571	49.64
If 65 or over, and this is your p	orimary residence, you may be				
eligible for a Sr. Citizen exemp	otion. You must apply by 3/1.				
For more information, call you	r assessor at 716/942-6016				
Town Clerk/Tax Collector Off	ice has been moved to the				

Property description(s): 44,5,6

Front of the building. Please use front door.

PENALTY SCHEDULE	Penalty/Interest	Amount	Total Due	TOTAL TAVES DUE
Due By: 01/31/2014	0.00	682.28	682.28	TOTAL TAXES DUE
02/28/2014	6.82	682.28	689.10	
03/31/2014	13.65	682.28	695.93	

\$682.28

Apply For Third Party Notification By: 11/30/2014

CHECK BOX [] AND RETURN ENTIRE BILL FOR RECEIPT

Bill No. 001002 2014 TOWN & COUNTY TAXES 042200 28.004-2-19.2 RECEIVER'S STUB Ashford Town of: Pay By: 01/31/2014 **Bank Code** 0.00 682.28 682.28 School: West Valley Central 02/28/2014 6.82 682.28 689.10 Property Address: 8985 Hebdon Rd TOTAL TAXES DUE 03/31/2014 682.28 695.93 13.65 \$682.28

Pollinger Robert C Loretto Terry D 4690 Edgewood Ter Eden, NY 14057



* For Fiscal Year 01/01/2014 to 12/31/2014

* Warrant Date 12/11/2013

Bill No. Sequence No.

001003 861

Page No.

1 of 1

MAKE CHECKS PAYABLE TO:

Patricia R Dashnaw, Tax Coll PO Box 306

716-942-6016 ext 8

West Valley, NY 14171

TO PAY IN PERSON

Ashford Community Center 9377 Route 240 West Valley Jan Tu/Th 8-5 W 5-7 Sat 9-11 Feb Tu 8-2 Th 12-5 Mar Tu 8-2 Th 12-5

Potter Audrey M 5368 Felton Hill Rd West Valley, NY 14171

SWIS S/B/L ADDRESS & LEGAL DESCRIPTION & CK DIGIT

29.007-1-22 042200

Address: 5366 Felton Hill Rd

Town of: Ashford

West Valley Central School:

NYS Tax & Finance School District Code:

51.000

62.00

82,258

210 - 1 Family Res Roll Sect. 1 **Parcel Dimensions:**

Account No.

49.00 X 305.00

Bank Code

Estimated State Aid:

CNTY 19,991,024

TOWN 144,476

PROPERTY TAXPAYER'S BILL OF RIGHTS

The Total Assessed Value of this property is:

The Uniform Percentage of Value used to establish assessments in your municipality was:

The assessor estimates the Full Market Value of this property as of July 1, 2012 was:

on the above assessment has passed.

If you feel your assessment is too high, you have the right to seek a reduction in the future. For further information, please talk to your assessor or go to www.cattco.org/real_property. Please note that the period for filing complaints

Exemption	<u>Value</u>	Tax Purpose	Full Value Estimate	Exemption	Value	Tax Purpose	Full Value Estimate
------------------	--------------	-------------	---------------------	------------------	-------	-------------	---------------------

PROPERTY TAXES <u>Taxing Purpose</u>	<u>.</u>	Total Tax Levy	% Change From <u>Prior Year</u>	Taxable Assessed Value or Units	Rates per \$1000 or per Unit	Tax Amount
County Tax - 2014		1,022,579	5.0	51,000.00	13.406789	683.75
Medicaid		600,078	-2.0	51,000.00	7.867488	401.24
Town Tax - 2014		414,872	36.5	51,000.00	5.419489	276.39
West Valley Fire	TOTAL	167,093	0.0	51,000.00	2.094571	106.82
West Valley Light	TOTAL	9,239	0.0	51,000.00	.743235	37.90
If 65 or over, and this	is your prim	ary residence, you may be				
eligible for a Sr. Citize	en exemption	n. You must apply by 3/1.				
For more information,	call your as	sessor at 716/942-6016				
Town Clerk/Tax Colle	ctor Office	has been moved to the				

Property description(s): 15 05 06

Front of the building. Please use front door.

PENALTY SCHEDULE	renaity/interest	Amount	<u> 1 otai Due</u>
Due By: 01/31/2014	0.00	1,506.10	1,506.10
02/28/2014	15.06	1,506.10	1,521.16
03/31/2014	30.12	1,506.10	1,536.22

TOTAL TAXES DUE

\$1,506.10

Apply For Third Party Notification By: 11/30/2014

CHECK BOX [] AND RETURN ENTIRE BILL FOR RECEIPT

Bill No. 001003 2014 TOWN & COUNTY TAXES 042200 RECEIVER'S STUB 29.007-1-22 Ashford Town of: Pay By: 01/31/2014 **Bank Code** 0.00 1.506.10 1,506.10 School: West Valley Central 02/28/2014 15.06 1,506.10 1,521.16 Property Address: 5366 Felton Hill Rd TOTAL TAXES DUE 03/31/2014 30.12 1,506.10 1,536.22 \$1,506.10

Potter Audrey M 5368 Felton Hill Rd West Valley, NY 14171



* For Fiscal Year 01/01/2014 to 12/31/2014

* Warrant Date 12/11/2013

Bill No. Sequence No.

001004

Page No.

MAKE CHECKS PAYABLE TO:

Patricia R Dashnaw, Tax Coll PO Box 306

West Valley, NY 14171

716-942-6016 ext 8

TO PAY IN PERSON

Ashford Community Center 9377 Route 240 West Valley Jan Tu/Th 8-5 W 5-7 Sat 9-11

Feb Tu 8-2 Th 12-5 Mar Tu 8-2 Th 12-5

Potter Robert L 5368 Felton Hill Rd West Valley, NY 14171

SWIS S/B/L ADDRESS & LEGAL DESCRIPTION & CK DIGIT

29.007-1-24.2 042200

Address: 5368 Felton Hill Rd

Town of: Ashford

West Valley Central School:

NYS Tax & Finance School District Code:

77,400

62.00

124.839

210 - 1 Family Res Roll Sect. 1 **Parcel Dimensions:**

Account No.

60.00 X 305.00

Bank Code

Estimated State Aid:

CNTY 19,991,024

TOWN 144,476

PROPERTY TAXPAYER'S BILL OF RIGHTS

The Total Assessed Value of this property is:

The Uniform Percentage of Value used to establish assessments in your municipality was:

The assessor estimates the Full Market Value of this property as of July 1, 2012 was:

If you feel your assessment is too high, you have the right to seek a reduction in the future. For further information, please talk to your assessor or go to www.cattco.org/real_property. Please note that the period for filing complaints

on the above assessment has passed.

Value Tax Purpose Full Value Estimate Value Exemption Exemption Tax Purpose Full Value Estimate

PROPERTY TAXES <u>Taxing Purpose</u>		Total Tax Levy	% Change From <u>Prior Year</u>	Taxable Assessed Value or Units	Rates per \$1000 or per Unit	Tax Amount	
County Tax - 2014		1,022,579	5.0	77,400.00	13.406789	1,037.69	
Medicaid		600,078	-2.0	77,400.00	7.867488	608.94	
Town Tax - 2014		414,872	36.5	77,400.00	5.419489	419.47	
West Valley Fire	TOTAL	167,093	0.0	77,400.00	2.094571	162.12	
West Valley Light	TOTAL	9,239	0.0	77,400.00	.743235	57.53	
If 65 or over, and this is your primary residence, you may be							

For more information, call your assessor at 716/942-6016 Town Clerk/Tax Collector Office has been moved to the Front of the building. Please use front door.

eligible for a Sr. Citizen exemption. You must apply by 3/1.

Property description(s): 15 05 06

Penaity/Interest	<u>Amount</u>	<u> 1 otai Due</u>
0.00	2,285.75	2,285.75
22.86	2,285.75	2,308.61
45.72	2,285.75	2,331.47
	0.00 22.86	0.00 2,285.75 22.86 2,285.75

TOTAL TAXES DUE

\$2,285.75

Apply For Third Party Notification By: 11/30/2014

CHECK BOX [] AND RETURN ENTIRE BILL FOR RECEIPT

2014 TOWN & COUNTY TAXES RECEIVER'S STUB

Pay By: 01/31/2014 0.00 2,285,75 02/28/2014 22.86 2,285.75 03/31/2014 45.72 2,285.75

2,285,75 2,308.61 2,331.47

Bill No. 001004 042200 29.007-1-24.2

Bank Code

TOTAL TAXES DUE

\$2,285.75

Potter Robert L 5368 Felton Hill Rd West Valley, NY 14171

Town of:

School:

Property Address:

Ashford

West Valley Central

5368 Felton Hill Rd



* For Fiscal Year 01/01/2014 to 12/31/2014

* Warrant Date 12/11/2013

Bill No. Sequence No.

3.40

001005 863

Page No. 1 of 1

MAKE CHECKS PAYABLE TO:

Patricia R Dashnaw, Tax Coll PO Box 306

West Valley, NY 14171 716-942-6016 ext 8

TO PAY IN PERSON

Ashford Community Center 9377 Route 240 West Valley Jan Tu/Th 8-5 W 5-7 Sat 9-11 Feb Tu 8-2 Th 12-5 Mar Tu 8-2 Th 12-5

Powell Deborah E 5010 Bigelow Rd

SWIS S/B/L ADDRESS & LEGAL DESCRIPTION & CK DIGIT

11.004-2-10.2 042200 Address: Bigelow Rd Town of: Ashford

School: West Valley Central

NYS Tax & Finance School District Code:

314 - Rural vac<10 Roll Sect. 1

Parcel Acreage:

Account No.

Bank Code

CNTY 19,991,024 **Estimated State Aid:**

6,100

TOWN 144,476

PROPERTY TAXPAYER'S BILL OF RIGHTS

West Valley, NY 14171

The Total Assessed Value of this property is:

Town Clerk/Tax Collector Office has been moved to the

Front of the building. Please use front door.

The Uniform Percentage of Value used to establish assessments in your municipality was: 62.00 The assessor estimates the Full Market Value of this property as of July 1, 2012 was: 9,839

If you feel your assessment is too high, you have the right to seek a reduction in the future. For further information, please talk to your assessor or go to www.cattco.org/real_property. Please note that the period for filing complaints on the above assessment has passed.

Value Tax Purpose Full Value Estimate Value Exemption Exemption Tax Purpose Full Value Estimate

PROPERTY TAXES Taxing Purpose	<u>s</u>	<u>Total Tax Levy</u>	% Change From <u>Prior Year</u>	Taxable Assessed Value or Units	Rates per \$1000 or per Unit	Tax Amount	
County Tax - 2014		1,022,579	5.0	6,100.00	13.406789	81.78	
Medicaid		600,078	-2.0	6,100.00	7.867488	47.99	
Town Tax - 2014		414,872	36.5	6,100.00	5.419489	33.06	
West Valley Fire	TOTAL	167,093	0.0	6,100.00	2.094571	12.78	
If 65 or over, and this is your primary residence, you may be							
eligible for a Sr. Citizen exemption. You must apply by 3/1.							
For more information	, call your ass	sessor at 716/942-6016					

Property description(s): 37 06 06

Penalty/Interest	<u>Amount</u>	Total Due
0.00	175.61	175.61
1.76	175.61	177.37
3.51	175.61	179.12
	0.00 1.76	0.00 175.61 1.76 175.61

TOTAL TAXES DUE

\$175.61

Apply For Third Party Notification By: 11/30/2014

CHECK BOX [] AND RETURN ENTIRE BILL FOR RECEIPT

Bill No. 001005 2014 TOWN & COUNTY TAXES 042200 11.004-2-10.2 RECEIVER'S STUB Ashford Town of: Pay By: 01/31/2014 **Bank Code** 0.00 175.61 175.61 School: West Valley Central 02/28/2014 1.76 175.61 177.37 Property Address: Bigelow Rd TOTAL TAXES DUE 03/31/2014 179.12 3.51 175.61 \$175.61

Powell Deborah E 5010 Bigelow Rd West Valley, NY 14171



* For Fiscal Year 01/01/2014 to 12/31/2014

* Warrant Date 12/11/2013

Bill No. Sequence No. Page No.

001007

1 of 1

864

MAKE CHECKS PAYABLE TO:

Patricia R Dashnaw, Tax Coll PO Box 306

West Valley, NY 14171

716-942-6016 ext 8

TO PAY IN PERSON

Ashford Community Center 9377 Route 240 West Valley Jan Tu/Th 8-5 W 5-7 Sat 9-11 Feb Tu 8-2 Th 12-5

Mar Tu 8-2 Th 12-5

Powers Jill E 669 Mapleview Rd

Cheektowaga, NY 14225-1738

SWIS S/B/L ADDRESS & LEGAL DESCRIPTION & CK DIGIT

20.002-3-9.1 042200 Address: Gooseneck Rd

Town of: Ashford

West Valley Central School:

NYS Tax & Finance School District Code:

20,400

62.00

32,903

322 - Rural vac>10 Roll Sect. 1

Parcel Acreage:

Account No.

Bank Code

CNTY 19,991,024 **Estimated State Aid:**

31.30

TOWN 144,476

PROPERTY TAXPAYER'S BILL OF RIGHTS

The Total Assessed Value of this property is:

The Uniform Percentage of Value used to establish assessments in your municipality was: The assessor estimates the Full Market Value of this property as of July 1, 2012 was:

If you feel your assessment is too high, you have the right to seek a reduction in the future. For further information, please talk to your assessor or go to www.cattco.org/real_property. Please note that the period for filing complaints

on the above assessment has passed.

on the above assessment has passed.							
Exemption	Value	Tax Purpose	Full Value Estimate	Exemption	Value	Tax Purpose	Full Value Estimate

PROPERTY TAXES Taxing Purpose	Total Tax Levy	% Change From <u>Prior Year</u>	Taxable Assessed Value or Units	Rates per \$1000 or per Unit	Tax Amount	
County Tax - 2014	1,022,579	5.0	20,400.00	13.406789	273.50	
Medicaid	600,078	-2.0	20,400.00	7.867488	160.50	
Town Tax - 2014	414,872	36.5	20,400.00	5.419489	110.56	
West Valley Fire TOTAL	167,093	0.0	20,400.00	2.094571	42.73	
If 65 or over, and this is your prima	ry residence, you may be					
eligible for a Sr. Citizen exemption. You must apply by 3/1.						
For more information, call your assessor at 716/942-6016						
Town Clerk/Tax Collector Office ha	as been moved to the					

Property description(s): 43 06 06

Front of the building. Please use front door.

PENALTY SCHEDULE	Penalty/Interest	Amount	Total Due	TOTAL TAXES DIE	
Due By: 01/31/2014	0.00	587.29	587.29	TOTAL TAXES DUE	
02/28/2014	5.87	587.29	593.16		
03/31/2014	11.75	587.29	599.04		

\$587.29

Apply For Third Party Notification By: 11/30/2014

CHECK BOX [] AND RETURN ENTIRE BILL FOR RECEIPT

Bill No. 001007 2014 TOWN & COUNTY TAXES 042200 20.002-3-9.1 RECEIVER'S STUB Ashford Town of: **Bank Code** Pay By: 01/31/2014 0.00 587.29 587.29 School: West Valley Central 02/28/2014 5.87 587.29 593.16 Property Address: Gooseneck Rd TOTAL TAXES DUE 03/31/2014 587.29 599.04 11.75 \$587.29

Powers Jill E 669 Mapleview Rd Cheektowaga, NY 14225-1738



* For Fiscal Year 01/01/2014 to 12/31/2014

* Warrant Date 12/11/2013

Bill No. Sequence No.

001008 865

Page No. 1 of 1

MAKE CHECKS PAYABLE TO:

Patricia R Dashnaw, Tax Coll

West Valley, NY 14171

716-942-6016 ext 8

PO Box 306

TO PAY IN PERSON

Ashford Community Center 9377 Route 240 West Valley Jan Tu/Th 8-5 W 5-7 Sat 9-11

Feb Tu 8-2 Th 12-5

Mar Tu 8-2 Th 12-5

Prentis Truman J Jr Prentis Karen H 111 Hillside Ave Orchard Park, NY 14127 SWIS S/B/L ADDRESS & LEGAL DESCRIPTION & CK DIGIT

042200 19.004-1-1.3 Address: Co Rd 12 (Off)

Town of: Ashford

West Valley Central School:

NYS Tax & Finance School District Code:

Roll Sect. 1 314 - Rural vac<10

5.00

Parcel Acreage: Account No.

Bank Code

CNTY 19,991,024 **Estimated State Aid:**

2,000

62.00

3,226

TOWN 144,476

The Total Assessed Value of this property is: The Uniform Percentage of Value used to establish assessments in your municipality was: The assessor estimates the Full Market Value of this property as of July 1, 2012 was:

If you feel your assessment is too high, you have the right to seek a reduction in the future. For further information, please talk to your assessor or go to www.cattco.org/real_property. Please note that the period for filing complaints

on the above assessment has passed.

Town Clerk/Tax Collector Office has been moved to the

Front of the building. Please use front door.

PROPERTY TAXPAYER'S BILL OF RIGHTS

Value Tax Purpose Full Value Estimate Value Tax Purpose Exemption Exemption Full Value Estimate

PROPERTY TAXES <u>Taxing Purpose</u>	Total Tax Levy	% Change From <u>Prior Year</u>	Taxable Assessed Value or Units	Rates per \$1000 or per Unit	Tax Amount		
County Tax - 2014	1,022,579	5.0	2,000.00	13.406789	26.81		
Medicaid	600,078	-2.0	2,000.00	7.867488	15.73		
Town Tax - 2014	414,872	36.5	2,000.00	5.419489	10.84		
West Valley Fire TOTAL	167,093	0.0	2,000.00	2.094571	4.19		
If 65 or over, and this is your primary residence, you may be							
eligible for a Sr. Citizen exemption. You must apply by 3/1.							
For more information, call your as	ssessor at 716/942-6016						

Property description(s): 08-05-07

PENALTY SCHEDULE	Penalty/Interest	Amount	Total Due	TOTAL TAVECDUE
Due By: 01/31/2014	0.00	57.57	57.57	TOTAL TAXES DUE
02/28/2014	0.58	57.57	58.15	
03/31/2014	1.15	57.57	58.72	

\$57.57

Apply For Third Party Notification By: 11/30/2014

CHECK BOX [] AND RETURN ENTIRE BILL FOR RECEIPT

		2014 TOWN & 0	COUNTY TA	XES		Bill No. 001008
Town of:	Ashford	RECEIVER'S	S STUB			042200 19.004-1-1.3
School:	West Valley Central	Pay By: 01/31/2014	0.00	57.57	57.57	Bank Code
Property Address:	Co Rd 12 (Off)	02/28/2014	0.58	57.57	58.15	TOTAL TAXES DUE
1	00 Ha 12 (0H)	03/31/2014	1.15	57.57	58.72	\$57.57

Prentis Truman J Jr Prentis Karen H 111 Hillside Ave Orchard Park, NY 14127



* For Fiscal Year 01/01/2014 to 12/31/2014

* Warrant Date 12/11/2013

Bill No. Sequence No.

001009 866 1 of 1

Page No.

MAKE CHECKS PAYABLE TO:

Patricia R Dashnaw, Tax Coll PO Box 306

West Valley, NY 14171

716-942-6016 ext 8

TO PAY IN PERSON

Ashford Community Center 9377 Route 240 West Valley Jan Tu/Th 8-5 W 5-7 Sat 9-11

Feb Tu 8-2 Th 12-5 Mar Tu 8-2 Th 12-5

Preston Jack Ross **Preston Dolores** 10493 Rock Springs Rd West Valley, NY 14171 SWIS S/B/L ADDRESS & LEGAL DESCRIPTION & CK DIGIT

10.004-1-23.2 042200

Address: 10493 Rock Springs Rd

Town of: Ashford

Griffith Institute School:

NYS Tax & Finance School District Code:

240 - Rural res Roll Sect. 1 6.09

Parcel Acreage: Account No.

Bank Code

CNTY 19,991,024 **Estimated State Aid:**

56,400

62.00

90,968

TOWN 144,476

PROPERTY TAXPAYER'S BILL OF RIGHTS

The Total Assessed Value of this property is:

The Uniform Percentage of Value used to establish assessments in your municipality was:

The assessor estimates the Full Market Value of this property as of July 1, 2012 was:

If you feel your assessment is too high, you have the right to seek a reduction in the future. For further information, please talk to your assessor or go to www.cattco.org/real_property. Please note that the period for filing complaints

on the above assessment has passed.

Exemption	<u>Value</u> <u>Tax Purpose</u>	Full Value Estimate	<u>Exemption</u>	<u>Value</u> <u>Tax Purpose</u>	Full Value Estimate
Aged C/t/s	28,200 COUNTY	45,484	Aged C/t/s	28,200 TOWN	45,484

PROPERTY TAXES Taxing Purpose		Total Tax Levy	% Change From Prior Year	Taxable Assessed Value or Units	Rates per \$1000 or per Unit	Tax Amount
County Tax - 2014		1,022,579	5.0	28,200.00	13.406789	378.07
Medicaid		600,078	-2.0	28,200.00	7.867488	221.86
Town Tax - 2014		414,872	36.5	28,200.00	5.419489	152.83
West Valley Fire	TOTAL	167,093	0.0	56,400.00	2.094571	118.13
If 65 or over, and this i	s your primary	residence, you may be				
eligible for a Sr. Citize	eligible for a Sr. Citizen exemption. You must apply by 3/1.					
For more information,	For more information, call your assessor at 716/942-6016					
Town Clerk/Tax Collect	ctor Office has	been moved to the				

Property description(s): 68 06 06 NRF

Front of the building. Please use front door.

PENALTY SCHEDULE	Penalty/Interest	Amount	Total Due
Due By: 01/31/2014	0.00	870.89	870.89
02/28/2014	8.71	870.89	879.60
03/31/2014	17.42	870.89	888.31

TOTAL TAXES DUE

\$870.89

001009

\$870.89

Apply For Third Party Notification By: 11/30/2014

CHECK BOX [] AND RETURN ENTIRE BILL FOR RECEIPT

Bill No. 2014 TOWN & COUNTY TAXES 042200 10.004-1-23.2 RECEIVER'S STUB Ashford Town of: Pay By: 01/31/2014 0.00 870.89 870.89 School: Griffith Institute Property Address: 10493 Rock Springs Rd

Bank Code 02/28/2014 8.71 870.89 879.60 TOTAL TAXES DUE 03/31/2014 870.89 888.31 17.42

Preston Jack Ross Preston Dolores 10493 Rock Springs Rd West Valley, NY 14171



* For Fiscal Year 01/01/2014 to 12/31/2014

* Warrant Date 12/11/2013

Bill No. Sequence No.

001010

Roll Sect. 1

Page No.

867 1 of 1

MAKE CHECKS PAYABLE TO:

Patricia R Dashnaw, Tax Coll PO Box 306

West Valley, NY 14171 716-942-6016 ext 8

TO PAY IN PERSON

Ashford Community Center 9377 Route 240 West Valley Jan Tu/Th 8-5 W 5-7 Sat 9-11 Feb Tu 8-2 Th 12-5

Mar Tu 8-2 Th 12-5

Preston Jack Ross-Dolores 10493 Rock Springs Rd West Valley, NY 14171

SWIS S/B/L ADDRESS & LEGAL DESCRIPTION & CK DIGIT

10.004-1-16.1 042200

Address: Rock Springs Rd

Town of: Ashford

Griffith Institute School:

NYS Tax & Finance School District Code:

6,000

62.00

9,677

322 - Rural vac>10 Parcel Acreage:

10.94

Account No.

Bank Code

Estimated State Aid:

CNTY 19,991,024

TOWN 144,476

PROPERTY TAXPAYER'S BILL OF RIGHTS

The Total Assessed Value of this property is:

The Uniform Percentage of Value used to establish assessments in your municipality was:

The assessor estimates the Full Market Value of this property as of July 1, 2012 was:

If you feel your assessment is too high, you have the right to seek a reduction in the future. For further information, please talk to your assessor or go to www.cattco.org/real_property. Please note that the period for filing complaints

on the above assessment has passed.

For more information, call your assessor at 716/942-6016 Town Clerk/Tax Collector Office has been moved to the

Value Tax Purpose Full Value Estimate Value Exemption Exemption Tax Purpose Full Value Estimate

PROPERTY TAXES Taxing Purpose	Total Tax Levy	% Change From Prior Year	Taxable Assessed Value or Units	Rates per \$1000 or per Unit	Tax Amount	
	<u></u>					
County Tax - 2014	1,022,579	5.0	6,000.00	13.406789	80.44	
Medicaid	600,078	-2.0	6,000.00	7.867488	47.20	
Town Tax - 2014	414,872	36.5	6,000.00	5.419489	32.52	
West Valley Fire TOTAL	167,093	0.0	6,000.00	2.094571	12.57	
If 65 or over, and this is your primary residence, you may be						
eligible for a Sr. Citizen exemption	eligible for a Sr. Citizen exemption. You must apply by 3/1.					

Property description(s): 68 -06 -06

Front of the building. Please use front door.

Penalty/Interest	Amount	<u> 1 otal Due</u>
0.00	172.73	172.73
1.73	172.73	174.46
3.45	172.73	176.18
	0.00 1.73	0.00 172.73 1.73 172.73

TOTAL TAXES DUE

\$172.73

Apply For Third Party Notification By: 11/30/2014

CHECK BOX [] AND RETURN ENTIRE BILL FOR RECEIPT

Bill No. 2014 TOWN & COUNTY TAXES 001010 042200 10.004-1-16.1 RECEIVER'S STUB Ashford Town of: Pay By: 01/31/2014 Bank Code 0.00 172.73 172.73 School: Griffith Institute 02/28/2014 1.73 172.73 174.46 Property Address: TOTAL TAXES DUE Rock Springs Rd 03/31/2014 172.73 176.18 3.45 \$172.73

Preston Jack Ross-Dolores 10493 Rock Springs Rd West Valley, NY 14171



* For Fiscal Year 01/01/2014 to 12/31/2014

* Warrant Date 12/11/2013

Bill No. Sequence No.

001011

868

Page No. 1 of 1

MAKE CHECKS PAYABLE TO:

Patricia R Dashnaw, Tax Coll PO Box 306

West Valley, NY 14171

716-942-6016 ext 8

TO PAY IN PERSON

Ashford Community Center 9377 Route 240 West Valley Jan Tu/Th 8-5 W 5-7 Sat 9-11

Feb Tu 8-2 Th 12-5 Mar Tu 8-2 Th 12-5

Preston Richard R Preston Nancy S 9224 Rte 240 West Valley, NY 14171 SWIS S/B/L ADDRESS & LEGAL DESCRIPTION & CK DIGIT

29.011-2-25 042200

Address: 9224 Nys Rte 240

Town of: Ashford

School: West Valley Central

NYS Tax & Finance School District Code:

210 - 1 Family Res Roll Sect. 1 1.25

76,800

62.00

123.871

Parcel Acreage: Account No.

Bank Code

Estimated State Aid:

CNTY 19,991,024

TOWN 144,476

PROPERTY TAXPAYER'S BILL OF RIGHTS

The Total Assessed Value of this property is:

The Uniform Percentage of Value used to establish assessments in your municipality was: The assessor estimates the Full Market Value of this property as of July 1, 2012 was:

If you feel your assessment is too high, you have the right to seek a reduction in the future. For further information, please talk to your assessor or go to www.cattco.org/real_property. Please note that the period for filing complaints on the above assessment has passed.

Value Tax Purpose Full Value Estimate Value Exemption Exemption Tax Purpose Full Value Estimate Cvet C/t 12,400 COUNTY/TOWN 20,000

PROPERTY TAXES <u>Taxing Purpose</u>	Total Tax Levy	% Change From <u>Prior Year</u>	Taxable Assessed Value or Units	Rates per \$1000 or per Unit	Tax Amount
County Tax - 2014	1,022,579	5.0	64,400.00	13.406789	863.40
Medicaid	600,078	-2.0	64,400.00	7.867488	506.67
Town Tax - 2014	414,872	36.5	64,400.00	5.419489	349.02
West Valley Fire TOTAL	167,093	0.0	76,800.00	2.094571	160.86
West Valley Light TOTAL	9,239	0.0	76,800.00	.743235	57.08
TC 65 1.41 ' '					

If 65 or over, and this is your primary residence, you may be eligible for a Sr. Citizen exemption. You must apply by 3/1. For more information, call your assessor at 716/942-6016 Town Clerk/Tax Collector Office has been moved to the Front of the building. Please use front door.

Property description(s): 14 05 06

PENALTY SCHEDULE	Penalty/Interest	Amount	Total Due	
Due By: 01/31/2014	0.00	1,937.03	1,937.03	
02/28/2014	19.37	1,937.03	1,956.40	
03/31/2014	38.74	1.937.03	1.975.77	

TOTAL TAXES DUE

\$1,937.03

Apply For Third Party Notification By: 11/30/2014

Ashford

West Valley Central

9224 Nys Rte 240

CHECK BOX [] AND RETURN ENTIRE BILL FOR RECEIPT

2014 TOWN & COUNTY TAXES RECEIVER'S STUB

Pay By: 01/31/2014 0.00 02/28/2014 19.37

38.74

03/31/2014

1.937.03 1,937.03 1,937.03 1.937.03 1,956.40 1,975.77

042200 29.011-2-25

001011

Bank Code

Bill No.

TOTAL TAXES DUE \$1,937.03

Preston Richard R Preston Nancy S 9224 Rte 240 West Valley, NY 14171

Town of:

School:

Property Address:



* For Fiscal Year 01/01/2014 to 12/31/2014

* Warrant Date 12/11/2013

Bill No. Sequence No.

001012

Page No.

869 1 of 1

MAKE CHECKS PAYABLE TO:

Patricia R Dashnaw, Tax Coll PO Box 306

West Valley, NY 14171

716-942-6016 ext 8

TO PAY IN PERSON

Ashford Community Center 9377 Route 240 West Valley Jan Tu/Th 8-5 W 5-7 Sat 9-11 Feb Tu 8-2 Th 12-5

Mar Tu 8-2 Th 12-5

Prime Jack J Prime Marjorie K 6657 Schwartz Rd West Valley, NY 14171

SWIS S/B/L ADDRESS & LEGAL DESCRIPTION & CK DIGIT

10.004-1-29.9 042200

Address: 6657 Schwartz Rd

Town of: Ashford

Griffith Institute School:

NYS Tax & Finance School District Code:

106,100

171.129

62.00

240 - Rural res Roll Sect. 1 Parcel Acreage: 10.10

Account No. 1111

Estimated State Aid:

Bank Code

CNTY 19,991,024

TOWN 144,476

PROPERTY TAXPAYER'S BILL OF RIGHTS

The Total Assessed Value of this property is:

The Uniform Percentage of Value used to establish assessments in your municipality was:

The assessor estimates the Full Market Value of this property as of July 1, 2012 was:

If you feel your assessment is too high, you have the right to seek a reduction in the future. For further information, please talk to your assessor or go to www.cattco.org/real_property. Please note that the period for filing complaints on the above assessment has passed.

Value Tax Purpose Full Value Estimate Value Exemption Exemption Tax Purpose Full Value Estimate Wvet C/t 7,440 COUNTY/TOWN 12,000

PROPERTY TAXES Taxing Purpose	Total Tax Levy	% Change From <u>Prior Year</u>	Taxable Assessed Value or Units	Rates per \$1000 or per Unit	Tax Amount
County Tax - 2014	1,022,579	5.0	98,660.00	13.406789	1,322.71
Medicaid	600,078	-2.0	98,660.00	7.867488	776.21
Town Tax - 2014	414,872	36.5	98,660.00	5.419489	534.69
West Valley Fire TOTAL	167,093	0.0	106,100.00	2.094571	222.23
If 65 or over, and this is your primar	ry residence, you may be				

eligible for a Sr. Citizen exemption. You must apply by 3/1. For more information, call your assessor at 716/942-6016 Town Clerk/Tax Collector Office has been moved to the Front of the building. Please use front door.

Property description(s): 74 06 06

Ashford

Griffith Institute

6657 Schwartz Rd

PENALTY SCHEDULE	Penaity/Interest	<u>Amount</u>	Total Due
Due By: 01/31/2014	0.00	2,855.84	2,855.84
02/28/2014	28.56	2,855.84	2,884.40
03/31/2014	57.12	2,855.84	2,912.96

TOTAL TAXES DUE

\$2,855.84

001012

Apply For Third Party Notification By: 11/30/2014

CHECK BOX [] AND RETURN ENTIRE BILL FOR RECEIPT

2014 TOWN & COUNTY TAXES RECEIVER'S STUB

Pay By: 01/31/2014 0.00 2.855.84 2,855.84 02/28/2014 28.56 2,855.84 2,884.40 03/31/2014 57.12 2,855.84 2,912.96

TOTAL TAXES DUE \$2,855.84

042200 10.004-1-29.9

Bill No.

Bank Code

Prime Jack J Prime Mariorie K 6657 Schwartz Rd West Valley, NY 14171

Town of:

School:

Property Address:



* For Fiscal Year 01/01/2014 to 12/31/2014

* Warrant Date 12/11/2013

Bill No. Sequence No.

001014 870

Page No. 1 of 1

MAKE CHECKS PAYABLE TO:

Patricia R Dashnaw, Tax Coll PO Box 306

West Valley, NY 14171 716-942-6016 ext 8

TO PAY IN PERSON

Ashford Community Center 9377 Route 240 West Valley Jan Tu/Th 8-5 W 5-7 Sat 9-11 Feb Tu 8-2 Th 12-5 Mar Tu 8-2 Th 12-5

Proctor Brett J Proctor Lisa M 5286 Gooseneck Rd West Valley, NY 14171

SWIS S/B/L ADDRESS & LEGAL DESCRIPTION & CK DIGIT

20.002-3-8 042200

Address: 5286 Gooseneck Rd

Town of: Ashford

West Valley Central School:

NYS Tax & Finance School District Code:

77,400

62.00

124.839

220 - 2 Family Res Roll Sect. 1 1.04

Parcel Acreage: Account No.

Bank Code

CNTY 19,991,024 **Estimated State Aid:**

TOWN 144,476

PROPERTY TAXPAYER'S BILL OF RIGHTS

The Total Assessed Value of this property is:

The Uniform Percentage of Value used to establish assessments in your municipality was: The assessor estimates the Full Market Value of this property as of July 1, 2012 was:

If you feel your assessment is too high, you have the right to seek a reduction in the future. For further information, please talk to your assessor or go to www.cattco.org/real_property. Please note that the period for filing complaints

on the above assessment has passed.

For more information, call your assessor at 716/942-6016 Town Clerk/Tax Collector Office has been moved to the

Value Tax Purpose Full Value Estimate Value Exemption Exemption Tax Purpose Full Value Estimate

PROPERTY TAXES		% Change From	Taxable Assessed Value or Units	Rates per \$1000	
Taxing Purpose	Total Tax Levy	Prior Year	Tulium 12 125505500 Vulue 02 Claus	or per Unit	Tax Amount
County Tax - 2014	1,022,579	5.0	77,400.00	13.406789	1,037.69
Medicaid	600,078	-2.0	77,400.00	7.867488	608.94
Town Tax - 2014	414,872	36.5	77,400.00	5.419489	419.47
School Relevy					2,491.98
West Valley Fire TOTAL	167,093	0.0	77,400.00	2.094571	162.12
If 65 or over, and this is your primary	residence, you may be				
eligible for a Sr. Citizen exemption.	You must apply by 3/1.				

Property description(s): 43 06 06

Front of the building. Please use front door.

PENALTY SCHEDULE	renaity/interest	Amount	1 otai Due
Due By: 01/31/2014	0.00	4,720.20	4,720.20
02/28/2014	47.20	4,720.20	4,767.40
03/31/2014	94.40	4,720.20	4,814.60

TOTAL TAXES DUE

\$4,720.20

Apply For Third Party Notification By: 11/30/2014

CHECK BOX [] AND RETURN ENTIRE BILL FOR RECEIPT

Bill No. 001014 2014 TOWN & COUNTY TAXES 042200 RECEIVER'S STUB 20.002-3-8 Town of: Ashford Pay By: 01/31/2014 **Bank Code** 0.00 4,720,20 4,720,20 School: West Valley Central 02/28/2014 47.20 4,720.20 4,767.40 Property Address: 5286 Gooseneck Rd TOTAL TAXES DUE 03/31/2014 94.40 4,814.60 4.720.20 \$4,720.20

Proctor Brett J Proctor Lisa M 5286 Gooseneck Rd West Valley, NY 14171



* For Fiscal Year 01/01/2014 to 12/31/2014

* Warrant Date 12/11/2013

Bill No. Sequence No.

5.06

001015 871 1 of 1

Roll Sect. 1

Page No.

MAKE CHECKS PAYABLE TO:

Patricia R Dashnaw, Tax Coll PO Box 306

West Valley, NY 14171

716-942-6016 ext 8

TO PAY IN PERSON

Ashford Community Center 9377 Route 240 West Valley Jan Tu/Th 8-5 W 5-7 Sat 9-11

Feb Tu 8-2 Th 12-5 Mar Tu 8-2 Th 12-5

Prouse Robert J Prouse Juliette R 272 Beach Blvd 175 Beach Blvd

Hamilton, Ontario, Canada

L8H6V8

Bank Code

SWIS S/B/L ADDRESS & LEGAL DESCRIPTION & CK DIGIT

8902 Hebdon Rd

NYS Tax & Finance School District Code:

West Valley Central

0269

43,800

29.003-1-1

Ashford

260 - Seasonal res

Parcel Acreage:

Account No.

042200

Address:

Town of:

School:

Estimated State Aid:

CNTY 19,991,024

TOWN 144,476

PROPERTY TAXPAYER'S BILL OF RIGHTS The Total Assessed Value of this property is:

The Uniform Percentage of Value used to establish assessments in your municipality was:

62.00 The assessor estimates the Full Market Value of this property as of July 1, 2012 was: 70,645

If you feel your assessment is too high, you have the right to seek a reduction in the future. For further information, please talk to your assessor or go to www.cattco.org/real_property. Please note that the period for filing complaints on the above assessment has passed.

Value Tax Purpose Full Value Estimate Value Exemption Exemption Tax Purpose Full Value Estimate

PROPERTY TAXES Taxing Purpose	Total Tax Levy	% Change From <u>Prior Year</u>	Taxable Assessed Value or Units	Rates per \$1000 or per Unit	Tax Amount
County Tax - 2014	1,022,579	5.0	43,800.00	13.406789	587.22
Medicaid	600,078	-2.0	43,800.00	7.867488	344.60
Town Tax - 2014	414,872	36.5	43,800.00	5.419489	237.37
West Valley Fire TOTAL	167,093	0.0	43,800.00	2.094571	91.74
If 65 or over, and this is your prim	ary residence, you may be				
aligible for a Cr. Citizen avamptic	vou must apply by 2/1				

eligible for a Sr. Citizen exemption. You must apply by 3/1. For more information, call your assessor at 716/942-6016 Town Clerk/Tax Collector Office has been moved to the Front of the building. Please use front door.

Property description(s): 36 05 06

PENALTY SCHEDULE	Penaity/Interest	<u>Amount</u>	Total Due	,
Due By: 01/31/2014	0.00	1,260.93	1,260.93	
02/28/2014	12.61	1,260.93	1,273.54	
03/31/2014	25.22	1,260.93	1,286.15	

TOTAL TAXES DUE

\$1,260.93

\$1,260.93

Apply For Third Party Notification By: 11/30/2014

CHECK BOX [] AND RETURN ENTIRE BILL FOR RECEIPT

Bill No. 2014 TOWN & COUNTY TAXES 001015 042200 RECEIVER'S STUB 29.003-1-1 Ashford Town of: Pay By: 01/31/2014 **Bank Code** 0.00 1,260,93 1.260.93 School: West Valley Central 02/28/2014 12.61 1,260.93 1,273.54 Property Address: 8902 Hebdon Rd TOTAL TAXES DUE 03/31/2014 25.22 1,260.93 1,286.15

Prouse Robert J Prouse Juliette R 272 Beach Blvd 175 Beach Blvd Hamilton, Ontario, Canada L8H6V8



* For Fiscal Year 01/01/2014 to 12/31/2014

* Warrant Date 12/11/2013

Bill No. Sequence No.

25.23

001016

872

Page No. 1 of 1

MAKE CHECKS PAYABLE TO:

Patricia R Dashnaw, Tax Coll PO Box 306

West Valley, NY 14171

716-942-6016 ext 8

TO PAY IN PERSON

Ashford Community Center 9377 Route 240 West Valley Jan Tu/Th 8-5 W 5-7 Sat 9-11 Feb Tu 8-2 Th 12-5

Mar Tu 8-2 Th 12-5

Prouty Mark A 8789 Rte 240 West Valley, NY 14171

SWIS S/B/L ADDRESS & LEGAL DESCRIPTION & CK DIGIT

29.004-1-12 042200

Address: 8789 Nys Rte 240

Town of: Ashford

School: West Valley Central

NYS Tax & Finance School District Code:

240 - Rural res Roll Sect. 1

Parcel Acreage:

Account No. 0605

Bank Code

CNTY 19,991,024 **Estimated State Aid:** 40,000

62.00

64.516

TOWN 144,476

PROPERTY TAXPAYER'S BILL OF RIGHTS

The Total Assessed Value of this property is:

The Uniform Percentage of Value used to establish assessments in your municipality was:

The assessor estimates the Full Market Value of this property as of July 1, 2012 was:

If you feel your assessment is too high, you have the right to seek a reduction in the future. For further information, please talk to your assessor or go to www.cattco.org/real_property. Please note that the period for filing complaints on the above assessment has passed.

Town Clerk/Tax Collector Office has been moved to the

Front of the building. Please use front door.

Exemption	Value	Tax Purpose	Full Value Estimate	Exemption	Value	Tax Purpose	Full Value Estimate
Exchiption	V arac	Tax Turpose	I dil Valde Estillate	Excliption	v aruc	Tax Turpose	Tull value Estillate

PROPERTY TAXES		% Change From	Taxable Assessed Value or Units	Rates per \$1000		
Taxing Purpose	Total Tax Levy	Prior Year		or per Unit	Tax Amount	
County Tax - 2014	1,022,579	5.0	40,000.00	13.406789	536.27	
Medicaid	600,078	-2.0	40,000.00	7.867488	314.70	
Town Tax - 2014	414,872	36.5	40,000.00	5.419489	216.78	
West Valley Fire TOTAL	L 167,093	0.0	40,000.00	2.094571	83.78	
If 65 or over, and this is your primary residence, you may be						
eligible for a Sr. Citizen exemption. You must apply by 3/1.						
For more information, call your assessor at 716/942-6016						

Property description(s): 12 05 06

PENALTY SCHEDULE	renaity/interest	Amount	Total Due
Due By: 01/31/2014	0.00	1,151.53	1,151.53
02/28/2014	11.52	1,151.53	1,163.05
03/31/2014	23.03	1,151.53	1,174.56

TOTAL TAXES DUE

\$1,151.53

Apply For Third Party Notification By: 11/30/2014

CHECK BOX [] AND RETURN ENTIRE BILL FOR RECEIPT

Bill No. 2014 TOWN & COUNTY TAXES 001016 042200 29.004-1-12 RECEIVER'S STUB Ashford Town of: Pay By: 01/31/2014 **Bank Code** 0.00 1.151.53 1.151.53 School: West Valley Central 02/28/2014 11.52 1,151.53 1,163.05 Property Address: 8789 Nys Rte 240 TOTAL TAXES DUE 03/31/2014 1,151.53 1,174.56 23.03 \$1,151.53

Prouty Mark A 8789 Rte 240 West Valley, NY 14171



* For Fiscal Year 01/01/2014 to 12/31/2014

* Warrant Date 12/11/2013

Bill No. Sequence No.

001017

Page No.

873

1 of 1

MAKE CHECKS PAYABLE TO:

Patricia R Dashnaw, Tax Coll PO Box 306

West Valley, NY 14171

716-942-6016 ext 8

TO PAY IN PERSON

Ashford Community Center 9377 Route 240 West Valley Jan Tu/Th 8-5 W 5-7 Sat 9-11 Feb Tu 8-2 Th 12-5

Mar Tu 8-2 Th 12-5

Puff James E PO Box 92

West Valley, NY 14171

SWIS S/B/L ADDRESS & LEGAL DESCRIPTION & CK DIGIT

29.001-2-10 042200

Address: 5459 Ashford Hollow Rd

Town of: Ashford

West Valley Central School:

NYS Tax & Finance School District Code:

81,400

62.00

131,290

210 - 1 Family Res Roll Sect. 1 150.00 X 215.00

Parcel Dimensions: Account No.

Bank Code

Estimated State Aid:

CNTY 19,991,024

TOWN 144,476

PROPERTY TAXPAYER'S BILL OF RIGHTS

The Total Assessed Value of this property is:

The Uniform Percentage of Value used to establish assessments in your municipality was:

The assessor estimates the Full Market Value of this property as of July 1, 2012 was:

If you feel your assessment is too high, you have the right to seek a reduction in the future. For further information, please talk to your assessor or go to www.cattco.org/real_property. Please note that the period for filing complaints

on the above assessment has passed.

Exemption	<u>Value</u> <u>Tax Purpose</u>	Full Value Estimate	Exemption	<u>Value</u>	Tax Purpose	Full Value Estimate
Aged C/t/s	40,700 COUNTY	65,645	Aged C/t/s	40,700) TOWN	65,645

PROPERTY TAXE	<u>S</u>		% Change From	Taxable Assessed Value or Units	Rates per \$1000	
Taxing Purpose		Total Tax Levy	Prior Year		<u>or per Unit</u>	Tax Amount
County Tax - 2014		1,022,579	5.0	40,700.00	13.406789	545.66
Medicaid		600,078	-2.0	40,700.00	7.867488	320.21
Town Tax - 2014		414,872	36.5	40,700.00	5.419489	220.57
West Valley Fire	TOTAL	167,093	0.0	81,400.00	2.094571	170.50
If 65 or over, and thi	s is your prima	ry residence, you may be				
eligible for a Sr. Citizen exemption. You must apply by 3/1.						
For more information, call your assessor at 716/942-6016						
Town Clerk/Tax Collector Office has been moved to the						
Front of the building. Please use front door.						

Property description(s): 21 05 06

PENALTY SCHEDULE	renaity/interest	Amount	1 otal Due
Due By: 01/31/2014	0.00	1,256.94	1,256.94
02/28/2014	12.57	1,256.94	1,269.51
03/31/2014	25.14	1,256.94	1,282.08

TOTAL TAXES DUE

12.57

25.14

\$1,256.94

Apply For Third Party Notification By: 11/30/2014

Ashford

West Valley Central

5459 Ashford Hollow Rd

CHECK BOX [] AND RETURN ENTIRE BILL FOR RECEIPT

2014 TOWN & COUNTY TAXES RECEIVER'S STUB

Pay By: 01/31/2014 0.00

02/28/2014

03/31/2014

1.256.94 1,256.94 1,256.94

1,256,94 1,269.51 1,282.08

Bill No. 001017 042200 29.001-2-10

Bank Code

TOTAL TAXES DUE

\$1,256.94

Puff James E PO Box 92 West Valley, NY 14171

Property Address:

Town of:

School:



* For Fiscal Year 01/01/2014 to 12/31/2014

* Warrant Date 12/11/2013

Bill No. Sequence No.

001018 874 1 of 1

Roll Sect. 1

Page No.

SWIS S/B/L ADDRESS & LEGAL DESCRIPTION & CK DIGIT

MAKE CHECKS PAYABLE TO: Patricia R Dashnaw, Tax Coll

PO Box 306 West Valley, NY 14171

716-942-6016 ext 8

TO PAY IN PERSON
Ashford Community Center

9377 Route 240 West Valley
Jan Tu/Th 8-5 W 5-7 Sat 9-11

Feb Tu 8-2 Th 12-5 Mar Tu 8-2 Th 12-5

Quick Richard A Quick Shirley E PO Box 355 Springville, NY 14141

 042200
 19.002-1-11

 Address:
 6697 Cross Rd

 Town of:
 Ashford

 School:
 Griffith Institute

NYS Tax & Finance School District Code:

75,400

62.00

210 - 1 Family Res

Parcel Acreage: 2.31

Account No. 0053

Bank Code

Estimated State Aid: C

CNTY 19,991,024

TOWN 144,476

PROPERTY TAXPAYER'S BILL OF RIGHTS

The Total Assessed Value of this property is:

For more information, call your assessor at 716/942-6016 Town Clerk/Tax Collector Office has been moved to the

The **Uniform Percentage of Value** used to establish assessments in your municipality was: The assessor estimates the **Full Market Value** of this property **as of July 1, 2012 was:**

The assessor estimates the Full Market Value of this property as of July 1, 2012 was: 121,613

If you feel your assessment is too high, you have the right to seek a reduction in the future. For further information, please talk to your assessor or go to www.cattco.org/real_property. Please note that the period for filing complaints on the above assessment has passed.

 Exemption
 Value
 Tax Purpose
 Full Value Estimate
 Exemption
 Value
 Tax Purpose
 Full Value Estimate

 Wvet C/t
 7,440 COUNTY/TOWN
 12,000
 12,000
 12,000
 12,000
 12,000
 12,000
 12,000
 12,000
 12,000
 12,000
 12,000
 12,000
 12,000
 12,000
 12,000
 12,000
 12,000
 12,000
 12,000
 12,000
 12,000
 12,000
 12,000
 12,000
 12,000
 12,000
 12,000
 12,000
 12,000
 12,000
 12,000
 12,000
 12,000
 12,000
 12,000
 12,000
 12,000
 12,000
 12,000
 12,000
 12,000
 12,000
 12,000
 12,000
 12,000
 12,000
 12,000
 12,000
 12,000
 12,000
 12,000
 12,000
 12,000
 12,000
 12,000
 12,000
 12,000
 12,000
 12,000
 12,000
 12,000
 12,000
 12,000
 12,000
 12,000
 12,000
 12,000
 12,000
 12,000
 12,000
 12,000
 12,000<

Total Tax Levy	% Change From Prior Year	Taxable Assessed Value or Units	Rates per \$1000 or per Unit	Tax Amount				
<u> </u>	11101 1011		<u>or per cane</u>					
1,022,579	5.0	67,960.00	13.406789	911.13				
600,078	-2.0	67,960.00	7.867488	534.67				
414,872	36.5	67,960.00	5.419489	368.31				
167,093	0.0	75,400.00	2.094571	157.93				
If 65 or over, and this is your primary residence, you may be								
eligible for a Sr. Citizen exemption. You must apply by 3/1.								
	600,078 414,872 167,093 residence, you may be	Total Tax Levy Prior Year 1,022,579 5.0 600,078 -2.0 414,872 36.5 167,093 0.0 residence, you may be	Total Tax Levy Prior Year 1,022,579 5.0 67,960.00 600,078 -2.0 67,960.00 414,872 36.5 67,960.00 167,093 0.0 75,400.00	Total Tax Levy Prior Year or per Unit 1,022,579 5.0 67,960.00 13.406789 600,078 -2.0 67,960.00 7.867488 414,872 36.5 67,960.00 5.419489 167,093 0.0 75,400.00 2.094571 residence, you may be				

Property description(s): 72 06 06

Front of the building. Please use front door.

Penalty/Interest	<u>Amount</u>	Total Due
0.00	1,972.04	1,972.04
19.72	1,972.04	1,991.76
39.44	1,972.04	2,011.48
	19.72	0.00 1,972.04 19.72 1,972.04

TOTAL TAXES DUE

\$1,972.04

Apply For Third Party Notification By: 11/30/2014

Taxes paid by _____CA CH

CHECK BOX [] AND RETURN ENTIRE BILL FOR RECEIPT

Bill No. 001018 2014 TOWN & COUNTY TAXES 042200 RECEIVER'S STUB 19.002-1-11 Ashford Town of: Pay By: 01/31/2014 **Bank Code** 0.00 1.972.04 1.972.04 School: Griffith Institute 02/28/2014 19.72 1,972.04 1,991.76 Property Address: 6697 Cross Rd TOTAL TAXES DUE 03/31/2014 39.44 1,972.04 2,011.48 \$1,972.04

Quick Richard A Quick Shirley E PO Box 355 Springville, NY 14141



* For Fiscal Year 01/01/2014 to 12/31/2014

* Warrant Date 12/11/2013

Bill No. Sequence No.

001019

Page No.

875 1 of 1

MAKE CHECKS PAYABLE TO:

Patricia R Dashnaw, Tax Coll PO Box 306

West Valley, NY 14171

716-942-6016 ext 8

TO PAY IN PERSON

Ashford Community Center 9377 Route 240 West Valley Jan Tu/Th 8-5 W 5-7 Sat 9-11

Feb Tu 8-2 Th 12-5 Mar Tu 8-2 Th 12-5

R & R Holland, LLC 10035 US Rte 219 Springville, NY 14141 SWIS S/B/L ADDRESS & LEGAL DESCRIPTION & CK DIGIT

19.002-1-4.12 042200 Address: Us Rte 219 Town of: Ashford

West Valley Central School:

NYS Tax & Finance School District Code:

441 - Fuel Store&D Roll Sect. 1 Parcel Acreage: 3.70

Account No.

Bank Code

CNTY 19,991,024 **Estimated State Aid:** 246,500

62.00

397.581

TOWN 144,476

PROPERTY TAXPAYER'S BILL OF RIGHTS

The Total Assessed Value of this property is:

The Uniform Percentage of Value used to establish assessments in your municipality was: The assessor estimates the Full Market Value of this property as of July 1, 2012 was:

If you feel your assessment is too high, you have the right to seek a reduction in the future. For further information, please talk to your assessor or go to www.cattco.org/real_property. Please note that the period for filing complaints

on the above assessment has passed.

For more information, call your assessor at 716/942-6016 Town Clerk/Tax Collector Office has been moved to the

Front of the building. Please use front door.

Value Tax Purpose Full Value Estimate Value Exemption Exemption Tax Purpose Full Value Estimate

PROPERTY TAXES	Total Tax Levy	% Change From	Taxable Assessed Value or Units	Rates per \$1000	Tor Amount
Taxing Purpose	Total Tax Levy	Prior Year		<u>or per Unit</u>	Tax Amount
County Tax - 2014	1,022,579	5.0	246,500.00	13.406789	3,304.77
Medicaid	600,078	-2.0	246,500.00	7.867488	1,939.34
Town Tax - 2014	414,872	36.5	246,500.00	5.419489	1,335.90
West Valley Fire TOTAL	167,093	0.0	246,500.00	2.094571	516.31
If 65 or over, and this is your primary	residence, you may be				
eligible for a Sr. Citizen exemption.	You must apply by 3/1.				

Property description(s): 01 06 07

PENALT	Y SCHEDULE	Penalty/Interest	Amount	Total Due
Due By:	01/31/2014	0.00	7,096.32	7,096.32
	02/28/2014	70.96	7,096.32	7,167.28
	03/31/2014	141.93	7,096.32	7,238.25

TOTAL TAXES DUE

\$7,096.32

001019

Apply For Third Party Notification By: 11/30/2014

Us Rte 219

CHECK BOX [] AND RETURN ENTIRE BILL FOR RECEIPT

2014 TOWN & COUNTY TAXES RECEIVER'S STUB Ashford Town of: Pay By: 01/31/2014 0.00 7.096.32 School: West Valley Central

7.096.32 02/28/2014 70.96 7,096.32 7,167.28 03/31/2014 141.93 7,096.32 7,238.25

TOTAL TAXES DUE \$7,096.32

042200 19.002-1-4.12

Bill No.

Bank Code

R & R Holland, LLC 10035 US Rte 219 Springville, NY 14141

Property Address:



* For Fiscal Year 01/01/2014 to 12/31/2014

* Warrant Date 12/11/2013

Bill No. Sequence No.

001020

Page No.

876 1 of 1

MAKE CHECKS PAYABLE TO:

Patricia R Dashnaw, Tax Coll PO Box 306

West Valley, NY 14171

716-942-6016 ext 8

TO PAY IN PERSON

Ashford Community Center 9377 Route 240 West Valley Jan Tu/Th 8-5 W 5-7 Sat 9-11

Feb Tu 8-2 Th 12-5 Mar Tu 8-2 Th 12-5

Rabideau Laurence W 7048 Connoisarauley Rd West Valley, NY 14171

SWIS S/B/L ADDRESS & LEGAL DESCRIPTION & CK DIGIT

19.001-2-21.6 042200

Address: 7048 Connoisarauley Rd

Town of: Ashford

School: West Valley Central

NYS Tax & Finance School District Code:

68,000

62.00

109,677

280 - Res Multiple Roll Sect. 1

9.15

Parcel Acreage:

Estimated State Aid:

Account No.

Bank Code

CNTY 19,991,024

TOWN 144,476

PROPERTY TAXPAYER'S BILL OF RIGHTS

The Total Assessed Value of this property is:

The Uniform Percentage of Value used to establish assessments in your municipality was:

The assessor estimates the Full Market Value of this property as of July 1, 2012 was:

If you feel your assessment is too high, you have the right to seek a reduction in the future. For further information, please talk to your assessor or go to www.cattco.org/real_property. Please note that the period for filing complaints

on the above assessment has passed.

For more information, call your assessor at 716/942-6016 Town Clerk/Tax Collector Office has been moved to the

Value Tax Purpose Full Value Estimate Value Exemption Exemption Tax Purpose Full Value Estimate 7,440 COUNTY/TOWN Wvet C/t 12,000

PROPERTY TAXES	<u>S</u>		% Change From	Taxable Assessed Value or Units	Rates per \$1000	
Taxing Purpose		Total Tax Levy	Prior Year		or per Unit	Tax Amount
County Tax - 2014		1,022,579	5.0	60,560.00	13.406789	811.92
Medicaid		600,078	-2.0	60,560.00	7.867488	476.46
Town Tax - 2014		414,872	36.5	60,560.00	5.419489	328.20
West Valley Fire	TOTAL	167,093	0.0	68,000.00	2.094571	142.43
If 65 or over, and this is your primary residence, you may be						
eligible for a Sr. Citiz	en exemption.	You must apply by 3/1.				

Property description(s): 10 06 07

Front of the building. Please use front door.

PENALTY SCHEDULE		Penalty/Interest	Amount	Total Due
Due By:	01/31/2014	0.00	1,759.01	1,759.01
	02/28/2014	17.59	1,759.01	1,776.60
	03/31/2014	35.18	1,759.01	1,794.19

TOTAL TAXES DUE

\$1,759.01

Apply For Third Party Notification By: 11/30/2014

7048 Connoisarauley Rd

CHECK BOX [] AND RETURN ENTIRE BILL FOR RECEIPT

2014 TOWN & COUNTY TAXES RECEIVER'S STUB Ashford West Valley Central

Pay By: 01/31/2014 0.00 1.759.01 1.759.01 02/28/2014 17.59 1,759.01 1,776.60 03/31/2014 35.18 1,759.01

Bank Code TOTAL TAXES DUE 1,794.19

Bill No.

\$1,759.01

001020

042200 19.001-2-21.6

Rabideau Laurence W 7048 Connoisarauley Rd West Valley, NY 14171

Town of:

School:

Property Address:



* For Fiscal Year 01/01/2014 to 12/31/2014

* Warrant Date 12/11/2013

Bill No. Sequence No.

141.56

001021

Page No.

877 1 of 1

MAKE CHECKS PAYABLE TO:

Patricia R Dashnaw, Tax Coll

PO Box 306 West Valley, NY 14171

716-942-6016 ext 8

TO PAY IN PERSON Ashford Community Center

9377 Route 240 West Valley Jan Tu/Th 8-5 W 5-7 Sat 9-11

Feb Tu 8-2 Th 12-5 Mar Tu 8-2 Th 12-5

Rachic Margaret 10177 Dutch Hill Rd West Valley, NY 14171

SWIS S/B/L ADDRESS & LEGAL DESCRIPTION & CK DIGIT

19.002-1-22 042200

Address: 10177 Dutch Hill Rd

Town of: Ashford

Griffith Institute School:

NYS Tax & Finance School District Code:

95,300

62.00

240 - Rural res Roll Sect. 1

Parcel Acreage: Account No. 0609

Bank Code

Estimated State Aid:

CNTY 19,991,024

TOWN 144,476

PROPERTY TAXPAYER'S BILL OF RIGHTS

The Total Assessed Value of this property is:

The Uniform Percentage of Value used to establish assessments in your municipality was:

The assessor estimates the Full Market Value of this property as of July 1, 2012 was:

153,710 If you feel your assessment is too high, you have the right to seek a reduction in the future. For further information, please talk to your assessor or go to www.cattco.org/real_property. Please note that the period for filing complaints

on the above assessment has passed. Value Tax Purpose Full Value Estimate Exemption Exemption

Value Tax Purpose Full Value Estimate Cvet C/t 11,913 COUNTY/TOWN 19,215

PROPERTY TAXES <u>Taxing Purpose</u>	Total Tax Levy	% Change From <u>Prior Year</u>	Taxable Assessed Value or Units	Rates per \$1000 or per Unit	Tax Amount
County Tax - 2014	1,022,579	5.0	83,387.00	13.406789	1,117.95
Medicaid	600,078	-2.0	83,387.00	7.867488	656.05
Town Tax - 2014	414,872	36.5	83,387.00	5.419489	451.91
West Valley Fire TOTAL	167,093	0.0	95,300.00	2.094571	199.61
If 65 or over, and this is your primar	y residence, you may be				
eligible for a Sr. Citizen exemption	You must apply by 3/1				

eligible for a Sr. Citizen exemption. You must apply by 3/1. For more information, call your assessor at 716/942-6016 Town Clerk/Tax Collector Office has been moved to the Front of the building. Please use front door.

Property description(s): 71/72/76 06 06

PENALTY SCHEDULE	Penalty/Interest	Amount	Total Due	TOTAL TAYES DIE	¢2 425 52
Due By: 01/31/2014	0.00	2,425.52	2,425.52	TOTAL TAXES DUE	\$2,425.52
02/28/2014	24.26	2,425.52	2,449.78		
03/31/2014	48.51	2,425.52	2,474.03		

001021

19.002-1-22

CHECK BOX [] AND RETURN ENTIRE BILL FOR RECEIPT

Bill No. 2014 TOWN & COUNTY TAXES 042200 RECEIVER'S STUB Ashford Town of: Pay By: 01/31/2014 Bank Code 0.00 2,425,52 2,425.52 School: Griffith Institute Property Address:

02/28/2014 24.26 2,425.52 2,449.78 10177 Dutch Hill Rd TOTAL TAXES DUE 2,425.52 03/31/2014 48.51 2,474.03 \$2,425.52

Rachic Margaret 10177 Dutch Hill Rd West Valley, NY 14171



Apply For Third Party Notification By: 11/30/2014

* For Fiscal Year 01/01/2014 to 12/31/2014

* Warrant Date 12/11/2013

Bill No. Sequence No.

001023 878

Page No.

1 of 1

MAKE CHECKS PAYABLE TO:

Patricia R Dashnaw, Tax Coll PO Box 306

West Valley, NY 14171

716-942-6016 ext 8

TO PAY IN PERSON

Ashford Community Center 9377 Route 240 West Valley Jan Tu/Th 8-5 W 5-7 Sat 9-11

Feb Tu 8-2 Th 12-5 Mar Tu 8-2 Th 12-5

Radich John S Radich Ann Marie 1970 Billington Rd East Aurora, NY 14052 SWIS S/B/L ADDRESS & LEGAL DESCRIPTION & CK DIGIT

20.004-1-8 042200 Address: Burns Hill Rd Town of: Ashford

West Valley Central School:

NYS Tax & Finance School District Code:

322 - Rural vac>10 Roll Sect. 1

13.03

Parcel Acreage: Account No.

Bank Code

CNTY 19,991,024 **Estimated State Aid:**

13,900

TOWN 144,476

PROPERTY TAXPAYER'S BILL OF RIGHTS The Total Assessed Value of this property is:

The Uniform Percentage of Value used to establish assessments in your municipality was: 62.00 The assessor estimates the Full Market Value of this property as of July 1, 2012 was: 22,419

If you feel your assessment is too high, you have the right to seek a reduction in the future. For further information, please talk to your assessor or go to www.cattco.org/real_property. Please note that the period for filing complaints on the above assessment has passed.

Value Tax Purpose Full Value Estimate Value Exemption Exemption Tax Purpose Full Value Estimate

PROPERTY TAXES		% Change Fr	om Taxable Assessed Value or	Units Rates per \$1000			
Taxing Purpose	Total Tax			or per Unit	Tax Amount		
County Tax - 2014	1,0	22,579 5.0	13,900.00	13.406789	186.35		
Medicaid	6	00,078 -2.0	13,900.00	7.867488	109.36		
Town Tax - 2014	4	14,872 36.5	13,900.00	5.419489	75.33		
West Valley Fire TC	OTAL 1	67,093 0.0	13,900.00	2.094571	29.11		
If 65 or over, and this is your primary residence, you may be							
eligible for a Sr. Citizen exemption. You must apply by 3/1.							
For more information, call	l your assessor at 716/94	12-6016					

Property description(s): 16

Front of the building. Please use front door.

Town Clerk/Tax Collector Office has been moved to the

PENALTY SCHEDULE	Penaity/Interest	Amount	Total Due
Due By: 01/31/2014	0.00	400.15	400.15
02/28/2014	4.00	400.15	404.15
03/31/2014	8.00	400.15	408.15

TOTAL TAXES DUE

\$400.15

Apply For Third Party Notification By: 11/30/2014

CHECK BOX [] AND RETURN ENTIRE BILL FOR RECEIPT

Bill No. 001023 2014 TOWN & COUNTY TAXES 042200 RECEIVER'S STUB 20.004-1-8 Ashford Town of: Pay By: 01/31/2014 **Bank Code** 0.00 400.15 400.15 School: West Valley Central 02/28/2014 4.00 400.15 404.15 Property Address: Burns Hill Rd TOTAL TAXES DUE 408.15 03/31/2014 8.00 400.15 \$400.15

Radich John S Radich Ann Marie 1970 Billington Rd East Aurora, NY 14052



* For Fiscal Year 01/01/2014 to 12/31/2014

* Warrant Date 12/11/2013

Bill No. Sequence No. Page No.

3.16

001024

879 1 of 1

MAKE CHECKS PAYABLE TO: TO PAY IN PERSON

Patricia R Dashnaw, Tax Coll

PO Box 306

West Valley, NY 14171

716-942-6016 ext 8

Ashford Community Center 9377 Route 240 West Valley Jan Tu/Th 8-5 W 5-7 Sat 9-11 Feb Tu 8-2 Th 12-5

Mar Tu 8-2 Th 12-5

Radich John S Radich Ann Marie 1970 Billington Rd East Aurora, NY 14052

SWIS S/B/L ADDRESS & LEGAL DESCRIPTION & CK DIGIT

20.004-1-65 042200 Address: Burns Hill Rd Town of: Ashford

West Valley Central School:

NYS Tax & Finance School District Code:

260 - Seasonal res Roll Sect. 1

39,700

62.00

64.032

Parcel Acreage:

Account No.

Bank Code

Estimated State Aid:

CNTY 19,991,024

TOWN 144,476

PROPERTY TAXPAYER'S BILL OF RIGHTS

The Total Assessed Value of this property is:

The Uniform Percentage of Value used to establish assessments in your municipality was: The assessor estimates the Full Market Value of this property as of July 1, 2012 was:

If you feel your assessment is too high, you have the right to seek a reduction in the future. For further information, please talk to your assessor or go to www.cattco.org/real_property. Please note that the period for filing complaints

on the above assessment has passed.

Exemption	Value	Tax Purpose	Full Value Estimate	Exemption	Value	Tax Purpose	Full Value Estimate
Exchiption	v aruc	Tux Turpose	I dii value Estillate	Excliption	v aruc	Tax Turpose	Tull value Estillate

PROPERTY TAXES Taxing Purpose	Total Tax Levy	% Change From <u>Prior Year</u>	Taxable Assessed Value or Units	Rates per \$1000 or per Unit	Tax Amount		
County Tax - 2014	1,022,579	5.0	39,700.00	13.406789	532.25		
Medicaid	600,078	-2.0	39,700.00	7.867488	312.34		
Town Tax - 2014	414,872	36.5	39,700.00	5.419489	215.15		
West Valley Fire TOTA	AL 167,093	0.0	39,700.00	2.094571	83.15		
If 65 or over, and this is your	primary residence, you may be						
eligible for a Sr. Citizen exemption. You must apply by 3/1.							
For more information, call your assessor at 716/942-6016							
Town Clerk/Tax Collector Of	ffice has been moved to the						

Property description(s): 15 05 06 NRF

Front of the building. Please use front door.

Penalty/Interest	<u>Amount</u>	Total Due
0.00	1,142.89	1,142.89
11.43	1,142.89	1,154.32
22.86	1,142.89	1,165.75
	0.00 11.43	0.00 1,142.89 11.43 1,142.89

TOTAL TAXES DUE

\$1,142.89

Apply For Third Party Notification By: 11/30/2014

CHECK BOX [] AND RETURN ENTIRE BILL FOR RECEIPT

Bill No. 001024 2014 TOWN & COUNTY TAXES 042200 RECEIVER'S STUB 20.004-1-65 Ashford Town of: Pay By: 01/31/2014 **Bank Code** 0.00 1.142.89 1.142.89 School: West Valley Central 02/28/2014 11.43 1,142.89 1,154.32 Property Address: Burns Hill Rd TOTAL TAXES DUE 03/31/2014 22.86 1,142.89 1,165.75 \$1,142.89

Radich John S Radich Ann Marie 1970 Billington Rd East Aurora, NY 14052



* For Fiscal Year 01/01/2014 to 12/31/2014

* Warrant Date 12/11/2013

Sequence No.

Bill No.

001025 880

Page No. 1 of 2

MAKE CHECKS PAYABLE TO:

Patricia R Dashnaw, Tax Coll PO Box 306

West Valley, NY 14171

716-942-6016 ext 8

TO PAY IN PERSON

Ashford Community Center 9377 Route 240 West Valley Jan Tu/Th 8-5 W 5-7 Sat 9-11

Feb Tu 8-2 Th 12-5 Mar Tu 8-2 Th 12-5

Radotavich Carl 72 Weeden Rd

Randolph, NY 14772-9701

SWIS S/B/L ADDRESS & LEGAL DESCRIPTION & CK DIGIT

29.011-2-16 042200 Address: 5303 Depot St Town of: Ashford

School: West Valley Central

NYS Tax & Finance School District Code:

26,100

443 - Feed sales Roll Sect. 1 Parcel Acreage: 1.58

Account No. 0800

Bank Code

Estimated State Aid:

CNTY 19,991,024

TOWN 144,476

PROPERTY TAXPAYER'S BILL OF RIGHTS The Total Assessed Value of this property is:

The Uniform Percentage of Value used to establish assessments in your municipality was:

62.00 The assessor estimates the Full Market Value of this property as of July 1, 2012 was: 42,097

If you feel your assessment is too high, you have the right to seek a reduction in the future. For further information, please talk to your assessor or go to www.cattco.org/real_property. Please note that the period for filing complaints on the above assessment has passed.

<u>Exemption</u>	Value	Tax Purpose	Full Value Estimate	<u>Exemption</u>	Value	Tax Purpose	Full Value Estimate

PROPERTY TAXES Taxing Purpose	<u>S</u>	Total Tax Levy	% Change From <u>Prior Year</u>	Taxable Assessed Value or Units	Rates per \$1000 or per Unit	Tax Amount
County Tax - 2014		1,022,579	5.0	26,100.00	13.406789	349.92
Medicaid		600,078	-2.0	26,100.00	7.867488	205.34
Town Tax - 2014		414,872	36.5	26,100.00	5.419489	141.45
School Relevy						1,105.67
West Valley Fire	TOTAL	167,093	0.0	26,100.00	2.094571	54.67
West Valley Light	TOTAL	9,239	0.0	26,100.00	.743235	19.40
If 65 or over and this	ic vour prime	er racidanaa van may ba				

If 65 or over, and this is your primary residence, you may be eligible for a Sr. Citizen exemption. You must apply by 3/1. For more information, call your assessor at 716/942-6016

Town Clerk/Tax Collector Office has been moved to the

Front of the building. Please use front door.

Taxes from one or more prior levies remain due and owing as of 12/10/12. For payment information contact the County Treasurers

Property description(s): 14 05 06

PENALTY SCHEDULE Penalty/Interest Amount **Total Due**

Due By:

Town of:

Apply For Third Party Notification By: 11/30/2014

CHECK BOX [] AND RETURN ENTIRE BILL FOR RECEIPT

2014 TOWN & COUNTY TAXES RECEIVER'S STUB

Ashford School: West Valley Central

Property Address: 5303 Depot St

Radotavich Carl 72 Weeden Rd Randolph, NY 14772-9701 Pay By:

Bill No. 001025 042200 29.011-2-16

Bank Code

TOTAL TAXES DUE \$1.876.45

** Prior Taxes Due **



* For Fiscal Year 01/01/2014 to 12/31/2014

* Warrant Date 12/11/2013

Bill No. Sequence No.

001025 881

2 of 2

Page No.

MAKE CHECKS PAYABLE TO:

Patricia R Dashnaw, Tax Coll PO Box 306

West Valley, NY 14171

716-942-6016 ext 8

TO PAY IN PERSON

Ashford Community Center 9377 Route 240 West Valley Jan Tu/Th 8-5 W 5-7 Sat 9-11

Feb Tu 8-2 Th 12-5 Mar Tu 8-2 Th 12-5

Radotavich Carl 72 Weeden Rd

Randolph, NY 14772-9701

SWIS S/B/L ADDRESS & LEGAL DESCRIPTION & CK DIGIT

042200 29.011-2-16 Address: 5303 Depot St Town of: Ashford

School: West Valley Central

NYS Tax & Finance School District Code:

443 - Feed sales Roll Sect. 1 1.58

Parcel Acreage: 0800

Account No.

Bank Code

Estimated State Aid:

CNTY 19,991,024

TOWN 144,476

PROPERTY TAXPAYER'S BILL OF RIGHTS The Total Assessed Value of this property is:

The Uniform Percentage of Value used to establish assessments in your municipality was: The assessor estimates the Full Market Value of this property as of July 1, 2012 was:

If you feel your assessment is too high, you have the right to seek a reduction in the future. For further information, please talk to your assessor or go to www.cattco.org/real_property. Please note that the period for filing complaints

on the above assessment has passed.

Exemption

Value

Tax Purpose

Full Value Estimate

Exemption

Value Tax Purpose

26,100

62.00

42,097

Full Value Estimate

PROPERTY TAXES

Taxing Purpose

Total Tax Levy

% Change From **Prior Year**

Taxable Assessed Value or Units

Rates per \$1000 or per Unit

Tax Amount

Property description(s): 14 05 06

PENALTY SCHEDULE	Penalty/Interest	Amount	Total Due
Due By: 01/31/2014	0.00	1,876.45	1,876.45
02/28/2014	18.76	1,876.45	1,895.21
03/31/2014	37.53	1,876.45	1,913.98

TOTAL TAXES DUE

\$1,876.45

Apply For Third Party Notification By: 11/30/2014

CHECK BOX [] AND RETURN ENTIRE BILL FOR RECEIPT

2014 TOWN & COUNTY TAXES RECEIVER'S STUB

Pay By: 01/31/2014

02/28/2014

03/31/2014

0.00 1.876.45 18.76 1,876.45 37.53 1,876.45 1.876.45 1,895.21 1,913.98

001025 042200 29.011-2-16

Bank Code

Bill No.

TOTAL TAXES DUE \$1.876.45

** Prior Taxes Due **

Radotavich Carl 72 Weeden Rd Randolph, NY 14772-9701

Town of:

School:

Property Address:

Ashford

West Valley Central

5303 Depot St



* For Fiscal Year 01/01/2014 to 12/31/2014

* Warrant Date 12/11/2013

Bill No. Sequence No.

14.08

001026 882 1 of 1

Page No.

MAKE CHECKS PAYABLE TO:

Patricia R Dashnaw, Tax Coll PO Box 306

West Valley, NY 14171

716-942-6016 ext 8

TO PAY IN PERSON

Ashford Community Center 9377 Route 240 West Valley Jan Tu/Th 8-5 W 5-7 Sat 9-11

Feb Tu 8-2 Th 12-5 Mar Tu 8-2 Th 12-5

Raffel Duane A Raffel Victoria L 4944 Bigelow Rd West Valley, NY 14171

SWIS S/B/L ADDRESS & LEGAL DESCRIPTION & CK DIGIT

11.004-2-9 042200

Address: 4944 Bigelow Rd

Town of: Ashford

School: West Valley Central

NYS Tax & Finance School District Code:

80,400

62.00

129,677

240 - Rural res Roll Sect. 1

Parcel Acreage: Account No.

Bank Code

Estimated State Aid:

CNTY 19,991,024

TOWN 144,476

PROPERTY TAXPAYER'S BILL OF RIGHTS

The Total Assessed Value of this property is:

The Uniform Percentage of Value used to establish assessments in your municipality was: The assessor estimates the Full Market Value of this property as of July 1, 2012 was:

If you feel your assessment is too high, you have the right to seek a reduction in the future. For further information, please talk to your assessor or go to www.cattco.org/real_property. Please note that the period for filing complaints

on the above assessment has passed.

Value Tax Purpose Full Value Estimate Value Exemption Exemption Tax Purpose Full Value Estimate

PROPERTY TAXES Taxing Purpose		Total Tax Levy	% Change From Prior Year	Taxable Assessed Value or Units	Rates per \$1000 or per Unit	Tax Amount
		<u> </u>			<u></u>	
County Tax - 2014		1,022,579	5.0	80,400.00	13.406789	1,077.91
Medicaid		600,078	-2.0	80,400.00	7.867488	632.55
Town Tax - 2014		414,872	36.5	80,400.00	5.419489	435.73
School Relevy						2,619.06
West Valley Fire	TOTAL	167,093	0.0	80,400.00	2.094571	168.40
If 65 or over, and this	is your primar	y residence, you may be				

eligible for a Sr. Citizen exemption. You must apply by 3/1. For more information, call your assessor at 716/942-6016 Town Clerk/Tax Collector Office has been moved to the

Front of the building. Please use front door.

Taxes from one or more prior levies remain due and owing as of 12/10/12. For payment information contact the County Treasurers

Office at 716/701-3296 or 716/938-2290.

Property description(s): 37 06 06

Penalty/Interest	<u>Amount</u>	Total Due
0.00	4,933.65	4,933.65
49.34	4,933.65	4,982.99
98.67	4,933.65	5,032.32
	0.00 49.34	0.00 4,933.65 49.34 4,933.65

TOTAL TAXES DUE

\$4,933.65

001026

11.004-2-9

Apply For Third Party Notification By: 11/30/2014

CHECK BOX [] AND RETURN ENTIRE BILL FOR RECEIPT

2014 TOWN & COUNTY TAXES RECEIVER'S STUB

Pay By: 01/31/2014 0.00 4,933.65 4.933.65 02/28/2014 49.34 4,933.65 4,982.99 03/31/2014 98.67 5,032.32 4.933.65

TOTAL TAXES DUE

042200

Bank Code

Bill No.

\$4,933.65 ** Prior Taxes Due **

Raffel Duane A Raffel Victoria L 4944 Bigelow Rd West Valley, NY 14171

Town of:

School:

Property Address:

Ashford

West Valley Central

4944 Bigelow Rd



* For Fiscal Year 01/01/2014 to 12/31/2014

* Warrant Date 12/11/2013

Bill No. Sequence No.

13.69

001027

Page No. 1 of 1

883

MAKE CHECKS PAYABLE TO:

Patricia R Dashnaw, Tax Coll PO Box 306

716-942-6016 ext 8

West Valley, NY 14171

TO PAY IN PERSON

Ashford Community Center 9377 Route 240 West Valley Jan Tu/Th 8-5 W 5-7 Sat 9-11

Feb Tu 8-2 Th 12-5 Mar Tu 8-2 Th 12-5

Ramadhan Ezaldeen Jr Ramadhan Amy 10440 Beech Tree Rd West Valley, NY 14171 SWIS S/B/L ADDRESS & LEGAL DESCRIPTION & CK DIGIT

11.004-2-29 042200

Address: 10440 Beech Tree Rd

Town of: Ashford

West Valley Central School:

NYS Tax & Finance School District Code:

65,900

62.00

106,290

280 - Res Multiple Roll Sect. 1

Parcel Acreage: Account No.

Bank Code

Estimated State Aid:

CNTY 19,991,024

TOWN 144,476

PROPERTY TAXPAYER'S BILL OF RIGHTS

The Total Assessed Value of this property is:

The Uniform Percentage of Value used to establish assessments in your municipality was: The assessor estimates the Full Market Value of this property as of July 1, 2012 was:

If you feel your assessment is too high, you have the right to seek a reduction in the future. For further information, please talk to your assessor or go to www.cattco.org/real_property. Please note that the period for filing complaints on the above assessment has passed.

Value Tax Purpose Full Value Estimate Value Exemption Exemption Tax Purpose Full Value Estimate

PROPERTY TAXES <u>Taxing Purpose</u>	Total Tax Levy	% Change From <u>Prior Year</u>	Taxable Assessed Value or Units	Rates per \$1000 or per Unit	Tax Amount
County Tax - 2014	1,022,579	5.0	65,900.00	13.406789	883.51
Medicaid	600,078	-2.0	65,900.00	7.867488	518.47
Town Tax - 2014	414,872	36.5	65,900.00	5.419489	357.14
School Relevy					2,004.81
West Valley Fire TOTAL	167,093	0.0	65,900.00	2.094571	138.03
If 65 or over, and this is your pri	mary residence, you may be				
eligible for a Sr. Citizen exempti	ion. You must apply by 3/1.				
For more information, call your	assessor at 716/942-6016				
Town Clerk/Tax Collector Office	e has been moved to the				

Property description(s): 44 06 06

Front of the building. Please use front door.

PENALTY SCHEDULE	Penalty/Interest	<u>Amount</u>	Total Due	7
Due By: 01/31/2014	0.00	3,901.96	3,901.96	T
02/28/2014	39.02	3,901.96	3,940.98	
03/31/2014	78.04	3,901.96	3,980.00	

TOTAL TAXES DUE

\$3,901.96

Apply For Third Party Notification By: 11/30/2014

CHECK BOX [] AND RETURN ENTIRE BILL FOR RECEIPT

Bill No. 001027 2014 TOWN & COUNTY TAXES 042200 RECEIVER'S STUB 11.004-2-29 Ashford Town of: Pay By: 01/31/2014 **Bank Code** 0.00 3.901.96 3.901.96 School: West Valley Central 02/28/2014 39.02 3,901.96 3,940.98 Property Address: 10440 Beech Tree Rd TOTAL TAXES DUE 03/31/2014 78.04 3,901.96 3,980.00 \$3,901.96

Ramadhan Ezaldeen Jr Ramadhan Amy 10440 Beech Tree Rd West Valley, NY 14171



* For Fiscal Year 01/01/2014 to 12/31/2014

* Warrant Date 12/11/2013

Bill No. Sequence No.

14.50

001028 884

Page No.

1 of 1

MAKE CHECKS PAYABLE TO:

Patricia R Dashnaw, Tax Coll

PO Box 306 West Valley, NY 14171

716-942-6016 ext 8

TO PAY IN PERSON

Ashford Community Center 9377 Route 240 West Valley Jan Tu/Th 8-5 W 5-7 Sat 9-11

Feb Tu 8-2 Th 12-5 Mar Tu 8-2 Th 12-5

Ramadhan Jr Allee A. Ramadhan Omar 120 Bree Ct Grasonville, MD 21638 SWIS S/B/L ADDRESS & LEGAL DESCRIPTION & CK DIGIT

11.004-2-22 042200 Address: Beech Tree Rd

Town of: Ashford

West Valley Central School:

NYS Tax & Finance School District Code:

323 - Vacant rural Roll Sect. 1

Parcel Acreage: Account No. 0287

Bank Code

CNTY 19,991,024 **Estimated State Aid:** 10,700

62.00

17.258

TOWN 144,476

PROPERTY TAXPAYER'S BILL OF RIGHTS

The Total Assessed Value of this property is:

The Uniform Percentage of Value used to establish assessments in your municipality was: The assessor estimates the Full Market Value of this property as of July 1, 2012 was:

If you feel your assessment is too high, you have the right to seek a reduction in the future. For further information, please talk to your assessor or go to www.cattco.org/real_property. Please note that the period for filing complaints

on the above assessment has passed.

For more information, call your assessor at 716/942-6016 Town Clerk/Tax Collector Office has been moved to the

Value Tax Purpose Full Value Estimate Value Exemption Exemption Tax Purpose Full Value Estimate

PROPERTY TAXES Taxing Purpose	Total Tax Levy	% Change From Prior Year	Taxable Assessed Value or Units	Rates per \$1000 or per Unit	Tax Amount
Taxing Ful pose	Total Tax Levy	riioi ieai		or per omt	Tax Amount
County Tax - 2014	1,022,579	5.0	10,700.00	13.406789	143.45
Medicaid	600,078	-2.0	10,700.00	7.867488	84.18
Town Tax - 2014	414,872	36.5	10,700.00	5.419489	57.99
West Valley Fire TOTAL	167,093	0.0	10,700.00	2.094571	22.41
If 65 or over, and this is your primary residence, you may be					
eligible for a Sr. Citizen exemption.	You must apply by 3/1.				

Property description(s): 44 06 06

Front of the building. Please use front door.

Penalty/Interest	<u>Amount</u>	<u> 1 otai Due</u>
0.00	308.03	308.03
3.08	308.03	311.11
6.16	308.03	314.19
	0.00 3.08	0.00 308.03 3.08 308.03

TOTAL TAXES DUE

\$308.03

Apply For Third Party Notification By: 11/30/2014

CHECK BOX [] AND RETURN ENTIRE BILL FOR RECEIPT

Bill No. 2014 TOWN & COUNTY TAXES 001028 042200 11.004-2-22 RECEIVER'S STUB Ashford Town of: 308.03 Bank Code Pay By: 01/31/2014 0.00 308.03 School: West Valley Central 02/28/2014 3.08 308.03 311.11 Property Address: Beech Tree Rd TOTAL TAXES DUE 03/31/2014 308.03 314.19 6.16 \$308.03

Ramadhan Jr Allee A. Ramadhan Omar 120 Bree Ct Grasonville, MD 21638



* For Fiscal Year 01/01/2014 to 12/31/2014

* Warrant Date 12/11/2013

Bill No. Sequence No.

001029 885 1 of 1

Page No.

MAKE CHECKS PAYABLE TO:

Patricia R Dashnaw, Tax Coll PO Box 306

West Valley, NY 14171 716-942-6016 ext 8

TO PAY IN PERSON

Ashford Community Center 9377 Route 240 West Valley Jan Tu/Th 8-5 W 5-7 Sat 9-11

Feb Tu 8-2 Th 12-5 Mar Tu 8-2 Th 12-5

Ramadhan Jr Allee A. Ramadhan Omar 120 Bree Ct Grasonville, MD 21638 SWIS S/B/L ADDRESS & LEGAL DESCRIPTION & CK DIGIT

11.004-2-33.2 042200 Address: Beech Tree Rd

Town of: Ashford

West Valley Central School:

NYS Tax & Finance School District Code:

314 - Rural vac<10 Roll Sect. 1 6.43

Parcel Acreage: Account No.

Bank Code

CNTY 19,991,024 **Estimated State Aid:**

4,600

62.00

7,419

TOWN 144,476

PROPERTY TAXPAYER'S BILL OF RIGHTS

The Total Assessed Value of this property is:

The Uniform Percentage of Value used to establish assessments in your municipality was: The assessor estimates the Full Market Value of this property as of July 1, 2012 was:

If you feel your assessment is too high, you have the right to seek a reduction in the future. For further information, please talk to your assessor or go to www.cattco.org/real_property. Please note that the period for filing complaints

on the above assessment has passed.

Value Tax Purpose Full Value Estimate Value Exemption Exemption Tax Purpose Full Value Estimate

PROPERTY TAXES	<u>S</u>		% Change From	Taxable Assessed Value or Units	Rates per_\$1000	
Taxing Purpose		Total Tax Levy	Prior Year		<u>or per Unit</u>	Tax Amount
County Tax - 2014		1,022,579	5.0	4,600.00	13.406789	61.67
Medicaid		600,078	-2.0	4,600.00	7.867488	36.19
Town Tax - 2014		414,872	36.5	4,600.00	5.419489	24.93
West Valley Fire	TOTAL	167,093	0.0	4,600.00	2.094571	9.64
If 65 or over, and this	is your prima	ry residence, you may be				
eligible for a Sr. Citiz	en exemption	You must apply by 3/1.				
For more information	, call your ass	essor at 716/942-6016				

Property description(s): 44 06 06 NRF

Town Clerk/Tax Collector Office has been moved to the

Front of the building. Please use front door.

PENALTY SCHEDULE	Penalty/Interest	<u>Amount</u>	Total Due
Due By: 01/31/2014	0.00	132.43	132.43
02/28/2014	1.32	132.43	133.75
03/31/2014	2.65	132.43	135.08

TOTAL TAXES DUE

\$132.43

Apply For Third Party Notification By: 11/30/2014

CHECK BOX [] AND RETURN ENTIRE BILL FOR RECEIPT

Bill No. 2014 TOWN & COUNTY TAXES 001029 042200 11.004-2-33.2 RECEIVER'S STUB Ashford Town of: Pay By: 01/31/2014 **Bank Code** 0.00 132.43 132.43 School: West Valley Central 02/28/2014 1.32 132.43 133.75 Property Address: Beech Tree Rd TOTAL TAXES DUE 03/31/2014 132.43 135.08 2.65 \$132.43

Ramadhan Jr Allee A. Ramadhan Omar 120 Bree Ct Grasonville, MD 21638



* For Fiscal Year 01/01/2014 to 12/31/2014

* Warrant Date 12/11/2013

Bill No. Sequence No.

7.90

001030

Page No.

886 1 of 1

MAKE CHECKS PAYABLE TO:

Patricia R Dashnaw, Tax Coll PO Box 306

West Valley, NY 14171

716-942-6016 ext 8

TO PAY IN PERSON

Ashford Community Center 9377 Route 240 West Valley Jan Tu/Th 8-5 W 5-7 Sat 9-11

Feb Tu 8-2 Th 12-5 Mar Tu 8-2 Th 12-5

Ramadhan Kimio 185 S Fitzhugh St Rochester, NY 14608 SWIS S/B/L ADDRESS & LEGAL DESCRIPTION & CK DIGIT

11.004-2-32.1 042200

Address: 10493 Beech Tree Rd

Town of: Ashford

West Valley Central School:

NYS Tax & Finance School District Code:

54,400

62.00

87,742

210 - 1 Family Res Roll Sect. 1

Parcel Acreage: Account No.

Bank Code

Estimated State Aid:

CNTY 19,991,024

TOWN 144,476

PROPERTY TAXPAYER'S BILL OF RIGHTS

The Total Assessed Value of this property is:

The Uniform Percentage of Value used to establish assessments in your municipality was: The assessor estimates the Full Market Value of this property as of July 1, 2012 was:

If you feel your assessment is too high, you have the right to seek a reduction in the future. For further information,

For more information, call your assessor at 716/942-6016 Town Clerk/Tax Collector Office has been moved to the

please talk to your assessor or go to www.cattco.org/real_property. Please note that the period for filing complaints on the above assessment has passed.

Value Tax Purpose Full Value Estimate Value Exemption Exemption Tax Purpose Full Value Estimate

PROPERTY TAXES Taxing Purpose	<u>Total Tax Levy</u>	% Change From <u>Prior Year</u>	Taxable Assessed Value or Units	Rates per \$1000 or per Unit	Tax Amount	
County Tax - 2014	1,022,579	5.0	54,400.00	13.406789	729.33	
Medicaid	600,078	-2.0	54,400.00	7.867488	427.99	
Town Tax - 2014	414,872	36.5	54,400.00	5.419489	294.82	
West Valley Fire TOTAL	167,093	0.0	54,400.00	2.094571	113.94	
If 65 or over, and this is your primary residence, you may be						
eligible for a Sr. Citizen exemption. You must apply by 3/1.						

Property description(s): 44 06 06

Front of the building. Please use front door.

PENALTY SCHEDULE	Penaity/Interest	<u>Amount</u>	Total Due
Due By: 01/31/2014	0.00	1,566.08	1,566.08
02/28/2014	15.66	1,566.08	1,581.74
03/31/2014	31.32	1,566.08	1,597.40

TOTAL TAXES DUE

\$1,566.08

001030

Apply For Third Party Notification By: 11/30/2014

CHECK BOX [] AND RETURN ENTIRE BILL FOR RECEIPT

2014 TOWN & COUNTY TAXES RECEIVER'S STUB

Pay By: 01/31/2014 0.00 1.566.08 1,566.08 02/28/2014 15.66 1,566.08 1,581.74 03/31/2014 31.32 1,566.08 1,597.40

Bank Code TOTAL TAXES DUE

Bill No.

\$1,566.08

042200 11.004-2-32.1

Ramadhan Kimio 185 S Fitzhugh St Rochester, NY 14608

Town of:

School:

Property Address:

Ashford

West Valley Central

10493 Beech Tree Rd



* For Fiscal Year 01/01/2014 to 12/31/2014

* Warrant Date 12/11/2013

Bill No. Sequence No.

001031

Page No.

887 1 of 1

MAKE CHECKS PAYABLE TO:

Patricia R Dashnaw, Tax Coll PO Box 306

716-942-6016 ext 8

West Valley, NY 14171

TO PAY IN PERSON

Ashford Community Center 9377 Route 240 West Valley Jan Tu/Th 8-5 W 5-7 Sat 9-11 Feb Tu 8-2 Th 12-5 Mar Tu 8-2 Th 12-5

Ramadhan Kimio 185 S Fitzhugh St Rochester, NY 14608

SWIS S/B/L ADDRESS & LEGAL DESCRIPTION & CK DIGIT

11.004-2-39 042200 Address: Beech Tree Rd Town of: Ashford

West Valley Central School:

NYS Tax & Finance School District Code:

5,200

62.00

8,387

314 - Rural vac<10 Roll Sect. 1 7.01

Parcel Acreage: Account No.

Estimated State Aid:

Bank Code

CNTY 19,991,024

TOWN 144,476

PROPERTY TAXPAYER'S BILL OF RIGHTS

The Total Assessed Value of this property is:

The Uniform Percentage of Value used to establish assessments in your municipality was: The assessor estimates the Full Market Value of this property as of July 1, 2012 was:

If you feel your assessment is too high, you have the right to seek a reduction in the future. For further information, please talk to your assessor or go to www.cattco.org/real_property. Please note that the period for filing complaints

on the above assessment has passed.

Exemption	<u>Value</u>	Tax Purpose	Full Value Estimate	Exemption	Value	Tax Purpose	Full Value Estimate
------------------	--------------	-------------	---------------------	------------------	-------	-------------	---------------------

PROPERTY TAXES Taxing Purpose	Total Tax Levy	% Change From <u>Prior Year</u>	Taxable Assessed Value or Units	Rates per \$1000 or per Unit	Tax Amount
County Tax - 2014	1,022,579	5.0	5,200.00	13.406789	69.72
Medicaid	600,078	-2.0	5,200.00	7.867488	40.91
Town Tax - 2014	414,872	36.5	5,200.00	5.419489	28.18
West Valley Fire TOTAL	L 167,093	0.0	5,200.00	2.094571	10.89
If 65 or over, and this is your primary residence, you may be					
eligible for a Sr. Citizen exemption. You must apply by 3/1.					
For more information, call your assessor at 716/942-6016					
Town Clerk/Tax Collector Off	ice has been moved to the				

Property description(s): 44 06 06

Front of the building. Please use front door.

renaity/interest	Amount	10tal Due
0.00	149.70	149.70
1.50	149.70	151.20
2.99	149.70	152.69
	0.00 1.50	0.00 149.70 1.50 149.70

TOTAL TAXES DUE

\$149.70

Apply For Third Party Notification By: 11/30/2014

CHECK BOX [] AND RETURN ENTIRE BILL FOR RECEIPT

Bill No. 2014 TOWN & COUNTY TAXES 001031 042200 11.004-2-39 RECEIVER'S STUB Ashford Town of: 149.70 Bank Code Pay By: 01/31/2014 0.00 149.70 West Valley Central School: 02/28/2014 1.50 149.70 151.20 Property Address: Beech Tree Rd TOTAL TAXES DUE 03/31/2014 2.99 149.70 152.69 \$149.70

Ramadhan Kimio 185 S Fitzhugh St Rochester, NY 14608



* For Fiscal Year 01/01/2014 to 12/31/2014

* Warrant Date 12/11/2013

Bill No. Sequence No. Page No.

0.69

001032

1 of 1

888

MAKE CHECKS PAYABLE TO:

Patricia R Dashnaw, Tax Coll PO Box 306

West Valley, NY 14171

716-942-6016 ext 8

TO PAY IN PERSON

Ashford Community Center 9377 Route 240 West Valley Jan Tu/Th 8-5 W 5-7 Sat 9-11

Feb Tu 8-2 Th 12-5 Mar Tu 8-2 Th 12-5

Rappa James J Sr PO Box 42

West Valley, NY 14171-0042

SWIS S/B/L ADDRESS & LEGAL DESCRIPTION & CK DIGIT

19.004-1-8.2 042200 Address: 9718 Us Rte 219

Town of: Ashford

West Valley Central School:

NYS Tax & Finance School District Code:

58,900

62.00

210 - 1 Family Res Roll Sect. 1

Parcel Acreage:

Account No.

Bank Code

Estimated State Aid:

CNTY 19,991,024

TOWN 144,476

PROPERTY TAXPAYER'S BILL OF RIGHTS

The Total Assessed Value of this property is:

The Uniform Percentage of Value used to establish assessments in your municipality was: The assessor estimates the Full Market Value of this property as of July 1, 2012 was:

95,000 If you feel your assessment is too high, you have the right to seek a reduction in the future. For further information, please talk to your assessor or go to www.cattco.org/real_property. Please note that the period for filing complaints

on the above assessment has passed.

For more information, call your assessor at 716/942-6016 Town Clerk/Tax Collector Office has been moved to the

Front of the building. Please use front door.

Value Tax Purpose Full Value Estimate Value Exemption Exemption Tax Purpose Full Value Estimate Cvet C/t 12,400 COUNTY/TOWN 20,000

PROPERTY TAXES			% Change From	Taxable Assessed Value or Units	Rates per \$1000	
Taxing Purpose		Total Tax Levy	Prior Year	Tallante rappessed value of Carlo	or per Unit	Tax Amount
County Tax - 2014		1,022,579	5.0	46,500.00	13.406789	623.42
Medicaid		600,078	-2.0	46,500.00	7.867488	365.84
Town Tax - 2014		414,872	36.5	46,500.00	5.419489	252.01
West Valley Fire T	TOTAL	167,093	0.0	58,900.00	2.094571	123.37
If 65 or over, and this is your primary residence, you may be						
eligible for a Sr. Citizen	exemption.	You must apply by 3/1.				

2011 BAR Property description(s): 63 05 06 L/P 887-1099 PENALTY SCHEDULE Penalty/Interest Amount **Total Due** Due By: 01/31/2014 0.00 1.364.64 1.364.64 02/28/2014 1,364.64 1,378.29 13.65

27.29

TOTAL TAXES DUE

\$1,364.64

001032

Apply For Third Party Notification By: 11/30/2014

West Valley Central

9718 Us Rte 219

CHECK BOX [] AND RETURN ENTIRE BILL FOR RECEIPT

2014 TOWN & COUNTY TAXES RECEIVER'S STUB Ashford Town of:

1,364.64

1,391.93

Pay By: 01/31/2014 0.00 1.364.64 02/28/2014 13.65 1,364.64

1,364,64 1,378.29 03/31/2014 27.29 1,364.64 1,391.93

TOTAL TAXES DUE \$1,364.64

042200 19.004-1-8.2

Bill No.

Bank Code

Rappa James J Sr PO Box 42 West Valley, NY 14171-0042

School:

Property Address:

03/31/2014



* For Fiscal Year 01/01/2014 to 12/31/2014

* Warrant Date 12/11/2013

Bill No. Sequence No.

5.55

001033 889

Page No.

1 of 1

MAKE CHECKS PAYABLE TO:

Patricia R Dashnaw, Tax Coll PO Box 306

West Valley, NY 14171

716-942-6016 ext 8

TO PAY IN PERSON

Ashford Community Center 9377 Route 240 West Valley Jan Tu/Th 8-5 W 5-7 Sat 9-11 Feb Tu 8-2 Th 12-5

Mar Tu 8-2 Th 12-5

Rappl Joseph P Rappl Karen S 10983 Scoby Rd Springville, NY 14141

SWIS S/B/L ADDRESS & LEGAL DESCRIPTION & CK DIGIT

10.003-2-12.3 042200 Address: 10983 Scoby Rd

Town of: Ashford Griffith Institute School:

NYS Tax & Finance School District Code:

56,500

62.00

91.129

210 - 1 Family Res Roll Sect. 1

Parcel Acreage: Account No.

Bank Code

Estimated State Aid:

CNTY 19,991,024

TOWN 144,476

PROPERTY TAXPAYER'S BILL OF RIGHTS

The Total Assessed Value of this property is:

The Uniform Percentage of Value used to establish assessments in your municipality was: The assessor estimates the Full Market Value of this property as of July 1, 2012 was:

If you feel your assessment is too high, you have the right to seek a reduction in the future. For further information, please talk to your assessor or go to www.cattco.org/real_property. Please note that the period for filing complaints

on the above assessment has passed.

Value Tax Purpose Full Value Estimate Value Exemption Exemption Tax Purpose Full Value Estimate

PROPERTY TAXES	<u>S</u>		% Change From	Taxable Assessed Value or Units	Rates per \$1000	
Taxing Purpose		Total Tax Levy	Prior Year		or per Unit	Tax Amount
County Tax - 2014		1,022,579	5.0	56,500.00	13.406789	757.48
Medicaid		600,078	-2.0	56,500.00	7.867488	444.51
Town Tax - 2014		414,872	36.5	56,500.00	5.419489	306.20
West Valley Fire	TOTAL	167,093	0.0	56,500.00	2.094571	118.34
If 65 or over, and this is your primary residence, you may be						
eligible for a Sr. Citizen exemption. You must apply by 3/1.						

For more information, call your assessor at 716/942-6016 Town Clerk/Tax Collector Office has been moved to the Front of the building. Please use front door.

Ashford

10983 Scoby Rd

Property description(s): 53 06 07

PENALTY SCHEDULE	Penalty/Interest	Amount	Total Due
Due By: 01/31/2014	0.00	1,626.53	1,626.53
02/28/2014	16.27	1,626.53	1,642.80
03/31/2014	32.53	1,626.53	1.659.06

TOTAL TAXES DUE

\$1,626.53

Apply For Third Party Notification By: 11/30/2014

CHECK BOX [] AND RETURN ENTIRE BILL FOR RECEIPT

2014 TOWN & COUNTY TAXES RECEIVER'S STUB Griffith Institute

Pay By: 01/31/2014 0.00 1,626.53 1,626.53 02/28/2014 16.27 1,626.53 03/31/2014 32.53 1,626.53

1,642.80 1,659.06 Bill No. 001033 042200 10.003-2-12.3

Bank Code

TOTAL TAXES DUE \$1,626.53

Rappl Joseph P Rappl Karen S 10983 Scoby Rd Springville, NY 14141

Town of:

School:

Property Address:



* For Fiscal Year 01/01/2014 to 12/31/2014

* Warrant Date 12/11/2013

Bill No. Sequence No.

001034 890

Page No. 1 of 1

MAKE CHECKS PAYABLE TO:

Patricia R Dashnaw, Tax Coll

PO Box 306 West Valley, NY 14171

716-942-6016 ext 8

TO PAY IN PERSON

Ashford Community Center 9377 Route 240 West Valley Jan Tu/Th 8-5 W 5-7 Sat 9-11

Feb Tu 8-2 Th 12-5 Mar Tu 8-2 Th 12-5

Rappl Paul J

4840 Bussendorfer Rd Orchard Park, NY 14127 SWIS S/B/L ADDRESS & LEGAL DESCRIPTION & CK DIGIT

10.003-2-12.2 042200 Address: Scoby Rd Town of: Ashford

Griffith Institute School:

NYS Tax & Finance School District Code:

6,000

62.00

9,677

314 - Rural vac<10 Roll Sect. 1

Parcel Acreage: 5.63

Account No.

Bank Code

Estimated State Aid:

CNTY 19,991,024

TOWN 144,476

PROPERTY TAXPAYER'S BILL OF RIGHTS

The Total Assessed Value of this property is:

The Uniform Percentage of Value used to establish assessments in your municipality was: The assessor estimates the Full Market Value of this property as of July 1, 2012 was:

If you feel your assessment is too high, you have the right to seek a reduction in the future. For further information, please talk to your assessor or go to www.cattco.org/real_property. Please note that the period for filing complaints

on the above assessment has passed.

For more information, call your assessor at 716/942-6016 Town Clerk/Tax Collector Office has been moved to the

Value Tax Purpose Full Value Estimate Value Exemption Exemption Tax Purpose Full Value Estimate

PROPERTY TAXES Taxing Purpose	Total Tax Levy	% Change From Prior Year	Taxable Assessed Value or Units	Rates per \$1000 or per Unit	Tax Amount
	<u></u>				
County Tax - 2014	1,022,579	5.0	6,000.00	13.406789	80.44
Medicaid	600,078	-2.0	6,000.00	7.867488	47.20
Town Tax - 2014	414,872	36.5	6,000.00	5.419489	32.52
West Valley Fire TOTAL	167,093	0.0	6,000.00	2.094571	12.57
If 65 or over, and this is your primary residence, you may be					
eligible for a Sr. Citizen exemption. You must apply by 3/1.					

Property description(s): 53 06 07

Front of the building. Please use front door.

Penaity/Interest	Amount	<u> 1 otai Due</u>
0.00	172.73	172.73
1.73	172.73	174.46
3.45	172.73	176.18
	0.00 1.73	0.00 172.73 1.73 172.73

TOTAL TAXES DUE

\$172.73

Apply For Third Party Notification By: 11/30/2014

CHECK BOX [] AND RETURN ENTIRE BILL FOR RECEIPT

Bill No. 2014 TOWN & COUNTY TAXES 001034 042200 10.003-2-12.2 RECEIVER'S STUB Ashford Town of: Pay By: 01/31/2014 Bank Code 0.00 172.73 172.73 School: Griffith Institute 02/28/2014 1.73 172.73 174.46 Property Address: TOTAL TAXES DUE Scoby Rd 03/31/2014 172.73 176.18 3.45 \$172.73

Rappl Paul J 4840 Bussendorfer Rd Orchard Park, NY 14127



* For Fiscal Year 01/01/2014 to 12/31/2014

* Warrant Date 12/11/2013

Bill No. Sequence No.

001035 891

Page No. 1 of 1

MAKE CHECKS PAYABLE TO:

Patricia R Dashnaw, Tax Coll PO Box 306

West Valley, NY 14171

716-942-6016 ext 8

TO PAY IN PERSON

Ashford Community Center 9377 Route 240 West Valley Jan Tu/Th 8-5 W 5-7 Sat 9-11 Feb Tu 8-2 Th 12-5

Mar Tu 8-2 Th 12-5

Rappl Paul J (50% Int) Rappl Peter G (50% Int) 4848 Bussendorfer Rd Orchard Park, NY 14127

SWIS S/B/L ADDRESS & LEGAL DESCRIPTION & CK DIGIT

10.003-2-12.1 042200 Address: Scoby Rd Town of: Ashford

Griffith Institute School:

NYS Tax & Finance School District Code:

51,200

62.00

82.581

240 - Rural res Roll Sect. 1

Parcel Acreage: 119.61

Account No. 0618

Estimated State Aid:

Bank Code

CNTY 19,991,024

TOWN 144,476

PROPERTY TAXPAYER'S BILL OF RIGHTS

The Total Assessed Value of this property is:

The Uniform Percentage of Value used to establish assessments in your municipality was:

The assessor estimates the Full Market Value of this property as of July 1, 2012 was:

If you feel your assessment is too high, you have the right to seek a reduction in the future. For further information, please talk to your assessor or go to www.cattco.org/real_property. Please note that the period for filing complaints on the above assessment has passed.

Value Tax Purpose Full Value Estimate Value Exemption Exemption Tax Purpose Full Value Estimate

PROPERTY TAXES Taxing Purpose	<u>Total Tax Levy</u>	% Change From <u>Prior Year</u>	Taxable Assessed Value or Units	Rates per \$1000 or per Unit	Tax Amount
County Tax - 2014	1,022,579	5.0	51,200.00	13.406789	686.43
Medicaid	600,078	-2.0	51,200.00	7.867488	402.82
Town Tax - 2014	414,872	36.5	51,200.00	5.419489	277.48
West Valley Fire TOT	AL 167,093	0.0	51,200.00	2.094571	107.24
If 65 or over, and this is your primary residence, you may be					
eligible for a Sr. Citizen exemption. You must apply by 3/1.					
For more information, call y	our assessor at 716/942-6016				

Property description(s): 53/54 06 07

Front of the building. Please use front door.

Town Clerk/Tax Collector Office has been moved to the

PENALTY SCHEDULE	Penaity/Interest	<u>Amount</u>	Total Due
Due By: 01/31/2014	0.00	1,473.97	1,473.97
02/28/2014	14.74	1,473.97	1,488.71
03/31/2014	29.48	1,473.97	1,503.45

TOTAL TAXES DUE

\$1,473.97

001035

\$1,473.97

Apply For Third Party Notification By: 11/30/2014

CHECK BOX [] AND RETURN ENTIRE BILL FOR RECEIPT

Ashford Town of: School: Griffith Institute

Rappl Paul J (50% Int) Rappl Peter G (50% Int) 4848 Bussendorfer Rd Orchard Park, NY 14127

Scoby Rd

Property Address:

Bill No. 2014 TOWN & COUNTY TAXES 042200 10.003-2-12.1 RECEIVER'S STUB Pay By: 01/31/2014 **Bank Code** 0.00 1,473,97 1,473.97 02/28/2014 14.74 1,473.97 1,488.71 TOTAL TAXES DUE 03/31/2014 29.48 1,473.97 1,503.45



* For Fiscal Year 01/01/2014 to 12/31/2014

* Warrant Date 12/11/2013

Bill No. Sequence No.

50.15

001036 892 1 of 1

Page No.

MAKE CHECKS PAYABLE TO:

Patricia R Dashnaw, Tax Coll PO Box 306

West Valley, NY 14171

716-942-6016 ext 8

TO PAY IN PERSON

Ashford Community Center 9377 Route 240 West Valley Jan Tu/Th 8-5 W 5-7 Sat 9-11 Feb Tu 8-2 Th 12-5

Mar Tu 8-2 Th 12-5

Ravnor John 398 Adam St

PROPERTY TAXPAYER'S BILL OF RIGHTS

The Total Assessed Value of this property is:

Tonawanda, NY 14150

SWIS S/B/L ADDRESS & LEGAL DESCRIPTION & CK DIGIT

19.001-2-31.1 042200

Address: Connoisarauley Rd

Town of: Ashford

Griffith Institute School:

NYS Tax & Finance School District Code:

260 - Seasonal res Roll Sect. 1

Parcel Acreage:

Account No. 0430

Bank Code

Estimated State Aid:

CNTY 19,991,024 TOWN 144,476

49,500

The Uniform Percentage of Value used to establish assessments in your municipality was: 62.00 The assessor estimates the Full Market Value of this property as of July 1, 2012 was: 79,839

If you feel your assessment is too high, you have the right to seek a reduction in the future. For further information, please talk to your assessor or go to www.cattco.org/real_property. Please note that the period for filing complaints

on the above assessment has passed.

Value Tax Purpose Full Value Estimate Value Exemption Exemption Tax Purpose Full Value Estimate

PROPERTY TAXES <u>Taxing Purpose</u>	Total Tax Levy	% Change From <u>Prior Year</u>	Taxable Assessed Value or Units	Rates per \$1000 or per Unit	Tax Amount
County Tax - 2014	1,022,579	5.0	49,500.00	13.406789	663.64
Medicaid	600,078	-2.0	49,500.00	7.867488	389.44
Town Tax - 2014	414,872	36.5	49,500.00	5.419489	268.26
West Valley Fire TOTAL	167,093	0.0	49,500.00	2.094571	103.68
If 65 or over, and this is your prima	ary residence, you may be				
eligible for a Sr. Citizen exemption	You must apply by 3/1.				

For more information, call your assessor at 716/942-6016 Town Clerk/Tax Collector Office has been moved to the Front of the building. Please use front door.

Property description(s): 11 06 07

PENALTY SCHEDULE	Penalty/Interest	Amount	Total Due	TOTAL TAXECDIE	\$1.43
Due By: 01/31/2014	0.00	1,425.02	1,425.02	TOTAL TAXES DUE	\$1,42
02/28/2014	14.25	1,425.02	1,439.27		
03/31/2014	28.50	1,425.02	1,453.52		

25.02

Apply For Third Party Notification By: 11/30/2014

CHECK BOX [] AND RETURN ENTIRE BILL FOR RECEIPT

		2014 TOWN	N & COUNTY TA	AXES		Bill No.	001036
Town of:	Ashford	RECEIV	ER'S STUB			042200	19.001-2-31.1
School:	Griffith Institute	Pay By: 01/31/2014	0.00	1,425.02	1,425.02	Bank Co	de
Property Address:	Connoisarauley Rd	02/28/2014	14.25	1,425.02	1,439.27	TOTAL	TAXES DUE
	•	03/31/2014	28.50	1,425.02	1,453.52		\$1,425.02

Raynor John 398 Adam St Tonawanda, NY 14150



* For Fiscal Year 01/01/2014 to 12/31/2014

* Warrant Date 12/11/2013

Bill No. Sequence No. Page No.

63.10

001037

893 1 of 1

SWIS S/B/L ADDRESS & LEGAL DESCRIPTION & CK DIGIT

MAKE CHECKS PAYABLE TO:

Patricia R Dashnaw, Tax Coll PO Box 306

West Valley, NY 14171

716-942-6016 ext 8

TO PAY IN PERSON

Ashford Community Center 9377 Route 240 West Valley Jan Tu/Th 8-5 W 5-7 Sat 9-11

Feb Tu 8-2 Th 12-5 Mar Tu 8-2 Th 12-5

Ravnor Linda Hibbert Patricia 398 Adam

Tonawanda, NY 14150

19.001-2-32 042200

Address: Connoisarauley Rd

Town of: Ashford

Griffith Institute **School:**

NYS Tax & Finance School District Code:

42,400

62.00

68,387

260 - Seasonal res Roll Sect. 1

Parcel Acreage:

Account No.

Bank Code

Estimated State Aid:

CNTY 19,991,024

TOWN 144,476

PROPERTY TAXPAYER'S BILL OF RIGHTS

The Total Assessed Value of this property is:

The Uniform Percentage of Value used to establish assessments in your municipality was: The assessor estimates the Full Market Value of this property as of July 1, 2012 was:

If you feel your assessment is too high, you have the right to seek a reduction in the future. For further information,

please talk to your assessor or go to www.cattco.org/real_property. Please note that the period for filing complaints on the above assessment has passed.

Value Tax Purpose Full Value Estimate Value Exemption Exemption Tax Purpose Full Value Estimate

PROPERTY TAXES <u>Taxing Purpose</u>	Total Tax Levy	% Change From <u>Prior Year</u>	Taxable Assessed Value or Units	Rates per \$1000 or per Unit	Tax Amount
County Tax - 2014	1,022,579	5.0	42,400.00	13.406789	568.45
Medicaid	600,078	-2.0	42,400.00	7.867488	333.58
Town Tax - 2014	414,872	36.5	42,400.00	5.419489	229.79
West Valley Fire TOTAL	167,093	0.0	42,400.00	2.094571	88.81
If 65 or over, and this is your prima	ry residence, you may be				
eligible for a Sr Citizen evemption	You must apply by 3/1				

eligible for a Sr. Citizen exemption. You must apply by 3/1. For more information, call your assessor at 716/942-6016 Town Clerk/Tax Collector Office has been moved to the Front of the building. Please use front door.

Property description(s): 11 06 07

PENALTY SCHEDULE	Penalty/Interest	Amount	Total Due	тот
Due By: 01/31/2014	0.00	1,220.63	1,220.63	TOT
02/28/2014	12.21	1,220.63	1,232.84	
03/31/2014	24.41	1,220.63	1,245.04	

TAL TAXES DUE

\$1,220.63

Apply For Third Party Notification By: 11/30/2014

CHECK BOX [] AND RETURN ENTIRE BILL FOR RECEIPT

2014 TOWN & COUNTY TAXES

RECEIVER'S STUB

Pay By: 01/31/2014 0.00 02/28/2014 12.21 03/31/2014 24.41

1,220.63 1,220.63 1,220.63 1,232.84 1,220.63 1,245.04

Bill No. 001037 042200 19.001-2-32

Bank Code

TOTAL TAXES DUE

\$1,220.63

Raynor Linda Hibbert Patricia 398 Adam Tonawanda, NY 14150

Town of:

School:

Property Address:

Ashford

Griffith Institute

Connoisarauley Rd



* For Fiscal Year 01/01/2014 to 12/31/2014

* Warrant Date 12/11/2013

Bill No. Sequence No.

001040 894 1 of 1

Page No.

MAKE CHECKS PAYABLE TO:

Patricia R Dashnaw, Tax Coll PO Box 306

West Valley, NY 14171

716-942-6016 ext 8

TO PAY IN PERSON

Ashford Community Center 9377 Route 240 West Valley Jan Tu/Th 8-5 W 5-7 Sat 9-11

Feb Tu 8-2 Th 12-5 Mar Tu 8-2 Th 12-5

Reed Dale Reed Kim Rupp Ellen

5686 Town Line Rd West Valley, NY 14171 SWIS S/B/L ADDRESS & LEGAL DESCRIPTION & CK DIGIT

042200 29.003-1-10.1

Address: 5686 Town Line Rd

Town of: Ashford

School: West Valley Central

NYS Tax & Finance School District Code:

86,800

62.00

140,000

240 - Rural res Roll Sect. 1

51.00

Parcel Acreage: Account No. 0620

Bank Code

Estimated State Aid: CN1

CNTY 19,991,024

TOWN 144,476

PROPERTY TAXPAYER'S BILL OF RIGHTS

The Total Assessed Value of this property is:

The **Uniform Percentage of Value** used to establish assessments in your municipality was:

The assessor estimates the **Full Market Value** of this property **as of July 1, 2012 was:**

If you feel your assessment is too high, you have the right to seek a reduction in the future. For further information, please talk to your assessor or go to www.cattco.org/real_property. Please note that the period for filing complaints on the above assessment has passed.

Exemption	Value Tax Purpose	Full Value Estimate	<u>Exemption</u>	Value <u>Tax Purpose</u>	Full Value Estimate
Aged C/t/s	37,891 COUNTY	61,115	Aged C/t/s	37,891 TOWN	61,115
Ag Dist	11,018 CO/TOWN/SCH	17,771			

PROPERTY TAXES Taxing Purpose	Total Tax Levy	% Change From <u>Prior Year</u>	Taxable Assessed Value or Units	Rates per \$1000 or per Unit	Tax Amount	
County Tax - 2014	1,022,579	5.0	37,891.00	13.406789	508.00	
Medicaid	600,078	-2.0	37,891.00	7.867488	298.11	
Town Tax - 2014	414,872	36.5	37,891.00	5.419489	205.35	
School Relevy					24.75	
West Valley Fire TOTAL	167,093	0.0	86,800.00	2.094571	181.81	
If 65 or over, and this is your primary residence, you may be						
eligible for a Sr. Citizen exemption. You must apply by 3/1.						

MAY BE SUBJECT TO PAYMENT UNDER AG DIST LAW UNTIL 2017

For more information, call your assessor at 716/942-6016 Town Clerk/Tax Collector Office has been moved to the

Property description(s): 20 05 06

Front of the building. Please use front door.

PENALTY SCHEDULE	Penalty/Interest	Amount	Total Due	TOTAL TAVECDIE
Due By: 01/31/2014	0.00	1,218.02	1,218.02	TOTAL TAXES DUE
02/28/2014	12.18	1,218.02	1,230.20	
03/31/2014	24.36	1,218.02	1,242.38	

\$1,218.02

Apply For Third Party Notification By: 11/30/2014

Taxes paid by_____CA_CH

CHECK BOX [] AND RETURN ENTIRE BILL FOR RECEIPT

		2014 TOWN	N & COUNTY T.	AXES		BIII NO.	001040
Town of:	Ashford	RECEIV	ER'S STUB			042200	29.003-1-10.1
School:	West Valley Central	Pay By: 01/31/2014	0.00	1,218.02	1,218.02	Bank Cod	le
Property Address:	5686 Town Line Rd	02/28/2014	12.18	1,218.02	1,230.20	TOTAL	TAXES DUE
1 7		03/31/2014	24.36	1,218.02	1,242.38	101111	\$1,218.02

Reed Dale Reed Kim Rupp Ellen 5686 Town Line Rd West Valley, NY 14171



* For Fiscal Year 01/01/2014 to 12/31/2014

* Warrant Date 12/11/2013

Bill No. Sequence No.

001041 895

Page No. 1 of 1

MAKE CHECKS PAYABLE TO:

Patricia R Dashnaw, Tax Coll PO Box 306

West Valley, NY 14171

716-942-6016 ext 8

TO PAY IN PERSON

Ashford Community Center 9377 Route 240 West Valley Jan Tu/Th 8-5 W 5-7 Sat 9-11

Feb Tu 8-2 Th 12-5 Mar Tu 8-2 Th 12-5

Reed David

6558 Thomas Corners Rd West Valley, NY 14171

SWIS S/B/L ADDRESS & LEGAL DESCRIPTION & CK DIGIT

10.002-1-2 042200

6610 Thomas Corners Rd Address:

Town of: Ashford

Griffith Institute **School:**

NYS Tax & Finance School District Code:

23,800

62.00

38,387

105 - Vac farmland Roll Sect. 1

Parcel Acreage:

Account No.

Bank Code

CNTY 19,991,024 **Estimated State Aid:**

41.69

TOWN 144,476

PROPERTY TAXPAYER'S BILL OF RIGHTS

The Total Assessed Value of this property is:

The Uniform Percentage of Value used to establish assessments in your municipality was:

The assessor estimates the Full Market Value of this property as of July 1, 2012 was:

If you feel your assessment is too high, you have the right to seek a reduction in the future. For further information, please talk to your assessor or go to www.cattco.org/real_property. Please note that the period for filing complaints on the above assessment has passed.

Value Tax Purpose Full Value Estimate Value Exemption Exemption Tax Purpose Full Value Estimate Ag Dist 8,444 CO/TOWN/SCH 13,619

PROPERTY TAXES Taxing Purpose		Total Tax Levy	% Change From <u>Prior Year</u>	Taxable Assessed Value or Units	Rates per \$1000 or per Unit	Tax Amount
County Tax - 2014		1,022,579	5.0	15,356.00	13.406789	205.87
Medicaid		600,078	-2.0	15,356.00	7.867488	120.81
Town Tax - 2014		414,872	36.5	15,356.00	5.419489	83.22
West Valley Fire	TOTAL	167,093	0.0	23,800.00	2.094571	49.85
If 65 or over, and this is	s your primar	y residence, you may be				

eligible for a Sr. Citizen exemption. You must apply by 3/1. For more information, call your assessor at 716/942-6016 Town Clerk/Tax Collector Office has been moved to the Front of the building. Please use front door.

MAY BE SUBJECT TO PAYMENT UNDER AG DIST LAW UNTIL 2017

Property description(s): 74 06 07

PENALTY SCHEDULE	Penalty/Interest	Amount	Total Due	TOTAL TAVES DIE
Due By: 01/31/2014	0.00	459.75	459.75	TOTAL TAXES DUE
02/28/2014	4.60	459.75	464.35	
03/31/2014	9.20	459.75	468.95	

\$459.75

Apply For Third Party Notification By: 11/30/2014

CHECK BOX [] AND RETURN ENTIRE BILL FOR RECEIPT

2014 TOWN & COUNTY TAXES RECEIVER'S STUB

Pay By: 01/31/2014 0.00 459.75

459.75 02/28/2014 4.60 459.75 464.35 468.95 03/31/2014 9.20 459.75

Bill No. 001041 042200 10.002-1-2 **Bank Code**

TOTAL TAXES DUE

\$459.75

Reed David 6558 Thomas Corners Rd West Valley, NY 14171

Town of:

School:

Property Address:

Ashford

Griffith Institute

6610 Thomas Corners Rd



* For Fiscal Year 01/01/2014 to 12/31/2014

* Warrant Date 12/11/2013

Bill No. Sequence No.

001042

896 1 of 1

Page No.

MAKE CHECKS PAYABLE TO:

Patricia R Dashnaw, Tax Coll

PO Box 306

West Valley, NY 14171

716-942-6016 ext 8

TO PAY IN PERSON

Ashford Community Center 9377 Route 240 West Valley Jan Tu/Th 8-5 W 5-7 Sat 9-11

Feb Tu 8-2 Th 12-5

Mar Tu 8-2 Th 12-5

Reed David

6558 Thomas Corners Rd West Valley, NY 14171

SWIS S/B/L ADDRESS & LEGAL DESCRIPTION & CK DIGIT

10.002-1-3 042200

Address: 6558 Thomas Corners Rd

Town of: Ashford

Griffith Institute School:

NYS Tax & Finance School District Code:

112 - Dairy farm Roll Sect. 1

Parcel Acreage: 94.11

Account No. 1010

Bank Code

CNTY 19,991,024 **Estimated State Aid:** 81.600

62.00

131.613

TOWN 144,476

PROPERTY TAXPAYER'S BILL OF RIGHTS

The Total Assessed Value of this property is:

The Uniform Percentage of Value used to establish assessments in your municipality was:

The assessor estimates the Full Market Value of this property as of July 1, 2012 was: If you feel your assessment is too high, you have the right to seek a reduction in the future. For further information,

please talk to your assessor or go to www.cattco.org/real_property. Please note that the period for filing complaints on the above assessment has passed.

Exemption	<u>Value</u> <u>Tax Purpose</u> <u>Full Value Estimate</u>	Exemption	Value Tax Purpose	Full Value Estimate
Ag Dist	6,650 CO/TOWN/SCH 10,726	Aged C/t/s	37,475 COUNTY	60,444
Aged C/t/s	37,475 TOWN 60,444			

PROPERTY TAXES <u>Taxing Purpose</u>	Total Tax Levy	% Change From <u>Prior Year</u>	Taxable Assessed Value or Units	Rates per \$1000 or per Unit	Tax Amount	
County Tax - 2014	1,022,579	5.0	37,475.00	13.406789	502.42	
Medicaid	600,078	-2.0	37,475.00	7.867488	294.83	
Town Tax - 2014	414,872	36.5	37,475.00	5.419489	203.10	
West Valley Fire TOTAL	167,093	0.0	81,600.00	2.094571	170.92	
If 65 or over, and this is your primary residence, you may be						
eligible for a Sr. Citizen exemption. You must apply by 3/1.						

For more information, call your assessor at 716/942-6016 Town Clerk/Tax Collector Office has been moved to the Front of the building. Please use front door.

MAY BE SUBJECT TO PAYMENT UNDER AG DIST LAW UNTIL 2017

Property description(s): 70/74 06 06

PENALTY SCHEDULE	Penalty/Interest	Amount	Total Due	TOTAL TANEODIE
Due By: 01/31/2014	0.00	1,171.27	1,171.27	TOTAL TAXES DUE
02/28/2014	11.71	1,171.27	1,182.98	
03/31/2014	23.43	1,171.27	1,194.70	

\$1,171.27

Apply For Third Party Notification By: 11/30/2014

CHECK BOX [] AND RETURN ENTIRE BILL FOR RECEIPT

Bill No. 001042 2014 TOWN & COUNTY TAXES 042200 RECEIVER'S STUB 10.002-1-3 Ashford Town of: Pay By: 01/31/2014 **Bank Code** 0.00 1.171.27 1.171.27 School: Griffith Institute 02/28/2014 11.71 1,171.27 1,182.98 Property Address: TOTAL TAXES DUE 6558 Thomas Corners Rd 03/31/2014 1,171.27 1,194.70 23.43 \$1,171.27

Reed David 6558 Thomas Corners Rd West Valley, NY 14171



* For Fiscal Year 01/01/2014 to 12/31/2014

* Warrant Date 12/11/2013

Bill No. Sequence No. Page No.

001043

897 1 of 1

MAKE CHECKS PAYABLE TO:

Patricia R Dashnaw, Tax Coll

PO Box 306

West Valley, NY 14171

716-942-6016 ext 8

TO PAY IN PERSON

Ashford Community Center 9377 Route 240 West Valley Jan Tu/Th 8-5 W 5-7 Sat 9-11

Feb Tu 8-2 Th 12-5 Mar Tu 8-2 Th 12-5

Reed David Reed Virginia 5321 Gooseneck Rd West Valley, NY 14171 SWIS S/B/L ADDRESS & LEGAL DESCRIPTION & CK DIGIT

20.002-3-21 042200

Address: 5321 Gooseneck Rd

Town of: Ashford

West Valley Central School:

NYS Tax & Finance School District Code:

210 - 1 Family Res Roll Sect. 1 2.54

Parcel Acreage: Account No.

Bank Code

CNTY 19,991,024 **Estimated State Aid:**

48,700

62.00

78.548

TOWN 144,476

PROPERTY TAXPAYER'S BILL OF RIGHTS

The Total Assessed Value of this property is:

The Uniform Percentage of Value used to establish assessments in your municipality was:

The assessor estimates the Full Market Value of this property as of July 1, 2012 was:

If you feel your assessment is too high, you have the right to seek a reduction in the future. For further information, please talk to your assessor or go to www.cattco.org/real_property. Please note that the period for filing complaints on the above assessment has passed.

Value Tax Purpose Full Value Estimate Value Exemption Exemption Tax Purpose Full Value Estimate

PROPERTY TAXES Taxing Purpose	Total Tax Levy	% Change From <u>Prior Year</u>	Taxable Assessed Value or Units	Rates per \$1000 or per Unit	Tax Amount
County Tax - 2014	1,022,579	5.0	48,700.00	13.406789	652.91
Medicaid	600,078	-2.0	48,700.00	7.867488	383.15
Town Tax - 2014	414,872	36.5	48,700.00	5.419489	263.93
School Relevy					1,276.17
West Valley Fire T	OTAL 167,093	0.0	48,700.00	2.094571	102.01
If 65 or over, and this is y	our primary residence, you may be	e			
eligible for a Sr. Citizen e	exemption. You must apply by 3/1	l .			
For more information, ca	Il your assessor at 716/9/2-6016				

Property description(s): 43 06 06

Town Clerk/Tax Collector Office has been moved to the

Front of the building. Please use front door.

PENALTY SCHEDULE	Penaity/Interest	<u>Amount</u>	<u> 1 otai Due</u>
Due By: 01/31/2014	0.00	2,678.17	2,678.17
02/28/2014	26.78	2,678.17	2,704.95
03/31/2014	53.56	2,678.17	2,731.73

TOTAL TAXES DUE

53.56

\$2,678.17

001043

\$2,678.17

20.002-3-21

TOTAL TAXES DUE

Bill No.

042200

Bank Code

Apply For Third Party Notification By: 11/30/2014

5321 Gooseneck Rd

2,731.73

CHECK BOX [] AND RETURN ENTIRE BILL FOR RECEIPT

2014 TOWN & COUNTY TAXES RECEIVER'S STUB Ashford Town of: Pay By: 01/31/2014 0.00 2,678.17 2,678.17 School: West Valley Central 02/28/2014 26.78 2,678.17 2,704.95

03/31/2014

Reed David Reed Virginia 5321 Gooseneck Rd West Valley, NY 14171

Property Address:

2,678,17

* For Fiscal Year 01/01/2014 to 12/31/2014

* Warrant Date 12/11/2013

Bill No. Sequence No.

001045

Page No.

898 1 of 1

MAKE CHECKS PAYABLE TO:

Patricia R Dashnaw, Tax Coll PO Box 306

716-942-6016 ext 8

West Valley, NY 14171

TO PAY IN PERSON

Ashford Community Center 9377 Route 240 West Valley Jan Tu/Th 8-5 W 5-7 Sat 9-11

Feb Tu 8-2 Th 12-5

Mar Tu 8-2 Th 12-5

Reger Daniel R 9471 Dutch Hill Rd West Valley, NY 14171 SWIS S/B/L ADDRESS & LEGAL DESCRIPTION & CK DIGIT

28.002-1-14 042200

Address: 9471 Dutch Hill Rd

Town of: Ashford

West Valley Central School:

NYS Tax & Finance School District Code:

57,900

62.00

93,387

210 - 1 Family Res Roll Sect. 1 **Parcel Dimensions:** 140.00 X 175.00

Account No.

Bank Code

Estimated State Aid:

CNTY 19,991,024

TOWN 144,476

PROPERTY TAXPAYER'S BILL OF RIGHTS

The Total Assessed Value of this property is:

The Uniform Percentage of Value used to establish assessments in your municipality was:

The assessor estimates the Full Market Value of this property as of July 1, 2012 was:

If you feel your assessment is too high, you have the right to seek a reduction in the future. For further information, please talk to your assessor or go to www.cattco.org/real_property. Please note that the period for filing complaints

on the above assessment has passed.

Value Tax Purpose Full Value Estimate Value Exemption Exemption Tax Purpose Full Value Estimate

PROPERTY TAXES Taxing Purpose	<u>S</u>	Total Tax Levy	% Change From <u>Prior Year</u>	Taxable Assessed Value or Units	Rates per \$1000 or per Unit	Tax Amount
County Tax - 2014		1,022,579	5.0	57,900.00	13.406789	776.25
Medicaid		600,078	-2.0	57,900.00	7.867488	455.53
Town Tax - 2014		414,872	36.5	57,900.00	5.419489	313.79
West Valley Fire	TOTAL	167,093	0.0	57,900.00	2.094571	121.28
If 65 or over, and this is your primary residence, you may be						

eligible for a Sr. Citizen exemption. You must apply by 3/1. For more information, call your assessor at 716/942-6016 Town Clerk/Tax Collector Office has been moved to the Front of the building. Please use front door.

Property description(s): 54 05 06

PENALTY SCHEDULE	Penalty/Interest	<u>Amount</u>	Total Due	n
Due By: 01/31/2014	0.00	1,666.85	1,666.85	J
02/28/2014	16.67	1,666.85	1,683.52	
03/31/2014	33.34	1,666.85	1,700.19	
03/31/2014	33.34	1,666.85	1,700.19	

TOTAL TAXES DUE

\$1,666.85

Apply For Third Party Notification By: 11/30/2014

CHECK BOX [] AND RETURN ENTIRE BILL FOR RECEIPT

2014 TOWN & COUNTY TAXES RECEIVER'S STUB

Pay By: 01/31/2014 0.00 1.666.85 1,666.85 02/28/2014 16.67 1,666.85 1,683.52 03/31/2014 1,666.85 1,700.19 33.34

042200 28.002-1-14 **Bank Code**

Bill No.

001045

TOTAL TAXES DUE \$1,666.85

Reger Daniel R 9471 Dutch Hill Rd West Valley, NY 14171

Town of:

School:

Property Address:

Ashford

West Valley Central

9471 Dutch Hill Rd



* For Fiscal Year 01/01/2014 to 12/31/2014

* Warrant Date 12/11/2013

Bill No. Sequence No.

24.05

001046 899

Page No.

1 of 1

MAKE CHECKS PAYABLE TO:

Patricia R Dashnaw, Tax Coll PO Box 306

West Valley, NY 14171

716-942-6016 ext 8

TO PAY IN PERSON

Ashford Community Center 9377 Route 240 West Valley Jan Tu/Th 8-5 W 5-7 Sat 9-11 Feb Tu 8-2 Th 12-5

Mar Tu 8-2 Th 12-5

Reighard Robert W 9817 Rock Springs Rd West Valley, NY 14171

SWIS S/B/L ADDRESS & LEGAL DESCRIPTION & CK DIGIT

19.004-2-4.2 042200

Address: 9817 Rock Springs Rd

Town of: Ashford

School: West Valley Central

NYS Tax & Finance School District Code:

67,200

62.00

108,387

240 - Rural res Roll Sect. 1

Parcel Acreage: Account No. 1121

Bank Code

Estimated State Aid:

CNTY 19,991,024

TOWN 144,476

PROPERTY TAXPAYER'S BILL OF RIGHTS

The Total Assessed Value of this property is:

The Uniform Percentage of Value used to establish assessments in your municipality was: The assessor estimates the Full Market Value of this property as of July 1, 2012 was:

If you feel your assessment is too high, you have the right to seek a reduction in the future. For further information, please talk to your assessor or go to www.cattco.org/real_property. Please note that the period for filing complaints

on the above assessment has passed.

Value Tax Purpose Full Value Estimate Value Exemption Exemption Tax Purpose Full Value Estimate

PROPERTY TAXES		% Change From	Taxable Assessed Value or Units	Rates per \$1000		
Taxing Purpose	Total Tax Levy	Prior Year	Tunuse Tassessed Value of Chilis	or per Unit	Tax Amount	
County Tax - 2014	1,022,579	5.0	67,200.00	13.406789	900.94	
Medicaid	600,078	-2.0	67,200.00	7.867488	528.70	
Town Tax - 2014	414,872	36.5	67,200.00	5.419489	364.19	
West Valley Fire TOTAL	167,093	0.0	67,200.00	2.094571	140.76	
If 65 or over, and this is your primary residence, you may be						
11 11 1 0 0 01.1	37 . 1 1 0/1					

eligible for a Sr. Citizen exemption. You must apply by 3/1. For more information, call your assessor at 716/942-6016 Town Clerk/Tax Collector Office has been moved to the Front of the building. Please use front door.

Property description(s): 48 05 06

PENALTY SCHE	DULE <u>Penalty/Intere</u>	est Amount	Total Due	TOTAL TAXES DIE
Due By: 01/31/201	0.00	1,934.59	1,934.59	TOTAL TAXES DUE
02/28/201	14 19.35	1,934.59	1,953.94	
03/31/201	14 38.69	1,934.59	1,973.28	

\$1,934.59

\$1,934.59

Apply For Third Party Notification By: 11/30/2014

CHECK BOX [] AND RETURN ENTIRE BILL FOR RECEIPT

Bill No. 001046 2014 TOWN & COUNTY TAXES 042200 19.004-2-4.2 RECEIVER'S STUB Ashford Town of: Pay By: 01/31/2014 **Bank Code** 0.00 1.934.59 1.934.59 School: West Valley Central 02/28/2014 19.35 1,934.59 1,953.94 Property Address: 9817 Rock Springs Rd TOTAL TAXES DUE 03/31/2014 38.69 1,934.59 1,973.28

Reighard Robert W 9817 Rock Springs Rd West Valley, NY 14171



* For Fiscal Year 01/01/2014 to 12/31/2014

* Warrant Date 12/11/2013

Bill No. Sequence No.

001047 900

Page No. 1 of 1

MAKE CHECKS PAYABLE TO:

Patricia R Dashnaw, Tax Coll PO Box 306

West Valley, NY 14171

716-942-6016 ext 8

TO PAY IN PERSON

Ashford Community Center 9377 Route 240 West Valley Jan Tu/Th 8-5 W 5-7 Sat 9-11

Feb Tu 8-2 Th 12-5 Mar Tu 8-2 Th 12-5

Renaldo James Renaldo Joan 1996 Milestrip Rd North Collins, NY 14111 SWIS S/B/L ADDRESS & LEGAL DESCRIPTION & CK DIGIT

19.001-2-10.1 042200

Address: 10392 Us Rte 219

Town of: Ashford

Griffith Institute School:

NYS Tax & Finance School District Code:

237,300

382,742

62.00

441 - Fuel Store&D Roll Sect. 1

Account No. 0642

13.93

Bank Code

Parcel Acreage:

Estimated State Aid:

CNTY 19,991,024

TOWN 144,476

PROPERTY TAXPAYER'S BILL OF RIGHTS

The Total Assessed Value of this property is:

The Uniform Percentage of Value used to establish assessments in your municipality was:

The assessor estimates the Full Market Value of this property as of July 1, 2012 was:

If you feel your assessment is too high, you have the right to seek a reduction in the future. For further information, please talk to your assessor or go to www.cattco.org/real_property. Please note that the period for filing complaints

on the above assessment has passed.

Value Tax Purpose Full Value Estimate Value Exemption Exemption Tax Purpose Full Value Estimate

PROPERTY TAXES		% Change From	Taxable Assessed Value or Units	Rates per \$1000		
Taxing Purpose	Total Tax Levy	Prior Year		or per Unit	Tax Amount	
County Tax - 2014	1,022,579	5.0	237,300.00	13.406789	3,181.43	
Medicaid	600,078	-2.0	237,300.00	7.867488	1,866.95	
Town Tax - 2014	414,872	36.5	237,300.00	5.419489	1,286.04	
West Valley Fire TOTAL	167,093	0.0	237,300.00	2.094571	497.04	
If 65 or over, and this is your primary residence, you may be						
eligible for a Sr. Citizen exemption	You must apply by 3/1.					

For more information, call your assessor at 716/942-6016 Town Clerk/Tax Collector Office has been moved to the Front of the building. Please use front door.

Property description(s): 25 06 07

PENALTY SCHEDULE		Penalty/Interest	Amount	Total Due	
Due By: 01	/31/2014	0.00	6,831.46	6,831.46	
02	2/28/2014	68.31	6,831.46	6,899.77	
03	3/31/2014	136.63	6,831.46	6,968.09	

TOTAL TAXES DUE

\$6,831.46

Apply For Third Party Notification By: 11/30/2014

CHECK BOX [] AND RETURN ENTIRE BILL FOR RECEIPT

2014 TOWN & COUNTY TAXES RECEIVER'S STUB

03/31/2014

Pay By: 01/31/2014 0.00 6.831.46 02/28/2014

6.831.46 68.31 6,831.46 6,899.77 136.63 6,831.46 6,968.09

Bill No. 001047 042200 19.001-2-10.1

Bank Code

TOTAL TAXES DUE

\$6,831.46

Renaldo James Renaldo Joan 1996 Milestrip Rd North Collins, NY 14111

Town of:

School:

Property Address:

Ashford

Griffith Institute

10392 Us Rte 219



* For Fiscal Year 01/01/2014 to 12/31/2014

* Warrant Date 12/11/2013

Bill No. Sequence No.

001048 901 1 of 1

Page No.

MAKE CHECKS PAYABLE TO:

Patricia R Dashnaw, Tax Coll PO Box 306

West Valley, NY 14171

716-942-6016 ext 8

TO PAY IN PERSON

Ashford Community Center 9377 Route 240 West Valley Jan Tu/Th 8-5 W 5-7 Sat 9-11 Feb Tu 8-2 Th 12-5 Mar Tu 8-2 Th 12-5

Rendell Dolores M 5840 Cole Rd

West Valley, NY 14171

SWIS S/B/L ADDRESS & LEGAL DESCRIPTION & CK DIGIT

 042200
 11.003-1-18.1

 Address:
 5840 Cole Rd

 Town of:
 Ashford

 School:
 Griffith Institute

NYS Tax & Finance School District Code:

240 - Rural res Roll Sect. 1

136.90

Parcel Acreage:

Account No. 0624

Bank Code

Estimated State Aid: CNTY

120,700

194,677

62.00

CNTY 19,991,024

TOWN 144,476

PROPERTY TAXPAYER'S BILL OF RIGHTS

The Total Assessed Value of this property is:

The **Uniform Percentage of Value** used to establish assessments in your municipality was:

The assessor estimates the **Full Market Value** of this property **as of July 1, 2012 was:**

If you feel your assessment is too high, you have the right to seek a reduction in the future. For further information, please talk to your assessor or go to www.cattco.org/real_property. Please note that the period for filing complaints

on the above assessment has passed.

Exemption	Value <u>Tax Purpose</u> <u>Full Value Estimate</u>	<u>Exemption</u>	<u>Value Tax Purpose</u> <u>Full Value Estimate</u>
Cvet C/t	12,400 COUNTY/TOWN 20,000	Dvet C/t	6,035 COUNTY/TOWN 9,734
Ag Distout	5.301 CO/TOWN/SCH 8.550		

PROPERTY TAXES <u>Taxing Purpose</u>	Total Tax Levy	% Change From <u>Prior Year</u>	Taxable Assessed Value or Units	Rates per \$1000 or per Unit	Tax Amount
County Tax - 2014	1,022,579	5.0	96,964.00	13.406789	1,299.98
Medicaid	600,078	-2.0	96,964.00	7.867488	762.86
Town Tax - 2014	414,872	36.5	96,964.00	5.419489	525.50
West Valley Fire TOTAL	167,093	0.0	120,700.00	2.094571	252.81
If 65 or over, and this is your primary residence, you may be					

eligible for a Sr. Citizen exemption. You must apply by 3/1. For more information, call your assessor at 716/942-6016 Town Clerk/Tax Collector Office has been moved to the Front of the building. Please use front door.

MAY BE SUBJECT TO PAYMENT UNDER AG DIST LAW UNTIL 2020

Property description(s): 59 06 06

PENALTY SCHEDULE	Penalty/Interest	Amount	Total Due	TOTAL
Due By: 01/31/2014	0.00	2,841.15	2,841.15	TOTAL
02/28/2014	28.41	2,841.15	2,869.56	
03/31/2014	56.82	2,841.15	2,897.97	

TOTAL TAXES DUE

\$2,841.15

001048

\$2,841.15

042200 11.003-1-18.1

TOTAL TAXES DUE

Bill No.

Bank Code

Apply For Third Party Notification By: 11/30/2014

Taxes paid by _____CA CH

CHECK BOX [] AND RETURN ENTIRE BILL FOR RECEIPT

2014 TOWN & COUNTY TAXES RECEIVER'S STUB

 Pay By:
 01/31/2014
 0.00
 2,841.15
 2,841.15

 02/28/2014
 28.41
 2,841.15
 2,869.56

 03/31/2014
 56.82
 2,841.15
 2,897.97

Rendell Dolores M 5840 Cole Rd West Valley, NY 14171

Town of:

School:

Property Address:

Ashford

Griffith Institute

5840 Cole Rd



* For Fiscal Year 01/01/2014 to 12/31/2014

* Warrant Date 12/11/2013

Bill No. Sequence No.

001049 902

Page No.

1 of 1

MAKE CHECKS PAYABLE TO:

Patricia R Dashnaw, Tax Coll PO Box 306

716-942-6016 ext 8

West Valley, NY 14171

TO PAY IN PERSON

Ashford Community Center 9377 Route 240 West Valley Jan Tu/Th 8-5 W 5-7 Sat 9-11 Feb Tu 8-2 Th 12-5 Mar Tu 8-2 Th 12-5

Rendell Gary M 5809 Cole Rd

West Valley, NY 14171

SWIS S/B/L ADDRESS & LEGAL DESCRIPTION & CK DIGIT

11.003-1-18.3 042200 Address: 5809 Cole Rd Town of: Ashford Griffith Institute School:

NYS Tax & Finance School District Code:

210 - 1 Family Res Roll Sect. 1 1.85

Parcel Acreage: Account No.

Bank Code

Estimated State Aid:

107,900

174.032

62.00

CNTY 19,991,024

TOWN 144,476

PROPERTY TAXPAYER'S BILL OF RIGHTS The Total Assessed Value of this property is:

The Uniform Percentage of Value used to establish assessments in your municipality was: The assessor estimates the Full Market Value of this property as of July 1, 2012 was:

If you feel your assessment is too high, you have the right to seek a reduction in the future. For further information, please talk to your assessor or go to www.cattco.org/real_property. Please note that the period for filing complaints

on the above assessment has passed.

Exemption	Value	Tax Purpose	Full Value Estimate	Exemption	Value	Tax Purpose	Full Value Estimate
Exchiption	v aruc	Tux Turpose	I dii value Estillate	Excliption	v aruc	Tax Turpose	Tull value Estillate

PROPERTY TAXES Taxing Purpose	Total Tax Levy	% Change From <u>Prior Year</u>	Taxable Assessed Value or Units	Rates per \$1000 or per Unit	Tax Amount		
County Tax - 2014	1,022,579	5.0	107,900.00	13.406789	1,446.59		
Medicaid	600,078	-2.0	107,900.00	7.867488	848.90		
Town Tax - 2014	414,872	36.5	107,900.00	5.419489	584.76		
West Valley Fire TO	TAL 167,093	0.0	107,900.00	2.094571	226.00		
If 65 or over, and this is yo	ur primary residence, you may be						
eligible for a Sr. Citizen exemption. You must apply by 3/1.							
For more information, call your assessor at 716/942-6016							
Town Clerk/Tax Collector	Office has been moved to the						

Property description(s): 59-6-6

Front of the building. Please use front door.

Penalty/Interest	<u>Amount</u>	Total Due
0.00	3,106.25	3,106.25
31.06	3,106.25	3,137.31
62.13	3,106.25	3,168.38
	0.00 31.06	0.00 3,106.25 31.06 3,106.25

TOTAL TAXES DUE

\$3,106.25

Apply For Third Party Notification By: 11/30/2014

CHECK BOX [] AND RETURN ENTIRE BILL FOR RECEIPT

Bill No. 001049 2014 TOWN & COUNTY TAXES 042200 11.003-1-18.3 RECEIVER'S STUB Ashford Town of: Pay By: 01/31/2014 **Bank Code** 0.00 3.106.25 3.106.25 School: Griffith Institute 02/28/2014 31.06 3,106.25 3,137.31 Property Address: 5809 Cole Rd TOTAL TAXES DUE 03/31/2014 62.13 3,106.25 3,168.38 \$3,106.25

Rendell Gary M 5809 Cole Rd West Valley, NY 14171



* For Fiscal Year 01/01/2014 to 12/31/2014

* Warrant Date 12/11/2013

Bill No. Sequence No.

001050 903 1 of 1

Page No.

MAKE CHECKS PAYABLE TO:

Patricia R Dashnaw, Tax Coll PO Box 306

West Valley, NY 14171

716-942-6016 ext 8

TO PAY IN PERSON

Ashford Community Center 9377 Route 240 West Valley Jan Tu/Th 8-5 W 5-7 Sat 9-11

Feb Tu 8-2 Th 12-5 Mar Tu 8-2 Th 12-5

Rendell Keith A Rendell Sheila A 5905 Cole Rd West Valley, NY 14171 SWIS S/B/L ADDRESS & LEGAL DESCRIPTION & CK DIGIT

11.003-1-17 042200 Address: 5905 Cole Rd Town of: Ashford Griffith Institute School:

NYS Tax & Finance School District Code:

47,000

62.00

75.806

210 - 1 Family Res Roll Sect. 1 **Parcel Dimensions:** 208.70 X 189.97

Account No.

Bank Code

Estimated State Aid:

CNTY 19,991,024

TOWN 144,476

PROPERTY TAXPAYER'S BILL OF RIGHTS

The Total Assessed Value of this property is:

The Uniform Percentage of Value used to establish assessments in your municipality was:

The assessor estimates the Full Market Value of this property as of July 1, 2012 was:

If you feel your assessment is too high, you have the right to seek a reduction in the future. For further information, please talk to your assessor or go to www.cattco.org/real_property. Please note that the period for filing complaints on the above assessment has passed.

Town Clerk/Tax Collector Office has been moved to the

Front of the building. Please use front door.

Value Tax Purpose Full Value Estimate Value Exemption Exemption Tax Purpose Full Value Estimate

PROPERTY TAXES	<u> </u>	m . 1 m . r	% Change From	Taxable Assessed Value or Units	Rates per \$1000	TD 4			
Taxing Purpose		Total Tax Levy	Prior Year		<u>or per Unit</u>	Tax Amount			
County Tax - 2014		1,022,579	5.0	47,000.00	13.406789	630.12			
Medicaid		600,078	-2.0	47,000.00	7.867488	369.77			
Town Tax - 2014		414,872	36.5	47,000.00	5.419489	254.72			
West Valley Fire	TOTAL	167,093	0.0	47,000.00	2.094571	98.44			
If 65 or over, and this is your primary residence, you may be									
eligible for a Sr. Citizen exemption. You must apply by 3/1.									
For more information	For more information, call your assessor at 716/942-6016								

Property description(s): 59 06 06

otai Due
1,353.05
1,366.58
1,380.11

TOTAL TAXES DUE

\$1,353.05

Apply For Third Party Notification By: 11/30/2014

CHECK BOX [] AND RETURN ENTIRE BILL FOR RECEIPT

Bill No. 001050 2014 TOWN & COUNTY TAXES 042200 RECEIVER'S STUB 11.003-1-17 Ashford Town of: Pay By: 01/31/2014 **Bank Code** 0.00 1.353.05 1,353.05 School: Griffith Institute 02/28/2014 13.53 1,353.05 1,366.58 Property Address: 5905 Cole Rd TOTAL TAXES DUE 03/31/2014 27.06 1,353.05 1,380.11 \$1,353.05

Rendell Keith A Rendell Sheila A 5905 Cole Rd West Valley, NY 14171



* For Fiscal Year 01/01/2014 to 12/31/2014

* Warrant Date 12/11/2013

Bill No. Sequence No.

1.00

001051 904 1 of 1

Page No.

MAKE CHECKS PAYABLE TO:

Patricia R Dashnaw, Tax Coll PO Box 306

716-942-6016 ext 8

West Valley, NY 14171

TO PAY IN PERSON

Ashford Community Center 9377 Route 240 West Valley Jan Tu/Th 8-5 W 5-7 Sat 9-11 Feb Tu 8-2 Th 12-5 Mar Tu 8-2 Th 12-5

Rendell Keith A Rendell Sheila A 5905 Cole Rd West Valley, NY 14171 SWIS S/B/L ADDRESS & LEGAL DESCRIPTION & CK DIGIT

11.003-1-18.4 042200

Address: Cole Rd Town of: Ashford

Griffith Institute School:

NYS Tax & Finance School District Code:

1.100

314 - Rural vac<10 Roll Sect. 1

Parcel Acreage: Account No.

Bank Code

Estimated State Aid:

CNTY 19,991,024

TOWN 144,476

PROPERTY TAXPAYER'S BILL OF RIGHTS

The Total Assessed Value of this property is:

The Uniform Percentage of Value used to establish assessments in your municipality was: 62.00 The assessor estimates the Full Market Value of this property as of July 1, 2012 was: 1,774

If you feel your assessment is too high, you have the right to seek a reduction in the future. For further information, please talk to your assessor or go to www.cattco.org/real_property. Please note that the period for filing complaints on the above assessment has passed.

Town Clerk/Tax Collector Office has been moved to the

Front of the building. Please use front door.

Value Tax Purpose Full Value Estimate Value Exemption Exemption Tax Purpose Full Value Estimate

PROPERTY TAXES <u>Taxing Purpose</u>	<u>S</u>	Total Tax Levy	% Change From <u>Prior Year</u>	Taxable Assessed Value or Units	Rates per \$1000 or per Unit	Tax Amount	
County Tax - 2014		1,022,579	5.0	1,100.00	13.406789	14.75	
Medicaid		600,078	-2.0	1,100.00	7.867488	8.65	
Town Tax - 2014		414,872	36.5	1,100.00	5.419489	5.96	
West Valley Fire	TOTAL	167,093	0.0	1,100.00	2.094571	2.30	
If 65 or over, and this is your primary residence, you may be							
eligible for a Sr. Citizen exemption. You must apply by 3/1.							
For more information	, call your ass	sessor at 716/942-6016					

Property description(s): 59/6/6

PENALTY SCHEDULE	Penalty/Interest	Amount	Total Due	TOTAL TAYED DIE
Due By: 01/31/2014	0.00	31.66	31.66	TOTAL TAXES DUE
02/28/2014	0.32	31.66	31.98	
03/31/2014	0.63	31.66	32.29	

\$31.66

Apply For Third Party Notification By: 11/30/2014

CHECK BOX [] AND RETURN ENTIRE BILL FOR RECEIPT

Bill No. 001051 2014 TOWN & COUNTY TAXES 042200 11.003-1-18.4 RECEIVER'S STUB Ashford Town of: Pay By: 01/31/2014 **Bank Code** 0.00 31.66 31.66 School: Griffith Institute 02/28/2014 0.32 31.66 31.98 Property Address: TOTAL TAXES DUE Cole Rd 31.66 03/31/2014 32.29 0.63 \$31.66

Rendell Keith A Rendell Sheila A 5905 Cole Rd West Valley, NY 14171



* For Fiscal Year 01/01/2014 to 12/31/2014

* Warrant Date 12/11/2013

Bill No. Sequence No.

001052

Page No.

MAKE CHECKS PAYABLE TO:

Patricia R Dashnaw, Tax Coll PO Box 306

West Valley, NY 14171

716-942-6016 ext 8

TO PAY IN PERSON

Ashford Community Center 9377 Route 240 West Valley Jan Tu/Th 8-5 W 5-7 Sat 9-11 Feb Tu 8-2 Th 12-5

Mar Tu 8-2 Th 12-5

Rendell Richard W Rendell Darlene 5913 Cole Rd West Valley, NY 14171

SWIS S/B/L ADDRESS & LEGAL DESCRIPTION & CK DIGIT

11.003-1-18.2 042200 Address: 5913 Cole Rd Town of: Ashford Griffith Institute School:

NYS Tax & Finance School District Code:

54,300

62.00

210 - 1 Family Res Roll Sect. 1 **Parcel Dimensions:** 208.70 X 189.97

Account No.

Bank Code

Estimated State Aid:

CNTY 19,991,024

TOWN 144,476

PROPERTY TAXPAYER'S BILL OF RIGHTS

The Total Assessed Value of this property is: The Uniform Percentage of Value used to establish assessments in your municipality was:

The assessor estimates the Full Market Value of this property as of July 1, 2012 was:

87.581 If you feel your assessment is too high, you have the right to seek a reduction in the future. For further information, please talk to your assessor or go to www.cattco.org/real_property. Please note that the period for filing complaints

on the above assessment has passed.

Value Tax Purpose Full Value Estimate Value Exemption Exemption Tax Purpose Full Value Estimate Wvet C/t 7,440 COUNTY/TOWN 12,000

PROPERTY TAXES		% Change From	Taxable Assessed Value or Units	Rates per \$1000			
Taxing Purpose	Total Tax Levy	Prior Year	1 mm 20 115505500	or per Unit	Tax Amount		
County Tax - 2014	1,022,579	5.0	46,860.00	13.406789	628.24		
Medicaid	600,078	-2.0	46,860.00	7.867488	368.67		
Town Tax - 2014	414,872	36.5	46,860.00	5.419489	253.96		
West Valley Fire TOTAL	167,093	0.0	54,300.00	2.094571	113.74		
If 65 or over, and this is your primary residence, you may be							
11 11 1 0 0 011	11 0/1						

eligible for a Sr. Citizen exemption. You must apply by 3/1. For more information, call your assessor at 716/942-6016 Town Clerk/Tax Collector Office has been moved to the Front of the building. Please use front door.

Property description(s): 59 06 06

Penaity/Interest	Amount	<u> 1 otai Due</u>	TO
0.00	1,364.61	1,364.61	TO
13.65	1,364.61	1,378.26	
27.29	1,364.61	1,391.90	
	0.00 13.65	0.00 1,364.61 13.65 1,364.61	0.00 1,364.61 1,364.61 13.65 1,364.61 1,378.26

TAL TAXES DUE

\$1,364.61

Apply For Third Party Notification By: 11/30/2014

CHECK BOX [] AND RETURN ENTIRE BILL FOR RECEIPT

2014 TOWN & COUNTY TAXES RECEIVER'S STUB Ashford Town of: Pay By: 01/31/2014 0.00 School: Griffith Institute Property Address: 5913 Cole Rd

1.364.61 1,364.61 02/28/2014 13.65 1,364.61 03/31/2014 27.29 1,364.61

1,378.26 1,391.90

042200 11.003-1-18.2

Bank Code

Bill No.

TOTAL TAXES DUE \$1,364.61

001052

Rendell Richard W Rendell Darlene 5913 Cole Rd West Valley, NY 14171



* For Fiscal Year 01/01/2014 to 12/31/2014

* Warrant Date 12/11/2013

Bill No. Sequence No.

001053

Page No.

906 1 of 1

MAKE CHECKS PAYABLE TO:

Patricia R Dashnaw, Tax Coll PO Box 306

West Valley, NY 14171 716-942-6016 ext 8

TO PAY IN PERSON

Ashford Community Center 9377 Route 240 West Valley Jan Tu/Th 8-5 W 5-7 Sat 9-11

Feb Tu 8-2 Th 12-5 Mar Tu 8-2 Th 12-5

Rendell Richard W Rendell Darlene J 5913 Cole Rd West Valley, NY 14171

SWIS S/B/L ADDRESS & LEGAL DESCRIPTION & CK DIGIT

11.003-1-18.6 042200

Address: Cole Rd Town of: Ashford

Griffith Institute School:

NYS Tax & Finance School District Code:

1.100

62.00

1.774

314 - Rural vac<10 Roll Sect. 1 Parcel Acreage: 1.00

Account No.

Bank Code

Estimated State Aid:

CNTY 19,991,024

TOWN 144,476

PROPERTY TAXPAYER'S BILL OF RIGHTS

The Total Assessed Value of this property is:

The Uniform Percentage of Value used to establish assessments in your municipality was:

The assessor estimates the Full Market Value of this property as of July 1, 2012 was:

If you feel your assessment is too high, you have the right to seek a reduction in the future. For further information, please talk to your assessor or go to www.cattco.org/real_property. Please note that the period for filing complaints on the above assessment has passed.

Exemption	Value	Tax Purpose	Full Value Estimate	Exemption	Value	Tax Purpose	Full Value Estimate
Exchiption	v aruc	Tux Turpose	I dii value Estillate	Excliption	v aruc	Tax Turpose	Tull value Estillate

PROPERTY TAXES Taxing Purpose	Total Tax Levy	% Change From <u>Prior Year</u>	Taxable Assessed Value or Units	Rates per \$1000 or per Unit	Tax Amount		
County Tax - 2014	1,022,579	5.0	1,100.00	13.406789	14.75		
Medicaid	600,078	-2.0	1,100.00	7.867488	8.65		
Town Tax - 2014	414,872	36.5	1,100.00	5.419489	5.96		
West Valley Fire TO	TAL 167,093	0.0	1,100.00	2.094571	2.30		
If 65 or over, and this is yo	ur primary residence, you may be						
eligible for a Sr. Citizen exemption. You must apply by 3/1.							
For more information, call your assessor at 716/942-6016							
Town Clerk/Tax Collector	Office has been moved to the						

Property description(s): 59/6/6

Front of the building. Please use front door.

PENALTY SCHEDULE	Penalty/Interest	Amount	Total Due	TOTAL TAVECDIE
Due By: 01/31/2014	0.00	31.66	31.66	TOTAL TAXES DUE
02/28/2014	0.32	31.66	31.98	
03/31/2014	0.63	31.66	32.29	

\$31.66

Apply For Third Party Notification By: 11/30/2014

CHECK BOX [] AND RETURN ENTIRE BILL FOR RECEIPT

Bill No. 001053 2014 TOWN & COUNTY TAXES 042200 11.003-1-18.6 RECEIVER'S STUB Ashford Town of: Pay By: 01/31/2014 **Bank Code** 0.00 31.66 31.66 Griffith Institute School: 02/28/2014 0.32 31.66 31.98 Property Address: TOTAL TAXES DUE Cole Rd 03/31/2014 32.29 0.63 31.66 \$31.66

Rendell Richard W Rendell Darlene J 5913 Cole Rd West Valley, NY 14171



* For Fiscal Year 01/01/2014 to 12/31/2014

MAKE CHECKS PAYABLE TO:

* Warrant Date 12/11/2013

Bill No. Sequence No.

001054 907

Page No.

1 of 1

SWIS S/B/L ADDRESS & LEGAL DESCRIPTION & CK DIGIT TO PAY IN PERSON

Patricia R Dashnaw, Tax Coll PO Box 306

West Valley, NY 14171

716-942-6016 ext 8

Ashford Community Center 9377 Route 240 West Valley Jan Tu/Th 8-5 W 5-7 Sat 9-11

Feb Tu 8-2 Th 12-5 Mar Tu 8-2 Th 12-5

Rentflejs John F Rentflejs Kathleen J 9251 Rte 219 West Valley, NY 14171

28.007-1-19 042200 Address: 9251 Us Rte 219

Town of: Ashford

West Valley Central School:

NYS Tax & Finance School District Code:

33,700

62.00

54.355

210 - 1 Family Res Roll Sect. 1 **Parcel Dimensions:** 66.00 X 245.00

Account No.

Bank Code

CNTY 19,991,024 **Estimated State Aid:**

TOWN 144,476

PROPERTY TAXPAYER'S BILL OF RIGHTS

The Total Assessed Value of this property is:

The Uniform Percentage of Value used to establish assessments in your municipality was: The assessor estimates the Full Market Value of this property as of July 1, 2012 was:

If you feel your assessment is too high, you have the right to seek a reduction in the future. For further information, please talk to your assessor or go to www.cattco.org/real_property. Please note that the period for filing complaints

on the above assessment has passed.

For more information, call your assessor at 716/942-6016 Town Clerk/Tax Collector Office has been moved to the

Value Tax Purpose Full Value Estimate Exemption Exemption Value Tax Purpose Full Value Estimate 8,425 COUNTY/TOWN Cvet C/t 13,589 Dvet C/t 1.685 COUNTY/TOWN 2,718

PROPERTY TAXE	<u>ES</u>		% Change From	Taxable Assessed Value or Units	Rates per \$1000	
Taxing Purpose		Total Tax Levy	Prior Year		or per Unit	Tax Amount
County Tax - 2014		1,022,579	5.0	23,590.00	13.406789	316.27
Medicaid		600,078	-2.0	23,590.00	7.867488	185.59
Town Tax - 2014		414,872	36.5	23,590.00	5.419489	127.85
West Valley Fire	TOTAL	167,093	0.0	33,700.00	2.094571	70.59
Ashford Light	TOTAL	2,311	0.0	33,700.00	.560332	18.88
If 65 or over, and thi	s is your prima	ry residence, you may be				
eligible for a Sr. Citi	zen exemption.	You must apply by 3/1.				

Property description(s): 62 05 06

Front of the building. Please use front door.

Penalty/Interest	<u>Amount</u>	Total Due
0.00	719.18	719.18
7.19	719.18	726.37
14.38	719.18	733.56
	0.00 7.19	0.00 719.18 7.19 719.18

TOTAL TAXES DUE

\$719.18

Apply For Third Party Notification By: 11/30/2014

CHECK BOX [] AND RETURN ENTIRE BILL FOR RECEIPT

Bill No. 2014 TOWN & COUNTY TAXES 001054 042200 RECEIVER'S STUB 28.007-1-19 Ashford Town of: 719.18 Bank Code Pay By: 01/31/2014 0.00 719.18 School: West Valley Central 02/28/2014 7.19 719.18 726.37 Property Address: 9251 Us Rte 219 TOTAL TAXES DUE 03/31/2014 14.38 719.18 733.56 \$719.18

Rentflejs John F Rentflejs Kathleen J 9251 Rte 219 West Valley, NY 14171



* For Fiscal Year 01/01/2014 to 12/31/2014

* Warrant Date 12/11/2013

Bill No. Sequence No.

001055 908

Page No.

1 of 1

MAKE CHECKS PAYABLE TO:

Patricia R Dashnaw, Tax Coll PO Box 306

West Valley, NY 14171

716-942-6016 ext 8

TO PAY IN PERSON

Ashford Community Center 9377 Route 240 West Valley Jan Tu/Th 8-5 W 5-7 Sat 9-11

Feb Tu 8-2 Th 12-5 Mar Tu 8-2 Th 12-5

Richard N. Scott Revocable Liv

5327 Depot St

West Valley, NY 14171

SWIS S/B/L ADDRESS & LEGAL DESCRIPTION & CK DIGIT

29.011-2-12 042200 Address: 5327 Depot St Town of: Ashford

School: West Valley Central

NYS Tax & Finance School District Code:

50,400

62.00

81,290

210 - 1 Family Res Roll Sect. 1 **Parcel Dimensions:** 109.00 X 385.00

Account No.

Bank Code

Estimated State Aid:

CNTY 19,991,024

TOWN 144,476

PROPERTY TAXPAYER'S BILL OF RIGHTS

The Total Assessed Value of this property is:

The Uniform Percentage of Value used to establish assessments in your municipality was:

The assessor estimates the Full Market Value of this property as of July 1, 2012 was:

If you feel your assessment is too high, you have the right to seek a reduction in the future. For further information, please talk to your assessor or go to www.cattco.org/real_property. Please note that the period for filing complaints

on the above assessment has passed.

Value Tax Purpose Full Value Estimate Value Exemption Exemption Tax Purpose Full Value Estimate Cvet C/t 12,400 COUNTY/TOWN 20,000

PROPERTY TAXE	<u>S</u>		% Change From	Taxable Assessed Value or Units	Rates per \$1000	
Taxing Purpose		Total Tax Levy	Prior Year		or per Unit	Tax Amount
County Tax - 2014		1,022,579	5.0	38,000.00	13.406789	509.46
Medicaid		600,078	-2.0	38,000.00	7.867488	298.96
Town Tax - 2014		414,872	36.5	38,000.00	5.419489	205.94
West Valley Fire	TOTAL	167,093	0.0	50,400.00	2.094571	105.57
West Valley Light	TOTAL	9,239	0.0	50,400.00	.743235	37.46
If 65 or over and this	s is vour nrima	ry residence, you may be				

If 65 or over, and this is your primary residence, you may be eligible for a Sr. Citizen exemption. You must apply by 3/1. For more information, call your assessor at 716/942-6016 Town Clerk/Tax Collector Office has been moved to the Front of the building. Please use front door.

Property description(s): 14 05 06

PENALTY SCHED	ULE <u>Penalty/Interest</u>	Amount	Total Due	TOTAL TAXES
Due By: 01/31/2014	0.00	1,157.39	1,157.39	TOTAL TAXES
02/28/2014	11.57	1,157.39	1,168.96	
03/31/2014	23.15	1,157.39	1,180.54	

S DUE

\$1,157.39

001055

\$1,157.39

29.011-2-12

TOTAL TAXES DUE

Bill No.

042200

Bank Code

Apply For Third Party Notification By: 11/30/2014

West Valley Central

5327 Depot St

CHECK BOX [] AND RETURN ENTIRE BILL FOR RECEIPT

2014 TOWN & COUNTY TAXES RECEIVER'S STUB Ashford Town of:

Pay By: 01/31/2014 0.00 1.157.39 1.157.39 02/28/2014 11.57 1,157.39 1,168.96 03/31/2014 1,157.39 1,180.54 23.15

Richard N. Scott Revocable Liv 5327 Depot St

School:

Property Address:

West Valley, NY 14171



* For Fiscal Year 01/01/2014 to 12/31/2014

* Warrant Date 12/11/2013

Bill No. Sequence No.

3.06

001056 909

Page No. 1 of 1

MAKE CHECKS PAYABLE TO:

Patricia R Dashnaw, Tax Coll PO Box 306

West Valley, NY 14171

716-942-6016 ext 8

TO PAY IN PERSON

Ashford Community Center 9377 Route 240 West Valley Jan Tu/Th 8-5 W 5-7 Sat 9-11

Feb Tu 8-2 Th 12-5 Mar Tu 8-2 Th 12-5

Richert Sr Robert G. PO Box 87

East Montpelier, VT 05651

SWIS S/B/L ADDRESS & LEGAL DESCRIPTION & CK DIGIT

11.002-2-27 042200 Address: Beech Tree Rd

Town of: Ashford

West Valley Central School:

NYS Tax & Finance School District Code:

19,600

62.00

31.613

Roll Sect. 1 270 - Mfg housing

Parcel Acreage:

Account No.

Bank Code

Estimated State Aid:

CNTY 19,991,024

TOWN 144,476

PROPERTY TAXPAYER'S BILL OF RIGHTS

The Total Assessed Value of this property is:

The Uniform Percentage of Value used to establish assessments in your municipality was:

The assessor estimates the Full Market Value of this property as of July 1, 2012 was:

If you feel your assessment is too high, you have the right to seek a reduction in the future. For further information, please talk to your assessor or go to www.cattco.org/real_property. Please note that the period for filing complaints

on the above assessment has passed.

For more information, call your assessor at 716/942-6016 Town Clerk/Tax Collector Office has been moved to the

Value Tax Purpose Full Value Estimate Value Exemption Exemption Tax Purpose Full Value Estimate

PROPERTY TAXES	<u> </u>		% Change From	Taxable Assessed Value or Units	Rates per \$1000	
Taxing Purpose		Total Tax Levy	Prior Year		or per Unit	Tax Amount
County Tax - 2014		1,022,579	5.0	19,600.00	13.406789	262.77
Medicaid		600,078	-2.0	19,600.00	7.867488	154.20
Town Tax - 2014		414,872	36.5	19,600.00	5.419489	106.22
West Valley Fire	TOTAL	167,093	0.0	19,600.00	2.094571	41.05
If 65 or over, and this is your primary residence, you may be eligible for a Sr. Citizen exemption. You must apply by 3/1.						
engible for a St. Citize	en exemption.	Tou must apply by 3/1.				

Property description(s): 46 06 06

Front of the building. Please use front door.

PENALTY SCHEDULE	Penalty/Interest	Amount	Total Due	
Due By: 01/31/2014	0.00	564.24	564.24	
02/28/2014	5.64	564.24	569.88	
03/31/2014	11.28	564.24	575.52	

TOTAL TAXES DUE

\$564.24

Apply For Third Party Notification By: 11/30/2014

CHECK BOX [] AND RETURN ENTIRE BILL FOR RECEIPT

Bill No. 2014 TOWN & COUNTY TAXES 001056 042200 11.002-2-27 RECEIVER'S STUB Ashford Town of: Pay By: 01/31/2014 **Bank Code** 0.00 564.24 564.24 West Valley Central School: 02/28/2014 5.64 564.24 569.88 Property Address: Beech Tree Rd TOTAL TAXES DUE 03/31/2014 11.28 564.24 575.52 \$564.24

Richert Sr Robert G. PO Box 87

East Montpelier, VT 05651

* For Fiscal Year 01/01/2014 to 12/31/2014

* Warrant Date 12/11/2013

Bill No. Sequence No.

10.95

001057 910

Page No.

1 of 1

MAKE CHECKS PAYABLE TO:

Patricia R Dashnaw, Tax Coll PO Box 306

West Valley, NY 14171

716-942-6016 ext 8

TO PAY IN PERSON

Ashford Community Center 9377 Route 240 West Valley Jan Tu/Th 8-5 W 5-7 Sat 9-11 Feb Tu 8-2 Th 12-5 Mar Tu 8-2 Th 12-5

Riefler Elizabeth 6763 Schwartz Rd West Valley, NY 14171

SWIS S/B/L ADDRESS & LEGAL DESCRIPTION & CK DIGIT

10.004-1-29.5 042200 Address: 6763 Schwartz Rd

Town of: Ashford

Griffith Institute School: NYS Tax & Finance School District Code:

240 - Rural res Roll Sect. 1

Parcel Acreage:

Account No. 1108

Bank Code

CNTY 19,991,024 **Estimated State Aid:**

135.800

219.032

62.00

TOWN 144,476

PROPERTY TAXPAYER'S BILL OF RIGHTS

The Total Assessed Value of this property is:

The Uniform Percentage of Value used to establish assessments in your municipality was: The assessor estimates the Full Market Value of this property as of July 1, 2012 was:

If you feel your assessment is too high, you have the right to seek a reduction in the future. For further information, please talk to your assessor or go to www.cattco.org/real_property. Please note that the period for filing complaints

on the above assessment has passed. Value Tax Purpose Full Value Estimate Value Exemption Exemption Tax Purpose Full Value Estimate

PROPERTY TAXE	<u>S</u>	T . I T .	% Change From	Taxable Assessed Value or Units	Rates per \$1000	.	
Taxing Purpose		Total Tax Levy	<u>Prior Year</u>		<u>or per Unit</u>	Tax Amount	
County Tax - 2014		1,022,579	5.0	135,800.00	13.406789	1,820.64	
Medicaid		600,078	-2.0	135,800.00	7.867488	1,068.40	
Town Tax - 2014		414,872	36.5	135,800.00	5.419489	735.97	
West Valley Fire	TOTAL	167,093	0.0	135,800.00	2.094571	284.44	
If 65 or over, and this is your primary residence, you may be							

eligible for a Sr. Citizen exemption. You must apply by 3/1. For more information, call your assessor at 716/942-6016 Town Clerk/Tax Collector Office has been moved to the Front of the building. Please use front door.

Property description(s): 74 06 06

Penalty/Interest	<u>Amount</u>	Total Due
0.00	3,909.45	3,909.45
39.09	3,909.45	3,948.54
78.19	3,909.45	3,987.64
	39.09	0.00 3,909.45 39.09 3,909.45

TOTAL TAXES DUE

\$3,909.45

001057

\$3,909.45

042200 10.004-1-29.5

Bill No.

Bank Code

Apply For Third Party Notification By: 11/30/2014

CHECK BOX [] AND RETURN ENTIRE BILL FOR RECEIPT

2014 TOWN & COUNTY TAXES RECEIVER'S STUB

Pay By: 01/31/2014 0.00 3,909,45 3,909,45 02/28/2014 39.09 3,909.45 3,948.54 03/31/2014

TOTAL TAXES DUE 78.19 3,909.45 3,987.64

Riefler Elizabeth 6763 Schwartz Rd West Valley, NY 14171

Town of:

School:

Property Address:

Ashford

Griffith Institute

6763 Schwartz Rd



* For Fiscal Year 01/01/2014 to 12/31/2014

* Warrant Date 12/11/2013

Bill No. Sequence No.

001058

Page No.

912 1 of 1

MAKE CHECKS PAYABLE TO:

Patricia R Dashnaw, Tax Coll PO Box 306

West Valley, NY 14171

716-942-6016 ext 8

TO PAY IN PERSON

Ashford Community Center 9377 Route 240 West Valley Jan Tu/Th 8-5 W 5-7 Sat 9-11

Feb Tu 8-2 Th 12-5 Mar Tu 8-2 Th 12-5

C/O Riefler Elizabeth 6763 Schwartz Rd West Valley, NY 14171 SWIS S/B/L ADDRESS & LEGAL DESCRIPTION & CK DIGIT

10.004-1-29.13 042200

Address: 6760 Schwartz Rd

Town of: Ashford

Griffith Institute School:

NYS Tax & Finance School District Code:

240 - Rural res Roll Sect. 1 Parcel Acreage: 17.19

Account No. 1327

Bank Code

Estimated State Aid:

CNTY 19,991,024

TOWN 144,476

PROPERTY TAXPAYER'S BILL OF RIGHTS

The Total Assessed Value of this property is:

The Uniform Percentage of Value used to establish assessments in your municipality was: The assessor estimates the Full Market Value of this property as of July 1, 2012 was:

If you feel your assessment is too high, you have the right to seek a reduction in the future. For further information, please talk to your assessor or go to www.cattco.org/real_property. Please note that the period for filing complaints

on the above assessment has passed.

147,500

237,903

62.00

Value Tax Purpose Full Value Estimate Value Exemption Exemption Tax Purpose Full Value Estimate

PROPERTY TAXES <u>Taxing Purpose</u>	Total Tax Levy	% Change From <u>Prior Year</u>	Taxable Assessed Value or Units	Rates per \$1000 or per Unit	Tax Amount	
County Tax - 2014	1,022,579	5.0	147,500.00	13.406789	1,977.50	
Medicaid	600,078	-2.0	147,500.00	7.867488	1,160.45	
Town Tax - 2014	414,872	36.5	147,500.00	5.419489	799.37	
West Valley Fire TOTAL	167,093	0.0	147,500.00	2.094571	308.95	
If 65 or over, and this is your primary residence, you may be						
-1: -: 1-1 - f C - C: t:	V2/1					

eligible for a Sr. Citizen exemption. You must apply by 3/1. For more information, call your assessor at 716/942-6016 Town Clerk/Tax Collector Office has been moved to the Front of the building. Please use front door.

Property description(s): 74 06 06

Penalty/Interest	<u>Amount</u>	Total Due
0.00	4,246.27	4,246.27
42.46	4,246.27	4,288.73
84.93	4,246.27	4,331.20
	0.00 42.46	0.00 4,246.27 42.46 4,246.27

TOTAL TAXES DUE

\$4,246.27

Apply For Third Party Notification By: 11/30/2014

6760 Schwartz Rd

CHECK BOX [] AND RETURN ENTIRE BILL FOR RECEIPT

2014 TOWN & COUNTY TAXES RECEIVER'S STUB Ashford Town of: 0.00 School: Griffith Institute

Pay By: 01/31/2014 02/28/2014 03/31/2014

4,246,27 4,246.27 4,246.27

42.46

84.93

4,246,27 4,288.73 4,331.20

Bill No. 001058 042200 10.004-1-29.13

Bank Code

TOTAL TAXES DUE

\$4,246.27

C/O Riefler Elizabeth 6763 Schwartz Rd West Valley, NY 14171

Property Address:



* For Fiscal Year 01/01/2014 to 12/31/2014

* Warrant Date 12/11/2013

Bill No. Sequence No.

001059 913

Page No. 1 of 1

MAKE CHECKS PAYABLE TO:

Patricia R Dashnaw, Tax Coll PO Box 306

West Valley, NY 14171

716-942-6016 ext 8

TO PAY IN PERSON

Ashford Community Center 9377 Route 240 West Valley Jan Tu/Th 8-5 W 5-7 Sat 9-11

Feb Tu 8-2 Th 12-5 Mar Tu 8-2 Th 12-5

Rinko Nicholas P Rinko Patricia J 9671 Rte 240

West Valley, NY 14171-9721

SWIS S/B/L ADDRESS & LEGAL DESCRIPTION & CK DIGIT

20.003-2-8 042200

Address: 9671 Nys Rte 240

Town of: Ashford

School: West Valley Central

NYS Tax & Finance School District Code:

77,800

62.00

125,484

210 - 1 Family Res Roll Sect. 1

Parcel Dimensions: 165.00 X 240.00 Account No.

Bank Code

Estimated State Aid:

CNTY 19,991,024

TOWN 144,476

PROPERTY TAXPAYER'S BILL OF RIGHTS

The Total Assessed Value of this property is:

The Uniform Percentage of Value used to establish assessments in your municipality was: The assessor estimates the Full Market Value of this property as of July 1, 2012 was:

If you feel your assessment is too high, you have the right to seek a reduction in the future. For further information, please talk to your assessor or go to www.cattco.org/real_property. Please note that the period for filing complaints

on the above assessment has passed.

For more information, call your assessor at 716/942-6016 Town Clerk/Tax Collector Office has been moved to the

Exemption	Value	Tax Purpose	Full Value Estimate	Exemption	Value	Tax Purpose	Full Value Estimate
Exchiption	v aruc	Tux Turpose	I dii value Estillate	Excliption	v aruc	Tax Turpose	Tull value Estillate

PROPERTY TAXES Taxing Purpose	Total Tax Levy	% Change From <u>Prior Year</u>	Taxable Assessed Value or Units	Rates per \$1000 or per Unit	Tax Amount		
County Tax - 2014	1,022,579	5.0	77,800.00	13.406789	1,043.05		
Medicaid	600,078	-2.0	77,800.00	7.867488	612.09		
Town Tax - 2014	414,872	36.5	77,800.00	5.419489	421.64		
West Valley Fire TOTAL	167,093	0.0	77,800.00	2.094571	162.96		
West Valley Light TOTAL	9,239	0.0	77,800.00	.743235	57.82		
If 65 or over, and this is your primary residence, you may be							
eligible for a Sr. Citizen exemption. You must apply by 3/1.							

Property description(s): 23 05 06

Front of the building. Please use front door.

PENALTY SCHEDULE	Penalty/Interest	Amount	Total Due	TOTAL TAXES DIE
Due By: 01/31/2014	0.00	2,297.56	2,297.56	TOTAL TAXES DUE
02/28/2014	22.98	2,297.56	2,320.54	
03/31/2014	45.95	2,297.56	2,343.51	

\$2,297.56

Apply For Third Party Notification By: 11/30/2014

CHECK BOX [] AND RETURN ENTIRE BILL FOR RECEIPT

Bill No. 001059 2014 TOWN & COUNTY TAXES 042200 RECEIVER'S STUB 20.003-2-8 Ashford Town of: Pay By: 01/31/2014 **Bank Code** 0.00 2,297.56 2,297.56 School: West Valley Central 02/28/2014 22.98 2,297.56 2,320.54 Property Address: 9671 Nys Rte 240 TOTAL TAXES DUE 03/31/2014 45.95 2,297.56 2,343.51 \$2,297.56

Rinko Nicholas P Rinko Patricia J 9671 Rte 240 West Valley, NY 14171-9721



* For Fiscal Year 01/01/2014 to 12/31/2014

* Warrant Date 12/11/2013

Bill No. Sequence No.

001061

Page No.

914 1 of 1

MAKE CHECKS PAYABLE TO:

Patricia R Dashnaw, Tax Coll PO Box 306

West Valley, NY 14171 716-942-6016 ext 8

TO PAY IN PERSON

Ashford Community Center 9377 Route 240 West Valley Jan Tu/Th 8-5 W 5-7 Sat 9-11 Feb Tu 8-2 Th 12-5 Mar Tu 8-2 Th 12-5

Robbins Jordan Robbins Samantha 6587 Ashford Hollow Rd West Valley, NY 14171

SWIS S/B/L ADDRESS & LEGAL DESCRIPTION & CK DIGIT

28.002-2-25.2 042200

Address: 6587 Ashford Hollow Rd

Town of: Ashford

West Valley Central School:

NYS Tax & Finance School District Code:

81.300

62.00

131.129

210 - 1 Family Res Roll Sect. 1 **Parcel Dimensions:** 240.00 X 141.50

Account No.

Bank Code

Estimated State Aid:

CNTY 19,991,024

TOWN 144,476

PROPERTY TAXPAYER'S BILL OF RIGHTS

The Total Assessed Value of this property is:

The Uniform Percentage of Value used to establish assessments in your municipality was: The assessor estimates the Full Market Value of this property as of July 1, 2012 was:

If you feel your assessment is too high, you have the right to seek a reduction in the future. For further information, please talk to your assessor or go to www.cattco.org/real_property. Please note that the period for filing complaints

on the above assessment has passed.

Value Tax Purpose Full Value Estimate Value Exemption Exemption Tax Purpose Full Value Estimate

PROPERTY TAXE Taxing Purpose	<u>ES</u>	Total Tax Levy	% Change From <u>Prior Year</u>	Taxable Assessed Value or Units	Rates per \$1000 or per Unit	Tax Amount	
County Tax - 2014		1,022,579	5.0	81,300.00	13.406789	1,089.97	
Medicaid		600,078	-2.0	81,300.00	7.867488	639.63	
Town Tax - 2014		414,872	36.5	81,300.00	5.419489	440.60	
School Relevy						2,657.20	
West Valley Fire	TOTAL	167,093	0.0	81,300.00	2.094571	170.29	
Ashford Light	TOTAL	2,311	0.0	81,300.00	.560332	45.55	
If 65 or over, and this is your primary residence, you may be							

eligible for a Sr. Citizen exemption. You must apply by 3/1. For more information, call your assessor at 716/942-6016 Town Clerk/Tax Collector Office has been moved to the Front of the building. Please use front door.

Property description(s): 53 05 06

Ashford

West Valley Central

6587 Ashford Hollow Rd

Penalty/Interest	<u>Amount</u>	Total Due
0.00	5,043.24	5,043.24
50.43	5,043.24	5,093.67
100.86	5,043.24	5,144.10
	0.00 50.43	0.00 5,043.24 50.43 5,043.24

TOTAL TAXES DUE

\$5,043.24

Apply For Third Party Notification By: 11/30/2014

CHECK BOX [] AND RETURN ENTIRE BILL FOR RECEIPT

2014 TOWN & COUNTY TAXES

03/31/2014

RECEIVER'S STUB Pay By: 01/31/2014 0.00 5.043.24 5,043.24 02/28/2014 50.43 5,043.24

100.86

5,093.67 5,144.10

Bill No. 001061 042200 28.002-2-25.2

Bank Code

TOTAL TAXES DUE

\$5,043.24

Robbins Jordan Robbins Samantha 6587 Ashford Hollow Rd West Valley, NY 14171

Town of:

School:

Property Address:



5,043.24

* For Fiscal Year 01/01/2014 to 12/31/2014

* Warrant Date 12/11/2013

Bill No. Sequence No.

001063 915

Page No.

1 of 1

MAKE CHECKS PAYABLE TO:

Patricia R Dashnaw, Tax Coll PO Box 306

West Valley, NY 14171

716-942-6016 ext 8

TO PAY IN PERSON

Ashford Community Center 9377 Route 240 West Valley Jan Tu/Th 8-5 W 5-7 Sat 9-11

Feb Tu 8-2 Th 12-5 Mar Tu 8-2 Th 12-5

Rodino Jeffrev M Rodino Susan J 1950 Lakeview Rd Lakeview, NY 14085 SWIS S/B/L ADDRESS & LEGAL DESCRIPTION & CK DIGIT

28.004-2-1.1 042200 Address: Prill Rd Town of: Ashford

West Valley Central School:

NYS Tax & Finance School District Code:

314 - Rural vac<10 Roll Sect. 1

500

806

62.00

1.15

Parcel Acreage: Account No.

Bank Code

Estimated State Aid:

CNTY 19,991,024

TOWN 144,476

PROPERTY TAXPAYER'S BILL OF RIGHTS

The Total Assessed Value of this property is:

The Uniform Percentage of Value used to establish assessments in your municipality was:

The assessor estimates the Full Market Value of this property as of July 1, 2012 was:

If you feel your assessment is too high, you have the right to seek a reduction in the future. For further information, please talk to your assessor or go to www.cattco.org/real_property. Please note that the period for filing complaints

on the above assessment has passed.

Value Tax Purpose Full Value Estimate Value Exemption Exemption Tax Purpose Full Value Estimate

PROPERTY TAXES		% Change From	Taxable Assessed Value or Units	Rates per \$1000			
Taxing Purpose	Total Tax Levy	Prior Year		or per Unit	Tax Amount		
County Tax - 2014	1,022,579	5.0	500.00	13.406789	6.70		
Medicaid	600,078	-2.0	500.00	7.867488	3.93		
Town Tax - 2014	414,872	36.5	500.00	5.419489	2.71		
West Valley Fire TOT	AL 167,093	0.0	500.00	2.094571	1.05		
If 65 or over, and this is your primary residence, you may be							
eligible for a Sr. Citizen exemption. You must apply by 3/1							

eligible for a Sr. Citizen exemption. You must apply by 3/1. For more information, call your assessor at 716/942-6016 Town Clerk/Tax Collector Office has been moved to the Front of the building. Please use front door.

Property description(s): 60,5,6

PENALTY SCHEDULE	Penalty/Interest	Amount	Total Due	TOTAL TAVES DIE	¢1.4.20
Due By: 01/31/2014	0.00	14.39	14.39	TOTAL TAXES DUE	\$14.39
02/28/2014	0.14	14.39	14.53		
03/31/2014	0.29	14.39	14.68		

Apply For Third Party Notification By: 11/30/2014

CHECK BOX [] AND RETURN ENTIRE BILL FOR RECEIPT

Bill No. 001063 2014 TOWN & COUNTY TAXES 042200 28.004-2-1.1 RECEIVER'S STUB Ashford Town of: Pay By: 01/31/2014 **Bank Code** 0.00 14.39 14.39 School: West Valley Central 02/28/2014 0.14 14.39 14.53 Property Address: Prill Rd TOTAL TAXES DUE 03/31/2014 0.29 14.39 14.68 \$14.39

Rodino Jeffrey M Rodino Susan J 1950 Lakeview Rd Lakeview, NY 14085



* For Fiscal Year 01/01/2014 to 12/31/2014

* Warrant Date 12/11/2013

Bill No. Sequence No.

001064

Page No.

916 1 of 1

MAKE CHECKS PAYABLE TO:

Patricia R Dashnaw, Tax Coll PO Box 306

West Valley, NY 14171

716-942-6016 ext 8

TO PAY IN PERSON

Ashford Community Center 9377 Route 240 West Valley Jan Tu/Th 8-5 W 5-7 Sat 9-11

Feb Tu 8-2 Th 12-5 Mar Tu 8-2 Th 12-5

Rodino Jeffrev M 6800 Prill Rd E. Otto, NY 14729 SWIS S/B/L ADDRESS & LEGAL DESCRIPTION & CK DIGIT

28.004-2-1.5 042200 Address: 6800 Prill Rd Town of: Ashford

West Valley Central School:

NYS Tax & Finance School District Code:

240 - Rural res Roll Sect. 1

61.85

Parcel Acreage:

Account No.

Bank Code

Estimated State Aid:

100,900

162,742

62.00

CNTY 19,991,024

TOWN 144,476

PROPERTY TAXPAYER'S BILL OF RIGHTS

The Total Assessed Value of this property is:

The Uniform Percentage of Value used to establish assessments in your municipality was:

The assessor estimates the Full Market Value of this property as of July 1, 2012 was:

If you feel your assessment is too high, you have the right to seek a reduction in the future. For further information, please talk to your assessor or go to www.cattco.org/real_property. Please note that the period for filing complaints on the above assessment has passed.

Value Tax Purpose Full Value Estimate Value Exemption Exemption Tax Purpose Full Value Estimate

PROPERTY TAXES <u>Taxing Purpose</u>	Total Tax Levy	% Change From <u>Prior Year</u>	Taxable Assessed Value or Units	Rates per \$1000 or per Unit	Tax Amount		
County Tax - 2014	1,022,579	5.0	100,900.00	13.406789	1,352.75		
Medicaid	600,078	-2.0	100,900.00	7.867488	793.83		
Town Tax - 2014	414,872	36.5	100,900.00	5.419489	546.83		
West Valley Fire TOTAL	167,093	0.0	100,900.00	2.094571	211.34		
If 65 or over, and this is your primary residence, you may be							
North for Co. Citizen accounting. Voyage to a place 2/1							

eligible for a Sr. Citizen exemption. You must apply by 3/1. For more information, call your assessor at 716/942-6016 Town Clerk/Tax Collector Office has been moved to the Front of the building. Please use front door.

Property description(s): 60/5/6

PENALTY SCHEDULE	Penalty/Interest	Amount	Total Due	T
Due By: 01/31/2014	0.00	2,904.75	2,904.75	I
02/28/2014	29.05	2,904.75	2,933.80	
03/31/2014	58.10	2,904.75	2,962.85	

TOTAL TAXES DUE

\$2,904.75

Apply For Third Party Notification By: 11/30/2014

2,904.75

2,904.75

2,904.75

Ashford

6800 Prill Rd

West Valley Central

CHECK BOX [] AND RETURN ENTIRE BILL FOR RECEIPT

2014 TOWN & COUNTY TAXES RECEIVER'S STUB

Pay By: 01/31/2014

0.00 02/28/2014 29.05 03/31/2014 58.10 2,904.75 2,933.80 2,962.85

Bill No. 001064 042200 28.004-2-1.5

Bank Code

TOTAL TAXES DUE

\$2,904.75

Rodino Jeffrey M 6800 Prill Rd E. Otto, NY 14729

Property Address:

Town of:

School:



* For Fiscal Year 01/01/2014 to 12/31/2014

* Warrant Date 12/11/2013

Bill No. Sequence No.

6.10

001065

Page No.

917 1 of 1

MAKE CHECKS PAYABLE TO:

Patricia R Dashnaw, Tax Coll PO Box 306

716-942-6016 ext 8

West Valley, NY 14171

TO PAY IN PERSON

Ashford Community Center 9377 Route 240 West Valley Jan Tu/Th 8-5 W 5-7 Sat 9-11

Feb Tu 8-2 Th 12-5 Mar Tu 8-2 Th 12-5

Rodino Jeffrev M 6800 Prill Rd E. Otto, NY 14729 SWIS S/B/L ADDRESS & LEGAL DESCRIPTION & CK DIGIT

28.004-2-1.8 042200 Address: Prill Rd Town of: Ashford

West Valley Central School:

NYS Tax & Finance School District Code:

3,900

62.00

6,290

314 - Rural vac<10 Roll Sect. 1

Parcel Acreage: Account No.

Estimated State Aid:

Bank Code

CNTY 19,991,024

TOWN 144,476

PROPERTY TAXPAYER'S BILL OF RIGHTS

The Total Assessed Value of this property is:

The Uniform Percentage of Value used to establish assessments in your municipality was: The assessor estimates the Full Market Value of this property as of July 1, 2012 was:

If you feel your assessment is too high, you have the right to seek a reduction in the future. For further information, please talk to your assessor or go to www.cattco.org/real_property. Please note that the period for filing complaints on the above assessment has passed.

Value Tax Purpose Full Value Estimate Value Exemption Exemption Tax Purpose Full Value Estimate

PROPERTY TAXES Taxing Purpose	Total Tax Levy	% Change From <u>Prior Year</u>	Taxable Assessed Value or Units	Rates per \$1000 or per Unit	Tax Amount		
County Tax - 2014	1,022,579	5.0	3.900.00	13.406789	52.29		
Medicaid	600,078	-2.0	3,900.00	7.867488	30.68		
Town Tax - 2014	414,872	36.5	3,900.00	5.419489	21.14		
West Valley Fire TOTAL	167,093	0.0	3,900.00	2.094571	8.17		
If 65 or over, and this is your primary residence, you may be							
eligible for a Sr. Citizen exemption. You must apply by 3/1.							

For more information, call your assessor at 716/942-6016 Town Clerk/Tax Collector Office has been moved to the Front of the building. Please use front door.

Property description(s): 60,61/5/6

PENALTY SCHEDULE	Penalty/Interest	Amount	Total Due	TOTAL TAVES DUE
Due By: 01/31/2014	0.00	112.28	112.28	TOTAL TAXES DUE
02/28/2014	1.12	112.28	113.40	
03/31/2014	2.25	112.28	114.53	

\$112.28

Apply For Third Party Notification By: 11/30/2014

CHECK BOX [] AND RETURN ENTIRE BILL FOR RECEIPT

Bill No. 001065 2014 TOWN & COUNTY TAXES 042200 28.004-2-1.8 RECEIVER'S STUB Ashford Town of: Pay By: 01/31/2014 **Bank Code** 0.00 112.28 112.28 School: West Valley Central 02/28/2014 1.12 112.28 113.40 Property Address: Prill Rd TOTAL TAXES DUE 03/31/2014 112.28 114.53 2.25 \$112.28

Rodino Jeffrey M 6800 Prill Rd E. Otto, NY 14729



* For Fiscal Year 01/01/2014 to 12/31/2014

* Warrant Date 12/11/2013

Bill No. Sequence No.

001066 918 1 of 1

Page No.

MAKE CHECKS PAYABLE TO:

Patricia R Dashnaw, Tax Coll PO Box 306

West Valley, NY 14171

716-942-6016 ext 8

TO PAY IN PERSON

Ashford Community Center 9377 Route 240 West Valley Jan Tu/Th 8-5 W 5-7 Sat 9-11

Feb Tu 8-2 Th 12-5 Mar Tu 8-2 Th 12-5

Rodino Jeffrev M 6800 Prill Rd E. Otto, NY 14729

SWIS S/B/L ADDRESS & LEGAL DESCRIPTION & CK DIGIT

28.004-2-1.9 042200 Address: Prill Rd Town of: Ashford

West Valley Central School:

NYS Tax & Finance School District Code:

13.000

62.00

20,968

322 - Rural vac>10 Roll Sect. 1

Parcel Acreage: 27.00 1596

Account No.

Estimated State Aid:

Bank Code

CNTY 19,991,024

TOWN 144,476

PROPERTY TAXPAYER'S BILL OF RIGHTS

The Total Assessed Value of this property is:

The Uniform Percentage of Value used to establish assessments in your municipality was:

The assessor estimates the Full Market Value of this property as of July 1, 2012 was:

If you feel your assessment is too high, you have the right to seek a reduction in the future. For further information, please talk to your assessor or go to www.cattco.org/real_property. Please note that the period for filing complaints

on the above assessment has passed.

Town Clerk/Tax Collector Office has been moved to the

Front of the building. Please use front door.

Exemption	Value	Tax Purpose	Full Value Estimate	Exemption	Value	Tax Purpose	Full Value Estimate
Exchiption	v aruc	Tux Turpose	I dii value Estillate	Excliption	v aruc	Tax Turpose	Tull value Estillate

PROPERTY TAXES Taxing Purpose	<u>s</u>	Total Tax Levy	% Change From <u>Prior Year</u>	Taxable Assessed Value or Units	Rates per \$1000 or per Unit	Tax Amount
County Tax - 2014		1,022,579	5.0	13,000.00	13.406789	174.29
Medicaid		600,078	-2.0	13,000.00	7.867488	102.28
Town Tax - 2014		414,872	36.5	13,000.00	5.419489	70.45
West Valley Fire	TOTAL	167,093	0.0	13,000.00	2.094571	27.23
If 65 or over, and this is your primary residence, you may be						
eligible for a Sr. Citizen exemption. You must apply by 3/1.						
For more information, call your assessor at 716/942-6016						

Property description(s): 60,61,5,6

PENALTY SCHEDULE	Penaity/Interest	<u>Amount</u>	Total Due
Due By: 01/31/2014	0.00	374.25	374.25
02/28/2014	3.74	374.25	377.99
03/31/2014	7.49	374.25	381.74

TOTAL TAXES DUE

\$374.25

Apply For Third Party Notification By: 11/30/2014

West Valley Central

Prill Rd

CHECK BOX [] AND RETURN ENTIRE BILL FOR RECEIPT

2014 TOWN & COUNTY TAXES RECEIVER'S STUB Ashford Town of:

Pay By: 01/31/2014 0.00 374.25 02/28/2014 3.74 374.25 03/31/2014 7.49 374.25

374.25 377.99 381.74

042200 28.004-2-1.9 Bank Code

Bill No.

TOTAL TAXES DUE \$374.25

001066

Rodino Jeffrey M 6800 Prill Rd E. Otto, NY 14729

Property Address:

School:



* For Fiscal Year 01/01/2014 to 12/31/2014

* Warrant Date 12/11/2013

Bill No. Sequence No.

001067 919

Page No. 1 of 1

MAKE CHECKS PAYABLE TO:

Patricia R Dashnaw, Tax Coll PO Box 306

West Valley, NY 14171

716-942-6016 ext 8

TO PAY IN PERSON

Ashford Community Center 9377 Route 240 West Valley Jan Tu/Th 8-5 W 5-7 Sat 9-11 Feb Tu 8-2 Th 12-5

Mar Tu 8-2 Th 12-5

Roehmholdt John M Roehmholdt Joseph F 239 Village Pointe Ln Williamsville, NY 14221

SWIS S/B/L ADDRESS & LEGAL DESCRIPTION & CK DIGIT

11.003-1-19.9 042200

Address: Cole Rd Town of: Ashford

Griffith Institute School:

NYS Tax & Finance School District Code:

86,800

62.00

140,000

105 - Vac farmland Roll Sect. 1

Parcel Acreage: 136.00 Account No. 1267

Bank Code

Estimated State Aid:

CNTY 19,991,024

TOWN 144,476

PROPERTY TAXPAYER'S BILL OF RIGHTS

The Total Assessed Value of this property is:

The Uniform Percentage of Value used to establish assessments in your municipality was:

The assessor estimates the Full Market Value of this property as of July 1, 2012 was:

If you feel your assessment is too high, you have the right to seek a reduction in the future. For further information, please talk to your assessor or go to www.cattco.org/real_property. Please note that the period for filing complaints

on the above assessment has passed.

Value Tax Purpose Full Value Estimate Value Exemption Exemption Tax Purpose Full Value Estimate

PROPERTY TAXES		% Change From	Taxable Assessed Value or Units	Rates per \$1000		
Taxing Purpose	Total Tax Levy	Prior Year		or per Unit	Tax Amount	
County Tax - 2014	1,022,579	5.0	86,800.00	13.406789	1,163.71	
Medicaid	600,078	-2.0	86,800.00	7.867488	682.90	
Town Tax - 2014	414,872	36.5	86,800.00	5.419489	470.41	
West Valley Fire TOTAL	167,093	0.0	86,800.00	2.094571	181.81	
If 65 or over, and this is your primary residence, you may be						
11 11 1 0 0 011	** 1 1 0/4					

eligible for a Sr. Citizen exemption. You must apply by 3/1. For more information, call your assessor at 716/942-6016 Town Clerk/Tax Collector Office has been moved to the Front of the building. Please use front door.

Property description(s): 52/53 06 06

PENALTY SCHEDULE	Penalty/Interest	<u>Amount</u>	Total Due
Due By: 01/31/2014	0.00	2,498.83	2,498.83
02/28/2014	24.99	2,498.83	2,523.82
03/31/2014	49.98	2,498.83	2,548.81

TOTAL TAXES DUE

\$2,498.83

Apply For Third Party Notification By: 11/30/2014

CHECK BOX [] AND RETURN ENTIRE BILL FOR RECEIPT

2014 TOWN & COUNTY TAXES RECEIVER'S STUB

Pay By: 01/31/2014 0.00

02/28/2014

03/31/2014

2,498.83 24.99 2,498.83 49.98 2,498.83 Bill No. 042200 11.003-1-19.9

001067

Bank Code 2,498.83

2,523.82

2,548.81

TOTAL TAXES DUE

\$2,498.83

Ashford Town of: Griffith Institute School: Property Address: Cole Rd

Roehmholdt John M Roehmholdt Joseph F 239 Village Pointe Ln Williamsville, NY 14221



* For Fiscal Year 01/01/2014 to 12/31/2014

* Warrant Date 12/11/2013

Bill No. Sequence No.

001068 920

Page No.

1 of 1

MAKE CHECKS PAYABLE TO:

Patricia R Dashnaw, Tax Coll PO Box 306

West Valley, NY 14171

716-942-6016 ext 8

TO PAY IN PERSON

Ashford Community Center 9377 Route 240 West Valley Jan Tu/Th 8-5 W 5-7 Sat 9-11 Feb Tu 8-2 Th 12-5 Mar Tu 8-2 Th 12-5

Roehmholdt Robert Roehmholdt Mary E 164 W Royal Pkwy Williamsville, NY 14221

SWIS S/B/L ADDRESS & LEGAL DESCRIPTION & CK DIGIT

11.002-2-26 042200 Address: Beech Tree Rd

Town of: Ashford

West Valley Central School:

NYS Tax & Finance School District Code:

27,600

62.00

44.516

323 - Vacant rural Roll Sect. 1

Parcel Acreage:

Account No. 0633

Bank Code

CNTY 19,991,024 **Estimated State Aid:**

53.85

TOWN 144,476

PROPERTY TAXPAYER'S BILL OF RIGHTS

The Total Assessed Value of this property is:

Town Clerk/Tax Collector Office has been moved to the

Front of the building. Please use front door.

The Uniform Percentage of Value used to establish assessments in your municipality was: The assessor estimates the Full Market Value of this property as of July 1, 2012 was:

If you feel your assessment is too high, you have the right to seek a reduction in the future. For further information, please talk to your assessor or go to www.cattco.org/real_property. Please note that the period for filing complaints on the above assessment has passed.

Value Tax Purpose Full Value Estimate Value Exemption Exemption Tax Purpose Full Value Estimate

PROPERTY TAXES <u>Taxing Purpose</u>	Total Tax Levy	% Change From <u>Prior Year</u>	Taxable Assessed Value or Units	Rates per \$1000 or per Unit	Tax Amount	
County Tax - 2014	1,022,579	5.0	27,600.00	13.406789	370.03	
Medicaid	600,078	-2.0	27,600.00	7.867488	217.14	
Town Tax - 2014	414,872	36.5	27,600.00	5.419489	149.58	
West Valley Fire TOTAL	167,093	0.0	27,600.00	2.094571	57.81	
If 65 or over, and this is your primary residence, you may be						
eligible for a Sr. Citizen exemption. You must apply by 3/1.						
For more information, call your assessor at 716/942-6016						

Property description(s): 46 06 06

PENALTY SCHEDULE	Penaity/Interest	<u>Amount</u>	<u> 1 otai Due</u>
Due By: 01/31/2014	0.00	794.56	794.56
02/28/2014	7.95	794.56	802.51
03/31/2014	15.89	794.56	810.45

TOTAL TAXES DUE

\$794.56

Apply For Third Party Notification By: 11/30/2014

CHECK BOX [] AND RETURN ENTIRE BILL FOR RECEIPT

Bill No. 001068 2014 TOWN & COUNTY TAXES 042200 11.002-2-26 RECEIVER'S STUB Ashford Town of: Pay By: 01/31/2014 Bank Code 0.00 794.56 794.56 West Valley Central School: 02/28/2014 7.95 794.56 802.51 Property Address: Beech Tree Rd TOTAL TAXES DUE 03/31/2014 794.56 810.45 15.89 \$794.56

Roehmholdt Robert Roehmholdt Mary E 164 W Royal Pkwy Williamsville, NY 14221



* For Fiscal Year 01/01/2014 to 12/31/2014

* Warrant Date 12/11/2013

Bill No. Sequence No.

001069 921

Page No.

1 of 1

MAKE CHECKS PAYABLE TO:

Patricia R Dashnaw, Tax Coll

PO Box 306 West Valley, NY 14171

716-942-6016 ext 8

TO PAY IN PERSON

Ashford Community Center 9377 Route 240 West Valley Jan Tu/Th 8-5 W 5-7 Sat 9-11

Feb Tu 8-2 Th 12-5 Mar Tu 8-2 Th 12-5

Roetzer Robert J PO Box 152

Tonawanda, NY 14151

SWIS S/B/L ADDRESS & LEGAL DESCRIPTION & CK DIGIT

11.004-2-16.1 042200

Address: Bigelow Rd Town of: Ashford

School: West Valley Central

NYS Tax & Finance School District Code:

322 - Rural vac>10 Roll Sect. 1

22.06

Parcel Acreage:

Account No.

Bank Code

CNTY 19,991,024 **Estimated State Aid:** 12,300

62.00

19.839

TOWN 144,476

PROPERTY TAXPAYER'S BILL OF RIGHTS

The Total Assessed Value of this property is:

The Uniform Percentage of Value used to establish assessments in your municipality was:

The assessor estimates the Full Market Value of this property as of July 1, 2012 was:

If you feel your assessment is too high, you have the right to seek a reduction in the future. For further information, please talk to your assessor or go to www.cattco.org/real_property. Please note that the period for filing complaints

on the above assessment has passed.

Value Tax Purpose Full Value Estimate Value Exemption Exemption Tax Purpose Full Value Estimate

PROPERTY TAXES Taxing Purpose	<u>S</u>	Total Tax Levy	% Change From <u>Prior Year</u>	Taxable Assessed Value or Units	Rates per \$1000 or per Unit	Tax Amount
County Tax - 2014		1,022,579	5.0	12,300.00	13.406789	164.90
Medicaid		600,078	-2.0	12,300.00	7.867488	96.77
Town Tax - 2014		414,872	36.5	12,300.00	5.419489	66.66
West Valley Fire	TOTAL	167,093	0.0	12,300.00	2.094571	25.76
If 65 or over, and this is your primary residence, you may be						

eligible for a Sr. Citizen exemption. You must apply by 3/1. For more information, call your assessor at 716/942-6016 Town Clerk/Tax Collector Office has been moved to the Front of the building. Please use front door.

Property description(s): 37 06 06

Penalty/Interest	<u>Amount</u>	Total Due
0.00	354.09	354.09
3.54	354.09	357.63
7.08	354.09	361.17
	0.00 3.54	0.00 354.09 3.54 354.09

TOTAL TAXES DUE

\$354.09

Apply For Third Party Notification By: 11/30/2014

Ashford

Bigelow Rd

West Valley Central

CHECK BOX [] AND RETURN ENTIRE BILL FOR RECEIPT

2014 TOWN & COUNTY TAXES

RECEIVER'S STUB

Pay By: 01/31/2014 0.00 354.09 354.09 02/28/2014 3.54 354.09 357.63 03/31/2014 7.08 354.09 361.17

Bill No. 001069 042200 11.004-2-16.1

Bank Code

TOTAL TAXES DUE \$354.09

Roetzer Robert J PO Box 152 Tonawanda, NY 14151

Town of:

School:

Property Address:



* For Fiscal Year 01/01/2014 to 12/31/2014

* Warrant Date 12/11/2013

Bill No. Sequence No.

001071 922 1 of 1

Page No.

MAKE CHECKS PAYABLE TO:

Patricia R Dashnaw, Tax Coll PO Box 306

West Valley, NY 14171

716-942-6016 ext 8

TO PAY IN PERSON

Ashford Community Center 9377 Route 240 West Valley Jan Tu/Th 8-5 W 5-7 Sat 9-11 Feb Tu 8-2 Th 12-5

Mar Tu 8-2 Th 12-5

Roos Dorothy F Roos Leroy B PO Box 76 West Valley, NY 14171

SWIS S/B/L ADDRESS & LEGAL DESCRIPTION & CK DIGIT

20.004-1-30 042200

Address: 5136 Felton Hill Rd

Town of: Ashford

West Valley Central School:

NYS Tax & Finance School District Code:

113,200

182,581

62.00

280 - Res Multiple Roll Sect. 1 **Parcel Dimensions:** 510.00 X 0.00

Account No.

Bank Code

Estimated State Aid:

CNTY 19,991,024

TOWN 144,476

PROPERTY TAXPAYER'S BILL OF RIGHTS

The Total Assessed Value of this property is:

The Uniform Percentage of Value used to establish assessments in your municipality was: The assessor estimates the Full Market Value of this property as of July 1, 2012 was:

If you feel your assessment is too high, you have the right to seek a reduction in the future. For further information,

please talk to your assessor or go to www.cattco.org/real_property. Please note that the period for filing complaints on the above assessment has passed.

Value Tax Purpose Full Value Estimate Value Exemption Exemption Tax Purpose Full Value Estimate Cvet C/t 12,400 COUNTY/TOWN 20,000

PROPERTY TAXES <u>Taxing Purpose</u>	Total Tax Levy	% Change From <u>Prior Year</u>	Taxable Assessed Value or Units	Rates per \$1000 or per Unit	Tax Amount
County Tax - 2014	1,022,579	5.0	100,800.00	13.406789	1,351.40
Medicaid	600,078	-2.0	100,800.00	7.867488	793.04
Town Tax - 2014	414,872	36.5	100,800.00	5.419489	546.28
West Valley Fire TOTAL	167,093	0.0	113,200.00	2.094571	237.11
If 65 or over, and this is your prin	nary residence, you may be				
eligible for a Sr. Citizen exemption	on. You must apply by 3/1.				
For more information, call your a	ssessor at 716/942-6016				

Property description(s): 1/2/7-05-066 HIGH PINES DR

Town Clerk/Tax Collector Office has been moved to the

Front of the building. Please use front door.

<u>)ue</u>
7.83
7.11
6.39

TOTAL TAXES DUE

\$2,927.83

Apply For Third Party Notification By: 11/30/2014

CHECK BOX [] AND RETURN ENTIRE BILL FOR RECEIPT

Bill No. 001071 2014 TOWN & COUNTY TAXES 042200 RECEIVER'S STUB 20.004-1-30 Town of: Ashford Pay By: 01/31/2014 Bank Code 0.00 2,927.83 2,927.83 School: West Valley Central 02/28/2014 29.28 2,927.83 2,957.11 Property Address: 5136 Felton Hill Rd TOTAL TAXES DUE 03/31/2014 58.56 2,986.39 2.927.83 \$2,927.83

Roos Dorothy F Roos Leroy B PO Box 76 West Valley, NY 14171



* For Fiscal Year 01/01/2014 to 12/31/2014

* Warrant Date 12/11/2013

Bill No. Sequence No.

94.98

001072 923 1 of 1

Page No.

MAKE CHECKS PAYABLE TO:

Patricia R Dashnaw, Tax Coll PO Box 306

West Valley, NY 14171 716-942-6016 ext 8

TO PAY IN PERSON

Ashford Community Center 9377 Route 240 West Valley Jan Tu/Th 8-5 W 5-7 Sat 9-11 Feb Tu 8-2 Th 12-5

Mar Tu 8-2 Th 12-5

Rose Garv 3485 East Ave

Youngstown, NY 14174

SWIS S/B/L ADDRESS & LEGAL DESCRIPTION & CK DIGIT

10.003-2-2 042200 Address: Henrietta Rd Town of: Ashford Griffith Institute School:

NYS Tax & Finance School District Code:

71.500

62.00

115,323

260 - Seasonal res Roll Sect. 1

Parcel Acreage: Account No. 0648

Bank Code

Estimated State Aid:

CNTY 19,991,024

TOWN 144,476

PROPERTY TAXPAYER'S BILL OF RIGHTS

The Total Assessed Value of this property is:

The Uniform Percentage of Value used to establish assessments in your municipality was: The assessor estimates the Full Market Value of this property as of July 1, 2012 was:

If you feel your assessment is too high, you have the right to seek a reduction in the future. For further information, please talk to your assessor or go to www.cattco.org/real_property. Please note that the period for filing complaints on the above assessment has passed.

Value Tax Purpose Full Value Estimate Value Exemption Exemption Tax Purpose Full Value Estimate

PROPERTY TAXES Taxing Purpose	Total Tax Levy	% Change From <u>Prior Year</u>	Taxable Assessed Value or Units	Rates per \$1000 or per Unit	Tax Amount
County Tax - 2014	1,022,579	5.0	71,500.00	13.406789	958.59
Medicaid	600,078	-2.0	71,500.00	7.867488	562.53
Town Tax - 2014	414,872	36.5	71,500.00	5.419489	387.49
School Relevy					2,536.91
West Valley Fire TOTAL	167,093	0.0	71,500.00	2.094571	149.76
If 65 or over, and this is your primary residence, you may be					
eligible for a Sr. Citizen exemption	on. You must apply by 3/1.				
For more information, call your assessor at 716/942-6016					
Town Clerk/Tax Collector Office	has been moved to the				

Property description(s): 41/42/43 06 07

Front of the building. Please use front door.

Penalty/Interest	<u>Amount</u>	Total Due
0.00	4,595.28	4,595.28
45.95	4,595.28	4,641.23
91.91	4,595.28	4,687.19
	0.00 45.95	0.00 4,595.28 45.95 4,595.28

TOTAL TAXES DUE

\$4,595.28

Apply For Third Party Notification By: 11/30/2014

CHECK BOX [] AND RETURN ENTIRE BILL FOR RECEIPT

Bill No. 001072 2014 TOWN & COUNTY TAXES 042200 RECEIVER'S STUB 10.003-2-2 Ashford Town of: Pay By: 01/31/2014 **Bank Code** 0.00 4,595,28 4,595.28 School: Griffith Institute 02/28/2014 45.95 4,595.28 4,641.23 Property Address: Henrietta Rd TOTAL TAXES DUE 03/31/2014 91.91 4,595.28 4,687.19 \$4,595.28

Rose Gary 3485 East Ave Youngstown, NY 14174



* For Fiscal Year 01/01/2014 to 12/31/2014

* Warrant Date 12/11/2013

Bill No. Sequence No. Page No.

001073 924

1 of 1

SWIS S/B/L ADDRESS & LEGAL DESCRIPTION & CK DIGIT

MAKE CHECKS PAYABLE TO:

Patricia R Dashnaw, Tax Coll PO Box 306

West Valley, NY 14171

716-942-6016 ext 8

TO PAY IN PERSON Ashford Community Center 9377 Route 240 West Valley Jan Tu/Th 8-5 W 5-7 Sat 9-11

Feb Tu 8-2 Th 12-5 Mar Tu 8-2 Th 12-5

Rosier John C 4939 Gunbarrel Rd Springville, NY 14141

11.002-2-6 042200 Address: Bolton Rd

Town of: Ashford

Griffith Institute School:

NYS Tax & Finance School District Code: 314 - Rural vac<10 Roll Sect. 1

Parcel Acreage: 9.85 Account No.

Bank Code

CNTY 19,991,024 **Estimated State Aid:**

10,700

TOWN 144,476

PROPERTY TAXPAYER'S BILL OF RIGHTS

The Total Assessed Value of this property is:

The Uniform Percentage of Value used to establish assessments in your municipality was: 62.00 The assessor estimates the Full Market Value of this property as of July 1, 2012 was: 17.258

If you feel your assessment is too high, you have the right to seek a reduction in the future. For further information, please talk to your assessor or go to www.cattco.org/real_property. Please note that the period for filing complaints on the above assessment has passed.

Value Tax Purpose Full Value Estimate Value Exemption Exemption Tax Purpose Full Value Estimate

PROPERTY TAXES Taxing Purpose	Total Tax Levy	% Change From <u>Prior Year</u>	Taxable Assessed Value or Units	Rates per \$1000 or per Unit	Tax Amount
County Tax - 2014	1,022,579	5.0	10,700.00	13.406789	143.45
Medicaid	600,078	-2.0	10,700.00	7.867488	84.18
Town Tax - 2014	414,872	36.5	10,700.00	5.419489	57.99
School Relevy					379.65
West Valley Fire TOTA	L 167,093	0.0	10,700.00	2.094571	22.41
If 65 or over, and this is your	primary residence, you may be				
eligible for a Sr. Citizen exem	ption. You must apply by 3/1.				
For more information, call yo	ur assessor at 716/942-6016				
Town Clerk/Tax Collector Of	fice has been moved to the				

Property description(s): 40 06 06

Front of the building. Please use front door.

Penaity/Interest	<u>Amount</u>	<u> 1 otai Due</u>
0.00	687.68	687.68
6.88	687.68	694.56
13.75	687.68	701.43
	0.00 6.88	0.00 687.68 687.68

TOTAL TAXES DUE

\$687.68

Apply For Third Party Notification By: 11/30/2014

CHECK BOX [] AND RETURN ENTIRE BILL FOR RECEIPT

Bill No. 001073 2014 TOWN & COUNTY TAXES 042200 RECEIVER'S STUB 11.002-2-6 Ashford Town of: Pay By: 01/31/2014 **Bank Code** 0.00 687.68 687.68 School: Griffith Institute 02/28/2014 6.88 687.68 694.56 Property Address: Bolton Rd TOTAL TAXES DUE 687.68 03/31/2014 13.75 701.43 \$687.68

Rosier John C 4939 Gunbarrel Rd Springville, NY 14141



* For Fiscal Year 01/01/2014 to 12/31/2014

* Warrant Date 12/11/2013

Bill No. Sequence No.

14.65

001074

Page No.

925 1 of 1

MAKE CHECKS PAYABLE TO:

Patricia R Dashnaw, Tax Coll PO Box 306

West Valley, NY 14171

716-942-6016 ext 8

TO PAY IN PERSON

Ashford Community Center 9377 Route 240 West Valley Jan Tu/Th 8-5 W 5-7 Sat 9-11

Feb Tu 8-2 Th 12-5 Mar Tu 8-2 Th 12-5

Roth Richard F 10887 Rte 240 West Valley, NY 14171

SWIS S/B/L ADDRESS & LEGAL DESCRIPTION & CK DIGIT

11.003-1-21.2 042200

Address: 10887 Nys Rte 240

Town of: Ashford

Griffith Institute School:

NYS Tax & Finance School District Code:

280 - Res Multiple Roll Sect. 1

Parcel Acreage: Account No.

Bank Code

CNTY 19,991,024 **Estimated State Aid:**

96,100

62.00

155,000

TOWN 144,476

PROPERTY TAXPAYER'S BILL OF RIGHTS

The Total Assessed Value of this property is:

The Uniform Percentage of Value used to establish assessments in your municipality was:

The assessor estimates the Full Market Value of this property as of July 1, 2012 was:

If you feel your assessment is too high, you have the right to seek a reduction in the future. For further information,

please talk to your assessor or go to www.cattco.org/real_property. Please note that the period for filing complaints on the above assessment has passed.

Value Tax Purpose Full Value Estimate Value Exemption Exemption Tax Purpose Full Value Estimate

PROPERTY TAXE Taxing Purpose	<u>S</u>	Total Tax Levy	% Change From <u>Prior Year</u>	Taxable Assessed Value or Units	Rates per \$1000 or per Unit	Tax Amount
County Tax - 2014		1,022,579	5.0	96,100.00	13.406789	1,288.39
Medicaid		600,078	-2.0	96,100.00	7.867488	756.07
Town Tax - 2014		414,872	36.5	96,100.00	5.419489	520.81
West Valley Fire	TOTAL	167,093	0.0	96,100.00	2.094571	201.29
If 65 or over, and this	s is your prima	ry residence, you may be				

eligible for a Sr. Citizen exemption. You must apply by 3/1. For more information, call your assessor at 716/942-6016 Town Clerk/Tax Collector Office has been moved to the Front of the building. Please use front door.

Property description(s): 58 06 06

Penalty/Interest	<u>Amount</u>	Total Due
0.00	2,766.56	2,766.56
27.67	2,766.56	2,794.23
55.33	2,766.56	2,821.89
	0.00 27.67	0.00 2,766.56 27.67 2,766.56

TOTAL TAXES DUE

\$2,766.56

Apply For Third Party Notification By: 11/30/2014

CHECK BOX [] AND RETURN ENTIRE BILL FOR RECEIPT

2014 TOWN & COUNTY TAXES RECEIVER'S STUB

Pay By: 01/31/2014 0.00 2,766.56 02/28/2014 27.67 2,766.56 03/31/2014 2,766.56 55.33

2,766.56 2,794.23 2,821.89

Bill No. 001074 042200 11.003-1-21.2

Bank Code

TOTAL TAXES DUE

\$2,766.56

Roth Richard F 10887 Rte 240 West Valley, NY 14171

Town of:

School:

Property Address:

Ashford

Griffith Institute

10887 Nys Rte 240



* For Fiscal Year 01/01/2014 to 12/31/2014

* Warrant Date 12/11/2013

Bill No. Sequence No.

001075

Page No.

926 1 of 1

MAKE CHECKS PAYABLE TO:

Patricia R Dashnaw, Tax Coll PO Box 306

West Valley, NY 14171

716-942-6016 ext 8

TO PAY IN PERSON

Ashford Community Center 9377 Route 240 West Valley Jan Tu/Th 8-5 W 5-7 Sat 9-11

Feb Tu 8-2 Th 12-5 Mar Tu 8-2 Th 12-5

Rowe Dennis A Rowe Roseann H 5145 Gooseneck Rd Delevan, NY 14042

SWIS S/B/L ADDRESS & LEGAL DESCRIPTION & CK DIGIT

20.002-2-1.2 042200

Address: 5145 Gooseneck Rd

Town of: Ashford

West Valley Central School:

NYS Tax & Finance School District Code:

74,100

62.00

119,516

240 - Rural res Roll Sect. 1

31.00

Parcel Acreage: Account No. 1325

Bank Code

Estimated State Aid:

CNTY 19,991,024

TOWN 144,476

PROPERTY TAXPAYER'S BILL OF RIGHTS

The Total Assessed Value of this property is:

The Uniform Percentage of Value used to establish assessments in your municipality was:

The assessor estimates the Full Market Value of this property as of July 1, 2012 was:

If you feel your assessment is too high, you have the right to seek a reduction in the future. For further information, please talk to your assessor or go to www.cattco.org/real_property. Please note that the period for filing complaints

on the above assessment has passed.

Value Tax Purpose Full Value Estimate Value Exemption Exemption Tax Purpose Full Value Estimate

PROPERTY TAXES <u>Taxing Purpose</u>	Total Tax Levy	% Change From <u>Prior Year</u>	Taxable Assessed Value or Units	Rates per \$1000 or per Unit	Tax Amount
County Tax - 2014	1,022,579	5.0	74,100.00	13.406789	993.44
Medicaid	600,078	-2.0	74,100.00	7.867488	582.98
Town Tax - 2014	414,872	36.5	74,100.00	5.419489	401.58
West Valley Fire TOTAL	167,093	0.0	74,100.00	2.094571	155.21
If 65 or over, and this is your prim	ary residence, you may be				
eligible for a Sr. Citizen exemption	1. You must apply by 3/1.				

For more information, call your assessor at 716/942-6016 Town Clerk/Tax Collector Office has been moved to the Front of the building. Please use front door.

Property description(s): 36 06 06

	<u> 10tai Due</u>	Amount	renaity/interest	PENALTY SCHEDULE
TO	2,133.21	2,133.21	0.00	Due By: 01/31/2014
	2,154.54	2,133.21	21.33	02/28/2014
	2,175.87	2,133.21	42.66	03/31/2014
	2,154.54	2,133.21	21.33	02/28/2014

TAL TAXES DUE

\$2,133.21

Apply For Third Party Notification By: 11/30/2014

5145 Gooseneck Rd

CHECK BOX [] AND RETURN ENTIRE BILL FOR RECEIPT

2014 TOWN & COUNTY TAXES RECEIVER'S STUB Town of: Ashford School: West Valley Central

Pay By: 01/31/2014 0.00 2.133.21 2.133.21 02/28/2014 21.33 2,133.21 2,154.54 03/31/2014 2,175.87 42.66 2,133.21

TOTAL TAXES DUE

042200 20.002-2-1.2

Bill No.

Bank Code

\$2,133.21

001075

Rowe Dennis A Rowe Roseann H 5145 Gooseneck Rd Delevan, NY 14042

Property Address:



* For Fiscal Year 01/01/2014 to 12/31/2014

* Warrant Date 12/11/2013

Bill No. Sequence No.

001077 927

Page No. 1 of 1

MAKE CHECKS PAYABLE TO:

Patricia R Dashnaw, Tax Coll PO Box 306

West Valley, NY 14171

716-942-6016 ext 8

TO PAY IN PERSON

Ashford Community Center 9377 Route 240 West Valley Jan Tu/Th 8-5 W 5-7 Sat 9-11 Feb Tu 8-2 Th 12-5

Mar Tu 8-2 Th 12-5

Rucinski Margaret J 9905 Rock Springs Rd West Valley, NY 14171

SWIS S/B/L ADDRESS & LEGAL DESCRIPTION & CK DIGIT

19.004-2-2.2 042200

Address: 9905 Rock Springs Rd

Town of: Ashford

School: West Valley Central

NYS Tax & Finance School District Code:

15.500

62.00

25,000

270 - Mfg housing Roll Sect. 1

Parcel Acreage: 25.15

Account No.

Bank Code

CNTY 19,991,024 **Estimated State Aid:**

TOWN 144,476

PROPERTY TAXPAYER'S BILL OF RIGHTS

The Total Assessed Value of this property is:

The Uniform Percentage of Value used to establish assessments in your municipality was:

The assessor estimates the Full Market Value of this property as of July 1, 2012 was:

If you feel your assessment is too high, you have the right to seek a reduction in the future. For further information, please talk to your assessor or go to www.cattco.org/real_property. Please note that the period for filing complaints

on the above assessment has passed.

Value Tax Purpose Full Value Estimate Value Exemption Exemption Tax Purpose Full Value Estimate

PROPERTY TAXES Taxing Purpose	Total Tax Levy	% Change From <u>Prior Year</u>	Taxable Assessed Value or Units	Rates per \$1000 or per Unit	Tax Amount
County Tax - 2014	1,022,579	5.0	15,500.00	13.406789	207.81
Medicaid	600,078	-2.0	15,500.00	7.867488	121.95
Town Tax - 2014	414,872	36.5	15,500.00	5.419489	84.00
West Valley Fire TOT	AL 167,093	0.0	15,500.00	2.094571	32.47
If 65 or over, and this is you	r primary residence, you may be				
eligible for a Sr. Citizen exer	mption. You must apply by 3/1.				

For more information, call your assessor at 716/942-6016 Town Clerk/Tax Collector Office has been moved to the Front of the building. Please use front door.

Property description(s): 48 05 06

PENALTY SCHEDULE	Penalty/Interest	Amount	Total Due	TOTAL TAVECDUE
Due By: 01/31/2014	0.00	446.23	446.23	TOTAL TAXES DUE
02/28/2014	4.46	446.23	450.69	
03/31/2014	8.92	446.23	455.15	

\$446.23

Apply For Third Party Notification By: 11/30/2014

West Valley Central

9905 Rock Springs Rd

CHECK BOX [] AND RETURN ENTIRE BILL FOR RECEIPT

2014 TOWN & COUNTY TAXES RECEIVER'S STUB Ashford Town of:

Pay By: 01/31/2014 0.00 446.23 446.23 02/28/2014 4.46 446.23 450.69 03/31/2014 8.92 446.23 455.15

TOTAL TAXES DUE

042200 19.004-2-2.2

Bill No.

Bank Code

\$446.23

001077

Rucinski Margaret J 9905 Rock Springs Rd West Valley, NY 14171

School:

Property Address:



* For Fiscal Year 01/01/2014 to 12/31/2014

* Warrant Date 12/11/2013

Bill No. Sequence No.

14.45

001078 928

Page No.

1 of 1

MAKE CHECKS PAYABLE TO:

Patricia R Dashnaw, Tax Coll PO Box 306

West Valley, NY 14171

716-942-6016 ext 8

TO PAY IN PERSON

Ashford Community Center 9377 Route 240 West Valley Jan Tu/Th 8-5 W 5-7 Sat 9-11 Feb Tu 8-2 Th 12-5

Mar Tu 8-2 Th 12-5

Rucinski Margaret J Van Buskirk Scott 9905 Rock Springs Rd West Valley, NY 14171

SWIS S/B/L ADDRESS & LEGAL DESCRIPTION & CK DIGIT

19.004-2-2.3 042200

Address: 9905 Rock Springs Rd

Town of: Ashford

School: West Valley Central

NYS Tax & Finance School District Code:

240 - Rural res Roll Sect. 1

Parcel Acreage:

Account No. 1183

Bank Code

CNTY 19,991,024 **Estimated State Aid:**

96,900

62.00

156,290

TOWN 144,476

PROPERTY TAXPAYER'S BILL OF RIGHTS

The Total Assessed Value of this property is:

The Uniform Percentage of Value used to establish assessments in your municipality was:

The assessor estimates the Full Market Value of this property as of July 1, 2012 was:

If you feel your assessment is too high, you have the right to seek a reduction in the future. For further information, please talk to your assessor or go to www.cattco.org/real_property. Please note that the period for filing complaints

on the above assessment has passed.

Value Tax Purpose Full Value Estimate Value Exemption Exemption Tax Purpose Full Value Estimate

PROPERTY TAXES		% Change From	Taxable Assessed Value or Units	Rates per \$1000		
Taxing Purpose		Total Tax Levy	Prior Year		or per Unit	Tax Amount
County Tax - 2014		1,022,579	5.0	96,900.00	13.406789	1,299.12
Medicaid		600,078	-2.0	96,900.00	7.867488	762.36
Town Tax - 2014		414,872	36.5	96,900.00	5.419489	525.15
West Valley Fire	TOTAL	167,093	0.0	96,900.00	2.094571	202.96
If 65 or over, and this is your primary residence, you may be						

eligible for a Sr. Citizen exemption. You must apply by 3/1. For more information, call your assessor at 716/942-6016 Town Clerk/Tax Collector Office has been moved to the Front of the building. Please use front door.

Property description(s): 48 05 06

<u> </u>	<u>int</u> <u>1 otai Du</u>	<u> </u>
0.00 2,7	89.59 2,789.5	59
27.90 2,7	2,817.4	49
55.79 2,7	2,845.3	38
	0.00 2,7 27.90 2,7	0.00 2,789.59 2,789. 27.90 2,789.59 2,817.

TOTAL TAXES DUE

\$2,789.59

Apply For Third Party Notification By: 11/30/2014

CHECK BOX [] AND RETURN ENTIRE BILL FOR RECEIPT

2014 TOWN & COUNTY TAXES RECEIVER'S STUB

Pay By: 01/31/2014 0.00 2,789.59 2,789.59 02/28/2014 27.90 2,789.59 2,817.49 03/31/2014 55.79 2,789.59 2,845.38

Bank Code

Bill No.

TOTAL TAXES DUE \$2,789.59

042200 19.004-2-2.3

001078

Rucinski Margaret J Van Buskirk Scott 9905 Rock Springs Rd West Valley, NY 14171

Town of:

School:

Property Address:

Ashford

West Valley Central

9905 Rock Springs Rd



* For Fiscal Year 01/01/2014 to 12/31/2014

* Warrant Date 12/11/2013

Bill No. Sequence No.

18.41

001079

Roll Sect. 1

Page No.

929 1 of 1

MAKE CHECKS PAYABLE TO:

Patricia R Dashnaw, Tax Coll PO Box 306

West Valley, NY 14171

716-942-6016 ext 8

Ashford Community Center 9377 Route 240 West Valley Jan Tu/Th 8-5 W 5-7 Sat 9-11 Feb Tu 8-2 Th 12-5

TO PAY IN PERSON

Mar Tu 8-2 Th 12-5

Ruminski Geraldine (L/U) Ruminski Gary N Linforth Lisa Ann 5945 Schumacher Rd West Valley, NY 14171

SWIS S/B/L ADDRESS & LEGAL DESCRIPTION & CK DIGIT

29.003-1-20 042200

Address: 5945 Schumacher Rd

Town of: Ashford

West Valley Central School:

NYS Tax & Finance School District Code:

28,700

62.00

46,290

270 - Mfg housing

Parcel Acreage: Account No.

Bank Code

Estimated State Aid:

CNTY 19,991,024

TOWN 144,476

PROPERTY TAXPAYER'S BILL OF RIGHTS

The Total Assessed Value of this property is:

The Uniform Percentage of Value used to establish assessments in your municipality was:

The assessor estimates the Full Market Value of this property as of July 1, 2012 was:

If you feel your assessment is too high, you have the right to seek a reduction in the future. For further information, please talk to your assessor or go to www.cattco.org/real_property. Please note that the period for filing complaints

on the above assessment has passed.

For more information, call your assessor at 716/942-6016 Town Clerk/Tax Collector Office has been moved to the

Value Tax Purpose Full Value Estimate Value Exemption Exemption Tax Purpose Full Value Estimate 7,175 COUNTY/TOWN Cvet C/t 11,573

PROPERTY TAXES		% Change From	Taxable Assessed Value or Units	Rates per \$1000		
Taxing Purpose	Total Tax Levy	Prior Year	Tunusci i zisesseu Vuitue or einius	or per Unit	Tax Amount	
County Tax - 2014	1,022,579	5.0	21,525.00	13.406789	288.58	
Medicaid	600,078	-2.0	21,525.00	7.867488	169.35	
Town Tax - 2014	414,872	36.5	21,525.00	5.419489	116.65	
West Valley Fire TOTAL	167,093	0.0	28,700.00	2.094571	60.11	
If 65 or over, and this is your primary residence, you may be						
eligible for a Sr. Citizen exemption. You must apply by 3/1.						

Property description(s): 28 05 06

Front of the building. Please use front door.

Penaity/Interest	<u>Amount</u>	<u> 1 otai Due</u>
0.00	634.69	634.69
6.35	634.69	641.04
12.69	634.69	647.38
	0.00 6.35	6.35 634.69

TOTAL TAXES DUE

\$634.69

Apply For Third Party Notification By: 11/30/2014

CHECK BOX [] AND RETURN ENTIRE BILL FOR RECEIPT

Bill No. 001079 2014 TOWN & COUNTY TAXES 042200 RECEIVER'S STUB 29.003-1-20 Ashford Town of: Pay By: 01/31/2014 **Bank Code** 0.00 634.69 634.69 School: West Valley Central 02/28/2014 6.35 634.69 641.04 Property Address: 5945 Schumacher Rd TOTAL TAXES DUE 647.38 03/31/2014 634.69 12.69 \$634.69

Ruminski Geraldine (L/U) Ruminski Gary N Linforth Lisa Ann 5945 Schumacher Rd West Valley, NY 14171



* For Fiscal Year 01/01/2014 to 12/31/2014

MAKE CHECKS PAYABLE TO:

Patricia R Dashnaw, Tax Coll

West Valley, NY 14171

716-942-6016 ext 8

PO Box 306

* Warrant Date 12/11/2013

Bill No. Sequence No.

001080

Page No.

930 1 of 1

SWIS S/B/L ADDRESS & LEGAL DESCRIPTION & CK DIGIT

TO PAY IN PERSON Ashford Community Center

9377 Route 240 West Valley Jan Tu/Th 8-5 W 5-7 Sat 9-11

Feb Tu 8-2 Th 12-5 Mar Tu 8-2 Th 12-5

Rvbak Charles 74 Dolphran Rd Tonawanda, NY 14150

10.004-1-29.12 042200 Address: Schwartz Rd

Town of: Ashford Griffith Institute School:

NYS Tax & Finance School District Code:

15.900

62.00

25,645

322 - Rural vac>10 Roll Sect. 1

Parcel Acreage:

15.15

Account No. 1176

Bank Code

Estimated State Aid:

CNTY 19,991,024

TOWN 144,476

PROPERTY TAXPAYER'S BILL OF RIGHTS

The Total Assessed Value of this property is:

The Uniform Percentage of Value used to establish assessments in your municipality was: The assessor estimates the Full Market Value of this property as of July 1, 2012 was:

If you feel your assessment is too high, you have the right to seek a reduction in the future. For further information, please talk to your assessor or go to www.cattco.org/real_property. Please note that the period for filing complaints

on the above assessment has passed.

Value Tax Purpose Full Value Estimate Value Exemption Exemption Tax Purpose Full Value Estimate

PROPERTY TAXES		% Change From	Taxable Assessed Value or Units	Rates per \$1000	
Taxing Purpose	Total Tax Levy	Prior Year		or per Unit	Tax Amount
County Tax - 2014	1,022,579	5.0	15,900.00	13.406789	213.17
Medicaid	600,078	-2.0	15,900.00	7.867488	125.09
Town Tax - 2014	414,872	36.5	15,900.00	5.419489	86.17
West Valley Fire TOTAL	167,093	0.0	15,900.00	2.094571	33.30
If 65 or over, and this is your prima	ry residence, you may be				
eligible for a Sr. Citizen exemption	You must apply by 3/1				

For more information, call your assessor at 716/942-6016 Town Clerk/Tax Collector Office has been moved to the Front of the building. Please use front door.

Property description(s): 74 06 06

PENALTY SCHEDULE	Penalty/Interest	<u>Amount</u>	Total Due	TOTAL TAVECDIE
Due By: 01/31/2014	0.00	457.73	457.73	TOTAL TAXES DUE
02/28/2014	4.58	457.73	462.31	
03/31/2014	9.15	457.73	466.88	

\$457.73

Apply For Third Party Notification By: 11/30/2014

CHECK BOX [] AND RETURN ENTIRE BILL FOR RECEIPT

Bill No. 2014 TOWN & COUNTY TAXES 001080 042200 10.004-1-29.12 RECEIVER'S STUB Ashford Town of: Pay By: 01/31/2014 **Bank Code** 0.00 457.73 457.73 School: Griffith Institute 02/28/2014 4.58 457.73 462.31 Property Address: TOTAL TAXES DUE Schwartz Rd 03/31/2014 9.15 457.73 466.88 \$457.73

Rybak Charles 74 Dolphran Rd Tonawanda, NY 14150



* For Fiscal Year 01/01/2014 to 12/31/2014

* Warrant Date 12/11/2013

Bill No. Sequence No.

3.28

001081

931

Page No. 1 of 1 SWIS S/B/L ADDRESS & LEGAL DESCRIPTION & CK DIGIT

MAKE CHECKS PAYABLE TO:

Patricia R Dashnaw, Tax Coll

West Valley, NY 14171

716-942-6016 ext 8

PO Box 306

TO PAY IN PERSON

Ashford Community Center

9377 Route 240 West Valley Jan Tu/Th 8-5 W 5-7 Sat 9-11

Feb Tu 8-2 Th 12-5 Mar Tu 8-2 Th 12-5

042200

Address:

Town of:

Ashford West Valley Central School:

19.002-1-9

NYS Tax & Finance School District Code:

6747 Cross Rd

210 - 1 Family Res Roll Sect. 1

58,800

Parcel Acreage:

Account No.

Estimated State Aid:

Bank Code

CNTY 19,991,024

TOWN 144,476

PROPERTY TAXPAYER'S BILL OF RIGHTS

Sabad Erich

6747 Cross Rd Springville, NY 14141

The Total Assessed Value of this property is:

For more information, call your assessor at 716/942-6016 Town Clerk/Tax Collector Office has been moved to the

The Uniform Percentage of Value used to establish assessments in your municipality was:

62.00 The assessor estimates the Full Market Value of this property as of July 1, 2012 was: 94.839

If you feel your assessment is too high, you have the right to seek a reduction in the future. For further information, please talk to your assessor or go to www.cattco.org/real_property. Please note that the period for filing complaints on the above assessment has passed.

Value Tax Purpose Full Value Estimate Value Exemption Exemption Tax Purpose Full Value Estimate

PROPERTY TAXES Taxing Purpose	Total Tax Levy	% Change From <u>Prior Year</u>	Taxable Assessed Value or Units	Rates per \$1000 or per Unit	Tax Amount
County Tax - 2014	1,022,579	5.0	58,800.00	13.406789	788.32
Medicaid	600,078	-2.0	58,800.00	7.867488	462.61
Town Tax - 2014	414,872	36.5	58,800.00	5.419489	318.67
West Valley Fire TOTAL	167,093	0.0	58,800.00	2.094571	123.16
If 65 or over, and this is your primar	y residence, you may be				
eligible for a Sr. Citizen exemption.	You must apply by 3/1.				

Property description(s): 72 06 06

Front of the building. Please use front door.

PENALTY SCHEDULE	Penalty/Interest	Amount	Total Due	TOTAL TAVECDIE
Due By: 01/31/2014	0.00	1,692.76	1,692.76	TOTAL TAXES DUE
02/28/2014	16.93	1,692.76	1,709.69	
03/31/2014	33.86	1,692.76	1,726.62	

\$1,692.76

Apply For Third Party Notification By: 11/30/2014

CHECK BOX [] AND RETURN ENTIRE BILL FOR RECEIPT

Bill No. 001081 2014 TOWN & COUNTY TAXES 042200 RECEIVER'S STUB 19.002-1-9 Ashford Town of: Pay By: 01/31/2014 **Bank Code** 0.00 1.692.76 1,692,76 School: West Valley Central 02/28/2014 16.93 1,692.76 1,709.69 Property Address: 6747 Cross Rd TOTAL TAXES DUE 03/31/2014 1,692.76 1,726.62 33.86 \$1,692.76

Sabad Erich 6747 Cross Rd Springville, NY 14141



* For Fiscal Year 01/01/2014 to 12/31/2014

* Warrant Date 12/11/2013

Bill No. Sequence No.

Page No.

001082 932 1 of 1

MAKE CHECKS PAYABLE TO:

Patricia R Dashnaw, Tax Coll PO Box 306

West Valley, NY 14171

716-942-6016 ext 8

TO PAY IN PERSON

Ashford Community Center 9377 Route 240 West Valley Jan Tu/Th 8-5 W 5-7 Sat 9-11

Feb Tu 8-2 Th 12-5 Mar Tu 8-2 Th 12-5

Sabad Erich 6747 Cross Rd Springville, NY 14141

SWIS S/B/L ADDRESS & LEGAL DESCRIPTION & CK DIGIT

19.002-1-10 042200 Address: Cross Rd Town of: Ashford Griffith Institute School:

NYS Tax & Finance School District Code:

4,100

62.00

6.613

314 - Rural vac<10 Roll Sect. 1 4.70

Parcel Acreage: Account No.

Bank Code

Estimated State Aid:

CNTY 19,991,024

TOWN 144,476

PROPERTY TAXPAYER'S BILL OF RIGHTS

The Total Assessed Value of this property is:

The Uniform Percentage of Value used to establish assessments in your municipality was: The assessor estimates the Full Market Value of this property as of July 1, 2012 was:

If you feel your assessment is too high, you have the right to seek a reduction in the future. For further information, please talk to your assessor or go to www.cattco.org/real_property. Please note that the period for filing complaints on the above assessment has passed.

Value Tax Purpose Full Value Estimate Value Exemption Exemption Tax Purpose Full Value Estimate

PROPERTY TAXES Taxing Purpose	<u>s</u>	Total Tax Levy	% Change From <u>Prior Year</u>	Taxable Assessed Value or Units	Rates per \$1000 or per Unit	Tax Amount
County Tax - 2014		1,022,579	5.0	4,100.00	13.406789	54.97
Medicaid		600,078	-2.0	4,100.00	7.867488	32.26
Town Tax - 2014		414,872	36.5	4,100.00	5.419489	22.22
West Valley Fire	TOTAL	167,093	0.0	4,100.00	2.094571	8.59
If 65 or over, and this is your primary residence, you may be						
eligible for a Sr. Citizen exemption. You must apply by 3/1.						
For more information	, call your ass	sessor at 716/942-6016				

Property description(s): 72 -06 -06

Front of the building. Please use front door.

Town Clerk/Tax Collector Office has been moved to the

enaity/interest	Amount	1 otal Due
0.00	118.04	118.04
1.18	118.04	119.22
2.36	118.04	120.40
	0.00 1.18	1.18 118.04

TOTAL TAXES DUE

\$118.04

Apply For Third Party Notification By: 11/30/2014

CHECK BOX [] AND RETURN ENTIRE BILL FOR RECEIPT

Bill No. 001082 2014 TOWN & COUNTY TAXES 042200 19.002-1-10 RECEIVER'S STUB Ashford Town of: Pay By: 01/31/2014 **Bank Code** 0.00 118.04 118.04 Griffith Institute School: 02/28/2014 1.18 118.04 119.22 Property Address: TOTAL TAXES DUE Cross Rd 03/31/2014 118.04 120.40 2.36 \$118.04

Sabad Erich 6747 Cross Rd Springville, NY 14141



* For Fiscal Year 01/01/2014 to 12/31/2014

* Warrant Date 12/11/2013

Bill No. Sequence No.

001083 933 1 of 1

Page No.

MAKE CHECKS PAYABLE TO:

Patricia R Dashnaw, Tax Coll PO Box 306

West Valley, NY 14171

716-942-6016 ext 8

TO PAY IN PERSON

Ashford Community Center 9377 Route 240 West Valley Jan Tu/Th 8-5 W 5-7 Sat 9-11 Feb Tu 8-2 Th 12-5 Mar Tu 8-2 Th 12-5

Sabad Erich 6747 Cross Rd Springville, NY 14141

SWIS S/B/L ADDRESS & LEGAL DESCRIPTION & CK DIGIT

042200 19.002-1-13.1 Address: Cross Rd **Town of:** Ashford

School: Griffith Institute

NYS Tax & Finance School District Code:

314 - Rural vac<10 **Roll Sect.** 1 **Parcel Acreage:** 9.60

9,500

62.00

Account No. 0647

Bank Code

Estimated State Aid:

CNTY 19,991,024

TOWN 144,476

PROPERTY TAXPAYER'S BILL OF RIGHTS

The Total Assessed Value of this property is:

The **Uniform Percentage of Value** used to establish assessments in your municipality was: The assessor estimates the **Full Market Value** of this property **as of July 1, 2012 was:**

The assessor estimates the **Full Market Value** of this property **as of July 1, 2012 was:** 15,323

If you feel your assessment is too high, you have the right to seek a reduction in the future. For further information, please talk to your assessor or go to www.cattco.org/real_property. Please note that the period for filing complaints

on the above assessment has passed.

Town Clerk/Tax Collector Office has been moved to the

<u>Exemption</u> <u>Value Tax Purpose</u> <u>Full Value Estimate</u> <u>Exemption</u> <u>Value Tax Purpose</u> <u>Full Value Estimate</u>

PROPERTY TAXES		% Change From	Taxable Assessed Value or Units	Rates per \$1000	
Taxing Purpose	Total Tax Levy	<u>Prior Year</u>		or per Unit	Tax Amount
County Tax - 2014	1,022,579	5.0	9,500.00	13.406789	127.36
Medicaid	600,078	-2.0	9,500.00	7.867488	74.74
Town Tax - 2014	414,872	36.5	9,500.00	5.419489	51.49
West Valley Fire TO	TAL 167,093	0.0	9,500.00	2.094571	19.90
If 65 or over, and this is your primary residence, you may be					
eligible for a Sr. Citizen ex	temption. You must apply by	3/1.			
For more information, call	your assessor at 716/942-6016	j.			

Property description(s): 72/73 06 07

Front of the building. Please use front door.

PENALTY SCHEDULE	Penalty/Interest	Amount	Total Due	TOTAL TAYED DIE
Due By: 01/31/2014	0.00	273.49	273.49	TOTAL TAXES DUE
02/28/2014	2.73	273.49	276.22	
03/31/2014	5.47	273.49	278.96	

\$273.49

Apply For Third Party Notification By: 11/30/2014

Taxes paid by _____CA CH

CHECK BOX [] AND RETURN ENTIRE BILL FOR RECEIPT

Bill No. 001083 2014 TOWN & COUNTY TAXES 042200 19.002-1-13.1 RECEIVER'S STUB Ashford Town of: Pay By: 01/31/2014 **Bank Code** 0.00 273.49 273.49 Griffith Institute School: 02/28/2014 2.73 273.49 276.22 Property Address: TOTAL TAXES DUE Cross Rd 5.47 03/31/2014 273.49 278.96 \$273.49

Sabad Erich 6747 Cross Rd Springville, NY 14141



* For Fiscal Year 01/01/2014 to 12/31/2014

* Warrant Date 12/11/2013

Bill No. Sequence No. Page No.

001084

934 1 of 1

MAKE CHECKS PAYABLE TO:

Patricia R Dashnaw, Tax Coll PO Box 306

West Valley, NY 14171

716-942-6016 ext 8

TO PAY IN PERSON

Ashford Community Center 9377 Route 240 West Valley Jan Tu/Th 8-5 W 5-7 Sat 9-11 Feb Tu 8-2 Th 12-5

Mar Tu 8-2 Th 12-5

Sager Merritt Sager Marilyn 5655 Cole Řd

West Valley, NY 14171

SWIS S/B/L ADDRESS & LEGAL DESCRIPTION & CK DIGIT

11.003-1-19.10 042200 Address: 5655 Cole Rd Town of: Ashford

Griffith Institute School:

NYS Tax & Finance School District Code:

210 - 1 Family Res Roll Sect. 1 2.70

Parcel Acreage: Account No.

Bank Code

CNTY 19,991,024 **Estimated State Aid:**

55,200

62.00

89,032

TOWN 144,476

PROPERTY TAXPAYER'S BILL OF RIGHTS

The Total Assessed Value of this property is:

The Uniform Percentage of Value used to establish assessments in your municipality was: The assessor estimates the Full Market Value of this property as of July 1, 2012 was:

If you feel your assessment is too high, you have the right to seek a reduction in the future. For further information, please talk to your assessor or go to www.cattco.org/real_property. Please note that the period for filing complaints on the above assessment has passed.

For more information, call your assessor at 716/942-6016 Town Clerk/Tax Collector Office has been moved to the

Front of the building. Please use front door.

Full Value Estimate Value Exemption Value Tax Purpose Exemption Tax Purpose Full Value Estimate Cvet C/t 12,400 COUNTY/TOWN 20,000

PROPERTY TAXES <u>Taxing Purpose</u>	Total Tax Levy	% Change From <u>Prior Year</u>	Taxable Assessed Value or Units	Rates per \$1000 or per Unit	Tax Amount		
County Tax - 2014	1,022,579	5.0	42,800.00	13.406789	573.81		
Medicaid	600,078	-2.0	42,800.00	7.867488	336.73		
Town Tax - 2014	414,872	36.5	42,800.00	5.419489	231.95		
West Valley Fire TOTAL	167,093	0.0	55,200.00	2.094571	115.62		
If 65 or over, and this is your primary residence, you may be							
eligible for a Sr. Citizen exemption. You must apply by 3/1.							

PENALTY SCHEDULE	Penalty/Interest	Amount	Total Due	TOTAL TAXES DUE	\$1,258.11
Due By: 01/31/2014	0.00	1,258.11	1,258.11	IOIAL TAXES DUE	\$1,450.11
02/28/2014	12.58	1,258.11	1,270.69		
03/31/2014	25.16	1 258 11	1 283 27		

Apply For Third Party Notification By: 11/30/2014

CHECK BOX [] AND RETURN ENTIRE BILL FOR RECEIPT

Bill No. 001084 2014 TOWN & COUNTY TAXES 042200 11.003-1-19.10 RECEIVER'S STUB Ashford Town of: Pay By: 01/31/2014 **Bank Code** 0.00 1.258.11 1.258.11 School: Griffith Institute 02/28/2014 12.58 1,258.11 1,270.69 Property Address: 5655 Cole Rd TOTAL TAXES DUE 03/31/2014 25.16 1,258.11 1,283.27 \$1,258.11

Sager Merritt Sager Marilyn 5655 Cole Rd West Valley, NY 14171



* For Fiscal Year 01/01/2014 to 12/31/2014

* Warrant Date 12/11/2013

Bill No. Sequence No.

2.50

001085 935

Page No.

1 of 1

MAKE CHECKS PAYABLE TO:

Patricia R Dashnaw, Tax Coll PO Box 306

West Valley, NY 14171

716-942-6016 ext 8

TO PAY IN PERSON

Ashford Community Center 9377 Route 240 West Valley Jan Tu/Th 8-5 W 5-7 Sat 9-11

Feb Tu 8-2 Th 12-5 Mar Tu 8-2 Th 12-5

Salem Carter G 10138 Rte 240 West Valley, NY 14171

SWIS S/B/L ADDRESS & LEGAL DESCRIPTION & CK DIGIT

20.001-1-25 042200

Address: 10138 Nys Rte 240

Town of: Ashford

School: West Valley Central

NYS Tax & Finance School District Code:

210 - 1 Family Res Roll Sect. 1

Parcel Acreage:

Account No.

Bank Code

CNTY 19,991,024 **Estimated State Aid:** 97,600

62.00

157,419

TOWN 144,476

PROPERTY TAXPAYER'S BILL OF RIGHTS

The Total Assessed Value of this property is:

The Uniform Percentage of Value used to establish assessments in your municipality was:

The assessor estimates the Full Market Value of this property as of July 1, 2012 was:

If you feel your assessment is too high, you have the right to seek a reduction in the future. For further information, please talk to your assessor or go to www.cattco.org/real_property. Please note that the period for filing complaints on the above assessment has passed.

Value Tax Purpose Full Value Estimate Value Exemption Exemption Tax Purpose Full Value Estimate

PROPERTY TAXES		% Change From	Taxable Assessed Value or Units	Rates per \$1000	
Taxing Purpose	Total Tax Levy	Prior Year		or per Unit	Tax Amount
County Tax - 2014	1,022,579	5.0	97,600.00	13.406789	1,308.50
Medicaid	600,078	-2.0	97,600.00	7.867488	767.87
Town Tax - 2014	414,872	36.5	97,600.00	5.419489	528.94
West Valley Fire TOTAL	167,093	0.0	97,600.00	2.094571	204.43
If 65 or over, and this is your primar	y residence, you may be				
11 11 1 0 0 01 1	** 1 1 0/4				

eligible for a Sr. Citizen exemption. You must apply by 3/1. For more information, call your assessor at 716/942-6016 Town Clerk/Tax Collector Office has been moved to the Front of the building. Please use front door.

Property description(s): 49 06 06

PENALTY SCHEDULE	Penalty/Interest	Amount	Total Due
Due By: 01/31/2014	0.00	2,809.74	2,809.74
02/28/2014	28.10	2,809.74	2,837.84
03/31/2014	56.19	2,809.74	2,865.93

TOTAL TAXES DUE

\$2,809.74

Apply For Third Party Notification By: 11/30/2014

CHECK BOX [] AND RETURN ENTIRE BILL FOR RECEIPT

2014 TOWN & COUNTY TAXES RECEIVER'S STUB

02/28/2014

03/31/2014

Pay By: 01/31/2014 0.00

28.10

56.19

2,809,74 2,809.74 2,809.74 2,809,74 2,837.84

2,865.93

Bill No. 001085 042200 20.001-1-25

Bank Code

TOTAL TAXES DUE

\$2,809.74

Salem Carter G 10138 Rte 240 West Valley, NY 14171

Town of:

School:

Property Address:

Ashford

West Valley Central

10138 Nys Rte 240



* For Fiscal Year 01/01/2014 to 12/31/2014

* Warrant Date 12/11/2013

Bill No. Sequence No.

001087

Page No.

936 1 of 1

MAKE CHECKS PAYABLE TO:

Patricia R Dashnaw, Tax Coll

PO Box 306 West Valley, NY 14171

716-942-6016 ext 8

TO PAY IN PERSON

Ashford Community Center 9377 Route 240 West Valley Jan Tu/Th 8-5 W 5-7 Sat 9-11

Feb Tu 8-2 Th 12-5 Mar Tu 8-2 Th 12-5

Samborski Dawn Marie 9487 NYS Rte 240 West Valley, NY 14171 SWIS S/B/L ADDRESS & LEGAL DESCRIPTION & CK DIGIT

29.007-3-1 042200

Address: 9487 Nys Rte 240

Town of: Ashford

School: West Valley Central

NYS Tax & Finance School District Code:

62,400

62.00

100.645

210 - 1 Family Res Roll Sect. 1

Parcel Dimensions: Account No.

132.00 X 305.00

Bank Code

Estimated State Aid:

CNTY 19,991,024

TOWN 144,476

PROPERTY TAXPAYER'S BILL OF RIGHTS

The Total Assessed Value of this property is:

The Uniform Percentage of Value used to establish assessments in your municipality was:

The assessor estimates the Full Market Value of this property as of July 1, 2012 was:

If you feel your assessment is too high, you have the right to seek a reduction in the future. For further information, please talk to your assessor or go to www.cattco.org/real_property. Please note that the period for filing complaints on the above assessment has passed.

Value Tax Purpose Full Value Estimate Value Exemption Exemption Tax Purpose Full Value Estimate

PROPERTY TAXES <u>Taxing Purpose</u>	Total Tax Levy	% Change From <u>Prior Year</u>	Taxable Assessed Value or Units	Rates per \$1000 or per Unit	Tax Amount
County Tax - 2014	1,022,579	5.0	62,400.00	13.406789	836.58
Medicaid	600,078	-2.0	62,400.00	7.867488	490.93
Town Tax - 2014	414,872	36.5	62,400.00	5.419489	338.18
West Valley Fire TOTAL	167,093	0.0	62,400.00	2.094571	130.70
West Valley Light TOTAL	9,239	0.0	62,400.00	.743235	46.38
If 65 or over, and this is your prin	nary residence, you may be				

eligible for a Sr. Citizen exemption. You must apply by 3/1. For more information, call your assessor at 716/942-6016 Town Clerk/Tax Collector Office has been moved to the Front of the building. Please use front door.

Property description(s): 22 05 06

PENALTY	SCHEDULE	Penaity/Interest	Amount	Total Due
Due By: 0	1/31/2014	0.00	1,842.77	1,842.77
0	2/28/2014	18.43	1,842.77	1,861.20
0	3/31/2014	36.86	1,842.77	1,879.63

TOTAL TAXES DUE

\$1,842.77

001087

29.007-3-1

\$1,842.77

Bill No.

042200

Bank Code

Apply For Third Party Notification By: 11/30/2014

CHECK BOX [] AND RETURN ENTIRE BILL FOR RECEIPT

2014 TOWN & COUNTY TAXES RECEIVER'S STUB

Pay By: 01/31/2014 0.00 1.842.77 1.842.77 02/28/2014 18.43 1,842.77

1,861.20 TOTAL TAXES DUE 03/31/2014 1,842.77 1,879.63 36.86

Samborski Dawn Marie 9487 NYS Rte 240 West Valley, NY 14171

Town of:

School:

Property Address:

Ashford

West Valley Central

9487 Nys Rte 240



* For Fiscal Year 01/01/2014 to 12/31/2014

* Warrant Date 12/11/2013

Bill No. Sequence No.

7.77

001088

Page No.

937 1 of 1

MAKE CHECKS PAYABLE TO:

Patricia R Dashnaw, Tax Coll

West Valley, NY 14171

716-942-6016 ext 8

PO Box 306

TO PAY IN PERSON

Ashford Community Center 9377 Route 240 West Valley Jan Tu/Th 8-5 W 5-7 Sat 9-11

Feb Tu 8-2 Th 12-5 Mar Tu 8-2 Th 12-5

Sambroski Dawn M 9487 NYS Rte 240 West Valley, NY 14171 SWIS S/B/L ADDRESS & LEGAL DESCRIPTION & CK DIGIT

29.007-3-2 042200

Address: 9475 Nys Rte 240

Town of: Ashford

School: West Valley Central

NYS Tax & Finance School District Code:

210 - 1 Family Res Roll Sect. 1

Parcel Acreage:

Account No.

Bank Code

CNTY 19,991,024 **Estimated State Aid:**

85,800

62.00

138.387

TOWN 144,476

PROPERTY TAXPAYER'S BILL OF RIGHTS

The Total Assessed Value of this property is:

The Uniform Percentage of Value used to establish assessments in your municipality was: The assessor estimates the Full Market Value of this property as of July 1, 2012 was:

If you feel your assessment is too high, you have the right to seek a reduction in the future. For further information, please talk to your assessor or go to www.cattco.org/real_property. Please note that the period for filing complaints

on the above assessment has passed.

For more information, call your assessor at 716/942-6016 Town Clerk/Tax Collector Office has been moved to the

Value Tax Purpose Full Value Estimate Value Exemption Exemption Tax Purpose Full Value Estimate

PROPERTY TAXES <u>Taxing Purpose</u>	Total Tax Levy	% Change From <u>Prior Year</u>	Taxable Assessed Value or Units	Rates per \$1000 or per Unit	Tax Amount		
County Tax - 2014	1,022,579	5.0	85,800.00	13.406789	1,150.30		
Medicaid	600,078	-2.0	85,800.00	7.867488	675.03		
Town Tax - 2014	414,872	36.5	85,800.00	5.419489	464.99		
West Valley Fire TOTAL	167,093	0.0	85,800.00	2.094571	179.71		
West Valley Light TOTAL	9,239	0.0	64,350.00	.743235	47.83		
If 65 or over, and this is your prin	mary residence, you may be						
eligible for a Sr. Citizen exemption. You must apply by 3/1.							

Property description(s): 22 05 06

Front of the building. Please use front door.

PENALTY SCHEDULE	Penalty/Interest	Amount	Total Due
Due By: 01/31/2014	0.00	2,517.86	2,517.86
02/28/2014	25.18	2,517.86	2,543.04
03/31/2014	50.36	2,517.86	2,568.22

TOTAL TAXES DUE

50.36

\$2,517.86

001088

29.007-3-2

\$2,517.86

Apply For Third Party Notification By: 11/30/2014

2,568.22

CHECK BOX [] AND RETURN ENTIRE BILL FOR RECEIPT

Bill No. 2014 TOWN & COUNTY TAXES 042200 RECEIVER'S STUB Ashford Town of: Pay By: 01/31/2014 **Bank Code** 0.00 2,517.86 2,517.86 School: West Valley Central 02/28/2014 25.18 2,517.86 2,543.04 Property Address: 9475 Nys Rte 240 TOTAL TAXES DUE

03/31/2014

Sambroski Dawn M 9487 NYS Rte 240 West Valley, NY 14171

2.517.86

* For Fiscal Year 01/01/2014 to 12/31/2014

* Warrant Date 12/11/2013

Bill No. Sequence No.

001089 938

Page No. 1 of 1

MAKE CHECKS PAYABLE TO:

Patricia R Dashnaw, Tax Coll PO Box 306

West Valley, NY 14171 716-942-6016 ext 8

TO PAY IN PERSON

Ashford Community Center 9377 Route 240 West Valley Jan Tu/Th 8-5 W 5-7 Sat 9-11 Feb Tu 8-2 Th 12-5 Mar Tu 8-2 Th 12-5

Saramak John R Saramak Laureen 1930 Hanley Dr Lakeview, NY 14085

SWIS S/B/L ADDRESS & LEGAL DESCRIPTION & CK DIGIT

28.002-2-11.1 042200

Address: 6368 Ashford Hollow Rd

Town of: Ashford

West Valley Central School:

NYS Tax & Finance School District Code:

260 - Seasonal res Roll Sect. 1

6.28

Parcel Acreage:

Account No.

Bank Code

CNTY 19,991,024 **Estimated State Aid:**

27,800

62.00

44.839

TOWN 144,476

PROPERTY TAXPAYER'S BILL OF RIGHTS

The Total Assessed Value of this property is:

The Uniform Percentage of Value used to establish assessments in your municipality was: The assessor estimates the Full Market Value of this property as of July 1, 2012 was:

If you feel your assessment is too high, you have the right to seek a reduction in the future. For further information, please talk to your assessor or go to www.cattco.org/real_property. Please note that the period for filing complaints on the above assessment has passed.

on the above assessment has passed.							
Exemption	Value	Tax Purpose	Full Value Estimate	Exemption	Value	Tax Purpose	Full Value Estimate

PROPERTY TAXES <u>Taxing Purpose</u>	Total Tax Levy	% Change From <u>Prior Year</u>	Taxable Assessed Value or Units	Rates per \$1000 or per Unit	Tax Amount	
County Tax - 2014	1,022,579	5.0	27,800.00	13.406789	372.71	
Medicaid	600,078	-2.0	27,800.00	7.867488	218.72	
Town Tax - 2014	414,872	36.5	27,800.00	5.419489	150.66	
West Valley Fire TOTAL	167,093	0.0	27,800.00	2.094571	58.23	
If 65 or over, and this is your pri	imary residence, you may be					
eligible for a Sr. Citizen exemption. You must apply by 3/1.						
For more information, call your assessor at 716/942-6016						
Town Clerk/Tax Collector Offic	e has been moved to the					

Property description(s): 45 05 06

Front of the building. Please use front door.

Penalty/Interest	<u>Amount</u>	<u> 1 otai Due</u>	
0.00	800.32	800.32	
8.00	800.32	808.32	
16.01	800.32	816.33	
	0.00 8.00	0.00 800.32 8.00 800.32	0.00 800.32 800.32 8.00 800.32 808.32

TOTAL TAXES DUE

\$800.32

Apply For Third Party Notification By: 11/30/2014

CHECK BOX [] AND RETURN ENTIRE BILL FOR RECEIPT

Bill No. 001089 2014 TOWN & COUNTY TAXES 042200 28.002-2-11.1 RECEIVER'S STUB Town of: Ashford 800.32 Bank Code Pay By: 01/31/2014 0.00 800.32 School: West Valley Central 02/28/2014 8.00 800.32 808.32 Property Address: 6368 Ashford Hollow Rd TOTAL TAXES DUE 800.32 03/31/2014 16.01 816.33 \$800.32

Saramak John R Saramak Laureen 1930 Hanley Dr Lakeview, NY 14085



* For Fiscal Year 01/01/2014 to 12/31/2014

* Warrant Date 12/11/2013

Bill No. Sequence No.

001090 939

Page No.

1 of 1

MAKE CHECKS PAYABLE TO:

Patricia R Dashnaw, Tax Coll PO Box 306

West Valley, NY 14171 716-942-6016 ext 8

TO PAY IN PERSON

Ashford Community Center 9377 Route 240 West Valley Jan Tu/Th 8-5 W 5-7 Sat 9-11 Feb Tu 8-2 Th 12-5 Mar Tu 8-2 Th 12-5

Sarles David D Sarles Patricia A 4680 Greenbriar Rd Williamsville, NY 14221

SWIS S/B/L ADDRESS & LEGAL DESCRIPTION & CK DIGIT

042200 29.001-2-12.2

Address: Ashford Hollow Rd

Town of: Ashford

West Valley Central School:

NYS Tax & Finance School District Code:

321 - Abandoned ag Roll Sect. 1

Parcel Acreage: 240.15 Account No. 1034

Bank Code

Estimated State Aid:

CNTY 19,991,024

TOWN 144,476

PROPERTY TAXPAYER'S BILL OF RIGHTS The Total Assessed Value of this property is:

72,500 The Uniform Percentage of Value used to establish assessments in your municipality was: 62.00 The assessor estimates the Full Market Value of this property as of July 1, 2012 was: 116,935

If you feel your assessment is too high, you have the right to seek a reduction in the future. For further information, please talk to your assessor or go to www.cattco.org/real_property. Please note that the period for filing complaints

on the above assessment has passed. Value Tay Purpose

Town Clerk/Tax Collector Office has been moved to the

on the above ass	cosment nas passeu.					
Exemption	Value Tax Purpose	Full Value Estimate	Exemption	<u>Value</u>	Tax Purpose	Full Value Estimate

PROPERTY TAXES Taxing Purpose	Total Tax Levy	% Change From <u>Prior Year</u>	Taxable Assessed Value or Units	Rates per \$1000 or per Unit	Tax Amount
County Tax - 2014	1,022,579	5.0	72,500.00	13.406789	971.99
Medicaid	600,078	-2.0	72,500.00	7.867488	570.39
Town Tax - 2014	414,872	36.5	72,500.00	5.419489	392.91
West Valley Fire TOTAL	167,093	0.0	72,500.00	2.094571	151.86
If 65 or over, and this is your prima	ary residence, you may be				
eligible for a Sr. Citizen exemption	. You must apply by 3/1.				
For more information, call your ass	essor at 716/942-6016				

Property description(s): 20/21 05 06

Front of the building. Please use front door.

Penaity/Interest	Amount	<u> 1 otal Due</u>
0.00	2,087.15	2,087.15
20.87	2,087.15	2,108.02
41.74	2,087.15	2,128.89
	0.00 20.87	0.00 2,087.15 20.87 2,087.15

TOTAL TAXES DUE

\$2,087.15

Apply For Third Party Notification By: 11/30/2014

CHECK BOX [] AND RETURN ENTIRE BILL FOR RECEIPT

Bill No. 001090 2014 TOWN & COUNTY TAXES 042200 29.001-2-12.2 RECEIVER'S STUB Town of: Ashford 2,087.15 Bank Code Pay By: 01/31/2014 0.00 2.087.15 School: West Valley Central 02/28/2014 20.87 2,087.15 2,108.02 Property Address: Ashford Hollow Rd TOTAL TAXES DUE 03/31/2014 2,087.15 2,128.89 41.74 \$2,087.15

Sarles David D Sarles Patricia A 4680 Greenbriar Rd Williamsville, NY 14221



* For Fiscal Year 01/01/2014 to 12/31/2014

* Warrant Date 12/11/2013

Bill No. Sequence No. Page No.

53.90

001091 940

1 of 1

SWIS S/B/L ADDRESS & LEGAL DESCRIPTION & CK DIGIT

MAKE CHECKS PAYABLE TO:

Patricia R Dashnaw, Tax Coll PO Box 306

West Valley, NY 14171

716-942-6016 ext 8

TO PAY IN PERSON

Ashford Community Center 9377 Route 240 West Valley Jan Tu/Th 8-5 W 5-7 Sat 9-11

Feb Tu 8-2 Th 12-5 Mar Tu 8-2 Th 12-5

Saville Eugene M Jr 9365 Stady Rd West Valley, NY 14171

29.001-1-17.2 042200 Address: 9365 Stady Rd

Town of: Ashford

School: West Valley Central

NYS Tax & Finance School District Code:

65,400

62.00

105,484

240 - Rural res Roll Sect. 1

Parcel Acreage:

Account No. 1408

Estimated State Aid:

Bank Code

CNTY 19,991,024

TOWN 144,476

PROPERTY TAXPAYER'S BILL OF RIGHTS

The Total Assessed Value of this property is:

The Uniform Percentage of Value used to establish assessments in your municipality was:

The assessor estimates the Full Market Value of this property as of July 1, 2012 was:

If you feel your assessment is too high, you have the right to seek a reduction in the future. For further information, please talk to your assessor or go to www.cattco.org/real_property. Please note that the period for filing complaints on the above assessment has passed.

Value Tax Purpose Full Value Estimate Value Exemption Exemption Tax Purpose Full Value Estimate Ag Dist 10,860 CO/TOWN/SCH 17,516

PROPERTY TAXES		% Change From	Taxable Assessed Value or Units	Rates per \$1000	
Taxing Purpose	Total Tax Levy	Prior Year		or per Unit	Tax Amount
County Tax - 2014	1,022,579	5.0	54,540.00	13.406789	731.21
Medicaid	600,078	-2.0	54,540.00	7.867488	429.09
Town Tax - 2014	414,872	36.5	54,540.00	5.419489	295.58
West Valley Fire TOTAL	167,093	0.0	65,400.00	2.094571	136.98
If 65 or over, and this is your prim	ary residence, you may be				
11 11 1 2 2 21 1	** 1 1 2/1				

eligible for a Sr. Citizen exemption. You must apply by 3/1. For more information, call your assessor at 716/942-6016 Town Clerk/Tax Collector Office has been moved to the Front of the building. Please use front door.

MAY BE SUBJECT TO PAYMENT UNDER AG DIST LAW UNTIL 2017

Property description(s): 30 05 06

PENALTY SCHEDULE	Penalty/Interest	Amount	Total Due
Due By: 01/31/2014	0.00	1,592.86	1,592.86
02/28/2014	15.93	1,592.86	1,608.79
03/31/2014	31.86	1,592.86	1,624.72

TOTAL TAXES DUE

\$1,592.86

Apply For Third Party Notification By: 11/30/2014

CHECK BOX [] AND RETURN ENTIRE BILL FOR RECEIPT

2014 TOWN & COUNTY TAXES RECEIVER'S STUB

03/31/2014

Pay By: 01/31/2014 0.00 1.592.86 02/28/2014 15.93 1,592.86

31.86

1,592.86 1,608.79 1,592.86 1,624.72

Bill No. 001091 042200 29.001-1-17.2

Bank Code

TOTAL TAXES DUE

\$1,592.86

Saville Eugene M Jr 9365 Stady Rd West Valley, NY 14171

Town of:

School:

Property Address:

Ashford

West Valley Central

9365 Stady Rd



* For Fiscal Year 01/01/2014 to 12/31/2014

* Warrant Date 12/11/2013

Bill No. Sequence No.

001092

941

Page No. 1 of 1

MAKE CHECKS PAYABLE TO:

Patricia R Dashnaw, Tax Coll

West Valley, NY 14171

716-942-6016 ext 8

PO Box 306

TO PAY IN PERSON

Ashford Community Center 9377 Route 240 West Valley Jan Tu/Th 8-5 W 5-7 Sat 9-11 Feb Tu 8-2 Th 12-5

Mar Tu 8-2 Th 12-5

Saville Jr Eugene M. 9365 Stady Rd West Valley, NY 14171

SWIS S/B/L ADDRESS & LEGAL DESCRIPTION & CK DIGIT

29.001-1-17.1 042200

Address: Stady Rd Town of: Ashford

School: West Valley Central

NYS Tax & Finance School District Code:

18,200

62.00

29,355

322 - Rural vac>10 Roll Sect. 1 Parcel Acreage:

35.15

Account No. 0652

Bank Code

Estimated State Aid:

CNTY 19,991,024

TOWN 144,476

PROPERTY TAXPAYER'S BILL OF RIGHTS

The Total Assessed Value of this property is:

The Uniform Percentage of Value used to establish assessments in your municipality was:

The assessor estimates the Full Market Value of this property as of July 1, 2012 was:

If you feel your assessment is too high, you have the right to seek a reduction in the future. For further information, please talk to your assessor or go to www.cattco.org/real_property. Please note that the period for filing complaints on the above assessment has passed.

Value Tax Purpose Full Value Estimate Value Exemption Exemption Tax Purpose Full Value Estimate Ag Dist 10,136 CO/TOWN/SCH 16,348

PROPERTY TAXES Taxing Purpose	Total Tax Levy	% Change From <u>Prior Year</u>	Taxable Assessed Value or Units	Rates per \$1000 or per Unit	Tax Amount
County Tax - 2014	1,022,579	5.0	8,064.00	13.406789	108.11
Medicaid	600,078	-2.0	8,064.00	7.867488	63.44
Town Tax - 2014	414,872	36.5	8,064.00	5.419489	43.70
West Valley Fire TOTAL	167,093	0.0	18,200.00	2.094571	38.12
If 65 or over, and this is your primar	y residence, you may be				
eligible for a Sr. Citizen exemption.	You must apply by 3/1.				

For more information, call your assessor at 716/942-6016 Town Clerk/Tax Collector Office has been moved to the Front of the building. Please use front door.

MAY BE SUBJECT TO PAYMENT UNDER AG DIST LAW UNTIL 2017

Property description(s): 30 05 06

PENALTY SCHEDULE	Penalty/Interest	Amount	Total Due	TOTAL TAVECDIE
Due By: 01/31/2014	0.00	253.37	253.37	TOTAL TAXES DUE
02/28/2014	2.53	253.37	255.90	
03/31/2014	5.07	253.37	258.44	

\$253.37

Apply For Third Party Notification By: 11/30/2014

CHECK BOX [] AND RETURN ENTIRE BILL FOR RECEIPT

Bill No. 001092 2014 TOWN & COUNTY TAXES 042200 29.001-1-17.1 RECEIVER'S STUB Ashford Town of: Pay By: 01/31/2014 **Bank Code** 0.00 253.37 253.37 School: West Valley Central 02/28/2014 2.53 253.37 255.90 Property Address: Stady Rd TOTAL TAXES DUE 03/31/2014 5.07 253.37 258.44 \$253.37

Saville Jr Eugene M. 9365 Stady Rd West Valley, NY 14171



* For Fiscal Year 01/01/2014 to 12/31/2014

* Warrant Date 12/11/2013

Bill No. Sequence No.

001093 942

Page No.

1 of 1

MAKE CHECKS PAYABLE TO:

Patricia R Dashnaw, Tax Coll PO Box 306

West Valley, NY 14171

716-942-6016 ext 8

TO PAY IN PERSON

Ashford Community Center 9377 Route 240 West Valley Jan Tu/Th 8-5 W 5-7 Sat 9-11

Feb Tu 8-2 Th 12-5 Mar Tu 8-2 Th 12-5

Savko David J 5868 Schumacher Rd West Valley, NY 14171 SWIS S/B/L ADDRESS & LEGAL DESCRIPTION & CK DIGIT

29.003-1-5.2 042200 Address: Schumacher Rd

Town of: Ashford

West Valley Central School:

NYS Tax & Finance School District Code:

15.900

62.00

25,645

322 - Rural vac>10 Roll Sect. 1

Parcel Acreage:

Account No. 1460

Bank Code

CNTY 19,991,024 **Estimated State Aid:**

29.20

TOWN 144,476

PROPERTY TAXPAYER'S BILL OF RIGHTS

The Total Assessed Value of this property is:

The Uniform Percentage of Value used to establish assessments in your municipality was:

Town Clerk/Tax Collector Office has been moved to the

Front of the building. Please use front door.

The assessor estimates the Full Market Value of this property as of July 1, 2012 was:

If you feel your assessment is too high, you have the right to seek a reduction in the future. For further information,

please talk to your assessor or go to www.cattco.org/real_property. Please note that the period for filing complaints on the above assessment has passed.

Value Tax Purpose Full Value Estimate Value Exemption Exemption Tax Purpose Full Value Estimate

PROPERTY TAXES		% Change From	Taxable Assessed Value or Units	Rates per \$1000	
Taxing Purpose	Total Tax Levy	Prior Year		or per Unit	Tax Amount
County Tax - 2014	1,022,579	5.0	15,900.00	13.406789	213.17
Medicaid	600,078	-2.0	15,900.00	7.867488	125.09
Town Tax - 2014	414,872	36.5	15,900.00	5.419489	86.17
West Valley Fire TOTAL	167,093	0.0	15,900.00	2.094571	33.30
If 65 or over, and this is your p	rimary residence, you may be				
eligible for a Sr. Citizen exemp	otion. You must apply by 3/1.				
For more information, call you	r assessor at 716/942-6016				

Property description(s): 36-05-06

Penaity/Interest	<u>Amount</u>	<u> 1 otai Due</u>
0.00	457.73	457.73
4.58	457.73	462.31
9.15	457.73	466.88
	0.00 4.58	0.00 457.73 4.58 457.73

TOTAL TAXES DUE

9.15

\$457.73

001093

\$457.73

Apply For Third Party Notification By: 11/30/2014

466.88

CHECK BOX [] AND RETURN ENTIRE BILL FOR RECEIPT

Bill No. 2014 TOWN & COUNTY TAXES 042200 29.003-1-5.2 RECEIVER'S STUB Ashford Town of: Pay By: 01/31/2014 **Bank Code** 0.00 457.73 457.73 School: West Valley Central 02/28/2014 4.58 457.73 462.31 Property Address: Schumacher Rd TOTAL TAXES DUE

03/31/2014

Savko David J 5868 Schumacher Rd West Valley, NY 14171

457.73

* For Fiscal Year 01/01/2014 to 12/31/2014

* Warrant Date 12/11/2013

Bill No. Sequence No.

3.65

001094 943 1 of 1

Page No.

MAKE CHECKS PAYABLE TO:

Patricia R Dashnaw, Tax Coll PO Box 306

West Valley, NY 14171

716-942-6016 ext 8

TO PAY IN PERSON

Ashford Community Center 9377 Route 240 West Valley Jan Tu/Th 8-5 W 5-7 Sat 9-11

Feb Tu 8-2 Th 12-5 Mar Tu 8-2 Th 12-5

Savko David J Savko Kathleen S 5868 Schumacher Rd West Valley, NY 14171 SWIS S/B/L ADDRESS & LEGAL DESCRIPTION & CK DIGIT

29.003-1-7.2 042200 Address: Schumacher Rd

Town of: Ashford

West Valley Central School:

NYS Tax & Finance School District Code:

210 - 1 Family Res Roll Sect. 1

Parcel Acreage:

Account No.

Bank Code

Estimated State Aid:

52,700

62.00

85,000

CNTY 19,991,024

TOWN 144,476

PROPERTY TAXPAYER'S BILL OF RIGHTS

The Total Assessed Value of this property is:

The Uniform Percentage of Value used to establish assessments in your municipality was:

The assessor estimates the Full Market Value of this property as of July 1, 2012 was:

If you feel your assessment is too high, you have the right to seek a reduction in the future. For further information, please talk to your assessor or go to www.cattco.org/real_property. Please note that the period for filing complaints on the above assessment has passed.

Value Tax Purpose Full Value Estimate Value Exemption Exemption Tax Purpose Full Value Estimate

PROPERTY TAXES <u>Taxing Purpose</u>	Total Tax Levy	% Change From <u>Prior Year</u>	Taxable Assessed Value or Units	Rates per \$1000 or per Unit	Tax Amount
County Tax - 2014	1,022,579	5.0	52,700.00	13.406789	706.54
Medicaid	600,078	-2.0	52,700.00	7.867488	414.62
Town Tax - 2014	414,872	36.5	52,700.00	5.419489	285.61
West Valley Fire TOTAL	167,093	0.0	52,700.00	2.094571	110.38
If 65 or over, and this is your prima	ry residence, you may be				
eligible for a Sr. Citizen exemption.	You must apply by 3/1.				

For more information, call your assessor at 716/942-6016 Town Clerk/Tax Collector Office has been moved to the Front of the building. Please use front door.

Property description(s): 28-5-6

PENALTY SCHEDULE	Penalty/Interest	Amount	Total Due	TOTAL TAVECDIE
Due By: 01/31/2014	0.00	1,517.15	1,517.15	TOTAL TAXES DUE
02/28/2014	15.17	1,517.15	1,532.32	
03/31/2014	30.34	1,517.15	1,547.49	

\$1,517.15

Apply For Third Party Notification By: 11/30/2014

CHECK BOX [] AND RETURN ENTIRE BILL FOR RECEIPT

Bill No. 001094 2014 TOWN & COUNTY TAXES 042200 29.003-1-7.2 RECEIVER'S STUB Ashford Town of: Pay By: 01/31/2014 **Bank Code** 0.00 1.517.15 1.517.15 School: West Valley Central 02/28/2014 15.17 1,517.15 1,532.32 Property Address: Schumacher Rd TOTAL TAXES DUE 03/31/2014 30.34 1,517.15 1,547.49 \$1,517.15

Savko David J Savko Kathleen S 5868 Schumacher Rd West Valley, NY 14171



* For Fiscal Year 01/01/2014 to 12/31/2014

MAKE CHECKS PAYABLE TO:

Patricia R Dashnaw, Tax Coll

West Valley, NY 14171

716-942-6016 ext 8

PO Box 306

* Warrant Date 12/11/2013

Bill No. Sequence No.

001095 944

ience No.
Page No.

944 1 of 1

SWIS S/B/L ADDRESS & LEGAL DESCRIPTION & CK DIGIT

042200 28.007-1-16

Address: 9225 Ahrens Rd

Town of: Ashford

School: West Valley Central

NYS Tax & Finance School District Code: 210 - 1 Family Res Roll Sect. 1

34,700

62.00

55.968

Parcel Dimensions: 42.00 X 150.00

Account No. 0115

Bank Code

Estimated State Aid: CNTY 19,991,024

TOWN 144,476

TO PAY IN PERSON

Ashford Community Center

9377 Route 240 West Valley

Feb Tu 8-2 Th 12-5

Mar Tu 8-2 Th 12-5

Jan Tu/Th 8-5 W 5-7 Sat 9-11

PROPERTY TAXPAYER'S BILL OF RIGHTS

Schadt Eric J

9225 Ahrens Rd West Valley, NY 14171

The Total Assessed Value of this property is:

The Uniform Percentage of Value used to establish assessments in your municipality was:

The assessor estimates the Full Market Value of this property as of July 1, 2012 was:

If you feel your assessment is too high, you have the right to seek a reduction in the future. For further information, please talk to your assessor or go to www.cattco.org/real_property. Please note that the period for filing complaints on the above assessment has passed.

Exemption Value Tax Purpose Full Value Estimate Exemption Value Tax Purpose Full Value Estimate

PROPERTY TAXE Taxing Purpose	<u>s</u>	Total Tax Levy	% Change From <u>Prior Year</u>	Taxable Assessed Value or Units	Rates per \$1000 or per Unit	Tax Amount
County Tax - 2014		1,022,579	5.0	34,700.00	13.406789	465.22
Medicaid		600,078	-2.0	34,700.00	7.867488	273.00
Town Tax - 2014		414,872	36.5	34,700.00	5.419489	188.06
West Valley Fire	TOTAL	167,093	0.0	34,700.00	2.094571	72.68
Ashford Light	TOTAL	2,311	0.0	34,700.00	.560332	19.44
If 65 or over, and this	s is your prima	ry residence, you may be				
eligible for a Sr. Citi	zen exemption	You must apply by 3/1				

For more information, call your assessor at 716/942-6016 Town Clerk/Tax Collector Office has been moved to the Front of the building. Please use front door.

Property description(s): 62 05 06

PENALTY SCHEDULE	Penalty/Interest	Amount	Total Due	TOTAL TAVES DIE
Due By: 01/31/2014	0.00	1,018.40	1,018.40	TOTAL TAXES DUE
02/28/2014	10.18	1,018.40	1,028.58	
03/31/2014	20.37	1,018.40	1,038.77	

\$1,018.40

Apply For Third Party Notification By: 11/30/2014

Taxes paid by______CA

CHECK BOX [] AND RETURN ENTIRE BILL FOR RECEIPT

Bill No. 001095 2014 TOWN & COUNTY TAXES 042200 RECEIVER'S STUB 28.007-1-16 Ashford Town of: Pay By: 01/31/2014 **Bank Code** 0.00 1.018.40 1.018.40 School: West Valley Central 02/28/2014 10.18 1,018.40 1,028.58 Property Address: 9225 Ahrens Rd TOTAL TAXES DUE 03/31/2014 20.37 1,018.40 1,038.77 \$1,018.40

Schadt Eric J 9225 Ahrens Rd West Valley, NY 14171



* For Fiscal Year 01/01/2014 to 12/31/2014

* Warrant Date 12/11/2013

Bill No. Sequence No.

001096 945

Page No. 1 of 1

MAKE CHECKS PAYABLE TO:

TO PAY IN PERSON

Patricia R Dashnaw, Tax Coll

PO Box 306

West Valley, NY 14171

716-942-6016 ext 8

Ashford Community Center 9377 Route 240 West Valley Jan Tu/Th 8-5 W 5-7 Sat 9-11

Feb Tu 8-2 Th 12-5 Mar Tu 8-2 Th 12-5

Scharf Patricia Ann Neamon Marlene 10207 Burns Hill Rd West Valley, NY 14171 SWIS S/B/L ADDRESS & LEGAL DESCRIPTION & CK DIGIT

20.002-3-23 042200

Address: 10207 Burns Hill Rd

Town of: Ashford

West Valley Central School:

NYS Tax & Finance School District Code:

50,000

62.00

80,645

280 - Res Multiple Roll Sect. 1

Parcel Acreage: 103.27 Account No.

Estimated State Aid:

Bank Code

CNTY 19,991,024

TOWN 144,476

PROPERTY TAXPAYER'S BILL OF RIGHTS

The Total Assessed Value of this property is:

The Uniform Percentage of Value used to establish assessments in your municipality was: The assessor estimates the Full Market Value of this property as of July 1, 2012 was:

If you feel your assessment is too high, you have the right to seek a reduction in the future. For further information, please talk to your assessor or go to www.cattco.org/real_property. Please note that the period for filing complaints

on the above assessment has passed.

Exemption	<u>Value</u> <u>Tax Purpose</u> <u>Fu</u>	ll Value Estimate	<u>Exemption</u>	Value	Tax Purpose	Full Value Estimate
Cvet C/t	6,250 COUNTY/TOWN	10,081	Dvet C/t	12,50	O COUNTY/TOW	N 20,161

PROPERTY TAXES Taxing Purpose	Total Tax Levy	% Change From <u>Prior Year</u>	Taxable Assessed Value or Units	Rates per \$1000 or per Unit	Tax Amount
County Tax - 2014	1,022,579	5.0	31,250.00	13.406789	418.96
Medicaid	600,078	-2.0	31,250.00	7.867488	245.86
Town Tax - 2014	414,872	36.5	31,250.00	5.419489	169.36
West Valley Fire TO	OTAL 167,093	0.0	50,000.00	2.094571	104.73
If 65 or over, and this is your primary residence, you may be					
eligible for a Sr. Citizen exemption. You must apply by 3/1.					
For more information, call your assessor at 716/942-6016					
Town Clerk/Tax Collector Office has been moved to the					

Property description(s): 42 06 06

Front of the building. Please use front door.

PENALTY SCHEDULE	Penalty/Interest	<u>Amount</u>	Total Due
Due By: 01/31/2014	0.00	938.91	938.91
02/28/2014	9.39	938.91	948.30
03/31/2014	18.78	938.91	957.69

TOTAL TAXES DUE

\$938.91

Apply For Third Party Notification By: 11/30/2014

CHECK BOX [] AND RETURN ENTIRE BILL FOR RECEIPT

Bill No. 001096 2014 TOWN & COUNTY TAXES 042200 RECEIVER'S STUB 20.002-3-23 Ashford Town of: Pay By: 01/31/2014 **Bank Code** 0.00 938.91 938.91 School: West Valley Central 02/28/2014 9.39 938.91 948.30 Property Address: 10207 Burns Hill Rd TOTAL TAXES DUE 03/31/2014 18.78 938.91 957.69 \$938.91

Scharf Patricia Ann Neamon Marlene 10207 Burns Hill Rd West Valley, NY 14171



* For Fiscal Year 01/01/2014 to 12/31/2014

* Warrant Date 12/11/2013

Bill No. Sequence No.

36.00

001097

Page No.

946 1 of 1

MAKE CHECKS PAYABLE TO:

Patricia R Dashnaw, Tax Coll PO Box 306

West Valley, NY 14171

716-942-6016 ext 8

TO PAY IN PERSON

Ashford Community Center 9377 Route 240 West Valley Jan Tu/Th 8-5 W 5-7 Sat 9-11

Feb Tu 8-2 Th 12-5 Mar Tu 8-2 Th 12-5

Scharf Sharon R Smith Bruce A Bruce A. Smith 4856 Gooseneck Rd Delevan, NY 14042

SWIS S/B/L ADDRESS & LEGAL DESCRIPTION & CK DIGIT

20.002-3-25 042200

Address: 5427 Gooseneck Rd

Town of: Ashford

West Valley Central School:

NYS Tax & Finance School District Code:

57.500

62.00

92,742

240 - Rural res Roll Sect. 1

Parcel Acreage:

Account No.

Bank Code

Estimated State Aid:

CNTY 19,991,024

TOWN 144,476

PROPERTY TAXPAYER'S BILL OF RIGHTS

The Total Assessed Value of this property is:

For more information, call your assessor at 716/942-6016 Town Clerk/Tax Collector Office has been moved to the

The Uniform Percentage of Value used to establish assessments in your municipality was: The assessor estimates the Full Market Value of this property as of July 1, 2012 was:

If you feel your assessment is too high, you have the right to seek a reduction in the future. For further information, please talk to your assessor or go to www.cattco.org/real_property. Please note that the period for filing complaints on the above assessment has passed.

Value Tax Purpose Full Value Estimate Value Tax Purpose Exemption Exemption Full Value Estimate 10,781 COUNTY/TOWN Aged C Cvet C/t 17,389 11.320 COUNTY 18,258

PROPERTY TAXES <u>Taxing Purpose</u>	Total Tax Levy	% Change From <u>Prior Year</u>	Taxable Assessed Value or Units	Rates per \$1000 or per Unit	Tax Amount
County Tax - 2014	1,022,579	5.0	35,399.00	13.406789	474.59
Medicaid	600,078	-2.0	35,399.00	7.867488	278.50
Town Tax - 2014	414,872	36.5	46,719.00	5.419489	253.19
West Valley Fire TOTAL	167,093	0.0	57,500.00	2.094571	120.44
If 65 or over, and this is your prin	nary residence, you may be				
eligible for a Sr. Citizen exemption. You must apply by 3/1.					

Property description(s): 42 06 06

Front of the building. Please use front door.

PENALTY SCHEDULE	Penalty/Interest	Amount	Total Due	
Due By: 01/31/2014	0.00	1,126.72	1,126.72	J
02/28/2014	11.27	1,126.72	1,137.99	
03/31/2014	22.53	1,126.72	1,149.25	

TOTAL TAXES DUE

\$1,126.72

Apply For Third Party Notification By: 11/30/2014

CHECK BOX [] AND RETURN ENTIRE BILL FOR RECEIPT

Bill No. 001097 2014 TOWN & COUNTY TAXES 042200 RECEIVER'S STUB 20.002-3-25 Ashford Town of: Pay By: 01/31/2014 **Bank Code** 0.00 1.126.72 1.126.72 School: West Valley Central 02/28/2014 11.27 1,126.72 1,137.99 Property Address: 5427 Gooseneck Rd TOTAL TAXES DUE 03/31/2014 22.53 1,126.72 1,149.25 \$1,126.72

Scharf Sharon R Smith Bruce A Bruce A. Smith 4856 Gooseneck Rd Delevan, NY 14042



* For Fiscal Year 01/01/2014 to 12/31/2014

* Warrant Date 12/11/2013

Bill No. Sequence No.

001098

Page No.

947 1 of 1

MAKE CHECKS PAYABLE TO:

Patricia R Dashnaw, Tax Coll PO Box 306

West Valley, NY 14171

716-942-6016 ext 8

Ashford Community Center 9377 Route 240 West Valley Jan Tu/Th 8-5 W 5-7 Sat 9-11

Feb Tu 8-2 Th 12-5 Mar Tu 8-2 Th 12-5

TO PAY IN PERSON

Scheider Williams L PO Box 65

Clarence Center, NY 14032

SWIS S/B/L ADDRESS & LEGAL DESCRIPTION & CK DIGIT

28.004-2-29.2 042200 Address: Rohr Hill Rd Town of: Ashford

West Valley Central School:

NYS Tax & Finance School District Code:

11.000

62.00

17,742

323 - Vacant rural Roll Sect. 1

24.45

Parcel Acreage:

Account No. 1560

Estimated State Aid:

Bank Code

CNTY 19,991,024

TOWN 144,476

PROPERTY TAXPAYER'S BILL OF RIGHTS

The Total Assessed Value of this property is:

The Uniform Percentage of Value used to establish assessments in your municipality was: The assessor estimates the Full Market Value of this property as of July 1, 2012 was:

If you feel your assessment is too high, you have the right to seek a reduction in the future. For further information, please talk to your assessor or go to www.cattco.org/real_property. Please note that the period for filing complaints

on the above assessment has passed.

Exemption	Value	Tax Purpose	Full Value Estimate	Exemption	Value	Tax Purpose	Full Value Estimate
Exchiption	v aruc	Tux Turpose	I dii value Estillate	Excliption	v aruc	Tax Turpose	Tull value Estillate

PROPERTY TAXES		% Change From	Taxable Assessed Value or Units	Rates per \$1000	
Taxing Purpose	Total Tax Levy	Prior Year	Tunuble Hisbessed Value of Chies	or per Unit	Tax Amount
County Tax - 2014	1,022,579	5.0	11,000.00	13.406789	147.47
Medicaid	600,078	-2.0	11,000.00	7.867488	86.54
Town Tax - 2014	414,872	36.5	11,000.00	5.419489	59.61
West Valley Fire	ΓΟΤΑL 167,093	0.0	11,000.00	2.094571	23.04
If 65 or over, and this is	your primary residence, you may be	•			
eligible for a Sr. Citizen	exemption. You must apply by 3/1.	•			
For more information, call your assessor at 716/942-6016					
Town Clerk/Tax Collector Office has been moved to the					
Front of the building. Pl	ease use front door.				

Property description(s): 52/5/6

PENALTY SCHEDULE	Penalty/Interest	Amount	Total Due	TOTAL TAVECDIE
Due By: 01/31/2014	0.00	316.66	316.66	TOTAL TAXES DUE
02/28/2014	3.17	316.66	319.83	
03/31/2014	6.33	316.66	322.99	

\$316.66

Apply For Third Party Notification By: 11/30/2014

CHECK BOX [] AND RETURN ENTIRE BILL FOR RECEIPT

Bill No. 001098 2014 TOWN & COUNTY TAXES 042200 28.004-2-29.2 RECEIVER'S STUB Ashford Town of: Pay By: 01/31/2014 **Bank Code** 0.00 316.66 316.66 School: West Valley Central 02/28/2014 3.17 316.66 319.83 Property Address: Rohr Hill Rd TOTAL TAXES DUE 03/31/2014 322.99 6.33 316.66 \$316.66

Scheider Williams L PO Box 65

Clarence Center, NY 14032



* For Fiscal Year 01/01/2014 to 12/31/2014

* Warrant Date 12/11/2013

Bill No. Sequence No.

001099

Page No.

948 1 of 1

MAKE CHECKS PAYABLE TO:

Patricia R Dashnaw, Tax Coll PO Box 306

West Valley, NY 14171

716-942-6016 ext 8

TO PAY IN PERSON

Ashford Community Center 9377 Route 240 West Valley Jan Tu/Th 8-5 W 5-7 Sat 9-11 Feb Tu 8-2 Th 12-5

Mar Tu 8-2 Th 12-5

Schichtel Charles F Schichtel Harold 9595 Rock Springs Rd West Valley, NY 14171

SWIS S/B/L ADDRESS & LEGAL DESCRIPTION & CK DIGIT

19.002-1-24 042200 Address: Dutch Hill Rd Town of: Ashford

West Valley Central School:

NYS Tax & Finance School District Code:

105 - Vac farmland Roll Sect. 1 Parcel Acreage: 57.62

Account No. 0663

Bank Code

CNTY 19,991,024 **Estimated State Aid:**

25,900

62.00

41.774

TOWN 144,476

PROPERTY TAXPAYER'S BILL OF RIGHTS

The Total Assessed Value of this property is:

The Uniform Percentage of Value used to establish assessments in your municipality was:

The assessor estimates the Full Market Value of this property as of July 1, 2012 was: If you feel your assessment is too high, you have the right to seek a reduction in the future. For further information,

on the above assessment has passed.

Town Clerk/Tax Collector Office has been moved to the

Front of the building. Please use front door.

please talk to your assessor or go to www.cattco.org/real_property. Please note that the period for filing complaints

Exemption	<u>Value</u> <u>Tax Purpose</u>	Full Value Estimate	Exemption	Value	Tax Purpose	Full Value Estimate
Ag Dist	9,464 CO/TOWN/SO					

PROPERTY TAXES	<u>S</u>		% Change From	Taxable Assessed Value or Units	Rates per \$1000		
Taxing Purpose		Total Tax Levy	Prior Year		or per Unit	Tax Amount	
County Tax - 2014		1,022,579	5.0	16,436.00	13.406789	220.35	
Medicaid		600,078	-2.0	16,436.00	7.867488	129.31	
Town Tax - 2014		414,872	36.5	16,436.00	5.419489	89.07	
West Valley Fire	TOTAL	167,093	0.0	25,900.00	2.094571	54.25	
If 65 or over, and this is your primary residence, you may be							
eligible for a Sr. Citizen exemption. You must apply by 3/1.							
For more information, call your assessor at 716/942-6016							

MAY BE SUBJECT TO PAYMENT UNDER AG DIST LAW UNTIL 2017

Property description(s): 66 06 06

PENALTY SCHEDULE	Penalty/Interest	Amount	Total Due	тот
Due By: 01/31/2014	0.00	492.98	492.98	TOT
02/28/2014	4.93	492.98	497.91	
03/31/2014	9.86	492.98	502.84	

ΓAL TAXES DUE

\$492.98

Apply For Third Party Notification By: 11/30/2014

CHECK BOX [] AND RETURN ENTIRE BILL FOR RECEIPT

Bill No. 001099 2014 TOWN & COUNTY TAXES 042200 19.002-1-24 RECEIVER'S STUB Ashford Town of: Pay By: 01/31/2014 Bank Code 0.00 492.98 492.98 School: West Valley Central 02/28/2014 4.93 492.98 497.91 Property Address: Dutch Hill Rd TOTAL TAXES DUE 03/31/2014 492.98 502.84 9.86 \$492.98



* For Fiscal Year 01/01/2014 to 12/31/2014

* Warrant Date 12/11/2013

Bill No. Sequence No.

001100 949

Page No.

1 of 1

MAKE CHECKS PAYABLE TO:

Patricia R Dashnaw, Tax Coll PO Box 306

West Valley, NY 14171

716-942-6016 ext 8

TO PAY IN PERSON

Ashford Community Center 9377 Route 240 West Valley Jan Tu/Th 8-5 W 5-7 Sat 9-11 Feb Tu 8-2 Th 12-5

Mar Tu 8-2 Th 12-5

Schichtel Charles F Schichtel Harold 9595 Rock Springs Rd West Valley, NY 14171

SWIS S/B/L ADDRESS & LEGAL DESCRIPTION & CK DIGIT

19.004-2-7 042200

Address: 9595 Rock Springs Rd

Town of: Ashford

School: West Valley Central

NYS Tax & Finance School District Code:

129,200

208.387

62.00

112 - Dairy farm Roll Sect. 1

Parcel Acreage: 121.10

Account No. 0662

Bank Code

Estimated State Aid:

CNTY 19,991,024

TOWN 144,476

PROPERTY TAXPAYER'S BILL OF RIGHTS

The Total Assessed Value of this property is:

The Uniform Percentage of Value used to establish assessments in your municipality was:

The assessor estimates the Full Market Value of this property as of July 1, 2012 was:

If you feel your assessment is too high, you have the right to seek a reduction in the future. For further information, please talk to your assessor or go to www.cattco.org/real_property. Please note that the period for filing complaints on the above assessment has passed.

Exemption	Value Tax Purpose Full Value Estimate	<u>Exemption</u>	<u>Value Tax Purpose</u> <u>Full Value Estimate</u>
Ag Dist	13,274 CO/TOWN/SCH 21,410	Silo T/c/s	6,800 CO/TOWN/SCH 10,968

PROPERTY TAXES	<u>S</u>		% Change From	Taxable Assessed Value or Units	Rates per \$1000		
Taxing Purpose		Total Tax Levy	Prior Year	Tunus Tabbesseu Vuide 62 Cinus	or per Unit	Tax Amount	
County Tax - 2014		1,022,579	5.0	109,126.00	13.406789	1,463.03	
Medicaid		600,078	-2.0	109,126.00	7.867488	858.55	
Town Tax - 2014		414,872	36.5	109,126.00	5.419489	591.41	
West Valley Fire	TOTAL	167,093	0.0	129,200.00	2.094571	270.62	
If 65 or over, and this is your primary residence, you may be							
eligible for a Sr. Citiz	en exemption	You must apply by 3/1.					
For more information	For more information, call your assessor at 716/942-6016						

Town Clerk/Tax Collector Office has been moved to the Front of the building. Please use front door.

MAY BE SUBJECT TO PAYMENT UNDER AG DIST LAW UNTIL 2017

Property description(s): 47 05 06

PENALTY SCHEDULE	Penalty/Interest	Amount	Total Due
Due By: 01/31/2014	0.00	3,183.61	3,183.61
02/28/2014	31.84	3,183.61	3,215.45
03/31/2014	63.67	3,183.61	3,247.28

TOTAL TAXES DUE

\$3,183.61

\$3,183.61

Apply For Third Party Notification By: 11/30/2014

CHECK BOX [] AND RETURN ENTIRE BILL FOR RECEIPT

Bill No. 001100 2014 TOWN & COUNTY TAXES 042200 RECEIVER'S STUB 19.004-2-7 Ashford Town of: Pay By: 01/31/2014 **Bank Code** 0.00 3.183.61 3.183.61 School: West Valley Central 02/28/2014 31.84 3,183.61 3,215.45 Property Address: 9595 Rock Springs Rd TOTAL TAXES DUE 03/31/2014 3,247.28 63.67 3,183.61



* For Fiscal Year 01/01/2014 to 12/31/2014

* Warrant Date 12/11/2013

Bill No. Sequence No.

001101 950

Page No.

1 of 1

MAKE CHECKS PAYABLE TO:

Patricia R Dashnaw, Tax Coll PO Box 306

716-942-6016 ext 8

West Valley, NY 14171

TO PAY IN PERSON

Ashford Community Center 9377 Route 240 West Valley Jan Tu/Th 8-5 W 5-7 Sat 9-11 Feb Tu 8-2 Th 12-5 Mar Tu 8-2 Th 12-5

Schichtel Charles F Schichtel Harold 9595 Rock Springs Rd West Valley, NY 14171

SWIS S/B/L ADDRESS & LEGAL DESCRIPTION & CK DIGIT

19.004-2-8.1 042200 Address: Rock Springs Rd Town of: Ashford

School: West Valley Central

NYS Tax & Finance School District Code:

105 - Vac farmland Roll Sect. 1

Parcel Acreage: 82.30 Account No. 0830

Bank Code

CNTY 19,991,024 **Estimated State Aid:**

TOWN 144,476

PROPERTY TAXPAYER'S BILL OF RIGHTS

The Total Assessed Value of this property is: 27,600 The Uniform Percentage of Value used to establish assessments in your municipality was: 62.00 The assessor estimates the Full Market Value of this property as of July 1, 2012 was: 44.516

If you feel your assessment is too high, you have the right to seek a reduction in the future. For further information, please talk to your assessor or go to www.cattco.org/real_property. Please note that the period for filing complaints on the above assessment has passed.

Town Clerk/Tax Collector Office has been moved to the

<u>Exemption</u>	<u>Value Tax Purpose</u> Ful	ll Value Estimate	<u>Exemption</u>	Value	Tax Purpose	Full Value Estimate
Ag Dist	6,333 CO/TOWN/SCH	10,215				

PROPERTY TAXES Taxing Purpose	<u>Total Tax Levy</u>	% Change From <u>Prior Year</u>	Taxable Assessed Value or Units	Rates per \$1000 or per Unit	Tax Amount	
County Tax - 2014	1,022,579	5.0	21,267.00	13.406789	285.12	
Medicaid	600,078	-2.0	21,267.00	7.867488	167.32	
Town Tax - 2014	414,872	36.5	21,267.00	5.419489	115.26	
West Valley Fire TO	ΓAL 167,093	0.0	27,600.00	2.094571	57.81	
If 65 or over, and this is your primary residence, you may be						
eligible for a Sr. Citizen exe	emption. You must apply by 3/1.					
For more information, call	your assessor at 716/942-6016					

MAY BE SUBJECT TO PAYMENT UNDER AG DIST LAW UNTIL 2017

Property description(s): 46/47 05 06

Front of the building. Please use front door.

PENALTY SCHEDULE	Penalty/Interest	Amount	Total Due	TOTAL TAVECDUE
Due By: 01/31/2014	0.00	625.51	625.51	TOTAL TAXES DUE
02/28/2014	6.26	625.51	631.77	
03/31/2014	12.51	625.51	638.02	

\$625.51

Apply For Third Party Notification By: 11/30/2014

CHECK BOX [] AND RETURN ENTIRE BILL FOR RECEIPT

		2014 TOWN	N & COUNTY T	ΓAXES		Bill No.	001101
Town of:	Ashford	RECEIV	ER'S STUB			042200	19.004-2-8.1
School:	West Valley Central	Pay By: 01/31/2014	0.00	625.51	625.51	Bank Cod	e
Property Address:	Rock Springs Rd	02/28/2014	6.26	625.51	631.77	TOTAL	TAXES DUE
rioperty riddress.	rtoen springs rtu	03/31/2014	12.51	625.51	638.02	101111	\$625.51



* For Fiscal Year 01/01/2014 to 12/31/2014

* Warrant Date 12/11/2013

Bill No. Sequence No.

001102 951 1 of 1

Page No.

MAKE CHECKS PAYABLE TO:

Patricia R Dashnaw, Tax Coll PO Box 306

West Valley, NY 14171

716-942-6016 ext 8

TO PAY IN PERSON

Ashford Community Center 9377 Route 240 West Valley Jan Tu/Th 8-5 W 5-7 Sat 9-11 Feb Tu 8-2 Th 12-5

Mar Tu 8-2 Th 12-5

Schichtel Charles F Schichtel Harold 9595 Rock Springs Rd West Valley, NY 14171

SWIS S/B/L ADDRESS & LEGAL DESCRIPTION & CK DIGIT

19.004-2-9 042200 Address: Dutch Hill Rd Town of: Ashford

West Valley Central School:

NYS Tax & Finance School District Code:

26,500

62.00

42,742

105 - Vac farmland Roll Sect. 1

71.30

Parcel Acreage:

Account No. 0661

Bank Code

Estimated State Aid:

CNTY 19,991,024

TOWN 144,476

PROPERTY TAXPAYER'S BILL OF RIGHTS

The Total Assessed Value of this property is:

The Uniform Percentage of Value used to establish assessments in your municipality was:

The assessor estimates the Full Market Value of this property as of July 1, 2012 was:

If you feel your assessment is too high, you have the right to seek a reduction in the future. For further information, please talk to your assessor or go to www.cattco.org/real_property. Please note that the period for filing complaints on the above assessment has passed.

Value Tax Purpose Full Value Estimate Value Exemption Exemption Tax Purpose Full Value Estimate Ag Dist 8,259 CO/TOWN/SCH 13,321

PROPERTY TAXES Taxing Purpose	Total Tax Levy	% Change From <u>Prior Year</u>	Taxable Assessed Value or Units	Rates per \$1000 or per Unit	Tax Amount	
County Tax - 2014	1,022,579	5.0	18,241.00	13.406789	244.55	
Medicaid	600,078	-2.0	18,241.00	7.867488	143.51	
Town Tax - 2014	414,872	36.5	18,241.00	5.419489	98.86	
West Valley Fire TOTAL	167,093	0.0	26,500.00	2.094571	55.51	
If 65 or over, and this is your primary residence, you may be						
eligible for a Sr. Citizen exemption	You must apply by 3/1					

eligible for a Sr. Citizen exemption. You must apply by 3/1. For more information, call your assessor at 716/942-6016 Town Clerk/Tax Collector Office has been moved to the Front of the building. Please use front door.

MAY BE SUBJECT TO PAYMENT UNDER AG DIST LAW UNTIL 2017

Property description(s): 46/47 05 06

PENALTY SCHEDULE	Penalty/Interest	<u>Amount</u>	Total Due
Due By: 01/31/2014	0.00	542.43	542.43
02/28/2014	5.42	542.43	547.85
03/31/2014	10.85	542.43	553.28

TOTAL TAXES DUE

\$542,43

\$542.43

Apply For Third Party Notification By: 11/30/2014

CHECK BOX [] AND RETURN ENTIRE BILL FOR RECEIPT

Bill No. 001102 2014 TOWN & COUNTY TAXES 042200 RECEIVER'S STUB 19.004-2-9 Ashford Town of: Pay By: 01/31/2014 **Bank Code** 0.00 542.43 542.43 School: West Valley Central 02/28/2014 5.42 542.43 547.85 Property Address: Dutch Hill Rd TOTAL TAXES DUE 03/31/2014 10.85 542.43 553.28



* For Fiscal Year 01/01/2014 to 12/31/2014

* Warrant Date 12/11/2013

Bill No. Sequence No.

001103

Page No.

952 1 of 1

MAKE CHECKS PAYABLE TO:

Patricia R Dashnaw, Tax Coll

West Valley, NY 14171

716-942-6016 ext 8

PO Box 306

Ag Dist

TO PAY IN PERSON

Ashford Community Center 9377 Route 240 West Valley Jan Tu/Th 8-5 W 5-7 Sat 9-11

Feb Tu 8-2 Th 12-5 Mar Tu 8-2 Th 12-5

Schichtel George V Schichtel Mary

6787 Chestnut Ridge Rd Orchard Park, NY 14127

30,318 CO/TOWN/SCH

SWIS S/B/L ADDRESS & LEGAL DESCRIPTION & CK DIGIT

10.003-2-22.1 042200

Address: Peters Rd Town of: Ashford

Griffith Institute School:

NYS Tax & Finance School District Code:

64,800

62.00

7.867488

5.419489

2.094571

170 - Nursery Roll Sect. 1

107.65

Parcel Acreage: Account No. 0659

Bank Code

Estimated State Aid:

CNTY 19,991,024

TOWN 144,476

PROPERTY TAXPAYER'S BILL OF RIGHTS

The Total Assessed Value of this property is:

The Uniform Percentage of Value used to establish assessments in your municipality was:

The assessor estimates the Full Market Value of this property as of July 1, 2012 was: 104,516 If you feel your assessment is too high, you have the right to seek a reduction in the future. For further information,

48,900

please talk to your assessor or go to www.cattco.org/real_property. Please note that the period for filing complaints on the above assessment has passed. Exemption Value Tax Purpose Full Value Estimate Exemption Value Tax Purpose Full Value Estimate

-2.0

36.5

0.0

PROPERTY TAXES Taxing Purpose	<u>Total Tax Levy</u>	% Change From <u>Prior Year</u>	Taxable Assessed Value or Units	Rates per \$1000 or per Unit	Tax Amount
County Tax - 2014	1,022,579	5.0	34,482.00	13.406789	462.29

Medicaid 600,078 Town Tax - 2014 414.872 West Valley Fire TOTAL 167,093 If 65 or over, and this is your primary residence, you may be eligible for a Sr. Citizen exemption. You must apply by 3/1. For more information, call your assessor at 716/942-6016 Town Clerk/Tax Collector Office has been moved to the Front of the building. Please use front door.

MAY BE SUBJECT TO PAYMENT UNDER AG DIST LAW UNTIL 2017

Property description(s): 26 06 07

PENALTY SCHEDULE	Penalty/Interest	<u>Amount</u>	Total Due
Due By: 01/31/2014	0.00	1,056.18	1,056.18
02/28/2014	10.56	1,056.18	1,066.74
03/31/2014	21.12	1,056.18	1,077.30
	21112	1,000.10	1,077

TOTAL TAXES DUE

34,482.00

34,482.00

64,800.00

\$1,056.18

271.29

186.87

135.73

Apply For Third Party Notification By: 11/30/2014

CHECK BOX [] AND RETURN ENTIRE BILL FOR RECEIPT

2014 TOWN & COUNTY TAXES RECEIVER'S STUB

03/31/2014

Pay By: 01/31/2014 0.00 1.056.18 02/28/2014 10.56 1,056.18 21.12

Bank Code 1.056.18 1,066.74 1,077.30

Bill No.

TOTAL TAXES DUE

042200 10.003-2-22.1

\$1,056.18

001103

Schichtel George V Schichtel Mary 6787 Chestnut Ridge Rd Orchard Park, NY 14127

Town of:

School:

Property Address:

Ashford

Peters Rd

Griffith Institute



1,056.18

* For Fiscal Year 01/01/2014 to 12/31/2014

* Warrant Date 12/11/2013

Bill No. Sequence No.

001104

953

Page No. 1 of 1

MAKE CHECKS PAYABLE TO:

Patricia R Dashnaw, Tax Coll

PO Box 306 West Valley, NY 14171

716-942-6016 ext 8

Ag Dist

TO PAY IN PERSON

Ashford Community Center 9377 Route 240 West Valley Jan Tu/Th 8-5 W 5-7 Sat 9-11

Feb Tu 8-2 Th 12-5

Mar Tu 8-2 Th 12-5

Schichtel George V Schichtel Mary

6787 Chestnut Ridge Rd Orchard Park, NY 14127 SWIS S/B/L ADDRESS & LEGAL DESCRIPTION & CK DIGIT

10.003-2-25 042200 Address: Peters Rd Town of: Ashford

Griffith Institute School:

NYS Tax & Finance School District Code:

79,500

62.00

128,226

170 - Nursery Roll Sect. 1

142.69

Parcel Acreage: Account No. 0660

Bank Code

Estimated State Aid:

CNTY 19,991,024

TOWN 144,476

PROPERTY TAXPAYER'S BILL OF RIGHTS

The Total Assessed Value of this property is:

The Uniform Percentage of Value used to establish assessments in your municipality was:

29,791 CO/TOWN/SCH

The assessor estimates the Full Market Value of this property as of July 1, 2012 was:

If you feel your assessment is too high, you have the right to seek a reduction in the future. For further information,

48,050

please talk to your assessor or go to www.cattco.org/real_property. Please note that the period for filing complaints on the above assessment has passed. Value Tax Purpose Full Value Estimate Value Exemption Exemption Tax Purpose Full Value Estimate

PROPERTY TAXES Taxing Purpose	<u>S</u>	Total Tax Levy	% Change From <u>Prior Year</u>	Taxable Assessed Value or Units	Rates per \$1000 or per Unit	Tax Amount			
County Tax - 2014		1,022,579	5.0	49,709.00	13.406789	666.44			
Medicaid		600,078	-2.0	49,709.00	7.867488	391.08			
Town Tax - 2014		414,872	36.5	49,709.00	5.419489	269.40			
West Valley Fire	TOTAL	167,093	0.0	79,500.00	2.094571	166.52			
If 65 or over and this	If 65 or over and this is your primary residence, you may be								

If 65 or over, and this is your primary residence, you may be eligible for a Sr. Citizen exemption. You must apply by 3/1. For more information, call your assessor at 716/942-6016 Town Clerk/Tax Collector Office has been moved to the Front of the building. Please use front door.

MAY BE SUBJECT TO PAYMENT UNDER AG DIST LAW UNTIL 2017

Property description(s): 26/27 06 07

PENALTY SCHEDULE	Penalty/Interest	Amount	Total Due
Due By: 01/31/2014	0.00	1,493.44	1,493.44
02/28/2014	14.93	1,493.44	1,508.37
03/31/2014	29.87	1,493.44	1,523.31

TOTAL TAXES DUE

\$1,493.44

Apply For Third Party Notification By: 11/30/2014

CHECK BOX [] AND RETURN ENTIRE BILL FOR RECEIPT

2014 TOWN & COUNTY TAXES RECEIVER'S STUB

Pay By: 01/31/2014 0.00 1,493,44 02/28/2014 14.93 1,493.44 1,493.44 03/31/2014 29.87

1,493,44 1,508.37 1,523.31

Bill No. 001104 042200 10.003-2-25

Bank Code

TOTAL TAXES DUE

\$1,493.44

Schichtel George V Schichtel Mary 6787 Chestnut Ridge Rd Orchard Park, NY 14127

Town of:

School:

Property Address:

Ashford

Peters Rd

Griffith Institute



* For Fiscal Year 01/01/2014 to 12/31/2014

* Warrant Date 12/11/2013

Bill No. Sequence No.

35.05

001105 954

Page No. 1 of 1

MAKE CHECKS PAYABLE TO:

Patricia R Dashnaw, Tax Coll PO Box 306

West Valley, NY 14171

716-942-6016 ext 8

TO PAY IN PERSON

Ashford Community Center 9377 Route 240 West Valley Jan Tu/Th 8-5 W 5-7 Sat 9-11 Feb Tu 8-2 Th 12-5

Mar Tu 8-2 Th 12-5

Schichtel George V Schichtel Mary 6787 Chestnut Ridge Rd Orchard Park, NY 14127

SWIS S/B/L ADDRESS & LEGAL DESCRIPTION & CK DIGIT

10.004-1-29.2 042200

Address: Schwartz Rd & Edies Rd Rd

Town of: Ashford

Griffith Institute School:

NYS Tax & Finance School District Code:

20,400

62.00

32,903

105 - Vac farmland Roll Sect. 1

Parcel Acreage:

Account No. 0968

Bank Code

Estimated State Aid:

CNTY 19,991,024

TOWN 144,476

PROPERTY TAXPAYER'S BILL OF RIGHTS

The Total Assessed Value of this property is:

The Uniform Percentage of Value used to establish assessments in your municipality was: The assessor estimates the Full Market Value of this property as of July 1, 2012 was:

If you feel your assessment is too high, you have the right to seek a reduction in the future. For further information, please talk to your assessor or go to www.cattco.org/real_property. Please note that the period for filing complaints on the above assessment has passed.

Value Tax Purpose Full Value Estimate Value Exemption Exemption Tax Purpose Full Value Estimate Ag Dist 5,854 CO/TOWN/SCH 9,442

PROPERTY TAXES <u>Taxing Purpose</u>	Total Tax Levy	% Change From <u>Prior Year</u>	Taxable Assessed Value or Units	Rates per \$1000 or per Unit	Tax Amount		
County Tax - 2014	1,022,579	5.0	14,546.00	13.406789	195.02		
Medicaid	600,078	-2.0	14,546.00	7.867488	114.44		
Town Tax - 2014	414,872	36.5	14,546.00	5.419489	78.83		
West Valley Fire TOTAL	167,093	0.0	20,400.00	2.094571	42.73		
If 65 or over, and this is your primary residence, you may be							
1' 11 6 0 0''	37 4 1 1 2/1						

eligible for a Sr. Citizen exemption. You must apply by 3/1. For more information, call your assessor at 716/942-6016 Town Clerk/Tax Collector Office has been moved to the Front of the building. Please use front door.

MAY BE SUBJECT TO PAYMENT UNDER AG DIST LAW UNTIL 2017

Property description(s): 74 06 06

PENALTY SCHEDULE	Penalty/Interest	Amount	Total Due	TOTAL
Due By: 01/31/2014	0.00	431.02	431.02	TOTAL 7
02/28/2014	4.31	431.02	435.33	
03/31/2014	8.62	431.02	439.64	

TAXES DUE

\$431.02

Apply For Third Party Notification By: 11/30/2014

CHECK BOX [] AND RETURN ENTIRE BILL FOR RECEIPT

Bill No. 001105 2014 TOWN & COUNTY TAXES 042200 10.004-1-29.2 RECEIVER'S STUB Ashford Town of: 431.02 Bank Code Pay By: 01/31/2014 0.00 431.02 Griffith Institute School: 02/28/2014 4.31 431.02 435.33 Property Address: Schwartz Rd & Edies Rd Rd TOTAL TAXES DUE 03/31/2014 431.02 439.64 8.62 \$431.02

Schichtel George V Schichtel Mary 6787 Chestnut Ridge Rd Orchard Park, NY 14127



* For Fiscal Year 01/01/2014 to 12/31/2014

* Warrant Date 12/11/2013

Bill No. Sequence No.

001107 955

Page No.

1 of 1

MAKE CHECKS PAYABLE TO: TO PAY IN PERSON

Patricia R Dashnaw, Tax Coll

West Valley, NY 14171

PO Box 306

716-942-6016 ext 8

Ashford Community Center 9377 Route 240 West Valley Jan Tu/Th 8-5 W 5-7 Sat 9-11

Feb Tu 8-2 Th 12-5 Mar Tu 8-2 Th 12-5

Schichtel's Nursery Inc 7420 Peters Rd Springville, NY 14141

SWIS S/B/L ADDRESS & LEGAL DESCRIPTION & CK DIGIT

3.004-2-6.9 042200

Address: Bolton Rd Town of: Ashford

Griffith Institute School:

NYS Tax & Finance School District Code:

170 - Nursery Roll Sect. 1

Parcel Acreage: 541.85

Account No. 1589

Bank Code

Estimated State Aid:

267,400

431.290

62.00

CNTY 19,991,024 TOWN 144,476

PROPERTY TAXPAYER'S BILL OF RIGHTS

The Total Assessed Value of this property is:

The Uniform Percentage of Value used to establish assessments in your municipality was:

The assessor estimates the Full Market Value of this property as of July 1, 2012 was:

If you feel your assessment is too high, you have the right to seek a reduction in the future. For further information, please talk to your assessor or go to www.cattco.org/real_property. Please note that the period for filing complaints on the above assessment has passed.

Value Tax Purpose Full Value Estimate Value Exemption Exemption Tax Purpose Full Value Estimate Ag Dist 88,756 CO/TOWN/SCH 143,155

PROPERTY TAXES		% Change From	Taxable Assessed Value or Units	Rates per \$1000		
Taxing Purpose	Total Tax Levy	Prior Year		or per Unit	Tax Amount	
County Tax - 2014	1,022,579	5.0	178,644.00	13.406789	2,395.04	
Medicaid	600,078	-2.0	178,644.00	7.867488	1,405.48	
Town Tax - 2014	414,872	36.5	178,644.00	5.419489	968.16	
West Valley Fire TOTAL	167,093	0.0	267,400.00	2.094571	560.09	
If 65 or over, and this is your primary residence, you may be						
11 11 1 0 0 01.1	37 . 1 1 0/1					

eligible for a Sr. Citizen exemption. You must apply by 3/1. For more information, call your assessor at 716/942-6016 Town Clerk/Tax Collector Office has been moved to the Front of the building. Please use front door.

MAY BE SUBJECT TO PAYMENT UNDER AG DIST LAW UNTIL 2017

Property description(s): 40,41,48-6-6

PENALTY SCHEDULE	Penalty/Interest	Amount	Total Due	
Due By: 01/31/2014	0.00	5,328.77	5,328.77	TOTAL T
02/28/2014	53.29	5,328.77	5,382.06	
03/31/2014	106.58	5,328.77	5,435.35	

TAXES DUE

\$5,328.77

Apply For Third Party Notification By: 11/30/2014

CHECK BOX [] AND RETURN ENTIRE BILL FOR RECEIPT

2014 TOWN & COUNTY TAXES RECEIVER'S STUB

Pay By: 01/31/2014 0.00 5.328.77

5,328,77 02/28/2014 53.29 5,328.77 5,382.06 03/31/2014 106.58 5,435.35 5.328.77

Bank Code TOTAL TAXES DUE

Bill No.

042200

\$5,328.77

001107

3.004-2-6.9

Schichtel's Nursery Inc 7420 Peters Rd Springville, NY 14141

Town of:

School:

Property Address:

Ashford

Bolton Rd

Griffith Institute



* For Fiscal Year 01/01/2014 to 12/31/2014

* Warrant Date 12/11/2013

Bill No. Sequence No.

001108 956

Page No.

1 of 1

MAKE CHECKS PAYABLE TO:

Patricia R Dashnaw, Tax Coll PO Box 306

West Valley, NY 14171

716-942-6016 ext 8

TO PAY IN PERSON

Ashford Community Center 9377 Route 240 West Valley Jan Tu/Th 8-5 W 5-7 Sat 9-11 Feb Tu 8-2 Th 12-5

Mar Tu 8-2 Th 12-5

Schichtel's Nursery Inc 7420 Peters Rd Springville, NY 14141

SWIS S/B/L ADDRESS & LEGAL DESCRIPTION & CK DIGIT

10.003-2-22.3 042200 Address: 7420 Peters Rd Town of: Ashford

Griffith Institute School:

NYS Tax & Finance School District Code:

89,000

62.00

143.548

170 - Nursery Roll Sect. 1 9.85

Parcel Acreage: Account No. 1668

Bank Code

Estimated State Aid:

CNTY 19,991,024

TOWN 144,476

PROPERTY TAXPAYER'S BILL OF RIGHTS

The Total Assessed Value of this property is:

The Uniform Percentage of Value used to establish assessments in your municipality was:

The assessor estimates the Full Market Value of this property as of July 1, 2012 was:

If you feel your assessment is too high, you have the right to seek a reduction in the future. For further information, please talk to your assessor or go to www.cattco.org/real_property. Please note that the period for filing complaints on the above assessment has passed.

Exemption	Value	Tax Purpose	Full Value Estimate	Exemption	Value	Tax Purpose	Full Value Estimate
Exchiption	v aruc	Tux Turpose	I dii value Estillate	Excliption	v aruc	Tax Turpose	Tull value Estillate

PROPERTY TAXES <u>Taxing Purpose</u>	Total Tax Levy	% Change From <u>Prior Year</u>	Taxable Assessed Value or Units	Rates per \$1000 or per Unit	Tax Amount	
County Tax - 2014	1,022,579	5.0	89,000.00	13.406789	1,193.20	
Medicaid	600,078	-2.0	89,000.00	7.867488	700.21	
Town Tax - 2014	414,872	36.5	89,000.00	5.419489	482.33	
West Valley Fire TOTAL	167,093	0.0	89,000.00	2.094571	186.42	
If 65 or over, and this is your pri	mary residence, you may be					
eligible for a Sr. Citizen exemption. You must apply by 3/1.						
For more information, call your assessor at 716/942-6016						
Town Clerk/Tax Collector Office	e has been moved to the					

Property description(s): 26,6,7

Front of the building. Please use front door.

PENALTY SCHEDULE	Penaity/Interest	<u>Amount</u>	Total Due
Due By: 01/31/2014	0.00	2,562.16	2,562.16
02/28/2014	25.62	2,562.16	2,587.78
03/31/2014	51.24	2,562.16	2,613.40

TOTAL TAXES DUE

\$2,562.16

Apply For Third Party Notification By: 11/30/2014

7420 Peters Rd

CHECK BOX [] AND RETURN ENTIRE BILL FOR RECEIPT

2014 TOWN & COUNTY TAXES RECEIVER'S STUB Ashford Town of: School: Griffith Institute

Pay By: 01/31/2014 0.00 2,562,16 2,562.16 02/28/2014 25.62 2,562.16 2,587.78 03/31/2014 51.24 2,613.40 2,562.16

Schichtel's Nursery Inc 7420 Peters Rd Springville, NY 14141

Property Address:

Bill No. 001108

042200 10.003-2-22.3

Bank Code

TOTAL TAXES DUE

\$2,562.16

* For Fiscal Year 01/01/2014 to 12/31/2014

* Warrant Date 12/11/2013

Bill No. Sequence No.

001109

Page No. 1 of 1

957

MAKE CHECKS PAYABLE TO:

Patricia R Dashnaw, Tax Coll PO Box 306

West Valley, NY 14171

716-942-6016 ext 8

TO PAY IN PERSON

Ashford Community Center 9377 Route 240 West Valley Jan Tu/Th 8-5 W 5-7 Sat 9-11

Feb Tu 8-2 Th 12-5 Mar Tu 8-2 Th 12-5

Schindler Edwin T Schindler Kathleen 51 Chippewa Ct West Seneca, NY 14224

SWIS S/B/L ADDRESS & LEGAL DESCRIPTION & CK DIGIT

11.004-2-35.2 042200

Address: 10636 Beech Tree Rd

Town of: Ashford

West Valley Central School:

NYS Tax & Finance School District Code:

270 - Mfg housing Roll Sect. 1

Parcel Acreage: Account No.

15.000

62.00

24,194

Bank Code

CNTY 19,991,024 **Estimated State Aid:**

26.85

TOWN 144,476

PROPERTY TAXPAYER'S BILL OF RIGHTS

The Total Assessed Value of this property is:

The Uniform Percentage of Value used to establish assessments in your municipality was: The assessor estimates the Full Market Value of this property as of July 1, 2012 was:

If you feel your assessment is too high, you have the right to seek a reduction in the future. For further information,

please talk to your assessor or go to www.cattco.org/real_property. Please note that the period for filing complaints on the above assessment has passed.

Value Tax Purpose Full Value Estimate Value Exemption Exemption Tax Purpose Full Value Estimate

PROPERTY TAXES		% Change From	Taxable Assessed Value or Units	Rates per \$1000			
Taxing Purpose	Total Tax Levy	Prior Year		or per Unit	Tax Amount		
County Tax - 2014	1,022,579	5.0	15,000.00	13.406789	201.10		
Medicaid	600,078	-2.0	15,000.00	7.867488	118.01		
Town Tax - 2014	414,872	36.5	15,000.00	5.419489	81.29		
West Valley Fire TOTAL	167,093	0.0	15,000.00	2.094571	31.42		
If 65 or over, and this is your primary residence, you may be							
eligible for a Sr. Citizen exempt	ion. You must apply by 3/1.						
For more information, call your assessor at 716/942-6016							

Property description(s): 44/45 06 06

Front of the building. Please use front door.

Town Clerk/Tax Collector Office has been moved to the

PENALTY SCHEDULE	Penalty/Interest	<u>Amount</u>	Total Due
Due By: 01/31/2014	0.00	431.82	431.82
02/28/2014	4.32	431.82	436.14
03/31/2014	8.64	431.82	440.46

TOTAL TAXES DUE

\$431.82

Apply For Third Party Notification By: 11/30/2014

CHECK BOX [] AND RETURN ENTIRE BILL FOR RECEIPT

Bill No. 001109 2014 TOWN & COUNTY TAXES 042200 11.004-2-35.2 RECEIVER'S STUB Ashford Town of: Pay By: 01/31/2014 Bank Code 0.00 431.82 431.82 School: West Valley Central 02/28/2014 4.32 431.82 436.14 Property Address: 10636 Beech Tree Rd TOTAL TAXES DUE 03/31/2014 431.82 440.46 8.64 \$431.82

Schindler Edwin T Schindler Kathleen 51 Chippewa Ct West Seneca, NY 14224



* For Fiscal Year 01/01/2014 to 12/31/2014

* Warrant Date 12/11/2013

Bill No. Sequence No.

13.58

001110 958 1 of 1

Page No.

MAKE CHECKS PAYABLE TO:

Patricia R Dashnaw, Tax Coll PO Box 306

West Valley, NY 14171

716-942-6016 ext 8

TO PAY IN PERSON

Ashford Community Center 9377 Route 240 West Valley Jan Tu/Th 8-5 W 5-7 Sat 9-11 Feb Tu 8-2 Th 12-5

Mar Tu 8-2 Th 12-5

Schmelzinger Scott W 43 Cathedral Dr West Seneca, NY 14224

SWIS S/B/L ADDRESS & LEGAL DESCRIPTION & CK DIGIT

10.004-1-43 042200 Address: Edies Rd Town of: Ashford

Griffith Institute School:

NYS Tax & Finance School District Code:

14,300

62.00

23.065

322 - Rural vac>10 Roll Sect. 1

Parcel Acreage: Account No. 0166

Bank Code

Estimated State Aid:

CNTY 19,991,024

TOWN 144,476

PROPERTY TAXPAYER'S BILL OF RIGHTS

The Total Assessed Value of this property is:

The Uniform Percentage of Value used to establish assessments in your municipality was: The assessor estimates the Full Market Value of this property as of July 1, 2012 was:

If you feel your assessment is too high, you have the right to seek a reduction in the future. For further information, please talk to your assessor or go to www.cattco.org/real_property. Please note that the period for filing complaints

on the above assessment has passed.

Exemption	<u>Value</u>	Tax Purpose	Full Value Estimate	Exemption	Value	Tax Purpose	Full Value Estimate
------------------	--------------	-------------	---------------------	------------------	-------	-------------	---------------------

PROPERTY TAXES <u>Taxing Purpose</u>	Total Tax Levy	% Change From <u>Prior Year</u>	Taxable Assessed Value or Units	Rates per \$1000 or per Unit	Tax Amount	
County Tax - 2014	1,022,579	5.0	14,300.00	13.406789	191.72	
Medicaid	600,078	-2.0	14,300.00	7.867488	112.51	
Town Tax - 2014	414,872	36.5	14,300.00	5.419489	77.50	
West Valley Fire TOTAL	167,093	0.0	14,300.00	2.094571	29.95	
If 65 or over, and this is your p	rimary residence, you may be					
eligible for a Sr. Citizen exemption. You must apply by 3/1.						
For more information, call your assessor at 716/942-6016						
Town Clerk/Tax Collector Offi	ice has been moved to the					

Property description(s): 73 06 06

Front of the building. Please use front door.

tal Due	Amount	Penalty/Interest	PENALTY SCHEDULE
411.68	411.68	0.00	Due By: 01/31/2014
415.80	411.68	4.12	02/28/2014
419.91	411.68	8.23	03/31/2014

\$411.68

Apply For Third Party Notification By: 11/30/2014

TAXES DUE

CHECK BOX [] AND RETURN ENTIRE BILL FOR RECEIPT

Bill No. 001110 2014 TOWN & COUNTY TAXES 042200 RECEIVER'S STUB 10.004-1-43 Ashford Town of: Pay By: 01/31/2014 **Bank Code** 0.00 411.68 411.68 Griffith Institute School: 02/28/2014 4.12 411.68 415.80 Property Address: Edies Rd TOTAL TAXES DUE 411.68 03/31/2014 419.91 8.23 \$411.68

Schmelzinger Scott W 43 Cathedral Dr West Seneca, NY 14224



* For Fiscal Year 01/01/2014 to 12/31/2014

* Warrant Date 12/11/2013

Bill No. Sequence No.

001111

Page No.

959 1 of 1

MAKE CHECKS PAYABLE TO:

Patricia R Dashnaw, Tax Coll PO Box 306

West Valley, NY 14171

716-942-6016 ext 8

TO PAY IN PERSON

Ashford Community Center 9377 Route 240 West Valley Jan Tu/Th 8-5 W 5-7 Sat 9-11

Feb Tu 8-2 Th 12-5 Mar Tu 8-2 Th 12-5

Schmitt Theresa V 5382 Depot St PO Box 55 West Valley, NY 14171 SWIS S/B/L ADDRESS & LEGAL DESCRIPTION & CK DIGIT

29.007-2-17 042200 Address: 5382 Depot St Town of: Ashford

School: West Valley Central

NYS Tax & Finance School District Code: 210 - 1 Family Res Roll Sect. 1

58,600

62.00

94.516

Parcel Dimensions: 80.00 X 149.00

Account No.

Bank Code

Estimated State Aid:

CNTY 19,991,024

TOWN 144,476

PROPERTY TAXPAYER'S BILL OF RIGHTS The Total Assessed Value of this property is:

The Uniform Percentage of Value used to establish assessments in your municipality was: The assessor estimates the Full Market Value of this property as of July 1, 2012 was:

If you feel your assessment is too high, you have the right to seek a reduction in the future. For further information, please talk to your assessor or go to www.cattco.org/real_property. Please note that the period for filing complaints on the above assessment has passed.

eligible for a Sr. Citizen exemption. You must apply by 3/1. For more information, call your assessor at 716/942-6016 Town Clerk/Tax Collector Office has been moved to the

Value Tax Purpose Full Value Estimate Value Exemption Exemption Tax Purpose Full Value Estimate

PROPERTY TAXES Taxing Purpose	Total Tax Levy	% Change From <u>Prior Year</u>	Taxable Assessed Value or Units	Rates per \$1000 or per Unit	Tax Amount
County Tax - 2014	1,022,579	5.0	58,600.00	13.406789	785.64
Medicaid	600,078	-2.0	58,600.00	7.867488	461.03
Town Tax - 2014	414,872	36.5	58,600.00	5.419489	317.58
West Valley Fire TOTA	L 167,093	0.0	58,600.00	2.094571	122.74
West Valley Light TOTA	L 9,239	0.0	58,600.00	.743235	43.55
If 65 or over, and this is your	primary residence, you may be				

Property description(s): 14 05 06

Front of the building. Please use front door.

PENALTY SCHEDULE	Penalty/Interest	Amount	Total Due
Due By: 01/31/2014	0.00	1,730.54	1,730.54
02/28/2014	17.31	1,730.54	1,747.85
03/31/2014	34.61	1,730.54	1,765.15

TOTAL TAXES DUE

\$1,730.54

Apply For Third Party Notification By: 11/30/2014

5382 Depot St

CHECK BOX [] AND RETURN ENTIRE BILL FOR RECEIPT

2014 TOWN & COUNTY TAXES RECEIVER'S STUB Ashford Town of: School: West Valley Central

Pay By: 01/31/2014 0.00 1,730.54 1.730.54 02/28/2014 17.31 1,730.54 1,747.85 03/31/2014 1,730.54 1,765.15 34.61

TOTAL TAXES DUE

Bill No.

042200

Bank Code

\$1,730.54

001111

29.007-2-17

Schmitt Theresa V 5382 Depot St PO Box 55 West Valley, NY 14171

Property Address:



* For Fiscal Year 01/01/2014 to 12/31/2014

* Warrant Date 12/11/2013

Bill No. Sequence No.

7.83

001113

Page No.

960 1 of 1

MAKE CHECKS PAYABLE TO:

Patricia R Dashnaw, Tax Coll PO Box 306

716-942-6016 ext 8

West Valley, NY 14171

TO PAY IN PERSON

Ashford Community Center 9377 Route 240 West Valley Jan Tu/Th 8-5 W 5-7 Sat 9-11 Feb Tu 8-2 Th 12-5 Mar Tu 8-2 Th 12-5

Schneider Brian D 9848 Burns Hill Rd West Valley, NY 14171

SWIS S/B/L ADDRESS & LEGAL DESCRIPTION & CK DIGIT

20.004-1-10.6 042200

Address: 9848 Burns Hill Rd

Town of: Ashford

West Valley Central School:

NYS Tax & Finance School District Code:

46,500

62.00

75,000

210 - 1 Family Res Roll Sect. 1

Parcel Acreage: Account No.

Estimated State Aid:

Bank Code

CNTY 19,991,024

TOWN 144,476

PROPERTY TAXPAYER'S BILL OF RIGHTS

The Total Assessed Value of this property is:

The Uniform Percentage of Value used to establish assessments in your municipality was:

The assessor estimates the Full Market Value of this property as of July 1, 2012 was:

If you feel your assessment is too high, you have the right to seek a reduction in the future. For further information, please talk to your assessor or go to www.cattco.org/real_property. Please note that the period for filing complaints

on the above assessment has passed.

Exemption	Value	Tax Purpose	Full Value Estimate	Exemption	<u>Value</u>	Tax Purpose	Full Value Estimate

PROPERTY TAXES Taxing Purpose	Total Tax Levy	% Change From <u>Prior Year</u>	Taxable Assessed Value or Units	Rates per \$1000 or per Unit	Tax Amount	
County Tax - 2014	1,022,579	5.0	46,500.00	13.406789	623.42	
Medicaid	600,078	-2.0	46,500.00	7.867488	365.84	
Town Tax - 2014	414,872	36.5	46,500.00	5.419489	252.01	
West Valley Fire TOTA	L 167,093	0.0	46,500.00	2.094571	97.40	
If 65 or over, and this is your	primary residence, you may be					
eligible for a Sr. Citizen exemption. You must apply by 3/1.						
For more information, call your assessor at 716/942-6016						
Town Clerk/Tax Collector Of	fice has been moved to the					

Property description(s): 16 05 06

Front of the building. Please use front door.

PENALTY SCHEDULE	Penalty/Interest	Amount	Total Due	TOTAL TAVECDIE
Due By: 01/31/2014	0.00	1,338.67	1,338.67	TOTAL TAXES DUE
02/28/2014	13.39	1,338.67	1,352.06	
03/31/2014	26.77	1.338.67	1,365.44	

\$1,338.67

Apply For Third Party Notification By: 11/30/2014

CHECK BOX [] AND RETURN ENTIRE BILL FOR RECEIPT

Bill No. 001113 2014 TOWN & COUNTY TAXES 042200 20.004-1-10.6 RECEIVER'S STUB Town of: Ashford Pay By: 01/31/2014 **Bank Code** 0.00 1.338.67 1,338.67 School: West Valley Central 02/28/2014 13.39 1,338.67 1,352.06 Property Address: 9848 Burns Hill Rd TOTAL TAXES DUE 03/31/2014 26.77 1,338.67 1,365.44 \$1,338.67

Schneider Brian D 9848 Burns Hill Rd West Valley, NY 14171



* For Fiscal Year 01/01/2014 to 12/31/2014

* Warrant Date 12/11/2013

Bill No. Sequence No.

1.00

001114

Page No.

961 1 of 1

MAKE CHECKS PAYABLE TO:

Patricia R Dashnaw, Tax Coll PO Box 306

West Valley, NY 14171

716-942-6016 ext 8

TO PAY IN PERSON

Ashford Community Center 9377 Route 240 West Valley Jan Tu/Th 8-5 W 5-7 Sat 9-11 Feb Tu 8-2 Th 12-5

Mar Tu 8-2 Th 12-5

Schulz Janet 6535 Boberg Rd West Valley, NY 14171

SWIS S/B/L ADDRESS & LEGAL DESCRIPTION & CK DIGIT

10.004-1-21.1 042200 Address: 6535 Boberg Rd

Town of: Ashford

Griffith Institute School:

NYS Tax & Finance School District Code:

51,200

62.00

82.581

220 - 2 Family Res Roll Sect. 1

Parcel Acreage: Account No. 0065

Bank Code

Estimated State Aid:

CNTY 19,991,024

TOWN 144,476

PROPERTY TAXPAYER'S BILL OF RIGHTS

The Total Assessed Value of this property is:

The Uniform Percentage of Value used to establish assessments in your municipality was: The assessor estimates the Full Market Value of this property as of July 1, 2012 was:

If you feel your assessment is too high, you have the right to seek a reduction in the future. For further information, please talk to your assessor or go to www.cattco.org/real_property. Please note that the period for filing complaints

on the above assessment has passed.

Exemption	Value	Tax Purpose	Full Value Estimate	Exemption	Value	Tax Purpose	Full Value Estimate
Exchiption	v aruc	Tux Turpose	I dii value Estillate	Excliption	v aruc	Tax Turpose	Tull value Estillate

PROPERTY TAXES			% Change From	Taxable Assessed Value or Units	Rates per \$1000	
Taxing Purpose	<u>Te</u>	otal Tax Levy	Prior Year		<u>or per Unit</u>	Tax Amount
County Tax - 2014		1,022,579	5.0	51,200.00	13.406789	686.43
Medicaid		600,078	-2.0	51,200.00	7.867488	402.82
Town Tax - 2014		414,872	36.5	51,200.00	5.419489	277.48
West Valley Fire	ΓΟΤΑL	167,093	0.0	51,200.00	2.094571	107.24
If 65 or over, and this is	your primary resi	idence, you may be				
eligible for a Sr. Citizen	exemption. You	must apply by 3/1.				
For more information, c	all your assessor a	at 716/942-6016				
Town Clerk/Tax Collect	or Office has been	n moved to the				

Property description(s): 68 06 06

Front of the building. Please use front door.

PENALTY SCHEDULE	renaity/interest	Amount	Total Due
Due By: 01/31/2014	0.00	1,473.97	1,473.97
02/28/2014	14.74	1,473.97	1,488.71
03/31/2014	29.48	1,473.97	1,503.45

TOTAL TAXES DUE

\$1,473.97

Apply For Third Party Notification By: 11/30/2014

CHECK BOX [] AND RETURN ENTIRE BILL FOR RECEIPT

Bill No. 001114 2014 TOWN & COUNTY TAXES 042200 10.004-1-21.1 RECEIVER'S STUB Ashford Town of: Pay By: 01/31/2014 **Bank Code** 0.00 1,473.97 1,473.97 School: Griffith Institute 02/28/2014 14.74 1,473.97 1,488.71 Property Address: TOTAL TAXES DUE 6535 Boberg Rd 03/31/2014 29.48 1,473.97 1,503.45 \$1,473.97

Schulz Janet 6535 Boberg Rd West Valley, NY 14171



* For Fiscal Year 01/01/2014 to 12/31/2014

* Warrant Date 12/11/2013

Bill No. Sequence No.

001115

Page No.

962 1 of 2

MAKE CHECKS PAYABLE TO:

TO PAY IN PERSON

Patricia R Dashnaw, Tax Coll PO Box 306

West Valley, NY 14171

716-942-6016 ext 8

Ashford Community Center 9377 Route 240 West Valley Jan Tu/Th 8-5 W 5-7 Sat 9-11 Feb Tu 8-2 Th 12-5

Mar Tu 8-2 Th 12-5

Schulz Paul F

5410 Ashford Hollow Rd West Valley, NY 14171

SWIS S/B/L ADDRESS & LEGAL DESCRIPTION & CK DIGIT

29.011-1-20 042200

Address: 5410 Ashford Hollow Rd

Town of: Ashford

West Valley Central School:

NYS Tax & Finance School District Code:

210 - 1 Family Res Roll Sect. 1 **Parcel Dimensions:** 290.00 X 35.00

Account No.

Bank Code

CNTY 19,991,024 **Estimated State Aid:**

29,000

62.00

46,774

TOWN 144,476

PROPERTY TAXPAYER'S BILL OF RIGHTS

The Total Assessed Value of this property is:

The Uniform Percentage of Value used to establish assessments in your municipality was: The assessor estimates the Full Market Value of this property as of July 1, 2012 was:

If you feel your assessment is too high, you have the right to seek a reduction in the future. For further information, please talk to your assessor or go to www.cattco.org/real_property. Please note that the period for filing complaints

on the above assessment has passed.

Value Tax Purpose Full Value Estimate Value Exemption Exemption Tax Purpose Full Value Estimate

PROPERTY TAXES Taxing Purpose	Total Tax Levy	% Change From <u>Prior Year</u>	Taxable Assessed Value or Units	Rates per \$1000 or per Unit	Tax Amount
County Tax - 2014	1,022,579	5.0	29,000.00	13.406789	388.80
Medicaid	600,078	-2.0	29,000.00	7.867488	228.16
Town Tax - 2014	414,872	36.5	29,000.00	5.419489	157.17
School Relevy					441.62
West Valley Fire TOTA	AL 167,093	0.0	29,000.00	2.094571	60.74
West Valley Light TOTA	AL 9,239	0.0	29,000.00	.743235	21.55

If 65 or over, and this is your primary residence, you may be eligible for a Sr. Citizen exemption. You must apply by 3/1. For more information, call your assessor at 716/942-6016 Town Clerk/Tax Collector Office has been moved to the

Front of the building. Please use front door.

Taxes from one or more prior levies remain due and owing as of 12/10/12. For payment information contact the County Treasurers

Property description(s): 21/22 05 06

PENALTY SCHEDULE Penalty/Interest Amount

Due By:

Total Due

Apply For Third Party Notification By: 11/30/2014

CHECK BOX [] AND RETURN ENTIRE BILL FOR RECEIPT

2014 TOWN & COUNTY TAXES RECEIVER'S STUB

Ashford Town of:

School: West Valley Central Property Address: 5410 Ashford Hollow Rd

Schulz Paul F 5410 Ashford Hollow Rd West Valley, NY 14171

Pay By:

Bill No. 001115 042200 29.011-1-20

Bank Code

TOTAL TAXES DUE

\$1,298.04 ** Prior Taxes Due **



* For Fiscal Year 01/01/2014 to 12/31/2014

* Warrant Date 12/11/2013

Bill No. Sequence No.

001115 963

Page No.

2 of 2

MAKE CHECKS PAYABLE TO:

Patricia R Dashnaw, Tax Coll

PO Box 306

716-942-6016 ext 8

West Valley, NY 14171

TO PAY IN PERSON

Ashford Community Center 9377 Route 240 West Valley Jan Tu/Th 8-5 W 5-7 Sat 9-11

Feb Tu 8-2 Th 12-5 Mar Tu 8-2 Th 12-5

Schulz Paul F

5410 Ashford Hollow Rd West Valley, NY 14171

SWIS S/B/L ADDRESS & LEGAL DESCRIPTION & CK DIGIT

29.011-1-20 042200

Address: 5410 Ashford Hollow Rd

Town of: Ashford

West Valley Central School:

NYS Tax & Finance School District Code:

210 - 1 Family Res Roll Sect. 1 290.00 X 35.00

Parcel Dimensions: Account No.

Bank Code

Estimated State Aid:

CNTY 19,991,024

TOWN 144,476

PROPERTY TAXPAYER'S BILL OF RIGHTS

The Total Assessed Value of this property is:

The Uniform Percentage of Value used to establish assessments in your municipality was:

The assessor estimates the Full Market Value of this property as of July 1, 2012 was:

If you feel your assessment is too high, you have the right to seek a reduction in the future. For further information, please talk to your assessor or go to www.cattco.org/real_property. Please note that the period for filing complaints

on the above assessment has passed.

Exemption

Value Tax Purpose Full Value Estimate

Exemption

Value Tax Purpose

29,000

62.00

46,774

Full Value Estimate

PROPERTY TAXES

Taxing Purpose

Total Tax Levy

% Change From **Prior Year**

Taxable Assessed Value or Units

Rates per \$1000 or per Unit

Tax Amount

Property description(s): 21/22 05 06

Penalty/Interest	<u>Amount</u>	Total Due
0.00	1,298.04	1,298.04
12.98	1,298.04	1,311.02
25.96	1,298.04	1,324.00
	0.00 12.98	0.00 1,298.04 12.98 1,298.04

TOTAL TAXES DUE

\$1,298.04

Apply For Third Party Notification By: 11/30/2014

CHECK BOX [] AND RETURN ENTIRE BILL FOR RECEIPT

2014 TOWN & COUNTY TAXES RECEIVER'S STUB

Pay By: 01/31/2014 0.00

> 02/28/2014 12.98 03/31/2014 25.96

1,298.04 1,298.04 1,298.04 1,298.04 1,311.02 1,324.00

Bill No. 001115 042200 29.011-1-20

Bank Code

TOTAL TAXES DUE \$1,298.04

** Prior Taxes Due **

Schulz Paul F 5410 Ashford Hollow Rd West Valley, NY 14171

Town of:

School:

Property Address:

Ashford

West Valley Central

5410 Ashford Hollow Rd



* For Fiscal Year 01/01/2014 to 12/31/2014

* Warrant Date 12/11/2013

Bill No. Sequence No.

001116 964

Page No.

1 of 2

MAKE CHECKS PAYABLE TO:

Patricia R Dashnaw, Tax Coll PO Box 306

West Valley, NY 14171

716-942-6016 ext 8

TO PAY IN PERSON

Ashford Community Center 9377 Route 240 West Valley Jan Tu/Th 8-5 W 5-7 Sat 9-11

Feb Tu 8-2 Th 12-5 Mar Tu 8-2 Th 12-5

Schulze Elizabeth M 5453 Dole St

West Valley, NY 14171

SWIS S/B/L ADDRESS & LEGAL DESCRIPTION & CK DIGIT

29.011-1-2 042200 Address: 5453 Dole St Town of: Ashford

West Valley Central School:

NYS Tax & Finance School District Code:

43,000

62.00

69.355

220 - 2 Family Res Roll Sect. 1 **Parcel Dimensions:** 255.00 X 148.00

Account No.

Bank Code

Estimated State Aid:

CNTY 19,991,024

TOWN 144,476

PROPERTY TAXPAYER'S BILL OF RIGHTS

The Total Assessed Value of this property is:

The Uniform Percentage of Value used to establish assessments in your municipality was:

The assessor estimates the Full Market Value of this property as of July 1, 2012 was:

If you feel your assessment is too high, you have the right to seek a reduction in the future. For further information, please talk to your assessor or go to www.cattco.org/real_property. Please note that the period for filing complaints

on the above assessment has passed.

Value Tax Purpose Full Value Estimate Value Exemption Exemption Tax Purpose Full Value Estimate

PROPERTY TAXES <u>Taxing Purpose</u>	<u>S</u>	Total Tax Levy	% Change From <u>Prior Year</u>	Taxable Assessed Value or Units	Rates per \$1000 or per Unit	Tax Amount
County Tax - 2014		1,022,579	5.0	43,000.00	13.406789	576.49
Medicaid		600,078	-2.0	43,000.00	7.867488	338.30
Town Tax - 2014		414,872	36.5	43,000.00	5.419489	233.04
School Relevy						1,034.70
West Valley Fire	TOTAL	167,093	0.0	43,000.00	2.094571	90.07
West Valley Light	TOTAL	9,239	0.0	38,700.00	.743235	28.76
70.57						

If 65 or over, and this is your primary residence, you may be eligible for a Sr. Citizen exemption. You must apply by 3/1. For more information, call your assessor at 716/942-6016

Town Clerk/Tax Collector Office has been moved to the

Front of the building. Please use front door.

Taxes from one or more prior levies remain due and owing as of 12/10/12. For payment information contact the County Treasurers

Property description(s): 22 05 06

PENALTY SCHEDULE Penalty/Interest

Amount

Total Due

Due By:

Apply For Third Party Notification By: 11/30/2014

CHECK BOX [] AND RETURN ENTIRE BILL FOR RECEIPT

2014 TOWN & COUNTY TAXES RECEIVER'S STUB

Ashford Town of: School:

West Valley Central Property Address:

5453 Dole St

Schulze Elizabeth M 5453 Dole St West Valley, NY 14171 Pay By:

Bill No. 001116 042200 29.011-1-2

Bank Code

TOTAL TAXES DUE \$2,301.36

** Prior Taxes Due **



* For Fiscal Year 01/01/2014 to 12/31/2014

* Warrant Date 12/11/2013

Bill No. Sequence No.

001116 965

Page No.

2 of 2

MAKE CHECKS PAYABLE TO:

Patricia R Dashnaw, Tax Coll

PO Box 306

West Valley, NY 14171

716-942-6016 ext 8

TO PAY IN PERSON

Ashford Community Center 9377 Route 240 West Valley Jan Tu/Th 8-5 W 5-7 Sat 9-11

Feb Tu 8-2 Th 12-5 Mar Tu 8-2 Th 12-5

Schulze Elizabeth M 5453 Dole St

West Valley, NY 14171

SWIS S/B/L ADDRESS & LEGAL DESCRIPTION & CK DIGIT

29.011-1-2 042200 Address: 5453 Dole St Town of: Ashford

West Valley Central School:

NYS Tax & Finance School District Code:

43,000

62.00

220 - 2 Family Res Roll Sect. 1 **Parcel Dimensions:** 255.00 X 148.00

Account No.

Bank Code

Estimated State Aid:

CNTY 19,991,024

TOWN 144,476

PROPERTY TAXPAYER'S BILL OF RIGHTS

The Total Assessed Value of this property is:

The Uniform Percentage of Value used to establish assessments in your municipality was:

The assessor estimates the Full Market Value of this property as of July 1, 2012 was:

69.355 If you feel your assessment is too high, you have the right to seek a reduction in the future. For further information, please talk to your assessor or go to www.cattco.org/real_property. Please note that the period for filing complaints

on the above assessment has passed.

Exemption

Value Tax Purpose Full Value Estimate

Exemption

Value Tax Purpose

Full Value Estimate

PROPERTY TAXES

Taxing Purpose

Total Tax Levy

% Change From **Prior Year**

Taxable Assessed Value or Units

Rates per \$1000 or per Unit

Tax Amount

Property description(s): 22 05 06

PENALTY SCHEDULE	Penalty/Interest	Amount	Total Due	
Due By: 01/31/2014	0.00	2,301.36	2,301.36	
02/28/2014	23.01	2,301.36	2,324.37	
03/31/2014	46.03	2,301.36	2,347.39	

TOTAL TAXES DUE

\$2,301.36

CHECK BOX [] AND RETURN ENTIRE BILL FOR RECEIPT

2014 TOWN & COUNTY TAXES RECEIVER'S STUB

Pay By: 01/31/2014

02/28/2014 03/31/2014

0.00 2.301.36 23.01 2,301.36 46.03 2,301.36 2,301.36 2,324.37 2,347.39

Bill No. 001116 042200 29.011-1-2

Bank Code

TOTAL TAXES DUE \$2,301.36

** Prior Taxes Due **

Schulze Elizabeth M 5453 Dole St West Valley, NY 14171

Town of:

School:

Property Address:

Ashford

5453 Dole St

West Valley Central



Apply For Third Party Notification By: 11/30/2014

* For Fiscal Year 01/01/2014 to 12/31/2014

* Warrant Date 12/11/2013

Bill No. Sequence No. Page No.

001117 966

1 of 1

MAKE CHECKS PAYABLE TO:

Patricia R Dashnaw, Tax Coll PO Box 306

West Valley, NY 14171

716-942-6016 ext 8

TO PAY IN PERSON Ashford Community Center

9377 Route 240 West Valley Jan Tu/Th 8-5 W 5-7 Sat 9-11

Feb Tu 8-2 Th 12-5 Mar Tu 8-2 Th 12-5

Schumacher Cecelia M Bernhoft Cheryl Trstee 9269 Rte 240 PO Box 244

West Valley, NY 14171

SWIS S/B/L ADDRESS & LEGAL DESCRIPTION & CK DIGIT

29.007-1-1 042200

Address: 5396 Williams St

Town of: Ashford

West Valley Central School:

NYS Tax & Finance School District Code:

210 - 1 Family Res Roll Sect. 1

Parcel Dimensions:

100.00 X 159.00

Account No.

Bank Code

Estimated State Aid:

CNTY 19,991,024 TOWN 144,476

The Total Assessed Value of this property is: 62,700 The Uniform Percentage of Value used to establish assessments in your municipality was: 62.00 The assessor estimates the Full Market Value of this property as of July 1, 2012 was: 101.129

If you feel your assessment is too high, you have the right to seek a reduction in the future. For further information, please talk to your assessor or go to www.cattco.org/real_property. Please note that the period for filing complaints

on the above assessment has passed.

PROPERTY TAXPAYER'S BILL OF RIGHTS

Value Tax Purpose Full Value Estimate Value Exemption Exemption Tax Purpose Full Value Estimate

PROPERTY TAXES <u>Taxing Purpose</u>	Total Tax Levy	% Change From <u>Prior Year</u>	Taxable Assessed Value or Units	Rates per \$1000 or per Unit	Tax Amount
County Tax - 2014	1,022,579	5.0	62,700.00	13.406789	840.61
Medicaid	600,078	-2.0	62,700.00	7.867488	493.29
Town Tax - 2014	414,872	36.5	62,700.00	5.419489	339.80
West Valley Fire TOTAL	167,093	0.0	62,700.00	2.094571	131.33
West Valley Light TOTAL	9,239	0.0	62,700.00	.743235	46.60
If 65 or over, and this is your primary	residence, you may be				

eligible for a Sr. Citizen exemption. You must apply by 3/1. For more information, call your assessor at 716/942-6016 Town Clerk/Tax Collector Office has been moved to the Front of the building. Please use front door.

Property description(s): 15 05 06 2013 BAR

PENALTY SCHEDULE	Penalty/Interest	Amount	Total Due	TOTAL TAVES DIE
Due By: 01/31/2014	0.00	1,851.63	1,851.63	TOTAL TAXES DUE
02/28/2014	18.52	1,851.63	1,870.15	
03/31/2014	37.03	1,851.63	1,888.66	

\$1,851.63

Apply For Third Party Notification By: 11/30/2014

CHECK BOX [] AND RETURN ENTIRE BILL FOR RECEIPT

Bill No. 001117 2014 TOWN & COUNTY TAXES 042200 RECEIVER'S STUB 29.007-1-1 Ashford Town of: Pay By: 01/31/2014 **Bank Code** 0.00 1.851.63 1.851.63 School: West Valley Central 02/28/2014 18.52 1,851.63 1,870.15 Property Address: 5396 Williams St TOTAL TAXES DUE 1,851.63 03/31/2014 37.03 1,888.66 \$1,851.63

Schumacher Cecelia M Bernhoft Cheryl Trstee 9269 Rte 240 PO Box 244 West Valley, NY 14171



* For Fiscal Year 01/01/2014 to 12/31/2014

* Warrant Date 12/11/2013

Bill No. Sequence No.

25.80

001118 967

Page No.

1 of 1

MAKE CHECKS PAYABLE TO:

Patricia R Dashnaw, Tax Coll

PO Box 306

West Valley, NY 14171

716-942-6016 ext 8

TO PAY IN PERSON

Ashford Community Center 9377 Route 240 West Valley Jan Tu/Th 8-5 W 5-7 Sat 9-11

Feb Tu 8-2 Th 12-5 Mar Tu 8-2 Th 12-5

Schumacher Chad G Schumacher Valeri M 9279 Dutch Hill Rd West Valley, NY 14171

SWIS S/B/L ADDRESS & LEGAL DESCRIPTION & CK DIGIT

28.002-2-2.2 042200

Address: 9279 Dutch Hill Rd

Town of: Ashford

West Valley Central School:

NYS Tax & Finance School District Code:

54,400

62.00

87,742

240 - Rural res Roll Sect. 1

Parcel Acreage: Account No. 1383

Bank Code

Estimated State Aid:

CNTY 19,991,024

TOWN 144,476

PROPERTY TAXPAYER'S BILL OF RIGHTS

The Total Assessed Value of this property is:

Town Clerk/Tax Collector Office has been moved to the

Front of the building. Please use front door.

The Uniform Percentage of Value used to establish assessments in your municipality was: The assessor estimates the Full Market Value of this property as of July 1, 2012 was:

If you feel your assessment is too high, you have the right to seek a reduction in the future. For further information, please talk to your assessor or go to www.cattco.org/real_property. Please note that the period for filing complaints on the above assessment has passed.

Value Tax Purpose Full Value Estimate Exemption Exemption Value Tax Purpose Full Value Estimate Cvet C/t 12,400 COUNTY/TOWN 20,000 Dvet C/t 2.720 COUNTY/TOWN 4,387

PROPERTY TAXES			% Change From	Taxable Assessed Value or Units	Rates per \$1000	
Taxing Purpose	<u>T</u>	otal Tax Levy	<u>Prior Year</u>		<u>or per Unit</u>	Tax Amount
County Tax - 2014		1,022,579	5.0	39,280.00	13.406789	526.62
Medicaid		600,078	-2.0	39,280.00	7.867488	309.03
Town Tax - 2014		414,872	36.5	39,280.00	5.419489	212.88
West Valley Fire To	OTAL	167,093	0.0	54,400.00	2.094571	113.94
If 65 or over, and this is y	your primary res	idence, you may be				
eligible for a Sr. Citizen e	exemption. You	must apply by 3/1.				
For more information, cal	ll your assessor	at 716/942-6016				

Property description(s): 46 05 06

Penalty/Interest	Amount	<u> 1 otal Due</u>
0.00	1,162.47	1,162.47
11.62	1,162.47	1,174.09
23.25	1,162.47	1,185.72
	0.00 11.62	0.00 1,162.47 11.62 1,162.47

TOTAL TAXES DUE

\$1,162.47

Apply For Third Party Notification By: 11/30/2014

CHECK BOX [] AND RETURN ENTIRE BILL FOR RECEIPT

Bill No. 2014 TOWN & COUNTY TAXES 001118 042200 28.002-2-2.2 RECEIVER'S STUB Ashford Town of: Pay By: 01/31/2014 **Bank Code** 0.00 1.162.47 1.162.47 School: West Valley Central 02/28/2014 11.62 1,162.47 1,174.09 Property Address: 9279 Dutch Hill Rd TOTAL TAXES DUE 03/31/2014 1,162.47 1,185.72 23.25 \$1,162.47

Schumacher Chad G Schumacher Valeri M 9279 Dutch Hill Rd West Valley, NY 14171



* For Fiscal Year 01/01/2014 to 12/31/2014

* Warrant Date 12/11/2013

Bill No. Sequence No.

10.00

001119

968

Page No. 1 of 1

MAKE CHECKS PAYABLE TO:

Patricia R Dashnaw, Tax Coll PO Box 306

West Valley, NY 14171

716-942-6016 ext 8

TO PAY IN PERSON

Ashford Community Center 9377 Route 240 West Valley Jan Tu/Th 8-5 W 5-7 Sat 9-11

Feb Tu 8-2 Th 12-5 Mar Tu 8-2 Th 12-5

Schumacher Craig W Vella Mary 5350 Townline Rd

West Valley, NY 14171

SWIS S/B/L ADDRESS & LEGAL DESCRIPTION & CK DIGIT

29.004-1-13.8 042200

Address: 5350 Town Line Rd

Town of: Ashford

West Valley Central School:

NYS Tax & Finance School District Code:

105,000

169,355

62.00

240 - Rural res Roll Sect. 1

Parcel Acreage:

Account No. 1533

Bank Code

Estimated State Aid:

CNTY 19,991,024

TOWN 144,476

PROPERTY TAXPAYER'S BILL OF RIGHTS

The Total Assessed Value of this property is:

The Uniform Percentage of Value used to establish assessments in your municipality was: The assessor estimates the Full Market Value of this property as of July 1, 2012 was:

If you feel your assessment is too high, you have the right to seek a reduction in the future. For further information, please talk to your assessor or go to www.cattco.org/real_property. Please note that the period for filing complaints

on the above assessment has passed.

Town Clerk/Tax Collector Office has been moved to the

Front of the building. Please use front door.

Exemption	<u>Value</u>	Tax Purpose	Full Value Estimate	<u>Exemption</u>	<u>Value</u>	Tax Purpose	Full Value Estimate

PROPERTY TAXES Taxing Purpose	Total Tax Levy	% Change From <u>Prior Year</u>	Taxable Assessed Value or Units	Rates per \$1000 or per Unit	Tax Amount
County Tax - 2014	1,022,579	5.0	105,000.00	13.406789	1,407.71
Medicaid	600,078	-2.0	105,000.00	7.867488	826.09
Town Tax - 2014	414,872	36.5	105,000.00	5.419489	569.05
West Valley Fire TOTA	AL 167,093	0.0	105,000.00	2.094571	219.93
If 65 or over, and this is your primary residence, you may be					
eligible for a Sr. Citizen exemption. You must apply by 3/1.					
For more information, call your assessor at 716/942-6016					

Property description(s): 12 05 06

PENALTY SCHEDULE	renaity/interest	Amount	10tai Due
Due By: 01/31/2014	0.00	3,022.78	3,022.78
02/28/2014	30.23	3,022.78	3,053.01
03/31/2014	60.46	3,022.78	3,083.24

TOTAL TAXES DUE

\$3,022.78

Apply For Third Party Notification By: 11/30/2014

CHECK BOX [] AND RETURN ENTIRE BILL FOR RECEIPT

2014 TOWN & COUNTY TAXES RECEIVER'S STUB

Pay By: 01/31/2014 0.00 3.022.78 3,022,78 02/28/2014 30.23 3,022.78 3,053.01 03/31/2014 60.46 3,022.78 3.083.24

TOTAL TAXES DUE

042200 29.004-1-13.8

Bill No.

Bank Code

\$3,022.78

001119

Schumacher Craig W Vella Mary 5350 Townline Rd West Valley, NY 14171

Town of:

School:

Ashford

Property Address: 5350 Town Line Rd

West Valley Central



* For Fiscal Year 01/01/2014 to 12/31/2014

* Warrant Date 12/11/2013

Bill No. Sequence No.

001120

Page No.

969

1 of 1

MAKE CHECKS PAYABLE TO:

Patricia R Dashnaw, Tax Coll PO Box 306

West Valley, NY 14171

716-942-6016 ext 8

TO PAY IN PERSON

Ashford Community Center 9377 Route 240 West Valley Jan Tu/Th 8-5 W 5-7 Sat 9-11

Feb Tu 8-2 Th 12-5 Mar Tu 8-2 Th 12-5

Schumacher Craig W Vella Mary H 5350 Townline Rd West Valley, NY 14171

SWIS S/B/L ADDRESS & LEGAL DESCRIPTION & CK DIGIT

29.004-1-13.9 042200 Address: Townline Rd Town of: Ashford

West Valley Central School:

NYS Tax & Finance School District Code:

314 - Rural vac<10 Roll Sect. 1 Parcel Acreage: 5.85

Account No. 1664

Bank Code

CNTY 19,991,024 **Estimated State Aid:**

7,300

62.00

11.774

TOWN 144,476

PROPERTY TAXPAYER'S BILL OF RIGHTS

The Total Assessed Value of this property is:

The Uniform Percentage of Value used to establish assessments in your municipality was: The assessor estimates the Full Market Value of this property as of July 1, 2012 was:

If you feel your assessment is too high, you have the right to seek a reduction in the future. For further information, please talk to your assessor or go to www.cattco.org/real_property. Please note that the period for filing complaints

on the above assessment has passed.

Town Clerk/Tax Collector Office has been moved to the

Front of the building. Please use front door.

Exemption	<u>Value Tax Purpose Fu</u>	ll Value Estimate	<u>Exemption</u>	Value	Tax Purpose	Full Value Estimate
Ag Dist	5,781 CO/TOWN/SCH	9,324				

PROPERTY TAXES		% Change From	Taxable Assessed Value or Units	Rates per \$1000	
Taxing Purpose	Total Tax Le			or per Unit	Tax Amount
County Tax - 2014	1,022,5	79 5.0	1,519.00	13.406789	20.36
Medicaid	600,0	78 -2.0	1,519.00	7.867488	11.95
Town Tax - 2014	414,8	72 36.5	1,519.00	5.419489	8.23
West Valley Fire TO	OTAL 167,0	93 0.0	7,300.00	2.094571	15.29
If 65 or over, and this is your primary residence, you may be					
eligible for a Sr. Citizen exemption. You must apply by 3/1.					
For more information, call your assessor at 716/942-6016					

MAY BE SUBJECT TO PAYMENT UNDER AG DIST LAW UNTIL 2017

Property description(s): 12-5-6

PENALTY SCHEDULE	Penalty/Interest	Amount	Total Due	TOTAL TAVECDUE	¢== 02
Due By: 01/31/2014	0.00	55.83	55.83	TOTAL TAXES DUE	\$55.83
02/28/2014	0.56	55.83	56.39		
03/31/2014	1.12	55.83	56.95		

Apply For Third Party Notification By: 11/30/2014

CHECK BOX [] AND RETURN ENTIRE BILL FOR RECEIPT

Bill No. 001120 2014 TOWN & COUNTY TAXES 042200 29.004-1-13.9 RECEIVER'S STUB Ashford Town of: Pay By: 01/31/2014 **Bank Code** 0.00 55.83 55.83 School: West Valley Central 02/28/2014 0.56 55.83 56.39 Property Address: Townline Rd TOTAL TAXES DUE 03/31/2014 55.83 56.95 1.12 \$55.83

Schumacher Craig W Vella Mary H 5350 Townline Rd West Valley, NY 14171



* For Fiscal Year 01/01/2014 to 12/31/2014

* Warrant Date 12/11/2013

Bill No. Sequence No.

66.94

001121 970 1 of 1

Page No.

MAKE CHECKS PAYABLE TO: TO PAY IN PERSON

Patricia R Dashnaw, Tax Coll

PO Box 306

West Valley, NY 14171

716-942-6016 ext 8

Ashford Community Center 9377 Route 240 West Valley Jan Tu/Th 8-5 W 5-7 Sat 9-11 Feb Tu 8-2 Th 12-5

Mar Tu 8-2 Th 12-5

Schumacher Richard Schumacher Roy J 54 S Main St

Franklinville, NY 14737-1214

SWIS S/B/L ADDRESS & LEGAL DESCRIPTION & CK DIGIT

19.002-1-29 042200

Address: Us Rte 219 Town of: Ashford

West Valley Central School:

NYS Tax & Finance School District Code:

323 - Vacant rural Roll Sect. 1

Parcel Acreage:

Account No.

Bank Code

CNTY 19,991,024 **Estimated State Aid:** 27,600

62.00

44.516

TOWN 144,476

PROPERTY TAXPAYER'S BILL OF RIGHTS

The Total Assessed Value of this property is:

The Uniform Percentage of Value used to establish assessments in your municipality was:

The assessor estimates the Full Market Value of this property as of July 1, 2012 was:

If you feel your assessment is too high, you have the right to seek a reduction in the future. For further information, please talk to your assessor or go to www.cattco.org/real_property. Please note that the period for filing complaints on the above assessment has passed.

Exemption	<u>Value</u> <u>Tax Purpose</u> <u>Full V</u>	Value Estimate	Exemption	Value	Tax Purpose	Full Value Estimate
Ag Dist	10,252 CO/TOWN/SCH	16,535				

PROPERTY TAXES <u>Taxing Purpose</u>	Total Tax Levy	% Change From <u>Prior Year</u>	Taxable Assessed Value or Units	Rates per \$1000 or per Unit	Tax Amount
County Tax - 2014	1,022,579	5.0	17,348.00	13.406789	232.58
Medicaid	600,078	-2.0	17,348.00	7.867488	136.49
Town Tax - 2014	414,872	36.5	17,348.00	5.419489	94.02
West Valley Fire TOTAL	167,093	0.0	27,600.00	2.094571	57.81
If 65 or over, and this is your prima	ary residence, you may be				

eligible for a Sr. Citizen exemption. You must apply by 3/1. For more information, call your assessor at 716/942-6016 Town Clerk/Tax Collector Office has been moved to the Front of the building. Please use front door.

MAY BE SUBJECT TO PAYMENT UNDER AG DIST LAW UNTIL 2017

Property description(s): 71/75 06 06 L/P 917-84

PENALTY SCHEDULE	Penalty/Interest	<u>Amount</u>	Total Due
Due By: 01/31/2014	0.00	520.90	520.90
02/28/2014	5.21	520.90	526.11
03/31/2014	10.42	520.90	531.32

TOTAL TAXES DUE

\$520.90

001121

Apply For Third Party Notification By: 11/30/2014

CHECK BOX [] AND RETURN ENTIRE BILL FOR RECEIPT

2014 TOWN & COUNTY TAXES RECEIVER'S STUB

520.90 Bank Code Pay By: 01/31/2014 0.00 520.90 02/28/2014 5.21 520.90 526.11 03/31/2014 10.42

TOTAL TAXES DUE

042200 19.002-1-29

520.90 531.32 \$520.90

Bill No.

Schumacher Richard Schumacher Roy J 54 S Main St

Town of:

School:

Property Address:



Franklinville, NY 14737-1214

Ashford

Us Rte 219

West Valley Central

* For Fiscal Year 01/01/2014 to 12/31/2014

* Warrant Date 12/11/2013

Bill No. Sequence No.

001122

Page No.

MAKE CHECKS PAYABLE TO:

Patricia R Dashnaw, Tax Coll PO Box 306

West Valley, NY 14171

716-942-6016 ext 8

Ashford Community Center 9377 Route 240 West Valley Jan Tu/Th 8-5 W 5-7 Sat 9-11 Feb Tu 8-2 Th 12-5

Mar Tu 8-2 Th 12-5

TO PAY IN PERSON

Schumacher Richard Schumacher Roy J

54 S Main St

Franklinville, NY 14737-1214

SWIS S/B/L ADDRESS & LEGAL DESCRIPTION & CK DIGIT

19.004-1-2 042200

Address: 9913 Us Rte 219

Town of: Ashford

School: West Valley Central

NYS Tax & Finance School District Code:

64,000

62.00

240 - Rural res Roll Sect. 1

77.77

Parcel Acreage:

Account No. 0318

Bank Code

Estimated State Aid:

CNTY 19,991,024

TOWN 144,476

PROPERTY TAXPAYER'S BILL OF RIGHTS

The Total Assessed Value of this property is:

The Uniform Percentage of Value used to establish assessments in your municipality was:

The assessor estimates the Full Market Value of this property as of July 1, 2012 was:

103,226 If you feel your assessment is too high, you have the right to seek a reduction in the future. For further information, please talk to your assessor or go to www.cattco.org/real_property. Please note that the period for filing complaints

on the above assessment has passed.

Value Tax Purpose Full Value Estimate Value Exemption Exemption Tax Purpose Full Value Estimate Ag Dist 10,743 CO/TOWN/SCH 17,327

PROPERTY TAXES <u>Taxing Purpose</u>	Total Tax Levy	% Change From <u>Prior Year</u>	Taxable Assessed Value or Units	Rates per \$1000 or per Unit	Tax Amount
County Tax - 2014	1,022,579	5.0	53,257.00	13.406789	714.01
Medicaid	600,078	-2.0	53,257.00	7.867488	419.00
Town Tax - 2014	414,872	36.5	53,257.00	5.419489	288.63
West Valley Fire TO	TAL 167,093	0.0	64,000.00	2.094571	134.05
If 65 or over and this is you	ur primary residence, you may b	he			

If 65 or over, and this is your primary residence, you may be eligible for a Sr. Citizen exemption. You must apply by 3/1. For more information, call your assessor at 716/942-6016 Town Clerk/Tax Collector Office has been moved to the Front of the building. Please use front door.

MAY BE SUBJECT TO PAYMENT UNDER AG DIST LAW UNTIL 2017

L/P 917-84 Property description(s): 01/08 05/06 07

PENALTY SCHEDULE	Penalty/Interest	Amount	Total Due
Due By: 01/31/2014	0.00	1,555.69	1,555.69
02/28/2014	15.56	1,555.69	1,571.25
03/31/2014	31.11	1,555.69	1,586.80

TOTAL TAXES DUE

\$1,555.69

Apply For Third Party Notification By: 11/30/2014

CHECK BOX [] AND RETURN ENTIRE BILL FOR RECEIPT

2014 TOWN & COUNTY TAXES

RECEIVER'S STUB Pay By: 01/31/2014 0.00

1,555.69 1,555.69 02/28/2014 15.56 1,555.69 1,571.25 03/31/2014 31.11 1,555.69 1,586.80

Bank Code

042200

Bill No.

TOTAL TAXES DUE

\$1,555.69

001122

19.004-1-2

Schumacher Richard Schumacher Roy J 54 S Main St Franklinville, NY 14737-1214

Town of:

School:

Property Address:

Ashford

West Valley Central

9913 Us Rte 219



* For Fiscal Year 01/01/2014 to 12/31/2014

* Warrant Date 12/11/2013

Bill No. Sequence No. Page No.

001123

972 1 of 1

SWIS S/B/L ADDRESS & LEGAL DESCRIPTION & CK DIGIT

MAKE CHECKS PAYABLE TO:

Patricia R Dashnaw, Tax Coll PO Box 306

West Valley, NY 14171

716-942-6016 ext 8

TO PAY IN PERSON Ashford Community Center 9377 Route 240 West Valley Jan Tu/Th 8-5 W 5-7 Sat 9-11

Feb Tu 8-2 Th 12-5 Mar Tu 8-2 Th 12-5

Schumacher Richard Schumacher Roy J

54 S Main St

Franklinville, NY 14737-1214

19.004-1-5 042200 Address: Dutch Hill Rd Town of: Ashford

West Valley Central School:

NYS Tax & Finance School District Code:

6,700

62.00

10,806

323 - Vacant rural Roll Sect. 1

Parcel Acreage:

12.83

Account No.

Estimated State Aid:

Bank Code

CNTY 19,991,024

TOWN 144,476

PROPERTY TAXPAYER'S BILL OF RIGHTS

The Total Assessed Value of this property is:

Town Clerk/Tax Collector Office has been moved to the

Front of the building. Please use front door.

The Uniform Percentage of Value used to establish assessments in your municipality was:

The assessor estimates the Full Market Value of this property as of July 1, 2012 was: If you feel your assessment is too high, you have the right to seek a reduction in the future. For further information,

please talk to your assessor or go to www.cattco.org/real_property. Please note that the period for filing complaints on the above assessment has passed.

Value Tax Purpose Full Value Estimate Value Exemption Exemption Tax Purpose Full Value Estimate

PROPERTY TAXES <u>Taxing Purpose</u>	Total Tax Levy	% Change From <u>Prior Year</u>	Taxable Assessed Value or Units	Rates per \$1000 or per Unit	Tax Amount
County Tax - 2014	1,022,579	5.0	6,700.00	13.406789	89.83
Medicaid	600,078	-2.0	6,700.00	7.867488	52.71
Town Tax - 2014	414,872	36.5	6,700.00	5.419489	36.31
West Valley Fire TOTAL	167,093	0.0	6,700.00	2.094571	14.03
If 65 or over, and this is your pri	imary residence, you may be				
eligible for a Sr. Citizen exempt	ion. You must apply by 3/1.				
For more information, call your	assessor at 716/942-6016				

Property description(s): 56 05 06

PENALTY SCHEDULE	Penalty/Interest	<u>Amount</u>	Total Due
Due By: 01/31/2014	0.00	192.88	192.88
02/28/2014	1.93	192.88	194.81
03/31/2014	3.86	192.88	196.74
02/28/2014	1.93	192.88	194

TOTAL TAXES DUE

\$192.88

\$192.88

Apply For Third Party Notification By: 11/30/2014

CHECK BOX [] AND RETURN ENTIRE BILL FOR RECEIPT

Bill No. 001123 2014 TOWN & COUNTY TAXES 042200 RECEIVER'S STUB 19.004-1-5 Ashford Town of: Pay By: 01/31/2014 **Bank Code** 0.00 192.88 192.88 School: West Valley Central 02/28/2014 1.93 192.88 194.81 Property Address: Dutch Hill Rd TOTAL TAXES DUE 03/31/2014 3.86 192.88 196.74

Schumacher Richard Schumacher Roy J 54 S Main St Franklinville, NY 14737-1214



* For Fiscal Year 01/01/2014 to 12/31/2014

* Warrant Date 12/11/2013

Bill No. Sequence No.

001124 973

Page No.

1 of 1

MAKE CHECKS PAYABLE TO:

Patricia R Dashnaw, Tax Coll PO Box 306

West Valley, NY 14171

716-942-6016 ext 8

Ashford Community Center 9377 Route 240 West Valley Jan Tu/Th 8-5 W 5-7 Sat 9-11 Feb Tu 8-2 Th 12-5

TO PAY IN PERSON

Mar Tu 8-2 Th 12-5

Schumacher Richard Schumacher Roy J 54 S Main St

Franklinville, NY 14737-1214

SWIS S/B/L ADDRESS & LEGAL DESCRIPTION & CK DIGIT

28.002-1-1 042200 Address: Snake Run Rd Town of: Ashford

West Valley Central School:

NYS Tax & Finance School District Code:

16,100

62.00

25,968

321 - Abandoned ag Roll Sect. 1 Parcel Acreage: 17.25

Account No.

Estimated State Aid:

Bank Code

CNTY 19,991,024

TOWN 144,476

PROPERTY TAXPAYER'S BILL OF RIGHTS

The Total Assessed Value of this property is:

The Uniform Percentage of Value used to establish assessments in your municipality was: The assessor estimates the Full Market Value of this property as of July 1, 2012 was:

If you feel your assessment is too high, you have the right to seek a reduction in the future. For further information, please talk to your assessor or go to www.cattco.org/real_property. Please note that the period for filing complaints on the above assessment has passed.

Value Tax Purpose Full Value Estimate Value Exemption Exemption Tax Purpose Full Value Estimate Ag Dist 8,251 CO/TOWN/SCH 13,308

PROPERTY TAXES <u>Taxing Purpose</u>	Total Tax Levy	% Change From <u>Prior Year</u>	Taxable Assessed Value or Units	Rates per \$1000 or per Unit	Tax Amount	
County Tax - 2014	1,022,579	5.0	7,849.00	13.406789	105.23	
Medicaid	600,078	-2.0	7,849.00	7.867488	61.75	
Town Tax - 2014	414,872	36.5	7,849.00	5.419489	42.54	
West Valley Fire TO	TAL 167,093	0.0	16,100.00	2.094571	33.72	
If 65 or over, and this is your primary residence, you may be						

eligible for a Sr. Citizen exemption. You must apply by 3/1. For more information, call your assessor at 716/942-6016 Town Clerk/Tax Collector Office has been moved to the Front of the building. Please use front door.

MAY BE SUBJECT TO PAYMENT UNDER AG DIST LAW UNTIL 2017

Property description(s): 62	05 06 1	LIFE USE - RICHARD	L/P 917-84
PENALTY SCHEDULE	Penalty/Interes	st Amount	Total Due
Due By: 01/31/2014	0.00	243.24	243.24
02/28/2014	2.43	243.24	245.67
03/31/2014	1.86	243 24	248 10

TOTAL TAXES DUE

4.86

\$243.24

001124

\$243.24

28.002-1-1

Apply For Third Party Notification By: 11/30/2014

248.10

CHECK BOX [] AND RETURN ENTIRE BILL FOR RECEIPT

Bill No. 2014 TOWN & COUNTY TAXES 042200 RECEIVER'S STUB Ashford Town of: Pay By: 01/31/2014 **Bank Code** 0.00 243.24 243.24 School: West Valley Central 02/28/2014 2.43 243.24 245.67 Property Address: Snake Run Rd TOTAL TAXES DUE

03/31/2014

Schumacher Richard Schumacher Roy J 54 S Main St Franklinville, NY 14737-1214

243.24

* For Fiscal Year 01/01/2014 to 12/31/2014

* Warrant Date 12/11/2013

Bill No. Sequence No.

001125 974 1 of 1

Page No.

MAKE CHECKS PAYABLE TO:

Patricia R Dashnaw, Tax Coll

PO Box 306

West Valley, NY 14171

716-942-6016 ext 8

TO PAY IN PERSON

Ashford Community Center 9377 Route 240 West Valley Jan Tu/Th 8-5 W 5-7 Sat 9-11

Feb Tu 8-2 Th 12-5 Mar Tu 8-2 Th 12-5

Schumacher Ruth C Fuller Sally A & Etal 5714 Ashford Hollow Rd West Valley, NY 14171

SWIS S/B/L ADDRESS & LEGAL DESCRIPTION & CK DIGIT

29.001-2-4 042200

Address: 5714 Ashford Hollow Rd

Town of: Ashford

West Valley Central School:

NYS Tax & Finance School District Code:

110,800

62.00

112 - Dairy farm Roll Sect. 1

Parcel Acreage: 114.05

Account No.

Estimated State Aid:

Bank Code

CNTY 19,991,024

TOWN 144,476

PROPERTY TAXPAYER'S BILL OF RIGHTS

The Total Assessed Value of this property is:

The Uniform Percentage of Value used to establish assessments in your municipality was:

The assessor estimates the Full Market Value of this property as of July 1, 2012 was:

178,710 If you feel your assessment is too high, you have the right to seek a reduction in the future. For further information, please talk to your assessor or go to www.cattco.org/real_property. Please note that the period for filing complaints

on the above assessment has passed.

Value Tax Purpose Full Value Estimate Value Exemption Exemption Tax Purpose Full Value Estimate Ag Dist 25,238 CO/TOWN/SCH 40,706

PROPERTY TAXES Taxing Purpose		Total Tax Levy	% Change From <u>Prior Year</u>	Taxable Assessed Value or Units	Rates per \$1000 or per Unit	Tax Amount
County Tax - 2014		1,022,579	5.0	85,562.00	13.406789	1,147.11
Medicaid		600,078	-2.0	85,562.00	7.867488	673.16
Town Tax - 2014		414,872	36.5	85,562.00	5.419489	463.70
West Valley Fire	TOTAL	167,093	0.0	110,800.00	2.094571	232.08
If 65 or over, and this i	is vour primar	v residence, you may be				

eligible for a Sr. Citizen exemption. You must apply by 3/1. For more information, call your assessor at 716/942-6016 Town Clerk/Tax Collector Office has been moved to the Front of the building. Please use front door.

MAY BE SUBJECT TO PAYMENT UNDER AG DIST LAW UNTIL 2017

Property description(s): 21/29 05 06

<u>Amount</u>	<u> 1 otal Due</u>	n
2,516.05	2,516.05	J
2,516.05	2,541.21	
2,516.05	2,566.37	
	2,516.05 2,516.05	2,516.05 2,516.05 2,541.21

TOTAL TAXES DUE

\$2,516.05

Apply For Third Party Notification By: 11/30/2014

2,516.05

2,541.21

2,566.37

CHECK BOX [] AND RETURN ENTIRE BILL FOR RECEIPT

2014 TOWN & COUNTY TAXES

RECEIVER'S STUB Pay By: 01/31/2014 0.00

02/28/2014 25.16 03/31/2014 50.32 2.516.05 2,516.05 2.516.05

Bill No. 001125 042200 29.001-2-4

Bank Code

TOTAL TAXES DUE \$2,516.05

Schumacher Ruth C Fuller Sally A & Etal 5714 Ashford Hollow Rd West Valley, NY 14171

Town of:

School:

Property Address:

Ashford

West Valley Central

5714 Ashford Hollow Rd



* For Fiscal Year 01/01/2014 to 12/31/2014

* Warrant Date 12/11/2013

Bill No. Sequence No.

001126 975

Page No.

1 of 1

MAKE CHECKS PAYABLE TO:

Patricia R Dashnaw, Tax Coll PO Box 306

West Valley, NY 14171

716-942-6016 ext 8

TO PAY IN PERSON

Ashford Community Center 9377 Route 240 West Valley Jan Tu/Th 8-5 W 5-7 Sat 9-11

Feb Tu 8-2 Th 12-5 Mar Tu 8-2 Th 12-5

Schuster Robert Schuster Loretta 6093 Ashford Hollow Rd West Valley, NY 14171

SWIS S/B/L ADDRESS & LEGAL DESCRIPTION & CK DIGIT

29.003-1-4 042200

Address: 6093 Ashford Hollow Rd

Town of: Ashford

West Valley Central School:

NYS Tax & Finance School District Code:

210 - 1 Family Res Roll Sect. 1 4.99

Parcel Acreage: Account No.

Bank Code

CNTY 19,991,024 **Estimated State Aid:**

54,100

62.00

87.258

TOWN 144,476

PROPERTY TAXPAYER'S BILL OF RIGHTS

The Total Assessed Value of this property is:

The Uniform Percentage of Value used to establish assessments in your municipality was:

The assessor estimates the Full Market Value of this property as of July 1, 2012 was:

If you feel your assessment is too high, you have the right to seek a reduction in the future. For further information, please talk to your assessor or go to www.cattco.org/real_property. Please note that the period for filing complaints

on the above assessment has passed.

Full Value Estimate Value Exemption <u>Value</u> <u>Tax Purpose</u> Exemption Tax Purpose Full Value Estimate Cvet C/t 12,400 COUNTY/TOWN 20,000

PROPERTY TAXES Taxing Purpose		Γotal Tax Lev <u>y</u>	% Change From <u>Prior Year</u>	Taxable Assessed Value or Units	Rates per \$1000 or per Unit	Tax Amount
County Tax - 2014		1,022,579	5.0	41,700.00	13.406789	559.06
Medicaid		600,078	-2.0	41,700.00	7.867488	328.07
Town Tax - 2014		414,872	36.5	41,700.00	5.419489	225.99
West Valley Fire To	OTAL	167,093	0.0	54,100.00	2.094571	113.32
If 65 or over, and this is y	your primary re	sidence, you may be				

eligible for a Sr. Citizen exemption. You must apply by 3/1. For more information, call your assessor at 716/942-6016 Town Clerk/Tax Collector Office has been moved to the Front of the building. Please use front door.

Property description(s): 37 05 06

Penaity/Interest	Amount	<u> 1 otal Due</u>	
0.00	1,226.44	1,226.44	T
12.26	1,226.44	1,238.70	
24.53	1,226.44	1,250.97	
	0.00 12.26	0.00 1,226.44 12.26 1,226.44	0.00 1,226.44 1,226.44 12.26 1,226.44 1,238.70

OTAL TAXES DUE

\$1,226.44

Apply For Third Party Notification By: 11/30/2014

CHECK BOX [] AND RETURN ENTIRE BILL FOR RECEIPT

2014 TOWN & COUNTY TAXES

RECEIVER'S STUB Pay By: 01/31/2014 0.00 1.226.44

02/28/2014 12.26 1,226.44 03/31/2014 24.53 1,226.44

1,226,44 1,238.70 1,250.97

Bill No. 001126 042200 29.003-1-4

Bank Code

TOTAL TAXES DUE \$1,226.44

Schuster Robert Schuster Loretta 6093 Ashford Hollow Rd West Valley, NY 14171

Town of:

School:

Property Address:

Ashford

West Valley Central

6093 Ashford Hollow Rd



* For Fiscal Year 01/01/2014 to 12/31/2014

* Warrant Date 12/11/2013

Bill No. Sequence No.

001127 976

Page No. 1 of 1

MAKE CHECKS PAYABLE TO:

Patricia R Dashnaw, Tax Coll

PO Box 306 West Valley, NY 14171

716-942-6016 ext 8

TO PAY IN PERSON

Ashford Community Center 9377 Route 240 West Valley Jan Tu/Th 8-5 W 5-7 Sat 9-11

Feb Tu 8-2 Th 12-5

Mar Tu 8-2 Th 12-5

Schwartz Zettel Berniece Eckam Josephine A

10350 N Connoisaraulely Rd West Valley, NY 14171

SWIS S/B/L ADDRESS & LEGAL DESCRIPTION & CK DIGIT

19.001-2-36 042200

Address: Connoisarauley Rd

Town of: Ashford

Griffith Institute **School:**

NYS Tax & Finance School District Code:

6,500

62.00

10,484

314 - Rural vac<10 Roll Sect. 1 Parcel Acreage:

8.25

Account No.

Estimated State Aid:

Bank Code

CNTY 19,991,024

TOWN 144,476

PROPERTY TAXPAYER'S BILL OF RIGHTS

The Total Assessed Value of this property is:

The Uniform Percentage of Value used to establish assessments in your municipality was:

The assessor estimates the Full Market Value of this property as of July 1, 2012 was:

If you feel your assessment is too high, you have the right to seek a reduction in the future. For further information, please talk to your assessor or go to www.cattco.org/real_property. Please note that the period for filing complaints

on the above assessment has passed.

Value Tax Purpose Full Value Estimate Value Exemption Exemption Tax Purpose Full Value Estimate

PROPERTY TAXES		% Change From	Taxable Assessed Value or Units	Rates per \$1000	
Taxing Purpose	Total Tax Levy	Prior Year		or per Unit	Tax Amount
County Tax - 2014	1,022,579	5.0	6,500.00	13.406789	87.14
Medicaid	600,078	-2.0	6,500.00	7.867488	51.14
Town Tax - 2014	414,872	36.5	6,500.00	5.419489	35.23
West Valley Fire TOTAL	167,093	0.0	6,500.00	2.094571	13.61
If 65 or over, and this is your primar	y residence, you may be				

eligible for a Sr. Citizen exemption. You must apply by 3/1. For more information, call your assessor at 716/942-6016 Town Clerk/Tax Collector Office has been moved to the Front of the building. Please use front door.

Property description(s): 11-6-7

PENALTY SCHEDULE	Penalty/Interest	Amount	Total Due	TOTAL TAYED DIE
Due By: 01/31/2014	0.00	187.12	187.12	TOTAL TAXES DUE
02/28/2014	1.87	187.12	188.99	
03/31/2014	3.74	187.12	190.86	

\$187.12

\$187.12

Apply For Third Party Notification By: 11/30/2014

CHECK BOX [] AND RETURN ENTIRE BILL FOR RECEIPT

Bill No. 001127 2014 TOWN & COUNTY TAXES 042200 RECEIVER'S STUB 19.001-2-36 Ashford Town of: 187.12 Bank Code Pay By: 01/31/2014 0.00 187.12 School: Griffith Institute 02/28/2014 1.87 187.12 188.99 Property Address: TOTAL TAXES DUE Connoisarauley Rd 03/31/2014 3.74 187.12 190.86

Schwartz Zettel Berniece Eckam Josephine A 10350 N Connoisaraulely Rd West Valley, NY 14171



* For Fiscal Year 01/01/2014 to 12/31/2014

* Warrant Date 12/11/2013

Bill No. Sequence No.

Page No.

001128

1 of 1

977

SWIS S/B/L ADDRESS & LEGAL DESCRIPTION & CK DIGIT

MAKE CHECKS PAYABLE TO:

Patricia R Dashnaw, Tax Coll PO Box 306

West Valley, NY 14171

716-942-6016 ext 8

TO PAY IN PERSON Ashford Community Center

9377 Route 240 West Valley Jan Tu/Th 8-5 W 5-7 Sat 9-11

Feb Tu 8-2 Th 12-5 Mar Tu 8-2 Th 12-5

Schweickert Ann 11608 Watson Rd

Springville, NY 14141-9512

11.001-1-24.3 042200

Address: Beech Tree Rd Town of: Ashford

Griffith Institute School:

NYS Tax & Finance School District Code:

12,500

62.00

20,161

322 - Rural vac>10 Roll Sect. 1

10.95

Parcel Acreage:

Account No.

Bank Code

CNTY 19,991,024 **Estimated State Aid:**

TOWN 144,476

PROPERTY TAXPAYER'S BILL OF RIGHTS

The Total Assessed Value of this property is:

The Uniform Percentage of Value used to establish assessments in your municipality was: The assessor estimates the Full Market Value of this property as of July 1, 2012 was:

If you feel your assessment is too high, you have the right to seek a reduction in the future. For further information, please talk to your assessor or go to www.cattco.org/real_property. Please note that the period for filing complaints on the above assessment has passed.

Value Tax Purpose Full Value Estimate Value Exemption Exemption Tax Purpose Full Value Estimate

PROPERTY TAXES <u>Taxing Purpose</u>	Total Tax Levy	% Change From <u>Prior Year</u>	Taxable Assessed Value or Units	Rates per \$1000 or per Unit	Tax Amount
County Tax - 2014	1,022,579	5.0	12,500.00	13.406789	167.58
Medicaid	600,078	-2.0	12,500.00	7.867488	98.34
Town Tax - 2014	414,872	36.5	12,500.00	5.419489	67.74
West Valley Fire TOTAL	167,093	0.0	12,500.00	2.094571	26.18
If 65 or over, and this is your prima	ary residence, you may be				
eligible for a Sr. Citizen exemption	1. You must apply by 3/1.				

For more information, call your assessor at 716/942-6016 Town Clerk/Tax Collector Office has been moved to the Front of the building. Please use front door.

Property description(s): 54-6-6

PENALTY SCHEDULE	Penalty/Interest	Amount	Total Due
Due By: 01/31/2014	0.00	359.84	359.84
02/28/2014	3.60	359.84	363.44
03/31/2014	7.20	359.84	367.04

TOTAL TAXES DUE

\$359.84

Apply For Third Party Notification By: 11/30/2014

CHECK BOX [] AND RETURN ENTIRE BILL FOR RECEIPT

Bill No. 2014 TOWN & COUNTY TAXES 001128 042200 11.001-1-24.3 RECEIVER'S STUB Ashford Town of: Pay By: 01/31/2014 **Bank Code** 0.00 359.84 359.84 Griffith Institute School: 02/28/2014 3.60 359.84 363.44 Property Address: Beech Tree Rd TOTAL TAXES DUE 367.04 03/31/2014 7.20 359.84 \$359.84

Schweickert Ann 11608 Watson Rd Springville, NY 14141-9512



* For Fiscal Year 01/01/2014 to 12/31/2014

* Warrant Date 12/11/2013

Bill No. Sequence No.

001131 978 1 of 1

Page No.

MAKE CHECKS PAYABLE TO:

Patricia R Dashnaw, Tax Coll PO Box 306

West Valley, NY 14171

716-942-6016 ext 8

TO PAY IN PERSON

Ashford Community Center 9377 Route 240 West Valley Jan Tu/Th 8-5 W 5-7 Sat 9-11

Feb Tu 8-2 Th 12-5

Mar Tu 8-2 Th 12-5

Schweickert Michael D Schweickert Jennefer S 10298 Rte 240

West Valley, NY 14171

SWIS S/B/L ADDRESS & LEGAL DESCRIPTION & CK DIGIT

20.001-1-7.3 042200 Address: Nys Rte 240

Town of: Ashford

School: West Valley Central

NYS Tax & Finance School District Code:

2,400

62.00

314 - Rural vac<10 Roll Sect. 1 **Parcel Dimensions:**

Account No.

165.00 X 100.00

Bank Code

Estimated State Aid:

CNTY 19,991,024

TOWN 144,476

PROPERTY TAXPAYER'S BILL OF RIGHTS

The Total Assessed Value of this property is:

The Uniform Percentage of Value used to establish assessments in your municipality was:

The assessor estimates the Full Market Value of this property as of July 1, 2012 was:

3.871 If you feel your assessment is too high, you have the right to seek a reduction in the future. For further information, please talk to your assessor or go to www.cattco.org/real_property. Please note that the period for filing complaints

on the above assessment has passed.

Value Tax Purpose Full Value Estimate Value Exemption Exemption Tax Purpose Full Value Estimate

PROPERTY TAXES <u>Taxing Purpose</u>	Total Tax Levy	% Change From <u>Prior Year</u>	Taxable Assessed Value or Units	Rates per \$1000 or per Unit	Tax Amount
County Tax - 2014	1,022,579	5.0	2,400.00	13.406789	32.18
Medicaid	600,078	-2.0	2,400.00	7.867488	18.88
Town Tax - 2014	414,872	36.5	2,400.00	5.419489	13.01
West Valley Fire TOTA	L 167,093	0.0	2,400.00	2.094571	5.03
If 65 or over, and this is your	primary residence, you may be				

eligible for a Sr. Citizen exemption. You must apply by 3/1. For more information, call your assessor at 716/942-6016 Town Clerk/Tax Collector Office has been moved to the Front of the building. Please use front door.

Property description(s): 50 06 06

PENALTY SCHEDULE	renaity/interest	Amount	<u> 1 otai Due</u>
Due By: 01/31/2014	0.00	69.10	69.10
02/28/2014	0.69	69.10	69.79
03/31/2014	1.38	69.10	70.48

TOTAL TAXES DUE

\$69.10

001131

Apply For Third Party Notification By: 11/30/2014

CHECK BOX [] AND RETURN ENTIRE BILL FOR RECEIPT

2014 TOWN & COUNTY TAXES RECEIVER'S STUB

Pay By: 01/31/2014 0.00 69.10 69.10 02/28/2014 0.69 69.10 69.79 03/31/2014 69.10 70.48 1.38

TOTAL TAXES DUE \$69.10

042200 20.001-1-7.3

Bill No.

Bank Code

Schweickert Michael D Schweickert Jennefer S 10298 Rte 240 West Valley, NY 14171

Town of:

School:

Property Address:

Ashford

Nys Rte 240

West Valley Central



* For Fiscal Year 01/01/2014 to 12/31/2014

* Warrant Date 12/11/2013

Bill No. Sequence No.

001132 979

Page No. 1 of 1

MAKE CHECKS PAYABLE TO:

Patricia R Dashnaw, Tax Coll PO Box 306

West Valley, NY 14171

716-942-6016 ext 8

TO PAY IN PERSON

Ashford Community Center 9377 Route 240 West Valley Jan Tu/Th 8-5 W 5-7 Sat 9-11

Feb Tu 8-2 Th 12-5 Mar Tu 8-2 Th 12-5

Schweickert Michael D Schweickert Jennifer S 10298 Rte 240 West Valley, NY 14171

SWIS S/B/L ADDRESS & LEGAL DESCRIPTION & CK DIGIT

20.001-1-9 042200

Address: 10298 Nys Rte 240

Town of: Ashford

School: West Valley Central

NYS Tax & Finance School District Code:

81.000

62.00

130.645

240 - Rural res Roll Sect. 1

18.23

Parcel Acreage: Account No. 0766

Estimated State Aid:

Bank Code

CNTY 19,991,024

TOWN 144,476

PROPERTY TAXPAYER'S BILL OF RIGHTS

The Total Assessed Value of this property is:

The Uniform Percentage of Value used to establish assessments in your municipality was:

The assessor estimates the Full Market Value of this property as of July 1, 2012 was:

If you feel your assessment is too high, you have the right to seek a reduction in the future. For further information, please talk to your assessor or go to www.cattco.org/real_property. Please note that the period for filing complaints

on the above assessment has passed.

Value Tax Purpose Full Value Estimate Value Exemption Exemption Tax Purpose Full Value Estimate

PROPERTY TAXES			% Change From	Taxable Assessed Value or Units	Rates per \$1000		
Taxing Purpose	Total Tax	<u>Levy</u>	Prior Year		or per Unit	Tax Amount	
County Tax - 2014	1,02	2,579	5.0	81,000.00	13.406789	1,085.95	
Medicaid	60	0,078	-2.0	81,000.00	7.867488	637.27	
Town Tax - 2014	41	4,872	36.5	81,000.00	5.419489	438.98	
West Valley Fire TO	TAL 16	7,093	0.0	81,000.00	2.094571	169.66	
If 65 or over, and this is your primary residence, you may be							
eligible for a Sr. Citizen ex	emption. You must apr	oly by 3/1.					

For more information, call your assessor at 716/942-6016 Town Clerk/Tax Collector Office has been moved to the Front of the building. Please use front door.

Property description(s): 43/50 06 06

Penaity/Interest	Amount	<u> 1 otai Due</u>	T
0.00	2,331.86	2,331.86	1
23.32	2,331.86	2,355.18	
46.64	2,331.86	2,378.50	
	0.00 23.32	0.00 2,331.86 23.32 2,331.86	0.00 2,331.86 2,331.86 23.32 2,331.86 2,355.18

TOTAL TAXES DUE

\$2,331.86

Apply For Third Party Notification By: 11/30/2014

CHECK BOX [] AND RETURN ENTIRE BILL FOR RECEIPT

2014 TOWN & COUNTY TAXES RECEIVER'S STUB

03/31/2014

Pay By: 01/31/2014 0.00 2.331.86 2,331.86 02/28/2014 23.32 2,331.86

46.64

2,355.18 2,378.50

Bill No. 001132 042200 20.001-1-9

Bank Code

TOTAL TAXES DUE

\$2,331.86

Schweickert Michael D Schweickert Jennifer S 10298 Rte 240 West Valley, NY 14171

Town of:

School:

Property Address:

Ashford

West Valley Central

10298 Nys Rte 240



2,331.86

* For Fiscal Year 01/01/2014 to 12/31/2014

* Warrant Date 12/11/2013

Bill No. Sequence No.

001134 980

Page No.

1 of 1

MAKE CHECKS PAYABLE TO:

Patricia R Dashnaw, Tax Coll PO Box 306

West Valley, NY 14171 716-942-6016 ext 8

TO PAY IN PERSON

Ashford Community Center 9377 Route 240 West Valley Jan Tu/Th 8-5 W 5-7 Sat 9-11 Feb Tu 8-2 Th 12-5 Mar Tu 8-2 Th 12-5

Schweickert Shawn 11220 Beech Tree Rd Springville, NY 14141

SWIS S/B/L ADDRESS & LEGAL DESCRIPTION & CK DIGIT

11.002-2-31.1 042200 Address: Beech Tree Rd

Town of: Ashford

West Valley Central School:

NYS Tax & Finance School District Code:

15,400

62.00

105 - Vac farmland Roll Sect. 1

Parcel Acreage:

18.16

Account No.

Bank Code

Estimated State Aid:

CNTY 19,991,024

TOWN 144,476

PROPERTY TAXPAYER'S BILL OF RIGHTS

The Total Assessed Value of this property is:

The Uniform Percentage of Value used to establish assessments in your municipality was: The assessor estimates the Full Market Value of this property as of July 1, 2012 was:

24.839 If you feel your assessment is too high, you have the right to seek a reduction in the future. For further information, please talk to your assessor or go to www.cattco.org/real_property. Please note that the period for filing complaints

on the above assessment has passed.

Exemption	Value	Tax Purpose	Full Value Estimate	Exemption	Value	Tax Purpose	Full Value Estimate
Exchiption	V arac	Tax Turpose	I dil Valde Estillate	Excliption	v aruc	Tax Turpose	Tull value Estillate

PROPERTY TAXES Taxing Purpose	<u>Total Tax Levy</u>	% Change From <u>Prior Year</u>	Taxable Assessed Value or Units	Rates per \$1000 or per Unit	Tax Amount			
County Tax - 2014	1,022,579	5.0	15,400.00	13.406789	206.46			
Medicaid	600,078	-2.0	15,400.00	7.867488	121.16			
Town Tax - 2014	414,872	36.5	15,400.00	5.419489	83.46			
West Valley Fire TO	TAL 167,093	0.0	15,400.00	2.094571	32.26			
If 65 or over, and this is your primary residence, you may be								
eligible for a Sr. Citizen exemption. You must apply by 3/1.								
For more information, call your assessor at 716/942-6016								
Town Clerk/Tax Collector	Town Clerk/Tax Collector Office has been moved to the							

Property description(s): 46 06 06

Front of the building. Please use front door.

renaity/interest	Amount	Total Due
0.00	443.34	443.34
4.43	443.34	447.77
8.87	443.34	452.21
	0.00 4.43	0.00 443.34 4.43 443.34

TOTAL TAXES DUE

\$443.34

Apply For Third Party Notification By: 11/30/2014

CHECK BOX [] AND RETURN ENTIRE BILL FOR RECEIPT

Bill No. 001134 2014 TOWN & COUNTY TAXES 042200 11.002-2-31.1 RECEIVER'S STUB Ashford Town of: 443,34 Bank Code Pay By: 01/31/2014 0.00 443.34 West Valley Central School: 02/28/2014 4.43 443.34 447.77 Property Address: Beech Tree Rd TOTAL TAXES DUE 03/31/2014 443.34 452.21 8.87 \$443.34

Schweickert Shawn 11220 Beech Tree Rd Springville, NY 14141



* For Fiscal Year 01/01/2014 to 12/31/2014

* Warrant Date 12/11/2013

Bill No. Sequence No.

001136 981

Page No.

1 of 1

MAKE CHECKS PAYABLE TO:

Patricia R Dashnaw, Tax Coll PO Box 306

West Valley, NY 14171

716-942-6016 ext 8

TO PAY IN PERSON

Ashford Community Center 9377 Route 240 West Valley Jan Tu/Th 8-5 W 5-7 Sat 9-11

Feb Tu 8-2 Th 12-5 Mar Tu 8-2 Th 12-5

Schweickert Theodore M Schweickert Jeanne 11301 Beech Tree Rd Springville, NY 14141

SWIS S/B/L ADDRESS & LEGAL DESCRIPTION & CK DIGIT

11.001-1-24.1 042200

Address: 11301 Beech Tree Rd

Town of: Ashford

Griffith Institute School:

NYS Tax & Finance School District Code:

240 - Rural res Roll Sect. 1

18.05

Parcel Acreage: 1265

Account No.

Bank Code

CNTY 19,991,024 **Estimated State Aid:** 90,100

62.00

145.323

TOWN 144,476

PROPERTY TAXPAYER'S BILL OF RIGHTS

The Total Assessed Value of this property is:

The Uniform Percentage of Value used to establish assessments in your municipality was:

The assessor estimates the Full Market Value of this property as of July 1, 2012 was:

If you feel your assessment is too high, you have the right to seek a reduction in the future. For further information, please talk to your assessor or go to www.cattco.org/real_property. Please note that the period for filing complaints

on the above assessment has passed.

Exemption	<u>Value Tax Purpose</u> <u>Full Va</u>	alue Estimate Exer	mption <u>Value Tax Purpose</u> <u>Full Va</u>	lue Estimate
Cvet C/t	12,400 COUNTY/TOWN	20,000 Dvet C	C/t 24,800 COUNTY/TOWN	40,000

PROPERTY TAXES Taxing Purpose	<u>S</u>	Total Tax Levy	% Change From <u>Prior Year</u>	Taxable Assessed Value or Units	Rates per \$1000 or per Unit	Tax Amount
County Tax - 2014		1,022,579	5.0	52,900.00	13.406789	709.22
Medicaid		600,078	-2.0	52,900.00	7.867488	416.19
Town Tax - 2014		414,872	36.5	52,900.00	5.419489	286.69
West Valley Fire	TOTAL	167,093	0.0	90,100.00	2.094571	188.72
If 65 or over, and this	is your prima	ry residence, you may be				
eligible for a Sr. Citizen exemption. You must apply by 3/1.						
For more information, call your assessor at 716/942-6016						
Town Clerk/Tax Colle	ector Office h	as been moved to the				

Property description(s): 53/54 06 06 INC. 11.001-1-29

Front of the building. Please use front door.

PENALTY S	CHEDULE	Penalty/Interest	Amount	Total Due	TC
Due By: 01/	31/2014	0.00	1,600.82	1,600.82	TC
02/	28/2014	16.01	1,600.82	1,616.83	
03/	31/2014	32.02	1,600.82	1,632.84	

OTAL TAXES DUE

\$1,600.82

Apply For Third Party Notification By: 11/30/2014

11301 Beech Tree Rd

CHECK BOX [] AND RETURN ENTIRE BILL FOR RECEIPT

2014 TOWN & COUNTY TAXES RECEIVER'S STUB Ashford Town of: School: Griffith Institute

Pay By: 01/31/2014 0.00 1,600.82 02/28/2014 16.01 1,600.82 1,600.82 03/31/2014 32.02

1,616.83 1,632.84 Bill No. 001136 042200 11.001-1-24.1

1,600.82 Bank Code

TOTAL TAXES DUE

\$1,600.82

Schweickert Theodore M Schweickert Jeanne 11301 Beech Tree Rd Springville, NY 14141

Property Address:



* For Fiscal Year 01/01/2014 to 12/31/2014

* Warrant Date 12/11/2013

Bill No. Sequence No.

79.27

001137 982 1 of 1

Page No.

MAKE CHECKS PAYABLE TO:

Patricia R Dashnaw, Tax Coll PO Box 306

West Valley, NY 14171

716-942-6016 ext 8

TO PAY IN PERSON

Ashford Community Center 9377 Route 240 West Valley Jan Tu/Th 8-5 W 5-7 Sat 9-11 Feb Tu 8-2 Th 12-5

Mar Tu 8-2 Th 12-5

Schweikert William K Schweikert Donna C 5381 Mule Ave Springville, NY 14141

SWIS S/B/L ADDRESS & LEGAL DESCRIPTION & CK DIGIT

11.002-2-1 042200 Address: 5381 Mule Rd Town of: Ashford Griffith Institute School:

NYS Tax & Finance School District Code:

240 - Rural res Roll Sect. 1

Parcel Acreage: Account No. 0696

Bank Code

CNTY 19,991,024 **Estimated State Aid:**

106,400

62.00

171.613

TOWN 144,476

PROPERTY TAXPAYER'S BILL OF RIGHTS The Total Assessed Value of this property is:

The Uniform Percentage of Value used to establish assessments in your municipality was: The assessor estimates the Full Market Value of this property as of July 1, 2012 was:

If you feel your assessment is too high, you have the right to seek a reduction in the future. For further information, please talk to your assessor or go to www.cattco.org/real_property. Please note that the period for filing complaints

on the above assessment has passed.

Town Clerk/Tax Collector Office has been moved to the

Front of the building. Please use front door.

Exemption	Value	Tax Purpose	Full Value Estimate	Exemption	Value	Tax Purpose	Full Value Estimate
Exchiption	V arac	Tax Turpose	I dil Valde Estillate	Excliption	v aruc	Tax Turpose	Tull value Estillate

PROPERTY TAXES Taxing Purpose	<u>T</u>	otal Tax Levy	% Change From <u>Prior Year</u>	Taxable Assessed Value or Units	Rates per \$1000 or per Unit	Tax Amount		
County Tax - 2014		1,022,579	5.0	106,400.00	13.406789	1,426.48		
Medicaid		600,078	-2.0	106,400.00	7.867488	837.10		
Town Tax - 2014		414,872	36.5	106,400.00	5.419489	576.63		
West Valley Fire	ΓΟΤΑL	167,093	0.0	106,400.00	2.094571	222.86		
If 65 or over, and this is your primary residence, you may be								
eligible for a Sr. Citizen exemption. You must apply by 3/1.								
For more information, ca	For more information, call your assessor at 716/942-6016							

Property description(s): 47 06 06

PENALTY SCHEDULE	Penalty/Interest	<u>Amount</u>	Total Due
Due By: 01/31/2014	0.00	3,063.07	3,063.07
02/28/2014	30.63	3,063.07	3,093.70
03/31/2014	61.26	3,063.07	3,124.33

TOTAL TAXES DUE

\$3,063.07

Apply For Third Party Notification By: 11/30/2014

CHECK BOX [] AND RETURN ENTIRE BILL FOR RECEIPT

Bill No. 001137 2014 TOWN & COUNTY TAXES 042200 RECEIVER'S STUB 11.002-2-1 Ashford Town of: Pay By: 01/31/2014 **Bank Code** 0.00 3.063.07 3.063.07 School: Griffith Institute 02/28/2014 30.63 3,063.07 3,093.70 5381 Mule Rd Property Address: TOTAL TAXES DUE 03/31/2014 3,063.07 3,124.33 61.26 \$3,063.07

Schweikert William K Schweikert Donna C 5381 Mule Ave Springville, NY 14141



* For Fiscal Year 01/01/2014 to 12/31/2014

* Warrant Date 12/11/2013

Bill No. Sequence No.

001138 983

1 of 1

Page No.

MAKE CHECKS PAYABLE TO:

Patricia R Dashnaw, Tax Coll PO Box 306

West Valley, NY 14171

716-942-6016 ext 8

TO PAY IN PERSON

Ashford Community Center 9377 Route 240 West Valley Jan Tu/Th 8-5 W 5-7 Sat 9-11

Feb Tu 8-2 Th 12-5 Mar Tu 8-2 Th 12-5

Scouten Mary Jane Scouten Timothy M 5338 Depot St West Valley, NY 14171 SWIS S/B/L ADDRESS & LEGAL DESCRIPTION & CK DIGIT

29.007-2-10 042200 Address: 5338 Depot St Town of: Ashford

School: West Valley Central

NYS Tax & Finance School District Code:

68,400

62.00

110.323

210 - 1 Family Res Roll Sect. 1 **Parcel Dimensions:** 66.00 X 305.00

Account No.

Bank Code

CNTY 19,991,024 **Estimated State Aid:**

TOWN 144,476

PROPERTY TAXPAYER'S BILL OF RIGHTS

The Total Assessed Value of this property is:

For more information, call your assessor at 716/942-6016 Town Clerk/Tax Collector Office has been moved to the

The Uniform Percentage of Value used to establish assessments in your municipality was:

The assessor estimates the Full Market Value of this property as of July 1, 2012 was:

If you feel your assessment is too high, you have the right to seek a reduction in the future. For further information, please talk to your assessor or go to www.cattco.org/real_property. Please note that the period for filing complaints on the above assessment has passed.

Value Tax Purpose Full Value Estimate Value Exemption Exemption Tax Purpose Full Value Estimate

PROPERTY TAXES	<u>.</u>		% Change From	Taxable Assessed Value or Units	Rates per \$1000	
Taxing Purpose		Total Tax Levy	Prior Year	1 4114 0 1 2 5 1 1 1 1 1 1 1 1 1 1 1 1 1 1 1 1 1	or per Unit	Tax Amount
County Tax - 2014		1,022,579	5.0	68,400.00	13.406789	917.02
Medicaid		600,078	-2.0	68,400.00	7.867488	538.14
Town Tax - 2014		414,872	36.5	68,400.00	5.419489	370.69
West Valley Fire	TOTAL	167,093	0.0	68,400.00	2.094571	143.27
West Valley Light	TOTAL	9,239	0.0	68,400.00	.743235	50.84
If 65 or over, and this	is your prima	ry residence, you may be				
eligible for a Sr. Citize	en exemption.	You must apply by 3/1.				

Property description(s): 14 05 06

Front of the building. Please use front door.

PENALTY SCHEDULE	Penalty/Interest	Amount	Total Due	TOTAL TAVECDIE
Due By: 01/31/2014	0.00	2,019.96	2,019.96	TOTAL TAXES DUE
02/28/2014	20.20	2,019.96	2,040.16	
03/31/2014	40.40	2,019.96	2,060.36	

\$2,019.96

Apply For Third Party Notification By: 11/30/2014

CHECK BOX [] AND RETURN ENTIRE BILL FOR RECEIPT

Bill No. 2014 TOWN & COUNTY TAXES 001138 042200 RECEIVER'S STUB 29.007-2-10 Ashford Town of: Pay By: 01/31/2014 **Bank Code** 0.00 2.019.96 2.019.96 School: West Valley Central 02/28/2014 20.20 2,019.96 2,040.16 Property Address: 5338 Depot St TOTAL TAXES DUE 03/31/2014 40.40 2,019.96 2,060.36 \$2,019.96

Scouten Mary Jane Scouten Timothy M 5338 Depot St West Valley, NY 14171



* For Fiscal Year 01/01/2014 to 12/31/2014

* Warrant Date 12/11/2013

Bill No. Sequence No.

001139 984

Page No.

1 of 1

MAKE CHECKS PAYABLE TO:

Patricia R Dashnaw, Tax Coll PO Box 306

West Valley, NY 14171

716-942-6016 ext 8

TO PAY IN PERSON

Ashford Community Center 9377 Route 240 West Valley Jan Tu/Th 8-5 W 5-7 Sat 9-11

Feb Tu 8-2 Th 12-5 Mar Tu 8-2 Th 12-5

Seelev Edward 5868 Schumacher Rd West Valley, NY 14171 SWIS S/B/L ADDRESS & LEGAL DESCRIPTION & CK DIGIT

29.003-1-21.1 042200 Address: Hebdon Rd Town of: Ashford

West Valley Central School:

NYS Tax & Finance School District Code:

260 - Seasonal res Roll Sect. 1 25.05

Parcel Acreage: Account No.

Bank Code

CNTY 19,991,024 **Estimated State Aid:** 30,800

62.00

49,677

TOWN 144,476

PROPERTY TAXPAYER'S BILL OF RIGHTS

The Total Assessed Value of this property is:

The Uniform Percentage of Value used to establish assessments in your municipality was: The assessor estimates the Full Market Value of this property as of July 1, 2012 was:

If you feel your assessment is too high, you have the right to seek a reduction in the future. For further information, please talk to your assessor or go to www.cattco.org/real_property. Please note that the period for filing complaints on the above assessment has passed.

Town Clerk/Tax Collector Office has been moved to the

Front of the building. Please use front door.

Value Tax Purpose Full Value Estimate Value Exemption Exemption Tax Purpose Full Value Estimate

PROPERTY TAXE	<u>S</u>		% Change From	Taxable Assessed Value or Units	Rates per \$1000	
Taxing Purpose		Total Tax Levy	Prior Year		<u>or per Unit</u>	Tax Amount
County Tax - 2014		1,022,579	5.0	30,800.00	13.406789	412.93
Medicaid		600,078	-2.0	30,800.00	7.867488	242.32
Town Tax - 2014		414,872	36.5	30,800.00	5.419489	166.92
West Valley Fire	TOTAL	167,093	0.0	30,800.00	2.094571	64.51
If 65 or over, and this is your primary residence, you may be						
eligible for a Sr. Citiz	en exemption	. You must apply by 3/1.				
For more information	, call your ass	essor at 716/942-6016				

Property description(s): 36 05 06

PENALTY SCHEDULE	Penaity/Interest	<u>Amount</u>	Total Due
Due By: 01/31/2014	0.00	886.68	886.68
02/28/2014	8.87	886.68	895.55
03/31/2014	17.73	886.68	904.41

TOTAL TAXES DUE

\$886.68

Apply For Third Party Notification By: 11/30/2014

West Valley Central

Hebdon Rd

CHECK BOX [] AND RETURN ENTIRE BILL FOR RECEIPT

2014 TOWN & COUNTY TAXES RECEIVER'S STUB Ashford

Pay By: 01/31/2014 0.00 02/28/2014 8.87

03/31/2014

886.68 886.68 886.68 895.55 17.73 886.68 904.41

Bill No. 001139 042200 29.003-1-21.1

Bank Code

TOTAL TAXES DUE

\$886.68

Seeley Edward 5868 Schumacher Rd West Valley, NY 14171

Town of:

School:



* For Fiscal Year 01/01/2014 to 12/31/2014

* Warrant Date 12/11/2013

Bill No. Sequence No.

001140 985

Page No.

1 of 1

MAKE CHECKS PAYABLE TO:

Patricia R Dashnaw, Tax Coll PO Box 306

West Valley, NY 14171

716-942-6016 ext 8

TO PAY IN PERSON

Ashford Community Center 9377 Route 240 West Valley Jan Tu/Th 8-5 W 5-7 Sat 9-11 Feb Tu 8-2 Th 12-5

Mar Tu 8-2 Th 12-5

Seelev Edward R Seeley Audrey A 6151 Schumacher Rd West Valley, NY 14171

SWIS S/B/L ADDRESS & LEGAL DESCRIPTION & CK DIGIT

29.003-1-5.3 042200

Address: 6151 Schumacher Rd

Town of: Ashford

West Valley Central School:

NYS Tax & Finance School District Code:

133.000

62.00

214,516

240 - Rural res Roll Sect. 1

57.95

Parcel Acreage: Account No. 1553

Bank Code

Estimated State Aid:

CNTY 19,991,024

TOWN 144,476

PROPERTY TAXPAYER'S BILL OF RIGHTS

The Total Assessed Value of this property is:

The Uniform Percentage of Value used to establish assessments in your municipality was:

The assessor estimates the Full Market Value of this property as of July 1, 2012 was:

If you feel your assessment is too high, you have the right to seek a reduction in the future. For further information, please talk to your assessor or go to www.cattco.org/real_property. Please note that the period for filing complaints

on the above assessment has passed.

Value Tax Purpose Full Value Estimate Value Exemption Exemption Tax Purpose Full Value Estimate

PROPERTY TAXE	<u>S</u>		% Change From	Taxable Assessed Value or Units	Rates per \$1000		
Taxing Purpose		Total Tax Levy	Prior Year		or per Unit	Tax Amount	
County Tax - 2014		1,022,579	5.0	133,000.00	13.406789	1,783.10	
Medicaid		600,078	-2.0	133,000.00	7.867488	1,046.38	
Town Tax - 2014		414,872	36.5	133,000.00	5.419489	720.79	
West Valley Fire	TOTAL	167,093	0.0	133,000.00	2.094571	278.58	
If 65 or over, and this is your primary residence, you may be							

eligible for a Sr. Citizen exemption. You must apply by 3/1. For more information, call your assessor at 716/942-6016 Town Clerk/Tax Collector Office has been moved to the Front of the building. Please use front door.

Property description(s): 28,36/5/6

al Due
3,828.85
3,867.14
3,905.43

TOTAL TAXES DUE

\$3,828.85

Apply For Third Party Notification By: 11/30/2014

CHECK BOX [] AND RETURN ENTIRE BILL FOR RECEIPT

2014 TOWN & COUNTY TAXES RECEIVER'S STUB

Pay By: 01/31/2014 0.00 3.828.85 3.828.85 02/28/2014 38.29 3,828.85 3,867.14 03/31/2014 76.58 3,828.85 3,905.43

042200 29.003-1-5.3 **Bank Code**

Bill No.

TOTAL TAXES DUE

\$3,828.85

001140

Seeley Edward R Seeley Audrey A 6151 Schumacher Rd

West Valley, NY 14171

Ashford

West Valley Central

6151 Schumacher Rd

Town of:

School:



* For Fiscal Year 01/01/2014 to 12/31/2014

MAKE CHECKS PAYABLE TO:

* Warrant Date 12/11/2013

Bill No. Sequence No.

001141 986

Page No.

1 of 1

SWIS S/B/L ADDRESS & LEGAL DESCRIPTION & CK DIGIT TO PAY IN PERSON

Patricia R Dashnaw, Tax Coll

PO Box 306

West Valley, NY 14171

716-942-6016 ext 8

Ashford Community Center 9377 Route 240 West Valley Jan Tu/Th 8-5 W 5-7 Sat 9-11

Feb Tu 8-2 Th 12-5 Mar Tu 8-2 Th 12-5

Seelev Edward R & Etal 5707 Ashford Hollow Rd West Valley, NY 14171

29.001-2-15 042200

Address: 5707 Ashford Hollow Rd

Town of: Ashford

West Valley Central School:

NYS Tax & Finance School District Code:

55,700

62.00

89,839

210 - 1 Family Res Roll Sect. 1

Parcel Acreage:

1.94

Account No.

Bank Code

Estimated State Aid:

CNTY 19,991,024

TOWN 144,476

PROPERTY TAXPAYER'S BILL OF RIGHTS

The Total Assessed Value of this property is:

The Uniform Percentage of Value used to establish assessments in your municipality was:

The assessor estimates the Full Market Value of this property as of July 1, 2012 was:

If you feel your assessment is too high, you have the right to seek a reduction in the future. For further information, please talk to your assessor or go to www.cattco.org/real_property. Please note that the period for filing complaints on the above assessment has passed.

Value Tax Purpose Full Value Estimate Value Exemption Exemption Tax Purpose Full Value Estimate

PROPERTY TAXES Taxing Purpose	Total Tax Levy	% Change From <u>Prior Year</u>	Taxable Assessed Value or Units	Rates per \$1000 or per Unit	Tax Amount
County Tax - 2014	1,022,579	5.0	55,700.00	13.406789	746.76
Medicaid	600,078	-2.0	55,700.00	7.867488	438.22
Town Tax - 2014	414,872	36.5	55,700.00	5.419489	301.87
West Valley Fire TOTAL	167,093	0.0	55,700.00	2.094571	116.67
If 65 or over, and this is your prin	nary residence, you may be				
aligible for a Sr. Citizan avametic	van Vou must apply by 2/1				

eligible for a Sr. Citizen exemption. You must apply by 3/1. For more information, call your assessor at 716/942-6016 Town Clerk/Tax Collector Office has been moved to the Front of the building. Please use front door.

Property description(s): 21 05 06

PENALTY SCHEDULE	Penalty/Interest	<u>Amount</u>	Total Due
Due By: 01/31/2014	0.00	1,603.52	1,603.52
02/28/2014	16.04	1,603.52	1,619.56
03/31/2014	32.07	1.603.52	1.635.59

TOTAL TAXES DUE

\$1,603.52

001141

\$1,603.52

29.001-2-15

Apply For Third Party Notification By: 11/30/2014

CHECK BOX [] AND RETURN ENTIRE BILL FOR RECEIPT

2014 TOWN & COUNTY TAXES RECEIVER'S STUB

Pay By: 01/31/2014 0.00 1,603.52 1,603.52 02/28/2014 16.04 1,603.52 1,619.56 03/31/2014 32.07 1,603.52 1,635.59

Bank Code TOTAL TAXES DUE

Bill No.

042200

Seeley Edward R & Etal 5707 Ashford Hollow Rd West Valley, NY 14171

Town of:

School:

Property Address:

Ashford

West Valley Central

5707 Ashford Hollow Rd



* For Fiscal Year 01/01/2014 to 12/31/2014

* Warrant Date 12/11/2013

Bill No. Sequence No.

001142

Page No.

987 1 of 1

MAKE CHECKS PAYABLE TO:

Patricia R Dashnaw, Tax Coll PO Box 306

West Valley, NY 14171

716-942-6016 ext 8

TO PAY IN PERSON

Ashford Community Center 9377 Route 240 West Valley Jan Tu/Th 8-5 W 5-7 Sat 9-11

Feb Tu 8-2 Th 12-5 Mar Tu 8-2 Th 12-5

Seltzer John N Seltzer Jacquelyn 5391 Felton Hill Rd West Valley, NY 14171 SWIS S/B/L ADDRESS & LEGAL DESCRIPTION & CK DIGIT

29.007-1-28 042200

Address: 5391 Felton Hill Rd

Town of: Ashford

West Valley Central School:

NYS Tax & Finance School District Code:

69,000

62.00

210 - 1 Family Res Roll Sect. 1 **Parcel Dimensions:** 101.00 X 170.00

Account No.

Bank Code

Estimated State Aid:

CNTY 19,991,024

TOWN 144,476

PROPERTY TAXPAYER'S BILL OF RIGHTS

The Total Assessed Value of this property is:

The Uniform Percentage of Value used to establish assessments in your municipality was:

The assessor estimates the Full Market Value of this property as of July 1, 2012 was: 111,290 If you feel your assessment is too high, you have the right to seek a reduction in the future. For further information,

please talk to your assessor or go to www.cattco.org/real_property. Please note that the period for filing complaints on the above assessment has passed.

Value Tax Purpose Full Value Estimate Value Exemption Exemption Tax Purpose Full Value Estimate

PROPERTY TAXES <u>Taxing Purpose</u>	Total Tax Levy	% Change From <u>Prior Year</u>	Taxable Assessed Value or Units	Rates per \$1000 or per Unit	Tax Amount
County Tax - 2014	1,022,579	5.0	69,000.00	13.406789	925.07
Medicaid	600,078	-2.0	69,000.00	7.867488	542.86
Town Tax - 2014	414,872	36.5	69,000.00	5.419489	373.94
West Valley Fire TOTAL	167,093	0.0	69,000.00	2.094571	144.53
West Valley Light TOTAL	9,239	0.0	69,000.00	.743235	51.28
If 65 or over, and this is your primary	residence, you may be				

eligible for a Sr. Citizen exemption. You must apply by 3/1. For more information, call your assessor at 716/942-6016 Town Clerk/Tax Collector Office has been moved to the Front of the building. Please use front door.

Property description(s): 14 05 06

PENALTY SCHEDULE	Penaity/Interest	<u>Amount</u>	Total Due
Due By: 01/31/2014	0.00	2,037.68	2,037.68
02/28/2014	20.38	2,037.68	2,058.06
03/31/2014	40.75	2,037.68	2,078.43

TOTAL TAXES DUE

\$2,037.68

Apply For Third Party Notification By: 11/30/2014

CHECK BOX [] AND RETURN ENTIRE BILL FOR RECEIPT

2014 TOWN & COUNTY TAXES RECEIVER'S STUB

Pay By: 01/31/2014 0.00 2.037.68 2.037.68 02/28/2014 20.38 2,037.68 03/31/2014 40.75 2,037.68

2,058.06 2,078.43 Bill No. 001142 042200 29.007-1-28

Bank Code

TOTAL TAXES DUE

\$2,037.68

Seltzer John N Seltzer Jacquelyn 5391 Felton Hill Rd West Valley, NY 14171

Ashford

West Valley Central

5391 Felton Hill Rd

Town of:

School:



* For Fiscal Year 01/01/2014 to 12/31/2014

* Warrant Date 12/11/2013

Bill No. Sequence No.

001143 988

Page No.

1 of 1

MAKE CHECKS PAYABLE TO:

Patricia R Dashnaw, Tax Coll PO Box 306

West Valley, NY 14171 716-942-6016 ext 8

TO PAY IN PERSON

Ashford Community Center 9377 Route 240 West Valley Jan Tu/Th 8-5 W 5-7 Sat 9-11

Feb Tu 8-2 Th 12-5 Mar Tu 8-2 Th 12-5

Sexton Jack R Jr Sexton Deborah 8851 Rte 219 PO Box 105

West Valley, NY 14171

SWIS S/B/L ADDRESS & LEGAL DESCRIPTION & CK DIGIT

28.004-2-24 042200

Address: 8851 Us Rte 219

Town of: Ashford

West Valley Central School:

NYS Tax & Finance School District Code:

210 - 1 Family Res Roll Sect. 1 9.70

43,300

62.00

69.839

Parcel Acreage: Account No.

Bank Code

Estimated State Aid:

CNTY 19,991,024

TOWN 144,476

PROPERTY TAXPAYER'S BILL OF RIGHTS

The Total Assessed Value of this property is: The Uniform Percentage of Value used to establish assessments in your municipality was:

The assessor estimates the Full Market Value of this property as of July 1, 2012 was:

If you feel your assessment is too high, you have the right to seek a reduction in the future. For further information, please talk to your assessor or go to www.cattco.org/real_property. Please note that the period for filing complaints

on the above assessment has passed.

Value Tax Purpose Full Value Estimate Value Exemption Exemption Tax Purpose Full Value Estimate

PROPERTY TAXES <u>Taxing Purpose</u>	Total Tax Levy	% Change From <u>Prior Year</u>	Taxable Assessed Value or Units	Rates per \$1000 or per Unit	Tax Amount
County Tax - 2014	1,022,579	5.0	43,300.00	13.406789	580.51
Medicaid	600,078	-2.0	43,300.00	7.867488	340.66
Town Tax - 2014	414,872	36.5	43,300.00	5.419489	234.66
West Valley Fire TOTAL	167,093	0.0	43,300.00	2.094571	90.69
If 65 or over, and this is your primar	y residence, you may be				
eligible for a Sr. Citizen exemption	You must apply by 3/1				

eligible for a Sr. Citizen exemption. You must apply by 3/1. For more information, call your assessor at 716/942-6016 Town Clerk/Tax Collector Office has been moved to the Front of the building. Please use front door.

Property description(s): 44 05 06

PENALTY SCHEDULE	Penalty/Interest	Amount	Total Due	TOTAL TAVECDIE
Due By: 01/31/2014	0.00	1,246.52	1,246.52	TOTAL TAXES DUE
02/28/2014	12.47	1,246.52	1,258.99	
03/31/2014	24.93	1,246.52	1,271.45	

\$1,246.52

Apply For Third Party Notification By: 11/30/2014

West Valley Central

8851 Us Rte 219

CHECK BOX [] AND RETURN ENTIRE BILL FOR RECEIPT

2014 TOWN & COUNTY TAXES RECEIVER'S STUB Ashford Town of:

Pay By: 01/31/2014 0.00 1.246.52 02/28/2014 12.47 1,246.52 03/31/2014 24.93 1,246.52

1,246.52 1,258.99 1,271.45

042200 28.004-2-24

001143

Bank Code

Bill No.

TOTAL TAXES DUE \$1,246.52

Sexton Jack R Jr Sexton Deborah 8851 Rte 219 PO Box 105 West Valley, NY 14171

School:



* For Fiscal Year 01/01/2014 to 12/31/2014

* Warrant Date 12/11/2013

Bill No. Sequence No.

Page No.

001144 989

Roll Sect. 1

1 of 1

MAKE CHECKS PAYABLE TO:

Patricia R Dashnaw, Tax Coll PO Box 306

West Valley, NY 14171

716-942-6016 ext 8

TO PAY IN PERSON

Ashford Community Center 9377 Route 240 West Valley Jan Tu/Th 8-5 W 5-7 Sat 9-11

Feb Tu 8-2 Th 12-5 Mar Tu 8-2 Th 12-5

Sexton Leroy B Sexton Nancy L 703 Wurlitzer Dr N Tonawanda, NY 14120 SWIS S/B/L ADDRESS & LEGAL DESCRIPTION & CK DIGIT

19.001-2-34.2 042200

Address: Connoisarauley Rd

Town of: Ashford

Griffith Institute School:

NYS Tax & Finance School District Code:

260 - Seasonal res 3.25

Parcel Acreage: Account No. 1303

Bank Code

CNTY 19,991,024 **Estimated State Aid:**

16,400

62.00

26,452

TOWN 144,476

PROPERTY TAXPAYER'S BILL OF RIGHTS

The Total Assessed Value of this property is:

The Uniform Percentage of Value used to establish assessments in your municipality was: The assessor estimates the Full Market Value of this property as of July 1, 2012 was:

If you feel your assessment is too high, you have the right to seek a reduction in the future. For further information, please talk to your assessor or go to www.cattco.org/real_property. Please note that the period for filing complaints

on the above assessment has passed.

Exemption	<u>Value</u>	Tax Purpose	Full Value Estimate	Exemption	Value	Tax Purpose	Full Value Estimate
------------------	--------------	-------------	---------------------	------------------	-------	-------------	---------------------

PROPERTY TAXES		% Change From	Taxable Assessed Value or Units	Rates per \$1000	
Taxing Purpose	Total Tax Levy	Prior Year		or per Unit	Tax Amount
County Tax - 2014	1,022,579	5.0	16,400.00	13.406789	219.87
Medicaid	600,078	-2.0	16,400.00	7.867488	129.03
Town Tax - 2014	414,872	36.5	16,400.00	5.419489	88.88
West Valley Fire TOTA	AL 167,093	0.0	16,400.00	2.094571	34.35
If 65 or over, and this is your	primary residence, you may be				
eligible for a Sr. Citizen exen	nption. You must apply by 3/1.				
For more information, call yo	our assessor at 716/942-6016				
Town Clerk/Tax Collector Of	ffice has been moved to the				

Property description(s): 12 06 07

Front of the building. Please use front door.

PENALTY SCHEDULE	Penaity/Interest	<u>Amount</u>	Total Due
Due By: 01/31/2014	0.00	472.13	472.13
02/28/2014	4.72	472.13	476.85
03/31/2014	9.44	472.13	481.57

TOTAL TAXES DUE

\$472.13

Apply For Third Party Notification By: 11/30/2014

CHECK BOX [] AND RETURN ENTIRE BILL FOR RECEIPT

Bill No. 001144 2014 TOWN & COUNTY TAXES 042200 19.001-2-34.2 RECEIVER'S STUB Ashford Town of: 472.13 Bank Code Pay By: 01/31/2014 0.00 472.13 School: Griffith Institute 02/28/2014 4.72 472.13 476.85 Property Address: TOTAL TAXES DUE Connoisarauley Rd 03/31/2014 9.44 472.13 481.57 \$472.13

Sexton Leroy B Sexton Nancy L 703 Wurlitzer Dr N Tonawanda, NY 14120



* For Fiscal Year 01/01/2014 to 12/31/2014

* Warrant Date 12/11/2013

Bill No. Sequence No. Page No.

001145

1 of 1

990

MAKE CHECKS PAYABLE TO:

Patricia R Dashnaw, Tax Coll PO Box 306

716-942-6016 ext 8

West Valley, NY 14171

TO PAY IN PERSON

Ashford Community Center 9377 Route 240 West Valley Jan Tu/Th 8-5 W 5-7 Sat 9-11 Feb Tu 8-2 Th 12-5 Mar Tu 8-2 Th 12-5

Shaffner Hadley Shaffner Patricia 5609 Thornwood Dr West Valley, NY 14171

SWIS S/B/L ADDRESS & LEGAL DESCRIPTION & CK DIGIT

20.003-2-5.2 042200 Address: Thornwood Dr Town of: Ashford

West Valley Central School:

NYS Tax & Finance School District Code:

314 - Rural vac<10 Roll Sect. 1

2,500

62.00

4.032

2.82

Parcel Acreage:

Account No.

Estimated State Aid:

Bank Code

CNTY 19,991,024

TOWN 144,476

PROPERTY TAXPAYER'S BILL OF RIGHTS

The Total Assessed Value of this property is:

Front of the building. Please use front door.

The Uniform Percentage of Value used to establish assessments in your municipality was:

The assessor estimates the Full Market Value of this property as of July 1, 2012 was:

If you feel your assessment is too high, you have the right to seek a reduction in the future. For further information, please talk to your assessor or go to www.cattco.org/real_property. Please note that the period for filing complaints on the above assessment has passed.

Value Tax Purpose Full Value Estimate Value Exemption Exemption Tax Purpose Full Value Estimate

PROPERTY TAXES		% Change From	Taxable Assessed Value or Units	Rates per \$1000	
Taxing Purpose	Total Tax Levy	Prior Year		or per Unit	Tax Amount
County Tax - 2014	1,022,579	5.0	2,500.00	13.406789	33.52
Medicaid	600,078	-2.0	2,500.00	7.867488	19.67
Town Tax - 2014	414,872	36.5	2,500.00	5.419489	13.55
West Valley Fire TOT.	AL 167,093	0.0	2,500.00	2.094571	5.24
If 65 or over, and this is your	r primary residence, you may be				
eligible for a Sr. Citizen exer	mption. You must apply by 3/1.				
For more information, call ye					
Town Clerk/Tax Collector O	office has been moved to the				

Property description(s): 23	05 06	UILDABLE	
PENALTY SCHEDULE	Penalty/Interest	Amount	Total Due
Due By: 01/31/2014	0.00	71.98	71.98
02/28/2014	0.72	71.98	72.70
03/31/2014	1.44	71.98	73.42

TOTAL TAXES DUE

\$71.98

Apply For Third Party Notification By: 11/30/2014

CHECK BOX [] AND RETURN ENTIRE BILL FOR RECEIPT

Bill No. 001145 2014 TOWN & COUNTY TAXES 042200 20.003-2-5.2 RECEIVER'S STUB Ashford Town of: 71.98 Bank Code Pay By: 01/31/2014 0.00 71.98 School: West Valley Central 02/28/2014 0.72 71.98 72.70 Property Address: Thornwood Dr TOTAL TAXES DUE 03/31/2014 1.44 71.98 73.42 \$71.98

Shaffner Hadley Shaffner Patricia 5609 Thornwood Dr West Valley, NY 14171



* For Fiscal Year 01/01/2014 to 12/31/2014

* Warrant Date 12/11/2013

Bill No. Sequence No.

001146

Page No.

991

1 of 1

MAKE CHECKS PAYABLE TO:

Patricia R Dashnaw, Tax Coll PO Box 306

West Valley, NY 14171

716-942-6016 ext 8

TO PAY IN PERSON

Ashford Community Center 9377 Route 240 West Valley Jan Tu/Th 8-5 W 5-7 Sat 9-11 Feb Tu 8-2 Th 12-5

Mar Tu 8-2 Th 12-5

Shaffner Hadley Shaffner Patricia 5609 Thornwood Dr West Valley, NY 14171

SWIS S/B/L ADDRESS & LEGAL DESCRIPTION & CK DIGIT

042200 20.003-2-5.3 Address: Thornwood Dr Town of: Ashford

West Valley Central School:

NYS Tax & Finance School District Code:

1.800

62.00

2.903

Roll Sect. 1 314 - Rural vac<10 3.19

Parcel Acreage: Account No.

Bank Code

Estimated State Aid:

CNTY 19,991,024

TOWN 144,476

PROPERTY TAXPAYER'S BILL OF RIGHTS

The Total Assessed Value of this property is:

The Uniform Percentage of Value used to establish assessments in your municipality was: The assessor estimates the Full Market Value of this property as of July 1, 2012 was:

If you feel your assessment is too high, you have the right to seek a reduction in the future. For further information, please talk to your assessor or go to www.cattco.org/real_property. Please note that the period for filing complaints

on the above assessment has passed.

Town Clerk/Tax Collector Office has been moved to the

Front of the building. Please use front door.

Exemption	Value	Tax Purpose	Full Value Estimate	Exemption	Value	Tax Purpose	Full Value Estimate
Exchiption	v aruc	Tux Turpose	I dii value Estillate	Excliption	v aruc	Tax Turpose	Tull value Estillate

PROPERTY TAXES Taxing Purpose	<u>S</u>	Total Tax Levy	% Change From <u>Prior Year</u>	Taxable Assessed Value or Units	Rates per \$1000 or per Unit	Tax Amount
County Tax - 2014		1,022,579	5.0	1,800.00	13.406789	24.13
Medicaid		600,078	-2.0	1,800.00	7.867488	14.16
Town Tax - 2014		414,872	36.5	1,800.00	5.419489	9.76
West Valley Fire	TOTAL	167,093	0.0	1,800.00	2.094571	3.77
If 65 or over, and this is your primary residence, you may be						
eligible for a Sr. Citiz	en exemption	. You must apply by 3/1.				
For more information	, call your ass	sessor at 716/942-6016				

Property description(s): 23 05 06

PENALTY SCHEDULE	Penalty/Interest	Amount	Total Due	TOTAL TAYED DIE
Due By: 01/31/2014	0.00	51.82	51.82	TOTAL TAXES DUE
02/28/2014	0.52	51.82	52.34	
03/31/2014	1.04	51.82	52.86	

\$51.82

Apply For Third Party Notification By: 11/30/2014

CHECK BOX [] AND RETURN ENTIRE BILL FOR RECEIPT

		2014 TOWN & (XES		Bill No. 001146 042200 20.003-2-5.3
Town of: School:	Ashford West Valley Central	RECEIVER'S Pay By: 01/31/2014	0.00	51.82	51.82	D 1 G 1
Property Address:	Thornwood Dr	02/28/2014 03/31/2014	0.52 1.04	51.82 51.82	52.34 52.86	TOTAL TAXES DUE

Shaffner Hadley Shaffner Patricia 5609 Thornwood Dr West Valley, NY 14171



* For Fiscal Year 01/01/2014 to 12/31/2014

* Warrant Date 12/11/2013

Bill No. Sequence No.

001147

Page No.

992

1 of 1

MAKE CHECKS PAYABLE TO:

Patricia R Dashnaw, Tax Coll PO Box 306

West Valley, NY 14171

716-942-6016 ext 8

TO PAY IN PERSON

Ashford Community Center 9377 Route 240 West Valley Jan Tu/Th 8-5 W 5-7 Sat 9-11 Feb Tu 8-2 Th 12-5

Mar Tu 8-2 Th 12-5

Shaffner Hadley J Shaffner Patricia J 5609 Thornwood Dr West Valley, NY 14171

SWIS S/B/L ADDRESS & LEGAL DESCRIPTION & CK DIGIT

20.003-2-12 042200

Address: 5609 Thornwood Dr

Town of: Ashford

West Valley Central School:

NYS Tax & Finance School District Code:

60,300

62.00

210 - 1 Family Res Roll Sect. 1

Parcel Acreage:

Account No.

Bank Code

CNTY 19,991,024 **Estimated State Aid:**

1.54

TOWN 144,476

PROPERTY TAXPAYER'S BILL OF RIGHTS

The Total Assessed Value of this property is:

The Uniform Percentage of Value used to establish assessments in your municipality was:

The assessor estimates the Full Market Value of this property as of July 1, 2012 was:

97.258 If you feel your assessment is too high, you have the right to seek a reduction in the future. For further information, please talk to your assessor or go to www.cattco.org/real_property. Please note that the period for filing complaints

on the above assessment has passed.

Value Tax Purpose Full Value Estimate Value Exemption Exemption Tax Purpose Full Value Estimate

PROPERTY TAXE <u>Taxing Purpose</u>	<u>S</u>	Total Tax Levy	% Change From <u>Prior Year</u>	Taxable Assessed Value or Units	Rates per \$1000 or per Unit	Tax Amount
County Tax - 2014		1,022,579	5.0	60,300.00	13.406789	808.43
Medicaid		600,078	-2.0	60,300.00	7.867488	474.41
Town Tax - 2014		414,872	36.5	60,300.00	5.419489	326.80
West Valley Fire	TOTAL	167,093	0.0	60,300.00	2.094571	126.30
If 65 or over, and this	s is your prima	ry residence, you may be				

eligible for a Sr. Citizen exemption. You must apply by 3/1. For more information, call your assessor at 716/942-6016 Town Clerk/Tax Collector Office has been moved to the Front of the building. Please use front door.

Property description(s): 23 05 06

Penaity/Interest	Amount	<u> 1 otal Due</u>
0.00	1,735.94	1,735.94
17.36	1,735.94	1,753.30
34.72	1,735.94	1,770.66
	0.00 17.36	0.00 1,735.94 17.36 1,735.94

TOTAL TAXES DUE

\$1,735.94

001147

20.003-2-12

Apply For Third Party Notification By: 11/30/2014

1,770.66

CHECK BOX [] AND RETURN ENTIRE BILL FOR RECEIPT

2014 TOWN & COUNTY TAXES RECEIVER'S STUB

03/31/2014

Pay By: 01/31/2014 0.00 1.735.94 1.735.94 02/28/2014 17.36 1,735.94 1,753.30

34.72

Bank Code TOTAL TAXES DUE

042200

Bill No.

\$1,735.94

Shaffner Hadley J Shaffner Patricia J 5609 Thornwood Dr West Valley, NY 14171

Ashford

West Valley Central

5609 Thornwood Dr

Town of:

School:

Property Address:



1,735.94

* For Fiscal Year 01/01/2014 to 12/31/2014

* Warrant Date 12/11/2013

Bill No. Sequence No.

001148

993

Page No. 1 of 1

MAKE CHECKS PAYABLE TO:

Patricia R Dashnaw, Tax Coll PO Box 306

West Valley, NY 14171

716-942-6016 ext 8

TO PAY IN PERSON

Ashford Community Center 9377 Route 240 West Valley Jan Tu/Th 8-5 W 5-7 Sat 9-11 Feb Tu 8-2 Th 12-5

Mar Tu 8-2 Th 12-5

Shaver Daniel R 13012 Belscher Rd Springville, NY 14141

SWIS S/B/L ADDRESS & LEGAL DESCRIPTION & CK DIGIT

042200 29.011-1-5

Address: 9355 Nys Rte 240

Town of: Ashford

School: West Valley Central

NYS Tax & Finance School District Code:

68,500

62.00

110,484

411 - Apartment Roll Sect. 1 **Parcel Dimensions:** 66.00 X 330.00

Account No.

Bank Code

Estimated State Aid:

CNTY 19,991,024

TOWN 144,476

PROPERTY TAXPAYER'S BILL OF RIGHTS

The Total Assessed Value of this property is:

The Uniform Percentage of Value used to establish assessments in your municipality was: The assessor estimates the Full Market Value of this property as of July 1, 2012 was:

If you feel your assessment is too high, you have the right to seek a reduction in the future. For further information, please talk to your assessor or go to www.cattco.org/real_property. Please note that the period for filing complaints

on the above assessment has passed.

eligible for a Sr. Citizen exemption. You must apply by 3/1. For more information, call your assessor at 716/942-6016 Town Clerk/Tax Collector Office has been moved to the

Value Tax Purpose Full Value Estimate Value Exemption Exemption Tax Purpose Full Value Estimate

PROPERTY TAXES Taxing Purpose	<u>Total Tax Levy</u>	% Change From <u>Prior Year</u>	Taxable Assessed Value or Units	Rates per \$1000 or per Unit	Tax Amount
County Tax - 2014	1,022,579	5.0	68,500.00	13.406789	918.37
Medicaid	600,078	-2.0	68,500.00	7.867488	538.92
Town Tax - 2014	414,872	36.5	68,500.00	5.419489	371.24
West Valley Fire TOTAL	167,093	0.0	68,500.00	2.094571	143.48
West Valley Light TOTAL	9,239	0.0	68,500.00	.743235	50.91
If 65 or over, and this is your p	rimary residence, you may be				

Front of the building. Please use front door.

Property description(s): 22 05 06

PENALTY SCHEDULE		Penalty/Interest	Amount	Total Due	
Due By:	01/31/2014	0.00	2,022.92	2,022.92	
	02/28/2014	20.23	2,022.92	2,043.15	
	03/31/2014	40.46	2,022.92	2,063.38	

TOTAL TAXES DUE

\$2,022.92

Apply For Third Party Notification By: 11/30/2014

CHECK BOX [] AND RETURN ENTIRE BILL FOR RECEIPT

2014 TOWN & COUNTY TAXES RECEIVER'S STUB

Pay By: 01/31/2014 0.00 2,022,92 2,022,92 02/28/2014 20.23 2,022.92 2,043.15 03/31/2014 40.46 2,022.92 2,063.38

TOTAL TAXES DUE

Bill No.

Bank Code

042200

\$2,022.92

001148

29.011-1-5

Shaver Daniel R 13012 Belscher Rd Springville, NY 14141

Town of:

School:

Property Address:

Ashford

West Valley Central

9355 Nys Rte 240



* For Fiscal Year 01/01/2014 to 12/31/2014

* Warrant Date 12/11/2013

Bill No. Sequence No.

001149

Roll Sect. 1

Page No.

994 1 of 1

MAKE CHECKS PAYABLE TO:

Patricia R Dashnaw, Tax Coll PO Box 306

West Valley, NY 14171

716-942-6016 ext 8

TO PAY IN PERSON

Ashford Community Center 9377 Route 240 West Valley Jan Tu/Th 8-5 W 5-7 Sat 9-11 Feb Tu 8-2 Th 12-5

Mar Tu 8-2 Th 12-5

Shaw Dorothy 333 Ashland Ave Buffalo, NY 14222

SWIS S/B/L ADDRESS & LEGAL DESCRIPTION & CK DIGIT

28.004-2-16 042200 Address: 8892 Us Rte 219

Town of: Ashford

West Valley Central School:

NYS Tax & Finance School District Code:

42,300

62.00

68,226

210 - 1 Family Res 4.60

Parcel Acreage: Account No.

Bank Code

Estimated State Aid:

CNTY 19,991,024

TOWN 144,476

PROPERTY TAXPAYER'S BILL OF RIGHTS

The Total Assessed Value of this property is:

The Uniform Percentage of Value used to establish assessments in your municipality was:

The assessor estimates the Full Market Value of this property as of July 1, 2012 was:

If you feel your assessment is too high, you have the right to seek a reduction in the future. For further information, please talk to your assessor or go to www.cattco.org/real_property. Please note that the period for filing complaints on the above assessment has passed.

Value Tax Purpose Full Value Estimate Value Exemption Exemption Tax Purpose Full Value Estimate

PROPERTY TAXES <u>Taxing Purpose</u>	Total Tax Levy	% Change From <u>Prior Year</u>	Taxable Assessed Value or Units	Rates per \$1000 or per Unit	Tax Amount
County Tax - 2014	1,022,579	5.0	42,300.00	13.406789	567.11
Medicaid	600,078	-2.0	42,300.00	7.867488	332.79
Town Tax - 2014	414,872	36.5	42,300.00	5.419489	229.24
West Valley Fire TOTAL	167,093	0.0	42,300.00	2.094571	88.60
If 65 or over, and this is your primar	ry residence, you may be				

eligible for a Sr. Citizen exemption. You must apply by 3/1. For more information, call your assessor at 716/942-6016

Town Clerk/Tax Collector Office has been moved to the

Front of the building. Please use front door.

Taxes from one or more prior levies remain due and owing as of 12/10/12. For payment information contact the County Treasurers

Office at 716/701-3296 or 716/938-2290.

CONTINUED FAILURE TO PAY ALL OF THE TAXES LEVIED AGAINST THE

Property description(s): 44 05 06

PENALI	HEDULI	E renaity/interest	Amount	10tal Due	η
Due By:	1/2014	0.00	1,217.74	1,217.74	
	3/2014	12.18	1,217.74	1,229.92	
	1/2014	24.35	1,217.74	1,242.09	
			,	,	

TOTAL TAXES DUE

\$1,217.74

001149

28.004-2-16

Apply For Third Party Notification By: 11/30/2014

Ashford

West Valley Central

8892 Us Rte 219

CHECK BOX [] AND RETURN ENTIRE BILL FOR RECEIPT

2014 TOWN & COUNTY TAXES RECEIVER'S STUB

Pay By: 01/31/2014 0.00 1,217,74 1,217,74 02/28/2014 12.18 1,217.74 1,229.92 1,217.74 03/31/2014 24.35 1,242.09

TOTAL TAXES DUE \$1,217,74

** Prior Taxes Due **

Bill No.

042200

Bank Code

Shaw Dorothy 333 Ashland Ave Buffalo, NY 14222

Property Address:

Town of:

School:



* For Fiscal Year 01/01/2014 to 12/31/2014

* Warrant Date 12/11/2013

Bill No. Sequence No.

001151 995 1 of 1

Page No.

MAKE CHECKS PAYABLE TO:

Patricia R Dashnaw, Tax Coll PO Box 306

West Valley, NY 14171

716-942-6016 ext 8

TO PAY IN PERSON

Ashford Community Center 9377 Route 240 West Valley Jan Tu/Th 8-5 W 5-7 Sat 9-11 Feb Tu 8-2 Th 12-5 Mar Tu 8-2 Th 12-5

Shisler Sandra A 5355 Gooseneck Rd West Valley, NY 14171

SWIS S/B/L ADDRESS & LEGAL DESCRIPTION & CK DIGIT

042200 20.002-3-4.2 Address: Gooseneck Rd **Town of:** Ashford

School: West Valley Central

NYS Tax & Finance School District Code:

2,800

62.00

4.516

314 - Rural vac<10 **Roll Sect.** 1

3.50

Parcel Acreage: Account No. 1281

Estimated State Aid:

Bank Code

CNTY 19,991,024

TOWN 144,476

PROPERTY TAXPAYER'S BILL OF RIGHTS

The Total Assessed Value of this property is:

Town Clerk/Tax Collector Office has been moved to the

Front of the building. Please use front door.

The **Uniform Percentage of Value** used to establish assessments in your municipality was: The assessor estimates the **Full Market Value** of this property **as of July 1, 2012 was:**

If you feel your assessment is too high, you have the right to seek a reduction in the future. For further information, please talk to your assessor or go to www.cattco.org/real_property. Please note that the period for filing complaints on the above assessment has passed.

Exemption Value Tax Purpose Full Value Estimate Exemption Value Tax Purpose Full Value Estimate

PROPERTY TAXES Taxing Purpose		Total Tax Levy	% Change From <u>Prior Year</u>	Taxable Assessed Value or Units	Rates per \$1000 or per Unit	Tax Amount			
County Tax - 2014		1,022,579	5.0	2,800.00	13.406789	37.54			
Medicaid		600,078	-2.0	2,800.00	7.867488	22.03			
Town Tax - 2014		414,872	36.5	2,800.00	5.419489	15.17			
West Valley Fire	TOTAL	167,093	0.0	2,800.00	2.094571	5.86			
If 65 or over, and this is your primary residence, you may be									
eligible for a Sr. Citizen exemption. You must apply by 3/1.									
For more information, o	For more information, call your assessor at 716/942-6016								

Property description(s): 43 06 06

PENALTY SCHEDULE	Penalty/Interest	Amount	Total Due	TOTAL TAYED DIE
Due By: 01/31/2014	0.00	80.60	80.60	TOTAL TAXES DUE
02/28/2014	0.81	80.60	81.41	
03/31/2014	1.61	80.60	82.21	

\$80.60

Apply For Third Party Notification By: 11/30/2014

Taxes paid by _____CA CH

CHECK BOX [] AND RETURN ENTIRE BILL FOR RECEIPT

Bill No. 001151 2014 TOWN & COUNTY TAXES 042200 20.002-3-4.2 RECEIVER'S STUB Ashford Town of: Pay By: 01/31/2014 **Bank Code** 0.00 80.60 80.60 School: West Valley Central 02/28/2014 0.81 80.60 81.41 Property Address: Gooseneck Rd TOTAL TAXES DUE 03/31/2014 80.60 82.21 1.61 \$80.60

Shisler Sandra A 5355 Gooseneck Rd West Valley, NY 14171



* For Fiscal Year 01/01/2014 to 12/31/2014

* Warrant Date 12/11/2013

Bill No. Sequence No.

001152

996

Page No. 1 of 1

MAKE CHECKS PAYABLE TO:

Patricia R Dashnaw, Tax Coll PO Box 306

West Valley, NY 14171

716-942-6016 ext 8

TO PAY IN PERSON

Ashford Community Center 9377 Route 240 West Valley Jan Tu/Th 8-5 W 5-7 Sat 9-11 Feb Tu 8-2 Th 12-5

Mar Tu 8-2 Th 12-5

Shisler Sandra A 5355 Gooseneck Rd West Valley, NY 14171

SWIS S/B/L ADDRESS & LEGAL DESCRIPTION & CK DIGIT

20.002-3-22 042200

Address: 5355 Gooseneck Rd

Town of: Ashford

West Valley Central School:

NYS Tax & Finance School District Code:

43,300

62.00

69.839

210 - 1 Family Res Roll Sect. 1

Parcel Acreage: Account No.

Estimated State Aid:

Bank Code

CNTY 19,991,024

3.36

TOWN 144,476

PROPERTY TAXPAYER'S BILL OF RIGHTS

The Total Assessed Value of this property is:

Town Clerk/Tax Collector Office has been moved to the

Front of the building. Please use front door.

The Uniform Percentage of Value used to establish assessments in your municipality was:

The assessor estimates the Full Market Value of this property as of July 1, 2012 was:

If you feel your assessment is too high, you have the right to seek a reduction in the future. For further information, please talk to your assessor or go to www.cattco.org/real_property. Please note that the period for filing complaints on the above assessment has passed.

Value Tax Purpose Full Value Estimate Value Exemption Exemption Tax Purpose Full Value Estimate

PROPERTY TAXES		% Change From	Taxable Assessed Value or Units	Rates per \$1000				
Taxing Purpose	Total Tax Levy	Prior Year	Tunus Tassessed Value of Chills	or per Unit	Tax Amount			
County Tax - 2014	1,022,579	5.0	43,300.00	13.406789	580.51			
Medicaid	600,078	-2.0	43,300.00	7.867488	340.66			
Town Tax - 2014	414,872	36.5	43,300.00	5.419489	234.66			
West Valley Fire TOTAL	167,093	0.0	43,300.00	2.094571	90.69			
If 65 or over, and this is your primary residence, you may be								
eligible for a Sr. Citizen exemption. You must apply by 3/1.								
For more information, call your assessor at 716/942-6016								

Property description(s): 43 06 06

Penalty/Interest	<u>Amount</u>	Total Due	
0.00	1,246.52	1,246.52	
12.47	1,246.52	1,258.99	
24.93	1,246.52	1,271.45	
	0.00 12.47	0.00 1,246.52 12.47 1,246.52	

TOTAL TAXES DUE

\$1,246.52

001152

\$1,246.52

20.002-3-22

TOTAL TAXES DUE

Bill No.

042200

Bank Code

Apply For Third Party Notification By: 11/30/2014

CHECK BOX [] AND RETURN ENTIRE BILL FOR RECEIPT

2014 TOWN & COUNTY TAXES RECEIVER'S STUB

Pay By: 01/31/2014 0.00 1.246.52 1,246.52 02/28/2014 12.47 1,246.52 1,258.99 03/31/2014 24.93 1,246.52 1,271.45

Shisler Sandra A 5355 Gooseneck Rd West Valley, NY 14171

Town of:

School:

Property Address:

Ashford

West Valley Central

5355 Gooseneck Rd

* For Fiscal Year 01/01/2014 to 12/31/2014

* Warrant Date 12/11/2013

Bill No. Sequence No.

001153 997

Page No. 1 of 1

MAKE CHECKS PAYABLE TO:

Patricia R Dashnaw, Tax Coll PO Box 306

West Valley, NY 14171

716-942-6016 ext 8

TO PAY IN PERSON

Mar Tu 8-2 Th 12-5

Ashford Community Center 9377 Route 240 West Valley Jan Tu/Th 8-5 W 5-7 Sat 9-11 Feb Tu 8-2 Th 12-5

Shreder Albert A Shreder Marion L 1456 Huth Rd

Grand Island, NY 14072

SWIS S/B/L ADDRESS & LEGAL DESCRIPTION & CK DIGIT

20.004-1-14 042200 Address: Felton Hill Rd

Town of: Ashford

West Valley Central School:

NYS Tax & Finance School District Code:

314 - Rural vac<10 Roll Sect. 1 4.75

5,200

62.00

8,387

Parcel Acreage: Account No.

Bank Code

Estimated State Aid:

CNTY 19,991,024

TOWN 144,476

PROPERTY TAXPAYER'S BILL OF RIGHTS

The Total Assessed Value of this property is:

The Uniform Percentage of Value used to establish assessments in your municipality was:

The assessor estimates the Full Market Value of this property as of July 1, 2012 was:

If you feel your assessment is too high, you have the right to seek a reduction in the future. For further information, please talk to your assessor or go to www.cattco.org/real_property. Please note that the period for filing complaints

on the above assessment has passed.

Town Clerk/Tax Collector Office has been moved to the

Front of the building. Please use front door.

Value Tax Purpose Full Value Estimate Value Exemption Exemption Tax Purpose Full Value Estimate

PROPERTY TAXES Taxing Purpose	<u>s</u>	Total Tax Levy	% Change From <u>Prior Year</u>	Taxable Assessed Value or Units	Rates per \$1000 or per Unit	Tax Amount		
County Tax - 2014		1,022,579	5.0	5,200.00	13.406789	69.72		
Medicaid		600,078	-2.0	5,200.00	7.867488	40.91		
Town Tax - 2014		414,872	36.5	5,200.00	5.419489	28.18		
West Valley Fire	TOTAL	167,093	0.0	5,200.00	2.094571	10.89		
If 65 or over, and this is your primary residence, you may be								
eligible for a Sr. Citizen exemption. You must apply by 3/1.								
For more information, call your assessor at 716/942-6016								

Property description(s): 07 05 06 SUB LOT 14 HIGH PINES DR

Penaity/Interest	Amount	<u> 1 otai Due</u>
0.00	149.70	149.70
1.50	149.70	151.20
2.99	149.70	152.69
	0.00 1.50	0.00 149.70 1.50 149.70

TOTAL TAXES DUE

\$149.70

Apply For Third Party Notification By: 11/30/2014

CHECK BOX [] AND RETURN ENTIRE BILL FOR RECEIPT

Bill No. 2014 TOWN & COUNTY TAXES 001153 042200 RECEIVER'S STUB 20.004-1-14 Ashford Town of: 149.70 Bank Code Pay By: 01/31/2014 0.00 149.70 School: West Valley Central 02/28/2014 1.50 149.70 151.20 Property Address: Felton Hill Rd TOTAL TAXES DUE 03/31/2014 2.99 149.70 152.69 \$149.70

Shreder Albert A Shreder Marion L 1456 Huth Rd Grand Island, NY 14072



* For Fiscal Year 01/01/2014 to 12/31/2014

* Warrant Date 12/11/2013

Bill No. Sequence No.

4.50

001154

Page No.

998 1 of 1

MAKE CHECKS PAYABLE TO:

Patricia R Dashnaw, Tax Coll PO Box 306

West Valley, NY 14171

716-942-6016 ext 8

TO PAY IN PERSON

Ashford Community Center 9377 Route 240 West Valley Jan Tu/Th 8-5 W 5-7 Sat 9-11

Feb Tu 8-2 Th 12-5 Mar Tu 8-2 Th 12-5

Shreder Albert A Shreder Marion L 1456 Huth Rd Grand Island, NY 14072 SWIS S/B/L ADDRESS & LEGAL DESCRIPTION & CK DIGIT

20.004-1-15 042200 Address: Felton Hill Rd Town of: Ashford

West Valley Central School:

NYS Tax & Finance School District Code:

314 - Rural vac<10 Roll Sect. 1

Parcel Acreage: Account No.

Bank Code

CNTY 19,991,024 **Estimated State Aid:**

5,000

62.00

8,065

TOWN 144,476

PROPERTY TAXPAYER'S BILL OF RIGHTS

The Total Assessed Value of this property is:

The Uniform Percentage of Value used to establish assessments in your municipality was: The assessor estimates the Full Market Value of this property as of July 1, 2012 was:

If you feel your assessment is too high, you have the right to seek a reduction in the future. For further information, please talk to your assessor or go to www.cattco.org/real_property. Please note that the period for filing complaints on the above assessment has passed.

Town Clerk/Tax Collector Office has been moved to the

Front of the building. Please use front door.

Value Tax Purpose Full Value Estimate Value Exemption Exemption Tax Purpose Full Value Estimate

PROPERTY TAXES Taxing Purpose	Total Tax Levy	% Change From Prior Year	Taxable Assessed Value or Units	Rates per \$1000 or per Unit	Tax Amount		
County Tax - 2014	1,022,579	5.0	5.000.00	13.406789	67.03		
Medicaid	600,078	-2.0	5,000.00	7.867488	39.34		
Town Tax - 2014	414,872	36.5	5,000.00	5.419489	27.10		
West Valley Fire TOTAL	167,093	0.0	5,000.00	2.094571	10.47		
If 65 or over, and this is your primary residence, you may be							
eligible for a Sr. Citizen exemption. You must apply by 3/1.							
For more information, call your	r assessor at 716/942-6016						

Property description(s): 07 05 06 SUB LOT 13 HIGH PINES DR

PENALTY SCHEDULE		Penaity/Interest	<u>Amount</u>	Total Due
Due By:	01/31/2014	0.00	143.94	143.94
	02/28/2014	1.44	143.94	145.38
	03/31/2014	2.88	143.94	146.82

TOTAL TAXES DUE

\$143.94

Apply For Third Party Notification By: 11/30/2014

CHECK BOX [] AND RETURN ENTIRE BILL FOR RECEIPT

Bill No. 001154 2014 TOWN & COUNTY TAXES 042200 RECEIVER'S STUB 20.004-1-15 Ashford Town of: Pay By: 01/31/2014 **Bank Code** 0.00 143.94 143.94 School: West Valley Central 02/28/2014 1.44 143.94 145.38 Property Address: Felton Hill Rd TOTAL TAXES DUE 03/31/2014 143.94 146.82 2.88 \$143.94

Shreder Albert A Shreder Marion L 1456 Huth Rd Grand Island, NY 14072



* For Fiscal Year 01/01/2014 to 12/31/2014

* Warrant Date 12/11/2013

Bill No. Sequence No.

001156 999 1 of 1

Page No.

MAKE CHECKS PAYABLE TO:

Patricia R Dashnaw, Tax Coll PO Box 306

West Valley, NY 14171

716-942-6016 ext 8

TO PAY IN PERSON

Ashford Community Center 9377 Route 240 West Valley Jan Tu/Th 8-5 W 5-7 Sat 9-11

Feb Tu 8-2 Th 12-5 Mar Tu 8-2 Th 12-5

Siepel Timothy Siepel Virginia 8912 Hebdon Rd West Valley, NY 14171

SWIS S/B/L ADDRESS & LEGAL DESCRIPTION & CK DIGIT

042200 29.003-1-2 Address: 8912 Hebdon Rd

Town of: Ashford

School: West Valley Central

NYS Tax & Finance School District Code:

135,400

62.00

240 - Rural res Roll Sect. 1

Parcel Acreage: 85.90

Account No. 0714

Bank Code

Estimated State Aid:

CNTY 19,991,024

TOWN 144,476

PROPERTY TAXPAYER'S BILL OF RIGHTS

The Total Assessed Value of this property is:

The **Uniform Percentage of Value** used to establish assessments in your municipality was: The assessor estimates the **Full Market Value** of this property **as of July 1, 2012 was:**

The assessor estimates the **Full Market Value** of this property **as of July 1, 2012 was:** 218,387

If you feel your assessment is too high, you have the right to seek a reduction in the future. For further information, please talk to your assessor or go to www.cattco.org/real_property. Please note that the period for filing complaints

on the above assessment has passed.

For more information, call your assessor at 716/942-6016 Town Clerk/Tax Collector Office has been moved to the

<u>Exemption</u> <u>Value Tax Purpose</u> <u>Full Value Estimate</u> <u>Exemption</u> <u>Value Tax Purpose</u> <u>Full Value Estimate</u>

PROPERTY TAXES	<u>S</u>		% Change From	Taxable Assessed Value or Units	Rates per \$1000			
Taxing Purpose		Total Tax Levy	Prior Year		or per Unit	Tax Amount		
County Tax - 2014		1,022,579	5.0	135,400.00	13.406789	1,815.28		
Medicaid		600,078	-2.0	135,400.00	7.867488	1,065.26		
Town Tax - 2014		414,872	36.5	135,400.00	5.419489	733.80		
West Valley Fire	TOTAL	167,093	0.0	135,400.00	2.094571	283.60		
If 65 or over, and this is your primary residence, you may be								
eligible for a Sr. Citizen exemption. You must apply by 3/1.								

Property description(s): 36 05 06

Front of the building. Please use front door.

PENALTY SCHEDULE		Penalty/Interest	Amount	Total Due	
Due By:	01/31/2014	0.00	3,897.94	3,897.94	
	02/28/2014	38.98	3,897.94	3,936.92	
	03/31/2014	77.96	3,897.94	3,975.90	

TOTAL TAXES DUE

\$3,897.94

001156

29.003-1-2

Apply For Third Party Notification By: 11/30/2014

West Valley Central

8912 Hebdon Rd

Taxes paid by _____CA CH

CHECK BOX [] AND RETURN ENTIRE BILL FOR RECEIPT

2014 TOWN & COUNTY TAXES
Ashford RECEIVER'S STUB

 Pay By:
 01/31/2014
 0.00
 3,897.94
 3,897.94

 02/28/2014
 38.98
 3,897.94
 3,936.92

 03/31/2014
 77.96
 3,897.94
 3,975.90

3,936.92 3,975.90 **TOTAL T**

Bill No.

Bank Code

042200

TOTAL TAXES DUE \$3,897.94

Siepel Timothy Siepel Virginia 8912 Hebdon Rd West Valley, NY 14171

Town of:

School:



* For Fiscal Year 01/01/2014 to 12/31/2014

* Warrant Date 12/11/2013

Bill No. Sequence No.

001157 1000

Roll Sect. 1

Page No.

1 of 1

MAKE CHECKS PAYABLE TO:

Patricia R Dashnaw, Tax Coll PO Box 306

716-942-6016 ext 8

West Valley, NY 14171

TO PAY IN PERSON

Ashford Community Center 9377 Route 240 West Valley Jan Tu/Th 8-5 W 5-7 Sat 9-11 Feb Tu 8-2 Th 12-5 Mar Tu 8-2 Th 12-5

Siepel Timothy V 8912 Hebdon Rd West Valley, NY 14171

SWIS S/B/L ADDRESS & LEGAL DESCRIPTION & CK DIGIT

29.003-1-3.4 042200 Address: Schumacher Rd Town of: Ashford

312 - Vac w/imprv

West Valley Central School:

NYS Tax & Finance School District Code:

27,400

62.00

44.194

Parcel Acreage: 44.87

Account No.

Estimated State Aid:

Bank Code

CNTY 19,991,024

TOWN 144,476

PROPERTY TAXPAYER'S BILL OF RIGHTS

The Total Assessed Value of this property is:

Town Clerk/Tax Collector Office has been moved to the

Front of the building. Please use front door.

The Uniform Percentage of Value used to establish assessments in your municipality was: The assessor estimates the Full Market Value of this property as of July 1, 2012 was:

If you feel your assessment is too high, you have the right to seek a reduction in the future. For further information, please talk to your assessor or go to www.cattco.org/real_property. Please note that the period for filing complaints on the above assessment has passed.

Value Tax Purpose Full Value Estimate Value Exemption Exemption Tax Purpose Full Value Estimate

PROPERTY TAXES	<u>S</u>		% Change From	Taxable Assessed Value or Units	Rates per \$1000		
Taxing Purpose		Total Tax Levy	Prior Year		or per Unit	Tax Amount	
County Tax - 2014		1,022,579	5.0	27,400.00	13.406789	367.35	
Medicaid		600,078	-2.0	27,400.00	7.867488	215.57	
Town Tax - 2014		414,872	36.5	27,400.00	5.419489	148.49	
West Valley Fire	TOTAL	167,093	0.0	27,400.00	2.094571	57.39	
If 65 or over, and this is your primary residence, you may be							
eligible for a Sr. Citizen exemption. You must apply by 3/1.							
For more information, call your assessor at 716/942-6016							

Property description(s): 36 05 06

PENALTY SCHEDULE	renaity/interest	Amount	1 otal Due
Due By: 01/31/2014	0.00	788.80	788.80
02/28/2014	7.89	788.80	796.69
03/31/2014	15.78	788.80	804.58

TOTAL TAXES DUE

\$788.80

001157

Apply For Third Party Notification By: 11/30/2014

Schumacher Rd

CHECK BOX [] AND RETURN ENTIRE BILL FOR RECEIPT

2014 TOWN & COUNTY TAXES RECEIVER'S STUB Ashford Town of: Pay By: 01/31/2014 School: West Valley Central

0.00 788.80 788.80 02/28/2014 7.89 788.80 03/31/2014

Bank Code 796.69 15.78 788.80 804.58

TOTAL TAXES DUE \$788.80

042200 29.003-1-3.4

Bill No.

Siepel Timothy V 8912 Hebdon Rd West Valley, NY 14171



* For Fiscal Year 01/01/2014 to 12/31/2014

* Warrant Date 12/11/2013

Bill No. Sequence No.

48.65

001158 1001

Page No.

1 of 1

MAKE CHECKS PAYABLE TO:

Patricia R Dashnaw, Tax Coll

West Valley, NY 14171

716-942-6016 ext 8

PO Box 306

TO PAY IN PERSON

Ashford Community Center 9377 Route 240 West Valley Jan Tu/Th 8-5 W 5-7 Sat 9-11 Feb Tu 8-2 Th 12-5 Mar Tu 8-2 Th 12-5

Signore Sally 5871 Schumacher Rd West Valley, NY 14171

SWIS S/B/L ADDRESS & LEGAL DESCRIPTION & CK DIGIT

29.003-1-5.1 042200 Address: Schumacher Rd

Town of: Ashford

West Valley Central School:

NYS Tax & Finance School District Code:

22,500

62.00

36,290

323 - Vacant rural Roll Sect. 1

Parcel Acreage: Account No. 0682

Bank Code

Estimated State Aid:

CNTY 19,991,024

TOWN 144,476

PROPERTY TAXPAYER'S BILL OF RIGHTS

The Total Assessed Value of this property is:

The Uniform Percentage of Value used to establish assessments in your municipality was: The assessor estimates the Full Market Value of this property as of July 1, 2012 was:

If you feel your assessment is too high, you have the right to seek a reduction in the future. For further information, please talk to your assessor or go to www.cattco.org/real_property. Please note that the period for filing complaints on the above assessment has passed.

Town Clerk/Tax Collector Office has been moved to the

Front of the building. Please use front door.

Value Tax Purpose Full Value Estimate Value Exemption Exemption Tax Purpose Full Value Estimate

PROPERTY TAXES Taxing Purpose	<u> </u>	Total Tax Levy	% Change From Prior Year	Taxable Assessed Value or Units	Rates per \$1000 or per Unit	Tax Amount	
1 axing 1 ut pose		Total Tax Levy	11101 1 Cal		or per cint	1 ax Amount	
County Tax - 2014		1,022,579	5.0	22,500.00	13.406789	301.65	
Medicaid		600,078	-2.0	22,500.00	7.867488	177.02	
Town Tax - 2014		414,872	36.5	22,500.00	5.419489	121.94	
West Valley Fire	TOTAL	167,093	0.0	22,500.00	2.094571	47.13	
If 65 or over, and this is your primary residence, you may be							
eligible for a Sr. Citizen exemption. You must apply by 3/1.							
For more information, call your assessor at 716/942-6016							

Property description(s): 28/36-06-06

Penaity/Interest	<u>Amount</u>	<u> 1 otal Due</u>
0.00	647.74	647.74
6.48	647.74	654.22
12.95	647.74	660.69
	0.00 6.48	0.00 647.74 6.48 647.74

TOTAL TAXES DUE

\$647.74

Apply For Third Party Notification By: 11/30/2014

CHECK BOX [] AND RETURN ENTIRE BILL FOR RECEIPT

Bill No. 001158 2014 TOWN & COUNTY TAXES 042200 29.003-1-5.1 RECEIVER'S STUB Ashford Town of: Pay By: 01/31/2014 **Bank Code** 0.00 647.74 647.74 School: West Valley Central 02/28/2014 6.48 647.74 654.22 Property Address: Schumacher Rd TOTAL TAXES DUE 03/31/2014 12.95 647.74 660.69 \$647.74

Signore Sally 5871 Schumacher Rd West Valley, NY 14171



* For Fiscal Year 01/01/2014 to 12/31/2014

* Warrant Date 12/11/2013

Bill No. Sequence No.

82.90

001159 1002 1 of 1

Page No.

MAKE CHECKS PAYABLE TO:

Patricia R Dashnaw, Tax Coll PO Box 306

West Valley, NY 14171

716-942-6016 ext 8

TO PAY IN PERSON

Ashford Community Center 9377 Route 240 West Valley Jan Tu/Th 8-5 W 5-7 Sat 9-11 Feb Tu 8-2 Th 12-5

Mar Tu 8-2 Th 12-5

Signore Sally 5871 Schumacher Rd West Valley, NY 14171

SWIS S/B/L ADDRESS & LEGAL DESCRIPTION & CK DIGIT

29.003-1-6 042200 Address: Schumacher Rd

Town of: Ashford

West Valley Central School:

NYS Tax & Finance School District Code:

43,100

62.00

69.516

105 - Vac farmland Roll Sect. 1

Parcel Acreage: Account No. 0683

Bank Code

Estimated State Aid:

CNTY 19,991,024

TOWN 144,476

PROPERTY TAXPAYER'S BILL OF RIGHTS

The Total Assessed Value of this property is:

The Uniform Percentage of Value used to establish assessments in your municipality was: The assessor estimates the Full Market Value of this property as of July 1, 2012 was:

If you feel your assessment is too high, you have the right to seek a reduction in the future. For further information, please talk to your assessor or go to www.cattco.org/real_property. Please note that the period for filing complaints on the above assessment has passed.

Value Tax Purpose Full Value Estimate Value Exemption Exemption Tax Purpose Full Value Estimate

PROPERTY TAXES <u>Taxing Purpose</u>	Total Tax Levy	% Change From <u>Prior Year</u>	Taxable Assessed Value or Units	Rates per \$1000 or per Unit	Tax Amount
County Tax - 2014	1,022,579	5.0	43,100.00	13.406789	577.83
Medicaid	600,078	-2.0	43,100.00	7.867488	339.09
Town Tax - 2014	414,872	36.5	43,100.00	5.419489	233.58
West Valley Fire TOTAL	167,093	0.0	43,100.00	2.094571	90.28
If 65 or over, and this is your primary residence, you may be					
eligible for a Sr. Citizen exemption. You must apply by 3/1.					
For more information, call your assessor at 716/942-6016					
Town Clerk/Tax Collector Office	ce has been moved to the				

Property description(s): 28 -05 -06

Front of the building. Please use front door.

renaity/interest	Amount	Total Due
0.00	1,240.78	1,240.78
12.41	1,240.78	1,253.19
24.82	1,240.78	1,265.60
	0.00 12.41	0.00 1,240.78 12.41 1,240.78

TOTAL TAXES DUE

\$1,240.78

Apply For Third Party Notification By: 11/30/2014

CHECK BOX [] AND RETURN ENTIRE BILL FOR RECEIPT

Bill No. 001159 2014 TOWN & COUNTY TAXES 042200 RECEIVER'S STUB 29.003-1-6 Town of: Ashford Pay By: 01/31/2014 **Bank Code** 0.00 1,240.78 1,240.78 School: West Valley Central 02/28/2014 12.41 1,240.78 1,253.19 Property Address: Schumacher Rd TOTAL TAXES DUE 03/31/2014 24.82 1,240.78 1,265.60 \$1,240.78

Signore Sally 5871 Schumacher Rd West Valley, NY 14171



* For Fiscal Year 01/01/2014 to 12/31/2014

* Warrant Date 12/11/2013

Bill No. Sequence No.

67.86

001160 1003

Page No.

1 of 1

MAKE CHECKS PAYABLE TO:

Patricia R Dashnaw, Tax Coll PO Box 306

West Valley, NY 14171

716-942-6016 ext 8

TO PAY IN PERSON

Ashford Community Center 9377 Route 240 West Valley Jan Tu/Th 8-5 W 5-7 Sat 9-11

Feb Tu 8-2 Th 12-5 Mar Tu 8-2 Th 12-5

Signore Sally B 5871 Schumacher Rd West Valley, NY 14171 SWIS S/B/L ADDRESS & LEGAL DESCRIPTION & CK DIGIT

29.003-1-7.1 042200 Address: Schumacher Rd

Town of: Ashford

West Valley Central School:

NYS Tax & Finance School District Code:

322 - Rural vac>10 Roll Sect. 1

Parcel Acreage:

Account No.

Bank Code

CNTY 19,991,024 **Estimated State Aid:**

40,000

62.00

64.516

TOWN 144,476

PROPERTY TAXPAYER'S BILL OF RIGHTS

The Total Assessed Value of this property is:

Town Clerk/Tax Collector Office has been moved to the

Front of the building. Please use front door.

The Uniform Percentage of Value used to establish assessments in your municipality was:

The assessor estimates the Full Market Value of this property as of July 1, 2012 was:

If you feel your assessment is too high, you have the right to seek a reduction in the future. For further information, please talk to your assessor or go to www.cattco.org/real_property. Please note that the period for filing complaints on the above assessment has passed.

Value Tax Purpose Full Value Estimate Value Exemption Exemption Tax Purpose Full Value Estimate

PROPERTY TAXES Taxing Purpose	Tota	ıl Tax Lev <u>y</u>	% Change From <u>Prior Year</u>	Taxable Assessed Value or Units	Rates per \$1000 or per Unit	Tax Amount	
G		1.022.570		40,000,00	12.40.6700	52627	
County Tax - 2014		1,022,579	5.0	40,000.00	13.406789	536.27	
Medicaid		600,078	-2.0	40,000.00	7.867488	314.70	
Town Tax - 2014		414,872	36.5	40,000.00	5.419489	216.78	
West Valley Fire To	OTAL	167,093	0.0	40,000.00	2.094571	83.78	
If 65 or over, and this is your primary residence, you may be							
eligible for a Sr. Citizen exemption. You must apply by 3/1.							
For more information, call your assessor at 716/942-6016							

Property description(s): 28 05 06

PENALTY SCHEDULE	renaity/interest	Amount	Total Due
Due By: 01/31/2014	0.00	1,151.53	1,151.53
02/28/2014	11.52	1,151.53	1,163.05
03/31/2014	23.03	1,151.53	1,174.56

TOTAL TAXES DUE

\$1,151.53

Apply For Third Party Notification By: 11/30/2014

CHECK BOX [] AND RETURN ENTIRE BILL FOR RECEIPT

Bill No. 001160 2014 TOWN & COUNTY TAXES 042200 29.003-1-7.1 RECEIVER'S STUB Ashford Town of: Pay By: 01/31/2014 **Bank Code** 0.00 1.151.53 1.151.53 School: West Valley Central 02/28/2014 11.52 1,151.53 1,163.05 Property Address: Schumacher Rd TOTAL TAXES DUE 03/31/2014 1,151.53 1,174.56 23.03 \$1,151.53

Signore Sally B 5871 Schumacher Rd West Valley, NY 14171



* For Fiscal Year 01/01/2014 to 12/31/2014

* Warrant Date 12/11/2013

Bill No. Sequence No.

33.65

001161 1 of 1

Page No.

1004

MAKE CHECKS PAYABLE TO:

Patricia R Dashnaw, Tax Coll PO Box 306

West Valley, NY 14171

716-942-6016 ext 8

TO PAY IN PERSON

Ashford Community Center 9377 Route 240 West Valley Jan Tu/Th 8-5 W 5-7 Sat 9-11

Feb Tu 8-2 Th 12-5 Mar Tu 8-2 Th 12-5

Signore Sally B 5871 Schumacher Rd West Valley, NY 14171

SWIS S/B/L ADDRESS & LEGAL DESCRIPTION & CK DIGIT

29.003-1-19 042200

Address: 5871 Schumacher Rd

Town of: Ashford

West Valley Central School:

NYS Tax & Finance School District Code:

229,300

369.839

62.00

240 - Rural res Roll Sect. 1

Parcel Acreage: Account No. 1043

Estimated State Aid:

Bank Code

CNTY 19,991,024

TOWN 144,476

PROPERTY TAXPAYER'S BILL OF RIGHTS

The Total Assessed Value of this property is:

Town Clerk/Tax Collector Office has been moved to the

Front of the building. Please use front door.

The Uniform Percentage of Value used to establish assessments in your municipality was:

The assessor estimates the Full Market Value of this property as of July 1, 2012 was:

If you feel your assessment is too high, you have the right to seek a reduction in the future. For further information, please talk to your assessor or go to www.cattco.org/real_property. Please note that the period for filing complaints on the above assessment has passed.

Value Tax Purpose Full Value Estimate Value Exemption Exemption Tax Purpose Full Value Estimate

PROPERTY TAXES Taxing Purpose	<u>s</u>	<u>Total Tax Levy</u>	% Change From <u>Prior Year</u>	Taxable Assessed Value or Units	Rates per \$1000 or per Unit	Tax Amount	
County Tax - 2014		1,022,579	5.0	229,300.00	13.406789	3,074.18	
Medicaid		600,078	-2.0	229,300.00	7.867488	1,804.02	
Town Tax - 2014		414,872	36.5	229,300.00	5.419489	1,242.69	
West Valley Fire	TOTAL	167,093	0.0	229,300.00	2.094571	480.29	
If 65 or over, and this is your primary residence, you may be							
eligible for a Sr. Citizen exemption. You must apply by 3/1.							
For more information, call your assessor at 716/942-6016							

Property description(s): 28 05 06

Penalty/Interest	Amount	<u> 1 otal Due</u>
0.00	6,601.18	6,601.18
66.01	6,601.18	6,667.19
132.02	6,601.18	6,733.20
	0.00 66.01	0.00 6,601.18 66.01 6,601.18

TOTAL TAXES DUE

\$6,601.18

Apply For Third Party Notification By: 11/30/2014

West Valley Central

5871 Schumacher Rd

CHECK BOX [] AND RETURN ENTIRE BILL FOR RECEIPT

2014 TOWN & COUNTY TAXES RECEIVER'S STUB Town of: Ashford

Pay By: 01/31/2014 0.00 6.601.18 6,601.18 02/28/2014 66.01 6,601.18 03/31/2014 132.02 6,601.18

6,667.19 6.733.20 042200 29.003-1-19

Bank Code

Bill No.

TOTAL TAXES DUE

\$6,601.18

001161

Signore Sally B 5871 Schumacher Rd West Valley, NY 14171

School:



* For Fiscal Year 01/01/2014 to 12/31/2014

* Warrant Date 12/11/2013

Bill No. Sequence No.

001162 1005

Page No. 1 of 1

MAKE CHECKS PAYABLE TO:

Patricia R Dashnaw, Tax Coll PO Box 306

West Valley, NY 14171

716-942-6016 ext 8

TO PAY IN PERSON

Ashford Community Center 9377 Route 240 West Valley Jan Tu/Th 8-5 W 5-7 Sat 9-11 Feb Tu 8-2 Th 12-5

Mar Tu 8-2 Th 12-5

Sincon Realty Ll 210 S 9Th St Lewiston, NY 14092

SWIS S/B/L ADDRESS & LEGAL DESCRIPTION & CK DIGIT

19.002-1-4.27 042200

Address: Edies Rd Town of: Ashford

West Valley Central School:

NYS Tax & Finance School District Code:

32,300

62.00

105 - Vac farmland Roll Sect. 1

79.05

Parcel Acreage:

Account No. 1645

Bank Code

Estimated State Aid:

CNTY 19,991,024

TOWN 144,476

PROPERTY TAXPAYER'S BILL OF RIGHTS

The Total Assessed Value of this property is:

The Uniform Percentage of Value used to establish assessments in your municipality was:

The assessor estimates the Full Market Value of this property as of July 1, 2012 was:

52,097 If you feel your assessment is too high, you have the right to seek a reduction in the future. For further information, please talk to your assessor or go to www.cattco.org/real_property. Please note that the period for filing complaints

on the above assessment has passed.

Exemption	Value	Tax Purpose	Full Value Estimate	Exemption	Value	Tax Purpose	Full Value Estimate
Exchiption	v aruc	Tux Turpose	I dii value Estillate	Excliption	v aruc	Tax Turpose	Tull value Estillate

PROPERTY TAXES Taxing Purpose	Total Tax Levy	% Change From <u>Prior Year</u>	Taxable Assessed Value or Units	Rates per \$1000 or per Unit	Tax Amount		
County Tax - 2014	1,022,579	5.0	32,300.00	13.406789	433.04		
Medicaid	600,078	-2.0	32,300.00	7.867488	254.12		
Town Tax - 2014	414,872	36.5	32,300.00	5.419489	175.05		
School Relevy					1,368.32		
West Valley Fire TOTAL	167,093	0.0	32,300.00	2.094571	67.65		
If 65 or over, and this is your primary residence, you may be							
eligible for a Sr. Citizen exemption. You must apply by 3/1.							

For more information, call your assessor at 716/942-6016 Town Clerk/Tax Collector Office has been moved to the Front of the building. Please use front door.

Taxes from one or more prior levies remain due and owing as of 12/10/12. For payment information contact the County Treasurers

Office at 716/701-3296 or 716/938-2290.

Property description(s): 75,76-6-7,6

Penalty/Interest	<u>Amount</u>	Total Due
0.00	2,298.18	2,298.18
22.98	2,298.18	2,321.16
45.96	2,298.18	2,344.14
	0.00 22.98	0.00 2,298.18 22.98 2,298.18

TOTAL TAXES DUE

\$2,298.18

001162

Apply For Third Party Notification By: 11/30/2014

Ashford

Edies Rd

West Valley Central

CHECK BOX [] AND RETURN ENTIRE BILL FOR RECEIPT

2014 TOWN & COUNTY TAXES RECEIVER'S STUB

Pay By: 01/31/2014 0.00 2,298,18 2,298.18 02/28/2014 22.98 2,298.18 2,321.16 03/31/2014 45.96 2,298.18 2,344.14

042200 19.002-1-4.27 **Bank Code**

TOTAL TAXES DUE

Bill No.

\$2,298.18 ** Prior Taxes Due **

Sincon Realty L1 210 S 9Th St Lewiston, NY 14092

Property Address:

Town of:

School:



* For Fiscal Year 01/01/2014 to 12/31/2014

* Warrant Date 12/11/2013

Bill No. Sequence No.

001163

Page No.

1006 1 of 1

MAKE CHECKS PAYABLE TO:

Patricia R Dashnaw, Tax Coll PO Box 306

716-942-6016 ext 8

West Valley, NY 14171

TO PAY IN PERSON

Ashford Community Center 9377 Route 240 West Valley Jan Tu/Th 8-5 W 5-7 Sat 9-11 Feb Tu 8-2 Th 12-5 Mar Tu 8-2 Th 12-5

Sion John B Sion Joyce M 10619 Édies Rd Springville, NY 14141

SWIS S/B/L ADDRESS & LEGAL DESCRIPTION & CK DIGIT

10.004-1-32 042200 Address: 10619 Edies Rd Town of: Ashford

Griffith Institute School:

NYS Tax & Finance School District Code:

51.900

62.00

83,710

210 - 1 Family Res Roll Sect. 1 Parcel Acreage: 7.57

Account No. 0668

Bank Code

Estimated State Aid:

CNTY 19,991,024

TOWN 144,476

PROPERTY TAXPAYER'S BILL OF RIGHTS

The Total Assessed Value of this property is:

Town Clerk/Tax Collector Office has been moved to the

Front of the building. Please use front door.

The Uniform Percentage of Value used to establish assessments in your municipality was: The assessor estimates the Full Market Value of this property as of July 1, 2012 was:

If you feel your assessment is too high, you have the right to seek a reduction in the future. For further information, please talk to your assessor or go to www.cattco.org/real_property. Please note that the period for filing complaints on the above assessment has passed.

Value Tax Purpose Full Value Estimate Value Exemption Exemption Tax Purpose Full Value Estimate

PROPERTY TAXES		% Change From	Taxable Assessed Value or Units	Rates per \$1000				
Taxing Purpose	Total Tax Levy	Prior Year		or per Unit	Tax Amount			
County Tax - 2014	1,022,579	5.0	51,900.00	13.406789	695.81			
Medicaid	600,078	-2.0	51,900.00	7.867488	408.32			
Town Tax - 2014	414,872	36.5	51,900.00	5.419489	281.27			
West Valley Fire TOTAL	L 167,093	0.0	51,900.00	2.094571	108.71			
If 65 or over, and this is your primary residence, you may be								
eligible for a Sr. Citizen exemption. You must apply by 3/1.								
For more information, call your assessor at 716/942-6016								

Property description(s): 73 06 06

PENALIT SCHEDULE	r enanty/interest	Amount	Total Due
Due By: 01/31/2014	0.00	1,494.11	1,494.11
02/28/2014	14.94	1,494.11	1,509.05
03/31/2014	29.88	1,494.11	1,523.99

TOTAL TAXES DUE

\$1,494.11

Apply For Third Party Notification By: 11/30/2014

CHECK BOX [] AND RETURN ENTIRE BILL FOR RECEIPT

Bill No. 001163 2014 TOWN & COUNTY TAXES 042200 RECEIVER'S STUB 10.004-1-32 Ashford Town of: Pay By: 01/31/2014 **Bank Code** 0.00 1,494.11 1,494.11 School: Griffith Institute 02/28/2014 14.94 1,494.11 1,509.05 Property Address: 10619 Edies Rd TOTAL TAXES DUE 1,494.11 03/31/2014 29.88 1,523.99 \$1,494.11

Sion John B Sion Jovce M 10619 Édies Rd Springville, NY 14141



* For Fiscal Year 01/01/2014 to 12/31/2014

* Warrant Date 12/11/2013

Bill No. Sequence No.

001165 1007

Page No.

1 of 1

MAKE CHECKS PAYABLE TO:

Patricia R Dashnaw, Tax Coll PO Box 306

West Valley, NY 14171 716-942-6016 ext 8

TO PAY IN PERSON

Ashford Community Center 9377 Route 240 West Valley Jan Tu/Th 8-5 W 5-7 Sat 9-11 Feb Tu 8-2 Th 12-5 Mar Tu 8-2 Th 12-5

Skinner Family Tr I. Warren W.skinner Trste 9686 Nys Rte 240 West Valley, NY 14171

SWIS S/B/L ADDRESS & LEGAL DESCRIPTION & CK DIGIT

20.003-1-22 042200

Address: 9752 Rock Springs Rd

Town of: Ashford

School: West Valley Central

NYS Tax & Finance School District Code:

68,500

62.00

110,484

240 - Rural res Roll Sect. 1

Parcel Acreage: Account No.

Bank Code

CNTY 19,991,024 **Estimated State Aid:**

87.25

TOWN 144,476

PROPERTY TAXPAYER'S BILL OF RIGHTS

The Total Assessed Value of this property is:

The Uniform Percentage of Value used to establish assessments in your municipality was:

The assessor estimates the Full Market Value of this property as of July 1, 2012 was:

If you feel your assessment is too high, you have the right to seek a reduction in the future. For further information, please talk to your assessor or go to www.cattco.org/real_property. Please note that the period for filing complaints on the above assessment has passed.

Value Tax Purpose Full Value Estimate Value Exemption Exemption Tax Purpose Full Value Estimate

PROPERTY TAXE	<u>S</u>		% Change From	Taxable Assessed Value or Units	Rates per_\$1000			
Taxing Purpose		Total Tax Levy	Prior Year		<u>or per Unit</u>	Tax Amount		
County Tax - 2014		1,022,579	5.0	68,500.00	13.406789	918.37		
Medicaid		600,078	-2.0	68,500.00	7.867488	538.92		
Town Tax - 2014		414,872	36.5	68,500.00	5.419489	371.24		
West Valley Fire	TOTAL	167,093	0.0	68,500.00	2.094571	143.48		
If 65 or over, and this is your primary residence, you may be								
eligible for a Sr. Citizen exemption. You must apply by 3/1.								
For more information, call your assessor at 716/942-6016								

Property description(s): 39/47 05 06

Front of the building. Please use front door.

Town Clerk/Tax Collector Office has been moved to the

Penalty/Interest	Amount	Total Due
0.00	1,972.01	1,972.01
19.72	1,972.01	1,991.73
39.44	1,972.01	2,011.45
	0.00 19.72	0.00 1,972.01 19.72 1,972.01

TOTAL TAXES DUE

\$1,972.01

Apply For Third Party Notification By: 11/30/2014

CHECK BOX [] AND RETURN ENTIRE BILL FOR RECEIPT

Bill No. 001165 2014 TOWN & COUNTY TAXES 042200 RECEIVER'S STUB 20.003-1-22 Ashford Town of: Pay By: 01/31/2014 **Bank Code** 0.00 1.972.01 1.972.01 School: West Valley Central 02/28/2014 19.72 1,972.01 1,991.73 Property Address: 9752 Rock Springs Rd TOTAL TAXES DUE 03/31/2014 39.44 1,972.01 2,011.45 \$1,972.01

Skinner Family Tr I. Warren W.skinner Trste 9686 Nys Rte 240 West Valley, NY 14171



* For Fiscal Year 01/01/2014 to 12/31/2014

* Warrant Date 12/11/2013

Bill No. Sequence No.

001166

Page No.

1008 1 of 1

MAKE CHECKS PAYABLE TO:

Patricia R Dashnaw, Tax Coll PO Box 306

West Valley, NY 14171

716-942-6016 ext 8

TO PAY IN PERSON

Ashford Community Center 9377 Route 240 West Valley Jan Tu/Th 8-5 W 5-7 Sat 9-11 Feb Tu 8-2 Th 12-5

Mar Tu 8-2 Th 12-5

Skinner Warren W Skinner Wilma J 9686 Rte 240 West Valley, NY 14171

SWIS S/B/L ADDRESS & LEGAL DESCRIPTION & CK DIGIT

042200 20.004-1-57

Address: 9686 Nys Rte 240

Town of: Ashford

School: West Valley Central

NYS Tax & Finance School District Code:

48,200

62.00

210 - 1 Family Res Roll Sect. 1 **Parcel Dimensions:** 122.00 X 175.00

Account No.

Bank Code

Estimated State Aid:

CNTY 19,991,024

TOWN 144,476

PROPERTY TAXPAYER'S BILL OF RIGHTS

The Total Assessed Value of this property is:

The Uniform Percentage of Value used to establish assessments in your municipality was:

The assessor estimates the Full Market Value of this property as of July 1, 2012 was:

77,742 If you feel your assessment is too high, you have the right to seek a reduction in the future. For further information,

please talk to your assessor or go to www.cattco.org/real_property. Please note that the period for filing complaints on the above assessment has passed.

Value Tax Purpose Full Value Estimate Value Exemption Exemption Tax Purpose Full Value Estimate 12,050 COUNTY/TOWN Cvet C/t 19,435

PROPERTY TAXES Taxing Purpose	Total Tax Levy	% Change From <u>Prior Year</u>	Taxable Assessed Value or Units	Rates per \$1000 or per Unit	Tax Amount
County Tax - 2014	1,022,579	5.0	36,150.00	13.406789	484.66
Medicaid	600,078	-2.0	36,150.00	7.867488	284.41
Town Tax - 2014	414,872	36.5	36,150.00	5.419489	195.91
West Valley Fire TOTAL	167,093	0.0	48,200.00	2.094571	100.96
West Valley Light TOTAL	9,239	0.0	48,200.00	.743235	35.82
If 65 or over, and this is your prima	ry residence, you may be				

eligible for a Sr. Citizen exemption. You must apply by 3/1. For more information, call your assessor at 716/942-6016 Town Clerk/Tax Collector Office has been moved to the Front of the building. Please use front door.

Property description(s): 15 05 06

PENALTY SCHEDULE	Penaity/Interest	<u>Amount</u>	Total Due
Due By: 01/31/2014	0.00	1,101.76	1,101.76
02/28/2014	11.02	1,101.76	1,112.78
03/31/2014	22.04	1,101.76	1,123.80

TOTAL TAXES DUE

\$1,101.76

Apply For Third Party Notification By: 11/30/2014

CHECK BOX [] AND RETURN ENTIRE BILL FOR RECEIPT

Bill No. 001166 2014 TOWN & COUNTY TAXES 042200 RECEIVER'S STUB 20.004-1-57 Ashford Town of: 1,101.76 Bank Code Pay By: 01/31/2014 0.00 1.101.76 School: West Valley Central 02/28/2014 11.02 1,101.76 1,112.78 Property Address: 9686 Nys Rte 240 TOTAL TAXES DUE 03/31/2014 22.04 1,101.76 1,123.80 \$1,101.76

Skinner Warren W Skinner Wilma J 9686 Rte 240 West Valley, NY 14171



* For Fiscal Year 01/01/2014 to 12/31/2014

* Warrant Date 12/11/2013

Bill No. Sequence No.

3.35

001167

Page No.

1009 1 of 1

MAKE CHECKS PAYABLE TO:

PO Box 306

West Valley, NY 14171

716-942-6016 ext 8

Patricia R Dashnaw, Tax Coll

TO PAY IN PERSON

Ashford Community Center 9377 Route 240 West Valley Jan Tu/Th 8-5 W 5-7 Sat 9-11

Feb Tu 8-2 Th 12-5 Mar Tu 8-2 Th 12-5

Skutnik Richard P 11153 Bolton Rd Springville, NY 14141

SWIS S/B/L ADDRESS & LEGAL DESCRIPTION & CK DIGIT

11.002-2-17 042200

Address: West Town Line Rd

Town of: Ashford

West Valley Central School:

NYS Tax & Finance School District Code:

314 - Rural vac<10 Roll Sect. 1

2,700

62.00

4,355

Parcel Acreage:

Account No.

Estimated State Aid:

Bank Code

CNTY 19,991,024

TOWN 144,476

PROPERTY TAXPAYER'S BILL OF RIGHTS

The Total Assessed Value of this property is:

The Uniform Percentage of Value used to establish assessments in your municipality was:

The assessor estimates the Full Market Value of this property as of July 1, 2012 was:

If you feel your assessment is too high, you have the right to seek a reduction in the future. For further information, please talk to your assessor or go to www.cattco.org/real_property. Please note that the period for filing complaints on the above assessment has passed.

Value Tax Purpose Full Value Estimate Value Exemption Exemption Tax Purpose Full Value Estimate

PROPERTY TAXES Taxing Purpose	<u>S</u>	Total Tax Levy	% Change From <u>Prior Year</u>	Taxable Assessed Value or Units	Rates per \$1000 or per Unit	Tax Amount
County Tax - 2014		1,022,579	5.0	2,700.00	13.406789	36.20
Medicaid		600,078	-2.0	2,700.00	7.867488	21.24
Town Tax - 2014		414,872	36.5	2,700.00	5.419489	14.63
School Relevy						114.37
West Valley Fire	TOTAL	167,093	0.0	2,700.00	2.094571	5.66
If 65 or over, and this	is your prima	ry residence, you may be				
eligible for a Sr. Citiz	en exemption.	You must apply by 3/1.				

For more information, call your assessor at 716/942-6016 Town Clerk/Tax Collector Office has been moved to the Front of the building. Please use front door.

Taxes from one or more prior levies remain due and owing as of 12/10/12. For payment information contact the County Treasurers

Office at 716/701-3296 or 716/938-2290.

Property description(s): 39 06 06

PENALTY SCHEDULE	Penalty/Interest	Amount	Total Due	TOTAL TAVES DUE
Due By: 01/31/2014	0.00	192.10	192.10	TOTAL TAXES DUE
02/28/2014	1.92	192.10	194.02	
03/31/2014	3.84	192.10	195.94	

\$192.10

001167

Apply For Third Party Notification By: 11/30/2014

CHECK BOX [] AND RETURN ENTIRE BILL FOR RECEIPT

042200 11.002-2-17 RECEIVER'S STUB Ashford Town of: Pay By: 01/31/2014 Bank Code 0.00 192.10 192.10 School: West Valley Central 02/28/2014 1.92 192.10 194.02 Property Address: West Town Line Rd

Skutnik Richard P 11153 Bolton Rd Springville, NY 14141

192.10 03/31/2014 3.84 195.94

2014 TOWN & COUNTY TAXES

TOTAL TAXES DUE \$192.10

** Prior Taxes Due **

Bill No.



* For Fiscal Year 01/01/2014 to 12/31/2014

* Warrant Date 12/11/2013

Bill No. Sequence No.

001168 1010

Page No.

1 of 1

MAKE CHECKS PAYABLE TO:

Patricia R Dashnaw, Tax Coll PO Box 306

716-942-6016 ext 8

West Valley, NY 14171

TO PAY IN PERSON

Ashford Community Center 9377 Route 240 West Valley Jan Tu/Th 8-5 W 5-7 Sat 9-11

Feb Tu 8-2 Th 12-5 Mar Tu 8-2 Th 12-5

Slisz Harry F 105 Raymond Ave Cheektowaga, NY 14227

SWIS S/B/L ADDRESS & LEGAL DESCRIPTION & CK DIGIT

20.002-3-10.11 042200 Address: 5206 Gooseneck Rd

Town of: Ashford

West Valley Central School:

NYS Tax & Finance School District Code:

42,400

62.00

68,387

270 - Mfg housing Roll Sect. 1 5.45

Parcel Acreage: Account No.

Bank Code

CNTY 19,991,024 **Estimated State Aid:**

TOWN 144,476

PROPERTY TAXPAYER'S BILL OF RIGHTS

The Total Assessed Value of this property is:

The Uniform Percentage of Value used to establish assessments in your municipality was: The assessor estimates the Full Market Value of this property as of July 1, 2012 was:

If you feel your assessment is too high, you have the right to seek a reduction in the future. For further information, please talk to your assessor or go to www.cattco.org/real_property. Please note that the period for filing complaints on the above assessment has passed.

Exemption	Value	Tax Purpose	Full Value Estimate	Exemption	Value	Tax Purpose	Full Value Estimate

PROPERTY TAXES <u>Taxing Purpose</u>	Total Tax Levy	% Change From <u>Prior Year</u>	Taxable Assessed Value or Units	Rates per \$1000 or per Unit	Tax Amount		
County Tax - 2014	1,022,579	5.0	42,400.00	13.406789	568.45		
Medicaid	600,078	-2.0	42,400.00	7.867488	333.58		
Town Tax - 2014	414,872	36.5	42,400.00	5.419489	229.79		
School Relevy					1,796.18		
West Valley Fire TOTAL	167,093	0.0	42,400.00	2.094571	88.81		
If 65 or over, and this is your primary residence, you may be							
eligible for a Sr. Citizen exemption. You must apply by 3/1.							

For more information, call your assessor at 716/942-6016 Town Clerk/Tax Collector Office has been moved to the Front of the building. Please use front door. Taxes from one or more prior levies remain due and owing as of

12/10/12. For payment information contact the County Treasurers

Office at 716/701-3296 or 716/938-2290.

Property description(s): 43 06 06

PENALTY SCHEDULE	Penalty/Interest	<u>Amount</u>	Total Due	TOTAL
Due By: 01/31/2014	0.00	3,016.81	3,016.81	TOTAI
02/28/2014	30.17	3,016.81	3,046.98	
03/31/2014	60.34	3,016.81	3,077.15	

L TAXES DUE

\$3,016.81

001168

Apply For Third Party Notification By: 11/30/2014

CHECK BOX [] AND RETURN ENTIRE BILL FOR RECEIPT

2014 TOWN & COUNTY TAXES RECEIVER'S STUB Ashford Town of: Pay By: 01/31/2014 0.00 3.016.81 School: West Valley Central Property Address: 5206 Gooseneck Rd

Slisz Harry F 105 Raymond Ave Cheektowaga, NY 14227

3.016.81 02/28/2014 30.17 3,016.81 3,046.98 03/31/2014 60.34 3,077.15 3,016.81

TOTAL TAXES DUE \$3,016.81

** Prior Taxes Due **

042200 20.002-3-10.11

Bill No.

Bank Code



* For Fiscal Year 01/01/2014 to 12/31/2014

* Warrant Date 12/11/2013

Bill No. Sequence No.

001169 1011

Page No.

1 of 1

MAKE CHECKS PAYABLE TO:

Patricia R Dashnaw, Tax Coll PO Box 306

West Valley, NY 14171

716-942-6016 ext 8

TO PAY IN PERSON

Ashford Community Center 9377 Route 240 West Valley Jan Tu/Th 8-5 W 5-7 Sat 9-11

Feb Tu 8-2 Th 12-5 Mar Tu 8-2 Th 12-5

Sloand William J Sloand Kathy L PO Box 61

West Valley, NY 14171

SWIS S/B/L ADDRESS & LEGAL DESCRIPTION & CK DIGIT

29.011-1-1 042200 Address: 5441 Dole St Town of: Ashford

West Valley Central School:

NYS Tax & Finance School District Code:

96,900

62.00

156,290

210 - 1 Family Res Roll Sect. 1

15.58

Parcel Acreage:

Account No.

Bank Code

Estimated State Aid:

CNTY 19,991,024

TOWN 144,476

PROPERTY TAXPAYER'S BILL OF RIGHTS

The Total Assessed Value of this property is:

The Uniform Percentage of Value used to establish assessments in your municipality was: The assessor estimates the Full Market Value of this property as of July 1, 2012 was:

If you feel your assessment is too high, you have the right to seek a reduction in the future. For further information,

please talk to your assessor or go to www.cattco.org/real_property. Please note that the period for filing complaints on the above assessment has passed. Value Tax Purpose Full Value Estimate Value Exemption Exemption Tax Purpose Full Value Estimate

PROPERTY TAXE Taxing Purpose	<u>S</u>	Total Tax Levy	% Change From <u>Prior Year</u>	Taxable Assessed Value or Units	Rates per \$1000 or per Unit	Tax Amount
County Tax - 2014		1,022,579	5.0	96,900.00	13.406789	1,299.12
Medicaid		600,078	-2.0	96,900.00	7.867488	762.36
Town Tax - 2014		414,872	36.5	96,900.00	5.419489	525.15
School Relevy						3,318.05
West Valley Fire	TOTAL	167,093	0.0	96,900.00	2.094571	202.96
West Valley Light	TOTAL	9,239	0.0	96,900.00	.743235	72.02
If 65 or over, and thi	s is your prima	ry residence, you may be				

eligible for a Sr. Citizen exemption. You must apply by 3/1. For more information, call your assessor at 716/942-6016 Town Clerk/Tax Collector Office has been moved to the Front of the building. Please use front door.

Property description(s): 22 05 06

Penalty/Interest	<u>Amount</u>	Total Due
0.00	6,179.66	6,179.66
61.80	6,179.66	6,241.46
123.59	6,179.66	6,303.25
	0.00 61.80	0.00 6,179.66 61.80 6,179.66

TOTAL TAXES DUE

\$6,179.66

Apply For Third Party Notification By: 11/30/2014

5441 Dole St

CHECK BOX [] AND RETURN ENTIRE BILL FOR RECEIPT

2014 TOWN & COUNTY TAXES RECEIVER'S STUB Ashford Town of: School: West Valley Central

Pay By: 01/31/2014 0.00 6.179.66 6.179.66 02/28/2014 61.80 6,179.66 6,241.46 03/31/2014 123.59 6,179.66 6,303.25

Bill No. 001169 042200 29.011-1-1

Bank Code

TOTAL TAXES DUE

\$6,179.66

Sloand William J Sloand Kathy L PO Box 61 West Valley, NY 14171



* For Fiscal Year 01/01/2014 to 12/31/2014

* Warrant Date 12/11/2013

Bill No. Sequence No.

8.10

001170 1012

\$218.79

Page No. 1 of 1

MAKE CHECKS PAYABLE TO:

Patricia R Dashnaw, Tax Coll PO Box 306

West Valley, NY 14171

716-942-6016 ext 8

TO PAY IN PERSON

Ashford Community Center 9377 Route 240 West Valley Jan Tu/Th 8-5 W 5-7 Sat 9-11

Feb Tu 8-2 Th 12-5 Mar Tu 8-2 Th 12-5

Smallback Donald Bice Juliet 55 Knox Rd East Aurora, NY 14052 SWIS S/B/L ADDRESS & LEGAL DESCRIPTION & CK DIGIT

28.004-2-1.11 042200

Address: Prill Rd Town of: Ashford

West Valley Central School:

NYS Tax & Finance School District Code:

314 - Rural vac<10 Roll Sect. 1

Parcel Acreage: Account No.

Bank Code

CNTY 19,991,024 **Estimated State Aid:** 7,600

62.00

12.258

TOWN 144,476

PROPERTY TAXPAYER'S BILL OF RIGHTS

The Total Assessed Value of this property is:

The Uniform Percentage of Value used to establish assessments in your municipality was:

The assessor estimates the Full Market Value of this property as of July 1, 2012 was:

If you feel your assessment is too high, you have the right to seek a reduction in the future. For further information,

please talk to your assessor or go to www.cattco.org/real_property. Please note that the period for filing complaints on the above assessment has passed.

Value Tax Purpose Full Value Estimate Value Exemption Exemption Tax Purpose Full Value Estimate

PROPERTY TAXES <u>Taxing Purpose</u>	Total Tax Levy	% Change From <u>Prior Year</u>	Taxable Assessed Value or Units	Rates per \$1000 or per Unit	Tax Amount
County Tax - 2014	1,022,579	5.0	7,600.00	13.406789	101.89
Medicaid	600,078	-2.0	7,600.00	7.867488	59.79
Town Tax - 2014	414,872	36.5	7,600.00	5.419489	41.19
West Valley Fire TOTAL	167,093	0.0	7,600.00	2.094571	15.92
If 65 or over, and this is your prin	mary residence, you may be				
eligible for a Sr. Citizen evempti	on Vou must apply by 3/1				

eligible for a Sr. Citizen exemption. You must apply by 3/1. For more information, call your assessor at 716/942-6016 Town Clerk/Tax Collector Office has been moved to the Front of the building. Please use front door.

Property description(s): 60-5-6

PENALTY SCHEDULE	Penalty/Interest	Amount	Total Due	TOTAL TAXES DIE	φ 310.7 0
Due By: 01/31/2014	0.00	218.79	218.79	TOTAL TAXES DUE	\$218.79
02/28/2014	2.19	218.79	220.98		
03/31/2014	4.38	218.79	223.17		

Apply For Third Party Notification By: 11/30/2014

CHECK BOX [] AND RETURN ENTIRE BILL FOR RECEIPT

Bill No. 001170 2014 TOWN & COUNTY TAXES 042200 28.004-2-1.11 RECEIVER'S STUB Ashford Town of: Pay By: 01/31/2014 **Bank Code** 0.00 218.79 218.79 School: West Valley Central 02/28/2014 2.19 218.79 220.98 Property Address: Prill Rd TOTAL TAXES DUE 03/31/2014 4.38 218.79 223.17

Smallback Donald Bice Juliet 55 Knox Rd East Aurora, NY 14052



* For Fiscal Year 01/01/2014 to 12/31/2014

* Warrant Date 12/11/2013

Bill No. Sequence No.

3.15

001171 1013

Page No.

1 of 1

MAKE CHECKS PAYABLE TO:

Patricia R Dashnaw, Tax Coll

West Valley, NY 14171

716-942-6016 ext 8

PO Box 306

TO PAY IN PERSON

Ashford Community Center 9377 Route 240 West Valley Jan Tu/Th 8-5 W 5-7 Sat 9-11 Feb Tu 8-2 Th 12-5

Mar Tu 8-2 Th 12-5

Smith David R Smith Julia M 6286 Fox Valley Rd West Valley, NY 14171

SWIS S/B/L ADDRESS & LEGAL DESCRIPTION & CK DIGIT

19.004-2-8.5 042200

Address: 6286 Fox Valley Rd

Town of: Ashford

School: West Valley Central

NYS Tax & Finance School District Code:

210 - 1 Family Res Roll Sect. 1

Parcel Acreage:

Account No.

Bank Code

CNTY 19,991,024 **Estimated State Aid:** 60,000

62.00

96,774

TOWN 144,476

PROPERTY TAXPAYER'S BILL OF RIGHTS

The Total Assessed Value of this property is:

The Uniform Percentage of Value used to establish assessments in your municipality was: The assessor estimates the Full Market Value of this property as of July 1, 2012 was:

If you feel your assessment is too high, you have the right to seek a reduction in the future. For further information, please talk to your assessor or go to www.cattco.org/real_property. Please note that the period for filing complaints

on the above assessment has passed.

Town Clerk/Tax Collector Office has been moved to the

Front of the building. Please use front door.

Exemption	<u>Value</u>	Tax Purpose	Full Value Estimate	<u>Exemption</u>	<u>Value</u>	Tax Purpose	Full Value Estimate

PROPERTY TAXES	<u>S</u>		% Change From	Taxable Assessed Value or Units	Rates per \$1000		
Taxing Purpose		Total Tax Levy	Prior Year		or per Unit	Tax Amount	
County Tax - 2014		1,022,579	5.0	60,000.00	13.406789	804.41	
Medicaid		600,078	-2.0	60,000.00	7.867488	472.05	
Town Tax - 2014		414,872	36.5	60,000.00	5.419489	325.17	
West Valley Fire	TOTAL	167,093	0.0	60,000.00	2.094571	125.67	
If 65 or over, and this is your primary residence, you may be							
eligible for a Sr. Citiz	en exemption	n. You must apply by 3/1.					
For more information, call your assessor at 716/942-6016							

Property description(s): 46-5-6

$T \cap T$	1 otal Due	Amount	renaity/interest	PENALTY SCHEDULE
TO	1,727.30	1,727.30	0.00	Due By: 01/31/2014
	1,744.57	1,727.30	17.27	02/28/2014
	1,761.85	1,727.30	34.55	03/31/2014
	1,744.57	1,727.30	17.27	02/28/2014

TAL TAXES DUE

\$1,727.30

Apply For Third Party Notification By: 11/30/2014

CHECK BOX [] AND RETURN ENTIRE BILL FOR RECEIPT

Bill No. 001171 2014 TOWN & COUNTY TAXES 042200 19.004-2-8.5 RECEIVER'S STUB Ashford Town of: Pay By: 01/31/2014 **Bank Code** 0.00 1,727.30 1,727.30 School: West Valley Central 02/28/2014 17.27 1,727.30 1,744.57 Property Address: 6286 Fox Valley Rd TOTAL TAXES DUE 03/31/2014 34.55 1,727.30 1,761.85 \$1,727.30

Smith David R Smith Julia M 6286 Fox Valley Rd West Valley, NY 14171



* For Fiscal Year 01/01/2014 to 12/31/2014

* Warrant Date 12/11/2013

Bill No. Sequence No.

3.00

001173

Page No.

1014 1 of 1

MAKE CHECKS PAYABLE TO:

Patricia R Dashnaw, Tax Coll PO Box 306

West Valley, NY 14171

716-942-6016 ext 8

TO PAY IN PERSON

Ashford Community Center 9377 Route 240 West Valley Jan Tu/Th 8-5 W 5-7 Sat 9-11

Feb Tu 8-2 Th 12-5 Mar Tu 8-2 Th 12-5

Smith Jason M 5622 Heinz Rd

West Valley, NY 14171

SWIS S/B/L ADDRESS & LEGAL DESCRIPTION & CK DIGIT

20.001-1-3.11 042200 Address: 5622 Heinz Rd

Town of: Ashford

West Valley Central School:

NYS Tax & Finance School District Code:

270 - Mfg housing Roll Sect. 1

Parcel Acreage:

Account No.

Bank Code

CNTY 19,991,024 **Estimated State Aid:**

60,000

62.00

96,774

TOWN 144,476

PROPERTY TAXPAYER'S BILL OF RIGHTS

The Total Assessed Value of this property is:

The Uniform Percentage of Value used to establish assessments in your municipality was: The assessor estimates the Full Market Value of this property as of July 1, 2012 was:

If you feel your assessment is too high, you have the right to seek a reduction in the future. For further information, please talk to your assessor or go to www.cattco.org/real_property. Please note that the period for filing complaints

on the above assessment has passed.

Value Tax Purpose Full Value Estimate Value Exemption Exemption Tax Purpose Full Value Estimate

PROPERTY TAXES		% Change From Taxable Assessed Value or Units		Rates per \$1000			
Taxing Purpose	Total Tax Levy	Prior Year		or per Unit	Tax Amount		
County Tax - 2014	1,022,579	5.0	60,000.00	13.406789	804.41		
Medicaid	600,078	-2.0	60,000.00	7.867488	472.05		
Town Tax - 2014	414,872	36.5	60,000.00	5.419489	325.17		
West Valley Fire TOTAL	167,093	0.0	60,000.00	2.094571	125.67		
If 65 or over, and this is your primary residence, you may be							
11 11 1 0 0 01.1	37 . 1 1 0/1						

eligible for a Sr. Citizen exemption. You must apply by 3/1. For more information, call your assessor at 716/942-6016 Town Clerk/Tax Collector Office has been moved to the Front of the building. Please use front door.

Property description(s): 50-06-06

PENALTY SCHEDULE	Penalty/Interest	Amount	Total Due	TOTAL TAVECDIE
Due By: 01/31/2014	0.00	1,727.30	1,727.30	TOTAL TAXES DUE
02/28/2014	17.27	1,727.30	1,744.57	
03/31/2014	34.55	1,727.30	1,761.85	

\$1,727.30

001173

Apply For Third Party Notification By: 11/30/2014

CHECK BOX [] AND RETURN ENTIRE BILL FOR RECEIPT

2014 TOWN & COUNTY TAXES RECEIVER'S STUB Ashford Town of: Pay By: 01/31/2014 School: West Valley Central

0.00 1,727.30 1,727.30 02/28/2014 17.27 1,727.30 1,744.57 03/31/2014 34.55 1,727.30 1,761.85

TOTAL TAXES DUE \$1,727.30

042200 20.001-1-3.11

Bill No.

Bank Code

Smith Jason M 5622 Heinz Rd West Valley, NY 14171

5622 Heinz Rd



* For Fiscal Year 01/01/2014 to 12/31/2014

MAKE CHECKS PAYABLE TO:

* Warrant Date 12/11/2013

Bill No. Sequence No.

Page No.

001175

1 of 1

1015

SWIS S/B/L ADDRESS & LEGAL DESCRIPTION & CK DIGIT TO PAY IN PERSON 29.001-1-16.1

042200

Address:

Town of:

Patricia R Dashnaw, Tax Coll Ashford Community Center West Valley, NY 14171

716-942-6016 ext 8

PO Box 306

9377 Route 240 West Valley Jan Tu/Th 8-5 W 5-7 Sat 9-11 Feb Tu 8-2 Th 12-5 Mar Tu 8-2 Th 12-5

School: West Valley Central NYS Tax & Finance School District Code:

52,800

62.00

85.161

9200 Stady Rd

270 - Mfg housing Roll Sect. 1

Parcel Acreage: 16.65

Ashford

Account No.

Estimated State Aid:

Bank Code

CNTY 19,991,024

TOWN 144,476

Smith Roswell J Smith Barbara J 10160 182nd Lane S Boca Raton, FL 33498

PROPERTY TAXPAYER'S BILL OF RIGHTS

The Total Assessed Value of this property is:

The Uniform Percentage of Value used to establish assessments in your municipality was:

The assessor estimates the Full Market Value of this property as of July 1, 2012 was:

If you feel your assessment is too high, you have the right to seek a reduction in the future. For further information, please talk to your assessor or go to www.cattco.org/real_property. Please note that the period for filing complaints on the above assessment has passed.

Value Tax Purpose Full Value Estimate Value Exemption Exemption Tax Purpose Full Value Estimate

PROPERTY TAXES		% Change From	Taxable Assessed Value or Units	Rates per \$1000				
Taxing Purpose	Total Tax Levy	Prior Year		or per Unit	Tax Amount			
County Tax - 2014	1,022,579	5.0	52,800.00	13.406789	707.88			
Medicaid	600,078	-2.0	52,800.00	7.867488	415.40			
Town Tax - 2014	414,872	36.5	52,800.00	5.419489	286.15			
West Valley Fire TOTA	L 167,093	0.0	52,800.00	2.094571	110.59			
If 65 or over, and this is your J	orimary residence, you may be							
eligible for a Sr. Citizen exemption. You must apply by 3/1.								
For more information, call you	For more information, call your assessor at 716/942-6016							

Property description(s): 30

Front of the building. Please use front door.

Town Clerk/Tax Collector Office has been moved to the

PENALTY SCHEDULE	Penalty/Interest	<u>Amount</u>	Total Due
Due By: 01/31/2014	0.00	1,520.02	1,520.02
02/28/2014	15.20	1,520.02	1,535.22
03/31/2014	30.40	1,520.02	1,550.42
03/31/2014	30.40	1,520.02	1,550.42

TOTAL TAXES DUE

\$1,520.02

Apply For Third Party Notification By: 11/30/2014

9200 Stady Rd

CHECK BOX [] AND RETURN ENTIRE BILL FOR RECEIPT

2014 TOWN & COUNTY TAXES RECEIVER'S STUB Ashford Town of: School: West Valley Central

1,520.02 Bank Code Pay By: 01/31/2014 0.00 1,520.02 02/28/2014 15.20 1,520.02 03/31/2014 30.40 1,520.02

1,535.22 TOTAL TAXES DUE 1,550.42

Bill No.

\$1,520.02

001175

042200 29.001-1-16.1

Smith Roswell J Smith Barbara J 10160 182nd Lane S Boca Raton, FL 33498



* For Fiscal Year 01/01/2014 to 12/31/2014

* Warrant Date 12/11/2013

Bill No. Sequence No.

4.80

001176

Page No.

1016 1 of 1

MAKE CHECKS PAYABLE TO:

Patricia R Dashnaw, Tax Coll PO Box 306

716-942-6016 ext 8

West Valley, NY 14171

TO PAY IN PERSON

Mar Tu 8-2 Th 12-5

Ashford Community Center 9377 Route 240 West Valley Jan Tu/Th 8-5 W 5-7 Sat 9-11 Feb Tu 8-2 Th 12-5

Smith Ruby M 319 Kraft Rd Fort Erie, ON Canada L2A 4M6

SWIS S/B/L ADDRESS & LEGAL DESCRIPTION & CK DIGIT

28.004-2-1.6 042200 Address: Prill Rd Town of: Ashford

West Valley Central School:

NYS Tax & Finance School District Code:

314 - Rural vac<10 Roll Sect. 1

6,100

62.00

9,839

Parcel Acreage: Account No.

Bank Code

Estimated State Aid:

CNTY 19,991,024

TOWN 144,476

PROPERTY TAXPAYER'S BILL OF RIGHTS

The Total Assessed Value of this property is:

Town Clerk/Tax Collector Office has been moved to the

Front of the building. Please use front door.

The Uniform Percentage of Value used to establish assessments in your municipality was:

The assessor estimates the Full Market Value of this property as of July 1, 2012 was:

If you feel your assessment is too high, you have the right to seek a reduction in the future. For further information, please talk to your assessor or go to www.cattco.org/real_property. Please note that the period for filing complaints on the above assessment has passed.

Value Tax Purpose Full Value Estimate Value Exemption Exemption Tax Purpose Full Value Estimate

PROPERTY TAXES Taxing Purpose	Total Tax Levy	% Change From <u>Prior Year</u>	Taxable Assessed Value or Units	Rates per \$1000 or per Unit	Tax Amount	
County Tax - 2014	1,022,579	5.0	6,100.00	13.406789	81.78	
Medicaid	600,078	-2.0	6,100.00	7.867488	47.99	
Town Tax - 2014	414,872	36.5	6,100.00	5.419489	33.06	
West Valley Fire TOT	AL 167,093	0.0	6,100.00	2.094571	12.78	
If 65 or over, and this is your primary residence, you may be						
eligible for a Sr. Citizen exemption. You must apply by 3/1.						
For more information, call your assessor at 716/942-6016						

Property description(s): 60,61/5/6

PENALTY SCHEDULE	Penalty/Interest	Amount	Total Due	TOTAL TAVECDIE
Due By: 01/31/2014	0.00	175.61	175.61	TOTAL TAXES DUE
02/28/2014	1.76	175.61	177.37	
03/31/2014	3.51	175.61	179.12	

\$175.61

Apply For Third Party Notification By: 11/30/2014

CHECK BOX [] AND RETURN ENTIRE BILL FOR RECEIPT

Bill No. 001176 2014 TOWN & COUNTY TAXES 042200 28.004-2-1.6 RECEIVER'S STUB Ashford Town of: Pay By: 01/31/2014 **Bank Code** 0.00 175.61 175.61 School: West Valley Central 02/28/2014 1.76 175.61 177.37 Property Address: Prill Rd TOTAL TAXES DUE 03/31/2014 175.61 179.12 3.51 \$175.61

Smith Ruby M 319 Kraft Rd Fort Erie, ON Canada L2A 4M6



* For Fiscal Year 01/01/2014 to 12/31/2014

* Warrant Date 12/11/2013

Bill No. Sequence No.

001177

1017 Page No. 1 of 1

MAKE CHECKS PAYABLE TO:

Patricia R Dashnaw, Tax Coll PO Box 306

West Valley, NY 14171

716-942-6016 ext 8

TO PAY IN PERSON

Ashford Community Center 9377 Route 240 West Valley Jan Tu/Th 8-5 W 5-7 Sat 9-11

Feb Tu 8-2 Th 12-5 Mar Tu 8-2 Th 12-5

Soboleski Richard J Sorensen Ingrid 10483 Edies Rd Springville, NY 14141 SWIS S/B/L ADDRESS & LEGAL DESCRIPTION & CK DIGIT

10.004-1-33 042200 Address: 10585 Edies Rd

Town of: Ashford Griffith Institute School:

NYS Tax & Finance School District Code:

133,300

215,000

62.00

280 - Res Multiple Roll Sect. 1

Parcel Acreage:

Account No.

Bank Code

CNTY 19,991,024 **Estimated State Aid:**

18.73

TOWN 144,476

PROPERTY TAXPAYER'S BILL OF RIGHTS

The Total Assessed Value of this property is:

The Uniform Percentage of Value used to establish assessments in your municipality was:

The assessor estimates the Full Market Value of this property as of July 1, 2012 was:

If you feel your assessment is too high, you have the right to seek a reduction in the future. For further information, please talk to your assessor or go to www.cattco.org/real_property. Please note that the period for filing complaints on the above assessment has passed.

For more information, call your assessor at 716/942-6016 Town Clerk/Tax Collector Office has been moved to the

Value Tax Purpose Full Value Estimate Value Exemption Exemption Tax Purpose Full Value Estimate Wvet C/t 7,440 COUNTY/TOWN 12,000

PROPERTY TAXES Taxing Purpose	Total Tax Levy	% Change From Prior Year	Taxable Assessed Value or Units	Rates per \$1000 or per Unit	Tax Amount
Taxing I til post	Total Tax Ecvy	THUI Tear		or per cint	1 ax Amount
County Tax - 2014	1,022,579	5.0	125,860.00	13.406789	1,687.38
Medicaid	600,078	-2.0	125,860.00	7.867488	990.20
Town Tax - 2014	414,872	36.5	125,860.00	5.419489	682.10
West Valley Fire TOTAL	167,093	0.0	133,300.00	2.094571	279.21
If 65 or over, and this is your primary residence, you may be					
eligible for a Sr. Citizen exemption. You must apply by 3/1.					

Property description(s): 73/77 06 06

Front of the building. Please use front door.

PENALTY SCHEDULE	Penalty/Interest	Amount	Total Due	Т
Due By: 01/31/2014	0.00	3,638.89	3,638.89	1
02/28/2014	36.39	3,638.89	3,675.28	
03/31/2014	72.78	3,638.89	3,711.67	

TOTAL TAXES DUE

\$3,638.89

Apply For Third Party Notification By: 11/30/2014

CHECK BOX [] AND RETURN ENTIRE BILL FOR RECEIPT

Bill No. 2014 TOWN & COUNTY TAXES 001177 042200 RECEIVER'S STUB 10.004-1-33 Ashford Town of: Pay By: 01/31/2014 **Bank Code** 0.00 3,638.89 3,638.89 School: Griffith Institute 02/28/2014 36.39 3,638.89 3,675.28 Property Address: 10585 Edies Rd TOTAL TAXES DUE 03/31/2014 72.78 3,638.89 3,711.67 \$3,638.89

Soboleski Richard J Sorensen Ingrid 10483 Edies Rd Springville, NY 14141



* For Fiscal Year 01/01/2014 to 12/31/2014

* Warrant Date 12/11/2013

Bill No. Sequence No.

001178 1018 1 of 1

Page No.

MAKE CHECKS PAYABLE TO:

Patricia R Dashnaw, Tax Coll PO Box 306

West Valley, NY 14171

716-942-6016 ext 8

TO PAY IN PERSON

Ashford Community Center 9377 Route 240 West Valley Jan Tu/Th 8-5 W 5-7 Sat 9-11

Feb Tu 8-2 Th 12-5 Mar Tu 8-2 Th 12-5

Somers Dona J 41 Longs Ln Corfu, NY 14036-9505 SWIS S/B/L ADDRESS & LEGAL DESCRIPTION & CK DIGIT

11.003-1-3.3 042200 Address: Emerson Rd Town of: Ashford

Griffith Institute School:

NYS Tax & Finance School District Code:

260 - Seasonal res Roll Sect. 1 Parcel Acreage: 4.67

29,100

62.00

46,935

Account No.

Bank Code

Estimated State Aid:

CNTY 19,991,024

TOWN 144,476

PROPERTY TAXPAYER'S BILL OF RIGHTS

The Total Assessed Value of this property is:

The Uniform Percentage of Value used to establish assessments in your municipality was:

The assessor estimates the Full Market Value of this property as of July 1, 2012 was: If you feel your assessment is too high, you have the right to seek a reduction in the future. For further information,

please talk to your assessor or go to www.cattco.org/real_property. Please note that the period for filing complaints on the above assessment has passed.

For more information, call your assessor at 716/942-6016 Town Clerk/Tax Collector Office has been moved to the

Value Tax Purpose Full Value Estimate Value Exemption Exemption Tax Purpose Full Value Estimate

PROPERTY TAXES Taxing Purpose	Total Tax Levy	% Change From <u>Prior Year</u>	Taxable Assessed Value or Units	Rates per \$1000 or per Unit	Tax Amount
County Tax - 2014	1,022,579	5.0	29,100.00	13.406789	390.14
Medicaid	600,078	-2.0	29,100.00	7.867488	228.94
Town Tax - 2014	414,872	36.5	29,100.00	5.419489	157.71
School Relevy					1,032.51
West Valley Fire TOTAL	167,093	0.0	29,100.00	2.094571	60.95
If 65 or over, and this is your primary residence, you may be					
eligible for a Sr. Citizen exemption. You must apply by 3/1.					

Property description(s): 64 06 06

Front of the building. Please use front door.

Penaity/Interest	Amount	<u> 1 otai Due</u>
0.00	1,870.25	1,870.25
18.70	1,870.25	1,888.95
37.41	1,870.25	1,907.66
	0.00 18.70	0.00 1,870.25 18.70 1,870.25

TOTAL TAXES DUE

\$1,870.25

\$1,870.25

Apply For Third Party Notification By: 11/30/2014

CHECK BOX [] AND RETURN ENTIRE BILL FOR RECEIPT

Bill No. 001178 2014 TOWN & COUNTY TAXES 042200 11.003-1-3.3 RECEIVER'S STUB Ashford Town of: Pay By: 01/31/2014 **Bank Code** 0.00 1.870.25 1.870.25 School: Griffith Institute 02/28/2014 18.70 1,870.25 1,888.95 Property Address: TOTAL TAXES DUE Emerson Rd 03/31/2014 37.41 1,870.25 1,907.66

Somers Dona J 41 Longs Ln Corfu, NY 14036-9505



* For Fiscal Year 01/01/2014 to 12/31/2014

* Warrant Date 12/11/2013

Bill No. Sequence No.

8.24

001179 1019 1 of 1

Roll Sect. 1

Page No.

MAKE CHECKS PAYABLE TO:

Patricia R Dashnaw, Tax Coll PO Box 306

West Valley, NY 14171

716-942-6016 ext 8

TO PAY IN PERSON

Ashford Community Center 9377 Route 240 West Valley Jan Tu/Th 8-5 W 5-7 Sat 9-11 Feb Tu 8-2 Th 12-5

Mar Tu 8-2 Th 12-5

Sommer Oscar J Sommer Beatrice 62 Crest View Dr

Brockport, NY 14420-2614

SWIS S/B/L ADDRESS & LEGAL DESCRIPTION & CK DIGIT

10.004-1-10 042200

Address: Rock Springs Rd

Town of: Ashford

Griffith Institute School:

NYS Tax & Finance School District Code:

312 - Vac w/imprv

Parcel Acreage: Account No.

9,500

62.00

15.323

Bank Code

Estimated State Aid:

CNTY 19,991,024

TOWN 144,476

PROPERTY TAXPAYER'S BILL OF RIGHTS

The Total Assessed Value of this property is:

The Uniform Percentage of Value used to establish assessments in your municipality was:

The assessor estimates the Full Market Value of this property as of July 1, 2012 was:

If you feel your assessment is too high, you have the right to seek a reduction in the future. For further information, please talk to your assessor or go to www.cattco.org/real_property. Please note that the period for filing complaints

on the above assessment has passed.

Value Tax Purpose Full Value Estimate Value Exemption Exemption Tax Purpose Full Value Estimate

PROPERTY TAXES			% Change From	Taxable Assessed Value or Units	Rates per \$1000	
Taxing Purpose		Total Tax Levy	Prior Year		or per Unit	Tax Amount
County Tax - 2014		1,022,579	5.0	9,500.00	13.406789	127.36
Medicaid		600,078	-2.0	9,500.00	7.867488	74.74
Town Tax - 2014		414,872	36.5	9,500.00	5.419489	51.49
West Valley Fire T	OTAL	167,093	0.0	9,500.00	2.094571	19.90
If 65 or over, and this is	your primary	residence, you may be				
eligible for a Sr. Citizen e	exemption.	You must apply by 3/1.				

For more information, call your assessor at 716/942-6016 Town Clerk/Tax Collector Office has been moved to the Front of the building. Please use front door.

Property description(s): 68 06 06

PENALTY SCHEDULE	Penalty/Interest	Amount	Total Due	TOTAL TAVECDIE
Due By: 01/31/2014	0.00	273.49	273.49	TOTAL TAXES DUE
02/28/2014	2.73	273.49	276.22	
03/31/2014	5.47	273.49	278.96	

\$273.49

001179

\$273.49

10.004-1-10

042200

Apply For Third Party Notification By: 11/30/2014

Rock Springs Rd

CHECK BOX [] AND RETURN ENTIRE BILL FOR RECEIPT

Bill No. 2014 TOWN & COUNTY TAXES RECEIVER'S STUB Ashford Town of: Pay By: 01/31/2014 0.00 273.49 273.49 School: Griffith Institute

Bank Code 02/28/2014 2.73 273.49 276.22 TOTAL TAXES DUE 03/31/2014 5.47 273.49 278.96

Sommer Oscar J Sommer Beatrice 62 Crest View Dr Brockport, NY 14420-2614



* For Fiscal Year 01/01/2014 to 12/31/2014

* Warrant Date 12/11/2013

Bill No. Sequence No.

3.72

001180 1020

Page No.

1 of 1

MAKE CHECKS PAYABLE TO:

Patricia R Dashnaw, Tax Coll PO Box 306

West Valley, NY 14171

716-942-6016 ext 8

TO PAY IN PERSON

Ashford Community Center 9377 Route 240 West Valley Jan Tu/Th 8-5 W 5-7 Sat 9-11

Feb Tu 8-2 Th 12-5 Mar Tu 8-2 Th 12-5

Sorrentino Joseph A 9270 Neff Rd

West Valley, NY 14171

SWIS S/B/L ADDRESS & LEGAL DESCRIPTION & CK DIGIT

28.002-1-11.1 042200 Address: 9282 Neff Rd Town of: Ashford

West Valley Central School:

NYS Tax & Finance School District Code:

11.600

62.00

18,710

210 - 1 Family Res Roll Sect. 1

Parcel Acreage:

Account No.

Bank Code

Estimated State Aid:

CNTY 19,991,024

TOWN 144,476

PROPERTY TAXPAYER'S BILL OF RIGHTS

The Total Assessed Value of this property is:

The Uniform Percentage of Value used to establish assessments in your municipality was:

The assessor estimates the Full Market Value of this property as of July 1, 2012 was: If you feel your assessment is too high, you have the right to seek a reduction in the future. For further information,

please talk to your assessor or go to www.cattco.org/real_property. Please note that the period for filing complaints on the above assessment has passed.

Value Tax Purpose Full Value Estimate Value Exemption Exemption Tax Purpose Full Value Estimate

PROPERTY TAXES	<u>S</u>		% Change From	Taxable Assessed Value or Units	Rates per \$1000		
Taxing Purpose		Total Tax Levy	Prior Year	Tunus Tabbesseu Vunue of Chins	or per Unit	Tax Amount	
County Tax - 2014		1,022,579	5.0	11,600.00	13.406789	155.52	
Medicaid		600,078	-2.0	11,600.00	7.867488	91.26	
Town Tax - 2014		414,872	36.5	11,600.00	5.419489	62.87	
West Valley Fire	TOTAL	167,093	0.0	11,600.00	2.094571	24.30	
If 65 or over, and this is your primary residence, you may be							
eligible for a Sr. Citiz	en exemption	n. You must apply by 3/1.					
For more information	, call your as	sessor at 716/942-6016					

Property description(s): 54/62 05 06

Front of the building. Please use front door.

Town Clerk/Tax Collector Office has been moved to the

PENALTY SCHEDULE	Penaity/Interest	<u>Amount</u>	Total Due
Due By: 01/31/2014	0.00	333.95	333.95
02/28/2014	3.34	333.95	337.29
03/31/2014	6.68	333.95	340.63

TOTAL TAXES DUE

\$333.95

Apply For Third Party Notification By: 11/30/2014

CHECK BOX [] AND RETURN ENTIRE BILL FOR RECEIPT

Bill No. 001180 2014 TOWN & COUNTY TAXES 042200 28.002-1-11.1 RECEIVER'S STUB Ashford Town of: Pay By: 01/31/2014 **Bank Code** 0.00 333.95 333.95 School: West Valley Central 02/28/2014 3.34 333.95 337.29 Property Address: 9282 Neff Rd TOTAL TAXES DUE 03/31/2014 333.95 340.63 6.68 \$333.95

Sorrentino Joseph A 9270 Neff Rd West Valley, NY 14171



* For Fiscal Year 01/01/2014 to 12/31/2014

* Warrant Date 12/11/2013

Bill No. Sequence No.

1.00

001181 1021

Page No.

1 of 1

MAKE CHECKS PAYABLE TO:

Patricia R Dashnaw, Tax Coll PO Box 306

West Valley, NY 14171

716-942-6016 ext 8

Wvet C/t

TO PAY IN PERSON

Ashford Community Center 9377 Route 240 West Valley Jan Tu/Th 8-5 W 5-7 Sat 9-11 Feb Tu 8-2 Th 12-5

Mar Tu 8-2 Th 12-5

Sorrentino Joseph A 9270 Neff Rd West Valley, NY 14171

SWIS S/B/L ADDRESS & LEGAL DESCRIPTION & CK DIGIT

28.002-1-11.2 042200 Address: 9270 Neff Rd Town of: Ashford

West Valley Central School:

NYS Tax & Finance School District Code:

20,500

62.00

Roll Sect. 1 270 - Mfg housing

Parcel Acreage: Account No.

Bank Code

Estimated State Aid:

CNTY 19,991,024

TOWN 144,476

PROPERTY TAXPAYER'S BILL OF RIGHTS

The Total Assessed Value of this property is:

For more information, call your assessor at 716/942-6016 Town Clerk/Tax Collector Office has been moved to the

The Uniform Percentage of Value used to establish assessments in your municipality was:

3,075 COUNTY/TOWN

The assessor estimates the Full Market Value of this property as of July 1, 2012 was: 33.065 If you feel your assessment is too high, you have the right to seek a reduction in the future. For further information,

4,960

please talk to your assessor or go to www.cattco.org/real_property. Please note that the period for filing complaints on the above assessment has passed. Value Tax Purpose Full Value Estimate Value Exemption Exemption Tax Purpose Full Value Estimate

PROPERTY TAXES Taxing Purpose	Total Tax Levy	% Change From <u>Prior Year</u>	Taxable Assessed Value or Units	Rates per \$1000 or per Unit	Tax Amount
County Tax - 2014	1,022,579	5.0	17,425.00	13.406789	233.61
Medicaid	600,078	-2.0	17,425.00	7.867488	137.09
Town Tax - 2014	414,872	36.5	17,425.00	5.419489	94.43
West Valley Fire TC	OTAL 167,093	0.0	20,500.00	2.094571	42.94
If 65 or over, and this is yo	our primary residence, you may b	e			
eligible for a Sr. Citizen ex	xemption. You must apply by 3/	1.			

Property description(s): 54 05 06

Front of the building. Please use front door.

PENALTY SCHEDULE	Penalty/Interest	Amount	Total Due
Due By: 01/31/2014	0.00	508.07	508.07
02/28/2014	5.08	508.07	513.15
03/31/2014	10.16	508.07	518.23

TOTAL TAXES DUE

\$508.07

001181

Apply For Third Party Notification By: 11/30/2014

9270 Neff Rd

CHECK BOX [] AND RETURN ENTIRE BILL FOR RECEIPT

2014 TOWN & COUNTY TAXES RECEIVER'S STUB Ashford Town of: Pay By: 01/31/2014 0.00 School: West Valley Central

508.07 508.07 02/28/2014 5.08 508.07 513.15 03/31/2014 10.16 508.07 518.23

TOTAL TAXES DUE \$508.07

042200 28.002-1-11.2

Bill No.

Bank Code

Sorrentino Joseph A 9270 Neff Rd West Valley, NY 14171



* For Fiscal Year 01/01/2014 to 12/31/2014

* Warrant Date 12/11/2013

Bill No. Sequence No.

001182 1022

Page No.

1 of 1

MAKE CHECKS PAYABLE TO:

Patricia R Dashnaw, Tax Coll PO Box 306

West Valley, NY 14171

716-942-6016 ext 8

TO PAY IN PERSON

Ashford Community Center 9377 Route 240 West Valley Jan Tu/Th 8-5 W 5-7 Sat 9-11 Feb Tu 8-2 Th 12-5

Mar Tu 8-2 Th 12-5

Spaulding Lawrence G Spaulding Kathleen K 5477 Ashford Hollow Rd West Valley, NY 14171

SWIS S/B/L ADDRESS & LEGAL DESCRIPTION & CK DIGIT

29.001-2-11 042200

Address: 5477 Ashford Hollow Rd

Town of: Ashford

West Valley Central School:

NYS Tax & Finance School District Code:

210 - 1 Family Res Roll Sect. 1

70,000

62.00

112,903

Parcel Acreage:

Account No.

Bank Code

CNTY 19,991,024 **Estimated State Aid:**

1.70

TOWN 144,476

PROPERTY TAXPAYER'S BILL OF RIGHTS

The Total Assessed Value of this property is:

The Uniform Percentage of Value used to establish assessments in your municipality was:

The assessor estimates the Full Market Value of this property as of July 1, 2012 was:

If you feel your assessment is too high, you have the right to seek a reduction in the future. For further information, please talk to your assessor or go to www.cattco.org/real_property. Please note that the period for filing complaints on the above assessment has passed.

Value Tax Purpose Full Value Estimate Value Exemption Exemption Tax Purpose Full Value Estimate Wvet C/t 7,440 COUNTY/TOWN 12,000

PROPERTY TAXES Taxing Purpose	Total Tax Levy	% Change From <u>Prior Year</u>	Taxable Assessed Value or Units	Rates per \$1000 or per Unit	Tax Amount
County Tax - 2014	1,022,579	5.0	62,560.00	13.406789	838.73
Medicaid	600,078	-2.0	62,560.00	7.867488	492.19
Town Tax - 2014	414,872	36.5	62,560.00	5.419489	339.04
West Valley Fire TOTAL	167,093	0.0	70,000.00	2.094571	146.62
West Valley Light TOTAL	9,239	0.0	70,000.00	.743235	52.03
If 65 or over, and this is your prin	nary residence, you may be				

eligible for a Sr. Citizen exemption. You must apply by 3/1. For more information, call your assessor at 716/942-6016 Town Clerk/Tax Collector Office has been moved to the Front of the building. Please use front door.

Property description(s): 21 05 06

PENALTY SCHEDULE	Penalty/Interest	Amount	Total Due	TOTAL TAVECDUE
Due By: 01/31/2014	0.00	1,868.61	1,868.61	TOTAL TAXES DUE
02/28/2014	18.69	1,868.61	1,887.30	
03/31/2014	37.37	1,868.61	1,905.98	

\$1,868.61

Apply For Third Party Notification By: 11/30/2014

CHECK BOX [] AND RETURN ENTIRE BILL FOR RECEIPT

Bill No. 001182 2014 TOWN & COUNTY TAXES 042200 RECEIVER'S STUB 29.001-2-11 Town of: Ashford Pay By: 01/31/2014 **Bank Code** 0.00 1.868.61 1.868.61 School: West Valley Central 02/28/2014 18.69 1,868.61 1,887.30 Property Address: 5477 Ashford Hollow Rd TOTAL TAXES DUE 03/31/2014 37.37 1,868.61 1,905.98 \$1,868.61

Spaulding Lawrence G Spaulding Kathleen K 5477 Ashford Hollow Rd West Valley, NY 14171



* For Fiscal Year 01/01/2014 to 12/31/2014

* Warrant Date 12/11/2013

Bill No. Sequence No.

001183

Page No. 1 of 1

1023

SWIS S/B/L ADDRESS & LEGAL DESCRIPTION & CK DIGIT

MAKE CHECKS PAYABLE TO:

Patricia R Dashnaw, Tax Coll PO Box 306

West Valley, NY 14171

716-942-6016 ext 8

TO PAY IN PERSON

Ashford Community Center 9377 Route 240 West Valley Jan Tu/Th 8-5 W 5-7 Sat 9-11

Feb Tu 8-2 Th 12-5 Mar Tu 8-2 Th 12-5

Spencer Bonnie L 9170 Rte 240

West Valley, NY 14171

29.002-1-25 042200

Address: 9170 Nys Rte 240

Town of: Ashford

School: West Valley Central

NYS Tax & Finance School District Code:

54,700

62.00

88,226

210 - 1 Family Res Roll Sect. 1 **Parcel Dimensions:** 100.00 X 175.00

Account No.

Bank Code

Estimated State Aid:

CNTY 19,991,024

TOWN 144,476

PROPERTY TAXPAYER'S BILL OF RIGHTS

The Total Assessed Value of this property is:

The Uniform Percentage of Value used to establish assessments in your municipality was:

The assessor estimates the Full Market Value of this property as of July 1, 2012 was:

If you feel your assessment is too high, you have the right to seek a reduction in the future. For further information, please talk to your assessor or go to www.cattco.org/real_property. Please note that the period for filing complaints on the above assessment has passed.

Value Tax Purpose Full Value Estimate Value Exemption Exemption Tax Purpose Full Value Estimate

PROPERTY TAXE Taxing Purpose	<u>S</u>	Total Tax Levy	% Change From <u>Prior Year</u>	Taxable Assessed Value or Units	Rates per \$1000 or per Unit	Tax Amount
County Tax - 2014		1,022,579	5.0	54,700.00	13.406789	733.35
Medicaid		600,078	-2.0	54,700.00	7.867488	430.35
Town Tax - 2014		414,872	36.5	54,700.00	5.419489	296.45
West Valley Fire	TOTAL	167,093	0.0	54,700.00	2.094571	114.57
West Valley Light	TOTAL	9,239	0.0	54,700.00	.743235	40.65
If 65 or over and this	ie vour prima	ry residence, you may be				

If 65 or over, and this is your primary residence, you may be eligible for a Sr. Citizen exemption. You must apply by 3/1. For more information, call your assessor at 716/942-6016 Town Clerk/Tax Collector Office has been moved to the Front of the building. Please use front door.

Property description(s): 13 05 06

PENALTY SCHEDULE	Penalty/Interest	Amount	Total Due	TOTAL TAXES DIE
Due By: 01/31/2014	0.00	1,615.37	1,615.37	TOTAL TAXES DUE
02/28/2014	16.15	1,615.37	1,631.52	
03/31/2014	32.31	1,615.37	1,647.68	

\$1,615.37

Apply For Third Party Notification By: 11/30/2014

9170 Nys Rte 240

CHECK BOX [] AND RETURN ENTIRE BILL FOR RECEIPT

2014 TOWN & COUNTY TAXES RECEIVER'S STUB Ashford Town of: School: West Valley Central

Pay By: 01/31/2014 0.00 1.615.37 1.615.37 02/28/2014 16.15 1,615.37 03/31/2014 32.31 1,615.37

1,631.52 1,647.68

042200 29.002-1-25 **Bank Code**

Bill No.

TOTAL TAXES DUE \$1,615.37

001183

Spencer Bonnie L 9170 Rte 240 West Valley, NY 14171



* For Fiscal Year 01/01/2014 to 12/31/2014

* Warrant Date 12/11/2013

Bill No. Sequence No.

001184 1024

Page No.

1 of 1

MAKE CHECKS PAYABLE TO:

Patricia R Dashnaw, Tax Coll PO Box 306

West Valley, NY 14171 716-942-6016 ext 8

TO PAY IN PERSON

Ashford Community Center 9377 Route 240 West Valley Jan Tu/Th 8-5 W 5-7 Sat 9-11 Feb Tu 8-2 Th 12-5 Mar Tu 8-2 Th 12-5

Spencer Darla 9318 Route 240 W. Valley, NY 14171

SWIS S/B/L ADDRESS & LEGAL DESCRIPTION & CK DIGIT

29.011-2-39 042200

Address: 9318 Nys Rte 240

Town of: Ashford

School: West Valley Central

NYS Tax & Finance School District Code: 210 - 1 Family Res Roll Sect. 1

45,300

62.00

73.065

Parcel Dimensions: 60.00 X 175.00

Account No.

Bank Code

Estimated State Aid:

CNTY 19,991,024

TOWN 144,476

PROPERTY TAXPAYER'S BILL OF RIGHTS

The Total Assessed Value of this property is:

The Uniform Percentage of Value used to establish assessments in your municipality was:

The assessor estimates the Full Market Value of this property as of July 1, 2012 was:

If you feel your assessment is too high, you have the right to seek a reduction in the future. For further information, please talk to your assessor or go to www.cattco.org/real_property. Please note that the period for filing complaints

on the above assessment has passed.

For more information, call your assessor at 716/942-6016 Town Clerk/Tax Collector Office has been moved to the

Exemption	Value	Tax Purpose	Full Value Estimate	Exemption	Value	Tax Purpose	Full Value Estimate
Exchiption	v aruc	Tux Turpose	I dii value Estillate	Excliption	v aruc	Tax Turpose	Tull value Estillate

PROPERTY TAXES Taxing Purpose		Total Tax Levy	% Change From <u>Prior Year</u>	Taxable Assessed Value or Units	Rates per \$1000 or per Unit	Tax Amount
County Tax - 2014		1,022,579	5.0	45,300.00	13.406789	607.33
Medicaid		600,078	-2.0	45,300.00	7.867488	356.40
Town Tax - 2014		414,872	36.5	45,300.00	5.419489	245.50
School Relevy						1,132.13
West Valley Fire	TOTAL	167,093	0.0	45,300.00	2.094571	94.88
West Valley Light	TOTAL	9,239	0.0	45,300.00	.743235	33.67
If 65 or over, and this is	s your primar	y residence, you may be				
eligible for a Sr. Citizen	exemption.	You must apply by 3/1.				

Property description(s): 14 -05

Front of the building. Please use front door.

PENALTY SCHEDULE	Penalty/Interest	Amount	Total Due
Due By: 01/31/2014	0.00	2,469.91	2,469.91
02/28/2014	24.70	2,469.91	2,494.61
03/31/2014	49.40	2,469.91	2,519.31

TOTAL TAXES DUE

\$2,469.91

001184

29.011-2-39

Bill No.

042200

Bank Code

Apply For Third Party Notification By: 11/30/2014

9318 Nys Rte 240

2,469,91

CHECK BOX [] AND RETURN ENTIRE BILL FOR RECEIPT

2014 TOWN & COUNTY TAXES RECEIVER'S STUB Ashford Town of: School: West Valley Central

Pay By: 01/31/2014 0.00 2,469,91 02/28/2014 24.70 2,469.91

2,494.61 TOTAL TAXES DUE 03/31/2014 49.40 2,469.91 2,519.31 \$2,469.91

Spencer Darla 9318 Route 240 W. Valley, NY 14171



* For Fiscal Year 01/01/2014 to 12/31/2014

* Warrant Date 12/11/2013

Bill No. Sequence No.

001186 1025

Page No.

1 of 1

MAKE CHECKS PAYABLE TO:

Patricia R Dashnaw, Tax Coll

PO Box 306 West Valley, NY 14171

716-942-6016 ext 8

TO PAY IN PERSON

Ashford Community Center 9377 Route 240 West Valley Jan Tu/Th 8-5 W 5-7 Sat 9-11

Feb Tu 8-2 Th 12-5 Mar Tu 8-2 Th 12-5

Spengler Thomas J Spengler Robert N 134 Cimerand Dr Amherst, NY 14221 SWIS S/B/L ADDRESS & LEGAL DESCRIPTION & CK DIGIT

19.001-2-9 042200

Address: 10440 Us Rte 219

Town of: Ashford

Griffith Institute School:

NYS Tax & Finance School District Code:

280 - Res Multiple Roll Sect. 1

8.44

Parcel Acreage: Account No.

Bank Code

CNTY 19,991,024 **Estimated State Aid:**

69,500

62.00

112.097

TOWN 144,476

PROPERTY TAXPAYER'S BILL OF RIGHTS

The Total Assessed Value of this property is:

The Uniform Percentage of Value used to establish assessments in your municipality was:

The assessor estimates the Full Market Value of this property as of July 1, 2012 was:

If you feel your assessment is too high, you have the right to seek a reduction in the future. For further information, please talk to your assessor or go to www.cattco.org/real_property. Please note that the period for filing complaints on the above assessment has passed.

Value Tax Purpose Full Value Estimate Value Exemption Exemption Tax Purpose Full Value Estimate

PROPERTY TAXES <u>Taxing Purpose</u>		Total Tax Levy	% Change From <u>Prior Year</u>	Taxable Assessed Value or Units	Rates per \$1000 or per Unit	Tax Amount
County Tax - 2014		1,022,579	5.0	69,500.00	13.406789	931.77
Medicaid		600,078	-2.0	69,500.00	7.867488	546.79
Town Tax - 2014		414,872	36.5	69,500.00	5.419489	376.65
West Valley Fire	ΓΟΤΑL	167,093	0.0	69,500.00	2.094571	145.57
If 65 or over, and this is your primary residence, you may be						

eligible for a Sr. Citizen exemption. You must apply by 3/1. For more information, call your assessor at 716/942-6016 Town Clerk/Tax Collector Office has been moved to the Front of the building. Please use front door.

Property description(s): 25 06 07

Penaity/Interest	Amount	<u> 1 otal Due</u>
0.00	2,000.78	2,000.78
20.01	2,000.78	2,020.79
40.02	2,000.78	2,040.80
	0.00 20.01	0.00 2,000.78 20.01 2,000.78

TOTAL TAXES DUE

\$2,000.78

Apply For Third Party Notification By: 11/30/2014

Ashford

Griffith Institute

10440 Us Rte 219

CHECK BOX [] AND RETURN ENTIRE BILL FOR RECEIPT

2014 TOWN & COUNTY TAXES

RECEIVER'S STUB

Pay By: 01/31/2014 0.00

02/28/2014 20.01 03/31/2014 40.02 2,000.78 2,000.78 2,000.78 2,000.78 2,020.79 2,040.80

Bill No. 001186 042200 19.001-2-9

Bank Code

TOTAL TAXES DUE

\$2,000.78

Spengler Thomas J Spengler Robert N 134 Cimerand Dr Amherst, NY 14221

Town of:

School:



* For Fiscal Year 01/01/2014 to 12/31/2014

* Warrant Date 12/11/2013

Bill No. Sequence No.

001187

Page No.

1026 1 of 1

MAKE CHECKS PAYABLE TO:

Patricia R Dashnaw, Tax Coll PO Box 306

West Valley, NY 14171

716-942-6016 ext 8

TO PAY IN PERSON

Ashford Community Center 9377 Route 240 West Valley Jan Tu/Th 8-5 W 5-7 Sat 9-11 Feb Tu 8-2 Th 12-5

Mar Tu 8-2 Th 12-5

Spittler Elwood L Spittler Eleanor R Lu 3802 Roszyk Hill Rd Machias, NY 14101

SWIS S/B/L ADDRESS & LEGAL DESCRIPTION & CK DIGIT

20.001-1-34.1 042200 Address: Fox Valley Rd

Town of: Ashford

School: West Valley Central

NYS Tax & Finance School District Code:

7,400

62.00

11.935

314 - Rural vac<10 Roll Sect. 1 Parcel Acreage: 7.85

Account No.

Estimated State Aid:

Bank Code

CNTY 19,991,024

TOWN 144,476

PROPERTY TAXPAYER'S BILL OF RIGHTS

The Total Assessed Value of this property is:

Town Clerk/Tax Collector Office has been moved to the

Front of the building. Please use front door.

The Uniform Percentage of Value used to establish assessments in your municipality was:

The assessor estimates the Full Market Value of this property as of July 1, 2012 was:

If you feel your assessment is too high, you have the right to seek a reduction in the future. For further information, please talk to your assessor or go to www.cattco.org/real_property. Please note that the period for filing complaints on the above assessment has passed.

Value Tax Purpose Full Value Estimate Value Exemption Exemption Tax Purpose Full Value Estimate

PROPERTY TAXES			% Change From	Taxable Assessed Value or Units	Rates per \$1000	
Taxing Purpose		Total Tax Levy	Prior Year	Tunus Tabbesseu Vuide 62 Cinus	or per Unit	Tax Amount
County Tax - 2014		1,022,579	5.0	7,400.00	13.406789	99.21
Medicaid		600,078	-2.0	7,400.00	7.867488	58.22
Town Tax - 2014		414,872	36.5	7,400.00	5.419489	40.10
West Valley Fire	TOTAL	167,093	0.0	7,400.00	2.094571	15.50
If 65 or over, and this is your primary residence, you may be						
eligible for a Sr. Citizen exemption. You must apply by 3/1.						
For more information, call your assessor at 716/942-6016						

Property description(s): 49 06 06

renaity/interest	Amount	1 otai Due
0.00	213.03	213.03
2.13	213.03	215.16
4.26	213.03	217.29
	0.00 2.13	0.00 213.03 2.13 213.03

TOTAL TAXES DUE

\$213.03

Apply For Third Party Notification By: 11/30/2014

CHECK BOX [] AND RETURN ENTIRE BILL FOR RECEIPT

Bill No. 2014 TOWN & COUNTY TAXES 001187 042200 20.001-1-34.1 RECEIVER'S STUB Ashford Town of: Pay By: 01/31/2014 **Bank Code** 0.00 213.03 213.03 School: West Valley Central 02/28/2014 2.13 213.03 215.16 Property Address: Fox Valley Rd TOTAL TAXES DUE 03/31/2014 217.29 4.26 213.03 \$213.03

Spittler Elwood L Spittler Eleanor R Lu 3802 Roszyk Hill Rd Machias, NY 14101



* For Fiscal Year 01/01/2014 to 12/31/2014

* Warrant Date 12/11/2013

Bill No. Sequence No.

001188 1027

Page No.

1 of 1

MAKE CHECKS PAYABLE TO:

Patricia R Dashnaw, Tax Coll PO Box 306

716-942-6016 ext 8

Exemption

West Valley, NY 14171

TO PAY IN PERSON

Ashford Community Center 9377 Route 240 West Valley Jan Tu/Th 8-5 W 5-7 Sat 9-11 Feb Tu 8-2 Th 12-5 Mar Tu 8-2 Th 12-5

Spittler Nina L 5534 Fox Valley Rd West Valley, NY 14171

SWIS S/B/L ADDRESS & LEGAL DESCRIPTION & CK DIGIT

20.001-1-34.2 042200

Address: 5534 Fox Valley Rd

Town of: Ashford

School: West Valley Central

NYS Tax & Finance School District Code:

210 - 1 Family Res Roll Sect. 1

Tax Purpose

Parcel Acreage:

Account No.

Value

Bank Code

CNTY 19,991,024 **Estimated State Aid:**

2.70

TOWN 144,476

Full Value Estimate

PROPERTY TAXPAYER'S BILL OF RIGHTS

The Total Assessed Value of this property is: 47,400 The Uniform Percentage of Value used to establish assessments in your municipality was: 62.00 The assessor estimates the Full Market Value of this property as of July 1, 2012 was: 76,452

Full Value Estimate

If you feel your assessment is too high, you have the right to seek a reduction in the future. For further information, please talk to your assessor or go to www.cattco.org/real_property. Please note that the period for filing complaints

on the above assessment has passed. Value Tax Purpose

Exemption

PROPERTY TAXES Taxing Purpose	Total Tax Levy	% Change From <u>Prior Year</u>	Taxable Assessed Value or Units	Rates per \$1000 or per Unit	Tax Amount
County Tax - 2014	1,022,579	5.0	47,400.00	13.406789	635.48
Medicaid	600,078	-2.0	47,400.00	7.867488	372.92
Town Tax - 2014	414,872	36.5	47,400.00	5.419489	256.88
School Relevy					1,221.09
West Valley Fire TOTAL	167,093	0.0	47,400.00	2.094571	99.28
If 65 or over, and this is your pr	imary residence, you may be				
eligible for a Sr. Citizen exemption. You must apply by 3/1.					
For more information, call your assessor at 716/942-6016					
Town Clerk/Tax Collector Office	e has been moved to the				

Property description(s): 49 06 06

Front of the building. Please use front door.

PENALTY SCHEDULE	Penalty/Interest	Amount	Total Due	TOTAL TAXEC DIE
Due By: 01/31/2014	0.00	2,585.65	2,585.65	TOTAL TAXES DUE
02/28/2014	25.86	2,585.65	2,611.51	
03/31/2014	51.71	2,585.65	2,637.36	

\$2,585.65

Apply For Third Party Notification By: 11/30/2014

CHECK BOX [] AND RETURN ENTIRE BILL FOR RECEIPT

Bill No. 001188 2014 TOWN & COUNTY TAXES 042200 20.001-1-34.2 RECEIVER'S STUB Ashford Town of: Pay By: 01/31/2014 **Bank Code** 0.00 2.585.65 2,585.65 School: West Valley Central 02/28/2014 25.86 2,585.65 2,611.51 Property Address: 5534 Fox Valley Rd TOTAL TAXES DUE 03/31/2014 51.71 2,585.65 2,637.36 \$2,585.65

Spittler Nina L 5534 Fox Valley Rd West Valley, NY 14171



* For Fiscal Year 01/01/2014 to 12/31/2014

* Warrant Date 12/11/2013

Bill No. Sequence No.

3.00

001189

Page No.

1028 1 of 1

MAKE CHECKS PAYABLE TO:

Patricia R Dashnaw, Tax Coll PO Box 306

716-942-6016 ext 8

West Valley, NY 14171

TO PAY IN PERSON

Ashford Community Center 9377 Route 240 West Valley Jan Tu/Th 8-5 W 5-7 Sat 9-11 Feb Tu 8-2 Th 12-5 Mar Tu 8-2 Th 12-5

Sprague William 11958 Route 16 Yorkshire, NY 14173

SWIS S/B/L ADDRESS & LEGAL DESCRIPTION & CK DIGIT

28.002-2-6.1 042200

Address: 9209 Dutch Hill Rd

Town of: Ashford

West Valley Central School:

NYS Tax & Finance School District Code:

270 - Mfg housing Roll Sect. 1

41,300

62.00

66,613

Parcel Acreage:

Account No.

Bank Code

Estimated State Aid:

CNTY 19,991,024

TOWN 144,476

PROPERTY TAXPAYER'S BILL OF RIGHTS

The Total Assessed Value of this property is:

The Uniform Percentage of Value used to establish assessments in your municipality was: The assessor estimates the Full Market Value of this property as of July 1, 2012 was:

If you feel your assessment is too high, you have the right to seek a reduction in the future. For further information, please talk to your assessor or go to www.cattco.org/real_property. Please note that the period for filing complaints

on the above assessment has passed.

Exemption	<u>Value</u>	Tax Purpose	Full Value Estimate	Exemption	Value	Tax Purpose	Full Value Estimate
------------------	--------------	-------------	---------------------	------------------	-------	-------------	---------------------

PROPERTY TAXES Taxing Purpose	<u>S</u>	Total Tax Levy	% Change From <u>Prior Year</u>	Taxable Assessed Value or Units	Rates per \$1000 or per Unit	Tax Amount
County Tax - 2014		1,022,579	5.0	41,300.00	13.406789	553.70
Medicaid		600,078	-2.0	41,300.00	7.867488	324.93
Town Tax - 2014		414,872	36.5	41,300.00	5.419489	223.82
West Valley Fire	TOTAL	167,093	0.0	41,300.00	2.094571	86.51
If 65 or over, and this	is your prima	ary residence, you may be				
eligible for a Sr. Citizen exemption. You must apply by 3/1.						
For more information, call your assessor at 716/942-6016						
Town Clerk/Tax Colle	ector Office h	as been moved to the				

Property description(s): 46 05 06

Ashford

West Valley Central

9209 Dutch Hill Rd

Front of the building. Please use front door.

FF 388.90

PENALTY SCHEDULE	Penaity/Interest	Amount	<u> 1 otal Due</u>
Due By: 01/31/2014	0.00	1,188.96	1,188.96
02/28/2014	11.89	1,188.96	1,200.85
03/31/2014	23.78	1,188.96	1,212.74

TOTAL TAXES DUE

\$1,188.96

Apply For Third Party Notification By: 11/30/2014

CHECK BOX [] AND RETURN ENTIRE BILL FOR RECEIPT

2014 TOWN & COUNTY TAXES RECEIVER'S STUB

Pay By: 01/31/2014 0.00 1.188.96 1.188.96 02/28/2014 11.89 1,188.96 03/31/2014 1,188.96 23.78

1,200.85 1,212.74

042200 28.002-2-6.1

Bank Code

Bill No.

TOTAL TAXES DUE

\$1,188.96

001189

Sprague William 11958 Route 16 Yorkshire, NY 14173

Town of:

School:



* For Fiscal Year 01/01/2014 to 12/31/2014

* Warrant Date 12/11/2013

Bill No. Sequence No.

Page No.

001190

1029 1 of 1

MAKE CHECKS PAYABLE TO:

Patricia R Dashnaw, Tax Coll PO Box 306

West Valley, NY 14171

716-942-6016 ext 8

TO PAY IN PERSON

Ashford Community Center 9377 Route 240 West Valley Jan Tu/Th 8-5 W 5-7 Sat 9-11 Feb Tu 8-2 Th 12-5

Mar Tu 8-2 Th 12-5

Spross Beverly 9503 Nys Rte 240 West Valley, NY 14171

SWIS S/B/L ADDRESS & LEGAL DESCRIPTION & CK DIGIT

11.003-2-12.4 042200 Address: Nys Rte 240 Town of:

Ashford School: West Valley Central

NYS Tax & Finance School District Code:

105 - Vac farmland Roll Sect. 1

Parcel Acreage: 19.75

Account No. 1584

Bank Code

CNTY 19,991,024 **Estimated State Aid:** 15,200

62.00

24.516

TOWN 144,476

PROPERTY TAXPAYER'S BILL OF RIGHTS

The Total Assessed Value of this property is:

The Uniform Percentage of Value used to establish assessments in your municipality was:

The assessor estimates the Full Market Value of this property as of July 1, 2012 was:

If you feel your assessment is too high, you have the right to seek a reduction in the future. For further information, please talk to your assessor or go to www.cattco.org/real_property. Please note that the period for filing complaints on the above assessment has passed.

Value Tax Purpose Full Value Estimate Value Exemption Exemption Tax Purpose Full Value Estimate

PROPERTY TAXES Taxing Purpose	Total Tax Levy	% Change From <u>Prior Year</u>	Taxable Assessed Value or Units	Rates per \$1000 or per Unit	Tax Amount
County Tax - 2014	1,022,579	5.0	15,200.00	13.406789	203.78
Medicaid	600,078	-2.0	15,200.00	7.867488	119.59
Town Tax - 2014	414,872	36.5	15,200.00	5.419489	82.38
School Relevy					643.92
West Valley Fire TOTA	L 167,093	0.0	15,200.00	2.094571	31.84
If 65 or over, and this is your	primary residence, you may be				
eligible for a Sr. Citizen exem	option. You must apply by 3/1.				
For more information, call your assessor at 716/942-6016					
Town Clerk/Tax Collector Of	fice has been moved to the				

Property description(s): 51/ 06 06

Front of the building. Please use front door.

PENALTY SCHEDULE	renaity/interest	Amount	1 otal Due
Due By: 01/31/2014	0.00	1,081.51	1,081.51
02/28/2014	10.82	1,081.51	1,092.33
03/31/2014	21.63	1,081.51	1,103.14

TOTAL TAXES DUE

\$1,081.51

\$1,081.51

Apply For Third Party Notification By: 11/30/2014

CHECK BOX [] AND RETURN ENTIRE BILL FOR RECEIPT

Bill No. 001190 2014 TOWN & COUNTY TAXES 042200 11.003-2-12.4 RECEIVER'S STUB Ashford Town of: Pay By: 01/31/2014 **Bank Code** 0.00 1.081.51 1.081.51 School: West Valley Central 02/28/2014 10.82 1,081.51 1,092.33 Property Address: Nys Rte 240 TOTAL TAXES DUE 03/31/2014 21.63 1,081.51 1,103.14

Spross Beverly 9503 Nys Rte 240 West Valley, NY 14171



* For Fiscal Year 01/01/2014 to 12/31/2014

* Warrant Date 12/11/2013

Bill No. Sequence No.

001192

Page No.

1030

1 of 1

MAKE CHECKS PAYABLE TO:

Patricia R Dashnaw, Tax Coll PO Box 306

West Valley, NY 14171

716-942-6016 ext 8

TO PAY IN PERSON

Ashford Community Center 9377 Route 240 West Valley Jan Tu/Th 8-5 W 5-7 Sat 9-11 Feb Tu 8-2 Th 12-5

Mar Tu 8-2 Th 12-5

Spross James G Spross Beverly 9503 NYS Rte 240 West Valley, NY 14171

SWIS S/B/L ADDRESS & LEGAL DESCRIPTION & CK DIGIT

042200 29.007-1-36

Address: 9503 Nys Rte 240

Town of: Ashford

School: West Valley Central

NYS Tax & Finance School District Code:

46,500

62.00

75,000

210 - 1 Family Res Roll Sect. 1 **Parcel Dimensions:** 155.00 X 165.00

Account No.

Estimated State Aid:

Bank Code

CNTY 19,991,024

TOWN 144,476

PROPERTY TAXPAYER'S BILL OF RIGHTS

The Total Assessed Value of this property is:

The Uniform Percentage of Value used to establish assessments in your municipality was:

The assessor estimates the Full Market Value of this property as of July 1, 2012 was:

If you feel your assessment is too high, you have the right to seek a reduction in the future. For further information, please talk to your assessor or go to www.cattco.org/real_property. Please note that the period for filing complaints on the above assessment has passed.

Exemption	<u>Value</u> <u>Tax Purpose</u>	Full Value Estimate	Exemption	Value	Tax Purpose	Full Value Estimate
Wvet C/t	6,975 COUNTY/TOW	N 11,250				

PROPERTY TAXE <u>Taxing Purpose</u>	<u>S</u>	Total Tax Levy	% Change From <u>Prior Year</u>	Taxable Assessed Value or Units	Rates per \$1000 or per Unit	Tax Amount
County Tax - 2014		1,022,579	5.0	39,525.00	13.406789	529.90
Medicaid		600,078	-2.0	39,525.00	7.867488	310.96
Town Tax - 2014		414,872	36.5	39,525.00	5.419489	214.21
School Relevy						389.46
West Valley Fire	TOTAL	167,093	0.0	46,500.00	2.094571	97.40
West Valley Light	TOTAL	9,239	0.0	46,500.00	.743235	34.56
If 65 or over, and this	s is your prima	ry residence, you may be				
eligible for a Sr. Citiz	zen exemption.	You must apply by 3/1.				

For more information, call your assessor at 716/942-6016 Town Clerk/Tax Collector Office has been moved to the Front of the building. Please use front door.

Property description(s): 22 05 06

PENALTY SCHEDULE	Penalty/Interest	Amount	Total Due	TOTAL TAXES DIE
Due By: 01/31/2014	0.00	1,576.49	1,576.49	TOTAL TAXES DUE
02/28/2014	15.76	1,576.49	1,592.25	
03/31/2014	31.53	1,576.49	1,608.02	

\$1,576.49

\$1,576.49

Apply For Third Party Notification By: 11/30/2014

CHECK BOX [] AND RETURN ENTIRE BILL FOR RECEIPT

Bill No. 001192 2014 TOWN & COUNTY TAXES 042200 RECEIVER'S STUB 29.007-1-36 Ashford Town of: Pay By: 01/31/2014 **Bank Code** 0.00 1.576.49 1,576.49 School: West Valley Central 02/28/2014 15.76 1,576.49 1,592.25 Property Address: 9503 Nys Rte 240 TOTAL TAXES DUE 03/31/2014 1,576.49 1,608.02 31.53

Spross James G Spross Beverly 9503 NYS Rte 240 West Valley, NY 14171



* For Fiscal Year 01/01/2014 to 12/31/2014

* Warrant Date 12/11/2013

Bill No. Sequence No.

4.70

001195 1031

Page No.

1 of 1

MAKE CHECKS PAYABLE TO:

Patricia R Dashnaw, Tax Coll PO Box 306

West Valley, NY 14171

716-942-6016 ext 8

TO PAY IN PERSON

Mar Tu 8-2 Th 12-5

Ashford Community Center 9377 Route 240 West Valley Jan Tu/Th 8-5 W 5-7 Sat 9-11 Feb Tu 8-2 Th 12-5

Stark Elizabeth A 10646 Miller Rd Springville, NY 14141

SWIS S/B/L ADDRESS & LEGAL DESCRIPTION & CK DIGIT

10.003-2-18 042200 Address: 10646 Miller Rd

Town of: Ashford Griffith Institute School:

NYS Tax & Finance School District Code:

72,600

62.00

117.097

210 - 1 Family Res Roll Sect. 1

Parcel Acreage:

Account No.

Bank Code

Estimated State Aid:

CNTY 19,991,024

TOWN 144,476

PROPERTY TAXPAYER'S BILL OF RIGHTS

The Total Assessed Value of this property is:

The Uniform Percentage of Value used to establish assessments in your municipality was: The assessor estimates the Full Market Value of this property as of July 1, 2012 was:

If you feel your assessment is too high, you have the right to seek a reduction in the future. For further information, please talk to your assessor or go to www.cattco.org/real_property. Please note that the period for filing complaints

on the above assessment has passed.

Exemption	<u>Value</u> <u>Tax Purpose</u>	Full Value Estimate	<u>Exemption</u>	<u>Value</u> <u>Tax Purpose</u>	Full Value Estimate
Aged C/t/s	36,300 COUNTY	58,548	Aged C/t/s	36,300 TOWN	58,548

PROPERTY TAXES Taxing Purpose	<u>Total Tax Levy</u>	% Change From <u>Prior Year</u>	Taxable Assessed Value or Units	Rates per \$1000 or per Unit	Tax Amount	
County Tax - 2014	1,022,579	5.0	36,300.00	13.406789	486.67	
Medicaid	600,078	-2.0	36,300.00	7.867488	285.59	
Town Tax - 2014	414,872	36.5	36,300.00	5.419489	196.73	
West Valley Fire TO	TAL 167,093	0.0	72,600.00	2.094571	152.07	
If 65 or over, and this is yo	ur primary residence, you may be					
eligible for a Sr. Citizen exemption. You must apply by 3/1.						
For more information, call your assessor at 716/942-6016						
Town Clerk/Tax Collector	Office has been moved to the					

Property description(s): 25 06 07

Front of the building. Please use front door.

renaity/interest	Amount	Total Due
0.00	1,121.06	1,121.06
11.21	1,121.06	1,132.27
22.42	1,121.06	1,143.48
	11.21	0.00 1,121.06 11.21 1,121.06

TOTAL TAXES DUE

\$1,121.06

Apply For Third Party Notification By: 11/30/2014

CHECK BOX [] AND RETURN ENTIRE BILL FOR RECEIPT

Bill No. 001195 2014 TOWN & COUNTY TAXES 042200 10.003-2-18 RECEIVER'S STUB Ashford Town of: 1,121.06 Bank Code Pay By: 01/31/2014 0.00 1.121.06 School: Griffith Institute 02/28/2014 11.21 1,121.06 1,132.27 Property Address: 10646 Miller Rd TOTAL TAXES DUE 03/31/2014 22.42 1.121.06 1,143.48 \$1,121.06

Stark Elizabeth A 10646 Miller Rd Springville, NY 14141



* For Fiscal Year 01/01/2014 to 12/31/2014

* Warrant Date 12/11/2013

Bill No. Sequence No.

1.35

001196 1032

Page No. 1 of 1

MAKE CHECKS PAYABLE TO:

Patricia R Dashnaw, Tax Coll

PO Box 306

716-942-6016 ext 8

West Valley, NY 14171

TO PAY IN PERSON

Ashford Community Center 9377 Route 240 West Valley Jan Tu/Th 8-5 W 5-7 Sat 9-11

Feb Tu 8-2 Th 12-5

Mar Tu 8-2 Th 12-5

Stedman Jerry B 5906 Cole Rd

West Valley, NY 14171

SWIS S/B/L ADDRESS & LEGAL DESCRIPTION & CK DIGIT

11.003-1-9 042200

Address: 5906 Cole Rd Town of: Ashford

Griffith Institute **School:**

NYS Tax & Finance School District Code:

210 - 1 Family Res Roll Sect. 1

Parcel Acreage:

Account No. 0736

Bank Code

CNTY 19,991,024 **Estimated State Aid:**

66,400

62.00

107.097

TOWN 144,476

PROPERTY TAXPAYER'S BILL OF RIGHTS

The Total Assessed Value of this property is:

The Uniform Percentage of Value used to establish assessments in your municipality was:

The assessor estimates the Full Market Value of this property as of July 1, 2012 was:

If you feel your assessment is too high, you have the right to seek a reduction in the future. For further information, please talk to your assessor or go to www.cattco.org/real_property. Please note that the period for filing complaints

on the above assessment has passed.

Value Tax Purpose Full Value Estimate Value Exemption Exemption Tax Purpose Full Value Estimate Wvet C/t 7,440 COUNTY/TOWN 12,000

PROPERTY TAXES <u>Taxing Purpose</u>		Total Tax Levy	% Change From <u>Prior Year</u>	Taxable Assessed Value or Units	Rates per \$1000 or per Unit	Tax Amount
County Tax - 2014		1,022,579	5.0	58,960.00	13.406789	790.46
Medicaid		600,078	-2.0	58,960.00	7.867488	463.87
Town Tax - 2014		414,872	36.5	58,960.00	5.419489	319.53
West Valley Fire	TOTAL	167,093	0.0	66,400.00	2.094571	139.08
If 65 or over, and this i	s your primar	y residence, you may be				

eligible for a Sr. Citizen exemption. You must apply by 3/1. For more information, call your assessor at 716/942-6016 Town Clerk/Tax Collector Office has been moved to the Front of the building. Please use front door.

Property description(s): 59 06 06

PENALTY SCHEDULE	Penalty/Interest	Amount	Total Due	TOTAL TAVES DUE
Due By: 01/31/2014	0.00	1,712.94	1,712.94	TOTAL TAXES DUE
02/28/2014	17.13	1,712.94	1,730.07	
03/31/2014	34.26	1,712.94	1,747.20	

\$1,712.94

001196

\$1,712.94

Apply For Third Party Notification By: 11/30/2014

1,747.20

CHECK BOX [] AND RETURN ENTIRE BILL FOR RECEIPT

Bill No. 2014 TOWN & COUNTY TAXES 042200 RECEIVER'S STUB 11.003-1-9 Ashford Town of: Pay By: 01/31/2014 **Bank Code** 0.00 1.712.94 1.712.94 School: Griffith Institute 02/28/2014 17.13 1,712.94 1,730.07 Property Address: 5906 Cole Rd TOTAL TAXES DUE

03/31/2014

Stedman Jerry B 5906 Cole Rd West Valley, NY 14171



1,712.94

34.26

* For Fiscal Year 01/01/2014 to 12/31/2014

* Warrant Date 12/11/2013

Bill No. Sequence No.

001197

Page No.

1033 1 of 1

MAKE CHECKS PAYABLE TO:

Patricia R Dashnaw, Tax Coll PO Box 306

West Valley, NY 14171 716-942-6016 ext 8

TO PAY IN PERSON

Ashford Community Center 9377 Route 240 West Valley Jan Tu/Th 8-5 W 5-7 Sat 9-11 Feb Tu 8-2 Th 12-5 Mar Tu 8-2 Th 12-5

Steff Lawrence A Steff Cherie A 11222 NYS Rte 240 West Valley, NY 14171

SWIS S/B/L ADDRESS & LEGAL DESCRIPTION & CK DIGIT

11.001-1-31.2 042200 Address: 11222 Nys Rte 240

Town of: Ashford

Griffith Institute School:

NYS Tax & Finance School District Code:

59,800

62.00

96,452

210 - 1 Family Res Roll Sect. 1 **Parcel Dimensions:** 174.00 X 225.00

Account No. 1133

Bank Code

Estimated State Aid:

CNTY 19,991,024

TOWN 144,476

PROPERTY TAXPAYER'S BILL OF RIGHTS

The Total Assessed Value of this property is:

The Uniform Percentage of Value used to establish assessments in your municipality was: The assessor estimates the Full Market Value of this property as of July 1, 2012 was:

If you feel your assessment is too high, you have the right to seek a reduction in the future. For further information, please talk to your assessor or go to www.cattco.org/real_property. Please note that the period for filing complaints

on the above assessment has passed.

Town Clerk/Tax Collector Office has been moved to the

Front of the building. Please use front door.

Exemption	Value	Tax Purpose	Full Value Estimate	Exemption	Value	Tax Purpose	Full Value Estimate
Exchiption	v aruc	Tux Turpose	I dii value Estillate	Excliption	v aruc	Tax Turpose	Tull value Estillate

PROPERTY TAXES		% Change From	Taxable Assessed Value or Units	Rates per \$1000		
Taxing Purpose	Total Tax Levy	Prior Year	Tunus Tabbesseu Vuide 62 Cinus	or per Unit	Tax Amount	
County Tax - 2014	1,022,579	5.0	59,800.00	13.406789	801.73	
Medicaid	600,078	-2.0	59,800.00	7.867488	470.48	
Town Tax - 2014	414,872	36.5	59,800.00	5.419489	324.09	
West Valley Fire TOT	AL 167,093	0.0	59,800.00	2.094571	125.26	
If 65 or over, and this is your primary residence, you may be						
eligible for a Sr. Citizen exe	mption. You must apply by 3/1.					
For more information, call y	our assessor at 716/942-6016					

Property description(s): 60 06 06

PENALTY SCHEDULE	renaity/interest	Amount	1 otal Due
Due By: 01/31/2014	0.00	1,721.56	1,721.56
02/28/2014	17.22	1,721.56	1,738.78
03/31/2014	34.43	1,721.56	1,755.99

TOTAL TAXES DUE

\$1,721.56

Apply For Third Party Notification By: 11/30/2014

CHECK BOX [] AND RETURN ENTIRE BILL FOR RECEIPT

Bill No. 001197 2014 TOWN & COUNTY TAXES 042200 11.001-1-31.2 RECEIVER'S STUB Ashford Town of: Pay By: 01/31/2014 **Bank Code** 0.00 1.721.56 1,721.56 School: Griffith Institute 02/28/2014 17.22 1,721.56 1,738.78 Property Address: 11222 Nys Rte 240 TOTAL TAXES DUE 03/31/2014 34.43 1,721.56 1,755.99 \$1,721.56

Steff Lawrence A Steff Cherie A 11222 NYS Rte 240 West Valley, NY 14171



* For Fiscal Year 01/01/2014 to 12/31/2014

* Warrant Date 12/11/2013

Bill No. Sequence No.

001198

Page No.

1034 1 of 1

MAKE CHECKS PAYABLE TO:

Patricia R Dashnaw, Tax Coll PO Box 306

716-942-6016 ext 8

West Valley, NY 14171

TO PAY IN PERSON

Ashford Community Center 9377 Route 240 West Valley Jan Tu/Th 8-5 W 5-7 Sat 9-11 Feb Tu 8-2 Th 12-5 Mar Tu 8-2 Th 12-5

Steffenhagen Paul H Steffenhagen Judith A 10544 Green Rd West Valley, NY 14171

SWIS S/B/L ADDRESS & LEGAL DESCRIPTION & CK DIGIT

11.003-2-7 042200 Address: 10544 Green Rd Town of: Ashford

West Valley Central School:

NYS Tax & Finance School District Code:

240 - Rural res Roll Sect. 1

Parcel Acreage: 64.55 Account No. 0327

Bank Code

CNTY 19,991,024 **Estimated State Aid:**

TOWN 144,476

PROPERTY TAXPAYER'S BILL OF RIGHTS

The Total Assessed Value of this property is: 46,500 The Uniform Percentage of Value used to establish assessments in your municipality was: 62.00 The assessor estimates the Full Market Value of this property as of July 1, 2012 was: 75,000

If you feel your assessment is too high, you have the right to seek a reduction in the future. For further information, please talk to your assessor or go to www.cattco.org/real_property. Please note that the period for filing complaints

on the above assessment has passed.

Town Clerk/Tax Collector Office has been moved to the

Front of the building. Please use front door.

Exemption	<u>Value</u> <u>Tax Purpose</u> <u>F</u>	Full Value Estimate	<u>Exemption</u>	Value	Tax Purpose	Full Value Estimate
Cw_15_vet/	6,975 COUNTY/TOWN	11,250				

PROPERTY TAXES Taxing Purpose	<u>S</u>	Total Tax Levy	% Change From <u>Prior Year</u>	Taxable Assessed Value or Units	Rates per \$1000 or per Unit	Tax Amount
County Tax - 2014		1,022,579	5.0	39,525.00	13.406789	529.90
Medicaid		600,078	-2.0	39,525.00	7.867488	310.96
Town Tax - 2014		414,872	36.5	39,525.00	5.419489	214.21
West Valley Fire	TOTAL	167,093	0.0	46,500.00	2.094571	97.40
If 65 or over, and this is your primary residence, you may be						
eligible for a Sr. Citizen exemption. You must apply by 3/1.						
For more information, call your assessor at 716/942-6016						

Property description(s): 51 06 06

PENALTY SCHEDULE	Penalty/Interest	Amount	Total Due	TOTAL TAVECDIE
Due By: 01/31/2014	0.00	1,152.47	1,152.47	TOTAL TAXES DUE
02/28/2014	11.52	1,152.47	1,163.99	
03/31/2014	23.05	1.152.47	1.175.52	

\$1,152.47

Apply For Third Party Notification By: 11/30/2014

CHECK BOX [] AND RETURN ENTIRE BILL FOR RECEIPT

		2014 TOWN & (COUNTY TA	AXES		Bill No.	001198
Town of:	Ashford	RECEIVER'S	S STUB			042200	11.003-2-7
School:	West Valley Central	Pay By: 01/31/2014	0.00	1,152.47	1,152.47	Bank Code	
Property Address:	10544 Green Rd	02/28/2014	11.52	1,152.47	1,163.99	TOTAL T	AXES DUE
· F · · · J · · · · · · · · · · · · · ·	100 010011111	03/31/2014	23.05	1,152.47	1,175.52		\$1 152 <i>4</i> 7

Steffenhagen Paul H Steffenhagen Judith A 10544 Green Rd West Valley, NY 14171



* For Fiscal Year 01/01/2014 to 12/31/2014

* Warrant Date 12/11/2013

Bill No. Sequence No.

2.10

001199

Page No. 1 of 1

1035

MAKE CHECKS PAYABLE TO:

Patricia R Dashnaw, Tax Coll

PO Box 306 West Valley, NY 14171

716-942-6016 ext 8

TO PAY IN PERSON

Ashford Community Center 9377 Route 240 West Valley Jan Tu/Th 8-5 W 5-7 Sat 9-11 Feb Tu 8-2 Th 12-5

Mar Tu 8-2 Th 12-5

SWIS S/B/L ADDRESS & LEGAL DESCRIPTION & CK DIGIT

11.003-2-8.1 042200

Address: 10453 Nys Rte 240

Town of: Ashford

School: West Valley Central

NYS Tax & Finance School District Code:

314 - Rural vac<10 Roll Sect. 1

Parcel Acreage:

Account No.

Bank Code

CNTY 19,991,024 **Estimated State Aid:**

5,500

TOWN 144,476

PROPERTY TAXPAYER'S BILL OF RIGHTS

Steffenhagen Paul H

Steffenhagen Judith A 10544 Green Rd

West Valley, NY 14171

The Total Assessed Value of this property is:

Town Clerk/Tax Collector Office has been moved to the

Front of the building. Please use front door.

The Uniform Percentage of Value used to establish assessments in your municipality was: 62.00 The assessor estimates the Full Market Value of this property as of July 1, 2012 was: 8.871

If you feel your assessment is too high, you have the right to seek a reduction in the future. For further information, please talk to your assessor or go to www.cattco.org/real_property. Please note that the period for filing complaints on the above assessment has passed.

Value Tax Purpose Full Value Estimate Value Exemption Exemption Tax Purpose Full Value Estimate

PROPERTY TAXES		% Change From	Taxable Assessed Value or Units	Rates per \$1000		
Taxing Purpose	Total Tax Levy	<u>Prior Year</u>		<u>or per Unit</u>	Tax Amount	
County Tax - 2014	1,022,579	5.0	5,500.00	13.406789	73.74	
Medicaid	600,078	-2.0	5,500.00	7.867488	43.27	
Town Tax - 2014	414,872	36.5	5,500.00	5.419489	29.81	
West Valley Fire TO	TAL 167,093	0.0	5,500.00	2.094571	11.52	
If 65 or over, and this is your primary residence, you may be						
eligible for a Sr. Citizen exemption. You must apply by 3/1.						
For more information, call your assessor at 716/942-6016						

Property description(s): 51 06 06

renaity/interest	Amount	1 otal Due	T
0.00	158.34	158.34	T
1.58	158.34	159.92	
3.17	158.34	161.51	
	0.00 1.58	0.00 158.34 1.58 158.34	0.00 158.34 158.34 1.58 158.34 159.92

OTAL TAXES DUE

\$158.34

Apply For Third Party Notification By: 11/30/2014

CHECK BOX [] AND RETURN ENTIRE BILL FOR RECEIPT

Bill No. 001199 2014 TOWN & COUNTY TAXES 042200 11.003-2-8.1 RECEIVER'S STUB Ashford Town of: Pay By: 01/31/2014 Bank Code 0.00 158.34 158.34 School: West Valley Central 02/28/2014 1.58 158.34 159.92 Property Address: 10453 Nys Rte 240 TOTAL TAXES DUE 03/31/2014 158.34 161.51 3.17 \$158.34

Steffenhagen Paul H Steffenhagen Judith A 10544 Green Rd West Valley, NY 14171



* For Fiscal Year 01/01/2014 to 12/31/2014

* Warrant Date 12/11/2013

Bill No. Sequence No.

001200 1037

Page No.

1 of 1

MAKE CHECKS PAYABLE TO:

Patricia R Dashnaw, Tax Coll PO Box 306

West Valley, NY 14171

716-942-6016 ext 8

TO PAY IN PERSON

Ashford Community Center 9377 Route 240 West Valley Jan Tu/Th 8-5 W 5-7 Sat 9-11 Feb Tu 8-2 Th 12-5

Mar Tu 8-2 Th 12-5

Steiner Don & Julie 7226 Witmer Rd B

North Tonawanda, NY 14120

SWIS S/B/L ADDRESS & LEGAL DESCRIPTION & CK DIGIT

11.001-1-14 042200 Address: Watson Rd Town of: Ashford

Griffith Institute School:

NYS Tax & Finance School District Code:

314 - Rural vac<10 Roll Sect. 1 Parcel Acreage: 4.26

7,600

62.00

12.258

Account No.

Bank Code

CNTY 19,991,024 **Estimated State Aid:**

TOWN 144,476

PROPERTY TAXPAYER'S BILL OF RIGHTS

The Total Assessed Value of this property is:

Town Clerk/Tax Collector Office has been moved to the

Front of the building. Please use front door.

The Uniform Percentage of Value used to establish assessments in your municipality was:

The assessor estimates the Full Market Value of this property as of July 1, 2012 was:

If you feel your assessment is too high, you have the right to seek a reduction in the future. For further information, please talk to your assessor or go to www.cattco.org/real_property. Please note that the period for filing complaints on the above assessment has passed.

Value Tax Purpose Full Value Estimate Value Exemption Exemption Tax Purpose Full Value Estimate

PROPERTY TAXES			% Change From	Taxable Assessed Value or Units	Rates per \$1000	
Taxing Purpose	Total 7	<u>Γax Levy</u>	Prior Year		or per Unit	Tax Amount
County Tax - 2014		1,022,579	5.0	7,600.00	13.406789	101.89
Medicaid		600,078	-2.0	7,600.00	7.867488	59.79
Town Tax - 2014		414,872	36.5	7,600.00	5.419489	41.19
West Valley Fire TO	OTAL	167,093	0.0	7,600.00	2.094571	15.92
If 65 or over, and this is your primary residence, you may be						
eligible for a Sr. Citizen exemption. You must apply by 3/1.						
For more information, call your assessor at 716/942-6016						

Property description(s): 54 06 06

renaity/interest	Amount	1 otal Due
0.00	218.79	218.79
2.19	218.79	220.98
4.38	218.79	223.17
	0.00 2.19	0.00 218.79 2.19 218.79

TOTAL TAXES DUE

\$218.79

\$218.79

Apply For Third Party Notification By: 11/30/2014

CHECK BOX [] AND RETURN ENTIRE BILL FOR RECEIPT

Bill No. 001200 2014 TOWN & COUNTY TAXES 042200 11.001-1-14 RECEIVER'S STUB Ashford Town of: Pay By: 01/31/2014 **Bank Code** 0.00 218.79 218.79 School: Griffith Institute 02/28/2014 2.19 218.79 220.98 Property Address: TOTAL TAXES DUE Watson Rd 03/31/2014 218.79 223.17 4.38

Steiner Don & Julie 7226 Witmer Rd B North Tonawanda, NY 14120



* For Fiscal Year 01/01/2014 to 12/31/2014

* Warrant Date 12/11/2013

Bill No. Sequence No.

001201

Page No.

1039 1 of 1

MAKE CHECKS PAYABLE TO:

Patricia R Dashnaw, Tax Coll PO Box 306

West Valley, NY 14171

716-942-6016 ext 8

TO PAY IN PERSON

Ashford Community Center 9377 Route 240 West Valley Jan Tu/Th 8-5 W 5-7 Sat 9-11 Feb Tu 8-2 Th 12-5

Mar Tu 8-2 Th 12-5

Steiner Don & Julie 7226 Witmer Rd B North Tonawanda, NY 14120

SWIS S/B/L ADDRESS & LEGAL DESCRIPTION & CK DIGIT

11.001-1-15 042200 Address: Watson Rd Town of: Ashford

Griffith Institute School:

NYS Tax & Finance School District Code:

18,200

62.00

29,355

322 - Rural vac>10 Roll Sect. 1 Parcel Acreage: 18.77

Account No.

Bank Code

CNTY 19,991,024 **Estimated State Aid:**

TOWN 144,476

PROPERTY TAXPAYER'S BILL OF RIGHTS

The Total Assessed Value of this property is:

Town Clerk/Tax Collector Office has been moved to the

Front of the building. Please use front door.

The Uniform Percentage of Value used to establish assessments in your municipality was:

The assessor estimates the Full Market Value of this property as of July 1, 2012 was:

If you feel your assessment is too high, you have the right to seek a reduction in the future. For further information, please talk to your assessor or go to www.cattco.org/real_property. Please note that the period for filing complaints on the above assessment has passed.

Value Tax Purpose Full Value Estimate Value Exemption Exemption Tax Purpose Full Value Estimate

PROPERTY TAXES Taxing Purpose	<u>S</u>	Total Tax Levy	% Change From <u>Prior Year</u>	Taxable Assessed Value or Units	Rates per \$1000 or per Unit	Tax Amount
County Tax - 2014		1,022,579	5.0	18,200.00	13.406789	244.00
Medicaid		600,078	-2.0	18,200.00	7.867488	143.19
Town Tax - 2014		414,872	36.5	18,200.00	5.419489	98.63
West Valley Fire	TOTAL	167,093	0.0	18,200.00	2.094571	38.12
If 65 or over, and this is your primary residence, you may be						
eligible for a Sr. Citiz	en exemption	. You must apply by 3/1.				
For more information	. call vour ass	essor at 716/942-6016				

Property description(s): 54 06 06

Total Due
523.94
529.18
534.42

TOTAL TAXES DUE

\$523.94

Apply For Third Party Notification By: 11/30/2014

CHECK BOX [] AND RETURN ENTIRE BILL FOR RECEIPT

Bill No. 001201 2014 TOWN & COUNTY TAXES 042200 11.001-1-15 RECEIVER'S STUB Ashford Town of: Pay By: 01/31/2014 **Bank Code** 0.00 523.94 523.94 School: Griffith Institute 02/28/2014 5.24 523.94 529.18 Property Address: TOTAL TAXES DUE Watson Rd 03/31/2014 10.48 523.94 534.42 \$523.94

Steiner Don & Julie 7226 Witmer Rd B North Tonawanda, NY 14120



* For Fiscal Year 01/01/2014 to 12/31/2014

* Warrant Date 12/11/2013

Bill No. Sequence No.

001202

Page No.

1040 1 of 1

MAKE CHECKS PAYABLE TO:

Patricia R Dashnaw, Tax Coll PO Box 306

West Valley, NY 14171

716-942-6016 ext 8

TO PAY IN PERSON

Ashford Community Center 9377 Route 240 West Valley Jan Tu/Th 8-5 W 5-7 Sat 9-11

Feb Tu 8-2 Th 12-5

Mar Tu 8-2 Th 12-5

Steiner Richard A Steiner Doris E 11569 Watson Rd Springville, NY 14141 SWIS S/B/L ADDRESS & LEGAL DESCRIPTION & CK DIGIT

11.001-1-13 042200

Address: 11569 Watson Rd

Town of: Ashford

Griffith Institute School:

NYS Tax & Finance School District Code:

240 - Rural res Roll Sect. 1 Parcel Acreage: 22.84

65,700

62.00

Tax Purpose

105.968

Account No. 0739

Estimated State Aid:

Value

Bank Code

CNTY 19,991,024

Full Value Estimate

TOWN 144,476

PROPERTY TAXPAYER'S BILL OF RIGHTS

The Total Assessed Value of this property is:

The Uniform Percentage of Value used to establish assessments in your municipality was:

The assessor estimates the Full Market Value of this property as of July 1, 2012 was:

If you feel your assessment is too high, you have the right to seek a reduction in the future. For further information, please talk to your assessor or go to www.cattco.org/real_property. Please note that the period for filing complaints

on the above assessment has passed.

Town Clerk/Tax Collector Office has been moved to the

Front of the building. Please use front door.

Value Tax Purpose Full Value Estimate Exemption

Cvet C/t 12,400 COUNTY/TOWN 20,000

PROPERTY TAXES	<u>s</u>		% Change From	Taxable Assessed Value or Units	Rates per \$1000	
Taxing Purpose		Total Tax Levy	Prior Year		or per Unit	Tax Amount
County Tax - 2014		1,022,579	5.0	53,300.00	13.406789	714.58
Medicaid		600,078	-2.0	53,300.00	7.867488	419.34
Town Tax - 2014		414,872	36.5	53,300.00	5.419489	288.86
West Valley Fire	TOTAL	167,093	0.0	65,700.00	2.094571	137.61
If 65 or over, and this is your primary residence, you may be						
eligible for a Sr. Citizen exemption. You must apply by 3/1.						
For more information, call your assessor at 716/942-6016						

Property description(s): 54 06 06

PENALTY SCHEDULE	Penalty/Interest	Amount	Total Due
Due By: 01/31/2014	0.00	1,560.39	1,560.39
02/28/2014	15.60	1,560.39	1,575.99
03/31/2014	31.21	1,560.39	1,591.60

TOTAL TAXES DUE

Exemption

\$1,560.39

Apply For Third Party Notification By: 11/30/2014

11569 Watson Rd

CHECK BOX [] AND RETURN ENTIRE BILL FOR RECEIPT

2014 TOWN & COUNTY TAXES RECEIVER'S STUB Ashford Town of: School: Griffith Institute

Pay By: 01/31/2014 0.00 1.560.39 1,560.39 02/28/2014 15.60 1,560.39 1,575.99 03/31/2014 31.21 1,560.39 1,591.60

TOTAL TAXES DUE

Bill No.

042200

Bank Code

\$1,560.39

001202

11.001-1-13

Steiner Richard A Steiner Doris E 11569 Watson Rd Springville, NY 14141



* For Fiscal Year 01/01/2014 to 12/31/2014

* Warrant Date 12/11/2013

Bill No. Sequence No.

001203

Page No.

1041 1 of 1

MAKE CHECKS PAYABLE TO:

Patricia R Dashnaw, Tax Coll PO Box 306

West Valley, NY 14171

716-942-6016 ext 8

TO PAY IN PERSON

Ashford Community Center 9377 Route 240 West Valley Jan Tu/Th 8-5 W 5-7 Sat 9-11

Feb Tu 8-2 Th 12-5 Mar Tu 8-2 Th 12-5

Stephan Terrance G Stephan Betty L 6427 Ashford Hollow Rd West Valley, NY 14171

SWIS S/B/L ADDRESS & LEGAL DESCRIPTION & CK DIGIT

28.002-2-15 042200

Address: 6427 Ashford Hollow Rd

Town of: Ashford

West Valley Central School:

NYS Tax & Finance School District Code:

64,100

62.00

103.387

210 - 1 Family Res Roll Sect. 1

Parcel Acreage: 0056

Account No.

Estimated State Aid:

Bank Code

CNTY 19,991,024

7.17

TOWN 144,476

PROPERTY TAXPAYER'S BILL OF RIGHTS

The Total Assessed Value of this property is:

The Uniform Percentage of Value used to establish assessments in your municipality was:

The assessor estimates the Full Market Value of this property as of July 1, 2012 was:

If you feel your assessment is too high, you have the right to seek a reduction in the future. For further information, please talk to your assessor or go to www.cattco.org/real_property. Please note that the period for filing complaints on the above assessment has passed.

Value Tax Purpose Full Value Estimate Value Exemption Exemption Tax Purpose Full Value Estimate

PROPERTY TAXES Taxing Purpose	Total Tax Levy	% Change From <u>Prior Year</u>	Taxable Assessed Value or Units	Rates per \$1000 or per Unit	Tax Amount
County Tax - 2014	1,022,579	5.0	64,100.00	13.406789	859.38
Medicaid	600,078	-2.0	64,100.00	7.867488	504.31
Town Tax - 2014	414,872	36.5	64,100.00	5.419489	347.39
West Valley Fire TOTAL	167,093	0.0	64,100.00	2.094571	134.26
If 65 or over, and this is your prim	nary residence, you may be				
aliaible for a Cr. Citizen examption	w Vou must smally by 2/1				

eligible for a Sr. Citizen exemption. You must apply by 3/1. For more information, call your assessor at 716/942-6016 Town Clerk/Tax Collector Office has been moved to the Front of the building. Please use front door.

Property description(s): 45 05 06

PENALTY SCHEDULE	Penaity/Interest	<u>Amount</u>	Total Due
Due By: 01/31/2014	0.00	1,845.34	1,845.34
02/28/2014	18.45	1,845.34	1,863.79
03/31/2014	36.91	1,845.34	1,882.25

TOTAL TAXES DUE

\$1,845.34

001203

\$1,845.34

28.002-2-15

TOTAL TAXES DUE

Bill No.

042200

Bank Code

Apply For Third Party Notification By: 11/30/2014

CHECK BOX [] AND RETURN ENTIRE BILL FOR RECEIPT

2014 TOWN & COUNTY TAXES RECEIVER'S STUB

Pay By: 01/31/2014 0.00 1.845.34 1.845.34 02/28/2014 18.45 1,845.34 1,863.79 03/31/2014 1,845.34 1,882.25 36.91

Stephan Terrance G Stephan Betty L 6427 Ashford Hollow Rd West Valley, NY 14171

Town of:

School:

Property Address:

Ashford

West Valley Central

6427 Ashford Hollow Rd



* For Fiscal Year 01/01/2014 to 12/31/2014

* Warrant Date 12/11/2013

Bill No. Sequence No.

158.04

001204 1042

Page No.

1 of 1

MAKE CHECKS PAYABLE TO:

Patricia R Dashnaw, Tax Coll PO Box 306

West Valley, NY 14171

716-942-6016 ext 8

TO PAY IN PERSON

Ashford Community Center 9377 Route 240 West Valley Jan Tu/Th 8-5 W 5-7 Sat 9-11

Feb Tu 8-2 Th 12-5 Mar Tu 8-2 Th 12-5

Stiles Carl W Stiles Linda M 9300 Neff Rd

West Valley, NY 14171

SWIS S/B/L ADDRESS & LEGAL DESCRIPTION & CK DIGIT

19.004-2-12.1 042200 Address: 9300 Neff Rd Town of: Ashford

West Valley Central School:

NYS Tax & Finance School District Code:

210 - 1 Family Res Roll Sect. 1

Parcel Acreage:

Account No.

Bank Code

CNTY 19,991,024 **Estimated State Aid:**

166,100

267,903

62.00

TOWN 144,476

PROPERTY TAXPAYER'S BILL OF RIGHTS

The Total Assessed Value of this property is:

The Uniform Percentage of Value used to establish assessments in your municipality was: The assessor estimates the Full Market Value of this property as of July 1, 2012 was:

If you feel your assessment is too high, you have the right to seek a reduction in the future. For further information, please talk to your assessor or go to www.cattco.org/real_property. Please note that the period for filing complaints on the above assessment has passed.

Value Tax Purpose Full Value Estimate Value Exemption Exemption Tax Purpose Full Value Estimate 7,440 COUNTY/TOWN Wvet C/t 12,000

PROPERTY TAXES <u>Taxing Purpose</u>	Total Tax Levy	% Change From <u>Prior Year</u>	Taxable Assessed Value or Units	Rates per \$1000 or per Unit	Tax Amount
County Tax - 2014	1,022,579	5.0	158,660.00	13.406789	2,127.12
Medicaid	600,078	-2.0	158,660.00	7.867488	1,248.26
Town Tax - 2014	414,872	36.5	158,660.00	5.419489	859.86
West Valley Fire TOTAL	167,093	0.0	166,100.00	2.094571	347.91
If 65 or over, and this is your prima	ary residence, you may be				
-1:-:1-1- f C C:+:	V 2/1				

eligible for a Sr. Citizen exemption. You must apply by 3/1. For more information, call your assessor at 716/942-6016 Town Clerk/Tax Collector Office has been moved to the Front of the building. Please use front door.

Property description(s): 54/55 05 06

PENALTY SCHEDULE	Penalty/Interest	Amount	Total Due	TOTAL TA
Due By: 01/31/2014	0.00	4,583.15	4,583.15	TOTAL TA
02/28/2014	45.83	4,583.15	4,628.98	
03/31/2014	91.66	4,583.15	4,674.81	

AXES DUE

\$4,583.15

Apply For Third Party Notification By: 11/30/2014

CHECK BOX [] AND RETURN ENTIRE BILL FOR RECEIPT

2014 TOWN & COUNTY TAXES RECEIVER'S STUB

Pay By: 01/31/2014 0.00 4,583.15 4.583.15 02/28/2014 45.83 4,583.15 4,628.98 03/31/2014 91.66 4,583.15 4,674.81

TOTAL TAXES DUE

042200 19.004-2-12.1

Bill No.

Bank Code

\$4,583.15

001204

Stiles Carl W Stiles Linda M 9300 Neff Rd West Valley, NY 14171

Town of:

School:

Property Address:

Ashford

9300 Neff Rd

West Valley Central



* For Fiscal Year 01/01/2014 to 12/31/2014

* Warrant Date 12/11/2013

Bill No. Sequence No.

001205

Page No.

MAKE CHECKS PAYABLE TO:

Patricia R Dashnaw, Tax Coll PO Box 306

West Valley, NY 14171

716-942-6016 ext 8

TO PAY IN PERSON

Ashford Community Center 9377 Route 240 West Valley Jan Tu/Th 8-5 W 5-7 Sat 9-11

Feb Tu 8-2 Th 12-5 Mar Tu 8-2 Th 12-5

Stockin David B Stockin Marcella L 5200 Riceville Rd West Valley, NY 14171 SWIS S/B/L ADDRESS & LEGAL DESCRIPTION & CK DIGIT

20.002-2-15.2 042200 Address: 5200 Riceville Rd

Town of: Ashford

West Valley Central School:

NYS Tax & Finance School District Code:

210 - 1 Family Res Roll Sect. 1 **Parcel Dimensions:** 257.00 X 186.00

Account No.

Bank Code

CNTY 19,991,024 **Estimated State Aid:**

50,800

62.00

81.935

TOWN 144,476

PROPERTY TAXPAYER'S BILL OF RIGHTS

The Total Assessed Value of this property is:

The Uniform Percentage of Value used to establish assessments in your municipality was:

The assessor estimates the Full Market Value of this property as of July 1, 2012 was:

If you feel your assessment is too high, you have the right to seek a reduction in the future. For further information, please talk to your assessor or go to www.cattco.org/real_property. Please note that the period for filing complaints

on the above assessment has passed.

Value Tax Purpose Full Value Estimate Value Exemption Exemption Tax Purpose Full Value Estimate

PROPERTY TAXES			% Change From	Taxable Assessed Value or Units	Rates per \$1000	
Taxing Purpose		Total Tax Levy	Prior Year		or per Unit	Tax Amount
County Tax - 2014		1,022,579	5.0	50,800.00	13.406789	681.06
Medicaid		600,078	-2.0	50,800.00	7.867488	399.67
Town Tax - 2014		414,872	36.5	50,800.00	5.419489	275.31
West Valley Fire T	TOTAL	167,093	0.0	50,800.00	2.094571	106.40
If 65 or over, and this is your primary residence, you may be						
eligible for a Sr. Citizen	exemption.	You must apply by 3/1.				

For more information, call your assessor at 716/942-6016 Town Clerk/Tax Collector Office has been moved to the Front of the building. Please use front door.

Property description(s): 36 06 06

PENALTY SCHEDULE	renaity/interest	Amount	Total Due
Due By: 01/31/2014	0.00	1,462.44	1,462.44
02/28/2014	14.62	1,462.44	1,477.06
03/31/2014	29.25	1,462.44	1,491.69

TOTAL TAXES DUE

\$1,462.44

001205

Apply For Third Party Notification By: 11/30/2014

CHECK BOX [] AND RETURN ENTIRE BILL FOR RECEIPT

2014 TOWN & COUNTY TAXES RECEIVER'S STUB

Pay By: 01/31/2014 0.00 1,462,44 1,462,44 02/28/2014 14.62 1,462.44 1,477.06 03/31/2014 29.25 1,462.44 1,491.69

Bank Code TOTAL TAXES DUE

Bill No.

\$1,462.44

042200 20.002-2-15.2

Stockin David B Stockin Marcella L 5200 Riceville Rd West Valley, NY 14171

Town of:

School:

Property Address:

Ashford

West Valley Central

5200 Riceville Rd



* For Fiscal Year 01/01/2014 to 12/31/2014

* Warrant Date 12/11/2013

Bill No. Sequence No.

19.70

001206

1044

Page No. 1 of 1

MAKE CHECKS PAYABLE TO:

Patricia R Dashnaw, Tax Coll

PO Box 306 West Valley, NY 14171

716-942-6016 ext 8

TO PAY IN PERSON

Ashford Community Center 9377 Route 240 West Valley Jan Tu/Th 8-5 W 5-7 Sat 9-11

Feb Tu 8-2 Th 12-5 Mar Tu 8-2 Th 12-5

Stromaver Judith A Stromayer Robert J 5020 Riceville Rd West Valley, NY 14127 SWIS S/B/L ADDRESS & LEGAL DESCRIPTION & CK DIGIT

20.002-2-12.2 042200 Address: 5020 Riceville Rd

Town of: Ashford

West Valley Central School:

NYS Tax & Finance School District Code:

46,000

62.00

74,194

270 - Mfg housing Roll Sect. 1

Parcel Acreage:

Account No.

Bank Code

Estimated State Aid:

CNTY 19,991,024

TOWN 144,476

PROPERTY TAXPAYER'S BILL OF RIGHTS

The Total Assessed Value of this property is:

The Uniform Percentage of Value used to establish assessments in your municipality was: The assessor estimates the Full Market Value of this property as of July 1, 2012 was:

If you feel your assessment is too high, you have the right to seek a reduction in the future. For further information, please talk to your assessor or go to www.cattco.org/real_property. Please note that the period for filing complaints

on the above assessment has passed.

Exemption	<u>Value</u> <u>Tax Purpose</u>	Full Value Estimate	<u>Exemption</u>	<u>Value</u> <u>Tax Purpose</u>	Full Value Estimate
Wvet C/t	6,900 COUNTY/TOW	N 11,129	Dvet C/t	23,000 COUNTY/TO	WN 37,097

PROPERTY TAXES <u>Taxing Purpose</u>	Total Tax Levy	% Change From <u>Prior Year</u>	Taxable Assessed Value or Units	Rates per \$1000 or per Unit	Tax Amount	
County Tax - 2014	1,022,579	5.0	16,100.00	13.406789	215.85	
Medicaid	600,078	-2.0	16,100.00	7.867488	126.67	
Town Tax - 2014	414,872	36.5	16,100.00	5.419489	87.25	
West Valley Fire TOTAL	L 167,093	0.0	46,000.00	2.094571	96.35	
If 65 or over, and this is your p	orimary residence, you may be					
eligible for a Sr. Citizen exemption. You must apply by 3/1.						
For more information, call your assessor at 716/942-6016						
Town Clerk/Tax Collector Offi	ice has been moved to the					

Property description(s): 35 06 06

Front of the building. Please use front door.

PERMANENT CERTIFICATE

PENALTY SCHEDULE	Penalty/Interest	Amount	Total Due	TOTAL TAVECDUE
Due By: 01/31/2014	0.00	526.12	526.12	TOTAL TAXES DUE
02/28/2014	5.26	526.12	531.38	
03/31/2014	10.52	526.12	536.64	

\$526.12

Apply For Third Party Notification By: 11/30/2014

CHECK BOX [] AND RETURN ENTIRE BILL FOR RECEIPT

Bill No. 001206 2014 TOWN & COUNTY TAXES 042200 20.002-2-12.2 RECEIVER'S STUB Town of: Ashford 526.12 Bank Code Pay By: 01/31/2014 0.00 526.12 School: West Valley Central 02/28/2014 5.26 526.12 531.38 Property Address: 5020 Riceville Rd TOTAL TAXES DUE 03/31/2014 10.52 526.12 536.64 \$526.12

Stromayer Judith A Stromayer Robert J 5020 Riceville Rd West Valley, NY 14127



* For Fiscal Year 01/01/2014 to 12/31/2014

* Warrant Date 12/11/2013

Bill No. Sequence No.

001208 1045

Page No. 1 of 1

MAKE CHECKS PAYABLE TO:

Patricia R Dashnaw, Tax Coll PO Box 306

West Valley, NY 14171

716-942-6016 ext 8

TO PAY IN PERSON

Ashford Community Center 9377 Route 240 West Valley Jan Tu/Th 8-5 W 5-7 Sat 9-11 Feb Tu 8-2 Th 12-5

Mar Tu 8-2 Th 12-5

Struck Kenneth A Struck Patricia A 6757 Scherff Rd Orchard Park, NY 14127

SWIS S/B/L ADDRESS & LEGAL DESCRIPTION & CK DIGIT

20.004-1-10.4 042200

Address: 9880 Burns Hill Rd

Town of: Ashford

West Valley Central School:

NYS Tax & Finance School District Code:

26,800

62.00

260 - Seasonal res Roll Sect. 1

Parcel Acreage: Account No.

14.71

Bank Code

Estimated State Aid:

CNTY 19,991,024

TOWN 144,476

PROPERTY TAXPAYER'S BILL OF RIGHTS

The Total Assessed Value of this property is:

The Uniform Percentage of Value used to establish assessments in your municipality was: The assessor estimates the Full Market Value of this property as of July 1, 2012 was:

43,226 If you feel your assessment is too high, you have the right to seek a reduction in the future. For further information, please talk to your assessor or go to www.cattco.org/real_property. Please note that the period for filing complaints

on the above assessment has passed.

Value Tax Purpose Full Value Estimate Value Exemption Exemption Tax Purpose Full Value Estimate

PROPERTY TAXES <u>Taxing Purpose</u>	Total Tax Levy	% Change From <u>Prior Year</u>	Taxable Assessed Value or Units	Rates per \$1000 or per Unit	Tax Amount
County Tax - 2014	1,022,579	5.0	26,800.00	13.406789	359.30
Medicaid	600,078	-2.0	26,800.00	7.867488	210.85
Town Tax - 2014	414,872	36.5	26,800.00	5.419489	145.24
West Valley Fire TOTAL	167,093	0.0	26,800.00	2.094571	56.13
If 65 or over, and this is your prin	nary residence, you may be				
aligible for a Sr. Citizen exemptio	n Vou must annly by 2/1				

eligible for a Sr. Citizen exemption. You must apply by 3/1. For more information, call your assessor at 716/942-6016 Town Clerk/Tax Collector Office has been moved to the Front of the building. Please use front door.

Property description(s): 16 05 06

PENALTY SCHEDULE	Penalty/Interest	Amount	Total Due	TOTAL TAVECDIE
Due By: 01/31/2014	0.00	771.52	771.52	TOTAL TAXES DUE
02/28/2014	7.72	771.52	779.24	
03/31/2014	15.43	771.52	786.95	

\$771.52

001208

Apply For Third Party Notification By: 11/30/2014

9880 Burns Hill Rd

CHECK BOX [] AND RETURN ENTIRE BILL FOR RECEIPT

2014 TOWN & COUNTY TAXES RECEIVER'S STUB Ashford Town of: 771.52 Bank Code Pay By: 01/31/2014 0.00 771.52 School: West Valley Central

02/28/2014 7.72 771.52 779.24 03/31/2014 15.43 771.52 786.95

TOTAL TAXES DUE \$771.52

042200 20.004-1-10.4

Bill No.

Struck Kenneth A Struck Patricia A 6757 Scherff Rd Orchard Park, NY 14127



* For Fiscal Year 01/01/2014 to 12/31/2014

* Warrant Date 12/11/2013

Bill No. Sequence No.

001209 1046

Page No.

1 of 1

MAKE CHECKS PAYABLE TO:

Patricia R Dashnaw, Tax Coll PO Box 306

West Valley, NY 14171 716-942-6016 ext 8

TO PAY IN PERSON

Ashford Community Center 9377 Route 240 West Valley Jan Tu/Th 8-5 W 5-7 Sat 9-11 Feb Tu 8-2 Th 12-5

Mar Tu 8-2 Th 12-5

Struder Enterprises Inc 111 Hillside Âve Orchard Park, NY 14127

SWIS S/B/L ADDRESS & LEGAL DESCRIPTION & CK DIGIT

19.004-1-1.1 042200 Address: Us Rte 219 (Off)

Town of: Ashford

School: West Valley Central

NYS Tax & Finance School District Code:

2,300

62.00

3.710

314 - Rural vac<10 Roll Sect. 1

Parcel Acreage:

Account No.

Bank Code

CNTY 19,991,024 **Estimated State Aid:**

5.40

TOWN 144,476

PROPERTY TAXPAYER'S BILL OF RIGHTS The Total Assessed Value of this property is:

The Uniform Percentage of Value used to establish assessments in your municipality was:

The assessor estimates the Full Market Value of this property as of July 1, 2012 was:

If you feel your assessment is too high, you have the right to seek a reduction in the future. For further information, please talk to your assessor or go to www.cattco.org/real_property. Please note that the period for filing complaints on the above assessment has passed.

Exemption	<u>Value</u>	Tax Purpose	Full Value Estimate	Exemption	Value	Tax Purpose	Full Value Estimate

PROPERTY TAXES Taxing Purpose	Total Tax Levy	% Change From <u>Prior Year</u>	Taxable Assessed Value or Units	Rates per \$1000 or per Unit	<u>Tax Amount</u>
County Tax - 2014	1,022,579	5.0	2,300.00	13.406789	30.84
Medicaid	600,078	-2.0	2,300.00	7.867488	18.10
Town Tax - 2014	414,872	36.5	2,300.00	5.419489	12.46
West Valley Fire TO	TAL 167,093	0.0	2,300.00	2.094571	4.82
If 65 or over, and this is yo	our primary residence, you may be				
eligible for a Sr. Citizen exemption. You must apply by 3/1.					
For more information, call your assessor at 716/942-6016					
Town Clerk/Tax Collector	Office has been moved to the				

Property description(s): 08 05 07

Front of the building. Please use front door.

Penaity/Interest	Amount	<u> 1 otai Due</u>	T
0.00	66.22	66.22	1
0.66	66.22	66.88	
1.32	66.22	67.54	
	0.00 0.66	0.00 66.22 0.66 66.22	0.00 66.22 66.22 0.66 66.22 66.88

TOTAL TAXES DUE

\$66.22

Apply For Third Party Notification By: 11/30/2014

CHECK BOX [] AND RETURN ENTIRE BILL FOR RECEIPT

Bill No. 001209 2014 TOWN & COUNTY TAXES 042200 19.004-1-1.1 RECEIVER'S STUB Ashford Town of: 66.22 Bank Code Pay By: 01/31/2014 0.00 66.22 School: West Valley Central 02/28/2014 0.66 66.22 66.88 Property Address: Us Rte 219 (Off) TOTAL TAXES DUE 03/31/2014 66.22 67.54 1.32 \$66.22

Struder Enterprises Inc 111 Hillside Âve Orchard Park, NY 14127



* For Fiscal Year 01/01/2014 to 12/31/2014

* Warrant Date 12/11/2013

Bill No. Sequence No.

001210

Page No.

1047 1 of 2

MAKE CHECKS PAYABLE TO:

Patricia R Dashnaw, Tax Coll PO Box 306

West Valley, NY 14171

716-942-6016 ext 8

TO PAY IN PERSON

Ashford Community Center 9377 Route 240 West Valley Jan Tu/Th 8-5 W 5-7 Sat 9-11

Feb Tu 8-2 Th 12-5 Mar Tu 8-2 Th 12-5

Studd Douglas 59 Sunset Ln

Springville, NY 14141

SWIS S/B/L ADDRESS & LEGAL DESCRIPTION & CK DIGIT

29.002-1-16.23 042200

Address: 9094 Nys Rte 240

Town of: Ashford

School: West Valley Central

NYS Tax & Finance School District Code:

210 - 1 Family Res Roll Sect. 1 2.20

Parcel Acreage: Account No.

Bank Code

CNTY 19,991,024 **Estimated State Aid:**

46,500

62.00

75,000

TOWN 144,476

PROPERTY TAXPAYER'S BILL OF RIGHTS

The Total Assessed Value of this property is:

The Uniform Percentage of Value used to establish assessments in your municipality was:

The assessor estimates the Full Market Value of this property as of July 1, 2012 was:

If you feel your assessment is too high, you have the right to seek a reduction in the future. For further information, please talk to your assessor or go to www.cattco.org/real_property. Please note that the period for filing complaints on the above assessment has passed.

Value Tax Purpose Full Value Estimate Value Exemption Exemption Tax Purpose Full Value Estimate

PROPERTY TAXE <u>Taxing Purpose</u>	<u>SS</u>	Total Tax Levy	% Change From <u>Prior Year</u>	Taxable Assessed Value or Units	Rates per \$1000 or per Unit	Tax Amount
County Tax - 2014		1,022,579	5.0	46,500.00	13.406789	623.42
Medicaid		600,078	-2.0	46,500.00	7.867488	365.84
Town Tax - 2014		414,872	36.5	46,500.00	5.419489	252.01
School Relevy						1,969.87
West Valley Fire	TOTAL	167,093	0.0	46,500.00	2.094571	97.40
West Valley Light	TOTAL	9,239	0.0	46,500.00	.743235	34.56

If 65 or over, and this is your primary residence, you may be eligible for a Sr. Citizen exemption. You must apply by 3/1. For more information, call your assessor at 716/942-6016

Town Clerk/Tax Collector Office has been moved to the

Front of the building. Please use front door.

Taxes from one or more prior levies remain due and owing as of 12/10/12. For payment information contact the County Treasurers

PENALTY SCHEDULE Penalty/Interest

Amount

Total Due

Due By:

Apply For Third Party Notification By: 11/30/2014

CHECK BOX [] AND RETURN ENTIRE BILL FOR RECEIPT

Ashford Town of: School: West Valley Central

Property Address: 9094 Nys Rte 240

Studd Douglas 59 Sunset Ln

Springville, NY 14141

2014 TOWN & COUNTY TAXES RECEIVER'S STUB

Pay By:

Bill No. 001210 042200 29.002-1-16.23

Bank Code

TOTAL TAXES DUE \$3,343.10

** Prior Taxes Due **



* For Fiscal Year 01/01/2014 to 12/31/2014

* Warrant Date 12/11/2013

Bill No. Sequence No.

2.20

001210 1048

Page No. 2 of 2

MAKE CHECKS PAYABLE TO:

Patricia R Dashnaw, Tax Coll

PO Box 306

West Valley, NY 14171

716-942-6016 ext 8

TO PAY IN PERSON

Ashford Community Center 9377 Route 240 West Valley Jan Tu/Th 8-5 W 5-7 Sat 9-11

Feb Tu 8-2 Th 12-5 Mar Tu 8-2 Th 12-5

Studd Douglas 59 Sunset Ln

Springville, NY 14141

SWIS S/B/L ADDRESS & LEGAL DESCRIPTION & CK DIGIT

29.002-1-16.23 042200

Address: 9094 Nys Rte 240

Town of: Ashford

School: West Valley Central

NYS Tax & Finance School District Code:

46,500

62.00

75,000

210 - 1 Family Res Roll Sect. 1

Parcel Acreage: Account No.

Bank Code

Estimated State Aid:

CNTY 19,991,024

TOWN 144,476

PROPERTY TAXPAYER'S BILL OF RIGHTS

The Total Assessed Value of this property is:

The Uniform Percentage of Value used to establish assessments in your municipality was:

The assessor estimates the Full Market Value of this property as of July 1, 2012 was:

If you feel your assessment is too high, you have the right to seek a reduction in the future. For further information, please talk to your assessor or go to www.cattco.org/real_property. Please note that the period for filing complaints on the above assessment has passed.

Value Tax Purpose Full Value Estimate Value Exemption Exemption Tax Purpose Full Value Estimate

PROPERTY TAXES

% Change From Rates per \$1000 **Taxing Purpose Total Tax Levy Prior Year** or per Unit

PENALTY SCHEDULE Penalty/Interest **Total Due** Due By: 01/31/2014 0.00 3.343.10 3.343.10 02/28/2014 3,343.10 3,376.53 33.43 03/31/2014 66.86 3,343.10 3,409.96

TOTAL TAXES DUE

Taxable Assessed Value or Units

\$3,343.10

Tax Amount

Apply For Third Party Notification By: 11/30/2014

CHECK BOX [] AND RETURN ENTIRE BILL FOR RECEIPT

2014 TOWN & COUNTY TAXES RECEIVER'S STUB

Pay By: 01/31/2014 0.00

02/28/2014 33.43 03/31/2014 66.86

3.343.10 3,343.10 3,343.10 3,376.53 3,343.10 3,409.96

Bill No. 001210 042200 29.002-1-16.23

Bank Code

TOTAL TAXES DUE \$3,343.10

** Prior Taxes Due **

Studd Douglas 59 Sunset Ln Springville, NY 14141

Town of:

School:

Property Address:

Ashford

West Valley Central

9094 Nys Rte 240



* For Fiscal Year 01/01/2014 to 12/31/2014

* Warrant Date 12/11/2013

Bill No. Sequence No.

5.05

001211 1049

Page No.

1 of 1

MAKE CHECKS PAYABLE TO:

Patricia R Dashnaw, Tax Coll PO Box 306

West Valley, NY 14171

716-942-6016 ext 8

TO PAY IN PERSON

Ashford Community Center 9377 Route 240 West Valley Jan Tu/Th 8-5 W 5-7 Sat 9-11 Feb Tu 8-2 Th 12-5

Mar Tu 8-2 Th 12-5

Stuebchen Donald R Sacca Susan J 6070 Fox Valley Rd West Valley, NY 14171

SWIS S/B/L ADDRESS & LEGAL DESCRIPTION & CK DIGIT

20.003-1-21.2 042200

Address: 6070 Fox Valley Rd

Town of: Ashford

School: West Valley Central

NYS Tax & Finance School District Code:

210 - 1 Family Res Roll Sect. 1

Parcel Acreage: Account No.

Bank Code

CNTY 19,991,024 **Estimated State Aid:**

97,500

62.00

157.258

TOWN 144,476

PROPERTY TAXPAYER'S BILL OF RIGHTS The Total Assessed Value of this property is:

The Uniform Percentage of Value used to establish assessments in your municipality was: The assessor estimates the Full Market Value of this property as of July 1, 2012 was:

If you feel your assessment is too high, you have the right to seek a reduction in the future. For further information, please talk to your assessor or go to www.cattco.org/real_property. Please note that the period for filing complaints on the above assessment has passed.

Value Tax Purpose Full Value Estimate Value Exemption Exemption Tax Purpose Full Value Estimate

PROPERTY TAXE Taxing Purpose	<u>S</u>	Total Tax Levy	% Change From Prior Year	Taxable Assessed Value or Units	Rates per \$1000 or per Unit	Tax Amount
County Tax - 2014		1,022,579	5.0	97,500.00	13.406789	1,307.16
Medicaid		600,078	-2.0	97,500.00	7.867488	767.08
Town Tax - 2014		414,872	36.5	97,500.00	5.419489	528.40
West Valley Fire	TOTAL	167,093	0.0	97,500.00	2.094571	204.22
If 65 or over, and this is your primary residence, you may be						

eligible for a Sr. Citizen exemption. You must apply by 3/1. For more information, call your assessor at 716/942-6016 Town Clerk/Tax Collector Office has been moved to the Front of the building. Please use front door.

Property description(s): 39 05 06

PENALTY SCHEDULE	Penaity/Interest	Amount	<u> 1 otal Due</u>	$T \cap T$
Due By: 01/31/2014	0.00	2,806.86	2,806.86	TOT
02/28/2014	28.07	2,806.86	2,834.93	
03/31/2014	56.14	2,806.86	2,863.00	

TAL TAXES DUE

\$2,806.86

Apply For Third Party Notification By: 11/30/2014

2,806.86

2,834.93

2,863.00

CHECK BOX [] AND RETURN ENTIRE BILL FOR RECEIPT

2014 TOWN & COUNTY TAXES

RECEIVER'S STUB Pay By: 01/31/2014 0.00

2,806.86 02/28/2014 28.07 2,806.86 03/31/2014 2,806.86 56.14

Bill No. 001211 042200 20.003-1-21.2

Bank Code

TOTAL TAXES DUE

\$2,806.86

Stuebchen Donald R Sacca Susan J 6070 Fox Valley Rd West Valley, NY 14171

Town of:

School:

Property Address:

Ashford

West Valley Central

6070 Fox Valley Rd



* For Fiscal Year 01/01/2014 to 12/31/2014

* Warrant Date 12/11/2013

Bill No. Sequence No.

001212 1050

ice No.

Page No. 1 of 1

MAKE CHECKS PAYABLE TO:

Patricia R Dashnaw, Tax Coll PO Box 306

West Valley, NY 14171

716-942-6016 ext 8

TO PAY IN PERSON

Ashford Community Center 9377 Route 240 West Valley Jan Tu/Th 8-5 W 5-7 Sat 9-11 Feb Tu 8-2 Th 12-5 Mar Tu 8-2 Th 12-5

Stuebchen Thomas Stuebchen Donald 6070 Fox Valley Rd West Valley, NY 14171

SWIS S/B/L ADDRESS & LEGAL DESCRIPTION & CK DIGIT

042200 20.003-1-21.1

Address: 6066 Fox Valley Rd

Town of: Ashford

School: West Valley Central

NYS Tax & Finance School District Code:

71.900

62.00

115.968

270 - Mfg housing Roll Sect. 1

Parcel Acreage: 108.95

Account No. 0752

Bank Code

Estimated State Aid:

CNTY 19,991,024

TOWN 144,476

PROPERTY TAXPAYER'S BILL OF RIGHTS

The Total Assessed Value of this property is:

The Uniform Percentage of Value used to establish assessments in your municipality was:

The assessor estimates the Full Market Value of this property as of July 1, 2012 was:

If you feel your assessment is too high, you have the right to seek a reduction in the future. For further information, please talk to your assessor or go to www.cattco.org/real_property. Please note that the period for filing complaints

on the above assessment has passed.

<u>Exemption</u> <u>Value Tax Purpose</u> <u>Full Value Estimate</u> <u>Exemption</u> <u>Value Tax Purpose</u> <u>Full Value Estimate</u>

PROPERTY TAXES			% Change From	Taxable Assessed Value or Units	Rates per \$1000	
Taxing Purpose		Total Tax Levy	Prior Year		or per Unit	Tax Amount
County Tax - 2014		1,022,579	5.0	71,900.00	13.406789	963.95
Medicaid		600,078	-2.0	71,900.00	7.867488	565.67
Town Tax - 2014		414,872	36.5	71,900.00	5.419489	389.66
West Valley Fire	TOTAL	167,093	0.0	71,900.00	2.094571	150.60
If 65 or over, and this is your primary residence, you may be						
eligible for a Sr. Citizen	exemption.	You must apply by 3/1.				

If 65 or over, and this is your primary residence, you may eligible for a Sr. Citizen exemption. You must apply by 3. For more information, call your assessor at 716/942-6016 Town Clerk/Tax Collector Office has been moved to the Front of the building. Please use front door.

Property description(s): 39 05 06

PENALTY SCHEDULE	Penalty/Interest	<u>Amount</u>	Total Due
Due By: 01/31/2014	0.00	2,069.88	2,069.88
02/28/2014	20.70	2,069.88	2,090.58
03/31/2014	41.40	2,069.88	2,111.28

TOTAL TAXES DUE

\$2,069.88

Apply For Third Party Notification By: 11/30/2014

Taxes paid by _____CA CH

CHECK BOX [] AND RETURN ENTIRE BILL FOR RECEIPT

2014 TOWN & COUNTY TAXES RECEIVER'S STUB

RECEIVER'S STUB
Pay By: 01/31/2014 0.00

02/28/2014

03/31/2014

0.00 20.70 41.40

2,069.88 2,069.88 2,069.88 2,069.88 2,111.28

Bill No. 001212 042200 20.003-1-21.1

Bank Code

TOTAL TAXES DUE

\$2,069.88

Stuebchen Thomas Stuebchen Donald 6070 Fox Valley Rd West Valley, NY 14171

Town of:

School:

Property Address:

Ashford

West Valley Central

6066 Fox Valley Rd



* For Fiscal Year 01/01/2014 to 12/31/2014

* Warrant Date 12/11/2013

Bill No. Sequence No.

6.40

001213 1051

Page No.

1 of 1

MAKE CHECKS PAYABLE TO:

Patricia R Dashnaw, Tax Coll

West Valley, NY 14171

PO Box 306

TO PAY IN PERSON

Ashford Community Center 9377 Route 240 West Valley Jan Tu/Th 8-5 W 5-7 Sat 9-11

Feb Tu 8-2 Th 12-5

Mar Tu 8-2 Th 12-5 716-942-6016 ext 8

Subcarrier Communications Inc

139 White Oak Ln Old Bridge, NJ 08857 SWIS S/B/L ADDRESS & LEGAL DESCRIPTION & CK DIGIT

29.003-1-21.3 042200 Address: Hebdon Rd

Town of: Ashford

West Valley Central School:

NYS Tax & Finance School District Code:

28,000

62.00

45.161

312 - Vac w/imprv Roll Sect. 1

Parcel Acreage: Account No.

Bank Code

Estimated State Aid:

CNTY 19,991,024

TOWN 144,476

PROPERTY TAXPAYER'S BILL OF RIGHTS

The Total Assessed Value of this property is:

The Uniform Percentage of Value used to establish assessments in your municipality was:

The assessor estimates the Full Market Value of this property as of July 1, 2012 was:

If you feel your assessment is too high, you have the right to seek a reduction in the future. For further information, please talk to your assessor or go to www.cattco.org/real_property. Please note that the period for filing complaints

on the above assessment has passed.

Value Tax Purpose Full Value Estimate Value Exemption Exemption Tax Purpose Full Value Estimate

PROPERTY TAXE Taxing Purpose	<u>S</u>	Total Tax Levy	% Change From Prior Year	Taxable Assessed Value or Units	Rates per \$1000 or per Unit	Tax Amount
		4.000.550		20.000.00	10.10.5500	255.00
County Tax - 2014		1,022,579	5.0	28,000.00	13.406789	375.39
Medicaid		600,078	-2.0	28,000.00	7.867488	220.29
Town Tax - 2014		414,872	36.5	28,000.00	5.419489	151.75
West Valley Fire	TOTAL	167,093	0.0	28,000.00	2.094571	58.65
If 65 or over, and this is your primary residence, you may be						

eligible for a Sr. Citizen exemption. You must apply by 3/1. For more information, call your assessor at 716/942-6016 Town Clerk/Tax Collector Office has been moved to the Front of the building. Please use front door.

Property description(s): 36 05 06

PENALTY SCHEDULE	Penalty/Interest	Amount	Total Due	TO
Due By: 01/31/2014	0.00	806.08	806.08	TO
02/28/2014	8.06	806.08	814.14	
03/31/2014	16.12	806.08	822.20	

TAL TAXES DUE

\$806.08

Apply For Third Party Notification By: 11/30/2014

CHECK BOX [] AND RETURN ENTIRE BILL FOR RECEIPT

2014 TOWN & COUNTY TAXES RECEIVER'S STUB

Pay By: 01/31/2014 0.00

806.08 02/28/2014 8.06 806.08 03/31/2014 806.08 16.12

806.08 814.14

822.20

001213 042200 29.003-1-21.3

Bank Code

Bill No.

TOTAL TAXES DUE

\$806.08

Subcarrier Communications Inc 139 White Oak Ln Old Bridge, NJ 08857

Town of:

School:

Property Address:

Ashford

Hebdon Rd

West Valley Central



* For Fiscal Year 01/01/2014 to 12/31/2014

* Warrant Date 12/11/2013

Bill No. Sequence No.

001215

1052

Page No. 1 of 1

MAKE CHECKS PAYABLE TO:

Patricia R Dashnaw, Tax Coll PO Box 306

West Valley, NY 14171

716-942-6016 ext 8

TO PAY IN PERSON

Ashford Community Center 9377 Route 240 West Valley Jan Tu/Th 8-5 W 5-7 Sat 9-11 Feb Tu 8-2 Th 12-5

Mar Tu 8-2 Th 12-5

Sullivan Curtis B Sullivan Lori J 5200 Roszyk Hill Rd Machias, NY 14101

SWIS S/B/L ADDRESS & LEGAL DESCRIPTION & CK DIGIT

29.002-1-16.19 042200

Address: Roszyk Hill Rd

Town of: Ashford

School: West Valley Central

NYS Tax & Finance School District Code:

9,300

62.00

15,000

314 - Rural vac<10 Roll Sect. 1 7.35

Parcel Acreage: Account No. 1563

Bank Code

Estimated State Aid:

CNTY 19,991,024

TOWN 144,476

PROPERTY TAXPAYER'S BILL OF RIGHTS

The Total Assessed Value of this property is:

The Uniform Percentage of Value used to establish assessments in your municipality was: The assessor estimates the Full Market Value of this property as of July 1, 2012 was:

If you feel your assessment is too high, you have the right to seek a reduction in the future. For further information, please talk to your assessor or go to www.cattco.org/real_property. Please note that the period for filing complaints

on the above assessment has passed.

Value Tax Purpose Full Value Estimate Value Exemption Exemption Tax Purpose Full Value Estimate

PROPERTY TAXE	<u>S</u>		% Change From	Taxable Assessed Value or Units	Rates per \$1000	
Taxing Purpose		Total Tax Levy	Prior Year		<u>or per Unit</u>	Tax Amount
County Tax - 2014		1,022,579	5.0	9,300.00	13.406789	124.68
Medicaid		600,078	-2.0	9,300.00	7.867488	73.17
Town Tax - 2014		414,872	36.5	9,300.00	5.419489	50.40
West Valley Fire	TOTAL	167,093	0.0	9,300.00	2.094571	19.48
West Valley Light	TOTAL	9,239	0.0	9,300.00	.743235	6.91
If 65 or over and this	is vour prima	ry residence, you may be				

If 65 or over, and this is your primary residence, you may be eligible for a Sr. Citizen exemption. You must apply by 3/1. For more information, call your assessor at 716/942-6016 Town Clerk/Tax Collector Office has been moved to the Front of the building. Please use front door.

Property description(s): 13,5,6

PENALTY SCHEDULE	Penalty/Interest	Amount	Total Due	TOTAL TAVECDIE
Due By: 01/31/2014	0.00	274.64	274.64	TOTAL TAXES DUE
02/28/2014	2.75	274.64	277.39	
03/31/2014	5.49	274.64	280.13	

\$274.64

Apply For Third Party Notification By: 11/30/2014

CHECK BOX [] AND RETURN ENTIRE BILL FOR RECEIPT

Bill No. 001215 2014 TOWN & COUNTY TAXES 042200 29.002-1-16.19 RECEIVER'S STUB Ashford Town of: Pay By: 01/31/2014 **Bank Code** 0.00 274.64 274.64 School: West Valley Central 02/28/2014 2.75 274.64 277.39 Property Address: Roszyk Hill Rd TOTAL TAXES DUE 03/31/2014 5.49 274.64 280.13 \$274.64

Sullivan Curtis B Sullivan Lori J 5200 Roszyk Hill Rd Machias, NY 14101



* For Fiscal Year 01/01/2014 to 12/31/2014

* Warrant Date 12/11/2013

Bill No. Sequence No.

001216

1053

Page No. 1 of 1

MAKE CHECKS PAYABLE TO:

Patricia R Dashnaw, Tax Coll

PO Box 306 West Valley, NY 14171

716-942-6016 ext 8

TO PAY IN PERSON

Ashford Community Center 9377 Route 240 West Valley Jan Tu/Th 8-5 W 5-7 Sat 9-11

Feb Tu 8-2 Th 12-5 Mar Tu 8-2 Th 12-5

Summer Scott W 5652 Heinz Rd West Valley, NY 14171 SWIS S/B/L ADDRESS & LEGAL DESCRIPTION & CK DIGIT

20.001-1-3.1 042200 Address: 5652 Heinz Rd Town of: Ashford

West Valley Central School:

NYS Tax & Finance School District Code:

72,000

62.00

116,129

270 - Mfg housing Roll Sect. 1 4.85

Parcel Acreage: Account No.

Bank Code

Estimated State Aid:

CNTY 19,991,024

TOWN 144,476

PROPERTY TAXPAYER'S BILL OF RIGHTS

The Total Assessed Value of this property is:

The Uniform Percentage of Value used to establish assessments in your municipality was: The assessor estimates the Full Market Value of this property as of July 1, 2012 was:

If you feel your assessment is too high, you have the right to seek a reduction in the future. For further information, please talk to your assessor or go to www.cattco.org/real_property. Please note that the period for filing complaints

on the above assessment has passed.

Value Tax Purpose Full Value Estimate Value Exemption Exemption Tax Purpose Full Value Estimate

PROPERTY TAXES <u>Taxing Purpose</u>	Total Tax Levy	% Change From <u>Prior Year</u>	Taxable Assessed Value or Units	Rates per \$1000 or per Unit	Tax Amount
County Tax - 2014	1,022,579	5.0	72,000.00	13.406789	965.29
Medicaid	600,078	-2.0	72,000.00	7.867488	566.46
Town Tax - 2014	414,872	36.5	72,000.00	5.419489	390.20
School Relevy					2,263.22
West Valley Fire TOTAL	167,093	0.0	72,000.00	2.094571	150.81
If 65 or over, and this is your pr	imary residence, you may be				

eligible for a Sr. Citizen exemption. You must apply by 3/1. For more information, call your assessor at 716/942-6016 Town Clerk/Tax Collector Office has been moved to the

Front of the building. Please use front door.

Taxes from one or more prior levies remain due and owing as of 12/10/12. For payment information contact the County Treasurers Office at 716/701-3296 or 716/938-2290.

Property description(s): 50 06 06

03/31/2014

PENALTY SCHEDULE	Penalty/Interest	Amount	Total Due
Due By: 01/31/2014	0.00	4,335.98	4,335.98
02/28/2014	43.36	4,335.98	4,379.34

86.72

TOTAL TAXES DUE

\$4,335.98

001216

Apply For Third Party Notification By: 11/30/2014

CHECK BOX [] AND RETURN ENTIRE BILL FOR RECEIPT

4,335.98

2014 TOWN & COUNTY TAXES RECEIVER'S STUB

4,422.70

Pay By: 01/31/2014 0.00 4,335,98 4,335,98 02/28/2014 43.36 4,335.98 4,379.34 03/31/2014 86.72 4,335.98 4,422.70

TOTAL TAXES DUE \$4,335.98 ** Prior Taxes Due **

042200 20.001-1-3.1

Bill No.

Bank Code

Summer Scott W 5652 Heinz Rd West Valley, NY 14171

Town of:

School:

Property Address:

Ashford

West Valley Central

5652 Heinz Rd



* For Fiscal Year 01/01/2014 to 12/31/2014

* Warrant Date 12/11/2013

Bill No. Sequence No.

001218 1054

Page No. 1 of 1

MAKE CHECKS PAYABLE TO:

Patricia R Dashnaw, Tax Coll PO Box 306

West Valley, NY 14171 716-942-6016 ext 8

TO PAY IN PERSON

Ashford Community Center 9377 Route 240 West Valley Jan Tu/Th 8-5 W 5-7 Sat 9-11 Feb Tu 8-2 Th 12-5 Mar Tu 8-2 Th 12-5

Suplicki Kenneth P 625 Witmer Rd

N Tonawanda, NY 14120

SWIS S/B/L ADDRESS & LEGAL DESCRIPTION & CK DIGIT

20.002-2-2.1 042200 Address: 10410 Fritz Rd Town of: Ashford

West Valley Central School:

NYS Tax & Finance School District Code:

260 - Seasonal res Roll Sect. 1 Parcel Acreage: 10.56

Account No.

Bank Code

Estimated State Aid:

CNTY 19,991,024

TOWN 144,476

PROPERTY TAXPAYER'S BILL OF RIGHTS The Total Assessed Value of this property is:

31.800 The Uniform Percentage of Value used to establish assessments in your municipality was: 62.00 The assessor estimates the Full Market Value of this property as of July 1, 2012 was: 51.290

If you feel your assessment is too high, you have the right to seek a reduction in the future. For further information, please talk to your assessor or go to www.cattco.org/real_property. Please note that the period for filing complaints on the above assessment has passed.

on the above ass	sessment na	is passeu.					
Exemption	Value	Tax Purpose	Full Value Estimate	Exemption	Value	Tax Purpose	Full Value Estimate

PROPERTY TAXES Taxing Purpose	Total Tax Levy	% Change From <u>Prior Year</u>	Taxable Assessed Value or Units	Rates per \$1000 or per Unit	Tax Amount
County Tax - 2014	1,022,579	5.0	31,800.00	13.406789	426.34
Medicaid	600,078	-2.0	31,800.00	7.867488	250.19
Town Tax - 2014	414,872	36.5	31,800.00	5.419489	172.34
West Valley Fire TOTAL	167,093	0.0	31,800.00	2.094571	66.61
If 65 or over, and this is your p	rimary residence, you may be				
eligible for a Sr. Citizen exemp	otion. You must apply by 3/1.				
For more information, call you	r assessor at 716/942-6016				
Town Clerk/Tax Collector Off	ice has been moved to the				

Property description(s): 36 06 06

Front of the building. Please use front door.

PENALTY SCHEDULE	Penaity/Interest	<u>Amount</u>	Total Due
Due By: 01/31/2014	0.00	915.48	915.48
02/28/2014	9.15	915.48	924.63
03/31/2014	18.31	915.48	933.79

TOTAL TAXES DUE

\$915.48

Apply For Third Party Notification By: 11/30/2014

CHECK BOX [] AND RETURN ENTIRE BILL FOR RECEIPT

Bill No. 001218 2014 TOWN & COUNTY TAXES 042200 20.002-2-2.1 RECEIVER'S STUB Ashford Town of: 915.48 Bank Code Pay By: 01/31/2014 0.00 915.48 School: West Valley Central 02/28/2014 9.15 915.48 924.63 Property Address: 10410 Fritz Rd TOTAL TAXES DUE 03/31/2014 18.31 915.48 933.79 \$915.48

Suplicki Kenneth P 625 Witmer Rd N Tonawanda, NY 14120



* For Fiscal Year 01/01/2014 to 12/31/2014

* Warrant Date 12/11/2013

Bill No. Sequence No.

001219

Page No.

1055 1 of 1

MAKE CHECKS PAYABLE TO:

Patricia R Dashnaw, Tax Coll

PO Box 306 West Valley, NY 14171

716-942-6016 ext 8

TO PAY IN PERSON

Ashford Community Center 9377 Route 240 West Valley Jan Tu/Th 8-5 W 5-7 Sat 9-11

Feb Tu 8-2 Th 12-5 Mar Tu 8-2 Th 12-5

Sutton Jovce J 10209 Rte 240

West Valley, NY 14171

SWIS S/B/L ADDRESS & LEGAL DESCRIPTION & CK DIGIT

20.001-1-16 042200

Address: 10209 Nys Rte 240

Town of: Ashford

School: West Valley Central

NYS Tax & Finance School District Code:

87,400

62.00

140.968

210 - 1 Family Res Roll Sect. 1

6.20

Parcel Acreage:

Account No.

Bank Code

Estimated State Aid:

CNTY 19,991,024

TOWN 144,476

PROPERTY TAXPAYER'S BILL OF RIGHTS

The Total Assessed Value of this property is:

The Uniform Percentage of Value used to establish assessments in your municipality was:

The assessor estimates the Full Market Value of this property as of July 1, 2012 was:

If you feel your assessment is too high, you have the right to seek a reduction in the future. For further information, please talk to your assessor or go to www.cattco.org/real_property. Please note that the period for filing complaints

on the above assessment has passed.

Value Tax Purpose Full Value Estimate Value Exemption Exemption Tax Purpose Full Value Estimate

PROPERTY TAXES Taxing Purpose	<u>Fotal Tax Levy</u>	% Change From <u>Prior Year</u>	Taxable Assessed Value or Units	Rates per \$1000 or per Unit	Tax Amount
County Tax - 2014	1,022,579	5.0	87,400.00	13.406789	1,171.75
Medicaid	600,078	-2.0	87,400.00	7.867488	687.62
Town Tax - 2014	414,872	36.5	87,400.00	5.419489	473.66
School Relevy					2,915.61
West Valley Fire TOTAL	167,093	0.0	87,400.00	2.094571	183.07
If 65 or over, and this is your primary re	sidence, you may be				
eligible for a Sr. Citizen exemption. Yo	u must apply by 3/1.				
For more information, call your assessor	at 716/942-6016				
Town Clerk/Tax Collector Office has be	en moved to the				

Property description(s): 49 06 06 97 B0R

Ashford

West Valley Central

10209 Nys Rte 240

Front of the building. Please use front door.

Penaity/Interest	Amount	<u> 1 otal Due</u>
0.00	5,431.71	5,431.71
54.32	5,431.71	5,486.03
108.63	5,431.71	5,540.34
	0.00 54.32	0.00 5,431.71 54.32 5,431.71

TOTAL TAXES DUE

\$5,431.71

001219

\$5,431.71

20.001-1-16

TOTAL TAXES DUE

Bill No.

042200

Bank Code

Apply For Third Party Notification By: 11/30/2014

CHECK BOX [] AND RETURN ENTIRE BILL FOR RECEIPT

2014 TOWN & COUNTY TAXES RECEIVER'S STUB

Pay By: 01/31/2014 0.00 5.431.71 5,431.71 02/28/2014 54.32 5,431.71 5,486.03 03/31/2014 108.63 5,540.34 5.431.71

Sutton Joyce J 10209 Rte 240 West Valley, NY 14171

Town of:

School:

Property Address:

* For Fiscal Year 01/01/2014 to 12/31/2014

MAKE CHECKS PAYABLE TO:

* Warrant Date 12/11/2013

Bill No. Sequence No.

001220 1056

Page No.

1 of 1

TO PAY IN PERSON

Mar Tu 8-2 Th 12-5

Patricia R Dashnaw, Tax Coll

PO Box 306 West Valley, NY 14171

716-942-6016 ext 8

Ashford Community Center 9377 Route 240 West Valley Jan Tu/Th 8-5 W 5-7 Sat 9-11 Feb Tu 8-2 Th 12-5

Swierczynski David Jr

Swierczynski Swierczynski Timo

29 Pleasant View Ln West Seneca, NY 14224 SWIS S/B/L ADDRESS & LEGAL DESCRIPTION & CK DIGIT

11.002-2-29.3 042200

Address: Beech Tree Rd

Town of: Ashford

West Valley Central School: NYS Tax & Finance School District Code:

81.500

62.00

131.452

260 - Seasonal res Roll Sect. 1

107.10

Account No. 1220

Bank Code

Parcel Acreage:

Estimated State Aid:

CNTY 19,991,024

TOWN 144,476

PROPERTY TAXPAYER'S BILL OF RIGHTS

The Total Assessed Value of this property is:

The Uniform Percentage of Value used to establish assessments in your municipality was: The assessor estimates the Full Market Value of this property as of July 1, 2012 was:

If you feel your assessment is too high, you have the right to seek a reduction in the future. For further information, please talk to your assessor or go to www.cattco.org/real_property. Please note that the period for filing complaints

on the above assessment has passed.

Town Clerk/Tax Collector Office has been moved to the

Front of the building. Please use front door.

Value Tax Purpose Full Value Estimate Value Exemption Exemption Tax Purpose Full Value Estimate

PROPERTY TAXES		% Change From	Taxable Assessed Value or Units	Rates per \$1000	
Taxing Purpose	Total Tax Levy	Prior Year		<u>or per Unit</u>	Tax Amount
County Tax - 2014	1,022,579	5.0	81,500.00	13.406789	1,092.65
Medicaid	600,078	-2.0	81,500.00	7.867488	641.20
Town Tax - 2014	414,872	36.5	81,500.00	5.419489	441.69
West Valley Fire TOTA	AL 167,093	0.0	81,500.00	2.094571	170.71
If 65 or over, and this is your primary residence, you may be					
eligible for a Sr. Citizen exen	nption. You must apply by 3/1.				
For more information, call yo	our assessor at 716/942-6016				

Property description(s): 46 06 06

Penaity/Interest	<u>Amount</u>	<u> 1 otai Due</u>
0.00	2,346.25	2,346.25
23.46	2,346.25	2,369.71
46.93	2,346.25	2,393.18
	0.00 23.46	0.00 2,346.25 23.46 2,346.25

TOTAL TAXES DUE

\$2,346.25

Apply For Third Party Notification By: 11/30/2014

CHECK BOX [] AND RETURN ENTIRE BILL FOR RECEIPT

2014 TOWN & COUNTY TAXES RECEIVER'S STUB

Pay By: 01/31/2014 0.00 2,346,25 02/28/2014 23.46 2,346.25

2,346.25 2,369.71 03/31/2014 46.93 2,346.25 2,393.18

042200 11.002-2-29.3 **Bank Code**

Bill No.

TOTAL TAXES DUE

\$2,346.25

001220

Swierczynski David Jr Swierczynski Swierczynski Timo 29 Pleasant View Ln West Seneca, NY 14224

Town of:

School:

Property Address:

Ashford

West Valley Central

Beech Tree Rd



* For Fiscal Year 01/01/2014 to 12/31/2014

* Warrant Date 12/11/2013

Bill No. Sequence No.

001222

Page No.

1057 1 of 1

MAKE CHECKS PAYABLE TO:

Patricia R Dashnaw, Tax Coll PO Box 306

West Valley, NY 14171

716-942-6016 ext 8

TO PAY IN PERSON

Ashford Community Center 9377 Route 240 West Valley Jan Tu/Th 8-5 W 5-7 Sat 9-11

Feb Tu 8-2 Th 12-5 Mar Tu 8-2 Th 12-5

Szramka Edward J Szramka Catherine 10207 Dutch Hill Rd West Valley, NY 14171 SWIS S/B/L ADDRESS & LEGAL DESCRIPTION & CK DIGIT

19.002-1-21.1 042200

Address: 10207 Dutch Hill Rd

Town of: Ashford

Griffith Institute School:

NYS Tax & Finance School District Code:

107,000

172.581

62.00

240 - Rural res Roll Sect. 1 Parcel Acreage:

44.45

Account No. 0705

Bank Code

Estimated State Aid:

CNTY 19,991,024

TOWN 144,476

PROPERTY TAXPAYER'S BILL OF RIGHTS

The Total Assessed Value of this property is:

The Uniform Percentage of Value used to establish assessments in your municipality was:

The assessor estimates the Full Market Value of this property as of July 1, 2012 was:

If you feel your assessment is too high, you have the right to seek a reduction in the future. For further information, please talk to your assessor or go to www.cattco.org/real_property. Please note that the period for filing complaints

on the above assessment has passed.

Value Tax Purpose Full Value Estimate Value Exemption Exemption Tax Purpose Full Value Estimate

PROPERTY TAXES <u>Taxing Purpose</u>	Total Tax Levy	% Change From <u>Prior Year</u>	Taxable Assessed Value or Units	Rates per \$1000 or per Unit	Tax Amount
County Tax - 2014	1,022,579	5.0	107,000.00	13.406789	1,434.53
Medicaid	600,078	-2.0	107,000.00	7.867488	841.82
Town Tax - 2014	414,872	36.5	107,000.00	5.419489	579.89
West Valley Fire TOTAL	167,093	0.0	107,000.00	2.094571	224.12
If 65 or over, and this is your prin	nary residence, you may be				

eligible for a Sr. Citizen exemption. You must apply by 3/1. For more information, call your assessor at 716/942-6016 Town Clerk/Tax Collector Office has been moved to the Front of the building. Please use front door.

Property description(s): 72 06 06

Penalty/Interest	Amount	<u> 1 otai Due</u>
0.00	3,080.36	3,080.36
30.80	3,080.36	3,111.16
61.61	3,080.36	3,141.97
	0.00 30.80	0.00 3,080.36 30.80 3,080.36

TOTAL TAXES DUE

\$3,080.36

Apply For Third Party Notification By: 11/30/2014

CHECK BOX [] AND RETURN ENTIRE BILL FOR RECEIPT

2014 TOWN & COUNTY TAXES

RECEIVER'S STUB

Pay By: 01/31/2014

02/28/2014

03/31/2014

0.00 3.080.36 30.80 3,080.36 3,080.36 61.61

3,080.36 3,111.16 3,141.97

Bill No. 001222 042200 19.002-1-21.1

Bank Code

TOTAL TAXES DUE

\$3,080.36

Szramka Edward J Szramka Catherine 10207 Dutch Hill Rd West Valley, NY 14171

Town of:

School:

Property Address:

Ashford

Griffith Institute

10207 Dutch Hill Rd



* For Fiscal Year 01/01/2014 to 12/31/2014

* Warrant Date 12/11/2013

Bill No. Sequence No.

1.40

001223

1058

Page No. 1 of 1

MAKE CHECKS PAYABLE TO:

Patricia R Dashnaw, Tax Coll PO Box 306

West Valley, NY 14171

716-942-6016 ext 8

TO PAY IN PERSON

Ashford Community Center 9377 Route 240 West Valley Jan Tu/Th 8-5 W 5-7 Sat 9-11

Feb Tu 8-2 Th 12-5 Mar Tu 8-2 Th 12-5

Szymanski Paul T Szymanski Donna M 150 Sunnyside Dr West Seneca, NY 14224 SWIS S/B/L ADDRESS & LEGAL DESCRIPTION & CK DIGIT

11.001-1-4 042200 Address: Bond Rd Town of: Ashford

Griffith Institute School:

NYS Tax & Finance School District Code:

314 - Rural vac<10 Roll Sect. 1

Parcel Acreage: Account No.

Bank Code

CNTY 19,991,024 **Estimated State Aid:**

2,900

62.00

4,677

TOWN 144,476

PROPERTY TAXPAYER'S BILL OF RIGHTS

The Total Assessed Value of this property is:

The Uniform Percentage of Value used to establish assessments in your municipality was:

The assessor estimates the Full Market Value of this property as of July 1, 2012 was:

If you feel your assessment is too high, you have the right to seek a reduction in the future. For further information, please talk to your assessor or go to www.cattco.org/real_property. Please note that the period for filing complaints on the above assessment has passed.

Town Clerk/Tax Collector Office has been moved to the

Front of the building. Please use front door.

Value Tax Purpose Full Value Estimate Value Exemption Exemption Tax Purpose Full Value Estimate

PROPERTY TAXES Taxing Purpose	Total Tax Levy	% Change From Prior Year	Taxable Assessed Value or Units	Rates per \$1000 or per Unit	Tax Amount	
Turing Turpose	Total Tax Bery	THOI TCUI		or per cine	Tux minount	
County Tax - 2014	1,022,579	5.0	2,900.00	13.406789	38.88	
Medicaid	600,078	-2.0	2,900.00	7.867488	22.82	
Town Tax - 2014	414,872	36.5	2,900.00	5.419489	15.72	
West Valley Fire TOTAL	167,093	0.0	2,900.00	2.094571	6.07	
If 65 or over, and this is your primary residence, you may be						
eligible for a Sr. Citizen exemption. You must apply by 3/1.						
For more information, call your assessor at 716/942-6016						

Property description(s): 65 06 06

Penaity/Interest	Amount	<u> 1 otai Due</u>
0.00	83.49	83.49
0.83	83.49	84.32
1.67	83.49	85.16
	0.00 0.83	0.00 83.49 0.83 83.49

TOTAL TAXES DUE

\$83.49

Apply For Third Party Notification By: 11/30/2014

CHECK BOX [] AND RETURN ENTIRE BILL FOR RECEIPT

Bill No. 2014 TOWN & COUNTY TAXES 001223 042200 RECEIVER'S STUB 11.001-1-4 Ashford Town of: Pay By: 01/31/2014 **Bank Code** 0.00 83.49 83.49 Griffith Institute School: 02/28/2014 0.83 83.49 84.32 Property Address: Bond Rd TOTAL TAXES DUE 1.67 03/31/2014 83.49 85.16 \$83.49

Szymanski Paul T Szymanski Donna M 150 Sunnyside Dr West Seneca, NY 14224



* For Fiscal Year 01/01/2014 to 12/31/2014

* Warrant Date 12/11/2013

Bill No. Sequence No.

001225

Page No.

1059 1 of 1

MAKE CHECKS PAYABLE TO: TO PAY IN PERSON

Patricia R Dashnaw, Tax Coll

PO Box 306 West Valley, NY 14171

716-942-6016 ext 8

Ashford Community Center 9377 Route 240 West Valley Jan Tu/Th 8-5 W 5-7 Sat 9-11 Feb Tu 8-2 Th 12-5

Mar Tu 8-2 Th 12-5

Tarbell Sherry 5174 Felton Hill Rd West Valley, NY 14171 SWIS S/B/L ADDRESS & LEGAL DESCRIPTION & CK DIGIT

20.004-1-29 042200 Address: Felton Hill Rd Town of: Ashford

West Valley Central School:

NYS Tax & Finance School District Code:

6,300

62.00

10,161

314 - Rural vac<10 Roll Sect. 1 Parcel Acreage: 2.16

Account No.

Bank Code

Estimated State Aid:

CNTY 19,991,024

TOWN 144,476

PROPERTY TAXPAYER'S BILL OF RIGHTS

The Total Assessed Value of this property is:

The Uniform Percentage of Value used to establish assessments in your municipality was: The assessor estimates the Full Market Value of this property as of July 1, 2012 was:

If you feel your assessment is too high, you have the right to seek a reduction in the future. For further information, please talk to your assessor or go to www.cattco.org/real_property. Please note that the period for filing complaints

on the above assessment has passed.

Town Clerk/Tax Collector Office has been moved to the

Front of the building. Please use front door.

Value Tax Purpose Full Value Estimate Value Exemption Exemption Tax Purpose Full Value Estimate

PROPERTY TAXES Taxing Purpose	Total Tax Levy	% Change From <u>Prior Year</u>	Taxable Assessed Value or Units	Rates per \$1000 or per Unit	Tax Amount		
County Tax - 2014	1,022,579	5.0	6,300.00	13.406789	84.46		
Medicaid	600,078	-2.0	6,300.00	7.867488	49.57		
Town Tax - 2014	414,872	36.5	6,300.00	5.419489	34.14		
West Valley Fire TOTAL	167,093	0.0	6,300.00	2.094571	13.20		
If 65 or over, and this is your primary residence, you may be							
eligible for a Sr. Citizen exemption. You must apply by 3/1.							
For more information, call your assessor at 716/942-6016							

Property description(s): 07 05 06 SUB LOT 3 HIGH PINES DR

Penaity/Interest	Amount	<u> 1 otai Due</u>
0.00	181.37	181.37
1.81	181.37	183.18
3.63	181.37	185.00
	0.00 1.81	0.00 181.37 1.81 181.37

TOTAL TAXES DUE

\$181.37

Apply For Third Party Notification By: 11/30/2014

CHECK BOX [] AND RETURN ENTIRE BILL FOR RECEIPT

Bill No. 2014 TOWN & COUNTY TAXES 001225 042200 RECEIVER'S STUB 20.004-1-29 Ashford Town of: Pay By: 01/31/2014 **Bank Code** 0.00 181.37 181.37 School: West Valley Central 02/28/2014 1.81 181.37 183.18 Property Address: Felton Hill Rd TOTAL TAXES DUE 181.37 03/31/2014 185.00 3.63 \$181.37

Tarbell Sherry 5174 Felton Hill Rd West Valley, NY 14171



* For Fiscal Year 01/01/2014 to 12/31/2014

* Warrant Date 12/11/2013

Bill No. Sequence No.

0.96

001227

Page No.

1060 1 of 1

MAKE CHECKS PAYABLE TO:

Patricia R Dashnaw, Tax Coll PO Box 306

West Valley, NY 14171 716-942-6016 ext 8

TO PAY IN PERSON

Ashford Community Center 9377 Route 240 West Valley Jan Tu/Th 8-5 W 5-7 Sat 9-11 Feb Tu 8-2 Th 12-5

Mar Tu 8-2 Th 12-5

Thaler Scott 5376 Felton Hill Rd West Valley, NY 14171

SWIS S/B/L ADDRESS & LEGAL DESCRIPTION & CK DIGIT

29.007-1-24.1 042200

Address: 5376 Felton Hill Rd

Town of: Ashford

West Valley Central School:

NYS Tax & Finance School District Code:

210 - 1 Family Res Roll Sect. 1

Parcel Acreage:

Account No.

Bank Code

CNTY 19,991,024 **Estimated State Aid:**

61,200

62.00

98,710

TOWN 144,476

PROPERTY TAXPAYER'S BILL OF RIGHTS

The Total Assessed Value of this property is:

The Uniform Percentage of Value used to establish assessments in your municipality was: The assessor estimates the Full Market Value of this property as of July 1, 2012 was:

If you feel your assessment is too high, you have the right to seek a reduction in the future. For further information, please talk to your assessor or go to www.cattco.org/real_property. Please note that the period for filing complaints

on the above assessment has passed.

Town Clerk/Tax Collector Office has been moved to the

Exemption	<u>Value</u>	Tax Purpose	Full Value Estimate	Exemption	Value	Tax Purpose	Full Value Estimate
------------------	--------------	-------------	---------------------	------------------	-------	-------------	---------------------

PROPERTY TAXES Taxing Purpose	<u>s</u>	Total Tax Levy	% Change From <u>Prior Year</u>	Taxable Assessed Value or Units	Rates per \$1000 or per Unit	Tax Amount
County Tax - 2014		1,022,579	5.0	61,200.00	13.406789	820.50
Medicaid		600,078	-2.0	61,200.00	7.867488	481.49
Town Tax - 2014		414,872	36.5	61,200.00	5.419489	331.67
School Relevy						1,805.70
West Valley Fire	TOTAL	167,093	0.0	61,200.00	2.094571	128.19
West Valley Light	TOTAL	9,239	0.0	61,200.00	.743235	45.49
If 65 or over, and this is your primary residence, you may be						
eligible for a Sr. Citizen exemption. You must apply by 3/1.						
For more information, call your assessor at 716/942-6016						

Property description(s): 15 05 06

Front of the building. Please use front door.

PENALTY SCHEDULE	Penalty/Interest	Amount	Total Due	TOTAL TAXES DIE
Due By: 01/31/2014	0.00	3,613.04	3,613.04	TOTAL TAXES DUE
02/28/2014	36.13	3,613.04	3,649.17	
03/31/2014	72.26	3,613.04	3,685.30	

\$3,613.04

Apply For Third Party Notification By: 11/30/2014

CHECK BOX [] AND RETURN ENTIRE BILL FOR RECEIPT

Bill No. 001227 2014 TOWN & COUNTY TAXES 042200 29.007-1-24.1 RECEIVER'S STUB Ashford Town of: Pay By: 01/31/2014 **Bank Code** 0.00 3.613.04 3,613.04 School: West Valley Central 02/28/2014 36.13 3,613.04 3,649.17 Property Address: 5376 Felton Hill Rd TOTAL TAXES DUE 03/31/2014 72.26 3,613.04 3,685.30 \$3,613.04

Thaler Scott 5376 Felton Hill Rd West Valley, NY 14171



* For Fiscal Year 01/01/2014 to 12/31/2014

* Warrant Date 12/11/2013

Bill No. Sequence No.

001228 1061 1 of 1

Page No.

MAKE CHECKS PAYABLE TO:

Patricia R Dashnaw, Tax Coll PO Box 306

West Valley, NY 14171

716-942-6016 ext 8

TO PAY IN PERSON

Ashford Community Center 9377 Route 240 West Valley Jan Tu/Th 8-5 W 5-7 Sat 9-11 Feb Tu 8-2 Th 12-5

Mar Tu 8-2 Th 12-5

Tharnish Jack M Tharnish Carol J 9293 Rte 219 West Valley, NY 14171

SWIS S/B/L ADDRESS & LEGAL DESCRIPTION & CK DIGIT

28.007-1-23 042200 Address: 9293 Us Rte 219

Town of: Ashford

West Valley Central School:

NYS Tax & Finance School District Code:

42,700

62.00

68.871

210 - 1 Family Res Roll Sect. 1 **Parcel Dimensions:** 71.00 X 140.00

Account No.

Estimated State Aid:

Bank Code

CNTY 19,991,024

TOWN 144,476

PROPERTY TAXPAYER'S BILL OF RIGHTS

The Total Assessed Value of this property is:

The Uniform Percentage of Value used to establish assessments in your municipality was:

The assessor estimates the Full Market Value of this property as of July 1, 2012 was:

If you feel your assessment is too high, you have the right to seek a reduction in the future. For further information, please talk to your assessor or go to www.cattco.org/real_property. Please note that the period for filing complaints on the above assessment has passed.

Value Tax Purpose Full Value Estimate Value Exemption Exemption Tax Purpose Full Value Estimate

PROPERTY TAXE	E <u>S</u>		% Change From	Taxable Assessed Value or Units	Rates per \$1000	
Taxing Purpose		Total Tax Levy	Prior Year		or per Unit	Tax Amount
County Tax - 2014		1,022,579	5.0	42,700.00	13.406789	572.47
Medicaid		600,078	-2.0	42,700.00	7.867488	335.94
Town Tax - 2014		414,872	36.5	42,700.00	5.419489	231.41
West Valley Fire	TOTAL	167,093	0.0	42,700.00	2.094571	89.44
Ashford Light	TOTAL	2,311	0.0	42,700.00	.560332	23.93
If 65 or over, and thi	is is your prima	ry residence, you may be				

eligible for a Sr. Citizen exemption. You must apply by 3/1. For more information, call your assessor at 716/942-6016 Town Clerk/Tax Collector Office has been moved to the Front of the building. Please use front door.

Property description(s): 62 05 06

PENALTY SCHEDULE	Penalty/Interest	<u>Amount</u>	Total Due	T
Due By: 01/31/2014	0.00	1,253.19	1,253.19	TO
02/28/2014	12.53	1,253.19	1,265.72	
03/31/2014	25.06	1,253.19	1,278.25	

OTAL TAXES DUE

\$1,253.19

Apply For Third Party Notification By: 11/30/2014

West Valley Central

9293 Us Rte 219

CHECK BOX [] AND RETURN ENTIRE BILL FOR RECEIPT

2014 TOWN & COUNTY TAXES RECEIVER'S STUB Ashford Town of:

Pay By: 01/31/2014 0.00 1.253.19 1.253.19 02/28/2014 12.53 1,253.19 03/31/2014 25.06 1,253.19

1,265.72 1,278.25 Bill No. 001228 042200 28.007-1-23

Bank Code

TOTAL TAXES DUE

\$1,253.19

Tharnish Jack M Tharnish Carol J 9293 Rte 219 West Valley, NY 14171

School:

Property Address:



* For Fiscal Year 01/01/2014 to 12/31/2014

* Warrant Date 12/11/2013

Bill No. Sequence No.

3.86

001229

Page No.

1062 1 of 1

MAKE CHECKS PAYABLE TO:

Patricia R Dashnaw, Tax Coll PO Box 306

West Valley, NY 14171

716-942-6016 ext 8

TO PAY IN PERSON

Ashford Community Center 9377 Route 240 West Valley Jan Tu/Th 8-5 W 5-7 Sat 9-11

Feb Tu 8-2 Th 12-5

Mar Tu 8-2 Th 12-5

Thiel David A 8978 Gentner Rd Machias, NY 14101 SWIS S/B/L ADDRESS & LEGAL DESCRIPTION & CK DIGIT

20.004-1-37.2 042200 Address: Felton Hill Rd

Town of: Ashford

West Valley Central School:

NYS Tax & Finance School District Code:

314 - Rural vac<10 Roll Sect. 1

Parcel Acreage:

Account No.

Bank Code

CNTY 19,991,024 **Estimated State Aid:**

2,800

62.00

4.516

TOWN 144,476

PROPERTY TAXPAYER'S BILL OF RIGHTS

The Total Assessed Value of this property is:

The Uniform Percentage of Value used to establish assessments in your municipality was:

The assessor estimates the Full Market Value of this property as of July 1, 2012 was:

If you feel your assessment is too high, you have the right to seek a reduction in the future. For further information, please talk to your assessor or go to www.cattco.org/real_property. Please note that the period for filing complaints on the above assessment has passed.

Value Tax Purpose Full Value Estimate Value Exemption Exemption Tax Purpose Full Value Estimate

PROPERTY TAXES Taxing Purpose	Total Tax Levy	% Change From <u>Prior Year</u>	Taxable Assessed Value or Units	Rates per \$1000 or per Unit	Tax Amount
County Tax - 2014	1,022,579	5.0	2,800.00	13.406789	37.54
Medicaid	600,078	-2.0	2,800.00	7.867488	22.03
Town Tax - 2014	414,872	36.5	2,800.00	5.419489	15.17
West Valley Fire TOTAL	167,093	0.0	2,800.00	2.094571	5.86
If 65 or over, and this is your primary residence, you may be					
eligible for a Sr. Citizen exempt	ion. You must apply by 3/1.				
For more information, call your	assessor at 716/942-6016				

Property description(s): 15 05 06 FF 216.80

Town Clerk/Tax Collector Office has been moved to the

Front of the building. Please use front door.

PENALTY SCHEDULE	Penalty/Interest	Amount	Total Due	
Due By: 01/31/2014	0.00	80.60	80.60	
02/28/2014	0.81	80.60	81.41	
03/31/2014	1.61	80.60	82.21	

TOTAL TAXES DUE

\$80.60

Apply For Third Party Notification By: 11/30/2014

West Valley Central

Felton Hill Rd

CHECK BOX [] AND RETURN ENTIRE BILL FOR RECEIPT

2014 TOWN & COUNTY TAXES RECEIVER'S STUB Ashford Town of:

Pay By: 01/31/2014 0.00

80.60 02/28/2014 0.81 80.60 03/31/2014 80.60 1.61

81.41 82.21

Bill No. 001229 042200 20.004-1-37.2

80.60 Bank Code

TOTAL TAXES DUE

\$80.60

Thiel David A 8978 Gentner Rd Machias, NY 14101

Property Address:

School:



* For Fiscal Year 01/01/2014 to 12/31/2014

* Warrant Date 12/11/2013

Bill No. Sequence No.

001230 1063 1 of 1

Page No.

MAKE CHECKS PAYABLE TO:

Patricia R Dashnaw, Tax Coll PO Box 306

West Valley, NY 14171 716-942-6016 ext 8

TO PAY IN PERSON

Ashford Community Center 9377 Route 240 West Valley Jan Tu/Th 8-5 W 5-7 Sat 9-11 Feb Tu 8-2 Th 12-5 Mar Tu 8-2 Th 12-5

Thiel David A Thiel Jody Lynn 8978 Gentner Rd Machias, NY 14101

SWIS S/B/L ADDRESS & LEGAL DESCRIPTION & CK DIGIT

29.004-1-8.3 042200 Address: Roszyk Hill Rd Town of:

Ashford

School: West Valley Central

NYS Tax & Finance School District Code:

Roll Sect. 1 240 - Rural res 83.50

79,000

62.00

Parcel Acreage: Account No.

Estimated State Aid:

Bank Code

CNTY 19,991,024

TOWN 144,476

PROPERTY TAXPAYER'S BILL OF RIGHTS

The Total Assessed Value of this property is:

The Uniform Percentage of Value used to establish assessments in your municipality was: The assessor estimates the Full Market Value of this property as of July 1, 2012 was:

127,419 If you feel your assessment is too high, you have the right to seek a reduction in the future. For further information, please talk to your assessor or go to www.cattco.org/real_property. Please note that the period for filing complaints

on the above assessment has passed.

Town Clerk/Tax Collector Office has been moved to the

Front of the building. Please use front door.

<u>Exemption</u>	<u>Value Tax Purpose Full</u>	Value Estimate	<u>Exemption</u>	Value	Tax Purpose	Full Value Estimate
Cvet C/t	12,400 COUNTY/TOWN	20,000	Ag Dist	17,51	9 CO/TOWN/SCH	H 28,256

PROPERTY TAXES Taxing Purpose	<u>S</u>	Total Tax Levy	% Change From <u>Prior Year</u>	Taxable Assessed Value or Units	Rates per \$1000 or per Unit	Tax Amount
County Tax - 2014		1,022,579	5.0	49,081.00	13.406789	658.02
Medicaid		600,078	-2.0	49,081.00	7.867488	386.14
Town Tax - 2014		414,872	36.5	49,081.00	5.419489	265.99
West Valley Fire	TOTAL	167,093	0.0	79,000.00	2.094571	165.47
If 65 or over, and this is your primary residence, you may be						
eligible for a Sr. Citizen exemption. You must apply by 3/1.						
For more information	, call your ass	sessor at 716/942-6016				

MAY BE SUBJECT TO PAYMENT UNDER AG DIST LAW UNTIL 2017

Property description(s): 04-05-06

PENALTY SCHEDULE	Penalty/Interest	Amount	Total Due	TOTAL TAYES DIE
Due By: 01/31/2014	0.00	1,475.62	1,475.62	TOTAL TAXES DUE
02/28/2014	14.76	1,475.62	1,490.38	
03/31/2014	29.51	1,475.62	1,505.13	

\$1,475.62

Apply For Third Party Notification By: 11/30/2014

CHECK BOX [] AND RETURN ENTIRE BILL FOR RECEIPT

		2014 TOWN &	COUNTY TA	AXES		Bill No. 001230
Town of:	Ashford	RECEIVER'	S STUB			042200 29.004-1-8.3
School:	West Valley Central	Pay By: 01/31/2014	0.00	1,475.62	1,475.62	Bank Code
Property Address:	Roszyk Hill Rd	02/28/2014	14.76	1,475.62	1,490.38	TOTAL TAXES DUE
. r . J	11002/11 11111 114	03/31/2014	29.51	1,475.62	1,505.13	\$1.475.62

Thiel David A Thiel Jody Lvnn 8978 Gentner Rd Machias, NY 14101



* For Fiscal Year 01/01/2014 to 12/31/2014

* Warrant Date 12/11/2013

Bill No. Sequence No.

5.59

001231 1064

Page No.

1 of 1

MAKE CHECKS PAYABLE TO:

Patricia R Dashnaw, Tax Coll

PO Box 306 West Valley, NY 14171

716-942-6016 ext 8

TO PAY IN PERSON

Ashford Community Center 9377 Route 240 West Valley Jan Tu/Th 8-5 W 5-7 Sat 9-11

Feb Tu 8-2 Th 12-5 Mar Tu 8-2 Th 12-5

Thiel Joseph E Thiel Marie 5359 Felton Hill Rd West Valley, NY 14171

SWIS S/B/L ADDRESS & LEGAL DESCRIPTION & CK DIGIT

29.002-1-1.4 042200 Address: Felton Hill Rd Town of: Ashford

West Valley Central School:

NYS Tax & Finance School District Code:

4,600

62.00

7,419

314 - Rural vac<10 Roll Sect. 1

Parcel Acreage: Account No.

Bank Code

Estimated State Aid:

CNTY 19,991,024

TOWN 144,476

PROPERTY TAXPAYER'S BILL OF RIGHTS

The Total Assessed Value of this property is:

The Uniform Percentage of Value used to establish assessments in your municipality was: The assessor estimates the Full Market Value of this property as of July 1, 2012 was:

If you feel your assessment is too high, you have the right to seek a reduction in the future. For further information, please talk to your assessor or go to www.cattco.org/real_property. Please note that the period for filing complaints on the above assessment has passed.

Town Clerk/Tax Collector Office has been moved to the

Front of the building. Please use front door.

Value Tax Purpose Full Value Estimate Value Exemption Exemption Tax Purpose Full Value Estimate

PROPERTY TAXES		% Change From	Taxable Assessed Value or Units	Rates per \$1000		
Taxing Purpose	Total Tax Levy	Prior Year	Tunus Tabbesseu Vunue of China	or per Unit	Tax Amount	
County Tax - 2014	1,022,579	5.0	4,600.00	13.406789	61.67	
Medicaid	600,078	-2.0	4,600.00	7.867488	36.19	
Town Tax - 2014	414,872	36.5	4,600.00	5.419489	24.93	
West Valley Fire TOTAL	167,093	0.0	4,600.00	2.094571	9.64	
If 65 or over, and this is your primary residence, you may be						
eligible for a Sr. Citizen exemption. You must apply by 3/1.						
For more information, call your assessor at 716/942-6016						

Property description(s): 14 05 06

Penalty/Interest	<u>Amount</u>	Total Due
0.00	132.43	132.43
1.32	132.43	133.75
2.65	132.43	135.08
	0.00 1.32	0.00 132.43 1.32 132.43

TOTAL TAXES DUE

\$132.43

Apply For Third Party Notification By: 11/30/2014

CHECK BOX [] AND RETURN ENTIRE BILL FOR RECEIPT

Bill No. 001231 2014 TOWN & COUNTY TAXES 042200 29.002-1-1.4 RECEIVER'S STUB Ashford Town of: Pay By: 01/31/2014 **Bank Code** 0.00 132.43 132.43 School: West Valley Central 02/28/2014 1.32 132.43 133.75 Property Address: Felton Hill Rd TOTAL TAXES DUE 03/31/2014 132.43 135.08 2.65 \$132.43

Thiel Joseph E Thiel Marie 5359 Felton Hill Rd West Valley, NY 14171



* For Fiscal Year 01/01/2014 to 12/31/2014

* Warrant Date 12/11/2013

Bill No. Sequence No.

001232 1065 1 of 1

Page No.

MAKE CHECKS PAYABLE TO:

Patricia R Dashnaw, Tax Coll PO Box 306

716-942-6016 ext 8

West Valley, NY 14171

TO PAY IN PERSON

Ashford Community Center 9377 Route 240 West Valley Jan Tu/Th 8-5 W 5-7 Sat 9-11 Feb Tu 8-2 Th 12-5 Mar Tu 8-2 Th 12-5

Thiel Joseph E Thiel Marie E 5359 Felton Hill Rd West Valley, NY 14171

SWIS S/B/L ADDRESS & LEGAL DESCRIPTION & CK DIGIT

29.007-1-25 042200 Address: Felton Hill Rd Town of: Ashford

West Valley Central School:

NYS Tax & Finance School District Code:

5,700

62.00

9,194

314 - Rural vac<10 Roll Sect. 1 2.82

Parcel Acreage: Account No.

Bank Code

Estimated State Aid:

CNTY 19,991,024

TOWN 144,476

PROPERTY TAXPAYER'S BILL OF RIGHTS

The Total Assessed Value of this property is:

The Uniform Percentage of Value used to establish assessments in your municipality was: The assessor estimates the Full Market Value of this property as of July 1, 2012 was:

If you feel your assessment is too high, you have the right to seek a reduction in the future. For further information, please talk to your assessor or go to www.cattco.org/real_property. Please note that the period for filing complaints

on the above assessment has passed.

Value Tax Purpose Full Value Estimate Value Exemption Exemption Tax Purpose Full Value Estimate Ag Dist 4,417 CO/TOWN/SCH 7,124

PROPERTY TAXES <u>Taxing Purpose</u>	Total Tax Levy	% Change From <u>Prior Year</u>	Taxable Assessed Value or Units	Rates per \$1000 or per Unit	Tax Amount
County Tax - 2014	1,022,579	5.0	1,283.00	13.406789	17.20
Medicaid	600,078	-2.0	1,283.00	7.867488	10.09
Town Tax - 2014	414,872	36.5	1,283.00	5.419489	6.95
West Valley Fire TOTAL	167,093	0.0	5,700.00	2.094571	11.94
West Valley Light TOTAL	9,239	0.0	5,700.00	.743235	4.24
If 65 or over, and this is your primary	residence, you may be				

eligible for a Sr. Citizen exemption. You must apply by 3/1. For more information, call your assessor at 716/942-6016 Town Clerk/Tax Collector Office has been moved to the Front of the building. Please use front door.

MAY BE SUBJECT TO PAYMENT UNDER AG DIST LAW UNTIL 2017

Property description(s): 15 05 06

PENALTY SCHEDULE	Penalty/Interest	Amount	Total Due	n
Due By: 01/31/2014	0.00	50.42	50.42	
02/28/2014	0.50	50.42	50.92	
03/31/2014	1.01	50.42	51.43	

TOTAL TAXES DUE

\$50.42

Apply For Third Party Notification By: 11/30/2014

CHECK BOX [] AND RETURN ENTIRE BILL FOR RECEIPT

Bill No. 001232 2014 TOWN & COUNTY TAXES 042200 RECEIVER'S STUB 29.007-1-25 Ashford Town of: 50.42 Bank Code Pay By: 01/31/2014 0.00 50.42 School: West Valley Central 02/28/2014 0.50 50.42 50.92 Property Address: Felton Hill Rd TOTAL TAXES DUE 1.01 03/31/2014 50.42 51.43 \$50.42

Thiel Joseph E Thiel Marie E 5359 Felton Hill Rd West Valley, NY 14171



* For Fiscal Year 01/01/2014 to 12/31/2014

* Warrant Date 12/11/2013

Bill No. Sequence No.

0.36

001233

Page No.

1066 1 of 1

MAKE CHECKS PAYABLE TO:

Patricia R Dashnaw, Tax Coll PO Box 306

West Valley, NY 14171

716-942-6016 ext 8

TO PAY IN PERSON

Ashford Community Center 9377 Route 240 West Valley Jan Tu/Th 8-5 W 5-7 Sat 9-11 Feb Tu 8-2 Th 12-5

Mar Tu 8-2 Th 12-5

Thiel Joseph E 5359 Felton Hill Rd West Valley, NY 14171

SWIS S/B/L ADDRESS & LEGAL DESCRIPTION & CK DIGIT

29.007-1-33 042200

Address: 5359 Felton Hill Rd

Town of: Ashford

West Valley Central School:

NYS Tax & Finance School District Code:

58,900

62.00

95,000

210 - 1 Family Res Roll Sect. 1

Parcel Acreage: Account No.

Bank Code

Estimated State Aid:

CNTY 19,991,024

TOWN 144,476

PROPERTY TAXPAYER'S BILL OF RIGHTS

The Total Assessed Value of this property is:

The Uniform Percentage of Value used to establish assessments in your municipality was:

For more information, call your assessor at 716/942-6016 Town Clerk/Tax Collector Office has been moved to the

The assessor estimates the Full Market Value of this property as of July 1, 2012 was:

If you feel your assessment is too high, you have the right to seek a reduction in the future. For further information, please talk to your assessor or go to www.cattco.org/real_property. Please note that the period for filing complaints on the above assessment has passed.

Value Tax Purpose Full Value Estimate Value Exemption Exemption Tax Purpose Full Value Estimate Wvet C/t 7,440 COUNTY/TOWN 12,000

PROPERTY TAXES <u>Taxing Purpose</u>	Total Tax Levy	% Change From <u>Prior Year</u>	Taxable Assessed Value or Units	Rates per \$1000 or per Unit	Tax Amount	
County Tax - 2014	1,022,579	5.0	51,460.00	13.406789	689.91	
Medicaid	600,078	-2.0	51,460.00	7.867488	404.86	
Town Tax - 2014	414,872	36.5	51,460.00	5.419489	278.89	
West Valley Fire TOTAL	167,093	0.0	58,900.00	2.094571	123.37	
West Valley Light TOTAL	9,239	0.0	58,900.00	.743235	43.78	
If 65 or over, and this is your primary residence, you may be						
eligible for a Sr. Citizen exemption. You must apply by 3/1.						

Property description(s): 14 05 06

Front of the building. Please use front door.

PENALTY SCHEDULE	Penaity/Interest	<u>Amount</u>	Total Due
Due By: 01/31/2014	0.00	1,540.81	1,540.81
02/28/2014	15.41	1,540.81	1,556.22
03/31/2014	30.82	1,540.81	1,571.63

TOTAL TAXES DUE

\$1,540.81

Apply For Third Party Notification By: 11/30/2014

5359 Felton Hill Rd

CHECK BOX [] AND RETURN ENTIRE BILL FOR RECEIPT

2014 TOWN & COUNTY TAXES RECEIVER'S STUB Ashford Town of: Pay By: 01/31/2014 School: West Valley Central

0.00 1.540.81 1,540.81 02/28/2014 15.41 1,540.81 1,556.22 03/31/2014 30.82 1,540.81 1,571.63

TOTAL TAXES DUE

042200

Bank Code

Bill No.

\$1,540.81

001233

29.007-1-33

Thiel Joseph E 5359 Felton Hill Rd West Valley, NY 14171

Property Address:



* For Fiscal Year 01/01/2014 to 12/31/2014

* Warrant Date 12/11/2013

Bill No. Sequence No.

001234

Page No.

1067 1 of 1

MAKE CHECKS PAYABLE TO:

Patricia R Dashnaw, Tax Coll

PO Box 306

West Valley, NY 14171

716-942-6016 ext 8

TO PAY IN PERSON

Ashford Community Center 9377 Route 240 West Valley Jan Tu/Th 8-5 W 5-7 Sat 9-11

Feb Tu 8-2 Th 12-5 Mar Tu 8-2 Th 12-5

Thiel Joseph E Thiel Marie E 5359 Felton Hill Rd West Valley, NY 14171 SWIS S/B/L ADDRESS & LEGAL DESCRIPTION & CK DIGIT

29.007-1-35.3 042200 Address: Felton Hill Rd Town of: Ashford

West Valley Central School:

NYS Tax & Finance School District Code:

3,300

62.00

5.323

314 - Rural vac<10 Roll Sect. 1

Parcel Acreage: 4.10

Account No.

Estimated State Aid:

Bank Code

CNTY 19,991,024 TOWN 144,476

PROPERTY TAXPAYER'S BILL OF RIGHTS

The Total Assessed Value of this property is:

The Uniform Percentage of Value used to establish assessments in your municipality was:

The assessor estimates the Full Market Value of this property as of July 1, 2012 was:

If you feel your assessment is too high, you have the right to seek a reduction in the future. For further information, please talk to your assessor or go to www.cattco.org/real_property. Please note that the period for filing complaints on the above assessment has passed.

Value Tax Purpose Full Value Estimate Value Exemption Exemption Tax Purpose Full Value Estimate Ag Dist 1,294 CO/TOWN/SCH 2,087

PROPERTY TAXES <u>Taxing Purpose</u>	Total Tax Levy	% Change From <u>Prior Year</u>	Taxable Assessed Value or Units	Rates per \$1000 or per Unit	Tax Amount
County Tax - 2014	1,022,579	5.0	2,006.00	13.406789	26.89
Medicaid	600,078	-2.0	2,006.00	7.867488	15.78
Town Tax - 2014	414,872	36.5	2,006.00	5.419489	10.87
West Valley Fire TOTAL	167,093	0.0	3,300.00	2.094571	6.91
West Valley Light TOTAL	9,239	0.0	3,300.00	.743235	2.45
If 65 or over, and this is your prin	mary residence, you may be				

eligible for a Sr. Citizen exemption. You must apply by 3/1. For more information, call your assessor at 716/942-6016 Town Clerk/Tax Collector Office has been moved to the Front of the building. Please use front door.

MAY BE SUBJECT TO PAYMENT UNDER AG DIST LAW UNTIL 2017

Property description(s): 14 05 06 NRF

PENALTY SCHEDULE	Penalty/Interest	<u>Amount</u>	Total Due
Due By: 01/31/2014	0.00	62.90	62.90
02/28/2014	0.63	62.90	63.53
03/31/2014	1.26	62.90	64.16

TOTAL TAXES DUE

\$62.90

001234

Apply For Third Party Notification By: 11/30/2014

CHECK BOX [] AND RETURN ENTIRE BILL FOR RECEIPT

2014 TOWN & COUNTY TAXES RECEIVER'S STUB Ashford Town of: Pay By: 01/31/2014 0.00 62.90 School: West Valley Central Property Address: Felton Hill Rd

62.90 Bank Code 02/28/2014 0.63 62.90 63.53 03/31/2014 62.90 64.16 1.26

TOTAL TAXES DUE \$62.90

042200 29.007-1-35.3

Bill No.

Thiel Joseph E Thiel Marie E 5359 Felton Hill Rd West Valley, NY 14171



* For Fiscal Year 01/01/2014 to 12/31/2014

* Warrant Date 12/11/2013

Bill No. Sequence No.

Page No.

001235

1068 1 of 1

MAKE CHECKS PAYABLE TO:

Patricia R Dashnaw, Tax Coll PO Box 306

West Valley, NY 14171

716-942-6016 ext 8

TO PAY IN PERSON

Ashford Community Center 9377 Route 240 West Valley Jan Tu/Th 8-5 W 5-7 Sat 9-11 Feb Tu 8-2 Th 12-5

Mar Tu 8-2 Th 12-5

Thiel Marie E 5359 Felton Hill Rd West Valley, NY 14171

SWIS S/B/L ADDRESS & LEGAL DESCRIPTION & CK DIGIT

29.007-1-32 042200 Address: Felton Hill Rd Town of: Ashford

West Valley Central School:

NYS Tax & Finance School District Code:

312 - Vac w/imprv Roll Sect. 1

2.80

Parcel Acreage: Account No.

Bank Code

CNTY 19,991,024 **Estimated State Aid:**

9,200

62.00

14.839

TOWN 144,476

PROPERTY TAXPAYER'S BILL OF RIGHTS

The Total Assessed Value of this property is:

For more information, call your assessor at 716/942-6016 Town Clerk/Tax Collector Office has been moved to the

The Uniform Percentage of Value used to establish assessments in your municipality was: The assessor estimates the Full Market Value of this property as of July 1, 2012 was:

If you feel your assessment is too high, you have the right to seek a reduction in the future. For further information, please talk to your assessor or go to www.cattco.org/real_property. Please note that the period for filing complaints on the above assessment has passed.

Value Tax Purpose Full Value Estimate Value Exemption Exemption Tax Purpose Full Value Estimate

PROPERTY TAXES Taxing Purpose	Total Tax Levy	% Change From Prior Year	Taxable Assessed Value or Units	Rates per \$1000 or per Unit	Tax Amount	
Taxing Ful pose	Total Tax Levy	riidi ieai		or per ome	1 ax Amount	
County Tax - 2014	1,022,579	5.0	9,200.00	13.406789	123.34	
Medicaid	600,078	-2.0	9,200.00	7.867488	72.38	
Town Tax - 2014	414,872	36.5	9,200.00	5.419489	49.86	
West Valley Fire TOTAL	167,093	0.0	9,200.00	2.094571	19.27	
West Valley Light TOTAL	9,239	0.0	9,200.00	.743235	6.84	
If 65 or over, and this is your pr	imary residence, you may be					
eligible for a Sr. Citizen exemption. You must apply by 3/1.						

Property description(s): 14 05 06

Front of the building. Please use front door.

PENALTY SCHEDULE	Penalty/Interest	Amount	Total Due
Due By: 01/31/2014	0.00	271.69	271.69
02/28/2014	2.72	271.69	274.41
03/31/2014	5.43	271.69	277.12

TOTAL TAXES DUE

\$271.69

Apply For Third Party Notification By: 11/30/2014

CHECK BOX [] AND RETURN ENTIRE BILL FOR RECEIPT

Bill No. 2014 TOWN & COUNTY TAXES 001235 042200 29.007-1-32 RECEIVER'S STUB Ashford Town of: Pay By: 01/31/2014 Bank Code 0.00 271.69 271.69 School: West Valley Central 02/28/2014 2.72 271.69 274.41 Property Address: Felton Hill Rd TOTAL TAXES DUE 271.69 03/31/2014 5.43 277.12 \$271.69

Thiel Marie E 5359 Felton Hill Rd West Valley, NY 14171



* For Fiscal Year 01/01/2014 to 12/31/2014

* Warrant Date 12/11/2013

Bill No. Sequence No. Page No.

001237 1069

1 of 1

SWIS S/B/L ADDRESS & LEGAL DESCRIPTION & CK DIGIT

MAKE CHECKS PAYABLE TO:

Patricia R Dashnaw, Tax Coll PO Box 306

West Valley, NY 14171

716-942-6016 ext 8

TO PAY IN PERSON Ashford Community Center

9377 Route 240 West Valley Jan Tu/Th 8-5 W 5-7 Sat 9-11

Feb Tu 8-2 Th 12-5 Mar Tu 8-2 Th 12-5

Thomas James M Thomas Donelle M 7119 Connoisarauley Rd West Valley, NY 14171

19.001-2-21.11 042200

Address: 7119 Connoisarauley Rd

Town of: Ashford

School: West Valley Central

NYS Tax & Finance School District Code:

240 - Rural res Roll Sect. 1

80.05

Parcel Acreage:

Account No.

Bank Code

Estimated State Aid:

131.000

62.00

CNTY 19,991,024

TOWN 144,476

PROPERTY TAXPAYER'S BILL OF RIGHTS

The Total Assessed Value of this property is:

The Uniform Percentage of Value used to establish assessments in your municipality was: The assessor estimates the Full Market Value of this property as of July 1, 2012 was:

211,290 If you feel your assessment is too high, you have the right to seek a reduction in the future. For further information, please talk to your assessor or go to www.cattco.org/real_property. Please note that the period for filing complaints

on the above assessment has passed.

Value Tax Purpose Full Value Estimate Value Exemption Exemption Tax Purpose Full Value Estimate

PROPERTY TAXE <u>Taxing Purpose</u>	<u>S</u>	Total Tax Levy	% Change From <u>Prior Year</u>	Taxable Assessed Value or Units	Rates per \$1000 or per Unit	Tax Amount
County Tax - 2014		1,022,579	5.0	131,000.00	13.406789	1,756.29
Medicaid		600,078	-2.0	131,000.00	7.867488	1,030.64
Town Tax - 2014		414,872	36.5	131,000.00	5.419489	709.95
West Valley Fire	TOTAL	167,093	0.0	131,000.00	2.094571	274.39
If 65 or over, and this is your primary residence, you may be						

eligible for a Sr. Citizen exemption. You must apply by 3/1. For more information, call your assessor at 716/942-6016 Town Clerk/Tax Collector Office has been moved to the Front of the building. Please use front door.

Property description(s): 01 06 07

PENALTY SCHEDULE	Penalty/Interest	Amount	Total Due	TOTAL TAVECDIE
Due By: 01/31/2014	0.00	3,771.27	3,771.27	TOTAL TAXES DUE
02/28/2014	37.71	3,771.27	3,808.98	
03/31/2014	75.43	3,771.27	3,846.70	

\$3,771.27

001237

Apply For Third Party Notification By: 11/30/2014

CHECK BOX [] AND RETURN ENTIRE BILL FOR RECEIPT

2014 TOWN & COUNTY TAXES RECEIVER'S STUB

Pay By: 01/31/2014 0.00 3,771.27 3,771.27 02/28/2014 37.71 3,771.27 3,808.98 03/31/2014 75.43 3.771.27 3,846.70

TOTAL TAXES DUE \$3,771.27

042200 19.001-2-21.11

Bill No.

Bank Code

Thomas James M Thomas Donelle M 7119 Connoisaraulev Rd West Valley, NY 14171

Town of:

School:

Property Address:

Ashford

West Valley Central

7119 Connoisarauley Rd



* For Fiscal Year 01/01/2014 to 12/31/2014

* Warrant Date 12/11/2013

Bill No. Sequence No.

001238 1070

Page No.

1 of 1

MAKE CHECKS PAYABLE TO:

Patricia R Dashnaw, Tax Coll PO Box 306

West Valley, NY 14171

716-942-6016 ext 8

TO PAY IN PERSON

Ashford Community Center 9377 Route 240 West Valley Jan Tu/Th 8-5 W 5-7 Sat 9-11 Feb Tu 8-2 Th 12-5 Mar Tu 8-2 Th 12-5

Thorn Frank Thorn Rosemary 3582 Horton Ave Blasdell, NY 14219

SWIS S/B/L ADDRESS & LEGAL DESCRIPTION & CK DIGIT

20.004-1-10.9 042200 Address: Burns Hill Rd Town of: Ashford

West Valley Central School:

NYS Tax & Finance School District Code:

314 - Rural vac<10 Roll Sect. 1

Parcel Acreage: 1.00 Account No.

Bank Code

CNTY 19,991,024 **Estimated State Aid:** 2,500

62.00

4.032

TOWN 144,476

PROPERTY TAXPAYER'S BILL OF RIGHTS The Total Assessed Value of this property is:

Town Clerk/Tax Collector Office has been moved to the

Front of the building. Please use front door.

The Uniform Percentage of Value used to establish assessments in your municipality was: The assessor estimates the Full Market Value of this property as of July 1, 2012 was:

If you feel your assessment is too high, you have the right to seek a reduction in the future. For further information, please talk to your assessor or go to www.cattco.org/real_property. Please note that the period for filing complaints on the above assessment has passed.

Value Tax Purpose Full Value Estimate Value Exemption Exemption Tax Purpose Full Value Estimate

PROPERTY TAXES Taxing Purpose		Total Tax Levy	% Change From <u>Prior Year</u>	Taxable Assessed Value or Units	Rates per \$1000 or per Unit	Tax Amount		
County Tax - 2014		1,022,579	5.0	2,500.00	13.406789	33.52		
Medicaid		600,078	-2.0	2,500.00	7.867488	19.67		
Town Tax - 2014		414,872	36.5	2,500.00	5.419489	13.55		
West Valley Fire T	ΓΟΤΑL	167,093	0.0	2,500.00	2.094571	5.24		
If 65 or over, and this is your primary residence, you may be								
eligible for a Sr. Citizen exemption. You must apply by 3/1.								
For more information, ca	For more information, call your assessor at 716/942-6016							

Property description(s): 16 05 06

PENALTY SCHEDULE	Penalty/Interest	<u>Amount</u>	Total Due	TO
Due By: 01/31/2014	0.00	71.98	71.98	TO
02/28/2014	0.72	71.98	72.70	
03/31/2014	1.44	71.98	73.42	

DTAL TAXES DUE

\$71.98

Apply For Third Party Notification By: 11/30/2014

CHECK BOX [] AND RETURN ENTIRE BILL FOR RECEIPT

Bill No. 001238 2014 TOWN & COUNTY TAXES 042200 20.004-1-10.9 RECEIVER'S STUB Ashford Town of: 71.98 Bank Code Pay By: 01/31/2014 0.00 71.98 School: West Valley Central 02/28/2014 0.72 71.98 72.70 Property Address: Burns Hill Rd TOTAL TAXES DUE 03/31/2014 1.44 71.98 73.42 \$71.98

Thorn Frank Thorn Rosemary 3582 Horton Ave Blasdell, NY 14219



* For Fiscal Year 01/01/2014 to 12/31/2014

* Warrant Date 12/11/2013

Bill No. Sequence No.

8.83

001239 1071

Page No.

1 of 1

MAKE CHECKS PAYABLE TO:

Patricia R Dashnaw, Tax Coll PO Box 306

716-942-6016 ext 8

West Valley, NY 14171

TO PAY IN PERSON

Ashford Community Center 9377 Route 240 West Valley Jan Tu/Th 8-5 W 5-7 Sat 9-11 Feb Tu 8-2 Th 12-5 Mar Tu 8-2 Th 12-5

Thorn Frank Jr 3582 Horton Ave Blasdell, NY 14219

SWIS S/B/L ADDRESS & LEGAL DESCRIPTION & CK DIGIT

20.004-1-10.8 042200

Address: 9886 Burns Hill Rd

Town of: Ashford

West Valley Central School:

NYS Tax & Finance School District Code:

24,600

62.00

39,677

270 - Mfg housing Roll Sect. 1

Parcel Acreage:

Account No.

Bank Code

CNTY 19,991,024 **Estimated State Aid:**

TOWN 144,476

PROPERTY TAXPAYER'S BILL OF RIGHTS

The Total Assessed Value of this property is:

Town Clerk/Tax Collector Office has been moved to the

Front of the building. Please use front door.

The Uniform Percentage of Value used to establish assessments in your municipality was: The assessor estimates the Full Market Value of this property as of July 1, 2012 was:

If you feel your assessment is too high, you have the right to seek a reduction in the future. For further information, please talk to your assessor or go to www.cattco.org/real_property. Please note that the period for filing complaints on the above assessment has passed.

Value Tax Purpose Full Value Estimate Value Exemption Exemption Tax Purpose Full Value Estimate

PROPERTY TAXES		% Change From	Taxable Assessed Value or Units	Rates per \$1000				
Taxing Purpose	Total Tax Levy	Prior Year		or per Unit	Tax Amount			
County Tax - 2014	1,022,579	5.0	24,600.00	13.406789	329.81			
Medicaid	600,078	-2.0	24,600.00	7.867488	193.54			
Town Tax - 2014	414,872	36.5	24,600.00	5.419489	133.32			
West Valley Fire TOTAL	167,093	0.0	24,600.00	2.094571	51.53			
If 65 or over, and this is your primary residence, you may be								
eligible for a Sr. Citizen exemption. You must apply by 3/1.								
For more information, call your	For more information, call your assessor at 716/942-6016							

Property description(s): 16 05 06

Penalty/Interest	<u>Amount</u>	<u> 1 otai Due</u>
0.00	708.20	708.20
7.08	708.20	715.28
14.16	708.20	722.36
	0.00 7.08	0.00 708.20 7.08 708.20

TOTAL TAXES DUE

\$708.20

Apply For Third Party Notification By: 11/30/2014

CHECK BOX [] AND RETURN ENTIRE BILL FOR RECEIPT

Bill No. 2014 TOWN & COUNTY TAXES 001239 042200 20.004-1-10.8 RECEIVER'S STUB Ashford Town of: Pay By: 01/31/2014 **Bank Code** 0.00 708.20 708.20 School: West Valley Central 02/28/2014 7.08 708.20 715.28 Property Address: 9886 Burns Hill Rd TOTAL TAXES DUE 03/31/2014 14.16 708.20 722.36 \$708.20

Thorn Frank Jr 3582 Horton Ave Blasdell, NY 14219



* For Fiscal Year 01/01/2014 to 12/31/2014

* Warrant Date 12/11/2013

Bill No. Sequence No.

001240 1072

Page No. 1 of 1

MAKE CHECKS PAYABLE TO:

Patricia R Dashnaw, Tax Coll PO Box 306

West Valley, NY 14171

716-942-6016 ext 8

TO PAY IN PERSON

Ashford Community Center 9377 Route 240 West Valley Jan Tu/Th 8-5 W 5-7 Sat 9-11

Feb Tu 8-2 Th 12-5 Mar Tu 8-2 Th 12-5

Thurber John C 5723 Thornwood Dr West Valley, NY 14171 SWIS S/B/L ADDRESS & LEGAL DESCRIPTION & CK DIGIT

20.003-1-7 042200

Address: 5723 Thornwood Dr

Town of: Ashford

West Valley Central School:

NYS Tax & Finance School District Code:

34,300

62.00

270 - Mfg housing Roll Sect. 1 **Parcel Dimensions:** 230.00 X 180.00

Account No.

Estimated State Aid:

Bank Code

CNTY 19,991,024

TOWN 144,476

PROPERTY TAXPAYER'S BILL OF RIGHTS

The Total Assessed Value of this property is:

The Uniform Percentage of Value used to establish assessments in your municipality was:

The assessor estimates the Full Market Value of this property as of July 1, 2012 was:

55.323 If you feel your assessment is too high, you have the right to seek a reduction in the future. For further information, please talk to your assessor or go to www.cattco.org/real_property. Please note that the period for filing complaints

on the above assessment has passed. Value Tax Purpose Full Value Estimate Value Exemption Exemption Tax Purpose Full Value Estimate

PROPERTY TAXES Taxing Purpose	Total Tax Levy	% Change From <u>Prior Year</u>	Taxable Assessed Value or Units	Rates per \$1000 or per Unit	Tax Amount	
County Tax - 2014	1,022,579	5.0	34,300.00	13.406789	459.85	
Medicaid	600,078	-2.0	34,300.00	7.867488	269.85	
Town Tax - 2014	414,872	36.5	34,300.00	5.419489	185.89	
School Relevy					666.14	
West Valley Fire TOTAL	167,093	0.0	34,300.00	2.094571	71.84	
If 65 or over, and this is your primary residence, you may be						
eligible for a Sr. Citizen exemption. You must apply by 3/1.						
For more information, call your	assessor at 716/942-6016					

Property description(s): 32 05 06

Town Clerk/Tax Collector Office has been moved to the

Front of the building. Please use front door.

PENALTY SCHEDULE		Penalty/Interest	Amount	Total Due	
Due By:	01/31/2014	0.00	1,653.57	1,653.57	
	02/28/2014	16.54	1,653.57	1,670.11	
	03/31/2014	33.07	1.653.57	1.686.64	

TOTAL TAXES DUE

\$1,653.57

Apply For Third Party Notification By: 11/30/2014

CHECK BOX [] AND RETURN ENTIRE BILL FOR RECEIPT

Bill No. 001240 2014 TOWN & COUNTY TAXES 042200 RECEIVER'S STUB 20.003-1-7 Ashford Town of: Pay By: 01/31/2014 **Bank Code** 0.00 1.653.57 1.653.57 School: West Valley Central 02/28/2014 16.54 1,653.57 1,670.11 Property Address: 5723 Thornwood Dr TOTAL TAXES DUE 03/31/2014 33.07 1,653.57 1,686.64 \$1,653.57

Thurber John C 5723 Thornwood Dr West Valley, NY 14171



* For Fiscal Year 01/01/2014 to 12/31/2014

* Warrant Date 12/11/2013

Bill No. Sequence No.

001241

Page No.

1073 1 of 1

MAKE CHECKS PAYABLE TO:

Patricia R Dashnaw, Tax Coll

PO Box 306 West Valley, NY 14171

716-942-6016 ext 8

TO PAY IN PERSON

Ashford Community Center 9377 Route 240 West Valley Jan Tu/Th 8-5 W 5-7 Sat 9-11

Feb Tu 8-2 Th 12-5 Mar Tu 8-2 Th 12-5

Tingue Roger D 3 Bayberry Ct Bradford, PA 16701 SWIS S/B/L ADDRESS & LEGAL DESCRIPTION & CK DIGIT

20.002-3-2 042200 Address: Gooseneck Rd

Town of: Ashford

West Valley Central School:

NYS Tax & Finance School District Code:

312 - Vac w/imprv Roll Sect. 1 **Parcel Dimensions:** 164.00 X 150.00

Account No.

Bank Code

Estimated State Aid:

CNTY 19,991,024

TOWN 144,476

PROPERTY TAXPAYER'S BILL OF RIGHTS

The Total Assessed Value of this property is:

The Uniform Percentage of Value used to establish assessments in your municipality was:

The assessor estimates the Full Market Value of this property as of July 1, 2012 was:

If you feel your assessment is too high, you have the right to seek a reduction in the future. For further information,

please talk to your assessor or go to www.cattco.org/real_property. Please note that the period for filing complaints on the above assessment has passed.

Town Clerk/Tax Collector Office has been moved to the

Front of the building. Please use front door.

4,000

62.00

6,452

Value Tax Purpose Full Value Estimate Value Exemption Exemption Tax Purpose Full Value Estimate

PROPERTY TAXES Taxing Purpose		Total Tax Levy	% Change From Prior Year	Taxable Assessed Value or Units	Rates per \$1000 or per Unit	Tax Amount
County Tax - 2014		1,022,579	5.0	4,000.00	13.406789	53.63
Medicaid		600,078	-2.0	4,000.00	7.867488	31.47
Town Tax - 2014		414,872	36.5	4,000.00	5.419489	21.68
West Valley Fire	TOTAL	167,093	0.0	4,000.00	2.094571	8.38
If 65 or over, and this is your primary residence, you may be						
eligible for a Sr. Citizen exemption. You must apply by 3/1.						
For more information.	call your asse	ssor at 716/942-6016				

Property description(s): 43 06 06

115.16
116.31
117.46

TOTAL TAXES DUE

\$115.16

Apply For Third Party Notification By: 11/30/2014

CHECK BOX [] AND RETURN ENTIRE BILL FOR RECEIPT

Bill No. 001241 2014 TOWN & COUNTY TAXES 042200 RECEIVER'S STUB 20.002-3-2 Ashford Town of: Pay By: 01/31/2014 **Bank Code** 0.00 115.16 115.16 School: West Valley Central 02/28/2014 1.15 115.16 116.31 Property Address: Gooseneck Rd TOTAL TAXES DUE 03/31/2014 115.16 117.46 2.30 \$115.16

Tingue Roger D 3 Bayberry Ct Bradford, PA 16701



* For Fiscal Year 01/01/2014 to 12/31/2014

* Warrant Date 12/11/2013

Bill No. Sequence No.

001242 1074 1 of 1

Page No.

MAKE CHECKS PAYABLE TO:

Patricia R Dashnaw, Tax Coll PO Box 306

West Valley, NY 14171

716-942-6016 ext 8

TO PAY IN PERSON

Ashford Community Center 9377 Route 240 West Valley Jan Tu/Th 8-5 W 5-7 Sat 9-11

Feb Tu 8-2 Th 12-5 Mar Tu 8-2 Th 12-5

Tobia David M Jr 5552 Fox Valley Rd West Valley, NY 14171 SWIS S/B/L ADDRESS & LEGAL DESCRIPTION & CK DIGIT

042200 20.001-1-33

Address: 5552 Fox Valley Rd

Town of: Ashford

School: West Valley Central

NYS Tax & Finance School District Code:

49,900

62.00

80,484

210 - 1 Family Res Roll Sect. 1 **Parcel Dimensions:** 155.00 X 115.00

Account No.

Bank Code

Estimated State Aid:

CNTY 19,991,024

TOWN 144,476

PROPERTY TAXPAYER'S BILL OF RIGHTS

The Total Assessed Value of this property is:

The Uniform Percentage of Value used to establish assessments in your municipality was:

The assessor estimates the Full Market Value of this property as of July 1, 2012 was:

If you feel your assessment is too high, you have the right to seek a reduction in the future. For further information, please talk to your assessor or go to www.cattco.org/real_property. Please note that the period for filing complaints

on the above assessment has passed.

Value Tax Purpose Full Value Estimate Value Exemption Exemption Tax Purpose Full Value Estimate

PROPERTY TAXES	<u>S</u>		% Change From	Taxable Assessed Value or Units	Rates per \$1000	
Taxing Purpose		Total Tax Levy	Prior Year		or per Unit	Tax Amount
County Tax - 2014		1,022,579	5.0	49,900.00	13.406789	669.00
Medicaid		600,078	-2.0	49,900.00	7.867488	392.59
Town Tax - 2014		414,872	36.5	49,900.00	5.419489	270.43
West Valley Fire	TOTAL	167,093	0.0	49,900.00	2.094571	104.52
If 65 or over, and this is your primary residence, you may be						

eligible for a Sr. Citizen exemption. You must apply by 3/1. For more information, call your assessor at 716/942-6016 Town Clerk/Tax Collector Office has been moved to the Front of the building. Please use front door.

Property description(s): 49 06 06

PENALTY SCHEDULE	Penaity/Interest	<u>Amount</u>	<u> 1 otal Due</u>
Due By: 01/31/2014	0.00	1,436.54	1,436.54
02/28/2014	14.37	1,436.54	1,450.91
03/31/2014	28.73	1,436.54	1,465.27

TOTAL TAXES DUE

\$1,436.54

Apply For Third Party Notification By: 11/30/2014

CHECK BOX [] AND RETURN ENTIRE BILL FOR RECEIPT

2014 TOWN & COUNTY TAXES

RECEIVER'S STUB

1.436.54 1,436.54

Bill No. 042200

001242 20.001-1-33

Pay By: 01/31/2014 **Bank Code** 0.00 1,436.54 West Valley Central

02/28/2014 14.37 1,450.91 03/31/2014 28.73 1,436.54 1,465.27

TOTAL TAXES DUE \$1,436.54

Tobia David M Jr 5552 Fox Valley Rd West Valley, NY 14171

Town of:

School:

Property Address:

Ashford

5552 Fox Valley Rd



* For Fiscal Year 01/01/2014 to 12/31/2014

* Warrant Date 12/11/2013

Bill No. Sequence No.

001243

Page No.

1075 1 of 1

SWIS S/B/L ADDRESS & LEGAL DESCRIPTION & CK DIGIT

30,800

62.00

49,677

MAKE CHECKS PAYABLE TO:

Patricia R Dashnaw, Tax Coll PO Box 306

West Valley, NY 14171

716-942-6016 ext 8

TO PAY IN PERSON

Ashford Community Center 9377 Route 240 West Valley Jan Tu/Th 8-5 W 5-7 Sat 9-11

Feb Tu 8-2 Th 12-5 Mar Tu 8-2 Th 12-5

Tolsma Linda A 9192 Ahrens Rd West Valley, NY 14171

28.007-1-13 042200 Address: 9192 Ahrens Rd

Town of: Ashford

West Valley Central School: NYS Tax & Finance School District Code:

> 210 - 1 Family Res Roll Sect. 1 **Parcel Dimensions:** 121.40 X 200.00

Account No.

Bank Code

Estimated State Aid:

CNTY 19,991,024

TOWN 144,476

PROPERTY TAXPAYER'S BILL OF RIGHTS

The Total Assessed Value of this property is:

The Uniform Percentage of Value used to establish assessments in your municipality was:

The assessor estimates the Full Market Value of this property as of July 1, 2012 was:

If you feel your assessment is too high, you have the right to seek a reduction in the future. For further information, please talk to your assessor or go to www.cattco.org/real_property. Please note that the period for filing complaints

on the above assessment has passed.

Value Tax Purpose Full Value Estimate Value Exemption Exemption Tax Purpose Full Value Estimate

PROPERTY TAXE <u>Taxing Purpose</u>	E <u>S</u>	Total Tax Levy	% Change From <u>Prior Year</u>	Taxable Assessed Value or Units	Rates per \$1000 or per Unit	Tax Amount
County Tax - 2014		1,022,579	5.0	30,800.00	13.406789	412.93
Medicaid		600,078	-2.0	30,800.00	7.867488	242.32
Town Tax - 2014		414,872	36.5	30,800.00	5.419489	166.92
West Valley Fire	TOTAL	167,093	0.0	30,800.00	2.094571	64.51
Ashford Light	TOTAL	2,311	0.0	30,800.00	.560332	17.26
If 65 or over, and this is your primary residence, you may be						

eligible for a Sr. Citizen exemption. You must apply by 3/1. For more information, call your assessor at 716/942-6016 Town Clerk/Tax Collector Office has been moved to the Front of the building. Please use front door.

Property description(s): 53 05 06

PENALTY SCHEDULE	Penalty/Interest	Amount	Total Due
Due By: 01/31/2014	0.00	903.94	903.94
02/28/2014	9.04	903.94	912.98
03/31/2014	18.08	903.94	922.02

TOTAL TAXES DUE

\$903.94

001243

\$903.94

28.007-1-13

TOTAL TAXES DUE

Apply For Third Party Notification By: 11/30/2014

West Valley Central

9192 Ahrens Rd

Bill No.

042200

Bank Code

CHECK BOX [] AND RETURN ENTIRE BILL FOR RECEIPT

2014 TOWN & COUNTY TAXES RECEIVER'S STUB Ashford Town of:

Pay By: 01/31/2014 0.00 903.94 903.94 02/28/2014 9.04 903.94 912.98 03/31/2014 18.08 903.94 922.02

Tolsma Linda A 9192 Ahrens Rd West Valley, NY 14171

School:

Property Address:



* For Fiscal Year 01/01/2014 to 12/31/2014

* Warrant Date 12/11/2013

Bill No. Sequence No. Page No.

001245

1 of 1

1076

MAKE CHECKS PAYABLE TO:

Patricia R Dashnaw, Tax Coll PO Box 306

West Valley, NY 14171

716-942-6016 ext 8

TO PAY IN PERSON

Ashford Community Center 9377 Route 240 West Valley Jan Tu/Th 8-5 W 5-7 Sat 9-11

Feb Tu 8-2 Th 12-5 Mar Tu 8-2 Th 12-5

Triple Star Towing & Auto Serv

Davis Robert 5859 Lake Rd Arcade, NY 14009 SWIS S/B/L ADDRESS & LEGAL DESCRIPTION & CK DIGIT

29.007-2-19.2 042200 Address: Nys Rte 240 Town of: Ashford

School: West Valley Central

NYS Tax & Finance School District Code:

35.500

62.00

57.258

432 - Gas station Roll Sect. 1 **Parcel Dimensions:** 88.00 X 122.00

Account No. 1550

Bank Code

Estimated State Aid:

CNTY 19,991,024 TOWN 144,476

PROPERTY TAXPAYER'S BILL OF RIGHTS

The Total Assessed Value of this property is:

eligible for a Sr. Citizen exemption. You must apply by 3/1. For more information, call your assessor at 716/942-6016 Town Clerk/Tax Collector Office has been moved to the

The Uniform Percentage of Value used to establish assessments in your municipality was:

The assessor estimates the Full Market Value of this property as of July 1, 2012 was:

If you feel your assessment is too high, you have the right to seek a reduction in the future. For further information, please talk to your assessor or go to www.cattco.org/real_property. Please note that the period for filing complaints on the above assessment has passed.

Value Tax Purpose Full Value Estimate Value Exemption Exemption Tax Purpose Full Value Estimate

PROPERTY TAXES Taxing Purpose	Total Tax Levy	% Change From <u>Prior Year</u>	Taxable Assessed Value or Units	Rates per \$1000 or per Unit	Tax Amount
County Tax - 2014	1,022,579	5.0	35,500.00	13.406789	475.94
Medicaid	600,078	-2.0	35,500.00	7.867488	279.30
Town Tax - 2014	414,872	36.5	35,500.00	5.419489	192.39
West Valley Fire TOTA	AL 167,093	0.0	35,500.00	2.094571	74.36
West Valley Light TOTA	AL 9,239	0.0	35,500.00	.743235	26.38
If 65 or over, and this is your	primary residence, you may be				

Property description(s): 14 05 06

Front of the building. Please use front door.

PENALTY SCHEDULE		Penalty/Interest	Amount	Total Due
Due By:	01/31/2014	0.00	1,048.37	1,048.37
	02/28/2014	10.48	1,048.37	1,058.85
	03/31/2014	20.97	1,048.37	1,069.34

TOTAL TAXES DUE

\$1,048.37

001245

Apply For Third Party Notification By: 11/30/2014

CHECK BOX [] AND RETURN ENTIRE BILL FOR RECEIPT

2014 TOWN & COUNTY TAXES RECEIVER'S STUB Ashford Town of: Pay By: 01/31/2014 0.00 School: West Valley Central Property Address: Nys Rte 240

1.048.37 1.048.37 02/28/2014 10.48 1,048.37 1,058.85 03/31/2014 20.97 1,048.37 1,069.34

TOTAL TAXES DUE \$1,048.37

042200 29.007-2-19.2

Bill No.

Bank Code

Triple Star Towing & Auto Serv Davis Robert 5859 Lake Rd Arcade, NY 14009



* For Fiscal Year 01/01/2014 to 12/31/2014

* Warrant Date 12/11/2013

Bill No. Sequence No.

001246

Page No.

1077 1 of 1

MAKE CHECKS PAYABLE TO:

Patricia R Dashnaw, Tax Coll PO Box 306

West Valley, NY 14171

716-942-6016 ext 8

TO PAY IN PERSON

Ashford Community Center 9377 Route 240 West Valley Jan Tu/Th 8-5 W 5-7 Sat 9-11

Feb Tu 8-2 Th 12-5 Mar Tu 8-2 Th 12-5

Troidl Brian A Troidl Jeanette A 9547 Stady Rd West Valley, NY 14171

SWIS S/B/L ADDRESS & LEGAL DESCRIPTION & CK DIGIT

29.001-1-5.6 042200 Address: 9547 Stady Rd Town of: Ashford

School: West Valley Central

NYS Tax & Finance School District Code:

47,400

62.00

76,452

270 - Mfg housing Roll Sect. 1 37.75

Parcel Acreage: Account No. 1581

Bank Code

Estimated State Aid:

CNTY 19,991,024

TOWN 144,476

PROPERTY TAXPAYER'S BILL OF RIGHTS

The Total Assessed Value of this property is:

The Uniform Percentage of Value used to establish assessments in your municipality was:

The assessor estimates the Full Market Value of this property as of July 1, 2012 was:

If you feel your assessment is too high, you have the right to seek a reduction in the future. For further information,

please talk to your assessor or go to www.cattco.org/real_property. Please note that the period for filing complaints on the above assessment has passed.

Value Tax Purpose Full Value Estimate Value Exemption Exemption Tax Purpose Full Value Estimate

PROPERTY TAXES <u>Taxing Purpose</u>	Total Tax Levy	% Change From <u>Prior Year</u>	Taxable Assessed Value or Units	Rates per \$1000 or per Unit	Tax Amount
County Tax - 2014	1,022,579	5.0	47,400.00	13.406789	635.48
Medicaid	600,078	-2.0	47,400.00	7.867488	372.92
Town Tax - 2014	414,872	36.5	47,400.00	5.419489	256.88
West Valley Fire TOTAL	167,093	0.0	47,400.00	2.094571	99.28
If 65 or over, and this is your pri	mary residence, you may be				
eligible for a Sr. Citizen exempti	on. You must apply by 3/1.				
For more information, call your	ossessor at 716/042 6016				

For more information, call your assessor at 716/942-6016 Town Clerk/Tax Collector Office has been moved to the Front of the building. Please use front door.

Property description(s): 30,31,38,39,5-6

PENALTY SCHEDULE	Penalty/Interest	<u>Amount</u>	Total Due	7
Due By: 01/31/2014	0.00	1,364.56	1,364.56	
02/28/2014	13.65	1,364.56	1,378.21	
03/31/2014	27.29	1,364.56	1,391.85	

TOTAL TAXES DUE

\$1,364.56

Apply For Third Party Notification By: 11/30/2014

9547 Stady Rd

CHECK BOX [] AND RETURN ENTIRE BILL FOR RECEIPT

2014 TOWN & COUNTY TAXES RECEIVER'S STUB Ashford Town of: School: West Valley Central

Pay By: 01/31/2014 0.00 1.364.56 1.364.56 02/28/2014 13.65 1,364.56 1,378.21 03/31/2014 27.29 1,364.56 1,391.85

Troidl Brian A Troidl Jeanette A 9547 Stady Rd West Valley, NY 14171

Property Address:



Bill No. 001246 042200 29.001-1-5.6

Bank Code

TOTAL TAXES DUE

\$1,364.56

* For Fiscal Year 01/01/2014 to 12/31/2014

* Warrant Date 12/11/2013

Bill No. Sequence No.

42.30

001247 1078

Page No. 1 of 1

MAKE CHECKS PAYABLE TO:

Patricia R Dashnaw, Tax Coll

West Valley, NY 14171

716-942-6016 ext 8

PO Box 306

TO PAY IN PERSON

Ashford Community Center 9377 Route 240 West Valley Jan Tu/Th 8-5 W 5-7 Sat 9-11

Feb Tu 8-2 Th 12-5 Mar Tu 8-2 Th 12-5

Troidl Craig Troidl Brian A 163 Adam St

Tonawanda, NY 14150

SWIS S/B/L ADDRESS & LEGAL DESCRIPTION & CK DIGIT

20.003-1-14 042200 Address: Stady Rd Town of: Ashford

School: West Valley Central

NYS Tax & Finance School District Code:

26,400

62.00

42.581

323 - Vacant rural Roll Sect. 1

Parcel Acreage: 0600

Account No.

Estimated State Aid:

Bank Code

CNTY 19,991,024

TOWN 144,476

PROPERTY TAXPAYER'S BILL OF RIGHTS

The Total Assessed Value of this property is:

The Uniform Percentage of Value used to establish assessments in your municipality was: The assessor estimates the Full Market Value of this property as of July 1, 2012 was:

If you feel your assessment is too high, you have the right to seek a reduction in the future. For further information, please talk to your assessor or go to www.cattco.org/real_property. Please note that the period for filing complaints on the above assessment has passed.

Value Tax Purpose Full Value Estimate Value Exemption Exemption Tax Purpose Full Value Estimate

PROPERTY TAXES <u>Taxing Purpose</u>	Total Tax Levy	% Change From <u>Prior Year</u>	Taxable Assessed Value or Units	Rates per \$1000 or per Unit	Tax Amount
County Tax - 2014	1,022,579	5.0	26,400.00	13.406789	353.94
Medicaid	600,078	-2.0	26,400.00	7.867488	207.70
Town Tax - 2014	414,872	36.5	26,400.00	5.419489	143.07
West Valley Fire TOTAL	167,093	0.0	26,400.00	2.094571	55.30
If 65 or over, and this is your primary residence, you may be					
eligible for a Sr. Citizen exemption. You must apply by 3/1.					
For more information, call your assessor at 716/942-6016					
Town Clerk/Tax Collector Office	has been moved to the				

Property description(s): 31 05 06

Front of the building. Please use front door.

Penaity/Interest	Amount	<u> 1 otal Due</u>
0.00	760.01	760.01
7.60	760.01	767.61
15.20	760.01	775.21
	0.00 7.60	0.00 760.01 7.60 760.01

TOTAL TAXES DUE

\$760.01

Apply For Third Party Notification By: 11/30/2014

CHECK BOX [] AND RETURN ENTIRE BILL FOR RECEIPT

Bill No. 001247 2014 TOWN & COUNTY TAXES 042200 RECEIVER'S STUB 20.003-1-14 Ashford Town of: Pay By: 01/31/2014 **Bank Code** 0.00 760.01 760.01 School: West Valley Central 02/28/2014 7.60 760.01 767.61 Property Address: Stady Rd TOTAL TAXES DUE 03/31/2014 15.20 760.01 775.21 \$760.01

Troidl Craig Troidl Brian A 163 Adam St Tonawanda, NY 14150



* For Fiscal Year 01/01/2014 to 12/31/2014

* Warrant Date 12/11/2013

Bill No. Sequence No.

001248

Page No.

1079 1 of 1

MAKE CHECKS PAYABLE TO:

Patricia R Dashnaw, Tax Coll PO Box 306

West Valley, NY 14171

716-942-6016 ext 8

TO PAY IN PERSON

Ashford Community Center 9377 Route 240 West Valley Jan Tu/Th 8-5 W 5-7 Sat 9-11 Feb Tu 8-2 Th 12-5

Mar Tu 8-2 Th 12-5

Turlington Christina L 9270 Stady Rd West Valley, NY 14171

SWIS S/B/L ADDRESS & LEGAL DESCRIPTION & CK DIGIT

29.001-1-15 042200 Address: 9270 Stady Rd Town of: Ashford

School: West Valley Central

NYS Tax & Finance School District Code:

47,500

62.00

76,613

Tax Purpose

210 - 1 Family Res Roll Sect. 1 **Parcel Dimensions:** 195.00 X 224.00

Account No.

Bank Code

Estimated State Aid:

Value

CNTY 19,991,024

TOWN 144,476

Full Value Estimate

PROPERTY TAXPAYER'S BILL OF RIGHTS The Total Assessed Value of this property is:

The Uniform Percentage of Value used to establish assessments in your municipality was: The assessor estimates the Full Market Value of this property as of July 1, 2012 was:

Full Value Estimate

If you feel your assessment is too high, you have the right to seek a reduction in the future. For further information, please talk to your assessor or go to www.cattco.org/real_property. Please note that the period for filing complaints on the above assessment has passed.

Value Tax Purpose Exemption

Exemption

PROPERTY TAXE <u>Taxing Purpose</u>	<u>S</u>	Total Tax Levy	% Change From <u>Prior Year</u>	Taxable Assessed Value or Units	Rates per \$1000 or per Unit	Tax Amount		
County Tax - 2014		1,022,579	5.0	47,500.00	13.406789	636.82		
Medicaid		600,078	-2.0	47,500.00	7.867488	373.71		
Town Tax - 2014		414,872	36.5	47,500.00	5.419489	257.43		
School Relevy						1,225.32		
West Valley Fire	TOTAL	167,093	0.0	47,500.00	2.094571	99.49		
If 65 or over, and this	If 65 or over, and this is your primary residence, you may be							
eligible for a Sr. Citizen exemption. You must apply by 3/1.								

For more information, call your assessor at 716/942-6016 Town Clerk/Tax Collector Office has been moved to the Front of the building. Please use front door.

Taxes from one or more prior levies remain due and owing as of 12/10/12. For payment information contact the County Treasurers

Office at 716/701-3296 or 716/938-2290.

Property description(s): 30 05 06

PENALTY SCHEDULE	Penalty/Interest	Amount	Total Due	TOTAL TAVECDIE
Due By: 01/31/2014	0.00	2,592.77	2,592.77	TOTAL TAXES DUE
02/28/2014	25.93	2,592.77	2,618.70	
03/31/2014	51.86	2,592.77	2,644.63	

\$2,592.77

** Prior Taxes Due **

Apply For Third Party Notification By: 11/30/2014

CHECK BOX [] AND RETURN ENTIRE BILL FOR RECEIPT

Bill No. 001248 2014 TOWN & COUNTY TAXES 042200 29.001-1-15 RECEIVER'S STUB Ashford Town of: Pay By: 01/31/2014 **Bank Code** 0.00 2,592,77 2,592,77 School: West Valley Central 02/28/2014 25.93 2,592.77 2,618.70 Property Address: 9270 Stady Rd TOTAL TAXES DUE 03/31/2014 51.86 2,592.77 2,644.63 \$2,592,77

Turlington Christina L 9270 Stady Rd

West Valley, NY 14171



* For Fiscal Year 01/01/2014 to 12/31/2014

* Warrant Date 12/11/2013

Bill No. Sequence No.

001249 1080 1 of 1

Page No.

MAKE CHECKS PAYABLE TO:

Patricia R Dashnaw, Tax Coll PO Box 306

West Valley, NY 14171

716-942-6016 ext 8

TO PAY IN PERSON Ashford Community Center 9377 Route 240 West Valley Jan Tu/Th 8-5 W 5-7 Sat 9-11

Feb Tu 8-2 Th 12-5 Mar Tu 8-2 Th 12-5

Turner Audrey R

Donald A Turner PO Box 179

Brocton, NY 14716-0179

SWIS S/B/L ADDRESS & LEGAL DESCRIPTION & CK DIGIT

29.011-2-28.1 042200

Address: Nys Rte 240 Town of: Ashford

School: West Valley Central

NYS Tax & Finance School District Code:

314 - Rural vac<10 Roll Sect. 1 **Parcel Dimensions:** 180.00 X 184.15

Account No.

Bank Code

CNTY 19,991,024 **Estimated State Aid:**

62.00

500

806

TOWN 144,476

PROPERTY TAXPAYER'S BILL OF RIGHTS

The Total Assessed Value of this property is:

The Uniform Percentage of Value used to establish assessments in your municipality was:

The assessor estimates the Full Market Value of this property as of July 1, 2012 was:

If you feel your assessment is too high, you have the right to seek a reduction in the future. For further information, please talk to your assessor or go to www.cattco.org/real_property. Please note that the period for filing complaints on the above assessment has passed.

Value Tax Purpose Full Value Estimate Value Exemption Exemption Tax Purpose Full Value Estimate

PROPERTY TAXES Taxing Purpose	_	Total Tax Levy	% Change From <u>Prior Year</u>	Taxable Assessed Value or Units	Rates per \$1000 or per Unit	Tax Amount
County Tax - 2014		1,022,579	5.0	500.00	13.406789	6.70
Medicaid		600,078	-2.0	500.00	7.867488	3.93
Town Tax - 2014		414,872	36.5	500.00	5.419489	2.71
West Valley Fire	TOTAL	167,093	0.0	500.00	2.094571	1.05
West Valley Light	TOTAL	9,239	0.0	500.00	.743235	0.37
If 65 or over, and this	is your prima	ry residence, you may be				

eligible for a Sr. Citizen exemption. You must apply by 3/1. For more information, call your assessor at 716/942-6016 Town Clerk/Tax Collector Office has been moved to the Front of the building. Please use front door.

Property description(s): 14 05 06

F7(-): - :					
PENALTY SCHEDULE	Penalty/Interest	Amount	Total Due	TOTAL TAXES DUE	\$14.76
Due By: 01/31/2014	0.00	14.76	14.76	IOIAL TAXES DUE	\$14.70
02/28/2014	0.15	14.76	14.91		
03/31/2014	0.30	14.76	15.06		

Apply For Third Party Notification By: 11/30/2014

CHECK BOX [] AND RETURN ENTIRE BILL FOR RECEIPT

Bill No. 001249 2014 TOWN & COUNTY TAXES 042200 29.011-2-28.1 RECEIVER'S STUB Ashford Town of: 14.76 Bank Code Pay By: 01/31/2014 0.00 14.76 School: West Valley Central 02/28/2014 0.15 14.76 14.91 Property Address: Nys Rte 240 TOTAL TAXES DUE 03/31/2014 14.76 15.06 0.30 \$14.76

Turner Audrey R Donald A Turner PO Box 179 Brocton, NY 14716-0179



* For Fiscal Year 01/01/2014 to 12/31/2014

* Warrant Date 12/11/2013

Bill No. Sequence No.

001250

Page No.

1081 1 of 1

MAKE CHECKS PAYABLE TO:

Patricia R Dashnaw, Tax Coll

PO Box 306

West Valley, NY 14171

716-942-6016 ext 8

TO PAY IN PERSON

Ashford Community Center 9377 Route 240 West Valley Jan Tu/Th 8-5 W 5-7 Sat 9-11

Feb Tu 8-2 Th 12-5 Mar Tu 8-2 Th 12-5

Turner Barry 10122 Dutch Hill Rd West Valley, NY 14171 SWIS S/B/L ADDRESS & LEGAL DESCRIPTION & CK DIGIT

19.002-1-27.2 042200

Address: 10122 Dutch Hill Rd

Town of: Ashford

West Valley Central School:

NYS Tax & Finance School District Code:

65.500

62.00

105.645

240 - Rural res Roll Sect. 1

45.26

Parcel Acreage:

Account No. 0858

Bank Code

CNTY 19,991,024 **Estimated State Aid:**

TOWN 144,476

PROPERTY TAXPAYER'S BILL OF RIGHTS

The Total Assessed Value of this property is:

The Uniform Percentage of Value used to establish assessments in your municipality was: The assessor estimates the Full Market Value of this property as of July 1, 2012 was:

If you feel your assessment is too high, you have the right to seek a reduction in the future. For further information, please talk to your assessor or go to www.cattco.org/real_property. Please note that the period for filing complaints

on the above assessment has passed.

For more information, call your assessor at 716/942-6016 Town Clerk/Tax Collector Office has been moved to the

Front of the building. Please use front door.

Value Tax Purpose Full Value Estimate Value Exemption Exemption Tax Purpose Full Value Estimate

PROPERTY TAXES <u>Taxing Purpose</u>	Total Tax Levy	% Change From <u>Prior Year</u>	Taxable Assessed Value or Units	Rates per \$1000 or per Unit	Tax Amount	
County Tax - 2014	1,022,579	5.0	65,500.00	13.406789	878.14	
Medicaid	600,078	-2.0	65,500.00	7.867488	515.32	
Town Tax - 2014	414,872	36.5	65,500.00	5.419489	354.98	
West Valley Fire TOTAL	167,093	0.0	65,500.00	2.094571	137.19	
If 65 or over, and this is your primary residence, you may be						
eligible for a Sr. Citizen exemption.	You must apply by 3/1.					

Property description(s): 71 06 06

Penalty/Interest	Amount	<u> 1 otai Due</u>
0.00	1,885.63	1,885.63
18.86	1,885.63	1,904.49
37.71	1,885.63	1,923.34
	0.00 18.86	0.00 1,885.63 18.86 1,885.63

TOTAL TAXES DUE

37.71

\$1,885.63

001250

\$1,885.63

Apply For Third Party Notification By: 11/30/2014

1,923.34

CHECK BOX [] AND RETURN ENTIRE BILL FOR RECEIPT

Bill No. 2014 TOWN & COUNTY TAXES 042200 19.002-1-27.2 RECEIVER'S STUB Town of: Ashford Pay By: 01/31/2014 **Bank Code** 0.00 1.885.63 1.885.63 School: West Valley Central 02/28/2014 18.86 1,885.63 1,904.49 Property Address: 10122 Dutch Hill Rd TOTAL TAXES DUE

03/31/2014

Turner Barry 10122 Dutch Hill Rd West Valley, NY 14171

1,885.63

* For Fiscal Year 01/01/2014 to 12/31/2014

* Warrant Date 12/11/2013

Bill No. Sequence No.

1.03

001251

1082

Page No. 1 of 1

MAKE CHECKS PAYABLE TO:

Patricia R Dashnaw, Tax Coll

PO Box 306 West Valley, NY 14171

716-942-6016 ext 8

TO PAY IN PERSON

Ashford Community Center 9377 Route 240 West Valley Jan Tu/Th 8-5 W 5-7 Sat 9-11

Feb Tu 8-2 Th 12-5 Mar Tu 8-2 Th 12-5

Turner Donald A Turner Chantell R PO Box 111

West Valley, NY 14171

SWIS S/B/L ADDRESS & LEGAL DESCRIPTION & CK DIGIT

29.011-2-28.2 042200

Address: 5374 Ashford Hollow Rd

Town of: Ashford

West Valley Central School:

NYS Tax & Finance School District Code:

36,400

62.00

270 - Mfg housing Roll Sect. 1

Parcel Acreage: Account No.

Bank Code

Estimated State Aid:

CNTY 19,991,024

TOWN 144,476

PROPERTY TAXPAYER'S BILL OF RIGHTS

The Total Assessed Value of this property is:

The Uniform Percentage of Value used to establish assessments in your municipality was:

The assessor estimates the Full Market Value of this property as of July 1, 2012 was:

58,710 If you feel your assessment is too high, you have the right to seek a reduction in the future. For further information, please talk to your assessor or go to www.cattco.org/real_property. Please note that the period for filing complaints

on the above assessment has passed.

Value Tax Purpose Full Value Estimate Value Exemption Exemption Tax Purpose Full Value Estimate

PROPERTY TAXES		% Change From	Taxable Assessed Value or Units	Rates per \$1000	
Taxing Purpose	Total Tax Levy	Prior Year		or per Unit	Tax Amount
County Tax - 2014	1,022,579	5.0	36,400.00	13.406789	488.01
Medicaid	600,078	-2.0	36,400.00	7.867488	286.38
Town Tax - 2014	414,872	36.5	36,400.00	5.419489	197.27
School Relevy					755.10
West Valley Fire TOTA	L 167,093	0.0	36,400.00	2.094571	76.24
West Valley Light TOTA	L 9,239	0.0	36,400.00	.743235	27.05
If 65 or over, and this is your	primary residence, you may be				

eligible for a Sr. Citizen exemption. You must apply by 3/1. For more information, call your assessor at 716/942-6016 Town Clerk/Tax Collector Office has been moved to the Front of the building. Please use front door.

Property description(s): 14 05 06

PENALTY SCHEDULE		Penalty/Interest	Amount	Total Due	
Due By:	01/31/2014	0.00	1,830.05	1,830.05	
	02/28/2014	18.30	1,830.05	1,848.35	
	03/31/2014	36.60	1,830.05	1,866.65	

TOTAL TAXES DUE

\$1,830.05

Apply For Third Party Notification By: 11/30/2014

CHECK BOX [] AND RETURN ENTIRE BILL FOR RECEIPT

2014 TOWN & COUNTY TAXES RECEIVER'S STUB

03/31/2014

Pay By: 01/31/2014 0.00 1.830.05 02/28/2014 18.30 1,830.05 36.60

1.830.05 1,848.35 1,866.65

Bill No. 001251 042200 29.011-2-28.2

Bank Code

TOTAL TAXES DUE

\$1,830.05

Turner Donald A Turner Chantell R PO Box 111 West Valley, NY 14171

Town of:

School:

Property Address:

Ashford

West Valley Central

5374 Ashford Hollow Rd



1,830.05

* For Fiscal Year 01/01/2014 to 12/31/2014

* Warrant Date 12/11/2013

Bill No. Sequence No.

001252 1083 1 of 1

Page No.

MAKE CHECKS PAYABLE TO:

Patricia R Dashnaw, Tax Coll PO Box 306

West Valley, NY 14171

716-942-6016 ext 8

TO PAY IN PERSON

Ashford Community Center 9377 Route 240 West Valley Jan Tu/Th 8-5 W 5-7 Sat 9-11 Feb Tu 8-2 Th 12-5

Mar Tu 8-2 Th 12-5

Turner Randy K Hinman Elaine 9214 NYS Route 219 West Valley, NY 14171

SWIS S/B/L ADDRESS & LEGAL DESCRIPTION & CK DIGIT

28.002-1-39.1 042200 Address: Ahrens Rd Town of: Ashford

West Valley Central School:

NYS Tax & Finance School District Code:

322 - Rural vac>10 Roll Sect. 1 46.00

Parcel Acreage: Account No.

Bank Code

CNTY 19,991,024 **Estimated State Aid:** 22,600

TOWN 144,476

PROPERTY TAXPAYER'S BILL OF RIGHTS

The Total Assessed Value of this property is:

The Uniform Percentage of Value used to establish assessments in your municipality was: 62.00 The assessor estimates the Full Market Value of this property as of July 1, 2012 was: 36,452

If you feel your assessment is too high, you have the right to seek a reduction in the future. For further information, please talk to your assessor or go to www.cattco.org/real_property. Please note that the period for filing complaints on the above assessment has passed.

Exemption	Value	Tax Purpose	Full Value Estimate	<u>Exemption</u>	Value	Tax Purpose	Full Value Estimate
-----------	-------	-------------	---------------------	------------------	-------	-------------	---------------------

PROPERTY TAXES	<u>S</u>		% Change From	Taxable Assessed Value or Units	Rates per \$1000	
Taxing Purpose		Total Tax Levy	Prior Year		or per Unit	Tax Amount
County Tax - 2014		1,022,579	5.0	22,600.00	13.406789	302.99
Medicaid		600,078	-2.0	22,600.00	7.867488	177.81
Town Tax - 2014		414,872	36.5	22,600.00	5.419489	122.48
West Valley Fire	TOTAL	167,093	0.0	22,600.00	2.094571	47.34
If 65 or over, and this	is your prima	ry residence, you may be				
eligible for a Sr. Citiz	en exemption.	You must apply by 3/1.				
For more information, call your assessor at 716/942-6016						
Town Clerk/Tax Collector Office has been moved to the						
Front of the building.	Please use fro	ont door.				

Property description(s): 61/62 05 06

renaity/interest	Amount	1 otal Due	
0.00	650.62	650.62	
6.51	650.62	657.13	
13.01	650.62	663.63	
	0.00 6.51	6.51 650.62	0.00 650.62 650.62 6.51 650.62 657.13

TOTAL TAXES DUE

\$650.62

Apply For Third Party Notification By: 11/30/2014

CHECK BOX [] AND RETURN ENTIRE BILL FOR RECEIPT

Bill No. 001252 2014 TOWN & COUNTY TAXES 042200 28.002-1-39.1 RECEIVER'S STUB Ashford Town of: 650.62 Bank Code Pay By: 01/31/2014 0.00 650.62 School: West Valley Central 02/28/2014 6.51 650.62 657.13 Property Address: Ahrens Rd TOTAL TAXES DUE 03/31/2014 13.01 650.62 663.63 \$650.62

Turner Randy K Hinman Elaine 9214 NYS Route 219 West Valley, NY 14171



* For Fiscal Year 01/01/2014 to 12/31/2014

* Warrant Date 12/11/2013

Bill No. Sequence No.

001253

Page No. 1 of 1

1084

MAKE CHECKS PAYABLE TO:

Patricia R Dashnaw, Tax Coll PO Box 306

West Valley, NY 14171

716-942-6016 ext 8

TO PAY IN PERSON

Ashford Community Center 9377 Route 240 West Valley Jan Tu/Th 8-5 W 5-7 Sat 9-11 Feb Tu 8-2 Th 12-5

Mar Tu 8-2 Th 12-5

Turner Randy K Hinman Elaine 9214 US Rte 219 West Valley, NY 14171

SWIS S/B/L ADDRESS & LEGAL DESCRIPTION & CK DIGIT

28.007-1-7 042200 Address: 9214 US Rte 219

Town of: Ashford

West Valley Central School:

NYS Tax & Finance School District Code:

210 - 1 Family Res Roll Sect. 1 **Parcel Dimensions:** 191.00 X 109.43

Account No.

Bank Code

CNTY 19,991,024 **Estimated State Aid:**

49,300

62.00

79.516

TOWN 144,476

PROPERTY TAXPAYER'S BILL OF RIGHTS

The Total Assessed Value of this property is:

The Uniform Percentage of Value used to establish assessments in your municipality was: The assessor estimates the Full Market Value of this property as of July 1, 2012 was:

If you feel your assessment is too high, you have the right to seek a reduction in the future. For further information,

please talk to your assessor or go to www.cattco.org/real_property. Please note that the period for filing complaints on the above assessment has passed.

Value Tax Purpose Full Value Estimate Value Exemption Exemption Tax Purpose Full Value Estimate

PROPERTY TAXES <u>Taxing Purpose</u>	Total Tax Levy	% Change From <u>Prior Year</u>	Taxable Assessed Value or Units	Rates per \$1000 or per Unit	Tax Amount
County Tax - 2014	1,022,579	5.0	49,300.00	13.406789	660.95
Medicaid	600,078	-2.0	49,300.00	7.867488	387.87
Town Tax - 2014	414,872	36.5	49,300.00	5.419489	267.18
West Valley Fire TOTAL	167,093	0.0	49,300.00	2.094571	103.26
Ashford Light TOTAL	2,311	0.0	49,300.00	.560332	27.62
If 65 or over, and this is your primary	y residence, you may be				

eligible for a Sr. Citizen exemption. You must apply by 3/1. For more information, call your assessor at 716/942-6016 Town Clerk/Tax Collector Office has been moved to the Front of the building. Please use front door.

Property description(s): 54 05 06

PENALTY SCHEDULE	Penalty/Interest	Amount	Total Due	TOTAL TA
Due By: 01/31/2014	0.00	1,446.88	1,446.88	TOTAL TA
02/28/2014	14.47	1,446.88	1,461.35	
03/31/2014	28.94	1,446.88	1,475.82	

AXES DUE

\$1,446.88

Apply For Third Party Notification By: 11/30/2014

West Valley Central

9214 US Rte 219

CHECK BOX [] AND RETURN ENTIRE BILL FOR RECEIPT

2014 TOWN & COUNTY TAXES RECEIVER'S STUB Ashford Town of:

Pay By: 01/31/2014 0.00 1,446.88 02/28/2014 14.47 1,446.88

1,446.88 1,461.35 03/31/2014 28.94 1,446.88 1,475.82

042200 28.007-1-7 **Bank Code**

001253

Bill No.

TOTAL TAXES DUE \$1,446.88

Turner Randy K Hinman Elaine 9214 US Rte 219 West Valley, NY 14171

School:

Property Address:



* For Fiscal Year 01/01/2014 to 12/31/2014

* Warrant Date 12/11/2013

Bill No. Sequence No.

78.70

001254 1085

Page No. 1 of 1

MAKE CHECKS PAYABLE TO:

Patricia R Dashnaw, Tax Coll PO Box 306

716-942-6016 ext 8

West Valley, NY 14171

TO PAY IN PERSON

Ashford Community Center 9377 Route 240 West Valley Jan Tu/Th 8-5 W 5-7 Sat 9-11

Feb Tu 8-2 Th 12-5 Mar Tu 8-2 Th 12-5

Turner Richard D Turner Joyce 10380 Edies Rd Springville, NY 14141 SWIS S/B/L ADDRESS & LEGAL DESCRIPTION & CK DIGIT

19.002-1-6.1 042200 Address: 10380 Edies Rd

Town of: Ashford

West Valley Central School:

NYS Tax & Finance School District Code:

83.300

62.00

134.355

240 - Rural res Roll Sect. 1

Parcel Acreage: Account No. 0769

Bank Code

Estimated State Aid:

CNTY 19,991,024

TOWN 144,476

PROPERTY TAXPAYER'S BILL OF RIGHTS

The Total Assessed Value of this property is:

The Uniform Percentage of Value used to establish assessments in your municipality was: The assessor estimates the Full Market Value of this property as of July 1, 2012 was:

If you feel your assessment is too high, you have the right to seek a reduction in the future. For further information, please talk to your assessor or go to www.cattco.org/real_property. Please note that the period for filing complaints

on the above assessment has passed.

For more information, call your assessor at 716/942-6016 Town Clerk/Tax Collector Office has been moved to the

Value Tax Purpose Full Value Estimate Value Exemption Exemption Tax Purpose Full Value Estimate

PROPERTY TAXES Taxing Purpose	Total Tax Levy	% Change From Prior Year	Taxable Assessed Value or Units	Rates per \$1000 or per Unit	Tax Amount		
Tuning Turpose	Total Tax Devy	THOI TCUI		or per cine	Tun i iniount		
County Tax - 2014	1,022,579	5.0	83,300.00	13.406789	1,116.79		
Medicaid	600,078	-2.0	83,300.00	7.867488	655.36		
Town Tax - 2014	414,872	36.5	83,300.00	5.419489	451.44		
West Valley Fire TOTAL	167,093	0.0	83,300.00	2.094571	174.48		
If 65 or over, and this is your primary residence, you may be							
eligible for a Sr. Citizen exemption	You must apply by 3/1.						
•							

Property description(s): 76 06 06

Front of the building. Please use front door.

Penaity/Interest	<u>Amount</u>	<u> 1 otal Due</u>
0.00	2,398.07	2,398.07
23.98	2,398.07	2,422.05
47.96	2,398.07	2,446.03
	0.00 23.98	0.00 2,398.07 23.98 2,398.07

TOTAL TAXES DUE

\$2,398.07

Apply For Third Party Notification By: 11/30/2014

Ashford

West Valley Central

10380 Edies Rd

CHECK BOX [] AND RETURN ENTIRE BILL FOR RECEIPT

2014 TOWN & COUNTY TAXES RECEIVER'S STUB

Pay By: 01/31/2014 0.00 2,398.07 2,398.07 02/28/2014 23.98 2,398.07 03/31/2014 47.96 2,398.07

2,422.05 2,446.03 042200 19.002-1-6.1

Bank Code

Bill No.

TOTAL TAXES DUE \$2,398.07

001254

Turner Richard D Turner Jovce 10380 Edies Rd Springville, NY 14141

Town of:

School:

Property Address:



* For Fiscal Year 01/01/2014 to 12/31/2014

* Warrant Date 12/11/2013

Bill No. Sequence No.

001258 1086

Page No.

1 of 1

MAKE CHECKS PAYABLE TO:

Patricia R Dashnaw, Tax Coll PO Box 306

716-942-6016 ext 8

West Valley, NY 14171

TO PAY IN PERSON

Ashford Community Center 9377 Route 240 West Valley Jan Tu/Th 8-5 W 5-7 Sat 9-11 Feb Tu 8-2 Th 12-5 Mar Tu 8-2 Th 12-5

Underberg Gregory L Edwards Julia A 20 Evergreen St Saratoga Springs, NY 12866-0822

SWIS S/B/L ADDRESS & LEGAL DESCRIPTION & CK DIGIT

28.002-1-35 042200 Address: Ahrens Rd Town of: Ashford

West Valley Central School:

NYS Tax & Finance School District Code:

323 - Vacant rural Roll Sect. 1 49.10

Parcel Acreage: Account No.

Bank Code

CNTY 19,991,024 **Estimated State Aid:**

TOWN 144,476

PROPERTY TAXPAYER'S BILL OF RIGHTS The Total Assessed Value of this property is:

Town Clerk/Tax Collector Office has been moved to the

Front of the building. Please use front door.

23,300 The Uniform Percentage of Value used to establish assessments in your municipality was: 62.00 The assessor estimates the Full Market Value of this property as of July 1, 2012 was: 37.581

If you feel your assessment is too high, you have the right to seek a reduction in the future. For further information, please talk to your assessor or go to www.cattco.org/real_property. Please note that the period for filing complaints on the above assessment has passed.

Value Tax Purpose Full Value Estimate Value Exemption Exemption Tax Purpose Full Value Estimate

PROPERTY TAXES Taxing Purpose	Total Tax Levy	% Change From <u>Prior Year</u>	Taxable Assessed Value or Units	Rates per \$1000 or per Unit	Tax Amount			
County Tax - 2014	1,022,579	5.0	23,300.00	13.406789	312.38			
Medicaid	600,078	-2.0	23,300.00	7.867488	183.31			
Town Tax - 2014	414,872	36.5	23,300.00	5.419489	126.27			
West Valley Fire TOT	AL 167,093	0.0	23,300.00	2.094571	48.80			
If 65 or over, and this is your primary residence, you may be								
eligible for a Sr. Citizen exemption. You must apply by 3/1.								
For more information, call your assessor at 716/942-6016								

PENALTY SCHEDULE	Penalty/Interest	Amount	Total Due	TOTAL TAXES DUE	\$670.76
Due By: 01/31/2014	0.00	670.76	670.76	IOIAL TAXES DUE	\$0/0./0
02/28/2014	6.71	670.76	677.47		
03/31/2014	13.42	670.76	684 18		

Apply For Third Party Notification By: 11/30/2014

CHECK BOX [] AND RETURN ENTIRE BILL FOR RECEIPT

Bill No. 001258 2014 TOWN & COUNTY TAXES 042200 RECEIVER'S STUB 28.002-1-35 Ashford Town of: Pay By: 01/31/2014 **Bank Code** 0.00 670.76 670.76 School: West Valley Central 02/28/2014 6.71 670.76 677.47 Property Address: Ahrens Rd TOTAL TAXES DUE 03/31/2014 670.76 684.18 13.42 \$670.76

Underberg Gregory L Edwards Julia A 20 Evergreen St Saratoga Springs, NY 12866-0822



* For Fiscal Year 01/01/2014 to 12/31/2014

* Warrant Date 12/11/2013

Bill No. Sequence No.

001261 1087

Page No.

1 of 1

MAKE CHECKS PAYABLE TO:

Patricia R Dashnaw, Tax Coll PO Box 306

West Valley, NY 14171

716-942-6016 ext 8

TO PAY IN PERSON

Ashford Community Center 9377 Route 240 West Valley Jan Tu/Th 8-5 W 5-7 Sat 9-11 Feb Tu 8-2 Th 12-5

Mar Tu 8-2 Th 12-5

Underhill Kevin 9161 Route 219 West Valley, NY 14171

SWIS S/B/L ADDRESS & LEGAL DESCRIPTION & CK DIGIT

28.002-1-21 042200 Address: 9161 Us Rte 219

Town of: Ashford

West Valley Central School:

NYS Tax & Finance School District Code:

26,200

62.00

42,258

210 - 1 Family Res Roll Sect. 1

Parcel Acreage: Account No.

Estimated State Aid:

Bank Code

2.62

CNTY 19,991,024 TOWN 144,476

PROPERTY TAXPAYER'S BILL OF RIGHTS

The Total Assessed Value of this property is:

The Uniform Percentage of Value used to establish assessments in your municipality was:

The assessor estimates the Full Market Value of this property as of July 1, 2012 was:

If you feel your assessment is too high, you have the right to seek a reduction in the future. For further information, please talk to your assessor or go to www.cattco.org/real_property. Please note that the period for filing complaints

on the above assessment has passed.

Town Clerk/Tax Collector Office has been moved to the

Front of the building. Please use front door.

Exemption	Value	Tax Purpose	Full Value Estimate	Exemption	Value	Tax Purpose	Full Value Estimate

PROPERTY TAXES Taxing Purpose	<u>S</u>	Total Tax Levy	% Change From <u>Prior Year</u>	Taxable Assessed Value or Units	Rates per \$1000 or per Unit	Tax Amount
County Tax - 2014		1,022,579	5.0	26,200.00	13.406789	351.26
Medicaid		600,078	-2.0	26,200.00	7.867488	206.13
Town Tax - 2014		414,872	36.5	26,200.00	5.419489	141.99
West Valley Fire	TOTAL	167,093	0.0	26,200.00	2.094571	54.88
Ashford Light	TOTAL	2,311	0.0	26,200.00	.560332	14.68
If 65 or over, and this	is your prima	ary residence, you may be				
eligible for a Sr. Citiz	en exemption	. You must apply by 3/1.				
For more information	call your ass	essor at 716/9/2-6016				

Property description(s): 53 05 06

PENALTY SCHEDULE	Penalty/Interest	Amount	Total Due
Due By: 01/31/2014	0.00	768.94	768.94
02/28/2014	7.69	768.94	776.63
03/31/2014	15.38	768.94	784.32

TOTAL TAXES DUE

15.38

\$768.94

001261

\$768.94

Apply For Third Party Notification By: 11/30/2014

784.32

CHECK BOX [] AND RETURN ENTIRE BILL FOR RECEIPT

Bill No. 2014 TOWN & COUNTY TAXES 042200 RECEIVER'S STUB 28.002-1-21 Ashford Town of: 768.94 Bank Code Pay By: 01/31/2014 0.00 768.94 School: West Valley Central 02/28/2014 7.69 768.94 776.63 Property Address: 9161 Us Rte 219 TOTAL TAXES DUE

03/31/2014

Underhill Kevin 9161 Route 219 West Valley, NY 14171



768.94

* For Fiscal Year 01/01/2014 to 12/31/2014

* Warrant Date 12/11/2013

Bill No. Sequence No.

001262

1 of 1

Page No.

1088

MAKE CHECKS PAYABLE TO:

Patricia R Dashnaw, Tax Coll PO Box 306

West Valley, NY 14171

716-942-6016 ext 8

TO PAY IN PERSON

Ashford Community Center 9377 Route 240 West Valley Jan Tu/Th 8-5 W 5-7 Sat 9-11 Feb Tu 8-2 Th 12-5

Mar Tu 8-2 Th 12-5

SWIS S/B/L ADDRESS & LEGAL DESCRIPTION & CK DIGIT

28.002-1-31 042200 Address: 9013 Us Rte 219

Town of: Ashford

West Valley Central School:

NYS Tax & Finance School District Code:

210 - 1 Family Res Roll Sect. 1 **Parcel Dimensions:** 125.00 X 300.00

Account No.

Bank Code

CNTY 19,991,024 **Estimated State Aid:**

52,000

62.00

83.871

TOWN 144,476

PROPERTY TAXPAYER'S BILL OF RIGHTS

Urf Beniamin

Busekist Christine 9013 Us Rte 219

West Valley, NY 14171

The Total Assessed Value of this property is:

For more information, call your assessor at 716/942-6016 Town Clerk/Tax Collector Office has been moved to the

The Uniform Percentage of Value used to establish assessments in your municipality was: The assessor estimates the Full Market Value of this property as of July 1, 2012 was:

If you feel your assessment is too high, you have the right to seek a reduction in the future. For further information, please talk to your assessor or go to www.cattco.org/real_property. Please note that the period for filing complaints on the above assessment has passed.

Value Tax Purpose Full Value Estimate Value Exemption Exemption Tax Purpose Full Value Estimate

PROPERTY TAXE	E <u>S</u>		% Change From	Taxable Assessed Value or Units	Rates per \$1000			
Taxing Purpose		Total Tax Levy	Prior Year		or per Unit	Tax Amount		
County Tax - 2014		1,022,579	5.0	52,000.00	13.406789	697.15		
Medicaid		600,078	-2.0	52,000.00	7.867488	409.11		
Town Tax - 2014		414,872	36.5	52,000.00	5.419489	281.81		
West Valley Fire	TOTAL	167,093	0.0	52,000.00	2.094571	108.92		
Ashford Light	TOTAL	2,311	0.0	52,000.00	.560332	29.14		
If 65 or over, and this is your primary residence, you may be								
eligible for a Sr. Citizen exemption. You must apply by 3/1.								

Property description(s): 53 05 06

Front of the building. Please use front door.

PENALTY SCHEDULE	Penaity/Interest	<u>Amount</u>	Total Due
Due By: 01/31/2014	0.00	1,526.13	1,526.13
02/28/2014	15.26	1,526.13	1,541.39
03/31/2014	30.52	1,526.13	1,556.65

TOTAL TAXES DUE

\$1,526.13

Apply For Third Party Notification By: 11/30/2014

CHECK BOX [] AND RETURN ENTIRE BILL FOR RECEIPT

Bill No. 001262 2014 TOWN & COUNTY TAXES 042200 RECEIVER'S STUB 28.002-1-31 Ashford Town of: Pay By: 01/31/2014 **Bank Code** 0.00 1.526.13 1,526.13 School: West Valley Central 02/28/2014 15.26 1,526.13 1,541.39 Property Address: 9013 Us Rte 219 TOTAL TAXES DUE 03/31/2014 30.52 1,526.13 1,556.65 \$1,526.13

Urf Benjamin Busekist Christine 9013 Us Rte 219 West Valley, NY 14171



* For Fiscal Year 01/01/2014 to 12/31/2014

* Warrant Date 12/11/2013

Bill No. Sequence No.

001263

Page No. 1 of 1

1089

MAKE CHECKS PAYABLE TO:

Patricia R Dashnaw, Tax Coll PO Box 306

West Valley, NY 14171

716-942-6016 ext 8

TO PAY IN PERSON Ashford Community Center

9377 Route 240 West Valley Jan Tu/Th 8-5 W 5-7 Sat 9-11

Feb Tu 8-2 Th 12-5 Mar Tu 8-2 Th 12-5

Vacinek Donna White Richard PO Box 304

Springville, NY 14141-0304

SWIS S/B/L ADDRESS & LEGAL DESCRIPTION & CK DIGIT

10.004-1-40 042200 Address: 6808 Peters Rd

Town of: Ashford

Griffith Institute School:

NYS Tax & Finance School District Code:

210 - 1 Family Res Roll Sect. 1 **Parcel Dimensions:** 155.00 X 125.00

Account No.

Bank Code

CNTY 19,991,024 **Estimated State Aid:**

46,400

62.00

74.839

TOWN 144,476

PROPERTY TAXPAYER'S BILL OF RIGHTS

The Total Assessed Value of this property is:

The Uniform Percentage of Value used to establish assessments in your municipality was: The assessor estimates the Full Market Value of this property as of July 1, 2012 was:

If you feel your assessment is too high, you have the right to seek a reduction in the future. For further information, please talk to your assessor or go to www.cattco.org/real_property. Please note that the period for filing complaints

on the above assessment has passed.

Exemption	Value	Tax Purpose	Full Value Estimate	Exemption	Value	Tax Purpose	Full Value Estimate
Exchiption	v aruc	Tux Turpose	I dii value Estillate	Excliption	v aruc	Tax Turpose	Tull value Estillate

PROPERTY TAXES <u>Taxing Purpose</u>	<u>T</u>	otal Tax Levy	% Change From <u>Prior Year</u>	Taxable Assessed Value or Units	Rates per \$1000 or per Unit	Tax Amount		
County Tax - 2014		1,022,579	5.0	46,400.00	13.406789	622.08		
Medicaid		600,078	-2.0	46,400.00	7.867488	365.05		
Town Tax - 2014		414,872	36.5	46,400.00	5.419489	251.46		
West Valley Fire	TOTAL	167,093	0.0	46,400.00	2.094571	97.19		
If 65 or over, and this is	s your primary res	idence, you may be						
eligible for a Sr. Citizen	eligible for a Sr. Citizen exemption. You must apply by 3/1.							
For more information, call your assessor at 716/942-6016								
Town Clerk/Tax Collec	tor Office has bee	en moved to the						

Property description(s): 73 06 06

Front of the building. Please use front door.

PENALTY SCHEDULE	renaity/interest	Amount	1 otal Due
Due By: 01/31/2014	0.00	1,335.78	1,335.78
02/28/2014	13.36	1,335.78	1,349.14
03/31/2014	26.72	1,335.78	1,362.50

TOTAL TAXES DUE

\$1,335.78

Apply For Third Party Notification By: 11/30/2014

CHECK BOX [] AND RETURN ENTIRE BILL FOR RECEIPT

Bill No. 001263 2014 TOWN & COUNTY TAXES 042200 RECEIVER'S STUB 10.004-1-40 Ashford Town of: Pay By: 01/31/2014 **Bank Code** 0.00 1.335.78 1,335.78 School: Griffith Institute 02/28/2014 13.36 1,335.78 1,349.14 6808 Peters Rd Property Address: TOTAL TAXES DUE 03/31/2014 26.72 1,335.78 1,362.50 \$1,335.78

Vacinek Donna White Richard PO Box 304 Springville, NY 14141-0304



* For Fiscal Year 01/01/2014 to 12/31/2014

* Warrant Date 12/11/2013

Bill No. Sequence No.

3.70

001264 1090 1 of 1

Page No.

MAKE CHECKS PAYABLE TO:

Patricia R Dashnaw, Tax Coll PO Box 306

West Valley, NY 14171

716-942-6016 ext 8

TO PAY IN PERSON

Ashford Community Center 9377 Route 240 West Valley Jan Tu/Th 8-5 W 5-7 Sat 9-11 Feb Tu 8-2 Th 12-5

Mar Tu 8-2 Th 12-5

Vacinek Richard PO Box 133

Springville, NY 14141

SWIS S/B/L ADDRESS & LEGAL DESCRIPTION & CK DIGIT

10.003-2-4.1 042200

Address: 7235 Henrietta Rd

Town of: Ashford

Griffith Institute School:

NYS Tax & Finance School District Code:

230 - 3 Family Res Roll Sect. 1

Parcel Acreage:

Account No.

Bank Code

CNTY 19,991,024 **Estimated State Aid:** 63,400

62.00

102,258

TOWN 144,476

PROPERTY TAXPAYER'S BILL OF RIGHTS

The Total Assessed Value of this property is:

The Uniform Percentage of Value used to establish assessments in your municipality was:

The assessor estimates the Full Market Value of this property as of July 1, 2012 was:

If you feel your assessment is too high, you have the right to seek a reduction in the future. For further information, please talk to your assessor or go to www.cattco.org/real_property. Please note that the period for filing complaints

on the above assessment has passed.

Value Tax Purpose Full Value Estimate Value Exemption Exemption Tax Purpose Full Value Estimate

PROPERTY TAXES Taxing Purpose	<u>Total Tax Levy</u>	% Change From <u>Prior Year</u>	Taxable Assessed Value or Units	Rates per \$1000 or per Unit	Tax Amount
County Tax - 2014	1,022,579	5.0	63,400.00	13.406789	849.99
Medicaid	600,078	-2.0	63,400.00	7.867488	498.80
Town Tax - 2014	414,872	36.5	63,400.00	5.419489	343.60
West Valley Fire TO	ΓAL 167,093	0.0	63,400.00	2.094571	132.80
If 65 or over, and this is yo	ur primary residence, you ma	y be			

eligible for a Sr. Citizen exemption. You must apply by 3/1. For more information, call your assessor at 716/942-6016 Town Clerk/Tax Collector Office has been moved to the Front of the building. Please use front door.

Property description(s): 41/55 06 07

PENALTY SCHEDULE	Penalty/Interest	Amount	Total Due	TOTAL TAYED DIE
Due By: 01/31/2014	0.00	1,825.19	1,825.19	TOTAL TAXES DUE
02/28/2014	18.25	1,825.19	1,843.44	
03/31/2014	36.50	1,825.19	1,861.69	

\$1,825.19

\$1,825.19

Apply For Third Party Notification By: 11/30/2014

CHECK BOX [] AND RETURN ENTIRE BILL FOR RECEIPT

Bill No. 001264 2014 TOWN & COUNTY TAXES 042200 10.003-2-4.1 RECEIVER'S STUB Ashford Town of: Pay By: 01/31/2014 **Bank Code** 0.00 1.825.19 1.825.19 School: Griffith Institute 02/28/2014 18.25 1,825.19 1,843.44 Property Address: TOTAL TAXES DUE 7235 Henrietta Rd 1,825.19 03/31/2014 1,861.69 36.50

Vacinek Richard PO Box 133 Springville, NY 14141



* For Fiscal Year 01/01/2014 to 12/31/2014

* Warrant Date 12/11/2013

Bill No. Sequence No.

001265 1091

Page No.

1 of 1

MAKE CHECKS PAYABLE TO:

Patricia R Dashnaw, Tax Coll PO Box 306

West Valley, NY 14171

716-942-6016 ext 8

TO PAY IN PERSON

Ashford Community Center 9377 Route 240 West Valley Jan Tu/Th 8-5 W 5-7 Sat 9-11

Feb Tu 8-2 Th 12-5 Mar Tu 8-2 Th 12-5

Vacinek Richard PO Box 133

Springville, NY 14141

SWIS S/B/L ADDRESS & LEGAL DESCRIPTION & CK DIGIT

10.003-2-11.1 042200

Address: 7235 Henrietta Rd

Town of: Ashford

Griffith Institute School:

NYS Tax & Finance School District Code:

79,700

62.00

128.548

270 - Mfg housing Roll Sect. 1

61.45

Parcel Acreage:

Account No.

Bank Code

Estimated State Aid:

CNTY 19,991,024

TOWN 144,476

PROPERTY TAXPAYER'S BILL OF RIGHTS

The Total Assessed Value of this property is:

The Uniform Percentage of Value used to establish assessments in your municipality was:

The assessor estimates the Full Market Value of this property as of July 1, 2012 was:

If you feel your assessment is too high, you have the right to seek a reduction in the future. For further information, please talk to your assessor or go to www.cattco.org/real_property. Please note that the period for filing complaints on the above assessment has passed.

Value Tax Purpose Full Value Estimate Value Exemption Exemption Tax Purpose Full Value Estimate

PROPERTY TAXES		% Change From	Taxable Assessed Value or Units	Rates per \$1000	
Taxing Purpose	Total Tax Levy	Prior Year		or per Unit	Tax Amount
County Tax - 2014	1,022,579	5.0	79,700.00	13.406789	1,068.52
Medicaid	600,078	-2.0	79,700.00	7.867488	627.04
Town Tax - 2014	414,872	36.5	79,700.00	5.419489	431.93
West Valley Fire TOTA	L 167,093	0.0	79,700.00	2.094571	166.94
If 65 or over, and this is your primary residence, you may be					
eligible for a Sr. Citizen even	ention You must apply by 3/1				

eligible for a Sr. Citizen exemption. You must apply by 3/1. For more information, call your assessor at 716/942-6016 Town Clerk/Tax Collector Office has been moved to the Front of the building. Please use front door.

Property description(s): 40/54 06 07

Penalty/Interest	Amount	Total Due
0.00	2,294.43	2,294.43
22.94	2,294.43	2,317.37
45.89	2,294.43	2,340.32
	0.00 22.94	0.00 2,294.43 22.94 2,294.43

TOTAL TAXES DUE

\$2,294.43

001265

\$2,294.43

042200 10.003-2-11.1

TOTAL TAXES DUE

Bill No.

Bank Code

Apply For Third Party Notification By: 11/30/2014

CHECK BOX [] AND RETURN ENTIRE BILL FOR RECEIPT

2014 TOWN & COUNTY TAXES RECEIVER'S STUB

Pay By: 01/31/2014 0.00 2,294,43 2,294,43 02/28/2014 22.94 2,294.43 2,317.37 03/31/2014 45.89 2,294.43 2,340.32

Vacinek Richard PO Box 133 Springville, NY 14141

Town of:

School:

Property Address:

Ashford

Griffith Institute

7235 Henrietta Rd



* For Fiscal Year 01/01/2014 to 12/31/2014

* Warrant Date 12/11/2013

Bill No. Sequence No.

12.45

001266 1092

Page No.

1 of 1

MAKE CHECKS PAYABLE TO:

Patricia R Dashnaw, Tax Coll PO Box 306

West Valley, NY 14171

716-942-6016 ext 8

TO PAY IN PERSON

Ashford Community Center 9377 Route 240 West Valley Jan Tu/Th 8-5 W 5-7 Sat 9-11 Feb Tu 8-2 Th 12-5

Mar Tu 8-2 Th 12-5

Vacinek Richard 9477 Bowen Rd East Otto, NY 14729

SWIS S/B/L ADDRESS & LEGAL DESCRIPTION & CK DIGIT

20.001-1-2.3 042200 Address: 5738 Heinz Rd Town of: Ashford

West Valley Central School:

NYS Tax & Finance School District Code:

47,900

62.00

77.258

240 - Rural res Roll Sect. 1

Parcel Acreage: 1499

Account No.

Estimated State Aid:

Bank Code

CNTY 19,991,024

TOWN 144,476

PROPERTY TAXPAYER'S BILL OF RIGHTS

The Total Assessed Value of this property is:

The Uniform Percentage of Value used to establish assessments in your municipality was:

The assessor estimates the Full Market Value of this property as of July 1, 2012 was:

If you feel your assessment is too high, you have the right to seek a reduction in the future. For further information, please talk to your assessor or go to www.cattco.org/real_property. Please note that the period for filing complaints on the above assessment has passed.

Value Tax Purpose Full Value Estimate Value Exemption Exemption Tax Purpose Full Value Estimate

PROPERTY TAXES	<u>S</u>		% Change From	Taxable Assessed Value or Units	Rates per \$1000		
Taxing Purpose		Total Tax Levy	Prior Year	Tunus Tabbesseu Vunue of China	or per Unit	Tax Amount	
County Tax - 2014		1,022,579	5.0	47,900.00	13.406789	642.19	
Medicaid		600,078	-2.0	47,900.00	7.867488	376.85	
Town Tax - 2014		414,872	36.5	47,900.00	5.419489	259.59	
West Valley Fire	TOTAL	167,093	0.0	47,900.00	2.094571	100.33	
If 65 or over, and this is your primary residence, you may be							
eligible for a Sr. Citizen exemption. You must apply by 3/1.							
For more information	For more information, call your assessor at 716/942-6016						

Property description(s): 50-6-6 BAR 2005

Town Clerk/Tax Collector Office has been moved to the

Front of the building. Please use front door.

Total Due	
,378.96	
,392.75	
,406.54	
l	

TOTAL TAXES DUE

\$1,378.96

Apply For Third Party Notification By: 11/30/2014

CHECK BOX [] AND RETURN ENTIRE BILL FOR RECEIPT

Bill No. 001266 2014 TOWN & COUNTY TAXES 042200 20.001-1-2.3 RECEIVER'S STUB Ashford Town of: Pay By: 01/31/2014 **Bank Code** 0.00 1.378.96 1.378.96 School: West Valley Central 02/28/2014 13.79 1,378.96 1,392.75 Property Address: 5738 Heinz Rd TOTAL TAXES DUE 03/31/2014 27.58 1,378.96 1,406.54 \$1,378.96

Vacinek Richard 9477 Bowen Rd East Otto, NY 14729



* For Fiscal Year 01/01/2014 to 12/31/2014

* Warrant Date 12/11/2013

Bill No. Sequence No.

001267

Page No.

1093 1 of 1

MAKE CHECKS PAYABLE TO:

Patricia R Dashnaw, Tax Coll PO Box 306

West Valley, NY 14171

716-942-6016 ext 8

TO PAY IN PERSON

Ashford Community Center 9377 Route 240 West Valley Jan Tu/Th 8-5 W 5-7 Sat 9-11

Feb Tu 8-2 Th 12-5 Mar Tu 8-2 Th 12-5

Vallon Justin Vallon Mary Lee 2 Tudor City New York, NY 10017 SWIS S/B/L ADDRESS & LEGAL DESCRIPTION & CK DIGIT

11.003-2-12.1 042200 Address: Nys Rte 240 Town of: Ashford

School: West Valley Central

NYS Tax & Finance School District Code:

322 - Rural vac>10 Roll Sect. 1

49.10

Parcel Acreage: Account No. 0856

Bank Code

CNTY 19,991,024 **Estimated State Aid:** 31,200

62.00

50.323

TOWN 144,476

PROPERTY TAXPAYER'S BILL OF RIGHTS

The Total Assessed Value of this property is:

The Uniform Percentage of Value used to establish assessments in your municipality was: The assessor estimates the Full Market Value of this property as of July 1, 2012 was:

If you feel your assessment is too high, you have the right to seek a reduction in the future. For further information, please talk to your assessor or go to www.cattco.org/real_property. Please note that the period for filing complaints

on the above assessment has passed.

Value Tax Purpose Full Value Estimate Value Exemption Exemption Tax Purpose Full Value Estimate

PROPERTY TAXES			% Change From	Taxable Assessed Value or Units	Rates per \$1000	
Taxing Purpose	<u>Total</u>	Tax Levy	Prior Year		or per Unit	Tax Amount
County Tax - 2014		1,022,579	5.0	31,200.00	13.406789	418.29
Medicaid		600,078	-2.0	31,200.00	7.867488	245.47
Town Tax - 2014		414,872	36.5	31,200.00	5.419489	169.09
West Valley Fire TC	OTAL	167,093	0.0	31,200.00	2.094571	65.35
If 65 or over, and this is yo	our primary residence	ce, you may be				
eligible for a Sr. Citizen ex	xemption. You mus	st apply by 3/1.				

For more information, call your assessor at 716/942-6016 Town Clerk/Tax Collector Office has been moved to the Front of the building. Please use front door.

Property description(s): 51/6/6

PENALTY SCHEDULE	Penalty/Interest	Amount	Total Due	TOTAL
Due By: 01/31/2014	0.00	898.20	898.20	TOTAL 7
02/28/2014	8.98	898.20	907.18	
03/31/2014	17.96	898.20	916.16	

TAXES DUE

\$898.20

Apply For Third Party Notification By: 11/30/2014

Ashford

Nys Rte 240

West Valley Central

CHECK BOX [] AND RETURN ENTIRE BILL FOR RECEIPT

2014 TOWN & COUNTY TAXES RECEIVER'S STUB

Pay By: 01/31/2014 0.00 898.20 898.20 02/28/2014 8.98 898.20 907.18 03/31/2014 17.96 898.20 916.16

TOTAL TAXES DUE

Bill No.

Bank Code

042200 11.003-2-12.1

\$898.20

001267

Vallon Justin Vallon Mary Lee 2 Tudor City New York, NY 10017

Town of:

School:

Property Address:



* For Fiscal Year 01/01/2014 to 12/31/2014

* Warrant Date 12/11/2013

Bill No. Sequence No.

40.65

001268 1094

Page No.

1 of 1

MAKE CHECKS PAYABLE TO:

Patricia R Dashnaw, Tax Coll PO Box 306

West Valley, NY 14171

716-942-6016 ext 8

TO PAY IN PERSON

Ashford Community Center 9377 Route 240 West Valley Jan Tu/Th 8-5 W 5-7 Sat 9-11 Feb Tu 8-2 Th 12-5 Mar Tu 8-2 Th 12-5

Van Buskirk Scott 9905 Rock Springs West Valley, NY 14171

SWIS S/B/L ADDRESS & LEGAL DESCRIPTION & CK DIGIT

19.004-2-2.1 042200 Address: Rock Springs Rd

Town of: Ashford

School: West Valley Central

NYS Tax & Finance School District Code:

17,700

62.00

28,548

322 - Rural vac>10 Roll Sect. 1

Parcel Acreage:

Account No. 0047

Bank Code

Estimated State Aid:

CNTY 19,991,024

TOWN 144,476

PROPERTY TAXPAYER'S BILL OF RIGHTS

The Total Assessed Value of this property is:

The Uniform Percentage of Value used to establish assessments in your municipality was: The assessor estimates the Full Market Value of this property as of July 1, 2012 was:

If you feel your assessment is too high, you have the right to seek a reduction in the future. For further information, please talk to your assessor or go to www.cattco.org/real_property. Please note that the period for filing complaints

on the above assessment has passed.

Exemption	<u>Value</u>	Tax Purpose	Full Value Estimate	Exemption	Value	Tax Purpose	Full Value Estimate
------------------	--------------	-------------	---------------------	------------------	-------	-------------	---------------------

PROPERTY TAXES Taxing Purpose	<u>Total Tax Levy</u>	% Change From <u>Prior Year</u>	Taxable Assessed Value or Units	Rates per \$1000 or per Unit	<u>Tax Amount</u>
County Tax - 2014	1,022,579	5.0	17,700.00	13.406789	237.30
Medicaid	600,078	-2.0	17,700.00	7.867488	139.25
Town Tax - 2014	414,872	36.5	17,700.00	5.419489	95.92
West Valley Fire TO	OTAL 167,093	0.0	17,700.00	2.094571	37.07
If 65 or over, and this is your primary residence, you may be					
eligible for a Sr. Citizen e	exemption. You must apply by 3/1.				
For more information, cal	l your assessor at 716/942-6016				
Town Clerk/Tax Collector	r Office has been moved to the				

Property description(s): 48 05 06

Front of the building. Please use front door.

PENALTY SCHEDULE	Penaity/Interest	<u>Amount</u>	Total Due
Due By: 01/31/2014	0.00	509.54	509.54
02/28/2014	5.10	509.54	514.64
03/31/2014	10.19	509.54	519.73

TOTAL TAXES DUE

\$509.54

Apply For Third Party Notification By: 11/30/2014

CHECK BOX [] AND RETURN ENTIRE BILL FOR RECEIPT

Bill No. 001268 2014 TOWN & COUNTY TAXES 042200 19.004-2-2.1 RECEIVER'S STUB Ashford Town of: Pay By: 01/31/2014 **Bank Code** 0.00 509.54 509.54 West Valley Central School: 02/28/2014 5.10 509.54 514.64 Property Address: Rock Springs Rd TOTAL TAXES DUE 03/31/2014 10.19 509.54 519.73 \$509.54

Van Buskirk Scott 9905 Rock Springs West Valley, NY 14171



* For Fiscal Year 01/01/2014 to 12/31/2014

* Warrant Date 12/11/2013

Bill No. Sequence No.

001269 1095 1 of 1

Page No.

MAKE CHECKS PAYABLE TO:

Patricia R Dashnaw, Tax Coll PO Box 306

716-942-6016 ext 8

West Valley, NY 14171

TO PAY IN PERSON

Ashford Community Center 9377 Route 240 West Valley Jan Tu/Th 8-5 W 5-7 Sat 9-11 Feb Tu 8-2 Th 12-5 Mar Tu 8-2 Th 12-5

Vant Janet L S. 9328 Route 240 West Valley, NY 14171

SWIS S/B/L ADDRESS & LEGAL DESCRIPTION & CK DIGIT

29.011-2-40 042200

Address: 9328 Nys Rte 240

Town of: Ashford

School: West Valley Central

NYS Tax & Finance School District Code:

29,200

62.00

47.097

210 - 1 Family Res Roll Sect. 1

Parcel Dimensions: 190.00 X 120.00

Account No.

Bank Code

Estimated State Aid:

CNTY 19,991,024

TOWN 144,476

PROPERTY TAXPAYER'S BILL OF RIGHTS

The Total Assessed Value of this property is:

The Uniform Percentage of Value used to establish assessments in your municipality was:

The assessor estimates the Full Market Value of this property as of July 1, 2012 was:

If you feel your assessment is too high, you have the right to seek a reduction in the future. For further information, please talk to your assessor or go to www.cattco.org/real_property. Please note that the period for filing complaints

on the above assessment has passed.

Value Tax Purpose Full Value Estimate Value Exemption Exemption Tax Purpose Full Value Estimate

PROPERTY TAXES <u>Taxing Purpose</u>	Total Tax Levy	% Change From <u>Prior Year</u>	Taxable Assessed Value or Units	Rates per \$1000 or per Unit	Tax Amount
County Tax - 2014	1,022,579	5.0	29,200.00	13.406789	391.48
Medicaid	600,078	-2.0	29,200.00	7.867488	229.73
Town Tax - 2014	414,872	36.5	29,200.00	5.419489	158.25
West Valley Fire TOTAL	167,093	0.0	29,200.00	2.094571	61.16
West Valley Light TOTAL	9,239	0.0	29,200.00	.743235	21.70
If 65 or over, and this is your pr	rimary residence, you may be				

eligible for a Sr. Citizen exemption. You must apply by 3/1. For more information, call your assessor at 716/942-6016 Town Clerk/Tax Collector Office has been moved to the Front of the building. Please use front door.

Property description(s): 14 05 06

PENALTY SCHEDULE	Penaity/Interest	Amount	<u> 1 otal Due</u>	TOT
Due By: 01/31/2014	0.00	862.32	862.32	TOT
02/28/2014	8.62	862.32	870.94	
03/31/2014	17.25	862.32	879.57	

TAL TAXES DUE

17.25

\$862.32

001269

\$862.32

29.011-2-40

Apply For Third Party Notification By: 11/30/2014

879.57

CHECK BOX [] AND RETURN ENTIRE BILL FOR RECEIPT

Bill No. 2014 TOWN & COUNTY TAXES 042200 RECEIVER'S STUB Ashford Town of: Pay By: 01/31/2014 Bank Code 0.00 862.32 862.32 School: West Valley Central 02/28/2014 8.62 862.32 870.94 Property Address: 9328 Nys Rte 240 TOTAL TAXES DUE

03/31/2014

Vant Janet L S. 9328 Route 240 West Valley, NY 14171



862.32

* For Fiscal Year 01/01/2014 to 12/31/2014

* Warrant Date 12/11/2013

Bill No. Sequence No.

2.43

001270 1096

Page No. 1 of 1

MAKE CHECKS PAYABLE TO:

Patricia R Dashnaw, Tax Coll

PO Box 306 West Valley, NY 14171

716-942-6016 ext 8

TO PAY IN PERSON

Ashford Community Center 9377 Route 240 West Valley Jan Tu/Th 8-5 W 5-7 Sat 9-11

Feb Tu 8-2 Th 12-5 Mar Tu 8-2 Th 12-5

Veith Bernadine 9196 Rte 219

West Valley, NY 14171

SWIS S/B/L ADDRESS & LEGAL DESCRIPTION & CK DIGIT

28.002-1-17 042200 Address: 9196 Us Rte 219

Town of: Ashford

West Valley Central School:

NYS Tax & Finance School District Code:

42,600

62.00

68,710

210 - 1 Family Res Roll Sect. 1

Parcel Acreage: Account No.

Bank Code

Estimated State Aid:

CNTY 19,991,024

TOWN 144,476

PROPERTY TAXPAYER'S BILL OF RIGHTS

The Total Assessed Value of this property is:

The Uniform Percentage of Value used to establish assessments in your municipality was:

The assessor estimates the Full Market Value of this property as of July 1, 2012 was:

If you feel your assessment is too high, you have the right to seek a reduction in the future. For further information, please talk to your assessor or go to www.cattco.org/real_property. Please note that the period for filing complaints

on the above assessment has passed.

Value Tax Purpose Full Value Estimate Value Exemption Exemption Tax Purpose Full Value Estimate Aged C 17,040 COUNTY 27,484

PROPERTY TAXE Taxing Purpose	<u>S</u>	Total Tax Levy	% Change From <u>Prior Year</u>	Taxable Assessed Value or Units	Rates per \$1000 or per Unit	Tax Amount
County Tax - 2014		1,022,579	5.0	25,560.00	13.406789	342.68
Medicaid		600,078	-2.0	25,560.00	7.867488	201.09
Town Tax - 2014		414,872	36.5	42,600.00	5.419489	230.87
West Valley Fire	TOTAL	167,093	0.0	42,600.00	2.094571	89.23
Ashford Light	TOTAL	2,311	0.0	42,600.00	.560332	23.87
If 65 on oxyan and thi		manidaman yang many ba				

If 65 or over, and this is your primary residence, you may be eligible for a Sr. Citizen exemption. You must apply by 3/1. For more information, call your assessor at 716/942-6016 Town Clerk/Tax Collector Office has been moved to the Front of the building. Please use front door.

Property description(s): 54 05 06

PENALTY SCHEDULE	Penaity/Interest	<u>Amount</u>	Total Due	r
Due By: 01/31/2014	0.00	887.74	887.74	-
02/28/2014	8.88	887.74	896.62	
03/31/2014	17.75	887.74	905.49	

TOTAL TAXES DUE

\$887.74

Apply For Third Party Notification By: 11/30/2014

CHECK BOX [] AND RETURN ENTIRE BILL FOR RECEIPT

2014 TOWN & COUNTY TAXES RECEIVER'S STUB

Pay By: 01/31/2014 0.00 887.74

02/28/2014 8.88 887.74 03/31/2014 17.75 887.74

887.74 896.62 905.49

042200 28.002-1-17

Bank Code

Bill No.

TOTAL TAXES DUE

\$887.74

001270

Veith Bernadine 9196 Rte 219 West Valley, NY 14171

Town of:

School:

Property Address:

Ashford

West Valley Central

9196 Us Rte 219



* For Fiscal Year 01/01/2014 to 12/31/2014

* Warrant Date 12/11/2013

Bill No. Sequence No.

001272 1097

1 of 1

Page No.

MAKE CHECKS PAYABLE TO:

Patricia R Dashnaw, Tax Coll PO Box 306

West Valley, NY 14171

716-942-6016 ext 8

TO PAY IN PERSON

Ashford Community Center 9377 Route 240 West Valley Jan Tu/Th 8-5 W 5-7 Sat 9-11

Feb Tu 8-2 Th 12-5 Mar Tu 8-2 Th 12-5

Vitrano David Vitrano Phyllis 47 N Pearl St Buffalo, NY 14202 SWIS S/B/L ADDRESS & LEGAL DESCRIPTION & CK DIGIT

20.002-3-4.1 042200 Address: Riley Rd Town of: Ashford

School: West Valley Central

NYS Tax & Finance School District Code:

260 - Seasonal res Roll Sect. 1 Parcel Acreage: 2.40

Account No.

Bank Code

CNTY 19,991,024 **Estimated State Aid:**

23,200

62.00

TOWN 144,476

PROPERTY TAXPAYER'S BILL OF RIGHTS

The Total Assessed Value of this property is:

The Uniform Percentage of Value used to establish assessments in your municipality was: The assessor estimates the Full Market Value of this property as of July 1, 2012 was:

37,419 If you feel your assessment is too high, you have the right to seek a reduction in the future. For further information, please talk to your assessor or go to www.cattco.org/real_property. Please note that the period for filing complaints

on the above assessment has passed.

Town Clerk/Tax Collector Office has been moved to the

Front of the building. Please use front door.

Value Tax Purpose Full Value Estimate Value Exemption Exemption Tax Purpose Full Value Estimate

PROPERTY TAXES Taxing Purpose	Total Tax Levy	% Change From <u>Prior Year</u>	Taxable Assessed Value or Units	Rates per \$1000 or per Unit	Tax Amount
County Tax - 2014	1,022,579	5.0	23.200.00	13.406789	311.04
Medicaid	600,078	-2.0	23,200.00	7.867488	182.53
Town Tax - 2014	414,872	36.5	23,200.00	5.419489	125.73
West Valley Fire TOTAL	167,093	0.0	23,200.00	2.094571	48.59
If 65 or over, and this is your primary residence, you may be					
eligible for a Sr. Citizen exemp	tion. You must apply by 3/1.				
For more information, call your	assessor at 716/942-6016				

Property description(s): 43 06 06

PENALTY SCHEDULE	Penaity/Interest	<u>Amount</u>	Total Due
Due By: 01/31/2014	0.00	667.89	667.89
02/28/2014	6.68	667.89	674.57
03/31/2014	13.36	667.89	681.25

TOTAL TAXES DUE

13.36

\$667.89

001272

\$667.89

Apply For Third Party Notification By: 11/30/2014

681.25

CHECK BOX [] AND RETURN ENTIRE BILL FOR RECEIPT

Bill No. 2014 TOWN & COUNTY TAXES 042200 20.002-3-4.1 RECEIVER'S STUB Ashford Town of: Pay By: 01/31/2014 **Bank Code** 0.00 667.89 667.89 School: West Valley Central 02/28/2014 6.68 667.89 674.57 Property Address: Riley Rd TOTAL TAXES DUE

03/31/2014

Vitrano David Vitrano Phyllis 47 N Pearl St Buffalo, NY 14202



667.89

* For Fiscal Year 01/01/2014 to 12/31/2014

* Warrant Date 12/11/2013

Bill No. Sequence No.

Page No.

001273

1 of 1

1098

MAKE CHECKS PAYABLE TO:

Patricia R Dashnaw, Tax Coll PO Box 306

West Valley, NY 14171

716-942-6016 ext 8

TO PAY IN PERSON

Ashford Community Center 9377 Route 240 West Valley Jan Tu/Th 8-5 W 5-7 Sat 9-11 Feb Tu 8-2 Th 12-5

Mar Tu 8-2 Th 12-5

Vogl Ronald P Vogl Beverly 11399 Bolton Rd Springville, NY 14141

SWIS S/B/L ADDRESS & LEGAL DESCRIPTION & CK DIGIT

11.002-2-4 042200

Address: 11399 Bolton Rd

Town of: Ashford

Griffith Institute **School:**

NYS Tax & Finance School District Code:

108,400

174.839

62.00

240 - Rural res Roll Sect. 1 14.80

Parcel Acreage: Account No. 0895

Bank Code

Estimated State Aid:

CNTY 19,991,024

TOWN 144,476

PROPERTY TAXPAYER'S BILL OF RIGHTS

The Total Assessed Value of this property is:

The Uniform Percentage of Value used to establish assessments in your municipality was:

The assessor estimates the Full Market Value of this property as of July 1, 2012 was:

If you feel your assessment is too high, you have the right to seek a reduction in the future. For further information, please talk to your assessor or go to www.cattco.org/real_property. Please note that the period for filing complaints

on the above assessment has passed.

Value Tax Purpose Full Value Estimate Value Exemption Exemption Tax Purpose Full Value Estimate

PROPERTY TAXES		% Change From	Taxable Assessed Value or Units	Rates per \$1000	
Taxing Purpose	Total Tax Levy	Prior Year		or per Unit	Tax Amount
County Tax - 2014	1,022,579	5.0	108,400.00	13.406789	1,453.30
Medicaid	600,078	-2.0	108,400.00	7.867488	852.84
Town Tax - 2014	414,872	36.5	108,400.00	5.419489	587.47
West Valley Fire TOTAL	167,093	0.0	108,400.00	2.094571	227.05
If 65 or over, and this is your primar	ry residence, you may be				
11 11 1 2 2 21 21	** 1 1 0/4				

eligible for a Sr. Citizen exemption. You must apply by 3/1. For more information, call your assessor at 716/942-6016 Town Clerk/Tax Collector Office has been moved to the Front of the building. Please use front door.

Property description(s): 40 06 06

PENALTY SCHEDULE	Penalty/Interest	Amount	Total Due	TOTAL TAYES DIE
Due By: 01/31/2014	0.00	3,120.66	3,120.66	TOTAL TAXES DUE
02/28/2014	31.21	3,120.66	3,151.87	
03/31/2014	62.41	3,120.66	3,183.07	

\$3,120.66

Apply For Third Party Notification By: 11/30/2014

CHECK BOX [] AND RETURN ENTIRE BILL FOR RECEIPT

Bill No. 001273 2014 TOWN & COUNTY TAXES 042200 RECEIVER'S STUB 11.002-2-4 Ashford Town of: Pay By: 01/31/2014 **Bank Code** 0.00 3.120.66 3.120.66 School: Griffith Institute 02/28/2014 31.21 3,120.66 3,151.87 Property Address: 11399 Bolton Rd TOTAL TAXES DUE 3,183.07 03/31/2014 3,120.66 62.41 \$3,120.66

Vogl Ronald P Vogl Beverly 11399 Bolton Rd Springville, NY 14141



* For Fiscal Year 01/01/2014 to 12/31/2014

* Warrant Date 12/11/2013

Bill No. Sequence No.

3.50

001274 1099

Page No.

1 of 1

MAKE CHECKS PAYABLE TO:

Patricia R Dashnaw, Tax Coll PO Box 306

West Valley, NY 14171

716-942-6016 ext 8

TO PAY IN PERSON

Ashford Community Center 9377 Route 240 West Valley Jan Tu/Th 8-5 W 5-7 Sat 9-11

Feb Tu 8-2 Th 12-5 Mar Tu 8-2 Th 12-5

Voniderstein Jennifer L 10931 NYS Rte 240 West Valley, NY 14171 SWIS S/B/L ADDRESS & LEGAL DESCRIPTION & CK DIGIT

11.001-1-27.5 042200 Address: Beech Tree Rd

Town of: Ashford

Griffith Institute School:

NYS Tax & Finance School District Code:

7,000

62.00

11.290

314 - Rural vac<10 Roll Sect. 1

Parcel Acreage: Account No.

Bank Code

Estimated State Aid:

CNTY 19,991,024

TOWN 144,476

PROPERTY TAXPAYER'S BILL OF RIGHTS

The Total Assessed Value of this property is:

The Uniform Percentage of Value used to establish assessments in your municipality was:

The assessor estimates the Full Market Value of this property as of July 1, 2012 was:

If you feel your assessment is too high, you have the right to seek a reduction in the future. For further information, please talk to your assessor or go to www.cattco.org/real_property. Please note that the period for filing complaints on the above assessment has passed.

Town Clerk/Tax Collector Office has been moved to the

Front of the building. Please use front door.

Value Tax Purpose Full Value Estimate Value Exemption Exemption Tax Purpose Full Value Estimate

PROPERTY TAXES Taxing Purpose	Total Tax Levy	% Change From Prior Year	Taxable Assessed Value or Units	Rates per \$1000 or per Unit	Tax Amount		
	<u></u>			<u></u>			
County Tax - 2014	1,022,579	5.0	7,000.00	13.406789	93.85		
Medicaid	600,078	-2.0	7,000.00	7.867488	55.07		
Town Tax - 2014	414,872	36.5	7,000.00	5.419489	37.94		
West Valley Fire TOTAL	167,093	0.0	7,000.00	2.094571	14.66		
If 65 or over, and this is your primary residence, you may be							
eligible for a Sr. Citizen exemption. You must apply by 3/1.							
For more information, call your as	ssessor at 716/942-6016						

PENALTY SCHEDULE	Penalty/Interest	Amount	Total Due	TOTAL TAVECDUE
Due By: 01/31/2014	0.00	201.52	201.52	TOTAL TAXES DUE
02/28/2014	2.02	201.52	203.54	
03/31/2014	4.03	201.52	205.55	

\$201.52

Apply For Third Party Notification By: 11/30/2014

CHECK BOX [] AND RETURN ENTIRE BILL FOR RECEIPT

Bill No. 001274 2014 TOWN & COUNTY TAXES 042200 11.001-1-27.5 RECEIVER'S STUB Ashford Town of: 201.52 Bank Code Pay By: 01/31/2014 0.00 201.52 Griffith Institute School: 02/28/2014 2.02 201.52 203.54 Property Address: Beech Tree Rd TOTAL TAXES DUE 03/31/2014 4.03 201.52 205.55 \$201.52

Voniderstein Jennifer L 10931 NYS Rte 240 West Valley, NY 14171



* For Fiscal Year 01/01/2014 to 12/31/2014

* Warrant Date 12/11/2013

Bill No. Sequence No.

001275 1100

Page No.

1 of 1

MAKE CHECKS PAYABLE TO:

Patricia R Dashnaw, Tax Coll PO Box 306

West Valley, NY 14171

716-942-6016 ext 8

TO PAY IN PERSON

Ashford Community Center 9377 Route 240 West Valley Jan Tu/Th 8-5 W 5-7 Sat 9-11 Feb Tu 8-2 Th 12-5

Mar Tu 8-2 Th 12-5

Wagner Lewis Wagner Marjorie 5104 Roszyk Hill Rd Machias, NY 14101

SWIS S/B/L ADDRESS & LEGAL DESCRIPTION & CK DIGIT

29.002-1-13 042200

Address: 5104 Roszyk Hill Rd

Town of: Ashford

School: West Valley Central

NYS Tax & Finance School District Code:

75.500

62.00

121,774

210 - 1 Family Res Roll Sect. 1

1.32

Parcel Acreage: Account No.

Bank Code

Estimated State Aid:

CNTY 19,991,024

TOWN 144,476

PROPERTY TAXPAYER'S BILL OF RIGHTS

The Total Assessed Value of this property is:

The Uniform Percentage of Value used to establish assessments in your municipality was:

The assessor estimates the Full Market Value of this property as of July 1, 2012 was:

If you feel your assessment is too high, you have the right to seek a reduction in the future. For further information, please talk to your assessor or go to www.cattco.org/real_property. Please note that the period for filing complaints on the above assessment has passed.

Value Tax Purpose Full Value Estimate Value Exemption Exemption Tax Purpose Full Value Estimate

PROPERTY TAXE Taxing Purpose	<u>S</u>	Total Tax Levy	% Change From Prior Year	Taxable Assessed Value or Units	Rates per \$1000 or per Unit	Tax Amount
County Tax - 2014		1,022,579	5.0	75,500.00	13.406789	1,012.21
County Tax - 2014		1,022,379	3.0	73,300.00	13.400789	1,012.21
Medicaid		600,078	-2.0	75,500.00	7.867488	594.00
Town Tax - 2014		414,872	36.5	75,500.00	5.419489	409.17
West Valley Fire	TOTAL	167,093	0.0	75,500.00	2.094571	158.14
If 65 or over, and this is your primary residence, you may be						

eligible for a Sr. Citizen exemption. You must apply by 3/1. For more information, call your assessor at 716/942-6016 Town Clerk/Tax Collector Office has been moved to the Front of the building. Please use front door.

Property description(s): 05 05 06

PENALTY SCHEDULE	Penalty/Interest	Amount	Total Due	TOTAL TAVECDIE
Due By: 01/31/2014	0.00	2,173.52	2,173.52	TOTAL TAXES DUE
02/28/2014	21.74	2,173.52	2,195.26	
03/31/2014	43.47	2,173.52	2,216.99	

\$2,173.52

001275

\$2,173.52

29.002-1-13

Apply For Third Party Notification By: 11/30/2014

2,216.99

CHECK BOX [] AND RETURN ENTIRE BILL FOR RECEIPT

Bill No. 2014 TOWN & COUNTY TAXES 042200 RECEIVER'S STUB Ashford Town of: Pay By: 01/31/2014 **Bank Code** 0.00 2.173.52 2.173.52 School: West Valley Central 02/28/2014 21.74 2,173.52 2,195.26 Property Address: 5104 Roszyk Hill Rd TOTAL TAXES DUE

03/31/2014

Wagner Lewis Wagner Marjorie 5104 Roszyk Hill Rd Machias, NY 14101



2,173.52

43.47

* For Fiscal Year 01/01/2014 to 12/31/2014

* Warrant Date 12/11/2013

Bill No. Sequence No.

1.80

001276

Page No.

1101 1 of 1

MAKE CHECKS PAYABLE TO:

Patricia R Dashnaw, Tax Coll PO Box 306

West Valley, NY 14171

716-942-6016 ext 8

TO PAY IN PERSON

Ashford Community Center 9377 Route 240 West Valley Jan Tu/Th 8-5 W 5-7 Sat 9-11 Feb Tu 8-2 Th 12-5

Mar Tu 8-2 Th 12-5

Waite Robert G 6346 Fox Valley Rd W. Valley, NY 14171

SWIS S/B/L ADDRESS & LEGAL DESCRIPTION & CK DIGIT

19.004-2-8.4 042200

Address: 6346 Fox Valley Rd

Town of: Ashford

School: West Valley Central

NYS Tax & Finance School District Code:

210 - 1 Family Res Roll Sect. 1

Parcel Acreage:

Account No.

Bank Code

Estimated State Aid:

74,000

62.00

119,355

CNTY 19,991,024

TOWN 144,476

PROPERTY TAXPAYER'S BILL OF RIGHTS

The Total Assessed Value of this property is:

The Uniform Percentage of Value used to establish assessments in your municipality was:

The assessor estimates the Full Market Value of this property as of July 1, 2012 was:

If you feel your assessment is too high, you have the right to seek a reduction in the future. For further information, please talk to your assessor or go to www.cattco.org/real_property. Please note that the period for filing complaints on the above assessment has passed.

Value Tax Purpose Full Value Estimate Value Exemption Exemption Tax Purpose Full Value Estimate

PROPERTY TAXES Taxing Purpose	Total Tax Levy	% Change From <u>Prior Year</u>	Taxable Assessed Value or Units	Rates per \$1000 or per Unit	Tax Amount	
County Tax - 2014	1,022,579	5.0	74,000.00	13.406789	992.10	
Medicaid	600,078	-2.0	74,000.00	7.867488	582.19	
Town Tax - 2014	414,872	36.5	74,000.00	5.419489	401.04	
West Valley Fire TOTAL	167,093	0.0	74,000.00	2.094571	155.00	
If 65 or over, and this is your primary residence, you may be						
eligible for a Sr. Citizen exemption.	You must apply by 3/1.					

For more information, call your assessor at 716/942-6016 Town Clerk/Tax Collector Office has been moved to the Front of the building. Please use front door.

Property description(s): 46 05 06

PENALTY SCHEDULE	Penalty/Interest	Amount	Total Due
Due By: 01/31/2014	0.00	2,130.33	2,130.33
02/28/2014	21.30	2,130.33	2,151.63
03/31/2014	42.61	2,130.33	2,172.94

TOTAL TAXES DUE

\$2,130.33

Apply For Third Party Notification By: 11/30/2014

Ashford

West Valley Central

6346 Fox Valley Rd

2.130.33

2,151.63

2,172.94

CHECK BOX [] AND RETURN ENTIRE BILL FOR RECEIPT

2014 TOWN & COUNTY TAXES RECEIVER'S STUB

03/31/2014

Pay By: 01/31/2014 0.00 02/28/2014 21.30

42.61

2.130.33 2,130.33 2,130.33 Bill No. 001276 042200 19.004-2-8.4

Bank Code

TOTAL TAXES DUE \$2,130.33

Waite Robert G 6346 Fox Valley Rd W. Valley, NY 14171

Town of:

School:

Property Address:



* For Fiscal Year 01/01/2014 to 12/31/2014

* Warrant Date 12/11/2013

Bill No. Sequence No.

8.31

001277 1102

Page No. 1 of 1

MAKE CHECKS PAYABLE TO:

Patricia R Dashnaw, Tax Coll PO Box 306

West Valley, NY 14171

716-942-6016 ext 8

TO PAY IN PERSON

Ashford Community Center 9377 Route 240 West Valley Jan Tu/Th 8-5 W 5-7 Sat 9-11 Feb Tu 8-2 Th 12-5

Mar Tu 8-2 Th 12-5

Waldman Garv W Waldman Lynn M 10845 Rte 240 West Valley, NY 14171

SWIS S/B/L ADDRESS & LEGAL DESCRIPTION & CK DIGIT

11.003-2-1 042200

Address: 10845 Nys Rte 240

Town of: Ashford

Griffith Institute **School:**

NYS Tax & Finance School District Code:

210 - 1 Family Res Roll Sect. 1

Parcel Acreage:

Account No.

Bank Code

CNTY 19,991,024 **Estimated State Aid:** 66,300

62.00

106,935

TOWN 144,476

PROPERTY TAXPAYER'S BILL OF RIGHTS

The Total Assessed Value of this property is:

The Uniform Percentage of Value used to establish assessments in your municipality was:

The assessor estimates the Full Market Value of this property as of July 1, 2012 was:

If you feel your assessment is too high, you have the right to seek a reduction in the future. For further information, please talk to your assessor or go to www.cattco.org/real_property. Please note that the period for filing complaints

on the above assessment has passed.

Value Tax Purpose Full Value Estimate Value Exemption Exemption Tax Purpose Full Value Estimate

PROPERTY TAXES Taxing Purpose	<u>S</u>	Total Tax Levy	% Change From Prior Year	Taxable Assessed Value or Units	Rates per \$1000 or per Unit	Tax Amount	
							
County Tax - 2014		1,022,579	5.0	66,300.00	13.406789	888.87	
Medicaid		600,078	-2.0	66,300.00	7.867488	521.61	
Town Tax - 2014		414,872	36.5	66,300.00	5.419489	359.31	
West Valley Fire	TOTAL	167,093	0.0	66,300.00	2.094571	138.87	
If 65 or over, and this is your primary residence, you may be							

eligible for a Sr. Citizen exemption. You must apply by 3/1. For more information, call your assessor at 716/942-6016 Town Clerk/Tax Collector Office has been moved to the Front of the building. Please use front door.

Property description(s): 58 06 06

PENALTY SCHEDULE	Penalty/Interest	Amount	Total Due	TOTAL TAVECDIE
Due By: 01/31/2014	0.00	1,908.66	1,908.66	TOTAL TAXES DUE
02/28/2014	19.09	1,908.66	1,927.75	
03/31/2014	38.17	1,908.66	1,946.83	

\$1,908.66

001277

11.003-2-1

Apply For Third Party Notification By: 11/30/2014

Griffith Institute

10845 Nys Rte 240

CHECK BOX [] AND RETURN ENTIRE BILL FOR RECEIPT

2014 TOWN & COUNTY TAXES RECEIVER'S STUB Ashford Town of:

Pay By: 01/31/2014 0.00 1,908.66 1,908.66 02/28/2014 19.09 1,908.66

1,927.75 03/31/2014 38.17 1,908.66 1,946.83

TOTAL TAXES DUE \$1,908.66

Bill No.

042200

Bank Code

Waldman Gary W Waldman Lynn M 10845 Rte 240 West Valley, NY 14171

School:

Property Address:



* For Fiscal Year 01/01/2014 to 12/31/2014

* Warrant Date 12/11/2013

Bill No. Sequence No.

Page No.

001278

1 of 1

1103

MAKE CHECKS PAYABLE TO:

Patricia R Dashnaw, Tax Coll PO Box 306

West Valley, NY 14171

716-942-6016 ext 8

TO PAY IN PERSON

Ashford Community Center 9377 Route 240 West Valley Jan Tu/Th 8-5 W 5-7 Sat 9-11

Feb Tu 8-2 Th 12-5 Mar Tu 8-2 Th 12-5

Walker Jennifer J 5888 Cole Rd

West Valley, NY 14171

SWIS S/B/L ADDRESS & LEGAL DESCRIPTION & CK DIGIT

11.003-1-12 042200 Address: 5888 Cole Rd Town of: Ashford

Griffith Institute School:

NYS Tax & Finance School District Code: Roll Sect. 1

270 - Mfg housing Parcel Acreage: 1.23

Account No.

Bank Code

CNTY 19,991,024 **Estimated State Aid:** 23,300

62.00

37.581

TOWN 144,476

PROPERTY TAXPAYER'S BILL OF RIGHTS

The Total Assessed Value of this property is:

The Uniform Percentage of Value used to establish assessments in your municipality was:

The assessor estimates the Full Market Value of this property as of July 1, 2012 was:

If you feel your assessment is too high, you have the right to seek a reduction in the future. For further information, please talk to your assessor or go to www.cattco.org/real_property. Please note that the period for filing complaints on the above assessment has passed.

Value Tax Purpose Full Value Estimate Value Exemption Exemption Tax Purpose Full Value Estimate

PROPERTY TAXES Taxing Purpose		<u>Total Tax Levy</u>	% Change From <u>Prior Year</u>	Taxable Assessed Value or Units	Rates per \$1000 or per Unit	Tax Amount	
County Tax - 2014		1,022,579	5.0	23,300.00	13.406789	312.38	
Medicaid		600,078	-2.0	23,300.00	7.867488	183.31	
Town Tax - 2014		414,872	36.5	23,300.00	5.419489	126.27	
West Valley Fire	TOTAL	167,093	0.0	23,300.00	2.094571	48.80	
If 65 or over, and this is	s your primary	residence, you may be					
eligible for a Sr. Citizer	eligible for a Sr. Citizen exemption. You must apply by 3/1.						
For more information, call your assessor at 716/942-6016							
Town Clerk/Tax Collec	tor Office has	been moved to the					

Property description(s): 59 06 06

Front of the building. Please use front door.

PENALTY SCHEDUL	E Penalty/Interest	<u>Amount</u>	Total Due
Due By: 01/31/2014	0.00	670.76	670.76
02/28/2014	6.71	670.76	677.47
03/31/2014	13.42	670.76	684.18

TOTAL TAXES DUE

13.42

\$670.76

001278

\$670.76

Apply For Third Party Notification By: 11/30/2014

684.18

CHECK BOX [] AND RETURN ENTIRE BILL FOR RECEIPT

2014 TOWN & COUNTY TAXES RECEIVER'S STUB Ashford Town of: Pay By: 01/31/2014 **Bank Code** 0.00 670.76 670.76 School: Griffith Institute 02/28/2014 6.71 670.76 677.47 5888 Cole Rd Property Address: TOTAL TAXES DUE

03/31/2014

Walker Jennifer J 5888 Cole Rd West Valley, NY 14171

670.76

Bill No. 042200 11.003-1-12

* For Fiscal Year 01/01/2014 to 12/31/2014

* Warrant Date 12/11/2013

Bill No. Sequence No.

001279 1104

Page No.

1 of 1

MAKE CHECKS PAYABLE TO:

TO PAY IN PERSON

Ashford Community Center

Patricia R Dashnaw, Tax Coll PO Box 306

9377 Route 240 West Valley West Valley, NY 14171 Jan Tu/Th 8-5 W 5-7 Sat 9-11 Feb Tu 8-2 Th 12-5 716-942-6016 ext 8 Mar Tu 8-2 Th 12-5

> Walsh Carolyn M Manaher Heather L 9100 US Rte 240 West Valley, NY 14171

SWIS S/B/L ADDRESS & LEGAL DESCRIPTION & CK DIGIT

29.002-1-16.12 042200 Address: 9100 Nys Rte 240

Town of: Ashford

School: West Valley Central

NYS Tax & Finance School District Code:

210 - 1 Family Res Roll Sect. 1

42,800

62.00

69.032

Parcel Acreage: 2.90

Account No.

Estimated State Aid:

Bank Code

CNTY 19,991,024

TOWN 144,476

PROPERTY TAXPAYER'S BILL OF RIGHTS

The Total Assessed Value of this property is:

The Uniform Percentage of Value used to establish assessments in your municipality was:

The assessor estimates the Full Market Value of this property as of July 1, 2012 was:

If you feel your assessment is too high, you have the right to seek a reduction in the future. For further information, please talk to your assessor or go to www.cattco.org/real_property. Please note that the period for filing complaints

on the above assessment has passed.

Exemption	Value	Tax Purpose	Full Value Estimate	Exemption	<u>Value</u>	Tax Purpose	Full Value Estimate

PROPERTY TAXE	<u>S</u>	TO A LETTER TO	% Change From	Taxable Assessed Value or Units	Rates per \$1000	TD: A 4	
Taxing Purpose		Total Tax Levy	<u>Prior Year</u>		<u>or per Unit</u>	Tax Amount	
County Tax - 2014		1,022,579	5.0	42,800.00	13.406789	573.81	
Medicaid		600,078	-2.0	42,800.00	7.867488	336.73	
Town Tax - 2014		414,872	36.5	42,800.00	5.419489	231.95	
West Valley Fire	TOTAL	167,093	0.0	42,800.00	2.094571	89.65	
West Valley Light	TOTAL	9,239	0.0	42,800.00	.743235	31.81	
If 65 or over, and this is your primary residence, you may be							
eligible for a Sr. Citizen exemption. You must apply by 3/1.							
For more information	n, call your ass	essor at 716/942-6016					

Front of the building. Please use front door. Taxes from one or more prior levies remain due and owing as of 12/10/12. For payment information contact the County Treasurers

Town Clerk/Tax Collector Office has been moved to the

Office at 716/701-3296 or 716/938-2290.

PENALTY SCHEDULE	Penalty/Interest	Amount	Total Due	TOTAL TAVECDIE
Due By: 01/31/2014	0.00	1,263.95	1,263.95	TOTAL TAXES DUE
02/28/2014	12.64	1,263.95	1,276.59	
03/31/2014	25.28	1,263.95	1,289.23	

\$1,263.95

Apply For Third Party Notification By: 11/30/2014

9100 Nys Rte 240

CHECK BOX [] AND RETURN ENTIRE BILL FOR RECEIPT

2014 TOWN & COUNTY TAXES RECEIVER'S STUB Ashford Town of: School: West Valley Central

Pay By: 01/31/2014 0.00 1.263.95 1.263.95 02/28/2014 12.64 1,263.95 1,276.59 03/31/2014 25.28 1,263.95 1,289.23

Bill No. 001279 042200 29.002-1-16.12

Bank Code

TOTAL TAXES DUE \$1,263.95

** Prior Taxes Due **

Walsh Carolyn M Manaher Heather L 9100 US Rte 240 West Valley, NY 14171

Property Address:



* For Fiscal Year 01/01/2014 to 12/31/2014

* Warrant Date 12/11/2013

Bill No. Sequence No.

3.95

001280

Page No.

1105 1 of 1

MAKE CHECKS PAYABLE TO:

Patricia R Dashnaw, Tax Coll PO Box 306

West Valley, NY 14171

716-942-6016 ext 8

TO PAY IN PERSON

Ashford Community Center 9377 Route 240 West Valley Jan Tu/Th 8-5 W 5-7 Sat 9-11 Feb Tu 8-2 Th 12-5

Mar Tu 8-2 Th 12-5

Walter Daniel Walter Julianne M PO Box 1512 Ellicottville, NY 14731

SWIS S/B/L ADDRESS & LEGAL DESCRIPTION & CK DIGIT

28.004-2-12 042200 Address: 8956 Us Rte 219

Town of: Ashford

West Valley Central School:

NYS Tax & Finance School District Code:

210 - 1 Family Res Roll Sect. 1

Parcel Acreage:

Account No.

Bank Code

CNTY 19,991,024 **Estimated State Aid:**

58,400

62.00

94,194

TOWN 144,476

PROPERTY TAXPAYER'S BILL OF RIGHTS

The Total Assessed Value of this property is:

The Uniform Percentage of Value used to establish assessments in your municipality was: The assessor estimates the Full Market Value of this property as of July 1, 2012 was:

If you feel your assessment is too high, you have the right to seek a reduction in the future. For further information, please talk to your assessor or go to www.cattco.org/real_property. Please note that the period for filing complaints

on the above assessment has passed.

Town Clerk/Tax Collector Office has been moved to the

Exemption	<u>Value</u>	Tax Purpose	Full Value Estimate	Exemption	<u>Value</u>	Tax Purpose	Full Value Estimate
-----------	--------------	-------------	---------------------	------------------	--------------	-------------	---------------------

PROPERTY TAXES Taxing Purpose	<u>Total Ta</u>		% Change From <u>Prior Year</u>	Taxable Assessed Value or Units	Rates per \$1000 or per Unit	Tax Amount
County Tax - 2014	1,	022,579	5.0	58,400.00	13.406789	782.96
Medicaid		600,078	-2.0	58,400.00	7.867488	459.46
Town Tax - 2014		414,872	36.5	58,400.00	5.419489	316.50
West Valley Fire TO	OTAL	167,093	0.0	58,400.00	2.094571	122.32
If 65 or over, and this is your primary residence, you may be						
eligible for a Sr. Citizen exemption. You must apply by 3/1.						
For more information, cal	ll your assessor at 716/9	942-6016				

Property description(s): 44/52 05 06

Front of the building. Please use front door.

PENALTY SCHEDULE	renaity/interest	Amount	Total Due
Due By: 01/31/2014	0.00	1,681.24	1,681.24
02/28/2014	16.81	1,681.24	1,698.05
03/31/2014	33.62	1,681.24	1,714.86

TOTAL TAXES DUE

\$1,681.24

Apply For Third Party Notification By: 11/30/2014

CHECK BOX [] AND RETURN ENTIRE BILL FOR RECEIPT

Bill No. 001280 2014 TOWN & COUNTY TAXES 042200 RECEIVER'S STUB 28.004-2-12 Ashford Town of: Pay By: 01/31/2014 **Bank Code** 0.00 1.681.24 1.681.24 School: West Valley Central 02/28/2014 16.81 1,681.24 1,698.05 Property Address: 8956 Us Rte 219 TOTAL TAXES DUE 03/31/2014 1.681.24 1,714.86 33.62 \$1,681.24

Walter Daniel Walter Julianne M PO Box 1512 Ellicottville, NY 14731



* For Fiscal Year 01/01/2014 to 12/31/2014

* Warrant Date 12/11/2013

Bill No. Sequence No.

1.37

001281

Page No.

1106 1 of 1

MAKE CHECKS PAYABLE TO:

Patricia R Dashnaw, Tax Coll PO Box 306

West Valley, NY 14171

716-942-6016 ext 8

TO PAY IN PERSON

Ashford Community Center 9377 Route 240 West Valley Jan Tu/Th 8-5 W 5-7 Sat 9-11 Feb Tu 8-2 Th 12-5

Mar Tu 8-2 Th 12-5

Walter Steven Walter Gail 180 Duffy Dr Tonawanda, NY 14150

SWIS S/B/L ADDRESS & LEGAL DESCRIPTION & CK DIGIT

19.001-2-12 042200 Address: Us Rte 219 Town of: Ashford

West Valley Central School:

NYS Tax & Finance School District Code:

3,900

62.00

6,290

314 - Rural vac<10 Roll Sect. 1

Parcel Acreage: Account No.

Estimated State Aid:

Bank Code

CNTY 19,991,024

TOWN 144,476

PROPERTY TAXPAYER'S BILL OF RIGHTS

The Total Assessed Value of this property is:

Town Clerk/Tax Collector Office has been moved to the

Front of the building. Please use front door.

The Uniform Percentage of Value used to establish assessments in your municipality was:

The assessor estimates the Full Market Value of this property as of July 1, 2012 was:

If you feel your assessment is too high, you have the right to seek a reduction in the future. For further information, please talk to your assessor or go to www.cattco.org/real_property. Please note that the period for filing complaints on the above assessment has passed.

Value Tax Purpose Full Value Estimate Value Exemption Exemption Tax Purpose Full Value Estimate

PROPERTY TAXES		% Cl	nange From	Taxable Assessed Value or Units	Rates per \$1000		
Taxing Purpose	Total Tax		ior Year	Turnere representative of Critical	or per Unit	Tax Amount	
County Tax - 2014	1,0	22,579	5.0	3,900.00	13.406789	52.29	
Medicaid	6	00,078	-2.0	3,900.00	7.867488	30.68	
Town Tax - 2014	4	14,872	36.5	3,900.00	5.419489	21.14	
West Valley Fire TO	OTAL 1	67,093	0.0	3,900.00	2.094571	8.17	
If 65 or over, and this is your primary residence, you may be							
eligible for a Sr. Citizen exemption. You must apply by 3/1.							
For more information, call your assessor at 716/942-6016							

Property description(s): 10 06 07

PENALTY SCHEDULE	Penalty/Interest	<u>Amount</u>	Total Due
Due By: 01/31/2014	0.00	112.28	112.28
02/28/2014	1.12	112.28	113.40
03/31/2014	2.25	112.28	114.53

TOTAL TAXES DUE

\$112.28

Apply For Third Party Notification By: 11/30/2014

CHECK BOX [] AND RETURN ENTIRE BILL FOR RECEIPT

Bill No. 001281 2014 TOWN & COUNTY TAXES 042200 19.001-2-12 RECEIVER'S STUB Ashford Town of: Pay By: 01/31/2014 **Bank Code** 0.00 112.28 112.28 School: West Valley Central 02/28/2014 1.12 112.28 113.40 Property Address: Us Rte 219 TOTAL TAXES DUE 112.28 03/31/2014 114.53 2.25 \$112.28

Walter Steven Walter Gail 180 Duffy Dr Tonawanda, NY 14150



* For Fiscal Year 01/01/2014 to 12/31/2014

* Warrant Date 12/11/2013

Bill No. Sequence No.

001282

Page No.

1107 1 of 1

MAKE CHECKS PAYABLE TO:

Patricia R Dashnaw, Tax Coll PO Box 306

West Valley, NY 14171

716-942-6016 ext 8

TO PAY IN PERSON

Ashford Community Center 9377 Route 240 West Valley Jan Tu/Th 8-5 W 5-7 Sat 9-11

Feb Tu 8-2 Th 12-5 Mar Tu 8-2 Th 12-5

Walter Steven Walter Gail 180 Duffy Dr Tonawanda, NY 14150

SWIS S/B/L ADDRESS & LEGAL DESCRIPTION & CK DIGIT

19.001-2-17.2 042200 Address: Us Rte 219 Town of: Ashford

West Valley Central School:

NYS Tax & Finance School District Code:

260 - Seasonal res Roll Sect. 1 Parcel Acreage: 10.75

Account No. 1168

Bank Code

CNTY 19,991,024 **Estimated State Aid:** 38,000

62.00

61.290

TOWN 144,476

PROPERTY TAXPAYER'S BILL OF RIGHTS

The Total Assessed Value of this property is:

The Uniform Percentage of Value used to establish assessments in your municipality was: The assessor estimates the Full Market Value of this property as of July 1, 2012 was:

If you feel your assessment is too high, you have the right to seek a reduction in the future. For further information, please talk to your assessor or go to www.cattco.org/real_property. Please note that the period for filing complaints

on the above assessment has passed.

Value Tax Purpose Full Value Estimate Value Exemption Exemption Tax Purpose Full Value Estimate

PROPERTY TAXES		% Change From	Taxable Assessed Value or Units	Rates per \$1000			
Taxing Purpose	Total Tax Levy	Prior Year		or per Unit	Tax Amount		
County Tax - 2014	1,022,579	5.0	38,000.00	13.406789	509.46		
Medicaid	600,078	-2.0	38,000.00	7.867488	298.96		
Town Tax - 2014	414,872	36.5	38,000.00	5.419489	205.94		
West Valley Fire TOTAL	167,093	0.0	38,000.00	2.094571	79.59		
If 65 or over, and this is your primary residence, you may be							
eligible for a Sr. Citizen exemption	You must apply by 3/1.						

For more information, call your assessor at 716/942-6016 Town Clerk/Tax Collector Office has been moved to the Front of the building. Please use front door.

Property description(s): 10 06 07

Penalty/Interest	<u>Amount</u>	Total Due
0.00	1,093.95	1,093.95
10.94	1,093.95	1,104.89
21.88	1,093.95	1,115.83
	0.00 10.94	0.00 1,093.95 10.94 1,093.95

TOTAL TAXES DUE

\$1,093.95

Apply For Third Party Notification By: 11/30/2014

CHECK BOX [] AND RETURN ENTIRE BILL FOR RECEIPT

2014 TOWN & COUNTY TAXES RECEIVER'S STUB

Pay By: 01/31/2014 0.00 1.093.95 1.093.95 02/28/2014 10.94 1,093.95 03/31/2014 21.88 1,093.95

1,104.89 1,115.83

Bill No.

Bank Code TOTAL TAXES DUE

042200 19.001-2-17.2

\$1,093.95

001282

Walter Steven Walter Gail 180 Duffy Dr Tonawanda, NY 14150

Ashford

Us Rte 219

West Valley Central

Town of:

School:

Property Address:



* For Fiscal Year 01/01/2014 to 12/31/2014

* Warrant Date 12/11/2013

Bill No. Sequence No.

001283

1108 Page No. 1 of 1

MAKE CHECKS PAYABLE TO:

Patricia R Dashnaw, Tax Coll PO Box 306

West Valley, NY 14171

716-942-6016 ext 8

TO PAY IN PERSON

Ashford Community Center 9377 Route 240 West Valley Jan Tu/Th 8-5 W 5-7 Sat 9-11 Feb Tu 8-2 Th 12-5

Mar Tu 8-2 Th 12-5

Washington Carol R Washington John M 5360 Williams St West Valley, NY 14171

SWIS S/B/L ADDRESS & LEGAL DESCRIPTION & CK DIGIT

29.007-1-7 042200 Address: 5360 Williams St

Town of: Ashford

West Valley Central School:

NYS Tax & Finance School District Code:

81.700

62.00

131,774

210 - 1 Family Res Roll Sect. 1 **Parcel Dimensions:** 100.00 X 159.00

Account No.

Estimated State Aid:

Bank Code

CNTY 19,991,024

TOWN 144,476

PROPERTY TAXPAYER'S BILL OF RIGHTS

The Total Assessed Value of this property is:

For more information, call your assessor at 716/942-6016 Town Clerk/Tax Collector Office has been moved to the

The Uniform Percentage of Value used to establish assessments in your municipality was:

The assessor estimates the Full Market Value of this property as of July 1, 2012 was:

If you feel your assessment is too high, you have the right to seek a reduction in the future. For further information, please talk to your assessor or go to www.cattco.org/real_property. Please note that the period for filing complaints on the above assessment has passed.

Value Tax Purpose Full Value Estimate Exemption Exemption Value Tax Purpose Full Value Estimate Cvet C/t 12,400 COUNTY/TOWN 20,000 Dvet C/t 12.255 COUNTY/TOWN 19,766

PROPERTY TAXES		% Change From	Taxable Assessed Value or Units	Rates per \$1000			
Taxing Purpose	Total Tax Levy	Prior Year		or per Unit	Tax Amount		
County Tax - 2014	1,022,579	5.0	57,045.00	13.406789	764.79		
Medicaid	600,078	-2.0	57,045.00	7.867488	448.80		
Town Tax - 2014	414,872	36.5	57,045.00	5.419489	309.15		
West Valley Light TOTAL	9,239	0.0	81,700.00	.743235	60.72		
If 65 or over, and this is your primary residence, you may be							
eligible for a Sr. Citizen exemption. You must apply by 3/1.							

Property description(s): 15 05 06

Front of the building. Please use front door.

PENALTY SCHEDUI	LE <u>Penalty/Interest</u>	<u>Amount</u>	Total Due
Due By: 01/31/2014	0.00	1,583.46	1,583.46
02/28/2014	15.83	1,583.46	1,599.29
03/31/2014	31.67	1,583.46	1,615.13

TOTAL TAXES DUE

\$1,583.46

Apply For Third Party Notification By: 11/30/2014

CHECK BOX [] AND RETURN ENTIRE BILL FOR RECEIPT

Bill No. 001283 2014 TOWN & COUNTY TAXES 042200 RECEIVER'S STUB 29.007-1-7 Ashford Town of: Pay By: 01/31/2014 **Bank Code** 0.00 1.583.46 1,583,46 School: West Valley Central 02/28/2014 15.83 1,583.46 1,599.29 Property Address: 5360 Williams St TOTAL TAXES DUE 03/31/2014 1,583.46 1,615.13 31.67 \$1,583.46

Washington Carol R Washington John M 5360 Williams St West Valley, NY 14171



* For Fiscal Year 01/01/2014 to 12/31/2014

* Warrant Date 12/11/2013

Bill No. Sequence No.

001284

Page No.

1109 1 of 1

MAKE CHECKS PAYABLE TO:

Patricia R Dashnaw, Tax Coll PO Box 306

West Valley, NY 14171

716-942-6016 ext 8

TO PAY IN PERSON

Ashford Community Center 9377 Route 240 West Valley Jan Tu/Th 8-5 W 5-7 Sat 9-11

Feb Tu 8-2 Th 12-5 Mar Tu 8-2 Th 12-5

Washington Shelley Jaques Juanita 3643 Havenwood Dr Middleburg, FL 32068

SWIS S/B/L ADDRESS & LEGAL DESCRIPTION & CK DIGIT

11.003-1-22 042200

Address: 10909 Nys Rte 240

Town of: Ashford

Griffith Institute School:

NYS Tax & Finance School District Code:

19,200

62.00

30.968

270 - Mfg housing Roll Sect. 1 **Parcel Dimensions:** 275.00 X 150.00

Account No.

Bank Code

Estimated State Aid:

CNTY 19,991,024

TOWN 144,476

PROPERTY TAXPAYER'S BILL OF RIGHTS

The Total Assessed Value of this property is:

The Uniform Percentage of Value used to establish assessments in your municipality was: The assessor estimates the Full Market Value of this property as of July 1, 2012 was:

If you feel your assessment is too high, you have the right to seek a reduction in the future. For further information, please talk to your assessor or go to www.cattco.org/real_property. Please note that the period for filing complaints on the above assessment has passed.

Exemption	Value	Tax Purpose	Full Value Estimate	Exemption	Value	Tax Purpose	Full Value Estimate
Exchiption	v aruc	Tux Turpose	I dii value Estillate	Excliption	v aruc	Tax Turpose	Tull value Estillate

PROPERTY TAXES Taxing Purpose	Total Tax Levy	% Change From <u>Prior Year</u>	Taxable Assessed Value or Units	Rates per \$1000 or per Unit	Tax Amount
County Tax - 2014	1,022,579	5.0	19,200.00	13.406789	257.41
Medicaid	600,078	-2.0	19,200.00	7.867488	151.06
Town Tax - 2014	414,872	36.5	19,200.00	5.419489	104.05
School Relevy					681.24
West Valley Fire TOTAL	167,093	0.0	19,200.00	2.094571	40.22
If 65 or over, and this is your p	rimary residence, you may be				
aliaible for a Cr. Citizan avanne	tion Voy must apply by 2/1				

eligible for a Sr. Citizen exemption. You must apply by 3/1. For more information, call your assessor at 716/942-6016 Town Clerk/Tax Collector Office has been moved to the Front of the building. Please use front door.

Taxes from one or more prior levies remain due and owing as of 12/10/12. For payment information contact the County Treasurers

Office at 716/701-3296 or 716/938-2290.

Property description(s): 58 06 06

PENALTY SCHEDULE	Penalty/Interest	Amount	Total Due
Due By: 01/31/2014	0.00	1,233.98	1,233.98
02/28/2014	12.34	1,233.98	1,246.32
03/31/2014	24.68	1,233.98	1,258.66

TOTAL TAXES DUE

\$1,233.98

001284

Apply For Third Party Notification By: 11/30/2014

CHECK BOX [] AND RETURN ENTIRE BILL FOR RECEIPT

RECEIVER'S STUB Ashford Town of: Pay By: 01/31/2014 0.00 1.233.98 School: Griffith Institute 02/28/2014 12.34 1,233.98 Property Address: 10909 Nys Rte 240

Washington Shelley Jaques Juanita 3643 Havenwood Dr Middleburg, FL 32068

1.233.98 1,246.32 03/31/2014 24.68 1,233.98 1,258.66

2014 TOWN & COUNTY TAXES

TOTAL TAXES DUE \$1,233,98 ** Prior Taxes Due **

042200 11.003-1-22

Bill No.

Bank Code

* For Fiscal Year 01/01/2014 to 12/31/2014

* Warrant Date 12/11/2013

Bill No. Sequence No.

2.50

001285

Page No.

1110 1 of 1

MAKE CHECKS PAYABLE TO:

Patricia R Dashnaw, Tax Coll

PO Box 306 West Valley, NY 14171

716-942-6016 ext 8

TO PAY IN PERSON

Ashford Community Center 9377 Route 240 West Valley Jan Tu/Th 8-5 W 5-7 Sat 9-11 Feb Tu 8-2 Th 12-5

Mar Tu 8-2 Th 12-5

Washington Willie Apt 4A 520 Jefferson Ave

Brooklyn, NY 11221-1649

SWIS S/B/L ADDRESS & LEGAL DESCRIPTION & CK DIGIT

28.004-2-17 042200

Address: Ashford Hollow Rd

Town of: Ashford

West Valley Central School:

NYS Tax & Finance School District Code:

314 - Rural vac<10 Roll Sect. 1

2,800

62.00

4.516

Parcel Acreage:

Account No.

Bank Code

Estimated State Aid:

CNTY 19,991,024

TOWN 144,476

PROPERTY TAXPAYER'S BILL OF RIGHTS

The Total Assessed Value of this property is:

The Uniform Percentage of Value used to establish assessments in your municipality was:

The assessor estimates the Full Market Value of this property as of July 1, 2012 was:

If you feel your assessment is too high, you have the right to seek a reduction in the future. For further information, please talk to your assessor or go to www.cattco.org/real_property. Please note that the period for filing complaints on the above assessment has passed.

Value Tax Purpose Full Value Estimate Value Exemption Exemption Tax Purpose Full Value Estimate

PROPERTY TAXES	<u>S</u>		% Change From	Taxable Assessed Value or Units	Rates per \$1000	
Taxing Purpose		Total Tax Levy	Prior Year		or per Unit	Tax Amount
County Tax - 2014		1,022,579	5.0	2,800.00	13.406789	37.54
Medicaid		600,078	-2.0	2,800.00	7.867488	22.03
Town Tax - 2014		414,872	36.5	2,800.00	5.419489	15.17
West Valley Fire	TOTAL	167,093	0.0	2,800.00	2.094571	5.86
If 65 or over, and this	is your prima	ary residence, you may be				
eligible for a Sr. Citiz	en exemption	. You must apply by 3/1.				
For more information	, call your ass	essor at 716/942-6016				

Property description(s): 44 05 06 NRF

Town Clerk/Tax Collector Office has been moved to the

Front of the building. Please use front door.

Penalty/Interest	Amount	Total Due
0.00	80.60	80.60
0.81	80.60	81.41
1.61	80.60	82.21
	0.00 0.81	0.00 80.60 0.81 80.60

TOTAL TAXES DUE

\$80.60

Apply For Third Party Notification By: 11/30/2014

CHECK BOX [] AND RETURN ENTIRE BILL FOR RECEIPT

Bill No. 2014 TOWN & COUNTY TAXES 001285 042200 RECEIVER'S STUB 28.004-2-17 Ashford Town of: Pay By: 01/31/2014 **Bank Code** 0.00 80.60 80.60 School: West Valley Central 02/28/2014 0.81 80.60 81.41 Property Address: Ashford Hollow Rd TOTAL TAXES DUE 03/31/2014 80.60 82.21 1.61 \$80.60

Washington Willie Apt 4A 520 Jefferson Ave Brooklyn, NY 11221-1649



* For Fiscal Year 01/01/2014 to 12/31/2014

* Warrant Date 12/11/2013

Bill No. Sequence No.

2.35

001286 1111

Page No.

1 of 1

Roll Sect. 1

MAKE CHECKS PAYABLE TO:

Patricia R Dashnaw, Tax Coll PO Box 306

West Valley, NY 14171

716-942-6016 ext 8

TO PAY IN PERSON

Ashford Community Center 9377 Route 240 West Valley Jan Tu/Th 8-5 W 5-7 Sat 9-11

Feb Tu 8-2 Th 12-5 Mar Tu 8-2 Th 12-5

Wasielewski Jerome J Fisher Robert 6830 Schwartz Rd West Valley, NY 14171 SWIS S/B/L ADDRESS & LEGAL DESCRIPTION & CK DIGIT

10.004-1-1.1 042200

Address: 6830 Schwartz Rd

Town of: Ashford

Griffith Institute School:

NYS Tax & Finance School District Code:

17.500

62.00

28,226

210 - 1 Family Res

Parcel Acreage: Account No.

Bank Code

Estimated State Aid:

CNTY 19,991,024

TOWN 144,476

PROPERTY TAXPAYER'S BILL OF RIGHTS

The Total Assessed Value of this property is:

The Uniform Percentage of Value used to establish assessments in your municipality was:

The assessor estimates the Full Market Value of this property as of July 1, 2012 was:

If you feel your assessment is too high, you have the right to seek a reduction in the future. For further information, please talk to your assessor or go to www.cattco.org/real_property. Please note that the period for filing complaints on the above assessment has passed.

Exemption	Value <u>Tax Purpose</u>	Full Value Estimate	<u>Exemption</u>	<u>Value</u>	Tax Purpose	Full Value Estimate
Cvet C/t	2,188 COUNTY/TOW	N 3,529	Dvet C/t	4,375	COUNTY/TOW	N 7,056

PROPERTY TAXES Taxing Purpose	<u>Total Tax Levy</u>	% Change From <u>Prior Year</u>	Taxable Assessed Value or Units	Rates per \$1000 or per Unit	Tax Amount
County Tax - 2014	1,022,579	5.0	10,937.00	13.406789	146.63
Medicaid	600,078	-2.0	10,937.00	7.867488	86.05
Town Tax - 2014	414,872	36.5	10,937.00	5.419489	59.27
West Valley Fire TOTA	L 167,093	0.0	17,500.00	2.094571	36.65
If 65 or over, and this is your	primary residence, you may be				
eligible for a Sr. Citizen exem	ption. You must apply by 3/1.				
For more information, call you	ır assessor at 716/942-6016				
Town Clerk/Tax Collector Off	fice has been moved to the				

Property description(s): 78 06 06

Front of the building. Please use front door.

PENALTY SCHEDULE	Penalty/Interest	<u>Amount</u>	Total Due		
Due By: 01/31/2014	0.00	328.60	328.60	_	
02/28/2014	3.29	328.60	331.89		
03/31/2014	6.57	328.60	335.17		

TOTAL TAXES DUE

\$328.60

Apply For Third Party Notification By: 11/30/2014

CHECK BOX [] AND RETURN ENTIRE BILL FOR RECEIPT

Bill No. 001286 2014 TOWN & COUNTY TAXES 042200 10.004-1-1.1 RECEIVER'S STUB Ashford Town of: Pay By: 01/31/2014 **Bank Code** 0.00 328.60 328.60 School: Griffith Institute 02/28/2014 3.29 328.60 331.89 Property Address: TOTAL TAXES DUE 6830 Schwartz Rd 03/31/2014 6.57 328.60 335.17 \$328.60

Wasielewski Jerome J Fisher Robert 6830 Schwartz Rd West Valley, NY 14171



* For Fiscal Year 01/01/2014 to 12/31/2014

* Warrant Date 12/11/2013

Bill No. Sequence No.

1.10

001288 1112

Page No.

1 of 1

MAKE CHECKS PAYABLE TO:

Patricia R Dashnaw, Tax Coll

PO Box 306 West Valley, NY 14171

716-942-6016 ext 8

TO PAY IN PERSON

Ashford Community Center 9377 Route 240 West Valley Jan Tu/Th 8-5 W 5-7 Sat 9-11 Feb Tu 8-2 Th 12-5

Mar Tu 8-2 Th 12-5

Watters Sharon 5190 Gooseneck Rd West Valley, NY 14171

SWIS S/B/L ADDRESS & LEGAL DESCRIPTION & CK DIGIT

042200 20.002-3-10.3 Address: Gooseneck Rd Town of: Ashford

West Valley Central School:

NYS Tax & Finance School District Code:

4.100

62.00

6,613

Roll Sect. 1 314 - Rural vac<10

Parcel Acreage: Account No.

Bank Code

Estimated State Aid:

CNTY 19,991,024

TOWN 144,476

PROPERTY TAXPAYER'S BILL OF RIGHTS

The Total Assessed Value of this property is:

The Uniform Percentage of Value used to establish assessments in your municipality was: The assessor estimates the Full Market Value of this property as of July 1, 2012 was:

If you feel your assessment is too high, you have the right to seek a reduction in the future. For further information, please talk to your assessor or go to www.cattco.org/real_property. Please note that the period for filing complaints

on the above assessment has passed.

Exemption	Value	Tax Purpose	Full Value Estimate	Exemption	Value	Tax Purpose	Full Value Estimate
Exchiption	v aruc	Tux Turpose	I dii value Estillate	Excliption	v aruc	Tax Turpose	Tull value Estillate

PROPERTY TAXES		% Change From	Taxable Assessed Value or Units	Rates per \$1000	
Taxing Purpose	Total Tax Levy	Prior Year	Turusie Tissesseu Vulue of Cliffs	or per Unit	Tax Amount
County Tax - 2014	1,022,579	5.0	4,100.00	13.406789	54.97
Medicaid	600,078	-2.0	4,100.00	7.867488	32.26
Town Tax - 2014	414,872	36.5	4,100.00	5.419489	22.22
West Valley Fire TC	OTAL 167,093	0.0	4,100.00	2.094571	8.59
If 65 or over, and this is yo	our primary residence, you may be				
eligible for a Sr. Citizen ex	xemption. You must apply by 3/1.				
For more information, call	l your assessor at 716/942-6016				
Town Clerk/Tax Collector	Office has been moved to the				

Property description(s): 43 06 06

Front of the building. Please use front door.

PENALTY SCHEDULE	Penalty/Interest	Amount	Total Due	TOTAL TAXECDIE
Due By: 01/31/2014	0.00	118.04	118.04	TOTAL TAXES DUE
02/28/2014	1.18	118.04	119.22	
03/31/2014	2.36	118.04	120.40	

\$118.04

Apply For Third Party Notification By: 11/30/2014

CHECK BOX [] AND RETURN ENTIRE BILL FOR RECEIPT

Ashford		2014 TOWN & COUNTY TAXES RECEIVER'S STUB			Bill No. 001288 042200 20.002-3-10.3
	Pay By: 01/31/2014	0.00	118.04	118.04	Bank Code
Gooseneck Rd	02/28/2014 03/31/2014	1.18 2.36	118.04 118.04	119.22 120.40	TOTAL TAXES DUE
	Ashford West Valley Central Gooseneck Rd	Ashford West Valley Central Gooseneck Rd RECEIVER Pay By: 01/31/2014 02/28/2014	Ashford RECEIVER'S STUB West Valley Central Pay By: 01/31/2014 0.00 Gooseneck Rd 02/28/2014 1.18	Ashford RECEIVER'S STUB West Valley Central Pay By: 01/31/2014 0.00 118.04 Gooseneck Rd 02/28/2014 1.18 118.04	Ashford RECEIVER'S STUB West Valley Central Pay By: 01/31/2014 0.00 118.04 02/28/2014 1.18 118.04 119.22

Watters Sharon 5190 Gooseneck Rd West Valley, NY 14171



* For Fiscal Year 01/01/2014 to 12/31/2014

* Warrant Date 12/11/2013

Bill No. Sequence No.

001290 1113 1 of 1

Page No.

MAKE CHECKS PAYABLE TO:

Patricia R Dashnaw, Tax Coll PO Box 306

West Valley, NY 14171 716-942-6016 ext 8

TO PAY IN PERSON

Ashford Community Center 9377 Route 240 West Valley Jan Tu/Th 8-5 W 5-7 Sat 9-11 Feb Tu 8-2 Th 12-5

Mar Tu 8-2 Th 12-5

Weast Donald R Estate Weast Family Trust 16822 Meadow Park Dr Sun City, AZ 85351

SWIS S/B/L ADDRESS & LEGAL DESCRIPTION & CK DIGIT

20.001-1-2.1 042200 Address: Heinz Rd Town of: Ashford

West Valley Central School:

NYS Tax & Finance School District Code:

19,100

62.00

30,806

322 - Rural vac>10 Roll Sect. 1 26.25

Parcel Acreage: Account No. 0367

Estimated State Aid:

Bank Code

CNTY 19,991,024

TOWN 144,476

PROPERTY TAXPAYER'S BILL OF RIGHTS

The Total Assessed Value of this property is:

The Uniform Percentage of Value used to establish assessments in your municipality was: The assessor estimates the Full Market Value of this property as of July 1, 2012 was:

If you feel your assessment is too high, you have the right to seek a reduction in the future. For further information, please talk to your assessor or go to www.cattco.org/real_property. Please note that the period for filing complaints on the above assessment has passed.

Exemption	Value	Tax Purpose	Full Value Estimate	Exemption	Value	Tax Purpose	Full Value Estimate
Exchiption	v aruc	Tux Turpose	I dii value Estillate	Excliption	v aruc	Tax Turpose	Tull value Estillate

PROPERTY TAXES Taxing Purpose	<u>s</u>	Total Tax Levy	% Change From <u>Prior Year</u>	Taxable Assessed Value or Units	Rates per \$1000 or per Unit	Tax Amount
County Tax - 2014		1,022,579	5.0	19,100.00	13.406789	256.07
Medicaid		600,078	-2.0	19,100.00	7.867488	150.27
Town Tax - 2014		414,872	36.5	19,100.00	5.419489	103.51
West Valley Fire	TOTAL	167,093	0.0	19,100.00	2.094571	40.01
If 65 or over, and this	is your prim	ary residence, you may be				
eligible for a Sr. Citiz	en exemption	n. You must apply by 3/1.				
For more information, call your assessor at 716/942-6016						
Town Clerk/Tax Collector Office has been moved to the						
Front of the building.	Please use fi	ront door.				

Property description(s): 50 06 06

PENALTY SCHEDULE	renaity/interest	Amount	Total Due
Due By: 01/31/2014	0.00	549.86	549.86
02/28/2014	5.50	549.86	555.36
03/31/2014	11.00	549.86	560.86

TOTAL TAXES DUE

\$549.86

Apply For Third Party Notification By: 11/30/2014

CHECK BOX [] AND RETURN ENTIRE BILL FOR RECEIPT

Bill No. 001290 2014 TOWN & COUNTY TAXES 042200 20.001-1-2.1 RECEIVER'S STUB Town of: Ashford 549.86 Bank Code Pay By: 01/31/2014 0.00 549.86 School: West Valley Central 02/28/2014 5.50 549.86 555.36 Property Address: Heinz Rd TOTAL TAXES DUE 03/31/2014 549.86 560.86 11.00 \$549.86



* For Fiscal Year 01/01/2014 to 12/31/2014

* Warrant Date 12/11/2013

Bill No. Sequence No.

001291

Page No.

1114 1 of 1

MAKE CHECKS PAYABLE TO:

Patricia R Dashnaw, Tax Coll PO Box 306

West Valley, NY 14171

716-942-6016 ext 8

TO PAY IN PERSON

Ashford Community Center 9377 Route 240 West Valley Jan Tu/Th 8-5 W 5-7 Sat 9-11 Feb Tu 8-2 Th 12-5

Mar Tu 8-2 Th 12-5

Weast Donald R Estate Weast Family Trust 16822 Meadow Park Dr Sun City, AZ 85351

SWIS S/B/L ADDRESS & LEGAL DESCRIPTION & CK DIGIT

20.001-1-2.4 042200 Address: Heinz Rd Town of: Ashford

West Valley Central School:

NYS Tax & Finance School District Code:

39,200

62.00

63,226

270 - Mfg housing Roll Sect. 1 12.45

Parcel Acreage: Account No. 1500

Estimated State Aid:

Bank Code

CNTY 19,991,024

TOWN 144,476

PROPERTY TAXPAYER'S BILL OF RIGHTS

The Total Assessed Value of this property is:

Town Clerk/Tax Collector Office has been moved to the

Front of the building. Please use front door.

The Uniform Percentage of Value used to establish assessments in your municipality was:

The assessor estimates the Full Market Value of this property as of July 1, 2012 was:

If you feel your assessment is too high, you have the right to seek a reduction in the future. For further information, please talk to your assessor or go to www.cattco.org/real_property. Please note that the period for filing complaints on the above assessment has passed.

Value Tax Purpose Full Value Estimate Value Exemption Exemption Tax Purpose Full Value Estimate

PROPERTY TAXES Taxing Purpose	Total Tax Levy	% Change From Prior Year	Taxable Assessed Value or Units	Rates per \$1000 or per Unit	Tax Amount	
	1.000.550		20,200,00	12.10.5500		
County Tax - 2014	1,022,579	5.0	39,200.00	13.406789	525.55	
Medicaid	600,078	-2.0	39,200.00	7.867488	308.41	
Town Tax - 2014	414,872	36.5	39,200.00	5.419489	212.44	
West Valley Fire TOTA	AL 167,093	0.0	39,200.00	2.094571	82.11	
If 65 or over, and this is your primary residence, you may be						
eligible for a Sr. Citizen exer	nption. You must apply by 3/1.					
For more information, call your assessor at 716/942-6016						

Property description(s): 50-6-6

Penaity/Interest	Amount	<u> 1 otai Due</u>
0.00	1,128.51	1,128.51
11.29	1,128.51	1,139.80
22.57	1,128.51	1,151.08
	0.00 11.29	11.29 1,128.51

TOTAL TAXES DUE

\$1,128.51

Apply For Third Party Notification By: 11/30/2014

CHECK BOX [] AND RETURN ENTIRE BILL FOR RECEIPT

2014 TOWN & COUNTY TAXES RECEIVER'S STUB Ashford Town of: School: West Valley Central

Pay By: 01/31/2014 0.00 02/28/2014 11.29 03/31/2014 22.57

1,128.51 1,128.51 Bill No. 001291 042200 20.001-1-2.4

Bank Code 1.128.51 1.128.51

> 1,139.80 TOTAL TAXES DUE 1,151.08

\$1,128.51

Weast Donald R Estate Weast Family Trust 16822 Meadow Park Dr Sun City, AZ 85351

Heinz Rd

Property Address:



* For Fiscal Year 01/01/2014 to 12/31/2014

* Warrant Date 12/11/2013

Bill No. Sequence No.

2.02

001292 1115

Page No.

1 of 1

MAKE CHECKS PAYABLE TO:

Patricia R Dashnaw, Tax Coll PO Box 306

West Valley, NY 14171 716-942-6016 ext 8

TO PAY IN PERSON

Mar Tu 8-2 Th 12-5

Ashford Community Center 9377 Route 240 West Valley Jan Tu/Th 8-5 W 5-7 Sat 9-11 Feb Tu 8-2 Th 12-5

Weast Donald R Estate Weast Family Trust 16822 Meadow Park Dr Sun City, AZ 85351

SWIS S/B/L ADDRESS & LEGAL DESCRIPTION & CK DIGIT

20.003-2-16.2 042200

Address: 5774 Thornwood Dr

Town of: Ashford

West Valley Central School:

NYS Tax & Finance School District Code:

18,500

62.00

29,839

210 - 1 Family Res Roll Sect. 1

Parcel Acreage: Account No.

Estimated State Aid:

Bank Code

CNTY 19,991,024

TOWN 144,476

PROPERTY TAXPAYER'S BILL OF RIGHTS

The Total Assessed Value of this property is:

Town Clerk/Tax Collector Office has been moved to the

Front of the building. Please use front door.

The Uniform Percentage of Value used to establish assessments in your municipality was:

The assessor estimates the Full Market Value of this property as of July 1, 2012 was:

If you feel your assessment is too high, you have the right to seek a reduction in the future. For further information, please talk to your assessor or go to www.cattco.org/real_property. Please note that the period for filing complaints on the above assessment has passed.

Value Tax Purpose Full Value Estimate Value Exemption Exemption Tax Purpose Full Value Estimate

PROPERTY TAXES		% Change From	Taxable Assessed Value or Units	Rates per \$1000		
Taxing Purpose	Total Tax Levy	Prior Year	1 mm 20 115505500	or per Unit	Tax Amount	
County Tax - 2014	1,022,579	5.0	18,500.00	13.406789	248.03	
Medicaid	600,078	-2.0	18,500.00	7.867488	145.55	
Town Tax - 2014	414,872	36.5	18,500.00	5.419489	100.26	
West Valley Fire TOTAL	167,093	0.0	18,500.00	2.094571	38.75	
If 65 or over, and this is your primary residence, you may be						
eligible for a Sr. Citizen exempti	on. You must apply by 3/1.					
For more information, call your assessor at 716/942-6016						

Property description(s): 32 05 06

Penaity/Interest	Amount	<u> 1 otai Due</u>
0.00	532.59	532.59
5.33	532.59	537.92
10.65	532.59	543.24
	0.00 5.33	0.00 532.59 5.33 532.59

TOTAL TAXES DUE

\$532.59

Apply For Third Party Notification By: 11/30/2014

CHECK BOX [] AND RETURN ENTIRE BILL FOR RECEIPT

Bill No. 2014 TOWN & COUNTY TAXES 001292 042200 20.003-2-16.2 RECEIVER'S STUB Ashford Town of: Pay By: 01/31/2014 **Bank Code** 0.00 532.59 532.59 School: West Valley Central 02/28/2014 5.33 532.59 537.92 Property Address: 5774 Thornwood Dr TOTAL TAXES DUE 03/31/2014 10.65 532.59 543.24 \$532.59



* For Fiscal Year 01/01/2014 to 12/31/2014

* Warrant Date 12/11/2013

Bill No. Sequence No.

001293

Page No.

1116 1 of 1

MAKE CHECKS PAYABLE TO:

Patricia R Dashnaw, Tax Coll PO Box 306

West Valley, NY 14171

716-942-6016 ext 8

TO PAY IN PERSON

Ashford Community Center 9377 Route 240 West Valley Jan Tu/Th 8-5 W 5-7 Sat 9-11 Feb Tu 8-2 Th 12-5

Mar Tu 8-2 Th 12-5

Weast Donald R Estate Weast Family Trust 16822 Meadow Park Dr Sun City, AZ 85351

SWIS S/B/L ADDRESS & LEGAL DESCRIPTION & CK DIGIT

29.001-1-1 042200 Address: Fox Valley Rd

Town of: Ashford

School: West Valley Central

NYS Tax & Finance School District Code: 314 - Rural vac<10 Roll Sect. 1

2,900

62.00

4,677

Parcel Dimensions: 110.00 X 50.00

Account No.

Bank Code

Estimated State Aid:

CNTY 19,991,024

TOWN 144,476

PROPERTY TAXPAYER'S BILL OF RIGHTS

The Total Assessed Value of this property is:

The Uniform Percentage of Value used to establish assessments in your municipality was: The assessor estimates the Full Market Value of this property as of July 1, 2012 was:

If you feel your assessment is too high, you have the right to seek a reduction in the future. For further information, please talk to your assessor or go to www.cattco.org/real_property. Please note that the period for filing complaints

on the above assessment has passed.

Town Clerk/Tax Collector Office has been moved to the

Front of the building. Please use front door.

Value Tax Purpose Full Value Estimate Value Exemption Exemption Tax Purpose Full Value Estimate

PROPERTY TAXES Taxing Purpose	-	Fotal Tax Levy	% Change From Prior Year	Taxable Assessed Value or Units	Rates per \$1000 or per Unit	Tax Amount		
	-							
County Tax - 2014		1,022,579	5.0	2,900.00	13.406789	38.88		
Medicaid		600,078	-2.0	2,900.00	7.867488	22.82		
Town Tax - 2014		414,872	36.5	2,900.00	5.419489	15.72		
West Valley Fire T	OTAL	167,093	0.0	2,900.00	2.094571	6.07		
If 65 or over, and this is your primary residence, you may be								
eligible for a Sr. Citizen of	exemption. Yo	u must apply by 3/1.						
For more information, ca	For more information, call your assessor at 716/942-6016							

Property description(s): 38 05 06

Penaity/Interest	Amount	<u> 1 otai Due</u>
0.00	83.49	83.49
0.83	83.49	84.32
1.67	83.49	85.16
	0.00 0.83	0.00 83.49 0.83 83.49

TOTAL TAXES DUE

\$83.49

Apply For Third Party Notification By: 11/30/2014

CHECK BOX [] AND RETURN ENTIRE BILL FOR RECEIPT

Bill No. 2014 TOWN & COUNTY TAXES 001293 042200 RECEIVER'S STUB 29.001-1-1 Ashford Town of: Pay By: 01/31/2014 **Bank Code** 0.00 83.49 83.49 School: West Valley Central 02/28/2014 0.83 83.49 84.32 Property Address: Fox Valley Rd TOTAL TAXES DUE 03/31/2014 83.49 85.16 1.67 \$83.49



* For Fiscal Year 01/01/2014 to 12/31/2014

* Warrant Date 12/11/2013

Bill No. Sequence No.

001294

Page No. 1 of 1

1117

MAKE CHECKS PAYABLE TO:

Patricia R Dashnaw, Tax Coll PO Box 306

West Valley, NY 14171

716-942-6016 ext 8

TO PAY IN PERSON

Ashford Community Center 9377 Route 240 West Valley Jan Tu/Th 8-5 W 5-7 Sat 9-11 Feb Tu 8-2 Th 12-5

Mar Tu 8-2 Th 12-5

Weast Donald R Estate Weast Family Trust 16822 Meadow Park Dr Sun City, AZ 85351

SWIS S/B/L ADDRESS & LEGAL DESCRIPTION & CK DIGIT

29.001-1-2 042200 Address: Fox Valley Rd Town of: Ashford

School: West Valley Central

NYS Tax & Finance School District Code:

13,200

62.00

21.290

Roll Sect. 1 260 - Seasonal res Parcel Acreage: 4.64

Account No. 0840

Bank Code

Estimated State Aid:

CNTY 19,991,024

TOWN 144,476

PROPERTY TAXPAYER'S BILL OF RIGHTS

The Total Assessed Value of this property is:

The Uniform Percentage of Value used to establish assessments in your municipality was: The assessor estimates the Full Market Value of this property as of July 1, 2012 was:

If you feel your assessment is too high, you have the right to seek a reduction in the future. For further information, please talk to your assessor or go to www.cattco.org/real_property. Please note that the period for filing complaints

on the above assessment has passed.

Exemption	Value	Tax Purpose	Full Value Estimate	Exemption	Value	Tax Purpose	Full Value Estimate
Exchiption	v aruc	Tux Turpose	I dii value Estillate	Excliption	v aruc	Tax Turpose	Tull value Estillate

PROPERTY TAXES Taxing Purpose	Total Tax Levy	% Change From <u>Prior Year</u>	Taxable Assessed Value or Units	Rates per \$1000 or per Unit	Tax Amount
County Tax - 2014	1.022.579	5.0	13.200.00	13.406789	176.97
Medicaid	600,078	-2.0	13,200.00	7.867488	103.85
Town Tax - 2014	414,872	36.5	13,200.00	5.419489	71.54
West Valley Fire TO	ΓAL 167,093	0.0	13,200.00	2.094571	27.65
If 65 or over, and this is you	ur primary residence, you may be				
eligible for a Sr. Citizen exc	emption. You must apply by 3/1.				
For more information, call your assessor at 716/942-6016					
Town Clerk/Tax Collector Office has been moved to the					
Front of the building. Pleas	e use front door.				

Property description(s): 38/39 05 06

renaity/interest	Amount	<u> 1 otai Due</u>
0.00	380.01	380.01
3.80	380.01	383.81
7.60	380.01	387.61
	0.00 3.80	0.00 380.01 3.80 380.01

TOTAL TAXES DUE

\$380.01

Apply For Third Party Notification By: 11/30/2014

CHECK BOX [] AND RETURN ENTIRE BILL FOR RECEIPT

Bill No. 2014 TOWN & COUNTY TAXES 001294 042200 RECEIVER'S STUB 29.001-1-2 Ashford Town of: Pay By: 01/31/2014 **Bank Code** 0.00 380.01 380.01 School: West Valley Central 02/28/2014 3.80 380.01 383.81 Property Address: Fox Valley Rd TOTAL TAXES DUE 03/31/2014 7.60 380.01 387.61 \$380.01



* For Fiscal Year 01/01/2014 to 12/31/2014

* Warrant Date 12/11/2013

Bill No. Sequence No.

001295 1118

Page No.

1 of 1

MAKE CHECKS PAYABLE TO:

Patricia R Dashnaw, Tax Coll PO Box 306

West Valley, NY 14171

716-942-6016 ext 8

TO PAY IN PERSON

Ashford Community Center 9377 Route 240 West Valley Jan Tu/Th 8-5 W 5-7 Sat 9-11 Feb Tu 8-2 Th 12-5

Mar Tu 8-2 Th 12-5

Weast Donald R Estate Weast Family Trust 16822 Meadow Park Dr Sun City, AZ 85351

SWIS S/B/L ADDRESS & LEGAL DESCRIPTION & CK DIGIT

29.001-1-5.1 042200 Address: Stady Rd Town of: Ashford

School: West Valley Central

NYS Tax & Finance School District Code:

14,700

62.00

321 - Abandoned ag Roll Sect. 1

17.85

Parcel Acreage: Account No.

Bank Code

Estimated State Aid:

CNTY 19,991,024

TOWN 144,476

PROPERTY TAXPAYER'S BILL OF RIGHTS

The Total Assessed Value of this property is:

The Uniform Percentage of Value used to establish assessments in your municipality was: The assessor estimates the Full Market Value of this property as of July 1, 2012 was:

23,710 If you feel your assessment is too high, you have the right to seek a reduction in the future. For further information, please talk to your assessor or go to www.cattco.org/real_property. Please note that the period for filing complaints

on the above assessment has passed.

Town Clerk/Tax Collector Office has been moved to the

Front of the building. Please use front door.

Value Tax Purpose Full Value Estimate Value Exemption Exemption Tax Purpose Full Value Estimate

PROPERTY TAXES Taxing Purpose		Total Tax Levy	% Change From <u>Prior Year</u>	Taxable Assessed Value or Units	Rates per \$1000 or per Unit	Tax Amount
County Tax - 2014		1,022,579	5.0	14,700.00	13.406789	197.08
Medicaid		600,078	-2.0	14,700.00	7.867488	115.65
Town Tax - 2014		414,872	36.5	14,700.00	5.419489	79.67
West Valley Fire	TOTAL	167,093	0.0	14,700.00	2.094571	30.79
If 65 or over, and this is your primary residence, you may be						
eligible for a Sr. Citizen exemption. You must apply by 3/1.						
For more information,	call your asses	ssor at 716/942-6016				

Property description(s): 30 05 06

Penalty/Interest	<u>Amount</u>	Total Due
0.00	423.19	423.19
4.23	423.19	427.42
8.46	423.19	431.65
	0.00 4.23	0.00 423.19 4.23 423.19

TOTAL TAXES DUE

\$423.19

001295

Apply For Third Party Notification By: 11/30/2014

West Valley Central

Stady Rd

CHECK BOX [] AND RETURN ENTIRE BILL FOR RECEIPT

2014 TOWN & COUNTY TAXES RECEIVER'S STUB Ashford Town of:

Pay By: 01/31/2014 0.00 423.19 423.19 02/28/2014 4.23 423.19 03/31/2014 423.19 8.46

427.42 431.65

042200 29.001-1-5.1 **Bank Code**

Bill No.

TOTAL TAXES DUE \$423.19

Weast Donald R Estate Weast Family Trust 16822 Meadow Park Dr Sun City, AZ 85351

School:

Property Address:



* For Fiscal Year 01/01/2014 to 12/31/2014

* Warrant Date 12/11/2013

Bill No. Sequence No.

001296 1119

Page No.

1 of 1

MAKE CHECKS PAYABLE TO:

Patricia R Dashnaw, Tax Coll PO Box 306

716-942-6016 ext 8

West Valley, NY 14171

TO PAY IN PERSON

Ashford Community Center 9377 Route 240 West Valley Jan Tu/Th 8-5 W 5-7 Sat 9-11 Feb Tu 8-2 Th 12-5 Mar Tu 8-2 Th 12-5

Weast Donald R Estate Weast Family Trust 16822 Meadow Park Dr Sun City, AZ 85351

SWIS S/B/L ADDRESS & LEGAL DESCRIPTION & CK DIGIT

29.001-1-11.3 042200 Address: Pinecliff Dr Town of: Ashford

West Valley Central School:

NYS Tax & Finance School District Code:

312 - Vac w/imprv Roll Sect. 1

2.10

Parcel Acreage: Account No.

Bank Code

CNTY 19,991,024 **Estimated State Aid:** 5,400

TOWN 144,476

PROPERTY TAXPAYER'S BILL OF RIGHTS The Total Assessed Value of this property is:

The Uniform Percentage of Value used to establish assessments in your municipality was: 62.00 The assessor estimates the Full Market Value of this property as of July 1, 2012 was: 8,710

If you feel your assessment is too high, you have the right to seek a reduction in the future. For further information, please talk to your assessor or go to www.cattco.org/real_property. Please note that the period for filing complaints on the above assessment has passed.

Value Tax Purpose Full Value Estimate Value Exemption Exemption Tax Purpose Full Value Estimate

PROPERTY TAXES Taxing Purpose	Total Tax Levy	% Change From <u>Prior Year</u>	Taxable Assessed Value or Units	Rates per \$1000 or per Unit	Tax Amount		
County Tax - 2014	1,022,579	5.0	5,400.00	13.406789	72.40		
Medicaid	600,078	-2.0	5,400.00	7.867488	42.48		
Town Tax - 2014	414,872	36.5	5,400.00	5.419489	29.27		
West Valley Fire TOTAL	167,093	0.0	5,400.00	2.094571	11.31		
If 65 or over, and this is your primary residence, you may be							
eligible for a Sr. Citizen exemption. You must apply by 3/1.							
For more information, call your assessor at 716/942-6016							

Property description(s): 22 05 06

Town Clerk/Tax Collector Office has been moved to the

Front of the building. Please use front door.

PENALTY SCHEDULE	Penaity/Interest	Amount	<u> 1 otai Due</u>	TO
Due By: 01/31/2014	0.00	155.46	155.46	TO
02/28/2014	1.55	155.46	157.01	
03/31/2014	3.11	155.46	158.57	

TAL TAXES DUE

\$155.46

Apply For Third Party Notification By: 11/30/2014

CHECK BOX [] AND RETURN ENTIRE BILL FOR RECEIPT

Bill No. 001296 2014 TOWN & COUNTY TAXES 042200 29.001-1-11.3 RECEIVER'S STUB Town of: Ashford Pay By: 01/31/2014 **Bank Code** 0.00 155.46 155.46 School: West Valley Central 02/28/2014 1.55 155.46 157.01 Property Address: Pinecliff Dr TOTAL TAXES DUE 03/31/2014 155.46 158.57 3.11 \$155.46



* For Fiscal Year 01/01/2014 to 12/31/2014

* Warrant Date 12/11/2013

Bill No. Sequence No.

13.15

001297 1120

Page No.

1 of 1

MAKE CHECKS PAYABLE TO:

Patricia R Dashnaw, Tax Coll PO Box 306

West Valley, NY 14171

716-942-6016 ext 8

TO PAY IN PERSON

Ashford Community Center 9377 Route 240 West Valley Jan Tu/Th 8-5 W 5-7 Sat 9-11 Feb Tu 8-2 Th 12-5

Mar Tu 8-2 Th 12-5

Weast Donald R Estate Weast Family Trust 16822 Meadow Park Dr Sun City, AZ 85351

SWIS S/B/L ADDRESS & LEGAL DESCRIPTION & CK DIGIT

29.002-1-16.6 042200

Address: 9280 Roszyk Hill Rd

Town of: Ashford

School: West Valley Central

NYS Tax & Finance School District Code:

37,900

62.00

61.129

270 - Mfg housing Roll Sect. 1 Parcel Acreage:

Account No. 1307

Bank Code

Estimated State Aid:

CNTY 19,991,024

TOWN 144,476

PROPERTY TAXPAYER'S BILL OF RIGHTS

The Total Assessed Value of this property is:

The Uniform Percentage of Value used to establish assessments in your municipality was: The assessor estimates the Full Market Value of this property as of July 1, 2012 was:

If you feel your assessment is too high, you have the right to seek a reduction in the future. For further information, please talk to your assessor or go to www.cattco.org/real_property. Please note that the period for filing complaints

on the above assessment has passed.

For more information, call your assessor at 716/942-6016 Town Clerk/Tax Collector Office has been moved to the

Value Tax Purpose Full Value Estimate Value Exemption Exemption Tax Purpose Full Value Estimate

PROPERTY TAXES		% Change From	Taxable Assessed Value or Units	Rates per \$1000			
Taxing Purpose	Total Tax Levy	Prior Year		or per Unit	Tax Amount		
County Tax - 2014	1,022,579	5.0	37,900.00	13.406789	508.12		
Medicaid	600,078	-2.0	37,900.00	7.867488	298.18		
Town Tax - 2014	414,872	36.5	37,900.00	5.419489	205.40		
West Valley Fire TOTAL	167,093	0.0	37,900.00	2.094571	79.38		
West Valley Light TOTAL	9,239	0.0	18,950.00	.743235	14.08		
If 65 or over, and this is your primary residence, you may be							
eligible for a Sr. Citizen exemption. You must apply by 3/1.							

Property description(s): 13 05 06

Front of the building. Please use front door.

PENALTY SCHEDULE	Penalty/Interest	<u>Amount</u>	Total Due
Due By: 01/31/2014	0.00	1,105.16	1,105.16
02/28/2014	11.05	1,105.16	1,116.21
03/31/2014	22.10	1,105.16	1,127.26

TOTAL TAXES DUE

\$1,105.16

Apply For Third Party Notification By: 11/30/2014

CHECK BOX [] AND RETURN ENTIRE BILL FOR RECEIPT

Bill No. 2014 TOWN & COUNTY TAXES 001297 042200 29.002-1-16.6 RECEIVER'S STUB Ashford Town of: Pay By: 01/31/2014 **Bank Code** 0.00 1.105.16 1.105.16 School: West Valley Central 02/28/2014 11.05 1,105.16 1,116.21 Property Address: 9280 Roszyk Hill Rd TOTAL TAXES DUE 03/31/2014 22.10 1,105.16 1,127.26 \$1,105.16



* For Fiscal Year 01/01/2014 to 12/31/2014

* Warrant Date 12/11/2013

Bill No. Sequence No.

001298

Page No.

1121 1 of 1

MAKE CHECKS PAYABLE TO:

Patricia R Dashnaw, Tax Coll PO Box 306

West Valley, NY 14171

716-942-6016 ext 8

TO PAY IN PERSON

Ashford Community Center 9377 Route 240 West Valley Jan Tu/Th 8-5 W 5-7 Sat 9-11

Feb Tu 8-2 Th 12-5 Mar Tu 8-2 Th 12-5

Weaver Joanne R 5210 Riceville Rd West Valley, NY 14171 SWIS S/B/L ADDRESS & LEGAL DESCRIPTION & CK DIGIT

042200 29.002-1-16.1 Address: Nys Rte 240 Town of: Ashford

West Valley Central School:

NYS Tax & Finance School District Code:

4,400

62.00

7.097

Roll Sect. 1 323 - Vacant rural Parcel Acreage: 17.42

Account No.

Bank Code

Estimated State Aid:

CNTY 19,991,024

TOWN 144,476

PROPERTY TAXPAYER'S BILL OF RIGHTS

The Total Assessed Value of this property is:

The Uniform Percentage of Value used to establish assessments in your municipality was: The assessor estimates the Full Market Value of this property as of July 1, 2012 was:

If you feel your assessment is too high, you have the right to seek a reduction in the future. For further information, please talk to your assessor or go to www.cattco.org/real_property. Please note that the period for filing complaints

on the above assessment has passed.

Town Clerk/Tax Collector Office has been moved to the

Front of the building. Please use front door.

Exemption	<u>Value</u>	Tax Purpose	Full Value Estimate	Exemption	Value	Tax Purpose	Full Value Estimate
------------------	--------------	-------------	---------------------	------------------	-------	-------------	---------------------

PROPERTY TAXES Taxing Purpose	<u>S</u>	Total Tax Levy	% Change From <u>Prior Year</u>	Taxable Assessed Value or Units	Rates per \$1000 or per Unit	Tax Amount
County Tax - 2014		1,022,579	5.0	4,400.00	13.406789	58.99
Medicaid		600,078	-2.0	4,400.00	7.867488	34.62
Town Tax - 2014		414,872	36.5	4,400.00	5.419489	23.85
West Valley Fire	TOTAL	167,093	0.0	4,400.00	2.094571	9.22
West Valley Light	TOTAL	9,239	0.0	4,400.00	.743235	3.27
If 65 or over, and this is your primary residence, you may be						
eligible for a Sr. Citiz	en exemption	. You must apply by 3/1.				
For more information	call your ass	essor at 716/942-6016				

Property description(s): 13 05 06

Penalty/Interest	<u>Amount</u>	Total Due
0.00	129.95	129.95
1.30	129.95	131.25
2.60	129.95	132.55
	0.00 1.30	0.00 129.95 1.30 129.95

TOTAL TAXES DUE

\$129.95

Apply For Third Party Notification By: 11/30/2014

CHECK BOX [] AND RETURN ENTIRE BILL FOR RECEIPT

Town of:	Ashford	20	2014 TOWN & COUNTY TAXES RECEIVER'S STUB			Bill No. 042200	001298 29.002-1-16.1	
School:	West Valley Central	Pay By:	01/31/2014	0.00	129.95	129.95	Bank Cod	e
Property Address:	Nys Rte 240		02/28/2014 03/31/2014	1.30 2.60	129.95 129.95	131.25 132.55	TOTAL	TAXES DUE \$129.95

Weaver Joanne R 5210 Riceville Rd West Valley, NY 14171



* For Fiscal Year 01/01/2014 to 12/31/2014

* Warrant Date 12/11/2013

Bill No. Sequence No.

001299 1122

Page No. 1 of 1

MAKE CHECKS PAYABLE TO:

Patricia R Dashnaw, Tax Coll

PO Box 306 West Valley, NY 14171

716-942-6016 ext 8

TO PAY IN PERSON

Mar Tu 8-2 Th 12-5

Ashford Community Center 9377 Route 240 West Valley Jan Tu/Th 8-5 W 5-7 Sat 9-11 Feb Tu 8-2 Th 12-5

Webster James A Webster Betty 5473 Pinecliff Dr West Valley, NY 14171

SWIS S/B/L ADDRESS & LEGAL DESCRIPTION & CK DIGIT

29.007-3-22 042200 Address: 5473 Pinecliff Dr

Town of: Ashford

West Valley Central School:

NYS Tax & Finance School District Code:

51.500

62.00

83.065

210 - 1 Family Res Roll Sect. 1 **Parcel Dimensions:** 74.00 X 106.00

Account No.

Bank Code

Estimated State Aid:

Value

CNTY 19,991,024

TOWN 144,476

Full Value Estimate

PROPERTY TAXPAYER'S BILL OF RIGHTS

The Total Assessed Value of this property is: The Uniform Percentage of Value used to establish assessments in your municipality was: The assessor estimates the Full Market Value of this property as of July 1, 2012 was:

If you feel your assessment is too high, you have the right to seek a reduction in the future. For further information, please talk to your assessor or go to www.cattco.org/real_property. Please note that the period for filing complaints

on the above assessment has passed.

Value Tax Purpose Full Value Estimate Exemption Exemption Cvet C/t 12,400 COUNTY/TOWN 20,000

Tax Purpose

PROPERTY TAXES <u>Taxing Purpose</u>	<u>S</u>	Total Tax Levy	% Change From <u>Prior Year</u>	Taxable Assessed Value or Units	Rates per \$1000 or per Unit	Tax Amount
County Tax - 2014		1,022,579	5.0	39,100.00	13.406789	524.21
Medicaid		600,078	-2.0	39,100.00	7.867488	307.62
Town Tax - 2014		414,872	36.5	39,100.00	5.419489	211.90
West Valley Fire	TOTAL	167,093	0.0	51,500.00	2.094571	107.87
West Valley Light	TOTAL	9,239	0.0	51,500.00	.743235	38.28
If 65 or over, and this	is your prima	ry residence, you may be				
eligible for a Sr. Citiz	en exemption	You must apply by 3/1				

For more information, call your assessor at 716/942-6016 Town Clerk/Tax Collector Office has been moved to the Front of the building. Please use front door.

Property description(s): 22 05 06

Penalty/Interest	<u>Amount</u>	Total Due
0.00	1,189.88	1,189.88
11.90	1,189.88	1,201.78
23.80	1,189.88	1,213.68
	0.00 11.90	0.00 1,189.88 11.90 1,189.88

TOTAL TAXES DUE

23.80

\$1,189.88

001299

\$1,189.88

29.007-3-22

Apply For Third Party Notification By: 11/30/2014

1,213.68

CHECK BOX [] AND RETURN ENTIRE BILL FOR RECEIPT

Bill No. 2014 TOWN & COUNTY TAXES 042200 RECEIVER'S STUB Ashford Town of: Pay By: 01/31/2014 **Bank Code** 0.00 1.189.88 1.189.88 School: West Valley Central 02/28/2014 11.90 1,189.88 1,201.78 Property Address: 5473 Pinecliff Dr TOTAL TAXES DUE

03/31/2014

Webster James A Webster Betty 5473 Pinecliff Dr West Valley, NY 14171

1,189.88

* For Fiscal Year 01/01/2014 to 12/31/2014

* Warrant Date 12/11/2013

Bill No. Sequence No.

001300

Page No. 1 of 1

1123

MAKE CHECKS PAYABLE TO:

Patricia R Dashnaw, Tax Coll PO Box 306

West Valley, NY 14171

716-942-6016 ext 8

TO PAY IN PERSON

Ashford Community Center 9377 Route 240 West Valley Jan Tu/Th 8-5 W 5-7 Sat 9-11 Feb Tu 8-2 Th 12-5

Mar Tu 8-2 Th 12-5

Webster James A Webster Betty 5473 Pinecliff Dr West Valley, NY 14171

SWIS S/B/L ADDRESS & LEGAL DESCRIPTION & CK DIGIT

29.007-3-23 042200 Address: Pinecliff Dr Town of: Ashford

West Valley Central School:

NYS Tax & Finance School District Code:

5,000

62.00

8,065

314 - Rural vac<10 Roll Sect. 1 **Parcel Dimensions:** 74.00 X 106.00

Account No.

Bank Code

Estimated State Aid:

CNTY 19,991,024

TOWN 144,476

PROPERTY TAXPAYER'S BILL OF RIGHTS

The Total Assessed Value of this property is:

The Uniform Percentage of Value used to establish assessments in your municipality was: The assessor estimates the Full Market Value of this property as of July 1, 2012 was:

If you feel your assessment is too high, you have the right to seek a reduction in the future. For further information, please talk to your assessor or go to www.cattco.org/real_property. Please note that the period for filing complaints on the above assessment has passed.

Value Tax Purpose Full Value Estimate Value Exemption Exemption Tax Purpose Full Value Estimate

PROPERTY TAXES Taxing Purpose	Total Tax Levy	% Change From <u>Prior Year</u>	Taxable Assessed Value or Units	Rates per \$1000 or per Unit	Tax Amount		
County Tax - 2014	1,022,579	5.0	5,000.00	13.406789	67.03		
Medicaid	600,078	-2.0	5,000.00	7.867488	39.34		
Town Tax - 2014	414,872	36.5	5,000.00	5.419489	27.10		
West Valley Fire TO	TAL 167,093	0.0	5,000.00	2.094571	10.47		
West Valley Light TO	TAL 9,239	0.0	5,000.00	.743235	3.72		
If 65 or over, and this is your primary residence, you may be							

eligible for a Sr. Citizen exemption. You must apply by 3/1. For more information, call your assessor at 716/942-6016 Town Clerk/Tax Collector Office has been moved to the Front of the building. Please use front door.

Property description(s): 22 -05

PENALTY SCHEDULE	Penalty/Interest	Amount	Total Due	TOTAL TAVECDIE
Due By: 01/31/2014	0.00	147.66	147.66	TOTAL TAXES DUE
02/28/2014	1.48	147.66	149.14	
03/31/2014	2.95	147.66	150.61	

\$147.66

Apply For Third Party Notification By: 11/30/2014

CHECK BOX [] AND RETURN ENTIRE BILL FOR RECEIPT

Bill No. 001300 2014 TOWN & COUNTY TAXES 042200 RECEIVER'S STUB 29.007-3-23 Ashford Town of: Pay By: 01/31/2014 **Bank Code** 0.00 147.66 147.66 School: West Valley Central 02/28/2014 1.48 147.66 149.14 Property Address: Pinecliff Dr TOTAL TAXES DUE 03/31/2014 2.95 147.66 150.61 \$147.66

Webster James A Webster Betty 5473 Pinecliff Dr West Valley, NY 14171



* For Fiscal Year 01/01/2014 to 12/31/2014

* Warrant Date 12/11/2013

Bill No. Sequence No.

001301

Page No.

1124 1 of 1

MAKE CHECKS PAYABLE TO:

Patricia R Dashnaw, Tax Coll PO Box 306

West Valley, NY 14171

716-942-6016 ext 8

TO PAY IN PERSON

Ashford Community Center 9377 Route 240 West Valley Jan Tu/Th 8-5 W 5-7 Sat 9-11 Feb Tu 8-2 Th 12-5

Mar Tu 8-2 Th 12-5

Webster James A Webster Betty J 5473 Pinecliff Dr West Valley, NY 14171

SWIS S/B/L ADDRESS & LEGAL DESCRIPTION & CK DIGIT

29.011-2-10 042200 Address: 5337 Depot St Town of: Ashford

School: West Valley Central

NYS Tax & Finance School District Code:

67,700

62.00

109,194

220 - 2 Family Res Roll Sect. 1 **Parcel Dimensions:** 109.00 X 380.00

Account No.

Bank Code

Estimated State Aid:

CNTY 19,991,024

TOWN 144,476

PROPERTY TAXPAYER'S BILL OF RIGHTS

The Total Assessed Value of this property is:

For more information, call your assessor at 716/942-6016 Town Clerk/Tax Collector Office has been moved to the

The Uniform Percentage of Value used to establish assessments in your municipality was: The assessor estimates the Full Market Value of this property as of July 1, 2012 was:

If you feel your assessment is too high, you have the right to seek a reduction in the future. For further information, please talk to your assessor or go to www.cattco.org/real_property. Please note that the period for filing complaints on the above assessment has passed.

Value Tax Purpose Full Value Estimate Value Exemption Exemption Tax Purpose Full Value Estimate

PROPERTY TAXES Taxing Purpose	Total Tax Levy	% Change From Prior Year	Taxable Assessed Value or Units	Rates per \$1000 or per Unit	Tax Amount
<u></u> _					
County Tax - 2014	1,022,579	5.0	67,700.00	13.406789	907.64
Medicaid	600,078	-2.0	67,700.00	7.867488	532.63
Town Tax - 2014	414,872	36.5	67,700.00	5.419489	366.90
West Valley Fire TOTAL	167,093	0.0	67,700.00	2.094571	141.80
West Valley Light TOTAL	9,239	0.0	67,700.00	.743235	50.32
If 65 or over, and this is your prin	nary residence, you may be				
eligible for a Sr. Citizen exemption	on. You must apply by 3/1.				

Property description(s): 14 05 06

Front of the building. Please use front door.

PENALTY SCHEDULE	Penaity/Interest	<u>Amount</u>	Total Due
Due By: 01/31/2014	0.00	1,999.29	1,999.29
02/28/2014	19.99	1,999.29	2,019.28
03/31/2014	39.99	1,999.29	2,039.28

TOTAL TAXES DUE

\$1,999.29

Apply For Third Party Notification By: 11/30/2014

CHECK BOX [] AND RETURN ENTIRE BILL FOR RECEIPT

Bill No. 2014 TOWN & COUNTY TAXES 001301 042200 RECEIVER'S STUB 29.011-2-10 Ashford Town of: Pay By: 01/31/2014 **Bank Code** 0.00 1,999,29 1,999.29 School: West Valley Central 02/28/2014 19.99 1,999.29 2,019.28 Property Address: 5337 Depot St TOTAL TAXES DUE 1,999.29 03/31/2014 39.99 2,039.28 \$1,999.29

Webster James A Webster Betty J 5473 Pinecliff Dr West Valley, NY 14171



* For Fiscal Year 01/01/2014 to 12/31/2014

* Warrant Date 12/11/2013

Bill No. Sequence No.

001302 1125

Page No. 1 of 1

MAKE CHECKS PAYABLE TO:

Patricia R Dashnaw, Tax Coll

PO Box 306 West Valley, NY 14171

716-942-6016 ext 8

TO PAY IN PERSON

Ashford Community Center 9377 Route 240 West Valley Jan Tu/Th 8-5 W 5-7 Sat 9-11

Feb Tu 8-2 Th 12-5 Mar Tu 8-2 Th 12-5

Weiss James A Weiss Holly A 62 Dubonnet Depew, NY 14043 SWIS S/B/L ADDRESS & LEGAL DESCRIPTION & CK DIGIT

19.001-2-15 042200

Address: Us Rte 219 (Off)

Town of: Ashford

School: West Valley Central

NYS Tax & Finance School District Code: Roll Sect. 1

260 - Seasonal res 5.00

20,600

62.00

Parcel Acreage: Account No.

Bank Code

Estimated State Aid:

CNTY 19,991,024

TOWN 144,476

PROPERTY TAXPAYER'S BILL OF RIGHTS

The Total Assessed Value of this property is:

The Uniform Percentage of Value used to establish assessments in your municipality was: The assessor estimates the Full Market Value of this property as of July 1, 2012 was:

33,226 If you feel your assessment is too high, you have the right to seek a reduction in the future. For further information, please talk to your assessor or go to www.cattco.org/real_property. Please note that the period for filing complaints

on the above assessment has passed.

Value Tax Purpose Full Value Estimate Value Exemption Exemption Tax Purpose Full Value Estimate

PROPERTY TAXES <u>Taxing Purpose</u>	Total Tax Levy	% Change From <u>Prior Year</u>	Taxable Assessed Value or Units	Rates per \$1000 or per Unit	Tax Amount
County Tax - 2014	1,022,579	5.0	20,600.00	13.406789	276.18
Medicaid	600,078	-2.0	20,600.00	7.867488	162.07
Town Tax - 2014	414,872	36.5	20,600.00	5.419489	111.64
West Valley Fire TOTAL	167,093	0.0	20,600.00	2.094571	43.15
If 65 or over, and this is your prima	ry residence, you may be				
eligible for a Sr. Citizen exemption	. You must apply by 3/1.				

For more information, call your assessor at 716/942-6016 Town Clerk/Tax Collector Office has been moved to the Front of the building. Please use front door.

Property description(s): 10 06 07 NRF

Penalty/Interest	<u>Amount</u>	Total Due
0.00	593.04	593.04
5.93	593.04	598.97
11.86	593.04	604.90
	0.00 5.93	0.00 593.04 5.93 593.04

TOTAL TAXES DUE

\$593.04

\$593.04

Apply For Third Party Notification By: 11/30/2014

CHECK BOX [] AND RETURN ENTIRE BILL FOR RECEIPT

Bill No. 001302 2014 TOWN & COUNTY TAXES 042200 19.001-2-15 RECEIVER'S STUB Ashford Town of: Pay By: 01/31/2014 **Bank Code** 0.00 593.04 593.04 School: West Valley Central 02/28/2014 5.93 593.04 598.97 Property Address: Us Rte 219 (Off) TOTAL TAXES DUE 03/31/2014 593.04 604.90 11.86

Weiss James A Weiss Holly A 62 Dubonnet Depew, NY 14043



* For Fiscal Year 01/01/2014 to 12/31/2014

* Warrant Date 12/11/2013

Bill No. Sequence No.

001303

Page No.

1126 1 of 1

MAKE CHECKS PAYABLE TO:

Patricia R Dashnaw, Tax Coll PO Box 306

West Valley, NY 14171

716-942-6016 ext 8

TO PAY IN PERSON

Ashford Community Center 9377 Route 240 West Valley Jan Tu/Th 8-5 W 5-7 Sat 9-11 Feb Tu 8-2 Th 12-5

Mar Tu 8-2 Th 12-5

Welling William M Welling Suzanna 5437 Pinecliff Dr West Valley, NY 14171

SWIS S/B/L ADDRESS & LEGAL DESCRIPTION & CK DIGIT

29.007-3-24 042200 Address: 5437 Pinecliff Dr

Town of: Ashford

West Valley Central School:

NYS Tax & Finance School District Code:

64,300

62.00

103,710

210 - 1 Family Res Roll Sect. 1

Parcel Dimensions: 74.00 X 148.00

Account No.

Bank Code

Estimated State Aid:

CNTY 19,991,024

TOWN 144,476

PROPERTY TAXPAYER'S BILL OF RIGHTS

The Total Assessed Value of this property is:

The Uniform Percentage of Value used to establish assessments in your municipality was:

The assessor estimates the Full Market Value of this property as of July 1, 2012 was:

If you feel your assessment is too high, you have the right to seek a reduction in the future. For further information, please talk to your assessor or go to www.cattco.org/real_property. Please note that the period for filing complaints

on the above assessment has passed.

Value Tax Purpose Full Value Estimate Value Exemption Exemption Tax Purpose Full Value Estimate

PROPERTY TAXES	<u>S</u>		% Change From	Taxable Assessed Value or Units	Rates per \$1000	
Taxing Purpose		Total Tax Levy	Prior Year		or per Unit	Tax Amount
County Tax - 2014		1,022,579	5.0	64,300.00	13.406789	862.06
Medicaid		600,078	-2.0	64,300.00	7.867488	505.88
Town Tax - 2014		414,872	36.5	64,300.00	5.419489	348.47
West Valley Fire	TOTAL	167,093	0.0	64,300.00	2.094571	134.68
West Valley Light	TOTAL	9,239	0.0	64,300.00	.743235	47.79
If 65 or over and this	is your prima	ry residence, you may be				

If 65 or over, and this is your primary residence, you may be eligible for a Sr. Citizen exemption. You must apply by 3/1. For more information, call your assessor at 716/942-6016 Town Clerk/Tax Collector Office has been moved to the Front of the building. Please use front door.

Property description(s): 22 05 06

PENALTY SCHEDULE	Penalty/Interest	Amount	Total Due	TOTAL TAVECDIE
Due By: 01/31/2014	0.00	1,898.88	1,898.88	TOTAL TAXES DUE
02/28/2014	18.99	1,898.88	1,917.87	
03/31/2014	37.98	1,898.88	1,936.86	

\$1,898.88

001303

\$1,898.88

29.007-3-24

042200

Apply For Third Party Notification By: 11/30/2014

1,936.86

CHECK BOX [] AND RETURN ENTIRE BILL FOR RECEIPT

Bill No. 2014 TOWN & COUNTY TAXES RECEIVER'S STUB Ashford Town of: Pay By: 01/31/2014 **Bank Code** 0.00 1.898.88 1.898.88 School: West Valley Central 02/28/2014 18.99 1,898.88 1,917.87 Property Address: 5437 Pinecliff Dr TOTAL TAXES DUE

03/31/2014

Welling William M Welling Suzanna 5437 Pinecliff Dr West Valley, NY 14171



1,898.88

37.98

* For Fiscal Year 01/01/2014 to 12/31/2014

* Warrant Date 12/11/2013

Bill No. Sequence No.

001304

Page No.

1127 1 of 1

MAKE CHECKS PAYABLE TO:

Patricia R Dashnaw, Tax Coll PO Box 306

West Valley, NY 14171

716-942-6016 ext 8

TO PAY IN PERSON

Ashford Community Center 9377 Route 240 West Valley Jan Tu/Th 8-5 W 5-7 Sat 9-11 Feb Tu 8-2 Th 12-5

Mar Tu 8-2 Th 12-5

Welty Robert E Jr 9255 Neff Rd

West Valley, NY 14171

SWIS S/B/L ADDRESS & LEGAL DESCRIPTION & CK DIGIT

28.007-1-2 042200 Address: 9255 Neff Rd Town of: Ashford

West Valley Central School:

NYS Tax & Finance School District Code: 210 - 1 Family Res Roll Sect. 1

19,700

62.00

31.774

Parcel Dimensions: 90.00 X 65.00

Account No.

Bank Code

Estimated State Aid:

CNTY 19,991,024

TOWN 144,476

PROPERTY TAXPAYER'S BILL OF RIGHTS

The Total Assessed Value of this property is:

For more information, call your assessor at 716/942-6016 Town Clerk/Tax Collector Office has been moved to the

The Uniform Percentage of Value used to establish assessments in your municipality was: The assessor estimates the Full Market Value of this property as of July 1, 2012 was:

If you feel your assessment is too high, you have the right to seek a reduction in the future. For further information, please talk to your assessor or go to www.cattco.org/real_property. Please note that the period for filing complaints on the above assessment has passed.

Value Tax Purpose Full Value Estimate Value Exemption Exemption Tax Purpose Full Value Estimate

PROPERTY TAXE	E <u>S</u>		% Change From	Taxable Assessed Value or Units	Rates per \$1000	
Taxing Purpose		Total Tax Levy	Prior Year	Tunus Tabbesseu Vunue of Chins	or per Unit	Tax Amount
County Tax - 2014		1,022,579	5.0	19,700.00	13.406789	264.11
Medicaid		600,078	-2.0	19,700.00	7.867488	154.99
Town Tax - 2014		414,872	36.5	19,700.00	5.419489	106.76
West Valley Fire	TOTAL	167,093	0.0	19,700.00	2.094571	41.26
Ashford Light	TOTAL	2,311	0.0	19,700.00	.560332	11.04
If 65 or over, and thi	is is your prima	ry residence, you may be				
eligible for a Sr. Citi	zen exemption.	You must apply by 3/1.				

Property description(s): 62 05 06

Front of the building. Please use front door.

PENALTY SCHEDULE	Penaity/Interest	<u>Amount</u>	Total Due
Due By: 01/31/2014	0.00	578.16	578.16
02/28/2014	5.78	578.16	583.94
03/31/2014	11.56	578.16	589.72

TOTAL TAXES DUE

\$578.16

Apply For Third Party Notification By: 11/30/2014

CHECK BOX [] AND RETURN ENTIRE BILL FOR RECEIPT

Bill No. 001304 2014 TOWN & COUNTY TAXES 042200 RECEIVER'S STUB 28.007-1-2 Ashford Town of: Pay By: 01/31/2014 **Bank Code** 0.00 578.16 578.16 School: West Valley Central 02/28/2014 5.78 578.16 583.94 Property Address: 9255 Neff Rd TOTAL TAXES DUE 03/31/2014 578.16 589.72 11.56 \$578.16

Welty Robert E Jr 9255 Neff Rd West Valley, NY 14171



* For Fiscal Year 01/01/2014 to 12/31/2014

* Warrant Date 12/11/2013

Bill No. Sequence No.

001305

Page No.

1128 1 of 1

MAKE CHECKS PAYABLE TO:

Patricia R Dashnaw, Tax Coll PO Box 306

West Valley, NY 14171

716-942-6016 ext 8

TO PAY IN PERSON

Ashford Community Center 9377 Route 240 West Valley Jan Tu/Th 8-5 W 5-7 Sat 9-11

Feb Tu 8-2 Th 12-5 Mar Tu 8-2 Th 12-5

Werchowski August W Werchowski Rebecca L Liv Tr 9835 Dutch Hill Rd West Valley, NY 14171

SWIS S/B/L ADDRESS & LEGAL DESCRIPTION & CK DIGIT

19.004-1-7.2 042200

Address: 9835 Dutch Hill Rd

Town of: Ashford

West Valley Central School:

NYS Tax & Finance School District Code:

280 - Res Multiple Roll Sect. 1 856.40 X 0.00

Parcel Dimensions:

183,100

295,323

62.00

Account No. 1502

Bank Code

Estimated State Aid:

CNTY 19,991,024

TOWN 144,476

PROPERTY TAXPAYER'S BILL OF RIGHTS

The Total Assessed Value of this property is:

The Uniform Percentage of Value used to establish assessments in your municipality was: The assessor estimates the Full Market Value of this property as of July 1, 2012 was:

If you feel your assessment is too high, you have the right to seek a reduction in the future. For further information, please talk to your assessor or go to www.cattco.org/real_property. Please note that the period for filing complaints

on the above assessment has passed.

Exemption	<u>Value</u> <u>Tax Purpose</u> <u>I</u>	Full Value Estimate	<u>Exemption</u>	<u>Value</u>	Tax Purpose	Full Value Estimate
Cvet C/t	12,400 COUNTY/TOWN	20,000	Ag Dist	8,037	7 CO/TOWN/SCH	12,963

PROPERTY TAXES <u>Taxing Purpose</u>	Total Tax Levy	% Change From <u>Prior Year</u>	Taxable Assessed Value or Units	Rates per \$1000 or per Unit	Tax Amount
County Tax - 2014	1,022,579	5.0	162,663.00	13.406789	2,180.79
Medicaid	600,078	-2.0	162,663.00	7.867488	1,279.75
Town Tax - 2014	414,872	36.5	162,663.00	5.419489	881.55
West Valley Fire TOTAL	167,093	0.0	183,100.00	2.094571	383.52
If 65 or over, and this is your primary residence, you may be					
eligible for a Sr. Citizen exemption.	You must apply by 3/1.				

Front of the building. Please use front door.

For more information, call your assessor at 716/942-6016 Town Clerk/Tax Collector Office has been moved to the

MAY BE SUBJECT TO PAYMENT UNDER AG DIST LAW UNTIL 2017

Property description(s): 56 05 06

PENALTY SCHEDULE	Penaity/Interest	<u>Amount</u>	Total Due
Due By: 01/31/2014	0.00	4,725.61	4,725.61
02/28/2014	47.26	4,725.61	4,772.87
03/31/2014	94.51	4,725.61	4,820.12

TOTAL TAXES DUE

94.51

\$4,725.61

\$4,725.61

Apply For Third Party Notification By: 11/30/2014

4,820.12

CHECK BOX [] AND RETURN ENTIRE BILL FOR RECEIPT

Bill No. 001305 2014 TOWN & COUNTY TAXES 042200 19.004-1-7.2 RECEIVER'S STUB Town of: Ashford Pay By: 01/31/2014 **Bank Code** 0.00 4,725.61 4,725.61 School: West Valley Central 02/28/2014 47.26 4,725.61 4,772.87 Property Address: 9835 Dutch Hill Rd TOTAL TAXES DUE

03/31/2014

Werchowski August W Werchowski Rebecca L Liv Tr 9835 Dutch Hill Rd West Valley, NY 14171



4,725.61

* For Fiscal Year 01/01/2014 to 12/31/2014

* Warrant Date 12/11/2013

Bill No. Sequence No.

5.87

001306 1129

Page No.

1 of 1

MAKE CHECKS PAYABLE TO:

Patricia R Dashnaw, Tax Coll PO Box 306

West Valley, NY 14171

716-942-6016 ext 8

TO PAY IN PERSON

Ashford Community Center 9377 Route 240 West Valley Jan Tu/Th 8-5 W 5-7 Sat 9-11

Feb Tu 8-2 Th 12-5 Mar Tu 8-2 Th 12-5

West David A West Barbara J 10179 Route 240 West Valley, NY 14171 SWIS S/B/L ADDRESS & LEGAL DESCRIPTION & CK DIGIT

20.001-1-18 042200

Address: 10193 Nys Rte 240

Town of: Ashford

School: West Valley Central

NYS Tax & Finance School District Code:

210 - 1 Family Res Roll Sect. 1

Parcel Acreage: Account No.

Bank Code

CNTY 19,991,024 **Estimated State Aid:**

83,000

62.00

133.871

TOWN 144,476

PROPERTY TAXPAYER'S BILL OF RIGHTS

The Total Assessed Value of this property is:

The Uniform Percentage of Value used to establish assessments in your municipality was:

The assessor estimates the Full Market Value of this property as of July 1, 2012 was:

If you feel your assessment is too high, you have the right to seek a reduction in the future. For further information, please talk to your assessor or go to www.cattco.org/real_property. Please note that the period for filing complaints on the above assessment has passed.

Value Tax Purpose Full Value Estimate Value Exemption Exemption Tax Purpose Full Value Estimate 7,440 COUNTY/TOWN Wvet C/t 12,000

PROPERTY TAXES		% Change From	Taxable Assessed Value or Units	Rates per \$1000		
Taxing Purpose	Total Tax Levy	Prior Year		or per Unit	Tax Amount	
County Tax - 2014	1,022,579	5.0	75,560.00	13.406789	1,013.02	
Medicaid	600,078	-2.0	75,560.00	7.867488	594.47	
Town Tax - 2014	414,872	36.5	75,560.00	5.419489	409.50	
West Valley Fire TOT	AL 167,093	0.0	83,000.00	2.094571	173.85	
If 65 or over, and this is your primary residence, you may be						
eligible for a Sr. Citizen ever	nntion You must apply by 3/1					

eligible for a Sr. Citizen exemption. You must apply by 3/1. For more information, call your assessor at 716/942-6016 Town Clerk/Tax Collector Office has been moved to the Front of the building. Please use front door.

Property description(s): 49 06 06 INC 20.001-1-15

10193 Nys Rte 240

PENALTY SCHEDULE	Penalty/Interest	<u>Amount</u>	Total Due
Due By: 01/31/2014	0.00	2,190.84	2,190.84
02/28/2014	21.91	2,190.84	2,212.75
03/31/2014	43.82	2,190.84	2,234.66

TOTAL TAXES DUE

\$2,190.84

Apply For Third Party Notification By: 11/30/2014

CHECK BOX [] AND RETURN ENTIRE BILL FOR RECEIPT

2014 TOWN & COUNTY TAXES RECEIVER'S STUB Ashford Town of: School: West Valley Central

Pay By: 01/31/2014 0.00 2,190,84 02/28/2014 21.91 2,190.84

2.190.84 2,212.75 03/31/2014 2,190.84 2,234.66 43.82

042200 20.001-1-18 **Bank Code**

001306

Bill No.

TOTAL TAXES DUE \$2,190.84

West David A West Barbara J 10179 Route 240 West Valley, NY 14171



* For Fiscal Year 01/01/2014 to 12/31/2014

* Warrant Date 12/11/2013

Bill No. Sequence No.

001307

Page No.

1130 1 of 1

MAKE CHECKS PAYABLE TO:

Patricia R Dashnaw, Tax Coll PO Box 306

West Valley, NY 14171

716-942-6016 ext 8

TO PAY IN PERSON Ashford Community Center

9377 Route 240 West Valley Jan Tu/Th 8-5 W 5-7 Sat 9-11

Feb Tu 8-2 Th 12-5 Mar Tu 8-2 Th 12-5

West David A. 10179 Rte 240

West Valley, NY 14171

SWIS S/B/L ADDRESS & LEGAL DESCRIPTION & CK DIGIT

11.003-2-2 042200

Address: 10821 Nys Rte 240

Town of: Ashford

Griffith Institute School:

NYS Tax & Finance School District Code:

66,800

62.00

107,742

240 - Rural res Roll Sect. 1 Parcel Acreage: 32.02

Account No. 0374

Bank Code

Estimated State Aid:

CNTY 19,991,024

TOWN 144,476

PROPERTY TAXPAYER'S BILL OF RIGHTS

The Total Assessed Value of this property is:

The Uniform Percentage of Value used to establish assessments in your municipality was:

The assessor estimates the Full Market Value of this property as of July 1, 2012 was:

If you feel your assessment is too high, you have the right to seek a reduction in the future. For further information, please talk to your assessor or go to www.cattco.org/real_property. Please note that the period for filing complaints on the above assessment has passed.

Value Tax Purpose Full Value Estimate Value Exemption Exemption Tax Purpose Full Value Estimate

PROPERTY TAXES <u>Taxing Purpose</u>	Total Tax Levy	% Change From <u>Prior Year</u>	Taxable Assessed Value or Units	Rates per \$1000 or per Unit	Tax Amount	
County Tax - 2014	1,022,579	5.0	66,800.00	13.406789	895.57	
Medicaid	600,078	-2.0	66,800.00	7.867488	525.55	
Town Tax - 2014	414,872	36.5	66,800.00	5.419489	362.02	
West Valley Fire TOTAL	167,093	0.0	66,800.00	2.094571	139.92	
If 65 or over, and this is your primary residence, you may be						
eligible for a Sr. Citizen exemption.	You must apply by 3/1.					

For more information, call your assessor at 716/942-6016 Town Clerk/Tax Collector Office has been moved to the Front of the building. Please use front door.

Property description(s): 58/64 06 06

PENALTY SCHEDULE	Penalty/Interest	<u>Amount</u>	Total Due	TOTAL TAX
Due By: 01/31/2014	0.00	1,923.06	1,923.06	TOTAL TAX
02/28/2014	19.23	1,923.06	1,942.29	
03/31/2014	38.46	1,923.06	1,961.52	

XES DUE \$1,923.06

Apply For Third Party Notification By: 11/30/2014

CHECK BOX [] AND RETURN ENTIRE BILL FOR RECEIPT

Bill No. 001307 2014 TOWN & COUNTY TAXES 042200 RECEIVER'S STUB 11.003-2-2 Ashford Town of: Pay By: 01/31/2014 **Bank Code** 0.00 1.923.06 1,923.06 School: Griffith Institute 02/28/2014 19.23 1,923.06 1,942.29 Property Address: 10821 Nys Rte 240 TOTAL TAXES DUE 03/31/2014 38.46 1,923.06 1,961.52 \$1,923.06

West David A. 10179 Rte 240 West Valley, NY 14171



* For Fiscal Year 01/01/2014 to 12/31/2014

* Warrant Date 12/11/2013

Bill No. Sequence No.

001308 1131

Page No.

1 of 1

MAKE CHECKS PAYABLE TO:

Patricia R Dashnaw, Tax Coll PO Box 306

716-942-6016 ext 8

West Valley, NY 14171

TO PAY IN PERSON

Ashford Community Center 9377 Route 240 West Valley Jan Tu/Th 8-5 W 5-7 Sat 9-11 Feb Tu 8-2 Th 12-5 Mar Tu 8-2 Th 12-5

West Susan A 10179 Nys Rte 240 West Valley, NY 14171

SWIS S/B/L ADDRESS & LEGAL DESCRIPTION & CK DIGIT

20.001-1-19 042200

Address: 10179 Nys Rte 240

Town of: Ashford

School: West Valley Central

NYS Tax & Finance School District Code:

30,800

62.00

49,677

210 - 1 Family Res Roll Sect. 1

Parcel Dimensions: 440.00 X 0.00

Account No.

Bank Code

Estimated State Aid:

CNTY 19,991,024

TOWN 144,476

PROPERTY TAXPAYER'S BILL OF RIGHTS

The Total Assessed Value of this property is:

The Uniform Percentage of Value used to establish assessments in your municipality was: The assessor estimates the Full Market Value of this property as of July 1, 2012 was:

If you feel your assessment is too high, you have the right to seek a reduction in the future. For further information, please talk to your assessor or go to www.cattco.org/real_property. Please note that the period for filing complaints

on the above assessment has passed.

Exemption	Value Tax Purpose	Full Value Estimate	Exemption	Value	Tax Purpose	Full Value Estimate

PROPERTY TAXES Taxing Purpose	Total Tax Levy	% Change From Prior Year	Taxable Assessed Value or Units	Rates per \$1000 or per Unit	Tax Amount
	<u></u>				
County Tax - 2014	1,022,579	5.0	30,800.00	13.406789	412.93
Medicaid	600,078	-2.0	30,800.00	7.867488	242.32
Town Tax - 2014	414,872	36.5	30,800.00	5.419489	166.92
School Relevy					517.88
West Valley Fire TC	OTAL 167,093	0.0	30,800.00	2.094571	64.51
If 65 or over, and this is yo	our primary residence, you may be				
eligible for a Sr. Citizen ex	xemption. You must apply by 3/1.				
For more information, call your assessor at 716/942-6016					
Town Clerk/Tax Collector Office has been moved to the					
Front of the building. Plea	se use front door.				

Property description(s): 49 06 06

Penaity/Interest	Amount	<u> 1 otal Due</u>	
0.00	1,404.56	1,404.56	J
14.05	1,404.56	1,418.61	
28.09	1,404.56	1,432.65	
	0.00 14.05	0.00 1,404.56 14.05 1,404.56	0.00 1,404.56 1,404.56 14.05 1,404.56 1,418.61

TOTAL TAXES DUE

\$1,404.56

Apply For Third Party Notification By: 11/30/2014

CHECK BOX [] AND RETURN ENTIRE BILL FOR RECEIPT

Bill No. 001308 2014 TOWN & COUNTY TAXES 042200 RECEIVER'S STUB 20.001-1-19 Ashford Town of: Pay By: 01/31/2014 **Bank Code** 0.00 1,404.56 1,404.56 School: West Valley Central 02/28/2014 14.05 1,404.56 1,418.61 Property Address: 10179 Nys Rte 240 TOTAL TAXES DUE 03/31/2014 28.09 1,404.56 1,432.65 \$1,404.56

West Susan A 10179 Nys Rte 240 West Valley, NY 14171



* For Fiscal Year 01/01/2014 to 12/31/2014

* Warrant Date 12/11/2013

Bill No. Sequence No.

001310

Page No.

1132 1 of 1

MAKE CHECKS PAYABLE TO:

Patricia R Dashnaw, Tax Coll PO Box 306

West Valley, NY 14171

716-942-6016 ext 8

TO PAY IN PERSON

Ashford Community Center 9377 Route 240 West Valley Jan Tu/Th 8-5 W 5-7 Sat 9-11 Feb Tu 8-2 Th 12-5

Mar Tu 8-2 Th 12-5

Westfall Duane D Westfall Dana M 9646 Rte 240 West Valley, NY 14171

SWIS S/B/L ADDRESS & LEGAL DESCRIPTION & CK DIGIT

20.004-1-45 042200

Address: 9646 Nys Rte 240

Town of: Ashford

School: West Valley Central

NYS Tax & Finance School District Code:

81,200

62.00

210 - 1 Family Res Roll Sect. 1

Parcel Dimensions: 110.00 X 130.00

Account No.

Bank Code

Estimated State Aid:

CNTY 19,991,024

TOWN 144,476

PROPERTY TAXPAYER'S BILL OF RIGHTS

The Total Assessed Value of this property is:

The Uniform Percentage of Value used to establish assessments in your municipality was:

The assessor estimates the Full Market Value of this property as of July 1, 2012 was:

130.968 If you feel your assessment is too high, you have the right to seek a reduction in the future. For further information, please talk to your assessor or go to www.cattco.org/real_property. Please note that the period for filing complaints

on the above assessment has passed.

Value Tax Purpose Full Value Estimate Value Exemption Exemption Tax Purpose Full Value Estimate

PROPERTY TAXES <u>Taxing Purpose</u>	Total Tax Levy	% Change From <u>Prior Year</u>	Taxable Assessed Value or Units	Rates per \$1000 or per Unit	Tax Amount
County Tax - 2014	1,022,579	5.0	81,200.00	13.406789	1,088.63
Medicaid	600,078	-2.0	81,200.00	7.867488	638.84
Town Tax - 2014	414,872	36.5	81,200.00	5.419489	440.06
West Valley Fire TOTAL	167,093	0.0	81,200.00	2.094571	170.08
West Valley Light TOTAL	9,239	0.0	81,200.00	.743235	60.35
If 65 or over, and this is your primar	y residence, you may be				

eligible for a Sr. Citizen exemption. You must apply by 3/1. For more information, call your assessor at 716/942-6016 Town Clerk/Tax Collector Office has been moved to the Front of the building. Please use front door.

Property description(s): 15 05 06

PENALTY SCHEDULE	Penalty/Interest	Amount	Total Due	TOTAL
Due By: 01/31/2014	0.00	2,397.96	2,397.96	TOTAL T
02/28/2014	23.98	2,397.96	2,421.94	
03/31/2014	47.96	2,397.96	2,445.92	

TAXES DUE \$2,397.96

Apply For Third Party Notification By: 11/30/2014

CHECK BOX [] AND RETURN ENTIRE BILL FOR RECEIPT

West Valley Central

9646 Nys Rte 240

2014 TOWN & COUNTY TAXES RECEIVER'S STUB Ashford Town of:

Pay By: 01/31/2014 0.00 2,397,96 2,397,96 02/28/2014 23.98 2,397.96 2,421.94 03/31/2014 47.96 2,397.96 2,445.92

TOTAL TAXES DUE \$2,397.96

001310

20.004-1-45

Bill No.

042200

Bank Code

Westfall Duane D Westfall Dana M 9646 Rte 240 West Valley, NY 14171

School:



* For Fiscal Year 01/01/2014 to 12/31/2014

* Warrant Date 12/11/2013

Bill No. Sequence No.

001311 1133 1 of 1

Page No.

MAKE CHECKS PAYABLE TO:

TO PAY IN PERSON

Ashford Community Center

9377 Route 240 West Valley

Patricia R Dashnaw, Tax Coll PO Box 306

West Valley, NY 14171 Jan Tu/Th 8-5 W 5-7 Sat 9-11 Feb Tu 8-2 Th 12-5 716-942-6016 ext 8 Mar Tu 8-2 Th 12-5

> Westfall L Jeanne 5450 Pinecliff Dr West Valley, NY 14171

SWIS S/B/L ADDRESS & LEGAL DESCRIPTION & CK DIGIT

29.007-3-27 042200 Address: 5450 Pinecliff Dr

Town of: Ashford

West Valley Central School:

NYS Tax & Finance School District Code:

77,600

62.00

210 - 1 Family Res Roll Sect. 1 **Parcel Dimensions:**

110.00 X 150.00

Account No.

Bank Code

Estimated State Aid:

CNTY 19,991,024

TOWN 144,476

PROPERTY TAXPAYER'S BILL OF RIGHTS

The Total Assessed Value of this property is:

The Uniform Percentage of Value used to establish assessments in your municipality was: The assessor estimates the Full Market Value of this property as of July 1, 2012 was:

125,161 If you feel your assessment is too high, you have the right to seek a reduction in the future. For further information, please talk to your assessor or go to www.cattco.org/real_property. Please note that the period for filing complaints

on the above assessment has passed.

Value Tax Purpose Full Value Estimate Value Exemption Exemption Tax Purpose Full Value Estimate

PROPERTY TAXES <u>Taxing Purpose</u>	Total Tax Levy	% Change From <u>Prior Year</u>	Taxable Assessed Value or Units	Rates per \$1000 or per Unit	Tax Amount	
County Tax - 2014	1,022,579	5.0	77,600.00	13.406789	1,040.37	
Medicaid	600,078	-2.0	77,600.00	7.867488	610.52	
Town Tax - 2014	414,872	36.5	77,600.00	5.419489	420.55	
West Valley Fire TOTAL	167,093	0.0	77,600.00	2.094571	162.54	
West Valley Light TOTAL	9,239	0.0	77,600.00	.743235	57.68	
If 65 or over, and this is your primary residence, you may be						

eligible for a Sr. Citizen exemption. You must apply by 3/1. For more information, call your assessor at 716/942-6016 Town Clerk/Tax Collector Office has been moved to the Front of the building. Please use front door.

Property description(s): 22 05 06

PENALTY SCHEDULE	Penalty/Interest	Amount	Total Due	TOTAL
Due By: 01/31/2014	0.00	2,291.66	2,291.66	TOTAL
02/28/2014	22.92	2,291.66	2,314.58	
03/31/2014	45.83	2,291.66	2,337.49	

L TAXES DUE

\$2,291.66

001311

29.007-3-27

Apply For Third Party Notification By: 11/30/2014

West Valley Central

5450 Pinecliff Dr

CHECK BOX [] AND RETURN ENTIRE BILL FOR RECEIPT

2014 TOWN & COUNTY TAXES RECEIVER'S STUB Ashford Town of:

Pay By: 01/31/2014 0.00 2,291,66 2,291.66 02/28/2014 22.92 2,291.66 2,314.58 03/31/2014 45.83 2,291.66 2,337.49

TOTAL TAXES DUE \$2,291.66

Bill No.

042200

Bank Code

Westfall L Jeanne 5450 Pinecliff Dr West Valley, NY 14171

School:



* For Fiscal Year 01/01/2014 to 12/31/2014

* Warrant Date 12/11/2013

Bill No. Sequence No.

001312 1134

Page No.

1 of 1

MAKE CHECKS PAYABLE TO:

Patricia R Dashnaw, Tax Coll PO Box 306

West Valley, NY 14171

716-942-6016 ext 8

TO PAY IN PERSON

Ashford Community Center 9377 Route 240 West Valley Jan Tu/Th 8-5 W 5-7 Sat 9-11 Feb Tu 8-2 Th 12-5

Mar Tu 8-2 Th 12-5

Wevmouth Gail S 4184 Trailing Dr Williamsville, NY 14221

SWIS S/B/L ADDRESS & LEGAL DESCRIPTION & CK DIGIT

20.002-3-18 042200 Address: Gooseneck Rd

Town of: Ashford

West Valley Central School:

NYS Tax & Finance School District Code:

9,700

62.00

15,645

260 - Seasonal res 1.36 Roll Sect. 1

Parcel Acreage:

Account No.

Bank Code

Estimated State Aid:

CNTY 19,991,024

TOWN 144,476

PROPERTY TAXPAYER'S BILL OF RIGHTS

The Total Assessed Value of this property is:

The Uniform Percentage of Value used to establish assessments in your municipality was:

The assessor estimates the Full Market Value of this property as of July 1, 2012 was:

If you feel your assessment is too high, you have the right to seek a reduction in the future. For further information, please talk to your assessor or go to www.cattco.org/real_property. Please note that the period for filing complaints on the above assessment has passed.

Value Tax Purpose Full Value Estimate Value Exemption Exemption Tax Purpose Full Value Estimate

PROPERTY TAXES		% Change From	Taxable Assessed Value or Units	Rates per \$1000		
Taxing Purpose	Total Tax Levy	Prior Year		or per Unit	Tax Amount	
County Tax - 2014	1,022,579	5.0	9,700.00	13.406789	130.05	
Medicaid	600,078	-2.0	9,700.00	7.867488	76.31	
Town Tax - 2014	414,872	36.5	9,700.00	5.419489	52.57	
West Valley Fire TOTAL	167,093	0.0	9,700.00	2.094571	20.32	
If 65 or over, and this is your primary residence, you may be						
11 11 1 0 0 011	37 4 1 1 2/1					

eligible for a Sr. Citizen exemption. You must apply by 3/1. For more information, call your assessor at 716/942-6016 Town Clerk/Tax Collector Office has been moved to the Front of the building. Please use front door.

NRF Property description(s): 43 06 06

PENALTY SCHEDULE	Penalty/Interest	Amount	Total Due
Due By: 01/31/2014	0.00	279.25	279.25
02/28/2014	2.79	279.25	282.04
03/31/2014	5.59	279.25	284.84

TOTAL TAXES DUE

\$279.25

Apply For Third Party Notification By: 11/30/2014

West Valley Central

Gooseneck Rd

CHECK BOX [] AND RETURN ENTIRE BILL FOR RECEIPT

2014 TOWN & COUNTY TAXES RECEIVER'S STUB Ashford Town of:

Pay By: 01/31/2014 0.00 02/28/2014 2.79

279.25 279.25 03/31/2014 5.59 279.25

279.25 282.04 284.84

042200 20.002-3-18

Bank Code

Bill No.

TOTAL TAXES DUE

\$279.25

001312

Weymouth Gail S 4184 Trailing Dr Williamsville, NY 14221

School:



* For Fiscal Year 01/01/2014 to 12/31/2014

* Warrant Date 12/11/2013

Bill No. Sequence No. Page No.

001313 1135

1 of 1

TO PAY IN PERSON

MAKE CHECKS PAYABLE TO: Patricia R Dashnaw, Tax Coll

PO Box 306

West Valley, NY 14171

716-942-6016 ext 8

Ashford Community Center 9377 Route 240 West Valley Jan Tu/Th 8-5 W 5-7 Sat 9-11

Feb Tu 8-2 Th 12-5

Mar Tu 8-2 Th 12-5

Wevmouth Gail S 4184 Trailing Dr

Williamsville, NY 14221

SWIS S/B/L ADDRESS & LEGAL DESCRIPTION & CK DIGIT

20.002-3-19 042200

Address: Gooseneck Rd

Town of: Ashford

West Valley Central School:

NYS Tax & Finance School District Code: Roll Sect. 1

240 - Rural res Parcel Acreage: 12.51

63,000

62.00

101.613

Account No. 0804

Estimated State Aid:

Bank Code

CNTY 19,991,024

TOWN 144,476

PROPERTY TAXPAYER'S BILL OF RIGHTS

The Total Assessed Value of this property is:

The Uniform Percentage of Value used to establish assessments in your municipality was:

The assessor estimates the Full Market Value of this property as of July 1, 2012 was:

If you feel your assessment is too high, you have the right to seek a reduction in the future. For further information, please talk to your assessor or go to www.cattco.org/real_property. Please note that the period for filing complaints

on the above assessment has passed.

Value Tax Purpose Full Value Estimate Value Exemption Exemption Tax Purpose Full Value Estimate

PROPERTY TAXES Taxing Purpose	<u>S</u>	Total Tax Levy	% Change From <u>Prior Year</u>	Taxable Assessed Value or Units	Rates per \$1000 or per Unit	Tax Amount
County Tax - 2014		1,022,579	5.0	63,000.00	13.406789	844.63
Medicaid		600,078	-2.0	63,000.00	7.867488	495.65
Town Tax - 2014		414,872	36.5	63,000.00	5.419489	341.43
West Valley Fire	TOTAL	167,093	0.0	63,000.00	2.094571	131.96
If 65 or over, and this is your primary residence, you may be						

eligible for a Sr. Citizen exemption. You must apply by 3/1. For more information, call your assessor at 716/942-6016 Town Clerk/Tax Collector Office has been moved to the Front of the building. Please use front door.

Property description(s): 43 06 06

PENALTY SCHEDULE	Penalty/Interest	<u>Amount</u>	Total Due	TOTAL TAYED DIE
Due By: 01/31/2014	0.00	1,813.67	1,813.67	TOTAL TAXES DUE
02/28/2014	18.14	1,813.67	1,831.81	
03/31/2014	36.27	1 813 67	1 849 94	

\$1,813.67

Apply For Third Party Notification By: 11/30/2014

CHECK BOX [] AND RETURN ENTIRE BILL FOR RECEIPT

2014 TOWN & COUNTY TAXES

03/31/2014

RECEIVER'S STUB Pay By: 01/31/2014 0.00 1.813.67 1.813.67 02/28/2014 18.14 1,813.67

36.27

1,831.81 1,849.94

Bill No.

042200

Bank Code

TOTAL TAXES DUE \$1,813.67

001313

20.002-3-19

Weymouth Gail S 4184 Trailing Dr Williamsville, NY 14221

Town of:

School:

Property Address:

Ashford

West Valley Central

Gooseneck Rd



1,813.67

* For Fiscal Year 01/01/2014 to 12/31/2014

* Warrant Date 12/11/2013

Bill No. Sequence No.

001314 1136

Page No.

1 of 1

MAKE CHECKS PAYABLE TO:

Patricia R Dashnaw, Tax Coll PO Box 306

West Valley, NY 14171

716-942-6016 ext 8

TO PAY IN PERSON

Ashford Community Center 9377 Route 240 West Valley Jan Tu/Th 8-5 W 5-7 Sat 9-11

Feb Tu 8-2 Th 12-5 Mar Tu 8-2 Th 12-5

Wheeler James H Wheeler Denise A 5700 Heinz Rd West Valley, NY 14171 SWIS S/B/L ADDRESS & LEGAL DESCRIPTION & CK DIGIT

20.001-1-2.5 042200 Address: 5700 Heinz Rd Town of: Ashford

West Valley Central School:

NYS Tax & Finance School District Code:

270 - Mfg housing Roll Sect. 1 Parcel Acreage: 12.35

35.800

62.00

57,742

Account No.

Bank Code

Estimated State Aid:

CNTY 19,991,024

TOWN 144,476

PROPERTY TAXPAYER'S BILL OF RIGHTS

The Total Assessed Value of this property is:

The Uniform Percentage of Value used to establish assessments in your municipality was: The assessor estimates the Full Market Value of this property as of July 1, 2012 was:

If you feel your assessment is too high, you have the right to seek a reduction in the future. For further information, please talk to your assessor or go to www.cattco.org/real_property. Please note that the period for filing complaints on the above assessment has passed.

Value Tax Purpose Full Value Estimate Value Exemption Exemption Tax Purpose Full Value Estimate

PROPERTY TAXES		% Change From	Taxable Assessed Value or Units	Rates per \$1000	
Taxing Purpose	Total Tax Levy	Prior Year		<u>or per Unit</u>	Tax Amount
County Tax - 2014	1,022,579	5.0	35,800.00	13.406789	479.96
Medicaid	600,078	-2.0	35,800.00	7.867488	281.66
Town Tax - 2014	414,872	36.5	35,800.00	5.419489	194.02
School Relevy					729.69
West Valley Fire TOTAL	167,093	0.0	35,800.00	2.094571	74.99
If 65 or over, and this is your prim	ary residence, you may be				
aliaible for a Cr. Citizan arametic	n Vou must amply by 2/1				

eligible for a Sr. Citizen exemption. You must apply by 3/1. For more information, call your assessor at 716/942-6016 Town Clerk/Tax Collector Office has been moved to the Front of the building. Please use front door.

Property description(s): 50-6-6

Property Address:

West Valley, NY 14171

PENALTY SCHEDULE	Penalty/Interest	<u>Amount</u>	Total Due
Due By: 01/31/2014	0.00	1,760.32	1,760.32
02/28/2014	17.60	1,760.32	1,777.92
03/31/2014	35.21	1,760.32	1,795.53

TOTAL TAXES DUE

\$1,760.32

001314

Apply For Third Party Notification By: 11/30/2014

CHECK BOX [] AND RETURN ENTIRE BILL FOR RECEIPT

2014 TOWN & COUNTY TAXES RECEIVER'S STUB Ashford Town of: School: West Valley Central

1,760.32 Bank Code Pay By: 01/31/2014 0.00 1.760.32 02/28/2014 17.60 1,760.32 1,777.92 03/31/2014 35.21 1,760.32 1,795.53

TOTAL TAXES DUE \$1,760.32

042200 20.001-1-2.5

Bill No.

Wheeler James H Wheeler Denise A 5700 Heinz Rd

5700 Heinz Rd



* For Fiscal Year 01/01/2014 to 12/31/2014

* Warrant Date 12/11/2013

Bill No. Sequence No.

001316

Page No.

1137 1 of 1

MAKE CHECKS PAYABLE TO:

Patricia R Dashnaw, Tax Coll PO Box 306

West Valley, NY 14171

716-942-6016 ext 8

TO PAY IN PERSON

Ashford Community Center 9377 Route 240 West Valley Jan Tu/Th 8-5 W 5-7 Sat 9-11

Feb Tu 8-2 Th 12-5 Mar Tu 8-2 Th 12-5

Wheeler Steven Wheeler Mary 5380 Hillview Dr West Valley, NY 14171

SWIS S/B/L ADDRESS & LEGAL DESCRIPTION & CK DIGIT

20.004-1-59.7 042200

Address: Hillview Town of: Ashford

West Valley Central School:

NYS Tax & Finance School District Code:

314 - Rural vac<10 Roll Sect. 1 **Parcel Dimensions:** 95.00 X 50.00

300

62.00

Account No.

Bank Code

Estimated State Aid:

CNTY 19,991,024

TOWN 144,476

PROPERTY TAXPAYER'S BILL OF RIGHTS

The Total Assessed Value of this property is:

The Uniform Percentage of Value used to establish assessments in your municipality was:

The assessor estimates the Full Market Value of this property as of July 1, 2012 was:

If you feel your assessment is too high, you have the right to seek a reduction in the future. For further information, please talk to your assessor or go to www.cattco.org/real_property. Please note that the period for filing complaints on the above assessment has passed.

Value Tax Purpose Full Value Estimate Value Exemption Exemption Tax Purpose Full Value Estimate

PROPERTY TAXES <u>Taxing Purpose</u>	Total Tax Levy	% Change From <u>Prior Year</u>	Taxable Assessed Value or Units	Rates per \$1000 or per Unit	Tax Amount
County Tax - 2014	1,022,579	5.0	300.00	13.406789	4.02
Medicaid	600,078	-2.0	300.00	7.867488	2.36
Town Tax - 2014	414,872	36.5	300.00	5.419489	1.63
Ashford Light TOTAL	2,311	0.0	300.00	.560332	0.17
West Valley Light TOTAL	9,239	0.0	300.00	.743235	0.22
If 65 or over, and this is your primary	residence, you may be				

eligible for a Sr. Citizen exemption. You must apply by 3/1. For more information, call your assessor at 716/942-6016 Town Clerk/Tax Collector Office has been moved to the Front of the building. Please use front door.

Property description(s): 15-5-6

PENALTY SCHEDULE	Penalty/Interest	Amount	Total Due	TOTAL TAVES DUE
Due By: 01/31/2014	0.00	8.40	8.40	TOTAL TAXES DUE
02/28/2014	0.08	8.40	8.48	
03/31/2014	0.17	8.40	8.57	

03/31/2014

\$8.40

001316

\$8.40

042200 20.004-1-59.7

TOTAL TAXES DUE

Apply For Third Party Notification By: 11/30/2014

West Valley Central

Hillview

Bill No.

8.40

8.48

8.57

Bank Code

CHECK BOX [] AND RETURN ENTIRE BILL FOR RECEIPT

2014 TOWN & COUNTY TAXES RECEIVER'S STUB Ashford Town of:

Pay By: 01/31/2014 0.00 8.40 02/28/2014 0.08 8.40

0.17

Wheeler Steven Wheeler Mary 5380 Hillview Dr West Valley, NY 14171

School:

Property Address:



8.40

* For Fiscal Year 01/01/2014 to 12/31/2014

* Warrant Date 12/11/2013

Bill No. Sequence No.

001317

Page No.

1138 1 of 1

MAKE CHECKS PAYABLE TO:

Patricia R Dashnaw, Tax Coll PO Box 306

West Valley, NY 14171

716-942-6016 ext 8

TO PAY IN PERSON

Ashford Community Center 9377 Route 240 West Valley Jan Tu/Th 8-5 W 5-7 Sat 9-11 Feb Tu 8-2 Th 12-5

Mar Tu 8-2 Th 12-5

Whelan Edouard 7908 Wine Rd Zephyrhills, FL 33540

SWIS S/B/L ADDRESS & LEGAL DESCRIPTION & CK DIGIT

19.004-1-16 042200 Address: 9669 Us Rte 219

Town of: Ashford

West Valley Central School:

NYS Tax & Finance School District Code:

270 - Mfg housing Roll Sect. 1 Parcel Acreage: 5.40

34,700

Account No.

Bank Code

Estimated State Aid:

CNTY 19,991,024

TOWN 144,476

PROPERTY TAXPAYER'S BILL OF RIGHTS

The Total Assessed Value of this property is:

The Uniform Percentage of Value used to establish assessments in your municipality was:

The assessor estimates the Full Market Value of this property as of July 1, 2012 was:

62.00 55.968

If you feel your assessment is too high, you have the right to seek a reduction in the future. For further information, please talk to your assessor or go to www.cattco.org/real_property. Please note that the period for filing complaints on the above assessment has passed.

Value Tax Purpose Full Value Estimate Value Exemption Exemption Tax Purpose Full Value Estimate

PROPERTY TAXES <u>Taxing Purpose</u>	Total Tax Levy	% Change From <u>Prior Year</u>	Taxable Assessed Value or Units	Rates per \$1000 or per Unit	Tax Amount
County Tax - 2014	1,022,579	5.0	34,700.00	13.406789	465.22
Medicaid	600,078	-2.0	34,700.00	7.867488	273.00
Town Tax - 2014	414,872	36.5	34,700.00	5.419489	188.06
School Relevy					1,469.99
West Valley Fire TOTAL	167,093	0.0	34,700.00	2.094571	72.68
If 65 or over, and this is your prim	ary residence, you may be				

eligible for a Sr. Citizen exemption. You must apply by 3/1. For more information, call your assessor at 716/942-6016 Town Clerk/Tax Collector Office has been moved to the

Front of the building. Please use front door.

Taxes from one or more prior levies remain due and owing as of 12/10/12. For payment information contact the County Treasurers Office at 716/701-3296 or 716/938-2290.

Property description(s): 63 05 06

PENALTY SCHEDULE	Penalty/Interest	Amount	Total Due	
Due By: 01/31/2014	0.00	2,468.95	2,468.95	
02/28/2014	24.69	2,468.95	2,493.64	
03/31/2014	49.38	2,468.95	2,518.33	

TOTAL TAXES DUE

\$2,468.95

001317

\$2,468.95

19.004-1-16

Apply For Third Party Notification By: 11/30/2014

CHECK BOX [] AND RETURN ENTIRE BILL FOR RECEIPT

2014 TOWN & COUNTY TAXES RECEIVER'S STUB

Pay By: 01/31/2014 0.00 2,468.95 2,468.95 02/28/2014 24.69 2,468.95 2,493.64 03/31/2014 49.38 2,468.95 2,518.33

** Prior Taxes Due **

TOTAL TAXES DUE

Bill No.

042200

Bank Code

Whelan Edouard 7908 Wine Rd Zephyrhills, FL 33540

Town of:

School:

Property Address:

Ashford

West Valley Central

9669 Us Rte 219



* For Fiscal Year 01/01/2014 to 12/31/2014

* Warrant Date 12/11/2013

Bill No. Sequence No.

001318

Page No.

1139 1 of 1

MAKE CHECKS PAYABLE TO:

Patricia R Dashnaw, Tax Coll PO Box 306

West Valley, NY 14171

716-942-6016 ext 8

TO PAY IN PERSON

Ashford Community Center 9377 Route 240 West Valley Jan Tu/Th 8-5 W 5-7 Sat 9-11

Feb Tu 8-2 Th 12-5 Mar Tu 8-2 Th 12-5

White Brian Thomas 9001 Nys Route 240 West Valley, NY 14171 SWIS S/B/L ADDRESS & LEGAL DESCRIPTION & CK DIGIT

29.002-1-16.22 042200 Address: Nys Rte 240 Town of: Ashford

School: West Valley Central

NYS Tax & Finance School District Code:

56,300

62.00

90,806

210 - 1 Family Res Roll Sect. 1

Parcel Acreage: 4.85

Account No.

Bank Code

Estimated State Aid:

CNTY 19,991,024

TOWN 144,476

PROPERTY TAXPAYER'S BILL OF RIGHTS

The Total Assessed Value of this property is:

The Uniform Percentage of Value used to establish assessments in your municipality was:

The assessor estimates the Full Market Value of this property as of July 1, 2012 was:

If you feel your assessment is too high, you have the right to seek a reduction in the future. For further information, please talk to your assessor or go to www.cattco.org/real_property. Please note that the period for filing complaints

on the above assessment has passed.

Value Tax Purpose Full Value Estimate Value Exemption Exemption Tax Purpose Full Value Estimate

PROPERTY TAXES Taxing Purpose	<u>S</u>	Total Tax Levy	% Change From <u>Prior Year</u>	Taxable Assessed Value or Units	Rates per \$1000 or per Unit	Tax Amount
County Tax - 2014		1,022,579	5.0	56,300.00	13.406789	754.80
Medicaid		600,078	-2.0	56,300.00	7.867488	442.94
Town Tax - 2014		414,872	36.5	56,300.00	5.419489	305.12
School Relevy						2,385.02
West Valley Fire	TOTAL	167,093	0.0	56,300.00	2.094571	117.92
West Valley Light	TOTAL	9,239	0.0	56,300.00	.743235	41.84
If 65 or over, and this is your primary residence, you may be						
1: 11 6 6 6 6		** 1 1 0/4				

eligible for a Sr. Citizen exemption. You must apply by 3/1. For more information, call your assessor at 716/942-6016 Town Clerk/Tax Collector Office has been moved to the Front of the building. Please use front door.

Property description(s): 13-5-6

roperty description(s)	. 13 3 0			
PENALTY SCHEDU	LE <u>Penalty/Interest</u>	Amount	Total Due	TOTAL TAVECDIE
Due By: 01/31/2014	0.00	4,047.64	4,047.64	TOTAL TAXES DUE
02/28/2014	40.48	4,047.64	4,088.12	
03/31/2014	80.95	4 047 64	4 128 59	

\$4,047.64

Apply For Third Party Notification By: 11/30/2014

CHECK BOX [] AND RETURN ENTIRE BILL FOR RECEIPT

Bill No. 001318 2014 TOWN & COUNTY TAXES 042200 29.002-1-16.22 RECEIVER'S STUB Ashford Town of: Pay By: 01/31/2014 **Bank Code** 0.00 4.047.64 4.047.64 School: West Valley Central 02/28/2014 40.48 4,047.64 4,088.12 Property Address: Nys Rte 240 TOTAL TAXES DUE 03/31/2014 80.95 4.047.64 4,128.59 \$4,047.64

White Brian Thomas 9001 Nys Route 240 West Valley, NY 14171



* For Fiscal Year 01/01/2014 to 12/31/2014

* Warrant Date 12/11/2013

Bill No. Sequence No.

24.45

001320

Page No.

1140 1 of 1

MAKE CHECKS PAYABLE TO:

Patricia R Dashnaw, Tax Coll PO Box 306

West Valley, NY 14171

716-942-6016 ext 8

TO PAY IN PERSON

Ashford Community Center 9377 Route 240 West Valley Jan Tu/Th 8-5 W 5-7 Sat 9-11 Feb Tu 8-2 Th 12-5

Mar Tu 8-2 Th 12-5

White Robert III 5906 106th Terrace E Parrish, FL 34219

SWIS S/B/L ADDRESS & LEGAL DESCRIPTION & CK DIGIT

28.004-2-29.1 042200 Address: Rohr Hill Rd Town of: Ashford

West Valley Central School:

NYS Tax & Finance School District Code:

11.000

62.00

17,742

323 - Vacant rural Roll Sect. 1

Parcel Acreage:

Account No. 0806

Bank Code

Estimated State Aid:

CNTY 19,991,024

TOWN 144,476

PROPERTY TAXPAYER'S BILL OF RIGHTS

The Total Assessed Value of this property is:

The Uniform Percentage of Value used to establish assessments in your municipality was:

The assessor estimates the Full Market Value of this property as of July 1, 2012 was:

If you feel your assessment is too high, you have the right to seek a reduction in the future. For further information, please talk to your assessor or go to www.cattco.org/real_property. Please note that the period for filing complaints on the above assessment has passed.

Town Clerk/Tax Collector Office has been moved to the

Front of the building. Please use front door.

Value Tax Purpose Full Value Estimate Value Exemption Exemption Tax Purpose Full Value Estimate

PROPERTY TAXES		m	% Change From	Taxable Assessed Value or Units	Rates per \$1000		
Taxing Purpose		Total Tax Levy	Prior Year		<u>or per Unit</u>	Tax Amount	
County Tax - 2014		1,022,579	5.0	11,000.00	13.406789	147.47	
Medicaid		600,078	-2.0	11,000.00	7.867488	86.54	
Town Tax - 2014		414,872	36.5	11,000.00	5.419489	59.61	
West Valley Fire T	ΓΟΤΑL	167,093	0.0	11,000.00	2.094571	23.04	
If 65 or over, and this is your primary residence, you may be							
eligible for a Sr. Citizen exemption. You must apply by 3/1.							
For more information, call your assessor at 716/942-6016							

Property description(s): 52/5/6

PENALTY SCHEDULE	Penalty/Interest Amount		Total Due	
Due By: 01/31/2014	0.00	316.66	316.66	T
02/28/2014	3.17	316.66	319.83	
03/31/2014	6.33	316.66	322.99	

FOTAL TAXES DUE

\$316.66

\$316.66

Apply For Third Party Notification By: 11/30/2014

CHECK BOX [] AND RETURN ENTIRE BILL FOR RECEIPT

Bill No. 2014 TOWN & COUNTY TAXES 001320 042200 28.004-2-29.1 RECEIVER'S STUB Ashford Town of: Pay By: 01/31/2014 **Bank Code** 0.00 316.66 316.66 School: West Valley Central 02/28/2014 3.17 316.66 319.83 Property Address: Rohr Hill Rd TOTAL TAXES DUE 03/31/2014 322.99 6.33 316.66

White Robert III 5906 106th Terrace E Parrish, FL 34219



* For Fiscal Year 01/01/2014 to 12/31/2014

* Warrant Date 12/11/2013

Bill No. Sequence No.

18.67

001321

Page No.

1141 1 of 1

MAKE CHECKS PAYABLE TO:

Patricia R Dashnaw, Tax Coll

PO Box 306 West Valley, NY 14171

716-942-6016 ext 8

TO PAY IN PERSON

Ashford Community Center 9377 Route 240 West Valley Jan Tu/Th 8-5 W 5-7 Sat 9-11 Feb Tu 8-2 Th 12-5

Mar Tu 8-2 Th 12-5

Whitesell Michael 10290 NYS Rte 219 Springville, NY 14141

SWIS S/B/L ADDRESS & LEGAL DESCRIPTION & CK DIGIT

19.002-1-4.3 042200 Address: 10290 Us Rte 219

Town of: Ashford

West Valley Central School:

NYS Tax & Finance School District Code:

136,800

220,645

62.00

240 - Rural res Roll Sect. 1

Parcel Acreage:

Account No.

Bank Code

Estimated State Aid:

CNTY 19,991,024

TOWN 144,476

PROPERTY TAXPAYER'S BILL OF RIGHTS

The Total Assessed Value of this property is:

The Uniform Percentage of Value used to establish assessments in your municipality was: The assessor estimates the Full Market Value of this property as of July 1, 2012 was:

If you feel your assessment is too high, you have the right to seek a reduction in the future. For further information, please talk to your assessor or go to www.cattco.org/real_property. Please note that the period for filing complaints

on the above assessment has passed.

Exemption	Value	Tax Purpose	Full Value Estimate	Exemption	Value	Tax Purpose	Full Value Estimate
Exchiption	v aruc	Tux Turpose	I dii value Estillate	Excliption	v aruc	Tax Turpose	Tull value Estillate

PROPERTY TAXES Taxing Purpose	Total Tax Levy	% Change From <u>Prior Year</u>	Taxable Assessed Value or Units	Rates per \$1000 or per Unit	Tax Amount	
County Tax - 2014	1,022,579	5.0	136,800.00	13.406789	1,834.05	
Medicaid	600,078	-2.0	136,800.00	7.867488	1,076.27	
Town Tax - 2014	414,872	36.5	136,800.00	5.419489	741.39	
West Valley Fire TO	OTAL 167,093	0.0	136,800.00	2.094571	286.54	
If 65 or over, and this is ye	our primary residence, you may be					
eligible for a Sr. Citizen e	xemption. You must apply by 3/1.					
For more information, call your assessor at 716/942-6016						
Town Clerk/Tax Collector	Office has been moved to the					

Property description(s): 10/76 06 06/07

Front of the building. Please use front door.

PENALTY SCHEDULE	Penaity/Interest	<u>Amount</u>	Total Due
Due By: 01/31/2014	0.00	3,938.25	3,938.25
02/28/2014	39.38	3,938.25	3,977.63
03/31/2014	78.77	3,938.25	4,017.02

TOTAL TAXES DUE

\$3,938.25

Apply For Third Party Notification By: 11/30/2014

CHECK BOX [] AND RETURN ENTIRE BILL FOR RECEIPT

Bill No. 001321 2014 TOWN & COUNTY TAXES 042200 19.002-1-4.3 RECEIVER'S STUB Ashford Town of: Pay By: 01/31/2014 **Bank Code** 0.00 3.938.25 3.938.25 School: West Valley Central 02/28/2014 39.38 3,938.25 3,977.63 Property Address: 10290 Us Rte 219 TOTAL TAXES DUE 03/31/2014 78.77 3,938.25 4,017.02 \$3,938.25

Whitesell Michael 10290 NYS Rte 219 Springville, NY 14141



* For Fiscal Year 01/01/2014 to 12/31/2014

* Warrant Date 12/11/2013

Bill No. Sequence No.

001322 1142

Page No. 1 of 1

MAKE CHECKS PAYABLE TO:

Patricia R Dashnaw, Tax Coll PO Box 306

West Valley, NY 14171

716-942-6016 ext 8

TO PAY IN PERSON

Ashford Community Center 9377 Route 240 West Valley Jan Tu/Th 8-5 W 5-7 Sat 9-11 Feb Tu 8-2 Th 12-5

Mar Tu 8-2 Th 12-5

Whitsell Michael W 10290 Route 219 Springville, NY 14141

SWIS S/B/L ADDRESS & LEGAL DESCRIPTION & CK DIGIT

19.002-1-4.5 042200 Address: Us Rte 219 Town of: Ashford

West Valley Central School:

NYS Tax & Finance School District Code:

314 - Rural vac<10 Roll Sect. 1

9,500

62.00

15.323

Parcel Acreage: Account No.

Bank Code

CNTY 19,991,024 **Estimated State Aid:**

6.90

TOWN 144,476

PROPERTY TAXPAYER'S BILL OF RIGHTS

The Total Assessed Value of this property is:

The Uniform Percentage of Value used to establish assessments in your municipality was: The assessor estimates the Full Market Value of this property as of July 1, 2012 was:

If you feel your assessment is too high, you have the right to seek a reduction in the future. For further information, please talk to your assessor or go to www.cattco.org/real_property. Please note that the period for filing complaints

on the above assessment has passed.

Exemption	<u>Value</u>	Tax Purpose	Full Value Estimate	Exemption	Value	Tax Purpose	Full Value Estimate
------------------	--------------	-------------	---------------------	------------------	-------	-------------	---------------------

PROPERTY TAXES	<u> </u>		% Change From	Taxable Assessed Value or Units	Rates per \$1000	
Taxing Purpose		Total Tax Levy	Prior Year		or per Unit	Tax Amount
County Tax - 2014		1,022,579	5.0	9,500.00	13.406789	127.36
Medicaid		600,078	-2.0	9,500.00	7.867488	74.74
Town Tax - 2014		414,872	36.5	9,500.00	5.419489	51.49
West Valley Fire	TOTAL	167,093	0.0	9,500.00	2.094571	19.90
If 65 or over, and this	is your primary	residence, you may be				
eligible for a Sr. Citiz	en exemption. Y	You must apply by 3/1.				
For more information, call your assessor at 716/942-6016						
Town Clerk/Tax Collector Office has been moved to the						
Front of the building.	Please use front	door.				

Property description(s): 10 06 07

PENALTY SCHEDULE	Penalty/Interest	Amount	Total Due	TOTAL TAYED DIE
Due By: 01/31/2014	0.00	273.49	273.49	TOTAL TAXES DUE
02/28/2014	2.73	273.49	276.22	
03/31/2014	5.47	273.49	278.96	

\$273.49

Apply For Third Party Notification By: 11/30/2014

CHECK BOX [] AND RETURN ENTIRE BILL FOR RECEIPT

Bill No. 2014 TOWN & COUNTY TAXES 001322 042200 19.002-1-4.5 RECEIVER'S STUB Ashford Town of: Pay By: 01/31/2014 **Bank Code** 0.00 273.49 273.49 School: West Valley Central 02/28/2014 2.73 273.49 276.22 Property Address: Us Rte 219 TOTAL TAXES DUE 03/31/2014 5.47 273.49 278.96 \$273.49

Whitsell Michael W 10290 Route 219 Springville, NY 14141



* For Fiscal Year 01/01/2014 to 12/31/2014

* Warrant Date 12/11/2013

Bill No. Sequence No.

3.94

001323 1143

114

Page No. 1 of 1

MAKE CHECKS PAYABLE TO:

Patricia R Dashnaw, Tax Coll PO Box 306

West Valley, NY 14171

716-942-6016 ext 8

TO PAY IN PERSON

Ashford Community Center 9377 Route 240 West Valley Jan Tu/Th 8-5 W 5-7 Sat 9-11 Feb Tu 8-2 Th 12-5

Mar Tu 8-2 Th 12-5

Whittemore Thomas E 5060 Bigelow Rd West Valley, NY 14171

SWIS S/B/L ADDRESS & LEGAL DESCRIPTION & CK DIGIT

042200 11.004-2-16.2 Address: 5060 Bigelow Rd

Town of: Ashford

School: West Valley Central

NYS Tax & Finance School District Code:

19,200

62.00

30.968

270 - Mfg housing Roll Sect. 1

Parcel Acreage:

Account No. 1084

Bank Code

Estimated State Aid:

CNTY 19,991,024

TOWN 144,476

PROPERTY TAXPAYER'S BILL OF RIGHTS

The Total Assessed Value of this property is:

The Uniform Percentage of Value used to establish assessments in your municipality was:

The assessor estimates the Full Market Value of this property as of July 1, 2012 was:

If you feel your assessment is too high, you have the right to seek a reduction in the future. For further information, please talk to your assessor or go to www.cattco.org/real_property. Please note that the period for filing complaints on the above assessment has passed.

<u>Exemption</u> <u>Value</u> <u>Tax Purpose</u> <u>Full Value Estimate</u> <u>Exemption</u> <u>Value</u> <u>Tax Purpose</u> <u>Full Value Estimate</u>

PROPERTY TAXES		% Change From	Taxable Assessed Value or Units	Rates per \$1000			
Taxing Purpose	Total Tax Levy	Prior Year		or per Unit	Tax Amount		
County Tax - 2014	1,022,579	5.0	19,200.00	13.406789	257.41		
Medicaid	600,078	-2.0	19,200.00	7.867488	151.06		
Town Tax - 2014	414,872	36.5	19,200.00	5.419489	104.05		
West Valley Fire TOTAL	167,093	0.0	19,200.00	2.094571	40.22		
If 65 or over, and this is your primary residence, you may be							
eligible for a Sr. Citizen exemption	You must apply by 3/1						

If 65 or over, and this is your primary residence, you may eligible for a Sr. Citizen exemption. You must apply by 3 For more information, call your assessor at 716/942-6016 Town Clerk/Tax Collector Office has been moved to the Front of the building. Please use front door.

Property description(s): 37 06 06

<u>Due</u> ,	Amount	Penaity/Interest	PENALTY SCHEDULE	
52.74	552.74	0.00	Due By: 01/31/2014	
58.27	552.74	5.53	02/28/2014	
63.79	552.74	11.05	03/31/2014	
63.79	552.74	11.05	03/31/2014	

TOTAL TAXES DUE

\$552.74

Apply For Third Party Notification By: 11/30/2014

Taxes paid by _____CA CH

CHECK BOX [] AND RETURN ENTIRE BILL FOR RECEIPT

Bill No. 2014 TOWN & COUNTY TAXES 001323 042200 11.004-2-16.2 RECEIVER'S STUB Ashford Town of: Pay By: 01/31/2014 **Bank Code** 0.00 552.74 552.74 School: West Valley Central 02/28/2014 5.53 552.74 558.27 Property Address: 5060 Bigelow Rd TOTAL TAXES DUE 03/31/2014 552.74 563.79 11.05 \$552.74

Whittemore Thomas E 5060 Bigelow Rd West Valley, NY 14171



* For Fiscal Year 01/01/2014 to 12/31/2014

* Warrant Date 12/11/2013

Bill No. Sequence No.

2.80

001324

Page No.

1144 1 of 1

MAKE CHECKS PAYABLE TO:

Patricia R Dashnaw, Tax Coll PO Box 306

West Valley, NY 14171

716-942-6016 ext 8

TO PAY IN PERSON

Ashford Community Center 9377 Route 240 West Valley Jan Tu/Th 8-5 W 5-7 Sat 9-11

Feb Tu 8-2 Th 12-5 Mar Tu 8-2 Th 12-5

Widrig Christopher 5888 Ashford Hollow Rd West Valley, NY 14171

SWIS S/B/L ADDRESS & LEGAL DESCRIPTION & CK DIGIT

29.001-2-3.1 042200

Address: 5888 Ashford Hollow Rd

Town of: Ashford

West Valley Central School:

NYS Tax & Finance School District Code:

48,600

62.00

210 - 1 Family Res Roll Sect. 1

Parcel Acreage:

Account No.

Bank Code

Estimated State Aid:

CNTY 19,991,024

TOWN 144,476

PROPERTY TAXPAYER'S BILL OF RIGHTS

The Total Assessed Value of this property is:

The Uniform Percentage of Value used to establish assessments in your municipality was:

The assessor estimates the Full Market Value of this property as of July 1, 2012 was:

78,387 If you feel your assessment is too high, you have the right to seek a reduction in the future. For further information, please talk to your assessor or go to www.cattco.org/real_property. Please note that the period for filing complaints on the above assessment has passed.

Value Tax Purpose Full Value Estimate Value Exemption Exemption Tax Purpose Full Value Estimate

PROPERTY TAXES Taxing Purpose	Total Tax Levy	% Change From <u>Prior Year</u>	Taxable Assessed Value or Units	Rates per \$1000 or per Unit	Tax Amount				
County Tax - 2014	1,022,579	5.0	48,600.00	13.406789	651.57				
Medicaid	600,078	-2.0	48,600.00	7.867488	382.36				
Town Tax - 2014	414,872	36.5	48,600.00	5.419489	263.39				
School Relevy					1,271.93				
West Valley Fire TOTAL	167,093	0.0	48,600.00	2.094571	101.80				
If 65 or over, and this is your primary residence, you may be									
eligible for a Sr. Citizen exemption	eligible for a Sr. Citizen exemption. You must apply by 3/1.								

For more information, call your assessor at 716/942-6016 Town Clerk/Tax Collector Office has been moved to the Front of the building. Please use front door.

Taxes from one or more prior levies remain due and owing as of 12/10/12. For payment information contact the County Treasurers Office at 716/701-3296 or 716/938-2290.

Property description(s): 29 05 06

arty/finterest	Amount	Total Due
0.00	2,671.05	2,671.05
26.71	2,671.05	2,697.76
53.42	2,671.05	2,724.47
	0.00 26.71	26.71 2,671.05

TOTAL TAXES DUE

\$2,671.05

Apply For Third Party Notification By: 11/30/2014

CHECK BOX [] AND RETURN ENTIRE BILL FOR RECEIPT

2014 TOWN & COUNTY TAXES RECEIVER'S STUB

Pay By: 01/31/2014 0.00 2,671.05 2,671.05 02/28/2014 26.71 2,671.05 2,697.76 03/31/2014 2,671.05 2,724.47 53.42

Bill No. 001324 042200 29.001-2-3.1 **Bank Code**

TOTAL TAXES DUE \$2,671.05

** Prior Taxes Due **

Widrig Christopher 5888 Ashford Hollow Rd West Valley, NY 14171

Town of:

School:

Property Address:

Ashford

West Valley Central

5888 Ashford Hollow Rd



* For Fiscal Year 01/01/2014 to 12/31/2014

* Warrant Date 12/11/2013

Bill No. Sequence No.

5.30

001326 1145

Page No. 1 of 1

MAKE CHECKS PAYABLE TO:

Patricia R Dashnaw, Tax Coll PO Box 306

West Valley, NY 14171

716-942-6016 ext 8

TO PAY IN PERSON

Ashford Community Center 9377 Route 240 West Valley Jan Tu/Th 8-5 W 5-7 Sat 9-11 Feb Tu 8-2 Th 12-5

Mar Tu 8-2 Th 12-5

Widrig Dennis Widrig Donna J 5753 Thornwood Dr West Valley, NY 14171

SWIS S/B/L ADDRESS & LEGAL DESCRIPTION & CK DIGIT

20.003-1-6 042200

Address: 5753 Thornwood Dr

Town of: Ashford

West Valley Central School:

NYS Tax & Finance School District Code:

67,900

62.00

109,516

210 - 1 Family Res Roll Sect. 1

Parcel Acreage: Account No.

Estimated State Aid:

Bank Code

CNTY 19,991,024

TOWN 144,476

PROPERTY TAXPAYER'S BILL OF RIGHTS

The Total Assessed Value of this property is:

The Uniform Percentage of Value used to establish assessments in your municipality was:

The assessor estimates the Full Market Value of this property as of July 1, 2012 was:

If you feel your assessment is too high, you have the right to seek a reduction in the future. For further information, please talk to your assessor or go to www.cattco.org/real_property. Please note that the period for filing complaints

on the above assessment has passed.

For more information, call your assessor at 716/942-6016 Town Clerk/Tax Collector Office has been moved to the

Front of the building. Please use front door.

Exemption	Value	Tax Purpose	Full Value Estimate	Exemption	<u>Value</u>	Tax Purpose	Full Value Estimate

PROPERTY TAXES		% Change From	Taxable Assessed Value or Units	Rates per \$1000			
Taxing Purpose	Total Tax Levy	Prior Year		or per Unit	Tax Amount		
County Tax - 2014	1,022,579	5.0	67,900.00	13.406789	910.32		
Medicaid	600,078	-2.0	67,900.00	7.867488	534.20		
Town Tax - 2014	414,872	36.5	67,900.00	5.419489	367.98		
West Valley Fire TOTAL	167,093	0.0	67,900.00	2.094571	142.22		
If 65 or over, and this is your primary residence, you may be							
eligible for a Sr. Citizen exemption. You must apply by 3/1.							

Property description(s): 32 05 06

PENALTY SCHEDULE	Penalty/Interest	Amount	Total Due
Due By: 01/31/2014	0.00	1,954.72	1,954.72
02/28/2014	19.55	1,954.72	1,974.27
03/31/2014	39.09	1.954.72	1.993.81

TOTAL TAXES DUE

\$1,954.72

Apply For Third Party Notification By: 11/30/2014

CHECK BOX [] AND RETURN ENTIRE BILL FOR RECEIPT

Bill No. 001326 2014 TOWN & COUNTY TAXES 042200 RECEIVER'S STUB 20.003-1-6 Ashford Town of: Pay By: 01/31/2014 **Bank Code** 0.00 1.954.72 1.954.72 School: West Valley Central 02/28/2014 19.55 1,954.72 1,974.27 Property Address: 5753 Thornwood Dr TOTAL TAXES DUE 03/31/2014 39.09 1,954.72 1,993.81 \$1,954.72

Widrig Dennis Widrig Donna J 5753 Thornwood Dr West Valley, NY 14171



* For Fiscal Year 01/01/2014 to 12/31/2014

* Warrant Date 12/11/2013

Bill No. Sequence No.

001327 1146

Page No.

1 of 1

MAKE CHECKS PAYABLE TO:

Patricia R Dashnaw, Tax Coll PO Box 306

West Valley, NY 14171

716-942-6016 ext 8

TO PAY IN PERSON

Ashford Community Center 9377 Route 240 West Valley Jan Tu/Th 8-5 W 5-7 Sat 9-11 Feb Tu 8-2 Th 12-5

Mar Tu 8-2 Th 12-5

Widrig Gloria 5768 Fox Valley Rd West Valley, NY 14171

SWIS S/B/L ADDRESS & LEGAL DESCRIPTION & CK DIGIT

20.003-1-3 042200 Address: Fox Valley Rd

Town of: Ashford

School: West Valley Central

NYS Tax & Finance School District Code:

105 - Vac farmland Roll Sect. 1 Parcel Acreage: 67.11

Account No. 0111

Bank Code

CNTY 19,991,024 **Estimated State Aid:** 24,800

62.00

40,000

TOWN 144,476

PROPERTY TAXPAYER'S BILL OF RIGHTS

The Total Assessed Value of this property is:

The Uniform Percentage of Value used to establish assessments in your municipality was:

The assessor estimates the Full Market Value of this property as of July 1, 2012 was:

If you feel your assessment is too high, you have the right to seek a reduction in the future. For further information, please talk to your assessor or go to www.cattco.org/real_property. Please note that the period for filing complaints on the above assessment has passed.

Value Tax Purpose Full Value Estimate Value Exemption Exemption Tax Purpose Full Value Estimate Ag Dist 11,145 CO/TOWN/SCH 17,976

PROPERTY TAXES		% Change From	Taxable Assessed Value or Units	Rates per \$1000			
Taxing Purpose	Total Tax Levy	Prior Year		or per Unit	Tax Amount		
County Tax - 2014	1,022,579	5.0	13,655.00	13.406789	183.07		
Medicaid	600,078	-2.0	13,655.00	7.867488	107.43		
Town Tax - 2014	414,872	36.5	13,655.00	5.419489	74.00		
West Valley Fire TOTAL	167,093	0.0	24,800.00	2.094571	51.95		
If 65 or over, and this is your primary residence, you may be							
eligible for a Sr. Citizen exemption. You must apply by 3/1.							
For more information, call your	assessor at 716/942-6016						

MAY BE SUBJECT TO PAYMENT UNDER AG DIST LAW UNTIL 2017

Property description(s): 32 05 06 NRF

Town Clerk/Tax Collector Office has been moved to the

Front of the building. Please use front door.

PENALTY SCHEDULE	Penalty/Interest	<u>Amount</u>	Total Due
Due By: 01/31/2014	0.00	416.45	416.45
02/28/2014	4.16	416.45	420.61
03/31/2014	8.33	416.45	424.78

TOTAL TAXES DUE

\$416.45

Apply For Third Party Notification By: 11/30/2014

CHECK BOX [] AND RETURN ENTIRE BILL FOR RECEIPT

Bill No. 001327 2014 TOWN & COUNTY TAXES 042200 RECEIVER'S STUB 20.003-1-3 Ashford Town of: Pay By: 01/31/2014 **Bank Code** 0.00 416.45 416.45 School: West Valley Central 02/28/2014 4.16 416.45 420.61 Property Address: Fox Valley Rd TOTAL TAXES DUE 03/31/2014 424.78 8.33 416.45 \$416.45

Widrig Gloria 5768 Fox Valley Rd West Valley, NY 14171



* For Fiscal Year 01/01/2014 to 12/31/2014

* Warrant Date 12/11/2013

Bill No. Sequence No.

001328

1147

Page No. 1 of 1

MAKE CHECKS PAYABLE TO:

Patricia R Dashnaw, Tax Coll PO Box 306

West Valley, NY 14171

716-942-6016 ext 8

TO PAY IN PERSON

Ashford Community Center 9377 Route 240 West Valley Jan Tu/Th 8-5 W 5-7 Sat 9-11 Feb Tu 8-2 Th 12-5

Mar Tu 8-2 Th 12-5

Widrig Gloria 5768 Fox Valley Rd West Valley, NY 14171

SWIS S/B/L ADDRESS & LEGAL DESCRIPTION & CK DIGIT

042200 20.003-1-5.1

Address: 5768 Fox Valley Rd

Town of: Ashford

School: West Valley Central

NYS Tax & Finance School District Code:

84.500

62.00

105 - Vac farmland Roll Sect. 1

Parcel Acreage: Account No. 0813

69.25

Bank Code

CNTY 19,991,024 **Estimated State Aid:**

TOWN 144,476

PROPERTY TAXPAYER'S BILL OF RIGHTS

The Total Assessed Value of this property is:

The Uniform Percentage of Value used to establish assessments in your municipality was:

The assessor estimates the Full Market Value of this property as of July 1, 2012 was:

136,290 If you feel your assessment is too high, you have the right to seek a reduction in the future. For further information, please talk to your assessor or go to www.cattco.org/real_property. Please note that the period for filing complaints

on the above assessment has passed.

	<u>+</u>					
Exemption	<u>Value</u> <u>Tax Purpose</u> <u>F</u>	Full Value Estimate	Exemption	Value	Tax Purpose	Full Value Estimate
Ag Dist	19,037 CO/TOWN/SCH	30,705	Silo T/c/s	3,500) CO/TOWN/SCI	H 5,645

PROPERTY TAXES Taxing Purpose		Total Tax Levy	% Change From <u>Prior Year</u>	Taxable Assessed Value or Units	Rates per \$1000 or per Unit	Tax Amount	
County Tax - 2014		1,022,579	5.0	61,963.00	13.406789	830.72	
Medicaid		600,078	-2.0	61,963.00	7.867488	487.49	
Town Tax - 2014		414,872	36.5	61,963.00	5.419489	335.81	
West Valley Fire	TOTAL	167,093	0.0	84,500.00	2.094571	176.99	
If 65 or over, and this is your primary residence, you may be							
eligible for a Sr. Citizer	n exemption.	You must apply by 3/1.					
For more information, call your assessor at 716/942-6016							

Town Clerk/Tax Collector Office has been moved to the Front of the building. Please use front door.

MAY BE SUBJECT TO PAYMENT UNDER AG DIST LAW UNTIL 2017

Property description(s): 32 05 06

PENALTY SCHEDULE	Penalty/Interest	<u>Amount</u>	Total Due	
Due By: 01/31/2014	0.00	1,831.01	1,831.01	
02/28/2014	18.31	1,831.01	1,849.32	
03/31/2014	36.62	1,831.01	1,867.63	

TOTAL TAXES DUE

36.62

\$1,831.01

001328

\$1,831.01

Apply For Third Party Notification By: 11/30/2014

1,867.63

CHECK BOX [] AND RETURN ENTIRE BILL FOR RECEIPT

Bill No. 2014 TOWN & COUNTY TAXES 042200 20.003-1-5.1 RECEIVER'S STUB Ashford Town of: Pay By: 01/31/2014 **Bank Code** 0.00 1.831.01 1.831.01 School: West Valley Central 02/28/2014 18.31 1,831.01 1,849.32 Property Address: 5768 Fox Valley Rd TOTAL TAXES DUE

03/31/2014

Widrig Gloria 5768 Fox Valley Rd West Valley, NY 14171



1,831.01

* For Fiscal Year 01/01/2014 to 12/31/2014

* Warrant Date 12/11/2013

Bill No. Sequence No.

27.25

001329

Page No.

1148 1 of 1

MAKE CHECKS PAYABLE TO:

Patricia R Dashnaw, Tax Coll PO Box 306

West Valley, NY 14171

716-942-6016 ext 8

TO PAY IN PERSON

Ashford Community Center 9377 Route 240 West Valley Jan Tu/Th 8-5 W 5-7 Sat 9-11 Feb Tu 8-2 Th 12-5

Mar Tu 8-2 Th 12-5

Widrig Timothy Widrig Mary Jo 5186 Folts Řd Springville, NY 14141

SWIS S/B/L ADDRESS & LEGAL DESCRIPTION & CK DIGIT

11.002-2-20 042200 Address: 5186 Folts Rd Town of: Ashford

West Valley Central School:

NYS Tax & Finance School District Code:

86,700

62.00

139.839

240 - Rural res Roll Sect. 1 Parcel Acreage:

Account No. 0142

Bank Code

Estimated State Aid:

CNTY 19,991,024

TOWN 144,476

PROPERTY TAXPAYER'S BILL OF RIGHTS

The Total Assessed Value of this property is:

Town Clerk/Tax Collector Office has been moved to the

Front of the building. Please use front door.

The Uniform Percentage of Value used to establish assessments in your municipality was:

The assessor estimates the Full Market Value of this property as of July 1, 2012 was:

If you feel your assessment is too high, you have the right to seek a reduction in the future. For further information, please talk to your assessor or go to www.cattco.org/real_property. Please note that the period for filing complaints on the above assessment has passed.

Value Tax Purpose Full Value Estimate Value Exemption Exemption Tax Purpose Full Value Estimate

PROPERTY TAXES Taxing Purpose		Total Tax Levy	% Change From <u>Prior Year</u>	Taxable Assessed Value or Units	Rates per \$1000 or per Unit	Tax Amount	
County Tax - 2014		1,022,579	5.0	86,700.00	13.406789	1,162.37	
Medicaid		600,078	-2.0	86,700.00	7.867488	682.11	
Town Tax - 2014		414,872	36.5	86,700.00	5.419489	469.87	
West Valley Fire	TOTAL	167,093	0.0	86,700.00	2.094571	181.60	
If 65 or over, and this is your primary residence, you may be							
eligible for a Sr. Citizer	n exemption	. You must apply by 3/1.					
For more information, of	call your ass	essor at 716/942-6016					

Property description(s): 39 06 06

Penaity/Interest	Amount	<u> 1 otal Due</u>
0.00	2,495.95	2,495.95
24.96	2,495.95	2,520.91
49.92	2,495.95	2,545.87
	0.00 24.96	0.00 2,495.95 24.96 2,495.95

TOTAL TAXES DUE

\$2,495.95

Apply For Third Party Notification By: 11/30/2014

5186 Folts Rd

CHECK BOX [] AND RETURN ENTIRE BILL FOR RECEIPT

2014 TOWN & COUNTY TAXES RECEIVER'S STUB Ashford Town of: 0.00 School: West Valley Central

Pay By: 01/31/2014 02/28/2014 03/31/2014 2,495,95 2,495.95 2,495.95

24.96

49.92

2,495,95 2,520.91 2,545.87

Bill No. 001329 042200 11.002-2-20

Bank Code

TOTAL TAXES DUE

\$2,495.95

Widrig Timothy Widrig Mary Jo 5186 Folts Rd Springville, NY 14141



* For Fiscal Year 01/01/2014 to 12/31/2014

* Warrant Date 12/11/2013

Bill No. Sequence No.

54.75

001330

Page No.

1149 1 of 1

MAKE CHECKS PAYABLE TO:

Patricia R Dashnaw, Tax Coll PO Box 306

West Valley, NY 14171

716-942-6016 ext 8

TO PAY IN PERSON

Ashford Community Center 9377 Route 240 West Valley Jan Tu/Th 8-5 W 5-7 Sat 9-11 Feb Tu 8-2 Th 12-5

Mar Tu 8-2 Th 12-5

Widrig Wayne F Widrig Gloria J Rd Fox Valley Rd West Valley, NY 14171

SWIS S/B/L ADDRESS & LEGAL DESCRIPTION & CK DIGIT

20.003-1-9.1 042200

Address: 5901 Fox Valley Rd

Town of: Ashford

School: West Valley Central

NYS Tax & Finance School District Code:

112 - Dairy farm Roll Sect. 1

Parcel Acreage:

Account No. 0811

Bank Code

CNTY 19,991,024 **Estimated State Aid:** 53,000

62.00

85,484

TOWN 144,476

PROPERTY TAXPAYER'S BILL OF RIGHTS The Total Assessed Value of this property is:

The Uniform Percentage of Value used to establish assessments in your municipality was:

The assessor estimates the Full Market Value of this property as of July 1, 2012 was:

If you feel your assessment is too high, you have the right to seek a reduction in the future. For further information, please talk to your assessor or go to www.cattco.org/real_property. Please note that the period for filing complaints on the above assessment has passed.

For more information, call your assessor at 716/942-6016 Town Clerk/Tax Collector Office has been moved to the

Value Tax Purpose Full Value Estimate Value Exemption Exemption Tax Purpose Full Value Estimate Ag Dist 7,151 CO/TOWN/SCH 11,534

PROPERTY TAXES		% Change From	Taxable Assessed Value or Units	Rates per \$1000			
Taxing Purpose	Total Tax Levy	Prior Year	Tunusci i zisesseu Vuitue or einius	or per Unit	Tax Amount		
County Tax - 2014	1,022,579	5.0	45,849.00	13.406789	614.69		
Medicaid	600,078	-2.0	45,849.00	7.867488	360.72		
Town Tax - 2014	414,872	36.5	45,849.00	5.419489	248.48		
West Valley Fire TOTA	L 167,093	0.0	53,000.00	2.094571	111.01		
If 65 or over, and this is your primary residence, you may be							
eligible for a Sr. Citizen exemption. You must apply by 3/1.							

MAY BE SUBJECT TO PAYMENT UNDER AG DIST LAW UNTIL 2017

Property description(s): 31/32 05 06

Front of the building. Please use front door.

PENALTY SCHEDULE	Penalty/Interest	Amount	Total Due	TOTAL TAVECDIE
Due By: 01/31/2014	0.00	1,334.90	1,334.90	TOTAL TAXES DUE
02/28/2014	13.35	1,334.90	1,348.25	
03/31/2014	26.70	1,334.90	1,361.60	

\$1,334.90

Apply For Third Party Notification By: 11/30/2014

CHECK BOX [] AND RETURN ENTIRE BILL FOR RECEIPT

Bill No. 001330 2014 TOWN & COUNTY TAXES 042200 20.003-1-9.1 RECEIVER'S STUB Ashford Town of: Pay By: 01/31/2014 **Bank Code** 0.00 1.334.90 1,334.90 School: West Valley Central 02/28/2014 13.35 1,334.90 1,348.25 Property Address: 5901 Fox Valley Rd TOTAL TAXES DUE 03/31/2014 26.70 1,334.90 1,361.60 \$1,334.90

Widrig Wayne F Widrig Gloria J Rd Fox Valley Rd West Valley, NY 14171



* For Fiscal Year 01/01/2014 to 12/31/2014

* Warrant Date 12/11/2013

Bill No. Sequence No.

11.08

001331

Page No.

1150 1 of 1

MAKE CHECKS PAYABLE TO:

Patricia R Dashnaw, Tax Coll PO Box 306

716-942-6016 ext 8

West Valley, NY 14171

TO PAY IN PERSON

Ashford Community Center 9377 Route 240 West Valley Jan Tu/Th 8-5 W 5-7 Sat 9-11 Feb Tu 8-2 Th 12-5 Mar Tu 8-2 Th 12-5

Wierzbowski Curt R Wierzbowski Jennifer A 9838 Burns Hill Rd West Valley, NY 14171

SWIS S/B/L ADDRESS & LEGAL DESCRIPTION & CK DIGIT

20.004-1-10.5 042200 Address: 9838 Burns Hill Rd

Town of: Ashford

West Valley Central School:

NYS Tax & Finance School District Code:

47,000

62.00

75,806

270 - Mfg housing Roll Sect. 1

Parcel Acreage: Account No.

Estimated State Aid:

Bank Code

CNTY 19,991,024

TOWN 144,476

PROPERTY TAXPAYER'S BILL OF RIGHTS

The Total Assessed Value of this property is:

The Uniform Percentage of Value used to establish assessments in your municipality was: The assessor estimates the Full Market Value of this property as of July 1, 2012 was:

If you feel your assessment is too high, you have the right to seek a reduction in the future. For further information, please talk to your assessor or go to www.cattco.org/real_property. Please note that the period for filing complaints on the above assessment has passed.

Exemption	<u>Value</u>	Tax Purpose	Full Value Estimate	Exemption	Value	Tax Purpose	Full Value Estimate
------------------	--------------	-------------	---------------------	------------------	-------	-------------	---------------------

PROPERTY TAXES Taxing Purpose	Total Tax Levy	% Change From <u>Prior Year</u>	Taxable Assessed Value or Units	Rates per \$1000 or per Unit	Tax Amount	
County Tax - 2014	1,022,579	5.0	47,000.00	13.406789	630.12	
Medicaid	600,078	-2.0	47,000.00	7.867488	369.77	
Town Tax - 2014	414,872	36.5	47,000.00	5.419489	254.72	
West Valley Fire TOTAL	167,093	0.0	47,000.00	2.094571	98.44	
If 65 or over, and this is your prin	mary residence, you may be					
eligible for a Sr. Citizen exemption. You must apply by 3/1.						
For more information, call your assessor at 716/942-6016						
Town Clerk/Tax Collector Office	has been moved to the					

Property description(s): 16 05 06

Front of the building. Please use front door.

Penalty/Interest	<u>Amount</u>	<u> 1 otal Due</u>
0.00	1,353.05	1,353.05
13.53	1,353.05	1,366.58
27.06	1,353.05	1,380.11
	0.00 13.53	13.53 1,353.05

TOTAL TAXES DUE

\$1,353.05

Apply For Third Party Notification By: 11/30/2014

CHECK BOX [] AND RETURN ENTIRE BILL FOR RECEIPT

Bill No. 001331 2014 TOWN & COUNTY TAXES 042200 20.004-1-10.5 RECEIVER'S STUB Ashford Town of: 1,353.05 Bank Code Pay By: 01/31/2014 0.00 1.353.05 School: West Valley Central 02/28/2014 13.53 1,353.05 1,366.58 Property Address: 9838 Burns Hill Rd TOTAL TAXES DUE 03/31/2014 27.06 1,353.05 1,380.11 \$1,353.05

Wierzbowski Curt R Wierzbowski Jennifer A 9838 Burns Hill Rd West Valley, NY 14171



* For Fiscal Year 01/01/2014 to 12/31/2014

* Warrant Date 12/11/2013

Bill No. Sequence No.

5.28

001332

1151

Page No. 1 of 1

MAKE CHECKS PAYABLE TO:

Patricia R Dashnaw, Tax Coll PO Box 306

West Valley, NY 14171

716-942-6016 ext 8

TO PAY IN PERSON

Ashford Community Center 9377 Route 240 West Valley Jan Tu/Th 8-5 W 5-7 Sat 9-11 Feb Tu 8-2 Th 12-5

Mar Tu 8-2 Th 12-5

Wiesmore James Wiesmore Brenda 9298 Rock Springs Rd West Valley, NY 14171

SWIS S/B/L ADDRESS & LEGAL DESCRIPTION & CK DIGIT

042200 28.002-1-15

Address: 9298 Rock Springs Rd

Town of: Ashford

School: West Valley Central

NYS Tax & Finance School District Code:

210 - 1 Family Res Roll Sect. 1

Parcel Acreage:

Account No.

Bank Code

CNTY 19,991,024 **Estimated State Aid:**

41,600

62.00

67.097

TOWN 144,476

PROPERTY TAXPAYER'S BILL OF RIGHTS

The Total Assessed Value of this property is:

For more information, call your assessor at 716/942-6016 Town Clerk/Tax Collector Office has been moved to the

The Uniform Percentage of Value used to establish assessments in your municipality was:

The assessor estimates the Full Market Value of this property as of July 1, 2012 was:

If you feel your assessment is too high, you have the right to seek a reduction in the future. For further information, please talk to your assessor or go to www.cattco.org/real_property. Please note that the period for filing complaints on the above assessment has passed.

Value Tax Purpose Full Value Estimate Value Exemption Exemption Tax Purpose Full Value Estimate

PROPERTY TAXES Taxing Purpose	Total Tax Levy	% Change From <u>Prior Year</u>	Taxable Assessed Value or Units	Rates per \$1000 or per Unit	Tax Amount
County Tax - 2014	1,022,579	5.0	41,600.00	13.406789	557.72
Medicaid	600,078	-2.0	41,600.00	7.867488	327.29
Town Tax - 2014	414,872	36.5	41,600.00	5.419489	225.45
West Valley Fire TOTAL	167,093	0.0	41,600.00	2.094571	87.13
If 65 or over, and this is your primary residence, you may be					
eligible for a Sr. Citizen exemption.	You must apply by 3/1.				

Property description(s): 46 05 06

Front of the building. Please use front door.

PENALTY SCHEDULE	Penalty/Interest	Amount	Total Due	TOTAL TAVECDIE
Due By: 01/31/2014	0.00	1,197.59	1,197.59	TOTAL TAXES DUE
02/28/2014	11.98	1,197.59	1,209.57	
03/31/2014	23.95	1,197.59	1,221.54	

\$1,197.59

Apply For Third Party Notification By: 11/30/2014

CHECK BOX [] AND RETURN ENTIRE BILL FOR RECEIPT

Bill No. 001332 2014 TOWN & COUNTY TAXES 042200 RECEIVER'S STUB 28.002-1-15 Ashford Town of: Pay By: 01/31/2014 **Bank Code** 0.00 1.197.59 1.197.59 School: West Valley Central 02/28/2014 11.98 1,197.59 1,209.57 Property Address: 9298 Rock Springs Rd TOTAL TAXES DUE 03/31/2014 23.95 1,197.59 1,221.54 \$1,197.59

Wiesmore James Wiesmore Brenda 9298 Rock Springs Rd West Valley, NY 14171



* For Fiscal Year 01/01/2014 to 12/31/2014

* Warrant Date 12/11/2013

Bill No. Sequence No.

001333 1152

Page No. 1 of 1

MAKE CHECKS PAYABLE TO:

Patricia R Dashnaw, Tax Coll PO Box 306

West Valley, NY 14171 716-942-6016 ext 8

TO PAY IN PERSON

Ashford Community Center 9377 Route 240 West Valley Jan Tu/Th 8-5 W 5-7 Sat 9-11 Feb Tu 8-2 Th 12-5 Mar Tu 8-2 Th 12-5

Wiesmore James Wiesmore Brenda 9298 Rock Springs Rd West Valley, NY 14171

SWIS S/B/L ADDRESS & LEGAL DESCRIPTION & CK DIGIT

28.002-2-2.5 042200 Address: Rock Springs Rd

Town of: Ashford

School: West Valley Central

NYS Tax & Finance School District Code:

Roll Sect. 1 314 - Rural vac<10

Parcel Acreage: Account No.

5.00

6,500

62.00

Estimated State Aid:

Bank Code

CNTY 19,991,024

TOWN 144,476

PROPERTY TAXPAYER'S BILL OF RIGHTS

The Total Assessed Value of this property is:

The Uniform Percentage of Value used to establish assessments in your municipality was: The assessor estimates the Full Market Value of this property as of July 1, 2012 was: 10,484

If you feel your assessment is too high, you have the right to seek a reduction in the future. For further information, please talk to your assessor or go to www.cattco.org/real_property. Please note that the period for filing complaints on the above assessment has passed.

Exemption	Value	Tax Purpose	Full Value Estimate	Exemption	Value	Tax Purpose	Full Value Estimate
Exchiption	v aruc	Tux Turpose	I dii value Estillate	Excliption	v aruc	Tax Turpose	Tull value Estillate

PROPERTY TAXES Taxing Purpose		Total Tax Levy	% Change From <u>Prior Year</u>	Taxable Assessed Value or Units	Rates per \$1000 or per Unit	Tax Amount
County Tax - 2014		1,022,579	5.0	6,500.00	13.406789	87.14
Medicaid		600,078	-2.0	6,500.00	7.867488	51.14
Town Tax - 2014		414,872	36.5	6,500.00	5.419489	35.23
West Valley Fire	TOTAL	167,093	0.0	6,500.00	2.094571	13.61
If 65 or over, and this i	is your primary	y residence, you may be				
eligible for a Sr. Citizen exemption. You must apply by 3/1.						
For more information, call your assessor at 716/942-6016						
Town Clerk/Tax Collect	ctor Office has	been moved to the				

Property description(s): 46/5/6

Front of the building. Please use front door.

PENALTY SCHEDULE	Penalty/Interest	Amount	Total Due	TOTAL TAVECDIE
Due By: 01/31/2014	0.00	187.12	187.12	TOTAL TAXES DUE
02/28/2014	1.87	187.12	188.99	
03/31/2014	3.74	187.12	190.86	

\$187.12

Apply For Third Party Notification By: 11/30/2014

CHECK BOX [] AND RETURN ENTIRE BILL FOR RECEIPT

Bill No. 001333 2014 TOWN & COUNTY TAXES 042200 28.002-2-2.5 RECEIVER'S STUB Ashford Town of: 187.12 Bank Code Pay By: 01/31/2014 0.00 187.12 West Valley Central School: 02/28/2014 1.87 187.12 188.99 Property Address: Rock Springs Rd TOTAL TAXES DUE 03/31/2014 3.74 187.12 190.86 \$187.12

Wiesmore James Wiesmore Brenda 9298 Rock Springs Rd West Valley, NY 14171



* For Fiscal Year 01/01/2014 to 12/31/2014

* Warrant Date 12/11/2013

Bill No. Sequence No.

001335 1153 1 of 1

Page No.

MAKE CHECKS PAYABLE TO:

Patricia R Dashnaw, Tax Coll PO Box 306

West Valley, NY 14171

716-942-6016 ext 8

TO PAY IN PERSON
Ashford Community Center

9377 Route 240 West Valley Jan Tu/Th 8-5 W 5-7 Sat 9-11

Feb Tu 8-2 Th 12-5 Mar Tu 8-2 Th 12-5

Wile Henry S 211 Sherbrooke

Williamsville, NY 14221

SWIS S/B/L ADDRESS & LEGAL DESCRIPTION & CK DIGIT

042200 11.003-2-20.1

Address: 10791 Nys Rte 240

Town of: Ashford

School: Griffith Institute

NYS Tax & Finance School District Code: 260 - Seasonal res Roll Sect. 1

260 - Seasonal res **Parcel Acreage:** 51.30

38,000

62.00

61.290

Account No. 0724

Bank Code

Estimated State Aid:

CNTY 19,991,024

TOWN 144,476

PROPERTY TAXPAYER'S BILL OF RIGHTS

The Total Assessed Value of this property is:

 $The \textbf{Uniform Percentage of Value} \ used to \ establish \ assessments \ in \ your \ municipality \ was:$

The assessor estimates the Full Market Value of this property as of July 1, 2012 was:

If you feel your assessment is too high, you have the right to seek a reduction in the future. For further information, please talk to your assessor or go to www.cattco.org/real_property. Please note that the period for filing complaints

on the above assessment has passed.

<u>Exemption</u> <u>Value Tax Purpose</u> <u>Full Value Estimate</u> <u>Exemption</u> <u>Value Tax Purpose</u> <u>Full Value Estimate</u>

PROPERTY TAXES Taxing Purpose	<u>S</u>	Total Tax Levy	% Change From <u>Prior Year</u>	Taxable Assessed Value or Units	Rates per \$1000 or per Unit	Tax Amount
County Tax - 2014		1,022,579	5.0	38,000.00	13.406789	509.46
Medicaid		600,078	-2.0	38,000.00	7.867488	298.96
Town Tax - 2014		414,872	36.5	38,000.00	5.419489	205.94
School Relevy						1,348.27
West Valley Fire	TOTAL	167,093	0.0	38,000.00	2.094571	79.59
If 65 or over, and this	is your primary	y residence, you may be				

eligible for a Sr. Citizen exemption. You must apply by 3/1. For more information, call your assessor at 716/942-6016 Town Clerk/Tax Collector Office has been moved to the

Front of the building. Please use front door.

Taxes from one or more prior levies remain due and owing as of 12/10/12. For payment information contact the County Treasurers

Office at 716/701-3296 or 716/938-2290.

Property description(s): 58/64 06 06

PENALTY SCHEDULE	Penalty/Interest	<u>Amount</u>	Total Due
Due By: 01/31/2014	0.00	2,442.22	2,442.22
02/28/2014	24.42	2,442.22	2,466.64
03/31/2014	48.84	2,442.22	2,491.06

TOTAL TAXES DUE

\$2,442.22

Apply For Third Party Notification By: 11/30/2014

Taxes paid by _____CA CH

CHECK BOX [] AND RETURN ENTIRE BILL FOR RECEIPT

2014 TOWN & COUNTY TAXES RECEIVER'S STUB

 Pay By:
 01/31/2014
 0.00
 2,442.22
 2,442.22

 02/28/2014
 24.42
 2,442.22
 2,466.64

 03/31/2014
 48.84
 2,442.22
 2,491.06

Bill No. 001335 042200 11.003-2-20.1

Bank Code

TOTAL TAXES DUE \$2,442.22

** Prior Taxes Due **

Wile Henry S 211 Sherbrooke Williamsville, NY 14221

Town of:

School:

Property Address:

Ashford

Griffith Institute

10791 Nys Rte 240



* For Fiscal Year 01/01/2014 to 12/31/2014

* Warrant Date 12/11/2013

Bill No. Sequence No.

001337

1154

Page No. 1 of 1

MAKE CHECKS PAYABLE TO:

Patricia R Dashnaw, Tax Coll PO Box 306

West Valley, NY 14171

716-942-6016 ext 8

TO PAY IN PERSON

Ashford Community Center 9377 Route 240 West Valley Jan Tu/Th 8-5 W 5-7 Sat 9-11 Feb Tu 8-2 Th 12-5

Mar Tu 8-2 Th 12-5

Wilkosz Thomas 10050 Dutch Hill Rd West Valley, NY 14171

SWIS S/B/L ADDRESS & LEGAL DESCRIPTION & CK DIGIT

19.002-1-26.1 042200

Address: 10050 Dutch Hill Rd

Town of: Ashford

West Valley Central School:

NYS Tax & Finance School District Code:

42,300

62.00

68,226

210 - 1 Family Res Roll Sect. 1

Parcel Acreage: Account No.

Bank Code

CNTY 19,991,024 **Estimated State Aid:**

4.15

TOWN 144,476

PROPERTY TAXPAYER'S BILL OF RIGHTS

The Total Assessed Value of this property is:

The Uniform Percentage of Value used to establish assessments in your municipality was:

The assessor estimates the Full Market Value of this property as of July 1, 2012 was:

If you feel your assessment is too high, you have the right to seek a reduction in the future. For further information, please talk to your assessor or go to www.cattco.org/real_property. Please note that the period for filing complaints on the above assessment has passed.

Exemption	<u>Value</u> <u>Tax Purpose</u>	Full Value Estimate	Exemption	Value	Tax Purpose	Full Value Estimate
Wvet C/t	6,345 COUNTY/TOWN	10,234	Dvet C/t	6,345	5 COUNTY/TOW	N 10,234

PROPERTY TAXES <u>Taxing Purpose</u>	Total Tax Levy	% Change From <u>Prior Year</u>	Taxable Assessed Value or Units	Rates per \$1000 or per Unit	Tax Amount		
County Tax - 2014	1,022,579	5.0	29,610.00	13.406789	396.98		
Medicaid	600,078	-2.0	29,610.00	7.867488	232.96		
Town Tax - 2014	414,872	36.5	29,610.00	5.419489	160.47		
West Valley Fire TOTAL	167,093	0.0	42,300.00	2.094571	88.60		
If 65 or over, and this is your prin	mary residence, you may be						
eligible for a Sr. Citizen exemption. You must apply by 3/1.							
For more information, call your assessor at 716/942-6016							
Town Clerk/Tax Collector Office	has been moved to the						

Property description(s): 71 06 06

Front of the building. Please use front door.

renaity/interest	Amount	10tal Due
0.00	879.01	879.01
8.79	879.01	887.80
17.58	879.01	896.59
	0.00 8.79	0.00 879.01 8.79 879.01

TOTAL TAXES DUE

\$879.01

Apply For Third Party Notification By: 11/30/2014

CHECK BOX [] AND RETURN ENTIRE BILL FOR RECEIPT

Bill No. 2014 TOWN & COUNTY TAXES 001337 042200 19.002-1-26.1 RECEIVER'S STUB Ashford Town of: Pay By: 01/31/2014 **Bank Code** 0.00 879.01 879.01 School: West Valley Central 02/28/2014 8.79 879.01 887.80 Property Address: 10050 Dutch Hill Rd TOTAL TAXES DUE 03/31/2014 17.58 879.01 896.59 \$879.01

Wilkosz Thomas 10050 Dutch Hill Rd West Valley, NY 14171



* For Fiscal Year 01/01/2014 to 12/31/2014

* Warrant Date 12/11/2013

Bill No. Sequence No. Page No.

001339

1155 1 of 1

MAKE CHECKS PAYABLE TO:

Patricia R Dashnaw, Tax Coll

PO Box 306 West Valley, NY 14171

716-942-6016 ext 8

TO PAY IN PERSON

Ashford Community Center 9377 Route 240 West Valley Jan Tu/Th 8-5 W 5-7 Sat 9-11

Feb Tu 8-2 Th 12-5 Mar Tu 8-2 Th 12-5

Williams Williams Saville 9198 Rte 240

West Valley, NY 14171

SWIS S/B/L ADDRESS & LEGAL DESCRIPTION & CK DIGIT

28.004-2-20 042200

Address: Us Rte 219 (Off)

Town of: Ashford

School: West Valley Central

NYS Tax & Finance School District Code:

6,400

62.00

10,323

323 - Vacant rural Roll Sect. 1

Parcel Acreage:

11.30

Account No.

Estimated State Aid:

Bank Code

CNTY 19,991,024

TOWN 144,476

PROPERTY TAXPAYER'S BILL OF RIGHTS

The Total Assessed Value of this property is:

Town Clerk/Tax Collector Office has been moved to the

Front of the building. Please use front door.

The Uniform Percentage of Value used to establish assessments in your municipality was:

The assessor estimates the Full Market Value of this property as of July 1, 2012 was:

If you feel your assessment is too high, you have the right to seek a reduction in the future. For further information,

please talk to your assessor or go to www.cattco.org/real_property. Please note that the period for filing complaints on the above assessment has passed.

Value Tax Purpose Full Value Estimate Value Exemption Exemption Tax Purpose Full Value Estimate

PROPERTY TAXES Taxing Purpose	Total Tax Levy	% Change From <u>Prior Year</u>	Taxable Assessed Value or Units	Rates per \$1000 or per Unit	Tax Amount		
County Tax - 2014	1,022,579	5.0	6,400.00	13.406789	85.80		
Medicaid	600,078	-2.0	6,400.00	7.867488	50.35		
Town Tax - 2014	414,872	36.5	6,400.00	5.419489	34.68		
West Valley Fire TOTAL	167,093	0.0	6,400.00	2.094571	13.41		
If 65 or over, and this is your primary residence, you may be							
eligible for a Sr. Citizen exemption. You must apply by 3/1.							
For more information, call your assessor at 716/942-6016							

Property description(s): 44 05 06

PENALTY SCHEDULE	Penaity/Interest	<u>Amount</u>	Total Due
Due By: 01/31/2014	0.00	184.24	184.24
02/28/2014	1.84	184.24	186.08
03/31/2014	3.68	184.24	187.92

TOTAL TAXES DUE

\$184.24

Apply For Third Party Notification By: 11/30/2014

CHECK BOX [] AND RETURN ENTIRE BILL FOR RECEIPT

Bill No. 001339 2014 TOWN & COUNTY TAXES 042200 RECEIVER'S STUB 28.004-2-20 Ashford Town of: Pay By: 01/31/2014 **Bank Code** 0.00 184.24 184.24 School: West Valley Central 02/28/2014 1.84 184.24 186.08 Property Address: Us Rte 219 (Off) TOTAL TAXES DUE 187.92 03/31/2014 184.24 3.68 \$184.24

Williams Williams Saville 9198 Rte 240 West Valley, NY 14171



* For Fiscal Year 01/01/2014 to 12/31/2014

MAKE CHECKS PAYABLE TO:

* Warrant Date 12/11/2013

Bill No. Sequence No.

001340 1156

Page No.

1 of 1

SWIS S/B/L ADDRESS & LEGAL DESCRIPTION & CK DIGIT

Patricia R Dashnaw, Tax Coll

PO Box 306 West Valley, NY 14171

716-942-6016 ext 8

Ashford Community Center 9377 Route 240 West Valley Jan Tu/Th 8-5 W 5-7 Sat 9-11 Feb Tu 8-2 Th 12-5

TO PAY IN PERSON

Mar Tu 8-2 Th 12-5

Williams B Lvnn Williams Mary Lou Rte 240

West Valley, NY 14171

20.004-1-2.1 042200

Address: Nys Rte 240 Town of: Ashford

School: West Valley Central

NYS Tax & Finance School District Code: 105 - Vac farmland Roll Sect. 1

Parcel Acreage: 70.45

32,800

62.00

52,903

Account No. 0640

Bank Code

CNTY 19,991,024 **Estimated State Aid:**

TOWN 144,476

PROPERTY TAXPAYER'S BILL OF RIGHTS

The Total Assessed Value of this property is:

Town Clerk/Tax Collector Office has been moved to the

Front of the building. Please use front door.

The Uniform Percentage of Value used to establish assessments in your municipality was: The assessor estimates the Full Market Value of this property as of July 1, 2012 was:

If you feel your assessment is too high, you have the right to seek a reduction in the future. For further information, please talk to your assessor or go to www.cattco.org/real_property. Please note that the period for filing complaints on the above assessment has passed.

Value Tax Purpose Full Value Estimate Value Exemption Exemption Tax Purpose Full Value Estimate

PROPERTY TAXES			% Change From	Taxable Assessed Value or Units	Rates per \$1000		
Taxing Purpose	Total T	'ax Levy	Prior Year		or per Unit	Tax Amount	
County Tax - 2014	1	,022,579	5.0	32,800.00	13.406789	439.74	
Medicaid		600,078	-2.0	32,800.00	7.867488	258.05	
Town Tax - 2014		414,872	36.5	32,800.00	5.419489	177.76	
West Valley Fire TO	OTAL	167,093	0.0	32,800.00	2.094571	68.70	
If 65 or over, and this is your primary residence, you may be							
eligible for a Sr. Citizen exemption. You must apply by 3/1.							
For more information, call your assessor at 716/942-6016							

Property description(s): 16 05 06

PENALTY SCHEDULE	Penalty/Interest	Amount	Total Due	TO
Due By: 01/31/2014	0.00	944.25	944.25	TO
02/28/2014	9.44	944.25	953.69	
03/31/2014	18.89	944.25	963.14	

TAL TAXES DUE

\$944.25

Apply For Third Party Notification By: 11/30/2014

CHECK BOX [] AND RETURN ENTIRE BILL FOR RECEIPT

Bill No. 001340 2014 TOWN & COUNTY TAXES 042200 20.004-1-2.1 RECEIVER'S STUB Ashford Town of: Pay By: 01/31/2014 **Bank Code** 0.00 944.25 944.25 School: West Valley Central 02/28/2014 9.44 944.25 953.69 Property Address: Nys Rte 240 TOTAL TAXES DUE 03/31/2014 18.89 944.25 963.14 \$944.25

Williams B Lynn Williams Mary Lou Rte 240 West Valley, NY 14171



* For Fiscal Year 01/01/2014 to 12/31/2014

* Warrant Date 12/11/2013

Bill No. Sequence No.

001341

Page No.

1157 1 of 1

MAKE CHECKS PAYABLE TO:

Patricia R Dashnaw, Tax Coll PO Box 306

West Valley, NY 14171

716-942-6016 ext 8

TO PAY IN PERSON

Ashford Community Center 9377 Route 240 West Valley Jan Tu/Th 8-5 W 5-7 Sat 9-11

Feb Tu 8-2 Th 12-5 Mar Tu 8-2 Th 12-5

Williams Beatrice N 9198 NYS Rte 240 West Valley, NY 14171 SWIS S/B/L ADDRESS & LEGAL DESCRIPTION & CK DIGIT

29.011-2-19.2 042200 Address: Nys Rte 240

Town of: Ashford

School: West Valley Central

NYS Tax & Finance School District Code:

270 - Mfg housing Roll Sect. 1

Parcel Acreage: 0.50 Account No.

Bank Code

CNTY 19,991,024 **Estimated State Aid:**

23,700

62.00

38,226

TOWN 144,476

PROPERTY TAXPAYER'S BILL OF RIGHTS

The Total Assessed Value of this property is:

The Uniform Percentage of Value used to establish assessments in your municipality was:

The assessor estimates the Full Market Value of this property as of July 1, 2012 was:

If you feel your assessment is too high, you have the right to seek a reduction in the future. For further information, please talk to your assessor or go to www.cattco.org/real_property. Please note that the period for filing complaints

on the above assessment has passed.

Value Tax Purpose Full Value Estimate Value Exemption Exemption Tax Purpose Full Value Estimate

PROPERTY TAXES Taxing Purpose	Total Tax Levy	% Change From <u>Prior Year</u>	Taxable Assessed Value or Units	Rates per \$1000 or per Unit	Tax Amount
County Tax - 2014	1,022,579	5.0	23,700.00	13.406789	317.74
Medicaid	600,078	-2.0	23,700.00	7.867488	186.46
Town Tax - 2014	414,872	36.5	23,700.00	5.419489	128.44
West Valley Fire TO	ΓAL 167,093	0.0	23,700.00	2.094571	49.64
West Valley Light TO	ΓAL 9,239	0.0	23,700.00	.743235	17.61
If 65 or over, and this is your primary residence, you may be					

eligible for a Sr. Citizen exemption. You must apply by 3/1. For more information, call your assessor at 716/942-6016 Town Clerk/Tax Collector Office has been moved to the Front of the building. Please use front door.

Property description(s): 13 05 06

PENALTY SCHEDULE	Penalty/Interest	Amount	Total Due	
Due By: 01/31/2014	0.00	699.89	699.89	
02/28/2014	7.00	699.89	706.89	
03/31/2014	14.00	699.89	713.89	

TOTAL TAXES DUE

\$699.89

Apply For Third Party Notification By: 11/30/2014

CHECK BOX [] AND RETURN ENTIRE BILL FOR RECEIPT

2014 TOWN & COUNTY TAXES

RECEIVER'S STUB Pay By: 01/31/2014

02/28/2014

03/31/2014

0.00 699.89 7.00 699.89 14.00 699.89

699.89 706.89 713.89

Bill No. 001341 042200 29.011-2-19.2

Bank Code

TOTAL TAXES DUE

\$699.89

Williams Beatrice N 9198 NYS Rte 240 West Valley, NY 14171

Town of:

School:

Property Address:

Ashford

Nys Rte 240

West Valley Central



* For Fiscal Year 01/01/2014 to 12/31/2014

* Warrant Date 12/11/2013

Bill No. Sequence No.

001342

1158

Page No. 1 of 1

MAKE CHECKS PAYABLE TO:

Patricia R Dashnaw, Tax Coll

PO Box 306 West Valley, NY 14171

716-942-6016 ext 8

TO PAY IN PERSON

Ashford Community Center 9377 Route 240 West Valley Jan Tu/Th 8-5 W 5-7 Sat 9-11

Feb Tu 8-2 Th 12-5 Mar Tu 8-2 Th 12-5

Williams Bernard L Williams Wife 9854 Rte 240 West Valley, NY 14171 SWIS S/B/L ADDRESS & LEGAL DESCRIPTION & CK DIGIT

20.003-2-2.1 042200

Address: 9854 Nys Rte 240

Town of: Ashford

School: West Valley Central

NYS Tax & Finance School District Code:

78,700

62.00

126,935

105 - Vac farmland Roll Sect. 1

Parcel Acreage: Account No. 0816

171.95

Estimated State Aid:

Bank Code

CNTY 19,991,024

TOWN 144,476

PROPERTY TAXPAYER'S BILL OF RIGHTS

The Total Assessed Value of this property is:

The Uniform Percentage of Value used to establish assessments in your municipality was:

The assessor estimates the Full Market Value of this property as of July 1, 2012 was:

If you feel your assessment is too high, you have the right to seek a reduction in the future. For further information, please talk to your assessor or go to www.cattco.org/real_property. Please note that the period for filing complaints on the above assessment has passed.

Value Tax Purpose Full Value Estimate Value Exemption Exemption Tax Purpose Full Value Estimate

PROPERTY TAXES		% Change From	Taxable Assessed Value or Units	Rates per \$1000		
Taxing Purpose	Total Tax Levy	Prior Year		or per Unit	Tax Amount	
County Tax - 2014	1,022,579	5.0	78,700.00	13.406789	1,055.11	
Medicaid	600,078	-2.0	78,700.00	7.867488	619.17	
Town Tax - 2014	414,872	36.5	78,700.00	5.419489	426.51	
West Valley Fire TOTAL	167,093	0.0	78,700.00	2.094571	164.84	
If 65 or over, and this is your primary residence, you may be						
11 11 1 0 0 0111	37 . 1 1 0/1					

eligible for a Sr. Citizen exemption. You must apply by 3/1. For more information, call your assessor at 716/942-6016 Town Clerk/Tax Collector Office has been moved to the Front of the building. Please use front door.

Property description(s): 24 05 06

Penaity/Interest	Amount	<u> 1 otal Due</u>
0.00	2,265.63	2,265.63
22.66	2,265.63	2,288.29
45.31	2,265.63	2,310.94
	0.00 22.66	22.66 2,265.63

TOTAL TAXES DUE

\$2,265.63

Apply For Third Party Notification By: 11/30/2014

CHECK BOX [] AND RETURN ENTIRE BILL FOR RECEIPT

2014 TOWN & COUNTY TAXES RECEIVER'S STUB

Pay By: 01/31/2014 0.00 2,265,63

2,265.63 02/28/2014 22.66 2,265.63 2,288.29 03/31/2014 45.31 2,265.63 2,310.94

TOTAL TAXES DUE \$2,265.63

042200 20.003-2-2.1

001342

Bill No.

Bank Code

Williams Bernard L Williams Wife 9854 Rte 240 West Valley, NY 14171

Town of:

School:

Property Address:

Ashford

West Valley Central

9854 Nys Rte 240



* For Fiscal Year 01/01/2014 to 12/31/2014

* Warrant Date 12/11/2013

Bill No. Sequence No.

001343

Page No. 1 of 1

1159

MAKE CHECKS PAYABLE TO:

Patricia R Dashnaw, Tax Coll PO Box 306

West Valley, NY 14171

716-942-6016 ext 8

TO PAY IN PERSON

Ashford Community Center 9377 Route 240 West Valley Jan Tu/Th 8-5 W 5-7 Sat 9-11

Feb Tu 8-2 Th 12-5 Mar Tu 8-2 Th 12-5

Williams Bernard L Williams Marylou 9854 Rte 240 West Valley, NY 14171 SWIS S/B/L ADDRESS & LEGAL DESCRIPTION & CK DIGIT

20.004-1-66 042200

Address: 9854 Nys Rte 240

Town of: Ashford

School: West Valley Central

NYS Tax & Finance School District Code:

240 - Rural res Roll Sect. 1 49.05

86,800

62.00

140,000

Parcel Acreage: Account No. 1250

Bank Code

CNTY 19,991,024 **Estimated State Aid:**

TOWN 144,476

PROPERTY TAXPAYER'S BILL OF RIGHTS

The Total Assessed Value of this property is:

For more information, call your assessor at 716/942-6016 Town Clerk/Tax Collector Office has been moved to the

The Uniform Percentage of Value used to establish assessments in your municipality was: The assessor estimates the Full Market Value of this property as of July 1, 2012 was:

If you feel your assessment is too high, you have the right to seek a reduction in the future. For further information, please talk to your assessor or go to www.cattco.org/real_property. Please note that the period for filing complaints on the above assessment has passed.

Value Tax Purpose Full Value Estimate Value Exemption Exemption Tax Purpose Full Value Estimate

PROPERTY TAXE Taxing Purpose	<u>s</u>	Total Tax Levy	% Change From <u>Prior Year</u>	Taxable Assessed Value or Units	Rates per \$1000 or per Unit	Tax Amount
County Tax - 2014		1,022,579	5.0	86,800.00	13.406789	1,163.71
Medicaid		600,078	-2.0	86,800.00	7.867488	682.90
Town Tax - 2014		414,872	36.5	86,800.00	5.419489	470.41
West Valley Fire	TOTAL	167,093	0.0	86,800.00	2.094571	181.81
West Valley Light	TOTAL	9,239	0.0	86,800.00	.743235	64.51
If 65 or over, and this is your primary residence, you may be						
eligible for a Sr. Citizen exemption. You must apply by 3/1						

Property description(s): 16 05 06

Front of the building. Please use front door.

PENALTY SCHEDULE	Penalty/Interest	Amount	Total Due	TOTAL TAXES DIE
Due By: 01/31/2014	0.00	2,563.34	2,563.34	TOTAL TAXES DUE
02/28/2014	25.63	2,563.34	2,588.97	
03/31/2014	51.27	2,563.34	2,614.61	

\$2,563.34

Apply For Third Party Notification By: 11/30/2014

CHECK BOX [] AND RETURN ENTIRE BILL FOR RECEIPT

Bill No. 001343 2014 TOWN & COUNTY TAXES 042200 RECEIVER'S STUB 20.004-1-66 Ashford Town of: Pay By: 01/31/2014 **Bank Code** 0.00 2,563,34 2,563.34 School: West Valley Central 02/28/2014 25.63 2,563.34 2,588.97 Property Address: 9854 Nys Rte 240 TOTAL TAXES DUE 03/31/2014 51.27 2,563.34 2,614.61 \$2,563.34

Williams Bernard L Williams Marylou 9854 Rte 240 West Valley, NY 14171



* For Fiscal Year 01/01/2014 to 12/31/2014

* Warrant Date 12/11/2013

Bill No. Sequence No.

001344

Page No.

1160 1 of 1

MAKE CHECKS PAYABLE TO:

Patricia R Dashnaw, Tax Coll PO Box 306

West Valley, NY 14171

716-942-6016 ext 8

TO PAY IN PERSON

Ashford Community Center 9377 Route 240 West Valley Jan Tu/Th 8-5 W 5-7 Sat 9-11 Feb Tu 8-2 Th 12-5

Mar Tu 8-2 Th 12-5

Williams Bernard Lvnn Williams Mary Lou 9854 Route 240 West Valley, NY 14171

SWIS S/B/L ADDRESS & LEGAL DESCRIPTION & CK DIGIT

20.004-1-6.1 042200 Address: Burns Hill Rd Town of: Ashford

West Valley Central School:

NYS Tax & Finance School District Code:

314 - Rural vac<10 Roll Sect. 1 **Parcel Dimensions:** 50.00 X 508.00

Account No.

Bank Code

Estimated State Aid:

600

968

62.00

CNTY 19,991,024

TOWN 144,476

PROPERTY TAXPAYER'S BILL OF RIGHTS

The Total Assessed Value of this property is:

Town Clerk/Tax Collector Office has been moved to the

Front of the building. Please use front door.

The Uniform Percentage of Value used to establish assessments in your municipality was: The assessor estimates the Full Market Value of this property as of July 1, 2012 was:

If you feel your assessment is too high, you have the right to seek a reduction in the future. For further information, please talk to your assessor or go to www.cattco.org/real_property. Please note that the period for filing complaints on the above assessment has passed.

Value Tax Purpose Full Value Estimate Value Exemption Exemption Tax Purpose Full Value Estimate

PROPERTY TAXES			% Change From	Taxable Assessed Value or Units	Rates per \$1000	
Taxing Purpose	<u>T</u>	otal Tax Levy	Prior Year	Tallante rappessed value of Carles	or per Unit	Tax Amount
County Tax - 2014		1,022,579	5.0	600.00	13.406789	8.04
Medicaid		600,078	-2.0	600.00	7.867488	4.72
Town Tax - 2014		414,872	36.5	600.00	5.419489	3.25
West Valley Fire T	TOTAL	167,093	0.0	600.00	2.094571	1.26
If 65 or over, and this is your primary residence, you may be						
eligible for a Sr. Citizen exemption. You must apply by 3/1.						
For more information, call your assessor at 716/942-6016						

Property description(s): 16 05 06

Penalty/Interest	<u>Amount</u>	<u> 1 otal Due</u>
0.00	17.27	17.27
0.17	17.27	17.44
0.35	17.27	17.62
	0.00 0.17	0.00 17.27 0.17 17.27

TOTAL TAXES DUE

\$17.27

Apply For Third Party Notification By: 11/30/2014

CHECK BOX [] AND RETURN ENTIRE BILL FOR RECEIPT

Bill No. 001344 2014 TOWN & COUNTY TAXES 042200 20.004-1-6.1 RECEIVER'S STUB Ashford Town of: Pay By: 01/31/2014 **Bank Code** 0.00 17.27 17.27 West Valley Central School: 02/28/2014 0.17 17.27 17.44 Property Address: Burns Hill Rd TOTAL TAXES DUE 03/31/2014 17.27 17.62 0.35 \$17.27

Williams Bernard Lynn Williams Mary Lou 9854 Route 240 West Valley, NY 14171



* For Fiscal Year 01/01/2014 to 12/31/2014

* Warrant Date 12/11/2013

Bill No. Sequence No.

001345 1161

Page No.

1 of 1

MAKE CHECKS PAYABLE TO:

Patricia R Dashnaw, Tax Coll PO Box 306

West Valley, NY 14171

716-942-6016 ext 8

TO PAY IN PERSON

Ashford Community Center 9377 Route 240 West Valley Jan Tu/Th 8-5 W 5-7 Sat 9-11 Feb Tu 8-2 Th 12-5

Mar Tu 8-2 Th 12-5

Williams Dean G Williams Beatrice 9198 Rte 240

West Valley, NY 14171

SWIS S/B/L ADDRESS & LEGAL DESCRIPTION & CK DIGIT

29.002-1-26.2 042200 Address: 9198 Nys Rte 240

Town of: Ashford

School: West Valley Central

NYS Tax & Finance School District Code:

16,200

62.00

26,129

210 - 1 Family Res Roll Sect. 1

Parcel Dimensions: 210.00 X 0.00

Account No.

Bank Code

Estimated State Aid:

CNTY 19,991,024

TOWN 144,476

PROPERTY TAXPAYER'S BILL OF RIGHTS

For more information, call your assessor at 716/942-6016 Town Clerk/Tax Collector Office has been moved to the

The Total Assessed Value of this property is: The Uniform Percentage of Value used to establish assessments in your municipality was:

The assessor estimates the Full Market Value of this property as of July 1, 2012 was:

If you feel your assessment is too high, you have the right to seek a reduction in the future. For further information, please talk to your assessor or go to www.cattco.org/real_property. Please note that the period for filing complaints on the above assessment has passed.

Value Tax Purpose Full Value Estimate Value Exemption Exemption Tax Purpose Full Value Estimate

PROPERTY TAXES		% Change From	Taxable Assessed Value or Units	Rates per \$1000	
Taxing Purpose	Total Tax Levy	Prior Year		or per Unit	Tax Amount
County Tax - 2014	1,022,579	5.0	16,200.00	13.406789	217.19
Medicaid	600,078	-2.0	16,200.00	7.867488	127.45
Town Tax - 2014	414,872	36.5	16,200.00	5.419489	87.80
West Valley Fire TOTAL	167,093	0.0	16,200.00	2.094571	33.93
West Valley Light TOTAL	9,239	0.0	16,200.00	.743235	12.04
If 65 or over, and this is your primary residence, you may be					
eligible for a Sr. Citizen exemption	n. You must apply by 3/1.				

Property description(s): 13 06 06

Front of the building. Please use front door.

Penaity/Interest	Amount	<u> 1 otai Due</u>
0.00	478.41	478.41
4.78	478.41	483.19
9.57	478.41	487.98
	0.00 4.78	0.00 478.41 4.78 478.41

TOTAL TAXES DUE

\$478.41

Apply For Third Party Notification By: 11/30/2014

CHECK BOX [] AND RETURN ENTIRE BILL FOR RECEIPT

Bill No. 2014 TOWN & COUNTY TAXES 001345 042200 29.002-1-26.2 RECEIVER'S STUB Ashford Town of: Pay By: 01/31/2014 **Bank Code** 0.00 478.41 478.41 School: West Valley Central 02/28/2014 4.78 478.41 483.19 Property Address: 9198 Nys Rte 240 TOTAL TAXES DUE 487.98 03/31/2014 9.57 478.41 \$478.41

Williams Dean G Williams Beatrice 9198 Rte 240 West Valley, NY 14171



* For Fiscal Year 01/01/2014 to 12/31/2014

* Warrant Date 12/11/2013

Bill No. Sequence No.

5.65

001346

1162

Page No. 1 of 1

MAKE CHECKS PAYABLE TO:

Patricia R Dashnaw, Tax Coll PO Box 306

West Valley, NY 14171

716-942-6016 ext 8

TO PAY IN PERSON

Ashford Community Center 9377 Route 240 West Valley Jan Tu/Th 8-5 W 5-7 Sat 9-11

Feb Tu 8-2 Th 12-5 Mar Tu 8-2 Th 12-5

Williams Dean G Williams Beatrice N 9198 NYS Rte 240 West Valley, NY 14171 SWIS S/B/L ADDRESS & LEGAL DESCRIPTION & CK DIGIT

29.011-2-19.1 042200

Address: 9198 Nys Rte 240

Town of: Ashford

School: West Valley Central

NYS Tax & Finance School District Code:

210 - 1 Family Res Roll Sect. 1

Parcel Acreage:

Account No.

Bank Code

Estimated State Aid:

114,200

184,194

62.00

CNTY 19,991,024

TOWN 144,476

PROPERTY TAXPAYER'S BILL OF RIGHTS

The Total Assessed Value of this property is:

The Uniform Percentage of Value used to establish assessments in your municipality was: The assessor estimates the Full Market Value of this property as of July 1, 2012 was:

If you feel your assessment is too high, you have the right to seek a reduction in the future. For further information, please talk to your assessor or go to www.cattco.org/real_property. Please note that the period for filing complaints

on the above assessment has passed.

Value Tax Purpose Full Value Estimate Value Exemption Exemption Tax Purpose Full Value Estimate 700 COUNTY/TOWN Vet C/t 1,129

PROPERTY TAXES Taxing Purpose	<u>S</u>	Total Tax Levy	% Change From Prior Year	Taxable Assessed Value or Units	Rates per \$1000 or per Unit	Tax Amount
County Tax - 2014		1,022,579	5.0	113,500.00	13.406789	1,521.67
Medicaid		600,078	-2.0	113,500.00	7.867488	892.96
Town Tax - 2014		414,872	36.5	113,500.00	5.419489	615.11
West Valley Fire	TOTAL	167,093	0.0	114,200.00	2.094571	239.20
West Valley Light	TOTAL	9,239	0.0	114,200.00	.743235	84.88
If 65 or over, and this	is your prima	ry residence, you may be				

eligible for a Sr. Citizen exemption. You must apply by 3/1. For more information, call your assessor at 716/942-6016 Town Clerk/Tax Collector Office has been moved to the Front of the building. Please use front door.

Property description(s): 13 05 06

renaity/interest	Amount	10tai Due	,
0.00	3,353.82	3,353.82	
33.54	3,353.82	3,387.36	
67.08	3,353.82	3,420.90	
	0.00 33.54	0.00 3,353.82 33.54 3,353.82	0.00 3,353.82 3,353.82 33.54 3,353.82 3,387.36

TOTAL TAXES DUE

\$3,353.82

Apply For Third Party Notification By: 11/30/2014

CHECK BOX [] AND RETURN ENTIRE BILL FOR RECEIPT

2014 TOWN & COUNTY TAXES RECEIVER'S STUB

Pay By: 01/31/2014 0.00 3.353.82 3,353.82 02/28/2014 33.54 3,353.82 3,387.36 03/31/2014 67.08 3,353.82 3,420.90

Bank Code

Bill No.

TOTAL TAXES DUE \$3,353.82

042200 29.011-2-19.1

001346

Williams Dean G Williams Beatrice N 9198 NYS Rte 240 West Valley, NY 14171

Town of:

School:

Property Address:

Ashford

West Valley Central

9198 Nys Rte 240



* For Fiscal Year 01/01/2014 to 12/31/2014

* Warrant Date 12/11/2013

Bill No. Sequence No.

001347 1163

Page No.

1 of 1

MAKE CHECKS PAYABLE TO:

Patricia R Dashnaw, Tax Coll

PO Box 306 West Valley, NY 14171

716-942-6016 ext 8

TO PAY IN PERSON

Ashford Community Center 9377 Route 240 West Valley Jan Tu/Th 8-5 W 5-7 Sat 9-11

Feb Tu 8-2 Th 12-5 Mar Tu 8-2 Th 12-5

Williams Donald M Williams Anne M 5379 Williams St West Valley, NY 14171

SWIS S/B/L ADDRESS & LEGAL DESCRIPTION & CK DIGIT

29.007-1-15 042200

Address: 5379 Williams St

Town of: Ashford

West Valley Central School:

NYS Tax & Finance School District Code:

57,600

62.00

92,903

210 - 1 Family Res Roll Sect. 1 **Parcel Dimensions:** 100.00 X 159.00

Account No.

Bank Code

Estimated State Aid:

CNTY 19,991,024

TOWN 144,476

PROPERTY TAXPAYER'S BILL OF RIGHTS

The Total Assessed Value of this property is:

The Uniform Percentage of Value used to establish assessments in your municipality was:

The assessor estimates the Full Market Value of this property as of July 1, 2012 was:

If you feel your assessment is too high, you have the right to seek a reduction in the future. For further information, please talk to your assessor or go to www.cattco.org/real_property. Please note that the period for filing complaints on the above assessment has passed.

Value Tax Purpose Full Value Estimate Value Exemption Exemption Tax Purpose Full Value Estimate

PROPERTY TAXES <u>Taxing Purpose</u>	Total Tax Levy	% Change From <u>Prior Year</u>	Taxable Assessed Value or Units	Rates per \$1000 or per Unit	Tax Amount
County Tax - 2014	1,022,579	5.0	57,600.00	13.406789	772.23
Medicaid	600,078	-2.0	57,600.00	7.867488	453.17
Town Tax - 2014	414,872	36.5	57,600.00	5.419489	312.16
West Valley Fire TOTAL	167,093	0.0	57,600.00	2.094571	120.65
West Valley Light TOTAL	9,239	0.0	57,600.00	.743235	42.81
If 65 or over, and this is your prin	nary residence, you may be				

eligible for a Sr. Citizen exemption. You must apply by 3/1. For more information, call your assessor at 716/942-6016 Town Clerk/Tax Collector Office has been moved to the Front of the building. Please use front door.

Property description(s): 15 05 06

PENALTY SCHEDULE	Penalty/Interest	Amount	Total Due	TOTAL TAXES
Due By: 01/31/2014	0.00	1,701.02	1,701.02	TOTAL TAXES
02/28/2014	17.01	1,701.02	1,718.03	
03/31/2014	34.02	1,701.02	1,735.04	

\$1,701.02

Apply For Third Party Notification By: 11/30/2014

DUE

5379 Williams St

CHECK BOX [] AND RETURN ENTIRE BILL FOR RECEIPT

2014 TOWN & COUNTY TAXES RECEIVER'S STUB Ashford Town of: School: West Valley Central

Pay By: 01/31/2014 0.00 1.701.02 02/28/2014 17.01 1,701.02 1,718.03 03/31/2014 34.02 1,701.02 1,735.04

042200 29.007-1-15 1,701.02 Bank Code

Bill No.

TOTAL TAXES DUE

\$1,701.02

001347

Williams Donald M Williams Anne M 5379 Williams St West Valley, NY 14171



* For Fiscal Year 01/01/2014 to 12/31/2014

* Warrant Date 12/11/2013

Bill No. Sequence No.

001348

Page No.

1164 1 of 2

MAKE CHECKS PAYABLE TO:

Patricia R Dashnaw, Tax Coll PO Box 306

West Valley, NY 14171

716-942-6016 ext 8

TO PAY IN PERSON

Ashford Community Center 9377 Route 240 West Valley Jan Tu/Th 8-5 W 5-7 Sat 9-11

Feb Tu 8-2 Th 12-5 Mar Tu 8-2 Th 12-5

Williams Larry Williams Linda 9376 NYS Rte 240 West Valley, NY 14171

SWIS S/B/L ADDRESS & LEGAL DESCRIPTION & CK DIGIT

29.011-2-52 042200

Address: 9376 Nys Rte 240

Town of: Ashford

School: West Valley Central

NYS Tax & Finance School District Code:

210 - 1 Family Res Roll Sect. 1 **Parcel Dimensions:**

40.00 X 170.00

Account No.

Bank Code

Estimated State Aid:

CNTY 19,991,024

TOWN 144,476 50,600

The Uniform Percentage of Value used to establish assessments in your municipality was: The assessor estimates the Full Market Value of this property as of July 1, 2012 was:

62.00 81.613

If you feel your assessment is too high, you have the right to seek a reduction in the future. For further information, please talk to your assessor or go to www.cattco.org/real_property. Please note that the period for filing complaints on the above assessment has passed.

PROPERTY TAXPAYER'S BILL OF RIGHTS

The Total Assessed Value of this property is:

Value Tax Purpose Full Value Estimate Value Exemption Exemption Tax Purpose Full Value Estimate

PROPERTY TAXE <u>Taxing Purpose</u>	<u>es</u>	Total Tax Levy	% Change From <u>Prior Year</u>	Taxable Assessed Value or Units	Rates per \$1000 or per Unit	Tax Amount
County Tax - 2014		1,022,579	5.0	50,600.00	13.406789	678.38
Medicaid		600,078	-2.0	50,600.00	7.867488	398.09
Town Tax - 2014		414,872	36.5	50,600.00	5.419489	274.23
School Relevy						1,356.65
West Valley Fire	TOTAL	167,093	0.0	50,600.00	2.094571	105.99
West Valley Light	TOTAL	9,239	0.0	50,600.00	.743235	37.61

If 65 or over, and this is your primary residence, you may be eligible for a Sr. Citizen exemption. You must apply by 3/1. For more information, call your assessor at 716/942-6016 Town Clerk/Tax Collector Office has been moved to the

Front of the building. Please use front door.

Taxes from one or more prior levies remain due and owing as of 12/10/12. For payment information contact the County Treasurers

Property description(s): 14 05 06

PENALTY SCHEDULE Penalty/Interest Amount **Total Due**

Due By:

Apply For Third Party Notification By: 11/30/2014

CHECK BOX [] AND RETURN ENTIRE BILL FOR RECEIPT

2014 TOWN & COUNTY TAXES RECEIVER'S STUB

Ashford Town of: School:

West Valley Central Property Address:

9376 Nys Rte 240

Pay By:

Bill No. 001348 042200 29.011-2-52

Bank Code

TOTAL TAXES DUE \$2,850.95

** Prior Taxes Due **

Williams Larry Williams Linda 9376 NYS Rte 240 West Valley, NY 14171



* For Fiscal Year 01/01/2014 to 12/31/2014

* Warrant Date 12/11/2013

Bill No. Sequence No.

001348 1165

Page No.

2 of 2

MAKE CHECKS PAYABLE TO:

Patricia R Dashnaw, Tax Coll

PO Box 306 West Valley, NY 14171

716-942-6016 ext 8

TO PAY IN PERSON

Ashford Community Center 9377 Route 240 West Valley Jan Tu/Th 8-5 W 5-7 Sat 9-11

Feb Tu 8-2 Th 12-5 Mar Tu 8-2 Th 12-5

Williams Larry Williams Linda 9376 NYS Rte 240 West Valley, NY 14171 SWIS S/B/L ADDRESS & LEGAL DESCRIPTION & CK DIGIT

042200 29.011-2-52

Address: 9376 Nys Rte 240

Town of: Ashford

School: West Valley Central

NYS Tax & Finance School District Code:

210 - 1 Family Res Roll Sect. 1

Parcel Dimensions: Account No.

40.00 X 170.00

Bank Code

Estimated State Aid:

CNTY 19,991,024

TOWN 144,476

PROPERTY TAXPAYER'S BILL OF RIGHTS

The Total Assessed Value of this property is:

The Uniform Percentage of Value used to establish assessments in your municipality was:

The assessor estimates the Full Market Value of this property as of July 1, 2012 was:

If you feel your assessment is too high, you have the right to seek a reduction in the future. For further information, please talk to your assessor or go to www.cattco.org/real_property. Please note that the period for filing complaints

on the above assessment has passed.

Exemption

Value

Tax Purpose

Full Value Estimate

Exemption

Value Tax Purpose

50,600

62.00

81.613

Full Value Estimate

PROPERTY TAXES

Taxing Purpose

Total Tax Levy

% Change From **Prior Year**

Taxable Assessed Value or Units

Rates per \$1000 or per Unit

Tax Amount

Property description(s): 14 05 06

PENALTY SCHEDULE Penalty/Interest **Total Due** Due By: 01/31/2014 2,850.95 2.850.95 0.00 02/28/2014 2,850.95 2,879.46 28.51 2,907.97 03/31/2014 57.02 2,850.95

TOTAL TAXES DUE

\$2,850.95

Apply For Third Party Notification By: 11/30/2014

CHECK BOX [] AND RETURN ENTIRE BILL FOR RECEIPT

2014 TOWN & COUNTY TAXES

RECEIVER'S STUB

Pay By: 01/31/2014 02/28/2014 03/31/2014

0.00 2.850.95 28.51 2,850.95 57.02 2,850.95 2.850.95 2,879.46 2,907.97

Bill No. 001348 042200 29.011-2-52

Bank Code

TOTAL TAXES DUE \$2,850.95

** Prior Taxes Due **

Williams Larry Williams Linda 9376 NYS Rte 240 West Valley, NY 14171

Town of:

School:

Property Address:

Ashford

West Valley Central

9376 Nys Rte 240



* For Fiscal Year 01/01/2014 to 12/31/2014

* Warrant Date 12/11/2013

Bill No. Sequence No.

1.38

001349

Page No.

1166 1 of 1

MAKE CHECKS PAYABLE TO:

Patricia R Dashnaw, Tax Coll PO Box 306

West Valley, NY 14171

716-942-6016 ext 8

TO PAY IN PERSON

Ashford Community Center 9377 Route 240 West Valley Jan Tu/Th 8-5 W 5-7 Sat 9-11

Feb Tu 8-2 Th 12-5 Mar Tu 8-2 Th 12-5

Williams Michael T Williams Linda Ann 9426 NYS Rte 240 West Valley, NY 14171 SWIS S/B/L ADDRESS & LEGAL DESCRIPTION & CK DIGIT

29.007-2-3 042200

Address: 9426 Nys Rte 240

Town of: Ashford

School: West Valley Central

NYS Tax & Finance School District Code:

51,200

62.00

82.581

210 - 1 Family Res Roll Sect. 1

Parcel Acreage:

Estimated State Aid:

Account No. 0268

Bank Code

CNTY 19,991,024

TOWN 144,476

PROPERTY TAXPAYER'S BILL OF RIGHTS

The Total Assessed Value of this property is:

The Uniform Percentage of Value used to establish assessments in your municipality was:

For more information, call your assessor at 716/942-6016 Town Clerk/Tax Collector Office has been moved to the

The assessor estimates the Full Market Value of this property as of July 1, 2012 was:

If you feel your assessment is too high, you have the right to seek a reduction in the future. For further information, please talk to your assessor or go to www.cattco.org/real_property. Please note that the period for filing complaints on the above assessment has passed.

Value Tax Purpose Full Value Estimate Value Exemption Exemption Tax Purpose Full Value Estimate

PROPERTY TAXES Taxing Purpose	Total Tax Levy	% Change From Prior Year	Taxable Assessed Value or Units	Rates per \$1000 or per Unit	Tax Amount
Taxing Ful pose	Total Tax Levy	riidi ieai		or per omt	Tax Amount
County Tax - 2014	1,022,579	5.0	51,200.00	13.406789	686.43
Medicaid	600,078	-2.0	51,200.00	7.867488	402.82
Town Tax - 2014	414,872	36.5	51,200.00	5.419489	277.48
West Valley Fire TOTAL	167,093	0.0	51,200.00	2.094571	107.24
West Valley Light TOTAL	9,239	0.0	51,200.00	.743235	38.05
If 65 or over, and this is your pri	mary residence, you may be				
eligible for a Sr. Citizen exempt	ion. You must apply by 3/1.				

Property description(s): 14 05 06

Front of the building. Please use front door.

PENALTY SCHEDULE	Penalty/Interest Amount		Total Due	
Due By: 01/31/2014	0.00	1,512.02	1,512.02	J
02/28/2014	15.12	1,512.02	1,527.14	
03/31/2014	30.24	1,512.02	1,542.26	

TOTAL TAXES DUE


\$1,512.02

Apply For Third Party Notification By: 11/30/2014

CHECK BOX [] AND RETURN ENTIRE BILL FOR RECEIPT

Bill No. 001349 2014 TOWN & COUNTY TAXES 042200 RECEIVER'S STUB 29.007-2-3 Ashford Town of: Pay By: 01/31/2014 **Bank Code** 0.00 1.512.02 1,512.02 School: West Valley Central 02/28/2014 15.12 1,512.02 1,527.14 Property Address: 9426 Nys Rte 240 TOTAL TAXES DUE 03/31/2014 30.24 1,512.02 1,542.26 \$1,512.02

Williams Michael T Williams Linda Ann 9426 NYS Rte 240 West Valley, NY 14171



* For Fiscal Year 01/01/2014 to 12/31/2014

* Warrant Date 12/11/2013

Bill No. Sequence No.

1.40

001350

Page No.

1167 1 of 1

MAKE CHECKS PAYABLE TO:

Patricia R Dashnaw, Tax Coll PO Box 306

West Valley, NY 14171

716-942-6016 ext 8

TO PAY IN PERSON

Ashford Community Center 9377 Route 240 West Valley Jan Tu/Th 8-5 W 5-7 Sat 9-11

Feb Tu 8-2 Th 12-5 Mar Tu 8-2 Th 12-5

Williams Paul D Williams Mary Kay 5362 Depot St West Valley, NY 14171 SWIS S/B/L ADDRESS & LEGAL DESCRIPTION & CK DIGIT

29.007-2-15 042200 Address: 5362 Depot St Town of: Ashford

School: West Valley Central

NYS Tax & Finance School District Code:

210 - 1 Family Res Roll Sect. 1

Parcel Acreage:

Account No.

Bank Code

CNTY 19,991,024 **Estimated State Aid:**

70,500

62.00

113,710

TOWN 144,476

PROPERTY TAXPAYER'S BILL OF RIGHTS

The Total Assessed Value of this property is:

The Uniform Percentage of Value used to establish assessments in your municipality was: The assessor estimates the Full Market Value of this property as of July 1, 2012 was:

If you feel your assessment is too high, you have the right to seek a reduction in the future. For further information, please talk to your assessor or go to www.cattco.org/real_property. Please note that the period for filing complaints on the above assessment has passed.

Value Tax Purpose Full Value Estimate Value Exemption Exemption Tax Purpose Full Value Estimate

PROPERTY TAXES <u>Taxing Purpose</u>		Total Tax Levy	% Change From <u>Prior Year</u>	Taxable Assessed Value or Units	Rates per \$1000 or per Unit	Tax Amount
County Tax - 2014		1,022,579	5.0	70,500.00	13.406789	945.18
Medicaid		600,078	-2.0	70,500.00	7.867488	554.66
Town Tax - 2014		414,872	36.5	70,500.00	5.419489	382.07
West Valley Fire	TOTAL	167,093	0.0	70,500.00	2.094571	147.67
West Valley Light	TOTAL	9,239	0.0	70,500.00	.743235	52.40
If 65 or over, and this is your primary residence, you may be						

eligible for a Sr. Citizen exemption. You must apply by 3/1. For more information, call your assessor at 716/942-6016 Town Clerk/Tax Collector Office has been moved to the Front of the building. Please use front door.

Property description(s): 14 05 06

PENALTY SCHEDULE	Penaity/Interest	<u>Amount</u>	Total Due	,
Due By: 01/31/2014	0.00	2,081.98	2,081.98	
02/28/2014	20.82	2,081.98	2,102.80	
03/31/2014	41.64	2,081.98	2,123.62	

TOTAL TAXES DUE

\$2,081.98

Apply For Third Party Notification By: 11/30/2014

5362 Depot St

CHECK BOX [] AND RETURN ENTIRE BILL FOR RECEIPT

2014 TOWN & COUNTY TAXES RECEIVER'S STUB Ashford Town of: School: West Valley Central

Pay By: 01/31/2014 0.00 02/28/2014

03/31/2014

2.081.98 20.82 2,081.98 41.64 2,081.98

042200 2.081.98

2,102.80

2,123.62

001350 29.007-2-15

Bank Code

Bill No.

TOTAL TAXES DUE

\$2,081.98

Williams Paul D Williams Mary Kay 5362 Depot St West Valley, NY 14171



* For Fiscal Year 01/01/2014 to 12/31/2014

* Warrant Date 12/11/2013

Bill No. Sequence No.

001351 1168

Page No.

1 of 1

MAKE CHECKS PAYABLE TO:

Patricia R Dashnaw, Tax Coll

PO Box 306

West Valley, NY 14171

716-942-6016 ext 8

TO PAY IN PERSON

Ashford Community Center 9377 Route 240 West Valley Jan Tu/Th 8-5 W 5-7 Sat 9-11

Feb Tu 8-2 Th 12-5 Mar Tu 8-2 Th 12-5

Williams Ray Williams Mabel 5309 Depot St

West Valley, NY 14171

SWIS S/B/L ADDRESS & LEGAL DESCRIPTION & CK DIGIT

29.011-2-15 042200 Address: 5309 Depot St Town of: Ashford

School: West Valley Central

NYS Tax & Finance School District Code:

210 - 1 Family Res Roll Sect. 1 **Parcel Dimensions:** 60.00 X 260.00

Account No.

Bank Code

CNTY 19,991,024 **Estimated State Aid:**

54,600

TOWN 144,476

PROPERTY TAXPAYER'S BILL OF RIGHTS

eligible for a Sr. Citizen exemption. You must apply by 3/1. For more information, call your assessor at 716/942-6016 Town Clerk/Tax Collector Office has been moved to the

The Total Assessed Value of this property is:

The Uniform Percentage of Value used to establish assessments in your municipality was:

62.00 The assessor estimates the Full Market Value of this property as of July 1, 2012 was: 88.065 If you feel your assessment is too high, you have the right to seek a reduction in the future. For further information,

please talk to your assessor or go to www.cattco.org/real_property. Please note that the period for filing complaints on the above assessment has passed.

Value Tax Purpose Full Value Estimate Value Exemption Exemption Tax Purpose Full Value Estimate Cvet C/t 12,400 COUNTY/TOWN 20,000

PROPERTY TAXES <u>Taxing Purpose</u>		Total Tax Levy	% Change From <u>Prior Year</u>	Taxable Assessed Value or Units	Rates per \$1000 or per Unit	Tax Amount
County Tax - 2014		1,022,579	5.0	42,200.00	13.406789	565.77
Medicaid		600,078	-2.0	42,200.00	7.867488	332.01
Town Tax - 2014		414,872	36.5	42,200.00	5.419489	228.70
West Valley Fire	TOTAL	167,093	0.0	54,600.00	2.094571	114.36
West Valley Light	TOTAL	9,239	0.0	54,600.00	.743235	40.58
If 65 or over, and this is your primary residence, you may be						

Property description(s): 14 05 06

Front of the building. Please use front door.

PENALTY SCHEDULE	Penalty/Interest	<u>Amount</u>	Total Due	TOT
Due By: 01/31/2014	0.00	1,281.42	1,281.42	TOTA
02/28/2014	12.81	1,281.42	1,294.23	
03/31/2014	25.63	1,281.42	1,307.05	

AL TAXES DUE

\$1,281.42

Apply For Third Party Notification By: 11/30/2014

CHECK BOX [] AND RETURN ENTIRE BILL FOR RECEIPT

Bill No. 001351 2014 TOWN & COUNTY TAXES 042200 29.011-2-15 RECEIVER'S STUB Ashford Town of: Pay By: 01/31/2014 **Bank Code** 0.00 1.281.42 1.281.42 School: West Valley Central 02/28/2014 12.81 1,281.42 1,294.23 Property Address: 5309 Depot St TOTAL TAXES DUE 03/31/2014 25.63 1,281.42 1,307.05 \$1,281.42

Williams Ray Williams Mabel 5309 Depot St West Valley, NY 14171



* For Fiscal Year 01/01/2014 to 12/31/2014

* Warrant Date 12/11/2013

Bill No. Sequence No.

001352 1169

Page No. 1 of 1

MAKE CHECKS PAYABLE TO:

Patricia R Dashnaw, Tax Coll PO Box 306

West Valley, NY 14171

716-942-6016 ext 8

TO PAY IN PERSON

Ashford Community Center 9377 Route 240 West Valley Jan Tu/Th 8-5 W 5-7 Sat 9-11

Feb Tu 8-2 Th 12-5 Mar Tu 8-2 Th 12-5

Williams Rav E

Williams Mabel 5309 Depot St West Valley, NY 14171 SWIS S/B/L ADDRESS & LEGAL DESCRIPTION & CK DIGIT

29.004-1-1.1 042200

Address: 8955 Nys Rte 240

Town of: Ashford

School: West Valley Central

NYS Tax & Finance School District Code:

31,400

62.00

50.645

260 - Seasonal res Roll Sect. 1

11.77

Parcel Acreage: Account No.

Bank Code

Estimated State Aid:

CNTY 19,991,024

TOWN 144,476

PROPERTY TAXPAYER'S BILL OF RIGHTS

The Total Assessed Value of this property is:

The Uniform Percentage of Value used to establish assessments in your municipality was:

The assessor estimates the Full Market Value of this property as of July 1, 2012 was:

If you feel your assessment is too high, you have the right to seek a reduction in the future. For further information, please talk to your assessor or go to www.cattco.org/real_property. Please note that the period for filing complaints on the above assessment has passed.

Value Tax Purpose Full Value Estimate Value Exemption Exemption Tax Purpose Full Value Estimate

PROPERTY TAXES <u>Taxing Purpose</u>	Total Tax Levy	% Change From <u>Prior Year</u>	Taxable Assessed Value or Units	Rates per \$1000 or per Unit	Tax Amount
County Tax - 2014	1,022,579	5.0	31,400.00	13.406789	420.97
Medicaid	600,078	-2.0	31,400.00	7.867488	247.04
Town Tax - 2014	414,872	36.5	31,400.00	5.419489	170.17
West Valley Fire TOTAL	167,093	0.0	31,400.00	2.094571	65.77
If 65 or over, and this is your primar	ry residence, you may be				
eligible for a Sr. Citizen exemption	Vou must apply by 3/1				

eligible for a Sr. Citizen exemption. You must apply by 3/1. For more information, call your assessor at 716/942-6016 Town Clerk/Tax Collector Office has been moved to the Front of the building. Please use front door.

Property description(s): 12 05 06

PENALTY SCHEDULE	Penalty/Interest	Amount	Total Due
Due By: 01/31/2014	0.00	903.95	903.95
02/28/2014	9.04	903.95	912.99
03/31/2014	18.08	903.95	922.03

TOTAL TAXES DUE

\$903.95

Apply For Third Party Notification By: 11/30/2014

West Valley Central

8955 Nys Rte 240

CHECK BOX [] AND RETURN ENTIRE BILL FOR RECEIPT

2014 TOWN & COUNTY TAXES RECEIVER'S STUB Ashford Town of:

Pay By: 01/31/2014 0.00 903.95 02/28/2014 9.04 903.95 03/31/2014 18.08 903.95

903.95 912.99 922.03

Bill No. 001352 042200 29.004-1-1.1

Bank Code

TOTAL TAXES DUE

\$903.95

Williams Ray E Williams Mabel 5309 Depot St West Valley, NY 14171

School:



* For Fiscal Year 01/01/2014 to 12/31/2014

* Warrant Date 12/11/2013

Bill No. Sequence No.

001353

Page No.

1170 1 of 1

MAKE CHECKS PAYABLE TO:

Patricia R Dashnaw, Tax Coll PO Box 306

West Valley, NY 14171 716-942-6016 ext 8

TO PAY IN PERSON

Ashford Community Center 9377 Route 240 West Valley Jan Tu/Th 8-5 W 5-7 Sat 9-11 Feb Tu 8-2 Th 12-5 Mar Tu 8-2 Th 12-5

Williams Sara 5152 Bigelow Rd West Valley, NY 14171

SWIS S/B/L ADDRESS & LEGAL DESCRIPTION & CK DIGIT

042200 11.004-2-20.1 Address: Beech Tree Rd

Town of: Ashford

West Valley Central School:

NYS Tax & Finance School District Code: 270 - Mfg housing Roll Sect. 1

Parcel Acreage: 5.50

22,200

62.00

35,806

Account No.

Bank Code

CNTY 19,991,024 **Estimated State Aid:**

TOWN 144,476

PROPERTY TAXPAYER'S BILL OF RIGHTS

The Total Assessed Value of this property is:

The Uniform Percentage of Value used to establish assessments in your municipality was: The assessor estimates the Full Market Value of this property as of July 1, 2012 was:

If you feel your assessment is too high, you have the right to seek a reduction in the future. For further information, please talk to your assessor or go to www.cattco.org/real_property. Please note that the period for filing complaints

on the above assessment has passed. Value Tay Purnose

on the above as	sessificit ma	s passeu.					
Exemption	<u>Value</u>	Tax Purpose	Full Value Estimate	<u>Exemption</u>	<u>Value</u>	Tax Purpose	Full Value Estimate

PROPERTY TAXES Taxing Purpose	Total Tax Levy	% Change Fron <u>Prior Year</u>	n Taxable Assessed Value or Units	Rates per \$1000 or per Unit	Tax Amount
County Tax - 2014	1,022,579	5.0	22,200.00	13.406789	297.63
Medicaid	600,078	-2.0	22,200.00	7.867488	174.66
Town Tax - 2014	414,872	36.5	22,200.00	5.419489	120.31
West Valley Fire TOT	AL 167,093	0.0	22,200.00	2.094571	46.50

If 65 or over, and this is your primary residence, you may be eligible for a Sr. Citizen exemption. You must apply by 3/1. For more information, call your assessor at 716/942-6016 Town Clerk/Tax Collector Office has been moved to the

Front of the building. Please use front door.

Taxes from one or more prior levies remain due and owing as of 12/10/12. For payment information contact the County Treasurers

Office at 716/701-3296 or 716/938-2290.

CONTINUED FAILURE TO PAY ALL OF THE TAXES LEVIED AGAINST THE

Property description(s): 44 06 06

renaity/interest	Amount	1 otal Due
0.00	639.10	639.10
6.39	639.10	645.49
12.78	639.10	651.88
	0.00 6.39	0.00 639.10 639.10

TOTAL TAXES DUE

\$639.10

001353

Apply For Third Party Notification By: 11/30/2014

CHECK BOX [] AND RETURN ENTIRE BILL FOR RECEIPT

2014 TOWN & COUNTY TAXES RECEIVER'S STUB Ashford Town of: Pay By: 01/31/2014 0.00 639.10 School: West Valley Central Property Address: Beech Tree Rd

639.10 Bank Code 02/28/2014 6.39 639.10 645.49 03/31/2014 12.78 639.10 651.88

TOTAL TAXES DUE \$639.10

042200 11.004-2-20.1

** Prior Taxes Due **

Bill No.

Williams Sara 5152 Bigelow Rd West Valley, NY 14171



* For Fiscal Year 01/01/2014 to 12/31/2014

* Warrant Date 12/11/2013

Bill No. Sequence No.

3.82

001354 1171

Page No.

1 of 1

MAKE CHECKS PAYABLE TO:

Patricia R Dashnaw, Tax Coll PO Box 306

West Valley, NY 14171

716-942-6016 ext 8

TO PAY IN PERSON

Ashford Community Center 9377 Route 240 West Valley Jan Tu/Th 8-5 W 5-7 Sat 9-11

Feb Tu 8-2 Th 12-5 Mar Tu 8-2 Th 12-5

Wilson Charles J Wilson Madge L 4034 Victoria Ave 10761 Miller Rd PO Box 237 Springville, NY 14141 SWIS S/B/L ADDRESS & LEGAL DESCRIPTION & CK DIGIT

10.003-2-17 042200 Address: 10761 Miller Rd

Town of: Ashford Griffith Institute School:

NYS Tax & Finance School District Code:

260 - Seasonal res Roll Sect. 1

Parcel Acreage: Account No.

Bank Code

CNTY 19,991,024 **Estimated State Aid:**

22,000

62.00

35,484

TOWN 144,476

PROPERTY TAXPAYER'S BILL OF RIGHTS The Total Assessed Value of this property is:

The Uniform Percentage of Value used to establish assessments in your municipality was: The assessor estimates the Full Market Value of this property as of July 1, 2012 was:

If you feel your assessment is too high, you have the right to seek a reduction in the future. For further information, please talk to your assessor or go to www.cattco.org/real_property. Please note that the period for filing complaints on the above assessment has passed.

Value Tax Purpose Exemption

Exemption	<u>Value</u> <u>Tax Purpose</u>	Full Value Estimate	<u>Exemption</u>	Value	Tax Purpose	Full Value Estimate

PROPERTY TAXES		% Change From	Taxable Assessed Value or Units	Rates per \$1000	
Taxing Purpose	Total Tax Levy	Prior Year		<u>or per Unit</u>	Tax Amount
County Tax - 2014	1,022,579	5.0	22,000.00	13.406789	294.95
Medicaid	600,078	-2.0	22,000.00	7.867488	173.08
Town Tax - 2014	414,872	36.5	22,000.00	5.419489	119.23
West Valley Fire TOTAL	L 167,093	0.0	22,000.00	2.094571	46.08
If 65 or over, and this is your p	orimary residence, you may be				
eligible for a Sr. Citizen exemp	otion. You must apply by 3/1.				
For more information, call you	r assessor at 716/942-6016				
Town Clerk/Tax Collector Off	ice has been moved to the				

Property description(s): 39 06 07

Front of the building. Please use front door.

PENALTY SCHEDULE	Penalty/Interest	<u>Amount</u>	Total Due	TOTAL TAYES DIE
Due By: 01/31/2014	0.00	633.34	633.34	TOTAL TAXES DUE
02/28/2014	6.33	633.34	639.67	
03/31/2014	12.67	633.34	646.01	

\$633.34

Apply For Third Party Notification By: 11/30/2014

CHECK BOX [] AND RETURN ENTIRE BILL FOR RECEIPT

		2014 TOWN &	COUNTY TA	XES		Bill No.	001354
Town of:	Ashford	RECEIVER'	S STUB			042200	10.003-2-17
School:	Griffith Institute	Pay By: 01/31/2014	0.00	633.34	633.34	Bank Code	!
Property Address:	10761 Miller Rd	02/28/2014	6.33	633.34	639.67	TOTAL T	TAXES DUE
1	10,01 1/11101 110	03/31/2014	12.67	633.34	646.01	101112	\$633.34

Wilson Charles J Wilson Madge L 4034 Victoria Ave 10761 Miller Rd PO Box 237 Springville, NY 14141



* For Fiscal Year 01/01/2014 to 12/31/2014

* Warrant Date 12/11/2013

Bill No. Sequence No.

15.60

001355

Page No.

1172 1 of 1

MAKE CHECKS PAYABLE TO:

Patricia R Dashnaw, Tax Coll

PO Box 306

West Valley, NY 14171 716-942-6016 ext 8

TO PAY IN PERSON

Ashford Community Center 9377 Route 240 West Valley Jan Tu/Th 8-5 W 5-7 Sat 9-11 Feb Tu 8-2 Th 12-5

Mar Tu 8-2 Th 12-5

Wilson Donald E 5092 Gooseneck Rd Delevan, NY 14042

SWIS S/B/L ADDRESS & LEGAL DESCRIPTION & CK DIGIT

20.002-2-2.2 042200

Address: 5092 Gooseneck Rd

Town of: Ashford

West Valley Central School:

NYS Tax & Finance School District Code:

110,000

177,419

62.00

240 - Rural res Roll Sect. 1

Parcel Acreage:

Account No. 0976

Bank Code

Estimated State Aid:

CNTY 19,991,024

TOWN 144,476

PROPERTY TAXPAYER'S BILL OF RIGHTS

The Total Assessed Value of this property is:

The Uniform Percentage of Value used to establish assessments in your municipality was: The assessor estimates the Full Market Value of this property as of July 1, 2012 was:

If you feel your assessment is too high, you have the right to seek a reduction in the future. For further information, please talk to your assessor or go to www.cattco.org/real_property. Please note that the period for filing complaints

on the above assessment has passed.

Exemption	Value	Tax Purpose	Full Value Estimate	Exemption	Value	Tax Purpose	Full Value Estimate
Exchiption	v aruc	Tux Turpose	I dii value Estillate	Excliption	v aruc	Tax Turpose	Tull value Estillate

PROPERTY TAXES Taxing Purpose	Total Tax Levy	% Change From Prior Year	Taxable Assessed Value or Units	Rates per \$1000 or per Unit	Tax Amount
County Tax - 2014	1,022,579	5.0	110,000.00	13.406789	1,474.75
Medicaid	600,078	-2.0	110,000.00	7.867488	865.42
Town Tax - 2014	414,872	36.5	110,000.00	5.419489	596.14
West Valley Fire TOTAL	167,093	0.0	110,000.00	2.094571	230.40
If 65 or over, and this is your pri	mary residence, you may be				
eligible for a Sr. Citizen exempti	on. You must apply by 3/1.				
For more information, call your					
Town Clerk/Tax Collector Office	e has been moved to the				
Front of the building. Please use	front door.				

Property description(s): 36 06 06

PENALTY SCHEDULE	renaity/interest	Amount	1 otai Due
Due By: 01/31/2014	0.00	3,166.71	3,166.71
02/28/2014	31.67	3,166.71	3,198.38
03/31/2014	63.33	3,166.71	3,230.04

TOTAL TAXES DUE

\$3,166.71

\$3,166.71

Apply For Third Party Notification By: 11/30/2014

CHECK BOX [] AND RETURN ENTIRE BILL FOR RECEIPT

Bill No. 001355 2014 TOWN & COUNTY TAXES 042200 20.002-2-2.2 RECEIVER'S STUB Ashford Town of: Pay By: 01/31/2014 **Bank Code** 0.00 3.166.71 3.166.71 School: West Valley Central 02/28/2014 31.67 3,166.71 3,198.38 Property Address: 5092 Gooseneck Rd TOTAL TAXES DUE 03/31/2014 3,166.71 3,230.04 63.33

Wilson Donald E 5092 Gooseneck Rd Delevan, NY 14042



* For Fiscal Year 01/01/2014 to 12/31/2014

Bill No. Sequence No.

001356

Page No.

1173 1 of 1

MAKE CHECKS PAYABLE TO:

* Warrant Date 12/11/2013

Patricia R Dashnaw, Tax Coll PO Box 306

West Valley, NY 14171

716-942-6016 ext 8

TO PAY IN PERSON

Ashford Community Center 9377 Route 240 West Valley Jan Tu/Th 8-5 W 5-7 Sat 9-11

Feb Tu 8-2 Th 12-5 Mar Tu 8-2 Th 12-5

Wilson Nancy 5894 Cole Rd

West Valley, NY 14171

SWIS S/B/L ADDRESS & LEGAL DESCRIPTION & CK DIGIT

11.003-1-11 042200 Address: 5894 Cole Rd Town of: Ashford

Griffith Institute School:

NYS Tax & Finance School District Code:

210 - 1 Family Res Roll Sect. 1

Parcel Acreage: 1.22

Account No.

Bank Code

CNTY 19,991,024 **Estimated State Aid:**

51.000

62.00

82,258

TOWN 144,476

PROPERTY TAXPAYER'S BILL OF RIGHTS

The Total Assessed Value of this property is:

The Uniform Percentage of Value used to establish assessments in your municipality was:

The assessor estimates the Full Market Value of this property as of July 1, 2012 was:

If you feel your assessment is too high, you have the right to seek a reduction in the future. For further information, please talk to your assessor or go to www.cattco.org/real_property. Please note that the period for filing complaints on the above assessment has passed.

Exemption	<u>Value</u> <u>Tax Purpose</u>	Full Value Estimate	<u>Exemption</u>	<u>Value</u> <u>Tax Purpose</u>	Full Value Estimate
Aged C/t/s	25,500 COUNTY	41,129	Aged C/t/s	25,500 TOWN	41,129

PROPERTY TAXES Taxing Purpose		Total Tax Levy	% Change From <u>Prior Year</u>	Taxable Assessed Value or Units	Rates per \$1000 or per Unit	Tax Amount
County Tax - 2014		1,022,579	5.0	25,500.00	13.406789	341.87
Medicaid		600,078	-2.0	25,500.00	7.867488	200.62
Town Tax - 2014		414,872	36.5	25,500.00	5.419489	138.20
West Valley Fire	TOTAL	167,093	0.0	51,000.00	2.094571	106.82
If 65 or over, and this	is your primary	y residence, you may be				
eligible for a Sr. Citizen exemption. You must apply by 3/1.						
For more information,	call your asses	ssor at 716/942-6016				
Town Clerk/Tax Colle	ctor Office has	s been moved to the				

Property description(s): 59 06 06

Front of the building. Please use front door.

renaity/interest	Amount	1 otal Due
0.00	787.51	787.51
7.88	787.51	795.39
15.75	787.51	803.26
	0.00 7.88	0.00 787.51 7.88 787.51

TOTAL TAXES DUE

\$787.51

Apply For Third Party Notification By: 11/30/2014

CHECK BOX [] AND RETURN ENTIRE BILL FOR RECEIPT

Bill No. 001356 2014 TOWN & COUNTY TAXES 042200 11.003-1-11 RECEIVER'S STUB Ashford Town of: 787.51 Bank Code Pay By: 01/31/2014 0.00 787.51 School: Griffith Institute 02/28/2014 7.88 787.51 795.39 Property Address: 5894 Cole Rd TOTAL TAXES DUE 03/31/2014 787.51 803.26 15.75 \$787.51

Wilson Nancy 5894 Cole Rd West Valley, NY 14171



* For Fiscal Year 01/01/2014 to 12/31/2014

* Warrant Date 12/11/2013

Bill No. Sequence No.

19.70

001357

Page No.

1174 1 of 1

MAKE CHECKS PAYABLE TO:

Patricia R Dashnaw, Tax Coll PO Box 306

West Valley, NY 14171

716-942-6016 ext 8

TO PAY IN PERSON

Ashford Community Center 9377 Route 240 West Valley Jan Tu/Th 8-5 W 5-7 Sat 9-11 Feb Tu 8-2 Th 12-5

Mar Tu 8-2 Th 12-5

Wingard James H Wingard Barbara A 11423 Bolton Rd Springville, NY 14141

SWIS S/B/L ADDRESS & LEGAL DESCRIPTION & CK DIGIT

11.002-2-3.2 042200 Address: 11423 Bolton Rd

Town of: Ashford School:

Griffith Institute NYS Tax & Finance School District Code:

240 - Rural res Roll Sect. 1

90,500

62.00

145.968

Parcel Acreage:

Account No. 0906

Bank Code

Estimated State Aid:

CNTY 19,991,024

TOWN 144,476

PROPERTY TAXPAYER'S BILL OF RIGHTS

The Total Assessed Value of this property is:

The Uniform Percentage of Value used to establish assessments in your municipality was: The assessor estimates the Full Market Value of this property as of July 1, 2012 was:

If you feel your assessment is too high, you have the right to seek a reduction in the future. For further information, please talk to your assessor or go to www.cattco.org/real_property. Please note that the period for filing complaints

on the above assessment has passed.

Value Tax Purpose Full Value Estimate Value Exemption Exemption Tax Purpose Full Value Estimate

PROPERTY TAXES Taxing Purpose		Total Tax Levy	% Change From <u>Prior Year</u>	Taxable Assessed Value or Units	Rates per \$1000 or per Unit	Tax Amount
County Tax - 2014		1,022,579	5.0	90,500.00	13.406789	1,213.31
Medicaid		600,078	-2.0	90,500.00	7.867488	712.01
Town Tax - 2014		414,872	36.5	90,500.00	5.419489	490.46
West Valley Fire	ΓΟΤΑL	167,093	0.0	90,500.00	2.094571	189.56
If 65 or over, and this is	your primar	y residence, you may be				
eligible for a Sr. Citizen	exemption.	You must apply by 3/1.				

For more information, call your assessor at 716/942-6016 Town Clerk/Tax Collector Office has been moved to the Front of the building. Please use front door.

Property description(s): 40 06 06

PENALTY SCHEDULE	Penalty/Interest	Amount	Total Due	TOTAL TAYED DIE	d
Due By: 01/31/2014	0.00	2,605.34	2,605.34	TOTAL TAXES DUE	4
02/28/2014	26.05	2,605.34	2,631.39		
03/31/2014	52.11	2,605.34	2,657.45		

\$2,605.34

Apply For Third Party Notification By: 11/30/2014

CHECK BOX [] AND RETURN ENTIRE BILL FOR RECEIPT

Bill No. 001357 2014 TOWN & COUNTY TAXES 042200 11.002-2-3.2 RECEIVER'S STUB Ashford Town of: Pay By: 01/31/2014 **Bank Code** 0.00 2,605.34 2,605.34 School: Griffith Institute 02/28/2014 26.05 2,605.34 2,631.39 Property Address: 11423 Bolton Rd TOTAL TAXES DUE 03/31/2014 2,605.34 2,657.45 52.11 \$2,605.34

Wingard James H Wingard Barbara A 11423 Bolton Rd Springville, NY 14141



* For Fiscal Year 01/01/2014 to 12/31/2014

* Warrant Date 12/11/2013

Bill No. Sequence No.

001359 1175

Page No.

1 of 1

MAKE CHECKS PAYABLE TO:

Patricia R Dashnaw, Tax Coll PO Box 306

West Valley, NY 14171

716-942-6016 ext 8

TO PAY IN PERSON

Ashford Community Center 9377 Route 240 West Valley Jan Tu/Th 8-5 W 5-7 Sat 9-11 Feb Tu 8-2 Th 12-5

Mar Tu 8-2 Th 12-5

Wittman Martha 9591 Stady Rd West Valley, NY 14171

SWIS S/B/L ADDRESS & LEGAL DESCRIPTION & CK DIGIT

20.003-1-16.2 042200 Address: 9591 Stady Rd Town of: Ashford

School: West Valley Central

NYS Tax & Finance School District Code:

34,900

62.00

56,290

240 - Rural res Roll Sect. 1

13.55

Parcel Acreage:

Account No. 1139

Bank Code

Estimated State Aid:

CNTY 19,991,024

TOWN 144,476

PROPERTY TAXPAYER'S BILL OF RIGHTS

The Total Assessed Value of this property is:

Town Clerk/Tax Collector Office has been moved to the

Front of the building. Please use front door.

The Uniform Percentage of Value used to establish assessments in your municipality was: The assessor estimates the Full Market Value of this property as of July 1, 2012 was:

If you feel your assessment is too high, you have the right to seek a reduction in the future. For further information, please talk to your assessor or go to www.cattco.org/real_property. Please note that the period for filing complaints on the above assessment has passed.

Value Tax Purpose Full Value Estimate Value Exemption Exemption Tax Purpose Full Value Estimate

PROPERTY TAXES Taxing Purpose	Total Tax Levy	% Change From <u>Prior Year</u>	Taxable Assessed Value or Units	Rates per \$1000 or per Unit	Tax Amount
County Tax - 2014	1,022,579	5.0	34,900.00	13.406789	467.90
Medicaid	600,078	-2.0	34,900.00	7.867488	274.58
Town Tax - 2014	414,872	36.5	34,900.00	5.419489	189.14
West Valley Fire TOTAL	167,093	0.0	34,900.00	2.094571	73.10
If 65 or over, and this is your pr	rimary residence, you may be				
eligible for a Sr. Citizen exemp	tion. You must apply by 3/1.				
For more information, call your	assessor at 716/942-6016				

Property description(s): 31 05 06

Penaity/Interest	<u>Amount</u>	<u> 1 otai Due</u>
0.00	1,004.72	1,004.72
10.05	1,004.72	1,014.77
20.09	1,004.72	1,024.81
	0.00 10.05	0.00 1,004.72 10.05 1,004.72

TOTAL TAXES DUE

\$1,004.72

Apply For Third Party Notification By: 11/30/2014

CHECK BOX [] AND RETURN ENTIRE BILL FOR RECEIPT

Bill No. 001359 2014 TOWN & COUNTY TAXES 042200 20.003-1-16.2 RECEIVER'S STUB Ashford Town of: Pay By: 01/31/2014 **Bank Code** 0.00 1.004.72 1.004.72 School: West Valley Central 02/28/2014 10.05 1,004.72 1,014.77 Property Address: 9591 Stady Rd TOTAL TAXES DUE 03/31/2014 20.09 1,004.72 1,024.81 \$1,004.72

Wittman Martha 9591 Stady Rd West Valley, NY 14171



* For Fiscal Year 01/01/2014 to 12/31/2014

* Warrant Date 12/11/2013

Bill No. Sequence No.

001360 1176

Page No. 1 of 1

MAKE CHECKS PAYABLE TO:

Patricia R Dashnaw, Tax Coll PO Box 306

West Valley, NY 14171

716-942-6016 ext 8

TO PAY IN PERSON

Ashford Community Center 9377 Route 240 West Valley Jan Tu/Th 8-5 W 5-7 Sat 9-11 Feb Tu 8-2 Th 12-5

Mar Tu 8-2 Th 12-5

Wittmann Karl F Wittmann F. Craig 4046 N Freeman Rd Orchard Park, NY 14127

SWIS S/B/L ADDRESS & LEGAL DESCRIPTION & CK DIGIT

20.004-1-49 042200

Address: 5383 Hillview Dr

Town of: Ashford

West Valley Central School:

NYS Tax & Finance School District Code:

55.300

62.00

89,194

210 - 1 Family Res Roll Sect. 1 **Parcel Dimensions:** 136.00 X 262.00

Account No.

Estimated State Aid:

Bank Code

CNTY 19,991,024

TOWN 144,476

PROPERTY TAXPAYER'S BILL OF RIGHTS

The Total Assessed Value of this property is:

The Uniform Percentage of Value used to establish assessments in your municipality was:

The assessor estimates the Full Market Value of this property as of July 1, 2012 was:

If you feel your assessment is too high, you have the right to seek a reduction in the future. For further information, please talk to your assessor or go to www.cattco.org/real_property. Please note that the period for filing complaints on the above assessment has passed.

Value Tax Purpose Full Value Estimate Value Exemption Exemption Tax Purpose Full Value Estimate

PROPERTY TAXE	<u>S</u>		% Change From	Taxable Assessed Value or Units	Rates per \$1000	
Taxing Purpose		Total Tax Levy	Prior Year		or per Unit	Tax Amount
County Tax - 2014		1,022,579	5.0	55,300.00	13.406789	741.40
Medicaid		600,078	-2.0	55,300.00	7.867488	435.07
Town Tax - 2014		414,872	36.5	55,300.00	5.419489	299.70
West Valley Fire	TOTAL	167,093	0.0	55,300.00	2.094571	115.83
West Valley Light	TOTAL	9,239	0.0	55,300.00	.743235	41.10
If 65 or over, and this	s is your prima	ry residence, you may be				

eligible for a Sr. Citizen exemption. You must apply by 3/1. For more information, call your assessor at 716/942-6016 Town Clerk/Tax Collector Office has been moved to the Front of the building. Please use front door.

Property description(s): 15 05 06

Penaity/Interest	<u>Amount</u>	<u> 1 otai Due</u>
0.00	1,633.10	1,633.10
16.33	1,633.10	1,649.43
32.66	1,633.10	1,665.76
	0.00 16.33	0.00 1,633.10 16.33 1,633.10

TOTAL TAXES DUE

\$1,633.10

001360

20.004-1-49

Bill No.

042200

Bank Code

Apply For Third Party Notification By: 11/30/2014

West Valley Central

5383 Hillview Dr

CHECK BOX [] AND RETURN ENTIRE BILL FOR RECEIPT

2014 TOWN & COUNTY TAXES RECEIVER'S STUB Ashford

Pay By: 01/31/2014 0.00 1.633.10 1,633,10 02/28/2014 16.33 1,633.10 03/31/2014

1,649.43 TOTAL TAXES DUE 1,633.10 1,665.76 32.66 \$1,633.10

Wittmann Karl F Wittmann F. Craig 4046 N Freeman Rd Orchard Park, NY 14127

Town of:

School:



* For Fiscal Year 01/01/2014 to 12/31/2014

* Warrant Date 12/11/2013

Bill No. Sequence No.

001361

Page No.

1177 1 of 1

MAKE CHECKS PAYABLE TO:

Patricia R Dashnaw, Tax Coll PO Box 306

West Valley, NY 14171

716-942-6016 ext 8

TO PAY IN PERSON

Ashford Community Center 9377 Route 240 West Valley Jan Tu/Th 8-5 W 5-7 Sat 9-11 Feb Tu 8-2 Th 12-5

Mar Tu 8-2 Th 12-5

Wittmann Karl F Wittmann F. Craig 4046 N Freeman Rd Orchard Park, NY 14127

SWIS S/B/L ADDRESS & LEGAL DESCRIPTION & CK DIGIT

20.004-1-50 042200 Address: Hillview Dr Town of: Ashford

West Valley Central School:

NYS Tax & Finance School District Code:

3,600

62.00

5,806

314 - Rural vac<10 Roll Sect. 1 **Parcel Dimensions:** 107.00 X 180.00

Account No.

Bank Code

Estimated State Aid:

CNTY 19,991,024

TOWN 144,476

PROPERTY TAXPAYER'S BILL OF RIGHTS

The Total Assessed Value of this property is:

The Uniform Percentage of Value used to establish assessments in your municipality was: The assessor estimates the Full Market Value of this property as of July 1, 2012 was:

If you feel your assessment is too high, you have the right to seek a reduction in the future. For further information, please talk to your assessor or go to www.cattco.org/real_property. Please note that the period for filing complaints

on the above assessment has passed.

Value Tax Purpose Full Value Estimate Value Exemption Exemption Tax Purpose Full Value Estimate

PROPERTY TAXES Taxing Purpose	<u>S</u>	Total Tax Levy	% Change From <u>Prior Year</u>	Taxable Assessed Value or Units	Rates per \$1000 or per Unit	Tax Amount
County Tax - 2014		1,022,579	5.0	3,600.00	13.406789	48.26
Medicaid		600,078	-2.0	3,600.00	7.867488	28.32
Town Tax - 2014		414,872	36.5	3,600.00	5.419489	19.51
West Valley Fire	TOTAL	167,093	0.0	3,600.00	2.094571	7.54
West Valley Light	TOTAL	9,239	0.0	3,600.00	.743235	2.68
If 65 or over, and this	s is your prima	ry residence, you may be				

eligible for a Sr. Citizen exemption. You must apply by 3/1. For more information, call your assessor at 716/942-6016 Town Clerk/Tax Collector Office has been moved to the Front of the building. Please use front door.

Property description(s): 15 05 06

PENALTY SCHEDULE	Penalty/Interest	Amount	Total Due
Due By: 01/31/2014	0.00	106.31	106.31
02/28/2014	1.06	106.31	107.37
03/31/2014	2.13	106.31	108.44

TOTAL TAXES DUE

2.13

\$106.31

001361

\$106.31

20.004-1-50

Apply For Third Party Notification By: 11/30/2014

108.44

CHECK BOX [] AND RETURN ENTIRE BILL FOR RECEIPT

Bill No. 2014 TOWN & COUNTY TAXES 042200 RECEIVER'S STUB Ashford Town of: Pay By: 01/31/2014 **Bank Code** 0.00 106.31 106.31 School: West Valley Central 02/28/2014 1.06 106.31 107.37 Property Address: Hillview Dr TOTAL TAXES DUE

03/31/2014

Wittmann Karl F Wittmann F. Craig 4046 N Freeman Rd Orchard Park, NY 14127



106.31

* For Fiscal Year 01/01/2014 to 12/31/2014

* Warrant Date 12/11/2013

Bill No. Sequence No.

3.00

001362

Page No.

1178 1 of 1

MAKE CHECKS PAYABLE TO:

Patricia R Dashnaw, Tax Coll PO Box 306

West Valley, NY 14171

716-942-6016 ext 8

TO PAY IN PERSON

Ashford Community Center 9377 Route 240 West Valley Jan Tu/Th 8-5 W 5-7 Sat 9-11

Feb Tu 8-2 Th 12-5 Mar Tu 8-2 Th 12-5

Wloch John Wloch Virginia 5118 Felton Hill Rd PO Box 103

West Valley, NY 14171

SWIS S/B/L ADDRESS & LEGAL DESCRIPTION & CK DIGIT

20.004-1-33 042200

Address: 5118 Felton Hill Rd

Town of: Ashford

West Valley Central School:

NYS Tax & Finance School District Code:

21,700

62.00

35,000

270 - Mfg housing Roll Sect. 1

Parcel Acreage: Account No.

Bank Code

Estimated State Aid:

CNTY 19,991,024

TOWN 144,476

PROPERTY TAXPAYER'S BILL OF RIGHTS

The Total Assessed Value of this property is:

The Uniform Percentage of Value used to establish assessments in your municipality was: The assessor estimates the Full Market Value of this property as of July 1, 2012 was:

If you feel your assessment is too high, you have the right to seek a reduction in the future. For further information, please talk to your assessor or go to www.cattco.org/real_property. Please note that the period for filing complaints

on the above assessment has passed.

Value Tax Purpose Full Value Estimate Value Exemption Exemption Tax Purpose Full Value Estimate

PROPERTY TAXES			% Change From	Taxable Assessed Value or Units	Rates per \$1000	
Taxing Purpose		Total Tax Levy	Prior Year		or per Unit	Tax Amount
County Tax - 2014		1,022,579	5.0	21,700.00	13.406789	290.93
Medicaid		600,078	-2.0	21,700.00	7.867488	170.72
Town Tax - 2014		414,872	36.5	21,700.00	5.419489	117.60
West Valley Fire	TOTAL	167,093	0.0	21,700.00	2.094571	45.45
If 65 or over, and this is your primary residence, you may be						
eligible for a Sr. Citizer	n exemption	You must apply by 3/1.				

For more information, call your assessor at 716/942-6016 Town Clerk/Tax Collector Office has been moved to the Front of the building. Please use front door.

Property description(s): 07 05 06 SUB LOT 19 HIGH PINES DR

Penaity/Interest	Amount	<u> 1 otai Due</u>
0.00	624.70	624.70
6.25	624.70	630.95
12.49	624.70	637.19
	0.00 6.25	0.00 624.70 6.25 624.70

TOTAL TAXES DUE

\$624.70

Apply For Third Party Notification By: 11/30/2014

CHECK BOX [] AND RETURN ENTIRE BILL FOR RECEIPT

2014 TOWN & COUNTY TAXES RECEIVER'S STUB

> 624.70 Bank Code Pay By: 01/31/2014 0.00 624.70 02/28/2014 6.25 624.70 630.95 03/31/2014 624.70 637.19 12.49

TOTAL TAXES DUE

Bill No.

042200

\$624.70

001362

20.004-1-33

Wloch John Wloch Virginia 5118 Felton Hill Rd PO Box 103 West Valley, NY 14171

Town of:

School:

Property Address:

Ashford

West Valley Central

5118 Felton Hill Rd



* For Fiscal Year 01/01/2014 to 12/31/2014

* Warrant Date 12/11/2013

Bill No. Sequence No.

001363 1179

Page No.

1 of 1

MAKE CHECKS PAYABLE TO:

Patricia R Dashnaw, Tax Coll PO Box 306

West Valley, NY 14171

716-942-6016 ext 8

TO PAY IN PERSON

Ashford Community Center 9377 Route 240 West Valley Jan Tu/Th 8-5 W 5-7 Sat 9-11

Feb Tu 8-2 Th 12-5 Mar Tu 8-2 Th 12-5

Wojcik John Wojcik Mary Jane 440 Weimer St Buffalo, NY 14206 SWIS S/B/L ADDRESS & LEGAL DESCRIPTION & CK DIGIT

11.004-2-11 042200 Address: Bigelow Rd Town of: Ashford

School: West Valley Central

NYS Tax & Finance School District Code:

31,200

62.00

50.323

260 - Seasonal res Roll Sect. 1

22.00

Parcel Acreage: Account No. 0420

Bank Code

Estimated State Aid:

CNTY 19,991,024

TOWN 144,476

PROPERTY TAXPAYER'S BILL OF RIGHTS

The Total Assessed Value of this property is:

The Uniform Percentage of Value used to establish assessments in your municipality was: The assessor estimates the Full Market Value of this property as of July 1, 2012 was:

If you feel your assessment is too high, you have the right to seek a reduction in the future. For further information, please talk to your assessor or go to www.cattco.org/real_property. Please note that the period for filing complaints on the above assessment has passed.

Value Tax Purpose Full Value Estimate Value Exemption Exemption Tax Purpose Full Value Estimate

PROPERTY TAXES <u>Taxing Purpose</u>	Total Tax Levy	% Change From <u>Prior Year</u>	Taxable Assessed Value or Units	Rates per \$1000 or per Unit	Tax Amount
County Tax - 2014	1,022,579	5.0	31,200.00	13.406789	418.29
Medicaid	600,078	-2.0	31,200.00	7.867488	245.47
Town Tax - 2014	414,872	36.5	31,200.00	5.419489	169.09
West Valley Fire TOTAL	167,093	0.0	31,200.00	2.094571	65.35
If 65 or over, and this is your primar	ry residence, you may be				
aliaible for a Cr. Citizen arountion	Vou must apply by 2/1				

eligible for a Sr. Citizen exemption. You must apply by 3/1. For more information, call your assessor at 716/942-6016 Town Clerk/Tax Collector Office has been moved to the Front of the building. Please use front door.

Property description(s): 37 06 06

PENALTY SCHEDULE	Penalty/Interest	Amount	Total Due
Due By: 01/31/2014	0.00	898.20	898.20
02/28/2014	8.98	898.20	907.18
03/31/2014	17.96	898.20	916.16

TOTAL TAXES DUE

\$898.20

001363

Apply For Third Party Notification By: 11/30/2014

Ashford

Bigelow Rd

West Valley Central

CHECK BOX [] AND RETURN ENTIRE BILL FOR RECEIPT

2014 TOWN & COUNTY TAXES RECEIVER'S STUB

> Pay By: 01/31/2014 0.00 898.20 898.20 02/28/2014 8.98 898.20 03/31/2014 17.96 898.20

Bank Code 907.18 TOTAL TAXES DUE 916.16

Bill No.

\$898.20

042200 11.004-2-11

Wojcik John Wojcik Mary Jane 440 Weimer St Buffalo, NY 14206

Town of:

School:



* For Fiscal Year 01/01/2014 to 12/31/2014

* Warrant Date 12/11/2013

Bill No. Sequence No.

001364

Page No.

1180 1 of 1

MAKE CHECKS PAYABLE TO:

Patricia R Dashnaw, Tax Coll PO Box 306

West Valley, NY 14171

716-942-6016 ext 8

TO PAY IN PERSON

Ashford Community Center 9377 Route 240 West Valley Jan Tu/Th 8-5 W 5-7 Sat 9-11 Feb Tu 8-2 Th 12-5

Mar Tu 8-2 Th 12-5

Wolniewicz Claudia Wolniewicz Joseph; David 521 Franklin St Springville, NY 14141

SWIS S/B/L ADDRESS & LEGAL DESCRIPTION & CK DIGIT

11.001-1-1 042200 Address: 6138 Bond Rd Town of: Ashford Griffith Institute School:

NYS Tax & Finance School District Code:

240 - Rural res Roll Sect. 1

104.44

Parcel Acreage: Account No. 0831

Bank Code

CNTY 19,991,024 **Estimated State Aid:**

99,000

TOWN 144,476

PROPERTY TAXPAYER'S BILL OF RIGHTS The Total Assessed Value of this property is:

For more information, call your assessor at 716/942-6016 Town Clerk/Tax Collector Office has been moved to the

Front of the building. Please use front door.

The Uniform Percentage of Value used to establish assessments in your municipality was: 62.00 The assessor estimates the Full Market Value of this property as of July 1, 2012 was: 159,677

If you feel your assessment is too high, you have the right to seek a reduction in the future. For further information, please talk to your assessor or go to www.cattco.org/real_property. Please note that the period for filing complaints on the above assessment has passed.

Value Tax Purpose Full Value Estimate Value Exemption Exemption Tax Purpose Full Value Estimate

PROPERTY TAXES <u>Taxing Purpose</u>	Total Tax Levy	% Change From <u>Prior Year</u>	Taxable Assessed Value or Units	Rates per \$1000 or per Unit	Tax Amount	
County Tax - 2014	1,022,579	5.0	99,000.00	13.406789	1,327.27	
Medicaid	600,078	-2.0	99,000.00	7.867488	778.88	
Town Tax - 2014	414,872	36.5	99,000.00	5.419489	536.53	
West Valley Fire TOTAL	167,093	0.0	99,000.00	2.094571	207.36	
If 65 or over, and this is your primary residence, you may be						
eligible for a Sr. Citizen exemption. You must apply by 3/1.						

Property description(s): 65 06 06

PENALTY SCHEDULE	Penalty/Interest	<u>Amount</u>	Total Due	TOTAL TAYES DIE
Due By: 01/31/2014	0.00	2,850.04	2,850.04	TOTAL TAXES DUE
02/28/2014	28.50	2,850.04	2,878.54	
03/31/2014	57.00	2.850.04	2.907.04	

\$2,850.04

Apply For Third Party Notification By: 11/30/2014

CHECK BOX [] AND RETURN ENTIRE BILL FOR RECEIPT

Bill No. 001364 2014 TOWN & COUNTY TAXES 042200 RECEIVER'S STUB 11.001-1-1 Ashford Town of: Pay By: 01/31/2014 **Bank Code** 0.00 2,850.04 2.850.04 School: Griffith Institute 02/28/2014 28.50 2,850.04 2,878.54 Property Address: TOTAL TAXES DUE 6138 Bond Rd 03/31/2014 57.00 2,850.04 2,907.04 \$2,850.04

Wolniewicz Claudia Wolniewicz Joseph; David 521 Franklin St Springville, NY 14141



* For Fiscal Year 01/01/2014 to 12/31/2014

* Warrant Date 12/11/2013

Bill No. Sequence No.

001365

Page No.

1181 1 of 1

MAKE CHECKS PAYABLE TO:

Patricia R Dashnaw, Tax Coll PO Box 306

West Valley, NY 14171

716-942-6016 ext 8

TO PAY IN PERSON

Ashford Community Center 9377 Route 240 West Valley Jan Tu/Th 8-5 W 5-7 Sat 9-11

Feb Tu 8-2 Th 12-5 Mar Tu 8-2 Th 12-5

Wolniewicz Raymond Wolniewicz Elizabeth 31 South Shore Dr Alden, NY 14004

SWIS S/B/L ADDRESS & LEGAL DESCRIPTION & CK DIGIT

042200 11.001-1-2 Address: Bond Rd Town of: Ashford

Griffith Institute School:

NYS Tax & Finance School District Code:

4,500

62.00

314 - Rural vac<10 Roll Sect. 1 **Parcel Dimensions:** 185.00 X 180.00

Account No.

Bank Code

Estimated State Aid:

CNTY 19,991,024

TOWN 144,476

PROPERTY TAXPAYER'S BILL OF RIGHTS

The Total Assessed Value of this property is:

Town Clerk/Tax Collector Office has been moved to the

Front of the building. Please use front door.

The Uniform Percentage of Value used to establish assessments in your municipality was:

The assessor estimates the Full Market Value of this property as of July 1, 2012 was: 7.258 If you feel your assessment is too high, you have the right to seek a reduction in the future. For further information,

please talk to your assessor or go to www.cattco.org/real_property. Please note that the period for filing complaints on the above assessment has passed.

Value Tax Purpose Full Value Estimate Value Tax Purpose Full Value Estimate Exemption Exemption

PROPERTY TAXES Taxing Purpose	Total Tax Levy	% Change From Prior Year	Taxable Assessed Value or Units	Rates per \$1000 or per Unit	Tax Amount
County Tax - 2014	1,022,579	5.0	4,500.00	13.406789	60.33
Medicaid	600,078	-2.0	4,500.00	7.867488	35.40
Town Tax - 2014	414,872	36.5	4,500.00	5.419489	24.39
West Valley Fire TOTA	L 167,093	0.0	4,500.00	2.094571	9.43
If 65 or over, and this is your primary residence, you may be					
eligible for a Sr. Citizen exemption. You must apply by 3/1.					
For more information, call you	ır assessor at 716/942-6016				

Property description(s): 65 06 06

PENALTY SCHEDULE	Penalty/Interest	Amount	Total Due
Due By: 01/31/2014	0.00	129.55	129.55
02/28/2014	1.30	129.55	130.85
03/31/2014	2.59	129.55	132.14

TOTAL TAXES DUE

\$129.55

Apply For Third Party Notification By: 11/30/2014

CHECK BOX [] AND RETURN ENTIRE BILL FOR RECEIPT

		2014 TOWN & (COUNTY TA	XES		Bill No.	001365
Town of:	Ashford	RECEIVER'S	STUB			042200	11.001-1-2
School:	Griffith Institute	Pay By: 01/31/2014	0.00	129.55	129.55	Bank Code	
Property Address:	Bond Rd	02/28/2014	1.30	129.55	130.85	TOTAL T	AXES DUE
1 7		03/31/2014	2.59	129.55	132.14	1011111	\$120.55

Wolniewicz Raymond Wolniewicz Elizabeth 31 South Shore Dr Alden, NY 14004



* For Fiscal Year 01/01/2014 to 12/31/2014

* Warrant Date 12/11/2013

Bill No. Sequence No.

3.19

001366

Page No.

1182 1 of 1

MAKE CHECKS PAYABLE TO:

Patricia R Dashnaw, Tax Coll PO Box 306

716-942-6016 ext 8

West Valley, NY 14171

TO PAY IN PERSON Ashford Community Center

9377 Route 240 West Valley Jan Tu/Th 8-5 W 5-7 Sat 9-11

Feb Tu 8-2 Th 12-5 Mar Tu 8-2 Th 12-5

Woodward John F Jr 5114 Felton Hill Rd West Valley, NY 14171 SWIS S/B/L ADDRESS & LEGAL DESCRIPTION & CK DIGIT

20.004-1-24 042200

Address: 5114 Felton Hill Rd

Town of: Ashford

West Valley Central School:

NYS Tax & Finance School District Code:

78,200

62.00

210 - 1 Family Res Roll Sect. 1

Parcel Acreage:

Account No.

Estimated State Aid:

Bank Code

CNTY 19,991,024

TOWN 144,476

PROPERTY TAXPAYER'S BILL OF RIGHTS

The Total Assessed Value of this property is:

The Uniform Percentage of Value used to establish assessments in your municipality was:

The assessor estimates the Full Market Value of this property as of July 1, 2012 was:

126,129 If you feel your assessment is too high, you have the right to seek a reduction in the future. For further information,

please talk to your assessor or go to www.cattco.org/real_property. Please note that the period for filing complaints on the above assessment has passed.

Exemption	<u>Value</u>	Tax Purpose	Full Value Estimate	<u>Exemption</u>	<u>Value</u>	Tax Purpose	Full Value Estimate

PROPERTY TAXES <u>Taxing Purpose</u>	Total Tax Levy	% Change From <u>Prior Year</u>	Taxable Assessed Value or Units	Rates per \$1000 or per Unit	Tax Amount
County Tax - 2014	1,022,579	5.0	78,200.00	13.406789	1,048.41
Medicaid	600,078	-2.0	78,200.00	7.867488	615.24
Town Tax - 2014	414,872	36.5	78,200.00	5.419489	423.80
West Valley Fire TOTAL	167,093	0.0	78,200.00	2.094571	163.80
If 65 or over, and this is your pri	mary residence, you may be				
eligible for a Sr. Citizen exempti	ion. You must apply by 3/1.				
For more information, call your	assessor at 716/942-6016				
Town Clerk/Tax Collector Office	e has been moved to the				

Property description(s): 07 05 06 SUB LOT 17 HIGH PINES DR

Front of the building. Please use front door.

renaity/interest	Amount	<u> 1 otai Due</u>
0.00	2,251.25	2,251.25
22.51	2,251.25	2,273.76
45.03	2,251.25	2,296.28
	0.00 22.51	0.00 2,251.25 22.51 2,251.25

TOTAL TAXES DUE

\$2,251.25

\$2,251.25

Apply For Third Party Notification By: 11/30/2014

CHECK BOX [] AND RETURN ENTIRE BILL FOR RECEIPT

Bill No. 001366 2014 TOWN & COUNTY TAXES 042200 RECEIVER'S STUB 20.004-1-24 Ashford Town of: Pay By: 01/31/2014 **Bank Code** 0.00 2.251.25 2.251.25 School: West Valley Central 02/28/2014 22.51 2,251.25 2,273.76 Property Address: 5114 Felton Hill Rd TOTAL TAXES DUE 03/31/2014 45.03 2,251.25 2,296.28

Woodward John F Jr 5114 Felton Hill Rd West Valley, NY 14171



* For Fiscal Year 01/01/2014 to 12/31/2014

* Warrant Date 12/11/2013

Bill No. Sequence No.

001367 1183 1 of 1

Page No.

MAKE CHECKS PAYABLE TO:

Patricia R Dashnaw, Tax Coll PO Box 306

716-942-6016 ext 8

West Valley, NY 14171

9377 Route 240 West Valley Jan Tu/Th 8-5 W 5-7 Sat 9-11

Feb Tu 8-2 Th 12-5 Mar Tu 8-2 Th 12-5

TO PAY IN PERSON Ashford Community Center

Woroniecki David 10244 Connoisarauley Rd West Valley, NY 14171

SWIS S/B/L ADDRESS & LEGAL DESCRIPTION & CK DIGIT

042200 19.001-2-25.3

Address: Connoisarauley Rd

Town of: Ashford

Griffith Institute School:

NYS Tax & Finance School District Code:

200

323

62.00

314 - Rural vac<10 Roll Sect. 1 **Parcel Dimensions:** 130.00 X 40.00

Account No.

Bank Code

Estimated State Aid:

CNTY 19,991,024

TOWN 144,476

PROPERTY TAXPAYER'S BILL OF RIGHTS

The Total Assessed Value of this property is:

The Uniform Percentage of Value used to establish assessments in your municipality was: The assessor estimates the Full Market Value of this property as of July 1, 2012 was:

If you feel your assessment is too high, you have the right to seek a reduction in the future. For further information, please talk to your assessor or go to www.cattco.org/real_property. Please note that the period for filing complaints

on the above assessment has passed.

Exemption	<u>Value</u>	Tax Purpose	Full Value Estimate	Exemption	Value	Tax Purpose	Full Value Estimate
------------------	--------------	-------------	---------------------	------------------	-------	-------------	---------------------

PROPERTY TAXES <u>Taxing Purpose</u>		Total Tax Levy	% Change From <u>Prior Year</u>	Taxable Assessed Value or Units	Rates per \$1000 or per Unit	Tax Amount
County Tax - 2014		1,022,579	5.0	200.00	13.406789	2.68
Medicaid		600,078	-2.0	200.00	7.867488	1.57
Town Tax - 2014		414,872	36.5	200.00	5.419489	1.08
West Valley Fire	TOTAL	167,093	0.0	200.00	2.094571	0.42
If 65 or over, and this	is your primary	residence, you may be				
eligible for a Sr. Citize	en exemption. Y	ou must apply by 3/1.				
For more information,	call your assess	or at 716/942-6016				
Town Clerk/Tax Colle	ctor Office has l	been moved to the				
Front of the building 1	Please use front	door.				

Property description(s): 01/02/11 06 07

HEDULE <u>Penaity/</u>	Interest Amoun			OTAL TANES DIE
/2014	0.00	5.75	5.75 I	OTAL TAXES DUE
/2014	0.06	5.75	5.81	
/2014	0.12	5.75	5.87	
	/ 2014 / 201 4	72014 0.00 0.06 0.06	0.00 5.75 0.06 5.75 0.06 5.75	1. 0.00 5.75 5.75 1. (2014 0.06 5.75 5.81

\$5.75

Apply For Third Party Notification By: 11/30/2014

CHECK BOX [] AND RETURN ENTIRE BILL FOR RECEIPT

		20		COUNTY TAX	ES		Bill No. 042200	001367 19.001-2-25.3
Town of:	Ashford		RECEIVER'S	5 51 UB			042200	19.001-2-25.5
School:	Griffith Institute	Pay By:	01/31/2014	0.00	5.75	5.75	Bank Cod	le
Property Address:	Connoisarauley Rd		02/28/2014	0.06	5.75	5.81	TOTAL	TAXES DUE
			03/31/2014	0.12	5.75	5.87		\$5.75

Woroniecki David 10244 Connoisarauley Rd West Valley, NY 14171



* For Fiscal Year 01/01/2014 to 12/31/2014

* Warrant Date 12/11/2013

Bill No. Sequence No.

001368 1184

Roll Sect. 1

Page No.

1 of 1

MAKE CHECKS PAYABLE TO:

Patricia R Dashnaw, Tax Coll PO Box 306

West Valley, NY 14171

716-942-6016 ext 8

TO PAY IN PERSON

Ashford Community Center 9377 Route 240 West Valley Jan Tu/Th 8-5 W 5-7 Sat 9-11

Feb Tu 8-2 Th 12-5 Mar Tu 8-2 Th 12-5

Woroniecki David E 10244 Connoisarauley Rd West Valley, NY 14171

SWIS S/B/L ADDRESS & LEGAL DESCRIPTION & CK DIGIT

19.001-2-27 042200

Address: 10244 Connoisarauley Rd

Town of: Ashford

Griffith Institute **School:**

NYS Tax & Finance School District Code:

31.500

62.00

50.806

260 - Seasonal res

Parcel Acreage: Account No.

Bank Code

Estimated State Aid:

CNTY 19,991,024 TOWN 144,476

1.35

PROPERTY TAXPAYER'S BILL OF RIGHTS

The Total Assessed Value of this property is:

The Uniform Percentage of Value used to establish assessments in your municipality was:

The assessor estimates the Full Market Value of this property as of July 1, 2012 was:

If you feel your assessment is too high, you have the right to seek a reduction in the future. For further information, please talk to your assessor or go to www.cattco.org/real_property. Please note that the period for filing complaints

on the above assessment has passed.

Value Tax Purpose Full Value Estimate Value Exemption Exemption Tax Purpose Full Value Estimate

PROPERTY TAXES		% Change From	Taxable Assessed Value or Units	Rates per \$1000	
Taxing Purpose	Total Tax Levy	Prior Year		or per Unit	Tax Amount
County Tax - 2014	1,022,579	5.0	31,500.00	13.406789	422.31
Medicaid	600,078	-2.0	31,500.00	7.867488	247.83
Town Tax - 2014	414,872	36.5	31,500.00	5.419489	170.71
West Valley Fire TOTAL	167,093	0.0	31,500.00	2.094571	65.98
If 65 or over, and this is your prima	ry residence, you may be				
1: 11.1 6 0 0:::	37 . 1 1 0/1				

eligible for a Sr. Citizen exemption. You must apply by 3/1. For more information, call your assessor at 716/942-6016 Town Clerk/Tax Collector Office has been moved to the Front of the building. Please use front door.

Property description(s): 11 06 07

PENALTY SCHEDULE	Penalty/Interest	Amount	Total Due	
Due By: 01/31/2014	0.00	906.83	906.83	
02/28/2014	9.07	906.83	915.90	
03/31/2014	18.14	906.83	924.97	

TOTAL TAXES DUE

\$906.83

001368

\$906.83

19.001-2-27

TOTAL TAXES DUE

Apply For Third Party Notification By: 11/30/2014

Bill No.

042200

Bank Code

CHECK BOX [] AND RETURN ENTIRE BILL FOR RECEIPT

2014 TOWN & COUNTY TAXES RECEIVER'S STUB

Pay By: 01/31/2014 0.00 906.83

906.83 02/28/2014 9.07 906.83 915.90 03/31/2014 18.14 906.83 924.97

Woroniecki David E 10244 Connoisarauley Rd West Valley, NY 14171

Town of:

School:

Property Address:

Ashford

Griffith Institute

10244 Connoisarauley Rd



* For Fiscal Year 01/01/2014 to 12/31/2014

* Warrant Date 12/11/2013

Bill No. Sequence No.

001371 1185

Page No. 1185

MAKE CHECKS PAYABLE TO:

Patricia R Dashnaw, Tax Coll PO Box 306

West Valley, NY 14171

716-942-6016 ext 8

TO PAY IN PERSON

Ashford Community Center 9377 Route 240 West Valley Jan Tu/Th 8-5 W 5-7 Sat 9-11

Feb Tu 8-2 Th 12-5 Mar Tu 8-2 Th 12-5

Wulff Brian J 9309 Nys Rte 240 West Valley, NY 14171 SWIS S/B/L ADDRESS & LEGAL DESCRIPTION & CK DIGIT

042200 29.011-1-13 Address: Nys Rte 240 **Ashford**

School: West Valley Central

NYS Tax & Finance School District Code:

600

968

62.00

314 - Rural vac<10 **Roll Sect.** 1 **Parcel Dimensions:** 33.00 X 184.74

Account No. 0392

Bank Code

Estimated State Aid:

CNTY 19,991,024

TOWN 144,476

PROPERTY TAXPAYER'S BILL OF RIGHTS

The Total Assessed Value of this property is:

For more information, call your assessor at 716/942-6016 Town Clerk/Tax Collector Office has been moved to the

The **Uniform Percentage of Value** used to establish assessments in your municipality was:

The assessor estimates the **Full Market Value** of this property **as of July 1, 2012 was:**

If you feel your assessment is too high, you have the right to seek a reduction in the future. For further information, please talk to your assessor or go to www.cattco.org/real_property. Please note that the period for filing complaints on the above assessment has passed.

Exemption Value Tax Purpose Full Value Estimate Exemption Value Tax Purpose Full Value Estimate

PROPERTY TAXES <u>Taxing Purpose</u>	Total Tax Levy	% Change From <u>Prior Year</u>	Taxable Assessed Value or Units	Rates per \$1000 or per Unit	Tax Amount
County Tax - 2014	1,022,579	5.0	600.00	13.406789	8.04
Medicaid	600,078	-2.0	600.00	7.867488	4.72
Town Tax - 2014	414,872	36.5	600.00	5.419489	3.25
West Valley Fire TOTA	L 167,093	0.0	600.00	2.094571	1.26
West Valley Light TOTA	L 9,239	0.0	600.00	.743235	0.45
If 65 or over, and this is your	orimary residence, you may be				
eligible for a Sr. Citizen exem	ntion. You must apply by 3/1.				

Property description(s): 22 05 06

Front of the building. Please use front door.

PENALTY SCHEDULE		Penalty/Interest	Amount	Total Due
Due By:	01/31/2014	0.00	17.72	17.72
	02/28/2014	0.18	17.72	17.90
	03/31/2014	0.35	17.72	18.07

TOTAL TAXES DUE

\$17.72

Apply For Third Party Notification By: 11/30/2014

Taxes paid by _____CA CH

CHECK BOX [] AND RETURN ENTIRE BILL FOR RECEIPT

Town of:	Ashford	2014 TOWN & COUNTY TAXES RECEIVER'S STUB			Bill No. 001371 042200 29.011-1-13	
School:	West Valley Central	Pay By: 01/31/2014	0.00	17.72	17.72	Bank Code
Property Address:	Nys Rte 240	02/28/2014 03/31/2014	0.18 0.35	17.72 17.72	17.90 18.07	TOTAL TAXES DUE

Wulff Brian J 9309 Nys Rte 240 West Valley, NY 14171



* For Fiscal Year 01/01/2014 to 12/31/2014

* Warrant Date 12/11/2013

Bill No. Sequence No.

001372 1186

Page No. 1 of 1

MAKE CHECKS PAYABLE TO:

Patricia R Dashnaw, Tax Coll PO Box 306

West Valley, NY 14171

716-942-6016 ext 8

TO PAY IN PERSON

Ashford Community Center 9377 Route 240 West Valley Jan Tu/Th 8-5 W 5-7 Sat 9-11

Feb Tu 8-2 Th 12-5 Mar Tu 8-2 Th 12-5

Wulff Brian J 9309 Nys Rte 240 West Valley, NY 14171

SWIS S/B/L ADDRESS & LEGAL DESCRIPTION & CK DIGIT

29.011-1-14 042200

Address: 9309 Nys Rte 240

Town of: Ashford

School: West Valley Central

NYS Tax & Finance School District Code:

53,800

62.00

86,774

482 - Det row bldg Roll Sect. 1 **Parcel Dimensions:** 53.00 X 87.00

Account No.

Bank Code

Estimated State Aid:

CNTY 19,991,024

TOWN 144,476

PROPERTY TAXPAYER'S BILL OF RIGHTS

The Total Assessed Value of this property is:

The Uniform Percentage of Value used to establish assessments in your municipality was:

The assessor estimates the Full Market Value of this property as of July 1, 2012 was:

If you feel your assessment is too high, you have the right to seek a reduction in the future. For further information, please talk to your assessor or go to www.cattco.org/real_property. Please note that the period for filing complaints on the above assessment has passed.

Value Tax Purpose Full Value Estimate Value Exemption Exemption Tax Purpose Full Value Estimate

PROPERTY TAXE	<u>s</u>		% Change From	Taxable Assessed Value or Units	Rates per \$1000	
Taxing Purpose		Total Tax Levy	Prior Year		<u>or per Unit</u>	Tax Amount
County Tax - 2014		1,022,579	5.0	53,800.00	13.406789	721.29
Medicaid		600,078	-2.0	53,800.00	7.867488	423.27
Town Tax - 2014		414,872	36.5	53,800.00	5.419489	291.57
West Valley Fire	TOTAL	167,093	0.0	53,800.00	2.094571	112.69
West Valley Light	TOTAL	9,239	0.0	53,800.00	.743235	39.99
If 65 or over, and this is your primary residence, you may be						

eligible for a Sr. Citizen exemption. You must apply by 3/1. For more information, call your assessor at 716/942-6016 Town Clerk/Tax Collector Office has been moved to the Front of the building. Please use front door.

Property description(s): 22	05 06		
PENALTY SCHEDULE	Penalty/Interest	Amount	Total Due
Due By: 01/31/2014	0.00	1,588.81	1,588.81
02/28/2014	15.89	1,588.81	1,604.70
03/31/2014	31.78	1,588.81	1,620.59

TOTAL TAXES DUE

\$1,588.81

001372

\$1,588.81

29.011-1-14

Apply For Third Party Notification By: 11/30/2014

CHECK BOX [] AND RETURN ENTIRE BILL FOR RECEIPT

2014 TOWN & COUNTY TAXES RECEIVER'S STUB

Pay By: 01/31/2014 0.00 1.588.81 1.588.81 02/28/2014 15.89 1,588.81 1,604.70 03/31/2014 31.78 1,588.81 1,620.59 **Bank Code** TOTAL TAXES DUE

Bill No.

042200

Wulff Brian J 9309 Nys Rte 240 West Valley, NY 14171

Town of:

School:

Property Address:

Ashford

West Valley Central

9309 Nys Rte 240



* For Fiscal Year 01/01/2014 to 12/31/2014

* Warrant Date 12/11/2013

Bill No. Sequence No.

Page No.

4.56

001374 1187

1187 1 of 1

MAKE CHECKS PAYABLE TO:

Patricia R Dashnaw, Tax Coll PO Box 306

West Valley, NY 14171

716-942-6016 ext 8

TO PAY IN PERSON

Ashford Community Center 9377 Route 240 West Valley Jan Tu/Th 8-5 W 5-7 Sat 9-11

Feb Tu 8-2 Th 12-5 Mar Tu 8-2 Th 12-5

Yasko Marc J Horner Sandra L 241 Highland Ave Fort Erie, Ontario, Canada

L2A2X8

SWIS S/B/L ADDRESS & LEGAL DESCRIPTION & CK DIGIT

042200 28.004-2-19.1 Address: 8917 Hebdon Rd

Town of: Ashford

School: West Valley Central

NYS Tax & Finance School District Code:

52,300

62.00

84.355

240 - Rural res Roll Sect. 1

Parcel Acreage:

Account No. 0427

Bank Code

Estimated State Aid:

CNTY 19,991,024

TOWN 144,476

PROPERTY TAXPAYER'S BILL OF RIGHTS
The Total Assessed Value of this property is:

The Uniform Percentage of Value used to establish assessments in your municipality was:

The assessor estimates the Full Market Value of this property as of July 1, 2012 was:

If you feel your assessment is too high, you have the right to seek a reduction in the future. For further information, please talk to your assessor or go to www.cattco.org/real_property. Please note that the period for filing complaints

on the above assessment has passed.

<u>Exemption</u> <u>Value Tax Purpose</u> <u>Full Value Estimate</u> <u>Exemption</u> <u>Value Tax Purpose</u> <u>Full Value Estimate</u>

PROPERTY TAXES Taxing Purpose	Total Tax Levy	% Change From <u>Prior Year</u>	Taxable Assessed Value or Units	Rates per \$1000 or per Unit	Tax Amount	
County Tax - 2014	1,022,579	5.0	52,300.00	13.406789	701.18	
Medicaid	600,078	-2.0	52,300.00	7.867488	411.47	
Town Tax - 2014	414,872	36.5	52,300.00	5.419489	283.44	
West Valley Fire TOTAL	167,093	0.0	52,300.00	2.094571	109.55	
If 65 or over, and this is your primary residence, you may be						

If 65 or over, and this is your primary residence, you may be eligible for a Sr. Citizen exemption. You must apply by 3/1. For more information, call your assessor at 716/942-6016 Town Clerk/Tax Collector Office has been moved to the Front of the building. Please use front door.

Property description(s): 44 05 06

PENALTY SCHEDULE	Penaity/Interest	<u>Amount</u>	Total Due
Due By: 01/31/2014	0.00	1,505.64	1,505.64
02/28/2014	15.06	1,505.64	1,520.70
03/31/2014	30.11	1,505.64	1,535.75

TOTAL TAXES DUE

\$1,505.64

Apply For Third Party Notification By: 11/30/2014

Taxes paid by _____CA CH

CHECK BOX [] AND RETURN ENTIRE BILL FOR RECEIPT

2014 TOWN & COUNTY TAXES RECEIVER'S STUB

Pay By: 01/31/2014 0.00 1,505.64 1,505.64 02/28/2014 15.06 1,505.64 1,520.70 03/31/2014 30.11 1.505.64 1.535.75

1,505.64 Bank Code **1,520.70** TOTAL T

Bill No.

TOTAL TAXES DUE

042200 28.004-2-19.1

\$1,505.64

001374

Yasko Marc J Horner Sandra L 241 Highland Ave Fort Erie, Ontario, Canada L2A2X8

Town of:

School:

Property Address:

Ashford

West Valley Central

8917 Hebdon Rd



* For Fiscal Year 01/01/2014 to 12/31/2014

* Warrant Date 12/11/2013

Bill No. Sequence No.

001375 1188

Page No. 1 of 1

MAKE CHECKS PAYABLE TO:

Patricia R Dashnaw, Tax Coll PO Box 306

West Valley, NY 14171 716-942-6016 ext 8

TO PAY IN PERSON

Ashford Community Center 9377 Route 240 West Valley Jan Tu/Th 8-5 W 5-7 Sat 9-11 Feb Tu 8-2 Th 12-5 Mar Tu 8-2 Th 12-5

Yerke Donald B Yerke Deborah H 3172 Winstead Rd Hamburg, NY 14075

SWIS S/B/L ADDRESS & LEGAL DESCRIPTION & CK DIGIT

11.002-2-15 042200 Address: 5153 Folts Rd Town of: Ashford

West Valley Central School:

NYS Tax & Finance School District Code:

270 - Mfg housing Roll Sect. 1 Parcel Acreage: 5.20

32,500

62.00

52,419

Account No.

Bank Code

Estimated State Aid:

CNTY 19,991,024

TOWN 144,476

PROPERTY TAXPAYER'S BILL OF RIGHTS

The Total Assessed Value of this property is:

The Uniform Percentage of Value used to establish assessments in your municipality was:

The assessor estimates the Full Market Value of this property as of July 1, 2012 was:

If you feel your assessment is too high, you have the right to seek a reduction in the future. For further information, please talk to your assessor or go to www.cattco.org/real_property. Please note that the period for filing complaints on the above assessment has passed.

Town Clerk/Tax Collector Office has been moved to the

Front of the building. Please use front door.

Value Tax Purpose Full Value Estimate Value Exemption Exemption Tax Purpose Full Value Estimate

PROPERTY TAXES Taxing Purpose	Total Tax Levy	% Change From Prior Year	Taxable Assessed Value or Units	Rates per \$1000 or per Unit	Tax Amount
	<u> </u>			<u></u>	
County Tax - 2014	1,022,579	5.0	32,500.00	13.406789	435.72
Medicaid	600,078	-2.0	32,500.00	7.867488	255.69
Town Tax - 2014	414,872	36.5	32,500.00	5.419489	176.13
West Valley Fire TOT	TAL 167,093	0.0	32,500.00	2.094571	68.07
If 65 or over, and this is your primary residence, you may be					
eligible for a Sr. Citizen exemption. You must apply by 3/1.					
For more information, call y	our assessor at 716/942-6016				

Property description(s): 39 06 06

PENALTY SCHEDULE		Penalty/Interest	Amount	Total Due
Due By:	01/31/2014	0.00	935.61	935.61
	02/28/2014	9.36	935.61	944.97
	03/31/2014	18.71	935.61	954.32

TOTAL TAXES DUE

\$935.61

Apply For Third Party Notification By: 11/30/2014

CHECK BOX [] AND RETURN ENTIRE BILL FOR RECEIPT

Bill No. 001375 2014 TOWN & COUNTY TAXES 042200 11.002-2-15 RECEIVER'S STUB Ashford Town of: Pay By: 01/31/2014 **Bank Code** 0.00 935.61 935.61 School: West Valley Central 02/28/2014 9.36 935.61 944.97 Property Address: 5153 Folts Rd TOTAL TAXES DUE 03/31/2014 18.71 935.61 954.32 \$935.61

Yerke Donald B Yerke Deborah H 3172 Winstead Rd Hamburg, NY 14075



* For Fiscal Year 01/01/2014 to 12/31/2014

* Warrant Date 12/11/2013

Bill No. Sequence No.

001376

Page No.

1189 1 of 1

MAKE CHECKS PAYABLE TO:

Patricia R Dashnaw, Tax Coll PO Box 306

West Valley, NY 14171

716-942-6016 ext 8

TO PAY IN PERSON

Ashford Community Center 9377 Route 240 West Valley Jan Tu/Th 8-5 W 5-7 Sat 9-11 Feb Tu 8-2 Th 12-5 Mar Tu 8-2 Th 12-5

Yohannes Raymond J Yohannes Deborah A 10421 Edies Rd Springville, NY 14141

SWIS S/B/L ADDRESS & LEGAL DESCRIPTION & CK DIGIT

10.004-1-47.3 042200 Address: 10421 Edies Rd Town of: Ashford

Griffith Institute School:

NYS Tax & Finance School District Code:

210 - 1 Family Res Roll Sect. 1 Parcel Acreage: 1.95

86,400

62.00

139,355

Account No.

Bank Code

Estimated State Aid:

CNTY 19,991,024

TOWN 144,476

PROPERTY TAXPAYER'S BILL OF RIGHTS

The Total Assessed Value of this property is:

The Uniform Percentage of Value used to establish assessments in your municipality was: The assessor estimates the Full Market Value of this property as of July 1, 2012 was:

If you feel your assessment is too high, you have the right to seek a reduction in the future. For further information, please talk to your assessor or go to www.cattco.org/real_property. Please note that the period for filing complaints

on the above assessment has passed.

Town Clerk/Tax Collector Office has been moved to the

Front of the building. Please use front door.

Value Tax Purpose Full Value Estimate Value Exemption Exemption Tax Purpose Full Value Estimate

PROPERTY TAXES	m m	% Change Fr		214100 per \$2000		
Taxing Purpose	Total Tax	Levy Prior Year		<u>or per Unit</u>	Tax Amount	
County Tax - 2014	1,02	22,579 5.0	86,400.00	13.406789	1,158.35	
Medicaid	60	00,078 -2.0	86,400.00	7.867488	679.75	
Town Tax - 2014	41	14,872 36.5	86,400.00	5.419489	468.24	
West Valley Fire TC	OTAL 16	57,093 0.0	86,400.00	2.094571	180.97	
If 65 or over, and this is your primary residence, you may be						
eligible for a Sr. Citizen exemption. You must apply by 3/1.						
For more information, call your assessor at 716/942-6016						

Property description(s): 77 06 06

renaity/interest	Amount	Total Due
0.00	2,487.31	2,487.31
24.87	2,487.31	2,512.18
49.75	2,487.31	2,537.06
	0.00 24.87	24.87 2,487.31

TOTAL TAXES DUE

\$2,487.31

Apply For Third Party Notification By: 11/30/2014

10421 Edies Rd

CHECK BOX [] AND RETURN ENTIRE BILL FOR RECEIPT

2014 TOWN & COUNTY TAXES RECEIVER'S STUB Ashford Town of: Pay By: 01/31/2014 School: Griffith Institute

0.00 2,487,31 2,487.31 02/28/2014 24.87 2,487.31 03/31/2014 49.75 2,487.31

Bank Code 2,512.18 TOTAL TAXES DUE 2,537.06

Bill No.

\$2,487.31

042200 10.004-1-47.3

001376

Yohannes Raymond J Yohannes Deborah A 10421 Edies Rd Springville, NY 14141



* For Fiscal Year 01/01/2014 to 12/31/2014

* Warrant Date 12/11/2013

Bill No. Sequence No.

001377

Page No.

1190 1 of 1

MAKE CHECKS PAYABLE TO:

Patricia R Dashnaw, Tax Coll PO Box 306

West Valley, NY 14171

716-942-6016 ext 8

TO PAY IN PERSON

Ashford Community Center 9377 Route 240 West Valley Jan Tu/Th 8-5 W 5-7 Sat 9-11 Feb Tu 8-2 Th 12-5

Mar Tu 8-2 Th 12-5

Yung Robert E Trustee Yung Robert E Liv Tr 5313 Folts Rd Springville, NY 14141

SWIS S/B/L ADDRESS & LEGAL DESCRIPTION & CK DIGIT

11.002-2-23 042200 Address: 5313 Folts Rd Town of: Ashford

West Valley Central School:

NYS Tax & Finance School District Code:

63,700

62.00

102,742

240 - Rural res Roll Sect. 1

Parcel Acreage: 0841

Account No.

Bank Code

CNTY 19,991,024 **Estimated State Aid:**

20.66

TOWN 144,476

PROPERTY TAXPAYER'S BILL OF RIGHTS

The Total Assessed Value of this property is:

The Uniform Percentage of Value used to establish assessments in your municipality was:

The assessor estimates the Full Market Value of this property as of July 1, 2012 was:

If you feel your assessment is too high, you have the right to seek a reduction in the future. For further information, please talk to your assessor or go to www.cattco.org/real_property. Please note that the period for filing complaints

on the above assessment has passed.

For more information, call your assessor at 716/942-6016 Town Clerk/Tax Collector Office has been moved to the

Value Tax Purpose Full Value Estimate Value Exemption Exemption Tax Purpose Full Value Estimate Vet C/t 3,200 COUNTY/TOWN 5,161

PROPERTY TAXE	<u>S</u>		% Change From	Taxable Assessed Value or Units	Rates per \$1000	
Taxing Purpose		Total Tax Levy	Prior Year	Tunus Tabbesseu Vuide 62 Cinus	or per Unit	Tax Amount
County Tax - 2014		1,022,579	5.0	60,500.00	13.406789	811.11
Medicaid		600,078	-2.0	60,500.00	7.867488	475.98
Town Tax - 2014		414,872	36.5	60,500.00	5.419489	327.88
West Valley Fire	TOTAL	167,093	0.0	63,700.00	2.094571	133.42
If 65 or over, and this is your primary residence, you may be						
eligible for a Sr. Citizen exemption. You must apply by 3/1.						

Property description(s): 46 06 06

Front of the building. Please use front door.

PENALTY SCHI	EDULE <u>Penaity/ini</u>	terest Amount	Total Due
Due By: 01/31/20	0.0	00 1,748.39	9 1,748.39
02/28/20)14 17.4	48 1,748.39	9 1,765.87
03/31/20	014 34.9	97 1,748.39	9 1,783.36

TOTAL TAXES DUE

34.97

\$1,748.39

001377

\$1,748.39

11.002-2-23

Apply For Third Party Notification By: 11/30/2014

1,783.36

CHECK BOX [] AND RETURN ENTIRE BILL FOR RECEIPT

Bill No. 2014 TOWN & COUNTY TAXES 042200 RECEIVER'S STUB Ashford Town of: Pay By: 01/31/2014 **Bank Code** 0.00 1,748.39 1.748.39 School: West Valley Central 02/28/2014 17.48 1,748.39 1,765.87 Property Address: 5313 Folts Rd TOTAL TAXES DUE

03/31/2014

Yung Robert E Trustee

Yung Robert E Liv Tr 5313 Folts Rd Springville, NY 14141



1,748.39

* For Fiscal Year 01/01/2014 to 12/31/2014

* Warrant Date 12/11/2013

Bill No. Sequence No.

001378 1191

Page No.

1 of 1

MAKE CHECKS PAYABLE TO:

Patricia R Dashnaw, Tax Coll PO Box 306

West Valley, NY 14171

716-942-6016 ext 8

TO PAY IN PERSON

Mar Tu 8-2 Th 12-5

Ashford Community Center 9377 Route 240 West Valley Jan Tu/Th 8-5 W 5-7 Sat 9-11 Feb Tu 8-2 Th 12-5

Zafa Towers - Nv 40 Woodland St Hartford, CT 06105

SWIS S/B/L ADDRESS & LEGAL DESCRIPTION & CK DIGIT

28.002-1-13.7/1 042200 Address: Dutch Hill Rd Town of: Ashford

West Valley Central School:

NYS Tax & Finance School District Code:

85,700

62.00

138,226

837 - Cell Tower Roll Sect. 1

0.00

Parcel Acreage: Account No.

Bank Code

Estimated State Aid:

CNTY 19,991,024

TOWN 144,476

PROPERTY TAXPAYER'S BILL OF RIGHTS

The Total Assessed Value of this property is:

The Uniform Percentage of Value used to establish assessments in your municipality was:

The assessor estimates the Full Market Value of this property as of July 1, 2012 was:

If you feel your assessment is too high, you have the right to seek a reduction in the future. For further information, please talk to your assessor or go to www.cattco.org/real_property. Please note that the period for filing complaints on the above assessment has passed.

Value Tax Purpose Full Value Estimate Value Exemption Exemption Tax Purpose Full Value Estimate

PROPERTY TAXES <u>Taxing Purpose</u>	Total Tax Levy	% Change From <u>Prior Year</u>	Taxable Assessed Value or Units	Rates per \$1000 or per Unit	Tax Amount
County Tax - 2014	1,022,579	5.0	85,700.00	13.406789	1,148.96
Medicaid	600,078	-2.0	85,700.00	7.867488	674.24
Town Tax - 2014	414,872	36.5	85,700.00	5.419489	464.45
If 65 or over, and this is your pri	mary residence, you may be				
eligible for a Sr. Citizen exempti	on. You must apply by 3/1.				
For more information, call your	assessor at 716/942-6016				
Town Clerk/Tax Collector Office has been moved to the					
Front of the building. Please use	front door.				

Property description(s): HODGSON

Penaity/Interest	<u>Amount</u>	<u> 1 otai Due</u>
0.00	2,287.65	2,287.65
22.88	2,287.65	2,310.53
45.75	2,287.65	2,333.40
	0.00 22.88	0.00 2,287.65 22.88 2,287.65

TOTAL TAXES DUE

\$2,287.65

Apply For Third Party Notification By: 11/30/2014

West Valley Central

Dutch Hill Rd

CHECK BOX [] AND RETURN ENTIRE BILL FOR RECEIPT

2014 TOWN & COUNTY TAXES RECEIVER'S STUB Ashford Town of:

Pay By: 01/31/2014 0.00 2,287.65

2,287.65 02/28/2014 22.88 2,287.65 2,310.53 03/31/2014 45.75 2,287.65 2,333.40

042200 28.002-1-13.7/1 **Bank Code**

Bill No.

TOTAL TAXES DUE

\$2,287.65

001378

Zafa Towers - Ny 40 Woodland St Hartford, CT 06105

Property Address:

School:



* For Fiscal Year 01/01/2014 to 12/31/2014

* Warrant Date 12/11/2013

Bill No. Sequence No.

001379 1192

Page No. 1 of 1

MAKE CHECKS PAYABLE TO:

Patricia R Dashnaw, Tax Coll PO Box 306

West Valley, NY 14171

716-942-6016 ext 8

Ag Dist

TO PAY IN PERSON

Ashford Community Center 9377 Route 240 West Valley Jan Tu/Th 8-5 W 5-7 Sat 9-11 Feb Tu 8-2 Th 12-5

Mar Tu 8-2 Th 12-5

Zell Flovd R Zell Wife 5019 Felton Hill Rd West Valley, NY 14171

SWIS S/B/L ADDRESS & LEGAL DESCRIPTION & CK DIGIT

20.004-1-35.1 042200

Address: 5019 Felton Hill Rd

Town of: Ashford

West Valley Central School:

NYS Tax & Finance School District Code:

108,200

62.00

174,516

240 - Rural res Roll Sect. 1

Parcel Acreage: 123.70

Account No. 0849

Bank Code

Estimated State Aid:

CNTY 19,991,024

TOWN 144,476

PROPERTY TAXPAYER'S BILL OF RIGHTS

The Total Assessed Value of this property is:

The Uniform Percentage of Value used to establish assessments in your municipality was:

19,224 CO/TOWN/SCH

The assessor estimates the Full Market Value of this property as of July 1, 2012 was:

If you feel your assessment is too high, you have the right to seek a reduction in the future. For further information, please talk to your assessor or go to www.cattco.org/real_property. Please note that the period for filing complaints on the above assessment has passed.

31,006

Value Tax Purpose Full Value Estimate Exemption

Value Exemption Tax Purpose Full Value Estimate

PROPERTY TAXE Taxing Purpose	<u>s</u>	Total Tax Levy	% Change From <u>Prior Year</u>	Taxable Assessed Value or Units	Rates per \$1000 or per Unit	Tax Amount	
County Tax - 2014		1,022,579	5.0	88,976.00	13.406789	1,192.88	
Medicaid		600,078	-2.0	88,976.00	7.867488	700.02	
Town Tax - 2014		414,872	36.5	88,976.00	5.419489	482.20	
West Valley Fire	TOTAL	167,093	0.0	108,200.00	2.094571	226.63	
If 65 or over, and this is your primary residence, you may be							

eligible for a Sr. Citizen exemption. You must apply by 3/1. For more information, call your assessor at 716/942-6016 Town Clerk/Tax Collector Office has been moved to the Front of the building. Please use front door.

MAY BE SUBJECT TO PAYMENT UNDER AG DIST LAW UNTIL 2017

Property description(s): 07 05 06

PENALTY SCHEDULE	Penalty/Interest	Amount	Total Due	r
Due By: 01/31/2014	0.00	2,601.73	2,601.73	
02/28/2014	26.02	2,601.73	2,627.75	
03/31/2014	52.03	2,601.73	2,653.76	

TOTAL TAXES DUE

\$2,601.73

Apply For Third Party Notification By: 11/30/2014

CHECK BOX [] AND RETURN ENTIRE BILL FOR RECEIPT

2014 TOWN & COUNTY TAXES RECEIVER'S STUB

03/31/2014

Pay By: 01/31/2014 0.00 2,601.73 02/28/2014 26.02

52.03

2,601.73 2,601.73 2,627.75 2,601.73 2,653.76

Bill No. 001379 042200 20.004-1-35.1

Bank Code

TOTAL TAXES DUE

\$2,601.73

Zell Floyd R Zell Wife 5019 Felton Hill Rd West Valley, NY 14171

Ashford

West Valley Central

5019 Felton Hill Rd

Town of:

School:



* For Fiscal Year 01/01/2014 to 12/31/2014

* Warrant Date 12/11/2013

Bill No. Sequence No.

38.00

001380

Page No.

1193 1 of 1

MAKE CHECKS PAYABLE TO:

Patricia R Dashnaw, Tax Coll PO Box 306

West Valley, NY 14171

716-942-6016 ext 8

TO PAY IN PERSON

Ashford Community Center 9377 Route 240 West Valley Jan Tu/Th 8-5 W 5-7 Sat 9-11 Feb Tu 8-2 Th 12-5

Mar Tu 8-2 Th 12-5

Zerfas John R 5701 Town Line Rd West Valley, NY 14171

SWIS S/B/L ADDRESS & LEGAL DESCRIPTION & CK DIGIT

29.003-1-8.1 042200

Address: 5792 Schumacher Rd

Town of: Ashford

West Valley Central School:

NYS Tax & Finance School District Code:

24,200

62.00

39.032

322 - Rural vac>10 Roll Sect. 1

Parcel Acreage:

Account No.

Bank Code

Estimated State Aid:

CNTY 19,991,024

TOWN 144,476

PROPERTY TAXPAYER'S BILL OF RIGHTS

The Total Assessed Value of this property is:

Town Clerk/Tax Collector Office has been moved to the

Front of the building. Please use front door.

The Uniform Percentage of Value used to establish assessments in your municipality was:

The assessor estimates the Full Market Value of this property as of July 1, 2012 was:

If you feel your assessment is too high, you have the right to seek a reduction in the future. For further information, please talk to your assessor or go to www.cattco.org/real_property. Please note that the period for filing complaints on the above assessment has passed.

Value Tax Purpose Full Value Estimate Value Exemption Exemption Tax Purpose Full Value Estimate

PROPERTY TAXES		% Change From	Taxable Assessed Value or Units	Rates per \$1000				
Taxing Purpose	Total Tax Levy	<u>Prior Year</u>		<u>or per Unit</u>	Tax Amount			
County Tax - 2014	1,022,579	5.0	24,200.00	13.406789	324.44			
Medicaid	600,078	-2.0	24,200.00	7.867488	190.39			
Town Tax - 2014	414,872	36.5	24,200.00	5.419489	131.15			
West Valley Fire TO	ΓAL 167,093	0.0	24,200.00	2.094571	50.69			
If 65 or over, and this is your primary residence, you may be								
eligible for a Sr. Citizen exemption. You must apply by 3/1.								
For more information, call	For more information, call your assessor at 716/942-6016							

Property description(s): 28 05 06

PENALTY SCHEDULE	Penalty/Interest	Amount	Total Due
Due By: 01/31/2014	0.00	696.67	696.67
02/28/2014	6.97	696.67	703.64
03/31/2014	13.93	696.67	710.60

TOTAL TAXES DUE

\$696.67

Apply For Third Party Notification By: 11/30/2014

5792 Schumacher Rd

CHECK BOX [] AND RETURN ENTIRE BILL FOR RECEIPT

2014 TOWN & COUNTY TAXES RECEIVER'S STUB Ashford Town of: School: West Valley Central

Pay By: 01/31/2014 0.00 02/28/2014

03/31/2014

696.67 6.97 696.67 13.93 696.67 696.67

703.64

710.60

001380 042200 29.003-1-8.1

Bank Code

Bill No.

TOTAL TAXES DUE

\$696.67

Zerfas John R 5701 Town Line Rd West Valley, NY 14171



* For Fiscal Year 01/01/2014 to 12/31/2014

* Warrant Date 12/11/2013

Bill No. Sequence No.

1.50

001381 1194 1 of 1

Page No.

MAKE CHECKS PAYABLE TO:

Patricia R Dashnaw, Tax Coll PO Box 306

West Valley, NY 14171

716-942-6016 ext 8

TO PAY IN PERSON

Ashford Community Center 9377 Route 240 West Valley Jan Tu/Th 8-5 W 5-7 Sat 9-11 Feb Tu 8-2 Th 12-5

Feb Tu 8-2 Th 12-5 Mar Tu 8-2 Th 12-5

Zerfas Paul G Zerfas Debra A 5722 Town Line Rd West Valley, NY 14171

SWIS S/B/L ADDRESS & LEGAL DESCRIPTION & CK DIGIT

042200 29.003-1-8.3

Address: 5798 Townline Rd

Town of: Ashford

School: West Valley Central

NYS Tax & Finance School District Code:

270 - Mfg housing Roll Sect. 1

Parcel Acreage:

Account No. 1216

Bank Code

Estimated State Aid: CNTY 19,991,024

31,400

62.00

50.645

TOWN 144,476

PROPERTY TAXPAYER'S BILL OF RIGHTS

The Total Assessed Value of this property is:

The **Uniform Percentage of Value** used to establish assessments in your municipality was: The assessor estimates the **Full Market Value** of this property **as of July 1, 2012 was:**

If you feel your assessment is too high, you have the right to seek a reduction in the future. For further information, please talk to your assessor or go to www.cattco.org/real_property. Please note that the period for filing complaints

on the above assessment has passed.

For more information, call your assessor at 716/942-6016 Town Clerk/Tax Collector Office has been moved to the

Front of the building. Please use front door.

Exemption Value Tax Purpose Full Value Estimate Exemption Value Tax Purpose Full Value Estimate

PROPERTY TAXES			% Change From	Taxable Assessed Value or Units	Rates per \$1000			
Taxing Purpose		Total Tax Levy	Prior Year		<u>or per Unit</u>	Tax Amount		
County Tax - 2014		1,022,579	5.0	31,400.00	13.406789	420.97		
Medicaid		600,078	-2.0	31,400.00	7.867488	247.04		
Town Tax - 2014		414,872	36.5	31,400.00	5.419489	170.17		
West Valley Fire	TOTAL	167,093	0.0	31,400.00	2.094571	65.77		
If 65 or over, and this is your primary residence, you may be								
eligible for a Sr. Citizen	eligible for a Sr. Citizen exemption. You must apply by 3/1.							

Property description(s): 28 05 06

PENALTY SCHEDULE	Penaity/Interest	Amount	Total Due	TOTAT
Due By: 01/31/2014	0.00	903.95	903.95	TOTAL
02/28/2014	9.04	903.95	912.99	
03/31/2014	18.08	903.95	922.03	

TOTAL TAXES DUE

\$903.95

Apply For Third Party Notification By: 11/30/2014

Taxes paid by _____CA CI

CHECK BOX [] AND RETURN ENTIRE BILL FOR RECEIPT

Bill No. 001381 2014 TOWN & COUNTY TAXES 042200 29.003-1-8.3 RECEIVER'S STUB Ashford Town of: **Bank Code** Pay By: 01/31/2014 0.00 903.95 903.95 School: West Valley Central 02/28/2014 9.04 903.95 912.99 Property Address: 5798 Townline Rd TOTAL TAXES DUE 03/31/2014 18.08 903.95 922.03 \$903.95

Zerfas Paul G Zerfas Debra A 5722 Town Line Rd West Valley, NY 14171



* For Fiscal Year 01/01/2014 to 12/31/2014

* Warrant Date 12/11/2013

Bill No. Sequence No.

33.74

001382 1195

Page No.

1 of 1

MAKE CHECKS PAYABLE TO:

Patricia R Dashnaw, Tax Coll PO Box 306

West Valley, NY 14171

716-942-6016 ext 8

TO PAY IN PERSON

Ashford Community Center 9377 Route 240 West Valley Jan Tu/Th 8-5 W 5-7 Sat 9-11

Feb Tu 8-2 Th 12-5 Mar Tu 8-2 Th 12-5

Zerfas Paul G 5722 Town Line Rd West Valley, NY 14171

SWIS S/B/L ADDRESS & LEGAL DESCRIPTION & CK DIGIT

29.003-1-17 042200

Address: 5722 Townline Rd

Town of: Ashford

West Valley Central School:

NYS Tax & Finance School District Code:

119,000

191.935

62.00

240 - Rural res Roll Sect. 1

Parcel Acreage: Account No. 0851

Estimated State Aid:

Bank Code

CNTY 19,991,024

TOWN 144,476

PROPERTY TAXPAYER'S BILL OF RIGHTS

The Total Assessed Value of this property is:

Town Clerk/Tax Collector Office has been moved to the

Front of the building. Please use front door.

The Uniform Percentage of Value used to establish assessments in your municipality was:

The assessor estimates the Full Market Value of this property as of July 1, 2012 was:

If you feel your assessment is too high, you have the right to seek a reduction in the future. For further information,

please talk to your assessor or go to www.cattco.org/real_property. Please note that the period for filing complaints on the above assessment has passed.

Exemption	<u>Value</u> <u>Tax Purpose</u>	Full Value Estimate	<u>Exemption</u>	Value	Tax Purpose	Full Value Estimate
Wvet C/t	7,440 COUNTY/TOW	/N 12,000				

PROPERTY TAXES Taxing Purpose	Total Tax Levy	% Change From <u>Prior Year</u>	Taxable Assessed Value or Units	Rates per \$1000 or per Unit	Tax Amount		
County Tax - 2014	1,022,579	5.0	111,560.00	13.406789	1,495.66		
Medicaid	600,078	-2.0	111,560.00	7.867488	877.70		
Town Tax - 2014	414,872	36.5	111,560.00	5.419489	604.60		
West Valley Fire TOTAL	167,093	0.0	119,000.00	2.094571	249.25		
If 65 or over, and this is your primary residence, you may be							
eligible for a Sr. Citizen exemption. You must apply by 3/1.							
For more information, call your assessor at 716/942-6016							

Property description(s): 28 05 06

renaity/interest	Amount	10tai Due	\mathbf{T}
0.00	3,227.21	3,227.21	TO
32.27	3,227.21	3,259.48	
64.54	3,227.21	3,291.75	
	0.00 32.27	0.00 3,227.21 32.27 3,227.21	0.00 3,227.21 3,227.21 32.27 3,227.21 3,259.48

TAL TAXES DUE

\$3,227.21

Apply For Third Party Notification By: 11/30/2014

5722 Townline Rd

CHECK BOX [] AND RETURN ENTIRE BILL FOR RECEIPT

2014 TOWN & COUNTY TAXES RECEIVER'S STUB Town of: Ashford Pay By: 01/31/2014 School: West Valley Central

0.00 3,227,21 3.227.21 02/28/2014 32.27 3,227.21 03/31/2014 64.54 3,227.21

3,259.48 3,291.75

Bill No. 001382 042200 29.003-1-17

Bank Code

TOTAL TAXES DUE

\$3,227.21

Zerfas Paul G 5722 Town Line Rd West Valley, NY 14171



* For Fiscal Year 01/01/2014 to 12/31/2014

* Warrant Date 12/11/2013

Bill No. Sequence No.

001383 1196

Page No.

1196 1 of 1

MAKE CHECKS PAYABLE TO:

Patricia R Dashnaw, Tax Coll PO Box 306

West Valley, NY 14171

716-942-6016 ext 8

TO PAY IN PERSON

Ashford Community Center 9377 Route 240 West Valley Jan Tu/Th 8-5 W 5-7 Sat 9-11

Feb Tu 8-2 Th 12-5 Mar Tu 8-2 Th 12-5

Ziecker Ronald J Ziecker Marlene M 89 S Vaughn St Springville, NY 14141 SWIS S/B/L ADDRESS & LEGAL DESCRIPTION & CK DIGIT

042200 11.001-1-31.1

Address: 11210 Nys Rte 240

Town of: Ashford

School: Griffith Institute

NYS Tax & Finance School District Code:

19,300

62.00

31.129

312 - Vac w/imprv Roll Sect. 1

Parcel Acreage:

50.95

Account No. 0763

Estimated State Aid:

Bank Code

CNTY 19,991,024

TOWN 144,476

PROPERTY TAXPAYER'S BILL OF RIGHTS

The Total Assessed Value of this property is:

The **Uniform Percentage of Value** used to establish assessments in your municipality was:

The assessor estimates the **Full Market Value** of this property **as of July 1, 2012 was:**

The assessor estimates the Full Market Value of this property as of July 1, 2012 was:

If you feel your assessment is too high, you have the right to seek a reduction in the future. For further information, please talk to your assessor or go to www.cattco.org/real_property. Please note that the period for filing complaints on the above assessment has passed.

Exemption Value Tax Purpose Full Value Estimate Exemption Value Tax Purpose Full Value Estimate

PROPERTY TAXES Taxing Purpose	<u>Total Tax Levy</u>	% Change From <u>Prior Year</u>	Taxable Assessed Value or Units	Rates per \$1000 or per Unit	Tax Amount		
County Tax - 2014	1,022,579	5.0	19,300.00	13.406789	258.75		
Medicaid	600,078	-2.0	19,300.00	7.867488	151.84		
Town Tax - 2014	414,872	36.5	19,300.00	5.419489	104.60		
West Valley Fire TO	TAL 167,093	0.0	19,300.00	2.094571	40.43		
If 65 or over, and this is your primary residence, you may be							
eligible for a Sr. Citizen exemption. You must apply by 3/1.							
For more information, call your assessor at 716/942-6016							

Property description(s): 60 -06 -06

Front of the building. Please use front door.

Town Clerk/Tax Collector Office has been moved to the

Penalty/Interest	<u>Amount</u>	Total Due
0.00	555.62	555.62
5.56	555.62	561.18
11.11	555.62	566.73
	0.00 5.56	0.00 555.62 5.56 555.62

TOTAL TAXES DUE

\$555.62

Apply For Third Party Notification By: 11/30/2014

Taxes paid by _____CA CH

CHECK BOX [] AND RETURN ENTIRE BILL FOR RECEIPT

Bill No. 001383 2014 TOWN & COUNTY TAXES 042200 11.001-1-31.1 RECEIVER'S STUB Ashford Town of: Pay By: 01/31/2014 **Bank Code** 0.00 555.62 555.62 School: Griffith Institute 02/28/2014 5.56 555.62 561.18 Property Address: 11210 Nys Rte 240 TOTAL TAXES DUE 03/31/2014 555.62 566.73 11.11 \$555.62

Ziecker Ronald J Ziecker Marlene M 89 S Vaughn St Springville, NY 14141



* For Fiscal Year 01/01/2014 to 12/31/2014

* Warrant Date 12/11/2013

Bill No. Sequence No.

001384

Page No.

1197

1 of 1

MAKE CHECKS PAYABLE TO:

Patricia R Dashnaw, Tax Coll PO Box 306

West Valley, NY 14171

716-942-6016 ext 8

TO PAY IN PERSON

Ashford Community Center 9377 Route 240 West Valley Jan Tu/Th 8-5 W 5-7 Sat 9-11 Feb Tu 8-2 Th 12-5

Mar Tu 8-2 Th 12-5

Zimmer Walter Zimmer Virginia C 5096 Bigelow Rd West Valley, NY 14171

SWIS S/B/L ADDRESS & LEGAL DESCRIPTION & CK DIGIT

11.004-2-17 042200

Address: 5096 Bigelow Rd

Town of: Ashford

School: West Valley Central

NYS Tax & Finance School District Code:

43,500

62.00

70,161

210 - 1 Family Res Roll Sect. 1

4.49

Parcel Acreage: Account No.

Estimated State Aid:

Bank Code

CNTY 19,991,024

TOWN 144,476

PROPERTY TAXPAYER'S BILL OF RIGHTS

The Total Assessed Value of this property is:

The Uniform Percentage of Value used to establish assessments in your municipality was:

For more information, call your assessor at 716/942-6016 Town Clerk/Tax Collector Office has been moved to the

The assessor estimates the Full Market Value of this property as of July 1, 2012 was:

If you feel your assessment is too high, you have the right to seek a reduction in the future. For further information, please talk to your assessor or go to www.cattco.org/real_property. Please note that the period for filing complaints on the above assessment has passed.

Value Tax Purpose Full Value Estimate Value Exemption Exemption Tax Purpose Full Value Estimate

PROPERTY TAXES Taxing Purpose	Total Tax Levy	% Change From <u>Prior Year</u>	Taxable Assessed Value or Units	Rates per \$1000 or per Unit	Tax Amount	
County Tax - 2014	1,022,579	5.0	43,500.00	13.406789	583.20	
Medicaid	600,078	-2.0	43,500.00	7.867488	342.24	
Town Tax - 2014	414,872	36.5	43,500.00	5.419489	235.75	
West Valley Fire TOTAL	167,093	0.0	43,500.00	2.094571	91.11	
If 65 or over, and this is your primary residence, you may be						
eligible for a Sr. Citizen exemption.	You must apply by 3/1.					

Property description(s): 37 06 06

Front of the building. Please use front door.

Penalty/Interest	<u>Amount</u>	Total Due
0.00	1,252.30	1,252.30
12.52	1,252.30	1,264.82
25.05	1,252.30	1,277.35
	0.00 12.52	0.00 1,252.30 12.52 1,252.30

TOTAL TAXES DUE

25.05

\$1,252.30

001384

\$1,252.30

11.004-2-17

Apply For Third Party Notification By: 11/30/2014

1,277.35

CHECK BOX [] AND RETURN ENTIRE BILL FOR RECEIPT

Bill No. 2014 TOWN & COUNTY TAXES 042200 RECEIVER'S STUB Ashford Town of: Pay By: 01/31/2014 **Bank Code** 0.00 1.252.30 1,252,30 School: West Valley Central 02/28/2014 12.52 1,252.30 1,264.82 Property Address: 5096 Bigelow Rd TOTAL TAXES DUE

03/31/2014

Zimmer Walter Zimmer Virginia C 5096 Bigelow Rd West Valley, NY 14171



1,252.30

* For Fiscal Year 01/01/2014 to 12/31/2014

* Warrant Date 12/11/2013

Bill No. Sequence No.

001385 1198

Page No.

1 of 1

MAKE CHECKS PAYABLE TO:

Patricia R Dashnaw, Tax Coll PO Box 306

West Valley, NY 14171

716-942-6016 ext 8

TO PAY IN PERSON

Ashford Community Center 9377 Route 240 West Valley Jan Tu/Th 8-5 W 5-7 Sat 9-11

Feb Tu 8-2 Th 12-5 Mar Tu 8-2 Th 12-5

Zvnczak Aaron 274 Castlebury Dr Columbia, SC 29229

SWIS S/B/L ADDRESS & LEGAL DESCRIPTION & CK DIGIT

28.002-2-3 042200 Address: Fox Valley Rd Town of: Ashford

School: West Valley Central

NYS Tax & Finance School District Code:

55,000

62.00

88,710

323 - Vacant rural Roll Sect. 1

Parcel Acreage: 153.27 Account No. 0462

Bank Code

CNTY 19,991,024 **Estimated State Aid:**

TOWN 144,476

PROPERTY TAXPAYER'S BILL OF RIGHTS

The Total Assessed Value of this property is:

The Uniform Percentage of Value used to establish assessments in your municipality was:

The assessor estimates the Full Market Value of this property as of July 1, 2012 was:

If you feel your assessment is too high, you have the right to seek a reduction in the future. For further information, please talk to your assessor or go to www.cattco.org/real_property. Please note that the period for filing complaints on the above assessment has passed.

Value Tax Purpose Full Value Estimate Value Exemption Exemption Tax Purpose Full Value Estimate 44,000 CO/TOWN/SCH Forest/a74 70,968

PROPERTY TAXES Taxing Purpose	Total Tax Levy	% Change From <u>Prior Year</u>	Taxable Assessed Value or Units	Rates per \$1000 or per Unit	Tax Amount	
County Tax - 2014	1,022,579	5.0	11,000.00	13.406789	147.47	
Medicaid	600,078	-2.0	11,000.00	7.867488	86.54	
Town Tax - 2014	414,872	36.5	11,000.00	5.419489	59.61	
West Valley Fire TOT	AL 167,093	0.0	55,000.00	2.094571	115.20	
If 65 or over, and this is your primary residence, you may be eligible for a Sr. Citizen exemption. You must apply by 3/1.						

MAY BE SUBJECT TO PAYMENT UNDER RPTL 480-A UNTIL 2022

For more information, call your assessor at 716/942-6016 Town Clerk/Tax Collector Office has been moved to the

Front of the building. Please use front door.

Property description(s): 46 05 06

PENALTY SCHEDULE	Penalty/Interest	Amount	Total Due	TOTAL TA
Due By: 01/31/2014	0.00	408.82	408.82	TOTAL TA
02/28/2014	4.09	408.82	412.91	
03/31/2014	8.18	408.82	417.00	

AXES DUE

\$408.82

Apply For Third Party Notification By: 11/30/2014

CHECK BOX [] AND RETURN ENTIRE BILL FOR RECEIPT

Bill No. 2014 TOWN & COUNTY TAXES 001385 042200 RECEIVER'S STUB 28.002-2-3 Ashford Town of: Pay By: 01/31/2014 **Bank Code** 0.00 408.82 408.82 School: West Valley Central 02/28/2014 4.09 408.82 412.91 Property Address: Fox Valley Rd TOTAL TAXES DUE 03/31/2014 8.18 408.82 417.00 \$408.82

Zynczak Aaron 274 Castlebury Dr Columbia, SC 29229



* For Fiscal Year 01/01/2014 to 12/31/2014

* Warrant Date 12/11/2013

Bill No. Sequence No.

001386

Page No. 1 of 1

1199

MAKE CHECKS PAYABLE TO:

Patricia R Dashnaw, Tax Coll

PO Box 306

West Valley, NY 14171

716-942-6016 ext 8

TO PAY IN PERSON

Ashford Community Center 9377 Route 240 West Valley Jan Tu/Th 8-5 W 5-7 Sat 9-11

Feb Tu 8-2 Th 12-5 Mar Tu 8-2 Th 12-5

Zvnczak Aaron 274 Castlebury Dr Columbia, SC 29229 SWIS S/B/L ADDRESS & LEGAL DESCRIPTION & CK DIGIT

28.002-2-4 042200 Address: Dutch Hill Rd Town of: Ashford

West Valley Central School:

NYS Tax & Finance School District Code:

14,800

62.00

23.871

323 - Vacant rural Roll Sect. 1 Parcel Acreage: 52.95

Account No. 1169

Bank Code

Estimated State Aid:

CNTY 19,991,024

TOWN 144,476

PROPERTY TAXPAYER'S BILL OF RIGHTS

The Total Assessed Value of this property is:

The Uniform Percentage of Value used to establish assessments in your municipality was: The assessor estimates the Full Market Value of this property as of July 1, 2012 was:

If you feel your assessment is too high, you have the right to seek a reduction in the future. For further information, please talk to your assessor or go to www.cattco.org/real_property. Please note that the period for filing complaints on the above assessment has passed.

Value Tax Purpose Full Value Estimate Value Exemption Exemption Tax Purpose Full Value Estimate 11,840 CO/TOWN/SCH Forest/a74 19,097

PROPERTY TAXES Taxing Purpose		Total Tax Levy	% Change From Prior Year	Taxable Assessed Value or Units	Rates per \$1000 or per Unit	Tax Amount
Tuning Turpose		Total Tax Ecty	THOI TCUI		or per cine	<u> 14A IIII04IIt</u>
County Tax - 2014		1,022,579	5.0	2,960.00	13.406789	39.68
Medicaid		600,078	-2.0	2,960.00	7.867488	23.29
Town Tax - 2014		414,872	36.5	2,960.00	5.419489	16.04
West Valley Fire T	TOTAL	167,093	0.0	14,800.00	2.094571	31.00
If 65 or over, and this is your primary residence, you may be						
eligible for a Sr. Citizen	exemption. Y	ou must apply by 3/1.				
For more information, ca	all your assess	or at 716/942-6016				

MAY BE SUBJECT TO PAYMENT UNDER RPTL 480-A UNTIL 2022

Town Clerk/Tax Collector Office has been moved to the

Front of the building. Please use front door.

Property description(s): 46-05-06

PENALTY SCHEDULE	Penalty/Interest	Amount	Total Due	TOTAL TAYES DUE	¢110.01
Due By: 01/31/2014	0.00	110.01	110.01	TOTAL TAXES DUE	\$110.01
02/28/2014	1.10	110.01	111.11		
03/31/2014	2.20	110.01	112.21		

Apply For Third Party Notification By: 11/30/2014

CHECK BOX [] AND RETURN ENTIRE BILL FOR RECEIPT

Bill No. 001386 2014 TOWN & COUNTY TAXES 042200 RECEIVER'S STUB 28.002-2-4 Ashford Town of: Pay By: 01/31/2014 **Bank Code** 0.00 110.01 110.01 School: West Valley Central 02/28/2014 1.10 110.01 111.11 Property Address: Dutch Hill Rd TOTAL TAXES DUE 03/31/2014 110.01 112.21 2.20 \$110.01

Zynczak Aaron 274 Castlebury Dr Columbia, SC 29229



* For Fiscal Year 01/01/2014 to 12/31/2014

* Warrant Date 12/11/2013

Bill No. Sequence No.

001387 1200

Page No.

1200 1 of 1

MAKE CHECKS PAYABLE TO:

Patricia R Dashnaw, Tax Coll PO Box 306

716-942-6016 ext 8

West Valley, NY 14171

TO PAY IN PERSON

Ashford Community Center 9377 Route 240 West Valley Jan Tu/Th 8-5 W 5-7 Sat 9-11 Feb Tu 8-2 Th 12-5 Mar Tu 8-2 Th 12-5

Zynczak Aaron 274 Castlebury Dr Columbia, SC 29229

SWIS S/B/L ADDRESS & LEGAL DESCRIPTION & CK DIGIT

042200 29.001-1-20 Address: Bobseine Rd **Town of:** Ashford

School: West Valley Central

NYS Tax & Finance School District Code:

22,000

62.00

323 - Vacant rural Roll Sect. 1

110.61

Parcel Acreage: Account No. 0859

Estimated State Aid:

Bank Code

CNTY 19,991,024 TOWN 144,476

PROPERTY TAXPAYER'S BILL OF RIGHTS

The Total Assessed Value of this property is:

The **Uniform Percentage of Value** used to establish assessments in your municipality was: The assessor estimates the **Full Market Value** of this property **as of July 1, 2012 was:**

The assessor estimates the **Full Market Value** of this property **as of July 1, 2012 was:**35,484

If you feel your assessment is too high, you have the right to seek a reduction in the future. For further information, please talk to your assessor or go to www.cattco.org/real_property. Please note that the period for filing complaints

on the above assessment has passed.

<u>Exemption</u> <u>Value Tax Purpose Full Value Estimate</u> <u>Exemption</u> <u>Value Tax Purpose Full Value Estimate</u>
Forest/a74 17,600 CO/TOWN/SCH 28,387

PROPERTY TAXES Taxing Purpose	Total Tax Levy	% Change From <u>Prior Year</u>	Taxable Assessed Value or Units	Rates per \$1000 or per Unit	Tax Amount	
County Tax - 2014	1,022,579	5.0	4,400.00	13.406789	58.99	
Medicaid	600,078	-2.0	4,400.00	7.867488	34.62	
Town Tax - 2014	414,872	36.5	4,400.00	5.419489	23.85	
West Valley Fire TOTAL	167,093	0.0	22,000.00	2.094571	46.08	
If 65 or over, and this is your primary residence, you may be						
eligible for a Sr. Citizen exemption	on. You must apply by 3/1.					

eligible for a Sr. Citizen exemption. You must apply by 3 For more information, call your assessor at 716/942-6016 Town Clerk/Tax Collector Office has been moved to the Front of the building. Please use front door.

MAY BE SUBJECT TO PAYMENT UNDER RPTL 480-A UNTIL 2022

Property description(s): 38 05 06 NRF

PENALTY SCHEDULE	Penalty/Interest	<u>Amount</u>	Total Due
Due By: 01/31/2014	0.00	163.54	163.54
02/28/2014	1.64	163.54	165.18
03/31/2014	3.27	163.54	166.81

TOTAL TAXES DUE

\$163.54

\$163.54

Apply For Third Party Notification By: 11/30/2014

Taxes paid by _____CA CF

CHECK BOX [] AND RETURN ENTIRE BILL FOR RECEIPT

Bill No. 001387 2014 TOWN & COUNTY TAXES 042200 RECEIVER'S STUB 29.001-1-20 Ashford Town of: Pay By: 01/31/2014 **Bank Code** 0.00 163.54 163.54 School: West Valley Central 02/28/2014 1.64 163.54 165.18 Property Address: Bobseine Rd TOTAL TAXES DUE 03/31/2014 163.54 166.81 3.27

Zynczak Aaron 274 Castlebury Dr Columbia, SC 29229



* For Fiscal Year 01/01/2014 to 12/31/2014

* Warrant Date 12/11/2013

Bill No. Sequence No.

001389 1201

Page No.

1 of 1

MAKE CHECKS PAYABLE TO:

Patricia R Dashnaw, Tax Coll

PO Box 306 West Valley, NY 14171

716-942-6016 ext 8

TO PAY IN PERSON

Ashford Community Center 9377 Route 240 West Valley Jan Tu/Th 8-5 W 5-7 Sat 9-11

Feb Tu 8-2 Th 12-5 Mar Tu 8-2 Th 12-5

Zynczak Aaron Zynczak Joseph J 274 Castlebury Dr Columbia, SC 29229

SWIS S/B/L ADDRESS & LEGAL DESCRIPTION & CK DIGIT

29.001-2-2.1 042200

Address: 6062 Ashford Hollow Rd

Town of: Ashford

West Valley Central School:

NYS Tax & Finance School District Code:

280 - Res Multiple Roll Sect. 1

185.92

Parcel Acreage:

Account No.

Bank Code

CNTY 19,991,024 **Estimated State Aid:**

168,100

271,129

62.00

TOWN 144,476

PROPERTY TAXPAYER'S BILL OF RIGHTS

The Total Assessed Value of this property is:

The Uniform Percentage of Value used to establish assessments in your municipality was:

The assessor estimates the Full Market Value of this property as of July 1, 2012 was:

If you feel your assessment is too high, you have the right to seek a reduction in the future. For further information, please talk to your assessor or go to www.cattco.org/real_property. Please note that the period for filing complaints

on the above assessment has passed.

Value Tax Purpose Full Value Estimate Value Exemption Exemption Tax Purpose Full Value Estimate 47,040 CO/TOWN/SCH Forest/a74 75,871

PROPERTY TAXES		% Change From	Taxable Assessed Value or Units	Rates per \$1000	
Taxing Purpose	Total Tax Levy	Prior Year		or per Unit	Tax Amount
County Tax - 2014	1,022,579	5.0	121,060.00	13.406789	1,623.03
Medicaid	600,078	-2.0	121,060.00	7.867488	952.44
Town Tax - 2014	414,872	36.5	121,060.00	5.419489	656.08
West Valley Fire TOTAL	167,093	0.0	168,100.00	2.094571	352.10
If 65 or over, and this is your primar	ry residence, you may be				
11 11 1 0 0 000	37 4 1 1 2/1				

eligible for a Sr. Citizen exemption. You must apply by 3/1. For more information, call your assessor at 716/942-6016 Town Clerk/Tax Collector Office has been moved to the Front of the building. Please use front door.

MAY BE SUBJECT TO PAYMENT UNDER RPTL 480-A UNTIL 2022

Property description(s): 37/38 05 06 6056

Ashford

West Valley Central

6062 Ashford Hollow Rd

ENALTY SCHE	OULE <u>Penalty/Inter</u>	<u>est</u> <u>Amount</u>	Total Due
ue By: 01/31/20	0.00	3,583.65	3,583.65
02/28/20	35.84	3,583.65	3,619.49
03/31/20	71.67	3,583.65	3,655.32
02/28/20	35.84	3,583.65	3,61

TOTAL TAXES DUE

\$3,583.65

Apply For Third Party Notification By: 11/30/2014

CHECK BOX [] AND RETURN ENTIRE BILL FOR RECEIPT

2014 TOWN & COUNTY TAXES RECEIVER'S STUB

Pay By: 01/31/2014 0.00 3.583.65 3,583.65 02/28/2014 35.84 3,583.65 3,619.49 03/31/2014 71.67 3,583.65 3,655.32

042200 29.001-2-2.1 **Bank Code**

Bill No.

TOTAL TAXES DUE

\$3,583.65

001389

Zynczak Aaron Zynczak Joseph J 274 Castlebury Dr Columbia, SC 29229

Town of:

School:



* For Fiscal Year 01/01/2014 to 12/31/2014

* Warrant Date 12/11/2013

Bill No. Sequence No.

001390 1202

Page No.

1 of 1

MAKE CHECKS PAYABLE TO:

Patricia R Dashnaw, Tax Coll PO Box 306

West Valley, NY 14171

716-942-6016 ext 8

TO PAY IN PERSON

Ashford Community Center 9377 Route 240 West Valley Jan Tu/Th 8-5 W 5-7 Sat 9-11

Feb Tu 8-2 Th 12-5 Mar Tu 8-2 Th 12-5

Zynczak Aaron Zynczak Joseph J 8994 Cheyenne Way Park City, UT 84098 SWIS S/B/L ADDRESS & LEGAL DESCRIPTION & CK DIGIT

29.001-2-2.2 042200

Address: 6050 Ashford Hollow Rd

Town of: Ashford

West Valley Central School:

NYS Tax & Finance School District Code:

85,400

62.00

230 - 3 Family Res Roll Sect. 1 **Parcel Dimensions:** 188.00 X 193.00

Account No.

Estimated State Aid:

Bank Code

CNTY 19,991,024

TOWN 144,476

PROPERTY TAXPAYER'S BILL OF RIGHTS

The Total Assessed Value of this property is:

The Uniform Percentage of Value used to establish assessments in your municipality was:

The assessor estimates the Full Market Value of this property as of July 1, 2012 was:

137,742 If you feel your assessment is too high, you have the right to seek a reduction in the future. For further information, please talk to your assessor or go to www.cattco.org/real_property. Please note that the period for filing complaints

on the above assessment has passed.

Exemption	<u>Value</u>	Tax Purpose	Full Value Estimate	Exemption	Value	Tax Purpose	Full Value Estimate
------------------	--------------	-------------	---------------------	------------------	-------	-------------	---------------------

PROPERTY TAXES <u>Taxing Purpose</u>	Total Tax Levy	% Change From <u>Prior Year</u>	Taxable Assessed Value or Units	Rates per \$1000 or per Unit	Tax Amount
County Tax - 2014	1,022,579	5.0	85,400.00	13.406789	1,144.94
Medicaid	600,078	-2.0	85,400.00	7.867488	671.88
Town Tax - 2014	414,872	36.5	85,400.00	5.419489	462.82
School Relevy					3,617.78
West Valley Fire TOTA	L 167,093	0.0	85,400.00	2.094571	178.88
If 65 or over, and this is your	primary residence, you may be				
eligible for a Sr. Citizen exem	ption. You must apply by 3/1.				
For more information, call yo	ur assessor at 716/942-6016				
Town Clerk/Tax Collector Of	fice has been moved to the				
Front of the building. Please	ise front door.				

Property description(s): 37 05 06

PENALTY SCHEDULE	Penalty/Interest	Amount	Total Due	TOTAL
Due By: 01/31/2014	0.00	6,076.30	6,076.30	TOTAL
02/28/2014	60.76	6,076.30	6,137.06	
03/31/2014	121.53	6,076.30	6,197.83	

\$6,076.30

Apply For Third Party Notification By: 11/30/2014

TAXES DUE

Ashford

West Valley Central

6050 Ashford Hollow Rd

CHECK BOX [] AND RETURN ENTIRE BILL FOR RECEIPT

2014 TOWN & COUNTY TAXES RECEIVER'S STUB

02/28/2014

03/31/2014

Pay By: 01/31/2014 0.00

6.076.30 60.76 6,076.30 121.53 6,076.30 6.076.30 6,137.06 6,197.83

Bill No. 001390 042200 29.001-2-2.2

Bank Code

TOTAL TAXES DUE

\$6,076.30

Zynczak Aaron Zynczak Joseph J 8994 Cheyenne Way Park City, UT 84098

Town of:

School:



* For Fiscal Year 01/01/2014 to 12/31/2014

MAKE CHECKS PAYABLE TO:

* Warrant Date 12/11/2013

Bill No. Sequence No. Page No.

001391 1203

1 of 1

SWIS S/B/L ADDRESS & LEGAL DESCRIPTION & CK DIGIT TO PAY IN PERSON

Patricia R Dashnaw, Tax Coll

PO Box 306 West Valley, NY 14171

716-942-6016 ext 8

Ashford Community Center 9377 Route 240 West Valley Jan Tu/Th 8-5 W 5-7 Sat 9-11 Feb Tu 8-2 Th 12-5

Mar Tu 8-2 Th 12-5

Zynczak Evelyn E Zynczak Joseph E 38 Pequannock Ave Pompton Lake, NJ 07442

29.001-2-3.2 042200

Address: Ashford Hollow Rd

Town of: Ashford

West Valley Central School:

NYS Tax & Finance School District Code:

7,100

62.00

11.452

314 - Rural vac<10 Roll Sect. 1

Parcel Acreage: Account No.

Bank Code

Estimated State Aid:

CNTY 19,991,024

TOWN 144,476

8.15

PROPERTY TAXPAYER'S BILL OF RIGHTS

The Total Assessed Value of this property is:

The Uniform Percentage of Value used to establish assessments in your municipality was:

The assessor estimates the Full Market Value of this property as of July 1, 2012 was:

If you feel your assessment is too high, you have the right to seek a reduction in the future. For further information, please talk to your assessor or go to www.cattco.org/real_property. Please note that the period for filing complaints

on the above assessment has passed.

For more information, call your assessor at 716/942-6016 Town Clerk/Tax Collector Office has been moved to the

Value Tax Purpose Full Value Estimate Value Exemption Exemption Tax Purpose Full Value Estimate

PROPERTY TAXES	<u>S</u>	70 . 4 . 1 70 Y .	% Change From	Taxable Assessed Value or Units	Rates per \$1000	T
Taxing Purpose		Total Tax Levy	Prior Year		<u>or per Unit</u>	Tax Amount
County Tax - 2014		1,022,579	5.0	7,100.00	13.406789	95.19
Medicaid		600,078	-2.0	7,100.00	7.867488	55.86
Town Tax - 2014		414,872	36.5	7,100.00	5.419489	38.48
West Valley Fire	TOTAL	167,093	0.0	7,100.00	2.094571	14.87
If 65 or over, and this	is your primar	ry residence, you may be				
eligible for a Sr. Citiz	en exemption.	You must apply by 3/1.				

Front of the building. Please use front door.

Property	description(s): 29	05 06		
PENALT	Y SCHEDULE	Penalty/Interest	Amount	Total Due
Due By:	01/31/2014	0.00	204.40	204.40
	02/28/2014	2.04	204.40	206.44
	03/31/2014	4.09	204.40	208.49

TOTAL TAXES DUE

\$204.40

Apply For Third Party Notification By: 11/30/2014

CHECK BOX [] AND RETURN ENTIRE BILL FOR RECEIPT

West Valley Central

Ashford Hollow Rd

2014 TOWN & COUNTY TAXES RECEIVER'S STUB Town of: Ashford

Pay By: 01/31/2014 02/28/2014 03/31/2014

0.00 2.04 4.09

204.40 204.40 204.40 Bill No.

206.44

208.49

001391 042200 29.001-2-3.2

Bank Code 204.40

TOTAL TAXES DUE

\$204.40

Zynczak Evelyn E Zynczak Joseph E 38 Pequannock Ave Pompton Lake, NJ 07442

School:



* For Fiscal Year 01/01/2014 to 12/31/2014

* Warrant Date 12/11/2013

Bill No. Sequence No.

000158

Page No.

1204 1 of 1

MAKE CHECKS PAYABLE TO:

Patricia R Dashnaw, Tax Coll PO Box 306

West Valley, NY 14171

716-942-6016 ext 8

Ashford Community Center 9377 Route 240 West Valley Jan Tu/Th 8-5 W 5-7 Sat 9-11 Feb Tu 8-2 Th 12-5 Mar Tu 8-2 Th 12-5

TO PAY IN PERSON

Buffalo Pittsburgh RR 200 Meridian Centre Ste 300 Rochester, NY 14618

SWIS S/B/L ADDRESS & LEGAL DESCRIPTION & CK DIGIT

10.004-1-78 042200 Address: Bond Rd Town of: Ashford

Griffith Institute School:

NYS Tax & Finance School District Code:

60.775

62.00

98,024

330 - Vacant comm Roll Sect. 1

Parcel Acreage: 21.55 Account No. 1301 **Bank Code** \mathbf{C}

Estimated State Aid:

CNTY 19,991,024

TOWN 144,476

PROPERTY TAXPAYER'S BILL OF RIGHTS

The Total Assessed Value of this property is:

The Uniform Percentage of Value used to establish assessments in your municipality was: The assessor estimates the Full Market Value of this property as of July 1, 2012 was:

If you feel your assessment is too high, you have the right to seek a reduction in the future. For further information, please talk to your assessor or go to www.cattco.org/real_property. Please note that the period for filing complaints on the above assessment has passed.

For more information, call your assessor at 716/942-6016 Town Clerk/Tax Collector Office has been moved to the

Value Tax Purpose Full Value Estimate Value Exemption Exemption Tax Purpose Full Value Estimate

PROPERTY TAXES <u>Taxing Purpose</u>	Total Tax Levy	% Change From <u>Prior Year</u>	Taxable Assessed Value or Units	Rates per \$1000 or per Unit	Tax Amount
County Tax - 2014	1,022,579	5.0	60,775.00	13.406789	814.80
Medicaid	600,078	-2.0	60,775.00	7.867488	478.15
Town Tax - 2014	414,872	36.5	60,775.00	5.419489	329.37
West Valley Fire TOTAL	167,093	0.0	60,775.00	2.094571	127.30
West Valley Light TOTAL	9,239	0.0	12,155.00	.743235	9.03
If 65 or over, and this is your pr	rimary residence, you may be				
eligible for a Sr. Citizen exemp	tion You must apply by 3/1				

Property description(s): 69/74-06-06

Front of the building. Please use front door.

COLVERT-SIN-FRE-BRIDGES

PENALTY SCHEDULE	Penalty/Interest	Amount	Total Due	TOTAL TAXES DIE
Due By: 01/31/2014	0.00	1,758.65	1,758.65	TOTAL TAXES DUE
02/28/2014	17.59	1,758.65	1,776.24	
03/31/2014	35.17	1,758.65	1,793.82	

\$1,758.65

Apply For Third Party Notification By: 11/30/2014

CHECK BOX [] AND RETURN ENTIRE BILL FOR RECEIPT

Bill No. 000158 2014 TOWN & COUNTY TAXES 042200 RECEIVER'S STUB 10.004-1-78 Ashford Town of: Pay By: 01/31/2014 **Bank Code** C 0.00 1.758.65 1.758.65 Griffith Institute School: 02/28/2014 17.59 1,758.65 1,776.24 Property Address: Bond Rd TOTAL TAXES DUE 03/31/2014 35.17 1,758.65 1,793.82 \$1,758.65

Buffalo Pittsburgh RR 200 Meridian Centre Ste 300 Rochester, NY 14618



* For Fiscal Year 01/01/2014 to 12/31/2014

* Warrant Date 12/11/2013

Bill No. Sequence No. Page No.

001013

1205 1 of 1

MAKE CHECKS PAYABLE TO:

Patricia R Dashnaw, Tax Coll PO Box 306

716-942-6016 ext 8

West Valley, NY 14171

TO PAY IN PERSON

Ashford Community Center 9377 Route 240 West Valley Jan Tu/Th 8-5 W 5-7 Sat 9-11 Feb Tu 8-2 Th 12-5 Mar Tu 8-2 Th 12-5

Printup Jay Everett PO Box 562

Salamanca, NY 14779

SWIS S/B/L ADDRESS & LEGAL DESCRIPTION & CK DIGIT

20.003-2-17 042200 Address: Nys Rte 240 Town of: Ashford

School: West Valley Central

NYS Tax & Finance School District Code:

1.900

62.00

3,065

314 - Rural vac<10 Roll Sect. 1 **Parcel Dimensions:** 141.82 X 75.00

Account No. 0885 **Bank Code** C

Estimated State Aid:

CNTY 19,991,024

TOWN 144,476

PROPERTY TAXPAYER'S BILL OF RIGHTS

The Total Assessed Value of this property is:

The Uniform Percentage of Value used to establish assessments in your municipality was:

The assessor estimates the Full Market Value of this property as of July 1, 2012 was:

If you feel your assessment is too high, you have the right to seek a reduction in the future. For further information, please talk to your assessor or go to www.cattco.org/real_property. Please note that the period for filing complaints

on the above assessment has passed.

Exemption	Value	Tax Purpose	Full Value Estimate	Exemption	Value	Tax Purpose	Full Value Estimate
Exchiption	v aruc	Tux Turpose	I dii value Estillate	Excliption	v aruc	Tax Turpose	Tull value Estillate

PROPERTY TAXES <u>Taxing Purpose</u>	Total Tax Levy	% Change From <u>Prior Year</u>	Taxable Assessed Value or Units	Rates per \$1000 or per Unit	Tax Amount
County Tax - 2014	1,022,579	5.0	1,900.00	13.406789	25.47
Medicaid	600,078	-2.0	1,900.00	7.867488	14.95
Town Tax - 2014	414,872	36.5	1,900.00	5.419489	10.30
School Relevy					80.49
West Valley Fire TOTAL	167,093	0.0	1,900.00	2.094571	3.98
If 65 or over, and this is your prin	mary residence, you may be				
eligible for a Sr. Citizen exemption	on You must apply by 3/1				

For more information, call your assessor at 716/942-6016 Town Clerk/Tax Collector Office has been moved to the

Front of the building. Please use front door.

Taxes from one or more prior levies remain due and owing as of 12/10/12. For payment information contact the County Treasurers

Office at 716/701-3296 or 716/938-2290.

Property description(s): LAND ONLY 06	1.000 WEST VALLEY
---------------------------------------	-------------------

Penalty/Interest	<u>Amount</u>	Total Due
0.00	135.19	135.19
1.35	135.19	136.54
2.70	135.19	137.89
	0.00 1.35	0.00 135.19 1.35 135.19

TOTAL TAXES DUE

\$135.19

** Prior Taxes Due **

Apply For Third Party Notification By: 11/30/2014

CHECK BOX [] AND RETURN ENTIRE BILL FOR RECEIPT

Bill No. 2014 TOWN & COUNTY TAXES 001013 042200 20.003-2-17 RECEIVER'S STUB Ashford Town of: Pay By: 01/31/2014 Bank Code C 0.00 135.19 135.19 School: West Valley Central 02/28/2014 1.35 135.19 136.54 TOTAL TAXES DUE Property Address: Nys Rte 240 03/31/2014 2.70 135.19 137.89 \$135.19

Printup Jay Everett PO Box 562 Salamanca, NY 14779

* For Fiscal Year 01/01/2014 to 12/31/2014

* Warrant Date 12/11/2013

Bill No. Sequence No.

001309

Page No.

1206 1 of 1

MAKE CHECKS PAYABLE TO:

Patricia R Dashnaw, Tax Coll PO Box 306

West Valley, NY 14171

716-942-6016 ext 8

TO PAY IN PERSON

Ashford Community Center 9377 Route 240 West Valley Jan Tu/Th 8-5 W 5-7 Sat 9-11

Feb Tu 8-2 Th 12-5 Mar Tu 8-2 Th 12-5

West Valley Crystal Wate

Co Inc PO Box 35

Springville, NY 14141

SWIS S/B/L ADDRESS & LEGAL DESCRIPTION & CK DIGIT

29.002-1-16.14 042200 Address: Nys Rte 240 Town of: Ashford

School: West Valley Central

NYS Tax & Finance School District Code:

2,200

62.00

3.548

314 - Rural vac<10 Roll Sect. 1 39.00 X 1000.00

Parcel Dimensions: 1449 Account No. **Bank Code** C

Estimated State Aid:

CNTY 19,991,024

TOWN 144,476

PROPERTY TAXPAYER'S BILL OF RIGHTS

The Total Assessed Value of this property is:

The Uniform Percentage of Value used to establish assessments in your municipality was:

The assessor estimates the Full Market Value of this property as of July 1, 2012 was:

If you feel your assessment is too high, you have the right to seek a reduction in the future. For further information, please talk to your assessor or go to www.cattco.org/real_property. Please note that the period for filing complaints on the above assessment has passed.

Value Tax Purpose Full Value Estimate Value Exemption Exemption Tax Purpose Full Value Estimate

PROPERTY TAXE Taxing Purpose	<u>S</u>	Total Tax Levy	% Change From Prior Year	Taxable Assessed Value or Units	Rates per \$1000 or per Unit	Tax Amount
County Tax - 2014		1,022,579	5.0	2,200.00	13.406789	29.49
Medicaid		600,078	-2.0	2,200.00	7.867488	17.31
Town Tax - 2014		414,872	36.5	2,200.00	5.419489	11.92
School Relevy						93.20
West Valley Fire	TOTAL	167,093	0.0	2,200.00	2.094571	4.61
West Valley Light	TOTAL	9,239	0.0	2,200.00	.743235	1.64
If 65 or over, and this	s is your prima	ry residence, you may be				

eligible for a Sr. Citizen exemption. You must apply by 3/1. For more information, call your assessor at 716/942-6016 Town Clerk/Tax Collector Office has been moved to the Front of the building. Please use front door.

Property description(s): 13-5-6

PENALTY SCHEDULE	Penalty/Interest	Amount	Total Due	TOTAL TAYED DIE
Due By: 01/31/2014	0.00	158.17	158.17	TOTAL TAXES DUE
02/28/2014	1.58	158.17	159.75	
03/31/2014	3.16	158.17	161.33	

\$158.17

Apply For Third Party Notification By: 11/30/2014

CHECK BOX [] AND RETURN ENTIRE BILL FOR RECEIPT

Bill No. 001309 2014 TOWN & COUNTY TAXES 042200 29.002-1-16.14 RECEIVER'S STUB Ashford Town of: Pay By: 01/31/2014 Bank Code C 0.00 158.17 158.17 School: West Valley Central 02/28/2014 1.58 158.17 159.75 Property Address: TOTAL TAXES DUE Nys Rte 240 03/31/2014 158.17 161.33 3.16 \$158.17

West Valley Crystal Wate Co Inc

PO Box 35

Springville, NY 14141



* For Fiscal Year 01/01/2014 to 12/31/2014

* Warrant Date 12/11/2013

Bill No. Sequence No.

001325 1207

Page No.

1207 1 of 1

MAKE CHECKS PAYABLE TO:

Patricia R Dashnaw, Tax Coll PO Box 306

West Valley, NY 14171

716-942-6016 ext 8

TO PAY IN PERSON

Mar Tu 8-2 Th 12-5

Ashford Community Center 9377 Route 240 West Valley Jan Tu/Th 8-5 W 5-7 Sat 9-11 Feb Tu 8-2 Th 12-5

Widrig Christopher 5888 Ashford Hollow Rd West Valley, NY 14171

SWIS S/B/L ADDRESS & LEGAL DESCRIPTION & CK DIGIT

042200 29.001-2-3.3

Address: Ashford Hollow Rd

Town of: Ashford

School: West Valley Central

NYS Tax & Finance School District Code:

26,500

62.00

42,742

835 - Cable tv **Roll Sect.** 1

Parcel Acreage: 1.95 Account No. 1332 Bank Code C

Estimated State Aid:

CNTY 19,991,024

TOWN 144,476

PROPERTY TAXPAYER'S BILL OF RIGHTS

The Total Assessed Value of this property is:

The Uniform Percentage of Value used to establish assessments in your municipality was: The assessor estimates the Full Market Value of this property as of July 1, 2012 was:

If you feel your assessment is too high, you have the right to seek a reduction in the future. For further information, please talk to your assessor or go to www.cattco.org/real_property. Please note that the period for filing complaints on the above assessment has passed.

Exemption Value Tax Purpose Full Value Estimate Exemption Value Tax Purpose Full Value Estimate

PROPERTY TAXES <u>Taxing Purpose</u>		Total Tax Levy	% Change From <u>Prior Year</u>	Taxable Assessed Value or Units	Rates per \$1000 or per Unit	Tax Amount
County Tax - 2014		1,022,579	5.0	26,500.00	13.406789	355.28
Medicaid		600,078	-2.0	26,500.00	7.867488	208.49
Town Tax - 2014		414,872	36.5	26,500.00	5.419489	143.62
School Relevy						1,122.61
West Valley Fire	TOTAL	167,093	0.0	26,500.00	2.094571	55.51
If 65 or over, and this i	s your primar	y residence, you may be				
11 11 1 0 0 0 01 1		** 1 1 0/4				

eligible for a Sr. Citizen exemption. You must apply by 3/1. For more information, call your assessor at 716/942-6016

Town Clerk/Tax Collector Office has been moved to the Front of the building. Please use front door.

Taxes from one or more prior levies remain due and owing as of 12/10/12. For payment information contact the County Treasurers

Office at 716/701-3296 or 716/938-2290.

Property description(s): LOC UNKNOWN6 1.000 WEST VALLEY LAND & BUILDING

PENALTY SCHEDULE	Penalty/Interest	Amount	Total Due	TOTAL TAVECDUE
Due By: 01/31/2014	0.00	1,885.51	1,885.51	TOTAL TAXES DUE
02/28/2014	18.86	1,885.51	1,904.37	
03/31/2014	37.71	1,885.51	1,923.22	

\$1,885.51

** Prior Taxes Due **

Apply For Third Party Notification By: 11/30/2014



Taxes paid by _____CA CH

CHECK BOX [] AND RETURN ENTIRE BILL FOR RECEIPT

		20	14 TOWN & COUN	NTY TAXI	ES		Bill No.	001325
Town of:	Ashford		RECEIVER'S STU	В			042200	29.001-2-3.3
School:	West Valley Central	Pay By:	01/31/2014	0.00	1,885.51	1,885.51	Bank Code	C
Property Address:	Ashford Hollow Rd		02/28/2014	8.86	1,885.51	1,904.37	TOTAL T	AXES DUE
			03/31/2014 3	7.71	1,885.51	1,923.22		\$1,885.51

Widrig Christopher 5888 Ashford Hollow Rd West Valley, NY 14171

* For Fiscal Year 01/01/2014 to 12/31/2014

* Warrant Date 12/11/2013

Bill No. Sequence No.

001388

Page No.

1208 1 of 1

MAKE CHECKS PAYABLE TO:

Patricia R Dashnaw, Tax Coll PO Box 306

716-942-6016 ext 8

West Valley, NY 14171

TO PAY IN PERSON

Ashford Community Center 9377 Route 240 West Valley Jan Tu/Th 8-5 W 5-7 Sat 9-11 Feb Tu 8-2 Th 12-5 Mar Tu 8-2 Th 12-5

Zvnczak Aaron 274 Castlebury Dr Columbia, SC 29229

SWIS S/B/L ADDRESS & LEGAL DESCRIPTION & CK DIGIT

29.001-1-21 042200

Address: 9243 Bobseine Rd

Town of: Ashford

West Valley Central School:

NYS Tax & Finance School District Code:

1.900

62.00

3,065

314 - Rural vac<10 Roll Sect. 1 **Parcel Dimensions:** 50.00 X 280.00

Account No. 0883 **Bank Code** C

Estimated State Aid:

CNTY 19,991,024

TOWN 144,476

PROPERTY TAXPAYER'S BILL OF RIGHTS

The Total Assessed Value of this property is:

The Uniform Percentage of Value used to establish assessments in your municipality was: The assessor estimates the Full Market Value of this property as of July 1, 2012 was:

If you feel your assessment is too high, you have the right to seek a reduction in the future. For further information, please talk to your assessor or go to www.cattco.org/real_property. Please note that the period for filing complaints

on the above assessment has passed.

Exemption	Value	Tax Purpose	Full Value Estimate	Exemption	Value	Tax Purpose	Full Value Estimate
Exchiption	v aruc	Tux Turpose	I dii value Estillate	Excliption	v aruc	Tax Turpose	Tull value Estillate

PROPERTY TAXES Taxing Purpose	Total Tax		% Change From Prior Year	Taxable Assessed Value or Units	Rates per \$1000 or per Unit	Tax Amount
Turing Turpose	10111111	ELLY	THOI TELL		or per cine	Tun minount
County Tax - 2014	1,0	22,579	5.0	1,900.00	13.406789	25.47
Medicaid	6	00,078	-2.0	1,900.00	7.867488	14.95
Town Tax - 2014	4	14,872	36.5	1,900.00	5.419489	10.30
West Valley Fire	TOTAL 1	67,093	0.0	1,900.00	2.094571	3.98
If 65 or over, and this is	s your primary residence, y	ou may be				
eligible for a Sr. Citizer	n exemption. You must ap	ply by 3/1.				
For more information, o	call your assessor at 716/94	42-6016				
Town Clerk/Tax Collector Office has been moved to the						
Front of the building. P	lease use front door.					

PENALTY SCHEDULE	Penalty/Interest	Amount	Total Due	TOTAL TAXES DUE	\$54.70
Due By: 01/31/2014	0.00	54.70	54.70	IOIAL IAXES DUE	φ 54. /0
02/28/2014	0.55	54.70	55.25		
03/31/2014	1.09	54.70	55 79		

Apply For Third Party Notification By: 11/30/2014

CHECK BOX [] AND RETURN ENTIRE BILL FOR RECEIPT

Bill No. 001388 2014 TOWN & COUNTY TAXES 042200 29.001-1-21 RECEIVER'S STUB Ashford Town of: Pay By: 01/31/2014 Bank Code C 0.00 54.70 54.70 School: West Valley Central 02/28/2014 0.55 54.70 55.25 Property Address: 9243 Bobseine Rd TOTAL TAXES DUE 03/31/2014 1.09 54.70 55.79 \$54.70

Zynczak Aaron 274 Castlebury Dr Columbia, SC 29229



* For Fiscal Year 01/01/2014 to 12/31/2014

* Warrant Date 12/11/2013

Bill No. Sequence No.

000399

1209

Page No. 1 of 1

MAKE CHECKS PAYABLE TO:

Patricia R Dashnaw, Tax Coll

West Valley, NY 14171

716-942-6016 ext 8

PO Box 306

TO PAY IN PERSON

Ashford Community Center 9377 Route 240 West Valley Jan Tu/Th 8-5 W 5-7 Sat 9-11

Feb Tu 8-2 Th 12-5 Mar Tu 8-2 Th 12-5

Fisher Alan M

10253 N Connoisarauley Rd West Valley, NY 14171

SWIS S/B/L ADDRESS & LEGAL DESCRIPTION & CK DIGIT

042200 19.001-2-26

Address: 10253 N N Connoisarauley Rd N

Town of: Ashford

Griffith Institute **School:**

NYS Tax & Finance School District Code:

68,100

62.00

109.839

260 - Seasonal res Roll Sect. 1

Parcel Acreage: 1.20 Account No. 0460 **Bank Code** 17

Estimated State Aid:

CNTY 19,991,024

TOWN 144,476

PROPERTY TAXPAYER'S BILL OF RIGHTS

The Total Assessed Value of this property is:

For more information, call your assessor at 716/942-6016 Town Clerk/Tax Collector Office has been moved to the

The Uniform Percentage of Value used to establish assessments in your municipality was:

The assessor estimates the Full Market Value of this property as of July 1, 2012 was:

If you feel your assessment is too high, you have the right to seek a reduction in the future. For further information, please talk to your assessor or go to www.cattco.org/real_property. Please note that the period for filing complaints on the above assessment has passed.

Value Tax Purpose Full Value Estimate Value Exemption Exemption Tax Purpose Full Value Estimate

PROPERTY TAXES	<u>3</u>		% Change From	Taxable Assessed Value or Units	Rates per \$1000	
Taxing Purpose		Total Tax Levy	Prior Year		or per Unit	Tax Amount
County Tax - 2014		1,022,579	5.0	68,100.00	13.406789	913.00
Medicaid		600,078	-2.0	68,100.00	7.867488	535.78
Town Tax - 2014		414,872	36.5	68,100.00	5.419489	369.07
West Valley Fire	TOTAL	167,093	0.0	68,100.00	2.094571	142.64
If 65 or over, and this is your primary residence, you may be						
eligible for a Sr. Citize	en exemption.	You must apply by 3/1.				

Property description(s): 11 06 07

Front of the building. Please use front door.

PENALTY SCHEDULE	Penalty/Interest	Amount	Total Due
Due By: 01/31/2014	0.00	1,960.49	1,960.49
02/28/2014	19.60	1,960.49	1,980.09
03/31/2014	39.21	1,960.49	1,999.70

TOTAL TAXES DUE

39.21

\$1,960.49

000399

\$1,960.49

19.001-2-26

17

Apply For Third Party Notification By: 11/30/2014

1,999.70

CHECK BOX [] AND RETURN ENTIRE BILL FOR RECEIPT

Bill No. 2014 TOWN & COUNTY TAXES 042200 RECEIVER'S STUB Ashford Town of: Pay By: 01/31/2014 Bank Code 0.00 1,960,49 1.960.49 School: Griffith Institute 02/28/2014 19.60 1,960.49 1,980.09 Property Address: TOTAL TAXES DUE 10253 N N Connoisarauley Rd N

03/31/2014

Fisher Alan M 10253 N Connoisarauley Rd West Valley, NY 14171



1,960.49

* For Fiscal Year 01/01/2014 to 12/31/2014

* Warrant Date 12/11/2013

Bill No. Sequence No.

000530

Page No.

1210 1 of 1

MAKE CHECKS PAYABLE TO:

Patricia R Dashnaw, Tax Coll

PO Box 306

716-942-6016 ext 8

West Valley, NY 14171

TO PAY IN PERSON

Mar Tu 8-2 Th 12-5

Ashford Community Center 9377 Route 240 West Valley Jan Tu/Th 8-5 W 5-7 Sat 9-11 Feb Tu 8-2 Th 12-5

Grover Rodney Alan 9210 Rte 219

West Valley, NY 14171

SWIS S/B/L ADDRESS & LEGAL DESCRIPTION & CK DIGIT

042200 28.007-1-8 Address: 9210 Us Rte 219

Town of: Ashford

School: West Valley Central

NYS Tax & Finance School District Code:

92,800

210 - 1 Family Res Roll Sect. 1

Parcel Acreage: 1.22 Account No. 0257

Account No. 0257 **Bank Code** 003

Estimated State Aid:

CNTY 19,991,024

TOWN 144,476

PROPERTY TAXPAYER'S BILL OF RIGHTS

The Total Assessed Value of this property is:

The **Uniform Percentage of Value** used to establish assessments in your municipality was: 62.00

The assessor estimates the **Full Market Value** of this property **as of July 1, 2012 was:** 149,677

If you feel your assessment is too high, you have the right to seek a reduction in the future. For further information, please talk to your assessor or go to www.cattco.org/real_property. Please note that the period for filing complaints

on the above assessment has passed.

eligible for a Sr. Citizen exemption. You must apply by 3/1. For more information, call your assessor at 716/942-6016 Town Clerk/Tax Collector Office has been moved to the

<u>Exemption</u> <u>Value Tax Purpose</u> <u>Full Value Estimate</u> <u>Exemption</u> <u>Value Tax Purpose</u> <u>Full Value Estimate</u>

PROPERTY TAXES <u>Taxing Purpose</u>	<u>Total Tax Levy</u>	% Change From <u>Prior Year</u>	Taxable Assessed Value or Units	Rates per \$1000 or per Unit	Tax Amount
County Tax - 2014	1,022,579	5.0	92,800.00	13.406789	1,244.15
Medicaid	600,078	-2.0	92,800.00	7.867488	730.10
Town Tax - 2014	414,872	36.5	92,800.00	5.419489	502.93
West Valley Fire TOT	AL 167,093	0.0	92,800.00	2.094571	194.38
Ashford Light TOT	AL 2,311	0.0	92,800.00	.560332	52.00
If 65 or over, and this is you	primary residence, you may be				

Property description(s): 54 05 06

Front of the building. Please use front door.

PENALTY SCHEDULE	Penalty/Interest	<u>Amount</u>	Total Due
Due By: 01/31/2014	0.00	2,723.56	2,723.56
02/28/2014	27.24	2,723.56	2,750.80
03/31/2014	54.47	2,723,56	2,778.03

TOTAL TAXES DUE

\$2,723.56

Apply For Third Party Notification By: 11/30/2014

Taxes paid by _____CA CH

CHECK BOX [] AND RETURN ENTIRE BILL FOR RECEIPT

Bill No. 2014 TOWN & COUNTY TAXES 000530 042200 RECEIVER'S STUB 28.007-1-8 Ashford Town of: Pay By: 01/31/2014 Bank Code 003 0.00 2,723,56 2,723.56 School: West Valley Central 02/28/2014 27.24 2,723.56 2,750.80 Property Address: 9210 Us Rte 219 TOTAL TAXES DUE 03/31/2014 54.47 2,723.56 2,778.03 \$2,723.56

Grover Rodney Alan 9210 Rte 219 West Valley, NY 14171



* For Fiscal Year 01/01/2014 to 12/31/2014

* Warrant Date 12/11/2013

Bill No. Sequence No.

000218

Page No.

1211 1 of 1

MAKE CHECKS PAYABLE TO:

Patricia R Dashnaw, Tax Coll PO Box 306

West Valley, NY 14171

716-942-6016 ext 8

TO PAY IN PERSON

Ashford Community Center 9377 Route 240 West Valley Jan Tu/Th 8-5 W 5-7 Sat 9-11

Feb Tu 8-2 Th 12-5 Mar Tu 8-2 Th 12-5

Cole Wade J Cole Dianne K 5058 Canada Hill Rd Machias My, 14101

SWIS S/B/L ADDRESS & LEGAL DESCRIPTION & CK DIGIT

29.004-1-8.4 042200

Address: 5058 Canada Hill Rd

Town of: Ashford

School: West Valley Central

NYS Tax & Finance School District Code:

100,000

62.00

240 - Rural res Roll Sect. 1

Parcel Acreage: 49.60 Account No. 1448 **Bank Code** 005

Estimated State Aid:

CNTY 19,991,024

TOWN 144,476

PROPERTY TAXPAYER'S BILL OF RIGHTS

The Total Assessed Value of this property is:

For more information, call your assessor at 716/942-6016 Town Clerk/Tax Collector Office has been moved to the

Front of the building. Please use front door.

The Uniform Percentage of Value used to establish assessments in your municipality was: The assessor estimates the Full Market Value of this property as of July 1, 2012 was:

161.290 If you feel your assessment is too high, you have the right to seek a reduction in the future. For further information,

please talk to your assessor or go to www.cattco.org/real_property. Please note that the period for filing complaints on the above assessment has passed.

Value Tax Purpose Full Value Estimate Value Exemption Exemption Tax Purpose Full Value Estimate

PROPERTY TAXES	<u>S</u>		% Change From	Taxable Assessed Value or Units	Rates per \$1000		
Taxing Purpose		Total Tax Levy	Prior Year		<u>or per Unit</u>	Tax Amount	
County Tax - 2014		1,022,579	5.0	100,000.00	13.406789	1,340.68	
Medicaid		600,078	-2.0	100,000.00	7.867488	786.75	
Town Tax - 2014		414,872	36.5	100,000.00	5.419489	541.95	
West Valley Fire	TOTAL	167,093	0.0	100,000.00	2.094571	209.46	
If 65 or over, and this is your primary residence, you may be							
eligible for a Sr. Citizen exemption. You must apply by 3/1.							

Property description(s): 4-5-6

Penalty/Interest	<u>Amount</u>	Total Due
0.00	2,878.84	2,878.84
28.79	2,878.84	2,907.63
57.58	2,878.84	2,936.42
	0.00 28.79	0.00 2,878.84 28.79 2,878.84

TOTAL TAXES DUE

\$2,878.84

Apply For Third Party Notification By: 11/30/2014

CHECK BOX [] AND RETURN ENTIRE BILL FOR RECEIPT

Bill No. 000218 2014 TOWN & COUNTY TAXES 042200 29.004-1-8.4 RECEIVER'S STUB Ashford Town of: Pay By: 01/31/2014 Bank Code 005 0.00 2,878,84 2.878.84 School: West Valley Central 02/28/2014 28.79 2,878.84 2,907.63 Property Address: 5058 Canada Hill Rd TOTAL TAXES DUE 03/31/2014 57.58 2,878.84 2,936.42 \$2,878.84

Cole Wade J Cole Dianne K 5058 Canada Hill Rd Machias My, 14101



* For Fiscal Year 01/01/2014 to 12/31/2014

* Warrant Date 12/11/2013

Bill No. Sequence No.

000988

Page No.

1212 1 of 1

MAKE CHECKS PAYABLE TO:

Patricia R Dashnaw, Tax Coll PO Box 306

West Valley, NY 14171

716-942-6016 ext 8

TO PAY IN PERSON

Ashford Community Center 9377 Route 240 West Valley Jan Tu/Th 8-5 W 5-7 Sat 9-11

Feb Tu 8-2 Th 12-5 Mar Tu 8-2 Th 12-5

Pickop Shirley A Ignatowski Christopher L 8881 Hebdon Rd West Valley, NY 14171

SWIS S/B/L ADDRESS & LEGAL DESCRIPTION & CK DIGIT

29.003-1-22.4 042200 Address: 8881 Hebdon Rd

Town of: Ashford

West Valley Central School:

NYS Tax & Finance School District Code:

47,000

62.00

75.806

210 - 1 Family Res Roll Sect. 1

Parcel Acreage: 7.85 Account No. 1488 **Bank Code** 005

Estimated State Aid:

CNTY 19,991,024

TOWN 144,476

PROPERTY TAXPAYER'S BILL OF RIGHTS

The Total Assessed Value of this property is:

The Uniform Percentage of Value used to establish assessments in your municipality was: The assessor estimates the Full Market Value of this property as of July 1, 2012 was:

If you feel your assessment is too high, you have the right to seek a reduction in the future. For further information, please talk to your assessor or go to www.cattco.org/real_property. Please note that the period for filing complaints

on the above assessment has passed.

For more information, call your assessor at 716/942-6016 Town Clerk/Tax Collector Office has been moved to the

Front of the building. Please use front door.

Value Tax Purpose Full Value Estimate Value Exemption Exemption Tax Purpose Full Value Estimate

PROPERTY TAXE	<u>S</u>		% Change From	Taxable Assessed Value or Units	Rates per \$1000		
Taxing Purpose		Total Tax Levy	Prior Year		or per Unit	Tax Amount	
County Tax - 2014		1,022,579	5.0	47,000.00	13.406789	630.12	
Medicaid		600,078	-2.0	47,000.00	7.867488	369.77	
Town Tax - 2014		414,872	36.5	47,000.00	5.419489	254.72	
West Valley Fire	TOTAL	167,093	0.0	47,000.00	2.094571	98.44	
If 65 or over, and this is your primary residence, you may be							
eligible for a Sr. Citizen exemption. You must apply by 3/1.							

Property description(s): 36-5-6

Penaity/Interest	<u>Amount</u>	1 otal Due
0.00	1,353.05	1,353.05
13.53	1,353.05	1,366.58
27.06	1,353.05	1,380.11
	0.00 13.53	0.00 1,353.05 13.53 1,353.05

TOTAL TAXES DUE

\$1,353.05

Apply For Third Party Notification By: 11/30/2014

CHECK BOX [] AND RETURN ENTIRE BILL FOR RECEIPT

Bill No. 000988 2014 TOWN & COUNTY TAXES 042200 29.003-1-22.4 RECEIVER'S STUB Ashford Town of: Pay By: 01/31/2014 Bank Code 005 0.00 1.353.05 1,353.05 School: West Valley Central 02/28/2014 13.53 1,353.05 1,366.58 Property Address: 8881 Hebdon Rd TOTAL TAXES DUE 03/31/2014 27.06 1,353.05 1,380.11 \$1,353.05

Pickop Shirley A Ignatowski Christopher L 8881 Hebdon Rd West Valley, NY 14171



* For Fiscal Year 01/01/2014 to 12/31/2014

* Warrant Date 12/11/2013

Bill No. Sequence No.

000721

1213

Page No. 1 of 1

MAKE CHECKS PAYABLE TO:

Patricia R Dashnaw, Tax Coll PO Box 306

West Valley, NY 14171

716-942-6016 ext 8

TO PAY IN PERSON

Ashford Community Center 9377 Route 240 West Valley Jan Tu/Th 8-5 W 5-7 Sat 9-11 Feb Tu 8-2 Th 12-5

Mar Tu 8-2 Th 12-5

Kowalik Richard Kowalik Judith 6637 Schwartz Rd West Valley, NY 14171

SWIS S/B/L ADDRESS & LEGAL DESCRIPTION & CK DIGIT

10.004-1-29.8 042200 Address: 6637 Schwartz Rd

Town of: Ashford

Griffith Institute School:

NYS Tax & Finance School District Code:

82,500

62.00

133.065

210 - 1 Family Res Roll Sect. 1

Parcel Acreage: 5.05 Account No. 1110 **Bank Code** 012

Estimated State Aid:

CNTY 19,991,024

TOWN 144,476

PROPERTY TAXPAYER'S BILL OF RIGHTS

The Total Assessed Value of this property is:

The Uniform Percentage of Value used to establish assessments in your municipality was: The assessor estimates the Full Market Value of this property as of July 1, 2012 was:

If you feel your assessment is too high, you have the right to seek a reduction in the future. For further information, please talk to your assessor or go to www.cattco.org/real_property. Please note that the period for filing complaints

on the above assessment has passed.

Exemption	Value	Tax Purpose	Full Value Estimate	Exemption	Value	Tax Purpose	Full Value Estimate
Exchiption	v aruc	Tux Turpose	I dii value Estillate	Excliption	v aruc	Tax Turpose	Tull value Estillate

PROPERTY TAXES			% Change From	Taxable Assessed Value or Units	Rates per \$1000	
Taxing Purpose	<u>To</u>	otal Tax Levy	Prior Year		or per Unit	Tax Amount
County Tax - 2014		1,022,579	5.0	82,500.00	13.406789	1,106.06
Medicaid		600,078	-2.0	82,500.00	7.867488	649.07
Town Tax - 2014		414,872	36.5	82,500.00	5.419489	447.11
West Valley Fire	TOTAL	167,093	0.0	82,500.00	2.094571	172.80
If 65 or over, and this	is your primary resi	dence, you may be				
eligible for a Sr. Citize	en exemption. You	must apply by 3/1.				
For more information, call your assessor at 716/942-6016						
Town Clerk/Tax Collector Office has been moved to the						
Front of the building.	Please use front doo	r.				

Property description(s): 74 06 06

Penaity/Interest	<u>Amount</u>	<u> 1 otai Due</u>
0.00	2,375.04	2,375.04
23.75	2,375.04	2,398.79
47.50	2,375.04	2,422.54
	0.00 23.75	0.00 2,375.04 23.75 2,375.04

TOTAL TAXES DUE

\$2,375.04

Apply For Third Party Notification By: 11/30/2014

CHECK BOX [] AND RETURN ENTIRE BILL FOR RECEIPT

Bill No. 000721 2014 TOWN & COUNTY TAXES 042200 10.004-1-29.8 RECEIVER'S STUB Ashford Town of: Pay By: 01/31/2014 Bank Code 012 0.00 2,375.04 2,375.04 School: Griffith Institute 02/28/2014 23.75 2,375.04 2,398.79 Property Address: 6637 Schwartz Rd TOTAL TAXES DUE 03/31/2014 47.50 2,375.04 2,422.54 \$2,375.04

Kowalik Richard Kowalik Judith 6637 Schwartz Rd West Valley, NY 14171



* For Fiscal Year 01/01/2014 to 12/31/2014

* Warrant Date 12/11/2013

Bill No. Sequence No.

000740

1214

Page No. 1 of 1

MAKE CHECKS PAYABLE TO:

Patricia R Dashnaw, Tax Coll PO Box 306

West Valley, NY 14171

716-942-6016 ext 8

TO PAY IN PERSON

Ashford Community Center 9377 Route 240 West Valley Jan Tu/Th 8-5 W 5-7 Sat 9-11 Feb Tu 8-2 Th 12-5

Mar Tu 8-2 Th 12-5

Kucewicz Sigmund S Jr Kucewicz Kellee A 6743 Schwartz Rd West Valley, NY 14717

SWIS S/B/L ADDRESS & LEGAL DESCRIPTION & CK DIGIT

10.004-1-29.6 042200

Address: 6743 Schwartz Rd

Town of: Ashford

Griffith Institute School:

NYS Tax & Finance School District Code:

94,400

62.00

240 - Rural res Roll Sect. 1

Parcel Acreage: 10.70 Account No. 1109 **Bank Code** 012

Estimated State Aid:

CNTY 19,991,024

TOWN 144,476

PROPERTY TAXPAYER'S BILL OF RIGHTS

The Total Assessed Value of this property is:

The Uniform Percentage of Value used to establish assessments in your municipality was: The assessor estimates the Full Market Value of this property as of July 1, 2012 was:

152,258 If you feel your assessment is too high, you have the right to seek a reduction in the future. For further information, please talk to your assessor or go to www.cattco.org/real_property. Please note that the period for filing complaints

on the above assessment has passed.

Value Tax Purpose Full Value Estimate Value Exemption Exemption Tax Purpose Full Value Estimate

PROPERTY TAXES Taxing Purpose		Total Tax Levy	% Change From <u>Prior Year</u>	Taxable Assessed Value or Units	Rates per \$1000 or per Unit	Tax Amount
County Tax - 2014		1,022,579	5.0	94,400.00	13.406789	1,265.60
Medicaid		600,078	-2.0	94,400.00	7.867488	742.69
Town Tax - 2014		414,872	36.5	94,400.00	5.419489	511.60
West Valley Fire	TOTAL	167,093	0.0	94,400.00	2.094571	197.73
If 65 or over, and this is your primary residence, you may be						
eligible for a Sr. Citize	en evemption	You must apply by 3/1				

eligible for a Sr. Citizen exemption. You must apply by 3/1. For more information, call your assessor at 716/942-6016 Town Clerk/Tax Collector Office has been moved to the Front of the building. Please use front door.

Property description(s): 74 06 06

PENALTY SCHEDULE	Penalty/Interest	Amount	Total Due	TOTAL TAVECDIE
Due By: 01/31/2014	0.00	2,717.62	2,717.62	TOTAL TAXES DUE
02/28/2014	27.18	2,717.62	2,744.80	
03/31/2014	54.35	2,717.62	2,771.97	

\$2,717.62

Apply For Third Party Notification By: 11/30/2014

CHECK BOX [] AND RETURN ENTIRE BILL FOR RECEIPT

Bill No. 000740 2014 TOWN & COUNTY TAXES 042200 10.004-1-29.6 RECEIVER'S STUB Ashford Town of: Pay By: 01/31/2014 Bank Code 012 0.00 2,717.62 2,717.62 School: Griffith Institute 02/28/2014 27.18 2,717.62 2,744.80 Property Address: TOTAL TAXES DUE 6743 Schwartz Rd 03/31/2014 54.35 2,771.97 2.717.62 \$2,717.62

Kucewicz Sigmund S Jr Kucewicz Kellee A 6743 Schwartz Rd West Valley, NY 14717



* For Fiscal Year 01/01/2014 to 12/31/2014

* Warrant Date 12/11/2013

Bill No. Sequence No.

000780 1215

nence No. 1215 Page No. 1 of 1

MAKE CHECKS PAYABLE TO:

Patricia R Dashnaw, Tax Coll

PO Box 306 West Valley, NY 14171

716-942-6016 ext 8

TO PAY IN PERSON
Ashford Community Center

9377 Route 240 West Valley Jan Tu/Th 8-5 W 5-7 Sat 9-11

Feb Tu 8-2 Th 12-5 Mar Tu 8-2 Th 12-5

Luvender William P Joyce

10091 Rte 219

West Valley, NY 14171

SWIS S/B/L ADDRESS & LEGAL DESCRIPTION & CK DIGIT

042200 19.002-1-4.10

Address: 10091 Us Rte 219

Town of: Ashford

School: West Valley Central

NYS Tax & Finance School District Code:

72,300

62.00

116,613

210 - 1 Family Res Roll Sect. 1

Parcel Acreage: 4.00 Account No. 1239 Bank Code 012

Estimated State Aid:

CNTY 19,991,024

TOWN 144,476

PROPERTY TAXPAYER'S BILL OF RIGHTS

The Total Assessed Value of this property is:

Town Clerk/Tax Collector Office has been moved to the

Front of the building. Please use front door.

The Uniform Percentage of Value used to establish assessments in your municipality was:

The assessor estimates the Full Market Value of this property as of July 1, 2012 was:

The assessor estimates the Full Market Value of this property as of July 1, 2012 was:

If you feel your assessment is too high, you have the right to seek a reduction in the future. For further information, please talk to your assessor or go to www.cattco.org/real_property. Please note that the period for filing complaints on the above assessment has passed.

 Exemption
 Value
 Tax Purpose
 Full Value Estimate
 Exemption
 Value
 Tax Purpose
 Full Value Estimate

 Cvet C/t
 12,400 COUNTY/TOWN
 20,000
 Dvet C/t
 24,800 COUNTY/TOWN
 40,000

PROPERTY TAXES Taxing Purpose	Total Tax Levy	% Change From <u>Prior Year</u>	Taxable Assessed Value or Units	Rates per \$1000 or per Unit	Tax Amount	
County Tax - 2014	1,022,579	5.0	35,100.00	13.406789	470.58	
Medicaid	600,078	-2.0	35,100.00	7.867488	276.15	
Town Tax - 2014	414,872	36.5	35,100.00	5.419489	190.22	
West Valley Fire TOTAL	167,093	0.0	72,300.00	2.094571	151.44	
If 65 or over, and this is your primary residence, you may be						
eligible for a Sr. Citizen exemption. You must apply by 3/1.						
For more information, call your assessor at 716/942-6016						

Property description(s): 01 06 07

PENALIT S	CHEDULE :	renaity/interest	Amount	Total Due
Due By: 01/	31/2014	0.00	1,088.39	1,088.39
02/	28/2014	10.88	1,088.39	1,099.27
03/	31/2014	21.77	1,088.39	1,110.16

TOTAL TAXES DUE

\$1,088.39

Apply For Third Party Notification By: 11/30/2014

Taxes paid by _____CA CF

CHECK BOX [] AND RETURN ENTIRE BILL FOR RECEIPT

Bill No. 000780 2014 TOWN & COUNTY TAXES 042200 19.002-1-4.10 RECEIVER'S STUB Ashford Town of: Pay By: 01/31/2014 Bank Code 012 0.00 1.088.39 1.088.39 School: West Valley Central 02/28/2014 10.88 1,088.39 1,099.27 Property Address: 10091 Us Rte 219 TOTAL TAXES DUE 03/31/2014 1,088.39 1,110.16 21.77 \$1,088.39

Luvender William P Joyce 10091 Rte 219 West Valley, NY 14171



* For Fiscal Year 01/01/2014 to 12/31/2014

* Warrant Date 12/11/2013

Bill No. Sequence No.

000782

Page No.

1216 1 of 1

SWIS S/B/L ADDRESS & LEGAL DESCRIPTION & CK DIGIT MAKE CHECKS PAYABLE TO: TO PAY IN PERSON

Patricia R Dashnaw, Tax Coll

PO Box 306 West Valley, NY 14171

716-942-6016 ext 8

Ashford Community Center 9377 Route 240 West Valley Jan Tu/Th 8-5 W 5-7 Sat 9-11 Feb Tu 8-2 Th 12-5

Mar Tu 8-2 Th 12-5

Lux Robert Lux Linda S 10711 Nys Rte 240

West Valley, NY 14171

PROPERTY TAXPAYER'S BILL OF RIGHTS

The Total Assessed Value of this property is:

11.003-2-18.5 042200 Address: 10711 Nys Rte 240

Town of: Ashford

Griffith Institute School: NYS Tax & Finance School District Code:

240 - Rural res Roll Sect. 1

Parcel Acreage: 36.20 Account No. 1607 **Bank Code** 012

Estimated State Aid:

CNTY 19,991,024 TOWN 144,476

80,700

The Uniform Percentage of Value used to establish assessments in your municipality was: 62.00 The assessor estimates the Full Market Value of this property as of July 1, 2012 was: 130.161

If you feel your assessment is too high, you have the right to seek a reduction in the future. For further information, please talk to your assessor or go to www.cattco.org/real_property. Please note that the period for filing complaints on the above assessment has passed.

Value Tax Purpose Full Value Estimate Value Exemption Exemption Tax Purpose Full Value Estimate Ag Dist 7,419 CO/TOWN/SCH 11,966

PROPERTY TAXES <u>Taxing Purpose</u>	Total Tax Levy	% Change From <u>Prior Year</u>	Taxable Assessed Value or Units	Rates per \$1000 or per Unit	Tax Amount
County Tax - 2014	1,022,579	5.0	73,281.00	13.406789	982.46
Medicaid	600,078	-2.0	73,281.00	7.867488	576.54
Town Tax - 2014	414,872	36.5	73,281.00	5.419489	397.15
If 65 or over, and this is your prin	nary residence, you may be				
eligible for a Sr. Citizen exemptio	on. You must apply by 3/1.				
For more information, call your as	ssessor at 716/942-6016				

MAY BE SUBJECT TO PAYMENT UNDER AG DIST LAW UNTIL 2017

Town Clerk/Tax Collector Office has been moved to the

Front of the building. Please use front door.

Property description(s): 57-6-6

PENALTY SCHEDULE	Penalty/Interest	Amount	Total Due	TOTAL TAXES DIE
Due By: 01/31/2014	0.00	1,956.15	1,956.15	TOTAL TAXES DUE
02/28/2014	19.56	1,956.15	1,975.71	
03/31/2014	39.12	1,956.15	1,995.27	

\$1,956.15

Apply For Third Party Notification By: 11/30/2014

CHECK BOX [] AND RETURN ENTIRE BILL FOR RECEIPT

Bill No. 000782 2014 TOWN & COUNTY TAXES 042200 11.003-2-18.5 RECEIVER'S STUB Ashford Town of: Pay By: 01/31/2014 Bank Code 012 0.00 1.956.15 1.956.15 School: Griffith Institute 02/28/2014 19.56 1,956.15 1,975.71 Property Address: TOTAL TAXES DUE 10711 Nys Rte 240 03/31/2014 39.12 1,956.15 1,995.27 \$1,956.15

Lux Robert Lux Linda S 10711 Nvs Rte 240 West Valley, NY 14171



* For Fiscal Year 01/01/2014 to 12/31/2014

* Warrant Date 12/11/2013

Bill No. Sequence No.

000783

Page No.

1217 1 of 1

MAKE CHECKS PAYABLE TO:

Patricia R Dashnaw, Tax Coll PO Box 306

West Valley, NY 14171 716-942-6016 ext 8

TO PAY IN PERSON

Ashford Community Center 9377 Route 240 West Valley Jan Tu/Th 8-5 W 5-7 Sat 9-11 Feb Tu 8-2 Th 12-5 Mar Tu 8-2 Th 12-5

Lvnch James F 10559 Edies Rd Springville, NY 14141

SWIS S/B/L ADDRESS & LEGAL DESCRIPTION & CK DIGIT

10.004-1-39.1 042200 Address: 10559 Edies Rd Town of: Ashford Griffith Institute

School:

NYS Tax & Finance School District Code:

46,100

62.00

74.355

210 - 1 Family Res Roll Sect. 1 **Parcel Dimensions:** 250.00 X 210.00

Account No. 0586 **Bank Code** 012

Estimated State Aid:

CNTY 19,991,024

TOWN 144,476

PROPERTY TAXPAYER'S BILL OF RIGHTS

The Total Assessed Value of this property is:

The Uniform Percentage of Value used to establish assessments in your municipality was: The assessor estimates the Full Market Value of this property as of July 1, 2012 was:

If you feel your assessment is too high, you have the right to seek a reduction in the future. For further information, please talk to your assessor or go to www.cattco.org/real_property. Please note that the period for filing complaints on the above assessment has passed.

Town Clerk/Tax Collector Office has been moved to the

Front of the building. Please use front door.

Value Tax Purpose Full Value Estimate Value Exemption Exemption Tax Purpose Full Value Estimate Wvet C/t 6,915 COUNTY/TOWN 11,153

PROPERTY TAXES	<u>S</u>		% Change From	Taxable Assessed Value or Units	Rates per \$1000	
Taxing Purpose		Total Tax Levy	Prior Year		<u>or per Unit</u>	Tax Amount
County Tax - 2014		1,022,579	5.0	39,185.00	13.406789	525.35
Medicaid		600,078	-2.0	39,185.00	7.867488	308.29
Town Tax - 2014		414,872	36.5	39,185.00	5.419489	212.36
West Valley Fire	TOTAL	167,093	0.0	46,100.00	2.094571	96.56
If 65 or over, and this	is your prim	ary residence, you may be				
eligible for a Sr. Citiz	en exemption	n. You must apply by 3/1.				
For more information	, call your as	sessor at 716/942-6016				

Property description(s): 73 06 06

PENALTY SCHEDULE	Penalty/Interest	Amount	Total Due	TOTAL TAXES DIE
Due By: 01/31/2014	0.00	1,142.56	1,142.56	TOTAL TAXES DUE
02/28/2014	11.43	1,142.56	1,153.99	
03/31/2014	22.85	1,142.56	1,165.41	

\$1,142.56

Apply For Third Party Notification By: 11/30/2014

CHECK BOX [] AND RETURN ENTIRE BILL FOR RECEIPT

Bill No. 000783 2014 TOWN & COUNTY TAXES 042200 10.004-1-39.1 RECEIVER'S STUB Ashford Town of: Pay By: 01/31/2014 Bank Code 012 0.00 1.142.56 1.142.56 School: Griffith Institute 02/28/2014 11.43 1,142.56 1,153.99 Property Address: 10559 Edies Rd TOTAL TAXES DUE 03/31/2014 22.85 1,142.56 1,165.41 \$1,142.56

Lynch James F 10559 Edies Rd Springville, NY 14141



* For Fiscal Year 01/01/2014 to 12/31/2014

* Warrant Date 12/11/2013

Bill No. Sequence No.

000001

Page No.

1218 1 of 1

MAKE CHECKS PAYABLE TO:

Patricia R Dashnaw, Tax Coll PO Box 306

West Valley, NY 14171

716-942-6016 ext 8

TO PAY IN PERSON

Ashford Community Center 9377 Route 240 West Valley Jan Tu/Th 8-5 W 5-7 Sat 9-11

Feb Tu 8-2 Th 12-5 Mar Tu 8-2 Th 12-5

6557 Boberg LLC 3619 Connie Trl Blasdell, NY 14219 SWIS S/B/L ADDRESS & LEGAL DESCRIPTION & CK DIGIT

10.004-1-23.1 042200

Address: Boberg Rd Town of: Ashford

Griffith Institute School:

NYS Tax & Finance School District Code:

23,300

62.00

37.581

322 - Rural vac>10 Roll Sect. 1

Parcel Acreage: 61.95 0782

Account No. **Bank Code** 017

Estimated State Aid:

CNTY 19,991,024

TOWN 144,476

PROPERTY TAXPAYER'S BILL OF RIGHTS

The Total Assessed Value of this property is:

The Uniform Percentage of Value used to establish assessments in your municipality was:

The assessor estimates the Full Market Value of this property as of July 1, 2012 was:

If you feel your assessment is too high, you have the right to seek a reduction in the future. For further information, please talk to your assessor or go to www.cattco.org/real_property. Please note that the period for filing complaints on the above assessment has passed.

Exemption	Value	Tax Purpose	Full Value Estimate	Exemption	Value	Tax Purpose	Full Value Estimate
Exchiption	v aruc	Tux Turpose	I dii value Estillate	Excliption	v aruc	Tax Turpose	Tull value Estillate

PROPERTY TAXES	<u> </u>		% Change From	Taxable Assessed Value or Units	Rates per \$1000		
Taxing Purpose		Total Tax Levy	Prior Year		or per Unit	Tax Amount	
County Tax - 2014		1,022,579	5.0	23,300.00	13.406789	312.38	
Medicaid		600,078	-2.0	23,300.00	7.867488	183.31	
Town Tax - 2014		414,872	36.5	23,300.00	5.419489	126.27	
West Valley Fire	TOTAL	167,093	0.0	23,300.00	2.094571	48.80	
If 65 or over, and this	is your primary	residence, you may be					
eligible for a Sr. Citiz	en exemption. Y	You must apply by 3/1.					
For more information, call your assessor at 716/942-6016							
Town Clerk/Tax Collector Office has been moved to the							
Front of the building.	Please use front	door.					

Property description(s): 72/73 06 06

PENALTY SCHE	DULE Pen	alty/Interest	Amount	Total Due
Due By: 01/31/201	14	0.00	670.76	670.76
02/28/201	14	6.71	670.76	677.47
03/31/201	14	13.42	670.76	684.18

TOTAL TAXES DUE

\$670.76

Apply For Third Party Notification By: 11/30/2014



CHECK BOX [] AND RETURN ENTIRE BILL FOR RECEIPT

Bill No. 000001 2014 TOWN & COUNTY TAXES 042200 10.004-1-23.1 RECEIVER'S STUB Ashford Town of: 670.76 Bank Code 017 Pay By: 01/31/2014 0.00 670.76 School: Griffith Institute 02/28/2014 6.71 670.76 677.47 Property Address: TOTAL TAXES DUE Boberg Rd 03/31/2014 670.76 684.18 13.42 \$670.76

6557 Boberg LLC 3619 Connie Trl Blasdell, NY 14219



* For Fiscal Year 01/01/2014 to 12/31/2014

* Warrant Date 12/11/2013

Bill No. Sequence No.

000009

Page No.

1219 1 of 1

MAKE CHECKS PAYABLE TO:

Patricia R Dashnaw, Tax Coll PO Box 306

716-942-6016 ext 8

West Valley, NY 14171

TO PAY IN PERSON

Ashford Community Center 9377 Route 240 West Valley Jan Tu/Th 8-5 W 5-7 Sat 9-11 Feb Tu 8-2 Th 12-5 Mar Tu 8-2 Th 12-5

Adams David R Jr Adams Suellen M 5229 Felton Hill Rd West Valley, NY 14171

SWIS S/B/L ADDRESS & LEGAL DESCRIPTION & CK DIGIT

20.004-1-36.1 042200

Address: 5229 Felton Hill Rd

Town of: Ashford

West Valley Central School:

NYS Tax & Finance School District Code:

62.00

Roll Sect. 1 240 - Rural res

Parcel Acreage: 83.60 Account No. 0549 **Bank Code** 017

Estimated State Aid:

CNTY 19,991,024

TOWN 144,476

PROPERTY TAXPAYER'S BILL OF RIGHTS

The Total Assessed Value of this property is: 77,600 The Uniform Percentage of Value used to establish assessments in your municipality was: The assessor estimates the Full Market Value of this property as of July 1, 2012 was: 125,161

If you feel your assessment is too high, you have the right to seek a reduction in the future. For further information, please talk to your assessor or go to www.cattco.org/real_property. Please note that the period for filing complaints on the above assessment has passed.

Value Tax Purpose Full Value Estimate Value Exemption Exemption Tax Purpose Full Value Estimate

PROPERTY TAXES		% Change From	Taxable Assessed Value or Units	Rates per \$1000	
Taxing Purpose	Total Tax Levy	Prior Year		or per Unit	Tax Amount
County Tax - 2014	1,022,579	5.0	77,600.00	13.406789	1,040.37
Medicaid	600,078	-2.0	77,600.00	7.867488	610.52
Town Tax - 2014	414,872	36.5	77,600.00	5.419489	420.55
West Valley Fire TOTAL	167,093	0.0	77,600.00	2.094571	162.54
If 65 or over, and this is your primar	ry residence, you may be				
eligible for a Sr. Citizen exemption.	You must apply by 3/1.				

Front of the building. Please use front door.

For more information, call your assessor at 716/942-6016 Town Clerk/Tax Collector Office has been moved to the

Property description(s): 07/	15 05 06			
PENALTY SCHEDULE	Penalty/Interest	Amount	Total Due	TOTAL TAXES DIE
Due By: 01/31/2014	0.00	2,233.98	2,233.98	TOTAL TAXES DUE
02/28/2014	22.34	2,233.98	2,256.32	
03/31/2014	44.68	2.233.98	2.278.66	

\$2,233.98

Apply For Third Party Notification By: 11/30/2014

CHECK BOX [] AND RETURN ENTIRE BILL FOR RECEIPT

		2014 TO	WN & COUNTY T	TAXES		Bill No.	000009
Town of:	Ashford	RECE	IVER'S STUB			042200	20.004-1-36.1
School:	West Valley Central	Pay By: 01/31/20	14 0.00	2,233.98	2,233.98	Bank Cod	e 017
Property Address:	5229 Felton Hill Rd	02/28/20	14 22.34	2,233.98	2,256.32	TOTAL	TAXES DUE
		03/31/20	14 44.68	2,233.98	2,278.66		\$2,233.98

Adams David R Jr Adams Suellen M 5229 Felton Hill Rd West Valley, NY 14171



* For Fiscal Year 01/01/2014 to 12/31/2014

* Warrant Date 12/11/2013

Bill No. Sequence No.

000012 1220

Page No. 1220 1 of 1

MAKE CHECKS PAYABLE TO:

Patricia R Dashnaw, Tax Coll PO Box 306

West Valley, NY 14171

716-942-6016 ext 8

TO PAY IN PERSON

Ashford Community Center 9377 Route 240 West Valley Jan Tu/Th 8-5 W 5-7 Sat 9-11 Feb Tu 8-2 Th 12-5

Mar Tu 8-2 Th 12-5

Addison William M Addison Laura 6662 Cross Rd Springville, NY 14141

SWIS S/B/L ADDRESS & LEGAL DESCRIPTION & CK DIGIT

 042200
 19.002-1-14

 Address:
 6662 Cross Rd

 Town of:
 Ashford

 School:
 Griffith Institute

NYS Tax & Finance School District Code:

66,800

62.00

107,742

210 - 1 Family Res Roll Sect. 1 Parcel Acreage: 2.66

Account No. 0061 Bank Code 017

Estimated State Aid:

CNTY 19,991,024

TOWN 144,476

PROPERTY TAXPAYER'S BILL OF RIGHTS
The Total Assessed Value of this property is:

The Uniform Percentage of Value used to establish assessments in your municipality was:

The assessor estimates the Full Market Value of this property as of July 1, 2012 was:

If you feel your assessment is too high, you have the right to seek a reduction in the future. For further information, please talk to your assessor or go to www.cattco.org/real_property. Please note that the period for filing complaints

on the above assessment has passed.

Exemption	Value	Tax Purpose	Full Value Estimate	Exemption	Value	Tax Purpose	Full Value Estimate
Exchiption	v aruc	Tux Turpose	I dii value Estillate	Excliption	v aruc	Tax Turpose	Tull value Estillate

PROPERTY TAXES Taxing Purpose	Total Tax Levy	% Change From <u>Prior Year</u>	Taxable Assessed Value or Units	Rates per \$1000 or per Unit	Tax Amount
County Tax - 2014	1,022,579	5.0	66,800.00	13.406789	895.57
Medicaid	600,078	-2.0	66,800.00	7.867488	525.55
Town Tax - 2014	414,872	36.5	66,800.00	5.419489	362.02
West Valley Fire TOTAL	167,093	0.0	66,800.00	2.094571	139.92
If 65 or over, and this is your pr	imary residence, you may be				
eligible for a Sr. Citizen exempt	ion. You must apply by 3/1.				
For more information, call your	assessor at 716/942-6016				
Town Clerk/Tax Collector Office	e has been moved to the				

Property description(s): 72 06 06

Front of the building. Please use front door.

renaity/interest	Amount	1 otal Due	
0.00	1,923.06	1,923.06	_
19.23	1,923.06	1,942.29	
38.46	1,923.06	1,961.52	
	0.00 19.23	0.00 1,923.06 19.23 1,923.06	0.00 1,923.06 1,923.06 19.23 1,923.06 1,942.29

TOTAL TAXES DUE

\$1,923.06

Apply For Third Party Notification By: 11/30/2014

Taxes paid by _____CA CH

CHECK BOX [] AND RETURN ENTIRE BILL FOR RECEIPT

Bill No. 000012 2014 TOWN & COUNTY TAXES 042200 19.002-1-14 RECEIVER'S STUB Ashford Town of: Pay By: 01/31/2014 Bank Code 017 0.00 1.923.06 1.923.06 School: Griffith Institute 02/28/2014 19.23 1,923.06 1,942.29 6662 Cross Rd Property Address: TOTAL TAXES DUE 03/31/2014 38.46 1,923.06 1,961.52 \$1,923.06

Addison William M Addison Laura 6662 Cross Rd Springville, NY 14141



* For Fiscal Year 01/01/2014 to 12/31/2014

* Warrant Date 12/11/2013

Bill No. Sequence No.

000013

Page No.

1221 1 of 1

MAKE CHECKS PAYABLE TO:

Patricia R Dashnaw, Tax Coll PO Box 306

West Valley, NY 14171 716-942-6016 ext 8

TO PAY IN PERSON

Ashford Community Center 9377 Route 240 West Valley Jan Tu/Th 8-5 W 5-7 Sat 9-11 Feb Tu 8-2 Th 12-5 Mar Tu 8-2 Th 12-5

Adymy John J III Adymy Cindy L 4332 Westbrook Rd Bartlett, TN 38135

SWIS S/B/L ADDRESS & LEGAL DESCRIPTION & CK DIGIT

28.004-2-6 042200 Address: 8985 Us Rte 219

Town of: Ashford

West Valley Central School:

NYS Tax & Finance School District Code:

84,700

62.00

240 - Rural res Roll Sect. 1

Parcel Acreage: 10.52 Account No. 0407 **Bank Code** 017

Estimated State Aid:

CNTY 19,991,024

TOWN 144,476

PROPERTY TAXPAYER'S BILL OF RIGHTS

The Total Assessed Value of this property is:

The Uniform Percentage of Value used to establish assessments in your municipality was: The assessor estimates the Full Market Value of this property as of July 1, 2012 was: 136,613

If you feel your assessment is too high, you have the right to seek a reduction in the future. For further information, please talk to your assessor or go to www.cattco.org/real_property. Please note that the period for filing complaints

on the above assessment has passed.

Exemption	<u>Value</u>	Tax Purpose	Full Value Estimate	Exemption	Value	Tax Purpose	Full Value Estimate
------------------	--------------	-------------	---------------------	------------------	-------	-------------	---------------------

PROPERTY TAXES Taxing Purpose	Total Tax Levy	% Change From <u>Prior Year</u>	Taxable Assessed Value or Units	Rates per \$1000 or per Unit	Tax Amount		
County Tax - 2014	1,022,579	5.0	84,700.00	13.406789	1,135.56		
Medicaid	600,078	-2.0	84,700.00	7.867488	666.38		
Town Tax - 2014	414,872	36.5	84,700.00	5.419489	459.03		
West Valley Fire TOTAL	167,093	0.0	84,700.00	2.094571	177.41		
If 65 or over, and this is your p	rimary residence, you may be						
eligible for a Sr. Citizen exemption. You must apply by 3/1.							
For more information, call your assessor at 716/942-6016							
Town Clerk/Tax Collector Offi	ce has been moved to the						

Property description(s): 52/53 05 06

Front of the building. Please use front door.

PENALTY SCHEDULE	Penalty/Interest	Amount	Total Due	TOTAL TAXES DIE
Due By: 01/31/2014	0.00	2,438.38	2,438.38	TOTAL TAXES DUE
02/28/2014	24.38	2,438.38	2,462.76	
03/31/2014	48.77	2,438.38	2,487.15	

\$2,438.38

Apply For Third Party Notification By: 11/30/2014

CHECK BOX [] AND RETURN ENTIRE BILL FOR RECEIPT

Bill No. 000013 2014 TOWN & COUNTY TAXES 042200 RECEIVER'S STUB 28.004-2-6 Ashford Town of: Pay By: 01/31/2014 Bank Code 017 0.00 2,438,38 2,438.38 School: West Valley Central 02/28/2014 24.38 2,438.38 2,462.76 Property Address: 8985 Us Rte 219 TOTAL TAXES DUE 03/31/2014 48.77 2,438.38 2,487.15 \$2,438.38

Adymy John J III Adymy Cindy L 4332 Westbrook Rd Bartlett, TN 38135



* For Fiscal Year 01/01/2014 to 12/31/2014

* Warrant Date 12/11/2013

Bill No. Sequence No. Page No.

000040 1222

1 of 1

Roll Sect. 1

Full Value Estimate

352.81

136.36

48.38

145.00 X 120.00

SWIS S/B/L ADDRESS & LEGAL DESCRIPTION & CK DIGIT

West Valley Central

0230

65,100

017

NYS Tax & Finance School District Code:

5375 School St

29.011-2-42

Ashford

210 - 1 Family Res

Account No.

Bank Code

Parcel Dimensions:

042200

Address:

Town of:

School:

MAKE CHECKS PAYABLE TO: Patricia R Dashnaw, Tax Coll

PO Box 306

West Valley, NY 14171

716-942-6016 ext 8

Exemption

Town Tax - 2014

TO PAY IN PERSON Ashford Community Center 9377 Route 240 West Valley Jan Tu/Th 8-5 W 5-7 Sat 9-11

Feb Tu 8-2 Th 12-5 Mar Tu 8-2 Th 12-5

Auman Ashlev Taylor Kathleen 5375 School St West Valley, NY 14171

Value

CNTY 19,991,024 **Estimated State Aid:** TOWN 144,476

Tax Purpose

5.419489

2.094571

.743235

PROPERTY TAXPAYER'S BILL OF RIGHTS The Total Assessed Value of this property is:

The Uniform Percentage of Value used to establish assessments in your municipality was: 62.00 The assessor estimates the Full Market Value of this property as of July 1, 2012 was: 105,000

Full Value Estimate

If you feel your assessment is too high, you have the right to seek a reduction in the future. For further information, please talk to your assessor or go to www.cattco.org/real_property. Please note that the period for filing complaints

36.5

0.0

0.0

on the above assessment has passed. Value Tax Purpose

PROPERTY TAXES <u>Taxing Purpose</u>	Total Tax Levy	% Change From <u>Prior Year</u>	Taxable Assessed Value or Units	Rates per \$1000 or per Unit	Tax Amount
County Tax - 2014	1,022,579	5.0	65,100.00	13.406789	872.78
Medicaid	600,078	-2.0	65,100.00	7.867488	512.17

West Valley Fire TOTAL 167,093 West Valley Light TOTAL 9,239 If 65 or over, and this is your primary residence, you may be eligible for a Sr. Citizen exemption. You must apply by 3/1. For more information, call your assessor at 716/942-6016 Town Clerk/Tax Collector Office has been moved to the Front of the building. Please use front door.

Property description(s): 14 -05 -06

414,872

Penaity/Interest	Amount	<u> 1 otai Due</u>
0.00	1,922.50	1,922.50
19.23	1,922.50	1,941.73
38.45	1,922.50	1,960.95
	0.00 19.23	19.23 1,922.50

TOTAL TAXES DUE

Exemption

65,100.00

65,100.00

65,100.00

\$1,922.50

000040

\$1,922.50

29.011-2-42

TOTAL TAXES DUE

Bill No.

042200

Apply For Third Party Notification By: 11/30/2014

CHECK BOX [] AND RETURN ENTIRE BILL FOR RECEIPT

2014 TOWN & COUNTY TAXES RECEIVER'S STUB

Pay By: 01/31/2014 Bank Code 017 0.00 1,922,50 1.922.50 02/28/2014 19.23 1,922.50 1,941.73 03/31/2014 38.45 1,922.50 1,960.95

Auman Ashley Taylor Kathleen 5375 School St West Valley, NY 14171

Town of:

School:

Property Address:

Ashford

West Valley Central

5375 School St



* For Fiscal Year 01/01/2014 to 12/31/2014

* Warrant Date 12/11/2013

Bill No. Sequence No.

000055 1223

Page No. 1 of 1

MAKE CHECKS PAYABLE TO:

Patricia R Dashnaw, Tax Coll PO Box 306

West Valley, NY 14171

716-942-6016 ext 8

TO PAY IN PERSON

Ashford Community Center 9377 Route 240 West Valley Jan Tu/Th 8-5 W 5-7 Sat 9-11 Feb Tu 8-2 Th 12-5

Mar Tu 8-2 Th 12-5

Bartz Donald J 10320 Nys Rte 240 West Valley, NY 14171

SWIS S/B/L ADDRESS & LEGAL DESCRIPTION & CK DIGIT

20.001-1-6.4 042200

Address: 10320 Nys Rte 240

Town of: Ashford

School: West Valley Central

NYS Tax & Finance School District Code:

80,600

62.00

130,000

240 - Rural res Roll Sect. 1

Parcel Acreage: 11.45 Account No. 1351

Bank Code 017

Estimated State Aid:

CNTY 19,991,024

TOWN 144,476

PROPERTY TAXPAYER'S BILL OF RIGHTS

The Total Assessed Value of this property is:

The Uniform Percentage of Value used to establish assessments in your municipality was: The assessor estimates the Full Market Value of this property as of July 1, 2012 was:

If you feel your assessment is too high, you have the right to seek a reduction in the future. For further information, please talk to your assessor or go to www.cattco.org/real_property. Please note that the period for filing complaints on the above assessment has passed.

Exemption	Value	Tax Purpose	Full Value Estimate	Exemption	Value	Tax Purpose	Full Value Estimate
Exchiption	v aruc	Tux Turpose	I dii value Estillate	Excliption	v aruc	Tax Turpose	Tull value Estillate

PROPERTY TAXES Taxing Purpose	<u>Total Tax Levy</u>	% Change From <u>Prior Year</u>	Taxable Assessed Value or Units	Rates per \$1000 or per Unit	Tax Amount			
County Tax - 2014	1,022,579	5.0	80,600.00	13.406789	1,080.59			
Medicaid	600,078	-2.0	80,600.00	7.867488	634.12			
Town Tax - 2014	414,872	36.5	80,600.00	5.419489	436.81			
West Valley Fire TOTA	AL 167,093	0.0	80,600.00	2.094571	168.82			
If 65 or over, and this is your	primary residence, you may be							
eligible for a Sr. Citizen exemption. You must apply by 3/1.								
For more information, call yo	For more information, call your assessor at 716/942-6016							
Town Clerk/Tax Collector Of	fice has been moved to the							

Property description(s): 43/50 06 06

Front of the building. Please use front door.

Penalty/Interest	Amount	<u> 1 otal Due</u>
0.00	2,320.34	2,320.34
23.20	2,320.34	2,343.54
46.41	2,320.34	2,366.75
	0.00 23.20	23.20 2,320.34

TOTAL TAXES DUE

\$2,320.34

Apply For Third Party Notification By: 11/30/2014

CHECK BOX [] AND RETURN ENTIRE BILL FOR RECEIPT

Bill No. 000055 2014 TOWN & COUNTY TAXES 042200 20.001-1-6.4 RECEIVER'S STUB Ashford Town of: Pay By: 01/31/2014 Bank Code 017 0.00 2,320,34 2,320,34 School: West Valley Central 02/28/2014 23.20 2,320.34 2,343.54 Property Address: 10320 Nys Rte 240 TOTAL TAXES DUE 03/31/2014 46.41 2,320.34 2,366.75 \$2,320.34

Bartz Donald J 10320 Nys Rte 240 West Valley, NY 14171



* For Fiscal Year 01/01/2014 to 12/31/2014

* Warrant Date 12/11/2013

Bill No. Sequence No.

000063

Page No.

1224 1 of 1

MAKE CHECKS PAYABLE TO:

Patricia R Dashnaw, Tax Coll PO Box 306

West Valley, NY 14171

716-942-6016 ext 8

TO PAY IN PERSON

Ashford Community Center 9377 Route 240 West Valley Jan Tu/Th 8-5 W 5-7 Sat 9-11 Feb Tu 8-2 Th 12-5

Mar Tu 8-2 Th 12-5

Belling Timothy K Belling Cynthia A 5400 Townline Rd West Valley, NY 14171

SWIS S/B/L ADDRESS & LEGAL DESCRIPTION & CK DIGIT

29.004-1-13.2 042200

Address: 5400 Town Line Rd

Town of: Ashford

West Valley Central School:

NYS Tax & Finance School District Code:

119,300

192,419

62.00

210 - 1 Family Res Roll Sect. 1

Parcel Acreage: 8.22 0995

Account No. **Bank Code** 017

Estimated State Aid:

CNTY 19,991,024

TOWN 144,476

PROPERTY TAXPAYER'S BILL OF RIGHTS

The Total Assessed Value of this property is:

The Uniform Percentage of Value used to establish assessments in your municipality was: The assessor estimates the Full Market Value of this property as of July 1, 2012 was:

If you feel your assessment is too high, you have the right to seek a reduction in the future. For further information, please talk to your assessor or go to www.cattco.org/real_property. Please note that the period for filing complaints

on the above assessment has passed.

Value Tax Purpose Full Value Estimate Value Exemption Exemption Tax Purpose Full Value Estimate

PROPERTY TAXES		% Change From	Taxable Assessed Value or Units	Rates per \$1000			
Taxing Purpose	Total Tax Levy	Prior Year		or per Unit	Tax Amount		
County Tax - 2014	1,022,579	5.0	119,300.00	13.406789	1,599.43		
Medicaid	600,078	-2.0	119,300.00	7.867488	938.59		
Town Tax - 2014	414,872	36.5	119,300.00	5.419489	646.55		
West Valley Fire TOTA	L 167,093	0.0	119,300.00	2.094571	249.88		
If 65 or over, and this is your primary residence, you may be							
eligible for a Sr. Citizen exem	nption. You must apply by 3/1.						

For more information, call your assessor at 716/942-6016 Town Clerk/Tax Collector Office has been moved to the Front of the building. Please use front door.

Property description(s): 12 05 06

PENALTY SCHEDULE	Penalty/Interest	Amount	Total Due	TOTAL TAVECDUE
Due By: 01/31/2014	0.00	3,434.45	3,434.45	TOTAL TAXES DUE
02/28/2014	34.34	3,434.45	3,468.79	
03/31/2014	68.69	3,434.45	3,503.14	

\$3,434.45

Apply For Third Party Notification By: 11/30/2014

CHECK BOX [] AND RETURN ENTIRE BILL FOR RECEIPT

Bill No. 000063 2014 TOWN & COUNTY TAXES 042200 29.004-1-13.2 RECEIVER'S STUB Town of: Ashford Pay By: 01/31/2014 Bank Code 017 0.00 3,434,45 3,434,45 School: West Valley Central 02/28/2014 34.34 3,434.45 3,468.79 Property Address: 5400 Town Line Rd TOTAL TAXES DUE 03/31/2014 68.69 3,434.45 3,503.14 \$3,434.45

Belling Timothy K Belling Cynthia A 5400 Townline Rd West Valley, NY 14171



* For Fiscal Year 01/01/2014 to 12/31/2014

* Warrant Date 12/11/2013

Bill No. Sequence No.

000069 1225

Page No. 1 of 1

MAKE CHECKS PAYABLE TO:

Patricia R Dashnaw, Tax Coll PO Box 306

West Valley, NY 14171

716-942-6016 ext 8

Belz Daniel R 5412 Gooseneck Rd

West Valley, NY 14171

TO PAY IN PERSON

Ashford Community Center 9377 Route 240 West Valley Jan Tu/Th 8-5 W 5-7 Sat 9-11 Feb Tu 8-2 Th 12-5

Mar Tu 8-2 Th 12-5

SWIS S/B/L ADDRESS & LEGAL DESCRIPTION & CK DIGIT

20.002-3-28 042200

Address: 5412 Gooseneck Rd

Town of: Ashford

West Valley Central School:

NYS Tax & Finance School District Code:

51,400

62.00

82,903

210 - 1 Family Res Roll Sect. 1 **Parcel Dimensions:** 204.00 X 176.00

Account No. 0329 **Bank Code** 017

Estimated State Aid:

CNTY 19,991,024

TOWN 144,476

PROPERTY TAXPAYER'S BILL OF RIGHTS

The Total Assessed Value of this property is:

The Uniform Percentage of Value used to establish assessments in your municipality was:

The assessor estimates the Full Market Value of this property as of July 1, 2012 was:

If you feel your assessment is too high, you have the right to seek a reduction in the future. For further information, please talk to your assessor or go to www.cattco.org/real_property. Please note that the period for filing complaints on the above assessment has passed.

Exemption	Value	Tax Purpose	Full Value Estimate	Exemption	Value	Tax Purpose	Full Value Estimate
Exchiption	v aruc	Tux Turpose	I dii value Estillate	Excliption	v aruc	Tax Turpose	Tull value Estillate

PROPERTY TAXES			% Change From	Taxable Assessed Value or Units	Rates per \$1000	
Taxing Purpose		Total Tax Levy	<u>Prior Year</u>		<u>or per Unit</u>	Tax Amount
County Tax - 2014		1,022,579	5.0	51,400.00	13.406789	689.11
Medicaid		600,078	-2.0	51,400.00	7.867488	404.39
Town Tax - 2014		414,872	36.5	51,400.00	5.419489	278.56
West Valley Fire	TOTAL	167,093	0.0	51,400.00	2.094571	107.66
If 65 or over, and this is your primary residence, you may be						
eligible for a Sr. Citizen exemption. You must apply by 3/1.						
For more information, call your assessor at 716/942-6016						
Town Clerk/Tax Collect	tor Office has	been moved to the				

Property description(s): 43 06 06

Front of the building. Please use front door.

renaity/interest	Amount	1 otal Due
0.00	1,479.72	1,479.72
14.80	1,479.72	1,494.52
29.59	1,479.72	1,509.31
	0.00 14.80	0.00 1,479.72 14.80 1,479.72

TOTAL TAXES DUE

\$1,479.72

Apply For Third Party Notification By: 11/30/2014

CHECK BOX [] AND RETURN ENTIRE BILL FOR RECEIPT

Bill No. 000069 2014 TOWN & COUNTY TAXES 042200 RECEIVER'S STUB 20.002-3-28 Ashford Town of: Pay By: 01/31/2014 Bank Code 017 0.00 1,479.72 1,479,72 School: West Valley Central 02/28/2014 14.80 1,479.72 1,494.52 Property Address: 5412 Gooseneck Rd TOTAL TAXES DUE 03/31/2014 29.59 1,479.72 1,509.31 \$1,479.72

Belz Daniel R 5412 Gooseneck Rd West Valley, NY 14171



* For Fiscal Year 01/01/2014 to 12/31/2014

* Warrant Date 12/11/2013

Bill No. Sequence No.

000081

1226

Page No.

1 of 1

MAKE CHECKS PAYABLE TO:

Patricia R Dashnaw, Tax Coll PO Box 306

West Valley, NY 14171

716-942-6016 ext 8

TO PAY IN PERSON

Ashford Community Center 9377 Route 240 West Valley Jan Tu/Th 8-5 W 5-7 Sat 9-11 Feb Tu 8-2 Th 12-5

Mar Tu 8-2 Th 12-5

Betner Byron R 10362 Nys Rte 240 West Valley, NY 14171

SWIS S/B/L ADDRESS & LEGAL DESCRIPTION & CK DIGIT

20.001-1-5 042200

Address: 10362 Nys Rte 240

Town of: Ashford

School: West Valley Central

NYS Tax & Finance School District Code:

64,400

62.00

103.871

210 - 1 Family Res Roll Sect. 1

Parcel Acreage: 3.08 Account No. 0680 **Bank Code** 017

Estimated State Aid:

CNTY 19,991,024

TOWN 144,476

PROPERTY TAXPAYER'S BILL OF RIGHTS

The Total Assessed Value of this property is:

The Uniform Percentage of Value used to establish assessments in your municipality was:

The assessor estimates the Full Market Value of this property as of July 1, 2012 was:

If you feel your assessment is too high, you have the right to seek a reduction in the future. For further information, please talk to your assessor or go to www.cattco.org/real_property. Please note that the period for filing complaints on the above assessment has passed.

For more information, call your assessor at 716/942-6016 Town Clerk/Tax Collector Office has been moved to the

Front of the building. Please use front door.

Value Tax Purpose Full Value Estimate Value Exemption Exemption Tax Purpose Full Value Estimate Wvet C/t 7,440 COUNTY/TOWN 12,000

PROPERTY TAXES <u>Taxing Purpose</u>	Total Tax Levy	% Change From <u>Prior Year</u>	Taxable Assessed Value or Units	Rates per \$1000 or per Unit	Tax Amount	
County Tax - 2014	1,022,579	5.0	56,960.00	13.406789	763.65	
Medicaid	600,078	-2.0	56,960.00	7.867488	448.13	
Town Tax - 2014	414,872	36.5	56,960.00	5.419489	308.69	
West Valley Fire TOTAL	167,093	0.0	64,400.00	2.094571	134.89	
If 65 or over, and this is your primary residence, you may be						
eligible for a Sr. Citizen exemption	. You must apply by 3/1.					

Property description(s): 50 06 06

Penaity/Interest	<u>Amount</u>	<u> 1 otai Due</u>
0.00	1,655.36	1,655.36
16.55	1,655.36	1,671.91
33.11	1,655.36	1,688.47
	0.00 16.55	0.00 1,655.36 16.55 1,655.36

TOTAL TAXES DUE

\$1,655.36

Apply For Third Party Notification By: 11/30/2014

CHECK BOX [] AND RETURN ENTIRE BILL FOR RECEIPT

Bill No. 000081 2014 TOWN & COUNTY TAXES 042200 RECEIVER'S STUB 20.001-1-5 Ashford Town of: Pay By: 01/31/2014 Bank Code 017 0.00 1.655.36 1,655.36 School: West Valley Central 02/28/2014 16.55 1,655.36 1,671.91 Property Address: 10362 Nys Rte 240 TOTAL TAXES DUE 03/31/2014 1,655.36 1,688.47 33.11 \$1,655.36

Betner Byron R 10362 Nys Rte 240 West Valley, NY 14171



* For Fiscal Year 01/01/2014 to 12/31/2014

* Warrant Date 12/11/2013

Bill No. Sequence No. Page No.

000089

1227 1 of 1

MAKE CHECKS PAYABLE TO:

Patricia R Dashnaw, Tax Coll PO Box 306

West Valley, NY 14171

716-942-6016 ext 8

Exemption

TO PAY IN PERSON

Ashford Community Center 9377 Route 240 West Valley Jan Tu/Th 8-5 W 5-7 Sat 9-11 Feb Tu 8-2 Th 12-5

Mar Tu 8-2 Th 12-5

Full Value Estimate

Biondo Andrew R 5092 Felton Hill Rd West Valley, NY 14171

SWIS S/B/L ADDRESS & LEGAL DESCRIPTION & CK DIGIT

20.004-1-13.3 042200

Address: 5092 Felton Hill Rd

Town of: Ashford

West Valley Central School:

NYS Tax & Finance School District Code:

240 - Rural res Roll Sect. 1

Parcel Acreage: 136.24

Account No. 1269 **Bank Code** 017

Estimated State Aid:

Value

CNTY 19,991,024

Full Value Estimate

TOWN 144,476

PROPERTY TAXPAYER'S BILL OF RIGHTS

The Total Assessed Value of this property is:

The Uniform Percentage of Value used to establish assessments in your municipality was:

Value

Tax Purpose

The assessor estimates the Full Market Value of this property as of July 1, 2012 was:

If you feel your assessment is too high, you have the right to seek a reduction in the future. For further information,

on the above assessment has passed.

136,500

62.00 220,161

please talk to your assessor or go to www.cattco.org/real_property. Please note that the period for filing complaints

Tax Purpose

PROPERTY TAXES <u>Taxing Purpose</u>	<u>Total Tax Levy</u>	% Change From <u>Prior Year</u>	Taxable Assessed Value or Units	Rates per \$1000 or per Unit	Tax Amount
County Tax - 2014	1,022,579	5.0	136,500.00	13.406789	1,830.03
Medicaid	600,078	-2.0	136,500.00	7.867488	1,073.91
Town Tax - 2014	414,872	36.5	136,500.00	5.419489	739.76
West Valley Fire TOTAL	167,093	0.0	136,500.00	2.094571	285.91
If 65 or over, and this is your pri	mary residence, you may be				
aligible for a Sr. Citizen exempti	on Vou must apply by 3/1				

eligible for a Sr. Citizen exemption. You must apply by 3/1. For more information, call your assessor at 716/942-6016 Town Clerk/Tax Collector Office has been moved to the Front of the building. Please use front door.

Property description(s): 07/08 05 06

PENALTY SCHEDULE	Penalty/Interest	Amount	Total Due
Due By: 01/31/2014	0.00	3,929.61	3,929.61
02/28/2014	39.30	3,929.61	3,968.91
03/31/2014	78.59	3.929.61	4.008.20

TOTAL TAXES DUE

Exemption

\$3,929.61

Apply For Third Party Notification By: 11/30/2014

5092 Felton Hill Rd

CHECK BOX [] AND RETURN ENTIRE BILL FOR RECEIPT

2014 TOWN & COUNTY TAXES RECEIVER'S STUB Ashford Town of: School: West Valley Central

Pay By: 01/31/2014

02/28/2014

03/31/2014

0.00 3.929.61 39.30 3,929.61 78.59 3,929.61

3.929.61 3,968.91 4,008.20

Bill No. 000089 042200 20.004-1-13.3 Bank Code 017

TOTAL TAXES DUE

\$3,929.61

Biondo Andrew R 5092 Felton Hill Rd West Valley, NY 14171



* For Fiscal Year 01/01/2014 to 12/31/2014

* Warrant Date 12/11/2013

Bill No. Sequence No.

000090

1228

Page No. 1 of 1

MAKE CHECKS PAYABLE TO:

Patricia R Dashnaw, Tax Coll PO Box 306

West Valley, NY 14171

716-942-6016 ext 8

TO PAY IN PERSON

Ashford Community Center 9377 Route 240 West Valley Jan Tu/Th 8-5 W 5-7 Sat 9-11 Feb Tu 8-2 Th 12-5

Mar Tu 8-2 Th 12-5

Bishop Brian 6491 Boberg Rd West Valley, NY 14171

SWIS S/B/L ADDRESS & LEGAL DESCRIPTION & CK DIGIT

10.004-1-18.3 042200 Address: Boberg Rd Town of: Ashford

School: Griffith Institute

NYS Tax & Finance School District Code:

5,700

62.00

9,194

314 - Rural vac<10 Roll Sect. 1 Parcel Acreage: 3.40

Account No. 1199 **Bank Code** 017

Estimated State Aid:

CNTY 19,991,024

TOWN 144,476

PROPERTY TAXPAYER'S BILL OF RIGHTS

The Total Assessed Value of this property is:

The Uniform Percentage of Value used to establish assessments in your municipality was: The assessor estimates the Full Market Value of this property as of July 1, 2012 was:

If you feel your assessment is too high, you have the right to seek a reduction in the future. For further information, please talk to your assessor or go to www.cattco.org/real_property. Please note that the period for filing complaints on the above assessment has passed.

Town Clerk/Tax Collector Office has been moved to the

Front of the building. Please use front door.

Value Tax Purpose Full Value Estimate Value Exemption Exemption Tax Purpose Full Value Estimate

PROPERTY TAXES	<u> </u>		% Change From	Taxable Assessed Value or Units	Rates per \$1000			
Taxing Purpose		Total Tax Levy	Prior Year	Tunusci i zisesseu Vuitue or einius	or per Unit	Tax Amount		
County Tax - 2014		1,022,579	5.0	5,700.00	13.406789	76.42		
Medicaid		600,078	-2.0	5,700.00	7.867488	44.84		
Town Tax - 2014		414,872	36.5	5,700.00	5.419489	30.89		
West Valley Fire	TOTAL	167,093	0.0	5,700.00	2.094571	11.94		
If 65 or over, and this is your primary residence, you may be								
eligible for a Sr. Citizen exemption. You must apply by 3/1.								
For more information,	For more information, call your assessor at 716/942-6016							

Property description(s): 68 06 06

Penalty/Interest	<u>Amount</u>	Total Due
0.00	164.09	164.09
1.64	164.09	165.73
3.28	164.09	167.37
	0.00 1.64	0.00 164.09 1.64 164.09

TOTAL TAXES DUE

\$164.09

Apply For Third Party Notification By: 11/30/2014

CHECK BOX [] AND RETURN ENTIRE BILL FOR RECEIPT

Bill No. 000090 2014 TOWN & COUNTY TAXES 042200 10.004-1-18.3 RECEIVER'S STUB Ashford Town of: Pay By: 01/31/2014 Bank Code 017 0.00 164.09 164.09 School: Griffith Institute 02/28/2014 1.64 164.09 165.73 Property Address: TOTAL TAXES DUE Boberg Rd 03/31/2014 164.09 167.37 3.28 \$164.09

Bishop Brian 6491 Boberg Rd West Valley, NY 14171



* For Fiscal Year 01/01/2014 to 12/31/2014

* Warrant Date 12/11/2013

Bill No. Sequence No.

000091 1229

Page No.

1 of 1

MAKE CHECKS PAYABLE TO:

Patricia R Dashnaw, Tax Coll

PO Box 306

West Valley, NY 14171

716-942-6016 ext 8

TO PAY IN PERSON

Ashford Community Center 9377 Route 240 West Valley Jan Tu/Th 8-5 W 5-7 Sat 9-11

Feb Tu 8-2 Th 12-5 Mar Tu 8-2 Th 12-5

Bishop Brian 6491 Boberg Rd West Valley, NY 14171

SWIS S/B/L ADDRESS & LEGAL DESCRIPTION & CK DIGIT

10.004-1-19 042200 Address: 6559 Boberg Rd

Town of: Ashford Griffith Institute School:

NYS Tax & Finance School District Code:

210 - 1 Family Res Roll Sect. 1

Parcel Acreage: 5.35 Account No. 0067 **Bank Code** 017

CNTY 19,991,024 **Estimated State Aid:**

71.800

62.00

115,806

TOWN 144,476

PROPERTY TAXPAYER'S BILL OF RIGHTS

The Total Assessed Value of this property is:

Town Clerk/Tax Collector Office has been moved to the

Front of the building. Please use front door.

The Uniform Percentage of Value used to establish assessments in your municipality was: The assessor estimates the Full Market Value of this property as of July 1, 2012 was:

If you feel your assessment is too high, you have the right to seek a reduction in the future. For further information, please talk to your assessor or go to www.cattco.org/real_property. Please note that the period for filing complaints on the above assessment has passed.

Value Tax Purpose Full Value Estimate Value Exemption Exemption Tax Purpose Full Value Estimate

PROPERTY TAXES Taxing Purpose	Total Tax Levy	% Change From Prior Year	Taxable Assessed Value or Units	Rates per \$1000 or per Unit	Tax Amount	
						
County Tax - 2014	1,022,579	5.0	71,800.00	13.406789	962.61	
Medicaid	600,078	-2.0	71,800.00	7.867488	564.89	
Town Tax - 2014	414,872	36.5	71,800.00	5.419489	389.12	
West Valley Fire TOTAL	167,093	0.0	71,800.00	2.094571	150.39	
If 65 or over, and this is your primary residence, you may be						
eligible for a Sr. Citizen exemption	n. You must apply by 3/1.					
For more information, call your as	sessor at 716/942-6016					

Property description(s): 68 06 06

PENALTY SCHEDULE	Penaity/Interest	<u>Amount</u>	Total Due
Due By: 01/31/2014	0.00	2,067.01	2,067.01
02/28/2014	20.67	2,067.01	2,087.68
03/31/2014	41.34	2,067.01	2,108.35

TOTAL TAXES DUE

\$2,067.01

Apply For Third Party Notification By: 11/30/2014

CHECK BOX [] AND RETURN ENTIRE BILL FOR RECEIPT

Bill No. 000091 2014 TOWN & COUNTY TAXES 042200 RECEIVER'S STUB 10.004-1-19 Ashford Town of: Pay By: 01/31/2014 Bank Code 017 0.00 2.067.01 2.067.01 School: Griffith Institute 02/28/2014 20.67 2,067.01 2,087.68 Property Address: TOTAL TAXES DUE 6559 Boberg Rd 03/31/2014 41.34 2,067.01 2,108.35 \$2,067.01

Bishop Brian 6491 Boberg Rd West Valley, NY 14171



* For Fiscal Year 01/01/2014 to 12/31/2014

* Warrant Date 12/11/2013

Bill No. Sequence No.

000135

Page No.

1230 1 of 1

MAKE CHECKS PAYABLE TO:

Patricia R Dashnaw, Tax Coll PO Box 306

West Valley, NY 14171

716-942-6016 ext 8

TO PAY IN PERSON

Ashford Community Center 9377 Route 240 West Valley Jan Tu/Th 8-5 W 5-7 Sat 9-11 Feb Tu 8-2 Th 12-5

Mar Tu 8-2 Th 12-5

Bradley Brett 9241 White St West Valley, NY 14171

SWIS S/B/L ADDRESS & LEGAL DESCRIPTION & CK DIGIT

29.011-1-19 042200 Address: 9241 White St Town of: Ashford

West Valley Central School:

NYS Tax & Finance School District Code:

35,100

62.00

56,613

210 - 1 Family Res Roll Sect. 1

Parcel Acreage: 1.70 Account No. 0626 **Bank Code** 017

Estimated State Aid:

CNTY 19,991,024

TOWN 144,476

PROPERTY TAXPAYER'S BILL OF RIGHTS

The Total Assessed Value of this property is:

The Uniform Percentage of Value used to establish assessments in your municipality was: The assessor estimates the Full Market Value of this property as of July 1, 2012 was:

If you feel your assessment is too high, you have the right to seek a reduction in the future. For further information, please talk to your assessor or go to www.cattco.org/real_property. Please note that the period for filing complaints

on the above assessment has passed.

Town Clerk/Tax Collector Office has been moved to the

Front of the building. Please use front door.

Exemption	Value	Tax Purpose	Full Value Estimate	Exemption	Value	Tax Purpose	Full Value Estimate
Exchiption	v aruc	Tux Turpose	I dii value Estillate	Excliption	v aruc	Tax Turpose	Tull value Estillate

PROPERTY TAXES Taxing Purpose	Total Tax Levy	% Change From <u>Prior Year</u>	Taxable Assessed Value or Units	Rates per \$1000 or per Unit	Tax Amount
County Tax - 2014	1,022,579	5.0	35,100.00	13.406789	470.58
Medicaid	600,078	-2.0	35,100.00	7.867488	276.15
Town Tax - 2014	414,872	36.5	35,100.00	5.419489	190.22
West Valley Fire TO	TAL 167,093	0.0	35,100.00	2.094571	73.52
West Valley Light TO	TAL 9,239	0.0	35,100.00	.743235	26.09
If 65 or over, and this is yo	ur primary residence, you may be				
eligible for a Sr. Citizen ex	emption. You must apply by 3/1.				
For more information, call	vour assessor at 716/942-6016				

Property description(s): 22 05 06

PENALTY SCHEDULE	Penalty/Interest	Amount	Total Due	TOTA
Due By: 01/31/2014	0.00	1,036.56	1,036.56	TOTA
02/28/2014	10.37	1,036.56	1,046.93	
03/31/2014	20.73	1.036.56	1.057.29	

L TAXES DUE

\$1,036.56

Apply For Third Party Notification By: 11/30/2014

CHECK BOX [] AND RETURN ENTIRE BILL FOR RECEIPT

Bill No. 000135 2014 TOWN & COUNTY TAXES 042200 29.011-1-19 RECEIVER'S STUB Ashford Town of: Pay By: 01/31/2014 Bank Code 017 0.00 1.036.56 1.036.56 School: West Valley Central 02/28/2014 10.37 1,036.56 1,046.93 Property Address: 9241 White St TOTAL TAXES DUE 03/31/2014 20.73 1,036.56 1,057.29 \$1,036.56

Bradley Brett 9241 White St West Valley, NY 14171



* For Fiscal Year 01/01/2014 to 12/31/2014

* Warrant Date 12/11/2013

Bill No. Sequence No.

000144 1231

Page No.

1 of 1

MAKE CHECKS PAYABLE TO:

Patricia R Dashnaw, Tax Coll

PO Box 306 West Valley, NY 14171

716-942-6016 ext 8

TO PAY IN PERSON

Ashford Community Center 9377 Route 240 West Valley Jan Tu/Th 8-5 W 5-7 Sat 9-11 Feb Tu 8-2 Th 12-5

Mar Tu 8-2 Th 12-5

Bridges Bradley M 9552 NYS Rte 240 West Valley, NY 14171

SWIS S/B/L ADDRESS & LEGAL DESCRIPTION & CK DIGIT

29.007-1-27 042200

Address: 9552 Nys Rte 240

Town of: Ashford

School: West Valley Central

NYS Tax & Finance School District Code:

38,500

62.00

62,097

210 - 1 Family Res Roll Sect. 1 **Parcel Dimensions:** 145.00 X 170.00

Account No. 0258

Bank Code 017

Estimated State Aid:

CNTY 19,991,024

TOWN 144,476

PROPERTY TAXPAYER'S BILL OF RIGHTS

The Total Assessed Value of this property is:

The Uniform Percentage of Value used to establish assessments in your municipality was: The assessor estimates the Full Market Value of this property as of July 1, 2012 was:

If you feel your assessment is too high, you have the right to seek a reduction in the future. For further information, please talk to your assessor or go to www.cattco.org/real_property. Please note that the period for filing complaints

on the above assessment has passed.

For more information, call your assessor at 716/942-6016 Town Clerk/Tax Collector Office has been moved to the

Value Tax Purpose Full Value Estimate Value Exemption Exemption Tax Purpose Full Value Estimate

PROPERTY TAXES		% Change From	Taxable Assessed Value or Units	Rates per \$1000	
Taxing Purpose	Total Tax Levy	Prior Year		or per Unit	Tax Amount
County Tax - 2014	1,022,579	5.0	38,500.00	13.406789	516.16
Medicaid	600,078	-2.0	38,500.00	7.867488	302.90
Town Tax - 2014	414,872	36.5	38,500.00	5.419489	208.65
West Valley Fire TOTAL	167,093	0.0	38,500.00	2.094571	80.64
West Valley Light TOTAL	9,239	0.0	38,500.00	.743235	28.61
If 65 or over, and this is your pri	mary residence, you may be				
eligible for a Sr. Citizen exempti	on. You must apply by 3/1.				

Property description(s): 14 05 06

Front of the building. Please use front door.

PENALTY SCHEDULE	Penalty/Interest	Amount	Total Due	TOTAL TA
Due By: 01/31/2014	0.00	1,136.96	1,136.96	TOTAL TA
02/28/2014	11.37	1,136.96	1,148.33	
03/31/2014	22.74	1,136.96	1,159.70	

AXES DUE

\$1,136.96

Apply For Third Party Notification By: 11/30/2014

CHECK BOX [] AND RETURN ENTIRE BILL FOR RECEIPT

Bill No. 000144 2014 TOWN & COUNTY TAXES 042200 29.007-1-27 RECEIVER'S STUB Ashford Town of: Pay By: 01/31/2014 Bank Code 017 0.00 1.136.96 1.136.96 School: West Valley Central 02/28/2014 11.37 1,136.96 1,148.33 Property Address: 9552 Nys Rte 240 TOTAL TAXES DUE 03/31/2014 22.74 1,136.96 1,159.70 \$1,136.96

Bridges Bradley M 9552 NYS Rte 240 West Valley, NY 14171



* For Fiscal Year 01/01/2014 to 12/31/2014

* Warrant Date 12/11/2013

Bill No. Sequence No.

000145 1232

Page No. 1 of 1

MAKE CHECKS PAYABLE TO:

Patricia R Dashnaw, Tax Coll PO Box 306

West Valley, NY 14171

716-942-6016 ext 8

TO PAY IN PERSON

Ashford Community Center 9377 Route 240 West Valley Jan Tu/Th 8-5 W 5-7 Sat 9-11

Feb Tu 8-2 Th 12-5 Mar Tu 8-2 Th 12-5

Bromstead Jim R Bromstead Sheryl K 9621 East Otto Řd

West Valley, NY 14171-9732

SWIS S/B/L ADDRESS & LEGAL DESCRIPTION & CK DIGIT

19.004-1-1.2 042200

Address: Us Rte 219 (Off)

Town of: Ashford

School: West Valley Central

NYS Tax & Finance School District Code:

314 - Rural vac<10 Roll Sect. 1

700

62.00

1.129

Parcel Acreage: 1.75 Account No. 1372

Bank Code 017

Estimated State Aid:

CNTY 19,991,024

TOWN 144,476

PROPERTY TAXPAYER'S BILL OF RIGHTS

The Total Assessed Value of this property is:

The Uniform Percentage of Value used to establish assessments in your municipality was: The assessor estimates the Full Market Value of this property as of July 1, 2012 was:

If you feel your assessment is too high, you have the right to seek a reduction in the future. For further information, please talk to your assessor or go to www.cattco.org/real_property. Please note that the period for filing complaints on the above assessment has passed.

Town Clerk/Tax Collector Office has been moved to the

Front of the building. Please use front door.

Value Tax Purpose Full Value Estimate Value Exemption Exemption Tax Purpose Full Value Estimate

PROPERTY TAXES		% Change From	Taxable Assessed Value or Units	Rates per \$1000	
Taxing Purpose	Total Tax Levy	Prior Year		or per Unit	Tax Amount
County Tax - 2014	1,022,579	5.0	700.00	13.406789	9.38
Medicaid	600,078	-2.0	700.00	7.867488	5.51
Town Tax - 2014	414,872	36.5	700.00	5.419489	3.79
West Valley Fire TOTA	L 167,093	0.0	700.00	2.094571	1.47
If 65 or over, and this is your J	orimary residence, you may be				
eligible for a Sr. Citizen exemp	otion. You must apply by 3/1.				
For more information, call you	r assessor at 716/942-6016				

Property description(s): 08 05 07

PENALTY SCHEDULE	Penaity/Interest	<u>Amount</u>	Total Due
Due By: 01/31/2014	0.00	20.15	20.15
02/28/2014	0.20	20.15	20.35
03/31/2014	0.40	20.15	20.55

TOTAL TAXES DUE

\$20.15

Apply For Third Party Notification By: 11/30/2014

CHECK BOX [] AND RETURN ENTIRE BILL FOR RECEIPT

Bill No. 000145 2014 TOWN & COUNTY TAXES 042200 19.004-1-1.2 RECEIVER'S STUB Ashford Town of: 20.15 Bank Code 017 Pay By: 01/31/2014 0.00 20.15 School: West Valley Central 02/28/2014 0.20 20.15 20.35 Property Address: Us Rte 219 (Off) TOTAL TAXES DUE 03/31/2014 0.40 20.15 20.55 \$20.15

Bromstead Jim R Bromstead Shervl K 9621 East Otto Rd West Valley, NY 14171-9732



* For Fiscal Year 01/01/2014 to 12/31/2014

* Warrant Date 12/11/2013

Bill No. Sequence No.

000150

Page No.

1233 1 of 1

MAKE CHECKS PAYABLE TO:

Patricia R Dashnaw, Tax Coll PO Box 306

716-942-6016 ext 8

West Valley, NY 14171

TO PAY IN PERSON

Ashford Community Center 9377 Route 240 West Valley Jan Tu/Th 8-5 W 5-7 Sat 9-11 Feb Tu 8-2 Th 12-5 Mar Tu 8-2 Th 12-5

Bryant Shawn 5385 School St West Valley, NY 14171

SWIS S/B/L ADDRESS & LEGAL DESCRIPTION & CK DIGIT

29.011-2-41 042200 Address: 5385 School St Town of: Ashford

West Valley Central School:

NYS Tax & Finance School District Code: 210 - 1 Family Res Roll Sect. 1

40,500

62.00

Parcel Dimensions: 145.00 X 120.00

Account No. 0476 **Bank Code** 017

Estimated State Aid:

CNTY 19,991,024

TOWN 144,476

PROPERTY TAXPAYER'S BILL OF RIGHTS

The Total Assessed Value of this property is:

The Uniform Percentage of Value used to establish assessments in your municipality was: The assessor estimates the Full Market Value of this property as of July 1, 2012 was:

65.323 If you feel your assessment is too high, you have the right to seek a reduction in the future. For further information, please talk to your assessor or go to www.cattco.org/real_property. Please note that the period for filing complaints

on the above assessment has passed.

Exemption	Value	Tax Purpose	Full Value Estimate	Exemption	Value	Tax Purpose	Full Value Estimate
Exchiption	v aruc	Tux Turpose	I dii value Estillate	Excliption	v aruc	Tax Turpose	Tull value Estillate

PROPERTY TAXES		% Change From	Taxable Assessed Value or Units	Rates per \$1000	
Taxing Purpose	Total Tax Levy	<u>Prior Year</u>		or per Unit	Tax Amount
County Tax - 2014	1,022,57	9 5.0	40,500.00	13.406789	542.97
Medicaid	600,07	8 -2.0	40,500.00	7.867488	318.63
Town Tax - 2014	414,87	2 36.5	40,500.00	5.419489	219.49
West Valley Fire	ΓΟΤΑL 167,09	3 0.0	40,500.00	2.094571	84.83
West Valley Light 7	ΓΟΤΑL 9,23	9 0.0	40,500.00	.743235	30.10
If 65 or over, and this is	your primary residence, you m	ay be			
eligible for a Sr. Citizen	exemption. You must apply by	y 3/1.			
For more information, ca	all your assessor at 716/942-60	16			
Town Clerk/Tax Collect	or Office has been moved to th	e			

Property description(s): 14 -05 -06

Front of the building. Please use front door.

LE renaity/interest	Amount	<u> 10tai Due</u>
0.00	1,196.02	1,196.02
11.96	1,196.02	1,207.98
23.92	1,196.02	1,219.94
	0.00 11.96	0.00 1,196.02 11.96 1,196.02

TOTAL TAXES DUE

\$1,196.02

Apply For Third Party Notification By: 11/30/2014

CHECK BOX [] AND RETURN ENTIRE BILL FOR RECEIPT

Bill No. 000150 2014 TOWN & COUNTY TAXES 042200 29.011-2-41 RECEIVER'S STUB Ashford Town of: 1,196.02 Bank Code 017 Pay By: 01/31/2014 0.00 1.196.02 School: West Valley Central 02/28/2014 11.96 1,196.02 1,207.98 Property Address: 5385 School St TOTAL TAXES DUE 03/31/2014 23.92 1,196.02 1,219.94 \$1,196.02

Bryant Shawn 5385 School St West Valley, NY 14171



* For Fiscal Year 01/01/2014 to 12/31/2014

* Warrant Date 12/11/2013

Bill No. Sequence No.

000159 1234

Page No. 1 of 1

MAKE CHECKS PAYABLE TO:

Patricia R Dashnaw, Tax Coll PO Box 306

West Valley, NY 14171

716-942-6016 ext 8

TO PAY IN PERSON

Ashford Community Center 9377 Route 240 West Valley Jan Tu/Th 8-5 W 5-7 Sat 9-11 Feb Tu 8-2 Th 12-5

Feb Tu 8-2 Th 12-5 Mar Tu 8-2 Th 12-5

Buffum Rodney A Buffum Jeanine L 6030 Thomas Corners Rd West Valley, NY 14171

SWIS S/B/L ADDRESS & LEGAL DESCRIPTION & CK DIGIT

042200 11.001-1-35

Address: 6030 Thomas Corners Rd

Town of: Ashford

School: Griffith Institute

NYS Tax & Finance School District Code:

57,700

62.00

93.065

210 - 1 Family Res **Roll Sect.** 1 **Parcel Dimensions:** 100.00 X 275.00

Account No. 0082 **Bank Code** 017

Estimated State Aid:

CNTY 19,991,024

TOWN 144,476

PROPERTY TAXPAYER'S BILL OF RIGHTS

The Total Assessed Value of this property is:

The **Uniform Percentage of Value** used to establish assessments in your municipality was:

The assessor estimates the **Full Market Value** of this property **as of July 1, 2012 was:**

If you feel your assessment is too high, you have the right to seek a reduction in the future. For further information, please talk to your assessor or go to www.cattco.org/real_property. Please note that the period for filing complaints

on the above assessment has passed.

Exemption	Value	Tax Purpose	Full Value Estimate	Exemption	Value	Tax Purpose	Full Value Estimate
Exchiption	v aruc	Tux Turpose	I dii value Estillate	Excliption	v aruc	Tax Turpose	Tull value Estillate

PROPERTY TAXES		% Change From	Taxable Assessed Value or Units	Rates per \$1000	
Taxing Purpose	Total Tax Lev	<u>Prior Year</u>		<u>or per Unit</u>	Tax Amount
County Tax - 2014	1,022,57	9 5.0	57,700.00	13.406789	773.57
Medicaid	600,07	8 -2.0	57,700.00	7.867488	453.95
Town Tax - 2014	414,87	2 36.5	57,700.00	5.419489	312.70
West Valley Fire	ΓΟΤΑL 167,09	3 0.0	57,700.00	2.094571	120.86
If 65 or over, and this is	your primary residence, you m	ay be			
eligible for a Sr. Citizen	exemption. You must apply b	y 3/1.			
For more information, c	all your assessor at 716/942-60	16			
Town Clerk/Tax Collect	tor Office has been moved to th	e			

Property description(s): 65 06 06

Front of the building. Please use front door.

renaity/interest	Amount	1 otal Due	,
0.00	1,661.08	1,661.08	
16.61	1,661.08	1,677.69	
33.22	1,661.08	1,694.30	
	0.00 16.61	0.00 1,661.08 16.61 1,661.08	0.00 1,661.08 1,661.08 16.61 1,661.08 1,677.69

TOTAL TAXES DUE

\$1,661.08

Apply For Third Party Notification By: 11/30/2014

Taxes paid by _____CA CH

CHECK BOX [] AND RETURN ENTIRE BILL FOR RECEIPT

Bill No. 000159 2014 TOWN & COUNTY TAXES 042200 11.001-1-35 RECEIVER'S STUB Ashford Town of: Pay By: 01/31/2014 Bank Code 017 0.00 1.661.08 1.661.08 School: Griffith Institute 02/28/2014 16.61 1,661.08 1,677.69 Property Address: 6030 Thomas Corners Rd TOTAL TAXES DUE 03/31/2014 1,694.30 33.22 1,661.08 \$1,661.08

Buffum Rodney A Buffum Jeanine L 6030 Thomas Corners Rd West Valley, NY 14171



* For Fiscal Year 01/01/2014 to 12/31/2014

* Warrant Date 12/11/2013

Bill No. Sequence No.

000160 1235

Page No. 1 of 1

MAKE CHECKS PAYABLE TO:

Patricia R Dashnaw, Tax Coll PO Box 306

West Valley, NY 14171

716-942-6016 ext 8

TO PAY IN PERSON

Ashford Community Center 9377 Route 240 West Valley Jan Tu/Th 8-5 W 5-7 Sat 9-11 Feb Tu 8-2 Th 12-5

Mar Tu 8-2 Th 12-5

Bunic Joseph J Bunic Crystal 11431 Bolton Rd Springville, NY 14141

SWIS S/B/L ADDRESS & LEGAL DESCRIPTION & CK DIGIT

3.004-2-6.4 042200

Address: 11431 Bolton Rd

Town of: Ashford

Griffith Institute School:

NYS Tax & Finance School District Code:

136,200

219,677

62.00

240 - Rural res Roll Sect. 1

Parcel Acreage: 11.80 Account No. 0982 **Bank Code** 017

Estimated State Aid:

CNTY 19,991,024

TOWN 144,476

PROPERTY TAXPAYER'S BILL OF RIGHTS

The Total Assessed Value of this property is:

The Uniform Percentage of Value used to establish assessments in your municipality was:

The assessor estimates the Full Market Value of this property as of July 1, 2012 was:

If you feel your assessment is too high, you have the right to seek a reduction in the future. For further information, please talk to your assessor or go to www.cattco.org/real_property. Please note that the period for filing complaints on the above assessment has passed.

Town Clerk/Tax Collector Office has been moved to the

Exemption	<u>Value</u>	Tax Purpose	Full Value Estimate	Exemption	Value	Tax Purpose	Full Value Estimate
------------------	--------------	-------------	---------------------	------------------	-------	-------------	---------------------

PROPERTY TAXES Taxing Purpose	<u>Tot</u>	tal Tax Levy	% Change From Prior Year	Taxable Assessed Value or Units	Rates per \$1000 or per Unit	Tax Amount
County Tax - 2014		1,022,579	5.0	136,200.00	13.406789	1,826.00
Medicaid		600,078	-2.0	136,200.00	7.867488	1,071.55
Town Tax - 2014		414,872	36.5	136,200.00	5.419489	738.13
West Valley Fire To	OTAL	167,093	0.0	136,200.00	2.094571	285.28
If 65 or over, and this is your primary residence, you may be						
eligible for a Sr. Citizen exemption. You must apply by 3/1.						
For more information, call your assessor at 716/942-6016						

Property description(s): 40/41 06 06

Front of the building. Please use front door.

PENALTY SCHED	OULE <u>Penaity/Interest</u>	<u>Amount</u>	Total Due
Due By: 01/31/2014	0.00	3,920.96	3,920.96
02/28/2014	39.21	3,920.96	3,960.17
03/31/2014	78.42	3,920.96	3,999.38

TOTAL TAXES DUE

\$3,920.96

Apply For Third Party Notification By: 11/30/2014

CHECK BOX [] AND RETURN ENTIRE BILL FOR RECEIPT

Bill No. 000160 2014 TOWN & COUNTY TAXES 042200 RECEIVER'S STUB 3.004-2-6.4 Ashford Town of: Pay By: 01/31/2014 Bank Code 017 0.00 3,920,96 3,920,96 School: Griffith Institute 02/28/2014 39.21 3,920.96 3,960.17 Property Address: 11431 Bolton Rd TOTAL TAXES DUE 03/31/2014 78.42 3,920.96 3,999.38 \$3,920.96

Bunic Joseph J Bunic Crystal 11431 Bolton Rd Springville, NY 14141



* For Fiscal Year 01/01/2014 to 12/31/2014

* Warrant Date 12/11/2013

Bill No. Sequence No.

000163 1236

Page No. 1 of 1

MAKE CHECKS PAYABLE TO:

Patricia R Dashnaw, Tax Coll PO Box 306

West Valley, NY 14171

716-942-6016 ext 8

TO PAY IN PERSON

Ashford Community Center 9377 Route 240 West Valley Jan Tu/Th 8-5 W 5-7 Sat 9-11 Feb Tu 8-2 Th 12-5

Mar Tu 8-2 Th 12-5

Burger Dennis Burger Debra 9393 Stady Rd West Valley, NY 14171

SWIS S/B/L ADDRESS & LEGAL DESCRIPTION & CK DIGIT

29.001-1-19.3 042200 Address: 9393 Stady Rd Town of: Ashford

School: West Valley Central

NYS Tax & Finance School District Code:

57,000

62.00

91.935

240 - Rural res Roll Sect. 1

Parcel Acreage: 12.60 Account No. 1202 **Bank Code** 017

Estimated State Aid:

CNTY 19,991,024

TOWN 144,476

PROPERTY TAXPAYER'S BILL OF RIGHTS

The Total Assessed Value of this property is:

Town Clerk/Tax Collector Office has been moved to the

Front of the building. Please use front door.

The Uniform Percentage of Value used to establish assessments in your municipality was: The assessor estimates the Full Market Value of this property as of July 1, 2012 was:

If you feel your assessment is too high, you have the right to seek a reduction in the future. For further information, please talk to your assessor or go to www.cattco.org/real_property. Please note that the period for filing complaints on the above assessment has passed.

Value Tax Purpose Full Value Estimate Value Exemption Exemption Tax Purpose Full Value Estimate

PROPERTY TAXES Taxing Purpose	<u>Total Tax Levy</u>	% Change From <u>Prior Year</u>	Taxable Assessed Value or Units	Rates per \$1000 or per Unit	Tax Amount	
County Tax - 2014	1,022,579	5.0	57,000.00	13.406789	764.19	
Medicaid	600,078	-2.0	57,000.00	7.867488	448.45	
Town Tax - 2014	414,872	36.5	57,000.00	5.419489	308.91	
West Valley Fire TOT.	AL 167,093	0.0	57,000.00	2.094571	119.39	
If 65 or over, and this is your primary residence, you may be						
eligible for a Sr. Citizen exemption. You must apply by 3/1.						
For more information, call your assessor at 716/942-6016						

Property description(s): 30 05 06

Penaity/Interest	Amount	<u> 1 otai Due</u>
0.00	1,640.94	1,640.94
16.41	1,640.94	1,657.35
32.82	1,640.94	1,673.76
	0.00 16.41	0.00 1,640.94 16.41 1,640.94

TOTAL TAXES DUE

\$1,640.94

Apply For Third Party Notification By: 11/30/2014

CHECK BOX [] AND RETURN ENTIRE BILL FOR RECEIPT

Bill No. 000163 2014 TOWN & COUNTY TAXES 042200 29.001-1-19.3 RECEIVER'S STUB Ashford Town of: Pay By: 01/31/2014 Bank Code 017 0.00 1,640,94 1,640,94 School: West Valley Central 02/28/2014 16.41 1,640.94 1,657.35 Property Address: 9393 Stady Rd TOTAL TAXES DUE 1,640.94 03/31/2014 1,673.76 32.82 \$1,640.94

Burger Dennis Burger Debra 9393 Stady Rd West Valley, NY 14171



* For Fiscal Year 01/01/2014 to 12/31/2014

* Warrant Date 12/11/2013

Bill No. Sequence No.

000170 1237

Page No. 1 of 1

MAKE CHECKS PAYABLE TO:

Patricia R Dashnaw, Tax Coll PO Box 306

West Valley, NY 14171

716-942-6016 ext 8

TO PAY IN PERSON

Ashford Community Center 9377 Route 240 West Valley Jan Tu/Th 8-5 W 5-7 Sat 9-11

Feb Tu 8-2 Th 12-5 Mar Tu 8-2 Th 12-5

Call David Gentner Tracy 10385 Rte 219 Springville, NY 14141 SWIS S/B/L ADDRESS & LEGAL DESCRIPTION & CK DIGIT

19.001-2-11.2 042200 Address: 10385 Us Rte 219

Town of: Ashford

West Valley Central School:

NYS Tax & Finance School District Code:

86,300

62.00

139,194

210 - 1 Family Res Roll Sect. 1 8.90

Parcel Acreage: Account No. 1603 **Bank Code** 017

Estimated State Aid:

CNTY 19,991,024

TOWN 144,476

PROPERTY TAXPAYER'S BILL OF RIGHTS

The Total Assessed Value of this property is:

The Uniform Percentage of Value used to establish assessments in your municipality was: The assessor estimates the Full Market Value of this property as of July 1, 2012 was:

If you feel your assessment is too high, you have the right to seek a reduction in the future. For further information, please talk to your assessor or go to www.cattco.org/real_property. Please note that the period for filing complaints on the above assessment has passed.

For more information, call your assessor at 716/942-6016 Town Clerk/Tax Collector Office has been moved to the

Front of the building. Please use front door.

Value Tax Purpose Full Value Estimate Value Exemption Exemption Tax Purpose Full Value Estimate

PROPERTY TAXES Taxing Purpose		Total Tax Levy	% Change From Prior Year	Taxable Assessed Value or Units	Rates per \$1000 or per Unit	Tax Amount			
Taxing I ui pose		Total Tax Levy	11101 1 Cal		or per Cint	1 ax Amount			
County Tax - 2014		1,022,579	5.0	86,300.00	13.406789	1,157.01			
Medicaid		600,078	-2.0	86,300.00	7.867488	678.96			
Town Tax - 2014		414,872	36.5	86,300.00	5.419489	467.70			
West Valley Fire	TOTAL	167,093	0.0	86,300.00	2.094571	180.76			
If 65 or over, and this is your primary residence, you may be									
eligible for a Sr. Citize	eligible for a Sr. Citizen exemption. You must apply by 3/1.								

Property description(s): 10 06 07

PENALTY SCHEDULE	Penalty/Interest	Amount	Total Due	T
Due By: 01/31/2014	0.00	2,484.43	2,484.43	1
02/28/2014	24.84	2,484.43	2,509.27	
03/31/2014	49.69	2,484.43	2,534.12	

TOTAL TAXES DUE

\$2,484.43

Apply For Third Party Notification By: 11/30/2014

CHECK BOX [] AND RETURN ENTIRE BILL FOR RECEIPT

Bill No. 000170 2014 TOWN & COUNTY TAXES 042200 19.001-2-11.2 RECEIVER'S STUB Ashford Town of: Pay By: 01/31/2014 Bank Code 017 0.00 2,484,43 2,484,43 School: West Valley Central 02/28/2014 24.84 2,484.43 2,509.27 Property Address: 10385 Us Rte 219 TOTAL TAXES DUE 03/31/2014 49.69 2,484.43 2,534.12 \$2,484.43

Call David Gentner Tracy 10385 Rte 219 Springville, NY 14141



* For Fiscal Year 01/01/2014 to 12/31/2014

* Warrant Date 12/11/2013

Bill No. Sequence No.

Page No.

000196

1238 1 of 1

MAKE CHECKS PAYABLE TO:

Patricia R Dashnaw, Tax Coll

PO Box 306

West Valley, NY 14171 716-942-6016 ext 8

> Cichocki Paul J Cichocki Lynn M

5149 Rosyck Hill Rd Machias, NY 14101

TO PAY IN PERSON

Ashford Community Center 9377 Route 240 West Valley Jan Tu/Th 8-5 W 5-7 Sat 9-11

Feb Tu 8-2 Th 12-5 Mar Tu 8-2 Th 12-5 SWIS S/B/L ADDRESS & LEGAL DESCRIPTION & CK DIGIT

29.004-1-5.2 042200

Address: 5149 Roszyk Hill Rd

Town of: Ashford

School: West Valley Central

NYS Tax & Finance School District Code:

73,400

62.00

118,387

270 - Mfg housing Roll Sect. 1

Parcel Acreage: 4.10 Account No. 1376 **Bank Code** 017

Estimated State Aid:

CNTY 19,991,024

TOWN 144,476

PROPERTY TAXPAYER'S BILL OF RIGHTS

The Total Assessed Value of this property is:

The Uniform Percentage of Value used to establish assessments in your municipality was:

The assessor estimates the Full Market Value of this property as of July 1, 2012 was:

If you feel your assessment is too high, you have the right to seek a reduction in the future. For further information, please talk to your assessor or go to www.cattco.org/real_property. Please note that the period for filing complaints

on the above assessment has passed.

Value Tax Purpose Full Value Estimate Value Exemption Exemption Tax Purpose Full Value Estimate

PROPERTY TAXES		% Change From	Taxable Assessed Value or Units	Rates per \$1000		
Taxing Purpose	Total Tax Levy	Prior Year		or per Unit	Tax Amount	
County Tax - 2014	1,022,579	5.0	73,400.00	13.406789	984.06	
Medicaid	600,078	-2.0	73,400.00	7.867488	577.47	
Town Tax - 2014	414,872	36.5	73,400.00	5.419489	397.79	
West Valley Fire TOTAL	167,093	0.0	73,400.00	2.094571	153.74	
If 65 or over, and this is your primary residence, you may be						
eligible for a Sr. Citizen exemption	You must apply by 3/1					

eligible for a Sr. Citizen exemption. You must apply by 3/1. For more information, call your assessor at 716/942-6016 Town Clerk/Tax Collector Office has been moved to the Front of the building. Please use front door.

Property description(s): 12 05 06

PENALTY SCHEDULE	Penaity/Interest	<u>Amount</u>	Total Due
Due By: 01/31/2014	0.00	2,113.06	2,113.06
02/28/2014	21.13	2,113.06	2,134.19
03/31/2014	42.26	2,113.06	2,155.32

TOTAL TAXES DUE

\$2,113.06

Apply For Third Party Notification By: 11/30/2014

Ashford

West Valley Central

5149 Roszyk Hill Rd

CHECK BOX [] AND RETURN ENTIRE BILL FOR RECEIPT

2014 TOWN & COUNTY TAXES RECEIVER'S STUB

03/31/2014

Pay By: 01/31/2014 0.00 2.113.06 02/28/2014 21.13 2,113.06

42.26

2.113.06 2,134.19 2,113.06 2,155.32

Bill No. 000196 042200 29.004-1-5.2 Bank Code 017

TOTAL TAXES DUE

\$2,113.06

Cichocki Paul J Cichocki Lvnn M 5149 Rosvck Hill Rd Machias, NY 14101

Town of:

School:

Property Address:



* For Fiscal Year 01/01/2014 to 12/31/2014

* Warrant Date 12/11/2013

Bill No. Sequence No.

Page No.

000223

1239 1 of 1

MAKE CHECKS PAYABLE TO:

Patricia R Dashnaw, Tax Coll PO Box 306

West Valley, NY 14171

716-942-6016 ext 8

TO PAY IN PERSON

Ashford Community Center 9377 Route 240 West Valley Jan Tu/Th 8-5 W 5-7 Sat 9-11

Feb Tu 8-2 Th 12-5 Mar Tu 8-2 Th 12-5

Comstock Robert 9133 Nys Rte 240 West Valley, NY 14171

SWIS S/B/L ADDRESS & LEGAL DESCRIPTION & CK DIGIT

29.002-1-21 042200

Address: 9133 Nys Rte 240

Town of: Ashford

School: West Valley Central

NYS Tax & Finance School District Code:

80.500

62.00

129.839

Roll Sect. 1 280 - Res Multiple

Parcel Acreage: 1.65 Account No. 0790 **Bank Code** 017

Estimated State Aid:

CNTY 19,991,024

TOWN 144,476

PROPERTY TAXPAYER'S BILL OF RIGHTS

The Total Assessed Value of this property is:

The Uniform Percentage of Value used to establish assessments in your municipality was: The assessor estimates the Full Market Value of this property as of July 1, 2012 was:

If you feel your assessment is too high, you have the right to seek a reduction in the future. For further information, please talk to your assessor or go to www.cattco.org/real_property. Please note that the period for filing complaints

on the above assessment has passed.

Exemption	<u>Value</u>	Tax Purpose	Full Value Estimate	Exemption	Value	Tax Purpose	Full Value Estimate
------------------	--------------	-------------	---------------------	------------------	-------	-------------	---------------------

PROPERTY TAXES Taxing Purpose	<u>S</u>	Total Tax Levy	% Change From Prior Year	Taxable Assessed Value or Units	Rates per \$1000 or per Unit	Tax Amount
County Tax - 2014		1,022,579	5.0	80,500.00	13.406789	1,079.25
Medicaid		600,078	-2.0	80,500.00	7.867488	633.33
Town Tax - 2014		414,872	36.5	80,500.00	5.419489	436.27
West Valley Fire	TOTAL	167,093	0.0	80,500.00	2.094571	168.61
West Valley Light	TOTAL	9,239	0.0	80,500.00	.743235	59.83
If 65 or over, and this	is your prin	nary residence, you may be				
eligible for a Sr. Citizen exemption. You must apply by 3/1.						
For more information, call your assessor at 716/942-6016						
Town Clerk/Tax Colle	ector Office	has been moved to the				

Property description(s): 13 05 06

Front of the building. Please use front door.

PENALTY SCHEDULE	Penalty/Interest	Amount	Total Due	TOTAL TAVECDUE
Due By: 01/31/2014	0.00	2,377.29	2,377.29	TOTAL TAXES DUE
02/28/2014	23.77	2,377.29	2,401.06	
03/31/2014	47.55	2.377.29	2,424.84	

\$2,377.29

Apply For Third Party Notification By: 11/30/2014

CHECK BOX [] AND RETURN ENTIRE BILL FOR RECEIPT

Bill No. 000223 2014 TOWN & COUNTY TAXES 042200 29.002-1-21 RECEIVER'S STUB Ashford Town of: Pay By: 01/31/2014 Bank Code 017 0.00 2,377,29 2,377,29 School: West Valley Central 02/28/2014 23.77 2,377.29 2,401.06 Property Address: 9133 Nys Rte 240 TOTAL TAXES DUE 03/31/2014 47.55 2,424.84 2.377.29 \$2,377.29

Comstock Robert 9133 Nys Rte 240 West Valley, NY 14171



* For Fiscal Year 01/01/2014 to 12/31/2014

* Warrant Date 12/11/2013

Bill No. Sequence No. Page No.

000247

1240 1 of 1

SWIS S/B/L ADDRESS & LEGAL DESCRIPTION & CK DIGIT

MAKE CHECKS PAYABLE TO:

Patricia R Dashnaw, Tax Coll PO Box 306

West Valley, NY 14171

716-942-6016 ext 8

TO PAY IN PERSON

Ashford Community Center 9377 Route 240 West Valley Jan Tu/Th 8-5 W 5-7 Sat 9-11

Feb Tu 8-2 Th 12-5 Mar Tu 8-2 Th 12-5

Courneen Donald Courneen Deborah 11509 Bolton Rd Springville, NY 14141

3.004-2-6.6 042200

Address: 11509 Bolton Rd

Town of: Ashford

Griffith Institute School: NYS Tax & Finance School District Code:

> 210 - 1 Family Res Roll Sect. 1

Parcel Acreage: 1.40

50,400

62.00

81,290

Account No. 1005 **Bank Code** 017

Estimated State Aid:

CNTY 19,991,024

TOWN 144,476

PROPERTY TAXPAYER'S BILL OF RIGHTS

The Total Assessed Value of this property is:

The Uniform Percentage of Value used to establish assessments in your municipality was:

The assessor estimates the Full Market Value of this property as of July 1, 2012 was:

If you feel your assessment is too high, you have the right to seek a reduction in the future. For further information, please talk to your assessor or go to www.cattco.org/real_property. Please note that the period for filing complaints on the above assessment has passed.

Value Tax Purpose Full Value Estimate Value Exemption Exemption Tax Purpose Full Value Estimate

PROPERTY TAXES <u>Taxing Purpose</u>	Total Tax Levy	% Change From <u>Prior Year</u>	Taxable Assessed Value or Units	Rates per \$1000 or per Unit	Tax Amount
County Tax - 2014	1,022,579	5.0	50,400.00	13.406789	675.70
Medicaid	600,078	-2.0	50,400.00	7.867488	396.52
Town Tax - 2014	414,872	36.5	50,400.00	5.419489	273.14
West Valley Fire TOTAL	167,093	0.0	50,400.00	2.094571	105.57
If 65 or over, and this is your primar	ry residence, you may be				
1: 11.1 C C C'	37 4 1 1 2/1				

eligible for a Sr. Citizen exemption. You must apply by 3/1. For more information, call your assessor at 716/942-6016 Town Clerk/Tax Collector Office has been moved to the Front of the building. Please use front door.

Property description(s): 41 -06 -06

renaity/interest	Amount	Total Due
0.00	1,450.93	1,450.93
14.51	1,450.93	1,465.44
29.02	1,450.93	1,479.95
	14.51	0.00 1,450.93 14.51 1,450.93

TOTAL TAXES DUE

29.02

\$1,450.93

000247

\$1,450.93

3.004-2-6.6

Apply For Third Party Notification By: 11/30/2014

1,479.95

CHECK BOX [] AND RETURN ENTIRE BILL FOR RECEIPT

Bill No. 2014 TOWN & COUNTY TAXES 042200 RECEIVER'S STUB Ashford Town of: Pay By: 01/31/2014 Bank Code 017 0.00 1,450.93 1,450.93 School: Griffith Institute 02/28/2014 14.51 1,450.93 1,465.44 Property Address: 11509 Bolton Rd TOTAL TAXES DUE

03/31/2014

Courneen Donald Courneen Deborah 11509 Bolton Rd Springville, NY 14141



1,450.93

* For Fiscal Year 01/01/2014 to 12/31/2014

* Warrant Date 12/11/2013

Bill No.

000263 1241

Sequence No. Page No. 1 of 1

MAKE CHECKS PAYABLE TO:

Patricia R Dashnaw, Tax Coll PO Box 306

West Valley, NY 14171

716-942-6016 ext 8

TO PAY IN PERSON

Ashford Community Center 9377 Route 240 West Valley Jan Tu/Th 8-5 W 5-7 Sat 9-11

Feb Tu 8-2 Th 12-5 Mar Tu 8-2 Th 12-5

Cummings Pamela G 6115 Thomas Corners Rd West Valley, NY 14171

SWIS S/B/L ADDRESS & LEGAL DESCRIPTION & CK DIGIT

11.003-1-3.9 042200

Address: 6115 Thomas Corners Rd

Town of: Ashford

Griffith Institute School:

NYS Tax & Finance School District Code:

210 - 1 Family Res Roll Sect. 1

Parcel Acreage: 1.15 Account No. 1342 **Bank Code** 017

CNTY 19,991,024 **Estimated State Aid:**

60,700

62.00

97,903

TOWN 144,476

PROPERTY TAXPAYER'S BILL OF RIGHTS

The Total Assessed Value of this property is:

The Uniform Percentage of Value used to establish assessments in your municipality was:

The assessor estimates the Full Market Value of this property as of July 1, 2012 was: If you feel your assessment is too high, you have the right to seek a reduction in the future. For further information,

please talk to your assessor or go to www.cattco.org/real_property. Please note that the period for filing complaints on the above assessment has passed.

Exemption	Value	Tax Purpose	Full Value Estimate	Exemption	Value	Tax Purpose	Full Value Estimate
------------------	-------	-------------	---------------------	------------------	-------	-------------	---------------------

PROPERTY TAXES Taxing Purpose	Total Tax Levy	% Change From <u>Prior Year</u>	Taxable Assessed Value or Units	Rates per \$1000 or per Unit	Tax Amount		
County Tax - 2014	1,022,579	5.0	60,700.00	13.406789	813.79		
Medicaid	600,078	-2.0	60,700.00	7.867488	477.56		
Town Tax - 2014	414,872	36.5	60,700.00	5.419489	328.96		
West Valley Fire TOTAL	167,093	0.0	60,700.00	2.094571	127.14		
If 65 or over, and this is your primar	y residence, you may be						
eligible for a Sr. Citizen exemption. You must apply by 3/1.							
For more information, call your assessor at 716/942-6016							
Town Clerk/Tax Collector Office ha	s been moved to the						

Property description(s): 65 06 06

Front of the building. Please use front door.

Penalty/Interest	Amount	<u> 1 otal Due</u>
0.00	1,747.45	1,747.45
17.47	1,747.45	1,764.92
34.95	1,747.45	1,782.40
	0.00 17.47	0.00 1,747.45 17.47 1,747.45

TOTAL TAXES DUE

\$1,747.45

Apply For Third Party Notification By: 11/30/2014

CHECK BOX [] AND RETURN ENTIRE BILL FOR RECEIPT

Bill No. 000263 2014 TOWN & COUNTY TAXES 042200 11.003-1-3.9 RECEIVER'S STUB Ashford Town of: Pay By: 01/31/2014 Bank Code 017 0.00 1,747.45 1.747.45 School: Griffith Institute 02/28/2014 17.47 1,747.45 1,764.92 Property Address: 6115 Thomas Corners Rd TOTAL TAXES DUE 03/31/2014 34.95 1,747.45 1,782.40 \$1,747.45

Cummings Pamela G 6115 Thomas Corners Rd West Valley, NY 14171



* For Fiscal Year 01/01/2014 to 12/31/2014

* Warrant Date 12/11/2013

Bill No. Sequence No.

000264 1242

Page No. 1 of 1

MAKE CHECKS PAYABLE TO:

Patricia R Dashnaw, Tax Coll PO Box 306

West Valley, NY 14171

716-942-6016 ext 8

TO PAY IN PERSON

Ashford Community Center 9377 Route 240 West Valley Jan Tu/Th 8-5 W 5-7 Sat 9-11

Feb Tu 8-2 Th 12-5 Mar Tu 8-2 Th 12-5

Currie Donald W Jr Currie Hirsch Susan P.

Unit 1

10137 Dutch Hill Rd West Valley, NY 14171 SWIS S/B/L ADDRESS & LEGAL DESCRIPTION & CK DIGIT

19.002-1-28.2 042200

Address: 10137 Dutch Hill Rd

Town of: Ashford

West Valley Central School:

NYS Tax & Finance School District Code:

210 - 1 Family Res Roll Sect. 1

Parcel Acreage: 3.75

43,900

62.00

70,806

Account No. 1315 **Bank Code** 017

Estimated State Aid:

CNTY 19,991,024

TOWN 144,476

PROPERTY TAXPAYER'S BILL OF RIGHTS The Total Assessed Value of this property is:

The Uniform Percentage of Value used to establish assessments in your municipality was: The assessor estimates the Full Market Value of this property as of July 1, 2012 was:

If you feel your assessment is too high, you have the right to seek a reduction in the future. For further information, please talk to your assessor or go to www.cattco.org/real_property. Please note that the period for filing complaints

on the above assessment has passed.

Value Tax Purpose Full Value Estimate Value Exemption Exemption Tax Purpose Full Value Estimate

PROPERTY TAXE	<u>S</u>		% Change From	Taxable Assessed Value or Units	Rates per \$1000		
Taxing Purpose		Total Tax Levy	Prior Year		or per Unit	Tax Amount	
County Tax - 2014		1,022,579	5.0	43,900.00	13.406789	588.56	
Medicaid		600,078	-2.0	43,900.00	7.867488	345.38	
Town Tax - 2014		414,872	36.5	43,900.00	5.419489	237.92	
West Valley Fire	TOTAL	167,093	0.0	43,900.00	2.094571	91.95	
If 65 or over, and this is your primary residence, you may be							

eligible for a Sr. Citizen exemption. You must apply by 3/1. For more information, call your assessor at 716/942-6016 Town Clerk/Tax Collector Office has been moved to the Front of the building. Please use front door.

Property description(s): 71 06 06

ENALTY SCHEDULE	Penalty/Interest	<u>Amount</u>	Total Due	TOTAL TAX
ue By: 01/31/2014	0.00	1,263.81	1,263.81	TOTAL TAX
02/28/2014	12.64	1,263.81	1,276.45	
03/31/2014	25.28	1.263.81	1.289.09	

XES DUE \$1,263.81

Apply For Third Party Notification By: 11/30/2014

CHECK BOX [] AND RETURN ENTIRE BILL FOR RECEIPT

Bill No. 000264 2014 TOWN & COUNTY TAXES 042200 19.002-1-28.2 RECEIVER'S STUB Ashford Town of: Pay By: 01/31/2014 Bank Code 017 0.00 1.263.81 1.263.81 School: West Valley Central 02/28/2014 12.64 1,263.81 1,276.45 Property Address: 10137 Dutch Hill Rd TOTAL TAXES DUE 03/31/2014 25.28 1,263.81 1,289.09 \$1,263.81

Currie Donald W Jr Currie Hirsch Susan P. Unit 1 10137 Dutch Hill Rd West Valley, NY 14171



* For Fiscal Year 01/01/2014 to 12/31/2014

* Warrant Date 12/11/2013

Bill No. Sequence No.

000270 1243

Page No.

1243 1 of 1

MAKE CHECKS PAYABLE TO:

Patricia R Dashnaw, Tax Coll PO Box 306

716-942-6016 ext 8

West Valley, NY 14171

TO PAY IN PERSON

Ashford Community Center 9377 Route 240 West Valley Jan Tu/Th 8-5 W 5-7 Sat 9-11 Feb Tu 8-2 Th 12-5 Mar Tu 8-2 Th 12-5

Czapla Jason A Czapla Melissa R 9475 Nys Route 240 West Valley, NY 14171

SWIS S/B/L ADDRESS & LEGAL DESCRIPTION & CK DIGIT

042200 29.011-1-8.1 Address: Nys Rte 240 **Ashford**

School: West Valley Central

NYS Tax & Finance School District Code:

311 - Res vac land **Roll Sect.** 1 **Parcel Dimensions:** 60.00 X 72.00

500

806

62.00

Account No. 0474 Bank Code 017

Estimated State Aid:

CNTY 19,991,024

TOWN 144,476

PROPERTY TAXPAYER'S BILL OF RIGHTS

The Total Assessed Value of this property is:

The **Uniform Percentage of Value** used to establish assessments in your municipality was:

The assessor estimates the **Full Market Value** of this property **as of July 1, 2012 was:**

If you feel your assessment is too high, you have the right to seek a reduction in the future. For further information, please talk to your assessor or go to www.cattco.org/real_property. Please note that the period for filing complaints on the above assessment has passed.

Exemption Value Tax Purpose Full Value Estimate Exemption Value Tax Purpose Full Value Estimate

PROPERTY TAXES		% Change From	Taxable Assessed Value or Units	Rates per \$1000	
Taxing Purpose	Total Tax Levy	Prior Year		or per Unit	Tax Amount
County Tax - 2014	1,022,579	5.0	500.00	13.406789	6.70
Medicaid	600,078	-2.0	500.00	7.867488	3.93
Town Tax - 2014	414,872	36.5	500.00	5.419489	2.71
West Valley Fire TOTAL	167,093	0.0	500.00	2.094571	1.05
West Valley Light TOTAL	9,239	0.0	500.00	.743235	0.37
If 65 or over, and this is your prin	mary residence, you may be				
eligible for a Sr. Citizen exemption. You must apply by 3/1.					

Property description(s): 22 05 06 NRF

Front of the building. Please use front door.

For more information, call your assessor at 716/942-6016 Town Clerk/Tax Collector Office has been moved to the

Penalty/Interest	<u>Amount</u>	Total Due
0.00	14.76	14.76
0.15	14.76	14.91
0.30	14.76	15.06
	0.00 0.15	0.00 14.76 0.15 14.76

TOTAL TAXES DUE

\$14.76

Apply For Third Party Notification By: 11/30/2014

Taxes paid by _____CA CF

CHECK BOX [] AND RETURN ENTIRE BILL FOR RECEIPT

Bill No. 000270 2014 TOWN & COUNTY TAXES 042200 29.011-1-8.1 RECEIVER'S STUB Ashford Town of: Pay By: 01/31/2014 Bank Code 017 0.00 14.76 14.76 School: West Valley Central 02/28/2014 0.15 14.76 14.91 Property Address: Nys Rte 240 TOTAL TAXES DUE 03/31/2014 14.76 15.06 0.30 \$14.76

Czapla Jason A Czapla Melissa R 9475 Nys Route 240 West Valley, NY 14171



* For Fiscal Year 01/01/2014 to 12/31/2014

* Warrant Date 12/11/2013

Bill No. Sequence No.

000271

Page No.

1244 1 of 1

MAKE CHECKS PAYABLE TO:

Patricia R Dashnaw, Tax Coll PO Box 306

West Valley, NY 14171 716-942-6016 ext 8

TO PAY IN PERSON

Ashford Community Center 9377 Route 240 West Valley Jan Tu/Th 8-5 W 5-7 Sat 9-11

Feb Tu 8-2 Th 12-5 Mar Tu 8-2 Th 12-5

Czapla Jason A Czapla Melissa R 9475 Nys Rte 240 West Valley, NY 14171 SWIS S/B/L ADDRESS & LEGAL DESCRIPTION & CK DIGIT

042200 29.011-1-8.2

Address: 9343 Nys Rte 240

Town of: Ashford

School: West Valley Central

NYS Tax & Finance School District Code:

47,500

62.00

76,613

210 - 1 Family Res Roll Sect. 1 **Parcel Dimensions:** 72.00 X 160.00

Account No. 1171 **Bank Code** 017

Estimated State Aid:

CNTY 19,991,024

TOWN 144,476

PROPERTY TAXPAYER'S BILL OF RIGHTS

The Total Assessed Value of this property is:

The Uniform Percentage of Value used to establish assessments in your municipality was: The assessor estimates the Full Market Value of this property as of July 1, 2012 was:

If you feel your assessment is too high, you have the right to seek a reduction in the future. For further information, please talk to your assessor or go to www.cattco.org/real_property. Please note that the period for filing complaints

on the above assessment has passed.

Value Tax Purpose Full Value Estimate Value Exemption Exemption Tax Purpose Full Value Estimate

PROPERTY TAXES <u>Taxing Purpose</u>	Total Tax Levy	% Change From <u>Prior Year</u>	Taxable Assessed Value or Units	Rates per \$1000 or per Unit	Tax Amount
County Tax - 2014	1,022,579	5.0	47,500.00	13.406789	636.82
Medicaid	600,078	-2.0	47,500.00	7.867488	373.71
Town Tax - 2014	414,872	36.5	47,500.00	5.419489	257.43
West Valley Fire TOTAL	167,093	0.0	47,500.00	2.094571	99.49
West Valley Light TOTAL	9,239	0.0	47,500.00	.743235	35.30
If 65 or over, and this is your pr	imary residence, you may be				

eligible for a Sr. Citizen exemption. You must apply by 3/1. For more information, call your assessor at 716/942-6016 Town Clerk/Tax Collector Office has been moved to the Front of the building. Please use front door.

Property description(s): 22 -05

PENALTY SCHEDULE	Penalty/Interest	<u>Amount</u>	Total Due	TOTAL TAYES DIE
Due By: 01/31/2014	0.00	1,402.75	1,402.75	TOTAL TAXES DUE
02/28/2014	14.03	1,402.75	1,416.78	
03/31/2014	28.06	1,402.75	1.430.81	

\$1,402.75

Apply For Third Party Notification By: 11/30/2014

CHECK BOX [] AND RETURN ENTIRE BILL FOR RECEIPT

Bill No. 000271 2014 TOWN & COUNTY TAXES 042200 29.011-1-8.2 RECEIVER'S STUB Ashford Town of: Pay By: 01/31/2014 Bank Code 017 0.00 1,402,75 1,402.75 School: West Valley Central 02/28/2014 14.03 1,402.75 1,416.78 Property Address: 9343 Nys Rte 240 TOTAL TAXES DUE 03/31/2014 28.06 1,402.75 1,430.81 \$1,402.75

Czapla Jason A Czapla Melissa R 9475 Nys Rte 240 West Valley, NY 14171



* For Fiscal Year 01/01/2014 to 12/31/2014

MAKE CHECKS PAYABLE TO:

* Warrant Date 12/11/2013

Bill No. Sequence No. Page No. 000278 1245

1245 1 of 1

SWIS S/B/L ADDRESS & LEGAL DESCRIPTION & CK DIGIT

TO PAY IN PERSON

Patricia R Dashnaw, Tax Coll PO Box 306

West Valley, NY 14171

716-942-6016 ext 8

Ashford Community Center 9377 Route 240 West Valley Jan Tu/Th 8-5 W 5-7 Sat 9-11 Feb Tu 8-2 Th 12-5

Feb Tu 8-2 Th 12-5 Mar Tu 8-2 Th 12-5

Dahlman Gregory J Dahlman Elizabeth A 9767 Burns Hill Rd West Valley, NY 14171 **042200 20.004-1-36.3 Address:** 9817 Burns Hill Rd

Address: 9817 Burns Hill Ro

Town of: Ashford

School: West Valley Central

NYS Tax & Finance School District Code:

88,000

62.00

141.935

210 - 1 Family Res **Roll Sect.** 1

Parcel Acreage: 4.75 Account No. 1619 Bank Code 017

Estimated State Aid:

CNTY 19,991,024

TOWN 144,476

PROPERTY TAXPAYER'S BILL OF RIGHTS

The Total Assessed Value of this property is:

The **Uniform Percentage of Value** used to establish assessments in your municipality was:

The assessor estimates the **Full Market Value** of this property **as of July 1, 2012 was:**

If you feel your assessment is too high, you have the right to seek a reduction in the future. For further information, please talk to your assessor or go to www.cattco.org/real_property. Please note that the period for filing complaints

on the above assessment has passed.

Town Clerk/Tax Collector Office has been moved to the

Front of the building. Please use front door.

Exemption	<u>Value</u>	Tax Purpose	Full Value Estimate	Exemption	Value	Tax Purpose	Full Value Estimate
------------------	--------------	-------------	---------------------	------------------	-------	-------------	---------------------

PROPERTY TAXES		% Change From	Taxable Assessed Value or Units	Rates per \$1000	
Taxing Purpose	Total Tax Levy	Prior Year		or per Unit	Tax Amount
County Tax - 2014	1,022,579	5.0	88,000.00	13.406789	1,179.80
Medicaid	600,078	-2.0	88,000.00	7.867488	692.34
Town Tax - 2014	414,872	36.5	88,000.00	5.419489	476.92
West Valley Fire TOTAL	L 167,093	0.0	88,000.00	2.094571	184.32
If 65 or over, and this is your primary residence, you may be					
eligible for a Sr. Citizen exemp	otion. You must apply by 3/1.				
For more information, call you	r assessor at 716/942-6016				

Property description(s): 15-5-6

PENALTY SCHEDULE	Penalty/Interest	Amount	Total Due	TOTAL TAXES DIE
Due By: 01/31/2014	0.00	2,533.38	2,533.38	TOTAL TAXES DUE
02/28/2014	25.33	2,533.38	2,558.71	
03/31/2014	50.67	2,533.38	2,584.05	

\$2,533.38

Apply For Third Party Notification By: 11/30/2014

Taxes paid by _____CA CF

CHECK BOX [] AND RETURN ENTIRE BILL FOR RECEIPT

Bill No. 000278 2014 TOWN & COUNTY TAXES 042200 20.004-1-36.3 RECEIVER'S STUB Ashford Town of: Pay By: 01/31/2014 Bank Code 017 0.00 2,533,38 2,533.38 School: West Valley Central 02/28/2014 25.33 2,533.38 2,558.71 Property Address: 9817 Burns Hill Rd TOTAL TAXES DUE 03/31/2014 50.67 2,584.05 2.533.38 \$2,533.38

Dahlman Gregory J Dahlman Elizabeth A 9767 Burns Hill Rd West Valley, NY 14171



* For Fiscal Year 01/01/2014 to 12/31/2014

* Warrant Date 12/11/2013

Bill No. Sequence No.

2.05

SWIS S/B/L ADDRESS & LEGAL DESCRIPTION & CK DIGIT

West Valley Central

1532

70,900

62.00

114,355

017

NYS Tax & Finance School District Code:

19.002-1-7.2

Ashford

6769 Cross Rd

042200

Address:

Town of:

School:

Page No.

000287 1246

1 of 1

Roll Sect. 1

MAKE CHECKS PAYABLE TO:

Patricia R Dashnaw, Tax Coll

PO Box 306

West Valley, NY 14171

716-942-6016 ext 8

TO PAY IN PERSON

Ashford Community Center 9377 Route 240 West Valley Jan Tu/Th 8-5 W 5-7 Sat 9-11

Feb Tu 8-2 Th 12-5

Mar Tu 8-2 Th 12-5

Darnley Kimberly 6769 Čross Rd

Springville, NY 14141

Darnley William

Estimated State Aid:

270 - Mfg housing

Parcel Acreage:

Account No.

Bank Code

CNTY 19,991,024

TOWN 144,476

PROPERTY TAXPAYER'S BILL OF RIGHTS

The Total Assessed Value of this property is:

The Uniform Percentage of Value used to establish assessments in your municipality was:

The assessor estimates the Full Market Value of this property as of July 1, 2012 was:

If you feel your assessment is too high, you have the right to seek a reduction in the future. For further information, please talk to your assessor or go to www.cattco.org/real_property. Please note that the period for filing complaints on the above assessment has passed.

For more information, call your assessor at 716/942-6016 Town Clerk/Tax Collector Office has been moved to the

Value Tax Purpose Full Value Estimate Value Exemption Exemption Tax Purpose Full Value Estimate 7,440 COUNTY/TOWN Wvet C/t 12,000

PROPERTY TAXES	<u>s</u>		% Change From	Taxable Assessed Value or Units	Rates per \$1000			
Taxing Purpose		Total Tax Levy	Prior Year		<u>or per Unit</u>	Tax Amount		
County Tax - 2014		1,022,579	5.0	63,460.00	13.406789	850.79		
Medicaid		600,078	-2.0	63,460.00	7.867488	499.27		
Town Tax - 2014		414,872	36.5	63,460.00	5.419489	343.92		
West Valley Fire	TOTAL	167,093	0.0	70,900.00	2.094571	148.51		
If 65 or over, and this is your primary residence, you may be								
eligible for a Sr. Citiz	eligible for a Sr. Citizen exemption. You must apply by 3/1.							

Property description(s): 72/76/77 06 06

Front of the building. Please use front door.

PENALTY SCHEDU	LE <u>Penaity/Interest</u>	<u>Amount</u>	Total Due
Due By: 01/31/2014	0.00	1,842.49	1,842.49
02/28/2014	18.42	1,842.49	1,860.91
03/31/2014	36.85	1,842.49	1,879.34

TOTAL TAXES DUE

\$1,842.49

Apply For Third Party Notification By: 11/30/2014

CHECK BOX [] AND RETURN ENTIRE BILL FOR RECEIPT

Bill No. 000287 2014 TOWN & COUNTY TAXES 042200 19.002-1-7.2 RECEIVER'S STUB Ashford Town of: Pay By: 01/31/2014 Bank Code 017 0.00 1.842.49 1.842.49 School: West Valley Central 02/28/2014 18.42 1,842.49 1,860.91 Property Address: 6769 Cross Rd TOTAL TAXES DUE 03/31/2014 1,842.49 1,879.34 36.85 \$1,842.49

Darnley William Darnley Kimberly 6769 Cross Rd Springville, NY 14141



* For Fiscal Year 01/01/2014 to 12/31/2014

* Warrant Date 12/11/2013

Bill No. Sequence No.

000296 1247

Page No. 1 of 1

MAKE CHECKS PAYABLE TO:

Patricia R Dashnaw, Tax Coll

PO Box 306

West Valley, NY 14171

716-942-6016 ext 8

TO PAY IN PERSON

Ashford Community Center 9377 Route 240 West Valley Jan Tu/Th 8-5 W 5-7 Sat 9-11

Feb Tu 8-2 Th 12-5

Mar Tu 8-2 Th 12-5

Decot Dennis J Decot Christi 9077 Route 219

West Valley, NY 14171

SWIS S/B/L ADDRESS & LEGAL DESCRIPTION & CK DIGIT

28.002-1-29 042200

Address: 9077 Us Rte 219

Town of: Ashford

West Valley Central School:

NYS Tax & Finance School District Code:

240 - Rural res Roll Sect. 1 13.19

68,300

62.00

110,161

Parcel Acreage: Account No. 0152 **Bank Code** 017

Estimated State Aid:

CNTY 19,991,024

Full Value Estimate

TOWN 144,476

PROPERTY TAXPAYER'S BILL OF RIGHTS

The Total Assessed Value of this property is:

The Uniform Percentage of Value used to establish assessments in your municipality was:

The assessor estimates the Full Market Value of this property as of July 1, 2012 was:

If you feel your assessment is too high, you have the right to seek a reduction in the future. For further information,

please talk to your assessor or go to www.cattco.org/real_property. Please note that the period for filing complaints on the above assessment has passed.

Value Tax Purpose Full Value Estimate Value Exemption Exemption Tax Purpose

Cvet C/t 12,400 COUNTY/TOWN 20,000

PROPERTY TAXE Taxing Purpose	E <u>S</u>	Total Tax Levy	% Change From <u>Prior Year</u>	Taxable Assessed Value or Units	Rates per \$1000 or per Unit	Tax Amount
County Tax - 2014		1,022,579	5.0	55,900.00	13.406789	749.44
Medicaid		600,078	-2.0	55,900.00	7.867488	439.79
Town Tax - 2014		414,872	36.5	55,900.00	5.419489	302.95
West Valley Fire	TOTAL	167,093	0.0	68,300.00	2.094571	143.06
Ashford Light	TOTAL	2,311	0.0	68,300.00	.560332	38.27
If 65 or over and thi	ie ie vour nri ma	ry residence, you may be				

If 65 or over, and this is your primary residence, you may be eligible for a Sr. Citizen exemption. You must apply by 3/1. For more information, call your assessor at 716/942-6016 Town Clerk/Tax Collector Office has been moved to the Front of the building. Please use front door.

Property description(s): 53 05 06

PENALTY SCHEDULE	Penalty/Interest	Amount	Total Due	TOTAL TAYED DIE
Due By: 01/31/2014	0.00	1,673.51	1,673.51	TOTAL TAXES DUE
02/28/2014	16.74	1,673.51	1,690.25	
03/31/2014	33.47	1.673.51	1,706.98	

\$1,673.51

000296

\$1,673.51

28.002-1-29

Apply For Third Party Notification By: 11/30/2014

1,706.98

CHECK BOX [] AND RETURN ENTIRE BILL FOR RECEIPT

Bill No. 2014 TOWN & COUNTY TAXES 042200 RECEIVER'S STUB Ashford Town of: Pay By: 01/31/2014 Bank Code 017 0.00 1.673.51 1.673.51 School: West Valley Central 02/28/2014 16.74 1,673.51 1,690.25 Property Address: 9077 Us Rte 219 TOTAL TAXES DUE

03/31/2014

Decot Dennis J Decot Christi 9077 Route 219 West Valley, NY 14171



1,673.51

33.47

* For Fiscal Year 01/01/2014 to 12/31/2014

* Warrant Date 12/11/2013

Bill No. Sequence No.

000299 1248

Page No. 1 of 1

MAKE CHECKS PAYABLE TO:

Patricia R Dashnaw, Tax Coll PO Box 306

West Valley, NY 14171

716-942-6016 ext 8

TO PAY IN PERSON

Ashford Community Center 9377 Route 240 West Valley Jan Tu/Th 8-5 W 5-7 Sat 9-11 Feb Tu 8-2 Th 12-5

Mar Tu 8-2 Th 12-5

DeGolier Darla 8760 Rte 240

West Valley, NY 14171

SWIS S/B/L ADDRESS & LEGAL DESCRIPTION & CK DIGIT

29.004-1-13.7 042200 Address: 8760 Nys Rte 240

Town of: Ashford School: West Valley Central

NYS Tax & Finance School District Code:

56,700

62.00

91.452

210 - 1 Family Res Roll Sect. 1

Parcel Acreage: 3.15 1428

Account No. **Bank Code** 017

Estimated State Aid:

CNTY 19,991,024

TOWN 144,476

PROPERTY TAXPAYER'S BILL OF RIGHTS

The Total Assessed Value of this property is:

The Uniform Percentage of Value used to establish assessments in your municipality was: The assessor estimates the Full Market Value of this property as of July 1, 2012 was:

If you feel your assessment is too high, you have the right to seek a reduction in the future. For further information, please talk to your assessor or go to www.cattco.org/real_property. Please note that the period for filing complaints on the above assessment has passed.

Town Clerk/Tax Collector Office has been moved to the

Front of the building. Please use front door.

Exemption	<u>Value</u> <u>Tax Purpose</u>	Full Value Estimate	<u>Exemption</u>	Value	Tax Purpose	Full Value Estimate
Cw_15_vet/	7,440 COUNTY/TOWN	12,000				

PROPERTY TAXE	<u>S</u>		% Change From	Taxable Assessed Value or Units	Rates per \$1000		
Taxing Purpose		Total Tax Levy	Prior Year	Tunuse Tablessed Value of Chills	or per Unit	Tax Amount	
County Tax - 2014		1,022,579	5.0	49,260.00	13.406789	660.42	
Medicaid		600,078	-2.0	49,260.00	7.867488	387.55	
Town Tax - 2014		414,872	36.5	49,260.00	5.419489	266.96	
West Valley Fire	TOTAL	167,093	0.0	56,700.00	2.094571	118.76	
If 65 or over, and this	If 65 or over, and this is your primary residence, you may be						
eligible for a Sr. Citizen exemption. You must apply by 3/1.							
For more information	n, call your ass	sessor at 716/942-6016					

Property description(s): 12,5,6

PENALTY SCHEDULE	Penalty/Interest	Amount	Total Due	TOTAL TAXES DIE
Due By: 01/31/2014	0.00	1,433.69	1,433.69	TOTAL TAXES DUE
02/28/2014	14.34	1,433.69	1,448.03	
03/31/2014	28.67	1,433.69	1,462.36	

\$1,433.69

Apply For Third Party Notification By: 11/30/2014

CHECK BOX [] AND RETURN ENTIRE BILL FOR RECEIPT

Bill No. 000299 2014 TOWN & COUNTY TAXES 042200 29.004-1-13.7 RECEIVER'S STUB Ashford Town of: Pay By: 01/31/2014 Bank Code 017 0.00 1,433,69 1,433.69 School: West Valley Central 02/28/2014 14.34 1,433.69 1,448.03 Property Address: 8760 Nys Rte 240 TOTAL TAXES DUE 03/31/2014 28.67 1,433.69 1,462.36 \$1,433.69

DeGolier Darla 8760 Rte 240 West Valley, NY 14171



* For Fiscal Year 01/01/2014 to 12/31/2014

* Warrant Date 12/11/2013

Bill No. Sequence No.

000320

Page No.

1249 1 of 1

MAKE CHECKS PAYABLE TO:

Patricia R Dashnaw, Tax Coll PO Box 306

West Valley, NY 14171

716-942-6016 ext 8

TO PAY IN PERSON

Ashford Community Center 9377 Route 240 West Valley Jan Tu/Th 8-5 W 5-7 Sat 9-11

Feb Tu 8-2 Th 12-5 Mar Tu 8-2 Th 12-5

Domes Alan P Domes Carol E 9286 Rte 219 West Valley, NY 14171 SWIS S/B/L ADDRESS & LEGAL DESCRIPTION & CK DIGIT

28.002-1-10 042200

Address: 9286 Us Rte 219

Town of: Ashford

West Valley Central School:

NYS Tax & Finance School District Code: 210 - 1 Family Res Roll Sect. 1

66,900

62.00

Parcel Acreage: 1.21 Account No. 0794 **Bank Code** 017

Estimated State Aid:

CNTY 19,991,024

TOWN 144,476

PROPERTY TAXPAYER'S BILL OF RIGHTS

The Total Assessed Value of this property is:

The Uniform Percentage of Value used to establish assessments in your municipality was: The assessor estimates the Full Market Value of this property as of July 1, 2012 was:

107.903 If you feel your assessment is too high, you have the right to seek a reduction in the future. For further information, please talk to your assessor or go to www.cattco.org/real_property. Please note that the period for filing complaints

on the above assessment has passed.

Value Tax Purpose Full Value Estimate Value Exemption Exemption Tax Purpose Full Value Estimate

PROPERTY TAXES Taxing Purpose		Total Tax Levy	% Change From <u>Prior Year</u>	Taxable Assessed Value or Units	Rates per \$1000 or per Unit	Tax Amount						
County Tax - 2014		1,022,579	5.0	66,900.00	13.406789	896.91						
Medicaid		600,078	-2.0	66,900.00	7.867488	526.33						
Town Tax - 2014		414,872	36.5	66,900.00	5.419489	362.56						
West Valley Fire	TOTAL	167,093	0.0	66,900.00	2.094571	140.13						
Ashford Light	TOTAL	2,311	0.0	66,900.00	.560332	37.49						
If 65 or over, and this i	s your primar	ry residence, you may be		If 65 or over, and this is your primary residence, you may be								

eligible for a Sr. Citizen exemption. You must apply by 3/1. For more information, call your assessor at 716/942-6016 Town Clerk/Tax Collector Office has been moved to the Front of the building. Please use front door.

Property description(s): 62 05 06

F,F(-)					
PENALTY SCHEDULE	Penalty/Interest	Amount	Total Due	TOTAL TAVES DUE	¢1 062 12
Due By: 01/31/2014	0.00	1,963.42	1,963.42	TOTAL TAXES DUE	\$1,963.42
02/28/2014	19.63	1,963.42	1,983.05		
03/31/2014	39.27	1 963 42	2 002 69		

Apply For Third Party Notification By: 11/30/2014

CHECK BOX [] AND RETURN ENTIRE BILL FOR RECEIPT

Bill No. 000320 2014 TOWN & COUNTY TAXES 042200 28.002-1-10 RECEIVER'S STUB Ashford Town of: Pay By: 01/31/2014 Bank Code 017 0.00 1.963.42 1.963.42 School: West Valley Central 02/28/2014 19.63 1,963.42 1,983.05 Property Address: 9286 Us Rte 219 TOTAL TAXES DUE 03/31/2014 39.27 1,963.42 2,002.69 \$1,963.42

Domes Alan P Domes Carol E 9286 Rte 219 West Valley, NY 14171



* For Fiscal Year 01/01/2014 to 12/31/2014

* Warrant Date 12/11/2013

Bill No. Sequence No.

000330

Page No.

1250 1 of 1

MAKE CHECKS PAYABLE TO:

Patricia R Dashnaw, Tax Coll PO Box 306

716-942-6016 ext 8

West Valley, NY 14171

TO PAY IN PERSON

Ashford Community Center 9377 Route 240 West Valley Jan Tu/Th 8-5 W 5-7 Sat 9-11 Feb Tu 8-2 Th 12-5 Mar Tu 8-2 Th 12-5

Dudziak Daniel G Dudziak Suzanne 10600 Edies Rd Springville, NY 14141

SWIS S/B/L ADDRESS & LEGAL DESCRIPTION & CK DIGIT

10.004-1-36 042200 Address: 10600 Edies Rd Town of: Ashford Griffith Institute School:

NYS Tax & Finance School District Code:

210 - 1 Family Res Roll Sect. 1 Parcel Acreage: 6.10

Account No. 0471 **Bank Code** 017

Estimated State Aid:

CNTY 19,991,024

TOWN 144,476 125,000

The Total Assessed Value of this property is: The Uniform Percentage of Value used to establish assessments in your municipality was: 62.00 The assessor estimates the Full Market Value of this property as of July 1, 2012 was: 201.613

If you feel your assessment is too high, you have the right to seek a reduction in the future. For further information, please talk to your assessor or go to www.cattco.org/real_property. Please note that the period for filing complaints on the above assessment has passed.

For more information, call your assessor at 716/942-6016 Town Clerk/Tax Collector Office has been moved to the

PROPERTY TAXPAYER'S BILL OF RIGHTS

Value Tax Purpose Full Value Estimate Value Exemption Exemption Tax Purpose Full Value Estimate Cvet C/t 12,400 COUNTY/TOWN 20,000

PROPERTY TAXES	<u>s</u>		% Change From	Taxable Assessed Value or Units	Rates per_\$1000			
Taxing Purpose		Total Tax Levy	Prior Year		<u>or per Unit</u>	Tax Amount		
County Tax - 2014		1,022,579	5.0	112,600.00	13.406789	1,509.60		
Medicaid		600,078	-2.0	112,600.00	7.867488	885.88		
Town Tax - 2014		414,872	36.5	112,600.00	5.419489	610.23		
West Valley Fire	TOTAL	167,093	0.0	125,000.00	2.094571	261.82		
If 65 or over, and this	If 65 or over, and this is your primary residence, you may be							
eligible for a Sr. Citiz	zen exemption.	You must apply by 3/1.						

Property description(s): 73 06 06

Front of the building. Please use front door.

PENALTY SCHEDULE	Penalty/Interest	Amount	Total Due	TOTAL
Due By: 01/31/2014	0.00	3,267.53	3,267.53	TOTAL
02/28/2014	32.68	3,267.53	3,300.21	
03/31/2014	65.35	3,267.53	3,332.88	

\$3,267.53

Apply For Third Party Notification By: 11/30/2014

TAXES DUE

CHECK BOX [] AND RETURN ENTIRE BILL FOR RECEIPT

Bill No. 000330 2014 TOWN & COUNTY TAXES 042200 RECEIVER'S STUB 10.004-1-36 Ashford Town of: Pay By: 01/31/2014 Bank Code 017 0.00 3.267.53 3.267.53 School: Griffith Institute 02/28/2014 32.68 3,267.53 3,300.21 Property Address: 10600 Edies Rd TOTAL TAXES DUE 03/31/2014 65.35 3,267.53 3,332.88 \$3,267.53

Dudziak Daniel G Dudziak Suzanne 10600 Edies Rd Springville, NY 14141



* For Fiscal Year 01/01/2014 to 12/31/2014

* Warrant Date 12/11/2013

Bill No. Sequence No.

000365

Page No.

1251 1 of 1

MAKE CHECKS PAYABLE TO:

Patricia R Dashnaw, Tax Coll

PO Box 306 West Valley, NY 14171

716-942-6016 ext 8

TO PAY IN PERSON

Ashford Community Center 9377 Route 240 West Valley Jan Tu/Th 8-5 W 5-7 Sat 9-11 Feb Tu 8-2 Th 12-5

Mar Tu 8-2 Th 12-5

Erlandson Leanna L 5304 Gooseneck Rd West Valley, NY 14171

SWIS S/B/L ADDRESS & LEGAL DESCRIPTION & CK DIGIT

20.002-3-7 042200

Address: 5304 Gooseneck Rd

Town of: Ashford

West Valley Central School:

NYS Tax & Finance School District Code:

71,100

62.00

114,677

210 - 1 Family Res Roll Sect. 1

Parcel Acreage: 3.12 0035

Account No. **Bank Code** 017

Estimated State Aid:

CNTY 19,991,024

TOWN 144,476

PROPERTY TAXPAYER'S BILL OF RIGHTS

The Total Assessed Value of this property is:

The Uniform Percentage of Value used to establish assessments in your municipality was: The assessor estimates the Full Market Value of this property as of July 1, 2012 was:

If you feel your assessment is too high, you have the right to seek a reduction in the future. For further information, please talk to your assessor or go to www.cattco.org/real_property. Please note that the period for filing complaints on the above assessment has passed.

Value Tax Purpose Full Value Estimate Value Exemption Exemption Tax Purpose Full Value Estimate

PROPERTY TAXES		% Change From	Taxable Assessed Value or Units	Rates per \$1000			
Taxing Purpose	Total Tax Levy	Prior Year		or per Unit	Tax Amount		
County Tax - 2014	1,022,579	5.0	71,100.00	13.406789	953.22		
Medicaid	600,078	-2.0	71,100.00	7.867488	559.38		
Town Tax - 2014	414,872	36.5	71,100.00	5.419489	385.33		
West Valley Fire TOTAL	167,093	0.0	71,100.00	2.094571	148.92		
If 65 or over, and this is your primary residence, you may be							
eligible for a Sr. Citizen exemption.	You must apply by 3/1.						

For more information, call your assessor at 716/942-6016 Town Clerk/Tax Collector Office has been moved to the Front of the building. Please use front door.

Property description(s): 43 06 06

PENALTY SCHEDULE	Penalty/Interest	Amount	Total Due	TOTAL T
Due By: 01/31/2014	0.00	2,046.85	2,046.85	TOTAL TA
02/28/2014	20.47	2,046.85	2,067.32	
03/31/2014	40.94	2,046.85	2,087.79	

AXES DUE

\$2,046.85

000365

20.002-3-7

\$2,046.85

Bill No.

042200

Bank Code 017

TOTAL TAXES DUE

Apply For Third Party Notification By: 11/30/2014

West Valley Central

5304 Gooseneck Rd

CHECK BOX [] AND RETURN ENTIRE BILL FOR RECEIPT

2014 TOWN & COUNTY TAXES RECEIVER'S STUB Ashford Town of:

Pay By: 01/31/2014 0.00 2,046.85 2.046.85 02/28/2014 20.47 2,046.85 2,067.32 03/31/2014 40.94 2,046.85 2,087.79

Erlandson Leanna L 5304 Gooseneck Rd West Valley, NY 14171

School:

Property Address:



* For Fiscal Year 01/01/2014 to 12/31/2014

* Warrant Date 12/11/2013

Bill No. Sequence No.

000383

1252 1 of 1

Page No.

MAKE CHECKS PAYABLE TO:

Patricia R Dashnaw, Tax Coll PO Box 306

West Valley, NY 14171

716-942-6016 ext 8

TO PAY IN PERSON

Ashford Community Center 9377 Route 240 West Valley Jan Tu/Th 8-5 W 5-7 Sat 9-11

Feb Tu 8-2 Th 12-5 Mar Tu 8-2 Th 12-5

Feldman Lawrence D Feldman Susan E 119 Pinecliff Dr West Valley, NY 14171 SWIS S/B/L ADDRESS & LEGAL DESCRIPTION & CK DIGIT

29.007-3-20.2 042200 Address: 5456 Pinecliff Dr

Town of: Ashford

West Valley Central School:

NYS Tax & Finance School District Code:

79,300

62.00

210 - 1 Family Res Roll Sect. 1 **Parcel Dimensions:** 110.00 X 98.59

Account No. 1152 **Bank Code** 017

Estimated State Aid:

CNTY 19,991,024

TOWN 144,476

PROPERTY TAXPAYER'S BILL OF RIGHTS

The Total Assessed Value of this property is:

The Uniform Percentage of Value used to establish assessments in your municipality was: The assessor estimates the Full Market Value of this property as of July 1, 2012 was:

127,903 If you feel your assessment is too high, you have the right to seek a reduction in the future. For further information, please talk to your assessor or go to www.cattco.org/real_property. Please note that the period for filing complaints

on the above assessment has passed.

For more information, call your assessor at 716/942-6016 Town Clerk/Tax Collector Office has been moved to the

Value Tax Purpose Full Value Estimate Value Exemption Exemption Tax Purpose Full Value Estimate

PROPERTY TAXES		% Change From	Taxable Assessed Value or Units	Rates per \$1000							
Taxing Purpose	Total Tax Levy	Prior Year		or per Unit	Tax Amount						
County Tax - 2014	1,022,579	5.0	79,300.00	13.406789	1,063.16						
Medicaid	600,078	-2.0	79,300.00	7.867488	623.89						
Town Tax - 2014	414,872	36.5	79,300.00	5.419489	429.77						
West Valley Fire TOTAL	167,093	0.0	79,300.00	2.094571	166.10						
West Valley Light TOTAL	9,239	0.0	79,300.00	.743235	58.94						
If 65 or over, and this is your pri	mary residence, you may be										
eligible for a Sr. Citizen exempt	ion. You must apply by 3/1.			eligible for a Sr. Citizen exemption. You must apply by 3/1.							

Property description(s): 22 05 06

Front of the building. Please use front door.

PENALTY SCHEDULE	Penalty/Interest	Amount	Total Due	тот
Due By: 01/31/2014	0.00	2,341.86	2,341.86	TOTA
02/28/2014	23.42	2,341.86	2,365.28	
03/31/2014	46.84	2,341.86	2,388.70	

AL TAXES DUE

\$2,341.86

Apply For Third Party Notification By: 11/30/2014

CHECK BOX [] AND RETURN ENTIRE BILL FOR RECEIPT

Bill No. 000383 2014 TOWN & COUNTY TAXES 042200 29.007-3-20.2 RECEIVER'S STUB Ashford Town of: Pay By: 01/31/2014 Bank Code 017 0.00 2.341.86 2,341.86 School: West Valley Central 02/28/2014 23.42 2,341.86 2,365.28 Property Address: 5456 Pinecliff Dr TOTAL TAXES DUE 03/31/2014 46.84 2,341.86 2,388.70 \$2,341.86

Feldman Lawrence D Feldman Susan E 119 Pinecliff Dr West Valley, NY 14171



* For Fiscal Year 01/01/2014 to 12/31/2014

* Warrant Date 12/11/2013

Bill No. Sequence No.

000395 1253

Roll Sect. 1

Page No.

1 of 1

MAKE CHECKS PAYABLE TO:

Patricia R Dashnaw, Tax Coll PO Box 306

West Valley, NY 14171

716-942-6016 ext 8

TO PAY IN PERSON

Ashford Community Center 9377 Route 240 West Valley Jan Tu/Th 8-5 W 5-7 Sat 9-11

Feb Tu 8-2 Th 12-5 Mar Tu 8-2 Th 12-5

Fink Gerard M 10302 Dutch Hill Rd West Valley, NY 14171

SWIS S/B/L ADDRESS & LEGAL DESCRIPTION & CK DIGIT

19.002-1-19 042200

Address: 10302 Dutch Hill Rd

Town of: Ashford

Griffith Institute School:

NYS Tax & Finance School District Code:

210 - 1 Family Res

48,600

62.00

78,387

Parcel Acreage: 5.70 Account No. 0139 **Bank Code** 017

Estimated State Aid:

CNTY 19,991,024

TOWN 144,476

PROPERTY TAXPAYER'S BILL OF RIGHTS

The Total Assessed Value of this property is:

The Uniform Percentage of Value used to establish assessments in your municipality was: The assessor estimates the Full Market Value of this property as of July 1, 2012 was:

If you feel your assessment is too high, you have the right to seek a reduction in the future. For further information, please talk to your assessor or go to www.cattco.org/real_property. Please note that the period for filing complaints

on the above assessment has passed.

Exemption	Value	Tax Purpose	Full Value Estimate	Exemption	Value	Tax Purpose	Full Value Estimate
Exchiption	v aruc	Tux Turpose	I dii value Estillate	Excliption	v aruc	Tax Turpose	Tull value Estillate

PROPERTY TAXES Taxing Purpose	<u>Total Tax Levy</u>	% Change From <u>Prior Year</u>	Taxable Assessed Value or Units	Rates per \$1000 or per Unit	Tax Amount				
County Tax - 2014	1,022,579	5.0	48,600.00	13.406789	651.57				
Medicaid	600,078	-2.0	48,600.00	7.867488	382.36				
Town Tax - 2014	414,872	36.5	48,600.00	5.419489	263.39				
West Valley Fire TO	TAL 167,093	0.0	48,600.00	2.094571	101.80				
If 65 or over, and this is yo	ur primary residence, you may be								
eligible for a Sr. Citizen ex-	eligible for a Sr. Citizen exemption. You must apply by 3/1.								
For more information, call your assessor at 716/942-6016									
Town Clerk/Tax Collector	Office has been moved to the								

Property description(s): 72 06 06

Front of the building. Please use front door.

renaity/interest	Amount	Total Due
0.00	1,399.12	1,399.12
13.99	1,399.12	1,413.11
27.98	1,399.12	1,427.10
	0.00 13.99	0.00 1,399.12 13.99 1,399.12

TOTAL TAXES DUE

\$1,399.12

Apply For Third Party Notification By: 11/30/2014

CHECK BOX [] AND RETURN ENTIRE BILL FOR RECEIPT

Bill No. 000395 2014 TOWN & COUNTY TAXES 042200 19.002-1-19 RECEIVER'S STUB Ashford Town of: 1,399,12 Bank Code 017 Pay By: 01/31/2014 0.00 1,399,12 School: Griffith Institute 02/28/2014 13.99 1,399.12 1,413.11 Property Address: TOTAL TAXES DUE 10302 Dutch Hill Rd 1,399.12 03/31/2014 27.98 1,427.10 \$1,399.12

Fink Gerard M 10302 Dutch Hill Rd West Valley, NY 14171



* For Fiscal Year 01/01/2014 to 12/31/2014

* Warrant Date 12/11/2013

Bill No. Sequence No.

000397 1254

Page No.

1 of 1

MAKE CHECKS PAYABLE TO:

Patricia R Dashnaw, Tax Coll PO Box 306

West Valley, NY 14171

716-942-6016 ext 8

TO PAY IN PERSON

Ashford Community Center 9377 Route 240 West Valley Jan Tu/Th 8-5 W 5-7 Sat 9-11

Feb Tu 8-2 Th 12-5 Mar Tu 8-2 Th 12-5

Fiorella David T 9645 Nys Rte 240 West Valley, NY 14171 SWIS S/B/L ADDRESS & LEGAL DESCRIPTION & CK DIGIT

20.003-2-9.2 042200 Address: 9645 Nys Rte 240

Town of: Ashford

School: West Valley Central

NYS Tax & Finance School District Code:

45,300

62.00

73.065

210 - 1 Family Res Roll Sect. 1 **Parcel Dimensions:** 116.00 X 155.50

Account No. 1354 **Bank Code** 017

Estimated State Aid:

CNTY 19,991,024

TOWN 144,476

PROPERTY TAXPAYER'S BILL OF RIGHTS

The Total Assessed Value of this property is:

For more information, call your assessor at 716/942-6016 Town Clerk/Tax Collector Office has been moved to the

The Uniform Percentage of Value used to establish assessments in your municipality was: The assessor estimates the Full Market Value of this property as of July 1, 2012 was:

If you feel your assessment is too high, you have the right to seek a reduction in the future. For further information, please talk to your assessor or go to www.cattco.org/real_property. Please note that the period for filing complaints on the above assessment has passed.

Value Tax Purpose Full Value Estimate Value Exemption Exemption Tax Purpose Full Value Estimate

PROPERTY TAXES <u>Taxing Purpose</u>	<u>Total Tax Levy</u>	% Change From <u>Prior Year</u>	Taxable Assessed Value or Units	Rates per \$1000 or per Unit	Tax Amount		
County Tax - 2014	1,022,579	5.0	45,300.00	13.406789	607.33		
Medicaid	600,078	-2.0	45,300.00	7.867488	356.40		
Town Tax - 2014	414,872	36.5	45,300.00	5.419489	245.50		
West Valley Fire TOTAL	167,093	0.0	45,300.00	2.094571	94.88		
West Valley Light TOTAL	9,239	0.0	906.00	.743235	0.67		
If 65 or over, and this is your primary residence, you may be							
eligible for a Sr. Citizen exemption. You must apply by 3/1.							

Property description(s): 23 05 06

Front of the building. Please use front door.

PENALTY SCHEDULE	Penalty/Interest Amount		Total Due		
Due By: 01/31/2014	0.00	1,304.78	1,304.78	T	
02/28/2014	13.05	1,304.78	1,317.83		
03/31/2014	26.10	1,304.78	1,330.88		
		,	,		

OTAL TAXES DUE

\$1,304.78

Apply For Third Party Notification By: 11/30/2014

CHECK BOX [] AND RETURN ENTIRE BILL FOR RECEIPT

Bill No. 000397 2014 TOWN & COUNTY TAXES 042200 20.003-2-9.2 RECEIVER'S STUB Ashford Town of: Pay By: 01/31/2014 Bank Code 017 0.00 1.304.78 1,304.78 School: West Valley Central 02/28/2014 13.05 1,304.78 1,317.83 Property Address: 9645 Nys Rte 240 TOTAL TAXES DUE 03/31/2014 1,304.78 1,330.88 26.10 \$1,304.78

Fiorella David T 9645 Nys Rte 240 West Valley, NY 14171



* For Fiscal Year 01/01/2014 to 12/31/2014

* Warrant Date 12/11/2013

Bill No. Sequence No.

000398

Page No.

1255 1 of 1

MAKE CHECKS PAYABLE TO:

Patricia R Dashnaw, Tax Coll PO Box 306

West Valley, NY 14171

716-942-6016 ext 8

TO PAY IN PERSON

Ashford Community Center 9377 Route 240 West Valley Jan Tu/Th 8-5 W 5-7 Sat 9-11

Feb Tu 8-2 Th 12-5 Mar Tu 8-2 Th 12-5

Fisher Adam L Fuller Kristine M 5385 Felton Hill Rd West Valley, NY 14171

SWIS S/B/L ADDRESS & LEGAL DESCRIPTION & CK DIGIT

29.007-1-29 042200

Address: 5385 Felton Hill Rd

Town of: Ashford

West Valley Central School:

NYS Tax & Finance School District Code:

72,200

62.00

116,452

210 - 1 Family Res Roll Sect. 1 **Parcel Dimensions:** 108.00 X 170.00

Account No. 0270 **Bank Code** 017

Estimated State Aid:

CNTY 19,991,024

TOWN 144,476

PROPERTY TAXPAYER'S BILL OF RIGHTS

The Total Assessed Value of this property is:

The Uniform Percentage of Value used to establish assessments in your municipality was:

The assessor estimates the Full Market Value of this property as of July 1, 2012 was:

If you feel your assessment is too high, you have the right to seek a reduction in the future. For further information, please talk to your assessor or go to www.cattco.org/real_property. Please note that the period for filing complaints

on the above assessment has passed.

Town Clerk/Tax Collector Office has been moved to the

Front of the building. Please use front door.

Exemption	Value	Tax Purpose	Full Value Estimate	Exemption	Value	Tax Purpose	Full Value Estimate
Exchiption	v aruc	Tux Turpose	I dii value Estillate	Excliption	v aruc	Tax Turpose	Tull value Estillate

PROPERTY TAXES			% Change From	Taxable Assessed Value or Units	Rates per \$1000			
Taxing Purpose		Total Tax Levy	Prior Year	Tunusci ingessed value of Cinus	or per Unit	Tax Amount		
County Tax - 2014		1,022,579	5.0	72,200.00	13.406789	967.97		
Medicaid		600,078	-2.0	72,200.00	7.867488	568.03		
Town Tax - 2014		414,872	36.5	72,200.00	5.419489	391.29		
West Valley Fire	TOTAL	167,093	0.0	72,200.00	2.094571	151.23		
West Valley Light	TOTAL	9,239	0.0	72,200.00	.743235	53.66		
If 65 or over, and this i	If 65 or over, and this is your primary residence, you may be							
eligible for a Sr. Citizen exemption. You must apply by 3/1.								
For more information,	call your as	ssessor at 716/942-6016						

Property description(s): 14 05 06

PENALTY SCHEDULE	renaity/interest	Amount	10tal Due	TO
Due By: 01/31/2014	0.00	2,132.18	2,132.18	TO
02/28/2014	21.32	2,132.18	2,153.50	
03/31/2014	42.64	2,132.18	2,174.82	
		,	,	

TAL TAXES DUE

\$2,132.18

Apply For Third Party Notification By: 11/30/2014

CHECK BOX [] AND RETURN ENTIRE BILL FOR RECEIPT

Bill No. 000398 2014 TOWN & COUNTY TAXES 042200 29.007-1-29 RECEIVER'S STUB Town of: Ashford Pay By: 01/31/2014 Bank Code 017 0.00 2.132.18 2,132,18 School: West Valley Central 02/28/2014 21.32 2,132.18 2,153.50 Property Address: 5385 Felton Hill Rd TOTAL TAXES DUE 03/31/2014 2,174.82 42.64 2.132.18 \$2,132.18

Fisher Adam L Fuller Kristine M 5385 Felton Hill Rd West Valley, NY 14171



* For Fiscal Year 01/01/2014 to 12/31/2014

* Warrant Date 12/11/2013

Bill No. Sequence No.

Page No.

000412 1256

1 of 1

MAKE CHECKS PAYABLE TO:

Patricia R Dashnaw, Tax Coll PO Box 306

West Valley, NY 14171

716-942-6016 ext 8

TO PAY IN PERSON

Ashford Community Center 9377 Route 240 West Valley Jan Tu/Th 8-5 W 5-7 Sat 9-11 Feb Tu 8-2 Th 12-5

Mar Tu 8-2 Th 12-5

Foley Jason M Foley Alexandria M 9705 Rte 240 West Valley, NY 14171

SWIS S/B/L ADDRESS & LEGAL DESCRIPTION & CK DIGIT

20.003-2-6 042200

Address: 9705 Nys Rte 240

Town of: Ashford

School: West Valley Central

NYS Tax & Finance School District Code:

70,400

210 - 1 Family Res Roll Sect. 1

Parcel Acreage: 2.00 Account No. 0122 **Bank Code** 017

Estimated State Aid:

CNTY 19,991,024

TOWN 144,476

PROPERTY TAXPAYER'S BILL OF RIGHTS

The Total Assessed Value of this property is:

The Uniform Percentage of Value used to establish assessments in your municipality was: 62.00 The assessor estimates the Full Market Value of this property as of July 1, 2012 was: 113.548

If you feel your assessment is too high, you have the right to seek a reduction in the future. For further information, please talk to your assessor or go to www.cattco.org/real_property. Please note that the period for filing complaints

on the above assessment has passed.

Value Tax Purpose Full Value Estimate Value Exemption Exemption Tax Purpose Full Value Estimate

PROPERTY TAXES <u>Taxing Purpose</u>	Total Tax Levy	% Change From <u>Prior Year</u>	Taxable Assessed Value or Units	Rates per \$1000 or per Unit	Tax Amount	
County Tax - 2014	1,022,579	5.0	70,400.00	13.406789	943.84	
Medicaid	600,078	-2.0	70,400.00	7.867488	553.87	
Town Tax - 2014	414,872	36.5	70,400.00	5.419489	381.53	
West Valley Fire TOTAL	167,093	0.0	70,400.00	2.094571	147.46	
West Valley Light TOTAL	9,239	0.0	70,400.00	.743235	52.32	
If 65 or over, and this is your primary residence, you may be						

eligible for a Sr. Citizen exemption. You must apply by 3/1. For more information, call your assessor at 716/942-6016 Town Clerk/Tax Collector Office has been moved to the Front of the building. Please use front door.

Property description(s): 23 05 06

PENALTY SCHEDULE	Penalty/Interest	Amount	Total Due	TOTAL TAXES DIE
Due By: 01/31/2014	0.00	2,079.02	2,079.02	TOTAL TAXES DUE
02/28/2014	20.79	2,079.02	2,099.81	
03/31/2014	41.58	2,079.02	2,120.60	

\$2,079.02

Apply For Third Party Notification By: 11/30/2014

CHECK BOX [] AND RETURN ENTIRE BILL FOR RECEIPT

Bill No. 000412 2014 TOWN & COUNTY TAXES 042200 RECEIVER'S STUB 20.003-2-6 Ashford Town of: Pay By: 01/31/2014 Bank Code 017 0.00 2,079.02 2,079.02 School: West Valley Central 02/28/2014 20.79 2,079.02 2,099.81 Property Address: 9705 Nys Rte 240 TOTAL TAXES DUE 03/31/2014 41.58 2,079.02 2,120.60 \$2,079.02

Foley Jason M Foley Alexandria M 9705 Rte 240 West Valley, NY 14171



* For Fiscal Year 01/01/2014 to 12/31/2014

* Warrant Date 12/11/2013

Bill No. Sequence No.

Page No.

000413 1257

1 of 1

SWIS S/B/L ADDRESS & LEGAL DESCRIPTION & CK DIGIT

MAKE CHECKS PAYABLE TO:

Patricia R Dashnaw, Tax Coll PO Box 306

West Valley, NY 14171

716-942-6016 ext 8

TO PAY IN PERSON Ashford Community Center

9377 Route 240 West Valley Jan Tu/Th 8-5 W 5-7 Sat 9-11

Feb Tu 8-2 Th 12-5 Mar Tu 8-2 Th 12-5

Folts Jennifer A Folts Jeramie 5324 Gooseneck Rd West Valley, NY 14171

20.002-3-6 042200

Address: 5324 Gooseneck Rd

Town of: Ashford

West Valley Central School:

NYS Tax & Finance School District Code:

70,100

62.00

210 - 1 Family Res Roll Sect. 1

Parcel Acreage: 3.58 0049 Account No. **Bank Code** 017

Estimated State Aid:

CNTY 19,991,024

TOWN 144,476

PROPERTY TAXPAYER'S BILL OF RIGHTS

The Total Assessed Value of this property is:

The Uniform Percentage of Value used to establish assessments in your municipality was: The assessor estimates the Full Market Value of this property as of July 1, 2012 was: 113.065

If you feel your assessment is too high, you have the right to seek a reduction in the future. For further information, please talk to your assessor or go to www.cattco.org/real_property. Please note that the period for filing complaints

on the above assessment has passed.

Value Tax Purpose Full Value Estimate Value Exemption Exemption Tax Purpose Full Value Estimate

PROPERTY TAXES <u>Taxing Purpose</u>	Total Tax Levy	% Change From <u>Prior Year</u>	Taxable Assessed Value or Units	Rates per \$1000 or per Unit	Tax Amount	
County Tax - 2014	1,022,579	5.0	70,100.00	13.406789	939.82	
Medicaid	600,078	-2.0	70,100.00	7.867488	551.51	
Town Tax - 2014	414,872	36.5	70,100.00	5.419489	379.91	
West Valley Fire TOTAL	167,093	0.0	70,100.00	2.094571	146.83	
If 65 or over, and this is your primary residence, you may be						
eligible for a Sr. Citizen exemption.	You must apply by 3/1.					

Town Clerk/Tax Collector Office has been moved to the Front of the building. Please use front door.

For more information, call your assessor at 716/942-6016

Property description(s): 43 06 06

F7(-)					
PENALTY SCHEDULE	Penalty/Interest	Amount	Total Due	TOTAL TAVES DIE	¢2 010 07
Due By: 01/31/2014	0.00	2,018.07	2,018.07	TOTAL TAXES DUE	\$2,018.07
02/28/2014	20.18	2,018.07	2,038.25		
03/31/2014	40.36	2.018.07	2.058.43		

Apply For Third Party Notification By: 11/30/2014

CHECK BOX [] AND RETURN ENTIRE BILL FOR RECEIPT

Bill No. 000413 2014 TOWN & COUNTY TAXES 042200 RECEIVER'S STUB 20.002-3-6 Ashford Town of: Pay By: 01/31/2014 Bank Code 017 0.00 2.018.07 2.018.07 School: West Valley Central 02/28/2014 20.18 2,018.07 2,038.25 Property Address: 5324 Gooseneck Rd TOTAL TAXES DUE 03/31/2014 40.36 2,018.07 2,058.43 \$2,018.07

Folts Jennifer A Folts Jeramie 5324 Gooseneck Rd West Valley, NY 14171



* For Fiscal Year 01/01/2014 to 12/31/2014

* Warrant Date 12/11/2013

Bill No. Sequence No.

000426

1258

Page No. 1 of 1

MAKE CHECKS PAYABLE TO:

Patricia R Dashnaw, Tax Coll PO Box 306

West Valley, NY 14171

716-942-6016 ext 8

TO PAY IN PERSON

Ashford Community Center 9377 Route 240 West Valley Jan Tu/Th 8-5 W 5-7 Sat 9-11 Feb Tu 8-2 Th 12-5

Mar Tu 8-2 Th 12-5

Frank Bradlev M Frank Krista L 5545 Ashford Hollow Rd West Valley, NY 14171

SWIS S/B/L ADDRESS & LEGAL DESCRIPTION & CK DIGIT

29.001-2-12.3 042200

Address: 5545 Ashford Hollow Rd

Town of: Ashford

West Valley Central School:

NYS Tax & Finance School District Code:

148,800

240,000

62.00

210 - 1 Family Res Roll Sect. 1

Parcel Acreage: 5.15 Account No. 1336 **Bank Code** 017

Estimated State Aid:

CNTY 19,991,024

TOWN 144,476

PROPERTY TAXPAYER'S BILL OF RIGHTS

The Total Assessed Value of this property is:

Town Clerk/Tax Collector Office has been moved to the

Front of the building. Please use front door.

The Uniform Percentage of Value used to establish assessments in your municipality was: The assessor estimates the Full Market Value of this property as of July 1, 2012 was:

If you feel your assessment is too high, you have the right to seek a reduction in the future. For further information, please talk to your assessor or go to www.cattco.org/real_property. Please note that the period for filing complaints on the above assessment has passed.

Value Tax Purpose Exemption Full Value Estimate Exemption Value Tax Purpose Full Value Estimate Cvet C/t 12,400 COUNTY/TOWN 20,000 Dvet C/t 22.320 COUNTY/TOWN 36,000

PROPERTY TAXES <u>Taxing Purpose</u>	Total Tax Levy	% Change From <u>Prior Year</u>	Taxable Assessed Value or Units	Rates per \$1000 or per Unit	Tax Amount
County Tax - 2014	1,022,579	5.0	114,080.00	13.406789	1,529.45
Medicaid	600,078	-2.0	114,080.00	7.867488	897.52
Town Tax - 2014	414,872	36.5	114,080.00	5.419489	618.26
West Valley Fire TOTAL	167,093	0.0	148,800.00	2.094571	311.67
If 65 or over, and this is your primary residence, you may be					
eligible for a Sr. Citizen exemption. You must apply by 3/1.					
For more information, call your	assessor at 716/942-6016				

Property description(s): 21 05 06

PENALTY SCHEDULE	renaity/interest	Amount	1 otai Due
Due By: 01/31/2014	0.00	3,356.90	3,356.90
02/28/2014	33.57	3,356.90	3,390.47
03/31/2014	67.14	3,356.90	3,424.04

TOTAL TAXES DUE

\$3,356.90

Apply For Third Party Notification By: 11/30/2014

CHECK BOX [] AND RETURN ENTIRE BILL FOR RECEIPT

Bill No. 000426 2014 TOWN & COUNTY TAXES 042200 29.001-2-12.3 RECEIVER'S STUB Ashford Town of: Pay By: 01/31/2014 Bank Code 017 0.00 3.356.90 3,356.90 School: West Valley Central 02/28/2014 33.57 3,356.90 3,390.47 Property Address: 5545 Ashford Hollow Rd TOTAL TAXES DUE 03/31/2014 67.14 3,356.90 3,424.04 \$3,356.90

Frank Bradley M Frank Krista L 5545 Ashford Hollow Rd West Valley, NY 14171



* For Fiscal Year 01/01/2014 to 12/31/2014

* Warrant Date 12/11/2013

Bill No. Sequence No.

000435

Page No.

1259 1 of 1

MAKE CHECKS PAYABLE TO:

Patricia R Dashnaw, Tax Coll

PO Box 306 West Valley, NY 14171

716-942-6016 ext 8

TO PAY IN PERSON

Ashford Community Center 9377 Route 240 West Valley Jan Tu/Th 8-5 W 5-7 Sat 9-11

Feb Tu 8-2 Th 12-5 Mar Tu 8-2 Th 12-5

Frank Timothy E Frank Stephanie A 9501 White Rd West Valley, NY 14171

SWIS S/B/L ADDRESS & LEGAL DESCRIPTION & CK DIGIT

20.004-1-35.2 042200 Address: 9501 White Rd Town of:

Ashford

West Valley Central School:

NYS Tax & Finance School District Code:

110,200

177,742

62.00

240 - Rural res Roll Sect. 1

Parcel Acreage: 12.50 Account No. 1474 **Bank Code** 017

Estimated State Aid:

CNTY 19,991,024

TOWN 144,476

PROPERTY TAXPAYER'S BILL OF RIGHTS

The Total Assessed Value of this property is:

Town Clerk/Tax Collector Office has been moved to the

Front of the building. Please use front door.

The Uniform Percentage of Value used to establish assessments in your municipality was:

The assessor estimates the Full Market Value of this property as of July 1, 2012 was:

If you feel your assessment is too high, you have the right to seek a reduction in the future. For further information, please talk to your assessor or go to www.cattco.org/real_property. Please note that the period for filing complaints on the above assessment has passed.

Value Tax Purpose Full Value Estimate Value Exemption Exemption Tax Purpose Full Value Estimate

PROPERTY TAXES	<u>S</u>		% Change From	Taxable Assessed Value or Units	Rates per \$1000	
Taxing Purpose		Total Tax Levy	Prior Year		or per Unit	Tax Amount
County Tax - 2014		1,022,579	5.0	110,200.00	13.406789	1,477.43
Medicaid		600,078	-2.0	110,200.00	7.867488	867.00
Town Tax - 2014		414,872	36.5	110,200.00	5.419489	597.23
West Valley Fire	TOTAL	167,093	0.0	110,200.00	2.094571	230.82
If 65 or over, and this is your primary residence, you may be						
eligible for a Sr. Citizen exemption. You must apply by 3/1.						
For more information, call your assessor at 716/942-6016						

Property description(s): 07 05 06

PENALTY SCHEDULE	Penalty/Interest	<u>Amount</u>	Total Due
Due By: 01/31/2014	0.00	3,172.48	3,172.48
02/28/2014	31.72	3,172.48	3,204.20
03/31/2014	63.45	3,172.48	3,235.93

TOTAL TAXES DUE

\$3,172.48

Apply For Third Party Notification By: 11/30/2014

CHECK BOX [] AND RETURN ENTIRE BILL FOR RECEIPT

Bill No. 000435 2014 TOWN & COUNTY TAXES 042200 20.004-1-35.2 RECEIVER'S STUB Town of: Ashford Pay By: 01/31/2014 Bank Code 017 0.00 3.172.48 3.172.48 School: West Valley Central 02/28/2014 31.72 3,172.48 3,204.20 Property Address: 9501 White Rd TOTAL TAXES DUE 03/31/2014 3,235.93 63.45 3.172.48 \$3,172.48

Frank Timothy E Frank Stephanie A 9501 White Rd West Valley, NY 14171



* For Fiscal Year 01/01/2014 to 12/31/2014

* Warrant Date 12/11/2013

Bill No. Sequence No.

000438

Page No. 1 of 1

1260

MAKE CHECKS PAYABLE TO:

Patricia R Dashnaw, Tax Coll PO Box 306

West Valley, NY 14171

716-942-6016 ext 8

TO PAY IN PERSON

Ashford Community Center 9377 Route 240 West Valley Jan Tu/Th 8-5 W 5-7 Sat 9-11 Feb Tu 8-2 Th 12-5 Mar Tu 8-2 Th 12-5

Franklin Mark A 10624 Edies Rd Springville, NY 14141

SWIS S/B/L ADDRESS & LEGAL DESCRIPTION & CK DIGIT

10.004-1-34 042200 Address: 10624 Edies Rd Town of: Ashford

Griffith Institute School:

NYS Tax & Finance School District Code:

66,900

62.00

210 - 1 Family Res Roll Sect. 1

Parcel Acreage: 2.32 Account No. 0171 **Bank Code** 017

Estimated State Aid:

CNTY 19,991,024

TOWN 144,476

PROPERTY TAXPAYER'S BILL OF RIGHTS

The Total Assessed Value of this property is:

The Uniform Percentage of Value used to establish assessments in your municipality was: The assessor estimates the Full Market Value of this property as of July 1, 2012 was:

107,903 If you feel your assessment is too high, you have the right to seek a reduction in the future. For further information, please talk to your assessor or go to www.cattco.org/real_property. Please note that the period for filing complaints

on the above assessment has passed.

Exemption	<u>Value</u>	Tax Purpose	Full Value Estimate	Exemption	Value	Tax Purpose	Full Value Estimate
------------------	--------------	-------------	---------------------	------------------	-------	-------------	---------------------

PROPERTY TAXES		% Change From	Taxable Assessed Value or Units	Rates per \$1000	
Taxing Purpose	Total Tax Levy	Prior Year		<u>or per Unit</u>	Tax Amount
County Tax - 2014	1,022,579	5.0	66,900.00	13.406789	896.91
Medicaid	600,078	-2.0	66,900.00	7.867488	526.33
Town Tax - 2014	414,872	36.5	66,900.00	5.419489	362.56
West Valley Fire TOTAL	167,093	0.0	66,900.00	2.094571	140.13
If 65 or over, and this is your primary residence, you may be					
eligible for a Sr. Citizen exemption. You must apply by 3/1.					
For more information, call your assessor at 716/942-6016					
Town Clerk/Tax Collector Office	e has been moved to the				

Property description(s): 73 06 06

Front of the building. Please use front door.

PENALTY SCHEDULE	renaity/interest	Amount	Total Due
Due By: 01/31/2014	0.00	1,925.93	1,925.93
02/28/2014	19.26	1,925.93	1,945.19
03/31/2014	38.52	1,925.93	1,964.45

TOTAL TAXES DUE

\$1,925.93

Apply For Third Party Notification By: 11/30/2014

CHECK BOX [] AND RETURN ENTIRE BILL FOR RECEIPT

Bill No. 000438 2014 TOWN & COUNTY TAXES 042200 RECEIVER'S STUB 10.004-1-34 Ashford Town of: Pay By: 01/31/2014 Bank Code 017 0.00 1.925.93 1.925.93 School: Griffith Institute 02/28/2014 19.26 1,925.93 1,945.19 Property Address: 10624 Edies Rd TOTAL TAXES DUE 03/31/2014 38.52 1,925.93 1,964.45 \$1,925.93

Franklin Mark A 10624 Edies Rd Springville, NY 14141



* For Fiscal Year 01/01/2014 to 12/31/2014

MAKE CHECKS PAYABLE TO:

* Warrant Date 12/11/2013

Bill No. Sequence No.

000442 1261

1 of 1

Page No.

TO PAY IN PERSON

Mar Tu 8-2 Th 12-5

Patricia R Dashnaw, Tax Coll PO Box 306

West Valley, NY 14171

716-942-6016 ext 8

Ashford Community Center 9377 Route 240 West Valley Jan Tu/Th 8-5 W 5-7 Sat 9-11 Feb Tu 8-2 Th 12-5

Frev Robin A Miszczak Robert 11465 Nys Rte 240 SWIS S/B/L ADDRESS & LEGAL DESCRIPTION & CK DIGIT

11.001-1-8.5 042200

Address: 11465 Nys Rte 240

Town of: Ashford

Griffith Institute School:

NYS Tax & Finance School District Code:

220 - 2 Family Res Roll Sect. 1

77,800

62.00

125,484

Parcel Acreage: 4.75 Account No. 1384 **Bank Code** 017

Estimated State Aid:

CNTY 19,991,024

TOWN 144,476

PROPERTY TAXPAYER'S BILL OF RIGHTS

Springville, NY 14141

The Total Assessed Value of this property is:

The Uniform Percentage of Value used to establish assessments in your municipality was: The assessor estimates the Full Market Value of this property as of July 1, 2012 was:

If you feel your assessment is too high, you have the right to seek a reduction in the future. For further information, please talk to your assessor or go to www.cattco.org/real_property. Please note that the period for filing complaints

on the above assessment has passed.

Town Clerk/Tax Collector Office has been moved to the

Front of the building. Please use front door.

Value Tax Purpose Full Value Estimate Value Exemption Exemption Tax Purpose Full Value Estimate

PROPERTY TAXES Taxing Purpose	<u>S</u>	Total Tax Levy	% Change From Prior Year	Taxable Assessed Value or Units	Rates per \$1000 or per Unit	Tax Amount
Ct T 2014		1 022 570	5.0	77 800 00	12 406790	1.042.05
County Tax - 2014		1,022,579	5.0	77,800.00	13.406789	1,043.05
Medicaid		600,078	-2.0	77,800.00	7.867488	612.09
Town Tax - 2014		414,872	36.5	77,800.00	5.419489	421.64
West Valley Fire	TOTAL	167,093	0.0	77,800.00	2.094571	162.96
If 65 or over, and this is your primary residence, you may be						
eligible for a Sr. Citizen exemption. You must apply by 3/1.						
For more information, call your assessor at 716/942-6016						

Property description(s): 65 06 06

Penalty/Interest	Amount	<u> 1 otal Due</u>
0.00	2,239.74	2,239.74
22.40	2,239.74	2,262.14
44.79	2,239.74	2,284.53
	0.00 22.40	0.00 2,239.74 22.40 2,239.74

TOTAL TAXES DUE

\$2,239.74

Apply For Third Party Notification By: 11/30/2014

CHECK BOX [] AND RETURN ENTIRE BILL FOR RECEIPT

Bill No. 000442 2014 TOWN & COUNTY TAXES 042200 11.001-1-8.5 RECEIVER'S STUB Ashford Town of: Pay By: 01/31/2014 Bank Code 017 0.00 2,239,74 2,239,74 School: Griffith Institute 02/28/2014 22.40 2,239.74 2,262.14 Property Address: 11465 Nys Rte 240 TOTAL TAXES DUE 03/31/2014 44.79 2,239.74 2,284.53 \$2,239.74

Frey Robin A Miszczak Robert 11465 Nvs Rte 240 Springville, NY 14141



* For Fiscal Year 01/01/2014 to 12/31/2014

* Warrant Date 12/11/2013

Bill No. Sequence No. Page No.

000454

1 of 1

Roll Sect. 1

1262

MAKE CHECKS PAYABLE TO:

Patricia R Dashnaw, Tax Coll

PO Box 306

West Valley, NY 14171

716-942-6016 ext 8

TO PAY IN PERSON

Ashford Community Center 9377 Route 240 West Valley Jan Tu/Th 8-5 W 5-7 Sat 9-11

Feb Tu 8-2 Th 12-5 Mar Tu 8-2 Th 12-5

Fuller Michael A Fuller Sally A 5346 Depot St West Valley, NY 14171

SWIS S/B/L ADDRESS & LEGAL DESCRIPTION & CK DIGIT

29.007-2-12 042200 Address: 5346 Depot St Town of: Ashford

School: West Valley Central

NYS Tax & Finance School District Code:

220 - 2 Family Res Parcel Acreage: 1.00 Account No. 0028 **Bank Code** 017

Estimated State Aid:

57,400

62.00

92,581

CNTY 19,991,024 TOWN 144,476

PROPERTY TAXPAYER'S BILL OF RIGHTS

The Total Assessed Value of this property is:

For more information, call your assessor at 716/942-6016 Town Clerk/Tax Collector Office has been moved to the

The Uniform Percentage of Value used to establish assessments in your municipality was: The assessor estimates the Full Market Value of this property as of July 1, 2012 was:

If you feel your assessment is too high, you have the right to seek a reduction in the future. For further information, please talk to your assessor or go to www.cattco.org/real_property. Please note that the period for filing complaints on the above assessment has passed.

Value Tax Purpose Full Value Estimate Value Exemption Exemption Tax Purpose Full Value Estimate 900 COUNTY/TOWN Vet C/t 1,452

PROPERTY TAXES <u>Taxing Purpose</u>	Total Tax Levy	% Change From <u>Prior Year</u>	Taxable Assessed Value or Units	Rates per \$1000 or per Unit	Tax Amount
County Tax - 2014	1,022,579	5.0	56,500.00	13.406789	757.48
Medicaid	600,078	-2.0	56,500.00	7.867488	444.51
Town Tax - 2014	414,872	36.5	56,500.00	5.419489	306.20
West Valley Fire TOTAL	167,093	0.0	57,400.00	2.094571	120.23
West Valley Light TOTAL	9,239	0.0	57,400.00	.743235	42.66
If 65 or over, and this is your prim	ary residence, you may be				
eligible for a Sr. Citizen exemption	n. You must apply by 3/1.				

Property description(s): 14 05 06

Front of the building. Please use front door.

PENALTY SCHEDULE	Penalty/Interest	Amount	Total Due
Due By: 01/31/2014	0.00	1,671.08	1,671.08
02/28/2014	16.71	1,671.08	1,687.79
03/31/2014	33.42	1,671.08	1,704.50

TOTAL TAXES DUE

\$1,671.08

Apply For Third Party Notification By: 11/30/2014

CHECK BOX [] AND RETURN ENTIRE BILL FOR RECEIPT

Bill No. 000454 2014 TOWN & COUNTY TAXES 042200 29.007-2-12 RECEIVER'S STUB Ashford Town of: Pay By: 01/31/2014 Bank Code 017 0.00 1.671.08 1.671.08 School: West Valley Central 02/28/2014 16.71 1,671.08 1,687.79 Property Address: 5346 Depot St TOTAL TAXES DUE 03/31/2014 1.671.08 1,704.50 33.42 \$1,671.08

Fuller Michael A Fuller Sally A 5346 Depot St West Valley, NY 14171



* For Fiscal Year 01/01/2014 to 12/31/2014

* Warrant Date 12/11/2013

Bill No. Sequence No.

4.75

000459 1263

Page No. 1 of 1

MAKE CHECKS PAYABLE TO:

Patricia R Dashnaw, Tax Coll PO Box 306

West Valley, NY 14171

716-942-6016 ext 8

TO PAY IN PERSON

Ashford Community Center 9377 Route 240 West Valley Jan Tu/Th 8-5 W 5-7 Sat 9-11 Feb Tu 8-2 Th 12-5

Mar Tu 8-2 Th 12-5

Gambino Joseph D 11689 Bolton Rd Springville, NY 14141

SWIS S/B/L ADDRESS & LEGAL DESCRIPTION & CK DIGIT

3.004-2-3.3 042200

Address: 11689 Bolton Rd

Town of: Ashford

Griffith Institute School:

NYS Tax & Finance School District Code:

133,400

215,161

62.00

210 - 1 Family Res Roll Sect. 1

Parcel Acreage: Account No. 1585 **Bank Code** 017

Estimated State Aid:

CNTY 19,991,024

TOWN 144,476

PROPERTY TAXPAYER'S BILL OF RIGHTS

The Total Assessed Value of this property is:

The Uniform Percentage of Value used to establish assessments in your municipality was:

The assessor estimates the Full Market Value of this property as of July 1, 2012 was: If you feel your assessment is too high, you have the right to seek a reduction in the future. For further information,

please talk to your assessor or go to www.cattco.org/real_property. Please note that the period for filing complaints on the above assessment has passed.

Value Tax Purpose Full Value Estimate Value Exemption Exemption Tax Purpose Full Value Estimate

PROPERTY TAXES			% Change From	Taxable Assessed Value or Units	Rates per \$1000	
Taxing Purpose		Total Tax Levy	Prior Year		or per Unit	Tax Amount
County Tax - 2014		1,022,579	5.0	133,400.00	13.406789	1,788.47
Medicaid		600,078	-2.0	133,400.00	7.867488	1,049.52
Town Tax - 2014		414,872	36.5	133,400.00	5.419489	722.96
West Valley Fire	TOTAL	167,093	0.0	133,400.00	2.094571	279.42
If 65 or over, and this is your primary residence, you may be						
eligible for a Sr. Citizen	exemption	You must apply by 3/1				

eligible for a Sr. Citizen exemption. You must apply by 3/1. For more information, call your assessor at 716/942-6016 Town Clerk/Tax Collector Office has been moved to the Front of the building. Please use front door.

Property description(s): 41/6/6

PENALTY SCHEDULE	Penalty/Interest	Amount	Total Due	TOTAL TAVECDIE
Due By: 01/31/2014	0.00	3,840.37	3,840.37	TOTAL TAXES DUE
02/28/2014	38.40	3,840.37	3,878.77	
03/31/2014	76.81	3,840.37	3,917.18	

\$3,840.37

Apply For Third Party Notification By: 11/30/2014

CHECK BOX [] AND RETURN ENTIRE BILL FOR RECEIPT

Bill No. 000459 2014 TOWN & COUNTY TAXES 042200 RECEIVER'S STUB 3.004-2-3.3 Ashford Town of: Pay By: 01/31/2014 Bank Code 017 0.00 3,840.37 3.840.37 School: Griffith Institute 02/28/2014 38.40 3,840.37 3,878.77 Property Address: 11689 Bolton Rd TOTAL TAXES DUE 03/31/2014 76.81 3,840.37 3,917.18 \$3,840.37

Gambino Joseph D 11689 Bolton Rd Springville, NY 14141



* For Fiscal Year 01/01/2014 to 12/31/2014

* Warrant Date 12/11/2013

Bill No. Sequence No.

000488

Page No.

1264 1 of 1

MAKE CHECKS PAYABLE TO:

Patricia R Dashnaw, Tax Coll PO Box 306

West Valley, NY 14171

716-942-6016 ext 8

TO PAY IN PERSON

Ashford Community Center 9377 Route 240 West Valley Jan Tu/Th 8-5 W 5-7 Sat 9-11 Feb Tu 8-2 Th 12-5

Mar Tu 8-2 Th 12-5

Gerwitz Alan L 9176 Nys Rte 240 West Valley, NY 14171

SWIS S/B/L ADDRESS & LEGAL DESCRIPTION & CK DIGIT

29.002-1-22.1 042200 Address: 9176 Nys Rte 240

Town of: Ashford

West Valley Central School:

NYS Tax & Finance School District Code:

37,400

62.00

60,323

Roll Sect. 1 210 - 1 Family Res

Parcel Acreage: 2.00 Account No. 0309 **Bank Code** 017

Estimated State Aid:

CNTY 19,991,024

TOWN 144,476

PROPERTY TAXPAYER'S BILL OF RIGHTS

The Total Assessed Value of this property is:

The Uniform Percentage of Value used to establish assessments in your municipality was: The assessor estimates the Full Market Value of this property as of July 1, 2012 was:

If you feel your assessment is too high, you have the right to seek a reduction in the future. For further information, please talk to your assessor or go to www.cattco.org/real_property. Please note that the period for filing complaints on the above assessment has passed.

Value Tax Purpose Full Value Estimate Value Exemption Exemption Tax Purpose Full Value Estimate

PROPERTY TAXES			% Change From	Taxable Assessed Value or Units	Rates per \$1000	
Taxing Purpose		Total Tax Levy	Prior Year		or per Unit	Tax Amount
County Tax - 2014		1,022,579	5.0	37,400.00	13.406789	501.41
Medicaid		600,078	-2.0	37,400.00	7.867488	294.24
Town Tax - 2014		414,872	36.5	37,400.00	5.419489	202.69
West Valley Fire	TOTAL	167,093	0.0	37,400.00	2.094571	78.34
West Valley Light	TOTAL	9,239	0.0	37,400.00	.743235	27.80
If 65 or over, and this i						
eligible for a Sr. Citize	n exemption	. You must apply by 3/1.				
For more information,	call your ass	essor at 716/942-6016				

Property description(s): 13 05 06

Town Clerk/Tax Collector Office has been moved to the

Front of the building. Please use front door.

PENALTY SCHEDULE	Penalty/Interest	Amount	Total Due	TOTAL TAYED DIE
Due By: 01/31/2014	0.00	1,104.48	1,104.48	TOTAL TAXES DUE
02/28/2014	11.04	1,104.48	1,115.52	
03/31/2014	22.09	1,104.48	1,126.57	

\$1,104.48

Apply For Third Party Notification By: 11/30/2014

CHECK BOX [] AND RETURN ENTIRE BILL FOR RECEIPT

		2014 TOWN &	COUNTY TA	AXES		Bill No.	000488
Town of:	Ashford	RECEIVER'	S STUB			042200	29.002-1-22.1
School:	West Valley Central	Pay By: 01/31/2014	0.00	1,104.48	1,104.48	Bank Coo	de 017
Property Address:	9176 Nys Rte 240	02/28/2014	11.04	1,104.48	1,115.52	TOTAL	TAXES DUE
1	51761.ys1tte 216	03/31/2014	22.09	1,104.48	1,126.57	101112	\$1 104 48

Gerwitz Alan L 9176 Nys Rte 240 West Valley, NY 14171



* For Fiscal Year 01/01/2014 to 12/31/2014

* Warrant Date 12/11/2013

Bill No. Sequence No.

000510

Page No.

1265

1 of 1

MAKE CHECKS PAYABLE TO:

Patricia R Dashnaw, Tax Coll PO Box 306

West Valley, NY 14171

716-942-6016 ext 8

TO PAY IN PERSON

Ashford Community Center 9377 Route 240 West Valley Jan Tu/Th 8-5 W 5-7 Sat 9-11

Feb Tu 8-2 Th 12-5 Mar Tu 8-2 Th 12-5

Goodemote Philip D Jr Goodemote Danielle L 5312 Depot St West Valley, NY 14171

SWIS S/B/L ADDRESS & LEGAL DESCRIPTION & CK DIGIT

29.007-2-5 042200 Address: 5312 Depot St Town of: Ashford

School: West Valley Central

NYS Tax & Finance School District Code: Roll Sect. 1

47,100

62.00

75.968

210 - 1 Family Res Parcel Acreage: 1.25 0228

Account No. **Bank Code** 017

Estimated State Aid:

CNTY 19,991,024

TOWN 144,476

PROPERTY TAXPAYER'S BILL OF RIGHTS

The Total Assessed Value of this property is:

The Uniform Percentage of Value used to establish assessments in your municipality was: The assessor estimates the Full Market Value of this property as of July 1, 2012 was:

If you feel your assessment is too high, you have the right to seek a reduction in the future. For further information, please talk to your assessor or go to www.cattco.org/real_property. Please note that the period for filing complaints on the above assessment has passed.

Exemption	Value	Tax Purpose	Full Value Estimate	Exemption	Value	Tax Purpose	Full Value Estimate
Exchiption	v aruc	Tux Turpose	I dii value Estillate	Excliption	v aruc	Tax Turpose	Tull value Estillate

PROPERTY TAXES <u>Taxing Purpose</u>	<u>.</u>	Total Tax Levy	% Change From <u>Prior Year</u>	Taxable Assessed Value or Units	Rates per \$1000 or per Unit	Tax Amount
County Tax - 2014		1,022,579	5.0	47,100.00	13.406789	631.46
Medicaid		600,078	-2.0	47,100.00	7.867488	370.56
Town Tax - 2014		414,872	36.5	47,100.00	5.419489	255.26
West Valley Fire	TOTAL	167,093	0.0	47,100.00	2.094571	98.65
West Valley Light	TOTAL	9,239	0.0	47,100.00	.743235	35.01
If 65 or over, and this	is your prin	nary residence, you may be				
eligible for a Sr. Citize	en exemptio	n. You must apply by 3/1.				
For more information,	call your as	ssessor at 716/942-6016				
Town Clerk/Tax Colle	ctor Office	has been moved to the				

Property description(s): 14 05 06

Front of the building. Please use front door.

PENALTY SCHEDULE	Penalty/Interest	<u>Amount</u>	Total Due	TOTAL TAYED DIE
Due By: 01/31/2014	0.00	1,390.94	1,390.94	TOTAL TAXES DUE
02/28/2014	13.91	1,390.94	1,404.85	
03/31/2014	27.82	1,390.94	1.418.76	

\$1,390.94

Apply For Third Party Notification By: 11/30/2014

CHECK BOX [] AND RETURN ENTIRE BILL FOR RECEIPT

Bill No. 000510 2014 TOWN & COUNTY TAXES 042200 RECEIVER'S STUB 29.007-2-5 Ashford Town of: Pay By: 01/31/2014 Bank Code 017 0.00 1,390,94 1,390,94 School: West Valley Central 02/28/2014 13.91 1,390.94 1,404.85 Property Address: 5312 Depot St TOTAL TAXES DUE 1,390.94 03/31/2014 27.82 1,418.76 \$1,390.94

Goodemote Philip D Jr Goodemote Danielle L 5312 Depot St West Valley, NY 14171



* For Fiscal Year 01/01/2014 to 12/31/2014

* Warrant Date 12/11/2013

Bill No. Sequence No.

Page No.

000515

1266 1 of 1

MAKE CHECKS PAYABLE TO:

Patricia R Dashnaw, Tax Coll PO Box 306

West Valley, NY 14171

716-942-6016 ext 8

TO PAY IN PERSON

Ashford Community Center 9377 Route 240 West Valley Jan Tu/Th 8-5 W 5-7 Sat 9-11

Feb Tu 8-2 Th 12-5 Mar Tu 8-2 Th 12-5

Graves Llovd C Jr Graves Betty J 1196 Payne Ave

North Tonawanda, NY 14120-2712

SWIS S/B/L ADDRESS & LEGAL DESCRIPTION & CK DIGIT

11.004-2-12 042200

Address: 5035 Bigelow Rd

Town of: Ashford

School: West Valley Central

NYS Tax & Finance School District Code:

92,800

62.00

149,677

240 - Rural res Roll Sect. 1

Parcel Acreage: 19.94 Account No. 0095 **Bank Code** 017

Estimated State Aid:

CNTY 19,991,024

TOWN 144,476

PROPERTY TAXPAYER'S BILL OF RIGHTS

The Total Assessed Value of this property is:

The Uniform Percentage of Value used to establish assessments in your municipality was: The assessor estimates the Full Market Value of this property as of July 1, 2012 was:

If you feel your assessment is too high, you have the right to seek a reduction in the future. For further information, please talk to your assessor or go to www.cattco.org/real_property. Please note that the period for filing complaints

on the above assessment has passed.

Exemption	<u>Value</u>	Tax Purpose	Full Value Estimate	Exemption	Value	Tax Purpose	Full Value Estimate
------------------	--------------	-------------	---------------------	------------------	-------	-------------	---------------------

PROPERTY TAXES Taxing Purpose	<u>Total Tax Levy</u>	% Change From <u>Prior Year</u>	Taxable Assessed Value or Units	Rates per \$1000 or per Unit	<u>Tax Amount</u>		
County Tax - 2014	1,022,579	5.0	92,800.00	13.406789	1,244.15		
Medicaid	600,078	-2.0	92,800.00	7.867488	730.10		
Town Tax - 2014	414,872	36.5	92,800.00	5.419489	502.93		
West Valley Fire TC	OTAL 167,093	0.0	92,800.00	2.094571	194.38		
If 65 or over, and this is yo	our primary residence, you may be						
eligible for a Sr. Citizen ex	xemption. You must apply by 3/1.						
For more information, call your assessor at 716/942-6016							
Town Clerk/Tax Collector	Office has been moved to the						

Property description(s): 37 06 06

Front of the building. Please use front door.

PENALIY	SCHEDULE	Penaity/Interest	Amount	<u> 1 otai Due</u>	TOTAL TAVECDIE
Due By: (01/31/2014	0.00	2,671.56	2,671.56	TOTAL TAXES DUE
(02/28/2014	26.72	2,671.56	2,698.28	
(03/31/2014	53.43	2,671.56	2,724.99	

\$2,671.56

Apply For Third Party Notification By: 11/30/2014

CHECK BOX [] AND RETURN ENTIRE BILL FOR RECEIPT

Bill No. 000515 2014 TOWN & COUNTY TAXES 042200 11.004-2-12 RECEIVER'S STUB Ashford Town of: Pay By: 01/31/2014 Bank Code 017 0.00 2,671.56 2,671.56 School: West Valley Central 02/28/2014 26.72 2,671.56 2,698.28 Property Address: 5035 Bigelow Rd TOTAL TAXES DUE 03/31/2014 2,671.56 2,724.99 53.43 \$2,671.56

Graves Lloyd C Jr Graves Betty J 1196 Payne Ave North Tonawanda, NY 14120-2712



* For Fiscal Year 01/01/2014 to 12/31/2014

* Warrant Date 12/11/2013

Bill No. Sequence No.

000518

Page No.

1267 1 of 1

MAKE CHECKS PAYABLE TO:

Patricia R Dashnaw, Tax Coll PO Box 306

West Valley, NY 14171

716-942-6016 ext 8

TO PAY IN PERSON

Ashford Community Center 9377 Route 240 West Valley Jan Tu/Th 8-5 W 5-7 Sat 9-11

Feb Tu 8-2 Th 12-5 Mar Tu 8-2 Th 12-5

Green Arthur W Jr Green Mary E 9127 Route 240 West Valley, NY 14171 SWIS S/B/L ADDRESS & LEGAL DESCRIPTION & CK DIGIT

042200 29.002-1-16.7

Address: 9127 Nys Rte 240

Town of: Ashford

School: West Valley Central

NYS Tax & Finance School District Code:

240 - Rural res Roll Sect. 1

101.800

62.00

164,194

Parcel Acreage: 23.25 Account No. 1329 **Bank Code** 017

Estimated State Aid:

CNTY 19,991,024

TOWN 144,476

PROPERTY TAXPAYER'S BILL OF RIGHTS

The Total Assessed Value of this property is:

The Uniform Percentage of Value used to establish assessments in your municipality was:

The assessor estimates the Full Market Value of this property as of July 1, 2012 was:

If you feel your assessment is too high, you have the right to seek a reduction in the future. For further information, please talk to your assessor or go to www.cattco.org/real_property. Please note that the period for filing complaints on the above assessment has passed.

Exemption	<u>Value Tax Purpose</u>	Full Value Estimate	Exemption	Value	Tax Purpose	Full Value Estimate
Cvet C/t	12.400 COUNTY/TOWN	20.000	Dvet C/t	24.800	COUNTY/TOW	N 40.000

PROPERTY TAXES	<u>S</u>		% Change From	Taxable Assessed Value or Units	Rates per \$1000	
Taxing Purpose		Total Tax Levy	Prior Year		or per Unit	Tax Amount
County Tax - 2014		1,022,579	5.0	64,600.00	13.406789	866.08
Medicaid		600,078	-2.0	64,600.00	7.867488	508.24
Town Tax - 2014		414,872	36.5	64,600.00	5.419489	350.10
West Valley Fire	TOTAL	167,093	0.0	101,800.00	2.094571	213.23
West Valley Light	TOTAL	9,239	0.0	61,080.00	.743235	45.40
If 65 or over, and this	is your prima	ary residence, you may be				
eligible for a Sr. Citiz	en exemption	. You must apply by 3/1.				
For more information	, call your ass	essor at 716/942-6016				

Property description(s): 13 05 06

Town Clerk/Tax Collector Office has been moved to the

Front of the building. Please use front door.

Penaity/Interest	Amount	<u> 1 otai Due</u>
0.00	1,983.05	1,983.05
19.83	1,983.05	2,002.88
39.66	1,983.05	2,022.71
	0.00 19.83	0.00 1,983.05 19.83 1,983.05

TOTAL TAXES DUE

\$1,983.05

Apply For Third Party Notification By: 11/30/2014

CHECK BOX [] AND RETURN ENTIRE BILL FOR RECEIPT

Bill No. 000518 2014 TOWN & COUNTY TAXES 042200 29.002-1-16.7 RECEIVER'S STUB Ashford Town of: Pay By: 01/31/2014 Bank Code 017 0.00 1.983.05 1.983.05 School: West Valley Central 02/28/2014 19.83 1,983.05 2,002.88 Property Address: 9127 Nys Rte 240 TOTAL TAXES DUE 03/31/2014 39.66 1,983.05 2,022.71 \$1,983.05

Green Arthur W Jr Green Mary E 9127 Route 240 West Valley, NY 14171



* For Fiscal Year 01/01/2014 to 12/31/2014

* Warrant Date 12/11/2013

Bill No. Sequence No. Page No.

000524 1268

1 of 1

MAKE CHECKS PAYABLE TO:

Patricia R Dashnaw, Tax Coll PO Box 306

West Valley, NY 14171

716-942-6016 ext 8

TO PAY IN PERSON

Ashford Community Center 9377 Route 240 West Valley Jan Tu/Th 8-5 W 5-7 Sat 9-11

Feb Tu 8-2 Th 12-5 Mar Tu 8-2 Th 12-5

Grosch Duane Grosch Nina 8863 Route 219

West Valley, NY 14171

SWIS S/B/L ADDRESS & LEGAL DESCRIPTION & CK DIGIT

28.004-2-25 042200 Address: 8863 Us Rte 219

Town of: Ashford

West Valley Central School:

NYS Tax & Finance School District Code:

210 - 1 Family Res Roll Sect. 1

Parcel Acreage: 14.51 Account No. 0561 **Bank Code** 017

CNTY 19,991,024 **Estimated State Aid:**

55,900

62.00

90.161

TOWN 144,476

PROPERTY TAXPAYER'S BILL OF RIGHTS

The Total Assessed Value of this property is:

The Uniform Percentage of Value used to establish assessments in your municipality was: The assessor estimates the Full Market Value of this property as of July 1, 2012 was:

If you feel your assessment is too high, you have the right to seek a reduction in the future. For further information, please talk to your assessor or go to www.cattco.org/real_property. Please note that the period for filing complaints on the above assessment has passed.

Town Clerk/Tax Collector Office has been moved to the

Front of the building. Please use front door.

Value Tax Purpose Full Value Estimate Value Exemption Exemption Tax Purpose Full Value Estimate

PROPERTY TAXES		% Change From	Taxable Assessed Value or Units	Rates per \$1000			
Taxing Purpose	Total Tax Levy	Prior Year		or per Unit	Tax Amount		
County Tax - 2014	1,022,579	5.0	55,900.00	13.406789	749.44		
Medicaid	600,078	-2.0	55,900.00	7.867488	439.79		
Town Tax - 2014	414,872	36.5	55,900.00	5.419489	302.95		
West Valley Fire TOTAL	167,093	0.0	55,900.00	2.094571	117.09		
If 65 or over, and this is your primary residence, you may be							
eligible for a Sr. Citizen exemption. You must apply by 3/1.							
For more information, call your	assessor at 716/942-6016						

Property description(s): 44 05 06

PENALTY SCHEDULE	renaity/interest	Amount	1 otal Due
Due By: 01/31/2014	0.00	1,609.27	1,609.27
02/28/2014	16.09	1,609.27	1,625.36
03/31/2014	32.19	1,609.27	1,641.46

TOTAL TAXES DUE

\$1,609.27

Apply For Third Party Notification By: 11/30/2014

CHECK BOX [] AND RETURN ENTIRE BILL FOR RECEIPT

Bill No. 000524 2014 TOWN & COUNTY TAXES 042200 28.004-2-25 RECEIVER'S STUB Ashford Town of: Pay By: 01/31/2014 Bank Code 017 0.00 1,609.27 1,609.27 School: West Valley Central 02/28/2014 16.09 1,609.27 1,625.36 Property Address: 8863 Us Rte 219 TOTAL TAXES DUE 03/31/2014 1,609.27 1,641.46 32.19 \$1,609.27

Grosch Duane Grosch Nina 8863 Route 219 West Valley, NY 14171



* For Fiscal Year 01/01/2014 to 12/31/2014

* Warrant Date 12/11/2013

Bill No. Sequence No.

000532

1269

Page No. 1 of 1

MAKE CHECKS PAYABLE TO:

Patricia R Dashnaw, Tax Coll PO Box 306

West Valley, NY 14171

716-942-6016 ext 8

TO PAY IN PERSON

Ashford Community Center 9377 Route 240 West Valley Jan Tu/Th 8-5 W 5-7 Sat 9-11

Feb Tu 8-2 Th 12-5 Mar Tu 8-2 Th 12-5

Grzechowiak Phillip J Grzechowiak Jeanette N 5232 Riceville Rd West Vallwy, NY 14171

SWIS S/B/L ADDRESS & LEGAL DESCRIPTION & CK DIGIT

20.002-3-11 042200

Address: 5232 Riceville Rd

Town of: Ashford

West Valley Central School:

NYS Tax & Finance School District Code:

62,300

62.00

100,484

210 - 1 Family Res Roll Sect. 1

Parcel Acreage: 2.05 Account No. 0757 **Bank Code** 017

Estimated State Aid:

CNTY 19,991,024

TOWN 144,476

PROPERTY TAXPAYER'S BILL OF RIGHTS

The Total Assessed Value of this property is:

The Uniform Percentage of Value used to establish assessments in your municipality was: The assessor estimates the Full Market Value of this property as of July 1, 2012 was:

If you feel your assessment is too high, you have the right to seek a reduction in the future. For further information, please talk to your assessor or go to www.cattco.org/real_property. Please note that the period for filing complaints

on the above assessment has passed.

Exemption	Value	Tax Purpose	Full Value Estimate	Exemption	Value	Tax Purpose	Full Value Estimate
Exchiption	v aruc	Tux Turpose	I dii value Estillate	Excliption	v aruc	Tax Turpose	Tull value Estillate

PROPERTY TAXES Taxing Purpose	<u>S</u>	Total Tax Levy	% Change From <u>Prior Year</u>	Taxable Assessed Value or Units	Rates per \$1000 or per Unit	Tax Amount
County Tax - 2014		1,022,579	5.0	62,300.00	13.406789	835.24
Medicaid		600,078	-2.0	62,300.00	7.867488	490.14
Town Tax - 2014		414,872	36.5	62,300.00	5.419489	337.63
West Valley Fire	TOTAL	167,093	0.0	62,300.00	2.094571	130.49
If 65 or over, and this	is your prima	ry residence, you may be				
eligible for a Sr. Citiz	en exemption	. You must apply by 3/1.				
For more information, call your assessor at 716/942-6016						
Town Clerk/Tax Colle	ector Office h	as been moved to the				

Property description(s): 43 06 06

Front of the building. Please use front door.

PENALIY SCHEDULE	renaity/interest	Amount	1 otai Due	,
Due By: 01/31/2014	0.00	1,793.50	1,793.50	
02/28/2014	17.94	1,793.50	1,811.44	
03/31/2014	35.87	1,793.50	1,829.37	
		,	,	

TOTAL TAXES DUE

\$1,793.50

Apply For Third Party Notification By: 11/30/2014

CHECK BOX [] AND RETURN ENTIRE BILL FOR RECEIPT

Bill No. 2014 TOWN & COUNTY TAXES 000532 042200 RECEIVER'S STUB 20.002-3-11 Ashford Town of: Pay By: 01/31/2014 Bank Code 017 0.00 1.793.50 1.793.50 School: West Valley Central 02/28/2014 17.94 1,793.50 1,811.44 Property Address: 5232 Riceville Rd TOTAL TAXES DUE 03/31/2014 35.87 1,793.50 1,829.37 \$1,793.50

Grzechowiak Phillip J Grzechowiak Jeanette N 5232 Riceville Rd West Vallwy, NY 14171



* For Fiscal Year 01/01/2014 to 12/31/2014

* Warrant Date 12/11/2013

Bill No. Sequence No.

000538

1270

Page No. 1 of 1

MAKE CHECKS PAYABLE TO:

Patricia R Dashnaw, Tax Coll PO Box 306

West Valley, NY 14171

716-942-6016 ext 8

TO PAY IN PERSON

Ashford Community Center 9377 Route 240 West Valley Jan Tu/Th 8-5 W 5-7 Sat 9-11 Feb Tu 8-2 Th 12-5 Mar Tu 8-2 Th 12-5

Haggart George B Haggart Diane M 9449 Dutch Hill Rd West Valley, NY 14171

SWIS S/B/L ADDRESS & LEGAL DESCRIPTION & CK DIGIT

28.002-1-13.1 042200

Address: 9449 Dutch Hill Rd

Town of: Ashford

West Valley Central School:

NYS Tax & Finance School District Code:

210 - 1 Family Res Roll Sect. 1

55,900

62.00

90.161

Parcel Acreage: 1.88 Account No. 0401 **Bank Code** 017

Estimated State Aid:

CNTY 19,991,024

TOWN 144,476

PROPERTY TAXPAYER'S BILL OF RIGHTS

The Total Assessed Value of this property is:

The Uniform Percentage of Value used to establish assessments in your municipality was: The assessor estimates the Full Market Value of this property as of July 1, 2012 was:

If you feel your assessment is too high, you have the right to seek a reduction in the future. For further information, please talk to your assessor or go to www.cattco.org/real_property. Please note that the period for filing complaints on the above assessment has passed.

Exemption	Value	Tax Purpose	Full Value Estimate	Exemption	Value	Tax Purpose	Full Value Estimate
Exchiption	v aruc	Tux Turpose	I dii value Estillate	Excliption	v aruc	Tax Turpose	Tull value Estillate

PROPERTY TAXES		% Change From	Taxable Assessed Value or Units	Rates per \$1000		
Taxing Purpose	Total Tax Levy	Prior Year	Tunuse Tassessed Value of Chilis	or per Unit	Tax Amount	
County Tax - 2014	1,022,579	5.0	55,900.00	13.406789	749.44	
Medicaid	600,078	-2.0	55,900.00	7.867488	439.79	
Town Tax - 2014	414,872	36.5	55,900.00	5.419489	302.95	
West Valley Fire TO	OTAL 167,093	0.0	55,900.00	2.094571	117.09	
If 65 or over, and this is ye	our primary residence, you may be					
eligible for a Sr. Citizen exemption. You must apply by 3/1.						
For more information, call your assessor at 716/942-6016						
Town Clerk/Tax Collector	r Office has been moved to the					

Property description(s): 54 05 06

Front of the building. Please use front door.

PENALTY SCHEDULE	renaity/interest	Amount	Total Due
Due By: 01/31/2014	0.00	1,609.27	1,609.27
02/28/2014	16.09	1,609.27	1,625.36
03/31/2014	32.19	1,609.27	1,641.46

TOTAL TAXES DUE

\$1,609.27

Apply For Third Party Notification By: 11/30/2014

CHECK BOX [] AND RETURN ENTIRE BILL FOR RECEIPT

Bill No. 000538 2014 TOWN & COUNTY TAXES 042200 28.002-1-13.1 RECEIVER'S STUB Ashford Town of: Pay By: 01/31/2014 Bank Code 017 0.00 1,609.27 1,609.27 School: West Valley Central 02/28/2014 16.09 1,609.27 1,625.36 Property Address: 9449 Dutch Hill Rd TOTAL TAXES DUE 03/31/2014 1,609.27 1,641.46 32.19 \$1,609.27

Haggart George B Haggart Diane M 9449 Dutch Hill Rd West Valley, NY 14171



* For Fiscal Year 01/01/2014 to 12/31/2014

* Warrant Date 12/11/2013

Bill No. Sequence No.

000554 1271

Roll Sect. 1

Page No.

1 of 1

MAKE CHECKS PAYABLE TO:

Patricia R Dashnaw, Tax Coll

PO Box 306 West Valley, NY 14171

716-942-6016 ext 8

TO PAY IN PERSON

Ashford Community Center 9377 Route 240 West Valley Jan Tu/Th 8-5 W 5-7 Sat 9-11

Feb Tu 8-2 Th 12-5 Mar Tu 8-2 Th 12-5

Hansen Matthew D 5886 Fox Valley Rd West Valley, NY 14171

SWIS S/B/L ADDRESS & LEGAL DESCRIPTION & CK DIGIT

20.003-1-9.3 042200

Address: 5886 Fox Valley Rd

Town of: Ashford

School: West Valley Central

NYS Tax & Finance School District Code:

60,400

62.00

210 - 1 Family Res

Parcel Acreage: 1.23 Account No. 1218

Bank Code 017

Estimated State Aid:

CNTY 19,991,024

TOWN 144,476

PROPERTY TAXPAYER'S BILL OF RIGHTS

The Total Assessed Value of this property is:

The Uniform Percentage of Value used to establish assessments in your municipality was: The assessor estimates the Full Market Value of this property as of July 1, 2012 was:

97,419 If you feel your assessment is too high, you have the right to seek a reduction in the future. For further information, please talk to your assessor or go to www.cattco.org/real_property. Please note that the period for filing complaints

on the above assessment has passed.

Value Tax Purpose Full Value Estimate Value Exemption Exemption Tax Purpose Full Value Estimate

PROPERTY TAXES	<u> </u>		% Change From	Taxable Assessed Value or Units	Rates per \$1000				
Taxing Purpose		Total Tax Levy	Prior Year		or per Unit	Tax Amount			
County Tax - 2014		1,022,579	5.0	60,400.00	13.406789	809.77			
Medicaid		600,078	-2.0	60,400.00	7.867488	475.20			
Town Tax - 2014		414,872	36.5	60,400.00	5.419489	327.34			
West Valley Fire	TOTAL	167,093	0.0	60,400.00	2.094571	126.51			
If 65 or over, and this is your primary residence, you may be									
eligible for a Sr. Citize	eligible for a Sr. Citizen exemption. You must apply by 3/1.								

For more information, call your assessor at 716/942-6016 Town Clerk/Tax Collector Office has been moved to the Front of the building. Please use front door.

Property description(s): 31/32 05 06

PENALTY SCHEDULE	Penalty/Interest	Amount	Total Due	TOTAL TAXES DIE
Due By: 01/31/2014	0.00	1,738.82	1,738.82	TOTAL TAXES DUE
02/28/2014	17.39	1,738.82	1,756.21	
03/31/2014	34.78	1,738.82	1,773.60	

\$1,738.82

Apply For Third Party Notification By: 11/30/2014

CHECK BOX [] AND RETURN ENTIRE BILL FOR RECEIPT

Bill No. 000554 2014 TOWN & COUNTY TAXES 042200 20.003-1-9.3 RECEIVER'S STUB Ashford Town of: Pay By: 01/31/2014 Bank Code 017 0.00 1.738.82 1.738.82 School: West Valley Central 02/28/2014 17.39 1,738.82 1,756.21 Property Address: 5886 Fox Valley Rd TOTAL TAXES DUE 03/31/2014 34.78 1,738.82 1,773.60 \$1,738.82

Hansen Matthew D 5886 Fox Valley Rd West Valley, NY 14171



* For Fiscal Year 01/01/2014 to 12/31/2014

* Warrant Date 12/11/2013

Bill No. Sequence No.

000572

Page No.

1272 1 of 1

MAKE CHECKS PAYABLE TO:

Patricia R Dashnaw, Tax Coll PO Box 306

West Valley, NY 14171

716-942-6016 ext 8

TO PAY IN PERSON

Mar Tu 8-2 Th 12-5

Ashford Community Center 9377 Route 240 West Valley Jan Tu/Th 8-5 W 5-7 Sat 9-11 Feb Tu 8-2 Th 12-5

Hauri Dennis F Hauri Jacqueline 9126 Nys Rte 240 West Valley, NY 14171

SWIS S/B/L ADDRESS & LEGAL DESCRIPTION & CK DIGIT

042200 29.002-1-18

Address: 9126 Nys Rte 240

Town of: Ashford

School: West Valley Central

NYS Tax & Finance School District Code:

74,600

62.00

120,323

210 - 1 Family Res Roll Sect. 1 **Parcel Dimensions:** 140.00 X 200.00

Account No. 0483 **Bank Code** 017

Estimated State Aid:

CNTY 19,991,024

TOWN 144,476

PROPERTY TAXPAYER'S BILL OF RIGHTS

The Total Assessed Value of this property is: The Uniform Percentage of Value used to establish assessments in your municipality was:

The assessor estimates the Full Market Value of this property as of July 1, 2012 was:

If you feel your assessment is too high, you have the right to seek a reduction in the future. For further information, please talk to your assessor or go to www.cattco.org/real_property. Please note that the period for filing complaints

on the above assessment has passed.

Town Clerk/Tax Collector Office has been moved to the

Front of the building. Please use front door.

Exemption	<u>Value</u> <u>Tax Purpose</u> <u>Ful</u>	1 Value Estimate	Exemption	Value	Tax Purpose	Full Value Estimate
Cvet C/t	12,400 COUNTY/TOWN	20,000	Dvet C/t	24,80	0 COUNTY/TOW	N 40,000

PROPERTY TAXES Taxing Purpose	<u>s</u>	Total Tax Levy	% Change From <u>Prior Year</u>	Taxable Assessed Value or Units	Rates per \$1000 or per Unit	Tax Amount
County Tax - 2014		1,022,579	5.0	37,400.00	13.406789	501.41
Medicaid		600,078	-2.0	37,400.00	7.867488	294.24
Town Tax - 2014		414,872	36.5	37,400.00	5.419489	202.69
West Valley Fire	TOTAL	167,093	0.0	74,600.00	2.094571	156.25
West Valley Light	TOTAL	9,239	0.0	74,600.00	.743235	55.45
If 65 or over, and this is your primary residence, you may be						
eligible for a Sr. Citizen exemption. You must apply by 3/1.						
For more information	. call your asse	essor at 716/942-6016				

Property description(s): 13 05 06

Penalty/Interest	Amount	<u> 1 otai Due</u>
0.00	1,210.04	1,210.04
12.10	1,210.04	1,222.14
24.20	1,210.04	1,234.24
	0.00 12.10	0.00 1,210.04 12.10 1,210.04

TOTAL TAXES DUE

\$1,210.04

Apply For Third Party Notification By: 11/30/2014

CHECK BOX [] AND RETURN ENTIRE BILL FOR RECEIPT

Bill No. 000572 2014 TOWN & COUNTY TAXES 042200 29.002-1-18 RECEIVER'S STUB Ashford Town of: Pay By: 01/31/2014 Bank Code 017 0.00 1.210.04 1,210.04 School: West Valley Central 02/28/2014 12.10 1,210.04 1,222.14 Property Address: 9126 Nys Rte 240 TOTAL TAXES DUE 03/31/2014 24.20 1,210.04 1,234.24 \$1,210.04

Hauri Dennis F Hauri Jacqueline 9126 Nys Rte 240 West Valley, NY 14171



* For Fiscal Year 01/01/2014 to 12/31/2014

* Warrant Date 12/11/2013

Bill No. Sequence No.

000587 1273

Page No. 1 of 1

MAKE CHECKS PAYABLE TO:

Patricia R Dashnaw, Tax Coll PO Box 306

West Valley, NY 14171

716-942-6016 ext 8

TO PAY IN PERSON

Ashford Community Center 9377 Route 240 West Valley Jan Tu/Th 8-5 W 5-7 Sat 9-11

Feb Tu 8-2 Th 12-5 Mar Tu 8-2 Th 12-5

Hebdon Daniel Diegert Kay M 9690 Rte 240 West Valley, NY 14171

SWIS S/B/L ADDRESS & LEGAL DESCRIPTION & CK DIGIT

20.004-1-58 042200

Address: 9690 Nys Rte 240

Town of: Ashford

School: West Valley Central

NYS Tax & Finance School District Code:

83.800

62.00

135.161

210 - 1 Family Res Roll Sect. 1 150.00 X 175.00

Parcel Dimensions: Account No. 0651 **Bank Code** 017

Estimated State Aid:

CNTY 19,991,024

TOWN 144,476

PROPERTY TAXPAYER'S BILL OF RIGHTS

The Total Assessed Value of this property is:

The Uniform Percentage of Value used to establish assessments in your municipality was: The assessor estimates the Full Market Value of this property as of July 1, 2012 was:

If you feel your assessment is too high, you have the right to seek a reduction in the future. For further information, please talk to your assessor or go to www.cattco.org/real_property. Please note that the period for filing complaints on the above assessment has passed.

Town Clerk/Tax Collector Office has been moved to the

Front of the building. Please use front door.

Exemption	<u>Value</u>	Tax Purpose	Full Value Estimate	<u>Exemption</u>	<u>Value</u>	Tax Purpose	Full Value Estimate

PROPERTY TAXES Taxing Purpose	Total Tax Levy	% Change From <u>Prior Year</u>	Taxable Assessed Value or Units	Rates per \$1000 or per Unit	Tax Amount
County Tax - 2014	1,022,579	5.0	83,800.00	13.406789	1,123.49
Medicaid	600,078	-2.0	83,800.00	7.867488	659.30
Town Tax - 2014	414,872	36.5	83,800.00	5.419489	454.15
West Valley Fire TOTAL	L 167,093	0.0	83,800.00	2.094571	175.53
West Valley Light TOTAL	L 9,239	0.0	83,800.00	.743235	62.28
If 65 or over, and this is your p	orimary residence, you may be				
eligible for a Sr. Citizen exemp	otion. You must apply by 3/1.				
For more information, call you	r assessor at 716/942-6016				

Property description(s): 15 05 06

PENALTY SCHEDULE	Penaity/Interest	<u>Amount</u>	<u> 1 otai Due</u>
Due By: 01/31/2014	0.00	2,474.75	2,474.75
02/28/2014	24.75	2,474.75	2,499.50
03/31/2014	49.50	2,474.75	2,524.25

TOTAL TAXES DUE

\$2,474.75

Apply For Third Party Notification By: 11/30/2014

CHECK BOX [] AND RETURN ENTIRE BILL FOR RECEIPT

Bill No. 2014 TOWN & COUNTY TAXES 000587 042200 RECEIVER'S STUB 20.004-1-58 Ashford Town of: Pay By: 01/31/2014 Bank Code 017 0.00 2,474.75 2,474,75 School: West Valley Central 02/28/2014 24.75 2,474.75 2,499.50 Property Address: 9690 Nys Rte 240 TOTAL TAXES DUE 03/31/2014 49.50 2,474.75 2,524.25 \$2,474.75

Hebdon Daniel Diegert Kay M 9690 Rte 240 West Valley, NY 14171



* For Fiscal Year 01/01/2014 to 12/31/2014

* Warrant Date 12/11/2013

Bill No. Sequence No.

000588

Page No.

MAKE CHECKS PAYABLE TO:

Patricia R Dashnaw, Tax Coll PO Box 306

West Valley, NY 14171

716-942-6016 ext 8

TO PAY IN PERSON

Ashford Community Center 9377 Route 240 West Valley Jan Tu/Th 8-5 W 5-7 Sat 9-11 Feb Tu 8-2 Th 12-5

Mar Tu 8-2 Th 12-5

Hebdon Daniel Diegert Kay M 9690 Rte 240 West Valley, NY 14171

SWIS S/B/L ADDRESS & LEGAL DESCRIPTION & CK DIGIT

20.004-1-59.2 042200 Address: Nys Rte 240 Town of: Ashford

School: West Valley Central

NYS Tax & Finance School District Code:

300

62.00

314 - Rural vac<10 Roll Sect. 1 **Parcel Dimensions:** 75.00 X 110.00

Account No. 1098 **Bank Code** 017

Estimated State Aid:

CNTY 19,991,024

TOWN 144,476

PROPERTY TAXPAYER'S BILL OF RIGHTS

The Total Assessed Value of this property is:

The Uniform Percentage of Value used to establish assessments in your municipality was: The assessor estimates the Full Market Value of this property as of July 1, 2012 was:

If you feel your assessment is too high, you have the right to seek a reduction in the future. For further information, please talk to your assessor or go to www.cattco.org/real_property. Please note that the period for filing complaints

on the above assessment has passed.

Value Tax Purpose Full Value Estimate Value Exemption Exemption Tax Purpose Full Value Estimate

PROPERTY TAXES <u>Taxing Purpose</u>	Total Tax Levy	% Change From <u>Prior Year</u>	Taxable Assessed Value or Units	Rates per \$1000 or per Unit	Tax Amount
County Tax - 2014	1,022,579	5.0	300.00	13.406789	4.02
Medicaid	600,078	-2.0	300.00	7.867488	2.36
Town Tax - 2014	414,872	36.5	300.00	5.419489	1.63
West Valley Fire TOTAL	167,093	0.0	300.00	2.094571	0.63
West Valley Light TOTAL	9,239	0.0	300.00	.743235	0.22
If 65 or over, and this is your p	rimary residence, you may be				

eligible for a Sr. Citizen exemption. You must apply by 3/1. For more information, call your assessor at 716/942-6016 Town Clerk/Tax Collector Office has been moved to the Front of the building. Please use front door.

Property description(s): 15 05 06

PENALTY SCHEDULE	Penalty/Interest	Amount	Total Due	TOTAL TAVECDIE
Due By: 01/31/2014	0.00	8.86	8.86	TOTAL TAXES DUE
02/28/2014	0.09	8.86	8.95	
03/31/2014	0.18	8.86	9.04	

\$8.86

Apply For Third Party Notification By: 11/30/2014

CHECK BOX [] AND RETURN ENTIRE BILL FOR RECEIPT

Bill No. 000588 2014 TOWN & COUNTY TAXES 042200 20.004-1-59.2 RECEIVER'S STUB Ashford Town of: Pay By: 01/31/2014 Bank Code 017 0.00 8.86 8.86 School: West Valley Central 02/28/2014 0.09 8.86 8.95 Property Address: Nys Rte 240 TOTAL TAXES DUE 03/31/2014 0.18 8.86 9.04 \$8.86

Hebdon Daniel Diegert Kay M 9690 Rte 240 West Valley, NY 14171



* For Fiscal Year 01/01/2014 to 12/31/2014

* Warrant Date 12/11/2013

Bill No. Sequence No.

000612 1275

Page No.

1275 1 of 1

MAKE CHECKS PAYABLE TO:

Patricia R Dashnaw, Tax Coll PO Box 306

West Valley, NY 14171

716-942-6016 ext 8

TO PAY IN PERSON

Ashford Community Center 9377 Route 240 West Valley Jan Tu/Th 8-5 W 5-7 Sat 9-11

Feb Tu 8-2 Th 12-5 Mar Tu 8-2 Th 12-5

Heitman Clifford W Heitman Carla A 9229 Dutch Hill Rd West Valley, NY 14171 SWIS S/B/L ADDRESS & LEGAL DESCRIPTION & CK DIGIT

042200 28.002-2-5

Address: 9229 Dutch Hill Rd

Town of: Ashford

School: West Valley Central

NYS Tax & Finance School District Code:

210 - 1 Family Res Roll Sect. 1 Parcel Acreage: 2.00

47,200

62.00

76,129

Account No. 0398
Bank Code 017

Estimated State Aid:

CNTY 19,991,024

TOWN 144,476

PROPERTY TAXPAYER'S BILL OF RIGHTS

The Total Assessed Value of this property is:

The **Uniform Percentage of Value** used to establish assessments in your municipality was:

The assessor estimates the **Full Market Value** of this property **as of July 1, 2012 was:**

If you feel your assessment is too high, you have the right to seek a reduction in the future. For further information, please talk to your assessor or go to www.cattco.org/real_property. Please note that the period for filing complaints

on the above assessment has passed.

Town Clerk/Tax Collector Office has been moved to the

Front of the building. Please use front door.

<u>Exemption</u> <u>Value Tax Purpose</u> <u>Full Value Estimate</u> <u>Exemption</u> <u>Value Tax Purpose</u> <u>Full Value Estimate</u>

PROPERTY TAXES	<u>S</u>		% Change From	Taxable Assessed Value or Units	Rates per \$1000			
Taxing Purpose		Total Tax Levy	Prior Year	Tunus Tabbesseu Vunue of Chins	or per Unit	Tax Amount		
County Tax - 2014		1,022,579	5.0	47,200.00	13.406789	632.80		
Medicaid		600,078	-2.0	47,200.00	7.867488	371.35		
Town Tax - 2014		414,872	36.5	47,200.00	5.419489	255.80		
West Valley Fire	TOTAL	167,093	0.0	47,200.00	2.094571	98.86		
If 65 or over, and this is your primary residence, you may be								
eligible for a Sr. Citizen exemption. You must apply by 3/1.								
For more information	For more information, call your assessor at 716/942-6016							

Property description(s): 46--5--6

PENALTY SCHEDULE	renaity/interest	Amount	<u> 1 otai Due</u>	TOTA
Due By: 01/31/2014	0.00	1,358.81	1,358.81	TOTA
02/28/2014	13.59	1,358.81	1,372.40	
03/31/2014	27.18	1,358.81	1,385.99	
V=/=-V=		,	,	

FOTAL TAXES DUE

\$1,358.81

Apply For Third Party Notification By: 11/30/2014

Taxes paid by _____CA CI

CHECK BOX [] AND RETURN ENTIRE BILL FOR RECEIPT

Bill No. 000612 2014 TOWN & COUNTY TAXES 042200 RECEIVER'S STUB 28.002-2-5 Ashford Town of: Pay By: 01/31/2014 Bank Code 017 0.00 1.358.81 1.358.81 School: West Valley Central 02/28/2014 13.59 1,358.81 1,372.40 Property Address: 9229 Dutch Hill Rd TOTAL TAXES DUE 03/31/2014 27.18 1,358.81 1,385.99 \$1,358.81

Heitman Clifford W Heitman Carla A 9229 Dutch Hill Rd West Valley, NY 14171



* For Fiscal Year 01/01/2014 to 12/31/2014

* Warrant Date 12/11/2013

Bill No. Sequence No.

000616 1276

Page No.

1 of 1

MAKE CHECKS PAYABLE TO:

Patricia R Dashnaw, Tax Coll PO Box 306

West Valley, NY 14171

716-942-6016 ext 8

TO PAY IN PERSON

Ashford Community Center 9377 Route 240 West Valley Jan Tu/Th 8-5 W 5-7 Sat 9-11

Feb Tu 8-2 Th 12-5

Mar Tu 8-2 Th 12-5

Herbst Keith B Herbst Pamela 9415 Route 219

West Valley, NY 14171

SWIS S/B/L ADDRESS & LEGAL DESCRIPTION & CK DIGIT

28.002-1-4 042200

Address: 9415 Us Rte 219

Town of: Ashford

West Valley Central School:

NYS Tax & Finance School District Code:

57,600

62.00

92,903

210 - 1 Family Res Roll Sect. 1

Parcel Dimensions: 150.00 X 168.00 0391

Account No. **Bank Code** 017

Estimated State Aid:

CNTY 19,991,024

TOWN 144,476

PROPERTY TAXPAYER'S BILL OF RIGHTS

The Total Assessed Value of this property is:

The Uniform Percentage of Value used to establish assessments in your municipality was: The assessor estimates the Full Market Value of this property as of July 1, 2012 was:

If you feel your assessment is too high, you have the right to seek a reduction in the future. For further information, please talk to your assessor or go to www.cattco.org/real_property. Please note that the period for filing complaints on the above assessment has passed.

Value Tax Purpose Full Value Estimate Value Exemption Exemption Tax Purpose Full Value Estimate

PROPERTY TAXES Taxing Purpose	Total Tax Levy	% Change From <u>Prior Year</u>	Taxable Assessed Value or Units	Rates per \$1000 or per Unit	Tax Amount
County Tax - 2014	1,022,579	5.0	57,600.00	13.406789	772.23
Medicaid	600,078	-2.0	57,600.00	7.867488	453.17
Town Tax - 2014	414,872	36.5	57,600.00	5.419489	312.16
West Valley Fire TOTAL	167,093	0.0	57,600.00	2.094571	120.65
Ashford Light TOTAL	2,311	0.0	57,600.00	.560332	32.28
If 65 or over, and this is your primar	ry residence, you may be				

eligible for a Sr. Citizen exemption. You must apply by 3/1. For more information, call your assessor at 716/942-6016 Town Clerk/Tax Collector Office has been moved to the Front of the building. Please use front door.

Property description(s): 62 05 06

PENALTY SCHEDULE	Penalty/Interest	Amount	Total Due	TOTAL TAVECDIE
Due By: 01/31/2014	0.00	1,690.49	1,690.49	TOTAL TAXES DUE
02/28/2014	16.90	1,690.49	1,707.39	
03/31/2014	33.81	1,690.49	1,724.30	

\$1,690.49

000616

28.002-1-4

Apply For Third Party Notification By: 11/30/2014

West Valley Central

9415 Us Rte 219

CHECK BOX [] AND RETURN ENTIRE BILL FOR RECEIPT

2014 TOWN & COUNTY TAXES RECEIVER'S STUB Ashford Town of:

Pay By: 01/31/2014 0.00 1,690,49 1.690.49 02/28/2014 16.90 1,690.49 1,707.39 03/31/2014 1,690.49 1,724.30 33.81

Bank Code 017 TOTAL TAXES DUE \$1,690.49

Bill No.

042200

Herbst Keith B Herbst Pamela 9415 Route 219 West Valley, NY 14171

School:

Property Address:



* For Fiscal Year 01/01/2014 to 12/31/2014

* Warrant Date 12/11/2013

Bill No. Sequence No.

000625 1277

Page No. 1 of 1

MAKE CHECKS PAYABLE TO:

Patricia R Dashnaw, Tax Coll

PO Box 306 West Valley, NY 14171

716-942-6016 ext 8

TO PAY IN PERSON

Ashford Community Center 9377 Route 240 West Valley Jan Tu/Th 8-5 W 5-7 Sat 9-11

Feb Tu 8-2 Th 12-5 Mar Tu 8-2 Th 12-5

Hickey Corey Hickey Nikki 9780 Nys Rte 240 West Valley, NY 14171

SWIS S/B/L ADDRESS & LEGAL DESCRIPTION & CK DIGIT

20.004-1-64.2 042200 Address: 9780 Nys Rte 240

Town of: Ashford

School: West Valley Central

NYS Tax & Finance School District Code:

64,000

62.00

103,226

210 - 1 Family Res Roll Sect. 1

Parcel Acreage: 1.35 Account No. 0973

Bank Code 017

Estimated State Aid:

CNTY 19,991,024

TOWN 144,476

PROPERTY TAXPAYER'S BILL OF RIGHTS

The Total Assessed Value of this property is:

The Uniform Percentage of Value used to establish assessments in your municipality was: The assessor estimates the Full Market Value of this property as of July 1, 2012 was:

If you feel your assessment is too high, you have the right to seek a reduction in the future. For further information, please talk to your assessor or go to www.cattco.org/real_property. Please note that the period for filing complaints on the above assessment has passed.

Value Tax Purpose Full Value Estimate Value Exemption Exemption Tax Purpose Full Value Estimate

PROPERTY TAXES Taxing Purpose	Total Tax Levy	% Change From <u>Prior Year</u>	Taxable Assessed Value or Units	Rates per \$1000 or per Unit	Tax Amount
County Tax - 2014	1,022,579	5.0	64,000.00	13.406789	858.03
Medicaid	600,078	-2.0	64,000.00	7.867488	503.52
Town Tax - 2014	414,872	36.5	64,000.00	5.419489	346.85
West Valley Fire TOTAL	167,093	0.0	64,000.00	2.094571	134.05
West Valley Light TOTAL	9,239	0.0	64,000.00	.743235	47.57
If 65 or over, and this is your prima	ry residence, you may be				

eligible for a Sr. Citizen exemption. You must apply by 3/1. For more information, call your assessor at 716/942-6016 Town Clerk/Tax Collector Office has been moved to the Front of the building. Please use front door.

Property description(s): 15 05 06

PENALTY SCHEDULE	Penalty/Interest	Amount	Total Due	TOTAL TAVECDIE
Due By: 01/31/2014	0.00	1,890.02	1,890.02	TOTAL TAXES DUE
02/28/2014	18.90	1,890.02	1,908.92	
03/31/2014	37.80	1.890.02	1.927.82	

\$1,890.02

000625

Apply For Third Party Notification By: 11/30/2014

West Valley Central

9780 Nys Rte 240

CHECK BOX [] AND RETURN ENTIRE BILL FOR RECEIPT

2014 TOWN & COUNTY TAXES RECEIVER'S STUB Ashford Town of:

1.890.02 Bank Code 017 Pay By: 01/31/2014 0.00 1.890.02 02/28/2014 18.90 1,890.02 1,908.92 03/31/2014 37.80 1,890.02 1,927.82

TOTAL TAXES DUE \$1,890.02

042200 20.004-1-64.2

Bill No.

Hickey Corey Hickey Nikki 9780 Nys Rte 240 West Valley, NY 14171

School:

Property Address:



* For Fiscal Year 01/01/2014 to 12/31/2014

* Warrant Date 12/11/2013

Bill No. Sequence No.

000662 1278

Page No.

1 of 1

MAKE CHECKS PAYABLE TO:

Patricia R Dashnaw, Tax Coll PO Box 306

West Valley, NY 14171

716-942-6016 ext 8

TO PAY IN PERSON

Ashford Community Center 9377 Route 240 West Valley Jan Tu/Th 8-5 W 5-7 Sat 9-11

Feb Tu 8-2 Th 12-5

Mar Tu 8-2 Th 12-5

Ives Kenneth M 9418 Nys Rte 240 West Valley, NY 14171 SWIS S/B/L ADDRESS & LEGAL DESCRIPTION & CK DIGIT

29.007-2-4 042200

Address: 9418 Nys Rte 240

Town of: Ashford

School: West Valley Central

NYS Tax & Finance School District Code:

210 - 1 Family Res Roll Sect. 1

Parcel Acreage: 7.40

63,200

62.00

101.935

Account No. 0409 **Bank Code** 017

Estimated State Aid:

CNTY 19,991,024

TOWN 144,476

PROPERTY TAXPAYER'S BILL OF RIGHTS

The Total Assessed Value of this property is:

The Uniform Percentage of Value used to establish assessments in your municipality was:

The assessor estimates the Full Market Value of this property as of July 1, 2012 was:

If you feel your assessment is too high, you have the right to seek a reduction in the future. For further information, please talk to your assessor or go to www.cattco.org/real_property. Please note that the period for filing complaints

on the above assessment has passed.

Town Clerk/Tax Collector Office has been moved to the

Exemption	Value	Tax Purpose	Full Value Estimate	Exemption	Value	Tax Purpose	Full Value Estimate
Exchiption	v aruc	Tux Turpose	I dii value Estillate	Excliption	v aruc	Tax Turpose	Tull value Estillate

PROPERTY TAXES Taxing Purpose	<u>Total Tax Levy</u>	% Change From <u>Prior Year</u>	Taxable Assessed Value or Units	Rates per \$1000 or per Unit	Tax Amount			
County Tax - 2014	1,022,579	5.0	63,200.00	13.406789	847.31			
Medicaid	600,078	-2.0	63,200.00	7.867488	497.23			
Town Tax - 2014	414,872	36.5	63,200.00	5.419489	342.51			
West Valley Fire TO	TAL 167,093	0.0	63,200.00	2.094571	132.38			
West Valley Light TO	TAL 9,239	0.0	53,720.00	.743235	39.93			
If 65 or over, and this is your primary residence, you may be								
eligible for a Sr. Citizen exemption. You must apply by 3/1.								
For more information, call	For more information, call your assessor at 716/942-6016							

Property description(s): 14 -05 -06

Front of the building. Please use front door.

Penaity/Interest	Amount	<u> 1 otai Due</u>
0.00	1,859.36	1,859.36
18.59	1,859.36	1,877.95
37.19	1,859.36	1,896.55
	18.59	0.00 1,859.36 18.59 1,859.36

TOTAL TAXES DUE

\$1,859.36

Apply For Third Party Notification By: 11/30/2014

CHECK BOX [] AND RETURN ENTIRE BILL FOR RECEIPT

Bill No. 000662 2014 TOWN & COUNTY TAXES 042200 RECEIVER'S STUB 29.007-2-4 Ashford Town of: Pay By: 01/31/2014 Bank Code 017 0.00 1.859.36 1.859.36 School: West Valley Central 02/28/2014 18.59 1,859.36 1,877.95 Property Address: 9418 Nys Rte 240 TOTAL TAXES DUE 03/31/2014 37.19 1,859.36 1,896.55 \$1,859.36

Ives Kenneth M 9418 Nys Rte 240 West Valley, NY 14171



* For Fiscal Year 01/01/2014 to 12/31/2014

* Warrant Date 12/11/2013

Bill No. Sequence No.

000667 1279

Page No.

1279 1 of 1

.76

MAKE CHECKS PAYABLE TO:

Patricia R Dashnaw, Tax Coll PO Box 306

West Valley, NY 14171

716-942-6016 ext 8

TO PAY IN PERSON

Ashford Community Center 9377 Route 240 West Valley Jan Tu/Th 8-5 W 5-7 Sat 9-11 Feb Tu 8-2 Th 12-5

Feb Tu 8-2 Th 12-5 Mar Tu 8-2 Th 12-5

Jankowski David, M. 5375 Williams Avenue West Valley, NY 14171

SWIS S/B/L ADDRESS & LEGAL DESCRIPTION & CK DIGIT

042200 29.007-1-14

Address: 5375 Williams St

Town of: Ashford

School: West Valley Central

NYS Tax & Finance School District Code: 210 - 1 Family Res Roll Sect. 1

53,900

62.00

86,935

Parcel Dimensions: 100.00 X 159.00

Account No. 0170 **Bank Code** 017

Estimated State Aid:

CNTY 19,991,024

TOWN 144,476

PROPERTY TAXPAYER'S BILL OF RIGHTS

The Total Assessed Value of this property is:

The **Uniform Percentage of Value** used to establish assessments in your municipality was: The assessor estimates the **Full Market Value** of this property **as of July 1, 2012 was:**

If you feel your assessment is too high, you have the right to seek a reduction in the future. For further information, please talk to your assessor or go to www.cattco.org/real_property. Please note that the period for filing complaints

on the above assessment has passed.

Exemption Value Tax Purpose Full Value Estimate Exemption Value Tax Purpose Full Value Estimate

PROPERTY TAXES <u>Taxing Purpose</u>	Total Tax Levy	% Change From <u>Prior Year</u>	Taxable Assessed Value or Units	Rates per \$1000 or per Unit	Tax Amount		
County Tax - 2014	1,022,579	5.0	53,900.00	13.406789	722.63		
Medicaid	600,078	-2.0	53,900.00	7.867488	424.06		
Town Tax - 2014	414,872	36.5	53,900.00	5.419489	292.11		
West Valley Fire TOTAL	167,093	0.0	53,900.00	2.094571	112.90		
West Valley Light TOTAL	9,239	0.0	53,900.00	.743235	40.06		
If 65 or over, and this is your primary residence, you may be							
1: 11 0 0 0'4'	37 4 1 1 2/1						

eligible for a Sr. Citizen exemption. You must apply by 3/1. For more information, call your assessor at 716/942-6016 Town Clerk/Tax Collector Office has been moved to the Front of the building. Please use front door.

Property description(s): 15 05 06

PENALTY SCHEDULE	Penalty/Interest	Amount	Total Due	TOTAL TAXES DIE	ø1 5 01
Due By: 01/31/2014	0.00	1,591.76	1,591.76	TOTAL TAXES DUE	\$1,591.
02/28/2014	15.92	1,591.76	1,607.68		
03/31/2014	31.84	1,591.76	1,623.60		

Apply For Third Party Notification By: 11/30/2014

Taxes paid by_____CA CH

CHECK BOX [] AND RETURN ENTIRE BILL FOR RECEIPT

Bill No. 000667 2014 TOWN & COUNTY TAXES 042200 29.007-1-14 RECEIVER'S STUB Ashford Town of: Pay By: 01/31/2014 Bank Code 017 0.00 1.591.76 1,591.76 School: West Valley Central 02/28/2014 15.92 1,591.76 1,607.68 Property Address: 5375 Williams St TOTAL TAXES DUE 03/31/2014 31.84 1,591.76 1,623.60 \$1,591.76

Jankowski David, M. 5375 Williams Avenue West Valley, NY 14171



* For Fiscal Year 01/01/2014 to 12/31/2014

* Warrant Date 12/11/2013

TO PAY IN PERSON

Ashford Community Center

Feb Tu 8-2 Th 12-5

Bill No. Sequence No.

000673 1280

Page No.

1 of 1

MAKE CHECKS PAYABLE TO:

Patricia R Dashnaw, Tax Coll PO Box 306

9377 Route 240 West Valley West Valley, NY 14171 Jan Tu/Th 8-5 W 5-7 Sat 9-11

716-942-6016 ext 8 Mar Tu 8-2 Th 12-5

> Jones David A Jones Peter J 5466 Twichell Rd West Valley, NY 14171

SWIS S/B/L ADDRESS & LEGAL DESCRIPTION & CK DIGIT

11.003-2-6.2 042200 Address: 5466 Twichell Rd

Town of: Ashford

West Valley Central School:

NYS Tax & Finance School District Code:

210 - 1 Family Res Roll Sect. 1 Parcel Acreage: 2.00

79,600

62.00

128.387

Account No. 1418 **Bank Code** 017

Estimated State Aid:

CNTY 19,991,024

TOWN 144,476

PROPERTY TAXPAYER'S BILL OF RIGHTS

The Total Assessed Value of this property is:

The Uniform Percentage of Value used to establish assessments in your municipality was: The assessor estimates the Full Market Value of this property as of July 1, 2012 was:

If you feel your assessment is too high, you have the right to seek a reduction in the future. For further information, please talk to your assessor or go to www.cattco.org/real_property. Please note that the period for filing complaints

on the above assessment has passed.

For more information, call your assessor at 716/942-6016 Town Clerk/Tax Collector Office has been moved to the

Value Tax Purpose Full Value Estimate Value Exemption Exemption Tax Purpose Full Value Estimate

PROPERTY TAXES Taxing Purpose	Total Tax Levy	% Change From <u>Prior Year</u>	Taxable Assessed Value or Units	Rates per \$1000 or per Unit	Tax Amount		
County Tax - 2014	1,022,579	5.0	79,600.00	13.406789	1,067.18		
Medicaid	600,078	-2.0	79,600.00	7.867488	626.25		
Town Tax - 2014	414,872	36.5	79,600.00	5.419489	431.39		
West Valley Fire TOTAL	167,093	0.0	79,600.00	2.094571	166.73		
If 65 or over, and this is your primary residence, you may be							
eligible for a Sr. Citizen exemption. You must apply by 3/1.							

Property description(s): 51 06 06

Front of the building. Please use front door.

PENALTY SCHEDULE	Penalty/Interest	Amount	Total Due
Due By: 01/31/2014	0.00	2,291.55	2,291.55
02/28/2014	22.92	2,291.55	2,314.47
03/31/2014	45.83	2,291.55	2,337.38

TOTAL TAXES DUE

\$2,291.55

Apply For Third Party Notification By: 11/30/2014

CHECK BOX [] AND RETURN ENTIRE BILL FOR RECEIPT

Bill No. 000673 2014 TOWN & COUNTY TAXES 042200 11.003-2-6.2 RECEIVER'S STUB Ashford Town of: Pay By: 01/31/2014 Bank Code 017 0.00 2.291.55 2,291.55 School: West Valley Central 02/28/2014 22.92 2,291.55 2,314.47 Property Address: 5466 Twichell Rd TOTAL TAXES DUE 03/31/2014 45.83 2,291.55 2,337.38 \$2,291.55

Jones David A Jones Peter J 5466 Twichell Rd West Valley, NY 14171



* For Fiscal Year 01/01/2014 to 12/31/2014

* Warrant Date 12/11/2013

Bill No. Sequence No.

000678 1281

Page No.

1281 1 of 1

MAKE CHECKS PAYABLE TO:

Patricia R Dashnaw, Tax Coll PO Box 306

West Valley, NY 14171

716-942-6016 ext 8

TO PAY IN PERSON

Ashford Community Center 9377 Route 240 West Valley Jan Tu/Th 8-5 W 5-7 Sat 9-11 Feb Tu 8-2 Th 12-5

Mar Tu 8-2 Th 12-5

Kahabka Robert N Jr Kahabka Kim M 11627 Bolton Rd Springville, NY 14141

SWIS S/B/L ADDRESS & LEGAL DESCRIPTION & CK DIGIT

042200 3.004-2-6.2

Address: 11627 Bolton Rd

Town of: Ashford

School: Griffith Institute

NYS Tax & Finance School District Code:

69,600

62.00

112,258

210 - 1 Family Res Roll Sect. 1

Parcel Acreage: 2.30 Account No. 0929

Account No. 0929 **Bank Code** 017

Estimated State Aid:

CNTY 19,991,024

TOWN 144,476

PROPERTY TAXPAYER'S BILL OF RIGHTS

The Total Assessed Value of this property is:

 $The \textbf{Uniform Percentage of Value} \ used to \ establish \ assessments \ in \ your \ municipality \ was:$

The assessor estimates the Full Market Value of this property as of July 1, 2012 was:

If you feel your assessment is too high, you have the right to seek a reduction in the future. For further information, please talk to your assessor or go to www.cattco.org/real_property. Please note that the period for filing complaints

on the above assessment has passed.

Town Clerk/Tax Collector Office has been moved to the

Front of the building. Please use front door.

Exemption	Value	Tax Purpose	Full Value Estimate	Exemption	Value	Tax Purpose	Full Value Estimate
Exchiption	v aruc	Tux Turpose	I dii value Estillate	Excliption	v aruc	Tax Turpose	Tull value Estillate

PROPERTY TAXES Taxing Purpose		Total Tax Levy	% Change From <u>Prior Year</u>	Taxable Assessed Value or Units	Rates per \$1000 or per Unit	Tax Amount	
County Tax - 2014		1,022,579	5.0	69,600.00	13.406789	933.11	
Medicaid		600,078	-2.0	69,600.00	7.867488	547.58	
Town Tax - 2014		414,872	36.5	69,600.00	5.419489	377.20	
West Valley Fire	TOTAL	167,093	0.0	69,600.00	2.094571	145.78	
If 65 or over, and this is your primary residence, you may be							
eligible for a Sr. Citizen exemption. You must apply by 3/1.							
For more information, call your assessor at 716/942-6016							

Property description(s): 41 06 06

renaity/interest	Amount	<u> 10tai Due</u>
0.00	2,003.67	2,003.67
20.04	2,003.67	2,023.71
40.07	2,003.67	2,043.74
	0.00 20.04	0.00 2,003.67 20.04 2,003.67

TOTAL TAXES DUE

\$2,003.67

Apply For Third Party Notification By: 11/30/2014

Taxes paid by _____CA CH

CHECK BOX [] AND RETURN ENTIRE BILL FOR RECEIPT

Bill No. 000678 2014 TOWN & COUNTY TAXES 042200 RECEIVER'S STUB 3.004-2-6.2 Ashford Town of: Pay By: 01/31/2014 Bank Code 017 0.00 2.003.67 2,003.67 School: Griffith Institute 02/28/2014 20.04 2,003.67 2,023.71 Property Address: 11627 Bolton Rd TOTAL TAXES DUE 03/31/2014 40.07 2,043.74 2.003.67 \$2,003.67

Kahabka Robert N Jr Kahabka Kim M 11627 Bolton Rd Springville, NY 14141



* For Fiscal Year 01/01/2014 to 12/31/2014

* Warrant Date 12/11/2013

Bill No. Sequence No.

000683

Page No. 1 of 1

1282

MAKE CHECKS PAYABLE TO:

Patricia R Dashnaw, Tax Coll PO Box 306

West Valley, NY 14171

716-942-6016 ext 8

TO PAY IN PERSON

Ashford Community Center 9377 Route 240 West Valley Jan Tu/Th 8-5 W 5-7 Sat 9-11

Feb Tu 8-2 Th 12-5 Mar Tu 8-2 Th 12-5

Kasper Stanley W 10438 Edies Rd Springville, NY 14141 SWIS S/B/L ADDRESS & LEGAL DESCRIPTION & CK DIGIT

10.004-1-45 042200 Address: 10438 Edies Rd

Town of: Ashford Griffith Institute School:

NYS Tax & Finance School District Code:

61,400

62.00

99.032

210 - 1 Family Res Roll Sect. 1 **Parcel Dimensions:** 216.00 X 272.00

Account No. 1103 **Bank Code** 017

Estimated State Aid:

CNTY 19,991,024

TOWN 144,476

PROPERTY TAXPAYER'S BILL OF RIGHTS

The Total Assessed Value of this property is:

The Uniform Percentage of Value used to establish assessments in your municipality was: The assessor estimates the Full Market Value of this property as of July 1, 2012 was:

If you feel your assessment is too high, you have the right to seek a reduction in the future. For further information, please talk to your assessor or go to www.cattco.org/real_property. Please note that the period for filing complaints

on the above assessment has passed.

Town Clerk/Tax Collector Office has been moved to the

Front of the building. Please use front door.

Value Tax Purpose Full Value Estimate Value Exemption Exemption Tax Purpose Full Value Estimate

PROPERTY TAXES <u>Taxing Purpose</u>	<u>Total Tax Levy</u>	% Change From <u>Prior Year</u>	Taxable Assessed Value or Units	Rates per \$1000 or per Unit	Tax Amount		
County Tax - 2014	1,022,579	5.0	61,400.00	13.406789	823.18		
Medicaid	600,078	-2.0	61,400.00	7.867488	483.06		
Town Tax - 2014	414,872	36.5	61,400.00	5.419489	332.76		
West Valley Fire TOTA	L 167,093	0.0	61,400.00	2.094571	128.61		
If 65 or over, and this is your primary residence, you may be							
eligible for a Sr. Citizen exemption. You must apply by 3/1.							
For more information, call your assessor at 716/942-6016							

Property description(s): 73 06 06

Due By: 01/31/2014 0.00 1,767.61	1,767.61
02/28/2014 17.68 1,767.61	1,785.29
03/31/2014 35.35 1,767.61	1,802.96

TOTAL TAXES DUE

\$1,767.61

Apply For Third Party Notification By: 11/30/2014

CHECK BOX [] AND RETURN ENTIRE BILL FOR RECEIPT

Bill No. 000683 2014 TOWN & COUNTY TAXES 042200 RECEIVER'S STUB 10.004-1-45 Ashford Town of: Pay By: 01/31/2014 Bank Code 017 0.00 1.767.61 1.767.61 School: Griffith Institute 02/28/2014 17.68 1,767.61 1,785.29 Property Address: 10438 Edies Rd TOTAL TAXES DUE 03/31/2014 1,767.61 1,802.96 35.35 \$1,767.61

Kasper Stanley W 10438 Edies Rd Springville, NY 14141



* For Fiscal Year 01/01/2014 to 12/31/2014

* Warrant Date 12/11/2013

Bill No. Sequence No.

000686

Page No.

1283 1 of 1

MAKE CHECKS PAYABLE TO:

Patricia R Dashnaw, Tax Coll PO Box 306

West Valley, NY 14171

716-942-6016 ext 8

TO PAY IN PERSON

Ashford Community Center 9377 Route 240 West Valley Jan Tu/Th 8-5 W 5-7 Sat 9-11 Feb Tu 8-2 Th 12-5

Mar Tu 8-2 Th 12-5

Kearney Donald P Domes Lori Anne E. 9535 Nys Rte 240 West Valley, NY 14171

SWIS S/B/L ADDRESS & LEGAL DESCRIPTION & CK DIGIT

29.001-1-9.2 042200 Address: 9535 Nys Rte 240

Town of: Ashford

School: West Valley Central

NYS Tax & Finance School District Code:

61.100

62.00

98.548

210 - 1 Family Res Roll Sect. 1

Parcel Acreage: 1.90 Account No. 1412 **Bank Code** 017

Estimated State Aid:

CNTY 19,991,024

TOWN 144,476

PROPERTY TAXPAYER'S BILL OF RIGHTS

The Total Assessed Value of this property is:

The Uniform Percentage of Value used to establish assessments in your municipality was: The assessor estimates the Full Market Value of this property as of July 1, 2012 was:

If you feel your assessment is too high, you have the right to seek a reduction in the future. For further information, please talk to your assessor or go to www.cattco.org/real_property. Please note that the period for filing complaints

on the above assessment has passed.

Value Tax Purpose Full Value Estimate Value Exemption Exemption Tax Purpose Full Value Estimate

PROPERTY TAXES <u>Taxing Purpose</u>		Total Tax Levy	% Change From <u>Prior Year</u>	Taxable Assessed Value or Units	Rates per \$1000 or per Unit	Tax Amount
County Tax - 2014		1,022,579	5.0	61,100.00	13.406789	819.15
Medicaid		600,078	-2.0	61,100.00	7.867488	480.70
Town Tax - 2014		414,872	36.5	61,100.00	5.419489	331.13
West Valley Fire	TOTAL	167,093	0.0	61,100.00	2.094571	127.98
Ashford Light	TOTAL	2,311	0.0	61,100.00	.560332	34.24
If 65 or over, and this is your primary residence, you may be						

eligible for a Sr. Citizen exemption. You must apply by 3/1. For more information, call your assessor at 716/942-6016 Town Clerk/Tax Collector Office has been moved to the Front of the building. Please use front door.

Property description(s): 22 05 06

PENALTY SCHEDULE	Penalty/Interest	Amount	Total Due	Т
Due By: 01/31/2014	0.00	1,793.20	1,793.20	T
02/28/2014	17.93	1,793.20	1,811.13	
03/31/2014	35.86	1,793.20	1,829.06	

TOTAL TAXES DUE

\$1,793.20

000686

\$1,793.20

Apply For Third Party Notification By: 11/30/2014

CHECK BOX [] AND RETURN ENTIRE BILL FOR RECEIPT

Bill No. 2014 TOWN & COUNTY TAXES 042200 29.001-1-9.2 RECEIVER'S STUB Ashford Town of: Pay By: 01/31/2014 Bank Code 017 0.00 1,793,20 1,793.20 School: West Valley Central 02/28/2014 17.93 1,793.20 1,811.13 Property Address: 9535 Nys Rte 240 TOTAL TAXES DUE 03/31/2014 35.86 1,793.20 1,829.06

Kearney Donald P Domes Lori Anne E. 9535 Nys Rte 240 West Valley, NY 14171



* For Fiscal Year 01/01/2014 to 12/31/2014

* Warrant Date 12/11/2013

Bill No. Sequence No.

000691

Page No. 1 of 1

1284

MAKE CHECKS PAYABLE TO:

Patricia R Dashnaw, Tax Coll

PO Box 306

West Valley, NY 14171

716-942-6016 ext 8

TO PAY IN PERSON

Ashford Community Center 9377 Route 240 West Valley Jan Tu/Th 8-5 W 5-7 Sat 9-11

Feb Tu 8-2 Th 12-5 Mar Tu 8-2 Th 12-5

Kent Ronald E Jr 6642 Cross Rd

Springville, NY 14141-9408

SWIS S/B/L ADDRESS & LEGAL DESCRIPTION & CK DIGIT

19.002-1-15.1 042200 Address: 6642 Cross Rd Town of: Ashford

Griffith Institute School:

NYS Tax & Finance School District Code:

110,200

62.00

177,742

210 - 1 Family Res Roll Sect. 1 Parcel Acreage: 7.08

Account No. 0719 **Bank Code** 017

Estimated State Aid:

CNTY 19,991,024

TOWN 144,476

PROPERTY TAXPAYER'S BILL OF RIGHTS

The Total Assessed Value of this property is:

The Uniform Percentage of Value used to establish assessments in your municipality was: The assessor estimates the Full Market Value of this property as of July 1, 2012 was:

If you feel your assessment is too high, you have the right to seek a reduction in the future. For further information, please talk to your assessor or go to www.cattco.org/real_property. Please note that the period for filing complaints

on the above assessment has passed.

Exemption	Value	Tax Purpose	Full Value Estimate	Exemption	Value	Tax Purpose	Full Value Estimate
Exchiption	v aruc	Tux Turpose	I dii value Estillate	Excliption	v aruc	Tax Turpose	Tull value Estillate

PROPERTY TAXES Taxing Purpose	Total Tax Levy	% Change From <u>Prior Year</u>	Taxable Assessed Value or Units	Rates per \$1000 or per Unit	Tax Amount
County Tax - 2014	1,022,579	5.0	110,200.00	13.406789	1,477.43
Medicaid	600,078	-2.0	110,200.00	7.867488	867.00
Town Tax - 2014	414,872	36.5	110,200.00	5.419489	597.23
West Valley Fire TOT	TAL 167,093	0.0	110,200.00	2.094571	230.82
If 65 or over, and this is you	r primary residence, you may be				
eligible for a Sr. Citizen exemption. You must apply by 3/1.					
For more information, call your assessor at 716/942-6016					
Town Clerk/Tax Collector C	Office has been moved to the				

Property description(s): 72 06 06

Front of the building. Please use front door.

PENALTY SCHEDULE	Penalty/Interest	<u>Amount</u>	<u> 1 otai Due</u>
Due By: 01/31/2014	0.00	3,172.48	3,172.48
02/28/2014	31.72	3,172.48	3,204.20
03/31/2014	63.45	3,172.48	3,235.93

TOTAL TAXES DUE

\$3,172.48

Apply For Third Party Notification By: 11/30/2014

CHECK BOX [] AND RETURN ENTIRE BILL FOR RECEIPT

Bill No. 000691 2014 TOWN & COUNTY TAXES 042200 19.002-1-15.1 RECEIVER'S STUB Ashford Town of: Pay By: 01/31/2014 Bank Code 017 0.00 3.172.48 3,172,48 School: Griffith Institute 02/28/2014 31.72 3,172.48 3,204.20 Property Address: 6642 Cross Rd TOTAL TAXES DUE 03/31/2014 3,235.93 63.45 3.172.48 \$3,172.48

Kent Ronald E Jr 6642 Cross Rd

Springville, NY 14141-9408



* For Fiscal Year 01/01/2014 to 12/31/2014

* Warrant Date 12/11/2013

Bill No. Sequence No.

000692

Page No.

1285 1 of 1

MAKE CHECKS PAYABLE TO:

Patricia R Dashnaw, Tax Coll

PO Box 306

West Valley, NY 14171

716-942-6016 ext 8

TO PAY IN PERSON

Ashford Community Center 9377 Route 240 West Valley Jan Tu/Th 8-5 W 5-7 Sat 9-11

Feb Tu 8-2 Th 12-5 Mar Tu 8-2 Th 12-5

Keppler Lawrence G 5470 Powers Rd Orchard Park, NY 14127

SWIS S/B/L ADDRESS & LEGAL DESCRIPTION & CK DIGIT

20.002-2-4.2 042200

Address: 5010 Gooseneck Rd

Town of: Ashford

West Valley Central School:

NYS Tax & Finance School District Code:

108,400

174.839

62.00

240 - Rural res Roll Sect. 1

Parcel Acreage: 10.00 1609

Account No. **Bank Code** 017

Estimated State Aid:

CNTY 19,991,024

TOWN 144,476

PROPERTY TAXPAYER'S BILL OF RIGHTS

The Total Assessed Value of this property is:

The Uniform Percentage of Value used to establish assessments in your municipality was: The assessor estimates the Full Market Value of this property as of July 1, 2012 was:

If you feel your assessment is too high, you have the right to seek a reduction in the future. For further information, please talk to your assessor or go to www.cattco.org/real_property. Please note that the period for filing complaints on the above assessment has passed.

Value Tax Purpose Full Value Estimate Value Exemption Exemption Tax Purpose Full Value Estimate Cvet C/t 12,400 COUNTY/TOWN 20,000

PROPERTY TAXES Taxing Purpose	Total Tax Levy	% Change From <u>Prior Year</u>	Taxable Assessed Value or Units	Rates per \$1000 or per Unit	Tax Amount
County Tax - 2014	1,022,579	5.0	96,000.00	13.406789	1,287.05
Medicaid	600,078	-2.0	96,000.00	7.867488	755.28
Town Tax - 2014	414,872	36.5	96,000.00	5.419489	520.27
West Valley Fire TOTAL	167,093	0.0	108,400.00	2.094571	227.05
If 65 or over, and this is your primar	ry residence, you may be				
aliaible for a Cr. Citizen examption	Von must small by 2/1				

eligible for a Sr. Citizen exemption. You must apply by 3/1. For more information, call your assessor at 716/942-6016 Town Clerk/Tax Collector Office has been moved to the Front of the building. Please use front door.

Property description(s): 36 06 06 BOA 1996

PENALTY SCH	IEDULE <u>P</u>	enalty/Interest	<u>Amount</u>	Total Due
Due By: 01/31/2	2014	0.00	2,789.65	2,789.65
02/28/2	2014	27.90	2,789.65	2,817.55
03/31/2	2014	55.79	2,789.65	2,845.44

TOTAL TAXES DUE

\$2,789.65

Apply For Third Party Notification By: 11/30/2014

5010 Gooseneck Rd

CHECK BOX [] AND RETURN ENTIRE BILL FOR RECEIPT

2014 TOWN & COUNTY TAXES RECEIVER'S STUB Ashford Town of: Pay By: 01/31/2014 0.00 2,789.65 School: West Valley Central

Bank Code 017 2,789.65 02/28/2014 27.90 2,789.65 2,817.55 TOTAL TAXES DUE 03/31/2014 55.79 2,789.65 2,845.44

\$2,789.65

042200 20.002-2-4.2

000692

Bill No.

Keppler Lawrence G 5470 Powers Rd Orchard Park, NY 14127

Property Address:



* For Fiscal Year 01/01/2014 to 12/31/2014

* Warrant Date 12/11/2013

Bill No. Sequence No.

Page No.

000697

1286 1 of 1

MAKE CHECKS PAYABLE TO:

Patricia R Dashnaw, Tax Coll PO Box 306

West Valley, NY 14171 716-942-6016 ext 8

TO PAY IN PERSON

Ashford Community Center 9377 Route 240 West Valley Jan Tu/Th 8-5 W 5-7 Sat 9-11

Feb Tu 8-2 Th 12-5 Mar Tu 8-2 Th 12-5

Kestner Rita K Kestner James D 11558 Bolton Rd Springville, NY 14141 SWIS S/B/L ADDRESS & LEGAL DESCRIPTION & CK DIGIT

3.004-2-6.5 042200 Address: Bolton Rd Town of: Ashford

Griffith Institute School:

NYS Tax & Finance School District Code: 314 - Rural vac<10 Roll Sect. 1

300

62.00

Parcel Dimensions: 160.00 X 50.00

Account No. 1007 **Bank Code** 017

Estimated State Aid:

CNTY 19,991,024

TOWN 144,476

PROPERTY TAXPAYER'S BILL OF RIGHTS

The Total Assessed Value of this property is:

The Uniform Percentage of Value used to establish assessments in your municipality was: The assessor estimates the Full Market Value of this property as of July 1, 2012 was:

If you feel your assessment is too high, you have the right to seek a reduction in the future. For further information, please talk to your assessor or go to www.cattco.org/real_property. Please note that the period for filing complaints

on the above assessment has passed.

Town Clerk/Tax Collector Office has been moved to the

Front of the building. Please use front door.

Value Tax Purpose Full Value Estimate Value Exemption Exemption Tax Purpose Full Value Estimate

PROPERTY TAXES Taxing Purpose	<u>S</u>	Total Tax Levy	% Change From <u>Prior Year</u>	Taxable Assessed Value or Units	Rates per \$1000 or per Unit	Tax Amount
County Tax - 2014		1,022,579	5.0	300.00	13.406789	4.02
Medicaid		600,078	-2.0	300.00	7.867488	2.36
Town Tax - 2014		414,872	36.5	300.00	5.419489	1.63
West Valley Fire	TOTAL	167,093	0.0	300.00	2.094571	0.63
If 65 or over, and this is your primary residence, you may be						
eligible for a Sr. Citizen exemption. You must apply by 3/1.						
For more information	call your asse	essor at 716/942-6016				

Property description(s): 41 06 06

PENALTY SCHEDULE	Penalty/Interest	<u>Amount</u>	Total Due
Due By: 01/31/2014	0.00	8.64	8.64
02/28/2014	0.09	8.64	8.73
03/31/2014	0.17	8.64	8.81

TOTAL TAXES DUE

\$8.64

Apply For Third Party Notification By: 11/30/2014

CHECK BOX [] AND RETURN ENTIRE BILL FOR RECEIPT

Bill No. 000697 2014 TOWN & COUNTY TAXES 042200 RECEIVER'S STUB 3.004-2-6.5 Ashford Town of: Pay By: 01/31/2014 Bank Code 017 0.00 8.64 8.64 School: Griffith Institute 02/28/2014 0.09 8.64 8.73 Bolton Rd Property Address: TOTAL TAXES DUE 0.17 03/31/2014 8.64 8.81 \$8.64

Kestner Rita K Kestner James D 11558 Bolton Rd Springville, NY 14141



* For Fiscal Year 01/01/2014 to 12/31/2014

* Warrant Date 12/11/2013

Bill No. Sequence No.

000700

Page No.

1287 1 of 1

MAKE CHECKS PAYABLE TO:

Patricia R Dashnaw, Tax Coll PO Box 306

West Valley, NY 14171

716-942-6016 ext 8

TO PAY IN PERSON

Ashford Community Center 9377 Route 240 West Valley Jan Tu/Th 8-5 W 5-7 Sat 9-11

Feb Tu 8-2 Th 12-5 Mar Tu 8-2 Th 12-5

King Alan P PO Box 313

Springville, NY 14141

SWIS S/B/L ADDRESS & LEGAL DESCRIPTION & CK DIGIT

19.001-2-21.2 042200

Address: 10210 N N Connoisarauley Rd N

Town of: Ashford

School: West Valley Central

NYS Tax & Finance School District Code:

61.600

62.00

99.355

210 - 1 Family Res Roll Sect. 1

Parcel Acreage: 4.80 Account No. 0927 **Bank Code** 017

Estimated State Aid:

CNTY 19,991,024

TOWN 144,476

PROPERTY TAXPAYER'S BILL OF RIGHTS

The Total Assessed Value of this property is:

The Uniform Percentage of Value used to establish assessments in your municipality was:

The assessor estimates the Full Market Value of this property as of July 1, 2012 was:

If you feel your assessment is too high, you have the right to seek a reduction in the future. For further information, please talk to your assessor or go to www.cattco.org/real_property. Please note that the period for filing complaints

on the above assessment has passed.

Value Tax Purpose Full Value Estimate Value Exemption Exemption Tax Purpose Full Value Estimate 7,440 COUNTY/TOWN Wvet C/t 12,000

PROPERTY TAXES Taxing Purpose	Total Tax Levy	% Change From <u>Prior Year</u>	Taxable Assessed Value or Units	Rates per \$1000 or per Unit	Tax Amount
County Tax - 2014	1,022,579	5.0	54,160.00	13.406789	726.11
Medicaid	600,078	-2.0	54,160.00	7.867488	426.10
Town Tax - 2014	414,872	36.5	54,160.00	5.419489	293.52
West Valley Fire TOTAL	167,093	0.0	61,600.00	2.094571	129.03
If 65 or over, and this is your prima	ary residence, you may be				
aliaible for a Cr. Citizan arametican	Vou must amply by 2/1				

eligible for a Sr. Citizen exemption. You must apply by 3/1. For more information, call your assessor at 716/942-6016 Town Clerk/Tax Collector Office has been moved to the Front of the building. Please use front door.

Property description(s): 10 06 07

Penaity/Interest	<u>Amount</u>	<u> 1 otai Due</u>	n
0.00	1,574.76	1,574.76	_
15.75	1,574.76	1,590.51	
31.50	1,574.76	1,606.26	
	0.00 15.75	0.00 1,574.76 15.75 1,574.76	0.00 1,574.76 1,574.76 15.75 1,574.76 1,590.51

TOTAL TAXES DUE

\$1,574.76

Apply For Third Party Notification By: 11/30/2014

10210 N N Connoisarauley Rd N

CHECK BOX [] AND RETURN ENTIRE BILL FOR RECEIPT

2014 TOWN & COUNTY TAXES

RECEIVER'S STUB

Pay By: 01/31/2014 0.00 1.574.76 02/28/2014 15.75 1,574.76 03/31/2014 31.50 1,574.76

1,574.76 1,590.51 1,606.26

Bill No. 000700 042200 19.001-2-21.2 Bank Code 017

TOTAL TAXES DUE \$1,574.76

King Alan P PO Box 313

Property Address:

Town of:

School:

Springville, NY 14141

Ashford

West Valley Central



* For Fiscal Year 01/01/2014 to 12/31/2014

* Warrant Date 12/11/2013

Bill No. Sequence No.

000711

Page No.

1288 1 of 1

MAKE CHECKS PAYABLE TO:

Patricia R Dashnaw, Tax Coll PO Box 306

West Valley, NY 14171

716-942-6016 ext 8

TO PAY IN PERSON

Ashford Community Center 9377 Route 240 West Valley Jan Tu/Th 8-5 W 5-7 Sat 9-11

Feb Tu 8-2 Th 12-5 Mar Tu 8-2 Th 12-5

Klein Elizabeth C 9360 Nys Rte 240 West Valley, NY 14171

SWIS S/B/L ADDRESS & LEGAL DESCRIPTION & CK DIGIT

29.011-2-50 042200

Address: 9360 Nys Rte 240

Town of: Ashford

School: West Valley Central

NYS Tax & Finance School District Code:

50,000

62.00

80.645

220 - 2 Family Res Roll Sect. 1 40.00 X 230.00

Parcel Dimensions: Account No. 0473

Bank Code 017

CNTY 19,991,024 **Estimated State Aid:**

TOWN 144,476

PROPERTY TAXPAYER'S BILL OF RIGHTS

The Total Assessed Value of this property is:

The Uniform Percentage of Value used to establish assessments in your municipality was: The assessor estimates the Full Market Value of this property as of July 1, 2012 was:

If you feel your assessment is too high, you have the right to seek a reduction in the future. For further information, please talk to your assessor or go to www.cattco.org/real_property. Please note that the period for filing complaints

on the above assessment has passed.

Value Tax Purpose Full Value Estimate Value Exemption Exemption Tax Purpose Full Value Estimate

PROPERTY TAXES Taxing Purpose	Total Tax Levy	% Change From <u>Prior Year</u>	Taxable Assessed Value or Units	Rates per \$1000 or per Unit	Tax Amount
County Tax - 2014	1,022,579	5.0	50,000.00	13.406789	670.34
Medicaid	600,078	-2.0	50,000.00	7.867488	393.37
Town Tax - 2014	414,872	36.5	50,000.00	5.419489	270.97
West Valley Fire TOTAL	167,093	0.0	50,000.00	2.094571	104.73
West Valley Light TOTAL	9,239	0.0	50,000.00	.743235	37.16
If 65 or over, and this is your prim	nary residence, you may be				
-1: -: 1-1 - f C - C: t:	V1 1 2/1				

eligible for a Sr. Citizen exemption. You must apply by 3/1. For more information, call your assessor at 716/942-6016 Town Clerk/Tax Collector Office has been moved to the Front of the building. Please use front door.

Property description(s): 14 05 06

PENALTY SCHEDULE	Penalty/Interest	Amount	Total Due	TOTAL TAVECDUE
Due By: 01/31/2014	0.00	1,476.57	1,476.57	TOTAL TAXES DUE
02/28/2014	14.77	1,476.57	1,491.34	
03/31/2014	29.53	1,476.57	1,506.10	

\$1,476.57

Apply For Third Party Notification By: 11/30/2014

CHECK BOX [] AND RETURN ENTIRE BILL FOR RECEIPT

Bill No. 000711 2014 TOWN & COUNTY TAXES 042200 29.011-2-50 RECEIVER'S STUB Ashford Town of: Pay By: 01/31/2014 Bank Code 017 0.00 1,476.57 1,476.57 School: West Valley Central 02/28/2014 14.77 1,476.57 1,491.34 Property Address: 9360 Nys Rte 240 TOTAL TAXES DUE 03/31/2014 29.53 1,476.57 1,506.10 \$1,476.57

Klein Elizabeth C 9360 Nys Rte 240 West Valley, NY 14171



* For Fiscal Year 01/01/2014 to 12/31/2014

* Warrant Date 12/11/2013

Bill No. Sequence No.

000712

Page No.

1289 1 of 1

MAKE CHECKS PAYABLE TO:

Patricia R Dashnaw, Tax Coll PO Box 306

West Valley, NY 14171

716-942-6016 ext 8

TO PAY IN PERSON

Ashford Community Center 9377 Route 240 West Valley Jan Tu/Th 8-5 W 5-7 Sat 9-11 Feb Tu 8-2 Th 12-5

Mar Tu 8-2 Th 12-5

Knavel Donald F Knavel Denise T 10023 Dutch Hill Rd West Valley, NY 14171

SWIS S/B/L ADDRESS & LEGAL DESCRIPTION & CK DIGIT

19.002-1-26.9 042200

Address: 10023 Dutch Hill Rd

Town of: Ashford

School: West Valley Central

NYS Tax & Finance School District Code:

74,100

62.00

119,516

240 - Rural res Roll Sect. 1

Parcel Acreage: 12.90 Account No. 1498 **Bank Code** 017

Estimated State Aid:

CNTY 19,991,024

TOWN 144,476

PROPERTY TAXPAYER'S BILL OF RIGHTS

The Total Assessed Value of this property is:

Town Clerk/Tax Collector Office has been moved to the

Front of the building. Please use front door.

The Uniform Percentage of Value used to establish assessments in your municipality was:

The assessor estimates the Full Market Value of this property as of July 1, 2012 was:

If you feel your assessment is too high, you have the right to seek a reduction in the future. For further information, please talk to your assessor or go to www.cattco.org/real_property. Please note that the period for filing complaints on the above assessment has passed.

Value Tax Purpose Full Value Estimate Value Exemption Exemption Tax Purpose Full Value Estimate

PROPERTY TAXES Taxing Purpose	<u>Total Tax Levy</u>	% Change From <u>Prior Year</u>	Taxable Assessed Value or Units	Rates per \$1000 or per Unit	Tax Amount			
County Tax - 2014	1,022,579	5.0	74,100.00	13.406789	993.44			
Medicaid	600,078	-2.0	74,100.00	7.867488	582.98			
Town Tax - 2014	414,872	36.5	74,100.00	5.419489	401.58			
West Valley Fire TO	OTAL 167,093	0.0	74,100.00	2.094571	155.21			
If 65 or over, and this is your primary residence, you may be								
eligible for a Sr. Citizen exemption. You must apply by 3/1.								
For more information, call	For more information, call your assessor at 716/942-6016							

PENALTY SCHEDULE	Penalty/Interest	Amount	Total Due	TOTAL TAXES DUE	\$2,133.21
Due By: 01/31/2014	0.00	2,133.21	2,133.21	IOIAL IAXES DUE	\$2,133.21
02/28/2014	21.33	2,133.21	2,154.54		
03/31/2014	12.66	2 133 21	2 175 87		

Apply For Third Party Notification By: 11/30/2014

CHECK BOX [] AND RETURN ENTIRE BILL FOR RECEIPT

Bill No. 000712 2014 TOWN & COUNTY TAXES 042200 19.002-1-26.9 RECEIVER'S STUB Town of: Ashford Pay By: 01/31/2014 Bank Code 017 0.00 2.133.21 2.133.21 School: West Valley Central 02/28/2014 21.33 2,133.21 2,154.54 Property Address: 10023 Dutch Hill Rd TOTAL TAXES DUE 03/31/2014 2,133.21 2,175.87 42.66 \$2,133.21

Knavel Donald F Knavel Denise T 10023 Dutch Hill Rd West Valley, NY 14171



* For Fiscal Year 01/01/2014 to 12/31/2014

* Warrant Date 12/11/2013

Bill No. Sequence No.

000716

Page No.

1290 1 of 1

MAKE CHECKS PAYABLE TO: TO PAY IN PERSON

Patricia R Dashnaw, Tax Coll PO Box 306

West Valley, NY 14171

716-942-6016 ext 8

Ashford Community Center 9377 Route 240 West Valley Jan Tu/Th 8-5 W 5-7 Sat 9-11 Feb Tu 8-2 Th 12-5

Mar Tu 8-2 Th 12-5

Kohler William W 9 Oakwood Drive N Dr Engelwood, FL 34223-2007

SWIS S/B/L ADDRESS & LEGAL DESCRIPTION & CK DIGIT

10.004-1-4.4 042200 Address: 10916 Edies Rd

Town of: Ashford

Griffith Institute School:

NYS Tax & Finance School District Code:

98,700

62.00

240 - Rural res Roll Sect. 1

Parcel Acreage: 31.50 1343

Account No. **Bank Code** 017

Estimated State Aid:

CNTY 19,991,024

TOWN 144,476

PROPERTY TAXPAYER'S BILL OF RIGHTS

The Total Assessed Value of this property is:

The Uniform Percentage of Value used to establish assessments in your municipality was: The assessor estimates the Full Market Value of this property as of July 1, 2012 was:

159,194 If you feel your assessment is too high, you have the right to seek a reduction in the future. For further information, please talk to your assessor or go to www.cattco.org/real_property. Please note that the period for filing complaints

on the above assessment has passed.

Town Clerk/Tax Collector Office has been moved to the

Front of the building. Please use front door.

Value Tax Purpose Full Value Estimate Value Exemption Exemption Tax Purpose Full Value Estimate

PROPERTY TAXE	<u>S</u>		% Change From	Taxable Assessed Value or Units	Rates per \$1000		
Taxing Purpose		Total Tax Levy	Prior Year		<u>or per Unit</u>	Tax Amount	
County Tax - 2014		1,022,579	5.0	98,700.00	13.406789	1,323.25	
Medicaid		600,078	-2.0	98,700.00	7.867488	776.52	
Town Tax - 2014		414,872	36.5	98,700.00	5.419489	534.90	
West Valley Fire	TOTAL	167,093	0.0	98,700.00	2.094571	206.73	
If 65 or over, and this is your primary residence, you may be							
eligible for a Sr. Citizen exemption. You must apply by 3/1.							
For more information, call your assessor at 716/942-6016							

Property description(s): 74 06 06

PENALTY SCHEDULE	renaity/interest	Amount	Total Due
Due By: 01/31/2014	0.00	2,841.40	2,841.40
02/28/2014	28.41	2,841.40	2,869.81
03/31/2014	56.83	2,841.40	2,898.23

TOTAL TAXES DUE

56.83

\$2,841.40

000716

\$2,841.40

Apply For Third Party Notification By: 11/30/2014

2,898.23

CHECK BOX [] AND RETURN ENTIRE BILL FOR RECEIPT

Bill No. 2014 TOWN & COUNTY TAXES 042200 10.004-1-4.4 RECEIVER'S STUB Ashford Town of: Pay By: 01/31/2014 Bank Code 017 0.00 2.841.40 2.841.40 School: Griffith Institute 02/28/2014 28.41 2,841.40 2,869.81 Property Address: TOTAL TAXES DUE 10916 Edies Rd

03/31/2014

Kohler William W 9 Oakwood Drive N Dr Engelwood, FL 34223-2007



2,841.40

* For Fiscal Year 01/01/2014 to 12/31/2014

* Warrant Date 12/11/2013

Bill No. Sequence No.

000720 1291

Page No. 1 of 1

MAKE CHECKS PAYABLE TO:

Patricia R Dashnaw, Tax Coll

West Valley, NY 14171

716-942-6016 ext 8

PO Box 306

TO PAY IN PERSON

Ashford Community Center 9377 Route 240 West Valley Jan Tu/Th 8-5 W 5-7 Sat 9-11

Feb Tu 8-2 Th 12-5

Mar Tu 8-2 Th 12-5

Kostelny James R Kostelny Lisa A 6169 Emerson Rd West Valley, NY 14171 SWIS S/B/L ADDRESS & LEGAL DESCRIPTION & CK DIGIT

11.003-1-28.2 042200

Address: 6169 Emerson Rd

Town of: Ashford

Griffith Institute School:

NYS Tax & Finance School District Code:

41,700

62.00

67.258

210 - 1 Family Res Roll Sect. 1

Parcel Acreage: 1.00 Account No. 1167 **Bank Code** 017

Estimated State Aid:

CNTY 19,991,024

TOWN 144,476

PROPERTY TAXPAYER'S BILL OF RIGHTS

The Total Assessed Value of this property is:

The Uniform Percentage of Value used to establish assessments in your municipality was:

The assessor estimates the Full Market Value of this property as of July 1, 2012 was:

If you feel your assessment is too high, you have the right to seek a reduction in the future. For further information, please talk to your assessor or go to www.cattco.org/real_property. Please note that the period for filing complaints on the above assessment has passed.

Value Tax Purpose Full Value Estimate Value Exemption Exemption Tax Purpose Full Value Estimate

PROPERTY TAXES		% Change From	Taxable Assessed Value or Units	Rates per \$1000	
Taxing Purpose	Total Tax Levy	Prior Year		or per Unit	Tax Amount
County Tax - 2014	1,022,579	5.0	41,700.00	13.406789	559.06
Medicaid	600,078	-2.0	41,700.00	7.867488	328.07
Town Tax - 2014	414,872	36.5	41,700.00	5.419489	225.99
West Valley Fire TOTAL	167,093	0.0	41,700.00	2.094571	87.34
If 65 or over, and this is your primar	y residence, you may be				
11 11 1 0 0 01 1	** 1 1 2/1				

eligible for a Sr. Citizen exemption. You must apply by 3/1. For more information, call your assessor at 716/942-6016 Town Clerk/Tax Collector Office has been moved to the Front of the building. Please use front door.

Property description(s): 64 06 06

Penaity/Interest	Amount	<u> 1 otal Due</u>
0.00	1,200.46	1,200.46
12.00	1,200.46	1,212.46
24.01	1,200.46	1,224.47
	0.00 12.00	12.00 1,200.46

TOTAL TAXES DUE

\$1,200.46

000720

Apply For Third Party Notification By: 11/30/2014

CHECK BOX [] AND RETURN ENTIRE BILL FOR RECEIPT

2014 TOWN & COUNTY TAXES RECEIVER'S STUB

Pay By: 01/31/2014 0.00 1.200.46 1,200,46 02/28/2014 12.00 1,200.46 1,212.46 03/31/2014 24.01 1,200.46 1,224.47

Bank Code 017 TOTAL TAXES DUE \$1,200.46

042200 11.003-1-28.2

Bill No.

Kostelny James R Kostelny Lisa A 6169 Emerson Rd West Valley, NY 14171

Town of:

School:

Property Address:

Ashford

Griffith Institute

6169 Emerson Rd



* For Fiscal Year 01/01/2014 to 12/31/2014

Bill No. Sequence No.

2.74

000729 1292

Page No. 1 of 1

MAKE CHECKS PAYABLE TO:

* Warrant Date 12/11/2013

Patricia R Dashnaw, Tax Coll PO Box 306

West Valley, NY 14171

716-942-6016 ext 8

TO PAY IN PERSON

Ashford Community Center 9377 Route 240 West Valley Jan Tu/Th 8-5 W 5-7 Sat 9-11 Feb Tu 8-2 Th 12-5

Mar Tu 8-2 Th 12-5

Krause Jeremy C 10623 Rock Springs Rd West Valley, NY 14171

SWIS S/B/L ADDRESS & LEGAL DESCRIPTION & CK DIGIT

10.004-1-66 042200

Address: Rock Springs Rd

Town of: Ashford

Griffith Institute School:

NYS Tax & Finance School District Code:

314 - Rural vac<10 Roll Sect. 1

6,900

62.00

11.129

Parcel Acreage: Account No. 0950 **Bank Code** 017

Estimated State Aid:

CNTY 19,991,024

TOWN 144,476

PROPERTY TAXPAYER'S BILL OF RIGHTS

The Total Assessed Value of this property is:

The Uniform Percentage of Value used to establish assessments in your municipality was: The assessor estimates the Full Market Value of this property as of July 1, 2012 was:

If you feel your assessment is too high, you have the right to seek a reduction in the future. For further information, please talk to your assessor or go to www.cattco.org/real_property. Please note that the period for filing complaints

on the above assessment has passed.

Front of the building. Please use front door.

Exemption	Value	Tax Purpose	Full Value Estimate	Exemption	Value	Tax Purpose	Full Value Estimate
Exchiption	v aruc	Tux Turpose	I dii value Estillate	Excliption	v aruc	Tax Turpose	Tull value Estillate

PROPERTY TAXES Taxing Purpose	Total Tax Levy	% Change From <u>Prior Year</u>	Taxable Assessed Value or Units	Rates per \$1000 or per Unit	Tax Amount	
County Tax - 2014	1,022,579	5.0	6,900.00	13.406789	92.51	
Medicaid	600,078	-2.0	6,900.00	7.867488	54.29	
Town Tax - 2014	414,872	36.5	6,900.00	5.419489	37.39	
West Valley Fire TOTAL	167,093	0.0	6,900.00	2.094571	14.45	
If 65 or over, and this is your pri	imary residence, you may be					
eligible for a Sr. Citizen exemption. You must apply by 3/1.						
For more information, call your assessor at 716/942-6016						
Town Clerk/Tax Collector Offic	e has been moved to the					

Property description(s): 69 06 06 AUTUMN VIEW SUB LOT 2

Penalty/Interest	Amount	<u> 1 otal Due</u>
0.00	198.64	198.64
1.99	198.64	200.63
3.97	198.64	202.61
	0.00 1.99	1.99 198.64

TOTAL TAXES DUE

\$198.64

Apply For Third Party Notification By: 11/30/2014

CHECK BOX [] AND RETURN ENTIRE BILL FOR RECEIPT

Bill No. 000729 2014 TOWN & COUNTY TAXES 042200 10.004-1-66 RECEIVER'S STUB Ashford Town of: 198.64 Bank Code 017 Pay By: 01/31/2014 0.00 198.64 School: Griffith Institute 02/28/2014 1.99 198.64 200.63 Property Address: TOTAL TAXES DUE Rock Springs Rd 03/31/2014 3.97 198.64 202.61 \$198.64

Krause Jeremy C 10623 Rock Springs Rd West Valley, NY 14171



* For Fiscal Year 01/01/2014 to 12/31/2014

* Warrant Date 12/11/2013

Bill No. Sequence No.

000730

Page No.

1293 1 of 1

MAKE CHECKS PAYABLE TO:

Patricia R Dashnaw, Tax Coll PO Box 306

West Valley, NY 14171

716-942-6016 ext 8

TO PAY IN PERSON

Ashford Community Center 9377 Route 240 West Valley Jan Tu/Th 8-5 W 5-7 Sat 9-11

Feb Tu 8-2 Th 12-5 Mar Tu 8-2 Th 12-5

Krause Jeremy C 10623 Rock Springs Rd West Valley, NY 14171

SWIS S/B/L ADDRESS & LEGAL DESCRIPTION & CK DIGIT

10.004-1-67 042200

Address: 10623 Rock Springs Rd

Town of: Ashford

Griffith Institute School:

NYS Tax & Finance School District Code:

99,400

62.00

160.323

210 - 1 Family Res Roll Sect. 1

Parcel Acreage: 2.80 Account No. 0951 **Bank Code** 017

Estimated State Aid:

CNTY 19,991,024

TOWN 144,476

PROPERTY TAXPAYER'S BILL OF RIGHTS

The Total Assessed Value of this property is:

The Uniform Percentage of Value used to establish assessments in your municipality was: The assessor estimates the Full Market Value of this property as of July 1, 2012 was:

If you feel your assessment is too high, you have the right to seek a reduction in the future. For further information, please talk to your assessor or go to www.cattco.org/real_property. Please note that the period for filing complaints on the above assessment has passed.

Exemption	<u>Value</u>	Tax Purpose	Full Value Estimate	Exemption	Value	Tax Purpose	Full Value Estimate
------------------	--------------	-------------	---------------------	------------------	-------	-------------	---------------------

PROPERTY TAXES		% Change From	Taxable Assessed Value or Units	Rates per \$1000			
Taxing Purpose	Total Tax Levy	Prior Year	Tunus Tassessed Value of Chais	or per Unit	Tax Amount		
County Tax - 2014	1,022,579	5.0	99,400.00	13.406789	1,332.63		
Medicaid	600,078	-2.0	99,400.00	7.867488	782.03		
Town Tax - 2014	414,872	36.5	99,400.00	5.419489	538.70		
West Valley Fire T	TOTAL 167,093	0.0	99,400.00	2.094571	208.20		
If 65 or over, and this is	your primary residence, you may be						
eligible for a Sr. Citizen	exemption. You must apply by 3/1.						
For more information, call your assessor at 716/942-6016							
Town Clerk/Tax Collector Office has been moved to the							
Front of the building. Ple	ease use front door.						

Property description(s): 69 06 06 AUTUMN VIEW SUB LOT 3

EDULE <u>renany/in</u>	terest Amount	<u> 10tai Due</u>
014 0.	00 2,861.5	2,861.56
014 28.	62 2,861.5	56 2,890.18
014 57.	23 2,861.5	56 2,918.79
	014 0. 014 28.	0.00 2,861. 0.014 28.62 2,861.

TOTAL TAXES DUE

\$2,861.56

\$2,861.56

Apply For Third Party Notification By: 11/30/2014

CHECK BOX [] AND RETURN ENTIRE BILL FOR RECEIPT

Bill No. 000730 2014 TOWN & COUNTY TAXES 042200 10.004-1-67 RECEIVER'S STUB Ashford Town of: Pay By: 01/31/2014 Bank Code 017 0.00 2.861.56 2.861.56 School: Griffith Institute 02/28/2014 28.62 2,861.56 2,890.18 Property Address: TOTAL TAXES DUE 10623 Rock Springs Rd 03/31/2014 57.23 2,861.56 2,918.79

Krause Jeremy C 10623 Rock Springs Rd West Valley, NY 14171



* For Fiscal Year 01/01/2014 to 12/31/2014

* Warrant Date 12/11/2013

Bill No. Sequence No.

000736

Page No.

1294 1 of 1

MAKE CHECKS PAYABLE TO:

Patricia R Dashnaw, Tax Coll PO Box 306

West Valley, NY 14171

716-942-6016 ext 8

TO PAY IN PERSON

Ashford Community Center 9377 Route 240 West Valley Jan Tu/Th 8-5 W 5-7 Sat 9-11 Feb Tu 8-2 Th 12-5

Mar Tu 8-2 Th 12-5

Krotie Tamera K 10329 Nys Rte 240

West Valley, NY 14171-9714

SWIS S/B/L ADDRESS & LEGAL DESCRIPTION & CK DIGIT

20.001-1-3.7 042200

Address: 10329 Nys Rte 240

Town of: Ashford

School: West Valley Central

NYS Tax & Finance School District Code:

88,400

62.00

142.581

210 - 1 Family Res Roll Sect. 1

Parcel Acreage: 4.50 Account No. 1476 **Bank Code** 017

Estimated State Aid:

CNTY 19,991,024

TOWN 144,476

PROPERTY TAXPAYER'S BILL OF RIGHTS

The Total Assessed Value of this property is:

The Uniform Percentage of Value used to establish assessments in your municipality was: The assessor estimates the Full Market Value of this property as of July 1, 2012 was:

If you feel your assessment is too high, you have the right to seek a reduction in the future. For further information, please talk to your assessor or go to www.cattco.org/real_property. Please note that the period for filing complaints

on the above assessment has passed.

For more information, call your assessor at 716/942-6016 Town Clerk/Tax Collector Office has been moved to the

Front of the building. Please use front door.

Value Tax Purpose Full Value Estimate Value Exemption Exemption Tax Purpose Full Value Estimate

PROPERTY TAXES	<u>S</u>	m . 1m . r	% Change From	Taxable Assessed Value or Units	Rates per \$1000		
Taxing Purpose		Total Tax Levy	Prior Year		<u>or per Unit</u>	Tax Amount	
County Tax - 2014		1,022,579	5.0	88,400.00	13.406789	1,185.16	
Medicaid		600,078	-2.0	88,400.00	7.867488	695.49	
Town Tax - 2014		414,872	36.5	88,400.00	5.419489	479.08	
West Valley Fire	TOTAL	167,093	0.0	88,400.00	2.094571	185.16	
If 65 or over, and this is your primary residence, you may be							
eligible for a Sr. Citiz	en exemption.	You must apply by 3/1.					

Property description(s): 50-06-06

PENALTY SCHEDULE	Penalty/Interest	Amount	Total Due	TOTAL
Due By: 01/31/2014	0.00	2,544.89	2,544.89	TOTAL T
02/28/2014	25.45	2,544.89	2,570.34	
03/31/2014	50.90	2,544.89	2,595.79	

TAXES DUE

\$2,544.89

Apply For Third Party Notification By: 11/30/2014

CHECK BOX [] AND RETURN ENTIRE BILL FOR RECEIPT

Bill No. 000736 2014 TOWN & COUNTY TAXES 042200 20.001-1-3.7 RECEIVER'S STUB Ashford Town of: Pay By: 01/31/2014 Bank Code 017 0.00 2,544.89 2,544.89 School: West Valley Central 02/28/2014 25.45 2,544.89 2,570.34 Property Address: 10329 Nys Rte 240 TOTAL TAXES DUE 03/31/2014 50.90 2,544.89 2,595.79 \$2,544.89

Krotje Tamera K 10329 Nys Rte 240 West Valley, NY 14171-9714



* For Fiscal Year 01/01/2014 to 12/31/2014

* Warrant Date 12/11/2013

Bill No. Sequence No.

000746

Page No.

1295 1 of 1

MAKE CHECKS PAYABLE TO:

Patricia R Dashnaw, Tax Coll PO Box 306

West Valley, NY 14171

716-942-6016 ext 8

TO PAY IN PERSON

Ashford Community Center 9377 Route 240 West Valley Jan Tu/Th 8-5 W 5-7 Sat 9-11 Feb Tu 8-2 Th 12-5

Mar Tu 8-2 Th 12-5

Lafferty Shawn M Lafferty Heather A 5393 Ashford Hollow Rd West Valley, NY 14171

SWIS S/B/L ADDRESS & LEGAL DESCRIPTION & CK DIGIT

29.001-2-9.2 042200

Address: 5393 Ashford Hollow Rd

Town of: Ashford

West Valley Central School:

NYS Tax & Finance School District Code:

48,200

62.00

77,742

210 - 1 Family Res Roll Sect. 1

Parcel Acreage: 1.40 Account No. 1506 **Bank Code** 017

Estimated State Aid:

CNTY 19,991,024

TOWN 144,476

PROPERTY TAXPAYER'S BILL OF RIGHTS

The Total Assessed Value of this property is:

The Uniform Percentage of Value used to establish assessments in your municipality was: The assessor estimates the Full Market Value of this property as of July 1, 2012 was:

If you feel your assessment is too high, you have the right to seek a reduction in the future. For further information, please talk to your assessor or go to www.cattco.org/real_property. Please note that the period for filing complaints on the above assessment has passed.

Value Tax Purpose Full Value Estimate Value Exemption Exemption Tax Purpose Full Value Estimate

PROPERTY TAXES Taxing Purpose	<u>Total Tax Levy</u>	% Change From <u>Prior Year</u>	Taxable Assessed Value or Units	Rates per \$1000 or per Unit	Tax Amount
County Tax - 2014	1,022,579	5.0	48,200.00	13.406789	646.21
Medicaid	600,078	-2.0	48,200.00	7.867488	379.21
Town Tax - 2014	414,872	36.5	48,200.00	5.419489	261.22
West Valley Fire TO	TAL 167,093	0.0	48,200.00	2.094571	100.96
West Valley Light TO	TAL 9,239	0.0	48,200.00	.743235	35.82
If 65 or over, and this is yo	our primary residence, you may	be			

eligible for a Sr. Citizen exemption. You must apply by 3/1. For more information, call your assessor at 716/942-6016 Town Clerk/Tax Collector Office has been moved to the Front of the building. Please use front door.

Property description(s): 13/21 05 06

PENALTY SCHEDULE	Penalty/Interest	Amount	Total Due	TOTAL TAVECDIE	ø1 432 43
Due By: 01/31/2014	0.00	1,423.42	1,423.42	TOTAL TAXES DUE	\$1,423.42
02/28/2014	14.23	1,423.42	1,437.65		
03/31/2014	28.47	1,423.42	1,451.89		

Apply For Third Party Notification By: 11/30/2014

CHECK BOX [] AND RETURN ENTIRE BILL FOR RECEIPT

		2014 TOWN &	COUNTY TA	AXES		Bill No.	000746
Town of:	Ashford	RECEIVER'	S STUB			042200	29.001-2-9.2
School:	West Valley Central	Pay By: 01/31/2014	0.00	1,423.42	1,423.42	Bank Code	017
Property Address:	5393 Ashford Hollow Rd	02/28/2014	14.23	1,423.42	1,437.65	TOTAL T	TAXES DUE
		03/31/2014	28.47	1,423.42	1,451.89		\$1,423.42

Lafferty Shawn M Lafferty Heather A 5393 Ashford Hollow Rd West Valley, NY 14171



* For Fiscal Year 01/01/2014 to 12/31/2014

* Warrant Date 12/11/2013

Bill No. Sequence No.

000747 1296

Page No.

1296 1 of 1

MAKE CHECKS PAYABLE TO:

Patricia R Dashnaw, Tax Coll PO Box 306

716-942-6016 ext 8

West Valley, NY 14171

TO PAY IN PERSON

Ashford Community Center 9377 Route 240 West Valley Jan Tu/Th 8-5 W 5-7 Sat 9-11

Feb Tu 8-2 Th 12-5 Mar Tu 8-2 Th 12-5

Lahr Patrick F Taylor-Lahr Nicole M 9680 Rocky Point Dr Clarence, NY 14031 SWIS S/B/L ADDRESS & LEGAL DESCRIPTION & CK DIGIT

042200 29.004-1-10.1

Address: 5033 Roszyk Hill Rd

Town of: Ashford

School: West Valley Central

NYS Tax & Finance School District Code:

130,000

209,677

62.00

240 - Rural res Roll Sect. 1

Parcel Acreage: 69.85

Account No. 0464 Bank Code 017

Estimated State Aid:

CNTY 19,991,024

TOWN 144,476

PROPERTY TAXPAYER'S BILL OF RIGHTS

The Total Assessed Value of this property is:

For more information, call your assessor at 716/942-6016 Town Clerk/Tax Collector Office has been moved to the

Front of the building. Please use front door.

The **Uniform Percentage of Value** used to establish assessments in your municipality was:

The assessor estimates the **Full Market Value** of this property **as of July 1, 2012 was:**

If you feel your assessment is too high, you have the right to seek a reduction in the future. For further information, please talk to your assessor or go to www.cattco.org/real_property. Please note that the period for filing complaints on the above assessment has passed.

Exemption Value Tax Purpose Full Value Estimate **Exemption** Value Tax Purpose Full Value Estimate

PROPERTY TAXES Taxing Purpose	Total Tax Levy	% Change From <u>Prior Year</u>	Taxable Assessed Value or Units	Rates per \$1000 or per Unit	Tax Amount
County Tax - 2014	1,022,579	5.0	130,000.00	13.406789	1,742.88
Medicaid	600,078	-2.0	130,000.00	7.867488	1,022.77
Town Tax - 2014	414,872	36.5	130,000.00	5.419489	704.53
West Valley Fire TOTAL	167,093	0.0	130,000.00	2.094571	272.29
If 65 or over, and this is your primary	y residence, you may be				
eligible for a Sr. Citizen exemption.	You must apply by 3/1.				

Property of	description(s): 04/0	5 05 06	BOR 1996 97	SCAR 1996
PENALT	Y SCHEDULE	Penalty/Intere	st Amount	Total Due
Due By:	01/31/2014	0.00	3,742.47	3,742.47
	02/28/2014	37.42	3,742.47	3,779.89
	03/31/2014	74.85	3,742.47	3,817.32

TOTAL TAXES DUE

\$3,742.47

000747

Apply For Third Party Notification By: 11/30/2014

West Valley Central

5033 Roszyk Hill Rd

Taxes paid by _____CA CH

CHECK BOX [] AND RETURN ENTIRE BILL FOR RECEIPT

Town of: Ashford 2014 TOWN & COUNTY TAXES RECEIVER'S STUB

Pay By: 01/31/2014 0.00 3,742.47 3,742.47 02/28/2014 37.42 3,742.47 3,779.89 03/31/2014 74.85 3.742.47 3.817.32

Bank Code 017
TOTAL TAXES DUE \$3,742.47

042200 29.004-1-10.1

Bill No.

Lahr Patrick F Taylor-Lahr Nicole M 9680 Rocky Point Dr Clarence, NY 14031

School:

Property Address:



* For Fiscal Year 01/01/2014 to 12/31/2014

* Warrant Date 12/11/2013

Bill No. Sequence No.

000749 1297

Page No. 1 of 1

MAKE CHECKS PAYABLE TO:

Patricia R Dashnaw, Tax Coll PO Box 306

West Valley, NY 14171

716-942-6016 ext 8

TO PAY IN PERSON

Ashford Community Center 9377 Route 240 West Valley Jan Tu/Th 8-5 W 5-7 Sat 9-11 Feb Tu 8-2 Th 12-5

Mar Tu 8-2 Th 12-5

Lancaster Beth I 1432 Bayview Dr Alden, NY 14004

SWIS S/B/L ADDRESS & LEGAL DESCRIPTION & CK DIGIT

20.002-2-13.1 042200

Address: 5089 Riceville Rd

Town of: Ashford

West Valley Central School:

NYS Tax & Finance School District Code:

65,200

62.00

210 - 1 Family Res Roll Sect. 1

Parcel Acreage: 8.60 Account No. 0750 **Bank Code** 017

Estimated State Aid:

CNTY 19,991,024

TOWN 144,476

PROPERTY TAXPAYER'S BILL OF RIGHTS

The Total Assessed Value of this property is:

Town Clerk/Tax Collector Office has been moved to the

Front of the building. Please use front door.

The Uniform Percentage of Value used to establish assessments in your municipality was:

The assessor estimates the Full Market Value of this property as of July 1, 2012 was:

105,161 If you feel your assessment is too high, you have the right to seek a reduction in the future. For further information, please talk to your assessor or go to www.cattco.org/real_property. Please note that the period for filing complaints on the above assessment has passed.

Value Tax Purpose Full Value Estimate Value Exemption Exemption Tax Purpose Full Value Estimate

PROPERTY TAXES	<u>S</u>		% Change From	Taxable Assessed Value or Units	Rates per \$1000		
Taxing Purpose		Total Tax Levy	Prior Year	Tulium 12 125505500 Vulue 02 Claus	or per Unit	Tax Amount	
County Tax - 2014		1,022,579	5.0	65,200.00	13.406789	874.12	
Medicaid		600,078	-2.0	65,200.00	7.867488	512.96	
Town Tax - 2014		414,872	36.5	65,200.00	5.419489	353.35	
West Valley Fire	TOTAL	167,093	0.0	65,200.00	2.094571	136.57	
If 65 or over, and this is your primary residence, you may be							
eligible for a Sr. Citizen exemption. You must apply by 3/1.							
For more information	, call your ass	sessor at 716/942-6016					

Property description(s): 35 06 06

PENALTY SCHEDULE	Penalty/Interest	Amount	Total Due	TOTAL TAVECDIE
Due By: 01/31/2014	0.00	1,877.00	1,877.00	TOTAL TAXES DUE
02/28/2014	18.77	1,877.00	1,895.77	
03/31/2014	37.54	1,877.00	1,914.54	

\$1,877.00

Apply For Third Party Notification By: 11/30/2014

CHECK BOX [] AND RETURN ENTIRE BILL FOR RECEIPT

Bill No. 000749 2014 TOWN & COUNTY TAXES 042200 20.002-2-13.1 RECEIVER'S STUB Ashford Town of: Pay By: 01/31/2014 Bank Code 017 0.00 1.877.00 1.877.00 School: West Valley Central 02/28/2014 18.77 1,877.00 1,895.77 Property Address: 5089 Riceville Rd TOTAL TAXES DUE 1,877.00 03/31/2014 37.54 1,914.54 \$1,877.00

Lancaster Beth I 1432 Bavview Dr Alden, NY 14004



* For Fiscal Year 01/01/2014 to 12/31/2014

* Warrant Date 12/11/2013

Bill No. Sequence No.

000755 1298

Page No.

1 of 1

MAKE CHECKS PAYABLE TO:

Patricia R Dashnaw, Tax Coll PO Box 306

West Valley, NY 14171

716-942-6016 ext 8

TO PAY IN PERSON

Ashford Community Center 9377 Route 240 West Valley Jan Tu/Th 8-5 W 5-7 Sat 9-11 Feb Tu 8-2 Th 12-5

Mar Tu 8-2 Th 12-5

Laudisio Michael J Laudisio Sherry L 9688 Dutch Hill Rd West Valley, NY 14171

SWIS S/B/L ADDRESS & LEGAL DESCRIPTION & CK DIGIT

19.004-2-13 042200

Address: 9688 Dutch Hill Rd

Town of: Ashford

West Valley Central School:

NYS Tax & Finance School District Code:

210 - 1 Family Res Roll Sect. 1

91.800

62.00

148.065

Parcel Acreage: 2.89 Account No. 1224 **Bank Code** 017

Estimated State Aid:

CNTY 19,991,024

TOWN 144,476

PROPERTY TAXPAYER'S BILL OF RIGHTS

The Total Assessed Value of this property is:

The Uniform Percentage of Value used to establish assessments in your municipality was: The assessor estimates the Full Market Value of this property as of July 1, 2012 was:

If you feel your assessment is too high, you have the right to seek a reduction in the future. For further information, please talk to your assessor or go to www.cattco.org/real_property. Please note that the period for filing complaints

on the above assessment has passed.

Town Clerk/Tax Collector Office has been moved to the

Front of the building. Please use front door.

Exemption	Value Tax Purpose	Full Value Estimate	Exemption	Value	Tax Purpose	Full Value Estimate

PROPERTY TAXES <u>Taxing Purpose</u>	<u>Total Tax Levy</u>	% Change From <u>Prior Year</u>	Taxable Assessed Value or Units	Rates per \$1000 or per Unit	Tax Amount		
County Tax - 2014	1,022,579	5.0	91,800.00	13.406789	1,230.74		
Medicaid	600,078	-2.0	91,800.00	7.867488	722.24		
Town Tax - 2014	414,872	36.5	91,800.00	5.419489	497.51		
West Valley Fire TOTAL	167,093	0.0	91,800.00	2.094571	192.28		
If 65 or over, and this is your primary residence, you may be							
eligible for a Sr. Citizen exemption. You must apply by 3/1.							
For more information, call your	assessor at 716/942-6016						

Property description(s): 55-05-06

PENALTY SCHEDULE	Penalty/Interest	Amount	Total Due	TOTAL TAXES DIE
Due By: 01/31/2014	0.00	2,642.77	2,642.77	TOTAL TAXES DUE
02/28/2014	26.43	2,642.77	2,669.20	
03/31/2014	52.86	2,642.77	2,695.63	

\$2,642.77

Apply For Third Party Notification By: 11/30/2014

CHECK BOX [] AND RETURN ENTIRE BILL FOR RECEIPT

Bill No. 000755 2014 TOWN & COUNTY TAXES 042200 19.004-2-13 RECEIVER'S STUB Town of: Ashford Pay By: 01/31/2014 Bank Code 017 0.00 2,642,77 2,642,77 School: West Valley Central 02/28/2014 26.43 2,642.77 2,669.20 Property Address: 9688 Dutch Hill Rd TOTAL TAXES DUE 03/31/2014 2,695.63 52.86 2,642.77 \$2,642.77

Laudisio Michael J Laudisio Sherry L 9688 Dutch Hill Rd West Valley, NY 14171



* For Fiscal Year 01/01/2014 to 12/31/2014

* Warrant Date 12/11/2013

Bill No. Sequence No.

000759 1299

Page No. 1 of 1

MAKE CHECKS PAYABLE TO:

Patricia R Dashnaw, Tax Coll PO Box 306

West Valley, NY 14171

716-942-6016 ext 8

TO PAY IN PERSON

Ashford Community Center 9377 Route 240 West Valley Jan Tu/Th 8-5 W 5-7 Sat 9-11 Feb Tu 8-2 Th 12-5

Mar Tu 8-2 Th 12-5

Lemanski Wavne R 6790 Schwartz Rd West Valley, NY 14171

SWIS S/B/L ADDRESS & LEGAL DESCRIPTION & CK DIGIT

10.004-1-1.2 042200

Address: 6790 Schwartz Rd

Town of: Ashford

Griffith Institute School:

NYS Tax & Finance School District Code:

71.500

62.00

115,323

270 - Mfg housing Roll Sect. 1

Parcel Acreage: 10.95 Account No. 1330

Bank Code 017

Estimated State Aid:

CNTY 19,991,024

TOWN 144,476

PROPERTY TAXPAYER'S BILL OF RIGHTS

The Total Assessed Value of this property is:

The Uniform Percentage of Value used to establish assessments in your municipality was:

The assessor estimates the Full Market Value of this property as of July 1, 2012 was:

If you feel your assessment is too high, you have the right to seek a reduction in the future. For further information,

please talk to your assessor or go to www.cattco.org/real_property. Please note that the period for filing complaints on the above assessment has passed.

Value Tax Purpose Full Value Estimate Value Exemption Exemption Tax Purpose Full Value Estimate

PROPERTY TAXES <u>Taxing Purpose</u>	Total Tax Levy	% Change From <u>Prior Year</u>	Taxable Assessed Value or Units	Rates per \$1000 or per Unit	Tax Amount
County Tax - 2014	1,022,579	5.0	71,500.00	13.406789	958.59
Medicaid	600,078	-2.0	71,500.00	7.867488	562.53
Town Tax - 2014	414,872	36.5	71,500.00	5.419489	387.49
West Valley Fire TOTAL	167,093	0.0	71,500.00	2.094571	149.76
If 65 or over, and this is your prin	nary residence, you may be				
eligible for a Sr. Citizen exemption	on You must apply by 3/1				

eligible for a Sr. Citizen exemption. You must apply by 3/1. For more information, call your assessor at 716/942-6016 Town Clerk/Tax Collector Office has been moved to the Front of the building. Please use front door.

Property description(s): 78 06 06

PENALTY SCHEDULE	Penalty/Interest	Amount	Total Due	TOTAL TAVECDUE
Due By: 01/31/2014	0.00	2,058.37	2,058.37	TOTAL TAXES DUE
02/28/2014	20.58	2,058.37	2,078.95	
03/31/2014	41.17	2,058.37	2,099.54	

\$2,058.37

Apply For Third Party Notification By: 11/30/2014

CHECK BOX [] AND RETURN ENTIRE BILL FOR RECEIPT

Bill No. 000759 2014 TOWN & COUNTY TAXES 042200 10.004-1-1.2 RECEIVER'S STUB Ashford Town of: Pay By: 01/31/2014 Bank Code 017 0.00 2.058.37 2.058.37 School: Griffith Institute 02/28/2014 20.58 2,058.37 2,078.95 Property Address: TOTAL TAXES DUE 6790 Schwartz Rd 03/31/2014 41.17 2,058.37 2,099.54 \$2,058.37

Lemanski Wayne R 6790 Schwartz Rd West Valley, NY 14171



* For Fiscal Year 01/01/2014 to 12/31/2014

* Warrant Date 12/11/2013

Bill No. Sequence No.

000766

Page No.

1300 1 of 1

MAKE CHECKS PAYABLE TO:

Patricia R Dashnaw, Tax Coll PO Box 306

West Valley, NY 14171

716-942-6016 ext 8

TO PAY IN PERSON

Ashford Community Center 9377 Route 240 West Valley Jan Tu/Th 8-5 W 5-7 Sat 9-11

Feb Tu 8-2 Th 12-5 Mar Tu 8-2 Th 12-5

Lilienthal Terry J Butler Amy M 5378 Williams St West Valley, NY 14171 SWIS S/B/L ADDRESS & LEGAL DESCRIPTION & CK DIGIT

29.007-1-4 042200

Address: 5378 Williams St

Town of: Ashford

West Valley Central School:

NYS Tax & Finance School District Code:

54,200

62.00

87,419

210 - 1 Family Res Roll Sect. 1 125.00 X 159.00

Parcel Dimensions: Account No. 1314 017 **Bank Code**

Estimated State Aid:

CNTY 19,991,024

TOWN 144,476

PROPERTY TAXPAYER'S BILL OF RIGHTS

The Total Assessed Value of this property is:

The Uniform Percentage of Value used to establish assessments in your municipality was: The assessor estimates the Full Market Value of this property as of July 1, 2012 was:

If you feel your assessment is too high, you have the right to seek a reduction in the future. For further information, please talk to your assessor or go to www.cattco.org/real_property. Please note that the period for filing complaints

on the above assessment has passed.

Town Clerk/Tax Collector Office has been moved to the

Front of the building. Please use front door.

Exemption	Value	Tax Purpose	Full Value Estimate	Exemption	Value	Tax Purpose	Full Value Estimate
Exchiption	v aruc	Tux Turpose	I dii value Estillate	Excliption	v aruc	Tax Turpose	Tull value Estillate

PROPERTY TAXES		% Change From	Taxable Assessed Value or Units	Rates per \$1000		
Taxing Purpose	Total Tax Levy	Prior Year		or per Unit	Tax Amount	
County Tax - 2014	1,022,579	5.0	54,200.00	13.406789	726.65	
Medicaid	600,078	-2.0	54,200.00	7.867488	426.42	
Town Tax - 2014	414,872	36.5	54,200.00	5.419489	293.74	
West Valley Light TOTAL	9,239	0.0	54,200.00	.743235	40.28	
If 65 or over, and this is your primary residence, you may be						
eligible for a Sr. Citizen exemption. You must apply by 3/1.						
For more information, call your	assessor at 716/942-6016					

Property description(s): 15 05 06

renaity/interest	Amount	<u> 1 otai Due</u>	TO
0.00	1,487.09	1,487.09	TO
14.87	1,487.09	1,501.96	
29.74	1,487.09	1,516.83	
	0.00 14.87	0.00 1,487.09 14.87 1,487.09	0.00 1,487.09 1,487.09 14.87 1,487.09 1,501.96

OTAL TAXES DUE

\$1,487.09

Apply For Third Party Notification By: 11/30/2014

CHECK BOX [] AND RETURN ENTIRE BILL FOR RECEIPT

Bill No. 000766 2014 TOWN & COUNTY TAXES 042200 RECEIVER'S STUB 29.007-1-4 Town of: Ashford Pay By: 01/31/2014 Bank Code 017 0.00 1,487.09 1,487.09 School: West Valley Central 02/28/2014 14.87 1,487.09 1,501.96 Property Address: 5378 Williams St TOTAL TAXES DUE 03/31/2014 29.74 1,487.09 1,516.83 \$1,487.09

Lilienthal Terry J Butler Amv M 5378 Williams St West Valley, NY 14171



* For Fiscal Year 01/01/2014 to 12/31/2014

* Warrant Date 12/11/2013

Bill No. Sequence No.

000772

Page No.

1301 1 of 1

SWIS S/B/L ADDRESS & LEGAL DESCRIPTION & CK DIGIT MAKE CHECKS PAYABLE TO: TO PAY IN PERSON

Patricia R Dashnaw, Tax Coll

PO Box 306 West Valley, NY 14171

716-942-6016 ext 8

Ashford Community Center 9377 Route 240 West Valley Jan Tu/Th 8-5 W 5-7 Sat 9-11

Feb Tu 8-2 Th 12-5 Mar Tu 8-2 Th 12-5

Little Terry A Little Jacaueline 6495 Ashford Hollow Rd West Valley, NY 14171

28.002-2-18.2 042200

Address: 6495 Ashford Hollow Rd

Town of: Ashford

West Valley Central School:

NYS Tax & Finance School District Code:

52,500

62.00

84,677

210 - 1 Family Res Roll Sect. 1

Parcel Acreage: 2.80 Account No. 1345 **Bank Code** 017

Estimated State Aid:

CNTY 19,991,024

TOWN 144,476

PROPERTY TAXPAYER'S BILL OF RIGHTS

The Total Assessed Value of this property is:

The Uniform Percentage of Value used to establish assessments in your municipality was: The assessor estimates the Full Market Value of this property as of July 1, 2012 was:

If you feel your assessment is too high, you have the right to seek a reduction in the future. For further information, please talk to your assessor or go to www.cattco.org/real_property. Please note that the period for filing complaints on the above assessment has passed.

Value Tax Purpose Full Value Estimate Value Exemption Exemption Tax Purpose Full Value Estimate Wvet C/t 7,440 COUNTY/TOWN 12,000

PROPERTY TAXES Taxing Purpose	Total Tax Levy	% Change From <u>Prior Year</u>	Taxable Assessed Value or Units	Rates per \$1000 or per Unit	Tax Amount	
G	1.022.570		45.050.00	12 10 (700	604.11	
County Tax - 2014	1,022,579	5.0	45,060.00	13.406789	604.11	
Medicaid	600,078	-2.0	45,060.00	7.867488	354.51	
Town Tax - 2014	414,872	36.5	45,060.00	5.419489	244.20	
West Valley Fire TOTA	L 167,093	0.0	52,500.00	2.094571	109.96	
If 65 or over, and this is your primary residence, you may be						
eligible for a Sr. Citizen exemption. You must apply by 3/1.						
For more information, call you	ur assessor at 716/942-6016					

Property description(s): 45/53 05 06

Front of the building. Please use front door.

Town Clerk/Tax Collector Office has been moved to the

PENALTY SCHEDULE	Penalty/Interest	Amount	Total Due	TOTAL TAXES DIE
Due By: 01/31/2014	0.00	1,312.78	1,312.78	TOTAL TAXES DUE
02/28/2014	13.13	1,312.78	1,325.91	
03/31/2014	26.26	1,312.78	1,339.04	

\$1,312.78

Apply For Third Party Notification By: 11/30/2014

CHECK BOX [] AND RETURN ENTIRE BILL FOR RECEIPT

Bill No. 000772 2014 TOWN & COUNTY TAXES 042200 28.002-2-18.2 RECEIVER'S STUB Ashford Town of: Pay By: 01/31/2014 Bank Code 017 0.00 1.312.78 1.312.78 School: West Valley Central 02/28/2014 13.13 1,312.78 1,325.91 Property Address: 6495 Ashford Hollow Rd TOTAL TAXES DUE 03/31/2014 26.26 1,312.78 1,339.04 \$1,312.78

Little Terry A Little Jacaueline 6495 Ashford Hollow Rd West Valley, NY 14171



* For Fiscal Year 01/01/2014 to 12/31/2014

* Warrant Date 12/11/2013

Bill No. Sequence No.

000776

1302

Page No. 1 of 1

MAKE CHECKS PAYABLE TO:

Patricia R Dashnaw, Tax Coll PO Box 306

West Valley, NY 14171

716-942-6016 ext 8

TO PAY IN PERSON

Ashford Community Center 9377 Route 240 West Valley Jan Tu/Th 8-5 W 5-7 Sat 9-11 Feb Tu 8-2 Th 12-5

Mar Tu 8-2 Th 12-5

Loretto Kevin D Loretto Cynthia M 9612 Us Řte 219 West Valley, NY 14171

SWIS S/B/L ADDRESS & LEGAL DESCRIPTION & CK DIGIT

19.004-1-13.1 042200 Address: 9612 Us Rte 219

Town of: Ashford

West Valley Central School:

NYS Tax & Finance School District Code:

45,000

62.00

72,581

270 - Mfg housing Roll Sect. 1

Parcel Acreage: 1.70 Account No. 0748 **Bank Code** 017

Estimated State Aid:

CNTY 19,991,024

TOWN 144,476

PROPERTY TAXPAYER'S BILL OF RIGHTS

The Total Assessed Value of this property is:

Town Clerk/Tax Collector Office has been moved to the

Front of the building. Please use front door.

The Uniform Percentage of Value used to establish assessments in your municipality was:

The assessor estimates the Full Market Value of this property as of July 1, 2012 was: If you feel your assessment is too high, you have the right to seek a reduction in the future. For further information,

please talk to your assessor or go to www.cattco.org/real_property. Please note that the period for filing complaints on the above assessment has passed. Full Value Estimate Examplian Value Tay Purpose Value Tay Purnose

Exemption	value Tax Luipose Full	value Estimate	Exemption	v arue	1 ax 1 urpose	Tuil value Estilliate
Cvet C/t	11,250 COUNTY/TOWN	18,145				

PROPERTY TAXES		% Change From	Taxable Assessed Value or Units	Rates per \$1000		
Taxing Purpose	Total Tax Levy	Prior Year		or per Unit	Tax Amount	
County Tax - 2014	1,022,579	5.0	33,750.00	13.406789	452.48	
Medicaid	600,078	-2.0	33,750.00	7.867488	265.53	
Town Tax - 2014	414,872	36.5	33,750.00	5.419489	182.91	
West Valley Fire TOTAL	167,093	0.0	45,000.00	2.094571	94.26	
If 65 or over, and this is your primary residence, you may be						
eligible for a Sr. Citizen exemption. You must apply by 3/1.						
For more information, call you	r assessor at 716/942-6016					

Property description(s): 63 05 06

PENALTY SCHEDUL	E Penalty/Interest	Amount	Total Due
Due By: 01/31/2014	0.00	995.18	995.18
02/28/2014	9.95	995.18	1,005.13
03/31/2014	19.90	995.18	1,015.08

TOTAL TAXES DUE

\$995.18

Apply For Third Party Notification By: 11/30/2014

CHECK BOX [] AND RETURN ENTIRE BILL FOR RECEIPT

Bill No. 000776 2014 TOWN & COUNTY TAXES 042200 19.004-1-13.1 RECEIVER'S STUB Ashford Town of: 995.18 Bank Code 017 Pay By: 01/31/2014 0.00 995.18 School: West Valley Central 02/28/2014 9.95 995.18 1,005.13 Property Address: 9612 Us Rte 219 TOTAL TAXES DUE 03/31/2014 19.90 995.18 1,015.08 \$995.18

Loretto Kevin D Loretto Cynthia M 9612 Us Rte 219 West Valley, NY 14171



* For Fiscal Year 01/01/2014 to 12/31/2014

* Warrant Date 12/11/2013

Bill No. Sequence No.

000779 1303

Page No. 1 of 1

MAKE CHECKS PAYABLE TO:

Patricia R Dashnaw, Tax Coll PO Box 306

West Valley, NY 14171

716-942-6016 ext 8

TO PAY IN PERSON

Ashford Community Center 9377 Route 240 West Valley Jan Tu/Th 8-5 W 5-7 Sat 9-11 Feb Tu 8-2 Th 12-5

Mar Tu 8-2 Th 12-5

Lund Timothy Lund Linda M PO Box 197

West Valley, NY 14171

SWIS S/B/L ADDRESS & LEGAL DESCRIPTION & CK DIGIT

29.002-1-10.3 042200

Address: 5036 Roszyk Hill Rd

Town of: Ashford

School: West Valley Central

NYS Tax & Finance School District Code:

210 - 1 Family Res Roll Sect. 1 Parcel Acreage: 1.85

84,100

62.00

135.645

Account No. 1316 **Bank Code** 017

Estimated State Aid:

CNTY 19,991,024

TOWN 144,476

PROPERTY TAXPAYER'S BILL OF RIGHTS

The Total Assessed Value of this property is:

The Uniform Percentage of Value used to establish assessments in your municipality was: The assessor estimates the Full Market Value of this property as of July 1, 2012 was:

If you feel your assessment is too high, you have the right to seek a reduction in the future. For further information, please talk to your assessor or go to www.cattco.org/real_property. Please note that the period for filing complaints on the above assessment has passed.

Value Tax Purpose Full Value Estimate Value Exemption Exemption Tax Purpose Full Value Estimate

PROPERTY TAXES Taxing Purpose	Total Tax Levy	% Change From <u>Prior Year</u>	Taxable Assessed Value or Units	Rates per \$1000 or per Unit	Tax Amount
Turning Turpose	104111111111			or per cine	
County Tax - 2014	1,022,579	5.0	84,100.00	13.406789	1,127.51
Medicaid	600,078	-2.0	84,100.00	7.867488	661.66
Town Tax - 2014	414,872	36.5	84,100.00	5.419489	455.78
West Valley Fire TOTAL	167,093	0.0	84,100.00	2.094571	176.15
If 65 or over, and this is your primary residence, you may be					
eligible for a Sr. Citizen exemption.	You must apply by 3/1.				

Town Clerk/Tax Collector Office has been moved to the Front of the building. Please use front door.

For more information, call your assessor at 716/942-6016

Property description(s): 05 05 06

PENALTY SCHEDULE	Penalty/Interest	Amount	Total Due	TOTAL TAYED DIE	
Due By: 01/31/2014	0.00	2,421.10	2,421.10	TOTAL TAXES DUE	
02/28/2014	24.21	2,421.10	2,445.31		
03/31/2014	48.42	2,421.10	2,469.52		

\$2,421.10

Apply For Third Party Notification By: 11/30/2014

CHECK BOX [] AND RETURN ENTIRE BILL FOR RECEIPT

Bill No. 000779 2014 TOWN & COUNTY TAXES 042200 29.002-1-10.3 RECEIVER'S STUB Ashford Town of: Pay By: 01/31/2014 Bank Code 017 0.00 2,421.10 2,421.10 School: West Valley Central 02/28/2014 24.21 2,421.10 2,445.31 Property Address: 5036 Roszyk Hill Rd TOTAL TAXES DUE 03/31/2014 48.42 2,421.10 2,469.52 \$2,421.10

Lund Timothy Lund Linda M PO Box 197 West Valley, NY 14171



* For Fiscal Year 01/01/2014 to 12/31/2014

* Warrant Date 12/11/2013

Bill No. Sequence No.

000799 1304

Page No.

1304 1 of 1

MAKE CHECKS PAYABLE TO:

Patricia R Dashnaw, Tax Coll PO Box 306

West Valley, NY 14171 716-942-6016 ext 8

TO PAY IN PERSON

Ashford Community Center 9377 Route 240 West Valley Jan Tu/Th 8-5 W 5-7 Sat 9-11 Feb Tu 8-2 Th 12-5 Mar Tu 8-2 Th 12-5

Mahnk Barry E Blumenstein Marie 5346 Felton Hill Rd West Valley, NY 14171

SWIS S/B/L ADDRESS & LEGAL DESCRIPTION & CK DIGIT

042200 20.004-1-40

Address: 5346 Felton Hill Rd

Town of: Ashford

School: West Valley Central

NYS Tax & Finance School District Code:

40,000

62.00

64.516

210 - 1 Family Res **Roll Sect.** 1 **Parcel Dimensions:** 140.00 X 160.00

Account No. 0354 Bank Code 017

Estimated State Aid:

CNTY 19,991,024

TOWN 144,476

PROPERTY TAXPAYER'S BILL OF RIGHTS

The Total Assessed Value of this property is:

The **Uniform Percentage of Value** used to establish assessments in your municipality was: The assessor estimates the **Full Market Value** of this property **as of July 1, 2012 was:**

If you feel your assessment is too high, you have the right to seek a reduction in the future. For further information, please talk to your assessor or go to www.cattco.org/real_property. Please note that the period for filing complaints

on the above assessment has passed.

For more information, call your assessor at 716/942-6016 Town Clerk/Tax Collector Office has been moved to the

Front of the building. Please use front door.

 Exemption
 Value
 Tax Purpose
 Full Value Estimate
 Exemption
 Value
 Tax Purpose
 Full Value Estimate

 Cvet C/t
 10,000 COUNTY/TOWN
 16,129

PROPERTY TAXES <u>Taxing Purpose</u>	Total Tax Levy	% Change From <u>Prior Year</u>	Taxable Assessed Value or Units	Rates per \$1000 or per Unit	Tax Amount		
County Tax - 2014	1,022,579	5.0	30,000.00	13.406789	402.20		
Medicaid	600,078	-2.0	30,000.00	7.867488	236.02		
Town Tax - 2014	414,872	36.5	30,000.00	5.419489	162.58		
West Valley Fire TOTAL	167,093	0.0	40,000.00	2.094571	83.78		
If 65 or over, and this is your primary residence, you may be							
eligible for a Sr. Citizen exemption. You must apply by 3/1.							

Property description(s): 15 05 06

Penalty/Interest	<u>Amount</u>	Total Due
0.00	884.58	884.58
8.85	884.58	893.43
17.69	884.58	902.27
	0.00 8.85	0.00 884.58 8.85 884.58

TOTAL TAXES DUE

\$884.58

Apply For Third Party Notification By: 11/30/2014

Taxes paid by _____CA CI

CHECK BOX [] AND RETURN ENTIRE BILL FOR RECEIPT

Bill No. 000799 2014 TOWN & COUNTY TAXES 042200 RECEIVER'S STUB 20.004-1-40 Town of: Ashford Pay By: 01/31/2014 Bank Code 017 0.00 884.58 884.58 School: West Valley Central 02/28/2014 8.85 884.58 893.43 Property Address: 5346 Felton Hill Rd TOTAL TAXES DUE 03/31/2014 884.58 902.27 17.69 \$884.58

Mahnk Barry E Blumenstein Marie 5346 Felton Hill Rd West Valley, NY 14171



* For Fiscal Year 01/01/2014 to 12/31/2014

* Warrant Date 12/11/2013

Bill No. Sequence No.

000800 1305

Page No.

1 of 1

MAKE CHECKS PAYABLE TO:

Patricia R Dashnaw, Tax Coll

PO Box 306 West Valley, NY 14171

716-942-6016 ext 8

TO PAY IN PERSON

Ashford Community Center 9377 Route 240 West Valley Jan Tu/Th 8-5 W 5-7 Sat 9-11 Feb Tu 8-2 Th 12-5

Mar Tu 8-2 Th 12-5

Mahnk Barry E Blumenstein Marie Aurora Loan Services PO Box 1706

Scottsbluff, NE 69363-1706

SWIS S/B/L ADDRESS & LEGAL DESCRIPTION & CK DIGIT

20.004-1-41.2 042200 Address: Felton Hill Rd Town of: Ashford

West Valley Central School:

NYS Tax & Finance School District Code:

11.600

322 - Rural vac>10 Roll Sect. 1 Parcel Acreage: 13.00

Account No. 0971 **Bank Code** 017

Estimated State Aid:

CNTY 19,991,024

TOWN 144,476

PROPERTY TAXPAYER'S BILL OF RIGHTS The Total Assessed Value of this property is:

Town Clerk/Tax Collector Office has been moved to the

Front of the building. Please use front door.

The Uniform Percentage of Value used to establish assessments in your municipality was: 62.00 The assessor estimates the Full Market Value of this property as of July 1, 2012 was: 18,710

If you feel your assessment is too high, you have the right to seek a reduction in the future. For further information, please talk to your assessor or go to www.cattco.org/real_property. Please note that the period for filing complaints on the above assessment has passed.

Value Tax Purpose Full Value Estimate Value Exemption Exemption Tax Purpose Full Value Estimate

PROPERTY TAXES			% Change From	Taxable Assessed Value or Units	Rates per \$1000		
Taxing Purpose	Total T	ax Levy	Prior Year		or per Unit	Tax Amount	
County Tax - 2014	1	,022,579	5.0	11,600.00	13.406789	155.52	
Medicaid		600,078	-2.0	11,600.00	7.867488	91.26	
Town Tax - 2014		414,872	36.5	11,600.00	5.419489	62.87	
West Valley Fire TO	OTAL	167,093	0.0	11,600.00	2.094571	24.30	
If 65 or over, and this is your primary residence, you may be							
eligible for a Sr. Citizen exemption. You must apply by 3/1.							
For more information, call your assessor at 716/942-6016							

Property description(s): 15 05 06

PENALTY SCHEDULE	Penaity/Interest	Amount	<u> 1 otal Due</u>	$T \cap T$
Due By: 01/31/2014	0.00	333.95	333.95	TOT
02/28/2014	3.34	333.95	337.29	
03/31/2014	6.68	333.95	340.63	
	0.00	000.70	2.0.02	

TAL TAXES DUE \$333.95

Apply For Third Party Notification By: 11/30/2014

CHECK BOX [] AND RETURN ENTIRE BILL FOR RECEIPT

Bill No. 000800 2014 TOWN & COUNTY TAXES 042200 20.004-1-41.2 RECEIVER'S STUB Ashford Town of: Pay By: 01/31/2014 Bank Code 017 0.00 333.95 333.95 School: West Valley Central 02/28/2014 3.34 333.95 337.29 Property Address: Felton Hill Rd TOTAL TAXES DUE 03/31/2014 333.95 340.63 6.68 \$333.95

Mahnk Barry E Blumenstein Marie Aurora Loan Services PO Box 1706 Scottsbluff, NE 69363-1706



* For Fiscal Year 01/01/2014 to 12/31/2014

* Warrant Date 12/11/2013

Bill No. Sequence No.

000801

Page No.

1306 1 of 1

MAKE CHECKS PAYABLE TO:

Patricia R Dashnaw, Tax Coll PO Box 306

West Valley, NY 14171

716-942-6016 ext 8

TO PAY IN PERSON

Ashford Community Center 9377 Route 240 West Valley Jan Tu/Th 8-5 W 5-7 Sat 9-11 Feb Tu 8-2 Th 12-5

Mar Tu 8-2 Th 12-5

Malloy Michael T Malloy Anne 8831 Potter Rd West Valley, NY 14171

SWIS S/B/L ADDRESS & LEGAL DESCRIPTION & CK DIGIT

29.003-1-15 042200 Address: 8831 Potter Rd Town of: Ashford

West Valley Central School:

NYS Tax & Finance School District Code:

65,600

62.00

105,806

210 - 1 Family Res Roll Sect. 1

Parcel Acreage: 8.75 0489 Account No. **Bank Code** 017

Estimated State Aid:

CNTY 19,991,024

TOWN 144,476

PROPERTY TAXPAYER'S BILL OF RIGHTS

The Total Assessed Value of this property is:

The Uniform Percentage of Value used to establish assessments in your municipality was: The assessor estimates the Full Market Value of this property as of July 1, 2012 was:

If you feel your assessment is too high, you have the right to seek a reduction in the future. For further information, please talk to your assessor or go to www.cattco.org/real_property. Please note that the period for filing complaints on the above assessment has passed.

on the above assessment has passed.							
Exemption	Value	Tax Purpose	Full Value Estimate	Exemption	Value	Tax Purpose	Full Value Estimate

PROPERTY TAXES Taxing Purpose	Total Tax Levy	% Change From <u>Prior Year</u>	Taxable Assessed Value or Units	Rates per \$1000 or per Unit	Tax Amount	
County Tax - 2014	1,022,579	5.0	65,600.00	13.406789	879.49	
Medicaid	600,078	-2.0	65,600.00	7.867488	516.11	
Town Tax - 2014	414,872	36.5	65,600.00	5.419489	355.52	
West Valley Fire TOTAL	167,093	0.0	65,600.00	2.094571	137.40	
If 65 or over, and this is your pr	rimary residence, you may be					
eligible for a Sr. Citizen exemption. You must apply by 3/1.						
For more information, call your assessor at 716/942-6016						
Town Clerk/Tax Collector Office has been moved to the						

Property description(s): 20 05 06

Front of the building. Please use front door.

T_2
-1
9

TOTAL TAXES DUE

\$1,888.52

Apply For Third Party Notification By: 11/30/2014

CHECK BOX [] AND RETURN ENTIRE BILL FOR RECEIPT

Bill No. 000801 2014 TOWN & COUNTY TAXES 042200 29.003-1-15 RECEIVER'S STUB Town of: Ashford 1.888.52 Bank Code 017 Pay By: 01/31/2014 0.00 1.888.52 School: West Valley Central 02/28/2014 18.89 1,888.52 1,907.41 Property Address: 8831 Potter Rd TOTAL TAXES DUE 03/31/2014 1,888.52 1,926.29 37.77 \$1,888.52

Malloy Michael T Malloy Anne 8831 Potter Rd West Valley, NY 14171



* For Fiscal Year 01/01/2014 to 12/31/2014

* Warrant Date 12/11/2013

Bill No. Sequence No.

000803

1307

Page No. 1 of 1

MAKE CHECKS PAYABLE TO:

Patricia R Dashnaw, Tax Coll PO Box 306

West Valley, NY 14171

716-942-6016 ext 8

TO PAY IN PERSON

Ashford Community Center 9377 Route 240 West Valley Jan Tu/Th 8-5 W 5-7 Sat 9-11 Feb Tu 8-2 Th 12-5

Mar Tu 8-2 Th 12-5

Manaher James M Manaher Barbara L 9682 Rte 219 West Valley, NY 14171

SWIS S/B/L ADDRESS & LEGAL DESCRIPTION & CK DIGIT

19.004-1-13.2 042200 Address: 9682 Us Rte 219

Town of: Ashford

West Valley Central School:

NYS Tax & Finance School District Code:

68,600

62.00

110.645

240 - Rural res Roll Sect. 1

Parcel Acreage: 27.87 1105

Account No. **Bank Code** 017

Estimated State Aid:

CNTY 19,991,024

TOWN 144,476

PROPERTY TAXPAYER'S BILL OF RIGHTS

The Total Assessed Value of this property is:

Town Clerk/Tax Collector Office has been moved to the

Front of the building. Please use front door.

The Uniform Percentage of Value used to establish assessments in your municipality was: The assessor estimates the Full Market Value of this property as of July 1, 2012 was:

If you feel your assessment is too high, you have the right to seek a reduction in the future. For further information, please talk to your assessor or go to www.cattco.org/real_property. Please note that the period for filing complaints on the above assessment has passed.

Value Tax Purpose Full Value Estimate Value Exemption Exemption Tax Purpose Full Value Estimate

PROPERTY TAXES Taxing Purpose	<u>s</u>	Total Tax Levy	% Change From <u>Prior Year</u>	Taxable Assessed Value or Units	Rates per \$1000 or per Unit	Tax Amount	
County Tax - 2014		1,022,579	5.0	68,600.00	13.406789	919.71	
Medicaid		600,078	-2.0	68,600.00	7.867488	539.71	
Town Tax - 2014		414,872	36.5	68,600.00	5.419489	371.78	
West Valley Fire	TOTAL	167,093	0.0	68,600.00	2.094571	143.69	
If 65 or over, and this is your primary residence, you may be							
eligible for a Sr. Citizen exemption. You must apply by 3/1.							
For more information, call your assessor at 716/942-6016							

Property description(s): 63 05 06

Penaity/Interest	<u>Amount</u>	<u> 1 otai Due</u>
0.00	1,974.89	1,974.89
19.75	1,974.89	1,994.64
39.50	1,974.89	2,014.39
	0.00 19.75	0.00 1,974.89 19.75 1,974.89

TOTAL TAXES DUE

\$1,974.89

Apply For Third Party Notification By: 11/30/2014

CHECK BOX [] AND RETURN ENTIRE BILL FOR RECEIPT

Bill No. 000803 2014 TOWN & COUNTY TAXES 042200 19.004-1-13.2 RECEIVER'S STUB Town of: Ashford Pay By: 01/31/2014 Bank Code 017 0.00 1.974.89 1.974.89 School: West Valley Central 02/28/2014 19.75 1,974.89 1,994.64 Property Address: 9682 Us Rte 219 TOTAL TAXES DUE 03/31/2014 39.50 1,974.89 2,014.39 \$1,974.89

Manaher James M Manaher Barbara L 9682 Rte 219 West Valley, NY 14171



* For Fiscal Year 01/01/2014 to 12/31/2014

* Warrant Date 12/11/2013

Bill No. Sequence No.

000819 1308

Page No.

1 of 1

MAKE CHECKS PAYABLE TO:

Patricia R Dashnaw, Tax Coll PO Box 306

West Valley, NY 14171

716-942-6016 ext 8

TO PAY IN PERSON

Ashford Community Center 9377 Route 240 West Valley Jan Tu/Th 8-5 W 5-7 Sat 9-11

Feb Tu 8-2 Th 12-5 Mar Tu 8-2 Th 12-5

Martinkiewicz David T Martinkiewicz Deborah 8973 Rte 219

West Valley, NY 14171

SWIS S/B/L ADDRESS & LEGAL DESCRIPTION & CK DIGIT

28.004-2-7 042200 Address: 8973 Us Rte 219

Town of: Ashford

School: West Valley Central

NYS Tax & Finance School District Code:

240 - Rural res Roll Sect. 1

Parcel Acreage: 10.73 Account No. 0303 **Bank Code** 017

CNTY 19,991,024 **Estimated State Aid:**

81,400

62.00

131,290

TOWN 144,476

PROPERTY TAXPAYER'S BILL OF RIGHTS

The Total Assessed Value of this property is:

The Uniform Percentage of Value used to establish assessments in your municipality was: The assessor estimates the Full Market Value of this property as of July 1, 2012 was:

If you feel your assessment is too high, you have the right to seek a reduction in the future. For further information, please talk to your assessor or go to www.cattco.org/real_property. Please note that the period for filing complaints

on the above assessment has passed.

Exemption	<u>Value</u>	Tax Purpose	Full Value Estimate	Exemption	Value	Tax Purpose	Full Value Estimate
------------------	--------------	-------------	---------------------	------------------	-------	-------------	---------------------

PROPERTY TAXES Taxing Purpose	Total Tax Levy	% Change From <u>Prior Year</u>	Taxable Assessed Value or Units	Rates per \$1000 or per Unit	Tax Amount		
County Tax - 2014	1,022,579	5.0	81,400.00	13.406789	1,091.31		
Medicaid	600,078	-2.0	81,400.00	7.867488	640.41		
Town Tax - 2014	414,872	36.5	81,400.00	5.419489	441.15		
West Valley Fire TOTA	AL 167,093	0.0	81,400.00	2.094571	170.50		
If 65 or over, and this is your	If 65 or over, and this is your primary residence, you may be						
eligible for a Sr. Citizen exemption. You must apply by 3/1.							
For more information, call your assessor at 716/942-6016							
Town Clerk/Tax Collector O	ffice has been moved to the						

Property description(s): 52 05 06

Front of the building. Please use front door.

PENALTY SCHEDULE	Penalty/Interest	Amount	Total Due	TOTAL TAXES
Due By: 01/31/2014	0.00	2,343.37	2,343.37	TOTAL TAXES
02/28/2014	23.43	2,343.37	2,366.80	
03/31/2014	46.87	2.343.37	2,390,24	

\$2,343.37

Apply For Third Party Notification By: 11/30/2014

DUE

CHECK BOX [] AND RETURN ENTIRE BILL FOR RECEIPT

Bill No. 000819 2014 TOWN & COUNTY TAXES 042200 RECEIVER'S STUB 28.004-2-7 Ashford Town of: Pay By: 01/31/2014 Bank Code 017 0.00 2.343.37 2,343,37 School: West Valley Central 02/28/2014 23.43 2,343.37 2,366.80 Property Address: 8973 Us Rte 219 TOTAL TAXES DUE 03/31/2014 46.87 2,390.24 2,343.37 \$2,343.37

Martinkiewicz David T Martinkiewicz Deborah 8973 Rte 219 West Valley, NY 14171



* For Fiscal Year 01/01/2014 to 12/31/2014

* Warrant Date 12/11/2013

Bill No. Sequence No.

000844 1309

Page No.

1 of 1

MAKE CHECKS PAYABLE TO:

Patricia R Dashnaw, Tax Coll PO Box 306

West Valley, NY 14171

716-942-6016 ext 8

TO PAY IN PERSON

Ashford Community Center 9377 Route 240 West Valley Jan Tu/Th 8-5 W 5-7 Sat 9-11

Feb Tu 8-2 Th 12-5 Mar Tu 8-2 Th 12-5

McDonwell John 9078 Nys Rte 240 West Valley, NY 14171 SWIS S/B/L ADDRESS & LEGAL DESCRIPTION & CK DIGIT

29.002-1-16.21 042200 Address: Nys Rte 240 Town of: Ashford

School: West Valley Central

NYS Tax & Finance School District Code:

314 - Rural vac<10 Roll Sect. 1

Parcel Acreage: 2.75 Account No. 1606 **Bank Code** 017

CNTY 19,991,024 **Estimated State Aid:**

6,700

62.00

10,806

TOWN 144,476

PROPERTY TAXPAYER'S BILL OF RIGHTS

The Total Assessed Value of this property is:

The Uniform Percentage of Value used to establish assessments in your municipality was: The assessor estimates the Full Market Value of this property as of July 1, 2012 was:

If you feel your assessment is too high, you have the right to seek a reduction in the future. For further information, please talk to your assessor or go to www.cattco.org/real_property. Please note that the period for filing complaints on the above assessment has passed.

For more information, call your assessor at 716/942-6016 Town Clerk/Tax Collector Office has been moved to the

Front of the building. Please use front door.

Value Tax Purpose Full Value Estimate Value Exemption Exemption Tax Purpose Full Value Estimate

PROPERTY TAXES		% Change From	Taxable Assessed Value or Units	Rates per \$1000				
Taxing Purpose	Total Tax Levy	Prior Year		or per Unit	Tax Amount			
County Tax - 2014	1,022,579	5.0	6,700.00	13.406789	89.83			
Medicaid	600,078	-2.0	6,700.00	7.867488	52.71			
Town Tax - 2014	414,872	36.5	6,700.00	5.419489	36.31			
West Valley Fire TOTAL	167,093	0.0	6,700.00	2.094571	14.03			
West Valley Light TOTAL	9,239	0.0	6,700.00	.743235	4.98			
If 65 or over, and this is your primary residence, you may be								
eligible for a Sr. Citizen exemp	eligible for a Sr. Citizen exemption. You must apply by 3/1.							

Property description(s): 13-5-6

PENALTY SCHEDULE	Penalty/Interest	Amount	Total Due	ТОТАТ
Due By: 01/31/2014	0.00	197.86	197.86	TOTAL
02/28/2014	1.98	197.86	199.84	
03/31/2014	3.96	197.86	201.82	

L TAXES DUE

\$197.86

Apply For Third Party Notification By: 11/30/2014

CHECK BOX [] AND RETURN ENTIRE BILL FOR RECEIPT

Bill No. 000844 2014 TOWN & COUNTY TAXES 042200 29.002-1-16.21 RECEIVER'S STUB Ashford Town of: Pay By: 01/31/2014 Bank Code 017 0.00 197.86 197.86 School: West Valley Central 02/28/2014 1.98 197.86 199.84 Property Address: Nys Rte 240 TOTAL TAXES DUE 03/31/2014 3.96 197.86 201.82 \$197.86

McDonwell John 9078 Nys Rte 240 West Valley, NY 14171



* For Fiscal Year 01/01/2014 to 12/31/2014

* Warrant Date 12/11/2013

Bill No. Sequence No.

000845

Page No.

1310 1 of 1

MAKE CHECKS PAYABLE TO:

Patricia R Dashnaw, Tax Coll PO Box 306

West Valley, NY 14171 716-942-6016 ext 8

TO PAY IN PERSON

Ashford Community Center 9377 Route 240 West Valley Jan Tu/Th 8-5 W 5-7 Sat 9-11

Feb Tu 8-2 Th 12-5 Mar Tu 8-2 Th 12-5

McDowell John 9078 Nys Rte 240 West Valley, NY 14171 SWIS S/B/L ADDRESS & LEGAL DESCRIPTION & CK DIGIT

29.002-1-16.11 042200

Address: 9078 Nys Rte 240

Town of: Ashford

School: West Valley Central

NYS Tax & Finance School District Code:

45,100

62.00

72,742

210 - 1 Family Res Roll Sect. 1

Parcel Dimensions: 184.50 X 0.00

Account No. 1431 **Bank Code** 017

Estimated State Aid:

CNTY 19,991,024

TOWN 144,476

PROPERTY TAXPAYER'S BILL OF RIGHTS

The Total Assessed Value of this property is:

The Uniform Percentage of Value used to establish assessments in your municipality was: The assessor estimates the Full Market Value of this property as of July 1, 2012 was:

If you feel your assessment is too high, you have the right to seek a reduction in the future. For further information, please talk to your assessor or go to www.cattco.org/real_property. Please note that the period for filing complaints on the above assessment has passed.

Value Tax Purpose Full Value Estimate Value Exemption Exemption Tax Purpose Full Value Estimate 6,765 COUNTY/TOWN Cw_15_vet/ 10,911

PROPERTY TAXE	<u>S</u>		% Change From	Taxable Assessed Value or Units	Rates per \$1000		
Taxing Purpose		Total Tax Levy	Prior Year		or per Unit	Tax Amount	
County Tax - 2014		1,022,579	5.0	38,335.00	13.406789	513.95	
Medicaid		600,078	-2.0	38,335.00	7.867488	301.60	
Town Tax - 2014		414,872	36.5	38,335.00	5.419489	207.76	
West Valley Fire	TOTAL	167,093	0.0	45,100.00	2.094571	94.47	
West Valley Light	TOTAL	9,239	0.0	27,060.00	.743235	20.11	
If 65 or over, and this is your primary residence, you may be							

eligible for a Sr. Citizen exemption. You must apply by 3/1. For more information, call your assessor at 716/942-6016 Town Clerk/Tax Collector Office has been moved to the Front of the building. Please use front door.

PENALTY SCHEDULE		Penalty/Interest	Amount	Total Due	
Due By:	01/31/2014	0.00	1,137.89	1,137.89	
	02/28/2014	11.38	1,137.89	1,149.27	
	03/31/2014	22.76	1,137.89	1,160.65	

TOTAL TAXES DUE

\$1,137.89

Apply For Third Party Notification By: 11/30/2014

CHECK BOX [] AND RETURN ENTIRE BILL FOR RECEIPT

Bill No. 000845 2014 TOWN & COUNTY TAXES 042200 29.002-1-16.11 RECEIVER'S STUB Ashford Town of: Pay By: 01/31/2014 Bank Code 017 0.00 1.137.89 1.137.89 School: West Valley Central 02/28/2014 11.38 1,137.89 1,149.27 Property Address: 9078 Nys Rte 240 TOTAL TAXES DUE 03/31/2014 22.76 1,137.89 1,160.65 \$1,137.89

McDowell John 9078 Nys Rte 240 West Valley, NY 14171



* For Fiscal Year 01/01/2014 to 12/31/2014

* Warrant Date 12/11/2013

Bill No. Sequence No.

000848

Page No.

1311 1 of 1

MAKE CHECKS PAYABLE TO:

Patricia R Dashnaw, Tax Coll PO Box 306

West Valley, NY 14171

716-942-6016 ext 8

TO PAY IN PERSON

Ashford Community Center 9377 Route 240 West Valley Jan Tu/Th 8-5 W 5-7 Sat 9-11 Feb Tu 8-2 Th 12-5

Mar Tu 8-2 Th 12-5

McHugh George L Jr McHugh Iris M 5648 Town Line Rd West Valley, NY 14171

SWIS S/B/L ADDRESS & LEGAL DESCRIPTION & CK DIGIT

29.003-1-16.1 042200

Address: 5648 Town Line Rd

Town of: Ashford

West Valley Central School:

NYS Tax & Finance School District Code:

74,600

62.00

120,323

210 - 1 Family Res Roll Sect. 1

Parcel Acreage: 2.60 Account No. 0505 **Bank Code** 017

Estimated State Aid:

CNTY 19,991,024

TOWN 144,476

PROPERTY TAXPAYER'S BILL OF RIGHTS

The Total Assessed Value of this property is:

The Uniform Percentage of Value used to establish assessments in your municipality was:

The assessor estimates the Full Market Value of this property as of July 1, 2012 was:

If you feel your assessment is too high, you have the right to seek a reduction in the future. For further information,

please talk to your assessor or go to www.cattco.org/real_property. Please note that the period for filing complaints on the above assessment has passed.

Exemption	<u>Value</u> <u>Tax Purpose</u>	Full Value Estimate	<u>Exemption</u>	Value	Tax Purpose	Full Value Estimate
Cvet C/t	12,400 COUNTY/TOW	/N 20,000				

PROPERTY TAXES Taxing Purpose	Total Tax Levy	% Change From <u>Prior Year</u>	Taxable Assessed Value or Units	Rates per \$1000 or per Unit	Tax Amount		
County Tax - 2014	1,022,579	5.0	62,200.00	13.406789	833.90		
Medicaid	600,078	-2.0	62,200.00	7.867488	489.36		
Town Tax - 2014	414,872	36.5	62,200.00	5.419489	337.09		
West Valley Fire TOTAL	167,093	0.0	74,600.00	2.094571	156.25		
If 65 or over, and this is your primary residence, you may be							
eligible for a Sr. Citizen exemption. You must apply by 3/1.							
For more information, call your ass	sessor at 716/942-6016						

Property description(s): 20 05 06

Town Clerk/Tax Collector Office has been moved to the

Front of the building. Please use front door.

Penalty/Interest	<u>Amount</u>	Total Due
0.00	1,816.60	1,816.60
18.17	1,816.60	1,834.77
36.33	1,816.60	1,852.93
	0.00 18.17	0.00 1,816.60 18.17 1,816.60

TOTAL TAXES DUE

\$1,816.60

Apply For Third Party Notification By: 11/30/2014

CHECK BOX [] AND RETURN ENTIRE BILL FOR RECEIPT

Bill No. 000848 2014 TOWN & COUNTY TAXES 042200 29.003-1-16.1 RECEIVER'S STUB Ashford Town of: 1.816.60 Bank Code 017 Pay By: 01/31/2014 0.00 1.816.60 School: West Valley Central 02/28/2014 18.17 1,816.60 1,834.77 Property Address: 5648 Town Line Rd TOTAL TAXES DUE 03/31/2014 1,852.93 36.33 1.816.60 \$1,816.60

McHugh George L Jr McHugh Iris M 5648 Town Line Rd West Valley, NY 14171



* For Fiscal Year 01/01/2014 to 12/31/2014

* Warrant Date 12/11/2013

Bill No. Sequence No.

000851

Page No.

1312 1 of 1

MAKE CHECKS PAYABLE TO:

Patricia R Dashnaw, Tax Coll PO Box 306

West Valley, NY 14171

716-942-6016 ext 8

TO PAY IN PERSON

Ashford Community Center 9377 Route 240 West Valley Jan Tu/Th 8-5 W 5-7 Sat 9-11

Feb Tu 8-2 Th 12-5 Mar Tu 8-2 Th 12-5

McMahon James P 4926 Bigelow Rd West Vallely, NY 14171 SWIS S/B/L ADDRESS & LEGAL DESCRIPTION & CK DIGIT

11.004-2-8 042200

Address: 4926 Bigelow Rd

Town of: Ashford

School: West Valley Central

NYS Tax & Finance School District Code:

92,300

62.00

148.871

240 - Rural res Roll Sect. 1

Parcel Acreage: 14.35 Account No. 0042 **Bank Code** 017

Estimated State Aid:

CNTY 19,991,024

TOWN 144,476

PROPERTY TAXPAYER'S BILL OF RIGHTS

The Total Assessed Value of this property is:

For more information, call your assessor at 716/942-6016 Town Clerk/Tax Collector Office has been moved to the

Front of the building. Please use front door.

The Uniform Percentage of Value used to establish assessments in your municipality was:

The assessor estimates the Full Market Value of this property as of July 1, 2012 was:

If you feel your assessment is too high, you have the right to seek a reduction in the future. For further information,

please talk to your assessor or go to www.cattco.org/real_property. Please note that the period for filing complaints on the above assessment has passed.

Value Tax Purpose Full Value Estimate Value Exemption Exemption Tax Purpose Full Value Estimate Wvet C/t 7,440 COUNTY/TOWN 12,000

PROPERTY TAXE	<u>S</u>	m . 1 m . 1	% Change From	Taxable Assessed Value or Units	Rates per \$1000		
Taxing Purpose		Total Tax Levy	<u>Prior Year</u>		<u>or per Unit</u>	Tax Amount	
County Tax - 2014		1,022,579	5.0	84,860.00	13.406789	1,137.70	
Medicaid		600,078	-2.0	84,860.00	7.867488	667.64	
Town Tax - 2014		414,872	36.5	84,860.00	5.419489	459.90	
West Valley Fire	TOTAL	167,093	0.0	92,300.00	2.094571	193.33	
If 65 or over, and this is your primary residence, you may be							
eligible for a Sr. Citiz	zen exemption.	You must apply by 3/1.					

Property description(s): 37 06 06

PENALTY SCHEDULE	Penalty/Interest	Amount	Total Due	тот
Due By: 01/31/2014	0.00	2,458.57	2,458.57	TOT
02/28/2014	24.59	2,458.57	2,483.16	
03/31/2014	49.17	2,458,57	2.507.74	

TAL TAXES DUE

\$2,458.57

Apply For Third Party Notification By: 11/30/2014

CHECK BOX [] AND RETURN ENTIRE BILL FOR RECEIPT

Bill No. 000851 2014 TOWN & COUNTY TAXES 042200 RECEIVER'S STUB 11.004-2-8 Ashford Town of: Pay By: 01/31/2014 Bank Code 017 0.00 2,458.57 2,458.57 School: West Valley Central 02/28/2014 24.59 2,458.57 2,483.16 Property Address: 4926 Bigelow Rd TOTAL TAXES DUE 03/31/2014 49.17 2,458.57 2,507.74 \$2,458.57

McMahon James P 4926 Bigelow Rd West Vallely, NY 14171



* For Fiscal Year 01/01/2014 to 12/31/2014

* Warrant Date 12/11/2013

Bill No. Sequence No.

000857 1313

Page No.

1 of 1

MAKE CHECKS PAYABLE TO:

Patricia R Dashnaw, Tax Coll PO Box 306

716-942-6016 ext 8

West Valley, NY 14171

TO PAY IN PERSON

Ashford Community Center 9377 Route 240 West Valley Jan Tu/Th 8-5 W 5-7 Sat 9-11 Feb Tu 8-2 Th 12-5

Mar Tu 8-2 Th 12-5

Mellon Melinda G 9819 Burns Hill Rd West Valley, NY 14171

SWIS S/B/L ADDRESS & LEGAL DESCRIPTION & CK DIGIT

20.004-1-36.4 042200 Address: 9819 Burns Hill Rd

Town of: Ashford

West Valley Central School:

NYS Tax & Finance School District Code:

67,000

62.00

108,065

210 - 1 Family Res Roll Sect. 1

Parcel Acreage: 4.75 Account No. 1620 **Bank Code** 017

Estimated State Aid:

CNTY 19,991,024

TOWN 144,476

PROPERTY TAXPAYER'S BILL OF RIGHTS

The Total Assessed Value of this property is:

The Uniform Percentage of Value used to establish assessments in your municipality was: The assessor estimates the Full Market Value of this property as of July 1, 2012 was:

If you feel your assessment is too high, you have the right to seek a reduction in the future. For further information, please talk to your assessor or go to www.cattco.org/real_property. Please note that the period for filing complaints

on the above assessment has passed.

Town Clerk/Tax Collector Office has been moved to the

Front of the building. Please use front door.

Value Tax Purpose Full Value Estimate Value Exemption Exemption Tax Purpose Full Value Estimate

PROPERTY TAXES Taxing Purpose	<u>S</u>	Total Tax Levy	% Change From Prior Year	Taxable Assessed Value or Units	Rates per \$1000 or per Unit	Tax Amount		
		1.022.550		5 000 00	12.10.5500	000.25		
County Tax - 2014		1,022,579	5.0	67,000.00	13.406789	898.25		
Medicaid		600,078	-2.0	67,000.00	7.867488	527.12		
Town Tax - 2014		414,872	36.5	67,000.00	5.419489	363.11		
West Valley Fire	TOTAL	167,093	0.0	67,000.00	2.094571	140.34		
If 65 or over, and this is your primary residence, you may be								
eligible for a Sr. Citizen exemption. You must apply by 3/1.								
For more information	, call your ass	essor at 716/942-6016						

Property description(s): 15-5-6

PENALTY SCHEDULE	Penalty/Interest	Amount	Total Due	TOTAL TAXES
Due By: 01/31/2014	0.00	1,928.82	1,928.82	TOTAL TAXES
02/28/2014	19.29	1,928.82	1,948.11	
03/31/2014	38.58	1,928.82	1,967.40	

S DUE

\$1,928.82

Apply For Third Party Notification By: 11/30/2014

CHECK BOX [] AND RETURN ENTIRE BILL FOR RECEIPT

Bill No. 000857 2014 TOWN & COUNTY TAXES 042200 20.004-1-36.4 RECEIVER'S STUB Ashford Town of: Pay By: 01/31/2014 Bank Code 017 0.00 1,928.82 1.928.82 School: West Valley Central 02/28/2014 19.29 1,928.82 1,948.11 Property Address: 9819 Burns Hill Rd TOTAL TAXES DUE 03/31/2014 38.58 1,928.82 1,967.40 \$1,928.82

Mellon Melinda G 9819 Burns Hill Rd West Valley, NY 14171



* For Fiscal Year 01/01/2014 to 12/31/2014

* Warrant Date 12/11/2013

Bill No. Sequence No.

000883 1314

Page No.

1314 1 of 1

MAKE CHECKS PAYABLE TO:

Patricia R Dashnaw, Tax Coll PO Box 306

West Valley, NY 14171

716-942-6016 ext 8

TO PAY IN PERSON

Ashford Community Center 9377 Route 240 West Valley Jan Tu/Th 8-5 W 5-7 Sat 9-11 Feb Tu 8-2 Th 12-5

Feb Tu 8-2 Th 12-5 Mar Tu 8-2 Th 12-5

Mortimer Mark 10588 Edies Rd Springville, NY 14141

SWIS S/B/L ADDRESS & LEGAL DESCRIPTION & CK DIGIT

042200 10.004-1-37 Address: 10588 Edies Rd **Town of:** Ashford

School: Asnford Griffith Institute

NYS Tax & Finance School District Code:

51.500

210 - 1 Family Res Roll Sect. 1

Parcel Acreage: 5.17 Account No. 0669 Bank Code 017

Estimated State Aid:

CNTY 19,991,024

TOWN 144,476

PROPERTY TAXPAYER'S BILL OF RIGHTS

The Total Assessed Value of this property is:

For more information, call your assessor at 716/942-6016 Town Clerk/Tax Collector Office has been moved to the

The **Uniform Percentage of Value** used to establish assessments in your municipality was: 62.00

The assessor estimates the **Full Market Value** of this property **as of July 1, 2012 was:** 83,065

If you feel your assessment is too high, you have the right to seek a reduction in the future. For further information, please talk to your assessor or go to www.cattco.org/real_property. Please note that the period for filing complaints on the above assessment has passed.

Exemption Value Tax Purpose Full Value Estimate Exemption Value Tax Purpose Full Value Estimate

PROPERTY TAXES		% Change From	Taxable Assessed Value or Units	Rates per \$1000			
Taxing Purpose	Total Tax Levy	Prior Year	Tunus Tabbesseu Vuide 62 Cinus	or per Unit	Tax Amount		
County Tax - 2014	1,022,579	5.0	51,500.00	13.406789	690.45		
Medicaid	600,078	-2.0	51,500.00	7.867488	405.18		
Town Tax - 2014	414,872	36.5	51,500.00	5.419489	279.10		
West Valley Fire TOTAL	167,093	0.0	51,500.00	2.094571	107.87		
If 65 or over, and this is your primary residence, you may be							
eligible for a Sr. Citizen exemption.	. You must apply by 3/1.						

Property description(s): 73 06 06

Front of the building. Please use front door.

PENALTY SCHEDULE	Penalty/Interest	Amount	Total Due	TOTAL TAYED DIE
Due By: 01/31/2014	0.00	1,482.60	1,482.60	TOTAL TAXES DUE
02/28/2014	14.83	1,482.60	1,497.43	
03/31/2014	29.65	1,482.60	1,512.25	

\$1,482.60

Apply For Third Party Notification By: 11/30/2014

Taxes paid by_____

CHECK BOX [] AND RETURN ENTIRE BILL FOR RECEIPT

Bill No. 000883 2014 TOWN & COUNTY TAXES 042200 RECEIVER'S STUB 10.004-1-37 Ashford Town of: Pay By: 01/31/2014 Bank Code 017 0.00 1,482,60 1,482.60 School: Griffith Institute 02/28/2014 14.83 1,482.60 1,497.43 Property Address: 10588 Edies Rd TOTAL TAXES DUE 03/31/2014 29.65 1,482.60 1,512.25 \$1,482.60

Mortimer Mark 10588 Edies Rd Springville, NY 14141



* For Fiscal Year 01/01/2014 to 12/31/2014

* Warrant Date 12/11/2013

Bill No. Sequence No.

000884 1315

Page No.

1315 1 of 1

MAKE CHECKS PAYABLE TO:

Patricia R Dashnaw, Tax Coll PO Box 306

West Valley, NY 14171

716-942-6016 ext 8

TO PAY IN PERSON

Ashford Community Center 9377 Route 240 West Valley Jan Tu/Th 8-5 W 5-7 Sat 9-11 Feb Tu 8-2 Th 12-5

Feb Tu 8-2 Th 12-5 Mar Tu 8-2 Th 12-5

Morton Harold Morton Patricia 5369 Williams St West Valley, NY 14171

SWIS S/B/L ADDRESS & LEGAL DESCRIPTION & CK DIGIT

042200 29.007-1-13 Address: 5369 Williams St

Town of: Ashford

School: West Valley Central

NYS Tax & Finance School District Code:

65,000

62.00

104.839

210 - 1 Family Res **Roll Sect.** 1 **Parcel Dimensions:** 100.00 X 159.00

Account No. 0563 **Bank Code** 017

Estimated State Aid:

CNTY 19,991,024

TOWN 144,476

PROPERTY TAXPAYER'S BILL OF RIGHTS

The Total Assessed Value of this property is:

The **Uniform Percentage of Value** used to establish assessments in your municipality was:

The assessor estimates the **Full Market Value** of this property **as of July 1, 2012 was:**

If you feel your assessment is too high, you have the right to seek a reduction in the future. For further information, please talk to your assessor or go to www.cattco.org/real_property. Please note that the period for filing complaints

on the above assessment has passed.

Town Clerk/Tax Collector Office has been moved to the

Exemption	Value	Tax Purpose	Full Value Estimate	Exemption	Value	Tax Purpose	Full Value Estimate
Exchiption	v aruc	Tux Turpose	I dii value Estillate	Excliption	v aruc	Tax Turpose	Tull value Estillate

PROPERTY TAXES Taxing Purpose	Tota	l Tax Levv	% Change From Prior Year	Taxable Assessed Value or Units	Rates per \$1000 or per Unit	Tax Amount		
Tuning Tun posse		<u> </u>	<u> </u>		or per come	<u> </u>		
County Tax - 2014		1,022,579	5.0	65,000.00	13.406789	871.44		
Medicaid		600,078	-2.0	65,000.00	7.867488	511.39		
Town Tax - 2014		414,872	36.5	65,000.00	5.419489	352.27		
West Valley Fire To	OTAL	167,093	0.0	65,000.00	2.094571	136.15		
West Valley Light To	OTAL	9,239	0.0	65,000.00	.743235	48.31		
If 65 or over, and this is your primary residence, you may be								
eligible for a Sr. Citizen exemption. You must apply by 3/1.								
For more information, call your assessor at 716/942-6016								

Property description(s): 15 -05 -06

Front of the building. Please use front door.

Penaity/Interest	<u>Amount</u>	<u> 1 otai Due</u>
0.00	1,919.56	1,919.56
19.20	1,919.56	1,938.76
38.39	1,919.56	1,957.95
	0.00 19.20	0.00 1,919.56 19.20 1,919.56

TOTAL TAXES DUE

\$1,919.56

Apply For Third Party Notification By: 11/30/2014

Taxes paid by _____CA CF

CHECK BOX [] AND RETURN ENTIRE BILL FOR RECEIPT

Bill No. 000884 2014 TOWN & COUNTY TAXES 042200 29.007-1-13 RECEIVER'S STUB Ashford Town of: Pay By: 01/31/2014 Bank Code 017 0.00 1.919.56 1.919.56 School: West Valley Central 02/28/2014 19.20 1,919.56 1,938.76 Property Address: 5369 Williams St TOTAL TAXES DUE 03/31/2014 38.39 1,919.56 1,957.95 \$1,919.56

Morton Harold Morton Patricia 5369 Williams St West Valley, NY 14171



* For Fiscal Year 01/01/2014 to 12/31/2014

* Warrant Date 12/11/2013

Bill No. Sequence No.

000904

Page No.

1316 1 of 1

MAKE CHECKS PAYABLE TO:

Patricia R Dashnaw, Tax Coll PO Box 306

West Valley, NY 14171

716-942-6016 ext 8

TO PAY IN PERSON

Ashford Community Center 9377 Route 240 West Valley Jan Tu/Th 8-5 W 5-7 Sat 9-11

Feb Tu 8-2 Th 12-5 Mar Tu 8-2 Th 12-5

Nati Teresa

10670 Autumn View Trl West Valley, NY 14171

SWIS S/B/L ADDRESS & LEGAL DESCRIPTION & CK DIGIT

10.004-1-61 042200

Address: 10670 Autumn View Trl

Town of: Ashford

Griffith Institute School:

NYS Tax & Finance School District Code:

210 - 1 Family Res Roll Sect. 1

77,800

62.00

125,484

Parcel Acreage: 3.66 Account No. 0945 **Bank Code** 017

Estimated State Aid:

CNTY 19,991,024

TOWN 144,476

PROPERTY TAXPAYER'S BILL OF RIGHTS

The Total Assessed Value of this property is:

The Uniform Percentage of Value used to establish assessments in your municipality was:

The assessor estimates the Full Market Value of this property as of July 1, 2012 was:

If you feel your assessment is too high, you have the right to seek a reduction in the future. For further information, please talk to your assessor or go to www.cattco.org/real_property. Please note that the period for filing complaints on the above assessment has passed.

Front of the building. Please use front door.

Exemption	<u>Value</u>	Tax Purpose	Full Value Estimate	<u>Exemption</u>	<u>Value</u>	Tax Purpose	Full Value Estimate

PROPERTY TAXES		% Change From	Taxable Assessed Value or Units	Rates per \$1000		
Taxing Purpose	Total Tax Levy	Prior Year		<u>or per Unit</u>	Tax Amount	
County Tax - 2014	1,022,579	5.0	77,800.00	13.406789	1,043.05	
Medicaid	600,078	-2.0	77,800.00	7.867488	612.09	
Town Tax - 2014	414,872	36.5	77,800.00	5.419489	421.64	
West Valley Fire TO	ΓAL 167,093	0.0	77,800.00	2.094571	162.96	
If 65 or over, and this is you	ur primary residence, you may be					
eligible for a Sr. Citizen exemption. You must apply by 3/1.						
For more information, call your assessor at 716/942-6016						
Town Clerk/Tax Collector (Office has been moved to the					

Property description(s): 74 06 06 AUTUMN VIEW SUB LOT 9

renaity/interest	Amount	Total Due
0.00	2,239.74	2,239.74
22.40	2,239.74	2,262.14
44.79	2,239.74	2,284.53
	0.00 22.40	0.00 2,239.74 22.40 2,239.74

TOTAL TAXES DUE

44.79

\$2,239.74

Apply For Third Party Notification By: 11/30/2014

CHECK BOX [] AND RETURN ENTIRE BILL FOR RECEIPT

2014 TOWN & COUNTY TAXES RECEIVER'S STUB

03/31/2014

Pay By: 01/31/2014 0.00 02/28/2014 22.40

2,239,74 2,239.74 2,239.74

2,239,74 2,262.14 2,284.53

Bill No. 000904 042200 10.004-1-61

Bank Code 017 TOTAL TAXES DUE

\$2,239.74

Nati Teresa

Property Address:

Town of:

School:

10670 Autumn View Trl West Valley, NY 14171

Ashford

Griffith Institute

10670 Autumn View Trl



* For Fiscal Year 01/01/2014 to 12/31/2014

* Warrant Date 12/11/2013

Bill No. Sequence No.

000921

1317 Page No. 1 of 1

MAKE CHECKS PAYABLE TO:

Patricia R Dashnaw, Tax Coll PO Box 306

West Valley, NY 14171

716-942-6016 ext 8

TO PAY IN PERSON

Ashford Community Center 9377 Route 240 West Valley Jan Tu/Th 8-5 W 5-7 Sat 9-11 Feb Tu 8-2 Th 12-5

Mar Tu 8-2 Th 12-5

Nicholson Joseph M 5054 Riley Rd

West Valley, NY 14171

SWIS S/B/L ADDRESS & LEGAL DESCRIPTION & CK DIGIT

20.001-1-10 042200 Address: 5404 Riley Rd Town of: Ashford

School: West Valley Central

NYS Tax & Finance School District Code:

73,200

62.00

118,065

210 - 1 Family Res Roll Sect. 1 7.95

Parcel Acreage: Account No. 0551 **Bank Code** 017

Estimated State Aid:

CNTY 19,991,024

TOWN 144,476

PROPERTY TAXPAYER'S BILL OF RIGHTS

The Total Assessed Value of this property is: The Uniform Percentage of Value used to establish assessments in your municipality was:

The assessor estimates the Full Market Value of this property as of July 1, 2012 was:

If you feel your assessment is too high, you have the right to seek a reduction in the future. For further information, please talk to your assessor or go to www.cattco.org/real_property. Please note that the period for filing complaints

on the above assessment has passed.

Town Clerk/Tax Collector Office has been moved to the

Value Tax Purpose Full Value Estimate Value Exemption Exemption Tax Purpose Full Value Estimate

PROPERTY TAXES		% Change From	Taxable Assessed Value or Units	Rates per \$1000				
Taxing Purpose	Total Tax Levy	Prior Year		or per Unit	Tax Amount			
County Tax - 2014	1,022,579	5.0	73,200.00	13.406789	981.38			
Medicaid	600,078	-2.0	73,200.00	7.867488	575.90			
Town Tax - 2014	414,872	36.5	73,200.00	5.419489	396.71			
West Valley Fire TOTAL	167,093	0.0	73,200.00	2.094571	153.32			
If 65 or over, and this is your primary residence, you may be								
eligible for a Sr. Citizen exemption. You must apply by 3/1.								
For more information, call your assessor at 716/942-6016								

Property description(s): 43/50 06 06

Front of the building. Please use front door.

renaity/interest	Amount	1 otal Due
0.00	2,107.31	2,107.31
21.07	2,107.31	2,128.38
42.15	2,107.31	2,149.46
	0.00 21.07	21.07 2,107.31

TOTAL TAXES DUE

\$2,107.31

Apply For Third Party Notification By: 11/30/2014

CHECK BOX [] AND RETURN ENTIRE BILL FOR RECEIPT

Bill No. 000921 2014 TOWN & COUNTY TAXES 042200 20.001-1-10 RECEIVER'S STUB Ashford Town of: Pay By: 01/31/2014 Bank Code 017 0.00 2.107.31 2.107.31 School: West Valley Central 02/28/2014 21.07 2,107.31 2,128.38 Property Address: 5404 Riley Rd TOTAL TAXES DUE 03/31/2014 2,107.31 2,149.46 42.15 \$2,107.31

Nicholson Joseph M 5054 Riley Rd West Valley, NY 14171



* For Fiscal Year 01/01/2014 to 12/31/2014

* Warrant Date 12/11/2013

Bill No. Sequence No.

000923

Page No.

1318 1 of 1

MAKE CHECKS PAYABLE TO:

Patricia R Dashnaw, Tax Coll PO Box 306

716-942-6016 ext 8

West Valley, NY 14171

TO PAY IN PERSON

Ashford Community Center 9377 Route 240 West Valley Jan Tu/Th 8-5 W 5-7 Sat 9-11 Feb Tu 8-2 Th 12-5 Mar Tu 8-2 Th 12-5

Nietopski Bradlev M 5311 Felton Hill Rd West Valley, NY 14171

SWIS S/B/L ADDRESS & LEGAL DESCRIPTION & CK DIGIT

20.004-1-37.1 042200 Address: 5311 Felton Hill Rd

Town of: Ashford

West Valley Central School:

NYS Tax & Finance School District Code:

80,700

62.00

130.161

210 - 1 Family Res Roll Sect. 1

Parcel Acreage: 7.93 Account No. 0912 **Bank Code** 017

Estimated State Aid:

CNTY 19,991,024

TOWN 144,476

PROPERTY TAXPAYER'S BILL OF RIGHTS

Town Clerk/Tax Collector Office has been moved to the

Front of the building. Please use front door.

The Total Assessed Value of this property is: The Uniform Percentage of Value used to establish assessments in your municipality was: The assessor estimates the Full Market Value of this property as of July 1, 2012 was:

If you feel your assessment is too high, you have the right to seek a reduction in the future. For further information, please talk to your assessor or go to www.cattco.org/real_property. Please note that the period for filing complaints on the above assessment has passed.

Value Tax Purpose Full Value Estimate Exemption Exemption Value Tax Purpose Full Value Estimate

PROPERTY TAXES			% Change From	Taxable Assessed Value or Units	Rates per \$1000		
Taxing Purpose	<u>To</u>	otal Tax Levy	Prior Year	7 man of 125505500 (man of 0 min)	or per Unit	Tax Amount	
County Tax - 2014		1,022,579	5.0	80,700.00	13.406789	1,081.93	
Medicaid		600,078	-2.0	80,700.00	7.867488	634.91	
Town Tax - 2014		414,872	36.5	80,700.00	5.419489	437.35	
West Valley Fire TO	OTAL	167,093	0.0	80,700.00	2.094571	169.03	
If 65 or over, and this is your primary residence, you may be							
eligible for a Sr. Citizen exemption. You must apply by 3/1.							
For more information, call your assessor at 716/942-6016							

FF 1240.00 Property description(s): 15 05 06 PENALTY SCHEDULE Penalty/Interest Amount **Total Due** Due By: 01/31/2014 0.00 2,323,22 2,323.22 02/28/2014 2,323.22 2,346.45 23.23 03/31/2014 46.46 2,323.22 2,369.68

TOTAL TAXES DUE

\$2,323.22

Apply For Third Party Notification By: 11/30/2014

CHECK BOX [] AND RETURN ENTIRE BILL FOR RECEIPT

Bill No. 000923 2014 TOWN & COUNTY TAXES 042200 20.004-1-37.1 RECEIVER'S STUB Ashford Town of: Pay By: 01/31/2014 Bank Code 017 0.00 2,323,22 2,323,22 School: West Valley Central 02/28/2014 23.23 2,323.22 2,346.45 Property Address: 5311 Felton Hill Rd TOTAL TAXES DUE 03/31/2014 46.46 2,323.22 2,369.68 \$2,323.22

Nietopski Bradley M 5311 Felton Hill Rd West Valley, NY 14171



* For Fiscal Year 01/01/2014 to 12/31/2014

* Warrant Date 12/11/2013

Bill No. Sequence No.

000925 1319

Roll Sect. 1

Page No.

1 of 1

MAKE CHECKS PAYABLE TO:

Patricia R Dashnaw, Tax Coll PO Box 306

West Valley, NY 14171

716-942-6016 ext 8

TO PAY IN PERSON

Ashford Community Center 9377 Route 240 West Valley Jan Tu/Th 8-5 W 5-7 Sat 9-11

Feb Tu 8-2 Th 12-5 Mar Tu 8-2 Th 12-5

Noto Mark P Gersitz Sondra D 6827 Peters Rd Springville, NY 14141 SWIS S/B/L ADDRESS & LEGAL DESCRIPTION & CK DIGIT

10.004-1-48.4 042200 Address: 6827 Peters Rd

Town of: Ashford

Griffith Institute School:

NYS Tax & Finance School District Code:

240 - Rural res Parcel Acreage: 49.00

Account No.

Bank Code 017

CNTY 19,991,024 **Estimated State Aid:** 79,200

62.00

127,742

TOWN 144,476

PROPERTY TAXPAYER'S BILL OF RIGHTS

The Total Assessed Value of this property is:

The Uniform Percentage of Value used to establish assessments in your municipality was: The assessor estimates the Full Market Value of this property as of July 1, 2012 was:

If you feel your assessment is too high, you have the right to seek a reduction in the future. For further information, please talk to your assessor or go to www.cattco.org/real_property. Please note that the period for filing complaints

on the above assessment has passed.

Town Clerk/Tax Collector Office has been moved to the

Front of the building. Please use front door.

Value Tax Purpose Full Value Estimate Exemption Exemption Value Tax Purpose Full Value Estimate

PROPERTY TAXES			% Change From	Taxable Assessed Value or Units	Rates per \$1000			
Taxing Purpose	Tota	al Tax Levy	Prior Year		or per Unit	Tax Amount		
County Tax - 2014		1,022,579	5.0	79,200.00	13.406789	1,061.82		
Medicaid		600,078	-2.0	79,200.00	7.867488	623.11		
Town Tax - 2014		414,872	36.5	79,200.00	5.419489	429.22		
West Valley Fire To	OTAL	167,093	0.0	79,200.00	2.094571	165.89		
If 65 or over, and this is your primary residence, you may be								
eligible for a Sr. Citizen exemption. You must apply by 3/1.								
For more information, call your assessor at 716/942-6016								

PENALTY SCHEDULE	Penalty/Interest	Amount	Total Due	TOTAL TAXES DUE
Due By: 01/31/2014	0.00	2,280.04	2,280.04	IUIAL IAXES DUE
02/28/2014	22.80	2,280.04	2,302.84	
03/31/2014	45.60	2 280 04	2 325 64	

\$2,280.04

Apply For Third Party Notification By: 11/30/2014

CHECK BOX [] AND RETURN ENTIRE BILL FOR RECEIPT

Bill No. 000925 2014 TOWN & COUNTY TAXES 042200 10.004-1-48.4 RECEIVER'S STUB Ashford Town of: Pay By: 01/31/2014 Bank Code 017 0.00 2,280.04 2,280.04 School: Griffith Institute 02/28/2014 22.80 2,280.04 2,302.84 Property Address: TOTAL TAXES DUE 6827 Peters Rd 03/31/2014 45.60 2,280.04 2,325.64 \$2,280.04

Noto Mark P Gersitz Sondra D 6827 Peters Rd Springville, NY 14141



* For Fiscal Year 01/01/2014 to 12/31/2014

* Warrant Date 12/11/2013

Bill No. Sequence No. Page No.

000933

1320 1 of 1

MAKE CHECKS PAYABLE TO:

Patricia R Dashnaw, Tax Coll PO Box 306

West Valley, NY 14171

716-942-6016 ext 8

TO PAY IN PERSON

Ashford Community Center 9377 Route 240 West Valley Jan Tu/Th 8-5 W 5-7 Sat 9-11

Feb Tu 8-2 Th 12-5 Mar Tu 8-2 Th 12-5

Nunweiler David A 320 Mill St

Springville, NY 14141

SWIS S/B/L ADDRESS & LEGAL DESCRIPTION & CK DIGIT

28.004-2-13 042200 Address: 8938 Us Rte 219

Town of: Ashford

West Valley Central School:

NYS Tax & Finance School District Code:

32,400

62.00

52.258

210 - 1 Family Res Roll Sect. 1

Parcel Acreage: 5.80 Account No. 0033 **Bank Code** 017

Estimated State Aid:

CNTY 19,991,024

TOWN 144,476

PROPERTY TAXPAYER'S BILL OF RIGHTS

The Total Assessed Value of this property is:

The Uniform Percentage of Value used to establish assessments in your municipality was: The assessor estimates the Full Market Value of this property as of July 1, 2012 was:

If you feel your assessment is too high, you have the right to seek a reduction in the future. For further information, please talk to your assessor or go to www.cattco.org/real_property. Please note that the period for filing complaints

on the above assessment has passed.

Value Tax Purpose Full Value Estimate Value Exemption Exemption Tax Purpose Full Value Estimate

PROPERTY TAXES	PROPERTY TAXES		% Change From	Taxable Assessed Value or Units	Rates per \$1000		
Taxing Purpose		Total Tax Levy	Prior Year		or per Unit	Tax Amount	
County Tax - 2014		1,022,579	5.0	32,400.00	13.406789	434.38	
Medicaid		600,078	-2.0	32,400.00	7.867488	254.91	
Town Tax - 2014		414,872	36.5	32,400.00	5.419489	175.59	
West Valley Fire TO	OTAL	167,093	0.0	32,400.00	2.094571	67.86	
If 65 or over, and this is your primary residence, you may be							
eligible for a Sr. Citizen e	exemption Yo	ou must apply by 3/1.					

For more information, call your assessor at 716/942-6016 Town Clerk/Tax Collector Office has been moved to the Front of the building. Please use front door.

Property description(s): 44 05 06

PENALTY SCHEDULE	Penalty/Interest	Amount	<u>nt Total Due</u>		
Due By: 01/31/2014	0.00	932.74	932.74	TO	
02/28/2014	9.33	932.74	942.07		
03/31/2014	18.65	932.74	951.39		

TAL TAXES DUE

\$932.74

Apply For Third Party Notification By: 11/30/2014

CHECK BOX [] AND RETURN ENTIRE BILL FOR RECEIPT

Bill No. 000933 2014 TOWN & COUNTY TAXES 042200 28.004-2-13 RECEIVER'S STUB Ashford Town of: Pay By: 01/31/2014 Bank Code 017 0.00 932.74 932.74 School: West Valley Central 02/28/2014 9.33 932.74 942.07 Property Address: 8938 Us Rte 219 TOTAL TAXES DUE 03/31/2014 18.65 932.74 951.39 \$932.74

Nunweiler David A 320 Mill St Springville, NY 14141



* For Fiscal Year 01/01/2014 to 12/31/2014

* Warrant Date 12/11/2013

Bill No. Sequence No.

000947

Page No.

1321 1 of 1

MAKE CHECKS PAYABLE TO:

Patricia R Dashnaw, Tax Coll PO Box 306

West Valley, NY 14171

716-942-6016 ext 8

TO PAY IN PERSON

Ashford Community Center 9377 Route 240 West Valley Jan Tu/Th 8-5 W 5-7 Sat 9-11 Feb Tu 8-2 Th 12-5

Feb Tu 8-2 Th 12-5 Mar Tu 8-2 Th 12-5

Ortega Laura J 5363 Depot St West Valley, NY 14171

SWIS S/B/L ADDRESS & LEGAL DESCRIPTION & CK DIGIT

042200 29.011-2-4 Address: 5363 Depot St **Town of:** Ashford

School: West Valley Central

NYS Tax & Finance School District Code:

49,500

62.00

79,839

210 - 1 Family Res **Roll Sect.** 1 **Parcel Dimensions:** 66.00 X 365.00

Account No. 0694 **Bank Code** 017

Estimated State Aid:

CNTY 19,991,024

TOWN 144,476

PROPERTY TAXPAYER'S BILL OF RIGHTS

The Total Assessed Value of this property is:

The **Uniform Percentage of Value** used to establish assessments in your municipality was:

The assessor estimates the **Full Market Value** of this property **as of July 1, 2012 was:**

If you feel your assessment is too high, you have the right to seek a reduction in the future. For further information, please talk to your assessor or go to www.cattco.org/real_property. Please note that the period for filing complaints

on the above assessment has passed.

<u>Exemption</u> <u>Value Tax Purpose</u> <u>Full Value Estimate</u> <u>Exemption</u> <u>Value Tax Purpose</u> <u>Full Value Estimate</u>

PROPERTY TAXES <u>Taxing Purpose</u>	Total Tax Levy	% Change From <u>Prior Year</u>	Taxable Assessed Value or Units	Rates per \$1000 or per Unit	Tax Amount
County Tax - 2014	1,022,579	5.0	49,500.00	13.406789	663.64
Medicaid	600,078	-2.0	49,500.00	7.867488	389.44
Town Tax - 2014	414,872	36.5	49,500.00	5.419489	268.26
West Valley Fire TO	TAL 167,093	0.0	49,500.00	2.094571	103.68
West Valley Light TO	TAL 9,239	0.0	49,500.00	.743235	36.79
If 65 or over, and this is you	ar primary residence, you may be				

eligible for a Sr. Citizen exemption. You must apply by 3/1. For more information, call your assessor at 716/942-6016 Town Clerk/Tax Collector Office has been moved to the Front of the building. Please use front door.

Property description(s): 14 05 06

Penaity/Interest	Amount	<u> 1 otai Due</u>	
0.00	1,461.81	1,461.81	
14.62	1,461.81	1,476.43	
29.24	1,461.81	1,491.05	
	0.00 14.62	14.62 1,461.81	0.00 1,461.81 1,461.81 14.62 1,461.81 1,476.43

TOTAL TAXES DUE

\$1,461.81

Apply For Third Party Notification By: 11/30/2014

Taxes paid by _____CA CH

CHECK BOX [] AND RETURN ENTIRE BILL FOR RECEIPT

Bill No. 000947 2014 TOWN & COUNTY TAXES 042200 RECEIVER'S STUB 29.011-2-4 Ashford Town of: Pay By: 01/31/2014 Bank Code 017 0.00 1.461.81 1.461.81 School: West Valley Central 02/28/2014 14.62 1,461.81 1,476.43 Property Address: 5363 Depot St TOTAL TAXES DUE 03/31/2014 29.24 1,461.81 1,491.05 \$1,461.81

Ortega Laura J 5363 Depot St West Valley, NY 14171



* For Fiscal Year 01/01/2014 to 12/31/2014

* Warrant Date 12/11/2013

Bill No. Sequence No.

000952

Roll Sect. 1

1322

Page No. 1 of 1

MAKE CHECKS PAYABLE TO:

Patricia R Dashnaw, Tax Coll

PO Box 306

West Valley, NY 14171

716-942-6016 ext 8

TO PAY IN PERSON

Ashford Community Center 9377 Route 240 West Valley Jan Tu/Th 8-5 W 5-7 Sat 9-11

Feb Tu 8-2 Th 12-5 Mar Tu 8-2 Th 12-5

Palczewski Stanley J 10677 Autumn View Tr West Valley, NY 14171

SWIS S/B/L ADDRESS & LEGAL DESCRIPTION & CK DIGIT

10.004-1-73 042200

Address: 10677 Autumn View Trl

Town of: Ashford

Griffith Institute School:

NYS Tax & Finance School District Code:

89,900

62.00

145,000

210 - 1 Family Res

Parcel Acreage: 2.99 Account No. 0963 **Bank Code** 017

Estimated State Aid:

CNTY 19,991,024

TOWN 144,476

PROPERTY TAXPAYER'S BILL OF RIGHTS

The Total Assessed Value of this property is:

The Uniform Percentage of Value used to establish assessments in your municipality was: The assessor estimates the Full Market Value of this property as of July 1, 2012 was:

If you feel your assessment is too high, you have the right to seek a reduction in the future. For further information, please talk to your assessor or go to www.cattco.org/real_property. Please note that the period for filing complaints

on the above assessment has passed.

<u>Exemption</u>	<u>Value</u> <u>Tax Purpose</u> <u>Full</u>	Value Estimate	<u>Exemption</u>	Value	Tax Purpose	Full V	Value Estimate
Wvet C/t	7,440 COUNTY/TOWN	12,000	Dvet C/t	17,98	0 COUNTY/TOW	N	29,000

PROPERTY TAXES Taxing Purpose	<u>S</u>	Total Tax Levy	% Change From <u>Prior Year</u>	Taxable Assessed Value or Units	Rates per \$1000 or per Unit	Tax Amount
County Tax - 2014		1,022,579	5.0	64,480.00	13.406789	864.47
Medicaid		600,078	-2.0	64,480.00	7.867488	507.30
Town Tax - 2014		414,872	36.5	64,480.00	5.419489	349.45
West Valley Fire	TOTAL	167,093	0.0	89,900.00	2.094571	188.30
If 65 or over, and this	is your prima	ary residence, you may be				
eligible for a Sr. Citiz	en exemption	. You must apply by 3/1.				
For more information, call your assessor at 716/942-6016						
Town Clerk/Tax Collector Office has been moved to the						
Front of the building.	Please use fro	ont door.				

Property description(s): 74 06 06

renaity/interest	Amount	1 otai Due	7	
0.00	1,909.52	1,909.52	T	
19.10	1,909.52	1,928.62		
38.19	1,909.52	1,947.71		
	0.00 19.10	0.00 1,909.52 19.10 1,909.52	0.00 1,909.52 1,909.52 19.10 1,909.52 1,928.62	

TOTAL TAXES DUE

\$1,909.52

Apply For Third Party Notification By: 11/30/2014

CHECK BOX [] AND RETURN ENTIRE BILL FOR RECEIPT

Bill No. 000952 2014 TOWN & COUNTY TAXES 042200 10.004-1-73 RECEIVER'S STUB Ashford Town of: 1.909.52 Bank Code 017 Pay By: 01/31/2014 0.00 1.909.52 School: Griffith Institute 02/28/2014 19.10 1,909.52 1,928.62 Property Address: TOTAL TAXES DUE 10677 Autumn View Trl 03/31/2014 38.19 1,909.52 1,947.71 \$1,909.52

Palczewski Stanley J 10677 Autumn View Tr West Valley, NY 14171



* For Fiscal Year 01/01/2014 to 12/31/2014

* Warrant Date 12/11/2013

Bill No. Sequence No.

000953

Roll Sect. 1

1323

Page No. 1 of 1

MAKE CHECKS PAYABLE TO:

Patricia R Dashnaw, Tax Coll PO Box 306

West Valley, NY 14171

716-942-6016 ext 8

TO PAY IN PERSON

Ashford Community Center 9377 Route 240 West Valley Jan Tu/Th 8-5 W 5-7 Sat 9-11

Feb Tu 8-2 Th 12-5 Mar Tu 8-2 Th 12-5

Panepinto Charles 10596 Rock Springs Rd West Valley, NY 14171 SWIS S/B/L ADDRESS & LEGAL DESCRIPTION & CK DIGIT

10.004-1-77.1 042200

Address: 10596 Rock Springs Rd

Town of: Ashford

Griffith Institute School:

NYS Tax & Finance School District Code:

77,900

62.00

270 - Mfg housing

Parcel Acreage: 54.20 Account No. 0960 **Bank Code** 017

Estimated State Aid:

CNTY 19,991,024

TOWN 144,476

PROPERTY TAXPAYER'S BILL OF RIGHTS

The Total Assessed Value of this property is:

The Uniform Percentage of Value used to establish assessments in your municipality was:

The assessor estimates the Full Market Value of this property as of July 1, 2012 was:

125,645 If you feel your assessment is too high, you have the right to seek a reduction in the future. For further information, please talk to your assessor or go to www.cattco.org/real_property. Please note that the period for filing complaints

on the above assessment has passed.

Value Tax Purpose Full Value Estimate Value Exemption Exemption Tax Purpose Full Value Estimate

PROPERTY TAXES		% Change From	Taxable Assessed Value or Units	Rates per \$1000		
Taxing Purpose	Total Tax Levy	Prior Year		or per Unit	Tax Amount	
County Tax - 2014	1,022,579	5.0	77,900.00	13.406789	1,044.39	
Medicaid	600,078	-2.0	77,900.00	7.867488	612.88	
Town Tax - 2014	414,872	36.5	77,900.00	5.419489	422.18	
West Valley Fire TOTAL	167,093	0.0	77,900.00	2.094571	163.17	
If 65 or over, and this is your primar	y residence, you may be					
eligible for a Sr. Citizen exemption	Vou must apply by 3/1					

eligible for a Sr. Citizen exemption. You must apply by 3/1. For more information, call your assessor at 716/942-6016 Town Clerk/Tax Collector Office has been moved to the Front of the building. Please use front door.

Property description(s): 69 06 06

PENALTY SCHEDULE	Penalty/Interest	Amount	Total Due	TOTA
Due By: 01/31/2014	0.00	2,242.62	2,242.62	TOTA
02/28/2014	22.43	2,242.62	2,265.05	
03/31/2014	44.85	2,242.62	2,287.47	

AL TAXES DUE \$2,242.62

Apply For Third Party Notification By: 11/30/2014

CHECK BOX [] AND RETURN ENTIRE BILL FOR RECEIPT

Bill No. 000953 2014 TOWN & COUNTY TAXES 042200 10.004-1-77.1 RECEIVER'S STUB Ashford Town of: Pay By: 01/31/2014 Bank Code 017 0.00 2,242,62 2,242,62 School: Griffith Institute 02/28/2014 22.43 2,242.62 2,265.05 Property Address: TOTAL TAXES DUE 10596 Rock Springs Rd 03/31/2014 44.85 2.242.62 2,287.47 \$2,242.62

Panepinto Charles 10596 Rock Springs Rd West Valley, NY 14171



* For Fiscal Year 01/01/2014 to 12/31/2014

* Warrant Date 12/11/2013

Bill No. Sequence No.

000962

Page No.

1324 1 of 1

MAKE CHECKS PAYABLE TO:

Patricia R Dashnaw, Tax Coll PO Box 306

West Valley, NY 14171

716-942-6016 ext 8

TO PAY IN PERSON

Ashford Community Center 9377 Route 240 West Valley Jan Tu/Th 8-5 W 5-7 Sat 9-11

Feb Tu 8-2 Th 12-5 Mar Tu 8-2 Th 12-5

Parish H Michael

Parish Balcerzak Barbara R

9338 Route 240

West Valley, NY 14171

SWIS S/B/L ADDRESS & LEGAL DESCRIPTION & CK DIGIT

29.011-2-45 042200

Address: 9338 Nys Rte 240

Town of: Ashford

School: West Valley Central

NYS Tax & Finance School District Code:

77,500

62.00

125,000

210 - 1 Family Res Roll Sect. 1

Parcel Acreage: 0.30 Account No. 0416

Bank Code 017

Estimated State Aid:

CNTY 19,991,024

TOWN 144,476

PROPERTY TAXPAYER'S BILL OF RIGHTS

The Total Assessed Value of this property is:

The Uniform Percentage of Value used to establish assessments in your municipality was:

The assessor estimates the Full Market Value of this property as of July 1, 2012 was:

If you feel your assessment is too high, you have the right to seek a reduction in the future. For further information, please talk to your assessor or go to www.cattco.org/real_property. Please note that the period for filing complaints

on the above assessment has passed.

Value Tax Purpose Full Value Estimate Value Exemption Exemption Tax Purpose Full Value Estimate

PROPERTY TAXES <u>Taxing Purpose</u>	Total Tax Levy	% Change From <u>Prior Year</u>	Taxable Assessed Value or Units	Rates per \$1000 or per Unit	Tax Amount
County Tax - 2014	1,022,579	5.0	77,500.00	13.406789	1,039.03
Medicaid	600,078	-2.0	77,500.00	7.867488	609.73
Town Tax - 2014	414,872	36.5	77,500.00	5.419489	420.01
West Valley Fire TOTAL	167,093	0.0	77,500.00	2.094571	162.33
West Valley Light TOTAL	9,239	0.0	77,500.00	.743235	57.60
If 65 or over, and this is your primar	v residence, vou may be				

eligible for a Sr. Citizen exemption. You must apply by 3/1. For more information, call your assessor at 716/942-6016 Town Clerk/Tax Collector Office has been moved to the Front of the building. Please use front door.

Property description(s): 14 05 06

PENALTY SCHEDULE	Penalty/Interest	Amount	Total Due	TOTAL TAVECDIE
Due By: 01/31/2014	0.00	2,288.70	2,288.70	TOTAL TAXES DUE
02/28/2014	22.89	2,288.70	2,311.59	
03/31/2014	45.77	2,288.70	2,334.47	

\$2,288.70

\$2,288.70

Apply For Third Party Notification By: 11/30/2014

CHECK BOX [] AND RETURN ENTIRE BILL FOR RECEIPT

Bill No. 000962 2014 TOWN & COUNTY TAXES 042200 29.011-2-45 RECEIVER'S STUB Ashford Town of: Pay By: 01/31/2014 Bank Code 017 0.00 2,288,70 2,288,70 School: West Valley Central 02/28/2014 22.89 2,288.70 2,311.59 Property Address: 9338 Nys Rte 240 TOTAL TAXES DUE 03/31/2014 45.77 2,288.70 2.334.47

Parish H Michael Parish Balcerzak Barbara R 9338 Route 240 West Valley, NY 14171



* For Fiscal Year 01/01/2014 to 12/31/2014

* Warrant Date 12/11/2013

Bill No. Sequence No. Page No.

000970

1325 1 of 1

MAKE CHECKS PAYABLE TO:

Patricia R Dashnaw, Tax Coll PO Box 306

West Valley, NY 14171

716-942-6016 ext 8

TO PAY IN PERSON

Ashford Community Center 9377 Route 240 West Valley Jan Tu/Th 8-5 W 5-7 Sat 9-11

Feb Tu 8-2 Th 12-5 Mar Tu 8-2 Th 12-5

Perkins Darlene A 9216 Rte 240 West Valley, NY 14171

SWIS S/B/L ADDRESS & LEGAL DESCRIPTION & CK DIGIT

29.011-2-24 042200

Address: 9216 Nys Rte 240

Town of: Ashford

School: West Valley Central

NYS Tax & Finance School District Code:

63,900

62.00

210 - 1 Family Res Roll Sect. 1 **Parcel Dimensions:** 120.00 X 140.00

Account No. 0071 **Bank Code** 017

Estimated State Aid:

CNTY 19,991,024

TOWN 144,476

PROPERTY TAXPAYER'S BILL OF RIGHTS

The Total Assessed Value of this property is:

The Uniform Percentage of Value used to establish assessments in your municipality was: The assessor estimates the Full Market Value of this property as of July 1, 2012 was:

103.065 If you feel your assessment is too high, you have the right to seek a reduction in the future. For further information, please talk to your assessor or go to www.cattco.org/real_property. Please note that the period for filing complaints

on the above assessment has passed.

Town Clerk/Tax Collector Office has been moved to the

Front of the building. Please use front door.

Exemption	Value	Tax Purpose	Full Value Estimate	Exemption	Value	Tax Purpose	Full Value Estimate
Exchiption	v aruc	Tux Turpose	I dii value Estillate	Excliption	v aruc	Tax Turpose	Tull value Estillate

PROPERTY TAXES Taxing Purpose		Total Tax Levy	% Change From <u>Prior Year</u>	Taxable Assessed Value or Units	Rates per \$1000 or per Unit	Tax Amount	
County Tax - 2014		1,022,579	5.0	63,900.00	13.406789	856.69	
Medicaid		600,078	-2.0	63,900.00	7.867488	502.73	
Town Tax - 2014		414,872	36.5	63,900.00	5.419489	346.31	
West Valley Fire	TOTAL	167,093	0.0	63,900.00	2.094571	133.84	
West Valley Light	TOTAL	9,239	0.0	63,900.00	.743235	47.49	
If 65 or over, and this is your primary residence, you may be							
eligible for a Sr. Citizen exemption. You must apply by 3/1.							
For more information, call your assessor at 716/942-6016							

Property description(s): 13 05 06

PENALTY SCHEDULE	renaity/interest	Amount	1 otal Due
Due By: 01/31/2014	0.00	1,887.06	1,887.06
02/28/2014	18.87	1,887.06	1,905.93
03/31/2014	37.74	1,887.06	1,924.80

TOTAL TAXES DUE

\$1,887.06

Apply For Third Party Notification By: 11/30/2014

CHECK BOX [] AND RETURN ENTIRE BILL FOR RECEIPT

Bill No. 000970 2014 TOWN & COUNTY TAXES 042200 29.011-2-24 RECEIVER'S STUB Ashford Town of: Pay By: 01/31/2014 Bank Code 017 0.00 1.887.06 1.887.06 School: West Valley Central 02/28/2014 18.87 1,887.06 1,905.93 Property Address: 9216 Nys Rte 240 TOTAL TAXES DUE 03/31/2014 37.74 1,887.06 1,924.80 \$1,887.06

Perkins Darlene A 9216 Rte 240 West Valley, NY 14171



* For Fiscal Year 01/01/2014 to 12/31/2014

* Warrant Date 12/11/2013

Bill No. Sequence No.

Page No.

000973

1326 1 of 1

MAKE CHECKS PAYABLE TO:

Patricia R Dashnaw, Tax Coll PO Box 306

West Valley, NY 14171

716-942-6016 ext 8

TO PAY IN PERSON

Ashford Community Center 9377 Route 240 West Valley Jan Tu/Th 8-5 W 5-7 Sat 9-11 Feb Tu 8-2 Th 12-5

Mar Tu 8-2 Th 12-5

Perkins Donald Jav 5679 Thornwood Dr West Valley, NY 14171

SWIS S/B/L ADDRESS & LEGAL DESCRIPTION & CK DIGIT

20.003-1-9.4 042200

Address: 5679 Thornwood Dr

Town of: Ashford

West Valley Central School:

NYS Tax & Finance School District Code:

68,100

62.00

109.839

210 - 1 Family Res Roll Sect. 1

Parcel Acreage: 3.35 Account No. 1445 **Bank Code** 017

Estimated State Aid:

CNTY 19,991,024

TOWN 144,476

PROPERTY TAXPAYER'S BILL OF RIGHTS

The Total Assessed Value of this property is:

Town Clerk/Tax Collector Office has been moved to the

Front of the building. Please use front door.

The Uniform Percentage of Value used to establish assessments in your municipality was:

The assessor estimates the Full Market Value of this property as of July 1, 2012 was:

If you feel your assessment is too high, you have the right to seek a reduction in the future. For further information, please talk to your assessor or go to www.cattco.org/real_property. Please note that the period for filing complaints on the above assessment has passed.

Value Tax Purpose Full Value Estimate Value Exemption Exemption Tax Purpose Full Value Estimate

PROPERTY TAXES		% Change Fr	om Taxable Assessed Value or U	nits Rates per \$1000			
Taxing Purpose	Total Tax	<u> Levy</u> <u>Prior Year</u>		or per Unit	Tax Amount		
County Tax - 2014	1,0	22,579 5.0	68,100.00	13.406789	913.00		
Medicaid	6	00,078 -2.0	68,100.00	7.867488	535.78		
Town Tax - 2014	4	14,872 36.5	68,100.00	5.419489	369.07		
West Valley Fire TO	OTAL 1	67,093 0.0	68,100.00	2.094571	142.64		
If 65 or over, and this is your primary residence, you may be							
eligible for a Sr. Citizen exemption. You must apply by 3/1.							
For more information, call your assessor at 716/942-6016							

PENALTY SCHEDULE	Penalty/Interest	Amount	Total Due	TOTAL TAXES DUE
Due By: 01/31/2014	0.00	1,960.49	1,960.49	TOTAL TAXES DUE
02/28/2014	19.60	1,960.49	1,980.09	
03/31/2014	30.21	1 960 49	1 999 70	

\$1,960.49

Apply For Third Party Notification By: 11/30/2014

CHECK BOX [] AND RETURN ENTIRE BILL FOR RECEIPT

Bill No. 000973 2014 TOWN & COUNTY TAXES 042200 20.003-1-9.4 RECEIVER'S STUB Ashford Town of: Pay By: 01/31/2014 Bank Code 017 0.00 1,960,49 1.960.49 School: West Valley Central 02/28/2014 19.60 1,960.49 1,980.09 Property Address: 5679 Thornwood Dr TOTAL TAXES DUE 03/31/2014 39.21 1,960.49 1,999.70 \$1,960.49

Perkins Donald Jay 5679 Thornwood Dr West Valley, NY 14171



* For Fiscal Year 01/01/2014 to 12/31/2014

* Warrant Date 12/11/2013

Bill No. Sequence No.

000977

Page No. 1 of 1

1327

MAKE CHECKS PAYABLE TO:

Patricia R Dashnaw, Tax Coll PO Box 306

West Valley, NY 14171

716-942-6016 ext 8

TO PAY IN PERSON

Ashford Community Center 9377 Route 240 West Valley Jan Tu/Th 8-5 W 5-7 Sat 9-11

Feb Tu 8-2 Th 12-5 Mar Tu 8-2 Th 12-5

Pfeffer Charles Pfeffer Michelle 5340 Depot St

West Valley, NY 14171

SWIS S/B/L ADDRESS & LEGAL DESCRIPTION & CK DIGIT

29.007-2-11 042200 Address: 5340 Depot St Town of: Ashford

School: West Valley Central

NYS Tax & Finance School District Code:

48,900

62.00

78.871

220 - 2 Family Res Roll Sect. 1 **Parcel Dimensions:** 66.00 X 310.00

Account No. 0577 **Bank Code** 017

Estimated State Aid:

CNTY 19,991,024

TOWN 144,476

PROPERTY TAXPAYER'S BILL OF RIGHTS

The Total Assessed Value of this property is:

The Uniform Percentage of Value used to establish assessments in your municipality was: The assessor estimates the Full Market Value of this property as of July 1, 2012 was:

If you feel your assessment is too high, you have the right to seek a reduction in the future. For further information, please talk to your assessor or go to www.cattco.org/real_property. Please note that the period for filing complaints on the above assessment has passed.

Value Tax Purpose Full Value Estimate Value Exemption Exemption Tax Purpose Full Value Estimate

PROPERTY TAXES <u>Taxing Purpose</u>		Total Tax Levy	% Change From <u>Prior Year</u>	Taxable Assessed Value or Units	Rates per \$1000 or per Unit	Tax Amount
County Tax - 2014		1,022,579	5.0	48,900.00	13.406789	655.59
Medicaid		600,078	-2.0	48,900.00	7.867488	384.72
Town Tax - 2014		414,872	36.5	48,900.00	5.419489	265.01
West Valley Fire	TOTAL	167,093	0.0	48,900.00	2.094571	102.42
West Valley Light	TOTAL	9,239	0.0	48,900.00	.743235	36.34
If 65 or over, and this is your primary residence, you may be						

For more information, call your assessor at 716/942-6016 Town Clerk/Tax Collector Office has been moved to the Front of the building. Please use front door.

eligible for a Sr. Citizen exemption. You must apply by 3/1.

Property description(s): 14 05 06

PENALTY SCHEDULE	Penalty/Interest	Amount	Total Due	TOTAL TAYES DIE
Due By: 01/31/2014	0.00	1,444.08	1,444.08	TOTAL TAXES DUE
02/28/2014	14.44	1,444.08	1,458.52	
03/31/2014	28.88	1,444.08	1,472.96	

\$1,444.08

Apply For Third Party Notification By: 11/30/2014

CHECK BOX [] AND RETURN ENTIRE BILL FOR RECEIPT

Bill No. 000977 2014 TOWN & COUNTY TAXES 042200 29.007-2-11 RECEIVER'S STUB Ashford Town of: Pay By: 01/31/2014 Bank Code 017 0.00 1,444.08 1,444.08 School: West Valley Central 02/28/2014 14.44 1,444.08 1,458.52 Property Address: 5340 Depot St TOTAL TAXES DUE 03/31/2014 28.88 1,444.08 1,472.96 \$1,444.08

Pfeffer Charles Pfeffer Michelle 5340 Depot St West Valley, NY 14171



* For Fiscal Year 01/01/2014 to 12/31/2014

* Warrant Date 12/11/2013

Bill No. Sequence No.

Page No.

000980 1328

1 of 1

MAKE CHECKS PAYABLE TO:

Patricia R Dashnaw, Tax Coll

PO Box 306 West Valley, NY 14171

716-942-6016 ext 8

TO PAY IN PERSON

Ashford Community Center 9377 Route 240 West Valley Jan Tu/Th 8-5 W 5-7 Sat 9-11

Feb Tu 8-2 Th 12-5 Mar Tu 8-2 Th 12-5

Pfeffer John A 9203 Route 240 West Valley, NY 14171 SWIS S/B/L ADDRESS & LEGAL DESCRIPTION & CK DIGIT

29.002-1-26.1 042200

Address: 9203 Nys Rte 240

Town of: Ashford

School: West Valley Central

NYS Tax & Finance School District Code:

71,200

62.00

114,839

210 - 1 Family Res Roll Sect. 1

Parcel Acreage: 8.80 Account No. 0353 **Bank Code** 017

Estimated State Aid:

CNTY 19,991,024

TOWN 144,476

PROPERTY TAXPAYER'S BILL OF RIGHTS

The Total Assessed Value of this property is:

The Uniform Percentage of Value used to establish assessments in your municipality was: The assessor estimates the Full Market Value of this property as of July 1, 2012 was:

If you feel your assessment is too high, you have the right to seek a reduction in the future. For further information, please talk to your assessor or go to www.cattco.org/real_property. Please note that the period for filing complaints on the above assessment has passed.

Value Tax Purpose Full Value Estimate Value Exemption Exemption Tax Purpose Full Value Estimate

PROPERTY TAXES <u>Taxing Purpose</u>	Total Tax Levy	% Change From <u>Prior Year</u>	Taxable Assessed Value or Units	Rates per \$1000 or per Unit	Tax Amount
County Tax - 2014	1,022,579	5.0	71,200.00	13.406789	954.56
Medicaid	600,078	-2.0	71,200.00	7.867488	560.17
Town Tax - 2014	414,872	36.5	71,200.00	5.419489	385.87
West Valley Fire TOTAL	167,093	0.0	71,200.00	2.094571	149.13
West Valley Light TOTAL	9,239	0.0	71,200.00	.743235	52.92
If 65 or over, and this is your prin	nary residence, you may be				
1: 11.1 C C C'	37 4 1 1 2/1				

eligible for a Sr. Citizen exemption. You must apply by 3/1. For more information, call your assessor at 716/942-6016 Town Clerk/Tax Collector Office has been moved to the Front of the building. Please use front door.

Property description(s): 13 06 06

PENALTY SCHEDULE	Penalty/Interest	Amount	Total Due	TOTAL TAVECDIE
Due By: 01/31/2014	0.00	2,102.65	2,102.65	TOTAL TAXES DUE
02/28/2014	21.03	2,102.65	2,123.68	
03/31/2014	42.05	2,102.65	2,144.70	

\$2,102.65

Apply For Third Party Notification By: 11/30/2014

CHECK BOX [] AND RETURN ENTIRE BILL FOR RECEIPT

Bill No. 000980 2014 TOWN & COUNTY TAXES 042200 29.002-1-26.1 RECEIVER'S STUB Ashford Town of: Pay By: 01/31/2014 Bank Code 017 0.00 2.102.65 2.102.65 School: West Valley Central 02/28/2014 21.03 2,102.65 2,123.68 Property Address: 9203 Nys Rte 240 TOTAL TAXES DUE 03/31/2014 42.05 2,102.65 2,144.70 \$2,102.65

Pfeffer John A 9203 Route 240 West Valley, NY 14171



* For Fiscal Year 01/01/2014 to 12/31/2014

* Warrant Date 12/11/2013

Bill No. Sequence No.

000981

Page No.

1329 1 of 1

MAKE CHECKS PAYABLE TO:

Patricia R Dashnaw, Tax Coll PO Box 306

West Valley, NY 14171

716-942-6016 ext 8

TO PAY IN PERSON

Ashford Community Center 9377 Route 240 West Valley Jan Tu/Th 8-5 W 5-7 Sat 9-11

Feb Tu 8-2 Th 12-5 Mar Tu 8-2 Th 12-5

Pfeffer John A 9687 Route 240 West Valley, NY 14171

SWIS S/B/L ADDRESS & LEGAL DESCRIPTION & CK DIGIT

29.002-1-27 042200 Address: Nys Rte 240 Town of: Ashford

School: West Valley Central

NYS Tax & Finance School District Code:

3,500

62.00

5,645

314 - Rural vac<10 Roll Sect. 1

Parcel Acreage: 3.19 Account No. 0351 **Bank Code** 017

Estimated State Aid:

CNTY 19,991,024

TOWN 144,476

PROPERTY TAXPAYER'S BILL OF RIGHTS

The Total Assessed Value of this property is:

The Uniform Percentage of Value used to establish assessments in your municipality was: The assessor estimates the Full Market Value of this property as of July 1, 2012 was:

If you feel your assessment is too high, you have the right to seek a reduction in the future. For further information, please talk to your assessor or go to www.cattco.org/real_property. Please note that the period for filing complaints

on the above assessment has passed.

Value Tax Purpose Full Value Estimate Value Exemption Exemption Tax Purpose Full Value Estimate

PROPERTY TAXES Taxing Purpose	<u>S</u>	<u>Total Tax Levy</u>	% Change From <u>Prior Year</u>	Taxable Assessed Value or Units	Rates per \$1000 or per Unit	Tax Amount	
County Tax - 2014		1,022,579	5.0	3,500.00	13.406789	46.92	
Medicaid		600,078	-2.0	3,500.00	7.867488	27.54	
Town Tax - 2014		414,872	36.5	3,500.00	5.419489	18.97	
West Valley Fire	TOTAL	167,093	0.0	3,500.00	2.094571	7.33	
West Valley Light	TOTAL	9,239	0.0	3,500.00	.743235	2.60	
If 65 or over, and this is your primary residence, you may be							
eligible for a Sr. Citizen exemption. You must apply by 3/1.							
For more information, call your assessor at 716/942-6016							

Property description(s): 13 05 06 NRF

Front of the building. Please use front door.

Town Clerk/Tax Collector Office has been moved to the

Penalty/Interest	<u>Amount</u>	Total Due
0.00	103.36	103.36
1.03	103.36	104.39
2.07	103.36	105.43
	0.00 1.03	0.00 103.36 1.03 103.36

TOTAL TAXES DUE

\$103.36

Apply For Third Party Notification By: 11/30/2014

CHECK BOX [] AND RETURN ENTIRE BILL FOR RECEIPT

Bill No. 000981 2014 TOWN & COUNTY TAXES 042200 29.002-1-27 RECEIVER'S STUB Ashford Town of: Pay By: 01/31/2014 Bank Code 017 0.00 103.36 103.36 School: West Valley Central 02/28/2014 1.03 103.36 104.39 Property Address: Nys Rte 240 TOTAL TAXES DUE 03/31/2014 103.36 105.43 2.07 \$103.36

Pfeffer John A 9687 Route 240 West Valley, NY 14171



* For Fiscal Year 01/01/2014 to 12/31/2014

* Warrant Date 12/11/2013

Bill No. Sequence No.

000991

Page No.

1330 1 of 1

MAKE CHECKS PAYABLE TO:

Patricia R Dashnaw, Tax Coll PO Box 306

West Valley, NY 14171

716-942-6016 ext 8

TO PAY IN PERSON

Ashford Community Center 9377 Route 240 West Valley Jan Tu/Th 8-5 W 5-7 Sat 9-11

Feb Tu 8-2 Th 12-5 Mar Tu 8-2 Th 12-5

Piscitelli Lois A Walgus Helene 10749 Rock Springs Rd West Valley, NY 14171

SWIS S/B/L ADDRESS & LEGAL DESCRIPTION & CK DIGIT

10.004-1-54 042200

Address: 10749 Rock Springs Rd

Town of: Ashford

Griffith Institute School:

NYS Tax & Finance School District Code:

55,000

62.00

88,710

270 - Mfg housing

Roll Sect. 1

Parcel Acreage:

3.39

Account No. 0938 **Bank Code** 017

Estimated State Aid:

CNTY 19,991,024

TOWN 144,476

PROPERTY TAXPAYER'S BILL OF RIGHTS

The Total Assessed Value of this property is:

The Uniform Percentage of Value used to establish assessments in your municipality was:

The assessor estimates the Full Market Value of this property as of July 1, 2012 was:

If you feel your assessment is too high, you have the right to seek a reduction in the future. For further information, please talk to your assessor or go to www.cattco.org/real_property. Please note that the period for filing complaints on the above assessment has passed.

Value Tax Purpose Full Value Estimate Value Exemption Exemption Tax Purpose Full Value Estimate

PROPERTY TAXES <u>Taxing Purpose</u>	<u>i</u>	Total Tax Levy	% Change From <u>Prior Year</u>	Taxable Assessed Value or Units	Rates per \$1000 or per Unit	Tax Amount
County Tax - 2014		1,022,579	5.0	55,000.00	13.406789	737.37
Medicaid		600,078	-2.0	55,000.00	7.867488	432.71
Town Tax - 2014		414,872	36.5	55,000.00	5.419489	298.07
West Valley Fire	TOTAL	167,093	0.0	55,000.00	2.094571	115.20
If 65 or over, and this is your primary residence, you may be						

03/31/2014

eligible for a Sr. Citizen exemption. You must apply by 3/1. For more information, call your assessor at 716/942-6016 Town Clerk/Tax Collector Office has been moved to the Front of the building. Please use front door.

Property description(s): 74 06 06 AUTUMN VIEW SUB LOT 17

PENALTY SCHEDULE	Penaity/Interest	Amount	Total Due
Due By: 01/31/2014	0.00	1,583.35	1,583.35
02/28/2014	15.83	1,583.35	1,599.18
03/31/2014	31.67	1,583.35	1,615.02

TOTAL TAXES DUE

\$1,583.35

\$1,583.35

Apply For Third Party Notification By: 11/30/2014

1,615.02

CHECK BOX [] AND RETURN ENTIRE BILL FOR RECEIPT

Bill No. 000991 2014 TOWN & COUNTY TAXES 042200 RECEIVER'S STUB 10.004-1-54 Pay By: 01/31/2014 Bank Code 017 0.00 1.583.35 1.583.35 02/28/2014 15.83 1,583.35 1,599.18 TOTAL TAXES DUE

31.67

Piscitelli Lois A Walgus Helene 10749 Rock Springs Rd West Valley, NY 14171

Town of:

School:

Property Address:

Ashford

Griffith Institute

10749 Rock Springs Rd



1,583.35

* For Fiscal Year 01/01/2014 to 12/31/2014

* Warrant Date 12/11/2013

Bill No. Sequence No.

000992 1331

Page No. 1 of 1

MAKE CHECKS PAYABLE TO:

Patricia R Dashnaw, Tax Coll

PO Box 306 West Valley, NY 14171

716-942-6016 ext 8

TO PAY IN PERSON

Ashford Community Center 9377 Route 240 West Valley Jan Tu/Th 8-5 W 5-7 Sat 9-11

Feb Tu 8-2 Th 12-5 Mar Tu 8-2 Th 12-5

Piwowarczyk Walter F Piwowarczyk Mary L

9376 Stady Rd West Valley, NY 14171 SWIS S/B/L ADDRESS & LEGAL DESCRIPTION & CK DIGIT

29.001-1-17.3 042200 Address: 9376 Stady Rd

Town of: Ashford

School: West Valley Central

NYS Tax & Finance School District Code:

136,700

220,484

62.00

210 - 1 Family Res Roll Sect. 1

Parcel Acreage: 9.85 Account No. 1507 **Bank Code** 017

Estimated State Aid:

CNTY 19,991,024

TOWN 144,476

PROPERTY TAXPAYER'S BILL OF RIGHTS

The Total Assessed Value of this property is:

The Uniform Percentage of Value used to establish assessments in your municipality was: The assessor estimates the Full Market Value of this property as of July 1, 2012 was:

If you feel your assessment is too high, you have the right to seek a reduction in the future. For further information, please talk to your assessor or go to www.cattco.org/real_property. Please note that the period for filing complaints

on the above assessment has passed.

Value Tax Purpose Full Value Estimate Value Exemption Exemption Tax Purpose Full Value Estimate

PROPERTY TAXES	<u>S</u>		% Change From	Taxable Assessed Value or Units	Rates per \$1000	
Taxing Purpose		Total Tax Levy	Prior Year		or per Unit	Tax Amount
County Tax - 2014		1,022,579	5.0	136,700.00	13.406789	1,832.71
Medicaid		600,078	-2.0	136,700.00	7.867488	1,075.49
Town Tax - 2014		414,872	36.5	136,700.00	5.419489	740.84
West Valley Fire	TOTAL	167,093	0.0	136,700.00	2.094571	286.33
If 65 or over, and this is your primary residence, you may be						

eligible for a Sr. Citizen exemption. You must apply by 3/1. For more information, call your assessor at 716/942-6016 Town Clerk/Tax Collector Office has been moved to the Front of the building. Please use front door.

Property description(s): 30-5-6

PENALTY SCHEDULE	Penalty/Interest	Amount	Total Due	TOTAL TAXEC DIE	42.025.25
Due By: 01/31/2014	0.00	3,935.37	3,935.37	TOTAL TAXES DUE	\$3,935.37
02/28/2014	39.35	3,935.37	3,974.72		
03/31/2014	78.71	3,935.37	4,014.08		

\$3,935.37

CHECK BOX [] AND RETURN ENTIRE BILL FOR RECEIPT

Bill No. 000992 2014 TOWN & COUNTY TAXES 042200 29.001-1-17.3 RECEIVER'S STUB Ashford Town of: Pay By: 01/31/2014 Bank Code 017 0.00 3.935.37 3.935.37 School: West Valley Central 02/28/2014 39.35 3,935.37 3,974.72 Property Address: 9376 Stady Rd TOTAL TAXES DUE 03/31/2014 78.71 4,014.08 3,935.37

Piwowarczyk Walter F Piwowarczyk Mary L 9376 Stady Rd West Valley, NY 14171



Apply For Third Party Notification By: 11/30/2014

* For Fiscal Year 01/01/2014 to 12/31/2014

* Warrant Date 12/11/2013

Bill No. Sequence No.

000999 1332

Page No. 1 of 1

MAKE CHECKS PAYABLE TO:

Patricia R Dashnaw, Tax Coll PO Box 306

West Valley, NY 14171

716-942-6016 ext 8

TO PAY IN PERSON

Ashford Community Center 9377 Route 240 West Valley Jan Tu/Th 8-5 W 5-7 Sat 9-11

Feb Tu 8-2 Th 12-5 Mar Tu 8-2 Th 12-5

Pogorzelski Kerry 10262 Dutch Hill Rd West Valley, NY 14171 SWIS S/B/L ADDRESS & LEGAL DESCRIPTION & CK DIGIT

19.002-1-21.2 042200

Address: 10262 Dutch Hill Rd

Town of: Ashford

Griffith Institute **School:**

NYS Tax & Finance School District Code:

240 - Rural res Roll Sect. 1

Parcel Acreage: 31.70

107,300

173.065

62.00

Account No. 1565 **Bank Code** 017

Estimated State Aid:

CNTY 19,991,024

TOWN 144,476

PROPERTY TAXPAYER'S BILL OF RIGHTS

The Total Assessed Value of this property is:

The Uniform Percentage of Value used to establish assessments in your municipality was: The assessor estimates the Full Market Value of this property as of July 1, 2012 was:

If you feel your assessment is too high, you have the right to seek a reduction in the future. For further information, please talk to your assessor or go to www.cattco.org/real_property. Please note that the period for filing complaints on the above assessment has passed.

Value Tax Purpose Full Value Estimate Value Exemption Exemption Tax Purpose Full Value Estimate

PROPERTY TAXES Taxing Purpose	Total Tax Levy	% Change From <u>Prior Year</u>	Taxable Assessed Value or Units	Rates per \$1000 or per Unit	Tax Amount
County Tax - 2014	1,022,579	5.0	107,300.00	13.406789	1,438.55
Medicaid	600,078	-2.0	107,300.00	7.867488	844.18
Town Tax - 2014	414,872	36.5	107,300.00	5.419489	581.51
West Valley Fire TOTAL	167,093	0.0	107,300.00	2.094571	224.75
If 65 or over, and this is your prima	ary residence, you may be				
-1:-:1-1- f C C:+:	V 2/1				

eligible for a Sr. Citizen exemption. You must apply by 3/1. For more information, call your assessor at 716/942-6016 Town Clerk/Tax Collector Office has been moved to the Front of the building. Please use front door.

Property description(s): 72/6/6

PENALTY SCHEDULE	Penalty/Interest	Amount	Total Due	TOTAL TAXECDIE
Due By: 01/31/2014	0.00	3,088.99	3,088.99	TOTAL TAXES DUE
02/28/2014	30.89	3,088.99	3,119.88	
03/31/2014	61.78	3,088.99	3,150.77	

\$3,088.99

\$3,088.99

Apply For Third Party Notification By: 11/30/2014

CHECK BOX [] AND RETURN ENTIRE BILL FOR RECEIPT

Bill No. 000999 2014 TOWN & COUNTY TAXES 042200 19.002-1-21.2 RECEIVER'S STUB Ashford Town of: Pay By: 01/31/2014 Bank Code 017 0.00 3.088.99 3.088.99 School: Griffith Institute 02/28/2014 30.89 3,088.99 3,119.88 Property Address: 10262 Dutch Hill Rd TOTAL TAXES DUE 03/31/2014 61.78 3,088.99 3,150.77

Pogorzelski Kerry 10262 Dutch Hill Rd West Valley, NY 14171



* For Fiscal Year 01/01/2014 to 12/31/2014

* Warrant Date 12/11/2013

Bill No. Sequence No.

001006

1333 1 of 1

Page No.

MAKE CHECKS PAYABLE TO:

TO PAY IN PERSON

Patricia R Dashnaw, Tax Coll

PO Box 306

West Valley, NY 14171

716-942-6016 ext 8

Ashford Community Center 9377 Route 240 West Valley Jan Tu/Th 8-5 W 5-7 Sat 9-11 Feb Tu 8-2 Th 12-5

Mar Tu 8-2 Th 12-5

Powell Kenneth U Powell Deborah 5010 Bigelow Rd West Valley, NY 14171 SWIS S/B/L ADDRESS & LEGAL DESCRIPTION & CK DIGIT

11.004-2-10.1 042200

Address: 5010 Bigelow Rd

Town of: Ashford

School: West Valley Central

NYS Tax & Finance School District Code:

81.000

62.00

130.645

210 - 1 Family Res Roll Sect. 1

Parcel Acreage: 9.90 Account No. 0304 **Bank Code** 017

Estimated State Aid:

CNTY 19,991,024

TOWN 144,476

PROPERTY TAXPAYER'S BILL OF RIGHTS

The Total Assessed Value of this property is:

Town Clerk/Tax Collector Office has been moved to the

Front of the building. Please use front door.

The Uniform Percentage of Value used to establish assessments in your municipality was:

The assessor estimates the Full Market Value of this property as of July 1, 2012 was:

If you feel your assessment is too high, you have the right to seek a reduction in the future. For further information, please talk to your assessor or go to www.cattco.org/real_property. Please note that the period for filing complaints on the above assessment has passed.

Value Tax Purpose Full Value Estimate Value Exemption Exemption Tax Purpose Full Value Estimate

PROPERTY TAXES	<u>s</u>		% Change From	Taxable Assessed Value or Units	Rates per \$1000	
Taxing Purpose		Total Tax Levy	Prior Year		or per Unit	Tax Amount
County Tax - 2014		1,022,579	5.0	81,000.00	13.406789	1,085.95
Medicaid		600,078	-2.0	81,000.00	7.867488	637.27
Town Tax - 2014		414,872	36.5	81,000.00	5.419489	438.98
West Valley Fire	TOTAL	167,093	0.0	81,000.00	2.094571	169.66
If 65 or over, and this	is your prima	ary residence, you may be				
eligible for a Sr. Citiz	en exemptior	n. You must apply by 3/1.				
For more information	, call your ass	sessor at 716/942-6016				

Property description(s): 37 06 06

PENALTY SCHEDULE	renaity/interest	Amount	1 otal Due
Due By: 01/31/2014	0.00	2,331.86	2,331.86
02/28/2014	23.32	2,331.86	2,355.18
03/31/2014	46.64	2,331.86	2,378.50

TOTAL TAXES DUE

\$2,331.86

Apply For Third Party Notification By: 11/30/2014

CHECK BOX [] AND RETURN ENTIRE BILL FOR RECEIPT

Bill No. 001006 2014 TOWN & COUNTY TAXES 042200 11.004-2-10.1 RECEIVER'S STUB Ashford Town of: Pay By: 01/31/2014 Bank Code 017 0.00 2.331.86 2,331.86 School: West Valley Central 02/28/2014 23.32 2,331.86 2,355.18 Property Address: 5010 Bigelow Rd TOTAL TAXES DUE 03/31/2014 46.64 2,331.86 2,378.50 \$2,331.86

Powell Kenneth U Powell Deborah 5010 Bigelow Rd West Valley, NY 14171



* For Fiscal Year 01/01/2014 to 12/31/2014

* Warrant Date 12/11/2013

Bill No. Sequence No.

001038

Page No.

1334 1 of 1

MAKE CHECKS PAYABLE TO:

Patricia R Dashnaw, Tax Coll PO Box 306

West Valley, NY 14171

716-942-6016 ext 8

TO PAY IN PERSON

Ashford Community Center 9377 Route 240 West Valley Jan Tu/Th 8-5 W 5-7 Sat 9-11

Feb Tu 8-2 Th 12-5 Mar Tu 8-2 Th 12-5

Reding Renee 9185 Ährens Rd West Valley, NY 14171 SWIS S/B/L ADDRESS & LEGAL DESCRIPTION & CK DIGIT

28.002-1-38 042200 Address: 9185 Ahrens Rd

Town of: Ashford

West Valley Central School:

NYS Tax & Finance School District Code:

55,700

62.00

89,839

240 - Rural res Roll Sect. 1

Parcel Acreage: 10.71 Account No. 0593 **Bank Code** 017

Estimated State Aid:

CNTY 19,991,024

TOWN 144,476

PROPERTY TAXPAYER'S BILL OF RIGHTS

The Total Assessed Value of this property is:

For more information, call your assessor at 716/942-6016 Town Clerk/Tax Collector Office has been moved to the

The Uniform Percentage of Value used to establish assessments in your municipality was:

The assessor estimates the Full Market Value of this property as of July 1, 2012 was:

If you feel your assessment is too high, you have the right to seek a reduction in the future. For further information, please talk to your assessor or go to www.cattco.org/real_property. Please note that the period for filing complaints

on the above assessment has passed. Value Tax Purpose Full Value Estimate Value Exemption Exemption Tax Purpose Full Value Estimate

PROPERTY TAXES <u>Taxing Purpose</u>		Total Tax Levy	% Change From <u>Prior Year</u>	Taxable Assessed Value or Units	Rates per \$1000 or per Unit	Tax Amount
County Tax - 2014		1,022,579	5.0	55,700.00	13.406789	746.76
Medicaid		600,078	-2.0	55,700.00	7.867488	438.22
Town Tax - 2014		414,872	36.5	55,700.00	5.419489	301.87
West Valley Fire	TOTAL	167,093	0.0	55,700.00	2.094571	116.67
Ashford Light	TOTAL	2,311	0.0	55,700.00	.560332	31.21
If 65 or over, and this is	s your primai	y residence, you may be				
eligible for a Sr. Citizer	n exemption.	You must apply by 3/1.				

Property description(s): 61 05 06

Front of the building. Please use front door.

Penalty/Interest	Amount	<u> 1 otal Due</u>
0.00	1,634.73	1,634.73
16.35	1,634.73	1,651.08
32.69	1,634.73	1,667.42
	0.00 16.35	0.00 1,634.73 16.35 1,634.73

TOTAL TAXES DUE

\$1,634.73

Apply For Third Party Notification By: 11/30/2014

CHECK BOX [] AND RETURN ENTIRE BILL FOR RECEIPT

Bill No. 001038 2014 TOWN & COUNTY TAXES 042200 28.002-1-38 RECEIVER'S STUB Ashford Town of: Pay By: 01/31/2014 Bank Code 017 0.00 1.634.73 1,634.73 School: West Valley Central 02/28/2014 16.35 1,634.73 1,651.08 Property Address: 9185 Ahrens Rd TOTAL TAXES DUE 03/31/2014 1,634.73 1,667.42 32.69 \$1,634.73

Reding Renee 9185 Ahrens Rd West Valley, NY 14171



* For Fiscal Year 01/01/2014 to 12/31/2014

* Warrant Date 12/11/2013

Bill No. Sequence No.

001039

Page No.

1335 1 of 1

MAKE CHECKS PAYABLE TO:

Patricia R Dashnaw, Tax Coll PO Box 306

West Valley, NY 14171

716-942-6016 ext 8

TO PAY IN PERSON

Ashford Community Center 9377 Route 240 West Valley Jan Tu/Th 8-5 W 5-7 Sat 9-11 Feb Tu 8-2 Th 12-5

Mar Tu 8-2 Th 12-5

Reed Chad

5676 Town Line Rd West Valley, NY 14171

SWIS S/B/L ADDRESS & LEGAL DESCRIPTION & CK DIGIT

042200 29.003-1-10.2

Address: 5676 Town Line Rd

Town of: Ashford

West Valley Central School:

NYS Tax & Finance School District Code:

116,800

62.00

210 - 1 Family Res Roll Sect. 1

Parcel Acreage: 4.90 Account No. 1485 **Bank Code** 017

Estimated State Aid:

CNTY 19,991,024

TOWN 144,476

PROPERTY TAXPAYER'S BILL OF RIGHTS

The Total Assessed Value of this property is:

The Uniform Percentage of Value used to establish assessments in your municipality was:

The assessor estimates the Full Market Value of this property as of July 1, 2012 was:

188.387 If you feel your assessment is too high, you have the right to seek a reduction in the future. For further information, please talk to your assessor or go to www.cattco.org/real_property. Please note that the period for filing complaints

on the above assessment has passed.

Exemption	<u>Value</u> <u>Tax Purpose</u>	Full Value Estimate	Exemption	Value	Tax Purpose	Full Value Estimate
Ag Bldg	30,200 CO/TOWN/SCH	48,710				

PROPERTY TAXES Taxing Purpose		Total Tax Levy	% Change From <u>Prior Year</u>	Taxable Assessed Value or Units	Rates per \$1000 or per Unit	Tax Amount
County Tax - 2014		1,022,579	5.0	86,600.00	13.406789	1,161.03
Medicaid		600,078	-2.0	86,600.00	7.867488	681.32
Town Tax - 2014		414,872	36.5	86,600.00	5.419489	469.33
West Valley Fire	TOTAL	167,093	0.0	116,800.00	2.094571	244.65
If 65 or over, and this is	s your primary	y residence, you may be				
eligible for a Sr. Citizen	exemption.	You must apply by 3/1.				
For more information, c	all your asses	ssor at 716/942-6016				

MAY BE SUBJECT TO PAYMENT UNDER RPTL 483 UNTIL 2021

Town Clerk/Tax Collector Office has been moved to the

Front of the building. Please use front door.

Property description(s): 20 05 06

PENALTY SCHEDULE	Penalty/Interest	Amount	Total Due	TOTAL TAX
Due By: 01/31/2014	0.00	2,556.33	2,556.33	TOTAL TAX
02/28/2014	25.56	2,556.33	2,581.89	
03/31/2014	51.13	2,556.33	2,607.46	

XES DUE

\$2,556.33

Apply For Third Party Notification By: 11/30/2014

CHECK BOX [] AND RETURN ENTIRE BILL FOR RECEIPT

Bill No. 001039 2014 TOWN & COUNTY TAXES 042200 29.003-1-10.2 RECEIVER'S STUB Ashford Town of: Pay By: 01/31/2014 Bank Code 017 0.00 2,556,33 2,556.33 School: West Valley Central 02/28/2014 25.56 2,556.33 2,581.89 Property Address: 5676 Town Line Rd TOTAL TAXES DUE 03/31/2014 51.13 2,556.33 2,607.46 \$2,556.33

Reed Chad 5676 Town Line Rd West Valley, NY 14171



* For Fiscal Year 01/01/2014 to 12/31/2014

* Warrant Date 12/11/2013

Bill No. Sequence No.

001062 1336

Page No.

1336 1 of 1

MAKE CHECKS PAYABLE TO:

Patricia R Dashnaw, Tax Coll

PO Box 306

West Valley, NY 14171

716-942-6016 ext 8

TO PAY IN PERSON

Ashford Community Center 9377 Route 240 West Valley Jan Tu/Th 8-5 W 5-7 Sat 9-11

Feb Tu 8-2 Th 12-5 Mar Tu 8-2 Th 12-5

Rockwood Timothy J Rockwood Stacey M 10437 Nys Rte 240 West Valley, NY 14171

SWIS S/B/L ADDRESS & LEGAL DESCRIPTION & CK DIGIT

042200 11.003-2-9.3

Address: 10437 Nys Rte 240

Town of: Ashford

School: West Valley Central

NYS Tax & Finance School District Code:

56,100

62.00

210 - 1 Family Res **Roll Sect.** 1 **Parcel Dimensions:** 34.00 X 0.00

Account No. 1452 Bank Code 017

Estimated State Aid:

CNTY 19,991,024

TOWN 144,476

PROPERTY TAXPAYER'S BILL OF RIGHTS

The Total Assessed Value of this property is:

The **Uniform Percentage of Value** used to establish assessments in your municipality was: The assessor estimates the **Full Market Value** of this property **as of July 1, 2012 was:**

The assessor estimates the **Full Market Value** of this property **as of July 1, 2012 was:** 90,484

If you feel your assessment is too high, you have the right to seek a reduction in the future. For further information, please talk to your assessor or go to www.cattco.org/real_property. Please note that the period for filing complaints

on the above assessment has passed.

For more information, call your assessor at 716/942-6016 Town Clerk/Tax Collector Office has been moved to the

Front of the building. Please use front door.

 Exemption
 Value
 Tax Purpose
 Full Value Estimate
 Exemption
 Value
 Tax Purpose
 Full Value Estimate

 Wvet C/t
 7,440 COUNTY/TOWN
 12,000
 Exemption
 Value
 Tax Purpose
 Full Value Estimate

PROPERTY TAXE	<u>S</u>		% Change From	Taxable Assessed Value or Units	Rates per \$1000	
Taxing Purpose		Total Tax Levy	Prior Year		or per Unit	Tax Amount
County Tax - 2014		1,022,579	5.0	48,660.00	13.406789	652.37
Medicaid		600,078	-2.0	48,660.00	7.867488	382.83
Town Tax - 2014		414,872	36.5	48,660.00	5.419489	263.71
West Valley Fire	TOTAL	167,093	0.0	56,100.00	2.094571	117.51
If 65 or over, and this	s is your prima	ry residence, you may be				
eligible for a Sr. Citiz	zen exemption.	You must apply by 3/1.				

Property description(s): 51-06-06

PENALTY SCHEDULE	Penalty/Interest	Amount	Total Due	TOTAL TAVES DIE
Due By: 01/31/2014	0.00	1,416.42	1,416.42	TOTAL TAXES DUE
02/28/2014	14.16	1,416.42	1,430.58	
03/31/2014	28.33	1,416.42	1,444.75	

\$1,416.42

Apply For Third Party Notification By: 11/30/2014

Taxes paid by_____CA CH

CHECK BOX [] AND RETURN ENTIRE BILL FOR RECEIPT

Bill No. 001062 2014 TOWN & COUNTY TAXES 042200 11.003-2-9.3 RECEIVER'S STUB Ashford Town of: Pay By: 01/31/2014 Bank Code 017 0.00 1.416.42 1,416,42 School: West Valley Central 02/28/2014 14.16 1,416.42 1,430.58 Property Address: 10437 Nys Rte 240 TOTAL TAXES DUE 03/31/2014 28.33 1,416.42 1,444.75 \$1,416.42

Rockwood Timothy J Rockwood Stacey M 10437 Nys Rte 240 West Valley, NY 14171



* For Fiscal Year 01/01/2014 to 12/31/2014

* Warrant Date 12/11/2013

Bill No. Sequence No.

001070

Page No. 1 of 1

1337

MAKE CHECKS PAYABLE TO:

Patricia R Dashnaw, Tax Coll PO Box 306

West Valley, NY 14171

716-942-6016 ext 8

TO PAY IN PERSON

Ashford Community Center 9377 Route 240 West Valley Jan Tu/Th 8-5 W 5-7 Sat 9-11 Feb Tu 8-2 Th 12-5

Mar Tu 8-2 Th 12-5

Rogers Robert Rogers Lynn 10484 Beech Tree Rd West Valley, NY 14171

SWIS S/B/L ADDRESS & LEGAL DESCRIPTION & CK DIGIT

11.004-2-23 042200

Address: 10484 Beech Tree Rd

Town of: Ashford

West Valley Central School:

NYS Tax & Finance School District Code:

98,500

62.00

158,871

210 - 1 Family Res Roll Sect. 1

Parcel Acreage: 5.58 Account No. 0023 **Bank Code** 017

Estimated State Aid:

CNTY 19,991,024

TOWN 144,476

PROPERTY TAXPAYER'S BILL OF RIGHTS

The Total Assessed Value of this property is:

The Uniform Percentage of Value used to establish assessments in your municipality was: The assessor estimates the Full Market Value of this property as of July 1, 2012 was:

If you feel your assessment is too high, you have the right to seek a reduction in the future. For further information, please talk to your assessor or go to www.cattco.org/real_property. Please note that the period for filing complaints on the above assessment has passed.

For more information, call your assessor at 716/942-6016 Town Clerk/Tax Collector Office has been moved to the

Value Tax Purpose Full Value Estimate Value Exemption Exemption Tax Purpose Full Value Estimate

PROPERTY TAXES <u>Taxing Purpose</u>	Total Tax Levy	% Change From <u>Prior Year</u>	Taxable Assessed Value or Units	Rates per \$1000 or per Unit	Tax Amount
County Tax - 2014	1,022,579	5.0	98,500.00	13.406789	1,320.57
Medicaid	600,078	-2.0	98,500.00	7.867488	774.95
Town Tax - 2014	414,872	36.5	98,500.00	5.419489	533.82
West Valley Fire TOTAL	167,093	0.0	98,500.00	2.094571	206.32
If 65 or over, and this is your prima	ary residence, you may be				
eligible for a Sr. Citizen exemption	. You must apply by 3/1.				

Property description(s): 44 06 06

Front of the building. Please use front door.

rioperty desemption(s)	00 00			
PENALTY SCHEDULE	Penalty/Interest	Amount	Total Due	TOTAL TAYES DIE
Due By: 01/31/2014	0.00	2,835.66	2,835.66	TOTAL TAXES DUE
02/28/2014	28.36	2,835.66	2,864.02	
03/31/2014	56.71	2 835 66	2 892 37	

\$2,835.66

Apply For Third Party Notification By: 11/30/2014

CHECK BOX [] AND RETURN ENTIRE BILL FOR RECEIPT

Bill No. 001070 2014 TOWN & COUNTY TAXES 042200 11.004-2-23 RECEIVER'S STUB Ashford Town of: Pay By: 01/31/2014 Bank Code 017 0.00 2.835.66 2,835.66 School: West Valley Central 02/28/2014 28.36 2,835.66 2,864.02 Property Address: 10484 Beech Tree Rd TOTAL TAXES DUE 03/31/2014 2,892.37 56.71 2.835.66 \$2,835.66

Rogers Robert Rogers Lynn 10484 Beech Tree Rd West Valley, NY 14171



* For Fiscal Year 01/01/2014 to 12/31/2014

* Warrant Date 12/11/2013

Bill No. Sequence No.

001086

Page No. 1 of 1

1338

MAKE CHECKS PAYABLE TO:

Patricia R Dashnaw, Tax Coll PO Box 306

West Valley, NY 14171

716-942-6016 ext 8

TO PAY IN PERSON

Mar Tu 8-2 Th 12-5

Ashford Community Center 9377 Route 240 West Valley Jan Tu/Th 8-5 W 5-7 Sat 9-11 Feb Tu 8-2 Th 12-5

Salt William J Holancin Suzanne 10800 Edies Rd Springville, NY 14141

SWIS S/B/L ADDRESS & LEGAL DESCRIPTION & CK DIGIT

10.004-1-76.3 042200 Address: 10800 Edies Rd Town of: Ashford

Griffith Institute School:

NYS Tax & Finance School District Code:

111,900

180,484

62.00

210 - 1 Family Res Roll Sect. 1 Parcel Acreage: 6.64

Account No. 1350 **Bank Code** 017

Estimated State Aid:

CNTY 19,991,024

TOWN 144,476

PROPERTY TAXPAYER'S BILL OF RIGHTS

The Total Assessed Value of this property is:

The Uniform Percentage of Value used to establish assessments in your municipality was: The assessor estimates the Full Market Value of this property as of July 1, 2012 was:

If you feel your assessment is too high, you have the right to seek a reduction in the future. For further information, please talk to your assessor or go to www.cattco.org/real_property. Please note that the period for filing complaints on the above assessment has passed.

Exemption	Value Tax Purpose	Full Value Estimate	<u>Exemption</u>	Value Tax Purpose	Full Value Estimate
Aged C/t/s	55,950 COUNTY	90,242	Aged C/t/s	55,950 TOWN	90,242

PROPERTY TAXES Taxing Purpose	<u>Total Tax Levy</u>	% Change From <u>Prior Year</u>	Taxable Assessed Value or Units	Rates per \$1000 or per Unit	Tax Amount
County Tax - 2014	1,022,579	5.0	55,950.00	13.406789	750.11
Medicaid	600,078	-2.0	55,950.00	7.867488	440.19
Town Tax - 2014	414,872	36.5	55,950.00	5.419489	303.22
West Valley Fire TOTA	L 167,093	0.0	111,900.00	2.094571	234.38
If 65 or over, and this is your	primary residence, you may be				
eligible for a Sr. Citizen exem	ption. You must apply by 3/1.				
For more information, call you	ır assessor at 716/942-6016				
Town Clerk/Tax Collector Of	fice has been moved to the				

Property description(s): 74 06 06

Front of the building. Please use front door.

PENALTY SCHEDULE	renaity/interest	Amount	1 otal Due	T
Due By: 01/31/2014	0.00	1,727.90	1,727.90	TC
02/28/2014	17.28	1,727.90	1,745.18	
03/31/2014	34.56	1,727.90	1,762.46	

OTAL TAXES DUE

\$1,727.90

Apply For Third Party Notification By: 11/30/2014

CHECK BOX [] AND RETURN ENTIRE BILL FOR RECEIPT

Bill No. 001086 2014 TOWN & COUNTY TAXES 042200 10.004-1-76.3 RECEIVER'S STUB Ashford Town of: Pay By: 01/31/2014 Bank Code 017 0.00 1,727.90 1,727.90 School: Griffith Institute 02/28/2014 17.28 1,727.90 1,745.18 Property Address: 10800 Edies Rd TOTAL TAXES DUE 03/31/2014 34.56 1,727.90 1.762.46 \$1,727.90

Salt William J Holancin Suzanne 10800 Edies Rd Springville, NY 14141



* For Fiscal Year 01/01/2014 to 12/31/2014

* Warrant Date 12/11/2013

Bill No. Sequence No.

001106

Page No.

1339 1 of 1

MAKE CHECKS PAYABLE TO:

Patricia R Dashnaw, Tax Coll PO Box 306

West Valley, NY 14171

716-942-6016 ext 8

TO PAY IN PERSON

Ashford Community Center 9377 Route 240 West Valley Jan Tu/Th 8-5 W 5-7 Sat 9-11

Feb Tu 8-2 Th 12-5 Mar Tu 8-2 Th 12-5

Schichtel James Schichtel Sharon 9831 Rte 219 West Valley, NY 14171 SWIS S/B/L ADDRESS & LEGAL DESCRIPTION & CK DIGIT

19.004-1-26.2 042200 Address: 9831 Us Rte 219

Town of: Ashford

West Valley Central School:

NYS Tax & Finance School District Code:

63,900

62.00

103,065

210 - 1 Family Res Roll Sect. 1 9.54

Parcel Acreage: Account No. 1272 **Bank Code** 017

Estimated State Aid:

CNTY 19,991,024

TOWN 144,476

PROPERTY TAXPAYER'S BILL OF RIGHTS

The Total Assessed Value of this property is:

The Uniform Percentage of Value used to establish assessments in your municipality was: The assessor estimates the Full Market Value of this property as of July 1, 2012 was:

If you feel your assessment is too high, you have the right to seek a reduction in the future. For further information, please talk to your assessor or go to www.cattco.org/real_property. Please note that the period for filing complaints

on the above assessment has passed.

Town Clerk/Tax Collector Office has been moved to the

Front of the building. Please use front door.

Value Tax Purpose Full Value Estimate Value Exemption Exemption Tax Purpose Full Value Estimate

PROPERTY TAXES	m . 1 m . *	% Change From	Taxable Assessed Value or Units	Rates per \$1000	
Taxing Purpose	Total Tax Levy	Prior Year		<u>or per Unit</u>	Tax Amount
County Tax - 2014	1,022,579	5.0	63,900.00	13.406789	856.69
Medicaid	600,078	-2.0	63,900.00	7.867488	502.73
Town Tax - 2014	414,872	36.5	63,900.00	5.419489	346.31
West Valley Fire TOT	AL 167,093	0.0	63,900.00	2.094571	133.84
If 65 or over, and this is you	r primary residence, you may be				
eligible for a Sr. Citizen exe	mption. You must apply by 3/1.				
For more information, call y	our assessor at 716/942-6016				

Property description(s): 64 05 06

PENALTY SCHEDULE	Penaity/Interest	<u>Amount</u>	Total Due
Due By: 01/31/2014	0.00	1,839.57	1,839.57
02/28/2014	18.40	1,839.57	1,857.97
03/31/2014	36.79	1,839.57	1,876.36

TOTAL TAXES DUE

\$1,839.57

Apply For Third Party Notification By: 11/30/2014

CHECK BOX [] AND RETURN ENTIRE BILL FOR RECEIPT

Bill No. 001106 2014 TOWN & COUNTY TAXES 042200 19.004-1-26.2 RECEIVER'S STUB Ashford Town of: Pay By: 01/31/2014 Bank Code 017 0.00 1.839.57 1.839.57 School: West Valley Central 02/28/2014 18.40 1,839.57 1,857.97 Property Address: 9831 Us Rte 219 TOTAL TAXES DUE 03/31/2014 36.79 1,839.57 1,876.36 \$1,839.57

Schichtel James Schichtel Sharon 9831 Rte 219 West Valley, NY 14171



* For Fiscal Year 01/01/2014 to 12/31/2014

* Warrant Date 12/11/2013

Bill No. Sequence No.

001112 1340

Page No.

1340 1 of 1

MAKE CHECKS PAYABLE TO:

Patricia R Dashnaw, Tax Coll PO Box 306

West Valley, NY 14171

716-942-6016 ext 8

TO PAY IN PERSON

Ashford Community Center 9377 Route 240 West Valley Jan Tu/Th 8-5 W 5-7 Sat 9-11 Feb Tu 8-2 Th 12-5

Mar Tu 8-2 Th 12-5

Schmitt Vernon C Schmitt Frances 10865 Rte 240 West Valley, NY 14171

SWIS S/B/L ADDRESS & LEGAL DESCRIPTION & CK DIGIT

042200 11.003-1-21.6

Address: 10865 Nys Rte 240

Town of: Ashford

School: Griffith Institute

NYS Tax & Finance School District Code:

240 - Rural res Roll Sect. 1

97,700

62.00

Parcel Acreage: 12.65 Account No. 1264 Bank Code 017

Estimated State Aid:

CNTY 19,991,024

TOWN 144,476

PROPERTY TAXPAYER'S BILL OF RIGHTS

The Total Assessed Value of this property is:

For more information, call your assessor at 716/942-6016 Town Clerk/Tax Collector Office has been moved to the

Front of the building. Please use front door.

The **Uniform Percentage of Value** used to establish assessments in your municipality was: The assessor estimates the **Full Market Value** of this property **as of July 1, 2012 was:**

The assessor estimates the Full Market Value of this property as of July 1, 2012 was:

157,581

If you feel your assessment is too high, you have the right to seek a reduction in the future. For further information, please talk to your assessor or go to www.cattco.org/real_property. Please note that the period for filing complaints

on the above assessment has passed.

Exemption Value Tax Purpose Full Value Estimate

Weet C/t 7,440 COUNTY/TOWN 12,000

PROPERTY TAXES Taxing Purpose	Total Tax Levy	% Change From Prior Year	Taxable Assessed Value or Units	Rates per \$1000 or per Unit	Tax Amount
	<u> </u>			<u></u>	
County Tax - 2014	1,022,579	5.0	90,260.00	13.406789	1,210.10
Medicaid	600,078	-2.0	90,260.00	7.867488	710.12
Town Tax - 2014	414,872	36.5	90,260.00	5.419489	489.16
West Valley Fire TOTAL	167,093	0.0	97,700.00	2.094571	204.64
If 65 or over, and this is your primary	residence, you may be				
eligible for a Sr. Citizen exemption.	You must apply by 3/1.				

Property description(s): 58 06 06

enany/interest	Amount	<u> 1 otal Due</u>	
0.00	2,614.02	2,614.02	1
26.14	2,614.02	2,640.16	
52.28	2,614.02	2,666.30	
	0.00 26.14	0.00 2,614.02 26.14 2,614.02	0.00 2,614.02 2,614.02 26.14 2,614.02 2,640.16

ΓΟΤΑL TAXES DUE

\$2,614.02

Apply For Third Party Notification By: 11/30/2014

Taxes paid by_____

CHECK BOX [] AND RETURN ENTIRE BILL FOR RECEIPT

Bill No. 001112 2014 TOWN & COUNTY TAXES 042200 11.003-1-21.6 RECEIVER'S STUB Ashford Town of: Pay By: 01/31/2014 Bank Code 017 0.00 2,614.02 2,614.02 School: Griffith Institute 02/28/2014 26.14 2,614.02 2,640.16 Property Address: 10865 Nys Rte 240 TOTAL TAXES DUE 03/31/2014 52.28 2,614.02 2,666.30 \$2,614.02

Schmitt Vernon C Schmitt Frances 10865 Rte 240 West Valley, NY 14171



* For Fiscal Year 01/01/2014 to 12/31/2014

* Warrant Date 12/11/2013

Bill No. Sequence No.

001130

Page No.

1341 1 of 1

MAKE CHECKS PAYABLE TO:

Patricia R Dashnaw, Tax Coll PO Box 306

West Valley, NY 14171

716-942-6016 ext 8

TO PAY IN PERSON

Ashford Community Center 9377 Route 240 West Valley Jan Tu/Th 8-5 W 5-7 Sat 9-11

Feb Tu 8-2 Th 12-5 Mar Tu 8-2 Th 12-5

Schweickert Brian D 10931 Nys Rte 240 West Valley, NY 14171 SWIS S/B/L ADDRESS & LEGAL DESCRIPTION & CK DIGIT

11.003-1-24 042200

Address: 10931 Nys Rte 240

Town of: Ashford

Griffith Institute **School:**

NYS Tax & Finance School District Code:

123,900

199.839

62.00

240 - Rural res Roll Sect. 1

Parcel Acreage: 23.78 0634

Account No. **Bank Code** 017

Estimated State Aid:

CNTY 19,991,024

TOWN 144,476

PROPERTY TAXPAYER'S BILL OF RIGHTS

The Total Assessed Value of this property is:

The Uniform Percentage of Value used to establish assessments in your municipality was: The assessor estimates the Full Market Value of this property as of July 1, 2012 was:

If you feel your assessment is too high, you have the right to seek a reduction in the future. For further information, please talk to your assessor or go to www.cattco.org/real_property. Please note that the period for filing complaints

on the above assessment has passed.

Value Tax Purpose Full Value Estimate Value Exemption Exemption Tax Purpose Full Value Estimate

PROPERTY TAXES Taxing Purpose	Total Tax Levy	% Change From <u>Prior Year</u>	Taxable Assessed Value or Units	Rates per \$1000 or per Unit	Tax Amount
County Tax - 2014	1,022,579	5.0	123,900.00	13.406789	1,661.10
Medicaid	600,078	-2.0	123,900.00	7.867488	974.78
Town Tax - 2014	414,872	36.5	123,900.00	5.419489	671.47
West Valley Fire TOTAL	167,093	0.0	123,900.00	2.094571	259.52
If 65 or over, and this is your prima	ary residence, you may be				
eligible for a Sr. Citizen exemption	You must apply by 3/1				

eligible for a Sr. Citizen exemption. You must apply by 3/1. For more information, call your assessor at 716/942-6016 Town Clerk/Tax Collector Office has been moved to the Front of the building. Please use front door.

Property description(s): 58 06 06

PENALTY SCHEDULE	Penalty/Interest	Amount	Total Due	TOTAL TAYED DIE
Due By: 01/31/2014	0.00	3,566.87	3,566.87	TOTAL TAXES DUE
02/28/2014	35.67	3,566.87	3,602.54	
03/31/2014	71.34	3,566.87	3,638.21	

\$3,566.87

Apply For Third Party Notification By: 11/30/2014

CHECK BOX [] AND RETURN ENTIRE BILL FOR RECEIPT

Bill No. 001130 2014 TOWN & COUNTY TAXES 042200 11.003-1-24 RECEIVER'S STUB Ashford Town of: Pay By: 01/31/2014 Bank Code 017 0.00 3.566.87 3,566.87 School: Griffith Institute 02/28/2014 35.67 3,566.87 3,602.54 Property Address: 10931 Nys Rte 240 TOTAL TAXES DUE 03/31/2014 71.34 3,638.21 3.566.87 \$3,566.87

Schweickert Brian D 10931 Nys Rte 240 West Valley, NY 14171



* For Fiscal Year 01/01/2014 to 12/31/2014

* Warrant Date 12/11/2013

Bill No. Sequence No.

001135

1342

Page No. 1 of 1

MAKE CHECKS PAYABLE TO:

Patricia R Dashnaw, Tax Coll

West Valley, NY 14171

716-942-6016 ext 8

PO Box 306

TO PAY IN PERSON

Ashford Community Center 9377 Route 240 West Valley Jan Tu/Th 8-5 W 5-7 Sat 9-11

Feb Tu 8-2 Th 12-5 Mar Tu 8-2 Th 12-5

Schweickert Shawn A 11220 Beech Tree Rd Sprinville, NY 14141

SWIS S/B/L ADDRESS & LEGAL DESCRIPTION & CK DIGIT

11.001-1-27.3 042200

Address: 11220 Beech Tree Rd

Town of: Ashford

Griffith Institute School:

NYS Tax & Finance School District Code:

68,900

62.00

111,129

210 - 1 Family Res Roll Sect. 1 4.30

Parcel Acreage: Account No. 1509 **Bank Code** 017

Estimated State Aid:

CNTY 19,991,024

TOWN 144,476

PROPERTY TAXPAYER'S BILL OF RIGHTS

The Total Assessed Value of this property is:

Town Clerk/Tax Collector Office has been moved to the

Front of the building. Please use front door.

The Uniform Percentage of Value used to establish assessments in your municipality was:

The assessor estimates the Full Market Value of this property as of July 1, 2012 was:

If you feel your assessment is too high, you have the right to seek a reduction in the future. For further information, please talk to your assessor or go to www.cattco.org/real_property. Please note that the period for filing complaints on the above assessment has passed.

Value Tax Purpose Full Value Estimate Value Exemption Exemption Tax Purpose Full Value Estimate Cvet C/t 12,400 COUNTY/TOWN 20,000

PROPERTY TAXES <u>Taxing Purpose</u>	Total Tax Levy	% Change From <u>Prior Year</u>	Taxable Assessed Value or Units	Rates per \$1000 or per Unit	Tax Amount
County Tax - 2014	1,022,579	5.0	56,500.00	13.406789	757.48
Medicaid	600,078	-2.0	56,500.00	7.867488	444.51
Town Tax - 2014	414,872	36.5	56,500.00	5.419489	306.20
West Valley Fire TOTAL	167,093	0.0	68,900.00	2.094571	144.32
If 65 or over, and this is your primary residence, you may be					
eligible for a Sr. Citizen exemp	tion. You must apply by 3/1.				
For more information, call your	assessor at 716/942-6016				

Property description(s): 53,6,6

PENALTY SCHEDULE	Penalty/Interest	Amount	Total Due	TOTAL TAVECDIE
Due By: 01/31/2014	0.00	1,652.51	1,652.51	TOTAL TAXES DUE
02/28/2014	16.53	1,652.51	1,669.04	
03/31/2014	33.05	1,652.51	1,685.56	

\$1,652.51

Apply For Third Party Notification By: 11/30/2014

CHECK BOX [] AND RETURN ENTIRE BILL FOR RECEIPT

Bill No. 001135 2014 TOWN & COUNTY TAXES 042200 11.001-1-27.3 RECEIVER'S STUB Ashford Town of: Pay By: 01/31/2014 Bank Code 017 0.00 1.652.51 1.652.51 School: Griffith Institute 02/28/2014 16.53 1,652.51 1,669.04 Property Address: TOTAL TAXES DUE 11220 Beech Tree Rd 03/31/2014 1,652.51 1,685.56 33.05 \$1,652.51

Schweickert Shawn A 11220 Beech Tree Rd Sprinville, NY 14141



* For Fiscal Year 01/01/2014 to 12/31/2014

* Warrant Date 12/11/2013

Bill No. Sequence No.

001150

Page No.

1343 1 of 1

MAKE CHECKS PAYABLE TO:

Patricia R Dashnaw, Tax Coll

PO Box 306

West Valley, NY 14171

716-942-6016 ext 8

TO PAY IN PERSON

Ashford Community Center 9377 Route 240 West Valley Jan Tu/Th 8-5 W 5-7 Sat 9-11

Feb Tu 8-2 Th 12-5 Mar Tu 8-2 Th 12-5

Sheffield Karl Sheffield Kelly 9887 Rte 219

West Valley, NY 14171

SWIS S/B/L ADDRESS & LEGAL DESCRIPTION & CK DIGIT

19.004-1-28 042200

Address: 9887 Us Rte 219

Town of: Ashford

West Valley Central School:

NYS Tax & Finance School District Code:

53,300

62.00

85.968

210 - 1 Family Res Roll Sect. 1

Parcel Acreage: 3.34 Account No. 0266 **Bank Code** 017

Estimated State Aid:

CNTY 19,991,024

TOWN 144,476

PROPERTY TAXPAYER'S BILL OF RIGHTS

The Total Assessed Value of this property is:

For more information, call your assessor at 716/942-6016 Town Clerk/Tax Collector Office has been moved to the

The Uniform Percentage of Value used to establish assessments in your municipality was:

The assessor estimates the Full Market Value of this property as of July 1, 2012 was:

If you feel your assessment is too high, you have the right to seek a reduction in the future. For further information, please talk to your assessor or go to www.cattco.org/real_property. Please note that the period for filing complaints on the above assessment has passed.

Value Tax Purpose Full Value Estimate Value Exemption Exemption Tax Purpose Full Value Estimate

PROPERTY TAXES		% Change From	Taxable Assessed Value or Units	Rates per \$1000	
Taxing Purpose	Total Tax Levy	Prior Year		or per Unit	Tax Amount
County Tax - 2014	1,022,579	5.0	53,300.00	13.406789	714.58
Medicaid	600,078	-2.0	53,300.00	7.867488	419.34
Town Tax - 2014	414,872	36.5	53,300.00	5.419489	288.86
West Valley Fire TOTAL	167,093	0.0	53,300.00	2.094571	111.64
If 65 or over, and this is your primary residence, you may be					
eligible for a Sr. Citizen exemption. You must apply by 3/1.					

Property description(s): 64 05 06

Front of the building. Please use front door.

PENALTY SCHEDULE	renaity/interest	Amount	Total Due
Due By: 01/31/2014	0.00	1,534.42	1,534.42
02/28/2014	15.34	1,534.42	1,549.76
03/31/2014	30.69	1,534.42	1,565.11

TOTAL TAXES DUE

\$1,534.42

Apply For Third Party Notification By: 11/30/2014

CHECK BOX [] AND RETURN ENTIRE BILL FOR RECEIPT

Bill No. 001150 2014 TOWN & COUNTY TAXES 042200 19.004-1-28 RECEIVER'S STUB Ashford Town of: Pay By: 01/31/2014 Bank Code 017 0.00 1.534.42 1.534.42 School: West Valley Central 02/28/2014 15.34 1,534.42 1,549.76 Property Address: 9887 Us Rte 219 TOTAL TAXES DUE 03/31/2014 30.69 1,534.42 1,565.11 \$1,534.42

Sheffield Karl Sheffield Kelly 9887 Rte 219 West Valley, NY 14171



* For Fiscal Year 01/01/2014 to 12/31/2014

* Warrant Date 12/11/2013

Bill No. Sequence No.

001155 1344

Page No. 1 of 1

MAKE CHECKS PAYABLE TO:

Patricia R Dashnaw, Tax Coll PO Box 306

West Valley, NY 14171

716-942-6016 ext 8

TO PAY IN PERSON

Ashford Community Center 9377 Route 240 West Valley Jan Tu/Th 8-5 W 5-7 Sat 9-11 Feb Tu 8-2 Th 12-5

Mar Tu 8-2 Th 12-5

Shuster Greta B 9516 Nys Rte 240 West Valley, NY 14171

SWIS S/B/L ADDRESS & LEGAL DESCRIPTION & CK DIGIT

29.007-1-35.1 042200

Address: 9516 Nys Rte 240

Town of: Ashford

School: West Valley Central

NYS Tax & Finance School District Code:

66,500

62.00

107,258

210 - 1 Family Res Roll Sect. 1

Parcel Acreage: 8.35 Account No. 0224 **Bank Code** 017

Estimated State Aid:

CNTY 19,991,024

TOWN 144,476

PROPERTY TAXPAYER'S BILL OF RIGHTS

The Total Assessed Value of this property is:

For more information, call your assessor at 716/942-6016 Town Clerk/Tax Collector Office has been moved to the

The Uniform Percentage of Value used to establish assessments in your municipality was:

The assessor estimates the Full Market Value of this property as of July 1, 2012 was: If you feel your assessment is too high, you have the right to seek a reduction in the future. For further information,

please talk to your assessor or go to www.cattco.org/real_property. Please note that the period for filing complaints on the above assessment has passed.

Value Tax Purpose Full Value Estimate Value Exemption Exemption Tax Purpose Full Value Estimate

PROPERTY TAXES Taxing Purpose	Total Tax Levy	% Change From Prior Year	Taxable Assessed Value or Units	Rates per \$1000 or per Unit	Tax Amount
Taxing Tur pose	Total Tax Levy	11101 Teal		or per cint	1 ax Amount
County Tax - 2014	1,022,579	5.0	66,500.00	13.406789	891.55
Medicaid	600,078	-2.0	66,500.00	7.867488	523.19
Town Tax - 2014	414,872	36.5	66,500.00	5.419489	360.40
West Valley Fire TOTAL	167,093	0.0	66,500.00	2.094571	139.29
West Valley Light TOTAL	9,239	0.0	66,500.00	.743235	49.43
If 65 or over, and this is your pr	rimary residence, you may be				
eligible for a Sr. Citizen exemption. You must apply by 3/1.					

Property description(s): 14 05 06

Front of the building. Please use front door.

PENALTY SCHEDULE	Penaity/Interest	<u>Amount</u>	Total Due
Due By: 01/31/2014	0.00	1,963.86	1,963.86
02/28/2014	19.64	1,963.86	1,983.50
03/31/2014	39.28	1,963.86	2,003.14

TOTAL TAXES DUE

39.28

\$1,963.86

001155

\$1,963.86

Apply For Third Party Notification By: 11/30/2014

2,003.14

CHECK BOX [] AND RETURN ENTIRE BILL FOR RECEIPT

Bill No. 2014 TOWN & COUNTY TAXES 042200 29.007-1-35.1 RECEIVER'S STUB Ashford Town of: Pay By: 01/31/2014 Bank Code 017 0.00 1.963.86 1.963.86 School: West Valley Central 02/28/2014 19.64 1,963.86 1,983.50 Property Address: 9516 Nys Rte 240 TOTAL TAXES DUE

03/31/2014

Shuster Greta B 9516 Nys Rte 240 West Valley, NY 14171



1,963.86

* For Fiscal Year 01/01/2014 to 12/31/2014

* Warrant Date 12/11/2013

Bill No. Sequence No.

001164 1345

Page No.

1345 1 of 1

MAKE CHECKS PAYABLE TO:

Patricia R Dashnaw, Tax Coll

PO Box 306

West Valley, NY 14171

716-942-6016 ext 8

TO PAY IN PERSON

Ashford Community Center 9377 Route 240 West Valley Jan Tu/Th 8-5 W 5-7 Sat 9-11

Feb Tu 8-2 Th 12-5 Mar Tu 8-2 Th 12-5

Skelton Bernadette J Keenan Mary Grace 10676 Rock Springs Rd West Valley, NY 14171 SWIS S/B/L ADDRESS & LEGAL DESCRIPTION & CK DIGIT

042200 10.004-1-77.2

Address: 10676 Rock Springs Rd

Town of: Ashford

School: Griffith Institute

NYS Tax & Finance School District Code:

72,700

62.00

210 - 1 Family Res Roll Sect. 1
Parcel Acreage: 9.50

Parcel Acreage: 9
Account No. 1173
Bank Code 017

Estimated State Aid:

CNTY 19,991,024

TOWN 144,476

PROPERTY TAXPAYER'S BILL OF RIGHTS

The Total Assessed Value of this property is:

The **Uniform Percentage of Value** used to establish assessments in your municipality was: The assessor estimates the **Full Market Value** of this property **as of July 1, 2012 was:**

The assessor estimates the **Full Market Value** of this property **as of July 1, 2012 was:** 117,258

If you feel your assessment is too high, you have the right to seek a reduction in the future. For further information, please talk to your assessor or go to www.cattco.org/real_property. Please note that the period for filing complaints

on the above assessment has passed.

<u>Exemption</u> <u>Value Tax Purpose</u> <u>Full Value Estimate</u> <u>Exemption</u> <u>Value Tax Purpose</u> <u>Full Value Estimate</u>

PROPERTY TAXES <u>Taxing Purpose</u>	<u>Total Tax Levy</u>	% Change From <u>Prior Year</u>	Taxable Assessed Value or Units	Rates per \$1000 or per Unit	Tax Amount
County Tax - 2014	1,022,579	5.0	72,700.00	13.406789	974.67
Medicaid	600,078	-2.0	72,700.00	7.867488	571.97
Town Tax - 2014	414,872	36.5	72,700.00	5.419489	394.00
West Valley Fire TOTAL	167,093	0.0	72,700.00	2.094571	152.28
If 65 or over, and this is your prima	ry residence, you may be				
aliaible for a Cu Citizen examption	Von must small by 2/1				

If 65 or over, and this is your primary residence, you may be eligible for a Sr. Citizen exemption. You must apply by 3/1. For more information, call your assessor at 716/942-6016 Town Clerk/Tax Collector Office has been moved to the Front of the building. Please use front door.

Property description(s): 69 06 06

PENALTY SCHEDULE	Penalty/Interest	Amount	Total Due	TOTAL TAXES DIE
Due By: 01/31/2014	0.00	2,092.92	2,092.92	TOTAL TAXES DUE
02/28/2014	20.93	2,092.92	2,113.85	
03/31/2014	41.86	2,092.92	2,134.78	

\$2,092.92

Apply For Third Party Notification By: 11/30/2014

Taxes paid by _____CA CF

CHECK BOX [] AND RETURN ENTIRE BILL FOR RECEIPT

Bill No. 001164 2014 TOWN & COUNTY TAXES 042200 10.004-1-77.2 RECEIVER'S STUB Ashford Town of: Pay By: 01/31/2014 Bank Code 017 0.00 2,092,92 2,092,92 School: Griffith Institute 02/28/2014 20.93 2,092.92 2,113.85 Property Address: TOTAL TAXES DUE 10676 Rock Springs Rd 03/31/2014 41.86 2,092.92 2,134.78 \$2,092.92

Skelton Bernadette J Keenan Mary Grace 10676 Rock Springs Rd West Valley, NY 14171



* For Fiscal Year 01/01/2014 to 12/31/2014

* Warrant Date 12/11/2013

Bill No. Sequence No.

001172

Page No.

1346 1 of 1

MAKE CHECKS PAYABLE TO:

Patricia R Dashnaw, Tax Coll PO Box 306

West Valley, NY 14171

716-942-6016 ext 8

TO PAY IN PERSON

Ashford Community Center 9377 Route 240 West Valley Jan Tu/Th 8-5 W 5-7 Sat 9-11 Feb Tu 8-2 Th 12-5

Mar Tu 8-2 Th 12-5

Smith Jason A 11009 Beech Tree Rd West Valley, NY 14171

SWIS S/B/L ADDRESS & LEGAL DESCRIPTION & CK DIGIT

11.002-2-25 042200

Address: 11009 Beech Tree Rd

Town of: Ashford

West Valley Central School:

NYS Tax & Finance School District Code:

210 - 1 Family Res Roll Sect. 1

76,500

62.00

123,387

Parcel Acreage: 9.36 Account No. 0771 **Bank Code** 017

Estimated State Aid:

CNTY 19,991,024

TOWN 144,476

PROPERTY TAXPAYER'S BILL OF RIGHTS

The Total Assessed Value of this property is:

The Uniform Percentage of Value used to establish assessments in your municipality was:

The assessor estimates the Full Market Value of this property as of July 1, 2012 was:

If you feel your assessment is too high, you have the right to seek a reduction in the future. For further information, please talk to your assessor or go to www.cattco.org/real_property. Please note that the period for filing complaints on the above assessment has passed.

Value Tax Purpose Full Value Estimate Value Exemption Exemption Tax Purpose Full Value Estimate

PROPERTY TAXES		% Change From	Taxable Assessed Value or Units	Rates per \$1000	
Taxing Purpose	Total Tax Levy	Prior Year		or per Unit	Tax Amount
County Tax - 2014	1,022,579	5.0	76,500.00	13.406789	1,025.62
Medicaid	600,078	-2.0	76,500.00	7.867488	601.86
Town Tax - 2014	414,872	36.5	76,500.00	5.419489	414.59
West Valley Fire TOTAL	167,093	0.0	76,500.00	2.094571	160.23
If 65 or over, and this is your prima	ary residence, you may be				
eligible for a Sr. Citizen exemption	You must apply by 3/1.				

For more information, call your assessor at 716/942-6016 Town Clerk/Tax Collector Office has been moved to the Front of the building. Please use front door.

Property description(s): 46 06 06

PENALTY SCHEDULE	Penalty/Interest	Amount	Total Due	TOTAL TAVECDIE
Due By: 01/31/2014	0.00	2,202.30	2,202.30	TOTAL TAXES DUE
02/28/2014	22.02	2,202.30	2,224.32	
03/31/2014	44.05	2,202.30	2,246.35	

\$2,202.30

Apply For Third Party Notification By: 11/30/2014

CHECK BOX [] AND RETURN ENTIRE BILL FOR RECEIPT

Bill No. 001172 2014 TOWN & COUNTY TAXES 042200 11.002-2-25 RECEIVER'S STUB Ashford Town of: Pay By: 01/31/2014 Bank Code 017 0.00 2,202,30 2,202,30 School: West Valley Central 02/28/2014 22.02 2,202.30 2,224.32 Property Address: 11009 Beech Tree Rd TOTAL TAXES DUE 03/31/2014 44.05 2,202.30 2,246.35 \$2,202.30

Smith Jason A 11009 Beech Tree Rd West Valley, NY 14171



* For Fiscal Year 01/01/2014 to 12/31/2014

MAKE CHECKS PAYABLE TO:

Patricia R Dashnaw, Tax Coll

West Valley, NY 14171

716-942-6016 ext 8

PO Box 306

* Warrant Date 12/11/2013

TO PAY IN PERSON

Ashford Community Center

9377 Route 240 West Valley

Feb Tu 8-2 Th 12-5

Mar Tu 8-2 Th 12-5

Jan Tu/Th 8-5 W 5-7 Sat 9-11

Bill No. Sequence No.

001185 1347

Roll Sect. 1

nence No. 1347 Page No. 1 of 1

SWIS S/B/L ADDRESS & LEGAL DESCRIPTION & CK DIGIT

042200 11.002-2-10 Address: 11301 Bolton Rd

Town of: Ashford

School: Griffith Institute

NYS Tax & Finance School District Code:

210 - 1 Family Res **Parcel Acreage:** 9.85

Account No. 0213
Bank Code 017

Estimated State Aid: CNTY 19,991,024

71.800

62.00

115.806

TOWN 144,476

PROPERTY TAXPAYER'S BILL OF RIGHTS

Spencer Wess

11301 Bolton Rd Springville, NY 14141

The Total Assessed Value of this property is:

The **Uniform Percentage of Value** used to establish assessments in your municipality was: The assessor estimates the **Full Market Value** of this property **as of July 1, 2012 was:**

If you feel your assessment is too high, you have the right to seek a reduction in the future. For further information, please talk to your assessor or go to www.cattco.org/real_property. Please note that the period for filing complaints

on the above assessment has passed.

For more information, call your assessor at 716/942-6016 Town Clerk/Tax Collector Office has been moved to the

ExemptionValueTax PurposeFull Value EstimateExemptionValueTax PurposeFull Value EstimateWvet C/t7,440COUNTY/TOWN12,000Dvet C/t24,800COUNTY/TOWN40,000

PROPERTY TAXES Taxing Purpose	Total Tax Levy	% Change From Prior Year	Taxable Assessed Value or Units	Rates per \$1000 or per Unit	Tax Amount
County Tax - 2014	1.022.579	5.0	39.560.00	13.406789	530.37
Medicaid	600,078	-2.0	39,560.00	7.867488	311.24
Town Tax - 2014	414,872	36.5	39,560.00	5.419489	214.39
West Valley Fire TOTAL	167,093	0.0	71,800.00	2.094571	150.39
If 65 or over, and this is your primar	ry residence, you may be				
eligible for a Sr. Citizen exemption.	You must apply by 3/1.				

Property description(s): 40 06 06

Front of the building. Please use front door.

PENALTY SCHEDULE	Penalty/Interest	Amount	Total Due	TO
Due By: 01/31/2014	0.00	1,206.39	1,206.39	TO
02/28/2014	12.06	1,206.39	1,218.45	
03/31/2014	24.13	1.206.39	1.230.52	

FOTAL TAXES DUE

\$1,206.39

Apply For Third Party Notification By: 11/30/2014

Taxes paid by _____CA CH

CHECK BOX [] AND RETURN ENTIRE BILL FOR RECEIPT

Bill No. 001185 2014 TOWN & COUNTY TAXES 042200 11.002-2-10 RECEIVER'S STUB Ashford Town of: Pay By: 01/31/2014 Bank Code 017 0.00 1,206,39 1,206,39 School: Griffith Institute 02/28/2014 12.06 1,206.39 1,218.45 Property Address: 11301 Bolton Rd TOTAL TAXES DUE 03/31/2014 24.13 1,206.39 1,230.52 \$1,206.39

Spencer Wess 11301 Bolton Rd Springville, NY 14141



* For Fiscal Year 01/01/2014 to 12/31/2014

* Warrant Date 12/11/2013

Bill No. Sequence No.

001193

Page No.

1348 1 of 1

MAKE CHECKS PAYABLE TO:

Patricia R Dashnaw, Tax Coll PO Box 306

West Valley, NY 14171

716-942-6016 ext 8

TO PAY IN PERSON

Ashford Community Center 9377 Route 240 West Valley Jan Tu/Th 8-5 W 5-7 Sat 9-11 Feb Tu 8-2 Th 12-5

Mar Tu 8-2 Th 12-5

Stagner Louis C Stagner Cathyann 9814 Rock Springs Rd West Valley, NY 14171

SWIS S/B/L ADDRESS & LEGAL DESCRIPTION & CK DIGIT

20.003-1-23.3 042200

Address: 9814 Rock Springs Rd

Town of: Ashford

School: West Valley Central

NYS Tax & Finance School District Code:

150,800

62.00

243,226

240 - Rural res Roll Sect. 1

Parcel Acreage: 29.60 Account No. 1554 **Bank Code** 017

Estimated State Aid:

CNTY 19,991,024

TOWN 144,476

PROPERTY TAXPAYER'S BILL OF RIGHTS

The Total Assessed Value of this property is:

The Uniform Percentage of Value used to establish assessments in your municipality was:

The assessor estimates the Full Market Value of this property as of July 1, 2012 was:

If you feel your assessment is too high, you have the right to seek a reduction in the future. For further information,

please talk to your assessor or go to www.cattco.org/real_property. Please note that the period for filing complaints on the above assessment has passed.

Town Clerk/Tax Collector Office has been moved to the

Front of the building. Please use front door.

Exemption	<u>Value</u> <u>Tax Purpose</u>	Full Value Estimate	Exemption	Value	Tax Purpose	Full Value Estimate
Wvet C/t	7,440 COUNTY/TOW	N 12,000				

PROPERTY TAXES Taxing Purpose		Total Tax Levy	% Change From <u>Prior Year</u>	Taxable Assessed Value or Units	Rates per \$1000 or per Unit	Tax Amount
County Tax - 2014		1,022,579	5.0	143,360.00	13.406789	1,922.00
Medicaid		600,078	-2.0	143,360.00	7.867488	1,127.88
Town Tax - 2014		414,872	36.5	143,360.00	5.419489	776.94
West Valley Fire	TOTAL	167,093	0.0	150,800.00	2.094571	315.86
If 65 or over, and this is	your primary re	esidence, you may be				
eligible for a Sr. Citizen	exemption. Yo	ou must apply by 3/1.				
For more information, ca	all your assesso	r at 716/942-6016				

Property description(s): 40/47/48/5/6

J

TOTAL TAXES DUE

\$4,142.68

001193

Apply For Third Party Notification By: 11/30/2014

9814 Rock Springs Rd

CHECK BOX [] AND RETURN ENTIRE BILL FOR RECEIPT

2014 TOWN & COUNTY TAXES RECEIVER'S STUB Ashford Town of: Pay By: 01/31/2014 School: West Valley Central

4.142.68 Bank Code 017 0.00 4.142.68 02/28/2014 41.43 4,142.68 4,184.11 03/31/2014 4,142.68 4,225.53 82.85

TOTAL TAXES DUE \$4,142.68

042200 20.003-1-23.3

Bill No.

Stagner Louis C Stagner Cathyann 9814 Rock Springs Rd West Valley, NY 14171



* For Fiscal Year 01/01/2014 to 12/31/2014

* Warrant Date 12/11/2013

Bill No. Sequence No.

001194

Page No.

1349 1 of 1

MAKE CHECKS PAYABLE TO:

Patricia R Dashnaw, Tax Coll PO Box 306

West Valley, NY 14171 716-942-6016 ext 8

TO PAY IN PERSON

Ashford Community Center 9377 Route 240 West Valley Jan Tu/Th 8-5 W 5-7 Sat 9-11 Feb Tu 8-2 Th 12-5

Mar Tu 8-2 Th 12-5

Stahlev Derek R 10370 Fritz Rd West Valley, NY 14171

SWIS S/B/L ADDRESS & LEGAL DESCRIPTION & CK DIGIT

20.002-2-2.3 042200 Address: 10370 Fritz Rd Town of: Ashford

West Valley Central School:

NYS Tax & Finance School District Code:

65,400

210 - 1 Family Res Roll Sect. 1 Parcel Acreage: 2.38

Account No. 0978 **Bank Code** 017

Estimated State Aid:

CNTY 19,991,024

TOWN 144,476

PROPERTY TAXPAYER'S BILL OF RIGHTS

The Total Assessed Value of this property is:

For more information, call your assessor at 716/942-6016 Town Clerk/Tax Collector Office has been moved to the

The Uniform Percentage of Value used to establish assessments in your municipality was: 62.00 The assessor estimates the Full Market Value of this property as of July 1, 2012 was: 105,484

If you feel your assessment is too high, you have the right to seek a reduction in the future. For further information, please talk to your assessor or go to www.cattco.org/real_property. Please note that the period for filing complaints on the above assessment has passed.

Value Tax Purpose Full Value Estimate Value Exemption Exemption Tax Purpose Full Value Estimate

PROPERTY TAXES		% Change From	Taxable Assessed Value or Units	Rates per \$1000		
Taxing Purpose	Total Tax Levy	Prior Year		or per Unit	Tax Amount	
County Tax - 2014	1,022,579	5.0	65,400.00	13.406789	876.80	
Medicaid	600,078	-2.0	65,400.00	7.867488	514.53	
Town Tax - 2014	414,872	36.5	65,400.00	5.419489	354.43	
West Valley Fire TOTAL	167,093	0.0	65,400.00	2.094571	136.98	
If 65 or over, and this is your primary residence, you may be						
eligible for a Sr. Citizen exempti	on. You must apply by 3/1.					

Property description(s): 36 06 06

Front of the building. Please use front door.

Penaity/Interest	<u>Amount</u>	<u> 1 otai Due</u>
0.00	1,882.74	1,882.74
18.83	1,882.74	1,901.57
37.65	1,882.74	1,920.39
	0.00 18.83	0.00 1,882.74 18.83 1,882.74

TOTAL TAXES DUE

\$1,882.74

Apply For Third Party Notification By: 11/30/2014

CHECK BOX [] AND RETURN ENTIRE BILL FOR RECEIPT

Bill No. 001194 2014 TOWN & COUNTY TAXES 042200 20.002-2-2.3 RECEIVER'S STUB Ashford Town of: Pay By: 01/31/2014 Bank Code 017 0.00 1.882.74 1.882.74 School: West Valley Central 02/28/2014 18.83 1,882.74 1,901.57 Property Address: 10370 Fritz Rd TOTAL TAXES DUE 03/31/2014 37.65 1,882.74 1,920.39 \$1,882.74

Stahley Derek R 10370 Fritz Rd West Valley, NY 14171



* For Fiscal Year 01/01/2014 to 12/31/2014

* Warrant Date 12/11/2013

Bill No. Sequence No.

001214 1350

Page No. 1 of 1

MAKE CHECKS PAYABLE TO:

Patricia R Dashnaw, Tax Coll PO Box 306

West Valley, NY 14171

716-942-6016 ext 8

TO PAY IN PERSON

Ashford Community Center 9377 Route 240 West Valley Jan Tu/Th 8-5 W 5-7 Sat 9-11 Feb Tu 8-2 Th 12-5

Mar Tu 8-2 Th 12-5

Sullivan Curtis B Sullivan Lori J 5200 Roszyk Hill Rd Machias, NY 14101

SWIS S/B/L ADDRESS & LEGAL DESCRIPTION & CK DIGIT

042200 29.002-1-16.17 Address: 5200 Roszyk Hill Rd

Town of: Ashford

School: West Valley Central

NYS Tax & Finance School District Code:

47,800

62.00

77.097

Roll Sect. 1 210 - 1 Family Res

Parcel Acreage: 7.60 Account No. 1529 **Bank Code** 017

Estimated State Aid:

CNTY 19,991,024

TOWN 144,476

PROPERTY TAXPAYER'S BILL OF RIGHTS

The Total Assessed Value of this property is:

The Uniform Percentage of Value used to establish assessments in your municipality was:

The assessor estimates the Full Market Value of this property as of July 1, 2012 was:

If you feel your assessment is too high, you have the right to seek a reduction in the future. For further information, please talk to your assessor or go to www.cattco.org/real_property. Please note that the period for filing complaints on the above assessment has passed.

Town Clerk/Tax Collector Office has been moved to the

Front of the building. Please use front door.

Exemption	<u>Value</u>	Tax Purpose	Full Value Estimate	Exemption	Value	Tax Purpose	Full Value Estimate
------------------	--------------	-------------	---------------------	------------------	-------	-------------	---------------------

PROPERTY TAXES	<u>S</u>		% Change From	Taxable Assessed Value or Units	Rates per \$1000	
Taxing Purpose		Total Tax Levy	Prior Year		or per Unit	Tax Amount
County Tax - 2014		1,022,579	5.0	47,800.00	13.406789	640.84
Medicaid		600,078	-2.0	47,800.00	7.867488	376.07
Town Tax - 2014		414,872	36.5	47,800.00	5.419489	259.05
West Valley Fire	TOTAL	167,093	0.0	47,800.00	2.094571	100.12
West Valley Light	TOTAL	9,239	0.0	47,800.00	.743235	35.53
If 65 or over, and this is your primary residence, you may be						
eligible for a Sr. Citizen exemption. You must apply by 3/1.						
For more information, call your assessor at 716/942-6016						

Property description(s): 13-5-6

PENA	LTY SCHEDULE	Penalty/Interest	Amount	Total Due	TOTAL TAYED DIE	ф 1
Due B	By: 01/31/2014	0.00	1,411.61	1,411.61	TOTAL TAXES DUE	\$ 1
	02/28/2014	14.12	1,411.61	1,425.73		
	03/31/2014	28.23	1,411.61	1,439.84		

51,411.61

Apply For Third Party Notification By: 11/30/2014

CHECK BOX [] AND RETURN ENTIRE BILL FOR RECEIPT

		2014 TOWN & RECEIVE	& COUNTY TA	AXES		Bill No. 001214 042200 29.002-1-16.17
Town of:	Ashford	RECEIVE	K S SIUD			
School:	West Valley Central	Pay By: 01/31/2014	0.00	1,411.61	1,411.61	Bank Code 017
Property Address:	5200 Roszyk Hill Rd	02/28/2014	14.12	1,411.61	1,425.73	TOTAL TAXES DUE
	0200 11002jii 11111 110	03/31/2014	28.23	1,411.61	1,439.84	\$1,411.61

Sullivan Curtis B Sullivan Lori J 5200 Roszyk Hill Rd Machias, NY 14101



* For Fiscal Year 01/01/2014 to 12/31/2014

* Warrant Date 12/11/2013

Bill No. Sequence No.

001217 1351

Page No. 1 of 1

MAKE CHECKS PAYABLE TO:

Patricia R Dashnaw, Tax Coll

PO Box 306

West Valley, NY 14171

716-942-6016 ext 8

TO PAY IN PERSON

Ashford Community Center 9377 Route 240 West Valley Jan Tu/Th 8-5 W 5-7 Sat 9-11

Feb Tu 8-2 Th 12-5 Mar Tu 8-2 Th 12-5

Sundeen William C Jr Sundeen Michelle R 5546 Ashford Hollow Rd

West Valley, NY 14171

SWIS S/B/L ADDRESS & LEGAL DESCRIPTION & CK DIGIT

29.001-2-12.1 042200

Address: 5546 Ashford Hollow Rd

Town of: Ashford

West Valley Central School:

NYS Tax & Finance School District Code:

240 - Rural res Roll Sect. 1

Parcel Acreage: 33.80

82,500

62.00

133.065

Account No. 0020 **Bank Code** 017

Estimated State Aid:

CNTY 19,991,024

TOWN 144,476

PROPERTY TAXPAYER'S BILL OF RIGHTS

The Total Assessed Value of this property is:

The Uniform Percentage of Value used to establish assessments in your municipality was:

The assessor estimates the Full Market Value of this property as of July 1, 2012 was:

If you feel your assessment is too high, you have the right to seek a reduction in the future. For further information, please talk to your assessor or go to www.cattco.org/real_property. Please note that the period for filing complaints

on the above assessment has passed.

Exemption	<u>Value Tax Purpose</u> <u>Full Value Estimate</u>	<u>Exemption</u>	<u>Value Tax Purpose</u> <u>Full Value Estimate</u>
Cvet C/t	12,400 COUNTY/TOWN 20,000	Cvet C/t	12,400 COUNTY/TOWN 20,000
Dvet C/t	24,800 COUNTY/TOWN 40,000	Dvet C/t	12,375 COUNTY/TOWN 19,960

PROPERTY TAXES		% Change From	Taxable Assessed Value or Units	Rates per \$1000		
Taxing Purpose		Total Tax Levy	Prior Year		or per Unit	Tax Amount
County Tax - 2014		1,022,579	5.0	20,525.00	13.406789	275.17
Medicaid		600,078	-2.0	20,525.00	7.867488	161.48
Town Tax - 2014		414,872	36.5	20,525.00	5.419489	111.24
West Valley Fire	TOTAL	167,093	0.0	82,500.00	2.094571	172.80
If 65 or over, and this is your primary residence, you may be						

eligible for a Sr. Citizen exemption. You must apply by 3/1. For more information, call your assessor at 716/942-6016 Town Clerk/Tax Collector Office has been moved to the

Front of the building. Please use front door.

MAY BE SUBJECT TO PAYMENT UNDER AG DIST LAW UNTIL 2015

Property description(s): 21 05 06

PENALTY SCHEDULE	Penalty/Interest	Amount	Total Due
Due By: 01/31/2014	0.00	720.69	720.69
02/28/2014	7.21	720.69	727.90
03/31/2014	14.41	720.69	735.10

TOTAL TAXES DUE

\$720.69

001217

Apply For Third Party Notification By: 11/30/2014

West Valley Central

5546 Ashford Hollow Rd

CHECK BOX [] AND RETURN ENTIRE BILL FOR RECEIPT

2014 TOWN & COUNTY TAXES RECEIVER'S STUB Ashford

Pay By: 01/31/2014 0.00 720.69 720.69 02/28/2014 7.21 720.69 727.90 03/31/2014 14.41 720.69 735.10

TOTAL TAXES DUE \$720.69

042200 29.001-2-12.1

Bank Code 017

Bill No.

Sundeen William C Jr Sundeen Michelle R 5546 Ashford Hollow Rd West Valley, NY 14171

Town of:

School:



* For Fiscal Year 01/01/2014 to 12/31/2014

* Warrant Date 12/11/2013

Bill No. Sequence No.

001221 1352

Page No.

1 of 1

MAKE CHECKS PAYABLE TO:

Patricia R Dashnaw, Tax Coll PO Box 306

West Valley, NY 14171

716-942-6016 ext 8

TO PAY IN PERSON

Ashford Community Center 9377 Route 240 West Valley Jan Tu/Th 8-5 W 5-7 Sat 9-11 Feb Tu 8-2 Th 12-5

Mar Tu 8-2 Th 12-5

Szabo Char M 8920 Us Rte 219 West Valley, NY 14171

SWIS S/B/L ADDRESS & LEGAL DESCRIPTION & CK DIGIT

28.004-2-14 042200 Address:

8920 Us Rte 219

Town of: Ashford

West Valley Central School:

NYS Tax & Finance School District Code:

102,000

62.00

164,516

210 - 1 Family Res Roll Sect. 1

Parcel Acreage: 14.55 Account No. 0562 **Bank Code** 017

Estimated State Aid:

CNTY 19,991,024

TOWN 144,476

PROPERTY TAXPAYER'S BILL OF RIGHTS

The Total Assessed Value of this property is:

For more information, call your assessor at 716/942-6016 Town Clerk/Tax Collector Office has been moved to the

The Uniform Percentage of Value used to establish assessments in your municipality was: The assessor estimates the Full Market Value of this property as of July 1, 2012 was:

If you feel your assessment is too high, you have the right to seek a reduction in the future. For further information,

please talk to your assessor or go to www.cattco.org/real_property. Please note that the period for filing complaints on the above assessment has passed.

Value Tax Purpose Full Value Estimate Value Exemption Exemption Tax Purpose Full Value Estimate

PROPERTY TAXES	<u>S</u>		% Change From	Taxable Assessed Value or Units	Rates per \$1000	
Taxing Purpose		Total Tax Levy	Prior Year		or per Unit	Tax Amount
County Tax - 2014		1,022,579	5.0	102,000.00	13.406789	1,367.49
Medicaid		600,078	-2.0	102,000.00	7.867488	802.48
Town Tax - 2014		414,872	36.5	102,000.00	5.419489	552.79
West Valley Fire	TOTAL	167,093	0.0	102,000.00	2.094571	213.65
If 65 or over, and this is your primary residence, you may be						
eligible for a Sr. Citizen exemption. You must apply by 3/1.						

Property description(s): 44 05 06

Front of the building. Please use front door.

PENALTY SCHEDULE	Penalty/Interest	Amount	<u> 1 otal Due</u>
Due By: 01/31/2014	0.00	2,936.41	2,936.41
02/28/2014	29.36	2,936.41	2,965.77
03/31/2014	58.73	2,936.41	2,995.14

TOTAL TAXES DUE

\$2,936.41

001221

28.004-2-14

Apply For Third Party Notification By: 11/30/2014

8920 Us Rte 219

CHECK BOX [] AND RETURN ENTIRE BILL FOR RECEIPT

2014 TOWN & COUNTY TAXES RECEIVER'S STUB Ashford Town of: School: West Valley Central

Pay By: 01/31/2014 0.00 2,936,41 2,936,41 02/28/2014 29.36 2,936.41 2,965.77 03/31/2014 58.73 2,936.41 2,995.14

TOTAL TAXES DUE \$2,936.41

Bill No.

042200

Bank Code 017

Szabo Char M 8920 Us Rte 219 West Valley, NY 14171



* For Fiscal Year 01/01/2014 to 12/31/2014

* Warrant Date 12/11/2013

Bill No. Sequence No.

001244 1353

Page No. 1 of 1

MAKE CHECKS PAYABLE TO:

Patricia R Dashnaw, Tax Coll PO Box 306

West Valley, NY 14171

716-942-6016 ext 8

TO PAY IN PERSON

Ashford Community Center 9377 Route 240 West Valley Jan Tu/Th 8-5 W 5-7 Sat 9-11 Feb Tu 8-2 Th 12-5

Mar Tu 8-2 Th 12-5

Tomczyk Barbara 7115 Connoisaurauley Rd West Valley, NY 14171

SWIS S/B/L ADDRESS & LEGAL DESCRIPTION & CK DIGIT

19.001-2-21.5 042200

Address: 7115 Connoisarauley Rd

Town of: Ashford

School: West Valley Central

NYS Tax & Finance School District Code:

50,000

62.00

80.645

210 - 1 Family Res Roll Sect. 1

Parcel Acreage: 2.60 1117

Account No. **Bank Code** 017

Estimated State Aid:

CNTY 19,991,024

TOWN 144,476

PROPERTY TAXPAYER'S BILL OF RIGHTS

The Total Assessed Value of this property is:

The Uniform Percentage of Value used to establish assessments in your municipality was: The assessor estimates the Full Market Value of this property as of July 1, 2012 was:

If you feel your assessment is too high, you have the right to seek a reduction in the future. For further information, please talk to your assessor or go to www.cattco.org/real_property. Please note that the period for filing complaints on the above assessment has passed.

Value Tax Purpose Full Value Estimate Value Exemption Exemption Tax Purpose Full Value Estimate

PROPERTY TAXES		% Change From	Taxable Assessed Value or Units	Rates per \$1000		
Taxing Purpose	Total Tax Levy	Prior Year		or per Unit	Tax Amount	
County Tax - 2014	1,022,579	5.0	50,000.00	13.406789	670.34	
Medicaid	600,078	-2.0	50,000.00	7.867488	393.37	
Town Tax - 2014	414,872	36.5	50,000.00	5.419489	270.97	
West Valley Fire TOTAL	167,093	0.0	50,000.00	2.094571	104.73	
If 65 or over, and this is your primary residence, you may be						
1: 11 0 0 000	. 37 . 1.1.2/1					

eligible for a Sr. Citizen exemption. You must apply by 3/1. For more information, call your assessor at 716/942-6016 Town Clerk/Tax Collector Office has been moved to the Front of the building. Please use front door.

Property description(s): 01 06 07

PENALTY SCHEDULE	Penalty/Interest	<u>Amount</u>	Total Due
Due By: 01/31/2014	0.00	1,439.41	1,439.41
02/28/2014	14.39	1,439.41	1,453.80
03/31/2014	28.79	1,439,41	1.468.20

TOTAL TAXES DUE

28.79

\$1,439.41

001244

\$1,439.41

Apply For Third Party Notification By: 11/30/2014

1,468.20

CHECK BOX [] AND RETURN ENTIRE BILL FOR RECEIPT

Bill No. 2014 TOWN & COUNTY TAXES 042200 19.001-2-21.5 RECEIVER'S STUB Ashford Town of: Pay By: 01/31/2014 Bank Code 017 0.00 1,439,41 1,439,41 School: West Valley Central 02/28/2014 14.39 1,439.41 1,453.80 Property Address: 7115 Connoisarauley Rd TOTAL TAXES DUE

03/31/2014

Tomczyk Barbara 7115 Connoisaurauley Rd West Valley, NY 14171



1,439.41

* For Fiscal Year 01/01/2014 to 12/31/2014

MAKE CHECKS PAYABLE TO:

Patricia R Dashnaw, Tax Coll

West Valley, NY 14171

716-942-6016 ext 8

PO Box 306

* Warrant Date 12/11/2013

TO PAY IN PERSON

Ashford Community Center

9377 Route 240 West Valley

Feb Tu 8-2 Th 12-5

Mar Tu 8-2 Th 12-5

Jan Tu/Th 8-5 W 5-7 Sat 9-11

Bill No. Sequence No.

001259

Page No. 1 of 1

1354

SWIS S/B/L ADDRESS & LEGAL DESCRIPTION & CK DIGIT

11.003-1-3.2 042200

Address: 6154 Emerson Rd

Town of: Ashford

Griffith Institute School:

Estimated State Aid:

NYS Tax & Finance School District Code:

64,900

62.00

104,677

210 - 1 Family Res Roll Sect. 1

Parcel Acreage: 2.50 Account No. 0189 **Bank Code** 017

CNTY 19,991,024

TOWN 144,476

PROPERTY TAXPAYER'S BILL OF RIGHTS

Underhill Duane N

6154 Emerson Rd West Valley, NY 14171

The Total Assessed Value of this property is:

The Uniform Percentage of Value used to establish assessments in your municipality was:

The assessor estimates the Full Market Value of this property as of July 1, 2012 was:

If you feel your assessment is too high, you have the right to seek a reduction in the future. For further information, please talk to your assessor or go to www.cattco.org/real_property. Please note that the period for filing complaints

on the above assessment has passed.

For more information, call your assessor at 716/942-6016 Town Clerk/Tax Collector Office has been moved to the

Value Tax Purpose Full Value Estimate Value Exemption Exemption Tax Purpose Full Value Estimate

PROPERTY TAXES <u>Taxing Purpose</u>	Total Tax Levy	% Change From <u>Prior Year</u>	Taxable Assessed Value or Units	Rates per \$1000 or per Unit	Tax Amount	
County Tax - 2014	1,022,579	5.0	64,900.00	13.406789	870.10	
Medicaid	600,078	-2.0	64,900.00	7.867488	510.60	
Town Tax - 2014	414,872	36.5	64,900.00	5.419489	351.72	
West Valley Fire TOTAL	167,093	0.0	64,900.00	2.094571	135.94	
If 65 or over, and this is your primary residence, you may be						
eligible for a Sr. Citizen exemption. You must apply by 3/1.						

Property description(s): 64 06 06

Front of the building. Please use front door.

PENALTY SCHEDU	LE <u>Penaity/Interest</u>	<u>Amount</u>	Total Due
Due By: 01/31/2014	0.00	1,868.36	1,868.36
02/28/2014	18.68	1,868.36	1,887.04
03/31/2014	37.37	1,868.36	1,905.73

TOTAL TAXES DUE

\$1,868.36

Apply For Third Party Notification By: 11/30/2014

CHECK BOX [] AND RETURN ENTIRE BILL FOR RECEIPT

Bill No. 001259 2014 TOWN & COUNTY TAXES 042200 11.003-1-3.2 RECEIVER'S STUB Ashford Town of: Pay By: 01/31/2014 Bank Code 017 0.00 1.868.36 1.868.36 School: Griffith Institute 02/28/2014 18.68 1,868.36 1,887.04 Property Address: TOTAL TAXES DUE 6154 Emerson Rd 03/31/2014 37.37 1,868.36 1,905.73 \$1,868.36

Underhill Duane N 6154 Emerson Rd West Valley, NY 14171



* For Fiscal Year 01/01/2014 to 12/31/2014

* Warrant Date 12/11/2013

Bill No. Sequence No. Page No.

001260

1355 1 of 1

MAKE CHECKS PAYABLE TO:

Patricia R Dashnaw, Tax Coll

PO Box 306 West Valley, NY 14171

716-942-6016 ext 8

TO PAY IN PERSON

Ashford Community Center 9377 Route 240 West Valley Jan Tu/Th 8-5 W 5-7 Sat 9-11 Feb Tu 8-2 Th 12-5

Mar Tu 8-2 Th 12-5

Underhill Duane N 6154 Emerson Rd West Valley, NY 14171

SWIS S/B/L ADDRESS & LEGAL DESCRIPTION & CK DIGIT

11.003-1-30 042200 Address: Emerson Rd Town of: Ashford

Griffith Institute School:

NYS Tax & Finance School District Code:

3,200

62.00

5.161

314 - Rural vac<10 Roll Sect. 1 **Parcel Dimensions:** 67.00 X 361.00

Account No. 1026 **Bank Code** 017

Estimated State Aid:

CNTY 19,991,024

TOWN 144,476

PROPERTY TAXPAYER'S BILL OF RIGHTS

The Total Assessed Value of this property is:

The Uniform Percentage of Value used to establish assessments in your municipality was: The assessor estimates the Full Market Value of this property as of July 1, 2012 was:

If you feel your assessment is too high, you have the right to seek a reduction in the future. For further information, please talk to your assessor or go to www.cattco.org/real_property. Please note that the period for filing complaints on the above assessment has passed.

Town Clerk/Tax Collector Office has been moved to the

Front of the building. Please use front door.

Value Tax Purpose Full Value Estimate Value Exemption Exemption Tax Purpose Full Value Estimate

PROPERTY TAXES	<u>S</u>		% Change From	Taxable Assessed Value or Units	Rates per \$1000			
Taxing Purpose		Total Tax Levy	Prior Year		or per Unit	Tax Amount		
County Tax - 2014		1,022,579	5.0	3,200.00	13.406789	42.90		
Medicaid		600,078	-2.0	3,200.00	7.867488	25.18		
Town Tax - 2014		414,872	36.5	3,200.00	5.419489	17.34		
West Valley Fire	TOTAL	167,093	0.0	3,200.00	2.094571	6.70		
If 65 or over, and this is your primary residence, you may be								
eligible for a Sr. Citizen exemption. You must apply by 3/1.								
For more information, call your assessor at 716/942-6016								

Property description(s): 64 06 06

Penaity/Interest	<u>Amount</u>	<u> 1 otal Due</u>
0.00	92.12	92.12
0.92	92.12	93.04
1.84	92.12	93.96
	0.00 0.92	0.00 92.12 0.92 92.12

TOTAL TAXES DUE

\$92.12

Apply For Third Party Notification By: 11/30/2014

CHECK BOX [] AND RETURN ENTIRE BILL FOR RECEIPT

Bill No. 001260 2014 TOWN & COUNTY TAXES 042200 11.003-1-30 RECEIVER'S STUB Ashford Town of: 92.12 Bank Code 017 Pay By: 01/31/2014 0.00 92.12 School: Griffith Institute 02/28/2014 0.92 92.12 93.04 Property Address: TOTAL TAXES DUE Emerson Rd 92.12 93.96 03/31/2014 1.84 \$92.12

Underhill Duane N 6154 Emerson Rd West Valley, NY 14171



* For Fiscal Year 01/01/2014 to 12/31/2014

MAKE CHECKS PAYABLE TO:

* Warrant Date 12/11/2013

Bill No. Sequence No. Page No.

1.19

001287

1356 1 of 1

TO PAY IN PERSON

Patricia R Dashnaw, Tax Coll

PO Box 306 West Valley, NY 14171

716-942-6016 ext 8

Ashford Community Center 9377 Route 240 West Valley Jan Tu/Th 8-5 W 5-7 Sat 9-11

Feb Tu 8-2 Th 12-5 Mar Tu 8-2 Th 12-5

Watkins Michael L Watkins Lori 10985 Rte 240 West Valley, NY 14171 SWIS S/B/L ADDRESS & LEGAL DESCRIPTION & CK DIGIT

11.003-1-4.3 042200

Address: 10985 Nys Rte 240

Town of: Ashford

Griffith Institute School:

NYS Tax & Finance School District Code:

39,200

62.00

63,226

210 - 1 Family Res

Roll Sect. 1

Parcel Acreage:

1008

Account No. **Bank Code** 017

Estimated State Aid:

CNTY 19,991,024

TOWN 144,476

PROPERTY TAXPAYER'S BILL OF RIGHTS

The Total Assessed Value of this property is:

The Uniform Percentage of Value used to establish assessments in your municipality was: The assessor estimates the Full Market Value of this property as of July 1, 2012 was:

If you feel your assessment is too high, you have the right to seek a reduction in the future. For further information, please talk to your assessor or go to www.cattco.org/real_property. Please note that the period for filing complaints on the above assessment has passed.

Value Tax Purpose Full Value Estimate Value Exemption Exemption Tax Purpose Full Value Estimate

PROPERTY TAXES		% Change From	Taxable Assessed Value or Units	Rates per_\$1000				
Taxing Purpose	Total Tax Levy	Prior Year		<u>or per Unit</u>	Tax Amount			
County Tax - 2014	1,022,579	5.0	39,200.00	13.406789	525.55			
Medicaid	600,078	-2.0	39,200.00	7.867488	308.41			
Town Tax - 2014	414,872	36.5	39,200.00	5.419489	212.44			
West Valley Fire TOTAL	167,093	0.0	39,200.00	2.094571	82.11			
If 65 or over, and this is your primary residence, you may be								
eligible for a Sr. Citizen exemption. You must apply by 3/1.								

For more information, call your assessor at 716/942-6016 Town Clerk/Tax Collector Office has been moved to the Front of the building. Please use front door.

Property description(s): 59 06 06

Penalty/Interest	Amount	<u> 1 otai Due</u>
0.00	1,128.51	1,128.51
11.29	1,128.51	1,139.80
22.57	1,128.51	1,151.08
	0.00 11.29	0.00 1,128.51 11.29 1,128.51

TOTAL TAXES DUE

\$1,128.51

Apply For Third Party Notification By: 11/30/2014

CHECK BOX [] AND RETURN ENTIRE BILL FOR RECEIPT

Bill No. 001287 2014 TOWN & COUNTY TAXES 042200 11.003-1-4.3 RECEIVER'S STUB Ashford Town of: Pay By: 01/31/2014 Bank Code 017 0.00 1.128.51 1.128.51 School: Griffith Institute 02/28/2014 11.29 1,128.51 1,139.80 Property Address: 10985 Nys Rte 240 TOTAL TAXES DUE 03/31/2014 22.57 1,128.51 1,151.08 \$1,128.51

Watkins Michael L Watkins Lori 10985 Rte 240 West Valley, NY 14171



* For Fiscal Year 01/01/2014 to 12/31/2014

* Warrant Date 12/11/2013

Bill No. Sequence No.

001289

Page No. 1 of 1

1357

MAKE CHECKS PAYABLE TO:

Patricia R Dashnaw, Tax Coll PO Box 306

West Valley, NY 14171

716-942-6016 ext 8

TO PAY IN PERSON

Ashford Community Center 9377 Route 240 West Valley Jan Tu/Th 8-5 W 5-7 Sat 9-11

Feb Tu 8-2 Th 12-5 Mar Tu 8-2 Th 12-5

Watters Sharon M 5190 Gooseneck Rd West Valley, NY 14171 SWIS S/B/L ADDRESS & LEGAL DESCRIPTION & CK DIGIT

20.002-2-1.3 042200

Address: 5190 Gooseneck Rd

Town of: Ashford

West Valley Central School:

NYS Tax & Finance School District Code:

69,000

62.00

111,290

210 - 1 Family Res Roll Sect. 1

Parcel Acreage: 2.80 Account No. 1492 **Bank Code** 017

Estimated State Aid:

CNTY 19,991,024

TOWN 144,476

PROPERTY TAXPAYER'S BILL OF RIGHTS

The Total Assessed Value of this property is:

The Uniform Percentage of Value used to establish assessments in your municipality was: The assessor estimates the Full Market Value of this property as of July 1, 2012 was:

If you feel your assessment is too high, you have the right to seek a reduction in the future. For further information, please talk to your assessor or go to www.cattco.org/real_property. Please note that the period for filing complaints

on the above assessment has passed.

Value Tax Purpose Full Value Estimate Value Exemption Exemption Tax Purpose Full Value Estimate

PROPERTY TAXES		% Change From	Taxable Assessed Value or Units	Rates per \$1000				
Taxing Purpose	Total Tax Levy	Prior Year		or per Unit	Tax Amount			
County Tax - 2014	1,022,579	5.0	69,000.00	13.406789	925.07			
Medicaid	600,078	-2.0	69,000.00	7.867488	542.86			
Town Tax - 2014	414,872	36.5	69,000.00	5.419489	373.94			
West Valley Fire TOTAL	167,093	0.0	69,000.00	2.094571	144.53			
If 65 or over, and this is your primary residence, you may be								
eligible for a Sr. Citizen exemption. You must apply by 3/1								

eligible for a Sr. Citizen exemption. You must apply by 3/1. For more information, call your assessor at 716/942-6016 Town Clerk/Tax Collector Office has been moved to the Front of the building. Please use front door.

Property description(s): 36-06-06

PENALTY SCHEDULE	Penalty/Interest	Amount	Total Due	TOTAL TAVECDIE	ф
Due By: 01/31/2014	0.00	1,986.40	1,986.40	TOTAL TAXES DUE	•
02/28/2014	19.86	1,986.40	2,006.26		
03/31/2014	39.73	1,986.40	2,026.13		

\$1,986.40

Apply For Third Party Notification By: 11/30/2014

CHECK BOX [] AND RETURN ENTIRE BILL FOR RECEIPT

Bill No. 001289 2014 TOWN & COUNTY TAXES 042200 20.002-2-1.3 RECEIVER'S STUB Ashford Town of: Pay By: 01/31/2014 Bank Code 017 0.00 1,986,40 1.986.40 School: West Valley Central 02/28/2014 19.86 1,986.40 2,006.26 Property Address: 5190 Gooseneck Rd TOTAL TAXES DUE 03/31/2014 39.73 1,986.40 2,026.13 \$1,986.40

Watters Sharon M 5190 Gooseneck Rd West Valley, NY 14171



* For Fiscal Year 01/01/2014 to 12/31/2014

* Warrant Date 12/11/2013

Bill No. Sequence No.

001334

Page No.

1358 1 of 1

MAKE CHECKS PAYABLE TO:

Patricia R Dashnaw, Tax Coll PO Box 306

West Valley, NY 14171

716-942-6016 ext 8

TO PAY IN PERSON

Ashford Community Center 9377 Route 240 West Valley Jan Tu/Th 8-5 W 5-7 Sat 9-11

Feb Tu 8-2 Th 12-5 Mar Tu 8-2 Th 12-5

Wilber Todd Wilber Elizabeth 5644 Ashford Hollow Rd West Valley, NY 14171

SWIS S/B/L ADDRESS & LEGAL DESCRIPTION & CK DIGIT

29.001-2-5 042200

Address: 5620 Ashford Hollow Rd

Town of: Ashford

West Valley Central School:

NYS Tax & Finance School District Code:

59,600

62.00

96,129

210 - 1 Family Res Roll Sect. 1

Parcel Acreage: 4.50 Account No. 0314 **Bank Code** 017

Estimated State Aid:

CNTY 19,991,024

TOWN 144,476

PROPERTY TAXPAYER'S BILL OF RIGHTS

The Total Assessed Value of this property is:

Town Clerk/Tax Collector Office has been moved to the

Front of the building. Please use front door.

The Uniform Percentage of Value used to establish assessments in your municipality was: The assessor estimates the Full Market Value of this property as of July 1, 2012 was:

If you feel your assessment is too high, you have the right to seek a reduction in the future. For further information, please talk to your assessor or go to www.cattco.org/real_property. Please note that the period for filing complaints on the above assessment has passed.

Value Tax Purpose Full Value Estimate Value Exemption Exemption Tax Purpose Full Value Estimate

PROPERTY TAXES			% Change From	Taxable Assessed Value or Units	Rates per \$1000		
Taxing Purpose	Total	al Tax Levy	Prior Year	Turner response value of Critic	or per Unit	Tax Amount	
County Tax - 2014		1,022,579	5.0	59,600.00	13.406789	799.04	
Medicaid		600,078	-2.0	59,600.00	7.867488	468.90	
Town Tax - 2014		414,872	36.5	59,600.00	5.419489	323.00	
West Valley Fire TO	OTAL	167,093	0.0	59,600.00	2.094571	124.84	
If 65 or over, and this is your primary residence, you may be							
eligible for a Sr. Citizen exemption. You must apply by 3/1.							
For more information, call your assessor at 716/942-6016							

Property description(s): 21 05 06

LE <u>Penaity/Interest</u>	<u>Amount</u>	<u> 1 otai Due</u>
0.00	1,715.78	1,715.78
17.16	1,715.78	1,732.94
34.32	1,715.78	1,750.10
	0.00 17.16	0.00 1,715.78 17.16 1,715.78

TOTAL TAXES DUE

\$1,715.78

Apply For Third Party Notification By: 11/30/2014

CHECK BOX [] AND RETURN ENTIRE BILL FOR RECEIPT

Bill No. 001334 2014 TOWN & COUNTY TAXES 042200 RECEIVER'S STUB 29.001-2-5 Ashford Town of: Pay By: 01/31/2014 Bank Code 017 0.00 1.715.78 1.715.78 School: West Valley Central 02/28/2014 17.16 1,715.78 1,732.94 Property Address: 5620 Ashford Hollow Rd TOTAL TAXES DUE 03/31/2014 34.32 1,715.78 1,750.10 \$1,715.78

Wilber Todd Wilber Elizabeth 5644 Ashford Hollow Rd West Valley, NY 14171



* For Fiscal Year 01/01/2014 to 12/31/2014

* Warrant Date 12/11/2013

Bill No. Sequence No.

001338 1359

Page No. 1 of 1

MAKE CHECKS PAYABLE TO:

Patricia R Dashnaw, Tax Coll PO Box 306

West Valley, NY 14171

716-942-6016 ext 8

TO PAY IN PERSON

Ashford Community Center 9377 Route 240 West Valley Jan Tu/Th 8-5 W 5-7 Sat 9-11

Feb Tu 8-2 Th 12-5 Mar Tu 8-2 Th 12-5

Willett Christian A 152 Wendel St Depew, NY 14043

SWIS S/B/L ADDRESS & LEGAL DESCRIPTION & CK DIGIT

28.002-2-20 042200

Address: 6503 Ashford Hollow Rd

Town of: Ashford

West Valley Central School:

NYS Tax & Finance School District Code:

36,200

62.00

58,387

260 - Seasonal res Roll Sect. 1

Parcel Acreage: 3.90 Account No. 0649 **Bank Code** 017

Estimated State Aid:

CNTY 19,991,024

TOWN 144,476

PROPERTY TAXPAYER'S BILL OF RIGHTS

The Total Assessed Value of this property is:

Town Clerk/Tax Collector Office has been moved to the

Front of the building. Please use front door.

The Uniform Percentage of Value used to establish assessments in your municipality was:

The assessor estimates the Full Market Value of this property as of July 1, 2012 was:

If you feel your assessment is too high, you have the right to seek a reduction in the future. For further information, please talk to your assessor or go to www.cattco.org/real_property. Please note that the period for filing complaints

on the above assessment has passed. Value Tax Purpose Full Value Estimate Value Exemption Exemption Tax Purpose Full Value Estimate

PROPERTY TAXE <u>Taxing Purpose</u>	<u>S</u>	Total Tax Levy	% Change From <u>Prior Year</u>	Taxable Assessed Value or Units	Rates per \$1000 or per Unit	Tax Amount		
County Tax - 2014		1,022,579	5.0	36,200.00	13.406789	485.33		
Medicaid		600,078	-2.0	36,200.00	7.867488	284.80		
Town Tax - 2014		414,872	36.5	36,200.00	5.419489	196.19		
West Valley Fire	TOTAL	167,093	0.0	36,200.00	2.094571	75.82		
If 65 or over, and this is your primary residence, you may be								
eligible for a Sr. Citizen exemption. You must apply by 3/1.								
For more information, call your assessor at 716/942-6016								

Property description(s): 45 05 06

PENALTI SCHEDULE	r enanty/interest	Amount	Total Due
Due By: 01/31/2014	0.00	1,042.14	1,042.14
02/28/2014	10.42	1,042.14	1,052.56
03/31/2014	20.84	1,042.14	1,062.98

TOTAL TAXES DUE

\$1,042.14

Apply For Third Party Notification By: 11/30/2014

CHECK BOX [] AND RETURN ENTIRE BILL FOR RECEIPT

Bill No. 001338 2014 TOWN & COUNTY TAXES 042200 RECEIVER'S STUB 28.002-2-20 Ashford Town of: Pay By: 01/31/2014 Bank Code 017 0.00 1.042.14 1.042.14 School: West Valley Central 02/28/2014 10.42 1,042.14 1,052.56 Property Address: 6503 Ashford Hollow Rd TOTAL TAXES DUE 03/31/2014 20.84 1,042.14 1,062.98 \$1,042.14

Willett Christian A 152 Wendel St Depew, NY 14043



* For Fiscal Year 01/01/2014 to 12/31/2014

* Warrant Date 12/11/2013

Bill No. Sequence No.

001358

Page No.

1360 1 of 1

MAKE CHECKS PAYABLE TO:

Patricia R Dashnaw, Tax Coll PO Box 306

West Valley, NY 14171

716-942-6016 ext 8

TO PAY IN PERSON

Ashford Community Center 9377 Route 240 West Valley Jan Tu/Th 8-5 W 5-7 Sat 9-11

Feb Tu 8-2 Th 12-5 Mar Tu 8-2 Th 12-5

Winsor Michael L Winsor Ryanne B 9331 NYŠ Rte 240 West Valley, NY 14171

SWIS S/B/L ADDRESS & LEGAL DESCRIPTION & CK DIGIT

29.011-1-10 042200

Address: 9331 Nys Rte 240

Town of: Ashford

School: West Valley Central

NYS Tax & Finance School District Code:

56,500

62.00

91.129

210 - 1 Family Res Roll Sect. 1

Parcel Dimensions: 57.70 X 330.00

Account No. 0245 **Bank Code** 017

Estimated State Aid:

CNTY 19,991,024

TOWN 144,476

PROPERTY TAXPAYER'S BILL OF RIGHTS

The Total Assessed Value of this property is:

The Uniform Percentage of Value used to establish assessments in your municipality was: The assessor estimates the Full Market Value of this property as of July 1, 2012 was:

If you feel your assessment is too high, you have the right to seek a reduction in the future. For further information, please talk to your assessor or go to www.cattco.org/real_property. Please note that the period for filing complaints

on the above assessment has passed.

Town Clerk/Tax Collector Office has been moved to the

Exemption	Value	Tax Purpose	Full Value Estimate	Exemption	Value	Tax Purpose	Full Value Estimate
Exchiption	v aruc	Tux Turpose	I dii value Estillate	Excliption	v aruc	Tax Turpose	Tull value Estillate

PROPERTY TAXES Taxing Purpose	<u>S</u>	Total Tax Levy	% Change From Prior Year	Taxable Assessed Value or Units	Rates per \$1000 or per Unit	Tax Amount	
County Tax - 2014		1,022,579	5.0	56,500.00	13.406789	757.48	
Medicaid		600,078	-2.0	56,500.00	7.867488	444.51	
Town Tax - 2014		414,872	36.5	56,500.00	5.419489	306.20	
West Valley Fire	TOTAL	167,093	0.0	56,500.00	2.094571	118.34	
West Valley Light	TOTAL	9,239	0.0	56,500.00	.743235	41.99	
If 65 or over, and this is your primary residence, you may be							
eligible for a Sr. Citizen exemption. You must apply by 3/1.							
For more information, call your assessor at 716/942-6016							

Property description(s): 22 -05 -06

Front of the building. Please use front door.

renaity/interest	Amount	Total Due
0.00	1,668.52	1,668.52
16.69	1,668.52	1,685.21
33.37	1,668.52	1,701.89
	0.00 16.69	0.00 1,668.52 16.69 1,668.52

TOTAL TAXES DUE

\$1,668.52

Apply For Third Party Notification By: 11/30/2014

CHECK BOX [] AND RETURN ENTIRE BILL FOR RECEIPT

Bill No. 001358 2014 TOWN & COUNTY TAXES 042200 29.011-1-10 RECEIVER'S STUB Ashford Town of: 1,668.52 Bank Code 017 Pay By: 01/31/2014 0.00 1.668.52 School: West Valley Central 02/28/2014 16.69 1,668.52 1,685.21 Property Address: 9331 Nys Rte 240 TOTAL TAXES DUE 03/31/2014 1,668.52 1,701.89 33.37 \$1,668.52

Winsor Michael L Winsor Ryanne B 9331 NYS Rte 240 West Valley, NY 14171



* For Fiscal Year 01/01/2014 to 12/31/2014

* Warrant Date 12/11/2013

Bill No. Sequence No.

001369

Page No.

1361 1 of 1

MAKE CHECKS PAYABLE TO:

Patricia R Dashnaw, Tax Coll PO Box 306

West Valley, NY 14171

716-942-6016 ext 8

TO PAY IN PERSON

Ashford Community Center 9377 Route 240 West Valley Jan Tu/Th 8-5 W 5-7 Sat 9-11

Feb Tu 8-2 Th 12-5 Mar Tu 8-2 Th 12-5

Worral Donald J Worral Denise M 9206 Us Rte 219 West Valley, NY 14171

SWIS S/B/L ADDRESS & LEGAL DESCRIPTION & CK DIGIT

28.007-1-9 042200 Address: 9206 Us Rte 219

Town of: Ashford

West Valley Central School:

NYS Tax & Finance School District Code:

210 - 1 Family Res Roll Sect. 1 2.47

47,600

62.00

76,774

Parcel Acreage: Account No. 0255 **Bank Code** 017

Estimated State Aid:

CNTY 19,991,024

TOWN 144,476

PROPERTY TAXPAYER'S BILL OF RIGHTS

The Total Assessed Value of this property is:

The Uniform Percentage of Value used to establish assessments in your municipality was:

The assessor estimates the Full Market Value of this property as of July 1, 2012 was:

If you feel your assessment is too high, you have the right to seek a reduction in the future. For further information, please talk to your assessor or go to www.cattco.org/real_property. Please note that the period for filing complaints on the above assessment has passed.

Town Clerk/Tax Collector Office has been moved to the

Front of the building. Please use front door.

Exemption	Value	Tax Purpose	Full Value Estimate	Exemption	Value	Tax Purpose	Full Value Estimate
Exchiption	v aruc	Tux Turpose	I dii value Estillate	Excliption	v aruc	Tax Turpose	Tull value Estillate

PROPERTY TAXE	<u>S</u>		% Change From	Taxable Assessed Value or Units	Rates per \$1000		
Taxing Purpose		Total Tax Levy	Prior Year		<u>or per Unit</u>	Tax Amount	
County Tax - 2014		1,022,579	5.0	47,600.00	13.406789	638.16	
Medicaid		600,078	-2.0	47,600.00	7.867488	374.49	
Town Tax - 2014		414,872	36.5	47,600.00	5.419489	257.97	
West Valley Fire	TOTAL	167,093	0.0	47,600.00	2.094571	99.70	
Ashford Light	TOTAL	2,311	0.0	47,600.00	.560332	26.67	
If 65 or over, and this is your primary residence, you may be							
eligible for a Sr. Citizen exemption. You must apply by 3/1.							
For more information, call your assessor at 716/942-6016							

Property description(s): 54 05 06

PENALTY SCHEDULE	Penalty/Interest	Amount	Total Due	TOTAL TAVECDUE
Due By: 01/31/2014	0.00	1,396.99	1,396.99	TOTAL TAXES DUE
02/28/2014	13.97	1,396.99	1,410.96	
03/31/2014	27.94	1,396.99	1,424.93	

\$1,396.99

Apply For Third Party Notification By: 11/30/2014

CHECK BOX [] AND RETURN ENTIRE BILL FOR RECEIPT

Bill No. 001369 2014 TOWN & COUNTY TAXES 042200 RECEIVER'S STUB 28.007-1-9 Ashford Town of: Pay By: 01/31/2014 Bank Code 017 0.00 1,396,99 1,396,99 School: West Valley Central 02/28/2014 13.97 1,396.99 1,410.96 Property Address: 9206 Us Rte 219 TOTAL TAXES DUE 03/31/2014 27.94 1,396.99 1,424.93 \$1,396.99

Worral Donald J Worral Denise M 9206 Us Rte 219 West Valley, NY 14171



* For Fiscal Year 01/01/2014 to 12/31/2014

* Warrant Date 12/11/2013

Bill No. Sequence No.

Page No.

001370

1362 1 of 1

MAKE CHECKS PAYABLE TO: Patricia R Dashnaw, Tax Coll

PO Box 306

West Valley, NY 14171

716-942-6016 ext 8

TO PAY IN PERSON

Ashford Community Center 9377 Route 240 West Valley Jan Tu/Th 8-5 W 5-7 Sat 9-11

Feb Tu 8-2 Th 12-5 Mar Tu 8-2 Th 12-5

Wulf Kimber A Kittle Orlin C 9453 Nys Rte 240 West Valley, NY 14171 SWIS S/B/L ADDRESS & LEGAL DESCRIPTION & CK DIGIT

29.007-3-4 042200

Address: 9453 Nys Rte 240

Town of: Ashford

School: West Valley Central

NYS Tax & Finance School District Code:

57,900

62.00

93,387

210 - 1 Family Res Roll Sect. 1 **Parcel Dimensions:** 192.50 X 179.00

Account No. 0798 **Bank Code** 017

Estimated State Aid:

CNTY 19,991,024

TOWN 144,476

PROPERTY TAXPAYER'S BILL OF RIGHTS

The Total Assessed Value of this property is:

The Uniform Percentage of Value used to establish assessments in your municipality was:

The assessor estimates the Full Market Value of this property as of July 1, 2012 was:

If you feel your assessment is too high, you have the right to seek a reduction in the future. For further information, please talk to your assessor or go to www.cattco.org/real_property. Please note that the period for filing complaints

on the above assessment has passed.

Value Tax Purpose Full Value Estimate Value Exemption Exemption Tax Purpose Full Value Estimate

PROPERTY TAXES <u>Taxing Purpose</u>	Total Tax Levy	% Change From <u>Prior Year</u>	Taxable Assessed Value or Units	Rates per \$1000 or per Unit	Tax Amount
County Tax - 2014	1,022,579	5.0	57,900.00	13.406789	776.25
Medicaid	600,078	-2.0	57,900.00	7.867488	455.53
Town Tax - 2014	414,872	36.5	57,900.00	5.419489	313.79
West Valley Fire TOTAL	167,093	0.0	57,900.00	2.094571	121.28
West Valley Light TOTAL	9,239	0.0	57,900.00	.743235	43.03
If 65 or over, and this is your primary	residence, you may be				

eligible for a Sr. Citizen exemption. You must apply by 3/1. For more information, call your assessor at 716/942-6016 Town Clerk/Tax Collector Office has been moved to the Front of the building. Please use front door.

Property description(s): 22 05 06

PENALTY SCHEDULE	Penalty/Interest	Amount	Total Due	TOTAL
Due By: 01/31/2014	0.00	1,709.88	1,709.88	TOTAI
02/28/2014	17.10	1,709.88	1,726.98	
03/31/2014	34.20	1,709.88	1,744.08	

L TAXES DUE

\$1,709.88

Apply For Third Party Notification By: 11/30/2014

9453 Nys Rte 240

CHECK BOX [] AND RETURN ENTIRE BILL FOR RECEIPT

2014 TOWN & COUNTY TAXES RECEIVER'S STUB Ashford Town of: School: West Valley Central

Pay By: 01/31/2014 0.00 1,709.88 1,709.88 02/28/2014 17.10 1,709.88 03/31/2014 34.20 1,709.88

1,726.98 1,744.08


042200 29.007-3-4 Bank Code 017

001370

Bill No.

TOTAL TAXES DUE \$1,709.88

Wulf Kimber A Kittle Orlin C 9453 Nys Rte 240 West Valley, NY 14171



* For Fiscal Year 01/01/2014 to 12/31/2014

* Warrant Date 12/11/2013

Bill No. Sequence No.

001373 1363

Page No.

1 of 1

MAKE CHECKS PAYABLE TO:

Patricia R Dashnaw, Tax Coll PO Box 306

West Valley, NY 14171

716-942-6016 ext 8

Exemption

TO PAY IN PERSON

Ashford Community Center 9377 Route 240 West Valley Jan Tu/Th 8-5 W 5-7 Sat 9-11

Feb Tu 8-2 Th 12-5 Mar Tu 8-2 Th 12-5

Wulff Dawn J Dekay Colin J 10625 Rte 240

West Valley, NY 14171

SWIS S/B/L ADDRESS & LEGAL DESCRIPTION & CK DIGIT

11.003-2-15 042200

Address: 10625 Nys Rte 240

Town of: Ashford

School: West Valley Central

NYS Tax & Finance School District Code:

87,600

62.00

141.290

240 - Rural res Roll Sect. 1

Parcel Acreage: 15.68 Account No. 0844 **Bank Code** 017

Estimated State Aid:

CNTY 19,991,024

TOWN 144,476

PROPERTY TAXPAYER'S BILL OF RIGHTS

The Total Assessed Value of this property is:

The Uniform Percentage of Value used to establish assessments in your municipality was: The assessor estimates the Full Market Value of this property as of July 1, 2012 was:

If you feel your assessment is too high, you have the right to seek a reduction in the future. For further information, please talk to your assessor or go to www.cattco.org/real_property. Please note that the period for filing complaints

on the above assessment has passed.

Town Clerk/Tax Collector Office has been moved to the

Front of the building. Please use front door.

Value Tax Purpose Full Value Estimate Value Exemption Tax Purpose Full Value Estimate

PROPERTY TAXES	<u>S</u>	m.4.1m. I	% Change From	Taxable Assessed Value or Units	Rates per \$1000	TD	
Taxing Purpose		Total Tax Levy	Prior Year		<u>or per Unit</u>	Tax Amount	
County Tax - 2014		1,022,579	5.0	87,600.00	13.406789	1,174.43	
Medicaid		600,078	-2.0	87,600.00	7.867488	689.19	
Town Tax - 2014		414,872	36.5	87,600.00	5.419489	474.75	
West Valley Fire	TOTAL	167,093	0.0	87,600.00	2.094571	183.48	
If 65 or over, and this is your primary residence, you may be							
eligible for a Sr. Citizen exemption. You must apply by 3/1.							
For more information	, call your ass	sessor at 716/942-6016					

Property description(s): 57 06 06

PENALTY SCHEDULE	Penalty/Interest	Amount	Total Due	
Due By: 01/31/2014	0.00	2,521.85	2,521.85	
02/28/2014	25.22	2,521.85	2,547.07	
03/31/2014	50.44	2,521.85	2,572.29	

TOTAL TAXES DUE

\$2,521.85

Apply For Third Party Notification By: 11/30/2014

CHECK BOX [] AND RETURN ENTIRE BILL FOR RECEIPT

Bill No. 001373 2014 TOWN & COUNTY TAXES 042200 11.003-2-15 RECEIVER'S STUB Ashford Town of: Pay By: 01/31/2014 Bank Code 017 0.00 2.521.85 2,521.85 School: West Valley Central 02/28/2014 25.22 2,521.85 2,547.07 Property Address: 10625 Nys Rte 240 TOTAL TAXES DUE 03/31/2014 50.44 2,521.85 2,572.29 \$2,521.85

Wulff Dawn J Dekay Colin J 10625 Rte 240 West Valley, NY 14171



* For Fiscal Year 01/01/2014 to 12/31/2014

* Warrant Date 12/11/2013

Bill No. Sequence No.

Page No.

000726

1364 1 of 1

MAKE CHECKS PAYABLE TO:

Patricia R Dashnaw, Tax Coll PO Box 306

West Valley, NY 14171 716-942-6016 ext 8

TO PAY IN PERSON

Ashford Community Center 9377 Route 240 West Valley Jan Tu/Th 8-5 W 5-7 Sat 9-11 Feb Tu 8-2 Th 12-5 Mar Tu 8-2 Th 12-5

Kramer Richard J 6970 Prill Rd East Otto, NY 14729

SWIS S/B/L ADDRESS & LEGAL DESCRIPTION & CK DIGIT

28.004-2-1.4 042200 Address: 6970 Prill Rd Town of: Ashford

West Valley Central School:

NYS Tax & Finance School District Code:

149,000

240,323

62.00

240 - Rural res Roll Sect. 1

Parcel Acreage: 14.25 Account No. 1443 **Bank Code** 020

Estimated State Aid:

CNTY 19,991,024

TOWN 144,476

PROPERTY TAXPAYER'S BILL OF RIGHTS

The Total Assessed Value of this property is:

Town Clerk/Tax Collector Office has been moved to the

Front of the building. Please use front door.

The Uniform Percentage of Value used to establish assessments in your municipality was: The assessor estimates the Full Market Value of this property as of July 1, 2012 was:

If you feel your assessment is too high, you have the right to seek a reduction in the future. For further information, please talk to your assessor or go to www.cattco.org/real_property. Please note that the period for filing complaints on the above assessment has passed.

Value Tax Purpose Full Value Estimate Value Exemption Exemption Tax Purpose Full Value Estimate

PROPERTY TAXES <u>Taxing Purpose</u>	<u>Total Tax Levy</u>	% Change From <u>Prior Year</u>	Taxable Assessed Value or Units	Rates per \$1000 or per Unit	Tax Amount	
County Tax - 2014	1,022,579	5.0	149,000.00	13.406789	1,997.61	
Medicaid	600,078	-2.0	149,000.00	7.867488	1,172.26	
Town Tax - 2014	414,872	36.5	149,000.00	5.419489	807.50	
West Valley Fire TOTAL	167,093	0.0	149,000.00	2.094571	312.09	
If 65 or over, and this is your primary residence, you may be						
eligible for a Sr. Citizen exempti	on. You must apply by 3/1.					
For more information, call your a	assessor at 716/942-6016					

PENALTY SCHEDULE	Penalty/Interest	Amount	Total Due	,
Due By: 01/31/2014	0.00	4,289.46	4,289.46	
02/28/2014	42.89	4,289.46	4,332.35	
03/31/2014	85.79	4,289.46	4,375.25	

TOTAL TAXES DUE

\$4,289.46

Apply For Third Party Notification By: 11/30/2014

6970 Prill Rd

CHECK BOX [] AND RETURN ENTIRE BILL FOR RECEIPT

2014 TOWN & COUNTY TAXES RECEIVER'S STUB Ashford Town of: School: West Valley Central

Pay By: 01/31/2014 0.00 4.289.46 02/28/2014 42.89 4,289.46 03/31/2014 85.79 4,289.46

4,289,46 4,332.35 4,375.25

Bill No. 000726 042200 28.004-2-1.4

Bank Code 020 TOTAL TAXES DUE

\$4,289.46

Kramer Richard J 6970 Prill Rd East Otto, NY 14729



* For Fiscal Year 01/01/2014 to 12/31/2014

* Warrant Date 12/11/2013

Bill No. Sequence No.

000046

1365

Page No. 1 of 1

MAKE CHECKS PAYABLE TO:

Patricia R Dashnaw, Tax Coll

PO Box 306 West Valley, NY 14171

716-942-6016 ext 8

TO PAY IN PERSON

Ashford Community Center 9377 Route 240 West Valley Jan Tu/Th 8-5 W 5-7 Sat 9-11 Feb Tu 8-2 Th 12-5

Mar Tu 8-2 Th 12-5

Baker James **Baker Holly**

44 Melrose Rd Williamsville, NY 14221

SWIS S/B/L ADDRESS & LEGAL DESCRIPTION & CK DIGIT

042200 20.002-3-1

Address: 5396 Gooseneck Rd

Town of: Ashford

West Valley Central School:

NYS Tax & Finance School District Code:

25,100

62.00

40,484

Roll Sect. 1 210 - 1 Family Res

Parcel Acreage: 3.29 Account No. 0207 **Bank Code** 032

Estimated State Aid:

CNTY 19,991,024

TOWN 144,476

PROPERTY TAXPAYER'S BILL OF RIGHTS

For more information, call your assessor at 716/942-6016 Town Clerk/Tax Collector Office has been moved to the

The Total Assessed Value of this property is: The Uniform Percentage of Value used to establish assessments in your municipality was:

The assessor estimates the Full Market Value of this property as of July 1, 2012 was:

If you feel your assessment is too high, you have the right to seek a reduction in the future. For further information, please talk to your assessor or go to www.cattco.org/real_property. Please note that the period for filing complaints on the above assessment has passed.

Value Tax Purpose Full Value Estimate Value Tax Purpose Full Value Estimate Exemption Exemption

PROPERTY TAXE	<u>S</u>		% Change From	Taxable Assessed Value or Units	Rates per \$1000		
Taxing Purpose		Total Tax Levy	Prior Year		or per Unit	Tax Amount	
County Tax - 2014		1,022,579	5.0	25,100.00	13.406789	336.51	
Medicaid		600,078	-2.0	25,100.00	7.867488	197.47	
Town Tax - 2014		414,872	36.5	25,100.00	5.419489	136.03	
West Valley Fire	TOTAL	167,093	0.0	25,100.00	2.094571	52.57	
If 65 or over, and this is your primary residence, you may be							
eligible for a Sr. Citizen exemption. You must apply by 3/1.							

Property description(s): 42/43 06 06

Front of the building. Please use front door.

PENALTY SCHEDULE	Penalty/Interest	Amount	Total Due	TOTAL TAVECDIE
Due By: 01/31/2014	0.00	722.58	722.58	TOTAL TAXES DUE
02/28/2014	7.23	722.58	729.81	
03/31/2014	14.45	722.58	737.03	

\$722.58

Apply For Third Party Notification By: 11/30/2014

CHECK BOX [] AND RETURN ENTIRE BILL FOR RECEIPT

		2014 TOWN & (COUNTY TA	XES		DIII INO.	000046
Town of:	Ashford	RECEIVER'	S STUB			042200	20.002-3-1
School:	West Valley Central	Pay By: 01/31/2014	0.00	722.58	722.58	Bank Code	032
Property Address:	5396 Gooseneck Rd	02/28/2014	7.23	722.58	729.81	TOTAL T	AXES DUE
	3370 Goodeneek Ru	03/31/2014	14.45	722.58	737.03	TOTAL I	\$722.58

Baker James Baker Holly 44 Melrose Rd Williamsville, NY 14221



* For Fiscal Year 01/01/2014 to 12/31/2014

* Warrant Date 12/11/2013

Bill No. Sequence No.

000186

Page No.

1366 1 of 1

MAKE CHECKS PAYABLE TO:

Patricia R Dashnaw, Tax Coll PO Box 306

West Valley, NY 14171

716-942-6016 ext 8

TO PAY IN PERSON

Ashford Community Center 9377 Route 240 West Valley Jan Tu/Th 8-5 W 5-7 Sat 9-11

Feb Tu 8-2 Th 12-5 Mar Tu 8-2 Th 12-5

Caster Marc 9467 Rte 240

West Valley, NY 14171

SWIS S/B/L ADDRESS & LEGAL DESCRIPTION & CK DIGIT

29.001-1-11.1 042200

Address: 9467 Nys Rte 240

Town of: Ashford

School: West Valley Central

NYS Tax & Finance School District Code:

61.500

62.00

99,194

210 - 1 Family Res Roll Sect. 1

Parcel Acreage: 1.05 Account No. 0218 **Bank Code** 032

Estimated State Aid:

CNTY 19,991,024

TOWN 144,476

PROPERTY TAXPAYER'S BILL OF RIGHTS

The Total Assessed Value of this property is:

Town Clerk/Tax Collector Office has been moved to the

Front of the building. Please use front door.

The Uniform Percentage of Value used to establish assessments in your municipality was:

The assessor estimates the Full Market Value of this property as of July 1, 2012 was:

If you feel your assessment is too high, you have the right to seek a reduction in the future. For further information, please talk to your assessor or go to www.cattco.org/real_property. Please note that the period for filing complaints on the above assessment has passed.

Value Tax Purpose Full Value Estimate Value Exemption Exemption Tax Purpose Full Value Estimate

PROPERTY TAXES	<u>S</u>		% Change From	Taxable Assessed Value or Units	Rates per \$1000		
Taxing Purpose		Total Tax Levy	Prior Year		or per Unit	Tax Amount	
County Tax - 2014		1,022,579	5.0	61,500.00	13.406789	824.52	
Medicaid		600,078	-2.0	61,500.00	7.867488	483.85	
Town Tax - 2014		414,872	36.5	61,500.00	5.419489	333.30	
West Valley Fire	TOTAL	167,093	0.0	61,500.00	2.094571	128.82	
If 65 or over, and this is your primary residence, you may be							
eligible for a Sr. Citizen exemption. You must apply by 3/1.							
For more information	, call your ass	essor at 716/942-6016					

Property description(s): 22 05 06

PENALTY SCHEDULE	Penalty/Interest	<u>Amount</u>	Total Due	,
Due By: 01/31/2014	0.00	1,770.49	1,770.49	
02/28/2014	17.70	1,770.49	1,788.19	
03/31/2014	35.41	1.770.49	1.805.90	

TOTAL TAXES DUE

\$1,770.49

Apply For Third Party Notification By: 11/30/2014

CHECK BOX [] AND RETURN ENTIRE BILL FOR RECEIPT

Bill No. 000186 2014 TOWN & COUNTY TAXES 042200 29.001-1-11.1 RECEIVER'S STUB Ashford Town of: Pay By: 01/31/2014 Bank Code 032 0.00 1,770.49 1,770.49 School: West Valley Central 02/28/2014 17.70 1,770.49 1,788.19 Property Address: 9467 Nys Rte 240 TOTAL TAXES DUE 03/31/2014 35.41 1,770.49 1,805.90 \$1,770.49

Caster Marc 9467 Rte 240 West Valley, NY 14171



* For Fiscal Year 01/01/2014 to 12/31/2014

* Warrant Date 12/11/2013

Bill No. Sequence No.

000201 1367

Page No. 1 of 1

MAKE CHECKS PAYABLE TO:

Patricia R Dashnaw, Tax Coll PO Box 306

West Valley, NY 14171

716-942-6016 ext 8

TO PAY IN PERSON

Ashford Community Center 9377 Route 240 West Valley Jan Tu/Th 8-5 W 5-7 Sat 9-11

Feb Tu 8-2 Th 12-5 Mar Tu 8-2 Th 12-5

Clark Daniel J Clark Sandra L 9277 Stady Rdct West Valley, NY 14171

SWIS S/B/L ADDRESS & LEGAL DESCRIPTION & CK DIGIT

29.001-1-16.3 042200 Address: 9277 Stady Rd Town of: Ashford

School: West Valley Central

NYS Tax & Finance School District Code:

85,000

62.00

137.097

270 - Mfg housing Roll Sect. 1

Parcel Acreage: 5.80 Account No. 1567 **Bank Code** 032

Estimated State Aid:

CNTY 19,991,024

TOWN 144,476

PROPERTY TAXPAYER'S BILL OF RIGHTS

The Total Assessed Value of this property is:

Town Clerk/Tax Collector Office has been moved to the

Front of the building. Please use front door.

The Uniform Percentage of Value used to establish assessments in your municipality was: The assessor estimates the Full Market Value of this property as of July 1, 2012 was:

If you feel your assessment is too high, you have the right to seek a reduction in the future. For further information, please talk to your assessor or go to www.cattco.org/real_property. Please note that the period for filing complaints on the above assessment has passed.

Value Tax Purpose Full Value Estimate Value Exemption Exemption Tax Purpose Full Value Estimate

PROPERTY TAXES Taxing Purpose	Total Tax Levy	% Change From Prior Year	Taxable Assessed Value or Units	Rates per \$1000 or per Unit	Tax Amount		
County Tax - 2014	1,022,579	5.0	85.000.00	13.406789	1,139.58		
County Tax - 2014	1,022,379	5.0	85,000.00	13.400789	1,139.36		
Medicaid	600,078	-2.0	85,000.00	7.867488	668.74		
Town Tax - 2014	414,872	36.5	85,000.00	5.419489	460.66		
West Valley Fire TO	ΓAL 167,093	0.0	85,000.00	2.094571	178.04		
If 65 or over, and this is your primary residence, you may be							
eligible for a Sr. Citizen exemption. You must apply by 3/1.							
For more information, call	your assessor at 716/942-6016						

Property description(s): 30,5,6

PENALTY SCHEDULE	Penalty/Interest	Amount	Total Due	TOTAL TAVECDIE
Due By: 01/31/2014	0.00	2,447.02	2,447.02	TOTAL TAXES DUE
02/28/2014	24.47	2,447.02	2,471.49	
03/31/2014	48.94	2,447.02	2,495.96	

\$2,447.02

Apply For Third Party Notification By: 11/30/2014

CHECK BOX [] AND RETURN ENTIRE BILL FOR RECEIPT

Bill No. 000201 2014 TOWN & COUNTY TAXES 042200 29.001-1-16.3 RECEIVER'S STUB Ashford Town of: Pay By: 01/31/2014 Bank Code 032 0.00 2,447.02 2,447.02 School: West Valley Central 02/28/2014 24.47 2,447.02 2,471.49 Property Address: 9277 Stady Rd TOTAL TAXES DUE 03/31/2014 48.94 2,447.02 2,495.96 \$2,447.02

Clark Daniel J Clark Sandra L 9277 Stady Rdct West Valley, NY 14171



* For Fiscal Year 01/01/2014 to 12/31/2014

* Warrant Date 12/11/2013

Bill No. Sequence No.

000319 1368

Page No.

1 of 1

MAKE CHECKS PAYABLE TO:

Patricia R Dashnaw, Tax Coll PO Box 306

West Valley, NY 14171

716-942-6016 ext 8

TO PAY IN PERSON

Ashford Community Center 9377 Route 240 West Valley Jan Tu/Th 8-5 W 5-7 Sat 9-11

Feb Tu 8-2 Th 12-5 Mar Tu 8-2 Th 12-5

Doll Kurt R Doll Anastassia 6543 Boberg Rd

West Valley, NY 14171

SWIS S/B/L ADDRESS & LEGAL DESCRIPTION & CK DIGIT

10.004-1-21.2 042200 Address: 6543 Boberg Rd

Town of: Ashford

Griffith Institute School:

NYS Tax & Finance School District Code:

66,600

62.00

107,419

210 - 1 Family Res Roll Sect. 1

Parcel Acreage: 1.35 Account No. 1422

Bank Code 032

Estimated State Aid:

CNTY 19,991,024

TOWN 144,476

PROPERTY TAXPAYER'S BILL OF RIGHTS The Total Assessed Value of this property is:

The Uniform Percentage of Value used to establish assessments in your municipality was:

The assessor estimates the Full Market Value of this property as of July 1, 2012 was: If you feel your assessment is too high, you have the right to seek a reduction in the future. For further information,

please talk to your assessor or go to www.cattco.org/real_property. Please note that the period for filing complaints on the above assessment has passed.

Town Clerk/Tax Collector Office has been moved to the

Front of the building. Please use front door.

Value Tax Purpose Full Value Estimate Value Exemption Exemption Tax Purpose Full Value Estimate

PROPERTY TAXES Taxing Purpose	<u>s</u>	Total Tax Levy	% Change From <u>Prior Year</u>	Taxable Assessed Value or Units	Rates per \$1000 or per Unit	Tax Amount	
County Tax - 2014		1,022,579	5.0	66,600.00	13.406789	892.89	
Medicaid		600,078	-2.0	66,600.00	7.867488	523.97	
Town Tax - 2014		414,872	36.5	66,600.00	5.419489	360.94	
West Valley Fire	TOTAL	167,093	0.0	66,600.00	2.094571	139.50	
If 65 or over, and this is your primary residence, you may be							
eligible for a Sr. Citizen exemption. You must apply by 3/1.							
For more information	, call your ass	sessor at 716/942-6016					

Property description(s): 68 06 06

PENALTY SCHEDULE	Penalty/Interest	Amount	Total Due	TOTAL TAYED DIE
Due By: 01/31/2014	0.00	1,917.30	1,917.30	TOTAL TAXES DUE
02/28/2014	19.17	1,917.30	1,936.47	
03/31/2014	38.35	1,917.30	1,955.65	

\$1,917.30

Apply For Third Party Notification By: 11/30/2014

CHECK BOX [] AND RETURN ENTIRE BILL FOR RECEIPT

Bill No. 000319 2014 TOWN & COUNTY TAXES 042200 10.004-1-21.2 RECEIVER'S STUB Ashford Town of: Pay By: 01/31/2014 Bank Code 032 0.00 1.917.30 1.917.30 School: Griffith Institute 02/28/2014 19.17 1,917.30 1,936.47 Property Address: TOTAL TAXES DUE 6543 Boberg Rd 03/31/2014 38.35 1,917.30 1,955.65 \$1,917.30

Doll Kurt R Doll Anastassia 6543 Boberg Rd West Valley, NY 14171



* For Fiscal Year 01/01/2014 to 12/31/2014

* Warrant Date 12/11/2013

Bill No. Sequence No.

000355

Page No.

1369 1 of 1

MAKE CHECKS PAYABLE TO:

Patricia R Dashnaw, Tax Coll PO Box 306

West Valley, NY 14171

716-942-6016 ext 8

Ashford Community Center 9377 Route 240 West Valley Jan Tu/Th 8-5 W 5-7 Sat 9-11 Feb Tu 8-2 Th 12-5

TO PAY IN PERSON

Mar Tu 8-2 Th 12-5

Emerson Scott Emerson Kimberly M 10979 Nys Rte 240 West Valley, NY 14171

SWIS S/B/L ADDRESS & LEGAL DESCRIPTION & CK DIGIT

11.003-1-27.2 042200 Address: 10979 Nys Rte 240

Town of: Ashford

Griffith Institute School:

NYS Tax & Finance School District Code:

74,900

62.00

120,806

210 - 1 Family Res

Roll Sect. 1

Parcel Acreage:

3.13 1346

Account No. **Bank Code** 032

Estimated State Aid:

CNTY 19,991,024

TOWN 144,476

PROPERTY TAXPAYER'S BILL OF RIGHTS

The Total Assessed Value of this property is:

The Uniform Percentage of Value used to establish assessments in your municipality was: The assessor estimates the Full Market Value of this property as of July 1, 2012 was:

If you feel your assessment is too high, you have the right to seek a reduction in the future. For further information, please talk to your assessor or go to www.cattco.org/real_property. Please note that the period for filing complaints

on the above assessment has passed.

Value Tax Purpose Full Value Estimate Value Exemption Exemption Tax Purpose Full Value Estimate

PROPERTY TAXES		% Change From	Taxable Assessed Value or Units	Rates per \$1000			
Taxing Purpose	Total Tax Levy	Prior Year		or per Unit	Tax Amount		
County Tax - 2014	1,022,579	5.0	74,900.00	13.406789	1,004.17		
Medicaid	600,078	-2.0	74,900.00	7.867488	589.27		
Town Tax - 2014	414,872	36.5	74,900.00	5.419489	405.92		
West Valley Fire TOTAL	167,093	0.0	74,900.00	2.094571	156.88		
If 65 or over, and this is your primary residence, you may be							
11 11 1 0 0 01.1	37 . 1 1 0/1						

eligible for a Sr. Citizen exemption. You must apply by 3/1. For more information, call your assessor at 716/942-6016 Town Clerk/Tax Collector Office has been moved to the Front of the building. Please use front door.

Property description(s): 59 06 06

PENALTY SCHEDULE	Penaity/Interest	<u>Amount</u>	Total Due
Due By: 01/31/2014	0.00	2,156.24	2,156.24
02/28/2014	21.56	2,156.24	2,177.80
03/31/2014	43.12	2,156.24	2,199.36

TOTAL TAXES DUE

\$2,156.24

000355

Apply For Third Party Notification By: 11/30/2014

10979 Nys Rte 240

CHECK BOX [] AND RETURN ENTIRE BILL FOR RECEIPT

2014 TOWN & COUNTY TAXES RECEIVER'S STUB Ashford Town of: School: Griffith Institute

Pay By: 01/31/2014 0.00 2.156.24 2.156.24 02/28/2014 21.56 2,156.24 2,177.80 03/31/2014 2,156.24 2,199.36 43.12

TOTAL TAXES DUE \$2,156.24

Bank Code 032

042200 11.003-1-27.2

Bill No.

Emerson Scott Emerson Kimberly M 10979 Nys Rte 240 West Valley, NY 14171



* For Fiscal Year 01/01/2014 to 12/31/2014

* Warrant Date 12/11/2013

Bill No. Sequence No.

000361

Page No.

1370 1 of 1

MAKE CHECKS PAYABLE TO:

Patricia R Dashnaw, Tax Coll PO Box 306

West Valley, NY 14171

716-942-6016 ext 8

TO PAY IN PERSON

Ashford Community Center 9377 Route 240 West Valley Jan Tu/Th 8-5 W 5-7 Sat 9-11

Feb Tu 8-2 Th 12-5 Mar Tu 8-2 Th 12-5

Enser Christopher M Enser Michelle D 5333 Depot St West Valley, NY 14171

SWIS S/B/L ADDRESS & LEGAL DESCRIPTION & CK DIGIT

29.011-2-11 042200 Address: 5333 Depot St Town of: Ashford

School: West Valley Central

NYS Tax & Finance School District Code:

49,900

62.00

80,484

210 - 1 Family Res Roll Sect. 1 **Parcel Dimensions:** 55.00 X 380.00

Account No. 0419 **Bank Code** 032

Estimated State Aid:

CNTY 19,991,024

TOWN 144,476

PROPERTY TAXPAYER'S BILL OF RIGHTS

The Total Assessed Value of this property is:

The Uniform Percentage of Value used to establish assessments in your municipality was: The assessor estimates the Full Market Value of this property as of July 1, 2012 was:

If you feel your assessment is too high, you have the right to seek a reduction in the future. For further information, please talk to your assessor or go to www.cattco.org/real_property. Please note that the period for filing complaints

on the above assessment has passed.

Value Tax Purpose Full Value Estimate Value Exemption Exemption Tax Purpose Full Value Estimate

PROPERTY TAXES Taxing Purpose	Total Tax Levy	% Change From <u>Prior Year</u>	Taxable Assessed Value or Units	Rates per \$1000 or per Unit	Tax Amount
County Tax - 2014	1,022,579	5.0	49,900.00	13.406789	669.00
Medicaid	600,078	-2.0	49,900.00	7.867488	392.59
Town Tax - 2014	414,872	36.5	49,900.00	5.419489	270.43
West Valley Fire TOTAL	167,093	0.0	49,900.00	2.094571	104.52
West Valley Light TOTAL	9,239	0.0	49,900.00	.743235	37.09
If 65 or over, and this is your pr	rimary residence, you may be				

eligible for a Sr. Citizen exemption. You must apply by 3/1. For more information, call your assessor at 716/942-6016 Town Clerk/Tax Collector Office has been moved to the Front of the building. Please use front door.

Property description(s): 14 05 06

renaity/interest	Amount	Total Due
0.00	1,473.63	1,473.63
14.74	1,473.63	1,488.37
29.47	1,473.63	1,503.10
	0.00 14.74	0.00 1,473.63 14.74 1,473.63

TOTAL TAXES DUE

\$1,473.63

000361

\$1,473.63

29.011-2-11

Bill No.

042200

Apply For Third Party Notification By: 11/30/2014

5333 Depot St

CHECK BOX [] AND RETURN ENTIRE BILL FOR RECEIPT

2014 TOWN & COUNTY TAXES RECEIVER'S STUB Ashford Town of: Pay By: 01/31/2014 0.00 1,473.63 School: West Valley Central

Bank Code 032 1,473.63 02/28/2014 14.74 1,473.63 1,488.37 TOTAL TAXES DUE 03/31/2014 29.47 1,473.63 1,503.10

Enser Christopher M Enser Michelle D 5333 Depot St West Valley, NY 14171



* For Fiscal Year 01/01/2014 to 12/31/2014

* Warrant Date 12/11/2013

Bill No. Sequence No.

000440 1371

Page No. 1 of 1

MAKE CHECKS PAYABLE TO:

Patricia R Dashnaw, Tax Coll PO Box 306

West Valley, NY 14171

716-942-6016 ext 8

TO PAY IN PERSON

Ashford Community Center 9377 Route 240 West Valley Jan Tu/Th 8-5 W 5-7 Sat 9-11

Feb Tu 8-2 Th 12-5 Mar Tu 8-2 Th 12-5

Frascella Michael Frascella Christine 10419 Nys Rte 240 West Valley, NY 14171

SWIS S/B/L ADDRESS & LEGAL DESCRIPTION & CK DIGIT

042200 20.001-1-3.2 Address: 10419 Nys Rte 240

Town of: Ashford

School: West Valley Central

NYS Tax & Finance School District Code:

73,100

62.00

117,903

210 - 1 Family Res Roll Sect. 1

Parcel Acreage: 1.00 Account No. 0326 **Bank Code** 032

Estimated State Aid:

CNTY 19,991,024

TOWN 144,476

PROPERTY TAXPAYER'S BILL OF RIGHTS

The Total Assessed Value of this property is:

Town Clerk/Tax Collector Office has been moved to the

Front of the building. Please use front door.

The Uniform Percentage of Value used to establish assessments in your municipality was: The assessor estimates the Full Market Value of this property as of July 1, 2012 was:

If you feel your assessment is too high, you have the right to seek a reduction in the future. For further information, please talk to your assessor or go to www.cattco.org/real_property. Please note that the period for filing complaints on the above assessment has passed.

Value Tax Purpose Full Value Estimate Value Exemption Exemption Tax Purpose Full Value Estimate

PROPERTY TAXES			% Change From	Taxable Assessed Value or Units	Rates per \$1000		
Taxing Purpose	<u>Total T</u>	<u> ax Levy</u>	Prior Year		or per Unit	Tax Amount	
County Tax - 2014		1,022,579	5.0	73,100.00	13.406789	980.04	
Medicaid		600,078	-2.0	73,100.00	7.867488	575.11	
Town Tax - 2014		414,872	36.5	73,100.00	5.419489	396.16	
West Valley Fire TO	OTAL	167,093	0.0	73,100.00	2.094571	153.11	
If 65 or over, and this is your primary residence, you may be							
eligible for a Sr. Citizen exemption. You must apply by 3/1.							
For more information, cal	ll your assessor at 716	/942-6016					

Property description(s): 50 06 06

Penaity/Interest	<u>Amount</u>	<u> 1 otai Due</u>
0.00	2,104.42	2,104.42
21.04	2,104.42	2,125.46
42.09	2,104.42	2,146.51
	0.00 21.04	0.00 2,104.42 21.04 2,104.42

TOTAL TAXES DUE

\$2,104.42

Apply For Third Party Notification By: 11/30/2014

CHECK BOX [] AND RETURN ENTIRE BILL FOR RECEIPT

Bill No. 000440 2014 TOWN & COUNTY TAXES 042200 20.001-1-3.2 RECEIVER'S STUB Ashford Town of: Pay By: 01/31/2014 Bank Code 032 0.00 2.104.42 2,104,42 School: West Valley Central 02/28/2014 21.04 2,104.42 2,125.46 Property Address: 10419 Nys Rte 240 TOTAL TAXES DUE 03/31/2014 42.09 2,104.42 2,146.51 \$2,104.42

Frascella Michael Frascella Christine 10419 Nvs Rte 240 West Valley, NY 14171



* For Fiscal Year 01/01/2014 to 12/31/2014

* Warrant Date 12/11/2013

Bill No. Sequence No.

000451 1372

Page No.

1 of 1

MAKE CHECKS PAYABLE TO:

Patricia R Dashnaw, Tax Coll PO Box 306

West Valley, NY 14171

716-942-6016 ext 8

TO PAY IN PERSON

Ashford Community Center 9377 Route 240 West Valley Jan Tu/Th 8-5 W 5-7 Sat 9-11

Feb Tu 8-2 Th 12-5 Mar Tu 8-2 Th 12-5

Fuller Duane Allan 11010 Beech Tree Rd West Valley, NY 14171 SWIS S/B/L ADDRESS & LEGAL DESCRIPTION & CK DIGIT

11.002-2-24 042200

Address: 11010 Beech Tree Rd

Town of: Ashford

West Valley Central School:

NYS Tax & Finance School District Code:

69,700

62.00

112,419

240 - Rural res Roll Sect. 1

Parcel Acreage: 21.05

Account No. 0215 **Bank Code** 032

Estimated State Aid:

CNTY 19,991,024

TOWN 144,476

PROPERTY TAXPAYER'S BILL OF RIGHTS

The Total Assessed Value of this property is:

Town Clerk/Tax Collector Office has been moved to the

Front of the building. Please use front door.

The Uniform Percentage of Value used to establish assessments in your municipality was: The assessor estimates the Full Market Value of this property as of July 1, 2012 was:

If you feel your assessment is too high, you have the right to seek a reduction in the future. For further information, please talk to your assessor or go to www.cattco.org/real_property. Please note that the period for filing complaints on the above assessment has passed.

Value Tax Purpose Full Value Estimate Value Exemption Exemption Tax Purpose Full Value Estimate

PROPERTY TAXES		% Change From	Taxable Assessed Value or Units	Rates per \$1000	
Taxing Purpose	Total Tax Levy	Prior Year		or per Unit	Tax Amount
County Tax - 2014	1,022,579	5.0	69,700.00	13.406789	934.45
Medicaid	600,078	-2.0	69,700.00	7.867488	548.36
Town Tax - 2014	414,872	36.5	69,700.00	5.419489	377.74
West Valley Fire TOTAL	167,093	0.0	69,700.00	2.094571	145.99
If 65 or over, and this is your primary residence, you may be					
eligible for a Sr. Citizen exemp	tion. You must apply by 3/1.				
For more information, call your	assessor at 716/942-6016				

Property description(s): 46 06 06

renaity/interest	Amount	<u> 10tai Due</u>
0.00	2,006.54	2,006.54
20.07	2,006.54	2,026.61
40.13	2,006.54	2,046.67
	0.00 20.07	0.00 2,006.54 20.07 2,006.54

TOTAL TAXES DUE

\$2,006.54

000451

Apply For Third Party Notification By: 11/30/2014

11010 Beech Tree Rd

CHECK BOX [] AND RETURN ENTIRE BILL FOR RECEIPT

2014 TOWN & COUNTY TAXES RECEIVER'S STUB Ashford Town of: Pay By: 01/31/2014 School: West Valley Central

0.00 2,006.54 2,006.54 02/28/2014 20.07 2,006.54 2,026.61 03/31/2014 40.13 2,006.54 2,046.67

TOTAL TAXES DUE \$2,006.54

Bank Code 032

042200 11.002-2-24

Bill No.

Fuller Duane Allan 11010 Beech Tree Rd West Valley, NY 14171



* For Fiscal Year 01/01/2014 to 12/31/2014

* Warrant Date 12/11/2013

Bill No. Sequence No.

4.25

000457

Page No.

1373 1 of 1

MAKE CHECKS PAYABLE TO:

Patricia R Dashnaw, Tax Coll

PO Box 306

West Valley, NY 14171 716-942-6016 ext 8

TO PAY IN PERSON

Ashford Community Center 9377 Route 240 West Valley Jan Tu/Th 8-5 W 5-7 Sat 9-11

Feb Tu 8-2 Th 12-5 Mar Tu 8-2 Th 12-5

Fuller Wavne P Krah Colleen 10712 Autumn View West Valley, NY 14171

SWIS S/B/L ADDRESS & LEGAL DESCRIPTION & CK DIGIT

10.004-1-64 042200

Address: 10712 Autumn View Trl

Town of: Ashford

Griffith Institute School:

NYS Tax & Finance School District Code:

59,900

62.00

96,613

270 - Mfg housing

Roll Sect. 1

Full Value Estimate

Parcel Acreage:

Account No. 0948 **Bank Code** 032

Estimated State Aid:

CNTY 19,991,024

TOWN 144,476

PROPERTY TAXPAYER'S BILL OF RIGHTS

The Total Assessed Value of this property is:

The Uniform Percentage of Value used to establish assessments in your municipality was:

The assessor estimates the Full Market Value of this property as of July 1, 2012 was:

If you feel your assessment is too high, you have the right to seek a reduction in the future. For further information, please talk to your assessor or go to www.cattco.org/real_property. Please note that the period for filing complaints

on the above assessment has passed.

Value Tax Purpose Full Value Estimate Value Exemption Exemption Tax Purpose

7,440 COUNTY/TOWN Wvet C/t 12,000

PROPERTY TAXES Taxing Purpose	<u>Total Tax Levy</u>	% Change From <u>Prior Year</u>	Taxable Assessed Value or Units	Rates per \$1000 or per Unit	Tax Amount
County Tax - 2014	1,022,579	5.0	52,460.00	13.406789	703.32
Medicaid	600,078	-2.0	52,460.00	7.867488	412.73
Town Tax - 2014	414,872	36.5	52,460.00	5.419489	284.31
West Valley Fire TOTAL	167,093	0.0	59,900.00	2.094571	125.46
If 65 or over, and this is your prima	ry residence, you may be				
aliaible for a Cr. Citizen avametion	Vou must apply by 2/1				

eligible for a Sr. Citizen exemption. You must apply by 3/1. For more information, call your assessor at 716/942-6016 Town Clerk/Tax Collector Office has been moved to the Front of the building. Please use front door.

Property description(s): 69 06 06 AUTUMN VIEW SUB LOT 6

PENALII	SCHEDULE	r enaity/interest	Amount	Total Due
Due By: 0	01/31/2014	0.00	1,525.82	1,525.82
C	02/28/2014	15.26	1,525.82	1,541.08
C	03/31/2014	30.52	1,525.82	1,556.34

TOTAL TAXES DUE

30.52

\$1,525.82

\$1,525.82

Apply For Third Party Notification By: 11/30/2014

1,556.34

CHECK BOX [] AND RETURN ENTIRE BILL FOR RECEIPT

Bill No. 000457 2014 TOWN & COUNTY TAXES 042200 RECEIVER'S STUB 10.004-1-64 Ashford Town of: Pay By: 01/31/2014 Bank Code 032 0.00 1.525.82 1,525.82 School: Griffith Institute 02/28/2014 15.26 1,525.82 1,541.08 Property Address: TOTAL TAXES DUE 10712 Autumn View Trl

03/31/2014

Fuller Wayne P Krah Colleen 10712 Autumn View West Valley, NY 14171



1,525.82

* For Fiscal Year 01/01/2014 to 12/31/2014

* Warrant Date 12/11/2013

Bill No. Sequence No.

000490

Page No.

1374 1 of 1

MAKE CHECKS PAYABLE TO:

Patricia R Dashnaw, Tax Coll PO Box 306

West Valley, NY 14171

716-942-6016 ext 8

TO PAY IN PERSON

Ashford Community Center 9377 Route 240 West Valley Jan Tu/Th 8-5 W 5-7 Sat 9-11

Feb Tu 8-2 Th 12-5 Mar Tu 8-2 Th 12-5

Gerwitz Christopher C Gerwitz Colleen L 5452 Dole St West Valley, NY 14171 SWIS S/B/L ADDRESS & LEGAL DESCRIPTION & CK DIGIT

29.007-3-19 042200 Address: 5452 Dole St Town of: Ashford

West Valley Central School:

NYS Tax & Finance School District Code:

114,600

184.839

62.00

210 - 1 Family Res Roll Sect. 1 Parcel Acreage: 3.08

Account No. 0730 **Bank Code** 032

Estimated State Aid:

CNTY 19,991,024

TOWN 144,476

PROPERTY TAXPAYER'S BILL OF RIGHTS

The Total Assessed Value of this property is:

The Uniform Percentage of Value used to establish assessments in your municipality was: The assessor estimates the Full Market Value of this property as of July 1, 2012 was:

If you feel your assessment is too high, you have the right to seek a reduction in the future. For further information, please talk to your assessor or go to www.cattco.org/real_property. Please note that the period for filing complaints

on the above assessment has passed.

For more information, call your assessor at 716/942-6016 Town Clerk/Tax Collector Office has been moved to the

Value Tax Purpose Full Value Estimate Value Exemption Exemption Tax Purpose Full Value Estimate

PROPERTY TAXES			% Change From	Taxable Assessed Value or Units	Rates per \$1000	
Taxing Purpose		Total Tax Levy	Prior Year	Tunus Tabbesseu Vunue of China	or per Unit	Tax Amount
County Tax - 2014		1,022,579	5.0	114,600.00	13.406789	1,536.42
Medicaid		600,078	-2.0	114,600.00	7.867488	901.61
Town Tax - 2014		414,872	36.5	114,600.00	5.419489	621.07
West Valley Fire	TOTAL	167,093	0.0	114,600.00	2.094571	240.04
West Valley Light	TOTAL	9,239	0.0	63,030.00	.743235	46.85
If 65 or over, and this i	is your prima	ry residence, you may be				
eligible for a Sr. Citize	n exemption.	You must apply by 3/1.				

Property description(s): 22 05 06

Front of the building. Please use front door.

PENALTY SCHEDULE	renaity/interest	Amount	Total Due
Due By: 01/31/2014	0.00	3,345.99	3,345.99
02/28/2014	33.46	3,345.99	3,379.45
03/31/2014	66.92	3,345.99	3,412.91

TOTAL TAXES DUE

\$3,345.99

Apply For Third Party Notification By: 11/30/2014

CHECK BOX [] AND RETURN ENTIRE BILL FOR RECEIPT

Bill No. 000490 2014 TOWN & COUNTY TAXES 042200 29.007-3-19 RECEIVER'S STUB Ashford Town of: Pay By: 01/31/2014 Bank Code 032 0.00 3,345,99 3,345,99 School: West Valley Central 02/28/2014 33.46 3,345.99 3,379.45 Property Address: 5452 Dole St TOTAL TAXES DUE 03/31/2014 66.92 3,345.99 3,412.91 \$3,345.99

Gerwitz Christopher C Gerwitz Colleen L 5452 Dole St West Valley, NY 14171



* For Fiscal Year 01/01/2014 to 12/31/2014

* Warrant Date 12/11/2013

Bill No. Sequence No.

000594

Roll Sect. 1

Page No.

1375 1 of 1

MAKE CHECKS PAYABLE TO:

Patricia R Dashnaw, Tax Coll PO Box 306

West Valley, NY 14171

716-942-6016 ext 8

TO PAY IN PERSON

Ashford Community Center 9377 Route 240 West Valley Jan Tu/Th 8-5 W 5-7 Sat 9-11 Feb Tu 8-2 Th 12-5

Mar Tu 8-2 Th 12-5

Hebdon Shane 11221 NYS Rte 240 West Valley, NY 14171

SWIS S/B/L ADDRESS & LEGAL DESCRIPTION & CK DIGIT

11.001-1-8.4 042200

Address: 11221 Nys Rte 240

Town of: Ashford

Griffith Institute School: NYS Tax & Finance School District Code:

210 - 1 Family Res

76,800

62.00

123.871

Parcel Acreage: 1.90 Account No. 0921 **Bank Code** 032

Estimated State Aid:

CNTY 19,991,024

TOWN 144,476

PROPERTY TAXPAYER'S BILL OF RIGHTS

The Total Assessed Value of this property is:

The Uniform Percentage of Value used to establish assessments in your municipality was:

The assessor estimates the Full Market Value of this property as of July 1, 2012 was:

If you feel your assessment is too high, you have the right to seek a reduction in the future. For further information, please talk to your assessor or go to www.cattco.org/real_property. Please note that the period for filing complaints on the above assessment has passed.

For more information, call your assessor at 716/942-6016 Town Clerk/Tax Collector Office has been moved to the

Full Value Estimate Exemption <u>Value</u> <u>Tax Purpose</u> Exemption Value Tax Purpose Full Value Estimate 24,800 COUNTY/TOWN Cvet C/t 12,400 COUNTY/TOWN 20,000 Dvet C/t 40,000

PROPERTY TAXES		% Change From	Taxable Assessed Value or Units	Rates per \$1000	
Taxing Purpose	Total Tax Levy	Prior Year		or per Unit	Tax Amount
County Tax - 2014	1,022,579	5.0	39,600.00	13.406789	530.91
Medicaid	600,078	-2.0	39,600.00	7.867488	311.55
Town Tax - 2014	414,872	36.5	39,600.00	5.419489	214.61
West Valley Fire TOTAL	167,093	0.0	76,800.00	2.094571	160.86
If 65 or over, and this is your prima	ry residence, you may be				
eligible for a Sr. Citizen exemption.	You must apply by 3/1.				

Property description(s): 65 06 06

Front of the building. Please use front door.

renaity/interest	Amount	Total Due
0.00	1,217.93	1,217.93
12.18	1,217.93	1,230.11
24.36	1,217.93	1,242.29
	0.00 12.18	0.00 1,217.93 12.18 1,217.93

TOTAL TAXES DUE

\$1,217.93

Apply For Third Party Notification By: 11/30/2014

CHECK BOX [] AND RETURN ENTIRE BILL FOR RECEIPT

Bill No. 000594 2014 TOWN & COUNTY TAXES 042200 11.001-1-8.4 RECEIVER'S STUB Ashford Town of: Pay By: 01/31/2014 Bank Code 032 0.00 1.217.93 1.217.93 School: Griffith Institute 02/28/2014 12.18 1,217.93 1,230.11 Property Address: TOTAL TAXES DUE 11221 Nys Rte 240 03/31/2014 24.36 1,217.93 1,242.29 \$1,217.93

Hebdon Shane 11221 NYS Rte 240 West Valley, NY 14171



* For Fiscal Year 01/01/2014 to 12/31/2014

* Warrant Date 12/11/2013

Bill No. Sequence No.

000599

Page No.

1376 1 of 1

SWIS S/B/L ADDRESS & LEGAL DESCRIPTION & CK DIGIT

MAKE CHECKS PAYABLE TO: TO PAY IN PERSON

Patricia R Dashnaw, Tax Coll PO Box 306

West Valley, NY 14171

716-942-6016 ext 8

Ashford Community Center 9377 Route 240 West Valley Jan Tu/Th 8-5 W 5-7 Sat 9-11 Feb Tu 8-2 Th 12-5

Mar Tu 8-2 Th 12-5

Heim Walter C 9441 Stady Rd West Valley, NY 14171

29.001-1-19.2 042200

Address: 9441 Stady Rd Town of: Ashford

School: West Valley Central

NYS Tax & Finance School District Code:

72,200

62.00

116,452

240 - Rural res Roll Sect. 1

Parcel Acreage: 14.75 Account No. 1201 **Bank Code** 032

Estimated State Aid:

CNTY 19,991,024

TOWN 144,476

PROPERTY TAXPAYER'S BILL OF RIGHTS

The Total Assessed Value of this property is:

The Uniform Percentage of Value used to establish assessments in your municipality was: The assessor estimates the Full Market Value of this property as of July 1, 2012 was:

If you feel your assessment is too high, you have the right to seek a reduction in the future. For further information, please talk to your assessor or go to www.cattco.org/real_property. Please note that the period for filing complaints on the above assessment has passed.

Value Tax Purpose Full Value Estimate Value Exemption Exemption Tax Purpose Full Value Estimate

PROPERTY TAXES <u>Taxing Purpose</u>	Total Tax Levy	% Change From <u>Prior Year</u>	Taxable Assessed Value or Units	Rates per \$1000 or per Unit	Tax Amount
County Tax - 2014	1,022,579	5.0	72,200.00	13.406789	967.97
Medicaid	600,078	-2.0	72,200.00	7.867488	568.03
Town Tax - 2014	414,872	36.5	72,200.00	5.419489	391.29
West Valley Fire TOTAL	167,093	0.0	72,200.00	2.094571	151.23
If 65 or over, and this is your pr	rimary residence, you may be				

eligible for a Sr. Citizen exemption. You must apply by 3/1. For more information, call your assessor at 716/942-6016 Town Clerk/Tax Collector Office has been moved to the Front of the building. Please use front door.

MAY BE SUBJECT TO PAYMENT UNDER AG DIST LAW UNTIL 2015

Property description(s): 30 05 06

PENALTY SCHEDULE	Penalty/Interest	<u>Amount</u>	Total Due
Due By: 01/31/2014	0.00	2,078.52	2,078.52
02/28/2014	20.79	2,078.52	2,099.31
03/31/2014	41.57	2,078.52	2,120.09

TOTAL TAXES DUE

\$2,078.52

000599

Apply For Third Party Notification By: 11/30/2014

CHECK BOX [] AND RETURN ENTIRE BILL FOR RECEIPT

2014 TOWN & COUNTY TAXES RECEIVER'S STUB

Pay By: 01/31/2014 0.00 2.078.52 2,078.52 02/28/2014 20.79 2,078.52

2,099.31 03/31/2014 41.57 2,078.52 2,120.09

TOTAL TAXES DUE \$2,078.52

042200 29.001-1-19.2

Bank Code 032

Bill No.

Heim Walter C 9441 Stady Rd West Valley, NY 14171

Town of:

School:

Property Address:

Ashford

West Valley Central

9441 Stady Rd



* For Fiscal Year 01/01/2014 to 12/31/2014

* Warrant Date 12/11/2013

Bill No. Sequence No.

000705

Page No.

1377 1 of 1

MAKE CHECKS PAYABLE TO:

Patricia R Dashnaw, Tax Coll PO Box 306

West Valley, NY 14171

716-942-6016 ext 8

TO PAY IN PERSON

Ashford Community Center 9377 Route 240 West Valley Jan Tu/Th 8-5 W 5-7 Sat 9-11

Feb Tu 8-2 Th 12-5 Mar Tu 8-2 Th 12-5

Kinsey Kenneth J Kinsey Harriet 10613 Miller Rd Springville, NY 14141 SWIS S/B/L ADDRESS & LEGAL DESCRIPTION & CK DIGIT

042200 10.003-2-19 Address: 10613 Miller Rd

Town of: Ashford **School:** Griffith

School: Griffith Institute

NYS Tax & Finance School District Code:

210 - 1 Family Res **Roll Sect.** 1 **Parcel Dimensions:** 147.00 X 195.00

Account No. 0452 Bank Code 032

Estimated State Aid:

62,400

62.00

CNTY 19,991,024

TOWN 144,476

PROPERTY TAXPAYER'S BILL OF RIGHTS

The Total Assessed Value of this property is:

The Uniform Percentage of Value used to establish assessments in your municipality was:

The assessor estimates the Full Market Value of this property as of July 1, 2012 was:

The assessor estimates the **Full Market Value** of this property **as of July 1, 2012 was:** 100,645

If you feel your assessment is too high, you have the right to seek a reduction in the future. For further information, please talk to your assessor or go to www.cattco.org/real_property. Please note that the period for filing complaints

on the above assessment has passed.

Exemption Value Tax Purpose Full Value Estimate Exemption Value Tax Purpose Full Value Estimate

PROPERTY TAXES Taxing Purpose	Total Tax Levy	% Change From <u>Prior Year</u>	Taxable Assessed Value or Units	Rates per \$1000 or per Unit	Tax Amount
County Tax - 2014	1,022,579	5.0	62,400.00	13.406789	836.58
Medicaid	600,078	-2.0	62,400.00	7.867488	490.93
Town Tax - 2014	414,872	36.5	62,400.00	5.419489	338.18
West Valley Fire TOT	AL 167,093	0.0	62,400.00	2.094571	130.70
If 65 or over, and this is you	r primary residence, you may be	:			

If 65 or over, and this is your primary residence, you may be eligible for a Sr. Citizen exemption. You must apply by 3/1. For more information, call your assessor at 716/942-6016 Town Clerk/Tax Collector Office has been moved to the Front of the building. Please use front door.

Property description(s): 25 -06 -07

Ashford

Griffith Institute

10613 Miller Rd

PENALTY SCHEDULE	Penalty/Interest	Amount	Total Due	
Due By: 01/31/2014	0.00	1,796.39	1,796.39	
02/28/2014	17.96	1,796.39	1,814.35	
03/31/2014	35.93	1,796.39	1,832.32	

TOTAL TAXES DUE

\$1,796.39

Apply For Third Party Notification By: 11/30/2014

Taxes paid by _____CA CH

CHECK BOX [] AND RETURN ENTIRE BILL FOR RECEIPT

2014 TOWN & COUNTY TAXES RECEIVER'S STUB

 Pay By:
 01/31/2014
 0.00
 1,796.39
 1,796.39

 02/28/2014
 17.96
 1,796.39
 1,814.35

 03/31/2014
 35.93
 1,796.39
 1,832.32

Bill No. 000705 042200 10.003-2-19

Bank Code 032
TOTAL TAXES DUE

\$1,796.39

Kinsey Kenneth J Kinsey Harriet 10613 Miller Rd Springville, NY 14141

Town of:

School:



* For Fiscal Year 01/01/2014 to 12/31/2014

MAKE CHECKS PAYABLE TO:

* Warrant Date 12/11/2013

Bill No. Sequence No.

Page No.

000853

1378 1 of 1

SWIS S/B/L ADDRESS & LEGAL DESCRIPTION & CK DIGIT TO PAY IN PERSON

Patricia R Dashnaw, Tax Coll

PO Box 306 West Valley, NY 14171

716-942-6016 ext 8

Ashford Community Center 9377 Route 240 West Valley Jan Tu/Th 8-5 W 5-7 Sat 9-11 Feb Tu 8-2 Th 12-5

Mar Tu 8-2 Th 12-5

McRae Eric J McRae Anne M 9452 NYS Rte 240 West Valley, NY 14171

29.007-2-2.1 042200 Address: Depot St

Town of: Ashford

School: West Valley Central

NYS Tax & Finance School District Code:

314 - Rural vac<10 Roll Sect. 1 Parcel Acreage: 5.85

5,000

62.00

8,065

Account No. 0413 **Bank Code** 032

Estimated State Aid:

CNTY 19,991,024

TOWN 144,476

PROPERTY TAXPAYER'S BILL OF RIGHTS

The Total Assessed Value of this property is:

The Uniform Percentage of Value used to establish assessments in your municipality was: The assessor estimates the Full Market Value of this property as of July 1, 2012 was:

If you feel your assessment is too high, you have the right to seek a reduction in the future. For further information, please talk to your assessor or go to www.cattco.org/real_property. Please note that the period for filing complaints

on the above assessment has passed.

Value Tax Purpose Full Value Estimate Value Exemption Exemption Tax Purpose Full Value Estimate

PROPERTY TAXES Taxing Purpose	Total Tax Levy	% Change From <u>Prior Year</u>	Taxable Assessed Value or Units	Rates per \$1000 or per Unit	Tax Amount
County Tax - 2014	1,022,579	5.0	5,000.00	13.406789	67.03
Medicaid	600,078	-2.0	5,000.00	7.867488	39.34
Town Tax - 2014	414,872	36.5	5,000.00	5.419489	27.10
West Valley Fire TOTAL	167,093	0.0	5,000.00	2.094571	10.47
West Valley Light TOTAL	9,239	0.0	5,000.00	.743235	3.72
If 65 or over, and this is your prima	ry residence, you may be				
eligible for a Sr. Citizen exemption.	You must apply by 3/1.				

For more information, call your assessor at 716/942-6016 Town Clerk/Tax Collector Office has been moved to the Front of the building. Please use front door.

Property description(s): 14 05 06 NRF

PENALTY SCHEDULE	Penalty/Interest	<u>Amount</u>	Total Due	n
Due By: 01/31/2014	0.00	147.66	147.66	J
02/28/2014	1.48	147.66	149.14	
03/31/2014	2.95	147.66	150.61	

TOTAL TAXES DUE

\$147.66

Apply For Third Party Notification By: 11/30/2014

CHECK BOX [] AND RETURN ENTIRE BILL FOR RECEIPT

Bill No. 000853 2014 TOWN & COUNTY TAXES 042200 29.007-2-2.1 RECEIVER'S STUB Ashford Town of: Pay By: 01/31/2014 Bank Code 032 0.00 147.66 147.66 School: West Valley Central 02/28/2014 1.48 147.66 149.14 Property Address: TOTAL TAXES DUE Depot St 03/31/2014 2.95 147.66 150.61 \$147.66

McRae Eric J McRae Anne M 9452 NYS Rte 240 West Valley, NY 14171



* For Fiscal Year 01/01/2014 to 12/31/2014

* Warrant Date 12/11/2013

Bill No. Sequence No.

000854 1379

Page No.

1 of 1

MAKE CHECKS PAYABLE TO:

Patricia R Dashnaw, Tax Coll PO Box 306

West Valley, NY 14171

716-942-6016 ext 8

TO PAY IN PERSON

Ashford Community Center 9377 Route 240 West Valley Jan Tu/Th 8-5 W 5-7 Sat 9-11

Feb Tu 8-2 Th 12-5 Mar Tu 8-2 Th 12-5

McRae Eric J McRae Anne M 9452 NYS Rte 240 West Valley, NY 14171 SWIS S/B/L ADDRESS & LEGAL DESCRIPTION & CK DIGIT

29.007-2-2.2 042200

Address: 9452 Nys Rte 240

Town of: Ashford

School: West Valley Central

NYS Tax & Finance School District Code:

46,600

62.00

75.161

210 - 1 Family Res Roll Sect. 1

Parcel Acreage: 5.85 Account No. 1305 **Bank Code** 032

Estimated State Aid:

CNTY 19,991,024

TOWN 144,476

PROPERTY TAXPAYER'S BILL OF RIGHTS

The Total Assessed Value of this property is:

The Uniform Percentage of Value used to establish assessments in your municipality was: The assessor estimates the Full Market Value of this property as of July 1, 2012 was:

If you feel your assessment is too high, you have the right to seek a reduction in the future. For further information, please talk to your assessor or go to www.cattco.org/real_property. Please note that the period for filing complaints

on the above assessment has passed.

Value Tax Purpose Full Value Estimate Value Exemption Exemption Tax Purpose Full Value Estimate

PROPERTY TAXES <u>Taxing Purpose</u>	Total Tax Levy	% Change From <u>Prior Year</u>	Taxable Assessed Value or Units	Rates per \$1000 or per Unit	Tax Amount
County Tax - 2014	1,022,579	5.0	46,600.00	13.406789	624.76
Medicaid	600,078	-2.0	46,600.00	7.867488	366.62
Town Tax - 2014	414,872	36.5	46,600.00	5.419489	252.55
West Valley Fire TOTAL	167,093	0.0	46,600.00	2.094571	97.61
West Valley Light TOTAL	9,239	0.0	46,600.00	.743235	34.63
If 65 or over, and this is your prin	nary residence, you may be				

Front of the building. Please use front door.

eligible for a Sr. Citizen exemption. You must apply by 3/1. For more information, call your assessor at 716/942-6016 Town Clerk/Tax Collector Office has been moved to the

Property description(s): 14 05 06

PENALTY SCHEDULE	Penalty/Interest	Amount	Total Due	TOTAL TAVECDIE
Due By: 01/31/2014	0.00	1,376.17	1,376.17	TOTAL TAXES DUE
02/28/2014	13.76	1,376.17	1,389.93	
03/31/2014	27.52	1,376.17	1,403.69	

\$1,376.17

000854

Apply For Third Party Notification By: 11/30/2014

9452 Nys Rte 240

CHECK BOX [] AND RETURN ENTIRE BILL FOR RECEIPT

Bill No. 2014 TOWN & COUNTY TAXES 042200 29.007-2-2.2 RECEIVER'S STUB Ashford Town of: Pay By: 01/31/2014 0.00 1.376.17 1,376.17 School: West Valley Central

Bank Code 032 02/28/2014 13.76 1,376.17 1,389.93 TOTAL TAXES DUE 03/31/2014 27.52 1,376.17 1,403.69 \$1,376.17

McRae Eric J McRae Anne M 9452 NYS Rte 240 West Valley, NY 14171



* For Fiscal Year 01/01/2014 to 12/31/2014

MAKE CHECKS PAYABLE TO:

* Warrant Date 12/11/2013

Bill No. Sequence No.

000926

1380 Page No. 1 of 1

Patricia R Dashnaw, Tax Coll

PO Box 306

West Valley, NY 14171

716-942-6016 ext 8

TO PAY IN PERSON

Ashford Community Center 9377 Route 240 West Valley Jan Tu/Th 8-5 W 5-7 Sat 9-11

Feb Tu 8-2 Th 12-5

Mar Tu 8-2 Th 12-5

Nottis David J Nottis Linda L 10037 Dutch Hill Rd West Valley, NY 14171 SWIS S/B/L ADDRESS & LEGAL DESCRIPTION & CK DIGIT

19.002-1-26.6 042200

Address: 10037 Dutch Hill Rd

Town of: Ashford

School: West Valley Central

NYS Tax & Finance School District Code:

65,000

62.00

104,839

240 - Rural res Roll Sect. 1

Parcel Acreage: 62.00 Account No. 1438

Bank Code 032

Estimated State Aid:

CNTY 19,991,024

\$1,871.25

TOWN 144,476

PROPERTY TAXPAYER'S BILL OF RIGHTS

The Total Assessed Value of this property is:

Town Clerk/Tax Collector Office has been moved to the

Front of the building. Please use front door.

The Uniform Percentage of Value used to establish assessments in your municipality was:

The assessor estimates the Full Market Value of this property as of July 1, 2012 was:

If you feel your assessment is too high, you have the right to seek a reduction in the future. For further information, please talk to your assessor or go to www.cattco.org/real_property. Please note that the period for filing complaints on the above assessment has passed.

Value Tax Purpose Full Value Estimate Value Exemption Exemption Tax Purpose Full Value Estimate

PROPERTY TAXES <u>Taxing Purpose</u>	Total Tax Levy	% Change From <u>Prior Year</u>	Taxable Assessed Value or Units	Rates per \$1000 or per Unit	Tax Amount
County Tax - 2014	1,022,579	5.0	65,000.00	13.406789	871.44
Medicaid	600,078	-2.0	65,000.00	7.867488	511.39
Town Tax - 2014	414,872	36.5	65,000.00	5.419489	352.27
West Valley Fire TOTAL	167,093	0.0	65,000.00	2.094571	136.15
If 65 or over, and this is your p	orimary residence, you may be				
eligible for a Sr. Citizen exemp	otion. You must apply by 3/1.				
For more information, call you	r assessor at 716/942-6016				

PENALTY SCHEDULE Due By: 01/31/2014	Penalty/Interest	Amount 1.871.25	<u>Total Due</u> 1.871.25	TOTAL TAXES DUE
02/28/2014	18.71	1,871.25	1,889.96	
03/31/2014	37.43	1 871 25	1 908 68	

Apply For Third Party Notification By: 11/30/2014

CHECK BOX [] AND RETURN ENTIRE BILL FOR RECEIPT

Bill No. 000926 2014 TOWN & COUNTY TAXES 042200 19.002-1-26.6 RECEIVER'S STUB Ashford Town of: Pay By: 01/31/2014 Bank Code 032 0.00 1.871.25 1.871.25 School: West Valley Central 02/28/2014 18.71 1,871.25 1,889.96 Property Address: 10037 Dutch Hill Rd TOTAL TAXES DUE 03/31/2014 37.43 1,871.25 1,908.68 \$1,871.25

Nottis David J Nottis Linda L 10037 Dutch Hill Rd West Valley, NY 14171



* For Fiscal Year 01/01/2014 to 12/31/2014

* Warrant Date 12/11/2013

Bill No. Sequence No. Page No. 000927 1381

1381 1 of 1

TO PAY IN PERSON

MAKE CHECKS PAYABLE TO:
Patricia R Dashnaw, Tax Coll

PO Box 306

716-942-6016 ext 8

West Valley, NY 14171

Ashford Community Center 9377 Route 240 West Valley Jan Tu/Th 8-5 W 5-7 Sat 9-11

Feb Tu 8-2 Th 12-5 Mar Tu 8-2 Th 12-5

Nottis David J Nottis Linda

10037 Dutch Hill Rd West Valley, NY 14171 SWIS S/B/L ADDRESS & LEGAL DESCRIPTION & CK DIGIT

042200 19.002-1-26.8

Address: 10037 Dutch Hill Rd

Town of: Ashford

School: West Valley Central

NYS Tax & Finance School District Code:

8,100

62.00

13.065

314 - Rural vac<10 **Roll Sect.** 1

Parcel Acreage: 4.85 Account No. 1453 Bank Code 032

Estimated State Aid:

CNTY 19,991,024

TOWN 144,476

PROPERTY TAXPAYER'S BILL OF RIGHTS

The Total Assessed Value of this property is:

The **Uniform Percentage of Value** used to establish assessments in your municipality was: The assessor estimates the **Full Market Value** of this property **as of July 1, 2012 was:**

If you feel your assessment is too high, you have the right to seek a reduction in the future. For further information, please talk to your assessor or go to www.cattco.org/real_property. Please note that the period for filing complaints

on the above assessment has passed.

For more information, call your assessor at 716/942-6016 Town Clerk/Tax Collector Office has been moved to the

Front of the building. Please use front door.

<u>Exemption</u> <u>Value Tax Purpose</u> <u>Full Value Estimate</u> <u>Exemption</u> <u>Value Tax Purpose</u> <u>Full Value Estimate</u>

PROPERTY TAXES <u>Taxing Purpose</u>	Total Tax Levy	% Change From <u>Prior Year</u>	Taxable Assessed Value or Units	Rates per \$1000 or per Unit	Tax Amount
County Tax - 2014	1,022,579	5.0	8,100.00	13.406789	108.59
Medicaid	600,078	-2.0	8,100.00	7.867488	63.73
Town Tax - 2014	414,872	36.5	8,100.00	5.419489	43.90
West Valley Fire TOTAL	167,093	0.0	8,100.00	2.094571	16.97
If 65 or over, and this is your primar	y residence, you may be				
eligible for a Sr. Citizen exemption.	You must apply by 3/1.				

Property description(s): 71-6-6

PENALTY SCHEDULE	Penalty/Interest	Amount	Total Due	TOTAL TAVECDIE
Due By: 01/31/2014	0.00	233.19	233.19	TOTAL TAXES DUE
02/28/2014	2.33	233.19	235.52	
03/31/2014	4.66	233.19	237.85	

\$233.19

Apply For Third Party Notification By: 11/30/2014

Taxes paid by_____CA CH

CHECK BOX [] AND RETURN ENTIRE BILL FOR RECEIPT

Bill No. 000927 2014 TOWN & COUNTY TAXES 042200 19.002-1-26.8 RECEIVER'S STUB Ashford Town of: Pay By: 01/31/2014 Bank Code 032 0.00 233.19 233.19 School: West Valley Central 02/28/2014 2.33 233.19 235.52 Property Address: 10037 Dutch Hill Rd TOTAL TAXES DUE 03/31/2014 233.19 237.85 4.66 \$233.19

Nottis David J Nottis Linda 10037 Dutch Hill Rd West Valley, NY 14171



* For Fiscal Year 01/01/2014 to 12/31/2014

* Warrant Date 12/11/2013

Bill No. Sequence No.

000935

1382

Page No. 1 of 1

MAKE CHECKS PAYABLE TO:

Patricia R Dashnaw, Tax Coll PO Box 306

West Valley, NY 14171

716-942-6016 ext 8

TO PAY IN PERSON

Ashford Community Center 9377 Route 240 West Valley Jan Tu/Th 8-5 W 5-7 Sat 9-11

Feb Tu 8-2 Th 12-5 Mar Tu 8-2 Th 12-5

Nunweiler James R Nunweiler Sherry C 8958 NYS Route 240 West Valley, NY 14171

SWIS S/B/L ADDRESS & LEGAL DESCRIPTION & CK DIGIT

29.004-1-18 042200

Address: 8958 Nys Rte 240

Town of: Ashford

School: West Valley Central

NYS Tax & Finance School District Code:

44,700

62.00

72,097

210 - 1 Family Res Roll Sect. 1

Parcel Dimensions: 75.00 X 550.00 Account No. 0534 **Bank Code** 032

Estimated State Aid:

CNTY 19,991,024

TOWN 144,476

PROPERTY TAXPAYER'S BILL OF RIGHTS

The Total Assessed Value of this property is:

The Uniform Percentage of Value used to establish assessments in your municipality was:

The assessor estimates the Full Market Value of this property as of July 1, 2012 was:

If you feel your assessment is too high, you have the right to seek a reduction in the future. For further information,

please talk to your assessor or go to www.cattco.org/real_property. Please note that the period for filing complaints on the above assessment has passed.

Value Tax Purpose Full Value Estimate Value Exemption Exemption Tax Purpose Full Value Estimate

PROPERTY TAXES <u>Taxing Purpose</u>	Total Tax Levy	% Change From <u>Prior Year</u>	Taxable Assessed Value or Units	Rates per \$1000 or per Unit	Tax Amount
County Tax - 2014	1,022,579	5.0	44,700.00	13.406789	599.28
Medicaid	600,078	-2.0	44,700.00	7.867488	351.68
Town Tax - 2014	414,872	36.5	44,700.00	5.419489	242.25
West Valley Fire TOTAL	167,093	0.0	44,700.00	2.094571	93.63
If 65 or over, and this is your primar	ry residence, you may be				
1: 11.1 C C C'.: .:	37 4 1 1 2/1				

eligible for a Sr. Citizen exemption. You must apply by 3/1. For more information, call your assessor at 716/942-6016 Town Clerk/Tax Collector Office has been moved to the Front of the building. Please use front door.

Property description(s): 12 05 06

ANNUAL DISABILITY CERT.

Penalty/Interest	<u>Amount</u>	Total Due	TOTAL TAVEC DIE
0.00	1,286.84	1,286.84	TOTAL TAXES DUE
12.87	1,286.84	1,299.71	
25.74	1,286.84	1,312.58	
	0.00 12.87	0.00 1,286.84 12.87 1,286.84	0.00 1,286.84 1,286.84 12.87 1,286.84 1,299.71

\$1,286.84

Apply For Third Party Notification By: 11/30/2014

2014 TOWN & COUNTY TAXES RECEIVER'S STUB

Pay By: 01/31/2014 0.00 1,286,84 02/28/2014 12.87 1,286.84 03/31/2014 25.74 1,286.84

1.286.84 1,299.71 1,312.58

Bill No. 000935 042200 29.004-1-18 Bank Code 032

TOTAL TAXES DUE

\$1,286.84

CHECK BOX [] AND RETURN ENTIRE BILL FOR RECEIPT

Nunweiler James R Nunweiler Sherry C 8958 NYS Route 240 West Valley, NY 14171

Town of:

School:

Property Address:

Ashford

West Valley Central

8958 Nys Rte 240



* For Fiscal Year 01/01/2014 to 12/31/2014

* Warrant Date 12/11/2013

Bill No. Sequence No.

001022 1383

Page No.

1 of 1

MAKE CHECKS PAYABLE TO:

Patricia R Dashnaw, Tax Coll PO Box 306

West Valley, NY 14171

716-942-6016 ext 8

TO PAY IN PERSON

Ashford Community Center 9377 Route 240 West Valley Jan Tu/Th 8-5 W 5-7 Sat 9-11 Feb Tu 8-2 Th 12-5

Mar Tu 8-2 Th 12-5

Radice Jessica 5379 Depot St West Valley, NY 14171

SWIS S/B/L ADDRESS & LEGAL DESCRIPTION & CK DIGIT

042200 29.011-2-2 Address: 5379 Depot St Town of: Ashford

School: West Valley Central

NYS Tax & Finance School District Code:

58,500

62.00

94.355

210 - 1 Family Res Roll Sect. 1 **Parcel Dimensions:** 110.22 X 375.00

Account No. 0397 **Bank Code** 032

Estimated State Aid:

CNTY 19,991,024

TOWN 144,476

PROPERTY TAXPAYER'S BILL OF RIGHTS

The Total Assessed Value of this property is:

The Uniform Percentage of Value used to establish assessments in your municipality was: The assessor estimates the Full Market Value of this property as of July 1, 2012 was:

If you feel your assessment is too high, you have the right to seek a reduction in the future. For further information, please talk to your assessor or go to www.cattco.org/real_property. Please note that the period for filing complaints on the above assessment has passed.

Exemption	<u>Value</u>	Tax Purpose	Full Value Estimate	Exemption	Value	Tax Purpose	Full Value Estimate
------------------	--------------	-------------	---------------------	------------------	-------	-------------	---------------------

PROPERTY TAXES <u>Taxing Purpose</u>	<u>.</u>	Total Tax Levy	% Change From <u>Prior Year</u>	Taxable Assessed Value or Units	Rates per \$1000 or per Unit	Tax Amount
County Tax - 2014		1,022,579	5.0	58,500.00	13.406789	784.30
Medicaid		600,078	-2.0	58,500.00	7.867488	460.25
Town Tax - 2014		414,872	36.5	58,500.00	5.419489	317.04
West Valley Fire	TOTAL	167,093	0.0	58,500.00	2.094571	122.53
West Valley Light	TOTAL	9,239	0.0	58,500.00	.743235	43.48
If 65 or over, and this	is your prim	ary residence, you may be				
eligible for a Sr. Citize	en exemption	n. You must apply by 3/1.				
For more information,	call your as	sessor at 716/942-6016				
Town Clerk/Tax Colle	ctor Office	has been moved to the				

Property description(s): 14 05 06

Front of the building. Please use front door.

PENALTY SCHEDULE	renaity/interest	Amount	Total Due
Due By: 01/31/2014	0.00	1,727.60	1,727.60
02/28/2014	17.28	1,727.60	1,744.88
03/31/2014	34.55	1,727.60	1,762.15

TOTAL TAXES DUE

\$1,727.60

Apply For Third Party Notification By: 11/30/2014

CHECK BOX [] AND RETURN ENTIRE BILL FOR RECEIPT

Bill No. 001022 2014 TOWN & COUNTY TAXES 042200 RECEIVER'S STUB 29.011-2-2 Ashford Town of: Pay By: 01/31/2014 Bank Code 032 0.00 1,727.60 1,727.60 School: West Valley Central 02/28/2014 17.28 1,727.60 1,744.88 Property Address: 5379 Depot St TOTAL TAXES DUE 03/31/2014 34.55 1,727.60 1,762.15 \$1,727.60

Radice Jessica 5379 Depot St West Valley, NY 14171



* For Fiscal Year 01/01/2014 to 12/31/2014

* Warrant Date 12/11/2013

Bill No. Sequence No.

001044 1384

Page No. 1 of 1

MAKE CHECKS PAYABLE TO:

Patricia R Dashnaw, Tax Coll PO Box 306

West Valley, NY 14171

716-942-6016 ext 8

TO PAY IN PERSON

Ashford Community Center 9377 Route 240 West Valley Jan Tu/Th 8-5 W 5-7 Sat 9-11

Feb Tu 8-2 Th 12-5 Mar Tu 8-2 Th 12-5

Reed Donald W Reed Annette L 9192 Us Rte 219 West Valley, NY 14171

SWIS S/B/L ADDRESS & LEGAL DESCRIPTION & CK DIGIT

042200 28.002-1-18

Address: 9192 Us Rte 219

Town of: Ashford

West Valley Central School:

NYS Tax & Finance School District Code:

45,800

62.00

73.871

210 - 1 Family Res Roll Sect. 1 **Parcel Dimensions:** 135.00 X 195.00

Account No. 0278 **Bank Code** 032

Estimated State Aid:

CNTY 19,991,024

TOWN 144,476

PROPERTY TAXPAYER'S BILL OF RIGHTS

The Total Assessed Value of this property is:

For more information, call your assessor at 716/942-6016 Town Clerk/Tax Collector Office has been moved to the

The Uniform Percentage of Value used to establish assessments in your municipality was: The assessor estimates the Full Market Value of this property as of July 1, 2012 was:

If you feel your assessment is too high, you have the right to seek a reduction in the future. For further information, please talk to your assessor or go to www.cattco.org/real_property. Please note that the period for filing complaints on the above assessment has passed.

Value Tax Purpose Full Value Estimate Value Exemption Exemption Tax Purpose Full Value Estimate

PROPERTY TAXE	E <u>S</u>		% Change From	Taxable Assessed Value or Units	Rates per \$1000	
Taxing Purpose		Total Tax Levy	Prior Year		or per Unit	Tax Amount
County Tax - 2014		1,022,579	5.0	45,800.00	13.406789	614.03
Medicaid		600,078	-2.0	45,800.00	7.867488	360.33
Town Tax - 2014		414,872	36.5	45,800.00	5.419489	248.21
West Valley Fire	TOTAL	167,093	0.0	45,800.00	2.094571	95.93
Ashford Light	TOTAL	2,311	0.0	45,800.00	.560332	25.66
If 65 or over, and thi	s is your prima	ry residence, you may be				
eligible for a Sr. Citi	zen exemption.	You must apply by 3/1.				

Property description(s): 54 05 06

Front of the building. Please use front door.

renaity/interest	Amount	Total Due	TOT
0.00	1,344.16	1,344.16	TOTA
13.44	1,344.16	1,357.60	
26.88	1,344.16	1,371.04	
	0.00 13.44	0.00 1,344.16 13.44 1,344.16	0.00 1,344.16 1,344.16 13.44 1,344.16 1,357.60

AL TAXES DUE

\$1,344.16

Apply For Third Party Notification By: 11/30/2014

CHECK BOX [] AND RETURN ENTIRE BILL FOR RECEIPT

Bill No. 001044 2014 TOWN & COUNTY TAXES 042200 28.002-1-18 RECEIVER'S STUB Ashford Town of: Pay By: 01/31/2014 Bank Code 032 0.00 1.344.16 1,344.16 School: West Valley Central 02/28/2014 13.44 1,344.16 1,357.60 Property Address: 9192 Us Rte 219 TOTAL TAXES DUE 03/31/2014 26.88 1,344.16 1,371.04 \$1,344.16

Reed Donald W Reed Annette L 9192 Us Rte 219 West Valley, NY 14171



* For Fiscal Year 01/01/2014 to 12/31/2014

* Warrant Date 12/11/2013

Bill No. Sequence No.

001060 1385

Page No. 1 of 1

MAKE CHECKS PAYABLE TO:

Patricia R Dashnaw, Tax Coll PO Box 306

West Valley, NY 14171

716-942-6016 ext 8

TO PAY IN PERSON

Ashford Community Center 9377 Route 240 West Valley Jan Tu/Th 8-5 W 5-7 Sat 9-11

Feb Tu 8-2 Th 12-5 Mar Tu 8-2 Th 12-5

Robbins Jan M PO Box 173

Springville, NY 14141

SWIS S/B/L ADDRESS & LEGAL DESCRIPTION & CK DIGIT

042200 29.007-3-25.1 Address: 5447 Pinecliff Dr

Town of: Ashford

West Valley Central School:

NYS Tax & Finance School District Code:

210 - 1 Family Res Roll Sect. 1

Parcel Dimensions: 105.00 X 74.00 0567

50,000

62.00

80.645

Account No. **Bank Code** 032

Estimated State Aid:

CNTY 19,991,024

TOWN 144,476

PROPERTY TAXPAYER'S BILL OF RIGHTS

The Total Assessed Value of this property is:

The Uniform Percentage of Value used to establish assessments in your municipality was: The assessor estimates the Full Market Value of this property as of July 1, 2012 was:

If you feel your assessment is too high, you have the right to seek a reduction in the future. For further information, please talk to your assessor or go to www.cattco.org/real_property. Please note that the period for filing complaints

on the above assessment has passed.

on the above as	sessificité ilus pusseur			
Exemption	Value <u>Tax Purpose</u> <u>Full Value Estimate</u>	<u>Exemption</u>	<u>Value</u> <u>Tax Purpose</u>	Full Value Estimate
Wvet C/t	7,440 COUNTY/TOWN 12,000	Aged C/t/s	21,280 COUNTY	34,323
Aged C/t/s	21.280 TOWN 34.323			

PROPERTY TAXE Taxing Purpose	<u>s</u>	Total Tax Levy	% Change From <u>Prior Year</u>	Taxable Assessed Value or Units	Rates per \$1000 or per Unit	Tax Amount
County Tax - 2014		1,022,579	5.0	21,280.00	13.406789	285.30
Medicaid		600,078	-2.0	21,280.00	7.867488	167.42
Town Tax - 2014		414,872	36.5	21,280.00	5.419489	115.33
West Valley Fire	TOTAL	167,093	0.0	50,000.00	2.094571	104.73
West Valley Light	TOTAL	9,239	0.0	50,000.00	.743235	37.16
If 65 or over, and this is your primary residence, you may be						

eligible for a Sr. Citizen exemption. You must apply by 3/1. For more information, call your assessor at 716/942-6016 Town Clerk/Tax Collector Office has been moved to the Front of the building. Please use front door.

Property description(s): 22 05 06

PENALTY SCHEDULE	Penalty/Interest	Amount	Total Due	7
Due By: 01/31/2014	0.00	709.94	709.94	I
02/28/2014	7.10	709.94	717.04	
03/31/2014	14.20	709.94	724.14	

TOTAL TAXES DUE

\$709.94

Apply For Third Party Notification By: 11/30/2014

CHECK BOX [] AND RETURN ENTIRE BILL FOR RECEIPT

Bill No. 001060 2014 TOWN & COUNTY TAXES 042200 29.007-3-25.1 RECEIVER'S STUB Ashford Town of: 709.94 Bank Code 032 Pay By: 01/31/2014 0.00 709.94 School: West Valley Central 02/28/2014 7.10 709.94 717.04 Property Address: 5447 Pinecliff Dr TOTAL TAXES DUE 03/31/2014 14.20 709.94 724.14 \$709.94

Robbins Jan M PO Box 173 Springville, NY 14141



* For Fiscal Year 01/01/2014 to 12/31/2014

* Warrant Date 12/11/2013

Bill No. Sequence No.

001076 1386

Page No.

1386 1 of 1

MAKE CHECKS PAYABLE TO:

Patricia R Dashnaw, Tax Coll PO Box 306

West Valley, NY 14171

716-942-6016 ext 8

TO PAY IN PERSON

Ashford Community Center 9377 Route 240 West Valley Jan Tu/Th 8-5 W 5-7 Sat 9-11 Feb Tu 8-2 Th 12-5

Feb Tu 8-2 Th 12-5 Mar Tu 8-2 Th 12-5

Rowland Kevin D Rowland Michele A 5981 Fox Valley Rd West Valley, NY 14171

SWIS S/B/L ADDRESS & LEGAL DESCRIPTION & CK DIGIT

042200 20.003-1-12

Address: 5981 Fox Valley Rd

Town of: Ashford

School: West Valley Central

NYS Tax & Finance School District Code:

43,200

62.00

69,677

210 - 1 Family Res **Roll Sect.** 1 **Parcel Dimensions:** 300.00 X 310.00

Account No. 0138 Bank Code 032

Estimated State Aid:

CNTY 19,991,024

TOWN 144,476

PROPERTY TAXPAYER'S BILL OF RIGHTS

The Total Assessed Value of this property is:

The **Uniform Percentage of Value** used to establish assessments in your municipality was: The assessor estimates the **Full Market Value** of this property **as of July 1, 2012 was:**

If you feel your assessment is too high, you have the right to seek a reduction in the future. For further information, please talk to your assessor or go to www.cattco.org/real_property. Please note that the period for filing complaints

on the above assessment has passed.

Town Clerk/Tax Collector Office has been moved to the

Front of the building. Please use front door.

Exemption Value Tax Purpose Full Value Estimate Exemption Value Tax Purpose Full Value Estimate

PROPERTY TAXE	<u>S</u>		% Change From	Taxable Assessed Value or Units	Rates per \$1000	
Taxing Purpose		Total Tax Levy	Prior Year		or per Unit	Tax Amount
County Tax - 2014		1,022,579	5.0	43,200.00	13.406789	579.17
Medicaid		600,078	-2.0	43,200.00	7.867488	339.88
Town Tax - 2014		414,872	36.5	43,200.00	5.419489	234.12
West Valley Fire	TOTAL	167,093	0.0	43,200.00	2.094571	90.49
If 65 or over, and this is your primary residence, you may be						
eligible for a Sr. Citizen exemption. You must apply by 3/1.						
For more information, call your assessor at 716/942-6016						

Property description(s): 31 05 06

PENALTY SCHEDULE	renaity/interest	Amount	1 otai Due
Due By: 01/31/2014	0.00	1,243.66	1,243.66
02/28/2014	12.44	1,243.66	1,256.10
03/31/2014	24.87	1,243.66	1,268.53

TOTAL TAXES DUE

\$1,243.66

\$1,243.66

Apply For Third Party Notification By: 11/30/2014

Taxes paid by _____CA CI

CHECK BOX [] AND RETURN ENTIRE BILL FOR RECEIPT

Bill No. 001076 2014 TOWN & COUNTY TAXES 042200 20.003-1-12 RECEIVER'S STUB Ashford Town of: Pay By: 01/31/2014 Bank Code 032 0.00 1.243.66 1,243.66 School: West Valley Central 02/28/2014 12.44 1,243.66 1,256.10 Property Address: 5981 Fox Valley Rd TOTAL TAXES DUE 03/31/2014 24.87 1,243.66 1,268.53

Rowland Kevin D Rowland Michele A 5981 Fox Valley Rd West Valley, NY 14171



* For Fiscal Year 01/01/2014 to 12/31/2014

* Warrant Date 12/11/2013

Bill No. Sequence No.

001174

Page No.

1387 1 of 1

MAKE CHECKS PAYABLE TO:

Patricia R Dashnaw, Tax Coll

PO Box 306

716-942-6016 ext 8

West Valley, NY 14171

TO PAY IN PERSON

Ashford Community Center 9377 Route 240 West Valley Jan Tu/Th 8-5 W 5-7 Sat 9-11

Feb Tu 8-2 Th 12-5 Mar Tu 8-2 Th 12-5

Smith Robert John Smith Miriam Lynn 10325 Rte 240 West Valley, NY 14171

SWIS S/B/L ADDRESS & LEGAL DESCRIPTION & CK DIGIT

042200 20.001-1-3.9

Address: 10325 Nys Rte 240

Town of: Ashford

School: West Valley Central

NYS Tax & Finance School District Code:

85,300

62.00

137.581

240 - Rural res Roll Sect. 1

Parcel Acreage: 10.40 Account No. 1478 Bank Code 032

Estimated State Aid:

CNTY 19,991,024

TOWN 144,476

PROPERTY TAXPAYER'S BILL OF RIGHTS

The Total Assessed Value of this property is:

The **Uniform Percentage of Value** used to establish assessments in your municipality was: The assessor estimates the **Full Market Value** of this property **as of July 1, 2012 was:**

If you feel your assessment is too high, you have the right to seek a reduction in the future. For further information, please talk to your assessor or go to www.cattco.org/real_property. Please note that the period for filing complaints

on the above assessment has passed.

Town Clerk/Tax Collector Office has been moved to the

Front of the building. Please use front door.

<u>Exemption</u> <u>Value Tax Purpose</u> <u>Full Value Estimate</u> <u>Exemption</u> <u>Value Tax Purpose</u> <u>Full Value Estimate</u>

PROPERTY TAXES		% Change From	Taxable Assessed Value or Units	Rates per \$1000			
Taxing Purpose	Total Tax Levy	Prior Year	1 4114 0 1 2 5 1 1 1 1 1 1 1 1 1 1 1 1 1 1 1 1 1	or per Unit	Tax Amount		
County Tax - 2014	1,022,579	5.0	85,300.00	13.406789	1,143.60		
Medicaid	600,078	-2.0	85,300.00	7.867488	671.10		
Town Tax - 2014	414,872	36.5	85,300.00	5.419489	462.28		
West Valley Fire TOTAL	167,093	0.0	85,300.00	2.094571	178.67		
If 65 or over, and this is your primary residence, you may be							
eligible for a Sr. Citizen exemption. You must apply by 3/1.							
For more information, call your assessor at 716/942-6016							

Property description(s): 50-06-06

PENALTY SCHEDULE	Penalty/Interest	Amount	Total Due	TOTAL TAYED DIE
Due By: 01/31/2014	0.00	2,455.65	2,455.65	TOTAL TAXES DUE
02/28/2014	24.56	2,455.65	2,480.21	
03/31/2014	49.11	2,455.65	2,504.76	

\$2,455.65

Apply For Third Party Notification By: 11/30/2014

Taxes paid by______CA_CI

CHECK BOX [] AND RETURN ENTIRE BILL FOR RECEIPT

		2014 TO	WN & COUNTY	TAXES		Bill No.	001174
Town of:	Ashford	RECI	EIVER'S STUB			042200	20.001-1-3.9
School:	West Valley Central	Pay By: 01/31/20	0.00	2,455.65	2,455.65	Bank Code	032
Property Address:	10325 Nys Rte 240	02/28/20)14 24.56	2,455.65	2,480.21	TOTAL T	TAXES DUE
	Ž	03/31/20)14 49.11	2,455.65	2,504.76		\$2,455.65

Smith Robert John Smith Miriam Lynn 10325 Rte 240 West Valley, NY 14171



* For Fiscal Year 01/01/2014 to 12/31/2014

* Warrant Date 12/11/2013

Bill No. Sequence No. Page No.

001224

1388 1 of 1

MAKE CHECKS PAYABLE TO:

Patricia R Dashnaw, Tax Coll

PO Box 306

West Valley, NY 14171

716-942-6016 ext 8

TO PAY IN PERSON

Ashford Community Center 9377 Route 240 West Valley Jan Tu/Th 8-5 W 5-7 Sat 9-11 Feb Tu 8-2 Th 12-5

Mar Tu 8-2 Th 12-5

Tarbel Sherry M 5174 Felton Hill Rd West Valley, NY 14171

SWIS S/B/L ADDRESS & LEGAL DESCRIPTION & CK DIGIT

20.004-1-28 042200 Address: Felton Hill Rd Town of: Ashford

West Valley Central School:

NYS Tax & Finance School District Code:

2,400

62.00

3.871

314 - Rural vac<10 Roll Sect. 1 Parcel Acreage: 2.16

Account No. 1066 **Bank Code** 032

Estimated State Aid:

CNTY 19,991,024

TOWN 144,476

PROPERTY TAXPAYER'S BILL OF RIGHTS

The Total Assessed Value of this property is:

The Uniform Percentage of Value used to establish assessments in your municipality was: The assessor estimates the Full Market Value of this property as of July 1, 2012 was:

If you feel your assessment is too high, you have the right to seek a reduction in the future. For further information, please talk to your assessor or go to www.cattco.org/real_property. Please note that the period for filing complaints on the above assessment has passed.

Value Tax Purpose Full Value Estimate Value Exemption Exemption Tax Purpose Full Value Estimate

PROPERTY TAXES <u>Taxing Purpose</u>	<u>Total Tax Levy</u>	% Change From <u>Prior Year</u>	Taxable Assessed Value or Units	Rates per \$1000 or per Unit	Tax Amount
County Tax - 2014	1,022,579	5.0	2,400.00	13.406789	32.18
Medicaid	600,078	-2.0	2,400.00	7.867488	18.88
Town Tax - 2014	414,872	36.5	2,400.00	5.419489	13.01
West Valley Fire TOTA	L 167,093	0.0	2,400.00	2.094571	5.03
If 65 or over, and this is your primary residence, you may be					
eligible for a Sr. Citizen exemption. You must apply by 3/1.					
For more information, call your assessor at 716/942-6016					
Town Clerk/Tax Collector Off	ice has been moved to the				

Property description(s): 07-05-06 SUB LOT 4

Front of the building. Please use front door.

PENALTY SCHEDULE	Penalty/Interest	<u>Amount</u>	<u>Total Due</u>
Due By: 01/31/2014	0.00	69.10	69.10
02/28/2014	0.69	69.10	69.79
03/31/2014	1.38	69.10	70.48

TOTAL TAXES DUE

\$69.10

Apply For Third Party Notification By: 11/30/2014

CHECK BOX [] AND RETURN ENTIRE BILL FOR RECEIPT

Bill No. 001224 2014 TOWN & COUNTY TAXES 042200 RECEIVER'S STUB 20.004-1-28 Ashford Town of: Pay By: 01/31/2014 Bank Code 032 0.00 69.10 69.10 School: West Valley Central 02/28/2014 0.69 69.10 69.79 Property Address: Felton Hill Rd TOTAL TAXES DUE 03/31/2014 69.10 70.48 1.38 \$69.10

Tarbel Sherry M 5174 Felton Hill Rd West Valley, NY 14171



* For Fiscal Year 01/01/2014 to 12/31/2014

* Warrant Date 12/11/2013

Bill No. Sequence No.

001226

Page No.

1389 1 of 1

MAKE CHECKS PAYABLE TO:

Patricia R Dashnaw, Tax Coll PO Box 306

West Valley, NY 14171

716-942-6016 ext 8

TO PAY IN PERSON

Ashford Community Center 9377 Route 240 West Valley Jan Tu/Th 8-5 W 5-7 Sat 9-11 Feb Tu 8-2 Th 12-5

Feb Tu 8-2 Th 12-5 Mar Tu 8-2 Th 12-5

Tarbell Sherry M 5174 Felton Hill Rd West Valley, NY 14171

SWIS S/B/L ADDRESS & LEGAL DESCRIPTION & CK DIGIT

042200 20.004-1-27

Address: 5174 Felton Hill Rd

Town of: Ashford

School: West Valley Central

NYS Tax & Finance School District Code:

58,600

62.00

94.516

210 - 1 Family Res Roll Sect. 1

Parcel Acreage: 1.98 Account No. 1065 Bank Code 032

Estimated State Aid:

CNTY 19,991,024

TOWN 144,476

PROPERTY TAXPAYER'S BILL OF RIGHTS

The Total Assessed Value of this property is:

The Uniform Percentage of Value used to establish assessments in your municipality was: The assessor estimates the Full Market Value of this property as of July 1, 2012 was:

If you feel your assessment is too high, you have the right to seek a reduction in the future. For further information, please talk to your assessor or go to www.cattco.org/real_property. Please note that the period for filing complaints

on the above assessment has passed.

Town Clerk/Tax Collector Office has been moved to the

Front of the building. Please use front door.

Exemption Value Tax Purpose Full Value Estimate Exemption Value Tax Purpose Full Value Estimate

PROPERTY TAXES <u>Taxing Purpose</u>	Total Tax Levy	% Change From <u>Prior Year</u>	Taxable Assessed Value or Units	Rates per \$1000 or per Unit	Tax Amount		
County Tax - 2014	1,022,579	5.0	58,600.00	13.406789	785.64		
Medicaid	600,078	-2.0	58,600.00	7.867488	461.03		
Town Tax - 2014	414,872	36.5	58,600.00	5.419489	317.58		
West Valley Fire TOTAL	167,093	0.0	58,600.00	2.094571	122.74		
If 65 or over, and this is your primary residence, you may be							
eligible for a Sr. Citizen exemption. You must apply by 3/1.							
For more information, call your assessor at 716/942-6016							

Property description(s): 07 05 06 SUB LOT 5 HIGH PINES DR

PENALTI SCHEDULE	r enanty/interest	Amount	Total Due
Due By: 01/31/2014	0.00	1,686.99	1,686.99
02/28/2014	16.87	1,686.99	1,703.86
03/31/2014	33.74	1,686.99	1,720.73

TOTAL TAXES DUE

\$1,686.99

001226

20.004-1-27

Apply For Third Party Notification By: 11/30/2014

Taxes paid by _____CA CH

CHECK BOX [] AND RETURN ENTIRE BILL FOR RECEIPT

2014 TOWN & COUNTY TAXES RECEIVER'S STUB

 Pay By:
 01/31/2014
 0.00
 1,686.99
 1,686.99

 02/28/2014
 16.87
 1,686.99
 1,703.86

 03/31/2014
 33.74
 1,686.99
 1,720.73

TOTAL TAXES DUE \$1,686.99

Bill No.

042200

Bank Code 032

03/31/2014 53.74 1,080.99 1,72
Sil Sherry M
Folton Hill Bd



Tarbell Sherry M 5174 Felton Hill Rd West Valley, NY 14171

Town of:

School:

Property Address:

Ashford

West Valley Central

5174 Felton Hill Rd

* For Fiscal Year 01/01/2014 to 12/31/2014

* Warrant Date 12/11/2013

Bill No. Sequence No.

001236 1390

1 of 1

Page No.

MAKE CHECKS PAYABLE TO:

Patricia R Dashnaw, Tax Coll

PO Box 306

West Valley, NY 14171

716-942-6016 ext 8

TO PAY IN PERSON

Ashford Community Center 9377 Route 240 West Valley Jan Tu/Th 8-5 W 5-7 Sat 9-11

Feb Tu 8-2 Th 12-5 Mar Tu 8-2 Th 12-5

Thomas Brvan A Thomas Dawn M 9754 Burns Hill Rd West Valley, NY 14171 SWIS S/B/L ADDRESS & LEGAL DESCRIPTION & CK DIGIT

20.004-1-17.3 042200

Address: 9754 Burns Hill Rd

Town of: Ashford

West Valley Central School:

NYS Tax & Finance School District Code:

95,600

62.00

210 - 1 Family Res Roll Sect. 1

Parcel Acreage: 5.30 Account No. 1371 **Bank Code** 032

Estimated State Aid:

CNTY 19,991,024

TOWN 144,476

PROPERTY TAXPAYER'S BILL OF RIGHTS

The Total Assessed Value of this property is:

The Uniform Percentage of Value used to establish assessments in your municipality was:

The assessor estimates the Full Market Value of this property as of July 1, 2012 was: 154,194

If you feel your assessment is too high, you have the right to seek a reduction in the future. For further information, please talk to your assessor or go to www.cattco.org/real_property. Please note that the period for filing complaints on the above assessment has passed.

Value Tax Purpose Full Value Estimate Value Exemption Exemption Tax Purpose Full Value Estimate

PROPERTY TAXES			% Change From	Taxable Assessed Value or Units	Rates per \$1000		
Taxing Purpose]	<u> Fotal Tax Levy</u>	Prior Year		or per Unit	Tax Amount	
County Tax - 2014		1,022,579	5.0	95,600.00	13.406789	1,281.69	
Medicaid		600,078	-2.0	95,600.00	7.867488	752.13	
Town Tax - 2014		414,872	36.5	95,600.00	5.419489	518.10	
West Valley Fire TO	OTAL	167,093	0.0	95,600.00	2.094571	200.24	
If 65 or over, and this is your primary residence, you may be							
eligible for a Sr. Citizen exemption. You must apply by 3/1.							
For more information, call your assessor at 716/942-6016							

Property description(s): 7/15 05 06

Town Clerk/Tax Collector Office has been moved to the

Front of the building. Please use front door.

TOTAL TAXES DUE

\$2,752.16

Apply For Third Party Notification By: 11/30/2014

CHECK BOX [] AND RETURN ENTIRE BILL FOR RECEIPT

Bill No. 001236 2014 TOWN & COUNTY TAXES 042200 20.004-1-17.3 RECEIVER'S STUB Town of: Ashford Pay By: 01/31/2014 Bank Code 032 0.00 2,752,16 2,752,16 School: West Valley Central 02/28/2014 27.52 2,752.16 2,779.68 Property Address: 9754 Burns Hill Rd TOTAL TAXES DUE 03/31/2014 55.04 2,752.16 2,807.20 \$2,752.16

Thomas Bryan A Thomas Dawn M 9754 Burns Hill Rd West Valley, NY 14171



* For Fiscal Year 01/01/2014 to 12/31/2014

* Warrant Date 12/11/2013

Bill No. Sequence No.

001271 1391

Page No.

1 of 1

MAKE CHECKS PAYABLE TO:

Patricia R Dashnaw, Tax Coll PO Box 306

West Valley, NY 14171

716-942-6016 ext 8

TO PAY IN PERSON

Ashford Community Center 9377 Route 240 West Valley Jan Tu/Th 8-5 W 5-7 Sat 9-11

Feb Tu 8-2 Th 12-5 Mar Tu 8-2 Th 12-5

Verrall Scott L Burst Kathleen A 5048 Canada Hill Rd Machias, NY 14101

SWIS S/B/L ADDRESS & LEGAL DESCRIPTION & CK DIGIT

29.004-1-11.2 042200

Address: 5048 Canada Hill Rd

Town of: Ashford

West Valley Central School:

NYS Tax & Finance School District Code:

38,000

62.00

61.290

210 - 1 Family Res Roll Sect. 1

Parcel Acreage: 3.30 Account No. 1640 **Bank Code** 032

Estimated State Aid:

CNTY 19,991,024

TOWN 144,476

PROPERTY TAXPAYER'S BILL OF RIGHTS

The Total Assessed Value of this property is:

The Uniform Percentage of Value used to establish assessments in your municipality was:

The assessor estimates the Full Market Value of this property as of July 1, 2012 was:

If you feel your assessment is too high, you have the right to seek a reduction in the future. For further information, please talk to your assessor or go to www.cattco.org/real_property. Please note that the period for filing complaints

on the above assessment has passed.

Value Tax Purpose Full Value Estimate Value Exemption Exemption Tax Purpose Full Value Estimate

PROPERTY TAXES <u>Taxing Purpose</u>	<u>Total Tax Levy</u>	% Change From <u>Prior Year</u>	Taxable Assessed Value or Units	Rates per \$1000 or per Unit	Tax Amount	
County Tax - 2014	1,022,579	5.0	38,000.00	13.406789	509.46	
Medicaid	600,078	-2.0	38,000.00	7.867488	298.96	
Town Tax - 2014	414,872	36.5	38,000.00	5.419489	205.94	
If 65 or over, and this is your primary residence, you may be						
11 11 1 0 0 01.1	37 . 1 1 2/1					

eligible for a Sr. Citizen exemption. You must apply by 3/1. For more information, call your assessor at 716/942-6016 Town Clerk/Tax Collector Office has been moved to the Front of the building. Please use front door.

Property description(s): 04 -05

Ashford

West Valley Central

5048 Canada Hill Rd

PENALTY SCHEDULE	Penalty/Interest	Amount	Total Due
Due By: 01/31/2014	0.00	1,014.36	1,014.36
02/28/2014	10.14	1,014.36	1,024.50
03/31/2014	20.29	1,014.36	1,034.65

TOTAL TAXES DUE

\$1,014.36

Apply For Third Party Notification By: 11/30/2014

CHECK BOX [] AND RETURN ENTIRE BILL FOR RECEIPT

2014 TOWN & COUNTY TAXES RECEIVER'S STUB

Pay By: 01/31/2014 0.00

1.014.36 1.014.36 02/28/2014 10.14 1,014.36 1,024.50 03/31/2014 20.29 1,014.36 1,034.65

Bill No. 001271 042200 29.004-1-11.2

Bank Code 032 TOTAL TAXES DUE

\$1,014.36

Verrall Scott L Burst Kathleen A 5048 Canada Hill Rd Machias, NY 14101

Town of:

School:

Property Address:



* For Fiscal Year 01/01/2014 to 12/31/2014

* Warrant Date 12/11/2013

Bill No. Sequence No.

Page No.

001315 1392

1 of 1

MAKE CHECKS PAYABLE TO:

Patricia R Dashnaw, Tax Coll

PO Box 306

West Valley, NY 14171 716-942-6016 ext 8

TO PAY IN PERSON

Ashford Community Center 9377 Route 240 West Valley Jan Tu/Th 8-5 W 5-7 Sat 9-11 Feb Tu 8-2 Th 12-5

Mar Tu 8-2 Th 12-5

Wheeler Steven Wheeler Mary 5380 Hillview Dr West Valley, NY 14171

SWIS S/B/L ADDRESS & LEGAL DESCRIPTION & CK DIGIT

20.004-1-55 042200

Address: 5380 Hillview Dr

Town of: Ashford

West Valley Central School:

NYS Tax & Finance School District Code:

65,400

62.00

105,484

210 - 1 Family Res Roll Sect. 1

Parcel Dimensions: 95.00 X 251.00 Account No. 0606

Bank Code 032

Estimated State Aid:

CNTY 19,991,024

TOWN 144,476

PROPERTY TAXPAYER'S BILL OF RIGHTS

The Total Assessed Value of this property is:

The Uniform Percentage of Value used to establish assessments in your municipality was: The assessor estimates the Full Market Value of this property as of July 1, 2012 was:

If you feel your assessment is too high, you have the right to seek a reduction in the future. For further information, please talk to your assessor or go to www.cattco.org/real_property. Please note that the period for filing complaints on the above assessment has passed.

Town Clerk/Tax Collector Office has been moved to the

Front of the building. Please use front door.

Exemption	Value Tax Purpose	Full Value Estimate	Exemption	Value	Tax Purpose	Full Value Estimate

PROPERTY TAXES		Total Tay I avv	% Change From	Taxable Assessed Value or Units	Rates per \$1000	Toy Amount			
Taxing Purpose		Total Tax Levy	Prior Year		or per Unit	Tax Amount			
County Tax - 2014		1,022,579	5.0	65,400.00	13.406789	876.80			
Medicaid		600,078	-2.0	65,400.00	7.867488	514.53			
Town Tax - 2014		414,872	36.5	65,400.00	5.419489	354.43			
West Valley Fire	TOTAL	167,093	0.0	65,400.00	2.094571	136.98			
West Valley Light	TOTAL	9,239	0.0	65,400.00	.743235	48.61			
If 65 or over, and this	If 65 or over, and this is your primary residence, you may be								
eligible for a Sr. Citizen exemption. You must apply by 3/1.									
For more information,	call your as	sessor at 716/942-6016							

Property description(s): 15 05 06

PENALTI SCHEDULE	r enaity/interest	Amount	Total Due	TOTA
Due By: 01/31/2014	0.00	1,931.35	1,931.35	TOTA
02/28/2014	19.31	1,931.35	1,950.66	
03/31/2014	38.63	1,931.35	1,969.98	

AL TAXES DUE

\$1,931.35

Apply For Third Party Notification By: 11/30/2014

CHECK BOX [] AND RETURN ENTIRE BILL FOR RECEIPT

Bill No. 001315 2014 TOWN & COUNTY TAXES 042200 RECEIVER'S STUB 20.004-1-55 Town of: Ashford Pay By: 01/31/2014 Bank Code 032 0.00 1.931.35 1.931.35 School: West Valley Central 02/28/2014 19.31 1,931.35 1,950.66 Property Address: 5380 Hillview Dr TOTAL TAXES DUE 03/31/2014 1,931.35 1,969.98 38.63 \$1,931.35

Wheeler Steven Wheeler Mary 5380 Hillview Dr West Valley, NY 14171



* For Fiscal Year 01/01/2014 to 12/31/2014

* Warrant Date 12/11/2013

Bill No. Sequence No. Page No.

000836

1393 1 of 1

MAKE CHECKS PAYABLE TO:

Patricia R Dashnaw, Tax Coll PO Box 306

West Valley, NY 14171

716-942-6016 ext 8

TO PAY IN PERSON

Ashford Community Center 9377 Route 240 West Valley Jan Tu/Th 8-5 W 5-7 Sat 9-11 Feb Tu 8-2 Th 12-5

Mar Tu 8-2 Th 12-5

McCormick Farms, Inc. 4189 Route 78 Bliss, NY 14127

SWIS S/B/L ADDRESS & LEGAL DESCRIPTION & CK DIGIT

042200 10.002-1-4

Address: Thomas Corners Rd

Town of: Ashford

Griffith Institute School:

NYS Tax & Finance School District Code:

105 - Vac farmland Roll Sect. 1

Parcel Acreage: 212.29

106,200

62.00

171,290

Account No. 0658 **Bank Code** 055

Estimated State Aid:

CNTY 19,991,024

TOWN 144,476

PROPERTY TAXPAYER'S BILL OF RIGHTS

The Total Assessed Value of this property is:

The Uniform Percentage of Value used to establish assessments in your municipality was: The assessor estimates the Full Market Value of this property as of July 1, 2012 was:

If you feel your assessment is too high, you have the right to seek a reduction in the future. For further information, please talk to your assessor or go to www.cattco.org/real_property. Please note that the period for filing complaints

on the above assessment has passed.

Exemption	Value	Tax Purpose	Full Value Estimate	Exemption	Value	Tax Purpose	Full Value Estimate
Exchiption	v aruc	Tux Turpose	I dii value Estillate	Excliption	v aruc	Tax Turpose	Tull value Estillate

PROPERTY TAXES Taxing Purpose	Total Tax Levy	% Change From <u>Prior Year</u>	Taxable Assessed Value or Units	Rates per \$1000 or per Unit	Tax Amount		
County Tax - 2014	1,022,579	5.0	106,200.00	13.406789	1,423.80		
Medicaid	600,078	-2.0	106,200.00	7.867488	835.53		
Town Tax - 2014	414,872	36.5	106,200.00	5.419489	575.55		
West Valley Fire TOT.	AL 167,093	0.0	106,200.00	2.094571	222.44		
If 65 or over, and this is your	r primary residence, you may be						
eligible for a Sr. Citizen exer	mption. You must apply by 3/1.						
For more information, call your assessor at 716/942-6016							
Town Clerk/Tax Collector O	office has been moved to the						

MAY BE SUBJECT TO PAYMENT UNDER AG DIST LAW UNTIL 2016

Property description(s): 70 06 06

Front of the building. Please use front door.

PENALTY SCHEDULE	Penalty/Interest	Amount	Total Due	TOTA
Due By: 01/31/2014	0.00	3,057.32	3,057.32	TOTA
02/28/2014	30.57	3,057.32	3,087.89	
03/31/2014	61.15	3.057.32	3.118.47	

L TAXES DUE

\$3,057.32

Apply For Third Party Notification By: 11/30/2014

CHECK BOX [] AND RETURN ENTIRE BILL FOR RECEIPT

		2	2014 TOWN &	COUNTY TA	AXES		BIII No.	000836
Town of:	Ashford		RECEIVER	'S STUB			042200	10.002-1-4
School:	Griffith Institute	Pay By:	01/31/2014	0.00	3,057.32	3,057.32	Bank Code	055
Property Address:	Thomas Corners Rd		02/28/2014	30.57	3,057.32	3,087.89	TOTAL T	AXES DUE
1 7			03/31/2014	61.15	3,057.32	3,118.47	101111111111111111111111111111111111111	\$3,057.32



* For Fiscal Year 01/01/2014 to 12/31/2014

* Warrant Date 12/11/2013

Bill No. Sequence No.

000838

Page No.

1394 1 of 1

MAKE CHECKS PAYABLE TO:

Patricia R Dashnaw, Tax Coll PO Box 306

West Valley, NY 14171

716-942-6016 ext 8

TO PAY IN PERSON

Ashford Community Center 9377 Route 240 West Valley Jan Tu/Th 8-5 W 5-7 Sat 9-11

Feb Tu 8-2 Th 12-5 Mar Tu 8-2 Th 12-5

McCormick Farms, Inc. 4189 Route 78 Bliss, NY 14127

SWIS S/B/L ADDRESS & LEGAL DESCRIPTION & CK DIGIT

10.002-1-7 042200

6339 Thomas Corners Rd Address:

Town of: Ashford

Griffith Institute School:

NYS Tax & Finance School District Code:

65,100

62.00

105,000

210 - 1 Family Res Roll Sect. 1

Parcel Acreage: 2.07 Account No. 0783 **Bank Code** 055

Estimated State Aid:

CNTY 19,991,024

TOWN 144,476

PROPERTY TAXPAYER'S BILL OF RIGHTS

The Total Assessed Value of this property is:

The Uniform Percentage of Value used to establish assessments in your municipality was:

The assessor estimates the Full Market Value of this property as of July 1, 2012 was:

If you feel your assessment is too high, you have the right to seek a reduction in the future. For further information, please talk to your assessor or go to www.cattco.org/real_property. Please note that the period for filing complaints on the above assessment has passed.

Value Tax Purpose Full Value Estimate Value Exemption Exemption Tax Purpose Full Value Estimate

PROPERTY TAXES <u>Taxing Purpose</u>	Total Tax Levy	% Change From <u>Prior Year</u>	Taxable Assessed Value or Units	Rates per \$1000 or per Unit	Tax Amount		
County Tax - 2014	1,022,579	5.0	65,100.00	13.406789	872.78		
Medicaid	600,078	-2.0	65,100.00	7.867488	512.17		
Town Tax - 2014	414,872	36.5	65,100.00	5.419489	352.81		
West Valley Fire TOTAL	167,093	0.0	65,100.00	2.094571	136.36		
If 65 or over, and this is your primary residence, you may be							
eligible for a Sr. Citizen exemption	on. You must apply by 3/1.						

For more information, call your assessor at 716/942-6016 Town Clerk/Tax Collector Office has been moved to the Front of the building. Please use front door.

Property description(s): 70 06 06

PENALTY SCHEDULE	Penalty/Interest	Amount	Total Due	TOTAL TAXES DIE
Due By: 01/31/2014	0.00	1,874.12	1,874.12	TOTAL TAXES DUE
02/28/2014	18.74	1,874.12	1,892.86	
03/31/2014	37.48	1,874.12	1,911.60	

\$1,874.12

\$1,874.12

Apply For Third Party Notification By: 11/30/2014

CHECK BOX [] AND RETURN ENTIRE BILL FOR RECEIPT

Bill No. 000838 2014 TOWN & COUNTY TAXES 042200 RECEIVER'S STUB 10.002-1-7 Ashford Town of: Pay By: 01/31/2014 Bank Code 055 0.00 1.874.12 1.874.12 School: Griffith Institute 02/28/2014 18.74 1,874.12 1,892.86 Property Address: TOTAL TAXES DUE 6339 Thomas Corners Rd 1,874.12 03/31/2014 37.48 1,911.60



* For Fiscal Year 01/01/2014 to 12/31/2014

* Warrant Date 12/11/2013

Bill No. Sequence No.

000839

Page No.

1395 1 of 1

MAKE CHECKS PAYABLE TO:

Patricia R Dashnaw, Tax Coll

PO Box 306

West Valley, NY 14171

716-942-6016 ext 8

TO PAY IN PERSON

Ashford Community Center 9377 Route 240 West Valley Jan Tu/Th 8-5 W 5-7 Sat 9-11

Feb Tu 8-2 Th 12-5

Mar Tu 8-2 Th 12-5

McCormick Farms, Inc. 4189 Route 78 Bliss, NY 14127

SWIS S/B/L ADDRESS & LEGAL DESCRIPTION & CK DIGIT

10.004-1-13 042200 Address: Bond Rd Town of: Ashford

Griffith Institute School:

NYS Tax & Finance School District Code:

31,400

62.00

50.645

170 - Nursery Roll Sect. 1

Parcel Acreage: 41.80 Account No. 0194 **Bank Code** 055

Estimated State Aid:

CNTY 19,991,024

TOWN 144,476

PROPERTY TAXPAYER'S BILL OF RIGHTS

The Total Assessed Value of this property is:

The Uniform Percentage of Value used to establish assessments in your municipality was:

The assessor estimates the Full Market Value of this property as of July 1, 2012 was:

If you feel your assessment is too high, you have the right to seek a reduction in the future. For further information, please talk to your assessor or go to www.cattco.org/real_property. Please note that the period for filing complaints on the above assessment has passed.

Value Tax Purpose Full Value Estimate Value Exemption Exemption Tax Purpose Full Value Estimate

PROPERTY TAXES Taxing Purpose	Total Tax Levy	% Change From <u>Prior Year</u>	Taxable Assessed Value or Units	Rates per \$1000 or per Unit	Tax Amount		
County Tax - 2014	1,022,579	5.0	31,400.00	13.406789	420.97		
Medicaid	600,078	-2.0	31,400.00	7.867488	247.04		
Town Tax - 2014	414,872	36.5	31,400.00	5.419489	170.17		
West Valley Fire TOTAL	167,093	0.0	31,400.00	2.094571	65.77		
If 65 or over, and this is your primary residence, you may be							
eligible for a Sr. Citizen exemption.	You must apply by 3/1.						

For more information, call your assessor at 716/942-6016 Town Clerk/Tax Collector Office has been moved to the Front of the building. Please use front door.

MAY BE SUBJECT TO PAYMENT UNDER AG DIST LAW UNTIL 2016

Property description(s): 64/69 06 06


PENALTY SCHEDULE	Penalty/Interest	Amount	Total Due	TOTAL
Due By: 01/31/2014	0.00	903.95	903.95	TOTAI
02/28/2014	9.04	903.95	912.99	
03/31/2014	18.08	903.95	922.03	

L TAXES DUE \$903.95

Apply For Third Party Notification By: 11/30/2014

CHECK BOX [] AND RETURN ENTIRE BILL FOR RECEIPT

Bill No. 000839 2014 TOWN & COUNTY TAXES 042200 10.004-1-13 RECEIVER'S STUB Ashford Town of: Pay By: 01/31/2014 Bank Code 055 0.00 903.95 903.95 Griffith Institute School: 02/28/2014 9.04 903.95 912.99 Property Address: Bond Rd TOTAL TAXES DUE 03/31/2014 18.08 903.95 922.03 \$903.95



* For Fiscal Year 01/01/2014 to 12/31/2014

* Warrant Date 12/11/2013

Bill No. Sequence No.

000841

Page No.

1396 1 of 1

MAKE CHECKS PAYABLE TO:

Patricia R Dashnaw, Tax Coll PO Box 306

West Valley, NY 14171

716-942-6016 ext 8

TO PAY IN PERSON

Ashford Community Center 9377 Route 240 West Valley Jan Tu/Th 8-5 W 5-7 Sat 9-11

Feb Tu 8-2 Th 12-5 Mar Tu 8-2 Th 12-5

McCormick Farms, Inc. 4189 Route 78 Bliss, NY 14127

SWIS S/B/L ADDRESS & LEGAL DESCRIPTION & CK DIGIT

042200 11.003-1-2

Address: Thomas Corners Rd

Town of: Ashford

Griffith Institute School:

NYS Tax & Finance School District Code:

19,100

62.00

30,806

170 - Nursery Roll Sect. 1

Parcel Acreage: 23.91 Account No. 0192 **Bank Code** 055

Estimated State Aid:

CNTY 19,991,024

TOWN 144,476

PROPERTY TAXPAYER'S BILL OF RIGHTS

The Total Assessed Value of this property is:

The Uniform Percentage of Value used to establish assessments in your municipality was:

The assessor estimates the Full Market Value of this property as of July 1, 2012 was: If you feel your assessment is too high, you have the right to seek a reduction in the future. For further information,

please talk to your assessor or go to www.cattco.org/real_property. Please note that the period for filing complaints on the above assessment has passed.

<u>Exemption</u>	Value	Tax Purpose	Full Value Estimate	<u>Exemption</u>	Value	Tax Purpose	Full Value Estimate

PROPERTY TAXES		% Change From	Taxable Assessed Value or Units	Rates per \$1000		
Taxing Purpose	Total Tax Levy	<u>Prior Year</u>		or per Unit	Tax Amount	
County Tax - 2014	1,022,579	5.0	19,100.00	13.406789	256.07	
Medicaid	600,078	-2.0	19,100.00	7.867488	150.27	
Town Tax - 2014	414,872	36.5	19,100.00	5.419489	103.51	
West Valley Fire TOT	AL 167,093	0.0	19,100.00	2.094571	40.01	
If 65 or over, and this is you	r primary residence, you may be					
eligible for a Sr. Citizen exemption. You must apply by 3/1.						
For more information, call your assessor at 716/942-6016						
Town Clerk/Tax Collector C	Office has been moved to the					

MAY BE SUBJECT TO PAYMENT UNDER AG DIST LAW UNTIL 2016

Property description(s): 65 06 06

Front of the building. Please use front door.

PENALTY SCHEDULE	Penaity/Interest	Amount	<u> 1 otai Due</u>	
Due By: 01/31/2014	0.00	549.86	549.86	
02/28/2014	5.50	549.86	555.36	
03/31/2014	11.00	549.86	560.86	

TOTAL TAXES DUE

\$549.86

Apply For Third Party Notification By: 11/30/2014

CHECK BOX [] AND RETURN ENTIRE BILL FOR RECEIPT

		2014 TOWN & (COUNTY TA	XES		Bill No.	000841
Town of:	Ashford	RECEIVER'	S STUB			042200	11.003-1-2
School:	Griffith Institute	Pay By: 01/31/2014	0.00	549.86	549.86	Bank Code	055
Property Address:	Thomas Corners Rd	02/28/2014	5.50	549.86	555.36	TOTAL T	AXES DUE
.1.	monas comois ru	03/31/2014	11.00	549.86	560.86		\$540.86



* For Fiscal Year 01/01/2014 to 12/31/2014

* Warrant Date 12/11/2013

Bill No. Sequence No. Page No.

001129

1397 1 of 1

MAKE CHECKS PAYABLE TO:

Patricia R Dashnaw, Tax Coll

PO Box 306

West Valley, NY 14171

716-942-6016 ext 8

TO PAY IN PERSON

Ashford Community Center 9377 Route 240 West Valley Jan Tu/Th 8-5 W 5-7 Sat 9-11

Feb Tu 8-2 Th 12-5 Mar Tu 8-2 Th 12-5

Schweickert Anne Sherman Walter J 11326 Beech Tree Rd Springville, NY 14141 SWIS S/B/L ADDRESS & LEGAL DESCRIPTION & CK DIGIT

11.001-1-16 042200

Address: 11322 Watson Rd

Town of: Ashford

Griffith Institute School:

NYS Tax & Finance School District Code:

90,300

62.00

145,645

210 - 1 Family Res Roll Sect. 1

Parcel Acreage: 5.97 Account No. 0695 **Bank Code** 055

Estimated State Aid:

CNTY 19,991,024

TOWN 144,476

PROPERTY TAXPAYER'S BILL OF RIGHTS

The Total Assessed Value of this property is:

The Uniform Percentage of Value used to establish assessments in your municipality was:

The assessor estimates the Full Market Value of this property as of July 1, 2012 was: If you feel your assessment is too high, you have the right to seek a reduction in the future. For further information,

please talk to your assessor or go to www.cattco.org/real_property. Please note that the period for filing complaints on the above assessment has passed.

Town Clerk/Tax Collector Office has been moved to the

Front of the building. Please use front door.

Value Tax Purpose Full Value Estimate Value Exemption Exemption Tax Purpose Full Value Estimate

PROPERTY TAXES	<u>S</u>		% Change From	Taxable Assessed Value or Units	Rates per \$1000			
Taxing Purpose		Total Tax Levy	Prior Year		<u>or per Unit</u>	Tax Amount		
County Tax - 2014		1,022,579	5.0	90,300.00	13.406789	1,210.63		
Medicaid		600,078	-2.0	90,300.00	7.867488	710.43		
Town Tax - 2014		414,872	36.5	90,300.00	5.419489	489.38		
West Valley Fire	TOTAL	167,093	0.0	90,300.00	2.094571	189.14		
If 65 or over, and this is your primary residence, you may be								
eligible for a Sr. Citizen exemption. You must apply by 3/1.								
For more information	For more information, call your assessor at 716/942-6016							

Property description(s): 54 06 06

PENALTY SCHEDULE	Penalty/Interest	Amount	Total Due	
Due By: 01/31/2014	0.00	2,599.58	2,599.58	
02/28/2014	26.00	2,599.58	2,625.58	
03/31/2014	51.99	2,599,58	2.651.57	

TOTAL TAXES DUE

\$2,599.58

Apply For Third Party Notification By: 11/30/2014

CHECK BOX [] AND RETURN ENTIRE BILL FOR RECEIPT

Bill No. 001129 2014 TOWN & COUNTY TAXES 042200 11.001-1-16 RECEIVER'S STUB Ashford Town of: Pay By: 01/31/2014 Bank Code 055 0.00 2,599.58 2,599.58 School: Griffith Institute 02/28/2014 26.00 2,599.58 2,625.58 Property Address: TOTAL TAXES DUE 11322 Watson Rd 03/31/2014 51.99 2,599.58 2,651.57 \$2,599.58

Schweickert Anne Sherman Walter J 11326 Beech Tree Rd Springville, NY 14141



* For Fiscal Year 01/01/2014 to 12/31/2014

* Warrant Date 12/11/2013

Bill No. Sequence No.

001133

Page No.

1398 1 of 1

MAKE CHECKS PAYABLE TO:

Patricia R Dashnaw, Tax Coll PO Box 306

West Valley, NY 14171

716-942-6016 ext 8

TO PAY IN PERSON

Ashford Community Center 9377 Route 240 West Valley Jan Tu/Th 8-5 W 5-7 Sat 9-11

Feb Tu 8-2 Th 12-5 Mar Tu 8-2 Th 12-5

Schweickert Michelle

5800 Cole Rd

West Valley, NY 14171-9757

SWIS S/B/L ADDRESS & LEGAL DESCRIPTION & CK DIGIT

11.001-1-24.5 042200 Address: 5800 Cole Rd Town of: Ashford

Griffith Institute School:

NYS Tax & Finance School District Code:

116,800

62.00

240 - Rural res Roll Sect. 1

Parcel Acreage: 30.75

Account No. 1496 **Bank Code** 055

Estimated State Aid:

CNTY 19,991,024

TOWN 144,476

PROPERTY TAXPAYER'S BILL OF RIGHTS

The Total Assessed Value of this property is:

The Uniform Percentage of Value used to establish assessments in your municipality was: The assessor estimates the Full Market Value of this property as of July 1, 2012 was:

188,387 If you feel your assessment is too high, you have the right to seek a reduction in the future. For further information, please talk to your assessor or go to www.cattco.org/real_property. Please note that the period for filing complaints

on the above assessment has passed.

Value Tax Purpose Full Value Estimate Value Exemption Exemption Tax Purpose Full Value Estimate

PROPERTY TAXES Taxing Purpose		Total Tax Levy	% Change From <u>Prior Year</u>	Taxable Assessed Value or Units	Rates per \$1000 or per Unit	<u>Tax Amount</u>
County Tax - 2014		1,022,579	5.0	116,800.00	13.406789	1,565.91
Medicaid		600,078	-2.0	116,800.00	7.867488	918.92
Town Tax - 2014		414,872	36.5	116,800.00	5.419489	633.00
West Valley Fire T	OTAL	167,093	0.0	116,800.00	2.094571	244.65
If 65 or over, and this is y	your primary	residence, you may be				

eligible for a Sr. Citizen exemption. You must apply by 3/1. For more information, call your assessor at 716/942-6016 Town Clerk/Tax Collector Office has been moved to the Front of the building. Please use front door.

Property description(s): 54-6-6

PENALTY SCHEDULE	Penalty/Interest	Amount	Total Due	TOTAL TAVES DIE
Due By: 01/31/2014	0.00	3,362.48	3,362.48	TOTAL TAXES DUE
02/28/2014	33.62	3,362.48	3,396.10	
03/31/2014	67.25	3,362.48	3,429.73	

\$3,362.48

\$3,362.48

Apply For Third Party Notification By: 11/30/2014

CHECK BOX [] AND RETURN ENTIRE BILL FOR RECEIPT

Bill No. 001133 2014 TOWN & COUNTY TAXES 042200 11.001-1-24.5 RECEIVER'S STUB Ashford Town of: Pay By: 01/31/2014 Bank Code 055 0.00 3.362.48 3,362,48 School: Griffith Institute 02/28/2014 33.62 3,362.48 3,396.10 5800 Cole Rd Property Address: TOTAL TAXES DUE 03/31/2014 67.25 3,362.48 3,429.73

Schweickert Michelle 5800 Cole Rd West Valley, NY 14171-9757



* For Fiscal Year 01/01/2014 to 12/31/2014

* Warrant Date 12/11/2013

Bill No. Sequence No.

000071

Page No.

1399 1 of 1

MAKE CHECKS PAYABLE TO: TO PAY IN PERSON

Patricia R Dashnaw, Tax Coll PO Box 306

West Valley, NY 14171

716-942-6016 ext 8

Ashford Community Center 9377 Route 240 West Valley Jan Tu/Th 8-5 W 5-7 Sat 9-11

Feb Tu 8-2 Th 12-5 Mar Tu 8-2 Th 12-5

Bentkowski Paul J 10653 Nys Rte 240 West Valley, NY 14171 SWIS S/B/L ADDRESS & LEGAL DESCRIPTION & CK DIGIT

11.003-2-16 042200

Address: 10653 Nys Rte 240

Town of: Ashford

School: West Valley Central

NYS Tax & Finance School District Code:

66,700

62.00

240 - Rural res Roll Sect. 1

Parcel Acreage: 24.32

Account No. 0846 **Bank Code** 065

Estimated State Aid:

CNTY 19,991,024

TOWN 144,476

PROPERTY TAXPAYER'S BILL OF RIGHTS

The Total Assessed Value of this property is:

The Uniform Percentage of Value used to establish assessments in your municipality was: The assessor estimates the Full Market Value of this property as of July 1, 2012 was:

107.581 If you feel your assessment is too high, you have the right to seek a reduction in the future. For further information, please talk to your assessor or go to www.cattco.org/real_property. Please note that the period for filing complaints

on the above assessment has passed.

Town Clerk/Tax Collector Office has been moved to the

Front of the building. Please use front door.

Value Tax Purpose Full Value Estimate Value Exemption Exemption Tax Purpose Full Value Estimate

PROPERTY TAXES		% Change From	Taxable Assessed Value or Units	Rates per \$1000				
Taxing Purpose	Total Tax Levy	Prior Year	Tunus Tassessed Value of Chills	or per Unit	Tax Amount			
County Tax - 2014	1,022,579	5.0	66,700.00	13.406789	894.23			
Medicaid	600,078	-2.0	66,700.00	7.867488	524.76			
Town Tax - 2014	414,872	36.5	66,700.00	5.419489	361.48			
West Valley Fire TOTAL	167,093	0.0	66,700.00	2.094571	139.71			
If 65 or over, and this is your primary residence, you may be								
eligible for a Sr. Citizen exemption. You must apply by 3/1.								
For more information, call your	For more information, call your assessor at 716/942-6016							

Property description(s): 57 06 06

Penalty/Interest	<u>Amount</u>	Total Due
0.00	1,920.18	1,920.18
19.20	1,920.18	1,939.38
38.40	1,920.18	1,958.58
	0.00 19.20	0.00 1,920.18 19.20 1,920.18

TOTAL TAXES DUE

\$1,920.18

Apply For Third Party Notification By: 11/30/2014

CHECK BOX [] AND RETURN ENTIRE BILL FOR RECEIPT

Bill No. 000071 2014 TOWN & COUNTY TAXES 042200 11.003-2-16 RECEIVER'S STUB Ashford Town of: Pay By: 01/31/2014 Bank Code 065 0.00 1,920.18 1.920.18 School: West Valley Central 02/28/2014 19.20 1,920.18 1,939.38 Property Address: 10653 Nys Rte 240 TOTAL TAXES DUE 03/31/2014 38.40 1,920.18 1,958.58 \$1,920.18

Bentkowski Paul J 10653 Nys Rte 240 West Valley, NY 14171



* For Fiscal Year 01/01/2014 to 12/31/2014

* Warrant Date 12/11/2013

Bill No. Sequence No.

000327

Page No. 1 of 1

1400

MAKE CHECKS PAYABLE TO:

Patricia R Dashnaw, Tax Coll PO Box 306

West Valley, NY 14171

716-942-6016 ext 8

TO PAY IN PERSON

Ashford Community Center 9377 Route 240 West Valley Jan Tu/Th 8-5 W 5-7 Sat 9-11 Feb Tu 8-2 Th 12-5

Mar Tu 8-2 Th 12-5

Downey Timothy J 9447 NYS Rte 240 West Valley, NY 14171

SWIS S/B/L ADDRESS & LEGAL DESCRIPTION & CK DIGIT

29.007-3-5 042200

Address: 9447 Nys Rte 240

Town of: Ashford

School: West Valley Central

NYS Tax & Finance School District Code:

210 - 1 Family Res Roll Sect. 1

Parcel Dimensions: 66.00 X 175.00

59,400

62.00

95.806

Account No. 0086 **Bank Code** 065

Estimated State Aid:

CNTY 19,991,024

TOWN 144,476

PROPERTY TAXPAYER'S BILL OF RIGHTS

The Total Assessed Value of this property is:

The Uniform Percentage of Value used to establish assessments in your municipality was:

The assessor estimates the Full Market Value of this property as of July 1, 2012 was:

If you feel your assessment is too high, you have the right to seek a reduction in the future. For further information, please talk to your assessor or go to www.cattco.org/real_property. Please note that the period for filing complaints

on the above assessment has passed.

Value Tax Purpose Full Value Estimate Value Exemption Exemption Tax Purpose Full Value Estimate

PROPERTY TAXES Taxing Purpose	Total Tax Levy	% Change From <u>Prior Year</u>	Taxable Assessed Value or Units	Rates per \$1000 or per Unit	Tax Amount
County Tax - 2014	1,022,579	5.0	59,400.00	13.406789	796.36
Medicaid	600,078	-2.0	59,400.00	7.867488	467.33
Town Tax - 2014	414,872	36.5	59,400.00	5.419489	321.92
West Valley Fire TOTA	AL 167,093	0.0	59,400.00	2.094571	124.42
West Valley Light TOTA	AL 9,239	0.0	59,400.00	.743235	44.15
If 65 or over, and this is your	primary residence, you may be				

eligible for a Sr. Citizen exemption. You must apply by 3/1. For more information, call your assessor at 716/942-6016 Town Clerk/Tax Collector Office has been moved to the Front of the building. Please use front door.

Property description(s): 22 05 06

Penalty/Interest	<u>Amount</u>	Total Due
0.00	1,754.18	1,754.18
17.54	1,754.18	1,771.72
35.08	1,754.18	1,789.26
	17.54	0.00 1,754.18 17.54 1,754.18

TOTAL TAXES DUE

\$1,754.18

000327

29.007-3-5

Apply For Third Party Notification By: 11/30/2014

West Valley Central

9447 Nys Rte 240

CHECK BOX [] AND RETURN ENTIRE BILL FOR RECEIPT

2014 TOWN & COUNTY TAXES RECEIVER'S STUB Ashford Town of:

Pay By: 01/31/2014 0.00 1.754.18 1.754.18 02/28/2014 17.54 1,754.18 1,771.72 03/31/2014 1,754.18 1,789.26 35.08

Bank Code 065 TOTAL TAXES DUE \$1,754.18

Bill No.

042200

Downey Timothy J 9447 NYS Rte 240 West Valley, NY 14171

School:

Property Address:



* For Fiscal Year 01/01/2014 to 12/31/2014

* Warrant Date 12/11/2013

Bill No. Sequence No.

000363

Page No.

1401 1 of 1

MAKE CHECKS PAYABLE TO:

Patricia R Dashnaw, Tax Coll PO Box 306

West Valley, NY 14171

716-942-6016 ext 8

TO PAY IN PERSON

Ashford Community Center 9377 Route 240 West Valley Jan Tu/Th 8-5 W 5-7 Sat 9-11

Feb Tu 8-2 Th 12-5 Mar Tu 8-2 Th 12-5

Enser Sandra L 6491 Ashford Hollow Rd West Valley, NY 14171

SWIS S/B/L ADDRESS & LEGAL DESCRIPTION & CK DIGIT

28.002-2-18.1 042200

Address: 6491 Ashford Hollow Rd

Town of: Ashford

West Valley Central School:

NYS Tax & Finance School District Code:

53,400

62.00

86,129

210 - 1 Family Res Roll Sect. 1

Parcel Acreage: 1.90 Account No. **Bank Code** 065

Estimated State Aid:

CNTY 19,991,024

TOWN 144,476

PROPERTY TAXPAYER'S BILL OF RIGHTS

The Total Assessed Value of this property is:

The Uniform Percentage of Value used to establish assessments in your municipality was:

The assessor estimates the Full Market Value of this property as of July 1, 2012 was:

If you feel your assessment is too high, you have the right to seek a reduction in the future. For further information, please talk to your assessor or go to www.cattco.org/real_property. Please note that the period for filing complaints on the above assessment has passed.

Value Tax Purpose Full Value Estimate Value Exemption Exemption Tax Purpose Full Value Estimate

PROPERTY TAXES		% Change From	Taxable Assessed Value or Units	Rates per \$1000				
Taxing Purpose	Total Tax Levy	Prior Year		or per Unit	Tax Amount			
County Tax - 2014	1,022,579	5.0	53,400.00	13.406789	715.92			
Medicaid	600,078	-2.0	53,400.00	7.867488	420.12			
Town Tax - 2014	414,872	36.5	53,400.00	5.419489	289.40			
West Valley Fire TOTAL	167,093	0.0	53,400.00	2.094571	111.85			
If 65 or over, and this is your p	If 65 or over, and this is your primary residence, you may be							
eligible for a Sr. Citizen exemp	otion. You must apply by 3/1.							

For more information, call your assessor at 716/942-6016 Town Clerk/Tax Collector Office has been moved to the Front of the building. Please use front door.

Property description(s): 45 05 06

PENALTY SCHEDULE	Penalty/Interest	Amount	Total Due	TOTAL TAXES DIE	ø1 <i>525</i> 30
Due By: 01/31/2014	0.00	1,537.29	1,537.29	TOTAL TAXES DUE	\$1,537.29
02/28/2014	15.37	1,537.29	1,552.66		
03/31/2014	30.75	1,537.29	1,568.04		

Apply For Third Party Notification By: 11/30/2014

CHECK BOX [] AND RETURN ENTIRE BILL FOR RECEIPT

		2014 TOWN & (COUNTY TA	AXES		Bill No.	000363
Town of:	Ashford	RECEIVER'	S STUB			042200	28.002-2-18.1
School:	West Valley Central	Pay By: 01/31/2014	0.00	1,537.29	1,537.29	Bank Cod	e 065
Property Address:	6491 Ashford Hollow Rd	02/28/2014	15.37	1,537.29	1,552.66	TOTAL	TAXES DUE
		03/31/2014	30.75	1,537.29	1,568.04		\$1,537.29

Enser Sandra L 6491 Ashford Hollow Rd West Valley, NY 14171



* For Fiscal Year 01/01/2014 to 12/31/2014

* Warrant Date 12/11/2013

Bill No. Sequence No.

Page No.

000485 1402

1 of 1

MAKE CHECKS PAYABLE TO:

Patricia R Dashnaw, Tax Coll PO Box 306

716-942-6016 ext 8

West Valley, NY 14171

TO PAY IN PERSON

Ashford Community Center 9377 Route 240 West Valley Jan Tu/Th 8-5 W 5-7 Sat 9-11 Feb Tu 8-2 Th 12-5 Mar Tu 8-2 Th 12-5

Gernatt Kimberly Hayden Jesse 10727 Edies Rd Springville, NY 14141

SWIS S/B/L ADDRESS & LEGAL DESCRIPTION & CK DIGIT

10.004-1-29.7 042200 Address: 10727 Edies Rd Town of: Ashford

School:

Griffith Institute NYS Tax & Finance School District Code:

210 - 1 Family Res Roll Sect. 1 Parcel Acreage: 4.00

67,300

Account No. 1112 **Bank Code** 065

Estimated State Aid:

CNTY 19,991,024

TOWN 144,476

PROPERTY TAXPAYER'S BILL OF RIGHTS The Total Assessed Value of this property is:

The Uniform Percentage of Value used to establish assessments in your municipality was: 62.00 The assessor estimates the Full Market Value of this property as of July 1, 2012 was: 108,548

If you feel your assessment is too high, you have the right to seek a reduction in the future. For further information, please talk to your assessor or go to www.cattco.org/real_property. Please note that the period for filing complaints on the above assessment has passed.

Town Clerk/Tax Collector Office has been moved to the

Front of the building. Please use front door.

Value Tax Purpose Full Value Estimate Value Exemption Exemption Tax Purpose Full Value Estimate

PROPERTY TAXES	<u>S</u>		% Change From	Taxable Assessed Value or Units	Rates per \$1000			
Taxing Purpose		Total Tax Levy	Prior Year	1	or per Unit	Tax Amount		
County Tax - 2014		1,022,579	5.0	67,300.00	13.406789	902.28		
Medicaid		600,078	-2.0	67,300.00	7.867488	529.48		
Town Tax - 2014		414,872	36.5	67,300.00	5.419489	364.73		
West Valley Fire	TOTAL	167,093	0.0	67,300.00	2.094571	140.96		
If 65 or over, and this	If 65 or over, and this is your primary residence, you may be							
eligible for a Sr. Citiz	eligible for a Sr. Citizen exemption. You must apply by 3/1.							
For more information	, call your as	sessor at 716/942-6016						

Property description(s): 74 06 06

Penaity/Interest	<u>Amount</u>	<u> 1 otai Due</u>
0.00	1,937.45	1,937.45
19.37	1,937.45	1,956.82
38.75	1,937.45	1,976.20
	0.00 19.37	0.00 1,937.45 19.37 1,937.45

TOTAL TAXES DUE

\$1,937.45

Apply For Third Party Notification By: 11/30/2014

CHECK BOX [] AND RETURN ENTIRE BILL FOR RECEIPT

Bill No. 000485 2014 TOWN & COUNTY TAXES 042200 10.004-1-29.7 RECEIVER'S STUB Ashford Town of: Pay By: 01/31/2014 Bank Code 065 0.00 1.937.45 1.937.45 School: Griffith Institute 02/28/2014 19.37 1,937.45 1,956.82 Property Address: 10727 Edies Rd TOTAL TAXES DUE 03/31/2014 38.75 1,937.45 1,976.20 \$1,937.45

Gernatt Kimberly Hayden Jesse 10727 Edies Rd Springville, NY 14141



* For Fiscal Year 01/01/2014 to 12/31/2014

* Warrant Date 12/11/2013

Bill No. Sequence No.

000785 1403

Page No.

1 of 1

MAKE CHECKS PAYABLE TO:

Patricia R Dashnaw, Tax Coll PO Box 306

West Valley, NY 14171

716-942-6016 ext 8

TO PAY IN PERSON

Ashford Community Center 9377 Route 240 West Valley Jan Tu/Th 8-5 W 5-7 Sat 9-11

Feb Tu 8-2 Th 12-5 Mar Tu 8-2 Th 12-5

Maddox Naomi A 9411 Nys Rte 240 West Valley, NY 14171

SWIS S/B/L ADDRESS & LEGAL DESCRIPTION & CK DIGIT

29.007-3-11 042200

Address: 9411 Nys Rte 240

Town of: Ashford

School: West Valley Central

NYS Tax & Finance School District Code:

56,300

62.00

210 - 1 Family Res Roll Sect. 1 100.00 X 175.00

Parcel Dimensions: Account No. 0402

Bank Code 065

Estimated State Aid:

CNTY 19,991,024

TOWN 144,476

PROPERTY TAXPAYER'S BILL OF RIGHTS

The Total Assessed Value of this property is:

The Uniform Percentage of Value used to establish assessments in your municipality was: The assessor estimates the Full Market Value of this property as of July 1, 2012 was:

90,806 If you feel your assessment is too high, you have the right to seek a reduction in the future. For further information, please talk to your assessor or go to www.cattco.org/real_property. Please note that the period for filing complaints

on the above assessment has passed.

Value Tax Purpose Full Value Estimate Value Exemption Exemption Tax Purpose Full Value Estimate

PROPERTY TAXES <u>Taxing Purpose</u>		Total Tax Levy	% Change From <u>Prior Year</u>	Taxable Assessed Value or Units	Rates per \$1000 or per Unit	Tax Amount		
County Tax - 2014		1,022,579	5.0	56,300.00	13.406789	754.80		
Medicaid		600,078	-2.0	56,300.00	7.867488	442.94		
Town Tax - 2014		414,872	36.5	56,300.00	5.419489	305.12		
West Valley Fire	TOTAL	167,093	0.0	56,300.00	2.094571	117.92		
West Valley Light	TOTAL	9,239	0.0	56,300.00	.743235	41.84		
If 65 or over, and this	If 65 or over, and this is your primary residence, you may be							

eligible for a Sr. Citizen exemption. You must apply by 3/1. For more information, call your assessor at 716/942-6016 Town Clerk/Tax Collector Office has been moved to the Front of the building. Please use front door.

Property description(s): 22 05 06

PENALTY SCHEDULE	Penalty/Interest	Amount	Total Due	T
Due By: 01/31/2014	0.00	1,662.62	1,662.62	TO
02/28/2014	16.63	1,662.62	1,679.25	
03/31/2014	33.25	1,662.62	1,695.87	

OTAL TAXES DUE

\$1,662.62

Apply For Third Party Notification By: 11/30/2014

9411 Nys Rte 240

CHECK BOX [] AND RETURN ENTIRE BILL FOR RECEIPT

2014 TOWN & COUNTY TAXES RECEIVER'S STUB Ashford Town of: School: West Valley Central

Pay By: 01/31/2014 0.00 1.662.62 1,662.62 02/28/2014 16.63 1,662.62 1,679.25 03/31/2014 1,662.62 1,695.87 33.25

Bank Code 065 TOTAL TAXES DUE

Bill No.

042200

\$1,662.62

000785

29.007-3-11

Maddox Naomi A 9411 Nys Rte 240 West Valley, NY 14171

Property Address:



* For Fiscal Year 01/01/2014 to 12/31/2014

* Warrant Date 12/11/2013

Bill No. Sequence No.

001319 1404

Page No. 1 of 1

MAKE CHECKS PAYABLE TO:

Patricia R Dashnaw, Tax Coll PO Box 306

West Valley, NY 14171

716-942-6016 ext 8

TO PAY IN PERSON

Mar Tu 8-2 Th 12-5

Ashford Community Center 9377 Route 240 West Valley Jan Tu/Th 8-5 W 5-7 Sat 9-11 Feb Tu 8-2 Th 12-5

White C Michael White Joanne A 9771 Rte 219

West Valley, NY 14171

SWIS S/B/L ADDRESS & LEGAL DESCRIPTION & CK DIGIT

19.004-1-23 042200 Address: 9771 Us Rte 219

Town of: Ashford

West Valley Central School:

NYS Tax & Finance School District Code:

34,000

62.00

54.839

210 - 1 Family Res Roll Sect. 1 **Parcel Dimensions:** 135.00 X 190.00

Account No. 0014 **Bank Code** 065

Estimated State Aid:

CNTY 19,991,024

TOWN 144,476

PROPERTY TAXPAYER'S BILL OF RIGHTS

The Total Assessed Value of this property is:

The Uniform Percentage of Value used to establish assessments in your municipality was:

The assessor estimates the Full Market Value of this property as of July 1, 2012 was:

If you feel your assessment is too high, you have the right to seek a reduction in the future. For further information, please talk to your assessor or go to www.cattco.org/real_property. Please note that the period for filing complaints

on the above assessment has passed.

Value Tax Purpose Full Value Estimate Value Exemption Exemption Tax Purpose Full Value Estimate

PROPERTY TAXES <u>Taxing Purpose</u>	Total Tax Levy	% Change From <u>Prior Year</u>	Taxable Assessed Value or Units	Rates per \$1000 or per Unit	Tax Amount
County Tax - 2014	1,022,579	5.0	34,000.00	13.406789	455.83
Medicaid	600,078	-2.0	34,000.00	7.867488	267.49
Town Tax - 2014	414,872	36.5	34,000.00	5.419489	184.26
West Valley Fire TOTAL	167,093	0.0	34,000.00	2.094571	71.22
If 65 or over, and this is your prim	ary residence, you may be				
aligible for a Sr. Citizen avamption	n Vou must apply by 2/1				

eligible for a Sr. Citizen exemption. You must apply by 3/1. For more information, call your assessor at 716/942-6016 Town Clerk/Tax Collector Office has been moved to the Front of the building. Please use front door.

Property description(s): 63 05 06

PENALTY SCHEDULE	Penalty/Interest	Amount	Total Due	TOTAL TAVECDUE
Due By: 01/31/2014	0.00	978.80	978.80	TOTAL TAXES DUE
02/28/2014	9.79	978.80	988.59	
03/31/2014	19.58	978.80	998.38	

\$978.80

Apply For Third Party Notification By: 11/30/2014

CHECK BOX [] AND RETURN ENTIRE BILL FOR RECEIPT

Bill No. 001319 2014 TOWN & COUNTY TAXES 042200 19.004-1-23 RECEIVER'S STUB Ashford Town of: Pay By: 01/31/2014 Bank Code 065 0.00 978.80 978.80 School: West Valley Central 02/28/2014 9.79 978.80 988.59 Property Address: 9771 Us Rte 219 TOTAL TAXES DUE 03/31/2014 19.58 978.80 998.38 \$978.80

White C Michael White Joanne A 9771 Rte 219 West Valley, NY 14171



* For Fiscal Year 01/01/2014 to 12/31/2014

* Warrant Date 12/11/2013

Bill No. Sequence No.

000119 1405

Page No. 1 of 1

MAKE CHECKS PAYABLE TO:

Patricia R Dashnaw, Tax Coll PO Box 306

West Valley, NY 14171

716-942-6016 ext 8

TO PAY IN PERSON

Ashford Community Center 9377 Route 240 West Valley Jan Tu/Th 8-5 W 5-7 Sat 9-11

Feb Tu 8-2 Th 12-5 Mar Tu 8-2 Th 12-5

Bond Brian E Bond Mary K 9283 Neff Rd West Valley, NY 14171

SWIS S/B/L ADDRESS & LEGAL DESCRIPTION & CK DIGIT

28.002-1-9 042200 Address: 9283 Neff Rd Town of: Ashford

West Valley Central School:

NYS Tax & Finance School District Code:

37,700

62.00

60,806

210 - 1 Family Res Roll Sect. 1

Parcel Acreage: 2.48 Account No. 0070 **Bank Code** 081

Estimated State Aid:

CNTY 19,991,024

TOWN 144,476

PROPERTY TAXPAYER'S BILL OF RIGHTS

The Total Assessed Value of this property is:

The Uniform Percentage of Value used to establish assessments in your municipality was: The assessor estimates the Full Market Value of this property as of July 1, 2012 was:

If you feel your assessment is too high, you have the right to seek a reduction in the future. For further information, please talk to your assessor or go to www.cattco.org/real_property. Please note that the period for filing complaints on the above assessment has passed.

Value Tax Purpose Full Value Estimate Value Exemption Exemption Tax Purpose Full Value Estimate

PROPERTY TAXES Taxing Purpose	Total Tax Levy	% Change From <u>Prior Year</u>	Taxable Assessed Value or Units	Rates per \$1000 or per Unit	Tax Amount			
County Tax - 2014	1,022,579	5.0	37,700.00	13.406789	505.44			
Medicaid	600,078	-2.0	37,700.00	7.867488	296.60			
Town Tax - 2014	414,872	36.5	37,700.00	5.419489	204.31			
West Valley Fire TOTAL	167,093	0.0	37,700.00	2.094571	78.97			
If 65 or over, and this is your primary	If 65 or over, and this is your primary residence, you may be							
eligible for a Sr. Citizen exemption.	You must apply by 3/1.							

For more information, call your assessor at 716/942-6016 Town Clerk/Tax Collector Office has been moved to the Front of the building. Please use front door.

Property description(s): 62 05 06

PENALTY SCHEDULE	Penalty/Interest	Amount	Total Due	TOTAL
Due By: 01/31/2014	0.00	1,085.32	1,085.32	TOTAL 7
02/28/2014	10.85	1,085.32	1,096.17	
03/31/2014	21.71	1,085.32	1,107.03	

TAXES DUE

\$1,085.32

000119

28.002-1-9

\$1,085.32

Bill No.

042200

Bank Code 081

TOTAL TAXES DUE

Apply For Third Party Notification By: 11/30/2014

West Valley Central

9283 Neff Rd

CHECK BOX [] AND RETURN ENTIRE BILL FOR RECEIPT

2014 TOWN & COUNTY TAXES RECEIVER'S STUB Ashford Town of:

Pay By: 01/31/2014 0.00 1.085.32 1.085.32 02/28/2014 10.85 1,085.32 1,096.17 03/31/2014 21.71 1,085.32 1,107.03

Bond Brian E Bond Mary K 9283 Neff Rd West Valley, NY 14171

School:

Property Address:



* For Fiscal Year 01/01/2014 to 12/31/2014

* Warrant Date 12/11/2013

Bill No. Sequence No.

000134 1406

Page No.

1 of 1

MAKE CHECKS PAYABLE TO:

Patricia R Dashnaw, Tax Coll PO Box 306

West Valley, NY 14171

716-942-6016 ext 8

TO PAY IN PERSON

Ashford Community Center 9377 Route 240 West Valley Jan Tu/Th 8-5 W 5-7 Sat 9-11 Feb Tu 8-2 Th 12-5 Mar Tu 8-2 Th 12-5

Boyles Joseph R 5117 Folts Road SWIS S/B/L ADDRESS & LEGAL DESCRIPTION & CK DIGIT

11.002-2-12 042200 Address: 5117 Folts Rd Town of: Ashford

West Valley Central School:

NYS Tax & Finance School District Code:

60,800

62.00

98.065

240 - Rural res Roll Sect. 1

Parcel Acreage: 14.70 Account No. 0274 **Bank Code** 081

Estimated State Aid:

CNTY 19,991,024

TOWN 144,476

PROPERTY TAXPAYER'S BILL OF RIGHTS

The Total Assessed Value of this property is:

The Uniform Percentage of Value used to establish assessments in your municipality was:

West Valley, NY 14171

The assessor estimates the Full Market Value of this property as of July 1, 2012 was:

If you feel your assessment is too high, you have the right to seek a reduction in the future. For further information, please talk to your assessor or go to www.cattco.org/real_property. Please note that the period for filing complaints on the above assessment has passed.

Value Tax Purpose Full Value Estimate Value Exemption Exemption Tax Purpose Full Value Estimate

PROPERTY TAXES <u>Taxing Purpose</u>	Total Tax Levy	% Change From <u>Prior Year</u>	Taxable Assessed Value or Units	Rates per \$1000 or per Unit	Tax Amount			
County Tax - 2014	1,022,579	5.0	60,800.00	13.406789	815.13			
Medicaid	600,078	-2.0	60,800.00	7.867488	478.34			
Town Tax - 2014	414,872	36.5	60,800.00	5.419489	329.50			
West Valley Fire TOTAL	167,093	0.0	60,800.00	2.094571	127.35			
If 65 or over, and this is your prima	If 65 or over, and this is your primary residence, you may be							
eligible for a Sr. Citizen exemption.	You must apply by 3/1.							

For more information, call your assessor at 716/942-6016 Town Clerk/Tax Collector Office has been moved to the Front of the building. Please use front door.

Property description(s): 39 06 06

Penalty/Interest	<u>Amount</u>	Total Due
0.00	1,750.32	1,750.32
17.50	1,750.32	1,767.82
35.01	1,750.32	1,785.33
	0.00 17.50	0.00 1,750.32 17.50 1,750.32

TOTAL TAXES DUE

\$1,750.32

Apply For Third Party Notification By: 11/30/2014

CHECK BOX [] AND RETURN ENTIRE BILL FOR RECEIPT

Bill No. 000134 2014 TOWN & COUNTY TAXES 042200 11.002-2-12 RECEIVER'S STUB Ashford Town of: Pay By: 01/31/2014 Bank Code 081 0.00 1.750.32 1.750.32 School: West Valley Central 02/28/2014 17.50 1,750.32 1,767.82 Property Address: 5117 Folts Rd TOTAL TAXES DUE 03/31/2014 1,750.32 1,785.33 35.01 \$1,750.32

Boyles Joseph R 5117 Folts Road West Valley, NY 14171



* For Fiscal Year 01/01/2014 to 12/31/2014

* Warrant Date 12/11/2013

Bill No. Sequence No.

000567

Page No.

1407 1 of 1

MAKE CHECKS PAYABLE TO:

Patricia R Dashnaw, Tax Coll PO Box 306

West Valley, NY 14171

716-942-6016 ext 8

TO PAY IN PERSON

Ashford Community Center 9377 Route 240 West Valley Jan Tu/Th 8-5 W 5-7 Sat 9-11 Feb Tu 8-2 Th 12-5 Mar Tu 8-2 Th 12-5

Harshbarger Michelle 10351 Dutch Hill Rd West Valley, NY 14171

SWIS S/B/L ADDRESS & LEGAL DESCRIPTION & CK DIGIT

19.002-1-17 042200

Address: 10351 Dutch Hill Rd

Town of: Ashford

Griffith Institute School:

NYS Tax & Finance School District Code:

39,200

62.00

63,226

210 - 1 Family Res Roll Sect. 1 **Parcel Dimensions:** 160.00 X 140.00

Account No. 0370 081 **Bank Code**

Estimated State Aid:

CNTY 19,991,024

TOWN 144,476

PROPERTY TAXPAYER'S BILL OF RIGHTS

The Total Assessed Value of this property is:

The Uniform Percentage of Value used to establish assessments in your municipality was:

The assessor estimates the Full Market Value of this property as of July 1, 2012 was:

If you feel your assessment is too high, you have the right to seek a reduction in the future. For further information, please talk to your assessor or go to www.cattco.org/real_property. Please note that the period for filing complaints

on the above assessment has passed.

Value Tax Purpose Full Value Estimate Value Exemption Exemption Tax Purpose Full Value Estimate

PROPERTY TAXES		% Change From	Taxable Assessed Value or Units	Rates per \$1000			
Taxing Purpose	Total Tax Levy	Prior Year		or per Unit	Tax Amount		
County Tax - 2014	1,022,579	5.0	39,200.00	13.406789	525.55		
Medicaid	600,078	-2.0	39,200.00	7.867488	308.41		
Town Tax - 2014	414,872	36.5	39,200.00	5.419489	212.44		
West Valley Fire TOTAL	167,093	0.0	39,200.00	2.094571	82.11		
If 65 or over, and this is your primary residence, you may be							
eligible for a Sr. Citizen exemption	You must apply by 3/1.						

For more information, call your assessor at 716/942-6016 Town Clerk/Tax Collector Office has been moved to the Front of the building. Please use front door.

Property description(s): 72 06 06

Penaity/Interest	Amount	<u> 1 otai Due</u>
0.00	1,128.51	1,128.51
11.29	1,128.51	1,139.80
22.57	1,128.51	1,151.08
	0.00 11.29	11.29 1,128.51

TOTAL TAXES DUE

\$1,128.51

Apply For Third Party Notification By: 11/30/2014

10351 Dutch Hill Rd

CHECK BOX [] AND RETURN ENTIRE BILL FOR RECEIPT

2014 TOWN & COUNTY TAXES RECEIVER'S STUB Ashford Town of: 0.00 School: Griffith Institute

Pay By: 01/31/2014 02/28/2014 03/31/2014

1.128.51 11.29 1,128.51 22.57 1,128.51 1.128.51 1,139.80 1,151.08 Bill No. 000567 042200 19.002-1-17

Bank Code 081

TOTAL TAXES DUE \$1,128.51

Harshbarger Michelle 10351 Dutch Hill Rd West Valley, NY 14171

Property Address:



* For Fiscal Year 01/01/2014 to 12/31/2014

* Warrant Date 12/11/2013

Bill No. Sequence No.

000684

1408

Page No. 1 of 1

MAKE CHECKS PAYABLE TO:

Patricia R Dashnaw, Tax Coll PO Box 306

West Valley, NY 14171

716-942-6016 ext 8

TO PAY IN PERSON

Ashford Community Center 9377 Route 240 West Valley Jan Tu/Th 8-5 W 5-7 Sat 9-11

Feb Tu 8-2 Th 12-5 Mar Tu 8-2 Th 12-5

Kazmierczak George A Kazmierczak Connie 9536 Main St West Valley, NY 14171

SWIS S/B/L ADDRESS & LEGAL DESCRIPTION & CK DIGIT

042200 29.007-1-35.2 Address: 9536 Nys Rte 240

Town of: Ashford

School: West Valley Central

NYS Tax & Finance School District Code:

62,000

62.00

100,000

210 - 1 Family Res Roll Sect. 1 **Parcel Dimensions:** 175.00 X 232.25

Account No. 1006 **Bank Code** 081

Estimated State Aid:

CNTY 19,991,024

TOWN 144,476

PROPERTY TAXPAYER'S BILL OF RIGHTS

The Total Assessed Value of this property is:

The Uniform Percentage of Value used to establish assessments in your municipality was: The assessor estimates the Full Market Value of this property as of July 1, 2012 was:

If you feel your assessment is too high, you have the right to seek a reduction in the future. For further information, please talk to your assessor or go to www.cattco.org/real_property. Please note that the period for filing complaints

on the above assessment has passed.

Exemption	Value Tax Purpose	Full Value Estimate	Exemption	Value	Tax Purpose	Full Value Estimate

PROPERTY TAXES <u>Taxing Purpose</u>	Total Tax Levy	% Change From <u>Prior Year</u>	Taxable Assessed Value or Units	Rates per \$1000 or per Unit	Tax Amount
County Tax - 2014	1,022,579	5.0	62,000.00	13.406789	831.22
Medicaid	600,078	-2.0	62,000.00	7.867488	487.78
Town Tax - 2014	414,872	36.5	62,000.00	5.419489	336.01
West Valley Fire TOTAL	167,093	0.0	62,000.00	2.094571	129.86
West Valley Light TOTAL	9,239	0.0	62,000.00	.743235	46.08
If 65 or over, and this is your primary re-	sidence, you may be				
eligible for a Sr. Citizen exemption. You	u must apply by 3/1.				
For more information, call your assessor					
Town Clerk/Tax Collector Office has be	en moved to the				

Property description(s): 14 05 06

Front of the building. Please use front door.

PENALTY SCHEDULE	Penalty/Interest	<u>Amount</u>	Total Due	TOTAL TAYES DIE
Due By: 01/31/2014	0.00	1,830.95	1,830.95	TOTAL TAXES DUE
02/28/2014	18.31	1,830.95	1,849.26	
03/31/2014	36.62	1.830.95	1.867.57	

\$1,830.95

Apply For Third Party Notification By: 11/30/2014

CHECK BOX [] AND RETURN ENTIRE BILL FOR RECEIPT

Bill No. 000684 2014 TOWN & COUNTY TAXES 042200 29.007-1-35.2 RECEIVER'S STUB Ashford Town of: Pay By: 01/31/2014 Bank Code 081 0.00 1.830.95 1.830.95 School: West Valley Central 02/28/2014 18.31 1,830.95 1,849.26 Property Address: 9536 Nys Rte 240 TOTAL TAXES DUE 03/31/2014 1,830.95 1,867.57 36.62 \$1,830.95

Kazmierczak George A Kazmierczak Connie 9536 Main St West Valley, NY 14171



* For Fiscal Year 01/01/2014 to 12/31/2014

* Warrant Date 12/11/2013

Bill No. Sequence No.

000005

Page No.

1409 1 of 1

MAKE CHECKS PAYABLE TO:

Patricia R Dashnaw, Tax Coll PO Box 306

West Valley, NY 14171

716-942-6016 ext 8

TO PAY IN PERSON

Ashford Community Center 9377 Route 240 West Valley Jan Tu/Th 8-5 W 5-7 Sat 9-11

Feb Tu 8-2 Th 12-5

Mar Tu 8-2 Th 12-5

A0E PROPERTIES AND HOLDIN LLC

5291 Twin Pond Dr Springville, NY 14141 SWIS S/B/L ADDRESS & LEGAL DESCRIPTION & CK DIGIT

20.003-2-16.1 042200

Address: 5788 Thornwood Dr

Town of: Ashford

West Valley Central School:

NYS Tax & Finance School District Code:

92,900

62.00

149.839

210 - 1 Family Res Roll Sect. 1

Parcel Acreage: 2.55 0787

Account No. **Bank Code** 182

Estimated State Aid:

CNTY 19,991,024

TOWN 144,476

PROPERTY TAXPAYER'S BILL OF RIGHTS

The Total Assessed Value of this property is:

For more information, call your assessor at 716/942-6016 Town Clerk/Tax Collector Office has been moved to the

The Uniform Percentage of Value used to establish assessments in your municipality was: The assessor estimates the Full Market Value of this property as of July 1, 2012 was:

If you feel your assessment is too high, you have the right to seek a reduction in the future. For further information, please talk to your assessor or go to www.cattco.org/real_property. Please note that the period for filing complaints on the above assessment has passed.

Value Tax Purpose Full Value Estimate Value Exemption Exemption Tax Purpose Full Value Estimate

PROPERTY TAXES		% Change From	Taxable Assessed Value or Units	Rates per \$1000				
Taxing Purpose	Total Tax Levy	Prior Year	Tunus Tabbesseu Vuide 62 Cinus	or per Unit	Tax Amount			
County Tax - 2014	1,022,579	5.0	92,900.00	13.406789	1,245.49			
Medicaid	600,078	-2.0	92,900.00	7.867488	730.89			
Town Tax - 2014	414,872	36.5	92,900.00	5.419489	503.47			
West Valley Fire TOTAL	167,093	0.0	92,900.00	2.094571	194.59			
If 65 or over, and this is your pri	If 65 or over, and this is your primary residence, you may be							
eligible for a Sr. Citizen exempt	ion. You must apply by 3/1.							

Property description(s): 32 05 06

Front of the building. Please use front door.

PENALTY SCHEDULE	Penaity/Interest	Amount	Total Due
Due By: 01/31/2014	0.00	2,674.44	2,674.44
02/28/2014	26.74	2,674.44	2,701.18
03/31/2014	53.49	2,674.44	2,727.93

TOTAL TAXES DUE

\$2,674.44

Apply For Third Party Notification By: 11/30/2014

CHECK BOX [] AND RETURN ENTIRE BILL FOR RECEIPT

Bill No. 000005 2014 TOWN & COUNTY TAXES 042200 20.003-2-16.1 RECEIVER'S STUB Ashford Town of: Pay By: 01/31/2014 Bank Code 182 0.00 2,674,44 2,674,44 School: West Valley Central 02/28/2014 26.74 2,674.44 2,701.18 Property Address: 5788 Thornwood Dr TOTAL TAXES DUE 03/31/2014 53.49 2,674.44 2,727.93 \$2,674.44

A0E PROPERTIES AND HOLDIN LLC 5291 Twin Pond Dr Springville, NY 14141



* For Fiscal Year 01/01/2014 to 12/31/2014

* Warrant Date 12/11/2013

Bill No. Sequence No.

000343

Page No.

1410 1 of 1

MAKE CHECKS PAYABLE TO:

Patricia R Dashnaw, Tax Coll PO Box 306

West Valley, NY 14171 716-942-6016 ext 8

TO PAY IN PERSON

Ashford Community Center 9377 Route 240 West Valley Jan Tu/Th 8-5 W 5-7 Sat 9-11

Feb Tu 8-2 Th 12-5 Mar Tu 8-2 Th 12-5

Ehnas Jeffrev C Ehnas Deborah L 10350 Route 240 West Valley, NY 14171 SWIS S/B/L ADDRESS & LEGAL DESCRIPTION & CK DIGIT

042200 20.001-1-6.5

Address: 10350 Nys Rte 240

Town of: Ashford

School: West Valley Central

NYS Tax & Finance School District Code:

97,500

62.00

157,258

Roll Sect. 1 240 - Rural res

Parcel Acreage: 15.95 1375

Account No. **Bank Code** 182

Estimated State Aid:

CNTY 19,991,024

TOWN 144,476

PROPERTY TAXPAYER'S BILL OF RIGHTS

The Total Assessed Value of this property is:

For more information, call your assessor at 716/942-6016 Town Clerk/Tax Collector Office has been moved to the

The Uniform Percentage of Value used to establish assessments in your municipality was: The assessor estimates the Full Market Value of this property as of July 1, 2012 was:

If you feel your assessment is too high, you have the right to seek a reduction in the future. For further information, please talk to your assessor or go to www.cattco.org/real_property. Please note that the period for filing complaints on the above assessment has passed.

Value Tax Purpose Full Value Estimate Value Full Value Estimate Exemption Exemption Tax Purpose

PROPERTY TAXES <u>Taxing Purpose</u>	Total Tax Levy	% Change From <u>Prior Year</u>	Taxable Assessed Value or Units	Rates per \$1000 or per Unit	Tax Amount		
County Tax - 2014	1,022,579	5.0	97,500.00	13.406789	1,307.16		
Medicaid	600,078	-2.0	97,500.00	7.867488	767.08		
Town Tax - 2014	414,872	36.5	97,500.00	5.419489	528.40		
West Valley Fire TOTAL	167,093	0.0	97,500.00	2.094571	204.22		
If 65 or over, and this is your primary residence, you may be							
eligible for a Sr. Citizen exemption.	You must apply by 3/1.						

Property description(s): 43/50 06 06

Front of the building. Please use front door.

PENALTY SCHEDULE	Penalty/Interest	Amount	Total Due	TOTAL TAXES DIE	\$ 2
Due By: 01/31/2014	0.00	2,806.86	2,806.86	TOTAL TAXES DUE	⊅₄
02/28/2014	28.07	2,806.86	2,834.93		
03/31/2014	56.14	2,806.86	2,863.00		

52,806.86

Apply For Third Party Notification By: 11/30/2014

CHECK BOX [] AND RETURN ENTIRE BILL FOR RECEIPT

		20	14 TOWN & 0	COUNTY TAX	KES		Bill No.	000343
Town of:	Ashford		RECEIVER'S	S STUB			042200	20.001-1-6.5
School:	West Valley Central	Pay By:	01/31/2014	0.00	2,806.86	2,806.86	Bank Code	182
Property Address:	10350 Nys Rte 240		02/28/2014	28.07	2,806.86	2,834.93	TOTAL T	AXES DUE
	•		03/31/2014	56.14	2,806.86	2,863.00		\$2,806.86

Ehnas Jeffrey C Ehnas Deborah L 10350 Route 240 West Valley, NY 14171



* For Fiscal Year 01/01/2014 to 12/31/2014

* Warrant Date 12/11/2013

Bill No. Sequence No.

000734

Page No.

1411 1 of 1

MAKE CHECKS PAYABLE TO:

Patricia R Dashnaw, Tax Coll PO Box 306

West Valley, NY 14171

716-942-6016 ext 8

TO PAY IN PERSON

Ashford Community Center 9377 Route 240 West Valley Jan Tu/Th 8-5 W 5-7 Sat 9-11 Feb Tu 8-2 Th 12-5

Mar Tu 8-2 Th 12-5

Krawczyk Mark Krawczyk Irene 5871 Ashford Hollow Rd West Valley, NY 14171

SWIS S/B/L ADDRESS & LEGAL DESCRIPTION & CK DIGIT

29.001-2-21.4 042200

Address: 5871 Ashford Hollow Rd

Town of: Ashford

West Valley Central School:

NYS Tax & Finance School District Code:

240 - Rural res Roll Sect. 1

Parcel Acreage: 22.45

132,500

62.00

213,710

Account No. 1126 **Bank Code** 182

Estimated State Aid:

CNTY 19,991,024

TOWN 144,476

PROPERTY TAXPAYER'S BILL OF RIGHTS

The Total Assessed Value of this property is:

The Uniform Percentage of Value used to establish assessments in your municipality was: The assessor estimates the Full Market Value of this property as of July 1, 2012 was:

If you feel your assessment is too high, you have the right to seek a reduction in the future. For further information, please talk to your assessor or go to www.cattco.org/real_property. Please note that the period for filing complaints on the above assessment has passed.

Value Tax Purpose Full Value Estimate Value Exemption Exemption Tax Purpose Full Value Estimate

PROPERTY TAXES Taxing Purpose	<u>3</u>	Total Tax Levy	% Change From <u>Prior Year</u>	Taxable Assessed Value or Units	Rates per \$1000 or per Unit	Tax Amount	
County Tax - 2014		1,022,579	5.0	132,500.00	13.406789	1,776.40	
Medicaid		600,078	-2.0	132,500.00	7.867488	1,042.44	
Town Tax - 2014		414,872	36.5	132,500.00	5.419489	718.08	
West Valley Fire	TOTAL	167,093	0.0	132,500.00	2.094571	277.53	
If 65 or over, and this is your primary residence, you may be							

eligible for a Sr. Citizen exemption. You must apply by 3/1. For more information, call your assessor at 716/942-6016 Town Clerk/Tax Collector Office has been moved to the Front of the building. Please use front door.

Property description(s): 29 05 06

PENALTY SCHEDULE	Penalty/Interest	Amount	Total Due	TOTAL TAYED DIE
Due By: 01/31/2014	0.00	3,814.45	3,814.45	TOTAL TAXES DUE
02/28/2014	38.14	3,814.45	3,852.59	
03/31/2014	76.29	3.814.45	3,890.74	

\$3,814.45

\$3,814.45

Apply For Third Party Notification By: 11/30/2014

CHECK BOX [] AND RETURN ENTIRE BILL FOR RECEIPT

Bill No. 000734 2014 TOWN & COUNTY TAXES 042200 29.001-2-21.4 RECEIVER'S STUB Ashford Town of: Pay By: 01/31/2014 Bank Code 182 0.00 3.814.45 3.814.45 School: West Valley Central 02/28/2014 38.14 3,814.45 3,852.59 Property Address: 5871 Ashford Hollow Rd TOTAL TAXES DUE 03/31/2014 76.29 3,814.45 3,890.74

Krawczyk Mark Krawczyk Irene 5871 Ashford Hollow Rd West Valley, NY 14171



* For Fiscal Year 01/01/2014 to 12/31/2014

* Warrant Date 12/11/2013

Bill No. Sequence No.

000846 1412

Page No. 1 of 1

MAKE CHECKS PAYABLE TO:

Patricia R Dashnaw, Tax Coll PO Box 306

West Valley, NY 14171

716-942-6016 ext 8

Exemption

TO PAY IN PERSON

Ashford Community Center 9377 Route 240 West Valley Jan Tu/Th 8-5 W 5-7 Sat 9-11

Feb Tu 8-2 Th 12-5 Mar Tu 8-2 Th 12-5

McGeachie Andrea 10250 NYS Route 240 West Valley, NY 14171

SWIS S/B/L ADDRESS & LEGAL DESCRIPTION & CK DIGIT

20.001-1-11.1 042200

Address: 10250 Nys Rte 240

Town of: Ashford

School: West Valley Central

NYS Tax & Finance School District Code:

210 - 1 Family Res Roll Sect. 1

Parcel Acreage: 4.32 Account No. 0316 **Bank Code** 182

Estimated State Aid:

CNTY 19,991,024

TOWN 144,476

PROPERTY TAXPAYER'S BILL OF RIGHTS

The Total Assessed Value of this property is:

Value

The Uniform Percentage of Value used to establish assessments in your municipality was:

Tax Purpose

The assessor estimates the Full Market Value of this property as of July 1, 2012 was: If you feel your assessment is too high, you have the right to seek a reduction in the future. For further information,

please talk to your assessor or go to www.cattco.org/real_property. Please note that the period for filing complaints on the above assessment has passed.

Full Value Estimate

Value Exemption Tax Purpose Full Value Estimate

75,900

62.00

122,419

PROPERTY TAXES Taxing Purpose	<u> </u>	<u>Total Tax Levy</u>	% Change From <u>Prior Year</u>	Taxable Assessed Value or Units	Rates per \$1000 or per Unit		
County Tax - 2014		1,022,579	5.0	75,900.00	13.406789		
Medicaid		600,078	-2.0	75,900.00	7.867488		
Town Tax - 2014		414,872	36.5	75,900.00	5.419489		
School Relevy							
West Valley Fire	TOTAL	167,093	0.0	75,900.00	2.094571		
If 65 or over, and this	is your primar	ry residence, you may be					
eligible for a Sr. Citiz	en exemption.	You must apply by 3/1.					
For more information	For more information, call your assessor at 716/942-6016						
Town Clerk/Tax Colle	Town Clerk/Tax Collector Office has been moved to the						
Front of the building.	Please use from	nt door.					

Property description(s): 43/50 06 06

Office at 716/701-3296 or 716/938-2290.

PENALTY SCHEDULE	Penalty/Interest	Amount	Total Due
Due By: 01/31/2014	0.00	5,400.37	5,400.37
02/28/2014	54.00	5,400.37	5,454.37
03/31/2014	108.01	5,400.37	5,508.38

Taxes from one or more prior levies remain due and owing as of 12/10/12. For payment information contact the County Treasurers

TOTAL TAXES DUE

\$5,400.37

000846

\$5,400.37

Tax Amount 1,017.58 597.14 411.34 3,215.33 158.98

Apply For Third Party Notification By: 11/30/2014

10250 Nys Rte 240

CHECK BOX [] AND RETURN ENTIRE BILL FOR RECEIPT

2014 TOWN & COUNTY TAXES RECEIVER'S STUB Ashford Town of: School: West Valley Central

Pay By: 01/31/2014 0.00 5,400.37 5,400.37 02/28/2014 54.00 5,400.37 5,454.37 03/31/2014 108.01 5,400.37 5,508.38

** Prior Taxes Due **

042200 20.001-1-11.1

TOTAL TAXES DUE

Bank Code 182

Bill No.

McGeachie Andrea 10250 NYS Route 240 West Valley, NY 14171

Property Address:



* For Fiscal Year 01/01/2014 to 12/31/2014

* Warrant Date 12/11/2013

Bill No. Sequence No.

000905

Page No.

1413 1 of 1

MAKE CHECKS PAYABLE TO:

Patricia R Dashnaw, Tax Coll PO Box 306

West Valley, NY 14171

716-942-6016 ext 8

TO PAY IN PERSON

Ashford Community Center 9377 Route 240 West Valley Jan Tu/Th 8-5 W 5-7 Sat 9-11 Feb Tu 8-2 Th 12-5

Mar Tu 8-2 Th 12-5

Neal Chad D Caleb Alison L 9403 NYS Rte 240 West Valley, NY 14171

SWIS S/B/L ADDRESS & LEGAL DESCRIPTION & CK DIGIT

29.007-3-12 042200

Address: 9403 Nys Rte 240

Town of: Ashford

School: West Valley Central

NYS Tax & Finance School District Code:

65.500

62.00

105.645

210 - 1 Family Res Roll Sect. 1

Parcel Dimensions: 54.00 X 184.00

Account No. 0241 **Bank Code** 182

Estimated State Aid:

CNTY 19,991,024

TOWN 144,476

PROPERTY TAXPAYER'S BILL OF RIGHTS

The Total Assessed Value of this property is:

The Uniform Percentage of Value used to establish assessments in your municipality was:

The assessor estimates the Full Market Value of this property as of July 1, 2012 was:

If you feel your assessment is too high, you have the right to seek a reduction in the future. For further information, please talk to your assessor or go to www.cattco.org/real_property. Please note that the period for filing complaints on the above assessment has passed.

Value Tax Purpose Full Value Estimate Value Exemption Exemption Tax Purpose Full Value Estimate

PROPERTY TAXES Taxing Purpose	Total Tax Levy	% Change From <u>Prior Year</u>	Taxable Assessed Value or Units	Rates per \$1000 or per Unit	Tax Amount
County Tax - 2014	1,022,579	5.0	65,500.00	13.406789	878.14
Medicaid	600,078	-2.0	65,500.00	7.867488	515.32
Town Tax - 2014	414,872	36.5	65,500.00	5.419489	354.98
West Valley Fire TOTAL	L 167,093	0.0	65,500.00	2.094571	137.19
West Valley Light TOTAL	L 9,239	0.0	65,500.00	.743235	48.68
If 65 or over, and this is your primary residence, you may be					

eligible for a Sr. Citizen exemption. You must apply by 3/1. For more information, call your assessor at 716/942-6016 Town Clerk/Tax Collector Office has been moved to the Front of the building. Please use front door.

Property description(s): 22 05 06

renaity/interest	Amount	Total Due
0.00	1,934.31	1,934.31
19.34	1,934.31	1,953.65
38.69	1,934.31	1,973.00
	0.00 19.34	0.00 1,934.31 19.34 1,934.31

TOTAL TAXES DUE

\$1,934.31

Apply For Third Party Notification By: 11/30/2014

CHECK BOX [] AND RETURN ENTIRE BILL FOR RECEIPT

Bill No. 000905 2014 TOWN & COUNTY TAXES 042200 29.007-3-12 RECEIVER'S STUB Ashford Town of: Pay By: 01/31/2014 Bank Code 182 0.00 1.934.31 1.934.31 School: West Valley Central 02/28/2014 19.34 1,934.31 1,953.65 Property Address: 9403 Nys Rte 240 TOTAL TAXES DUE 03/31/2014 38.69 1,934.31 1,973.00 \$1,934.31

Neal Chad D Caleb Alison L 9403 NYS Rte 240 West Valley, NY 14171



* For Fiscal Year 01/01/2014 to 12/31/2014

* Warrant Date 12/11/2013

Bill No. Sequence No.

001191

Page No.

1414 1 of 1

MAKE CHECKS PAYABLE TO:

Patricia R Dashnaw, Tax Coll PO Box 306

West Valley, NY 14171

716-942-6016 ext 8

TO PAY IN PERSON

Ashford Community Center 9377 Route 240 West Valley Jan Tu/Th 8-5 W 5-7 Sat 9-11

Feb Tu 8-2 Th 12-5 Mar Tu 8-2 Th 12-5

Spross Gregory W Spross Stephanie 10542 Nys Rte 240 West Valle. NY 14171

SWIS S/B/L ADDRESS & LEGAL DESCRIPTION & CK DIGIT

11.003-2-12.3 042200

Address: 10542 Nys Rte 240

Town of: Ashford

School: West Valley Central

NYS Tax & Finance School District Code:

113 - Cattle farm Roll Sect. 1

Parcel Acreage: 82.35 Account No. 1583

125,500

202,419

62.00

Bank Code 182

Estimated State Aid:

CNTY 19,991,024

TOWN 144,476

PROPERTY TAXPAYER'S BILL OF RIGHTS

The Total Assessed Value of this property is:

The Uniform Percentage of Value used to establish assessments in your municipality was: The assessor estimates the Full Market Value of this property as of July 1, 2012 was:

If you feel your assessment is too high, you have the right to seek a reduction in the future. For further information, please talk to your assessor or go to www.cattco.org/real_property. Please note that the period for filing complaints

on the above assessment has passed.

Value Tax Purpose Full Value Estimate Value Exemption Exemption Tax Purpose Full Value Estimate

PROPERTY TAXES		% Change From	Taxable Assessed Value or Units	Rates per \$1000	
Taxing Purpose	Total Tax Levy	Prior Year		or per Unit	Tax Amount
County Tax - 2014	1,022,579	5.0	125,500.00	13.406789	1,682.55
Medicaid	600,078	-2.0	125,500.00	7.867488	987.37
Town Tax - 2014	414,872	36.5	125,500.00	5.419489	680.15
West Valley Fire TOTAL	167,093	0.0	125,500.00	2.094571	262.87
If 65 or over, and this is your primar	y residence, you may be				
eligible for a Sr. Citizen exemption.	You must apply by 3/1.				

For more information, call your assessor at 716/942-6016 Town Clerk/Tax Collector Office has been moved to the Front of the building. Please use front door.

Property description(s): 51/52 06 06

PENALTY SCHEDULE	Penalty/Interest	Amount	Total Due	TOTAL TAVECDIE
Due By: 01/31/2014	0.00	3,612.94	3,612.94	TOTAL TAXES DUE
02/28/2014	36.13	3,612.94	3,649.07	
03/31/2014	72.26	3,612.94	3,685.20	

\$3,612.94

Apply For Third Party Notification By: 11/30/2014

CHECK BOX [] AND RETURN ENTIRE BILL FOR RECEIPT

Bill No. 001191 2014 TOWN & COUNTY TAXES 042200 11.003-2-12.3 RECEIVER'S STUB Ashford Town of: Pay By: 01/31/2014 Bank Code 182 0.00 3,612,94 3,612,94 School: West Valley Central 02/28/2014 36.13 3,612.94 3,649.07 Property Address: 10542 Nys Rte 240 TOTAL TAXES DUE 03/31/2014 72.26 3,612.94 3,685.20 \$3,612.94

Spross Gregory W Spross Stephanie 10542 Nvs Rte 240 West Valle, NY 14171



* For Fiscal Year 01/01/2014 to 12/31/2014

* Warrant Date 12/11/2013

Bill No. Sequence No.

001207 1415

Page No.

1 of 1

MAKE CHECKS PAYABLE TO:

Patricia R Dashnaw, Tax Coll PO Box 306

West Valley, NY 14171

716-942-6016 ext 8

TO PAY IN PERSON

Ashford Community Center 9377 Route 240 West Valley Jan Tu/Th 8-5 W 5-7 Sat 9-11 Feb Tu 8-2 Th 12-5

Mar Tu 8-2 Th 12-5

Stromaver Walter J Darling Edward J 5352 Depot St West Valley, NY 14171

SWIS S/B/L ADDRESS & LEGAL DESCRIPTION & CK DIGIT

29.007-2-13 042200 Address: 5352 Depot St Town of: Ashford

School: West Valley Central

NYS Tax & Finance School District Code:

47,800

62.00

77.097

210 - 1 Family Res Roll Sect. 1 **Parcel Dimensions:** 75.00 X 315.00

Account No. 0018 **Bank Code** 182

Estimated State Aid:

CNTY 19,991,024

TOWN 144,476

PROPERTY TAXPAYER'S BILL OF RIGHTS

The Total Assessed Value of this property is:

The Uniform Percentage of Value used to establish assessments in your municipality was: The assessor estimates the Full Market Value of this property as of July 1, 2012 was:

If you feel your assessment is too high, you have the right to seek a reduction in the future. For further information, please talk to your assessor or go to www.cattco.org/real_property. Please note that the period for filing complaints

on the above assessment has passed.

Town Clerk/Tax Collector Office has been moved to the

Front of the building. Please use front door.

Exemption	Value Tax Purpose	Full Value Estimate	Exemption	Value	Tax Purpose	Full Value Estimate
-----------	-------------------	---------------------	-----------	-------	-------------	---------------------

PROPERTY TAXES	<u>1</u>		% Change From	Taxable Assessed Value or Units	Rates per \$1000	
Taxing Purpose		Total Tax Levy	<u>Prior Year</u>		<u>or per Unit</u>	Tax Amount
County Tax - 2014		1,022,579	5.0	47,800.00	13.406789	640.84
Medicaid		600,078	-2.0	47,800.00	7.867488	376.07
Town Tax - 2014		414,872	36.5	47,800.00	5.419489	259.05
West Valley Fire	TOTAL	167,093	0.0	47,800.00	2.094571	100.12
West Valley Light	TOTAL	9,239	0.0	47,800.00	.743235	35.53
If 65 or over, and this is your primary residence, you may be						
eligible for a Sr. Citize	en exemption	n. You must apply by 3/1.				
For more information,	call your ass	sessor at 716/942-6016				

Property description(s): 14 05 06

PENALTY SCHEDULE	Penalty/Interest	Amount	Total Due	TOTAL TAYED DIE
Due By: 01/31/2014	0.00	1,411.61	1,411.61	TOTAL TAXES DUE
02/28/2014	14.12	1,411.61	1,425.73	
03/31/2014	28.23	1,411.61	1,439.84	

\$1,411.61

Apply For Third Party Notification By: 11/30/2014

CHECK BOX [] AND RETURN ENTIRE BILL FOR RECEIPT

Bill No. 001207 2014 TOWN & COUNTY TAXES 042200 29.007-2-13 RECEIVER'S STUB Ashford Town of: Pay By: 01/31/2014 Bank Code 182 0.00 1,411.61 1,411.61 School: West Valley Central 02/28/2014 14.12 1,411.61 1,425.73 Property Address: 5352 Depot St TOTAL TAXES DUE 03/31/2014 28.23 1,439.84 1.411.61 \$1,411.61

Stromayer Walter J Darling Edward J 5352 Depot St West Valley, NY 14171



* For Fiscal Year 01/01/2014 to 12/31/2014

* Warrant Date 12/11/2013

Bill No. Sequence No.

001255 1416

Page No. 1 of 1

MAKE CHECKS PAYABLE TO:

Patricia R Dashnaw, Tax Coll PO Box 306

West Valley, NY 14171

716-942-6016 ext 8

TO PAY IN PERSON

Ashford Community Center 9377 Route 240 West Valley Jan Tu/Th 8-5 W 5-7 Sat 9-11 Feb Tu 8-2 Th 12-5 Mar Tu 8-2 Th 12-5

Ulinger Matthew M 5363 Williams St West Valley, NY 14171

SWIS S/B/L ADDRESS & LEGAL DESCRIPTION & CK DIGIT

29.007-1-10 042200 Address: Williams St Town of: Ashford

West Valley Central School:

NYS Tax & Finance School District Code:

2,800

62.00

4.516

314 - Rural vac<10 Roll Sect. 1 **Parcel Dimensions:** 155.00 X 159.00

Account No. 0333 **Bank Code** 182

Estimated State Aid:

CNTY 19,991,024

TOWN 144,476

PROPERTY TAXPAYER'S BILL OF RIGHTS

The Total Assessed Value of this property is:

The Uniform Percentage of Value used to establish assessments in your municipality was: The assessor estimates the Full Market Value of this property as of July 1, 2012 was:

If you feel your assessment is too high, you have the right to seek a reduction in the future. For further information, please talk to your assessor or go to www.cattco.org/real_property. Please note that the period for filing complaints

on the above assessment has passed.

Town Clerk/Tax Collector Office has been moved to the

Front of the building. Please use front door.

Exemption	Value Tax Purpose	Full Value Estimate	Exemption	Value	Tax Purpose	Full Value Estimate

PROPERTY TAXES Taxing Purpose	Total Tax Levy	% Change From <u>Prior Year</u>	Taxable Assessed Value or Units	Rates per \$1000 or per Unit	Tax Amount	
County Tax - 2014	1,022,579	5.0	2,800.00	13.406789	37.54	
Medicaid	600,078	-2.0	2,800.00	7.867488	22.03	
Town Tax - 2014	414,872	36.5	2,800.00	5.419489	15.17	
West Valley Fire TC	OTAL 167,093	0.0	2,800.00	2.094571	5.86	
West Valley Light TC	OTAL 9,239	0.0	2,800.00	.743235	2.08	
If 65 or over, and this is yo	If 65 or over, and this is your primary residence, you may be					
eligible for a Sr. Citizen exemption. You must apply by 3/1.						
For more information, call	your assessor at 716/942-6016	i				

Property description(s): 15 05 06

PENALTY SCHEDULE	Penalty/Interest	Amount	Total Due	TOTAL TAXES DIE
Due By: 01/31/2014	0.00	82.68	82.68	TOTAL TAXES DUE
02/28/2014	0.83	82.68	83.51	
03/31/2014	1.65	82.68	84.33	

\$82.68

Apply For Third Party Notification By: 11/30/2014

CHECK BOX [] AND RETURN ENTIRE BILL FOR RECEIPT

Bill No. 001255 2014 TOWN & COUNTY TAXES 042200 RECEIVER'S STUB 29.007-1-10 Ashford Town of: Pay By: 01/31/2014 Bank Code 182 0.00 82.68 82.68 School: West Valley Central 02/28/2014 0.83 82.68 83.51 Property Address: Williams St TOTAL TAXES DUE 03/31/2014 82.68 84.33 1.65 \$82.68

Ulinger Matthew M 5363 Williams St West Valley, NY 14171



* For Fiscal Year 01/01/2014 to 12/31/2014

* Warrant Date 12/11/2013

Bill No. Sequence No.

001256 1417

Page No. 1 of 1

MAKE CHECKS PAYABLE TO:

Patricia R Dashnaw, Tax Coll PO Box 306

West Valley, NY 14171

716-942-6016 ext 8

TO PAY IN PERSON

Ashford Community Center 9377 Route 240 West Valley Jan Tu/Th 8-5 W 5-7 Sat 9-11 Feb Tu 8-2 Th 12-5

Mar Tu 8-2 Th 12-5

Ulinger Matthew M 5363 Williams St West Valley, NY 14171

SWIS S/B/L ADDRESS & LEGAL DESCRIPTION & CK DIGIT

29.007-1-11 042200 Address: Williams St Town of: Ashford

West Valley Central School:

NYS Tax & Finance School District Code:

3,900

62.00

6,290

314 - Rural vac<10 Roll Sect. 1 **Parcel Dimensions:** 100.00 X 159.00

Account No. 0334 **Bank Code** 182

Estimated State Aid:

CNTY 19,991,024

TOWN 144,476

PROPERTY TAXPAYER'S BILL OF RIGHTS

The Total Assessed Value of this property is:

The Uniform Percentage of Value used to establish assessments in your municipality was:

The assessor estimates the Full Market Value of this property as of July 1, 2012 was: If you feel your assessment is too high, you have the right to seek a reduction in the future. For further information, please talk to your assessor or go to www.cattco.org/real_property. Please note that the period for filing complaints

on the above assessment has passed.

For more information, call your assessor at 716/942-6016 Town Clerk/Tax Collector Office has been moved to the

Value Tax Purpose Full Value Estimate Value Exemption Exemption Tax Purpose Full Value Estimate

PROPERTY TAXES Taxing Purpose	<u>Total Tax Levy</u>	% Change From <u>Prior Year</u>	Taxable Assessed Value or Units	Rates per \$1000 or per Unit	Tax Amount	
County Tax - 2014	1,022,579	5.0	3,900.00	13.406789	52.29	
Medicaid	600,078	-2.0	3,900.00	7.867488	30.68	
Town Tax - 2014	414,872	36.5	3,900.00	5.419489	21.14	
West Valley Fire TOTAL	167,093	0.0	3,900.00	2.094571	8.17	
West Valley Light TOTAL	9,239	0.0	3,900.00	.743235	2.90	
If 65 or over, and this is your primary residence, you may be						
eligible for a Sr. Citizen exemption	n. You must apply by 3/1.					

Property description(s): 15 05 06

Front of the building. Please use front door.

PENALTY SCHEDULE	Penaity/Interest	<u>Amount</u>	Total Due
Due By: 01/31/2014	0.00	115.18	115.18
02/28/2014	1.15	115.18	116.33
03/31/2014	2.30	115.18	117.48

TOTAL TAXES DUE

\$115.18

Apply For Third Party Notification By: 11/30/2014

CHECK BOX [] AND RETURN ENTIRE BILL FOR RECEIPT

Bill No. 001256 2014 TOWN & COUNTY TAXES 042200 29.007-1-11 RECEIVER'S STUB Ashford Town of: Pay By: 01/31/2014 Bank Code 182 0.00 115.18 115.18 School: West Valley Central 02/28/2014 1.15 115.18 116.33 Property Address: Williams St TOTAL TAXES DUE 03/31/2014 2.30 115.18 117.48 \$115.18

Ulinger Matthew M 5363 Williams St West Valley, NY 14171



* For Fiscal Year 01/01/2014 to 12/31/2014

* Warrant Date 12/11/2013

Bill No. Sequence No.

001257

Page No. 1 of 1

1418

MAKE CHECKS PAYABLE TO:

Patricia R Dashnaw, Tax Coll PO Box 306

West Valley, NY 14171

716-942-6016 ext 8

TO PAY IN PERSON

Ashford Community Center 9377 Route 240 West Valley Jan Tu/Th 8-5 W 5-7 Sat 9-11 Feb Tu 8-2 Th 12-5

Mar Tu 8-2 Th 12-5

Ulinger Matthew M 5363 Williams St West Valley, NY 14171

SWIS S/B/L ADDRESS & LEGAL DESCRIPTION & CK DIGIT

29.007-1-12 042200

Address: 5363 Williams St

Town of: Ashford

West Valley Central School:

NYS Tax & Finance School District Code:

69,200

62.00

111.613

210 - 1 Family Res Roll Sect. 1 **Parcel Dimensions:** 100.00 X 159.00

Account No. 0818 **Bank Code** 182

Estimated State Aid:

CNTY 19,991,024

TOWN 144,476

PROPERTY TAXPAYER'S BILL OF RIGHTS

The Total Assessed Value of this property is:

The Uniform Percentage of Value used to establish assessments in your municipality was: The assessor estimates the Full Market Value of this property as of July 1, 2012 was:

If you feel your assessment is too high, you have the right to seek a reduction in the future. For further information, please talk to your assessor or go to www.cattco.org/real_property. Please note that the period for filing complaints

on the above assessment has passed.

Town Clerk/Tax Collector Office has been moved to the

Exemption	Value	Tax Purpose	Full Value Estimate	Exemption	Value	Tax Purpose	Full Value Estimate
Exchiption	v aruc	Tux Turpose	I dii value Estillate	Excliption	v aruc	Tax Turpose	Tull value Estillate

PROPERTY TAXES Taxing Purpose	<u> </u>	<u>Total Tax Levy</u>	% Change From <u>Prior Year</u>	Taxable Assessed Value or Units	Rates per \$1000 or per Unit	Tax Amount
County Tax - 2014		1,022,579	5.0	69,200.00	13.406789	927.75
Medicaid		600,078	-2.0	69,200.00	7.867488	544.43
Town Tax - 2014		414,872	36.5	69,200.00	5.419489	375.03
West Valley Fire	TOTAL	167,093	0.0	69,200.00	2.094571	144.94
West Valley Light	TOTAL	9,239	0.0	69,200.00	.743235	51.43
If 65 or over, and this is your primary residence, you may be						
eligible for a Sr. Citize	en exemption	. You must apply by 3/1.				
For more information	call your ass	essor at 716/942-6016				

Property description(s): 15 -05 -06

Front of the building. Please use front door.

Penaity/Interest	Amount	<u> 1 otai Due</u>
0.00	2,043.58	2,043.58
20.44	2,043.58	2,064.02
40.87	2,043.58	2,084.45
	20.44	0.00 2,043.58 20.44 2,043.58

TOTAL TAXES DUE

\$2,043.58

Apply For Third Party Notification By: 11/30/2014

CHECK BOX [] AND RETURN ENTIRE BILL FOR RECEIPT

Bill No. 001257 2014 TOWN & COUNTY TAXES 042200 29.007-1-12 RECEIVER'S STUB Ashford Town of: Pay By: 01/31/2014 Bank Code 182 0.00 2.043.58 2.043.58 School: West Valley Central 02/28/2014 20.44 2,043.58 2,064.02 Property Address: 5363 Williams St TOTAL TAXES DUE 03/31/2014 40.87 2,043.58 2,084.45 \$2,043.58

Ulinger Matthew M 5363 Williams St West Valley, NY 14171



* For Fiscal Year 01/01/2014 to 12/31/2014

* Warrant Date 12/11/2013

Bill No. Sequence No.

001336

Page No.

1419 1 of 1

MAKE CHECKS PAYABLE TO:

Patricia R Dashnaw, Tax Coll

PO Box 306

West Valley, NY 14171

716-942-6016 ext 8

TO PAY IN PERSON

Ashford Community Center 9377 Route 240 West Valley Jan Tu/Th 8-5 W 5-7 Sat 9-11

Feb Tu 8-2 Th 12-5 Mar Tu 8-2 Th 12-5

Wilkins Ronald M 9654 US Rte 219 West Valley, NY 14171

SWIS S/B/L ADDRESS & LEGAL DESCRIPTION & CK DIGIT

042200 19.004-1-12

Address: 9654 Us Rte 219

Town of: Ashford

School: West Valley Central

NYS Tax & Finance School District Code:

43,900

62.00

70,806

210 - 1 Family Res Roll Sect. 1

Parcel Acreage: 1.85 Account No. 0457 Bank Code 182

Estimated State Aid:

CNTY 19,991,024

TOWN 144,476

PROPERTY TAXPAYER'S BILL OF RIGHTS

The Total Assessed Value of this property is:

The Uniform Percentage of Value used to establish assessments in your municipality was:

The assessor estimates the Full Market Value of this property as of July 1, 2012 was:

If you feel your assessment is too high, you have the right to seek a reduction in the future. For further information, please talk to your assessor or go to www.cattco.org/real_property. Please note that the period for filing complaints on the above assessment has passed.

Exemption Value Tax Purpose Full Value Estimate **Exemption** Value Tax Purpose Full Value Estimate

PROPERTY TAXES Taxing Purpose	Total Tax Levy	% Change From Prior Year	Taxable Assessed Value or Units	Rates per \$1000 or per Unit	Tax Amount
					
County Tax - 2014	1,022,579	5.0	43,900.00	13.406789	588.56
Medicaid	600,078	-2.0	43,900.00	7.867488	345.38
Town Tax - 2014	414,872	36.5	43,900.00	5.419489	237.92
West Valley Fire TOTAL	167,093	0.0	43,900.00	2.094571	91.95
If 65 or over, and this is your prima	ary residence, you may be				
eligible for a Sr. Citizen exemption	You must apply by 3/1				

If 65 or over, and this is your primary residence, you may be eligible for a Sr. Citizen exemption. You must apply by 3/1. For more information, call your assessor at 716/942-6016 Town Clerk/Tax Collector Office has been moved to the Front of the building. Please use front door.

Property description(s): 63 05 06

PENALTY SCHEDULE	Penalty/Interest	Amount	Total Due	TOTAL TAVECDIE
Due By: 01/31/2014	0.00	1,263.81	1,263.81	TOTAL TAXES DUE
02/28/2014	12.64	1,263.81	1,276.45	
03/31/2014	25.28	1,263.81	1,289.09	

\$1,263.81

Apply For Third Party Notification By: 11/30/2014

Taxes paid by _____CA CF

CHECK BOX [] AND RETURN ENTIRE BILL FOR RECEIPT

Bill No. 001336 2014 TOWN & COUNTY TAXES 042200 RECEIVER'S STUB 19.004-1-12 Ashford Town of: Pay By: 01/31/2014 Bank Code 182 0.00 1.263.81 1.263.81 School: West Valley Central 02/28/2014 12.64 1,263.81 1,276.45 Property Address: 9654 Us Rte 219 TOTAL TAXES DUE 03/31/2014 25.28 1,263.81 1,289.09 \$1,263.81

Wilkins Ronald M 9654 US Rte 219 West Valley, NY 14171



* For Fiscal Year 01/01/2014 to 12/31/2014

* Warrant Date 12/11/2013

Bill No. Sequence No.

001400 1420

1 of 1

Page No.

MAKE CHECKS PAYABLE TO:

Patricia R Dashnaw, Tax Coll PO Box 306

West Valley, NY 14171

716-942-6016 ext 8

TO PAY IN PERSON

Ashford Community Center 9377 Route 240 West Valley Jan Tu/Th 8-5 W 5-7 Sat 9-11 Feb Tu 8-2 Th 12-5 Mar Tu 8-2 Th 12-5

Arrowhead Resources Grover Reifler 6763 Schwartz Rd West Valley, NY 14171

SWIS S/B/L ADDRESS & LEGAL DESCRIPTION & CK DIGIT

10.003-2-15.1/1 042200

Address: 11689 Blesy Town of: Ashford Griffith Institute School:

NYS Tax & Finance School District Code:

Roll Sect. 1 733 - Gas well

408

62.00

Parcel Acreage: 0.01 Account No.

Bank Code

Estimated State Aid:

CNTY 19,991,024

TOWN 144,476

PROPERTY TAXPAYER'S BILL OF RIGHTS

The Total Assessed Value of this property is:

The Uniform Percentage of Value used to establish assessments in your municipality was:

The assessor estimates the Full Market Value of this property as of July 1, 2012 was:

If you feel your assessment is too high, you have the right to seek a reduction in the future. For further information, please talk to your assessor or go to www.cattco.org/real_property. Please note that the period for filing complaints

on the above assessment has passed.

Town Clerk/Tax Collector Office has been moved to the

Front of the building. Please use front door.

Exemption	Value	Tax Purpose	Full Value Estimate	Exemption	Value	Tax Purpose	Full Value Estimate

PROPERTY TAXES Taxing Purpose		Total Tax Levy	% Change From <u>Prior Year</u>	Taxable Assessed Value or Units	Rates per \$1000 or per Unit	Tax Amount
County Tax - 2014		1,022,579	5.0	408.00	13.406789	5.47
Medicaid		600,078	-2.0	408.00	7.867488	3.21
Town Tax - 2014		414,872	36.5	408.00	5.419489	2.21
West Valley Fire	TOTAL	167,093	0.0	408.00	2.094571	0.85
If 65 or over, and this is	s your primar	y residence, you may be				
eligible for a Sr. Citizen exemption. You must apply by 3/1.						
For more information, c	call your asses	ssor at 716/942-6016				

Property description(s): NO	MCF 02,03,06,07	MCF 119	31-009	
PENALTY SCHEDULE	Penalty/Interest	Amount	Total Due	TO
Due By: 01/31/2014	0.00	11.74	11.74	TO
02/28/2014	0.12	11.74	11.86	
03/31/2014	0.23	11.74	11.97	

OTAL TAXES DUE

\$11.74

Apply For Third Party Notification By: 11/30/2014

CHECK BOX [] AND RETURN ENTIRE BILL FOR RECEIPT

Bill No. 001400 2014 TOWN & COUNTY TAXES 042200 10.003-2-15.1/1 RECEIVER'S STUB Ashford Town of: 11.74 Bank Code Pay By: 01/31/2014 0.00 11.74 School: Griffith Institute 02/28/2014 0.12 11.74 11.86 TOTAL TAXES DUE Property Address: 11689 Blesy 03/31/2014 11.74 11.97 0.23 \$11.74

Arrowhead Resources Grover Reifler 6763 Schwartz Rd West Valley, NY 14171



* For Fiscal Year 01/01/2014 to 12/31/2014

* Warrant Date 12/11/2013

Bill No. Sequence No.

001401 1421

Page No.

1421 1 of 1

MAKE CHECKS PAYABLE TO:

Patricia R Dashnaw, Tax Coll PO Box 306

West Valley, NY 14171

716-942-6016 ext 8

TO PAY IN PERSON

Ashford Community Center 9377 Route 240 West Valley Jan Tu/Th 8-5 W 5-7 Sat 9-11

Feb Tu 8-2 Th 12-5 Mar Tu 8-2 Th 12-5

Arrowhead Resources Grover Reifler 6763 Swartz Rd West Valley, NY 14171 SWIS S/B/L ADDRESS & LEGAL DESCRIPTION & CK DIGIT

042200 10.003-2-22./1

Address: 12475 Schichtel #1

Town of: Ashford **School:** Griffith Institute

NYS Tax & Finance School District Code:

733 - Gas well **Roll Sect.** 1

257

415

62.00

Parcel Acreage: 0.01 Account No. 1194

Bank Code

Estimated State Aid:

CNTY 19,991,024

TOWN 144,476

PROPERTY TAXPAYER'S BILL OF RIGHTS

The Total Assessed Value of this property is:

Front of the building. Please use front door.

The **Uniform Percentage of Value** used to establish assessments in your municipality was:

The assessor estimates the $\,$ Full Market Value of this property as of July 1, 2012 was:

If you feel your assessment is too high, you have the right to seek a reduction in the future. For further information, please talk to your assessor or go to www.cattco.org/real_property. Please note that the period for filing complaints on the above assessment has passed.

Exemption Value Tax Purpose Full Value Estimate Exemption Value Tax Purpose Full Value Estimate

PROPERTY TAXES		% Change From	Taxable Assessed Value or Units	Rates per \$1000	
Taxing Purpose	Total Tax Levy	Prior Year		or per Unit	Tax Amount
County Tax - 2014	1,022,579	5.0	257.00	13.406789	3.45
Medicaid	600,078	-2.0	257.00	7.867488	2.02
Town Tax - 2014	414,872	36.5	257.00	5.419489	1.39
West Valley Fire TO	TAL 167,093	0.0	257.00	2.094571	0.54
If 65 or over, and this is yo	ur primary residence, you may be				
eligible for a Sr. Citizen ex	emption. You must apply by 3/1.				
For more information, call	your assessor at 716/942-6016				
Town Clerk/Tax Collector	Office has been moved to the				

Property description(s): NO PENALTY SCHEDULE	MCF 06,07 Penalty/Interest	MCF 92 Amount	31-009 Total Due		Φ= 40
Due By: 01/31/2014	0.00	7.40	7.40	TOTAL TAXES DUE	\$7.40
02/28/2014	0.07	7.40	7.47		
03/31/2014	0.15	7.40	7.55		

Apply For Third Party Notification By: 11/30/2014

Taxes paid by_____CA_CH

CHECK BOX [] AND RETURN ENTIRE BILL FOR RECEIPT

Bill No. 001401 2014 TOWN & COUNTY TAXES 042200 RECEIVER'S STUB 10.003-2-22./1 Ashford Town of: 7.40 Bank Code Pay By: 01/31/2014 0.00 7.40 School: Griffith Institute 02/28/2014 0.07 7.40 7.47 Property Address: TOTAL TAXES DUE 12475 Schichtel #1 03/31/2014 7.40 7.55 0.15 \$7.40

Arrowhead Resources Grover Reifler 6763 Swartz Rd West Valley, NY 14171



* For Fiscal Year 01/01/2014 to 12/31/2014

* Warrant Date 12/11/2013

Bill No. Sequence No.

001402

Page No. 1 of 1

1422

MAKE CHECKS PAYABLE TO:

Patricia R Dashnaw, Tax Coll

PO Box 306

716-942-6016 ext 8

West Valley, NY 14171

TO PAY IN PERSON

Ashford Community Center 9377 Route 240 West Valley Jan Tu/Th 8-5 W 5-7 Sat 9-11

Feb Tu 8-2 Th 12-5 Mar Tu 8-2 Th 12-5

Arrowhead Resources Grover Reifler 6763 Schwartz Rd West Valley, NY 14171 SWIS S/B/L ADDRESS & LEGAL DESCRIPTION & CK DIGIT

10.004-1-2./1 042200

Address: 11723 Kelview #1

Town of: Ashford

Griffith Institute School:

NYS Tax & Finance School District Code:

733 - Gas well Roll Sect. 1 Parcel Acreage: 0.01

7,324

62.00

11.813

Account No.

Bank Code

CNTY 19,991,024 **Estimated State Aid:**

TOWN 144,476

PROPERTY TAXPAYER'S BILL OF RIGHTS

The Total Assessed Value of this property is:

The Uniform Percentage of Value used to establish assessments in your municipality was:

The assessor estimates the Full Market Value of this property as of July 1, 2012 was:

If you feel your assessment is too high, you have the right to seek a reduction in the future. For further information, please talk to your assessor or go to www.cattco.org/real_property. Please note that the period for filing complaints on the above assessment has passed.

For more information, call your assessor at 716/942-6016 Town Clerk/Tax Collector Office has been moved to the

Front of the building. Please use front door.

Value Tax Purpose Full Value Estimate Value Exemption Exemption Tax Purpose Full Value Estimate

PROPERTY TAXES			% Change From	Taxable Assessed Value or Units	Rates per_\$1000			
Taxing Purpose		Total Tax Levy	Prior Year		<u>or per Unit</u>	Tax Amount		
County Tax - 2014		1,022,579	5.0	7,324.00	13.406789	98.19		
Medicaid		600,078	-2.0	7,324.00	7.867488	57.62		
Town Tax - 2014		414,872	36.5	7,324.00	5.419489	39.69		
West Valley Fire	TOTAL	167,093	0.0	7,324.00	2.094571	15.34		
If 65 or over, and this is your primary residence, you may be								
eligible for a Sr. Citizen exemption. You must apply by 3/1.								

31-009 Property description(s): MCF 371

PENALTY SCHEDULE	Penalty/Interest	Amount	Total Due
Due By: 01/31/2014	0.00	210.84	210.84
02/28/2014	2.11	210.84	212.95
03/31/2014	4.22	210.84	215.06

TOTAL TAXES DUE

\$210.84

Apply For Third Party Notification By: 11/30/2014

CHECK BOX [] AND RETURN ENTIRE BILL FOR RECEIPT

Bill No. 001402 2014 TOWN & COUNTY TAXES 042200 10.004-1-2./1 RECEIVER'S STUB Ashford Town of: Pay By: 01/31/2014 **Bank Code** 0.00 210.84 210.84 School: Griffith Institute 02/28/2014 2.11 210.84 212.95 11723 Kelview #1 Property Address: TOTAL TAXES DUE 03/31/2014 4.22 210.84 215.06 \$210.84

Arrowhead Resources Grover Reifler 6763 Schwartz Rd West Valley, NY 14171



* For Fiscal Year 01/01/2014 to 12/31/2014

* Warrant Date 12/11/2013

Bill No. Sequence No.

001410 1423

Page No. 1 of 1

MAKE CHECKS PAYABLE TO:

Patricia R Dashnaw, Tax Coll PO Box 306

West Valley, NY 14171

716-942-6016 ext 8

Ashford Community Center 9377 Route 240 West Valley Jan Tu/Th 8-5 W 5-7 Sat 9-11 Feb Tu 8-2 Th 12-5

TO PAY IN PERSON

Mar Tu 8-2 Th 12-5

Hebdon Charles

6028 Beavers Meadow Rd West Valley, NY 14171

SWIS S/B/L ADDRESS & LEGAL DESCRIPTION & CK DIGIT

28.002-2-25.1/1 042200

Address: Hebdon #1 Town of: Ashford

West Valley Central School:

NYS Tax & Finance School District Code:

733 - Gas well Roll Sect. 1

Parcel Acreage: 0.01

Account No. 1286

Bank Code

CNTY 19,991,024 **Estimated State Aid:** 0

62.00

TOWN 144,476

PROPERTY TAXPAYER'S BILL OF RIGHTS The Total Assessed Value of this property is:

The Uniform Percentage of Value used to establish assessments in your municipality was: The assessor estimates the Full Market Value of this property as of July 1, 2012 was:

If you feel your assessment is too high, you have the right to seek a reduction in the future. For further information, please talk to your assessor or go to www.cattco.org/real_property. Please note that the period for filing complaints on the above assessment has passed.

Value Tax Purpose Full Value Estimate Value Exemption Exemption Tax Purpose Full Value Estimate

PROPERTY TAXES <u>Taxing Purpose</u>	Total Tax Levy	% Change From <u>Prior Year</u>	Taxable Assessed Value or Units	Rates per \$1000 or per Unit	Tax Amount		
County Tax - 2014	1,022,579	5.0	0.00	13.406789	0.00		
Medicaid	600,078	-2.0	0.00	7.867488	0.00		
Town Tax - 2014	414,872	36.5	0.00	5.419489	0.00		
West Valley Fire TOTAL	167,093	0.0	0.00	2.094571	0.00		
If 65 or over, and this is your prin	nary residence, you may be						
eligible for a Sr. Citizen exemption	on. You must apply by 3/1.						
For more information, call your assessor at 716/942-6016							
Town Clerk/Tax Collector Office	has been moved to the						

Property description(s): 21809

Front of the building. Please use front door.

MCF 0

31-009

PENALTY SCHEDULE Penalty/Interest Due By:

Amount **Total Due**

TOTAL TAXES DUE

\$0.00

Apply For Third Party Notification By: 11/30/2014

CHECK BOX [] AND RETURN ENTIRE BILL FOR RECEIPT

2014 TOWN & COUNTY TAXES RECEIVER'S STUB

Town of:

Ashford

West Valley Central

School: Property Address: Hebdon #1 Pay By:

Bill No. 001410 042200 28.002-2-25.1/1

Bank Code

TOTAL TAXES DUE

\$0.00

Hebdon Charles 6028 Beavers Meadow Rd West Valley, NY 14171



* For Fiscal Year 01/01/2014 to 12/31/2014

* Warrant Date 12/11/2013

Bill No. Sequence No.

001411 1424

Page No. 1 of 1

MAKE CHECKS PAYABLE TO:

Patricia R Dashnaw, Tax Coll PO Box 306

West Valley, NY 14171

716-942-6016 ext 8

TO PAY IN PERSON

Ashford Community Center 9377 Route 240 West Valley Jan Tu/Th 8-5 W 5-7 Sat 9-11

Feb Tu 8-2 Th 12-5 Mar Tu 8-2 Th 12-5

Somerset Production Co LLC

338 Harris Hill Rd Williamsville, NY 14221 SWIS S/B/L ADDRESS & LEGAL DESCRIPTION & CK DIGIT

3.004-2-1./1 042200 Address: Watson Rd Town of: Ashford

Griffith Institute School:

NYS Tax & Finance School District Code:

733 - Gas well Roll Sect. 1

Parcel Acreage: Account No.

Bank Code

CNTY 19,991,024

TOWN 144,476

PROPERTY TAXPAYER'S BILL OF RIGHTS

The Total Assessed Value of this property is:

The Uniform Percentage of Value used to establish assessments in your municipality was:

The assessor estimates the Full Market Value of this property as of July 1, 2012 was:

If you feel your assessment is too high, you have the right to seek a reduction in the future. For further information,

on the above assessment has passed.

Estimated State Aid:

62.00

2,661

1.650

0.00

please talk to your assessor or go to www.cattco.org/real_property. Please note that the period for filing complaints

Exemption	<u>Value</u>	Tax Purpose	Full Value Estimate	Exemption	Value	Tax Purpose	Full Value Estimate

PROPERTY TAXES		% Change From	Taxable Assessed Value or Units	Rates per \$1000		
Taxing Purpose	Total Tax Levy	Prior Year	Tunuse Tablessed Value of Chills	or per Unit	Tax Amount	
County Tax - 2014	1,022,579	5.0	1,650.00	13.406789	22.12	
Medicaid	600,078	-2.0	1,650.00	7.867488	12.98	
Town Tax - 2014	414,872	36.5	1,650.00	5.419489	8.94	
If 65 or over, and this is your pri	mary residence, you may be					
eligible for a Sr. Citizen exempti	ion. You must apply by 3/1.					
For more information, call your	assessor at 716/942-6016					
Town Clerk/Tax Collector Office has been moved to the						
Front of the building. Please use	front door.					

Property description(s): 25133-01 Ashford Properties 1A

Penalty/Interest	<u>Amount</u>	Total Due
0.00	44.04	44.04
0.44	44.04	44.48
0.88	44.04	44.92
	0.00 0.44	0.00 44.04 0.44 44.04

TOTAL TAXES DUE

\$44.04

Apply For Third Party Notification By: 11/30/2014

CHECK BOX [] AND RETURN ENTIRE BILL FOR RECEIPT

Bill No. 001411 2014 TOWN & COUNTY TAXES 042200 RECEIVER'S STUB 3.004-2-1./1 Ashford Town of: 44.04 Bank Code Pay By: 01/31/2014 0.00 44.04 Griffith Institute School: 02/28/2014 0.44 44.04 44.48 TOTAL TAXES DUE Property Address: Watson Rd 03/31/2014 0.88 44.04 44.92 \$44.04

Somerset Production Co LLC 338 Harris Hill Rd Williamsville, NY 14221



* For Fiscal Year 01/01/2014 to 12/31/2014

* Warrant Date 12/11/2013

Bill No. Sequence No.

001392

Page No.

1425 1 of 1

MAKE CHECKS PAYABLE TO:

Patricia R Dashnaw, Tax Coll

PO Box 306

West Valley, NY 14171

716-942-6016 ext 8

TO PAY IN PERSON

Ashford Community Center 9377 Route 240 West Valley Jan Tu/Th 8-5 W 5-7 Sat 9-11 Feb Tu 8-2 Th 12-5 Mar Tu 8-2 Th 12-5

A J Lease 652 Derrick Rd Bradford, PA 16701

SWIS S/B/L ADDRESS & LEGAL DESCRIPTION & CK DIGIT

19.002-1-22./1 042200 Address: 20787 Rachic #1

Town of: Ashford

Griffith Institute School:

NYS Tax & Finance School District Code:

733 - Gas well Roll Sect. 1

4,470

62.00

7.210

Parcel Acreage: 0.01 Account No. 1227 **Bank Code** C

Estimated State Aid:

CNTY 19,991,024

TOWN 144,476

PROPERTY TAXPAYER'S BILL OF RIGHTS

The Total Assessed Value of this property is:

The Uniform Percentage of Value used to establish assessments in your municipality was:

The assessor estimates the Full Market Value of this property as of July 1, 2012 was:

If you feel your assessment is too high, you have the right to seek a reduction in the future. For further information, please talk to your assessor or go to www.cattco.org/real_property. Please note that the period for filing complaints

on the above assessment has passed. Value Tax Purpose Full Value Estimate Value Exemption Exemption Tax Purpose Full Value Estimate

PROPERTY TAXES Taxing Purpose		Total Tax Levy	% Change From <u>Prior Year</u>	Taxable Assessed Value or Units	Rates per \$1000 or per Unit	Tax Amount		
County Tax - 2014		1,022,579	5.0	4,470.00	13.406789	59.93		
Medicaid		600,078	-2.0	4,470.00	7.867488	35.17		
Town Tax - 2014		414,872	36.5	4,470.00	5.419489	24.23		
West Valley Fire T	ΓΟΤΑL	167,093	0.0	4,470.00	2.094571	9.36		
If 65 or over, and this is	If 65 or over, and this is your primary residence, you may be							
eligible for a Sr. Citizen exemption. You must apply by 3/1.								
For more information, call your assessor at 716/942-6016								

Property description(s): MCF 0

Front of the building. Please use front door.

Town Clerk/Tax Collector Office has been moved to the

Penaity/Interest	Amount	<u> 1 otal Due</u>
0.00	128.69	128.69
1.29	128.69	129.98
2.57	128.69	131.26
	0.00 1.29	0.00 128.69 1.29 128.69

TOTAL TAXES DUE

\$128.69

Apply For Third Party Notification By: 11/30/2014

CHECK BOX [] AND RETURN ENTIRE BILL FOR RECEIPT

Bill No. 001392 2014 TOWN & COUNTY TAXES 042200 19.002-1-22./1 RECEIVER'S STUB Ashford Town of: Pay By: 01/31/2014 Bank Code C 0.00 128.69 128.69 School: Griffith Institute 02/28/2014 1.29 128.69 129.98 Property Address: 20787 Rachic #1 TOTAL TAXES DUE 03/31/2014 2.57 128.69 131.26 \$128.69

A J Lease 652 Derrick Rd Bradford, PA 16701



* For Fiscal Year 01/01/2014 to 12/31/2014

* Warrant Date 12/11/2013

Bill No. Sequence No.

001393 1426

Roll Sect. 1

Page No. 1 of 1

MAKE CHECKS PAYABLE TO:

Patricia R Dashnaw, Tax Coll

PO Box 306 West Valley, NY 14171

716-942-6016 ext 8

TO PAY IN PERSON

Ashford Community Center 9377 Route 240 West Valley Jan Tu/Th 8-5 W 5-7 Sat 9-11

Feb Tu 8-2 Th 12-5 Mar Tu 8-2 Th 12-5

A J Lease 652 Derrick Rd Bradford, PA 16701

SWIS S/B/L ADDRESS & LEGAL DESCRIPTION & CK DIGIT

19.002-1-22./2 042200 Address: 21786 Rachic #2

Town of: Ashford

733 - Gas well

Griffith Institute School:

NYS Tax & Finance School District Code:

12,410

62.00

20.016

Parcel Acreage: 0.01 Account No. 1282 **Bank Code** C

Estimated State Aid:

CNTY 19,991,024

TOWN 144,476

PROPERTY TAXPAYER'S BILL OF RIGHTS

The Total Assessed Value of this property is:

The Uniform Percentage of Value used to establish assessments in your municipality was: The assessor estimates the Full Market Value of this property as of July 1, 2012 was:

If you feel your assessment is too high, you have the right to seek a reduction in the future. For further information, please talk to your assessor or go to www.cattco.org/real_property. Please note that the period for filing complaints

on the above assessment has passed.

Exemption	Value	Tax Purpose	Full Value Estimate	Exemption	Value	Tax Purpose	Full Value Estimate
Exchiption	v aruc	Tux Turpose	I dii value Estillate	Excliption	v aruc	Tax Turpose	Tull value Estillate

PROPERTY TAXES Taxing Purpose		Γotal Tax Levy	% Change From <u>Prior Year</u>	Taxable Assessed Value or Units	Rates per \$1000 or per Unit	Tax Amount				
County Tax - 2014		1,022,579	5.0	12,410.00	13.406789	166.38				
Medicaid		600,078	-2.0	12,410.00	7.867488	97.64				
Town Tax - 2014		414,872	36.5	12,410.00	5.419489	67.26				
West Valley Fire T	TOTAL	167,093	0.0	12,410.00	2.094571	25.99				
If 65 or over, and this is your primary residence, you may be										
eligible for a Sr. Citizen exemption. You must apply by 3/1.										
For more information, ca	For more information, call your assessor at 716/942-6016									

Property description(s): MCF 144

Town Clerk/Tax Collector Office has been moved to the

Front of the building. Please use front door.

Penalty/Interest	<u>Amount</u>	Total Due
0.00	357.27	357.27
3.57	357.27	360.84
7.15	357.27	364.42
	0.00 3.57	0.00 357.27 3.57 357.27

TOTAL TAXES DUE

\$357.27

Apply For Third Party Notification By: 11/30/2014

CHECK BOX [] AND RETURN ENTIRE BILL FOR RECEIPT

Bill No. 001393 2014 TOWN & COUNTY TAXES 042200 19.002-1-22./2 RECEIVER'S STUB Ashford Town of: Pay By: 01/31/2014 Bank Code \mathbf{C} 0.00 357.27 357.27 School: Griffith Institute 02/28/2014 3.57 357.27 360.84 TOTAL TAXES DUE Property Address: 21786 Rachic #2 03/31/2014 7.15 364.42 357.27 \$357.27

A J Lease 652 Derrick Rd Bradford, PA 16701



* For Fiscal Year 01/01/2014 to 12/31/2014

* Warrant Date 12/11/2013

Bill No. Sequence No.

001394

1427

Page No. 1 of 1

MAKE CHECKS PAYABLE TO:

Patricia R Dashnaw, Tax Coll PO Box 306

West Valley, NY 14171 716-942-6016 ext 8

Ashford Community Center 9377 Route 240 West Valley Jan Tu/Th 8-5 W 5-7 Sat 9-11 Feb Tu 8-2 Th 12-5

TO PAY IN PERSON

Mar Tu 8-2 Th 12-5

A J Lease 652 Derrick Rd Bradford, PA 16701

SWIS S/B/L ADDRESS & LEGAL DESCRIPTION & CK DIGIT

20.003-1-23.1/1 042200

Address: 20899 L Fuchs #1

Town of: Ashford

West Valley Central School:

NYS Tax & Finance School District Code:

733 - Gas well Roll Sect. 1

551

889

62.00

Parcel Acreage: 0.01 Account No. 1232 **Bank Code** C

Estimated State Aid:

CNTY 19,991,024

TOWN 144,476

PROPERTY TAXPAYER'S BILL OF RIGHTS

The Total Assessed Value of this property is:

The Uniform Percentage of Value used to establish assessments in your municipality was:

The assessor estimates the Full Market Value of this property as of July 1, 2012 was:

If you feel your assessment is too high, you have the right to seek a reduction in the future. For further information, please talk to your assessor or go to www.cattco.org/real_property. Please note that the period for filing complaints

on the above assessment has passed.

Value Tax Purpose Full Value Estimate Value Exemption Exemption Tax Purpose Full Value Estimate

PROPERTY TAXES	m . 1 m . T	% Change From	Taxable Assessed Value or Units	Rates per \$1000	T		
Taxing Purpose	Total Tax Levy	<u>Prior Year</u>		<u>or per Unit</u>	Tax Amount		
County Tax - 2014	1,022,579	5.0	551.00	13.406789	7.39		
Medicaid	600,078	-2.0	551.00	7.867488	4.33		
Town Tax - 2014	414,872	36.5	551.00	5.419489	2.99		
School Relevy					23.35		
West Valley Fire TOTAL	L 167,093	0.0	551.00	2.094571	1.15		
If 65 or over, and this is your primary residence, you may be							
eligible for a Sr. Citizen exemption. You must apply by 3/1.							
For more information, call you	r assessor at 716/942-6016						

Property description(s): MCF 1056

Town Clerk/Tax Collector Office has been moved to the

Front of the building. Please use front door.

PENALTY	SCHEDULE	Penaity/Interest	Amount	Total Due
Due By:	01/31/2014	0.00	39.21	39.21
	02/28/2014	0.39	39.21	39.60
	03/31/2014	0.78	39.21	39.99

TOTAL TAXES DUE

\$39.21

Apply For Third Party Notification By: 11/30/2014

CHECK BOX [] AND RETURN ENTIRE BILL FOR RECEIPT

Bill No. 2014 TOWN & COUNTY TAXES 001394 042200 20.003-1-23.1/1 RECEIVER'S STUB Ashford Town of: Pay By: 01/31/2014 Bank Code C 0.00 39.21 39.21 School: West Valley Central 02/28/2014 0.39 39.21 39.60 TOTAL TAXES DUE Property Address: 20899 L Fuchs #1 03/31/2014 0.78 39.21 39.99 \$39.21

A J Lease 652 Derrick Rd Bradford, PA 16701



* For Fiscal Year 01/01/2014 to 12/31/2014

* Warrant Date 12/11/2013

Bill No. Sequence No.

001395 1428

Page No. 1 of 1

MAKE CHECKS PAYABLE TO:

Patricia R Dashnaw, Tax Coll PO Box 306

West Valley, NY 14171

716-942-6016 ext 8

TO PAY IN PERSON

Ashford Community Center 9377 Route 240 West Valley Jan Tu/Th 8-5 W 5-7 Sat 9-11

Feb Tu 8-2 Th 12-5 Mar Tu 8-2 Th 12-5

A J Lease 652 Derrick Rd

Bradford, PA 16701-3415

SWIS S/B/L ADDRESS & LEGAL DESCRIPTION & CK DIGIT

29.001-2-4./1 042200

Address: 21174 Ashford Hollow Rd

Town of: Ashford

West Valley Central School:

NYS Tax & Finance School District Code:

733 - Gas well Roll Sect. 1

0

62.00

Parcel Acreage: 0.00 Account No. 1468 **Bank Code** \mathbf{C}

Estimated State Aid:

CNTY 19,991,024

TOWN 144,476

PROPERTY TAXPAYER'S BILL OF RIGHTS

The Total Assessed Value of this property is:

The Uniform Percentage of Value used to establish assessments in your municipality was: The assessor estimates the Full Market Value of this property as of July 1, 2012 was:

If you feel your assessment is too high, you have the right to seek a reduction in the future. For further information, please talk to your assessor or go to www.cattco.org/real_property. Please note that the period for filing complaints

on the above assessment has passed.

Value Tax Purpose Full Value Estimate Value Exemption Exemption Tax Purpose Full Value Estimate

PROPERTY TAXES Taxing Purpose	Total Tax Levy	% Change From <u>Prior Year</u>	Taxable Assessed Value or Units	Rates per \$1000 or per Unit	Tax Amount
County Tax - 2014	1,022,579	5.0	0.00	13.406789	0.00
Medicaid	600,078	-2.0	0.00	7.867488	0.00
Town Tax - 2014	414,872	36.5	0.00	5.419489	0.00
West Valley Fire TOTAL	167,093	0.0	0.00	2.094571	0.00
If 65 or over, and this is your pri	mary residence, you may be				
eligible for a Sr. Citizen exempt	ion. You must apply by 3/1.				
For more information, call your	assassar at 716/042 6016				

For more information, call your assessor at 716/942-6016 Town Clerk/Tax Collector Office has been moved to the Front of the building. Please use front door.

Property description(s): NO MCF 02,03,08,09,10 PENALTY SCHEDULE Penalty/Interest

Due By:

SCHUMACHER #1

Amount

Total Due

TOTAL TAXES DUE

\$0.00

Apply For Third Party Notification By: 11/30/2014

CHECK BOX [] AND RETURN ENTIRE BILL FOR RECEIPT

2014 TOWN & COUNTY TAXES RECEIVER'S STUB

Ashford Town of: School: West Valley Central

Property Address: 21174 Ashford Hollow Rd

Pay By:

Bill No. 001395 042200 29.001-2-4./1

Bank Code C

TOTAL TAXES DUE

\$0.00

A J Lease 652 Derrick Rd Bradford, PA 16701-3415



* For Fiscal Year 01/01/2014 to 12/31/2014

* Warrant Date 12/11/2013

Bill No. Sequence No.

001396 1429

Page No. 1 of 1

MAKE CHECKS PAYABLE TO:

Patricia R Dashnaw, Tax Coll PO Box 306

West Valley, NY 14171

716-942-6016 ext 8

TO PAY IN PERSON

Ashford Community Center 9377 Route 240 West Valley Jan Tu/Th 8-5 W 5-7 Sat 9-11 Feb Tu 8-2 Th 12-5 Mar Tu 8-2 Th 12-5

A J Lease Account 652 Derrick Rd Bradford, PA 16701

SWIS S/B/L ADDRESS & LEGAL DESCRIPTION & CK DIGIT

19.004-1-5./1 042200

Address: 20755 Dutch Hill #1

Town of: Ashford

West Valley Central School:

NYS Tax & Finance School District Code:

33.232

62.00

53,600

731 - Oil-natural Roll Sect. 1

Parcel Acreage: 0.01 Account No. 1258 **Bank Code** C

Estimated State Aid:

CNTY 19,991,024

TOWN 144,476

PROPERTY TAXPAYER'S BILL OF RIGHTS

The Total Assessed Value of this property is:

The Uniform Percentage of Value used to establish assessments in your municipality was: The assessor estimates the Full Market Value of this property as of July 1, 2012 was:

If you feel your assessment is too high, you have the right to seek a reduction in the future. For further information, please talk to your assessor or go to www.cattco.org/real_property. Please note that the period for filing complaints on the above assessment has passed.

Exemption	Value	Tax Purpose	Full Value Estimate	<u>Exemption</u>	Value	Tax Purpose	Full Value Estimate
-----------	-------	-------------	---------------------	------------------	-------	-------------	---------------------

PROPERTY TAXES Taxing Purpose	Total Tax Levy	% Change From Prior Year	Taxable Assessed Value or Units	Rates per \$1000 or per Unit	Tax Amount	
County Tax - 2014	1.022.579	5.0	33,232.00	13.406789	445.53	
Medicaid	600,078	-2.0	33,232.00	7.867488	261.45	
Town Tax - 2014	414,872	36.5	33,232.00	5.419489	180.10	
School Relevy					1,407.80	
West Valley Fire TO	TAL 167,093	0.0	33,232.00	2.094571	69.61	
If 65 or over, and this is yo	our primary residence, you may be					
eligible for a Sr. Citizen ex	temption. You must apply by 3/1.					
For more information, call	For more information, call your assessor at 716/942-6016					
Town Clerk/Tax Collector Office has been moved to the						
Front of the building. Pleas	se use front door.					

Property description(s): SCHUMACHER MCF 2086 BBLS 1767

Penalty/Interest	<u>Amount</u>	Total Due
0.00	2,364.49	2,364.49
23.64	2,364.49	2,388.13
47.29	2,364.49	2,411.78
	0.00 23.64	0.00 2,364.49 23.64 2,364.49

TOTAL TAXES DUE

\$2,364.49

Apply For Third Party Notification By: 11/30/2014

CHECK BOX [] AND RETURN ENTIRE BILL FOR RECEIPT

Bill No. 001396 2014 TOWN & COUNTY TAXES 042200 19.004-1-5./1 RECEIVER'S STUB Ashford Town of: Pay By: 01/31/2014 Bank Code C 0.00 2,364,49 2,364.49 School: West Valley Central 02/28/2014 23.64 2,364.49 2,388.13 Property Address: 20755 Dutch Hill #1 TOTAL TAXES DUE 03/31/2014 47.29 2,364.49 2,411.78 \$2,364.49

A J Lease Account 652 Derrick Rd Bradford, PA 16701



* For Fiscal Year 01/01/2014 to 12/31/2014

* Warrant Date 12/11/2013

Bill No. Sequence No.

001397 1430

Page No. 1 of 1

MAKE CHECKS PAYABLE TO:

Patricia R Dashnaw, Tax Coll PO Box 306

716-942-6016 ext 8

West Valley, NY 14171

TO PAY IN PERSON

Ashford Community Center 9377 Route 240 West Valley Jan Tu/Th 8-5 W 5-7 Sat 9-11 Feb Tu 8-2 Th 12-5 Mar Tu 8-2 Th 12-5

A J Lease Account 652 Derrick Rd

Bradford, PA 16701-3415

SWIS S/B/L ADDRESS & LEGAL DESCRIPTION & CK DIGIT

19.004-1-6./1 042200

Address: 22604 Dutch Hill Rd

Town of: Ashford

School: West Valley Central

NYS Tax & Finance School District Code:

11.295

62.00

18.218

733 - Gas well Roll Sect. 1

Parcel Acreage: 0.00 Account No. 1464 **Bank Code** C

Estimated State Aid:

CNTY 19,991,024

TOWN 144,476

PROPERTY TAXPAYER'S BILL OF RIGHTS

The Total Assessed Value of this property is:

The Uniform Percentage of Value used to establish assessments in your municipality was: The assessor estimates the Full Market Value of this property as of July 1, 2012 was:

If you feel your assessment is too high, you have the right to seek a reduction in the future. For further information, please talk to your assessor or go to www.cattco.org/real_property. Please note that the period for filing complaints

on the above assessment has passed.

Exemption	Value Tax Purpose	Full Value Estimate	Exemption	Value	Tax Purpose	Full Value Estimate

PROPERTY TAXES		% Change From	Taxable Assessed Value or Units	Rates per \$1000		
Taxing Purpose	Total Tax Levy	Prior Year		or per Unit	Tax Amount	
County Tax - 2014	1,022,579	5.0	11,295.00	13.406789	151.43	
Medicaid	600,078	-2.0	11,295.00	7.867488	88.86	
Town Tax - 2014	414,872	36.5	11,295.00	5.419489	61.21	
School Relevy					478.48	
West Valley Fire	TOTAL 167,093	0.0	11,295.00	2.094571	23.66	
If 65 or over, and this i	s your primary residence, you may be					
eligible for a Sr. Citize	n exemption. You must apply by 3/1.					
For more information,	call your assessor at 716/942-6016					
Town Clerk/Tax Collector Office has been moved to the						
Front of the building. I	Please use front door.					

Property description(s): D HAURI ET AL #1		MCF 1115	31-009	
PENALTY SCHEDULE	Penalty/Interest	Amount	Total Due	
Due By: 01/31/2014	0.00	803.64	803.64	
02/28/2014	8.04	803.64	811.68	
03/31/2014	16.07	803.64	819.71	

TOTAL TAXES DUE

\$803.64

Apply For Third Party Notification By: 11/30/2014

CHECK BOX [] AND RETURN ENTIRE BILL FOR RECEIPT

Bill No. 001397 2014 TOWN & COUNTY TAXES 042200 19.004-1-6./1 RECEIVER'S STUB Ashford Town of: 803.64 Bank Code Pay By: 01/31/2014 C 0.00 803.64 School: West Valley Central 02/28/2014 8.04 803.64 811.68 Property Address: 22604 Dutch Hill Rd TOTAL TAXES DUE 03/31/2014 803.64 819.71 16.07 \$803.64

A J Lease Account 652 Derrick Rd Bradford, PA 16701-3415



* For Fiscal Year 01/01/2014 to 12/31/2014

* Warrant Date 12/11/2013

Bill No. Sequence No.

001398

Page No.

1431 1 of 1

MAKE CHECKS PAYABLE TO:

Patricia R Dashnaw, Tax Coll PO Box 306

West Valley, NY 14171

716-942-6016 ext 8

Ashford Community Center 9377 Route 240 West Valley Jan Tu/Th 8-5 W 5-7 Sat 9-11 Feb Tu 8-2 Th 12-5

TO PAY IN PERSON

Mar Tu 8-2 Th 12-5

A J Lease Account 652 Derrick Rd

Bradford, PA 16701-3415

SWIS S/B/L ADDRESS & LEGAL DESCRIPTION & CK DIGIT

19.004-2-5.1/2 042200

Address: 22593 Dutch Hill Rd

Town of: Ashford

West Valley Central School:

NYS Tax & Finance School District Code:

1.985

62.00

3,202

Roll Sect. 1 733 - Gas well

Parcel Acreage: 0.00 Account No. 1465 **Bank Code** C

Estimated State Aid:

CNTY 19,991,024

TOWN 144,476

PROPERTY TAXPAYER'S BILL OF RIGHTS

The Total Assessed Value of this property is:

The Uniform Percentage of Value used to establish assessments in your municipality was:

The assessor estimates the Full Market Value of this property as of July 1, 2012 was:

If you feel your assessment is too high, you have the right to seek a reduction in the future. For further information, please talk to your assessor or go to www.cattco.org/real_property. Please note that the period for filing complaints

on the above assessment has passed.

Exemption	Value	Tax Purpose	Full Value Estimate	Exemption	Value	Tax Purpose	Full Value Estimate
Exchiption	v aruc	Tux Turpose	I dii value Estillate	Excliption	v aruc	Tax Turpose	Tull value Estillate

PROPERTY TAXES <u>Taxing Purpose</u>	Total Tax Levy	% Change From <u>Prior Year</u>	Taxable Assessed Value or Units	Rates per \$1000 or per Unit	Tax Amount
County Tax - 2014	1,022,579	5.0	1,985.00	13.406789	26.61
Medicaid	600,078	-2.0	1,985.00	7.867488	15.62
Town Tax - 2014	414,872	36.5	1,985.00	5.419489	10.76
School Relevy					84.09
West Valley Fire TO	TAL 167,093	0.0	1,985.00	2.094571	4.16
If 65 or over, and this is yo	our primary residence, you may be				
eligible for a Sr. Citizen ex	temption. You must apply by 3/1.				
For more information, call	your assessor at 716/942-6016				
Town Clerk/Tax Collector	Office has been moved to the				
Front of the building. Pleas	se use front door.				

NAGEL #1 Property description(s): MCF 1228

PENALTY SCHEDULE	Penalty/Interest	<u>Amount</u>	Total Due
Due By: 01/31/2014	0.00	141.24	141.24
02/28/2014	1.41	141.24	142.65
03/31/2014	2.82	141.24	144.06

TOTAL TAXES DUE

\$141.24

Apply For Third Party Notification By: 11/30/2014

CHECK BOX [] AND RETURN ENTIRE BILL FOR RECEIPT

Bill No. 2014 TOWN & COUNTY TAXES 001398 042200 19.004-2-5.1/2 RECEIVER'S STUB Ashford Town of: Pay By: 01/31/2014 Bank Code C 0.00 141.24 141.24 School: West Valley Central 02/28/2014 1.41 141.24 142.65 TOTAL TAXES DUE Property Address: 22593 Dutch Hill Rd 03/31/2014 2.82 141.24 144.06 \$141.24

A J Lease Account 652 Derrick Rd Bradford, PA 16701-3415



* For Fiscal Year 01/01/2014 to 12/31/2014

* Warrant Date 12/11/2013

Bill No. Sequence No.

001399 1432

Page No. 1 of 1

MAKE CHECKS PAYABLE TO:

Patricia R Dashnaw, Tax Coll PO Box 306

716-942-6016 ext 8

West Valley, NY 14171

TO PAY IN PERSON

Ashford Community Center 9377 Route 240 West Valley Jan Tu/Th 8-5 W 5-7 Sat 9-11 Feb Tu 8-2 Th 12-5 Mar Tu 8-2 Th 12-5

A J Lease Account 652 Derrick Rd

Bradford, PA 16701-3415

SWIS S/B/L ADDRESS & LEGAL DESCRIPTION & CK DIGIT

19.004-2-5.2/1 042200

Address: 22597 Dutch Hill Rd

Town of: Ashford

West Valley Central School:

NYS Tax & Finance School District Code:

2.115

733 - Gas well Roll Sect. 1

Parcel Acreage: 0.00 Account No. 1466 **Bank Code** \mathbf{C}

Estimated State Aid:

CNTY 19,991,024

TOWN 144,476

PROPERTY TAXPAYER'S BILL OF RIGHTS

The Total Assessed Value of this property is:

Town Clerk/Tax Collector Office has been moved to the

Front of the building. Please use front door.

The Uniform Percentage of Value used to establish assessments in your municipality was: 62.00 The assessor estimates the Full Market Value of this property as of July 1, 2012 was: 3,411

If you feel your assessment is too high, you have the right to seek a reduction in the future. For further information, please talk to your assessor or go to www.cattco.org/real_property. Please note that the period for filing complaints on the above assessment has passed.

Value Tax Purpose Full Value Estimate Value Exemption Exemption Tax Purpose Full Value Estimate

PROPERTY TAXES Taxing Purpose	Total Tax Levy	% Change From <u>Prior Year</u>	Taxable Assessed Value or Units	Rates per \$1000 or per Unit	Tax Amount	
County Tax - 2014	1,022,579	5.0	2,115.00	13.406789	28.36	
Medicaid	600,078	-2.0	2,115.00	7.867488	16.64	
Town Tax - 2014	414,872	36.5	2,115.00	5.419489	11.46	
School Relevy					89.60	
West Valley Fire TOTA	AL 167,093	0.0	2,115.00	2.094571	4.43	
If 65 or over, and this is your primary residence, you may be						
eligible for a Sr. Citizen exemption. You must apply by 3/1.						
For more information, call yo	our assessor at 716/942-6016					

Property description(s): MO	CF 255 FO	RD ETAL #1	31-009		
PENALTY SCHEDULE	Penalty/Interest	Amount	Total Due	TOTAL TAVES DIE	¢150.40
Due By: 01/31/2014	0.00	150.49	150.49	TOTAL TAXES DUE	\$150.49
02/28/2014	1.50	150.49	151.99		
03/31/2014	3.01	150.49	153.50		

Apply For Third Party Notification By: 11/30/2014

CHECK BOX [] AND RETURN ENTIRE BILL FOR RECEIPT

Bill No. 001399 2014 TOWN & COUNTY TAXES 042200 19.004-2-5.2/1 RECEIVER'S STUB Ashford Town of: Pay By: 01/31/2014 Bank Code C 0.00 150.49 150.49 School: West Valley Central 02/28/2014 1.50 150.49 151.99 Property Address: 22597 Dutch Hill Rd TOTAL TAXES DUE 03/31/2014 3.01 150.49 153.50 \$150.49

A J Lease Account 652 Derrick Rd Bradford, PA 16701-3415



* For Fiscal Year 01/01/2014 to 12/31/2014

* Warrant Date 12/11/2013

Bill No. Sequence No.

001403

Page No. 1 of 1

1433

MAKE CHECKS PAYABLE TO:

Patricia R Dashnaw, Tax Coll

PO Box 306

West Valley, NY 14171

716-942-6016 ext 8

TO PAY IN PERSON

Ashford Community Center 9377 Route 240 West Valley Jan Tu/Th 8-5 W 5-7 Sat 9-11

Feb Tu 8-2 Th 12-5 Mar Tu 8-2 Th 12-5

Fault Line Oil Corp 652 Derrick Rd Bradford, PA 16701 SWIS S/B/L ADDRESS & LEGAL DESCRIPTION & CK DIGIT

19.002-1-4.1/1 042200

Address: 20898 Harvey #1

Town of: Ashford

School: West Valley Central

NYS Tax & Finance School District Code:

733 - Gas well Roll Sect. 1 0.01

0

62.00

Parcel Acreage: Account No. 1226 **Bank Code** C

Estimated State Aid:

CNTY 19,991,024

TOWN 144,476

PROPERTY TAXPAYER'S BILL OF RIGHTS

The Total Assessed Value of this property is:

The Uniform Percentage of Value used to establish assessments in your municipality was:

The assessor estimates the Full Market Value of this property as of July 1, 2012 was:

If you feel your assessment is too high, you have the right to seek a reduction in the future. For further information, please talk to your assessor or go to www.cattco.org/real_property. Please note that the period for filing complaints on the above assessment has passed.

Value Tax Purpose Full Value Estimate Value Tax Purpose Exemption Exemption Full Value Estimate

PROPERTY TAXES			% Change From	Taxable Assessed Value or Units	Rates per \$1000				
Taxing Purpose	Tot	tal Tax Levy	Prior Year		<u>or per Unit</u>	Tax Amount			
County Tax - 2014		1,022,579	5.0	0.00	13.406789	0.00			
Medicaid		600,078	-2.0	0.00	7.867488	0.00			
Town Tax - 2014		414,872	36.5	0.00	5.419489	0.00			
West Valley Fire To	OTAL	167,093	0.0	0.00	2.094571	0.00			
If 65 or over, and this is y	If 65 or over, and this is your primary residence, you may be								
eligible for a Sr. Citizen exemption. You must apply by 3/1.									
For more information, cal	ll your assessor at	716/942-6016							

Property description(s): MCF 691 NO MCF 03 PENALTY SCHEDULE Penalty/Interest Amount

Town Clerk/Tax Collector Office has been moved to the

Front of the building. Please use front door.

Due By:

31-009

Total Due

TOTAL TAXES DUE

\$0.00

Apply For Third Party Notification By: 11/30/2014

CHECK BOX [] AND RETURN ENTIRE BILL FOR RECEIPT

2014 TOWN & COUNTY TAXES RECEIVER'S STUB

Ashford Town of: School: West Valley Central

20898 Harvey #1

Pay By:

Bill No. 001403 042200 19.002-1-4.1/1 Bank Code C

TOTAL TAXES DUE

\$0.00

Fault Line Oil Corp 652 Derrick Rd Bradford, PA 16701



* For Fiscal Year 01/01/2014 to 12/31/2014

* Warrant Date 12/11/2013

Bill No. Sequence No.

001404

Page No.

1434 1 of 1

MAKE CHECKS PAYABLE TO:

Patricia R Dashnaw, Tax Coll

PO Box 306

West Valley, NY 14171

716-942-6016 ext 8

TO PAY IN PERSON

Ashford Community Center 9377 Route 240 West Valley Jan Tu/Th 8-5 W 5-7 Sat 9-11

Feb Tu 8-2 Th 12-5

Mar Tu 8-2 Th 12-5

SWIS S/B/L ADDRESS & LEGAL DESCRIPTION & CK DIGIT

19.002-1-26.2/1 042200

Address: 20897 Wolkosz #1

Town of: Ashford

West Valley Central School:

NYS Tax & Finance School District Code:

733 - Gas well Roll Sect. 1

0

Parcel Acreage: 0.01 Account No. 1228 **Bank Code** C

Estimated State Aid:

CNTY 19,991,024

TOWN 144,476

PROPERTY TAXPAYER'S BILL OF RIGHTS

Fault Line Oil Corp

652 Derrick Rd Bradford, PA 16701

The Total Assessed Value of this property is:

Town Clerk/Tax Collector Office has been moved to the

Front of the building. Please use front door.

The Uniform Percentage of Value used to establish assessments in your municipality was: 62.00

The assessor estimates the Full Market Value of this property as of July 1, 2012 was:

If you feel your assessment is too high, you have the right to seek a reduction in the future. For further information, please talk to your assessor or go to www.cattco.org/real_property. Please note that the period for filing complaints on the above assessment has passed.

Value Tax Purpose Full Value Estimate Value Exemption Exemption Tax Purpose Full Value Estimate

PROPERTY TAXES		% Change From	Taxable Assessed Value or Units	Rates per \$1000					
Taxing Purpose	Total Tax Levy	Prior Year		or per Unit	Tax Amount				
County Tax - 2014	1,022,579	5.0	0.00	13.406789	0.00				
Medicaid	600,078	-2.0	0.00	7.867488	0.00				
Town Tax - 2014	414,872	36.5	0.00	5.419489	0.00				
West Valley Fire TOTAL	L 167,093	0.0	0.00	2.094571	0.00				
If 65 or over, and this is your p	If 65 or over, and this is your primary residence, you may be								
eligible for a Sr. Citizen exemption. You must apply by 3/1.									
For more information, call you	r assessor at 716/942-6016								

Property description(s): MCF 1732

PENALTY SCHEDULE Penalty/Interest

Due By:

Total Due

TOTAL TAXES DUE

\$0.00

Apply For Third Party Notification By: 11/30/2014

CHECK BOX [] AND RETURN ENTIRE BILL FOR RECEIPT

2014 TOWN & COUNTY TAXES RECEIVER'S STUB

Ashford Town of:

School: West Valley Central Property Address: 20897 Wolkosz #1

Pay By:

Bill No. 001404 042200 19.002-1-26.2/1

Bank Code C

TOTAL TAXES DUE

\$0.00



* For Fiscal Year 01/01/2014 to 12/31/2014

* Warrant Date 12/11/2013

Bill No. Sequence No.

001405

Page No.

1435 1 of 1

MAKE CHECKS PAYABLE TO:

Patricia R Dashnaw, Tax Coll PO Box 306

716-942-6016 ext 8

West Valley, NY 14171

TO PAY IN PERSON

Ashford Community Center 9377 Route 240 West Valley Jan Tu/Th 8-5 W 5-7 Sat 9-11

Feb Tu 8-2 Th 12-5 Mar Tu 8-2 Th 12-5

Fault Line Oil Corp 652 Derrick Rd Bradford, PA 16701 SWIS S/B/L ADDRESS & LEGAL DESCRIPTION & CK DIGIT

19.004-1-8.1/1 042200 Address: 20908 Miller #1

Town of: Ashford

School: West Valley Central

NYS Tax & Finance School District Code:

19,278

62.00

Roll Sect. 1 733 - Gas well

Parcel Acreage: 0.01 Account No. 1299 **Bank Code** C

Estimated State Aid:

CNTY 19,991,024

TOWN 144,476

PROPERTY TAXPAYER'S BILL OF RIGHTS

The Total Assessed Value of this property is:

The Uniform Percentage of Value used to establish assessments in your municipality was:

The assessor estimates the Full Market Value of this property as of July 1, 2012 was: 31.094 If you feel your assessment is too high, you have the right to seek a reduction in the future. For further information, please talk to your assessor or go to www.cattco.org/real_property. Please note that the period for filing complaints

on the above assessment has passed.

Value Tax Purpose Full Value Estimate Value Exemption Exemption Tax Purpose Full Value Estimate

PROPERTY TAXES		% Change From	Taxable Assessed Value or Units	Rates per \$1000		
Taxing Purpose	Total Tax Levy	Prior Year		or per Unit	Tax Amount	
County Tax - 2014	1,022,579	5.0	19,278.00	13.406789	258.46	
Medicaid	600,078	-2.0	19,278.00	7.867488	151.67	
Town Tax - 2014	414,872	36.5	19,278.00	5.419489	104.48	
School Relevy					816.67	
West Valley Fire	TOTAL 167,093	0.0	19,278.00	2.094571	40.38	
If 65 or over, and this is	s your primary residence, you may	be				
eligible for a Sr. Citizer	n exemption. You must apply by 3	3/1.				
For more information, call your assessor at 716/942-6016						
Town Clerk/Tax Collector Office has been moved to the						
Front of the building. P	lease use front door.					

Property description(s): MCF 2691 31-009

PENALTY SCHEDULE	Penalty/Interest	Amount	Total Due
Due By: 01/31/2014	0.00	1,371.66	1,371.66
02/28/2014	13.72	1,371.66	1,385.38
03/31/2014	27.43	1,371.66	1,399.09

TOTAL TAXES DUE

\$1,371.66

Apply For Third Party Notification By: 11/30/2014

CHECK BOX [] AND RETURN ENTIRE BILL FOR RECEIPT

Bill No. 2014 TOWN & COUNTY TAXES 001405 042200 19.004-1-8.1/1 RECEIVER'S STUB Ashford Town of: Pay By: 01/31/2014 Bank Code C 0.00 1.371.66 1.371.66 School: West Valley Central 02/28/2014 13.72 1,371.66 1,385.38 TOTAL TAXES DUE Property Address: 20908 Miller #1 03/31/2014 27.43 1,371.66 1,399.09 \$1,371.66



* For Fiscal Year 01/01/2014 to 12/31/2014

* Warrant Date 12/11/2013

Bill No. Sequence No.

001406 1436

Page No. 1 of 1

MAKE CHECKS PAYABLE TO:

Patricia R Dashnaw, Tax Coll PO Box 306

West Valley, NY 14171

716-942-6016 ext 8

TO PAY IN PERSON

Ashford Community Center 9377 Route 240 West Valley Jan Tu/Th 8-5 W 5-7 Sat 9-11

Feb Tu 8-2 Th 12-5 Mar Tu 8-2 Th 12-5

Fault Line Oil Corp 652 Derrick Rd Bradford, PA 16701

SWIS S/B/L ADDRESS & LEGAL DESCRIPTION & CK DIGIT

19.004-2-12./1 042200

Address: 20907 R Glazier #1

Town of: Ashford

School: West Valley Central

NYS Tax & Finance School District Code:

733 - Gas well Roll Sect. 1

0

62.00

Parcel Acreage: 0.01 Account No. 1231 **Bank Code** C

Estimated State Aid:

CNTY 19,991,024

TOWN 144,476

PROPERTY TAXPAYER'S BILL OF RIGHTS

The Total Assessed Value of this property is:

Town Clerk/Tax Collector Office has been moved to the

Front of the building. Please use front door.

The Uniform Percentage of Value used to establish assessments in your municipality was:

The assessor estimates the Full Market Value of this property as of July 1, 2012 was:

If you feel your assessment is too high, you have the right to seek a reduction in the future. For further information, please talk to your assessor or go to www.cattco.org/real_property. Please note that the period for filing complaints on the above assessment has passed.

Value Tax Purpose Full Value Estimate Value Exemption Exemption Tax Purpose Full Value Estimate

PROPERTY TAXES Taxing Purpose		Total Tax Levy	% Change From <u>Prior Year</u>	Taxable Assessed Value or Units	Rates per \$1000 or per Unit	Tax Amount			
County Tax - 2014		1,022,579	5.0	0.00	13.406789	0.00			
Medicaid		600,078	-2.0	0.00	7.867488	0.00			
Town Tax - 2014		414,872	36.5	0.00	5.419489	0.00			
West Valley Fire	TOTAL	167,093	0.0	0.00	2.094571	0.00			
If 65 or over, and this is	If 65 or over, and this is your primary residence, you may be								
eligible for a Sr. Citizen exemption. You must apply by 3/1.									
For more information, c	all your asse	ssor at 716/942-6016							

Property description(s): MCF 1325

PENALTY SCHEDULE Penalty/Interest Due By:

Amount

Total Due

TOTAL TAXES DUE

\$0.00

Apply For Third Party Notification By: 11/30/2014

CHECK BOX [] AND RETURN ENTIRE BILL FOR RECEIPT

2014 TOWN & COUNTY TAXES RECEIVER'S STUB

Ashford Town of: School:

West Valley Central 20907 R Glazier #1

Pay By:

Bill No. 001406 042200 19.004-2-12./1

Bank Code C

TOTAL TAXES DUE

\$0.00

Fault Line Oil Corp 652 Derrick Rd Bradford, PA 16701



* For Fiscal Year 01/01/2014 to 12/31/2014

* Warrant Date 12/11/2013

Bill No. Sequence No.

001407 1437

Page No. 1 of 1

MAKE CHECKS PAYABLE TO:

Patricia R Dashnaw, Tax Coll PO Box 306

West Valley, NY 14171

716-942-6016 ext 8

TO PAY IN PERSON

Ashford Community Center 9377 Route 240 West Valley Jan Tu/Th 8-5 W 5-7 Sat 9-11 Feb Tu 8-2 Th 12-5

Mar Tu 8-2 Th 12-5

Fault Line Oil Corp 652 Derrick Rd Bradford, PA 16701

SWIS S/B/L ADDRESS & LEGAL DESCRIPTION & CK DIGIT

20.003-1-5.1/1 042200 Address: 21769 Widrig #2

Town of: Ashford

School: West Valley Central

NYS Tax & Finance School District Code:

Roll Sect. 1 733 - Gas well

9,867

62.00

15.915

Parcel Acreage: 0.01 Account No. 1283 **Bank Code** C

Estimated State Aid:

CNTY 19,991,024

TOWN 144,476

PROPERTY TAXPAYER'S BILL OF RIGHTS

The Total Assessed Value of this property is:

The Uniform Percentage of Value used to establish assessments in your municipality was: The assessor estimates the Full Market Value of this property as of July 1, 2012 was:

If you feel your assessment is too high, you have the right to seek a reduction in the future. For further information, please talk to your assessor or go to www.cattco.org/real_property. Please note that the period for filing complaints

on the above assessment has passed.

Exemption	Value	Tax Purpose	Full Value Estimate	Exemption	Value	Tax Purpose	Full Value Estimate
Exchiption	v aruc	Tux Turpose	I dii value Estillate	Excliption	v aruc	Tax Turpose	Tull value Estillate

PROPERTY TAXES Taxing Purpose	Total Tax Levy	% Change From <u>Prior Year</u>	Taxable Assessed Value or Units	Rates per \$1000 or per Unit	Tax Amount	
County Tax - 2014	1,022,579	5.0	9,867.00	13.406789	132.28	
Medicaid	600,078	-2.0	9,867.00	7.867488	77.63	
Town Tax - 2014	414,872	36.5	9,867.00	5.419489	53.47	
School Relevy					418.00	
West Valley Fire TOTAL	167,093	0.0	9,867.00	2.094571	20.67	
If 65 or over, and this is your primary	residence, you may be					
eligible for a Sr. Citizen exemption.	You must apply by 3/1.					
For more information, call your assessor at 716/942-6016						
Town Clerk/Tax Collector Office has	been moved to the					

Property description(s): MCF 942

Front of the building. Please use front door.

31-009

PENALTY SCHEDUL	E Penalty/Interest	Amount	Total Due
Due By: 01/31/2014	0.00	702.05	702.05
02/28/2014	7.02	702.05	709.07
03/31/2014	14.04	702.05	716.09

TOTAL TAXES DUE

\$702.05

Apply For Third Party Notification By: 11/30/2014

CHECK BOX [] AND RETURN ENTIRE BILL FOR RECEIPT

Bill No. 001407 2014 TOWN & COUNTY TAXES 042200 20.003-1-5.1/1 RECEIVER'S STUB Ashford Town of: Pay By: 01/31/2014 Bank Code C 0.00 702.05 702.05 School: West Valley Central 02/28/2014 7.02 702.05 709.07 Property Address: 21769 Widrig #2 TOTAL TAXES DUE 03/31/2014 14.04 702.05 716.09 \$702.05



* For Fiscal Year 01/01/2014 to 12/31/2014

* Warrant Date 12/11/2013

Bill No. Sequence No.

001408

Page No.

1438 1 of 1

MAKE CHECKS PAYABLE TO: TO PAY IN PERSON

Patricia R Dashnaw, Tax Coll

PO Box 306

716-942-6016 ext 8

9377 Route 240 West Valley West Valley, NY 14171 Jan Tu/Th 8-5 W 5-7 Sat 9-11 Feb Tu 8-2 Th 12-5

Mar Tu 8-2 Th 12-5

Ashford Community Center

Fault Line Oil Corp 652 Derrick Rd Bradford, PA 16701

SWIS S/B/L ADDRESS & LEGAL DESCRIPTION & CK DIGIT

20.003-2-2./1 042200 Address: 21184 Williams #1

Town of: Ashford

West Valley Central School:

NYS Tax & Finance School District Code:

733 - Gas well Roll Sect. 1

0

Parcel Acreage: 0.01 Account No. 1259 **Bank Code** C

Estimated State Aid:

CNTY 19,991,024

TOWN 144,476

PROPERTY TAXPAYER'S BILL OF RIGHTS

The Total Assessed Value of this property is:

The Uniform Percentage of Value used to establish assessments in your municipality was: 62.00 The assessor estimates the Full Market Value of this property as of July 1, 2012 was:

If you feel your assessment is too high, you have the right to seek a reduction in the future. For further information, please talk to your assessor or go to www.cattco.org/real_property. Please note that the period for filing complaints on the above assessment has passed.

Value Tax Purpose Full Value Estimate Value Exemption Exemption Tax Purpose Full Value Estimate

PROPERTY TAXES <u>Taxing Purpose</u>	<u>Total</u>	Tax Levy	% Change From <u>Prior Year</u>	Taxable Assessed Value or Units	Rates per \$1000 or per Unit	Tax Amount	
County Tax - 2014		1,022,579	5.0	0.00	13.406789	0.00	
Medicaid		600,078	-2.0	0.00	7.867488	0.00	
Town Tax - 2014		414,872	36.5	0.00	5.419489	0.00	
West Valley Fire T	TOTAL	167,093	0.0	0.00	2.094571	0.00	
If 65 or over, and this is	your primary residen	ice, you may be					
eligible for a Sr. Citizen	exemption. You mu	st apply by 3/1.					
For more information, call your assessor at 716/942-6016							
Town Clerk/Tax Collected	or Office has been m	oved to the					

Property description(s): MCF 0

Front of the building. Please use front door.

PENALTY SCHEDULE Penalty/Interest Due By:

Amount

Total Due

TOTAL TAXES DUE

\$0.00

Apply For Third Party Notification By: 11/30/2014

CHECK BOX [] AND RETURN ENTIRE BILL FOR RECEIPT

2014 TOWN & COUNTY TAXES RECEIVER'S STUB

Ashford Town of: School:

Property Address:

West Valley Central 21184 Williams #1

Pay By:

Bill No. 001408 042200 20.003-2-2./1

Bank Code C

TOTAL TAXES DUE

\$0.00



* For Fiscal Year 01/01/2014 to 12/31/2014

* Warrant Date 12/11/2013

Bill No. Sequence No.

001409 1439

Page No. 1 of 1

MAKE CHECKS PAYABLE TO:

Patricia R Dashnaw, Tax Coll

PO Box 306

West Valley, NY 14171

716-942-6016 ext 8

TO PAY IN PERSON

Ashford Community Center 9377 Route 240 West Valley Jan Tu/Th 8-5 W 5-7 Sat 9-11

Feb Tu 8-2 Th 12-5 Mar Tu 8-2 Th 12-5

Fault Line Oil Corp 652 Derrick Rd Bradford, PA 16701 SWIS S/B/L ADDRESS & LEGAL DESCRIPTION & CK DIGIT

20.004-1-10.2/1 042200

Address: 21763 Boberg #1

Town of: Ashford

School: West Valley Central

NYS Tax & Finance School District Code:

733 - Gas well Roll Sect. 1

0

Tax Purpose

62.00

Parcel Acreage: 0.01 Account No. 1285 **Bank Code** C

Estimated State Aid:

Value

CNTY 19,991,024

Full Value Estimate

TOWN 144,476

PROPERTY TAXPAYER'S BILL OF RIGHTS

The Total Assessed Value of this property is:

The Uniform Percentage of Value used to establish assessments in your municipality was: The assessor estimates the Full Market Value of this property as of July 1, 2012 was:

Full Value Estimate

If you feel your assessment is too high, you have the right to seek a reduction in the future. For further information, please talk to your assessor or go to www.cattco.org/real_property. Please note that the period for filing complaints

on the above assessment has passed. Value Tax Purpose Exemption

Exemption

PROPERTY TAXES <u>Taxing Purpose</u>	Total Tax Levy	% Change From <u>Prior Year</u>	Taxable Assessed Value or Units	Rates per \$1000 or per Unit	Tax Amount		
County Tax - 2014	1,022,579	5.0	0.00	13.406789	0.00		
Medicaid	600,078	-2.0	0.00	7.867488	0.00		
Town Tax - 2014	414,872	36.5	0.00	5.419489	0.00		
West Valley Fire TOTAL	167,093	0.0	0.00	2.094571	0.00		
If 65 or over, and this is your pri	mary residence, you may be						
eligible for a Sr. Citizen exempti	on. You must apply by 3/1.						
For more information, call your assessor at 716/942-6016							
Town Clerk/Tax Collector Office	e has been moved to the						

Property description(s): MCF 251

Front of the building. Please use front door.

PENALTY SCHEDULE Penalty/Interest

Due By:

Amount

Total Due TOTAL TAXES DUE

\$0.00

Apply For Third Party Notification By: 11/30/2014

CHECK BOX [] AND RETURN ENTIRE BILL FOR RECEIPT

2014 TOWN & COUNTY TAXES RECEIVER'S STUB

Town of: School:

Ashford

West Valley Central Property Address: 21763 Boberg #1

Pay By:

Bill No. 001409 042200 20.004-1-10.2/1

Bank Code C

TOTAL TAXES DUE

\$0.00



* For Fiscal Year 01/01/2014 to 12/31/2014

* Warrant Date 12/11/2013

Bill No. Sequence No.

001412 1440

Page No.

1 of 1

MAKE CHECKS PAYABLE TO:

Patricia R Dashnaw, Tax Coll PO Box 306

West Valley, NY 14171

716-942-6016 ext 8

TO PAY IN PERSON

Ashford Community Center 9377 Route 240 West Valley Jan Tu/Th 8-5 W 5-7 Sat 9-11

Feb Tu 8-2 Th 12-5 Mar Tu 8-2 Th 12-5

Catt Co Forest County Treasurer 303 Court St

Little Valley, NY 14755

SWIS S/B/L ADDRESS & LEGAL DESCRIPTION & CK DIGIT

28.002-2-13 042200 Address: Hebdon Rd Town of: Ashford

West Valley Central School:

NYS Tax & Finance School District Code: Roll Sect. 1

942 - Co. reforest Parcel Acreage: 199.00

Account No. 0863

Bank Code

CNTY 19,991,024 **Estimated State Aid:** 83,600

62.00

134.839

TOWN 144,476

PROPERTY TAXPAYER'S BILL OF RIGHTS

The Total Assessed Value of this property is:

The Uniform Percentage of Value used to establish assessments in your municipality was: The assessor estimates the Full Market Value of this property as of July 1, 2012 was:

If you feel your assessment is too high, you have the right to seek a reduction in the future. For further information, please talk to your assessor or go to www.cattco.org/real_property. Please note that the period for filing complaints on the above assessment has passed.

For more information, call your assessor at 716/942-6016 Town Clerk/Tax Collector Office has been moved to the

Value Tax Purpose Full Value Estimate Value Exemption Exemption Tax Purpose Full Value Estimate Xmpt Cty 83,600 COUNTY 134,839

PROPERTY TAXES		% Change From	Taxable Assessed Value or Units	Rates per \$1000	
Taxing Purpose	Total Tax Levy	Prior Year		or per Unit	Tax Amount
County Tax - 2014	1,022,579	5.0	0.00	13.406789	0.00
Medicaid	600,078	-2.0	0.00	7.867488	0.00
Town Tax - 2014	414,872	36.5	83,600.00	5.419489	453.07
West Valley Fire TOTAL	167,093	0.0	83,600.00	2.094571	175.11
If 65 or over, and this is your primary residence, you may be					
eligible for a Sr. Citizen exemption	. You must apply by 3/1.				

Property description(s): 37/45 05 06

Front of the building. Please use front door.

Penaity/Interest	Amount	<u> 1 otai Due</u>	T
0.00	628.18	628.18	1
6.28	628.18	634.46	
12.56	628.18	640.74	
	0.00 6.28	6.28 628.18	0.00 628.18 628.18 6.28 628.18 634.46

TOTAL TAXES DUE

\$628.18

Apply For Third Party Notification By: 11/30/2014

CHECK BOX [] AND RETURN ENTIRE BILL FOR RECEIPT

Bill No. 001412 2014 TOWN & COUNTY TAXES 042200 RECEIVER'S STUB 28.002-2-13 Ashford Town of: Pay By: 01/31/2014 **Bank Code** 0.00 628.18 628.18 School: West Valley Central 02/28/2014 6.28 628.18 634.46 Property Address: Hebdon Rd TOTAL TAXES DUE 640.74 03/31/2014 12.56 628.18 \$628.18

Catt Co Forest County Treasurer 303 Court St Little Valley, NY 14755



* For Fiscal Year 01/01/2014 to 12/31/2014

* Warrant Date 12/11/2013

Bill No. Sequence No.

001415 1441

Page No. 1 of 1

MAKE CHECKS PAYABLE TO:

Patricia R Dashnaw, Tax Coll PO Box 306

West Valley, NY 14171

716-942-6016 ext 8

TO PAY IN PERSON

Ashford Community Center 9377 Route 240 West Valley Jan Tu/Th 8-5 W 5-7 Sat 9-11

Feb Tu 8-2 Th 12-5 Mar Tu 8-2 Th 12-5

County of Cattaraugus 303 Court St

Little Valley, NY 14755

SWIS S/B/L ADDRESS & LEGAL DESCRIPTION & CK DIGIT

522.000-9905-999.986/188 042200

Address: Special Franchise

Town of: Ashford

School: West Valley Central

NYS Tax & Finance School District Code:

869 - Television Roll Sect. 5

0

0.00

Parcel Acreage:

Account No. 1368

Bank Code

CNTY 19,991,024 **Estimated State Aid:**

62.00

TOWN 144,476

PROPERTY TAXPAYER'S BILL OF RIGHTS The Total Assessed Value of this property is:

The Uniform Percentage of Value used to establish assessments in your municipality was: The assessor estimates the Full Market Value of this property as of July 1, 2012 was:

If you feel your assessment is too high, you have the right to seek a reduction in the future. For further information, please talk to your assessor or go to www.cattco.org/real_property. Please note that the period for filing complaints on the above assessment has passed.

Exemption	Value	Tax Purpose	Full Value Estimate	Exemption	Value	Tax Purpose	Full Value Estimate

PROPERTY TAXES		% Change From	Taxable Assessed Value or Unit	s Rates per \$1000	
Taxing Purpose	Total Tax Levy			or per Unit	Tax Amount
County Tax - 2014	1,022,579	5.0	0.00	13.406789	0.00
Medicaid	600,078	-2.0	0.00	7.867488	0.00
Town Tax - 2014	414,872	2 36.5	0.00	5.419489	0.00
West Valley Fire	TOTAL 167,093	0.0	0.00	2.094571	0.00
If 65 or over, and this i	s your primary residence, you ma	y be			
eligible for a Sr. Citize	n exemption. You must apply by	3/1.			
For more information, call your assessor at 716/942-6016					
Town Clerk/Tax Collection	ctor Office has been moved to the	•			
Front of the building. I	Please use front door.				

Property description(s): TOWN OF ASHFORD PENALTY SCHEDULE Penalty/Interest

1.0000 WEST VALLEY

Due By:

Ashford

West Valley Central

Special Franchise

Amount

Total Due

TOTAL TAXES DUE

\$0.00

Apply For Third Party Notification By: 11/30/2014

CHECK BOX [] AND RETURN ENTIRE BILL FOR RECEIPT

2014 TOWN & COUNTY TAXES

RECEIVER'S STUB

Pay By:

Bill No. 001415 522.000-9905-999.986/188 042200

Bank Code

TOTAL TAXES DUE

\$0.00

County of Cattaraugus 303 Court St Little Valley, NY 14755

Town of:

School:



* For Fiscal Year 01/01/2014 to 12/31/2014

* Warrant Date 12/11/2013

Bill No. Sequence No.

001413 1442

Page No. 1 of 1

MAKE CHECKS PAYABLE TO:

Patricia R Dashnaw, Tax Coll PO Box 306

West Valley, NY 14171

716-942-6016 ext 8

TO PAY IN PERSON

Ashford Community Center 9377 Route 240 West Valley Jan Tu/Th 8-5 W 5-7 Sat 9-11 Feb Tu 8-2 Th 12-5

Mar Tu 8-2 Th 12-5

Citizens Telecom Uci 3 Highridge Park Stamford, CT 06905

SWIS S/B/L ADDRESS & LEGAL DESCRIPTION & CK DIGIT

522.000-9905-618.750/188 042200

Address: Special Franchise

Town of: Ashford

School: West Valley Central

NYS Tax & Finance School District Code:

396,684

639.813

62.00

866 - Telephone Roll Sect. 5

Parcel Acreage: 0.00 Account No. 0889 **Bank Code** C

Estimated State Aid:

CNTY 19,991,024

TOWN 144,476

PROPERTY TAXPAYER'S BILL OF RIGHTS

The Total Assessed Value of this property is:

The Uniform Percentage of Value used to establish assessments in your municipality was:

The assessor estimates the Full Market Value of this property as of July 1, 2012 was:

If you feel your assessment is too high, you have the right to seek a reduction in the future. For further information, please talk to your assessor or go to www.cattco.org/real_property. Please note that the period for filing complaints on the above assessment has passed.

Value Tax Purpose Full Value Estimate Value Exemption Exemption Tax Purpose Full Value Estimate

PROPERTY TAXES <u>Taxing Purpose</u>	Total Tax Levy	% Change From <u>Prior Year</u>	Taxable Assessed Value or Units	Rates per \$1000 or per Unit	Tax Amount
County Tax - 2014	1,022,579	5.0	396,684.00	13.406789	5,318.26
Medicaid	600,078	-2.0	396,684.00	7.867488	3,120.91
Town Tax - 2014	414,872	36.5	396,684.00	5.419489	2,149.82
West Valley Fire TOTAL	167,093	0.0	396,684.00	2.094571	830.88
West Valley Light TOTAL	9,239	0.0	79,337.00	.743235	58.97
If 65 or over, and this is your primary	y residence, you may be				

eligible for a Sr. Citizen exemption. You must apply by 3/1. For more information, call your assessor at 716/942-6016 Town Clerk/Tax Collector Office has been moved to the Front of the building. Please use front door.

Property description(s): TOWN OF ASHFORD .99 WEST VALLEY

PENALTY SCHEDULE	Penalty/Interest	Amount	Total Due
Due By: 01/31/2014	0.00	11,478.84	11,478.84
02/28/2014	114.79	11,478.84	11,593.63
03/31/2014	229.58	11,478.84	11,708.42

TOTAL TAXES DUE

\$11,478.84

Apply For Third Party Notification By: 11/30/2014

CHECK BOX [] AND RETURN ENTIRE BILL FOR RECEIPT

2014 TOWN & COUNTY TAXES RECEIVER'S STUB

Pay By: 01/31/2014 0.00 11,478,84 11,478,84 02/28/2014 114.79 11,478.84 03/31/2014 229.58 11,478.84

11,593.63 11,708.42

042200

Bill No.

Bank Code TOTAL TAXES DUE

522.000-9905-618.750/188

\$11,478.84

001413

Citizens Telecom Uci 3 Highridge Park Stamford, CT 06905

Town of:

School:

Property Address:

Ashford

West Valley Central

Special Franchise



* For Fiscal Year 01/01/2014 to 12/31/2014

* Warrant Date 12/11/2013

Bill No. Sequence No.

001414 1443

Page No.

1 of 1

MAKE CHECKS PAYABLE TO:

Patricia R Dashnaw, Tax Coll PO Box 306

West Valley, NY 14171

716-942-6016 ext 8

TO PAY IN PERSON

Mar Tu 8-2 Th 12-5

Ashford Community Center 9377 Route 240 West Valley Jan Tu/Th 8-5 W 5-7 Sat 9-11 Feb Tu 8-2 Th 12-5

Citizens Telecom Uci Tax Dept 3 Highridge Park

Stamford, CT 06905

SWIS S/B/L ADDRESS & LEGAL DESCRIPTION & CK DIGIT

522.000-9918-618.750/188 042200

Address: Special Franchise

Town of: Ashford

Griffith Institute **School:**

NYS Tax & Finance School District Code:

866 - Telephone Roll Sect. 5

4,007

62.00

6,463

Parcel Acreage: 0.00 Account No. 1051 **Bank Code** C

Estimated State Aid:

CNTY 19,991,024

TOWN 144,476

PROPERTY TAXPAYER'S BILL OF RIGHTS

The Total Assessed Value of this property is:

Town Clerk/Tax Collector Office has been moved to the

Front of the building. Please use front door.

The Uniform Percentage of Value used to establish assessments in your municipality was: The assessor estimates the Full Market Value of this property as of July 1, 2012 was:

If you feel your assessment is too high, you have the right to seek a reduction in the future. For further information, please talk to your assessor or go to www.cattco.org/real_property. Please note that the period for filing complaints on the above assessment has passed.

Value Tax Purpose Full Value Estimate Value Exemption Exemption Tax Purpose Full Value Estimate

PROPERTY TAXES			% Change From	Taxable Assessed Value or Units	Rates per \$1000	
Taxing Purpose		Total Tax Levy	Prior Year	14.14.0 12.55.55.0 V 4.14.0 02 01.14.5	or per Unit	Tax Amount
County Tax - 2014		1,022,579	5.0	4,007.00	13.406789	53.72
Medicaid		600,078	-2.0	4,007.00	7.867488	31.53
Town Tax - 2014		414,872	36.5	4,007.00	5.419489	21.72
West Valley Fire	TOTAL	167,093	0.0	4,007.00	2.094571	8.39
West Valley Light	TOTAL	9,239	0.0	801.00	.743235	0.60
If 65 or over, and this is your primary residence, you may be						
eligible for a Sr. Citizer	n exemption	n. You must apply by 3/1.				
For more information, o	call your as	sessor at 716/942-6016				

Property description(s): TO	.01 SPRINGVILLE (GI)		
PENALTY SCHEDULE	Penalty/Interest	Amount	Total Due
Due By: 01/31/2014	0.00	115.96	115.96
02/28/2014	1.16	115.96	117.12
03/31/2014	2.32	115.96	118.28

TOTAL TAXES DUE

\$115.96

Apply For Third Party Notification By: 11/30/2014

CHECK BOX [] AND RETURN ENTIRE BILL FOR RECEIPT

Bill No. 001414 2014 TOWN & COUNTY TAXES 522.000-9918-618.750/188 RECEIVER'S STUB 042200 Ashford Town of: Pay By: 01/31/2014 Bank Code 0.00 115.96 115.96 School: Griffith Institute 02/28/2014 1.16 115.96 117.12 Property Address: TOTAL TAXES DUE Special Franchise 03/31/2014 115.96 118.28 2.32 \$115.96

Citizens Telecom Uci Tax Dept 3 Highridge Park Stamford, CT 06905



* For Fiscal Year 01/01/2014 to 12/31/2014

* Warrant Date 12/11/2013

Bill No. Sequence No.

001416 1444

1 of 1

Page No.

MAKE CHECKS PAYABLE TO:

Patricia R Dashnaw, Tax Coll PO Box 306

West Valley, NY 14171

716-942-6016 ext 8

TO PAY IN PERSON

Ashford Community Center 9377 Route 240 West Valley Jan Tu/Th 8-5 W 5-7 Sat 9-11

Feb Tu 8-2 Th 12-5

Mar Tu 8-2 Th 12-5

National Fuel Gas Dist Attn: Real Property Tax

6363 Main St

Williamsville, NY 14221-5887

SWIS S/B/L ADDRESS & LEGAL DESCRIPTION & CK DIGIT

522.000-9905-123.700/288 042200

Address: Special Franchise

Town of: Ashford

School: West Valley Central

NYS Tax & Finance School District Code:

358,441

578.131

62.00

861 - Elec & gas Roll Sect. 5

Parcel Acreage: 0.00 0887

Account No. **Bank Code** C

Estimated State Aid:

CNTY 19,991,024

TOWN 144,476

PROPERTY TAXPAYER'S BILL OF RIGHTS

The Total Assessed Value of this property is:

The Uniform Percentage of Value used to establish assessments in your municipality was:

The assessor estimates the Full Market Value of this property as of July 1, 2012 was:

If you feel your assessment is too high, you have the right to seek a reduction in the future. For further information, please talk to your assessor or go to www.cattco.org/real_property. Please note that the period for filing complaints on the above assessment has passed.

Value Tax Purpose Full Value Estimate Value Exemption Exemption Tax Purpose Full Value Estimate

PROPERTY TAXES <u>Taxing Purpose</u>	Total Tax Levy	% Change From <u>Prior Year</u>	Taxable Assessed Value or Units	Rates per \$1000 or per Unit	Tax Amount
County Tax - 2014	1,022,579	5.0	358,441.00	13.406789	4,805.54
Medicaid	600,078	-2.0	358,441.00	7.867488	2,820.03
Town Tax - 2014	414,872	36.5	358,441.00	5.419489	1,942.57
West Valley Fire TOTAL	167,093	0.0	358,441.00	2.094571	750.78
West Valley Light TOTAL	9,239	0.0	268,831.00	.743235	199.80
If 65 or over, and this is your primary	y residence, you may be				

eligible for a Sr. Citizen exemption. You must apply by 3/1. For more information, call your assessor at 716/942-6016 Town Clerk/Tax Collector Office has been moved to the Front of the building. Please use front door.

Property description(s): TOWN OF ASHFORD 1.0000 WEST VALLEY

PENALTY SCHEDULE Penalty/Interest Amount **Total Due** Due By: 01/31/2014 10,518,72 10,518,72 0.00 02/28/2014 10,518.72 10,623.91 105.19 03/31/2014 210.37 10,518.72 10,729.09

TOTAL TAXES DUE

\$10,518.72

Apply For Third Party Notification By: 11/30/2014

CHECK BOX [] AND RETURN ENTIRE BILL FOR RECEIPT

2014 TOWN & COUNTY TAXES RECEIVER'S STUB

10,518.72 Bank Code Pay By: 01/31/2014 0.00 10,518.72 02/28/2014 105.19 10,518.72 03/31/2014 210.37 10,518.72

10,623.91 10,729.09

042200

Bill No.

TOTAL TAXES DUE

522.000-9905-123.700/288

\$10,518.72

001416

National Fuel Gas Dist Attn: Real Property Tax 6363 Main St Williamsville, NY 14221-5887

Ashford

West Valley Central

Special Franchise

Town of:

School:



* For Fiscal Year 01/01/2014 to 12/31/2014

* Warrant Date 12/11/2013

Bill No. Sequence No.

001417 1445

Page No. 1 of 1

MAKE CHECKS PAYABLE TO:

Patricia R Dashnaw, Tax Coll PO Box 306

West Valley, NY 14171

716-942-6016 ext 8

TO PAY IN PERSON

Ashford Community Center 9377 Route 240 West Valley Jan Tu/Th 8-5 W 5-7 Sat 9-11 Feb Tu 8-2 Th 12-5

Mar Tu 8-2 Th 12-5

National Grid 300 Erie Blvd West Syracuse, NY 13202

SWIS S/B/L ADDRESS & LEGAL DESCRIPTION & CK DIGIT

522.000-9905-132.350/188 042200

Address: Special Franchise

Town of: Ashford

School: West Valley Central

NYS Tax & Finance School District Code:

861 - Elec & gas Roll Sect. 5

Parcel Acreage: 0.01 Account No. 0890 **Bank Code** \mathbf{C}

Estimated State Aid:

CNTY 19,991,024 TOWN 144,476

Full Value Estimate

886,991

1,430,631

62.00

Tax Purpose

PROPERTY TAXPAYER'S BILL OF RIGHTS

The Total Assessed Value of this property is:

The Uniform Percentage of Value used to establish assessments in your municipality was:

The assessor estimates the Full Market Value of this property as of July 1, 2012 was:

If you feel your assessment is too high, you have the right to seek a reduction in the future. For further information, please talk to your assessor or go to www.cattco.org/real_property. Please note that the period for filing complaints

on the above assessment has passed.

Value Tax Purpose Full Value Estimate Value Exemption Exemption

PROPERTY TAXE Taxing Purpose	<u>S</u>	Total Tax Levy	% Change From Prior Year	Taxable Assessed Value or Units	Rates per \$1000 or per Unit	Tax Amount
Tuxing Turpose		Total Tax Levy	THUI TEAT		or per eme	Tux / tinount
County Tax - 2014		1,022,579	5.0	886,991.00	13.406789	11,891.70
Medicaid		600,078	-2.0	886,991.00	7.867488	6,978.39
Town Tax - 2014		414,872	36.5	886,991.00	5.419489	4,807.04
West Valley Fire	TOTAL	167,093	0.0	886,991.00	2.094571	1,857.87
Ashford Light	TOTAL	2,311	0.0	44,350.00	.560332	24.85
West Valley Light	TOTAL	9,239	0.0	44,350.00	.743235	32.96
If 65 or over, and this is your primary residence, you may be						

eligible for a Sr. Citizen exemption. You must apply by 3/1. For more information, call your assessor at 716/942-6016 Town Clerk/Tax Collector Office has been moved to the Front of the building. Please use front door.

Property description(s): TOWN OF ASHFORD			1.0000 WEST VALLEY		
PENALT	Y SCHEDULE	Penalty/Interest	Amount	Total Due	
Due By:	01/31/2014	0.00	25,592.81	25,592.81	
	02/28/2014	255.93	25,592.81	25,848.74	
	03/31/2014	511.86	25,592.81	26,104.67	

TOTAL TAXES DUE

\$25,592.81

Apply For Third Party Notification By: 11/30/2014

West Valley Central

Special Franchise

CHECK BOX [] AND RETURN ENTIRE BILL FOR RECEIPT

2014 TOWN & COUNTY TAXES RECEIVER'S STUB Ashford

Pay By: 01/31/2014 0.00 25,592.81 02/28/2014 255.93 25,592.81 03/31/2014 511.86 25,592.81

042200 25,592.81 25,848.74 26,104.67

Bill No. 001417 522.000-9905-132.350/188 Bank Code C

TOTAL TAXES DUE

\$25,592.81

National Grid

300 Erie Blvd West Syracuse, NY 13202

Town of:

School:



* For Fiscal Year 01/01/2014 to 12/31/2014

* Warrant Date 12/11/2013

Bill No. Sequence No.

001418 1446

Page No.

1 of 1

MAKE CHECKS PAYABLE TO:

Patricia R Dashnaw, Tax Coll PO Box 306

West Valley, NY 14171 716-942-6016 ext 8

TO PAY IN PERSON

Ashford Community Center 9377 Route 240 West Valley Jan Tu/Th 8-5 W 5-7 Sat 9-11 Feb Tu 8-2 Th 12-5

Mar Tu 8-2 Th 12-5

Verizon New York Inc Property Tax Compliance PO Box 152206 Irving, TX 75015-2206

SWIS S/B/L ADDRESS & LEGAL DESCRIPTION & CK DIGIT

522.000-9905-631.900/188 042200

Address: Special Franchise

Town of: Ashford

School: West Valley Central

NYS Tax & Finance School District Code:

23,329

62.00

37.627

866 - Telephone Roll Sect. 5

Parcel Acreage: 0.00 Account No. 1052 **Bank Code** C

Estimated State Aid:

CNTY 19,991,024

TOWN 144,476

PROPERTY TAXPAYER'S BILL OF RIGHTS

The Total Assessed Value of this property is:

Town Clerk/Tax Collector Office has been moved to the

Front of the building. Please use front door.

The Uniform Percentage of Value used to establish assessments in your municipality was: The assessor estimates the Full Market Value of this property as of July 1, 2012 was:

If you feel your assessment is too high, you have the right to seek a reduction in the future. For further information, please talk to your assessor or go to www.cattco.org/real_property. Please note that the period for filing complaints on the above assessment has passed.

Value Tax Purpose Full Value Estimate Value Exemption Exemption Tax Purpose Full Value Estimate

PROPERTY TAXES Taxing Purpose	<u>S</u>	<u>Total Tax Levy</u>	% Change From <u>Prior Year</u>	Taxable Assessed Value or Units	Rates per \$1000 or per Unit	Tax Amount
County Tax - 2014		1,022,579	5.0	23,329.00	13.406789	312.77
Medicaid		600,078	-2.0	23,329.00	7.867488	183.54
Town Tax - 2014		414,872	36.5	23,329.00	5.419489	126.43
West Valley Fire	TOTAL	167,093	0.0	23,329.00	2.094571	48.86
If 65 or over, and this	is your prim	ary residence, you may be				
eligible for a Sr. Citizen exemption. You must apply by 3/1.						
For more information,	, call your ass	sessor at 716/942-6016				

Property description(s): TOWN OF ASHFORD ,31 WEST VALLEY PENALTY SCHEDULE Penalty/Interest Amount **Total Due** Due By: 01/31/2014 0.00 671.60 671.60 02/28/2014 678.32 6.72 671.60 03/31/2014 13.43 671.60 685.03

TOTAL TAXES DUE

\$671.60

Apply For Third Party Notification By: 11/30/2014

Bill No.

CHECK BOX [] AND RETURN ENTIRE BILL FOR RECEIPT

001418 2014 TOWN & COUNTY TAXES 522.000-9905-631.900/188 RECEIVER'S STUB 042200 Ashford Town of: 671.60 Bank Code Pay By: 01/31/2014 C 0.00 671.60 School: West Valley Central 02/28/2014 6.72 671.60 678.32 Property Address: Special Franchise TOTAL TAXES DUE 671.60 03/31/2014 685.03 13.43 \$671.60

Verizon New York Inc Property Tax Compliance PO Box 152206 Irving, TX 75015-2206



* For Fiscal Year 01/01/2014 to 12/31/2014

MAKE CHECKS PAYABLE TO:

Patricia R Dashnaw, Tax Coll

West Valley, NY 14171

716-942-6016 ext 8

PO Box 306

* Warrant Date 12/11/2013

TO PAY IN PERSON

Ashford Community Center

9377 Route 240 West Valley

Feb Tu 8-2 Th 12-5

Mar Tu 8-2 Th 12-5

Jan Tu/Th 8-5 W 5-7 Sat 9-11

Bill No. Sequence No.

001419 1447

Page No. 1 of 1

Roll Sect. 5

CNTY 19,991,024

TOWN 144,476

SWIS S/B/L ADDRESS & LEGAL DESCRIPTION & CK DIGIT

522.000-9918-631.900/188 042200 Address: Special Franchise

Town of: Ashford

Griffith Institute School:

NYS Tax & Finance School District Code:

866 - Telephone Parcel Acreage: 0.00

Account No. 0888 \mathbf{C}

51.925

62.00

83,750

Bank Code

Estimated State Aid:

PROPERTY TAXPAYER'S BILL OF RIGHTS

Verizon New York Inc

Irving, TX 75015-2206

Prop Tax Compliance PO Box 152206

The Total Assessed Value of this property is:

The Uniform Percentage of Value used to establish assessments in your municipality was: The assessor estimates the Full Market Value of this property as of July 1, 2012 was:

If you feel your assessment is too high, you have the right to seek a reduction in the future. For further information, please talk to your assessor or go to www.cattco.org/real_property. Please note that the period for filing complaints

on the above assessment has passed.

Value Tax Purpose Full Value Estimate Value Exemption Exemption Tax Purpose Full Value Estimate

PROPERTY TAXES		% Change From	Taxable Assessed Value or Units	Rates per \$1000		
Taxing Purpose	Total Tax Levy	Prior Year		or per Unit	Tax Amount	
County Tax - 2014	1,022,579	5.0	51,925.00	13.406789	696.15	
Medicaid	600,078	-2.0	51,925.00	7.867488	408.52	
Town Tax - 2014	414,872	36.5	51,925.00	5.419489	281.41	
West Valley Fire TOTAL	167,093	0.0	51,925.00	2.094571	108.76	
If 65 or over, and this is your primary residence, you may be						
11 11 1 0 0 0111	37 . 1 1 0/1					

eligible for a Sr. Citizen exemption. You must apply by 3/1. For more information, call your assessor at 716/942-6016 Town Clerk/Tax Collector Office has been moved to the Front of the building. Please use front door.

Property description(s): TOWN OF ASHFORD .69 SPRINGVILLE (GI) P

PENALTY SCHEDULE	Penalty/Interest	<u>Amount</u>	Total Due
Due By: 01/31/2014	0.00	1,494.84	1,494.84
02/28/2014	14.95	1,494.84	1,509.79
03/31/2014	29.90	1,494.84	1,524.74
		,	,

TOTAL TAXES DUE

\$1,494.84

Apply For Third Party Notification By: 11/30/2014

CHECK BOX [] AND RETURN ENTIRE BILL FOR RECEIPT

Bill No. 001419 2014 TOWN & COUNTY TAXES 522.000-9918-631.900/188 RECEIVER'S STUB 042200 Ashford Town of: Pay By: 01/31/2014 Bank Code C 0.00 1,494.84 1,494.84 School: Griffith Institute 02/28/2014 14.95 1,494.84 1,509.79 Property Address: TOTAL TAXES DUE Special Franchise 03/31/2014 29.90 1,494.84 1,524.74 \$1,494.84

Verizon New York Inc Prop Tax Compliance PO Box 152206 Irving, TX 75015-2206



* For Fiscal Year 01/01/2014 to 12/31/2014

* Warrant Date 12/11/2013

Bill No. Sequence No.

001420 1448

Page No. 1 of 1

MAKE CHECKS PAYABLE TO:

Patricia R Dashnaw, Tax Coll PO Box 306

West Valley, NY 14171

716-942-6016 ext 8

TO PAY IN PERSON

Ashford Community Center 9377 Route 240 West Valley Jan Tu/Th 8-5 W 5-7 Sat 9-11 Feb Tu 8-2 Th 12-5

Mar Tu 8-2 Th 12-5

West Valley Crystal Water

PO Box 35

Springville, NY 14141

SWIS S/B/L ADDRESS & LEGAL DESCRIPTION & CK DIGIT

522.000-9905-999.987/188 042200

Address: Special Franchise

Town of: Ashford

School: West Valley Central

NYS Tax & Finance School District Code:

862 - Water Roll Sect. 5

Parcel Acreage: 0.00

23,248

62.00

37,497

Account No. 0891 **Bank Code** C

Estimated State Aid:

CNTY 19,991,024

TOWN 144,476

PROPERTY TAXPAYER'S BILL OF RIGHTS

The Total Assessed Value of this property is:

The Uniform Percentage of Value used to establish assessments in your municipality was:

The assessor estimates the Full Market Value of this property as of July 1, 2012 was:

If you feel your assessment is too high, you have the right to seek a reduction in the future. For further information, please talk to your assessor or go to www.cattco.org/real_property. Please note that the period for filing complaints

on the above assessment has passed.

Town Clerk/Tax Collector Office has been moved to the

Front of the building. Please use front door.

Exemption	Value Tax Purpose	Full Value Estimate	Exemption	Value	Tax Purpose	Full Value Estimate

PROPERTY TAXES <u>Taxing Purpose</u>	<u>S</u>	Total Tax Levy	% Change From <u>Prior Year</u>	Taxable Assessed Value or Units	Rates per \$1000 or per Unit	Tax Amount
County Tax - 2014		1,022,579	5.0	23,248.00	13.406789	311.68
Medicaid		600,078	-2.0	23,248.00	7.867488	182.90
Town Tax - 2014		414,872	36.5	23,248.00	5.419489	125.99
School Relevy						984.85
West Valley Fire	TOTAL	167,093	0.0	23,248.00	2.094571	48.69
West Valley Light	TOTAL	9,239	0.0	17,436.00	.743235	12.96
If 65 or over, and this	is your prima	ary residence, you may be				
eligible for a Sr. Citizen exemption. You must apply by 3/1.						
For more information, call your assessor at 716/942-6016						

Property description(s): TOWN OF ASHFORD 1.000 WEST VALLEY PENALTY SCHEDULE Penalty/Interest Amount **Total Due** Due By: 01/31/2014 1.667.07 0.001,667.07 02/28/2014 1,683.74 16.67 1.667.07 03/31/2014 33.34 1,667.07 1,700.41

TOTAL TAXES DUE

\$1,667.07

Apply For Third Party Notification By: 11/30/2014

CHECK BOX [] AND RETURN ENTIRE BILL FOR RECEIPT

Bill No. 001420 2014 TOWN & COUNTY TAXES 522.000-9905-999.987/188 RECEIVER'S STUB 042200 Town of: Ashford Pay By: 01/31/2014 Bank Code C 0.00 1,667.07 1.667.07 School: West Valley Central 02/28/2014 16.67 1,667.07 1,683.74 Property Address: Special Franchise TOTAL TAXES DUE 03/31/2014 1,700.41 33.34 1,667.07 \$1,667.07

West Valley Crystal Water PO Box 35 Springville, NY 14141



* For Fiscal Year 01/01/2014 to 12/31/2014

* Warrant Date 12/11/2013

Bill No. Sequence No.

001421

Page No.

1449 1 of 1

MAKE CHECKS PAYABLE TO:

Patricia R Dashnaw, Tax Coll PO Box 306

West Valley, NY 14171

716-942-6016 ext 8

TO PAY IN PERSON

Ashford Community Center 9377 Route 240 West Valley Jan Tu/Th 8-5 W 5-7 Sat 9-11

Feb Tu 8-2 Th 12-5 Mar Tu 8-2 Th 12-5

Adrian Realty Co Csx Tax Dept J910 500 Water St

Jacksonville, FL 32202

SWIS S/B/L ADDRESS & LEGAL DESCRIPTION & CK DIGIT

042200 20.001-1-31 Address: Fox Valley Rd Town of: Ashford

School: West Valley Central

NYS Tax & Finance School District Code:

323 - Vacant rural Roll Sect. 6 Parcel Acreage: 1.80

500

806

62.00

Account No.

Estimated State Aid:

Bank Code

CNTY 19,991,024

TOWN 144,476

PROPERTY TAXPAYER'S BILL OF RIGHTS

The Total Assessed Value of this property is:

The Uniform Percentage of Value used to establish assessments in your municipality was:

The assessor estimates the Full Market Value of this property as of July 1, 2012 was:

If you feel your assessment is too high, you have the right to seek a reduction in the future. For further information, please talk to your assessor or go to www.cattco.org/real_property. Please note that the period for filing complaints

on the above assessment has passed.

Front of the building. Please use front door.

Exemption	Value	Tax Purpose	Full Value Estimate	Exemption	Value	Tax Purpose	Full Value Estimate

PROPERTY TAXES Taxing Purpose	Total Tax Levy	% Change From <u>Prior Year</u>	Taxable Assessed Value or Units	Rates per \$1000 or per Unit	Tax Amount	
County Tax - 2014	1,022,579	5.0	500.00	13.406789	6.70	
Medicaid	600,078	-2.0	500.00	7.867488	3.93	
Town Tax - 2014	414,872	36.5	500.00	5.419489	2.71	
West Valley Fire TO	OTAL 167,093	0.0	500.00	2.094571	1.05	
If 65 or over, and this is ye	our primary residence, you may be					
eligible for a Sr. Citizen exemption. You must apply by 3/1.						
For more information, call your assessor at 716/942-6016						
Town Clerk/Tax Collector	Office has been moved to the					

Property description(s): LAND ONLY 1.000 WEST VALLEY

Penalty/Interest	<u>Amount</u>	Total Due
0.00	14.39	14.39
0.14	14.39	14.53
0.29	14.39	14.68
	0.00 0.14	0.00 14.39 0.14 14.39

TOTAL TAXES DUE

\$14.39

Apply For Third Party Notification By: 11/30/2014

CHECK BOX [] AND RETURN ENTIRE BILL FOR RECEIPT

Bill No. 2014 TOWN & COUNTY TAXES 001421 042200 RECEIVER'S STUB 20.001-1-31 Ashford Town of: 14.39 Bank Code Pay By: 01/31/2014 0.00 14.39 West Valley Central School: 02/28/2014 0.14 14.39 14.53 TOTAL TAXES DUE Property Address: Fox Valley Rd 03/31/2014 0.29 14.39 14.68 \$14.39

Adrian Realty Co Csx Tax Dept J910 500 Water St Jacksonville, FL 32202



* For Fiscal Year 01/01/2014 to 12/31/2014

* Warrant Date 12/11/2013

Bill No. Sequence No.

001422

Page No.

1450 1 of 1

MAKE CHECKS PAYABLE TO:

Patricia R Dashnaw, Tax Coll PO Box 306

West Valley, NY 14171

716-942-6016 ext 8

TO PAY IN PERSON

Ashford Community Center 9377 Route 240 West Valley Jan Tu/Th 8-5 W 5-7 Sat 9-11

Feb Tu 8-2 Th 12-5 Mar Tu 8-2 Th 12-5

Adrian Realty Co Csx Tax Dept J910 500 Water St

Jacksonville, FL 32202

SWIS S/B/L ADDRESS & LEGAL DESCRIPTION & CK DIGIT

20.004-1-42 042200 Address: Felton Hill Rd

Town of: Ashford

West Valley Central School:

NYS Tax & Finance School District Code:

9,200

62.00

14.839

314 - Rural vac<10 Roll Sect. 6

5.70

Parcel Acreage: Account No.

Bank Code

Estimated State Aid:

CNTY 19,991,024

TOWN 144,476

PROPERTY TAXPAYER'S BILL OF RIGHTS

The Total Assessed Value of this property is:

The Uniform Percentage of Value used to establish assessments in your municipality was: The assessor estimates the Full Market Value of this property as of July 1, 2012 was:

If you feel your assessment is too high, you have the right to seek a reduction in the future. For further information, please talk to your assessor or go to www.cattco.org/real_property. Please note that the period for filing complaints

on the above assessment has passed.

Value Tax Purpose Full Value Estimate Value Exemption Exemption Tax Purpose Full Value Estimate

PROPERTY TAXES <u>Taxing Purpose</u>	Total Tax Levy	% Change From <u>Prior Year</u>	Taxable Assessed Value or Units	Rates per \$1000 or per Unit	Tax Amount
County Tax - 2014	1,022,579	5.0	9,200.00	13.406789	123.34
Medicaid	600,078	-2.0	9,200.00	7.867488	72.38
Town Tax - 2014	414,872	36.5	9,200.00	5.419489	49.86
West Valley Fire TOTAL	167,093	0.0	9,200.00	2.094571	19.27
If 65 or over, and this is your primary residence, you may be					
aliaible for a Cu Citizen examption	Vou must apply by 2/1				

eligible for a Sr. Citizen exemption. You must apply by 3/1. For more information, call your assessor at 716/942-6016 Town Clerk/Tax Collector Office has been moved to the Front of the building. Please use front door.

NRF Property description(s): 15 05 06

PENALTY SCHEDULE	Penalty/Interest	Amount	Total Due
Due By: 01/31/2014	0.00	264.85	264.85
02/28/2014	2.65	264.85	267.50
03/31/2014	5.30	264.85	270.15

TOTAL TAXES DUE

\$264.85

001422

\$264.85

20.004-1-42

TOTAL TAXES DUE

Apply For Third Party Notification By: 11/30/2014

West Valley Central

Felton Hill Rd

Bill No.

042200

Bank Code

CHECK BOX [] AND RETURN ENTIRE BILL FOR RECEIPT

2014 TOWN & COUNTY TAXES RECEIVER'S STUB Ashford

Pay By: 01/31/2014 0.00 264.85 264.85 02/28/2014 2.65 264.85 267.50 03/31/2014 5.30 264.85 270.15

Adrian Realty Co Csx Tax Dept J910 500 Water St Jacksonville, FL 32202

Town of:

School:



* For Fiscal Year 01/01/2014 to 12/31/2014

* Warrant Date 12/11/2013

Bill No. Sequence No.

001423

Page No. 1 of 1

1451

MAKE CHECKS PAYABLE TO:

Patricia R Dashnaw, Tax Coll PO Box 306

West Valley, NY 14171

716-942-6016 ext 8

TO PAY IN PERSON

Ashford Community Center 9377 Route 240 West Valley Jan Tu/Th 8-5 W 5-7 Sat 9-11 Feb Tu 8-2 Th 12-5

Mar Tu 8-2 Th 12-5

American Tower Co PO Box 723597 Atlanta, GA 31139

SWIS S/B/L ADDRESS & LEGAL DESCRIPTION & CK DIGIT

10.003-2-15.1/2 042200

Address: Henrietta Rd Town of: Ashford

Griffith Institute School:

NYS Tax & Finance School District Code:

206,900

62.00

333,710

837 - Cell Tower Roll Sect. 6

Parcel Acreage: 0.01 Account No.

Bank Code

Estimated State Aid:

CNTY 19,991,024

TOWN 144,476

PROPERTY TAXPAYER'S BILL OF RIGHTS

The Total Assessed Value of this property is:

For more information, call your assessor at 716/942-6016 Town Clerk/Tax Collector Office has been moved to the

The Uniform Percentage of Value used to establish assessments in your municipality was:

The assessor estimates the Full Market Value of this property as of July 1, 2012 was:

If you feel your assessment is too high, you have the right to seek a reduction in the future. For further information, please talk to your assessor or go to www.cattco.org/real_property. Please note that the period for filing complaints on the above assessment has passed.

Value Tax Purpose Full Value Estimate Value Exemption Exemption Tax Purpose Full Value Estimate

PROPERTY TAXES <u>Taxing Purpose</u>	Total Tax Levy	% Change From <u>Prior Year</u>	Taxable Assessed Value or Units	Rates per \$1000 or per Unit	Tax Amount		
County Tax - 2014	1,022,579	5.0	206,900.00	13.406789	2,773.86		
Medicaid	600,078	-2.0	206,900.00	7.867488	1,627.78		
Town Tax - 2014	414,872	36.5	206,900.00	5.419489	1,121.29		
West Valley Fire TOTAL	167,093	0.0	206,900.00	2.094571	433.37		
If 65 or over, and this is your primary residence, you may be							
eligible for a Sr. Citizen exemption. You must apply by 3/1.							

Property description(s): LEASED LAND

Front of the building. Please use front door.

PENALTY SCHEDULE	Penalty/Interest	Amount	Total Due	
Due By: 01/31/2014	0.00	5,956.30	5,956.30	
02/28/2014	59.56	5,956.30	6,015.86	
03/31/2014	119.13	5,956.30	6,075.43	

TOTAL TAXES DUE

\$5,956.30

001423

Apply For Third Party Notification By: 11/30/2014

Henrietta Rd

CHECK BOX [] AND RETURN ENTIRE BILL FOR RECEIPT

2014 TOWN & COUNTY TAXES RECEIVER'S STUB Ashford Town of: School: Griffith Institute

Pay By: 01/31/2014 0.00 5,956.30 5.956.30 02/28/2014 59.56 5,956.30 6,015.86 03/31/2014 119.13 5,956.30 6,075.43

TOTAL TAXES DUE \$5,956.30

042200 10.003-2-15.1/2

Bill No.

Bank Code

American Tower Co PO Box 723597 Atlanta, GA 31139

* For Fiscal Year 01/01/2014 to 12/31/2014

* Warrant Date 12/11/2013

Bill No. Sequence No.

Page No.

001427 1452

1 of 1

MAKE CHECKS PAYABLE TO:

Patricia R Dashnaw, Tax Coll

PO Box 306

West Valley, NY 14171

716-942-6016 ext 8

TO PAY IN PERSON

Ashford Community Center 9377 Route 240 West Valley Jan Tu/Th 8-5 W 5-7 Sat 9-11

Feb Tu 8-2 Th 12-5

Mar Tu 8-2 Th 12-5

Crown Atlantic Co Llc

Pmb 353

4017 Washington Rd McMurray, PA 15317 SWIS S/B/L ADDRESS & LEGAL DESCRIPTION & CK DIGIT

19.004-2-8.1/1 042200

Address: Fox Valley Rd

Town of: Ashford

School: West Valley Central

NYS Tax & Finance School District Code:

89,400

62.00

144,194

837 - Cell Tower Roll Sect. 6

Parcel Acreage:

Account No.

Bank Code

CNTY 19,991,024 **Estimated State Aid:**

0.00

TOWN 144,476

PROPERTY TAXPAYER'S BILL OF RIGHTS

The Total Assessed Value of this property is:

The Uniform Percentage of Value used to establish assessments in your municipality was:

The assessor estimates the Full Market Value of this property as of July 1, 2012 was:

If you feel your assessment is too high, you have the right to seek a reduction in the future. For further information, please talk to your assessor or go to www.cattco.org/real_property. Please note that the period for filing complaints

on the above assessment has passed.

Value Tax Purpose Full Value Estimate Value Exemption Exemption Tax Purpose Full Value Estimate

PROPERTY TAXE Taxing Purpose	<u>S</u>	Total Tax Levy	% Change From <u>Prior Year</u>	Taxable Assessed Value or Units	Rates per \$1000 or per Unit	Tax Amount
County Tax - 2014		1,022,579	5.0	89,400.00	13.406789	1,198.57
Medicaid		600,078	-2.0	89,400.00	7.867488	703.35
Town Tax - 2014		414,872	36.5	89,400.00	5.419489	484.50
West Valley Fire	TOTAL	167,093	0.0	89,400.00	2.094571	187.25
If 65 or over, and this	s is your prima	ry residence, you may be				

eligible for a Sr. Citizen exemption. You must apply by 3/1. For more information, call your assessor at 716/942-6016 Town Clerk/Tax Collector Office has been moved to the Front of the building. Please use front door.

Property description(s): LEASED LAND SCHICHTEL

Ashford

West Valley Central

Fox Valley Rd

Penaity/Interest	<u>Amount</u>	<u> 1 otal Due</u>
0.00	2,573.67	2,573.67
25.74	2,573.67	2,599.41
51.47	2,573.67	2,625.14
	0.00 25.74	0.00 2,573.67 25.74 2,573.67

TOTAL TAXES DUE

\$2,573.67

001427

Apply For Third Party Notification By: 11/30/2014

CHECK BOX [] AND RETURN ENTIRE BILL FOR RECEIPT

2014 TOWN & COUNTY TAXES RECEIVER'S STUB

Pay By: 01/31/2014 0.00 2,573.67

2,573.67 02/28/2014 25.74 2,573.67 2,599.41 03/31/2014 51.47 2,625.14 2,573.67

TOTAL TAXES DUE \$2,573.67

042200 19.004-2-8.1/1

Bill No.

Bank Code

Crown Atlantic Co Llc Pmb 353 4017 Washington Rd McMurray, PA 15317

Town of:

School:



* For Fiscal Year 01/01/2014 to 12/31/2014

* Warrant Date 12/11/2013

Bill No. Sequence No.

001428 1453

Page No. 1 of 1

MAKE CHECKS PAYABLE TO:

Patricia R Dashnaw, Tax Coll PO Box 306

West Valley, NY 14171

716-942-6016 ext 8

TO PAY IN PERSON

Ashford Community Center 9377 Route 240 West Valley Jan Tu/Th 8-5 W 5-7 Sat 9-11

Feb Tu 8-2 Th 12-5 Mar Tu 8-2 Th 12-5

National Fuel Gas Dist Attn: Real Property Tax

6363 Main St

Williamsville, NY 14221-5887

SWIS S/B/L ADDRESS & LEGAL DESCRIPTION & CK DIGIT

622.000-9905-123.700/200 042200

Address: 011903 Measn & Reg Structure

Town of: Ashford

School: West Valley Central

NYS Tax & Finance School District Code:

3.061

62.00

4,937

885 - Gas Outside Roll Sect. 6

0.00

Parcel Acreage:

Account No.

Estimated State Aid:

Bank Code

CNTY 19,991,024

TOWN 144,476

PROPERTY TAXPAYER'S BILL OF RIGHTS

The Total Assessed Value of this property is:

For more information, call your assessor at 716/942-6016 Town Clerk/Tax Collector Office has been moved to the

Front of the building. Please use front door.

The Uniform Percentage of Value used to establish assessments in your municipality was:

The assessor estimates the Full Market Value of this property as of July 1, 2012 was: If you feel your assessment is too high, you have the right to seek a reduction in the future. For further information,

please talk to your assessor or go to www.cattco.org/real_property. Please note that the period for filing complaints on the above assessment has passed.

Value Tax Purpose Full Value Estimate Value Exemption Exemption Tax Purpose Full Value Estimate

PROPERTY TAXES Taxing Purpose	Total Tax Levy	% Change From <u>Prior Year</u>	Taxable Assessed Value or Units	Rates per \$1000 or per Unit	Tax Amount
County Tax - 2014	1,022,579	5.0	3,061.00	13.406789	41.04
Medicaid	600,078	-2.0	3,061.00	7.867488	24.08
Town Tax - 2014	414,872	36.5	3,061.00	5.419489	16.59
West Valley Fire TOT	AL 167,093	0.0	3,061.00	2.094571	6.41
West Valley Light TOT	AL 9,239	0.0	3,061.00	.743235	2.28
If 65 or over, and this is you	r primary residence, you may be				
eligible for a Sr. Citizen exer	nption. You must apply by 3/1.				

PENALTY SCHEDULE	Penalty/Interest	Amount	Total Due	TOTAL TAYES DIE
Due By: 01/31/2014	0.00	90.40	90.40	TOTAL TAXES DUE
02/28/2014	0.90	90.40	91.30	
03/31/2014	1.81	90.40	92.21	

\$90.40

\$90.40

Apply For Third Party Notification By: 11/30/2014

03/31/2014

CHECK BOX [] AND RETURN ENTIRE BILL FOR RECEIPT

Bill No. 001428 2014 TOWN & COUNTY TAXES 622.000-9905-123.700/200 RECEIVER'S STUB 042200 Ashford Town of: 90.40 Bank Code Pay By: 01/31/2014 0.00 90.40 School: West Valley Central 02/28/2014 0.90 90.40 91.30 Property Address: 011903 Measn & Reg Structure TOTAL TAXES DUE

National Fuel Gas Dist Attn: Real Property Tax 6363 Main St Williamsville, NY 14221-5887



90.40

92.21

1.81

* For Fiscal Year 01/01/2014 to 12/31/2014

* Warrant Date 12/11/2013

Bill No. Sequence No. Page No.

001432 1454

1 of 1

MAKE CHECKS PAYABLE TO:

Patricia R Dashnaw, Tax Coll

PO Box 306 West Valley, NY 14171

716-942-6016 ext 8

TO PAY IN PERSON

Ashford Community Center 9377 Route 240 West Valley Jan Tu/Th 8-5 W 5-7 Sat 9-11

Feb Tu 8-2 Th 12-5 Mar Tu 8-2 Th 12-5

National Fuel Gas Supply Real Property Tax Dept

6363 Main St

Williamsville, NY 14221-5887

SWIS S/B/L ADDRESS & LEGAL DESCRIPTION & CK DIGIT

622.000-9918-123.710/201 042200

Address: 011955 Meas & Reg Station

Town of: Ashford

Griffith Institute **School:**

NYS Tax & Finance School District Code:

883 - Gas Trans Im Roll Sect. 6

Parcel Acreage: Account No.

Bank Code

Estimated State Aid:

7,949

62.00

12.821

CNTY 19,991,024 TOWN 144,476

0.00

PROPERTY TAXPAYER'S BILL OF RIGHTS

The Total Assessed Value of this property is:

The Uniform Percentage of Value used to establish assessments in your municipality was:

The assessor estimates the Full Market Value of this property as of July 1, 2012 was:

If you feel your assessment is too high, you have the right to seek a reduction in the future. For further information, please talk to your assessor or go to www.cattco.org/real_property. Please note that the period for filing complaints on the above assessment has passed.

For more information, call your assessor at 716/942-6016 Town Clerk/Tax Collector Office has been moved to the

Front of the building. Please use front door.

Value Tax Purpose Full Value Estimate Value Exemption Exemption Tax Purpose Full Value Estimate

PROPERTY TAXES Taxing Purpose	Total Tax Levy	% Change From <u>Prior Year</u>	Taxable Assessed Value or Units	Rates per \$1000 or per Unit	Tax Amount
County Tax - 2014	1,022,579	5.0	7,949.00	13.406789	106.57
Medicaid	600,078	-2.0	7,949.00	7.867488	62.54
Town Tax - 2014	414,872	36.5	7,949.00	5.419489	43.08
West Valley Fire TOTAL	167,093	0.0	7,949.00	2.094571	16.65
If 65 or over, and this is your primar	y residence, you may be				
eligible for a Sr. Citizen exemption.	You must apply by 3/1.				

PENALT	Y SCHEDULE	Penalty/Interest	Amount	Total Due
Due By:	01/31/2014	0.00	228.84	228.84
	02/28/2014	2.29	228.84	231.13
	03/31/2014	4.58	228.84	233.42

TOTAL TAXES DUE

\$228.84

Apply For Third Party Notification By: 11/30/2014

CHECK BOX [] AND RETURN ENTIRE BILL FOR RECEIPT

Bill No. 001432 2014 TOWN & COUNTY TAXES 622.000-9918-123.710/201 RECEIVER'S STUB 042200 Ashford Town of: **Bank Code** Pay By: 01/31/2014 0.00 228.84 228.84 School: Griffith Institute

02/28/2014 2.29 228.84 231.13 Property Address: TOTAL TAXES DUE 011955 Meas & Reg Station 233.42 03/31/2014 4.58 228.84 \$228.84

National Fuel Gas Supply Real Property Tax Dept 6363 Main St Williamsville, NY 14221-5887



* For Fiscal Year 01/01/2014 to 12/31/2014

* Warrant Date 12/11/2013

Bill No. Sequence No.

001424 1455

Page No. 1 of 1

MAKE CHECKS PAYABLE TO:

Patricia R Dashnaw, Tax Coll

PO Box 306

West Valley, NY 14171

716-942-6016 ext 8

TO PAY IN PERSON

Ashford Community Center 9377 Route 240 West Valley Jan Tu/Th 8-5 W 5-7 Sat 9-11

Feb Tu 8-2 Th 12-5

Citizens Telecom Uci 3 Highridge Park Stamford, CT 06905

Mar Tu 8-2 Th 12-5

SWIS S/B/L ADDRESS & LEGAL DESCRIPTION & CK DIGIT

29.011-1-7 042200 Address: Main St Town of: Ashford

West Valley Central School:

NYS Tax & Finance School District Code:

46,800

62.00

75,484

831 - Tele Comm Roll Sect. 6 **Parcel Dimensions:** 72.00 X 109.95

Account No. 0801 **Bank Code** C

Estimated State Aid:

CNTY 19,991,024

TOWN 144,476

PROPERTY TAXPAYER'S BILL OF RIGHTS

The Total Assessed Value of this property is:

The Uniform Percentage of Value used to establish assessments in your municipality was: The assessor estimates the Full Market Value of this property as of July 1, 2012 was:

If you feel your assessment is too high, you have the right to seek a reduction in the future. For further information, please talk to your assessor or go to www.cattco.org/real_property. Please note that the period for filing complaints

on the above assessment has passed.

For more information, call your assessor at 716/942-6016 Town Clerk/Tax Collector Office has been moved to the

Front of the building. Please use front door.

Value Tax Purpose Full Value Estimate Value Exemption Exemption Tax Purpose Full Value Estimate

PROPERTY TAXE <u>Taxing Purpose</u>	<u>S</u>	Total Tax Levy	% Change From <u>Prior Year</u>	Taxable Assessed Value or Units	Rates per \$1000 or per Unit	Tax Amount
County Tax - 2014		1,022,579	5.0	46,800.00	13.406789	627.44
Medicaid		600,078	-2.0	46,800.00	7.867488	368.20
Town Tax - 2014		414,872	36.5	46,800.00	5.419489	253.63
West Valley Fire	TOTAL	167,093	0.0	46,800.00	2.094571	98.03
West Valley Light	TOTAL	9,239	0.0	46,800.00	.743235	34.78
If 65 or over, and this	s is your prima	ry residence, you may be				
eligible for a Sr. Citiz	zen exemption	. You must apply by 3/1.				

BUILDING AND LAND Property description(s): LOC # 888888 1.0000 WEST VALLEY

PENALTY SCHEDULE	Penalty/Interest	Amount	Total Due	TOTAL TAVECDIE
Due By: 01/31/2014	0.00	1,382.08	1,382.08	TOTAL TAXES DUE
02/28/2014	13.82	1,382.08	1,395.90	
03/31/2014	27.64	1.382.08	1.409.72	

\$1,382.08

Apply For Third Party Notification By: 11/30/2014

CHECK BOX [] AND RETURN ENTIRE BILL FOR RECEIPT

Bill No. 001424 2014 TOWN & COUNTY TAXES 042200 RECEIVER'S STUB 29.011-1-7 Ashford Town of: Pay By: 01/31/2014 **Bank Code** C 0.00 1.382.08 1.382.08 School: West Valley Central 02/28/2014 13.82 1,382.08 1,395.90 Property Address: TOTAL TAXES DUE Main St 03/31/2014 27.64 1,382.08 1,409.72 \$1,382.08

Citizens Telecom Uci 3 Highridge Park Stamford, CT 06905



* For Fiscal Year 01/01/2014 to 12/31/2014

* Warrant Date 12/11/2013

Bill No. Sequence No.

001425 1456

Page No. 1 of 1

MAKE CHECKS PAYABLE TO:

Patricia R Dashnaw, Tax Coll PO Box 306

West Valley, NY 14171

716-942-6016 ext 8

TO PAY IN PERSON

Ashford Community Center 9377 Route 240 West Valley Jan Tu/Th 8-5 W 5-7 Sat 9-11

Feb Tu 8-2 Th 12-5 Mar Tu 8-2 Th 12-5

Citizens Telecom Uci 3 Highridge Park Stamford, CT 06905

SWIS S/B/L ADDRESS & LEGAL DESCRIPTION & CK DIGIT

622.000-9905-618.750/188 042200

Address: Outside Plant Town of: Ashford

West Valley Central School:

NYS Tax & Finance School District Code:

227,173

366,408

62.00

836 - Telecom. eq. Roll Sect. 6

Parcel Acreage: 0.00 Account No. 0881 **Bank Code** C

Estimated State Aid:

CNTY 19,991,024

TOWN 144,476

PROPERTY TAXPAYER'S BILL OF RIGHTS

The Total Assessed Value of this property is:

The Uniform Percentage of Value used to establish assessments in your municipality was: The assessor estimates the Full Market Value of this property as of July 1, 2012 was:

If you feel your assessment is too high, you have the right to seek a reduction in the future. For further information, please talk to your assessor or go to www.cattco.org/real_property. Please note that the period for filing complaints

on the above assessment has passed.

For more information, call your assessor at 716/942-6016 Town Clerk/Tax Collector Office has been moved to the

Front of the building. Please use front door.

Exemption	Value	Tax Purpose	Full Value Estimate	Exemption	Value	Tax Purpose	Full Value Estimate
Exchiption	v aruc	Tux Turpose	I dii value Estillate	Excliption	v aruc	Tax Turpose	Tull value Estillate

PROPERTY TAXE Taxing Purpose	<u> 2S</u>	Total Tax Levy	% Change From Prior Year	Taxable Assessed Value or Units	Rates per \$1000 or per Unit	Tax Amount
					<u></u>	
County Tax - 2014		1,022,579	5.0	227,173.00	13.406789	3,045.66
Medicaid		600,078	-2.0	227,173.00	7.867488	1,787.28
Town Tax - 2014		414,872	36.5	227,173.00	5.419489	1,231.16
West Valley Fire	TOTAL	167,093	0.0	227,173.00	2.094571	475.83
Ashford Light	TOTAL	2,311	0.0	227.00	.560332	0.13
If 65 or over, and thi	s is your prima	ry residence, you may be				
eligible for a Sr. Citi	zen exemption	You must apply by 3/1.				

POLES WIRE CABLES ETC Property description(s): LOC # 888888 .9933 WEST VALLEY

PENALTY SCHEDULE	Penalty/Interest	Amount	Total Due	TOTAL TAVECDIE
Due By: 01/31/2014	0.00	6,540.06	6,540.06	TOTAL TAXES DUE
02/28/2014	65.40	6,540.06	6,605.46	
03/31/2014	130.80	6,540.06	6,670.86	

\$6,540.06

Apply For Third Party Notification By: 11/30/2014

CHECK BOX [] AND RETURN ENTIRE BILL FOR RECEIPT

Bill No. 001425 2014 TOWN & COUNTY TAXES 622.000-9905-618.750/188 RECEIVER'S STUB 042200 Ashford Town of: Pay By: 01/31/2014 Bank Code C 0.00 6,540.06 6,540.06 School: West Valley Central 02/28/2014 65.40 6,540.06 6,605.46 Property Address: Outside Plant TOTAL TAXES DUE 03/31/2014 130.80 6,540.06 6,670.86 \$6,540.06

Citizens Telecom Uci 3 Highridge Park Stamford, CT 06905



* For Fiscal Year 01/01/2014 to 12/31/2014

* Warrant Date 12/11/2013

Bill No. Sequence No. Page No.

001426

1457 1 of 1

MAKE CHECKS PAYABLE TO:

Patricia R Dashnaw, Tax Coll PO Box 306

West Valley, NY 14171

716-942-6016 ext 8

TO PAY IN PERSON

Ashford Community Center 9377 Route 240 West Valley Jan Tu/Th 8-5 W 5-7 Sat 9-11 Feb Tu 8-2 Th 12-5

Mar Tu 8-2 Th 12-5

Citizens Telecon Uci Tax Dept

3 High Ridge Park Stamford, CT 06905

SWIS S/B/L ADDRESS & LEGAL DESCRIPTION & CK DIGIT

622.000-9918-618.750/188 042200

Address: Outside Plant Town of: Ashford

Griffith Institute School:

NYS Tax & Finance School District Code:

836 - Telecom. eq. Roll Sect. 6

1.532

62.00

2,471

Parcel Acreage: 0.00 Account No. 1078 **Bank Code** C

Estimated State Aid:

CNTY 19,991,024

TOWN 144,476

PROPERTY TAXPAYER'S BILL OF RIGHTS

The Total Assessed Value of this property is:

The Uniform Percentage of Value used to establish assessments in your municipality was: The assessor estimates the Full Market Value of this property as of July 1, 2012 was:

If you feel your assessment is too high, you have the right to seek a reduction in the future. For further information, please talk to your assessor or go to www.cattco.org/real_property. Please note that the period for filing complaints

on the above assessment has passed.

Value Tax Purpose Full Value Estimate Value Exemption Exemption Tax Purpose Full Value Estimate

PROPERTY TAXES <u>Taxing Purpose</u>	Total Tax Levy	% Change From <u>Prior Year</u>	Taxable Assessed Value or Units	Rates per \$1000 or per Unit	Tax Amount
County Tax - 2014	1,022,579	5.0	1,532.00	13.406789	20.54
Medicaid	600,078	-2.0	1,532.00	7.867488	12.05
Town Tax - 2014	414,872	36.5	1,532.00	5.419489	8.30
West Valley Fire TOTAL	167,093	0.0	1,532.00	2.094571	3.21
West Valley Light TOTAL	9,239	0.0	536.00	.743235	0.40
If 65 or over, and this is your primary	residence, vou may be				

eligible for a Sr. Citizen exemption. You must apply by 3/1. For more information, call your assessor at 716/942-6016 Town Clerk/Tax Collector Office has been moved to the Front of the building. Please use front door.

.0067 SPRINGVILLE POLES WIRE CABLES ETC Property description(s): LOC #888888

PENALTY SCHEDULE	Penalty/Interest	Amount	Total Due	TOTAL TAVECDIE
Due By: 01/31/2014	0.00	44.50	44.50	TOTAL TAXES DUE
02/28/2014	0.45	44.50	44.95	
03/31/2014	0.89	44.50	45.39	

\$44.50

Apply For Third Party Notification By: 11/30/2014

Taxes paid by_

CHECK BOX [] AND RETURN ENTIRE BILL FOR RECEIPT

		20	014 TOWN & (COUNTY TAX	KES		BIII No.	001426
Town of:	Ashford		RECEIVER'S	S STUB		042200	622.000-9918-6	18.750/188
School:	Griffith Institute	Pay By:	01/31/2014	0.00	44.50	44.50	Bank Code	\mathbf{C}
Property Address:	Outside Plant		02/28/2014	0.45	44.50	44.95	TOTAL TA	XES DUE
	Campac I mil		03/31/2014	0.89	44.50	45.39		\$44.50

Citizens Telecon Uci Tax Dept 3 High Ridge Park Stamford, CT 06905



* For Fiscal Year 01/01/2014 to 12/31/2014

* Warrant Date 12/11/2013

Bill No. Sequence No.

001429

1 of 1

Page No.

1458

MAKE CHECKS PAYABLE TO:

Patricia R Dashnaw, Tax Coll

West Valley, NY 14171

PO Box 306

716-942-6016 ext 8

TO PAY IN PERSON

Ashford Community Center 9377 Route 240 West Valley Jan Tu/Th 8-5 W 5-7 Sat 9-11

Feb Tu 8-2 Th 12-5 Mar Tu 8-2 Th 12-5

National Fuel Gas Dist Attn: Real Property Tax

6363 Main St

Williamsville, NY 14221-5887

SWIS S/B/L ADDRESS & LEGAL DESCRIPTION & CK DIGIT

622.000-9905-123.700/288 042200

Address: **Total Gas Dist** Town of: Ashford

West Valley Central School:

NYS Tax & Finance School District Code:

666,274

1.074.635

62.00

885 - Gas Outside Roll Sect. 6

Parcel Acreage: 0.00 Account No. 0877 **Bank Code** \mathbf{C}

Estimated State Aid:

CNTY 19,991,024

TOWN 144,476

PROPERTY TAXPAYER'S BILL OF RIGHTS

The Total Assessed Value of this property is:

The Uniform Percentage of Value used to establish assessments in your municipality was: The assessor estimates the Full Market Value of this property as of July 1, 2012 was:

If you feel your assessment is too high, you have the right to seek a reduction in the future. For further information, please talk to your assessor or go to www.cattco.org/real_property. Please note that the period for filing complaints

on the above assessment has passed.

For more information, call your assessor at 716/942-6016 Town Clerk/Tax Collector Office has been moved to the

Front of the building. Please use front door.

Exemption	Value	Tax Purpose	Full Value Estimate	Exemption	Value	Tax Purpose	Full Value Estimate
Exchiption	v aruc	Tux Turpose	I dii value Estillate	Excliption	v aruc	Tax Turpose	Tull value Estillate

PROPERTY TAXES		% Change From	Taxable Assessed Value or Units	Rates per \$1000	
Taxing Purpose	Total Tax Levy	Prior Year		or per Unit	Tax Amount
County Tax - 2014	1,022,579	5.0	666,274.00	13.406789	8,932.59
Medicaid	600,078	-2.0	666,274.00	7.867488	5,241.90
Town Tax - 2014	414,872	36.5	666,274.00	5.419489	3,610.86
West Valley Fire TOTA	L 167,093	0.0	666,274.00	2.094571	1,395.56
West Valley Light TOTA	L 9,239	0.0	71,491.00	.743235	53.13
If 65 or over, and this is your	primary residence, you may be				
eligible for a Sr. Citizen exen	option. You must apply by 3/1.				

Property description(s): LOC #888888 11016 11903 .79 WEST VALLEY FT. **GAS DIST 11916**

PENALTY SCHEDULE	Penalty/Interest	<u>Amount</u>	Total Due	TOTAL TAYED DIE
Due By: 01/31/2014	0.00	19,234.04	19,234.04	TOTAL TAXES DUE
02/28/2014	192.34	19,234.04	19,426.38	
03/31/2014	384.68	19.234.04	19.618.72	

\$19,234.04

Apply For Third Party Notification By: 11/30/2014

CHECK BOX [] AND RETURN ENTIRE BILL FOR RECEIPT

Bill No. 001429 2014 TOWN & COUNTY TAXES 622.000-9905-123.700/288 RECEIVER'S STUB 042200 Ashford Town of: Pay By: 01/31/2014 19,234.04 Bank Code C 0.00 19,234.04 School: West Valley Central 02/28/2014 192.34 19,234.04 19,426.38 Property Address: Total Gas Dist TOTAL TAXES DUE 03/31/2014 384.68 19,234.04 19,618.72 \$19,234.04

National Fuel Gas Dist Attn: Real Property Tax 6363 Main St Williamsville, NY 14221-5887



* For Fiscal Year 01/01/2014 to 12/31/2014

* Warrant Date 12/11/2013

Bill No. Sequence No.

001430 1459

Page No. 1 of 1

MAKE CHECKS PAYABLE TO:

Patricia R Dashnaw, Tax Coll

PO Box 306

West Valley, NY 14171

716-942-6016 ext 8

TO PAY IN PERSON

Ashford Community Center 9377 Route 240 West Valley Jan Tu/Th 8-5 W 5-7 Sat 9-11

Feb Tu 8-2 Th 12-5 Mar Tu 8-2 Th 12-5

National Fuel Gas Dist Attn: Real Property Tax

6363 Main St

Williamsville, NY 14221-5887

SWIS S/B/L ADDRESS & LEGAL DESCRIPTION & CK DIGIT

622.000-9918-123.700/288 042200

Op & Mrs Equip Address:

Town of: Ashford

Griffith Institute **School:**

NYS Tax & Finance School District Code:

302,148

487,335

62.00

885 - Gas Outside Roll Sect. 6

Parcel Acreage: 0.00 Account No. 1080

Bank Code \mathbf{C}

Estimated State Aid:

CNTY 19,991,024

TOWN 144,476

PROPERTY TAXPAYER'S BILL OF RIGHTS

The Total Assessed Value of this property is:

The Uniform Percentage of Value used to establish assessments in your municipality was: The assessor estimates the Full Market Value of this property as of July 1, 2012 was:

If you feel your assessment is too high, you have the right to seek a reduction in the future. For further information, please talk to your assessor or go to www.cattco.org/real_property. Please note that the period for filing complaints

on the above assessment has passed.

Value Tax Purpose Full Value Estimate Value Exemption Exemption Tax Purpose Full Value Estimate

PROPERTY TAXES	<u>S</u>		% Change From	Taxable Assessed Value or Units	Rates per \$1000	
Taxing Purpose		Total Tax Levy	Prior Year		or per Unit	Tax Amount
County Tax - 2014		1,022,579	5.0	302,148.00	13.406789	4,050.83
Medicaid		600,078	-2.0	302,148.00	7.867488	2,377.15
Town Tax - 2014		414,872	36.5	302,148.00	5.419489	1,637.49
West Valley Fire	TOTAL	167,093	0.0	302,148.00	2.094571	632.87
West Valley Light	TOTAL	9,239	0.0	32,420.00	.743235	24.10
If 65 or over and this	is vour prima	ry residence, you may be				

If 65 or over, and this is your primary residence, you may be eligible for a Sr. Citizen exemption. You must apply by 3/1. For more information, call your assessor at 716/942-6016 Town Clerk/Tax Collector Office has been moved to the Front of the building. Please use front door.

Property description(s): LOC #88888 11016 11903 .2030 SPRINGVILLE (GI) GAS DIST

PENALTY SCHEDULE	Penalty/Interest	Amount	Total Due	TOTAL TAYED DIE
Due By: 01/31/2014	0.00	8,722.44	8,722.44	TOTAL TAXES DUE
02/28/2014	87.22	8,722.44	8,809.66	
03/31/2014	174.45	8,722.44	8,896.89	

\$8,722.44

Apply For Third Party Notification By: 11/30/2014

CHECK BOX [] AND RETURN ENTIRE BILL FOR RECEIPT

Bill No. 001430 2014 TOWN & COUNTY TAXES 622.000-9918-123.700/288 RECEIVER'S STUB 042200 Ashford Town of: Pay By: 01/31/2014 Bank Code C 0.00 8,722,44 8,722,44 School: Griffith Institute 02/28/2014 87.22 8,722.44 8,809.66 Property Address: TOTAL TAXES DUE Op & Mrs Equip 03/31/2014 174.45 8.722.44 8,896.89 \$8,722.44

National Fuel Gas Dist Attn: Real Property Tax 6363 Main St Williamsville, NY 14221-5887



* For Fiscal Year 01/01/2014 to 12/31/2014

* Warrant Date 12/11/2013

Bill No. Sequence No.

001431 1460

Page No. 1 of 1

MAKE CHECKS PAYABLE TO:

Patricia R Dashnaw, Tax Coll PO Box 306

West Valley, NY 14171

716-942-6016 ext 8

TO PAY IN PERSON

Ashford Community Center 9377 Route 240 West Valley Jan Tu/Th 8-5 W 5-7 Sat 9-11

Feb Tu 8-2 Th 12-5 Mar Tu 8-2 Th 12-5

National Fuel Gas Supply Real Property Tax Dept

6363 Main St

Williamsville, NY 14221-5887

SWIS S/B/L ADDRESS & LEGAL DESCRIPTION & CK DIGIT

042200 622.000-9905-123.710/288

Address: Op & Mrs Equip

Town of: Ashford

School: West Valley Central

NYS Tax & Finance School District Code:

806,466

1,300,752

62.00

883 - Gas Trans Im Roll Sect. 6

Parcel Acreage: 0.00 Account No. 0876

Account No. 0876 Bank Code C

Estimated State Aid:

CNTY 19,991,024

TOWN 144,476

PROPERTY TAXPAYER'S BILL OF RIGHTS
The Total Assessed Value of this property is:

The Uniform Percentage of Value used to establish assessments in your municipality was:

The assessor estimates the Full Market Value of this property as of July 1, 2012 was:

If you feel your assessment is too high, you have the right to seek a reduction in the future. For further information, please talk to your assessor or go to www.cattco.org/real_property. Please note that the period for filing complaints

on the above assessment has passed.

Exemption Value Tax Purpose Full Value Estimate **Exemption** Value Tax Purpose Full Value Estimate

PROPERTY TAXES <u>Taxing Purpose</u>	Total Tax Levy	% Change From <u>Prior Year</u>	Taxable Assessed Value or Units	Rates per \$1000 or per Unit	Tax Amount
County Tax - 2014	1,022,579	5.0	806,466.00	13.406789	10,812.12
Medicaid	600,078	-2.0	806,466.00	7.867488	6,344.86
Town Tax - 2014	414,872	36.5	806,466.00	5.419489	4,370.63
If 65 or over, and this is your pr	imary residence, you may be				
eligible for a Sr. Citizen exempt	ion. You must apply by 3/1.				

eligible for a Sr. Citizen exemption. You must apply by 3. For more information, call your assessor at 716/942-6016 Town Clerk/Tax Collector Office has been moved to the Front of the building. Please use front door.

Property description(s): LOC #888888 & 11955 .6880 WEST VALLEY GAS TRANS

PENALTY SCHEDULE	Penalty/Interest	<u>Amount</u>	Total Due	TOTAL TAXES DIE
Due By: 01/31/2014	0.00	21,527.61	21,527.61	TOTAL TAXES DUE
02/28/2014	215.28	21,527.61	21,742.89	
03/31/2014	430.55	21.527.61	21.958.16	

\$21,527.61

Apply For Third Party Notification By: 11/30/2014

Taxes paid by _____CA CH

CHECK BOX [] AND RETURN ENTIRE BILL FOR RECEIPT

Bill No. 001431 2014 TOWN & COUNTY TAXES 622.000-9905-123.710/288 RECEIVER'S STUB 042200 Ashford Town of: Pay By: 01/31/2014 Bank Code C 0.00 21,527,61 21,527,61 School: West Valley Central 02/28/2014 215.28 21,527.61 21,742.89 Property Address: TOTAL TAXES DUE Op & Mrs Equip 03/31/2014 430.55 21,527.61 21,958.16 \$21,527.61

National Fuel Gas Supply Real Property Tax Dept 6363 Main St Williamsville, NY 14221-5887



* For Fiscal Year 01/01/2014 to 12/31/2014

* Warrant Date 12/11/2013

Bill No. Sequence No.

001433

1461

Page No. 1 of 1

MAKE CHECKS PAYABLE TO:

Patricia R Dashnaw, Tax Coll PO Box 306

West Valley, NY 14171

716-942-6016 ext 8

TO PAY IN PERSON

Ashford Community Center 9377 Route 240 West Valley Jan Tu/Th 8-5 W 5-7 Sat 9-11

Feb Tu 8-2 Th 12-5

Mar Tu 8-2 Th 12-5

National Fuel Gas Supply Real Property Tax Dept

6363 Main St

Williamsville, NY 14221-5887

SWIS S/B/L ADDRESS & LEGAL DESCRIPTION & CK DIGIT

622.000-9918-123.710/288 042200

Address: Op & Mrs Equip

Town of: Ashford

Griffith Institute **School:**

NYS Tax & Finance School District Code:

365,723

589,876

62.00

883 - Gas Trans Im Roll Sect. 6

Parcel Acreage: 0.00 1079 Account No. **Bank Code** \mathbf{C}

Estimated State Aid:

CNTY 19,991,024

TOWN 144,476

PROPERTY TAXPAYER'S BILL OF RIGHTS

The Total Assessed Value of this property is:

The Uniform Percentage of Value used to establish assessments in your municipality was: The assessor estimates the Full Market Value of this property as of July 1, 2012 was:

If you feel your assessment is too high, you have the right to seek a reduction in the future. For further information, please talk to your assessor or go to www.cattco.org/real_property. Please note that the period for filing complaints

on the above assessment has passed.

Value Tax Purpose Full Value Estimate Value Exemption Exemption Tax Purpose Full Value Estimate

PROPERTY TAXES			% Change From	Taxable Assessed Value or Units	Rates per \$1000	
Taxing Purpose		Total Tax Levy	Prior Year		or per Unit	Tax Amount
County Tax - 2014		1,022,579	5.0	365,723.00	13.406789	4,903.17
Medicaid		600,078	-2.0	365,723.00	7.867488	2,877.32
Town Tax - 2014		414,872	36.5	365,723.00	5.419489	1,982.03
West Valley Fire	TOTAL	167,093	0.0	365,723.00	2.094571	766.03
If 65 or over, and this	s is your prima	ry residence, you may be				

eligible for a Sr. Citizen exemption. You must apply by 3/1. For more information, call your assessor at 716/942-6016 Town Clerk/Tax Collector Office has been moved to the Front of the building. Please use front door.

Property description(s): LOC # 888888 & 11955 .3120 SPRINGVILLE (GI) GAS TRANS

PENALTY SCHEDULE	Penalty/Interest	<u>Amount</u>	Total Due	TOTAL TAVECDIE
Due By: 01/31/2014	0.00	10,528.55	10,528.55	TOTAL TAXES DUE
02/28/2014	105.29	10,528.55	10,633.84	
03/31/2014	210.57	10.528.55	10.739.12	

\$10,528.55

Apply For Third Party Notification By: 11/30/2014

Op & Mrs Equip

CHECK BOX [] AND RETURN ENTIRE BILL FOR RECEIPT

2014 TOWN & COUNTY TAXES RECEIVER'S STUB Ashford Town of: School: Griffith Institute

Pay By: 01/31/2014 0.00 10,528.55 02/28/2014 105.29 10,528.55 03/31/2014 210.57 10,528.55

10,528,55 10,633.84 10,739.12

042200

622.000-9918-123.710/288 Bank Code C

Bill No.

TOTAL TAXES DUE \$10,528.55

001433

National Fuel Gas Supply Real Property Tax Dept 6363 Main St Williamsville, NY 14221-5887

Property Address:



* For Fiscal Year 01/01/2014 to 12/31/2014

* Warrant Date 12/11/2013

Bill No. Sequence No. Page No.

001434 1462

1 of 1

SWIS S/B/L ADDRESS & LEGAL DESCRIPTION & CK DIGIT

MAKE CHECKS PAYABLE TO:

Patricia R Dashnaw, Tax Coll PO Box 306

West Valley, NY 14171

716-942-6016 ext 8

TO PAY IN PERSON

Ashford Community Center 9377 Route 240 West Valley Jan Tu/Th 8-5 W 5-7 Sat 9-11

Feb Tu 8-2 Th 12-5

Mar Tu 8-2 Th 12-5

Niagara Mohawk Power Corp 300 Erie Blvd West Syracuse, NY 13202

10.003-2-15.2 042200

Address: 7025 Henrietta Rd

Town of: Ashford

Griffith Institute School: NYS Tax & Finance School District Code:

884 - Elec Dist Ou Roll Sect. 6

Parcel Dimensions: 132.00 X 86.00

97,115

62.00

156,637

Account No. 1083 **Bank Code** C

Estimated State Aid:

CNTY 19,991,024

TOWN 144,476

PROPERTY TAXPAYER'S BILL OF RIGHTS

The Total Assessed Value of this property is:

The Uniform Percentage of Value used to establish assessments in your municipality was: The assessor estimates the Full Market Value of this property as of July 1, 2012 was:

If you feel your assessment is too high, you have the right to seek a reduction in the future. For further information, please talk to your assessor or go to www.cattco.org/real_property. Please note that the period for filing complaints

on the above assessment has passed.

Value Tax Purpose Full Value Estimate Value Exemption Exemption Tax Purpose Full Value Estimate

PROPERTY TAXE Taxing Purpose	<u>S</u>	Total Tax Levy	% Change From <u>Prior Year</u>	Taxable Assessed Value or Units	Rates per \$1000 or per Unit	Tax Amount
County Tax - 2014		1,022,579	5.0	97,115.00	13.406789	1,302.00
Medicaid		600,078	-2.0	97,115.00	7.867488	764.05
Town Tax - 2014		414,872	36.5	97,115.00	5.419489	526.31
West Valley Fire	TOTAL	167,093	0.0	97,115.00	2.094571	203.41
Ashford Light	TOTAL	2,311	0.0	204.00	.560332	0.11
West Valley Light	TOTAL	9,239	0.0	5,302.00	.743235	3.94
If 65 or over, and this	s is your prima	ary residence, you may be				

eligible for a Sr. Citizen exemption. You must apply by 3/1. For more information, call your assessor at 716/942-6016 Town Clerk/Tax Collector Office has been moved to the Front of the building. Please use front door.

Property description(s): 53	0: 53 06 07 NORTH ASHFORD SUBSTATION				
PENALTY SCHEDULE	Penalty/Interest	Amount	Total Due		
Due By: 01/31/2014	0.00	2,799.82	2,799.82		
02/28/2014	28.00	2,799.82	2.827.82		

56.00

2,799.82

TOTAL TAXES DUE

\$2,799.82

Apply For Third Party Notification By: 11/30/2014

CHECK BOX [] AND RETURN ENTIRE BILL FOR RECEIPT

2014 TOWN & COUNTY TAXES RECEIVER'S STUB

2,855.82

Pay By: 01/31/2014 0.00 2,799.82 2,799.82 02/28/2014 28.00 2,799.82 03/31/2014 2,799.82 56.00

2,827.82 2,855.82

042200 10.003-2-15.2 **Bank Code** C

Bill No.

TOTAL TAXES DUE \$2,799.82

001434

Niagara Mohawk Power Corp 300 Erie Blvd West Syracuse, NY 13202

Ashford

Griffith Institute


7025 Henrietta Rd

03/31/2014

Town of:

School:

Property Address:



* For Fiscal Year 01/01/2014 to 12/31/2014

* Warrant Date 12/11/2013

Bill No. Sequence No.

001435 1463

Page No. 1 of 1

MAKE CHECKS PAYABLE TO:

Patricia R Dashnaw, Tax Coll PO Box 306

West Valley, NY 14171

Ashford Community Center 9377 Route 240 West Valley Jan Tu/Th 8-5 W 5-7 Sat 9-11 Feb Tu 8-2 Th 12-5

TO PAY IN PERSON

Mar Tu 8-2 Th 12-5 716-942-6016 ext 8

> Niagara Mohawk Power Corp Real Estate Tax Dept 300 Erie Blvd West Syracuse, NY 13202

SWIS S/B/L ADDRESS & LEGAL DESCRIPTION & CK DIGIT

042200 29.007-1-31

Address: 5375 Felton Hill Rd

Town of: Ashford

West Valley Central School:

NYS Tax & Finance School District Code:

520,019

62.00

838,740

882 - Elec Trans I Roll Sect. 6 **Parcel Dimensions:** 100.00 X 170.00

Account No. 0869 **Bank Code** C

Estimated State Aid:

CNTY 19,991,024

TOWN 144,476

PROPERTY TAXPAYER'S BILL OF RIGHTS

The Total Assessed Value of this property is:

The Uniform Percentage of Value used to establish assessments in your municipality was: The assessor estimates the Full Market Value of this property as of July 1, 2012 was:

If you feel your assessment is too high, you have the right to seek a reduction in the future. For further information, please talk to your assessor or go to www.cattco.org/real_property. Please note that the period for filing complaints

on the above assessment has passed.

Exemption	Value	Tax Purpose	Full Value Estimate	Exemption	Value	Tax Purpose	Full Value Estimate
Exchiption	v aruc	Tux Turpose	I dii value Estillate	Excliption	v aruc	Tax Turpose	Tull value Estillate

PROPERTY TAXES Taxing Purpose	<u>S</u>	Total Tax Levy	% Change From <u>Prior Year</u>	Taxable Assessed Value or Units	Rates per \$1000 or per Unit	Tax Amount
County Tax - 2014		1,022,579	5.0	520,019.00	13.406789	6,971.79
Medicaid		600,078	-2.0	520,019.00	7.867488	4,091.24
Town Tax - 2014		414,872	36.5	520,019.00	5.419489	2,818.24
West Valley Fire	TOTAL	167,093	0.0	520,019.00	2.094571	1,089.22
Ashford Light	TOTAL	2,311	0.0	1,092.00	.560332	0.61
West Valley Light	TOTAL	9,239	0.0	28,393.00	.743235	21.10
If 65 or over, and this	is your prima	ry residence, you may be				
eligible for a Sr. Citiz	en exemption	. You must apply by 3/1.				

For more information, call your assessor at 716/942-6016 Town Clerk/Tax Collector Office has been moved to the Front of the building. Please use front door.

Property description(s): 14 05 06 WEST VALLEY SUBSTATION

PENALTY SCHEDULE	renaity/interest	Amount	10tai Due
Due By: 01/31/2014	0.00	14,992.20	14,992.20
02/28/2014	149.92	14,992.20	15,142.12
03/31/2014	299.84	14,992.20	15,292.04

TOTAL TAXES DUE

\$14,992.20

Apply For Third Party Notification By: 11/30/2014

West Valley Central

5375 Felton Hill Rd

CHECK BOX [] AND RETURN ENTIRE BILL FOR RECEIPT

2014 TOWN & COUNTY TAXES RECEIVER'S STUB Town of: Ashford

Pay By: 01/31/2014 0.00 14,992,20

14,992.20 Bank Code 02/28/2014 149.92 14,992.20 15,142.12 03/31/2014 299.84 14,992.20 15,292.04

TOTAL TAXES DUE \$14,992.20

C

001435

29.007-1-31

Bill No.

042200

Niagara Mohawk Power Corp Real Estate Tax Dept 300 Erie Blvd West Syracuse, NY 13202

School:

Property Address:



* For Fiscal Year 01/01/2014 to 12/31/2014

* Warrant Date 12/11/2013

Bill No. Sequence No.

001436 1464

Page No. 1 of 1

MAKE CHECKS PAYABLE TO:

Patricia R Dashnaw, Tax Coll

PO Box 306 West Valley, NY 14171

716-942-6016 ext 8

TO PAY IN PERSON

Ashford Community Center 9377 Route 240 West Valley Jan Tu/Th 8-5 W 5-7 Sat 9-11

Feb Tu 8-2 Th 12-5 Mar Tu 8-2 Th 12-5

Niagara Mohawk Power Corp Real Estate Tax Dept 300 Erie Boulevard West Syracuse, NY 13202

SWIS S/B/L ADDRESS & LEGAL DESCRIPTION & CK DIGIT

622.000-9905-132.350/100 042200

Address: Elec Tran Line Town of: Ashford

West Valley Central School:

NYS Tax & Finance School District Code:

99,428

882 - Elec Trans I Roll Sect. 6

Parcel Acreage: 0.01 Account No. 1516 **Bank Code** \mathbf{C}

Estimated State Aid:

CNTY 19,991,024

TOWN 144,476

PROPERTY TAXPAYER'S BILL OF RIGHTS

The Total Assessed Value of this property is:

The Uniform Percentage of Value used to establish assessments in your municipality was: 62.00 The assessor estimates the Full Market Value of this property as of July 1, 2012 was: 160.368

If you feel your assessment is too high, you have the right to seek a reduction in the future. For further information, please talk to your assessor or go to www.cattco.org/real_property. Please note that the period for filing complaints

on the above assessment has passed.

Value Tax Purpose Full Value Estimate Value Exemption Exemption Tax Purpose Full Value Estimate

PROPERTY TAXE Taxing Purpose	<u>S</u>	Total Tax Levy	% Change From <u>Prior Year</u>	Taxable Assessed Value or Units	Rates per \$1000 or per Unit	Tax Amount
County Tax - 2014		1,022,579	5.0	99,428.00	13.406789	1,333.01
Medicaid		600,078	-2.0	99,428.00	7.867488	782.25
Town Tax - 2014		414,872	36.5	99,428.00	5.419489	538.85
West Valley Fire	TOTAL	167,093	0.0	99,428.00	2.094571	208.26
Ashford Light	TOTAL	2,311	0.0	209.00	.560332	0.12
West Valley Light	TOTAL	9,239	0.0	5,429.00	.743235	4.04
If 65 or over, and this is your primary residence, you may be						

eligible for a Sr. Citizen exemption. You must apply by 3/1. For more information, call your assessor at 716/942-6016 Town Clerk/Tax Collector Office has been moved to the Front of the building. Please use front door.

Property description(s): 712388 .8500 WEST VALLEY DAKE HILL-MACHIAS #803

PENALTY SCHEDULE	Penalty/Interest	Amount	Total Due	TOTAL TAXES DIE
Due By: 01/31/2014	0.00	2,866.53	2,866.53	TOTAL TAXES DUE
02/28/2014	28.67	2,866.53	2,895.20	
03/31/2014	57.33	2,866.53	2,923.86	

\$2,866.53

Apply For Third Party Notification By: 11/30/2014

CHECK BOX [] AND RETURN ENTIRE BILL FOR RECEIPT

Bill No. 001436 2014 TOWN & COUNTY TAXES 622.000-9905-132.350/100 RECEIVER'S STUB 042200 Ashford Town of: Pay By: 01/31/2014 Bank Code C 0.00 2.866.53 2.866.53 School: West Valley Central 02/28/2014 28.67 2,866.53 2,895.20 Property Address: Elec Tran Line TOTAL TAXES DUE 03/31/2014 57.33 2,866.53 2,923.86 \$2,866.53



* For Fiscal Year 01/01/2014 to 12/31/2014

* Warrant Date 12/11/2013

Bill No. Sequence No.

001437 1465

Page No.

1 of 1

MAKE CHECKS PAYABLE TO:

West Valley, NY 14171

716-942-6016 ext 8

PO Box 306

Patricia R Dashnaw, Tax Coll

TO PAY IN PERSON

Ashford Community Center 9377 Route 240 West Valley Jan Tu/Th 8-5 W 5-7 Sat 9-11

Feb Tu 8-2 Th 12-5 Mar Tu 8-2 Th 12-5

Niagara Mohawk Power Corp Real Estate Tax Dept 300 Erie Boulvard West Syracuse, NY 13202

SWIS S/B/L ADDRESS & LEGAL DESCRIPTION & CK DIGIT

622.000-9905-132.350/101 042200

Address: Elec Power Line

Town of: Ashford

West Valley Central School:

NYS Tax & Finance School District Code:

33,806

62.00

54.526

882 - Elec Trans I Roll Sect. 6

 \mathbf{C}

Parcel Acreage: 0.01 Account No. 1519 **Bank Code**

Estimated State Aid:

CNTY 19,991,024

TOWN 144,476

PROPERTY TAXPAYER'S BILL OF RIGHTS

The Total Assessed Value of this property is:

The Uniform Percentage of Value used to establish assessments in your municipality was: The assessor estimates the Full Market Value of this property as of July 1, 2012 was:

If you feel your assessment is too high, you have the right to seek a reduction in the future. For further information, please talk to your assessor or go to www.cattco.org/real_property. Please note that the period for filing complaints

on the above assessment has passed.

Value Tax Purpose Full Value Estimate Value Exemption Exemption Tax Purpose Full Value Estimate

PROPERTY TAXE Taxing Purpose	<u>s</u>	Total Tax Levy	% Change From <u>Prior Year</u>	Taxable Assessed Value or Units	Rates per \$1000 or per Unit	Tax Amount
County Tax - 2014		1,022,579	5.0	33,806.00	13.406789	453.23
Medicaid		600,078	-2.0	33,806.00	7.867488	265.97
Town Tax - 2014		414,872	36.5	33,806.00	5.419489	183.21
West Valley Fire	TOTAL	167,093	0.0	33,806.00	2.094571	70.81
Ashford Light	TOTAL	2,311	0.0	71.00	.560332	0.04
West Valley Light	TOTAL	9,239	0.0	1,846.00	.743235	1.37
If 65 or over and this	a ia vour prima	ery racidanaa yay may ba				

If 65 or over, and this is your primary residence, you may be eligible for a Sr. Citizen exemption. You must apply by 3/1. For more information, call your assessor at 716/942-6016 Town Clerk/Tax Collector Office has been moved to the Front of the building. Please use front door.

Property description(s): LOC #712446

.85 WEST VALLEY

N ANGOLA-N ASHFORD #861

PENALTY SCHEDULE	Penalty/Interest	<u>Amount</u>	Total Due	TOTAL TAYED DIE
Due By: 01/31/2014	0.00	974.63	974.63	TOTAL TAXES DUE
02/28/2014	9.75	974.63	984.38	
03/31/2014	19.49	974.63	994.12	

\$974.63

Apply For Third Party Notification By: 11/30/2014

Bill No.

CHECK BOX [] AND RETURN ENTIRE BILL FOR RECEIPT

001437 2014 TOWN & COUNTY TAXES 622.000-9905-132.350/101 RECEIVER'S STUB 042200 Ashford Town of: 974.63 Bank Code Pay By: 01/31/2014 C 0.00 974.63 School: West Valley Central 02/28/2014 9.75 974.63 984.38 Property Address: Elec Power Line TOTAL TAXES DUE 03/31/2014 19.49 974.63 994.12 \$974.63



* For Fiscal Year 01/01/2014 to 12/31/2014

* Warrant Date 12/11/2013

Bill No. Sequence No.

001438 1466

Page No.

1 of 1

MAKE CHECKS PAYABLE TO:

Patricia R Dashnaw, Tax Coll PO Box 306

West Valley, NY 14171

716-942-6016 ext 8

TO PAY IN PERSON

Ashford Community Center 9377 Route 240 West Valley Jan Tu/Th 8-5 W 5-7 Sat 9-11

Feb Tu 8-2 Th 12-5 Mar Tu 8-2 Th 12-5

Niagara Mohawk Power Corp Real Estate Tax Dept 300 Erie Boulvard West Syracuse, NY 13202

SWIS S/B/L ADDRESS & LEGAL DESCRIPTION & CK DIGIT

622.000-9905-132.350/102 042200

Address: Elec Power Line

Town of: Ashford

West Valley Central School:

NYS Tax & Finance School District Code:

92,099

62.00

148,547

Roll Sect. 6 882 - Elec Trans I

Parcel Acreage: 0.01 Account No. 1520 **Bank Code** C

Estimated State Aid:

CNTY 19,991,024

TOWN 144,476

PROPERTY TAXPAYER'S BILL OF RIGHTS

The Total Assessed Value of this property is:

The Uniform Percentage of Value used to establish assessments in your municipality was: The assessor estimates the Full Market Value of this property as of July 1, 2012 was:

If you feel your assessment is too high, you have the right to seek a reduction in the future. For further information, please talk to your assessor or go to www.cattco.org/real_property. Please note that the period for filing complaints

on the above assessment has passed.

Value Tax Purpose Full Value Estimate Value Exemption Exemption Tax Purpose Full Value Estimate

PROPERTY TAXE Taxing Purpose	<u>es</u>	Total Tax Levy	% Change From <u>Prior Year</u>	Taxable Assessed Value or Units	Rates per \$1000 or per Unit	Tax Amount
County Tax - 2014		1,022,579	5.0	92,099.00	13.406789	1,234.75
Medicaid		600,078	-2.0	92,099.00	7.867488	724.59
Town Tax - 2014		414,872	36.5	92,099.00	5.419489	499.13
West Valley Fire	TOTAL	167,093	0.0	92,099.00	2.094571	192.91
Ashford Light	TOTAL	2,311	0.0	193.00	.560332	0.11
West Valley Light	TOTAL	9,239	0.0	5,029.00	.743235	3.74
If 65 or over, and this is your primary residence, you may be						

eligible for a Sr. Citizen exemption. You must apply by 3/1. For more information, call your assessor at 716/942-6016 Town Clerk/Tax Collector Office has been moved to the Front of the building. Please use front door.

Property description(s): LOC #712247 .85 \	WEST VALLEY N.	ASH-NUCLEAR FUELS #817
--	----------------	------------------------

PENALTY SCHEDULE	Penalty/Interest	Amount	Total Due	TOTAL TAVECDIE
Due By: 01/31/2014	0.00	2,655.23	2,655.23	TOTAL TAXES DUE
02/28/2014	26.55	2,655.23	2,681.78	
03/31/2014	53.10	2,655.23	2,708.33	

\$2,655.23

001420

Bill No

Apply For Third Party Notification By: 11/30/2014

CHECK BOX [] AND RETURN ENTIRE BILL FOR RECEIPT

		2014 TOWN	N & COUNTY I.	AALS		DIII 110.	001436
Town of:	Ashford	RECEIV	ER'S STUB		042200	622.000-9905-1	132.350/102
School:	West Valley Central	Pay By: 01/31/2014	0.00	2,655.23	2,655.23	Bank Code	C
Property Address:	Elec Power Line	02/28/2014	26.55	2,655.23	2,681.78	TOTAL TA	AXES DUE
Troperty Tradiciss.	Elec I ower Ellic	03/31/2014	53.10	2,655.23	2,708.33		\$2,655.23

2014 TOWN & COUNTY TAVES



* For Fiscal Year 01/01/2014 to 12/31/2014

* Warrant Date 12/11/2013

Bill No. Sequence No.

001439 1467

Page No. 1 of 1

SWIS S/B/L ADDRESS & LEGAL DESCRIPTION & CK DIGIT

MAKE CHECKS PAYABLE TO:

Patricia R Dashnaw, Tax Coll

West Valley, NY 14171

716-942-6016 ext 8

PO Box 306

TO PAY IN PERSON Ashford Community Center 9377 Route 240 West Valley

Jan Tu/Th 8-5 W 5-7 Sat 9-11

Feb Tu 8-2 Th 12-5

Mar Tu 8-2 Th 12-5

Niagara Mohawk Power Corp Real Estate Tax Dept 300 Erie Boulvard West Syracuse, NY 13202

622.000-9905-132.350/103 042200

Address: Elec Power Line

Town of: Ashford

West Valley Central School:

NYS Tax & Finance School District Code:

182,305

62.00

294,040

882 - Elec Trans I Roll Sect. 6

Parcel Acreage: 0.01 Account No. 1522 **Bank Code** C

Estimated State Aid:

CNTY 19,991,024

TOWN 144,476

PROPERTY TAXPAYER'S BILL OF RIGHTS

The Total Assessed Value of this property is:

The Uniform Percentage of Value used to establish assessments in your municipality was:

The assessor estimates the Full Market Value of this property as of July 1, 2012 was:

If you feel your assessment is too high, you have the right to seek a reduction in the future. For further information, please talk to your assessor or go to www.cattco.org/real_property. Please note that the period for filing complaints

on the above assessment has passed.

Value Tax Purpose Full Value Estimate Value Exemption Exemption Tax Purpose Full Value Estimate

PROPERTY TAXES <u>Taxing Purpose</u>	Total Tax Levy	% Change From <u>Prior Year</u>	Taxable Assessed Value or Units	Rates per \$1000 or per Unit	Tax Amount
County Tax - 2014	1,022,579	5.0	182,305.00	13.406789	2,444.12
Medicaid	600,078	-2.0	182,305.00	7.867488	1,434.28
Town Tax - 2014	414,872	36.5	182,305.00	5.419489	988.00
West Valley Fire TOTAL	167,093	0.0	182,305.00	2.094571	381.85
Ashford Light TOTAL	2,311	0.0	383.00	.560332	0.21
If 65 or over, and this is your prima	ry residence, you may be				

eligible for a Sr. Citizen exemption. You must apply by 3/1. For more information, call your assessor at 716/942-6016 Town Clerk/Tax Collector Office has been moved to the

Property description(s): L	LOC #712457
----------------------------	-------------

Front of the building. Please use front door.

.85 WEST VALLEY

NUCLEAR FUEL TAP #803

2014 TOWN & COUNTY TAXES

Penalty/Interest	<u>Amount</u>	Total Due
0.00	5,248.46	5,248.46
52.48	5,248.46	5,300.94
104.97	5,248.46	5,353.43
	0.00 52.48	0.00 5,248.46 52.48 5,248.46

TOTAL TAXES DUE

\$5,248.46

Apply For Third Party Notification By: 11/30/2014

CHECK BOX [] AND RETURN ENTIRE BILL FOR RECEIPT

Town of: Ashford School: West Valley Central Property Address: Elec Power Line

Pay By: 01/31/2014 02/28/2014 03/31/2014

RECEIVER'S STUB 0.00 5,248,46 52.48 5,248.46 104.97 5,248.46 042200 5,248,46 5,300.94 5,353.43

622.000-9905-132.350/103 Bank Code C

Bill No.

\$5,248.46

TOTAL TAXES DUE

001439



* For Fiscal Year 01/01/2014 to 12/31/2014

* Warrant Date 12/11/2013

Bill No. Sequence No.

001440 1468

Page No. 1 of 1

MAKE CHECKS PAYABLE TO:

Patricia R Dashnaw, Tax Coll PO Box 306

West Valley, NY 14171

716-942-6016 ext 8

TO PAY IN PERSON

Ashford Community Center 9377 Route 240 West Valley Jan Tu/Th 8-5 W 5-7 Sat 9-11 Feb Tu 8-2 Th 12-5

Mar Tu 8-2 Th 12-5

Niagara Mohawk Power Corp Real Estate Tax Dept 300 Erie Boulvard West Syracuse, NY 13202

SWIS S/B/L ADDRESS & LEGAL DESCRIPTION & CK DIGIT

622.000-9905-132.350/104 042200

Address: Elec Trans Line

Town of: Ashford

West Valley Central School:

NYS Tax & Finance School District Code:

882 - Elec Trans I Roll Sect. 6

5,889

62.00

9,498

Parcel Acreage: 0.01 Account No. 1524 **Bank Code** C

Estimated State Aid:

CNTY 19,991,024

TOWN 144,476

PROPERTY TAXPAYER'S BILL OF RIGHTS

The Total Assessed Value of this property is:

The Uniform Percentage of Value used to establish assessments in your municipality was:

The assessor estimates the Full Market Value of this property as of July 1, 2012 was:

If you feel your assessment is too high, you have the right to seek a reduction in the future. For further information, please talk to your assessor or go to www.cattco.org/real_property. Please note that the period for filing complaints on the above assessment has passed.

Value Tax Purpose Full Value Estimate Value Exemption Exemption Tax Purpose Full Value Estimate

PROPERTY TAXE Taxing Purpose	<u>S</u>	Total Tax Levy	% Change From <u>Prior Year</u>	Taxable Assessed Value or Units	Rates per \$1000 or per Unit	Tax Amount
County Tax - 2014		1,022,579	5.0	5,889.00	13.406789	78.95
Medicaid		600,078	-2.0	5,889.00	7.867488	46.33
Town Tax - 2014		414,872	36.5	5,889.00	5.419489	31.92
West Valley Fire	TOTAL	167,093	0.0	5,889.00	2.094571	12.33
Ashford Light	TOTAL	2,311	0.0	12.00	.560332	0.01
West Valley Light	TOTAL	9,239	0.0	322.00	.743235	0.24
If 65 or over, and this	s is vour prima	ry residence, you may be				

eligible for a Sr. Citizen exemption. You must apply by 3/1. For more information, call your assessor at 716/942-6016 Town Clerk/Tax Collector Office has been moved to the Front of the building. Please use front door.

Property description(s): LOC #712540	.85 WEST VALLEY	N ELLICOTTVILLE TAP #803

PENALTY SCHEDULE	Penalty/Interest	Amount	Total Due	TOTAL TAXES DIE
Due By: 01/31/2014	0.00	169.78	169.78	TOTAL TAXES DUE
02/28/2014	1.70	169.78	171.48	
03/31/2014	3.40	169.78	173.18	

\$169.78

Apply For Third Party Notification By: 11/30/2014

CHECK BOX [] AND RETURN ENTIRE BILL FOR RECEIPT

Bill No. 2014 TOWN & COUNTY TAXES 001440 622.000-9905-132.350/104 RECEIVER'S STUB 042200 Ashford Town of: 169.78 Bank Code Pay By: 01/31/2014 C 0.00 169.78 School: West Valley Central 02/28/2014 1.70 169.78 171.48 Property Address: Elec Trans Line TOTAL TAXES DUE 03/31/2014 3.40 169.78 173.18 \$169.78



* For Fiscal Year 01/01/2014 to 12/31/2014

* Warrant Date 12/11/2013

Bill No. Sequence No.

001441

Page No.

1469 1 of 1

MAKE CHECKS PAYABLE TO:

Patricia R Dashnaw, Tax Coll PO Box 306

West Valley, NY 14171

716-942-6016 ext 8

TO PAY IN PERSON

Ashford Community Center 9377 Route 240 West Valley Jan Tu/Th 8-5 W 5-7 Sat 9-11

Feb Tu 8-2 Th 12-5 Mar Tu 8-2 Th 12-5

Niagara Mohawk Power Corp Real Estate Tax Dept

300 Erie Boulvard West Syracuse, NY 13202

SWIS S/B/L ADDRESS & LEGAL DESCRIPTION & CK DIGIT

622.000-9905-132.350/188 042200

Address: Outside Plant Town of: Ashford

West Valley Central School:

NYS Tax & Finance School District Code:

904,462

1,458,810

62.00

884 - Elec Dist Ou Roll Sect. 6

Parcel Acreage: 0.01 Account No. 1526 **Bank Code** \mathbf{C}

Estimated State Aid:

CNTY 19,991,024

TOWN 144,476

PROPERTY TAXPAYER'S BILL OF RIGHTS

The Total Assessed Value of this property is:

The Uniform Percentage of Value used to establish assessments in your municipality was:

The assessor estimates the Full Market Value of this property as of July 1, 2012 was:

If you feel your assessment is too high, you have the right to seek a reduction in the future. For further information, please talk to your assessor or go to www.cattco.org/real_property. Please note that the period for filing complaints on the above assessment has passed.

Value Tax Purpose Full Value Estimate Value Exemption Exemption Tax Purpose Full Value Estimate

PROPERTY TAXE Taxing Purpose	<u>S</u>	Total Tax Levy	% Change From <u>Prior Year</u>	Taxable Assessed Value or Units	Rates per \$1000 or per Unit	Tax Amount
County Tax - 2014		1,022,579	5.0	904,462.00	13.406789	12,125.93
Medicaid		600,078	-2.0	904,462.00	7.867488	7,115.84
Town Tax - 2014		414,872	36.5	904,462.00	5.419489	4,901.72
West Valley Fire	TOTAL	167,093	0.0	904,462.00	2.094571	1,894.46
Ashford Light	TOTAL	2,311	0.0	1,899.00	.560332	1.06
West Valley Light	TOTAL	9,239	0.0	49,384.00	.743235	36.70
If 65 or over, and this	s is vour prima	rv residence, vou may be				

eligible for a Sr. Citizen exemption. You must apply by 3/1. For more information, call your assessor at 716/942-6016 Town Clerk/Tax Collector Office has been moved to the

Front of the building. Please use front door.

Property description(s): LOC 888888	.085 WEST VALLEY	ELEC DIST
-------------------------------------	------------------	-----------

PENALTY SCHEDULE	Penalty/Interest	Amount	Total Due	TOTAL TAYES DIE
Due By: 01/31/2014	0.00	26,075.71	26,075.71	TOTAL TAXES DUE
02/28/2014	260.76	26,075.71	26,336.47	
03/31/2014	521.51	26,075.71	26,597.22	

\$26,075.71

001441

Apply For Third Party Notification By: 11/30/2014

042200

CHECK BOX [] AND RETURN ENTIRE BILL FOR RECEIPT

2014 TOWN & COUNTY TAXES RECEIVER'S STUB Town of: Ashford Pay By: 01/31/2014 0.00 26,075,71 School: West Valley Central Property Address: Outside Plant

02/28/2014 260.76 26,075.71 03/31/2014 521.51 26,075.71

Bank Code C 26,075.71 26,336.47 TOTAL TAXES DUE 26,597.22 \$26,075.71

Bill No.

622.000-9905-132.350/188



* For Fiscal Year 01/01/2014 to 12/31/2014

* Warrant Date 12/11/2013

Bill No. Sequence No.

001442 1470

nence No. 1470 Page No. 1 of 1

MAKE CHECKS PAYABLE TO:

+ * \

Patricia R Dashnaw, Tax Coll

PO Box 306

West Valley, NY 14171

716-942-6016 ext 8

TO PAY IN PERSON
Ashford Community Center
9377 Route 240 West Valley
Jan Tu/Th 8-5 W 5-7 Sat 9-11

Feb Tu 8-2 Th 12-5 Mar Tu 8-2 Th 12-5

Niagara Mohawk Power Corp Real Estate Tax Dept

30 Erie Boulvard West Syracuse, NY 13202 SWIS S/B/L ADDRESS & LEGAL DESCRIPTION & CK DIGIT

042200 622.000-9918-132.350/100

Address: Elec Trans Line

Town of: Ashford

School: Griffith Institute

NYS Tax & Finance School District Code:

17.546

62.00

28,300

882 - Elec Trans I Roll Sect. 6

Parcel Acreage: 0.01 Account No. 1517 Bank Code C

Estimated State Aid:

CNTY 19,991,024

TOWN 144,476

PROPERTY TAXPAYER'S BILL OF RIGHTS

The Total Assessed Value of this property is:

The Uniform Percentage of Value used to establish assessments in your municipality was:

The assessor estimates the Full Market Value of this property as of July 1, 2012 was:

If you feel your assessment is too high, you have the right to seek a reduction in the future. For further information, please talk to your assessor or go to www.cattco.org/real_property. Please note that the period for filing complaints

on the above assessment has passed.

<u>Exemption</u> <u>Value Tax Purpose</u> <u>Full Value Estimate</u> <u>Exemption</u> <u>Value Tax Purpose</u> <u>Full Value Estimate</u>

PROPERTY TAXES <u>Taxing Purpose</u>	Total Tax Levy	% Change From <u>Prior Year</u>	Taxable Assessed Value or Units	Rates per \$1000 or per Unit	Tax Amount
County Tax - 2014	1,022,579	5.0	17,546.00	13.406789	235.24
Medicaid	600,078	-2.0	17,546.00	7.867488	138.04
Town Tax - 2014	414,872	36.5	17,546.00	5.419489	95.09
West Valley Fire TOTAL	167,093	0.0	17,546.00	2.094571	36.75
West Valley Light TOTAL	9,239	0.0	958.00	.743235	0.71
TC 65					

If 65 or over, and this is your primary residence, you may be eligible for a Sr. Citizen exemption. You must apply by 3/1. For more information, call your assessor at 716/942-6016 Town Clerk/Tax Collector Office has been moved to the

Property description(s): 712388

Front of the building. Please use front door.

.1500 SPRINGVILLE (GI) DAKE HILL-MACHIAS #803

PENALTY SCHEDULE	Penalty/Interest	Amount	Total Due	TOTAL TAVECDIE
Due By: 01/31/2014	0.00	505.83	505.83	TOTAL TAXES DUE
02/28/2014	5.06	505.83	510.89	
03/31/2014	10.12	505.83	515.95	

\$505.83

Apply For Third Party Notification By: 11/30/2014

Taxes paid by _____CA CH

CHECK BOX [] AND RETURN ENTIRE BILL FOR RECEIPT

Bill No. 001442 2014 TOWN & COUNTY TAXES 622.000-9918-132.350/100 RECEIVER'S STUB 042200 Ashford Town of: Pay By: 01/31/2014 Bank Code C 0.00 505.83 505.83 School: Griffith Institute 02/28/2014 5.06 505.83 510.89 Property Address: Elec Trans Line TOTAL TAXES DUE 10.12 03/31/2014 505.83 515.95 \$505.83



* For Fiscal Year 01/01/2014 to 12/31/2014

* Warrant Date 12/11/2013

Bill No. Sequence No.

001443

Page No.

1471 1 of 1

.00.

MAKE CHECKS PAYABLE TO:

Patricia R Dashnaw, Tax Coll PO Box 306

West Valley, NY 14171

716-942-6016 ext 8

TO PAY IN PERSON Ashford Community Center 9377 Route 240 West Valley

Jan Tu/Th 8-5 W 5-7 Sat 9-11

Feb Tu 8-2 Th 12-5

Mar Tu 8-2 Th 12-5

Niagara Mohawk Power Corp Real Estate Tax Dept 300 Erie Boulvard West Syracuse, NY 13202

SWIS S/B/L ADDRESS & LEGAL DESCRIPTION & CK DIGIT

622.000-9918-132.350/101 042200

Address: Elec Power Line

Town of: Ashford

Griffith Institute School:

NYS Tax & Finance School District Code:

5,966

62.00

9,623

882 - Elec Trans I Roll Sect. 6

Parcel Acreage: 0.00 Account No. 1518 **Bank Code** \mathbf{C}

Estimated State Aid:

CNTY 19,991,024

TOWN 144,476

PROPERTY TAXPAYER'S BILL OF RIGHTS

The Total Assessed Value of this property is:

The Uniform Percentage of Value used to establish assessments in your municipality was:

The assessor estimates the Full Market Value of this property as of July 1, 2012 was:

If you feel your assessment is too high, you have the right to seek a reduction in the future. For further information, please talk to your assessor or go to www.cattco.org/real_property. Please note that the period for filing complaints

on the above assessment has passed.

Value Tax Purpose Full Value Estimate Value Exemption Exemption Tax Purpose Full Value Estimate

PROPERTY TAXES Taxing Purpose	Total Tax Levy	% Change From Prior Year	Taxable Assessed Value or Units	Rates per \$1000 or per Unit	Tax Amount
County Tax - 2014	1,022,579	5.0	5,966.00	13.406789	79.98
Medicaid	600,078	-2.0	5,966.00	7.867488	46.94
Town Tax - 2014	414,872	36.5	5,966.00	5.419489	32.33
West Valley Fire TOTAL	167,093	0.0	5,966.00	2.094571	12.50
Ashford Light TOTAL	2,311	0.0	13.00	.560332	0.01
West Valley Light TOTAL	9,239	0.0	326.00	.743235	0.24
TC CE					

If 65 or over, and this is your primary residence, you may be eligible for a Sr. Citizen exemption. You must apply by 3/1. For more information, call your assessor at 716/942-6016 Town Clerk/Tax Collector Office has been moved to the

Front of the building. Please use front door.

Property description(s): LOC #712446	.15 SPRINGVILLE (GI)	N ANGOLA-N ASHFORD #861
--------------------------------------	----------------------	-------------------------

PENALTY SCHEDULE	Penalty/Interest	Amount	Total Due	TOTAL TAVECDIE	\$173
Due By: 01/31/2014	0.00	172.00	172.00	TOTAL TAXES DUE	\$172.
02/28/2014	1.72	172.00	173.72		
03/31/2014	3.44	172.00	175.44		

Apply For Third Party Notification By: 11/30/2014

CHECK BOX [] AND RETURN ENTIRE BILL FOR RECEIPT

Bill No. 001443 2014 TOWN & COUNTY TAXES 622.000-9918-132.350/101 RECEIVER'S STUB 042200 Ashford Town of: Pay By: 01/31/2014 Bank Code C 0.00 172.00 172.00 School: Griffith Institute 02/28/2014 1.72 172.00 173.72 Property Address: Elec Power Line TOTAL TAXES DUE 03/31/2014 175.44 3.44 172.00 \$172.00



* For Fiscal Year 01/01/2014 to 12/31/2014

* Warrant Date 12/11/2013

Bill No. Sequence No.

001444 1472

Page No. 1 of 1

MAKE CHECKS PAYABLE TO:

Patricia R Dashnaw, Tax Coll PO Box 306

West Valley, NY 14171

716-942-6016 ext 8

TO PAY IN PERSON

Ashford Community Center 9377 Route 240 West Valley Jan Tu/Th 8-5 W 5-7 Sat 9-11

Feb Tu 8-2 Th 12-5 Mar Tu 8-2 Th 12-5

Niagara Mohawk Power Corp Real Estate Tax Dept 300 Erie Boulvard West Syracuse, NY 13202

SWIS S/B/L ADDRESS & LEGAL DESCRIPTION & CK DIGIT

622.000-9918-132.350/102 042200

Address: Elec Power Line

Town of: Ashford

Griffith Institute School:

NYS Tax & Finance School District Code:

16.253

62.00

26,215

882 - Elec Trans I Roll Sect. 6

Parcel Acreage: 0.01 Account No. 1521 **Bank Code** C

Estimated State Aid:

CNTY 19,991,024

TOWN 144,476

PROPERTY TAXPAYER'S BILL OF RIGHTS

The Total Assessed Value of this property is:

The Uniform Percentage of Value used to establish assessments in your municipality was: The assessor estimates the Full Market Value of this property as of July 1, 2012 was:

If you feel your assessment is too high, you have the right to seek a reduction in the future. For further information, please talk to your assessor or go to www.cattco.org/real_property. Please note that the period for filing complaints

on the above assessment has passed.

Exemption	Value Tax Purpose	Full Value Estimate	Exemption	Value	Tax Purpose	Full Value Estimate

PROPERTY TAXE Taxing Purpose	<u>s</u>	Total Tax Levy	% Change From Prior Year	Taxable Assessed Value or Units	Rates per \$1000 or per Unit	Tax Amount
Taxing Turpose		Total Tax Levy	11101 1041		or per eme	Tux /Imount
County Tax - 2014		1,022,579	5.0	16,253.00	13.406789	217.90
Medicaid		600,078	-2.0	16,253.00	7.867488	127.87
Town Tax - 2014		414,872	36.5	16,253.00	5.419489	88.08
West Valley Fire	TOTAL	167,093	0.0	16,253.00	2.094571	34.04
Ashford Light	TOTAL	2,311	0.0	34.00	.560332	0.02
West Valley Light	TOTAL	9,239	0.0	887.00	.743235	0.66
If 65 or over, and this	s is your prima	ry residence, you may be				

eligible for a Sr. Citizen exemption. You must apply by 3/1. For more information, call your assessor at 716/942-6016

Town Clerk/Tax Collector Office has been moved to the

Front of the building. Please use front door.

Property description(s): LOC #712247	.15 SPRINGVILLE (GI)	N ASH-NUCLEAR FUELS #817
--------------------------------------	----------------------	--------------------------

PENALTY SCHEDULE	Penalty/Interest	Amount	Total Due	TOTAL TAYED DIE
Due By: 01/31/2014	0.00	468.57	468.57	TOTAL TAXES DUE
02/28/2014	4.69	468.57	473.26	
03/31/2014	9.37	468.57	477.94	

\$468.57

Apply For Third Party Notification By: 11/30/2014

CHECK BOX [] AND RETURN ENTIRE BILL FOR RECEIPT

		2014	TOWN & COUNTY	TAXES		Bill No.	001444
Town of:	Ashford	RE	CEIVER'S STUB		042200	622.000-9918-	132.350/102
School:	Griffith Institute	Pay By: 01/3	1/2014 0.00	468.57	468.57	Bank Code	\mathbf{C}
Property Address:	Elec Power Line	02/2	8/2014 4.69	468.57	473.26	TOTAL T	AXES DUE
	Lice I ower Line	03/3	1/2014 9.37	468.57	477.94		\$468 57



* For Fiscal Year 01/01/2014 to 12/31/2014

* Warrant Date 12/11/2013

Bill No. Sequence No.

001445 1473

nence No. 1473 Page No. 1 of 1

MAKE CHECKS PAYABLE TO:

Patricia R Dashnaw, Tax Coll PO Box 306

West Valley, NY 14171

716-942-6016 ext 8

TO PAY IN PERSON

Ashford Community Center 9377 Route 240 West Valley Jan Tu/Th 8-5 W 5-7 Sat 9-11

Feb Tu 8-2 Th 12-5

Mar Tu 8-2 Th 12-5

Niagara Mohawk Power Corp Real Estate Tax Dept 300 Erie Boulvard West Syracuse, NY 13202 SWIS S/B/L ADDRESS & LEGAL DESCRIPTION & CK DIGIT

042200 622.000-9918-132.350/103

Address: Elec Power Corp

Town of: Ashford

School: Griffith Institute

NYS Tax & Finance School District Code:

32,172

62.00

51.890

882 - Elec Trans I Roll Sect. 6

Parcel Acreage: 0.01 Account No. 1523 Bank Code C

Estimated State Aid:

CNTY 19,991,024

TOWN 144,476

PROPERTY TAXPAYER'S BILL OF RIGHTS

The Total Assessed Value of this property is:

The **Uniform Percentage of Value** used to establish assessments in your municipality was:

The assessor estimates the **Full Market Value** of this property **as of July 1, 2012 was:**

If you feel your assessment is too high, you have the right to seek a reduction in the future. For further information, please talk to your assessor or go to www.cattco.org/real_property. Please note that the period for filing complaints

on the above assessment has passed.

<u>Exemption</u> <u>Value Tax Purpose</u> <u>Full Value Estimate</u> <u>Exemption</u> <u>Value Tax Purpose</u> <u>Full Value Estimate</u>

PROPERTY TAXES <u>Taxing Purpose</u>	Total Tax Levy	% Change From <u>Prior Year</u>	Taxable Assessed Value or Units	Rates per \$1000 or per Unit	Tax Amount
County Tax - 2014	1,022,579	5.0	32,172.00	13.406789	431.32
Medicaid	600,078	-2.0	32,172.00	7.867488	253.11
Town Tax - 2014	414,872	36.5	32,172.00	5.419489	174.36
West Valley Fire TOTAL	167,093	0.0	32,172.00	2.094571	67.39
Ashford Light TOTAL	2,311	0.0	68.00	.560332	0.04
West Valley Light TOTAL	9,239	0.0	1,757.00	.743235	1.31
TC 65					

If 65 or over, and this is your primary residence, you may be eligible for a Sr. Citizen exemption. You must apply by 3/1. For more information, call your assessor at 716/942-6016 Town Clerk/Tax Collector Office has been moved to the

Front of the building. Please use front door.

Property description(s): LOC #712457

.15 SPRINGVILLE (15) NUCLEAR FUELS TAP #803

PENALTY SCHEDULE	Penalty/Interest	Amount	Total Due	TOTAL TAVECDIE
Due By: 01/31/2014	0.00	927.53	927.53	TOTAL TAXES DUE
02/28/2014	9.28	927.53	936.81	
03/31/2014	18.55	927.53	946.08	

\$927.53

Apply For Third Party Notification By: 11/30/2014

Taxes paid by _____CA CF

CHECK BOX [] AND RETURN ENTIRE BILL FOR RECEIPT

Bill No. 001445 2014 TOWN & COUNTY TAXES 622.000-9918-132.350/103 RECEIVER'S STUB 042200 Ashford Town of: 927.53 Bank Code Pay By: 01/31/2014 C 0.00 927.53 School: Griffith Institute 02/28/2014 9.28 927.53 936.81 Property Address: TOTAL TAXES DUE Elec Power Corp 03/31/2014 18.55 927.53 946.08 \$927.53



* For Fiscal Year 01/01/2014 to 12/31/2014

* Warrant Date 12/11/2013

Bill No. Sequence No.

001446 1474

Page No. 1 of 1

MAKE CHECKS PAYABLE TO:

Patricia R Dashnaw, Tax Coll PO Box 306

West Valley, NY 14171

716-942-6016 ext 8

TO PAY IN PERSON

Ashford Community Center 9377 Route 240 West Valley Jan Tu/Th 8-5 W 5-7 Sat 9-11

Feb Tu 8-2 Th 12-5

Mar Tu 8-2 Th 12-5

Niagara Mohawk Power Corp Real Estate Tax Dept 300 Erie Boulvard West Syracuse, NY 13202

SWIS S/B/L ADDRESS & LEGAL DESCRIPTION & CK DIGIT

622.000-9918-132.350/188 042200

Address: Outside Plant Town of: Ashford

Griffith Institute School:

NYS Tax & Finance School District Code:

159,611

62.00

884 - Elec Dist Ou Roll Sect. 6 0.01

Parcel Acreage: Account No. 1527 **Bank Code** C

Estimated State Aid:

CNTY 19,991,024

TOWN 144,476

PROPERTY TAXPAYER'S BILL OF RIGHTS

The Total Assessed Value of this property is:

The Uniform Percentage of Value used to establish assessments in your municipality was: The assessor estimates the Full Market Value of this property as of July 1, 2012 was:

257,437 If you feel your assessment is too high, you have the right to seek a reduction in the future. For further information, please talk to your assessor or go to www.cattco.org/real_property. Please note that the period for filing complaints

on the above assessment has passed.

Value Tax Purpose Full Value Estimate Value Exemption Exemption Tax Purpose Full Value Estimate

PROPERTY TAXE Taxing Purpose	<u>S</u>	Total Tax Levy	% Change From <u>Prior Year</u>	Taxable Assessed Value or Units	Rates per \$1000 or per Unit	Tax Amount
County Tax - 2014		1,022,579	5.0	159,611.00	13.406789	2,139.87
Medicaid		600,078	-2.0	159,611.00	7.867488	1,255.74
Town Tax - 2014		414,872	36.5	159,611.00	5.419489	865.01
West Valley Fire	TOTAL	167,093	0.0	159,611.00	2.094571	334.32
Ashford Light	TOTAL	2,311	0.0	335.00	.560332	0.19
West Valley Light	TOTAL	9,239	0.0	8,715.00	.743235	6.48
If 65 or over, and this	s is your prima	ry residence, you may be				
eligible for a Sr. Citiz	zen exemption.	You must apply by 3/1.				

For more information, call your assessor at 716/942-6016 Town Clerk/Tax Collector Office has been moved to the Front of the building. Please use front door.

Property of	description(s): L0C	#888888	.15	ELEC DIST
PENALT	Y SCHEDULE	Penalty/Interest	Amount	Total Due
Due By:	01/31/2014	0.00	4,601.61	4,601.61
	02/28/2014	46.02	4,601.61	4,647.63
	03/31/2014	92.03	4,601.61	4,693.64

TOTAL TAXES DUE

\$4,601.61

Apply For Third Party Notification By: 11/30/2014

CHECK BOX [] AND RETURN ENTIRE BILL FOR RECEIPT

Bill No. 001446 2014 TOWN & COUNTY TAXES 622.000-9918-132.350/188 RECEIVER'S STUB 042200 Ashford Town of: Pay By: 01/31/2014 Bank Code C 0.00 4,601.61 4.601.61 School: Griffith Institute 02/28/2014 46.02 4,601.61 4,647.63 TOTAL TAXES DUE Property Address: Outside Plant 03/31/2014 92.03 4,601.61 4,693.64 \$4,601.61



* For Fiscal Year 01/01/2014 to 12/31/2014

* Warrant Date 12/11/2013

Bill No. Sequence No.

001447

Page No. 1 of 1

1475

MAKE CHECKS PAYABLE TO:

Patricia R Dashnaw, Tax Coll PO Box 306

West Valley, NY 14171

716-942-6016 ext 8

TO PAY IN PERSON Ashford Community Center 9377 Route 240 West Valley Jan Tu/Th 8-5 W 5-7 Sat 9-11

Feb Tu 8-2 Th 12-5 Mar Tu 8-2 Th 12-5

Niagara Mowhak Power Corp Real Estate Tax Dept 300 Erie Boulvard Wese Syracuse, NY 13202

SWIS S/B/L ADDRESS & LEGAL DESCRIPTION & CK DIGIT

622.000-9918-132.350/104 042200

Address: Elec Trans Line

Town of: Ashford Griffith Institute School:

NYS Tax & Finance School District Code:

882 - Elec Trans I Roll Sect. 6

 \mathbf{C}

1.039

62.00

1.676

Parcel Acreage: 0.00 Account No. 1525 **Bank Code**

Estimated State Aid:

CNTY 19,991,024

TOWN 144,476

PROPERTY TAXPAYER'S BILL OF RIGHTS

The Total Assessed Value of this property is:

The Uniform Percentage of Value used to establish assessments in your municipality was: The assessor estimates the Full Market Value of this property as of July 1, 2012 was:

If you feel your assessment is too high, you have the right to seek a reduction in the future. For further information, please talk to your assessor or go to www.cattco.org/real_property. Please note that the period for filing complaints

on the above assessment has passed.

Value Tax Purpose Full Value Estimate Value Exemption Exemption Tax Purpose Full Value Estimate

PROPERTY TAXE <u>Taxing Purpose</u>	<u>S</u>	Total Tax Levy	% Change From <u>Prior Year</u>	Taxable Assessed Value or Units	Rates per \$1000 or per Unit	Tax Amount
County Tax - 2014		1,022,579	5.0	1,039.00	13.406789	13.93
Medicaid		600,078	-2.0	1,039.00	7.867488	8.17
Town Tax - 2014		414,872	36.5	1,039.00	5.419489	5.63
West Valley Fire	TOTAL	167,093	0.0	1,039.00	2.094571	2.18
Ashford Light	TOTAL	2,311	0.0	2.00	.560332	0.00
West Valley Light	TOTAL	9,239	0.0	57.00	.743235	0.04
If 65 or over, and this	s is your prima	ry residence, you may be				
aligible for a Sr. Citis	zan avamntion	Vou must apply by 2/1				

eligible for a Sr. Citizen exemption. You must apply by 3/1. For more information, call your assessor at 716/942-6016 Town Clerk/Tax Collector Office has been moved to the Front of the building. Please use front door.

PENALTY SCHEDULE		Penalty/Interest	Amount	Total Due
Due By:	01/31/2014	0.00	29.95	29.95
	02/28/2014	0.30	29.95	30.25
	03/31/2014	0.60	29.95	30.55

TOTAL TAXES DUE

\$29.95

Apply For Third Party Notification By: 11/30/2014

CHECK BOX [] AND RETURN ENTIRE BILL FOR RECEIPT

Bill No. 2014 TOWN & COUNTY TAXES 001447 622.000-9918-132.350/104 RECEIVER'S STUB 042200 Ashford Town of: 29.95 Bank Code Pay By: 01/31/2014 C 0.00 29.95 Griffith Institute School: 02/28/2014 0.30 29.95 30.25 Property Address: Elec Trans Line TOTAL TAXES DUE 03/31/2014 0.60 29.95 30.55 \$29.95



* For Fiscal Year 01/01/2014 to 12/31/2014

* Warrant Date 12/11/2013

Bill No. Sequence No.

001448 1476

1 of 1

Page No.

MAKE CHECKS PAYABLE TO:

Patricia R Dashnaw, Tax Coll PO Box 306

West Valley, NY 14171

716-942-6016 ext 8

TO PAY IN PERSON

Ashford Community Center 9377 Route 240 West Valley Jan Tu/Th 8-5 W 5-7 Sat 9-11 Feb Tu 8-2 Th 12-5

Mar Tu 8-2 Th 12-5

Verizon New York Inc Prop Tax Compliance PO Box 152206 Irving, TX 75015-2206

SWIS S/B/L ADDRESS & LEGAL DESCRIPTION & CK DIGIT

622.000-9905-631.900/188 042200

Address: Outside Plant Town of: Ashford

West Valley Central School:

NYS Tax & Finance School District Code:

29,110

62.00

46,952

836 - Telecom. eq. Roll Sect. 6

Parcel Acreage: 0.00 Account No. 0871 **Bank Code** C

Estimated State Aid:

CNTY 19,991,024

TOWN 144,476

PROPERTY TAXPAYER'S BILL OF RIGHTS

The Total Assessed Value of this property is:

The Uniform Percentage of Value used to establish assessments in your municipality was: The assessor estimates the Full Market Value of this property as of July 1, 2012 was:

If you feel your assessment is too high, you have the right to seek a reduction in the future. For further information, please talk to your assessor or go to www.cattco.org/real_property. Please note that the period for filing complaints

on the above assessment has passed.

Front of the building. Please use front door.

Exemption	Value	Tax Purpose	Full Value Estimate	Exemption	Value	Tax Purpose	Full Value Estimate
Exchiption	v aruc	Tux Turpose	I dii value Estillate	Excliption	v aruc	Tax Turpose	Tull value Estillate

PROPERTY TAXES Taxing Purpose		al Tax Levy	% Change From <u>Prior Year</u>	Taxable Assessed Value or Units	Rates per \$1000 or per Unit	Tax Amount
County Tax - 2014		1,022,579	5.0	29,110.00	13.406789	390.27
Medicaid		600,078	-2.0	29,110.00	7.867488	229.02
Town Tax - 2014		414,872	36.5	29,110.00	5.419489	157.76
West Valley Fire 7	ΓΟΤΑL	167,093	0.0	29,110.00	2.094571	60.97
If 65 or over, and this is	your primary reside	ence, you may be				
eligible for a Sr. Citizen exemption. You must apply by 3/1.						
For more information, call your assessor at 716/942-6016						
Town Clerk/Tax Collect	or Office has been	moved to the				

POLES WIRF CABLE ETC Property description(s): LOC #888888 .24 WEST VALLEY

PENALTY SCHEDULE	Penalty/Interest	Amount	Total Due	TOTAL TAVECDUE
Due By: 01/31/2014	0.00	838.02	838.02	TOTAL TAXES DUE
02/28/2014	8.38	838.02	846.40	
03/31/2014	16.76	838.02	854.78	

\$838.02

Apply For Third Party Notification By: 11/30/2014

CHECK BOX [] AND RETURN ENTIRE BILL FOR RECEIPT

Bill No. 001448 2014 TOWN & COUNTY TAXES 622.000-9905-631.900/188 RECEIVER'S STUB 042200 Ashford Town of: 838.02 Bank Code Pay By: 01/31/2014 C 0.00 838.02 School: West Valley Central 02/28/2014 8.38 838.02 846.40 Property Address: Outside Plant TOTAL TAXES DUE 03/31/2014 16.76 838.02 854.78 \$838.02

Verizon New York Inc Prop Tax Compliance PO Box 152206 Irving, TX 75015-2206



* For Fiscal Year 01/01/2014 to 12/31/2014

* Warrant Date 12/11/2013

Bill No. Sequence No.

001449 1477

Roll Sect. 6

Page No. 1 of 1

MAKE CHECKS PAYABLE TO:

Patricia R Dashnaw, Tax Coll PO Box 306

West Valley, NY 14171

716-942-6016 ext 8

TO PAY IN PERSON

Ashford Community Center 9377 Route 240 West Valley Jan Tu/Th 8-5 W 5-7 Sat 9-11 Feb Tu 8-2 Th 12-5

Mar Tu 8-2 Th 12-5

Verizon New York Inc Prop Tax Compliance PO Box 152206 Irving, TX 75015-2206

SWIS S/B/L ADDRESS & LEGAL DESCRIPTION & CK DIGIT

622.000-9918-631.900/188 042200

Address: Outside Plant Town of: Ashford

Griffith Institute School:

NYS Tax & Finance School District Code:

92,182

62.00

148,681

836 - Telecom. eq. Parcel Acreage: 0.00 1082

Account No. **Bank Code** C

Estimated State Aid:

CNTY 19,991,024

TOWN 144,476

PROPERTY TAXPAYER'S BILL OF RIGHTS

The Total Assessed Value of this property is:

The Uniform Percentage of Value used to establish assessments in your municipality was: The assessor estimates the Full Market Value of this property as of July 1, 2012 was:

If you feel your assessment is too high, you have the right to seek a reduction in the future. For further information, please talk to your assessor or go to www.cattco.org/real_property. Please note that the period for filing complaints on the above assessment has passed.

Town Clerk/Tax Collector Office has been moved to the

Front of the building. Please use front door.

Exemption	Value	Tax Purpose	Full Value Estimate	Exemption	Value	Tax Purpose	Full Value Estimate
Exchiption	v aruc	Tux Turpose	I dii value Estillate	Excliption	v aruc	Tax Turpose	Tull value Estillate

PROPERTY TAXES Taxing Purpose		Total Tax Levy	% Change From <u>Prior Year</u>	Taxable Assessed Value or Units	Rates per \$1000 or per Unit	Tax Amount
County Tax - 2014		1,022,579	5.0	92,182.00	13.406789	1,235.86
Medicaid		600,078	-2.0	92,182.00	7.867488	725.24
Town Tax - 2014		414,872	36.5	92,182.00	5.419489	499.58
West Valley Fire	ΓΟΤΑL	167,093	0.0	92,182.00	2.094571	193.08
If 65 or over, and this is your primary residence, you may be						
eligible for a Sr. Citizen	exemption.	You must apply by 3/1.				
For more information, ca	all your asse	ssor at 716/942-6016				

.76 SPRINGVILLE (GI) POLES WIRE CABLE ETC Property description(s): LOC # 888888

PENALTY SCHEDULE	Penalty/Interest	Amount	Total Due	TOTAL TAVECDIE
Due By: 01/31/2014	0.00	2,653.76	2,653.76	TOTAL TAXES DUE
02/28/2014	26.54	2,653.76	2,680.30	
03/31/2014	53.08	2,653.76	2,706.84	

\$2,653.76

Apply For Third Party Notification By: 11/30/2014

CHECK BOX [] AND RETURN ENTIRE BILL FOR RECEIPT

Bill No. 001449 2014 TOWN & COUNTY TAXES 622.000-9918-631.900/188 RECEIVER'S STUB 042200 Ashford Town of: Pay By: 01/31/2014 Bank Code C 0.00 2,653,76 2,653,76 School: Griffith Institute 02/28/2014 26.54 2,653.76 2,680.30 Property Address: TOTAL TAXES DUE Outside Plant 03/31/2014 53.08 2.653.76 2,706.84 \$2,653.76

Verizon New York Inc Prop Tax Compliance PO Box 152206 Irving, TX 75015-2206



* For Fiscal Year 01/01/2014 to 12/31/2014

* Warrant Date 12/11/2013

Bill No. Sequence No.

001450

Page No.

1478 1 of 1

MAKE CHECKS PAYABLE TO:

Patricia R Dashnaw, Tax Coll PO Box 306

West Valley, NY 14171

716-942-6016 ext 8

TO PAY IN PERSON

Ashford Community Center 9377 Route 240 West Valley Jan Tu/Th 8-5 W 5-7 Sat 9-11 Feb Tu 8-2 Th 12-5

Mar Tu 8-2 Th 12-5

West Valley Crystal Wate

Co Inc PO Box 35

Springville, NY 14141

SWIS S/B/L ADDRESS & LEGAL DESCRIPTION & CK DIGIT

29.002-1-15 042200 Address: Roszyk Hill Rd

Town of: Ashford

School: West Valley Central

NYS Tax & Finance School District Code:

2,100

62.00

3,387

314 - Rural vac<10 Roll Sect. 6

Parcel Acreage: 1.91 Account No. 1365 **Bank Code** C

Estimated State Aid:

CNTY 19,991,024

TOWN 144,476

PROPERTY TAXPAYER'S BILL OF RIGHTS

The Total Assessed Value of this property is:

The Uniform Percentage of Value used to establish assessments in your municipality was: The assessor estimates the Full Market Value of this property as of July 1, 2012 was:

If you feel your assessment is too high, you have the right to seek a reduction in the future. For further information, please talk to your assessor or go to www.cattco.org/real_property. Please note that the period for filing complaints

on the above assessment has passed.

Exemption	Value	Tax Purpose	Full Value Estimate	Exemption	Value	Tax Purpose	Full Value Estimate
Exchiption	v aruc	Tux Turpose	I dii value Estillate	Excliption	v aruc	Tax Turpose	Tull value Estillate

PROPERTY TAXES <u>Taxing Purpose</u>	Total Tax Levy	% Change From <u>Prior Year</u>	Taxable Assessed Value or Units	Rates per \$1000 or per Unit	Tax Amount
County Tax - 2014	1,022,579	5.0	2,100.00	13.406789	28.15
Medicaid	600,078	-2.0	2,100.00	7.867488	16.52
Town Tax - 2014	414,872	36.5	2,100.00	5.419489	11.38
School Relevy					88.96
West Valley Fire TOTAL	167,093	0.0	2,100.00	2.094571	4.40
If 65 or over, and this is your prima	ary residence, you may be				
eligible for a Sr. Citizen exemption	. You must apply by 3/1.				
For more information, call your ass	essor at 716/942-6016				
Town Clerk/Tax Collector Office has	as been moved to the				

Property description(s): 05 05 06

Front of the building. Please use front door.

PENALTY SCHEDULE	Penalty/Interest	Amount	Total Due	TOTAL TAYED DIE
Due By: 01/31/2014	0.00	149.41	149.41	TOTAL TAXES DUE
02/28/2014	1.49	149.41	150.90	
03/31/2014	2.99	149.41	152.40	

\$149.41

Apply For Third Party Notification By: 11/30/2014

CHECK BOX [] AND RETURN ENTIRE BILL FOR RECEIPT

Bill No. 001450 2014 TOWN & COUNTY TAXES 042200 29.002-1-15 RECEIVER'S STUB Ashford Town of: Pay By: 01/31/2014 Bank Code C 0.00 149.41 149.41 School: West Valley Central 02/28/2014 1.49 149.41 150.90 Property Address: Roszyk Hill Rd TOTAL TAXES DUE 03/31/2014 2.99 149.41 152.40 \$149.41

West Valley Crystal Wate Co Inc

PO Box 35

Springville, NY 14141



* For Fiscal Year 01/01/2014 to 12/31/2014

* Warrant Date 12/11/2013

Bill No. Sequence No.

001451

1479

Page No. 1 of 1

MAKE CHECKS PAYABLE TO:

Patricia R Dashnaw, Tax Coll

West Valley, NY 14171

716-942-6016 ext 8

PO Box 306

TO PAY IN PERSON

Ashford Community Center 9377 Route 240 West Valley Jan Tu/Th 8-5 W 5-7 Sat 9-11

Feb Tu 8-2 Th 12-5

Mar Tu 8-2 Th 12-5

West Valley Crystal Water

Co Inc PO Box 35

Springville, NY 14141

SWIS S/B/L ADDRESS & LEGAL DESCRIPTION & CK DIGIT

29.002-1-16.2 042200

Address: 9102 Nys Rte 240

Town of: Ashford

School: West Valley Central

NYS Tax & Finance School District Code:

57.923

62.00

93,424

822 - Water supply Roll Sect. 6

Parcel Acreage: 18.10 Account No. 0874 **Bank Code** C

Estimated State Aid:

CNTY 19,991,024

TOWN 144,476

PROPERTY TAXPAYER'S BILL OF RIGHTS

The Total Assessed Value of this property is:

The Uniform Percentage of Value used to establish assessments in your municipality was:

The assessor estimates the Full Market Value of this property as of July 1, 2012 was:

If you feel your assessment is too high, you have the right to seek a reduction in the future. For further information, please talk to your assessor or go to www.cattco.org/real_property. Please note that the period for filing complaints

on the above assessment has passed.

For more information, call your assessor at 716/942-6016 Town Clerk/Tax Collector Office has been moved to the

Front of the building. Please use front door.

Value Tax Purpose Full Value Estimate Value Exemption Exemption Tax Purpose Full Value Estimate

PROPERTY TAXES Taxing Purpose	Total Tax Levy	% Change From <u>Prior Year</u>	Taxable Assessed Value or Units	Rates per \$1000 or per Unit	Tax Amount
County Tax - 2014	1,022,579	5.0	57,923.00	13.406789	776.56
Medicaid	600,078	-2.0	57,923.00	7.867488	455.71
Town Tax - 2014	414,872	36.5	57,923.00	5.419489	313.91
School Relevy					2,453.78
West Valley Fire TOTAL	167,093	0.0	57,923.00	2.094571	121.32
If 65 or over, and this is your primar	ry residence, you may be				
eligible for a Sr. Citizen exemption.	You must apply by 3/1.				

1.000 WEST VALLEY **BUILDING AND LAND** Property description(s): LOC # 90 PENALTY SCHEDULE Penalty/Interest Amount **Total Due** Due By: 01/31/2014 0.00 4,121.28 4.121.28 02/28/2014 4,121.28 4,162.49 41.21 03/31/2014 82.43 4,121.28 4,203.71

TOTAL TAXES DUE \$4,121.28

\$4,121.28

Apply For Third Party Notification By: 11/30/2014

CHECK BOX [] AND RETURN ENTIRE BILL FOR RECEIPT

Bill No. 001451 2014 TOWN & COUNTY TAXES 042200 29.002-1-16.2 RECEIVER'S STUB Ashford Town of: Pay By: 01/31/2014 Bank Code C 0.00 4.121.28 4.121.28 School: West Valley Central 02/28/2014 41.21 4,121.28 4,162.49 TOTAL TAXES DUE Property Address: 9102 Nys Rte 240 03/31/2014 82.43 4,121.28 4,203.71

West Valley Crystal Water Co Inc

PO Box 35

Springville, NY 14141



* For Fiscal Year 01/01/2014 to 12/31/2014

* Warrant Date 12/11/2013

Bill No. Sequence No. Page No.

001452 1480 1 of 1

MAKE CHECKS PAYABLE TO:

Patricia R Dashnaw, Tax Coll PO Box 306

West Valley, NY 14171

716-942-6016 ext 8

TO PAY IN PERSON

Ashford Community Center 9377 Route 240 West Valley Jan Tu/Th 8-5 W 5-7 Sat 9-11

Feb Tu 8-2 Th 12-5 Mar Tu 8-2 Th 12-5

West Valley Crystal Water Co

PO Box 35

Springville, NY 14141

SWIS S/B/L ADDRESS & LEGAL DESCRIPTION & CK DIGIT

622.000-9905-249.400/188 042200

Address: Outside Plant Town of: Ashford

West Valley Central School:

NYS Tax & Finance School District Code:

10,840

62.00

17,484

822 - Water supply Roll Sect. 6

Parcel Acreage: 0.00 Account No. 1531 **Bank Code** C

Estimated State Aid:

CNTY 19,991,024

TOWN 144,476

PROPERTY TAXPAYER'S BILL OF RIGHTS

The Total Assessed Value of this property is:

The Uniform Percentage of Value used to establish assessments in your municipality was: The assessor estimates the Full Market Value of this property as of July 1, 2012 was:

If you feel your assessment is too high, you have the right to seek a reduction in the future. For further information, please talk to your assessor or go to www.cattco.org/real_property. Please note that the period for filing complaints

on the above assessment has passed.

For more information, call your assessor at 716/942-6016 Town Clerk/Tax Collector Office has been moved to the

Front of the building. Please use front door.

03/31/2014

Exemption	Value	Tax Purpose	Full Value Estimate	Exemption	Value	Tax Purpose	Full Value Estimate
Exchiption	v aruc	Tux Turpose	I dii value Estillate	Excliption	v aruc	Tax Turpose	Tull value Estillate

PROPERTY TAXES <u>Taxing Purpose</u>	Total Tax Levy	% Change From <u>Prior Year</u>	Taxable Assessed Value or Units	Rates per \$1000 or per Unit	Tax Amount
County Tax - 2014	1,022,579	5.0	10,840.00	13.406789	145.33
Medicaid	600,078	-2.0	10,840.00	7.867488	85.28
Town Tax - 2014	414,872	36.5	10,840.00	5.419489	58.75
School Relevy					459.21
If 65 or over, and this is your pri	mary residence, you may be				
eligible for a Sr. Citizen exempti	ion. You must apply by 3/1.				

PENALT	Y SCHEDULE	Penalty/Interest	Amount	Total Due
Due By:	01/31/2014	0.00	748.57	748.57
	02/28/2014	7.49	748.57	756.06

14.97

748.57

TOTAL TAXES DUE

\$748.57

Apply For Third Party Notification By: 11/30/2014

763.54

CHECK BOX [] AND RETURN ENTIRE BILL FOR RECEIPT

Bill No. 001452 2014 TOWN & COUNTY TAXES 622.000-9905-249.400/188 RECEIVER'S STUB 042200 Ashford Town of: Pay By: 01/31/2014 Bank Code C 0.00 748.57 748.57 School: West Valley Central 02/28/2014 7.49 748.57 756.06 Property Address: Outside Plant TOTAL TAXES DUE 03/31/2014 14.97 748.57 763.54 \$748.57

West Valley Crystal Water Co PO Box 35 Springville, NY 14141



* For Fiscal Year 01/01/2014 to 12/31/2014

* Warrant Date 12/11/2013

Bill No. Sequence No.

001453 1481

Page No. 1 of 1

MAKE CHECKS PAYABLE TO:

Patricia R Dashnaw, Tax Coll

716-942-6016 ext 8

PO Box 306 West Valley, NY 14171 TO PAY IN PERSON

Ashford Community Center 9377 Route 240 West Valley Jan Tu/Th 8-5 W 5-7 Sat 9-11

Feb Tu 8-2 Th 12-5 Mar Tu 8-2 Th 12-5

Buffalo & Pittsburgh Rr 200 Meridian Centre Ste 300 Rochester, NY 14618

SWIS S/B/L ADDRESS & LEGAL DESCRIPTION & CK DIGIT

20.001-1-36 042200

Address: Town Of Ashford

Town of: Ashford

West Valley Central School:

NYS Tax & Finance School District Code:

62,754

62.00

101,216

842 - Ceiling rr Roll Sect. 7

Parcel Acreage: 86.60 Account No. 0064 **Bank Code** C

Estimated State Aid:

CNTY 19,991,024

TOWN 144,476

PROPERTY TAXPAYER'S BILL OF RIGHTS

The Total Assessed Value of this property is:

The Uniform Percentage of Value used to establish assessments in your municipality was: The assessor estimates the Full Market Value of this property as of July 1, 2012 was:

If you feel your assessment is too high, you have the right to seek a reduction in the future. For further information, please talk to your assessor or go to www.cattco.org/real_property. Please note that the period for filing complaints

on the above assessment has passed.

For more information, call your assessor at 716/942-6016 Town Clerk/Tax Collector Office has been moved to the

Front of the building. Please use front door.

on the above asses	Sment na	as passeu.					
Exemption	<u>Value</u>	Tax Purpose	Full Value Estimate	Exemption	<u>Value</u>	Tax Purpose	Full Value Estimate

PROPERTY TAXES Taxing Purpose	Total Tax Levy	% Change From <u>Prior Year</u>	Taxable Assessed Value or Units	Rates per \$1000 or per Unit	Tax Amount
County Tax - 2014	1,022,579	5.0	62,754.00	13.406789	841.33
Medicaid	600,078	-2.0	62,754.00	7.867488	493.72
Town Tax - 2014	414,872	36.5	62,754.00	5.419489	340.09
West Valley Fire TOTAL	167,093	0.0	62,754.00	2.094571	131.44
West Valley Light TOTAL	9,239	0.0	12,551.00	.743235	9.33
If 65 or over, and this is your prima	ary residence, you may be				
eligible for a Sr. Citizen exemption	. You must apply by 3/1.				

Property description(s): 24/49/55/56/63 06 06 67% MAIN TRK INC SIG COLVERT-STN-FRE-BRIDGES

PENALTY SCHEDULE	Penalty/Interest	Amount	Total Due	TOTAL TAXES DIE	¢1 01 <i>5</i> 01
Due By: 01/31/2014	0.00	1,815.91	1,815.91	TOTAL TAXES DUE	\$1,815.91
02/28/2014	18.16	1,815.91	1,834.07		
03/31/2014	36.32	1,815.91	1,852.23		

Apply For Third Party Notification By: 11/30/2014

CHECK BOX [] AND RETURN ENTIRE BILL FOR RECEIPT

Bill No. 001453 2014 TOWN & COUNTY TAXES 042200 RECEIVER'S STUB 20.001-1-36 Ashford Town of: Pay By: 01/31/2014 **Bank Code** C 0.00 1.815.91 1.815.91 School: West Valley Central 02/28/2014 18.16 1,815.91 1,834.07 Property Address: Town Of Ashford TOTAL TAXES DUE 03/31/2014 1,815.91 1,852.23 36.32 \$1,815.91

Buffalo & Pittsburgh Rr 200 Meridian Centre Ste 300 Rochester, NY 14618



* For Fiscal Year 01/01/2014 to 12/31/2014

* Warrant Date 12/11/2013

Bill No. Sequence No.

001454 1482

Page No.

1 of 1

MAKE CHECKS PAYABLE TO:

Patricia R Dashnaw, Tax Coll

PO Box 306

West Valley, NY 14171

716-942-6016 ext 8

TO PAY IN PERSON

Ashford Community Center 9377 Route 240 West Valley Jan Tu/Th 8-5 W 5-7 Sat 9-11

Feb Tu 8-2 Th 12-5

Mar Tu 8-2 Th 12-5

Cattaraugus Co Ida PO Box 1749

Ellicottville, NY 14731

SWIS S/B/L ADDRESS & LEGAL DESCRIPTION & CK DIGIT

28.002-2-25.5 042200

Address: Us Rte 219 & Ashford Holl

Town of: Ashford

West Valley Central School:

NYS Tax & Finance School District Code:

1.773,900

2,861,129

62.00

Tax Purpose

464 - Office bldg. Roll Sect. 8

8.15

Parcel Acreage:

Account No.

Value

Bank Code

CNTY 19,991,024 **Estimated State Aid:**

TOWN 144,476

Full Value Estimate

PROPERTY TAXPAYER'S BILL OF RIGHTS

The Total Assessed Value of this property is:

The Uniform Percentage of Value used to establish assessments in your municipality was:

The assessor estimates the Full Market Value of this property as of July 1, 2012 was:

If you feel your assessment is too high, you have the right to seek a reduction in the future. For further information, please talk to your assessor or go to www.cattco.org/real_property. Please note that the period for filing complaints on the above assessment has passed.

Value Tax Purpose Full Value Estimate Exemption Exemption

1,773,900 CO/TOWN/SCH Ind Dev 2,861,129

PROPERTY TAXE Taxing Purpose	E <u>S</u>	Total Tax Levy	% Change From <u>Prior Year</u>	Taxable Assessed Value or Units	Rates per \$1000 or per Unit	Tax Amount
County Tax - 2014		1,022,579	5.0	0.00	13.406789	0.00
Medicaid		600,078	-2.0	0.00	7.867488	0.00
Town Tax - 2014		414,872	36.5	0.00	5.419489	0.00
West Valley Fire	TOTAL	167,093	0.0	1773,900.00	2.094571	3,715.56
Ashford Light	TOTAL	2,311	0.0	1773,900.00	.560332	993.97
If 65 or over and thi	ic ic vour prima	ry recidence, you may be				

If 65 or over, and this is your primary residence, you may be eligible for a Sr. Citizen exemption. You must apply by 3/1. For more information, call your assessor at 716/942-6016 Town Clerk/Tax Collector Office has been moved to the Front of the building. Please use front door.

Property description(s): 53 05 06

Penalty/Interest	<u>Amount</u>	Total Due
0.00	4,709.53	4,709.53
47.10	4,709.53	4,756.63
94.19	4,709.53	4,803.72
	0.00 47.10	0.00 4,709.53 47.10 4,709.53

TOTAL TAXES DUE

\$4,709.53

Apply For Third Party Notification By: 11/30/2014

CHECK BOX [] AND RETURN ENTIRE BILL FOR RECEIPT

2014 TOWN & COUNTY TAXES

RECEIVER'S STUB

Pay By: 01/31/2014

02/28/2014

03/31/2014

0.00 4,709.53 47.10 4,709.53 94.19 4,709.53 4,709.53 4,756.63 4,803.72

Bill No. 001454 042200 28.002-2-25.5

Bank Code

TOTAL TAXES DUE

\$4,709.53

Cattaraugus Co Ida PO Box 1749 Ellicottville, NY 14731

Town of:

School:

Property Address:

Ashford

West Valley Central

Us Rte 219 & Ashford Holl



* For Fiscal Year 01/01/2014 to 12/31/2014

* Warrant Date 12/11/2013

Bill No. Sequence No.

001455

Page No.

1483 1 of 1

MAKE CHECKS PAYABLE TO:

Patricia R Dashnaw, Tax Coll PO Box 306

West Valley, NY 14171

716-942-6016 ext 8

TO PAY IN PERSON

Ashford Community Center 9377 Route 240 West Valley Jan Tu/Th 8-5 W 5-7 Sat 9-11

Feb Tu 8-2 Th 12-5 Mar Tu 8-2 Th 12-5

Cattaraugus Co Ida PO Box 1749

Ellicottville, NY 14731

SWIS S/B/L ADDRESS & LEGAL DESCRIPTION & CK DIGIT

042200 28.002-2-25.6

Address: Ashford Hollow Rd

Town of: Ashford

West Valley Central School:

NYS Tax & Finance School District Code:

5,000

62.00

8,065

314 - Rural vac<10 Roll Sect. 8 **Parcel Dimensions:** 181.70 X 249.31

Account No.

Bank Code

Estimated State Aid:

CNTY 19,991,024

TOWN 144,476

PROPERTY TAXPAYER'S BILL OF RIGHTS

The Total Assessed Value of this property is:

The Uniform Percentage of Value used to establish assessments in your municipality was:

The assessor estimates the Full Market Value of this property as of July 1, 2012 was:

If you feel your assessment is too high, you have the right to seek a reduction in the future. For further information, please talk to your assessor or go to www.cattco.org/real_property. Please note that the period for filing complaints on the above assessment has passed.

Value Tax Purpose Full Value Estimate Value Exemption Exemption Tax Purpose Full Value Estimate 5,000 CO/TOWN/SCH Ind Dev 8,065

PROPERTY TAXES		% Change From	Taxable Assessed Value or Units	Rates per \$1000		
Taxing Purpose	Total Tax Levy	Prior Year		or per Unit	Tax Amount	
County Tax - 2014	1,022,579	5.0	0.00	13.406789	0.00	
Medicaid	600,078	-2.0	0.00	7.867488	0.00	
Town Tax - 2014	414,872	36.5	0.00	5.419489	0.00	
West Valley Fire TOTA	AL 167,093	0.0	5,000.00	2.094571	10.47	
If 65 or over, and this is your primary residence, you may be						
eligible for a Sr. Citizen ever	nntion You must annly by 3/1					

eligible for a Sr. Citizen exemption. You must apply by 3/1. For more information, call your assessor at 716/942-6016 Town Clerk/Tax Collector Office has been moved to the Front of the building. Please use front door.

Property description(s): 53 05 06

PENALTY SCHEDULE	Penalty/Interest	Amount	Total Due	TOTAL TAVECDIE
Due By: 01/31/2014	0.00	10.47	10.47	TOTAL TAXES DUE
02/28/2014	0.10	10.47	10.57	
03/31/2014	0.21	10.47	10.68	

\$10.47

Apply For Third Party Notification By: 11/30/2014

Taxes paid by_

CHECK BOX [] AND RETURN ENTIRE BILL FOR RECEIPT

		20	2014 TOWN & COUNTY TAXES				BIII No.	001455
Town of:	Ashford		RECEIVER'S	S STUB			042200	28.002-2-25.6
School:	West Valley Central	Pay By:	01/31/2014	0.00	10.47	10.47	Bank Cod	de
Property Address:	Ashford Hollow Rd		02/28/2014	0.10	10.47	10.57	TOTAL	TAXES DUE
			03/31/2014	0.21	10.47	10.68		\$10.47

Cattaraugus Co Ida PO Box 1749 Ellicottville, NY 14731

