* For Fiscal Year 01/01/2014 to 12/31/2014

* Warrant Date 12/11/2013

Bill No. Sequence No.

000001 1

Page No.

1 of 1

MAKE CHECKS PAYABLE TO:

Freedom Tax Collector 1188 Eagle Street POB 89 Sandusky, NY 14133

716-492-0961 ext 1

TO PAY IN PERSON

1188 Eagle St Mon 9:00AM-1PM

Wed 1-4PM (Jan only)

Thurs 1-4PM (Jan only) & 6-9PM

Fri 9:00AM-1PM Sat 9:00AM - Noon

11099 Bixby Hill, LLC 11939 Route 98 S Arcade, NY 14009

SWIS S/B/L ADDRESS & LEGAL DESCRIPTION & CK DIGIT

13.002-1-24.10 044200

Address: Co Rd 73 Town of: Freedom

School: Yorkshire/pioneer

NYS Tax & Finance School District Code:

24,800

100.00

24,800

322 - Rural vac>10 Roll Sect. 1

Parcel Acreage:

Account No.

Bank Code

CNTY 19,991,024 **Estimated State Aid:**

24.70

TOWN 101,000

PROPERTY TAXPAYER'S BILL OF RIGHTS

The Total Assessed Value of this property is:

The Uniform Percentage of Value used to establish assessments in your municipality was:

The assessor estimates the Full Market Value of this property as of July 1, 2012 was:

If you feel your assessment is too high, you have the right to seek a reduction in the future. For further information, please talk to your assessor or go to www.cattco.org/real_property. Please note that the period for filing complaints

on the above assessment has passed.

eligible for a Sr. Citizen exemption. You must apply by 3/1. For more information, call your assessor at 716/492-0961

Value Tax Purpose Full Value Estimate Value Exemption Exemption Tax Purpose Full Value Estimate

PROPERTY TAXES Taxing Purpose	<u> </u>	Total Tax Levy	% Change From <u>Prior Year</u>	Taxable Assessed Value or Units	Rates per \$1000 or per Unit	Tax Amount
County Tax - 2014		974,852	6.0	24,800.00	8.311893	206.13
Medicaid		572,071	-1.1	24,800.00	4.877657	120.97
Town Tax - 2014		470,669	0.5	24,800.00	4.008312	99.41
Delevan Fire	TOTAL	9,000	0.0	24,800.00	.386094	9.58
If 65 or over, and this	is your primar	ry residence, you may be				

Property description(s): 29 06 04

Penaity/Interest	<u>Amount</u>	<u> 1 otai Due</u>
0.00	436.09	436.09
4.36	436.09	440.45
8.72	436.09	444.81
	0.00 4.36	0.00 436.09 4.36 436.09

TOTAL TAXES DUE

\$436.09

Apply For Third Party Notification By: 12/15/2014

CHECK BOX [] AND RETURN ENTIRE BILL FOR RECEIPT

2014 TOWN & COUNTY TAXES RECEIVER'S STUB Town of: Freedom School: Yorkshire/pioneer

Pay By: 01/31/2014 0.00 436.09 436.09 02/28/2014 4.36 436.09 440.45 03/31/2014 8.72 436.09 444.81

TOTAL TAXES DUE

044200 13.002-1-24.10

Bill No.

Bank Code

\$436.09

000001

11099 Bixby Hill, LLC 11939 Route 98 S Arcade, NY 14009

Co Rd 73



* For Fiscal Year 01/01/2014 to 12/31/2014

* Warrant Date 12/11/2013

Bill No. Sequence No.

000002 2

Page No. 1 of 1

MAKE CHECKS PAYABLE TO:

Freedom Tax Collector 1188 Eagle Street POB 89 Sandusky, NY 14133

716-492-0961 ext 1

TO PAY IN PERSON 1188 Eagle St Mon 9:00AM-1PM

Wed 1-4PM (Jan only) Thurs 1-4PM (Jan only) & 6-9PM

Fri 9:00AM-1PM

Sat 9:00AM - Noon

11099 Bixby Hill, LLC 11939 Rte 98 S Arcade, NY 14009

SWIS S/B/L ADDRESS & LEGAL DESCRIPTION & CK DIGIT

13.002-1-24.12 044200

Address: 11071 Marble Springs Rd

Town of: Freedom

School: Yorkshire/pioneer

NYS Tax & Finance School District Code:

322 - Rural vac>10 Roll Sect. 1

24.05

Parcel Acreage:

Account No.

Bank Code

CNTY 19,991,024 **Estimated State Aid:**

31.600

100.00

31.600

TOWN 101,000

PROPERTY TAXPAYER'S BILL OF RIGHTS

The Total Assessed Value of this property is:

The Uniform Percentage of Value used to establish assessments in your municipality was: The assessor estimates the Full Market Value of this property as of July 1, 2012 was:

If you feel your assessment is too high, you have the right to seek a reduction in the future. For further information, please talk to your assessor or go to www.cattco.org/real_property. Please note that the period for filing complaints

on the above assessment has passed.

Exemption	<u>Value</u>	Tax Purpose	Full Value Estimate	Exemption	Value	Tax Purpose	Full Value Estimate
------------------	--------------	-------------	---------------------	------------------	-------	-------------	---------------------

PROPERTY TAX Taxing Purpose	<u>ES</u>	Total Tax Levy	% Change From <u>Prior Year</u>	Taxable Assessed Value or Units	Rates per \$1000 or per Unit	Tax Amount
County Tax - 2014		974,852	6.0	31,600.00	8.311893	262.66
Medicaid		572,071	-1.1	31,600.00	4.877657	154.13
Town Tax - 2014		470,669	0.5	31,600.00	4.008312	126.66
Delevan Fire	TOTAL	9,000	0.0	31,600.00	.386094	12.20
If 65 or over, and this is your primary residence, you may be						
eligible for a Sr. Citizen exemption. You must apply by 3/1.						
For more informati	on, call your asso	essor at 716/492-0961				

Property description(s): 29 06 04

Penaity/Interest	<u>Amount</u>	<u> 1 otai Due</u>
0.00	555.65	555.65
5.56	555.65	561.21
11.11	555.65	566.76
	0.00 5.56	0.00 555.65 5.56 555.65

TOTAL TAXES DUE

\$555.65

Apply For Third Party Notification By: 12/15/2014

CHECK BOX [] AND RETURN ENTIRE BILL FOR RECEIPT

Bill No. 000002 2014 TOWN & COUNTY TAXES 044200 13.002-1-24.12 RECEIVER'S STUB Freedom Town of: Pay By: 01/31/2014 **Bank Code** 0.00 555.65 555.65 School: Yorkshire/pioneer 02/28/2014 5.56 555.65 561.21 Property Address: TOTAL TAXES DUE 11071 Marble Springs Rd 03/31/2014 11.11 555.65 566.76 \$555.65

11099 Bixby Hill, LLC 11939 Rte 98 S Arcade, NY 14009



* For Fiscal Year 01/01/2014 to 12/31/2014

* Warrant Date 12/11/2013

Bill No. Sequence No.

1.79

000003 3

Page No.

1 of 1

MAKE CHECKS PAYABLE TO:

Freedom Tax Collector 1188 Eagle Street POB 89 Sandusky, NY 14133

716-492-0961 ext 1

TO PAY IN PERSON

1188 Eagle St Mon 9:00AM-1PM

Wed 1-4PM (Jan only)

Thurs 1-4PM (Jan only) & 6-9PM

Fri 9:00AM-1PM Sat 9:00AM - Noon

Aarum Wesley Aarum Margaret 10541 Maple Grove Rd Delevan, NY 14042-9634

SWIS S/B/L ADDRESS & LEGAL DESCRIPTION & CK DIGIT

14.003-1-31 044200

Address: 10541 Maple Grove Rd

Town of: Freedom

School: Yorkshire/pioneer

NYS Tax & Finance School District Code:

210 - 1 Family Res Roll Sect. 1

Parcel Acreage:

Account No.

Bank Code

CNTY 19,991,024 **Estimated State Aid:**

164,900

100.00

164,900

TOWN 101,000

PROPERTY TAXPAYER'S BILL OF RIGHTS

The Total Assessed Value of this property is:

The Uniform Percentage of Value used to establish assessments in your municipality was: The assessor estimates the Full Market Value of this property as of July 1, 2012 was:

If you feel your assessment is too high, you have the right to seek a reduction in the future. For further information, please talk to your assessor or go to www.cattco.org/real_property. Please note that the period for filing complaints on the above assessment has passed.

For more information, call your assessor at 716/492-0961

Value Tax Purpose Full Value Estimate Value Exemption Exemption Tax Purpose Full Value Estimate

PROPERTY TAX Taxing Purpose	<u>ES</u>	Total Tax Levy	% Change From <u>Prior Year</u>	Taxable Assessed Value or Units	Rates per \$1000 or per Unit	Tax Amount	
County Tax - 2014		974,852	6.0	164,900.00	8.311893	1,370.63	
Medicaid		572,071	-1.1	164,900.00	4.877657	804.33	
Town Tax - 2014		470,669	0.5	164,900.00	4.008312	660.97	
Arcade Fire	TOTAL	51,819	8.6	164,900.00	.610259	100.63	
If 65 or over, and this is your primary residence, you may be							
eligible for a Sr. Citizen exemption. You must apply by 3/1.							

Property description(s): 03 06 04

Penaity/Interest	<u>Amount</u>	<u> 1 otai Due</u>
0.00	2,936.56	2,936.56
29.37	2,936.56	2,965.93
58.73	2,936.56	2,995.29
	0.00 29.37	0.00 2,936.56 29.37 2,936.56

TOTAL TAXES DUE

\$2,936.56

Apply For Third Party Notification By: 12/15/2014

CHECK BOX [] AND RETURN ENTIRE BILL FOR RECEIPT

2014 TOWN & COUNTY TAXES RECEIVER'S STUB

Pay By: 01/31/2014 0.00 2,936,56

2,936.56 02/28/2014 29.37 2,936.56 2,965.93 03/31/2014 2,936.56 2,995.29 58.73

Bill No. 000003 044200 14.003-1-31

Bank Code

TOTAL TAXES DUE

\$2,936.56

Aarum Wesley Aarum Margaret 10541 Maple Grove Rd Delevan, NY 14042-9634

Freedom

Yorkshire/pioneer

10541 Maple Grove Rd

Town of:

School:



* For Fiscal Year 01/01/2014 to 12/31/2014

* Warrant Date 12/11/2013

Bill No. Sequence No.

000004 4

Page No.

4 1 of 1

MAKE CHECKS PAYABLE TO:

Freedom Tax Collector 1188 Eagle Street POB 89 Sandusky, NY 14133

716-492-0961 ext 1

TO PAY IN PERSON

1188 Eagle St Mon 9:00AM-1PM

Wed 1-4PM (Jan only)

Thurs 1-4PM (Jan only) & 6-9PM

Fri 9:00AM-1PM Sat 9:00AM - Noon

Acquard Bruce M Acquard Dawn M 3900 Four Rod Rd East Aurora, NY 14052 SWIS S/B/L ADDRESS & LEGAL DESCRIPTION & CK DIGIT

044200 13.002-1-6.1

Address: 11381 Brown School House Rd

Town of: Freedom

School: Yorkshire/pioneer

NYS Tax & Finance School District Code:

240 - Rural res Roll Sect. 1

Parcel Acreage:

Account No. 0363

Bank Code

Estimated State Aid: CNTY 19,991,024

10.19

TOWN 101,000

PROPERTY TAXPAYER'S BILL OF RIGHTS

The Total Assessed Value of this property is:

149,000

100.00

The **Uniform Percentage of Value** used to establish assessments in your municipality was:

The assessor estimates the **Full Market Value** of this property **as of July 1, 2012 was:**

149,000

If you feel your assessment is too high, you have the right to seek a reduction in the future. For further information, please talk to your assessor or go to www.cattco.org/real_property. Please note that the period for filing complaints

on the above assessment has passed.

For more information, call your assessor at 716/492-0961

Exemption Value Tax Purpose Full Value Estimate **Exemption** Value Tax Purpose Full Value Estimate

PROPERTY TAXES			% Change From	Taxable Assessed Value or Units	Rates per \$1000		
Taxing Purpose		Total Tax Levy	Prior Year	Tunuse Tablessed Value of Chills	or per Unit	Tax Amount	
County Tax - 2014		974,852	6.0	149,000.00	8.311893	1,238.47	
Medicaid		572,071	-1.1	149,000.00	4.877657	726.77	
Town Tax - 2014		470,669	0.5	149,000.00	4.008312	597.24	
Arcade Fire	TOTAL	51,819	8.6	149,000.00	.610259	90.93	
If 65 or over, and this is your primary residence, you may be							
eligible for a Sr. Citizen exemption. You must apply by 3/1.							

Property description(s): 14 06 04

renaity/interest	Amount	<u> 1 otai Due</u>
0.00	2,653.41	2,653.41
26.53	2,653.41	2,679.94
53.07	2,653.41	2,706.48
	0.00 26.53	0.00 2,653.41 26.53 2,653.41

TOTAL TAXES DUE

\$2,653.41

Apply For Third Party Notification By: 12/15/2014

Taxes paid by _____CA CH

CHECK BOX [] AND RETURN ENTIRE BILL FOR RECEIPT

 2014 TOWN & COUNTY TAXES

 Town of:
 Freedom
 RECEIVER'S STUB

 School:
 Yorkshire/pioneer
 Pay By: 01/31/2014 0.00 2.00

Bill No. 000004 044200 13.002-1-6.1

1 Bank Code

School: Yorkshire/pioneer
Property Address: 11381 Brown School House Rd

 01/31/2014
 0.00
 2,653.41
 2,653.41

 02/28/2014
 26.53
 2,653.41
 2,679.94

 03/31/2014
 53.07
 2,653.41
 2,706.48

TOTAL TAXES DUE \$2,653.41

Acquard Bruce M Acquard Dawn M 3900 Four Rod Rd East Aurora, NY 14052



* For Fiscal Year 01/01/2014 to 12/31/2014

* Warrant Date 12/11/2013

Bill No. Sequence No.

000005

Page No.

5 1 of 1

MAKE CHECKS PAYABLE TO:

Freedom Tax Collector 1188 Eagle Street POB 89 Sandusky, NY 14133

716-492-0961 ext 1

Exemption

TO PAY IN PERSON

1188 Eagle St Mon 9:00AM-1PM Wed 1-4PM (Jan only)

Thurs 1-4PM (Jan only) & 6-9PM

Fri 9:00AM-1PM Sat 9:00AM - Noon

Adams Kenneth A Adams Kathleen 10075 Maple Grove Rd Delevan, NY 14042

SWIS S/B/L ADDRESS & LEGAL DESCRIPTION & CK DIGIT

044200 22.002-3-14.2

Address: 10075 Maple Grove Rd

Town of: Freedom

School: Yorkshire/pioneer

NYS Tax & Finance School District Code:

210 - 1 Family Res Roll Sect. 1 **Parcel Dimensions:** 195.40 X 166.20

Account No.

Bank Code

Estimated State Aid:

CNTY 19,991,024

TOWN 101,000

PROPERTY TAXPAYER'S BILL OF RIGHTS

The Total Assessed Value of this property is:

The Uniform Percentage of Value used to establish assessments in your municipality was: The assessor estimates the Full Market Value of this property as of July 1, 2012 was:

If you feel your assessment is too high, you have the right to seek a reduction in the future. For further information, please talk to your assessor or go to www.cattco.org/real_property. Please note that the period for filing complaints

Full Value Estimate

on the above assessment has passed.

Value

Tax Purpose

59,000

59,000

100.00

Value Exemption Tax Purpose Full Value Estimate

PROPERTY TAX Taxing Purpose	<u>ES</u>	Total Tax Levy	% Change From <u>Prior Year</u>	Taxable Assessed Value or Units	Rates per \$1000 or per Unit
County Tax - 2014		974,852	6.0	59,000.00	8.311893
Medicaid		572,071	-1.1	59,000.00	4.877657
Town Tax - 2014		470,669	0.5	59,000.00	4.008312
School Relevy					
Delevan Fire	TOTAL	9,000	0.0	59,000.00	.386094
If 65 or over, and the	nis is your prima	ry residence, you may be			
eligible for a Sr. Ci	tizen exemption.	You must apply by 3/1.			
For more informati	on, call your asso	essor at 716/492-0961			
Taxes from one or more prior levies remain due and owing as of					
12/10/12. For payment information contact the County Treasurers					
Office at 716/701-3	3296 or 716/938	-2290.			

Property description(s): 09 06 04

PENALTY SCHEDULE	Penalty/Interest	<u>Amount</u>	Total Due	
Due By: 01/31/2014	0.00	1,932.37	1,932.37	
02/28/2014	19.32	1,932.37	1,951.69	
03/31/2014	38.65	1.932.37	1.971.02	

CONTINUED FAILURE TO PAY ALL OF THE TAXES LEVIED AGAINST THE

PROPERTY WILL RESULT IN THE LOSS OF YOUR PROPERTY.

TOTAL TAXES DUE

\$1,932.37

000005

\$1,932,37

** Prior Taxes Due **

Bill No.

Tax Amount

490.40

287.78 236.49

894.92

22.78

Apply For Third Party Notification By: 12/15/2014

CHECK BOX [] AND RETURN ENTIRE BILL FOR RECEIPT

044200 22.002-3-14.2 RECEIVER'S STUB Town of: Freedom Pay By: 01/31/2014 **Bank Code** 0.00 1.932.37 1.932.37 School: Yorkshire/pioneer 02/28/2014 19.32 1,932.37 1,951.69 Property Address: 10075 Maple Grove Rd TOTAL TAXES DUE 03/31/2014 38.65 1,932.37 1,971.02

2014 TOWN & COUNTY TAXES

Adams Kenneth A Adams Kathleen 10075 Maple Grove Rd Delevan, NY 14042



* For Fiscal Year 01/01/2014 to 12/31/2014

* Warrant Date 12/11/2013

Bill No. Sequence No.

000006 6

Page No.

1 of 1

MAKE CHECKS PAYABLE TO:

Freedom Tax Collector 1188 Eagle Street POB 89 Sandusky, NY 14133

716-492-0961 ext 1

TO PAY IN PERSON

1188 Eagle St Mon 9:00AM-1PM Wed 1-4PM (Jan only)

Thurs 1-4PM (Jan only) & 6-9PM

Fri 9:00AM-1PM Sat 9:00AM - Noon

Albrecht Clayton E Albrecht Marcia L 5545 Barnum Rd Akron, NY 14001

SWIS S/B/L ADDRESS & LEGAL DESCRIPTION & CK DIGIT

5.004-1-9.1 044200

Address: 11888 Bixby Hill Rd

Town of: Freedom

School: Yorkshire/pioneer

NYS Tax & Finance School District Code:

601.800

100.00

601.800

552 - Golf course Roll Sect. 1

Parcel Acreage: Account No. 0349

Bank Code

CNTY 19,991,024 **Estimated State Aid:**

50.85

TOWN 101,000

PROPERTY TAXPAYER'S BILL OF RIGHTS

The Total Assessed Value of this property is:

The Uniform Percentage of Value used to establish assessments in your municipality was: The assessor estimates the Full Market Value of this property as of July 1, 2012 was:

If you feel your assessment is too high, you have the right to seek a reduction in the future. For further information, please talk to your assessor or go to www.cattco.org/real_property. Please note that the period for filing complaints

on the above assessment has passed.

Exemption	Value	Tax Purpose	Full Value Estimate	Exemption	Value	Tax Purpose	Full Value Estimate
Exchiption	v aruc	Tux Turpose	I dii value Estillate	Excliption	v aruc	Tax Turpose	Tull value Estillate

PROPERTY TAXES Taxing Purpose	Total Tax Levy	% Change From <u>Prior Year</u>	Taxable Assessed Value or Units	Rates per \$1000 or per Unit	Tax Amount
County Tax - 2014	974,852	6.0	601,800.00	8.311893	5,002.10
Medicaid	572,071	-1.1	601,800.00	4.877657	2,935.37
Town Tax - 2014	470,669	0.5	601,800.00	4.008312	2,412.20
Arcade Fire TOT	AL 51,819	8.6	601,800.00	.610259	367.25
If 65 or over, and this is your primary residence, you may be					
eligible for a Sr. Citizen exemption. You must apply by 3/1.					
For more information, call your assessor at 716/492-0961					

Property description(s): 24 06 04

renaity/interest	Amount	1 otal Due	n
0.00	10,716.92	10,716.92	_
107.17	10,716.92	10,824.09	
214.34	10,716.92	10,931.26	
	0.00 107.17	0.00 10,716.92 107.17 10,716.92	0.00 10,716.92 10,716.92 107.17 10,716.92 10,824.09

TOTAL TAXES DUE

\$10,716.92

000006

5.004-1-9.1

\$10,716.92

Bill No.

044200

Apply For Third Party Notification By: 12/15/2014

Freedom

Yorkshire/pioneer

11888 Bixby Hill Rd

CHECK BOX [] AND RETURN ENTIRE BILL FOR RECEIPT

2014 TOWN & COUNTY TAXES RECEIVER'S STUB

Pay By: 01/31/2014 **Bank Code** 0.00 10,716,92 10,716,92 02/28/2014 107.17 10,716.92 10,824.09

TOTAL TAXES DUE 03/31/2014 214.34 10,716.92 10,931.26

Albrecht Clayton E Albrecht Marcia L 5545 Barnum Rd Akron, NY 14001

Property Address:

Town of:

School:



* For Fiscal Year 01/01/2014 to 12/31/2014

* Warrant Date 12/11/2013

Bill No. Sequence No.

000007

Page No.

1 of 1

MAKE CHECKS PAYABLE TO:

Freedom Tax Collector 1188 Eagle Street POB 89 Sandusky, NY 14133

716-492-0961 ext 1

TO PAY IN PERSON

1188 Eagle St Mon 9:00AM-1PM Wed 1-4PM (Jan only)

Thurs 1-4PM (Jan only) & 6-9PM

Fri 9:00AM-1PM Sat 9:00AM - Noon

Allard Elmer R Allard Betty G 10766 Maple Grove Rd Freedom, NY 14065

SWIS S/B/L ADDRESS & LEGAL DESCRIPTION & CK DIGIT

14.003-1-21.2 044200

Address: 10766 Maple Grove Rd

Town of: Freedom

School: Yorkshire/pioneer

NYS Tax & Finance School District Code:

28,200

100.00

28,200

270 - Mfg housing Roll Sect. 1 119.70 X 130.80

Parcel Dimensions: Account No.

Bank Code

Estimated State Aid:

CNTY 19,991,024

TOWN 101,000

PROPERTY TAXPAYER'S BILL OF RIGHTS

The Total Assessed Value of this property is:

The Uniform Percentage of Value used to establish assessments in your municipality was:

The assessor estimates the Full Market Value of this property as of July 1, 2012 was:

If you feel your assessment is too high, you have the right to seek a reduction in the future. For further information, please talk to your assessor or go to www.cattco.org/real_property. Please note that the period for filing complaints on the above assessment has passed.

Exemption	<u>Value</u> <u>Tax Purpose</u>	Full Value Estimate	Exemption	<u>Value</u> <u>Tax Purpose</u>	Full Value Estimate
Aged C/t	14,100 COUNTY	14,100	Aged C/t	14,100 TOWN	14,100

PROPERTY TAX	ES		% Change From	Taxable Assessed Value or Units	Rates per \$1000	
Taxing Purpose		Total Tax Levy	Prior Year	14.14.0 12.55.55.0 V 4.14.0 02 01.14.5	or per Unit	Tax Amount
County Tax - 2014		974,852	6.0	14,100.00	8.311893	117.20
Medicaid		572,071	-1.1	14,100.00	4.877657	68.77
Town Tax - 2014		470,669	0.5	14,100.00	4.008312	56.52
Arcade Fire	TOTAL	51,819	8.6	28,200.00	.610259	17.21
If 65 or over, and this is your primary residence, you may be						
eligible for a Sr. Citizen exemption. You must apply by 3/1.						
For more information, call your assessor at 716/492-0961						

Property description(s): 35 06 03

renaity/interest	Amount	Total Due
0.00	259.70	259.70
2.60	259.70	262.30
5.19	259.70	264.89
	0.00 2.60	0.00 259.70 2.60 259.70

TOTAL TAXES DUE

\$259.70

Apply For Third Party Notification By: 12/15/2014

10766 Maple Grove Rd

CHECK BOX [] AND RETURN ENTIRE BILL FOR RECEIPT

2014 TOWN & COUNTY TAXES RECEIVER'S STUB Town of: Freedom School: Yorkshire/pioneer

Pay By: 01/31/2014 02/28/2014

03/31/2014

0.00 259.70 2.60 259.70 259.70 5.19

259.70 262.30

264.89

000007 044200 14.003-1-21.2

Bank Code

Bill No.

TOTAL TAXES DUE \$259.70

Allard Elmer R Allard Betty G 10766 Maple Grove Rd Freedom, NY 14065



* For Fiscal Year 01/01/2014 to 12/31/2014

* Warrant Date 12/11/2013

Bill No. Sequence No.

800000 8

Page No.

1 of 1

MAKE CHECKS PAYABLE TO:

Freedom Tax Collector 1188 Eagle Street POB 89 Sandusky, NY 14133

716-492-0961 ext 1

TO PAY IN PERSON 1188 Eagle St Mon 9:00AM-1PM

Wed 1-4PM (Jan only)

Thurs 1-4PM (Jan only) & 6-9PM

Fri 9:00AM-1PM

Sat 9:00AM - Noon

Town of: Freedom Yorkshire/pioneer School:

22.002-2-21

NYS Tax & Finance School District Code:

SWIS S/B/L ADDRESS & LEGAL DESCRIPTION & CK DIGIT

2319 Cheeseman Hill Rd

210 - 1 Family Res Roll Sect. 1 2.64

111.600

100.00

111,600

Parcel Acreage:

Account No.

Estimated State Aid:

Bank Code

044200

Address:

CNTY 19,991,024

TOWN 101,000

Andera Jerome R Rhoads Pamela

2319 Cheeseman Hill Rd Delevan, NY 14042

PROPERTY TAXPAYER'S BILL OF RIGHTS

The Total Assessed Value of this property is:

For more information, call your assessor at 716/492-0961

The Uniform Percentage of Value used to establish assessments in your municipality was:

The assessor estimates the Full Market Value of this property as of July 1, 2012 was:

If you feel your assessment is too high, you have the right to seek a reduction in the future. For further information, please talk to your assessor or go to www.cattco.org/real_property. Please note that the period for filing complaints on the above assessment has passed.

Value Tax Purpose Full Value Estimate Value Exemption Exemption Tax Purpose Full Value Estimate Wvet C/t 12,000 COUNTY/TOWN 12,000

PROPERTY TAXE <u>Taxing Purpose</u>	<u>S</u>	Total Tax Levy	% Change From <u>Prior Year</u>	Taxable Assessed Value or Units	Rates per \$1000 or per Unit	Tax Amount
County Tax - 2014		974,852	6.0	99,600.00	8.311893	827.86
Medicaid		572,071	-1.1	99,600.00	4.877657	485.81
Town Tax - 2014		470,669	0.5	99,600.00	4.008312	399.23
Delevan Fire	TOTAL	9,000	0.0	111,600.00	.386094	43.09
If 65 or over, and this is your primary residence, you may be						
eligible for a Sr. Citiz	zen exemption.	You must apply by 3/1.				

Property description(s): 18 06 04

Penaity/Interest	Amount	<u> 1 otai Due</u>
0.00	1,755.99	1,755.99
17.56	1,755.99	1,773.55
35.12	1,755.99	1,791.11
	0.00 17.56	0.00 1,755.99 17.56 1,755.99

TOTAL TAXES DUE

\$1,755.99

Apply For Third Party Notification By: 12/15/2014

CHECK BOX [] AND RETURN ENTIRE BILL FOR RECEIPT

Bill No. 000008 2014 TOWN & COUNTY TAXES 044200 RECEIVER'S STUB 22.002-2-21 Town of: Freedom Pay By: 01/31/2014 **Bank Code** 0.00 1.755.99 1.755.99 School: Yorkshire/pioneer 02/28/2014 17.56 1,755.99 1,773.55 Property Address: 2319 Cheeseman Hill Rd TOTAL TAXES DUE 03/31/2014 35.12 1,755.99 1,791.11 \$1,755.99

Andera Jerome R Rhoads Pamela 2319 Cheeseman Hill Rd Delevan, NY 14042



* For Fiscal Year 01/01/2014 to 12/31/2014

* Warrant Date 12/11/2013

Bill No. Sequence No.

000009 9

Page No.

1 of 1

MAKE CHECKS PAYABLE TO:

Freedom Tax Collector 1188 Eagle Street POB 89 Sandusky, NY 14133

716-492-0961 ext 1

TO PAY IN PERSON

1188 Eagle St Mon 9:00AM-1PM Wed 1-4PM (Jan only)

Thurs 1-4PM (Jan only) & 6-9PM

Fri 9:00AM-1PM Sat 9:00AM - Noon

Anderson Bonnie M 822 Armory Pl

Niagara Falls, NY 14301-1102

SWIS S/B/L ADDRESS & LEGAL DESCRIPTION & CK DIGIT

6.004-1-25 044200

Address: 11709 Scotch/Blooming Hill Rd

Town of: Freedom

School: Yorkshire/pioneer

NYS Tax & Finance School District Code:

260 - Seasonal res Roll Sect. 1

Parcel Acreage: 1.11

Account No. 0826

Bank Code

CNTY 19,991,024 **Estimated State Aid:** 72,000

100.00

72,000

TOWN 101,000

PROPERTY TAXPAYER'S BILL OF RIGHTS

The Total Assessed Value of this property is:

The Uniform Percentage of Value used to establish assessments in your municipality was: The assessor estimates the Full Market Value of this property as of July 1, 2012 was:

If you feel your assessment is too high, you have the right to seek a reduction in the future. For further information, please talk to your assessor or go to www.cattco.org/real_property. Please note that the period for filing complaints on the above assessment has passed.

Value Tax Purpose Full Value Estimate Value Exemption Exemption Tax Purpose Full Value Estimate

PROPERTY TAX Taxing Purpose	<u>ES</u>	Total Tax Levy	% Change From Prior Year	Taxable Assessed Value or Units	Rates per \$1000 or per Unit	Tax Amount
					<u></u>	
County Tax - 2014		974,852	6.0	72,000.00	8.311893	598.46
Medicaid		572,071	-1.1	72,000.00	4.877657	351.19
Town Tax - 2014		470,669	0.5	72,000.00	4.008312	288.60
Arcade Fire	TOTAL	51,819	8.6	72,000.00	.610259	43.94
If 65 or over, and this is your primary residence, you may be						
eligible for a Sr. Citizen exemption. You must apply by 3/1.						
For more information, call your assessor at 716/492-0961						

Property description(s): 07 06 03 Blooming Hill Sd Lot 43

PENALTY SCHEDULE	renaity/interest	Amount	<u> 10tai Due</u>
Due By: 01/31/2014	0.00	1,282.19	1,282.19
02/28/2014	12.82	1,282.19	1,295.01
03/31/2014	25.64	1,282.19	1,307.83

TOTAL TAXES DUE

\$1,282.19

Apply For Third Party Notification By: 12/15/2014

CHECK BOX [] AND RETURN ENTIRE BILL FOR RECEIPT

Bill No. 000009 2014 TOWN & COUNTY TAXES RECEIVER'S STUB 044200 6.004-1-25 Town of: Freedom Pay By: 01/31/2014 **Bank Code** 0.00 1,282,19 1,282,19 School: Yorkshire/pioneer 02/28/2014 12.82 1,282.19 1,295.01 Property Address: 11709 Scotch/Blooming Hill Rd TOTAL TAXES DUE 03/31/2014 25.64 1,282.19 1,307.83 \$1,282.19

Anderson Bonnie M 822 Armory Pl Niagara Falls, NY 14301-1102



* For Fiscal Year 01/01/2014 to 12/31/2014

* Warrant Date 12/11/2013

Bill No. Sequence No.

000010

Page No.

10 1 of 1

MAKE CHECKS PAYABLE TO:

Freedom Tax Collector 1188 Eagle Street POB 89 Sandusky, NY 14133

716-492-0961 ext 1

TO PAY IN PERSON

1188 Eagle St Mon 9:00AM-1PM

Wed 1-4PM (Jan only)

Thurs 1-4PM (Jan only) & 6-9PM

Fri 9:00AM-1PM Sat 9:00AM - Noon

Anderson Gregory Anderson Lisa 10988 Witt Rd Freedom, NY 14065 SWIS S/B/L ADDRESS & LEGAL DESCRIPTION & CK DIGIT

14.004-1-8 044200 Address: 10988 Witt Rd Town of: Freedom

School: Yorkshire/pioneer

NYS Tax & Finance School District Code:

75,300

100.00

75,300

210 - 1 Family Res Roll Sect. 1 **Parcel Dimensions:** 200.00 X 200.00

Account No.

Bank Code

Estimated State Aid:

CNTY 19,991,024

TOWN 101,000

PROPERTY TAXPAYER'S BILL OF RIGHTS

The Total Assessed Value of this property is:

The Uniform Percentage of Value used to establish assessments in your municipality was: The assessor estimates the Full Market Value of this property as of July 1, 2012 was:

If you feel your assessment is too high, you have the right to seek a reduction in the future. For further information, please talk to your assessor or go to www.cattco.org/real_property. Please note that the period for filing complaints

on the above assessment has passed.

For more information, call your assessor at 716/492-0961

Value Tax Purpose Full Value Estimate Value Exemption Exemption Tax Purpose Full Value Estimate

PROPERTY TAXES Taxing Purpose	Total Tax Levy	% Change From <u>Prior Year</u>	Taxable Assessed Value or Units	Rates per \$1000 or per Unit	Tax Amount	
County Tax - 2014	974,852	6.0	75,300.00	8.311893	625.89	
Medicaid	572,071	-1.1	75,300.00	4.877657	367.29	
Town Tax - 2014	470,669	0.5	75,300.00	4.008312	301.83	
School Relevy					694.13	
Arcade Fire TOTAL	51,819	8.6	75,300.00	.610259	45.95	
If 65 or over, and this is your primary residence, you may be						
eligible for a Sr. Citizen exemption. You must apply by 3/1.						

Property description(s): 04 06 03

Penalty/Interest	Amount	<u> 1 otal Due</u>
0.00	2,035.09	2,035.09
20.35	2,035.09	2,055.44
40.70	2,035.09	2,075.79
	0.00 20.35	0.00 2,035.09 20.35 2,035.09

TOTAL TAXES DUE

\$2,035.09

Apply For Third Party Notification By: 12/15/2014

CHECK BOX [] AND RETURN ENTIRE BILL FOR RECEIPT

Bill No. 000010 2014 TOWN & COUNTY TAXES 044200 RECEIVER'S STUB 14.004-1-8 Town of: Freedom Pay By: 01/31/2014 **Bank Code** 0.00 2.035.09 2.035.09 School: Yorkshire/pioneer 02/28/2014 20.35 2,035.09 2,055.44 Property Address: 10988 Witt Rd TOTAL TAXES DUE 03/31/2014 40.70 2,035.09 2,075.79 \$2,035.09

Anderson Gregory Anderson Lisa 10988 Witt Rd Freedom, NY 14065



* For Fiscal Year 01/01/2014 to 12/31/2014

* Warrant Date 12/11/2013

Bill No. Sequence No.

000012

Page No.

11 1 of 1

MAKE CHECKS PAYABLE TO:

Freedom Tax Collector 1188 Eagle Street POB 89 Sandusky, NY 14133

716-492-0961 ext 1

TO PAY IN PERSON

1188 Eagle St Mon 9:00AM-1PM

Wed 1-4PM (Jan only)

Thurs 1-4PM (Jan only) & 6-9PM

Fri 9:00AM-1PM Sat 9:00AM - Noon

Andres David Jr Bakowski Kathleen PO Box 3212 Sandusky, NY 14133 SWIS S/B/L ADDRESS & LEGAL DESCRIPTION & CK DIGIT

14.005-2-30 044200 Address: 1381 Eagle St

Town of: Freedom School: Yorkshire/pioneer

NYS Tax & Finance School District Code:

76,000

100.00

76,000

Tax Purpose

210 - 1 Family Res Roll Sect. 1

Parcel Dimensions: 99.00 X 142.00

Account No.

Bank Code

Estimated State Aid:

Value

CNTY 19,991,024

Full Value Estimate

TOWN 101,000

PROPERTY TAXPAYER'S BILL OF RIGHTS

The Total Assessed Value of this property is:

The Uniform Percentage of Value used to establish assessments in your municipality was: The assessor estimates the Full Market Value of this property as of July 1, 2012 was:

If you feel your assessment is too high, you have the right to seek a reduction in the future. For further information,

please talk to your assessor or go to www.cattco.org/real_property. Please note that the period for filing complaints on the above assessment has passed.

Value Tax Purpose Exemption

Full Value Estimate Wvet C/t 11,400 COUNTY/TOWN 11,400

PROPERTY TAX	<u>KES</u>		% Change From	Taxable Assessed Value or Units	Rates per \$1000	
Taxing Purpose		Total Tax Levy	<u>Prior Year</u>		<u>or per Unit</u>	Tax Amount
County Tax - 2014	ļ	974,852	6.0	64,600.00	8.311893	536.95
Medicaid		572,071	-1.1	64,600.00	4.877657	315.10
Town Tax - 2014		470,669	0.5	64,600.00	4.008312	258.94
Arcade Fire	TOTAL	51,819	8.6	76,000.00	.610259	46.38
Light	TOTAL	2,500	0.0	76,000.00	.245637	18.67
TC 65						

If 65 or over, and this is your primary residence, you may be eligible for a Sr. Citizen exemption. You must apply by 3/1. For more information, call your assessor at 716/492-0961

Property description(s): 38 06 03

Penalty/Interest	<u>Amount</u>	Total Due
0.00	1,176.04	1,176.04
11.76	1,176.04	1,187.80
23.52	1,176.04	1,199.56
	0.00 11.76	0.00 1,176.04 11.76 1,176.04

TOTAL TAXES DUE

Exemption

\$1,176.04

Apply For Third Party Notification By: 12/15/2014

Freedom

Yorkshire/pioneer

1381 Eagle St

CHECK BOX [] AND RETURN ENTIRE BILL FOR RECEIPT

2014 TOWN & COUNTY TAXES RECEIVER'S STUB

Pay By: 01/31/2014 0.00

1.176.04 02/28/2014 11.76 1,176.04 03/31/2014 1,176.04 23.52

1.176.04 1,187.80 1,199.56

Bill No. 000012 044200 14.005-2-30

Bank Code

TOTAL TAXES DUE \$1,176.04

Andres David Jr Bakowski Kathleen PO Box 3212 Sandusky, NY 14133

Town of:

School:



* For Fiscal Year 01/01/2014 to 12/31/2014

* Warrant Date 12/11/2013

Bill No. Sequence No.

19.50

000013

Page No.

12 1 of 1

MAKE CHECKS PAYABLE TO:

Freedom Tax Collector 1188 Eagle Street POB 89 Sandusky, NY 14133

716-492-0961 ext 1

TO PAY IN PERSON

1188 Eagle St Mon 9:00AM-1PM Wed 1-4PM (Jan only)

Thurs 1-4PM (Jan only) & 6-9PM

Fri 9:00AM-1PM Sat 9:00AM - Noon

Andress Donald N 11654 North Rd Freedom, NY 14065

SWIS S/B/L ADDRESS & LEGAL DESCRIPTION & CK DIGIT

044200 6.004-1-44.1 Address: 11654 North Rd **Town of:** Freedom

School: Yorkshire/pioneer

NYS Tax & Finance School District Code:

115,200

100.00

115,200

240 - Rural res Roll Sect. 1

Parcel Acreage:

Account No. 0008

Bank Code

Estimated State Aid:

CNTY 19,991,024

TOWN 101,000

PROPERTY TAXPAYER'S BILL OF RIGHTS

The Total Assessed Value of this property is:

The Uniform Percentage of Value used to establish assessments in your municipality was:
The assessor estimates the Full Market Value of this property as of July 1, 2012 was:

If you feel your assessment is too high, you have the right to seek a reduction in the future. For further information, please talk to your assessor or go to www.cattco.org/real_property. Please note that the period for filing complaints

on the above assessment has passed.

<u>Exemption</u> <u>Value Tax Purpose</u> <u>Full Value Estimate</u> <u>Exemption</u> <u>Value Tax Purpose</u> <u>Full Value Estimate</u>

PROPERTY TAX Taxing Purpose		Total Tax Levy	% Change From <u>Prior Year</u>	Taxable Assessed Value or Units	Rates per \$1000 or per Unit	Tax Amount
County Tax - 2014	4	974,852	6.0	115,200.00	8.311893	957.53
Medicaid		572,071	-1.1	115,200.00	4.877657	561.91
Town Tax - 2014		470,669	0.5	115,200.00	4.008312	461.76
Arcade Fire	TOTAL	51,819	8.6	115,200.00	.610259	70.30
If 65 or over, and t	this is your prima	ry residence, you may be				

eligible for a Sr. Citizen exemption. You must apply by 3/1. For more information, call your assessor at 716/492-0961 Taxes from one or more prior levies remain due and owing as of

12/10/12. For payment information contact the County Treasurers

Office at 716/701-3296 or 716/938-2290.

CONTINUED FAILURE TO PAY ALL OF THE TAXES LEVIED AGAINST THE

PROPERTY WILL RESULT IN THE LOSS OF YOUR PROPERTY.

Property description(s): 15 06 03 Ff 376.80

PENALTY SCHEDULE	Penalty/Interest	Amount	Total Due	
Due By: 01/31/2014	0.00	2,051.50	2,051.50	
02/28/2014	20.52	2,051.50	2,072.02	
03/31/2014	41.03	2,051.50	2,092.53	

TOTAL TAXES DUE

\$2,051.50

000013

Apply For Third Party Notification By: 12/15/2014

Freedom

Yorkshire/pioneer

11654 North Rd

Taxes paid by _____CA CI

CHECK BOX [] AND RETURN ENTIRE BILL FOR RECEIPT

2014 TOWN & COUNTY TAXES RECEIVER'S STUB

Pay By: 01/31/2014 0.00 2,051.50 2,051.50 02/28/2014 20.52 2,051.50 2,072.02 03/31/2014 41.03 2,051.50 2,092.53

044200 6.004-1-44.1

Bank Code

Bill No.

TOTAL TAXES DUE \$2,051.50

** Prior Taxes Due **

Andress Donald N 11654 North Rd Freedom, NY 14065

Property Address:

Town of:

School:



* For Fiscal Year 01/01/2014 to 12/31/2014

* Warrant Date 12/11/2013

Bill No. Sequence No.

000014

Page No. 1 of 1

13

MAKE CHECKS PAYABLE TO:

Freedom Tax Collector 1188 Eagle Street POB 89 Sandusky, NY 14133

716-492-0961 ext 1

TO PAY IN PERSON

1188 Eagle St Mon 9:00AM-1PM Wed 1-4PM (Jan only)

Thurs 1-4PM (Jan only) & 6-9PM

Fri 9:00AM-1PM Sat 9:00AM - Noon

Andress Melody 11630 North Rd Freedom, NY 14065

SWIS S/B/L ADDRESS & LEGAL DESCRIPTION & CK DIGIT

6.004-1-44.5 044200 Address: 11630 North Rd Town of: Freedom

Yorkshire/pioneer School:

NYS Tax & Finance School District Code:

18,100

100.00

18,100

271 - Mfg housings Roll Sect. 1

Parcel Acreage: 2.90 Account No.

Bank Code

CNTY 19,991,024 **Estimated State Aid:**

TOWN 101,000

PROPERTY TAXPAYER'S BILL OF RIGHTS

The Total Assessed Value of this property is:

The Uniform Percentage of Value used to establish assessments in your municipality was:

The assessor estimates the Full Market Value of this property as of July 1, 2012 was: If you feel your assessment is too high, you have the right to seek a reduction in the future. For further information,

For more information, call your assessor at 716/492-0961

please talk to your assessor or go to www.cattco.org/real_property. Please note that the period for filing complaints on the above assessment has passed. Value Tax Purpose Full Value Estimate Value Exemption Exemption Tax Purpose Full Value Estimate

PROPERTY TAXES Taxing Purpose		Total Tax Levy	% Change From <u>Prior Year</u>	Taxable Assessed Value or Units	Rates per \$1000 or per Unit	Tax Amount
County Tax - 2014		974,852	6.0	18,100.00	8.311893	150.45
Medicaid		572,071	-1.1	18,100.00	4.877657	88.29
Town Tax - 2014		470,669	0.5	18,100.00	4.008312	72.55
Arcade Fire	TOTAL	51,819	8.6	18,100.00	.610259	11.05
If 65 or over, and this is your primary residence, you may be						
eligible for a Sr. Citizen exemption. You must apply by 3/1.						

Ff 209.10 Property description(s): 35 06 03

PENALTY SCHEDULE	Penalty/Interest	Amount	Total Due
Due By: 01/31/2014	0.00	322.34	322.34
02/28/2014	3.22	322.34	325.56
03/31/2014	6.45	322.34	328.79

TOTAL TAXES DUE

\$322.34

Apply For Third Party Notification By: 12/15/2014

CHECK BOX [] AND RETURN ENTIRE BILL FOR RECEIPT

Bill No. 000014 2014 TOWN & COUNTY TAXES 044200 6.004-1-44.5 RECEIVER'S STUB Town of: Freedom Pay By: 01/31/2014 **Bank Code** 0.00 322.34 322.34 School: Yorkshire/pioneer 02/28/2014 3.22 322.34 325.56 Property Address: 11630 North Rd TOTAL TAXES DUE 03/31/2014 6.45 322.34 328.79 \$322.34

Andress Melody 11630 North Rd Freedom, NY 14065



* For Fiscal Year 01/01/2014 to 12/31/2014

* Warrant Date 12/11/2013

Bill No. Sequence No.

000015 14 1 of 1

Page No.

MAKE CHECKS PAYABLE TO:

Freedom Tax Collector 1188 Eagle Street POB 89 Sandusky, NY 14133

716-492-0961 ext 1

TO PAY IN PERSON

1188 Eagle St Mon 9:00AM-1PM

Wed 1-4PM (Jan only)

Thurs 1-4PM (Jan only) & 6-9PM

Fri 9:00AM-1PM Sat 9:00AM - Noon

Andrews Curtis R Andrews Sara L 11447 Rte 98 Freedom, NY 14065 SWIS S/B/L ADDRESS & LEGAL DESCRIPTION & CK DIGIT

14.005-2-4 044200 Address: 11447 Rte 98 Town of: Freedom

Yorkshire/pioneer School:

NYS Tax & Finance School District Code:

83.300

100.00

83.300

210 - 1 Family Res Roll Sect. 1 **Parcel Dimensions:**

Account No.

72.00 X 160.30

Bank Code

Estimated State Aid:

CNTY 19,991,024

TOWN 101,000

PROPERTY TAXPAYER'S BILL OF RIGHTS

The Total Assessed Value of this property is:

The Uniform Percentage of Value used to establish assessments in your municipality was:

The assessor estimates the Full Market Value of this property as of July 1, 2012 was:

If you feel your assessment is too high, you have the right to seek a reduction in the future. For further information, please talk to your assessor or go to www.cattco.org/real_property. Please note that the period for filing complaints

on the above assessment has passed.

eligible for a Sr. Citizen exemption. You must apply by 3/1. For more information, call your assessor at 716/492-0961

Value Tax Purpose Full Value Estimate Value Exemption Exemption Tax Purpose Full Value Estimate 20,000 COUNTY/TOWN Cvet C/t 20,000

PROPERTY TAX Taxing Purpose		Total Tax Levy	% Change From <u>Prior Year</u>	Taxable Assessed Value or Units	Rates per \$1000 or per Unit	Tax Amount
County Tax - 2014	4	974,852	6.0	63,300.00	8.311893	526.14
Medicaid		572,071	-1.1	63,300.00	4.877657	308.76
Town Tax - 2014		470,669	0.5	63,300.00	4.008312	253.73
Arcade Fire	TOTAL	51,819	8.6	83,300.00	.610259	50.83
Light	TOTAL	2,500	0.0	83,300.00	.245637	20.46
If 65 or over, and	this is your prima	ry residence, you may be				

Property description(s): 38 06 03

Penalty/Interest	<u>Amount</u>	Total Due
0.00	1,159.92	1,159.92
11.60	1,159.92	1,171.52
23.20	1,159.92	1,183.12
	0.00 11.60	0.00 1,159.92 11.60 1,159.92

TOTAL TAXES DUE

\$1,159.92

Apply For Third Party Notification By: 12/15/2014

CHECK BOX [] AND RETURN ENTIRE BILL FOR RECEIPT

Bill No. 000015 2014 TOWN & COUNTY TAXES 044200 RECEIVER'S STUB 14.005-2-4 Town of: Freedom Pay By: 01/31/2014 **Bank Code** 0.00 1.159.92 1.159.92 School: Yorkshire/pioneer 02/28/2014 11.60 1,159.92 1,171.52 Property Address: 11447 Rte 98 TOTAL TAXES DUE 1,159.92 03/31/2014 1,183.12 23.20 \$1,159.92

Andrews Curtis R Andrews Sara L 11447 Rte 98 Freedom, NY 14065



* For Fiscal Year 01/01/2014 to 12/31/2014

Bill No. Sequence No.

000016 15 1 of 1

Page No.

* Warrant Date 12/11/2013

MAKE CHECKS PAYABLE TO:

Freedom Tax Collector 1188 Eagle Street POB 89 Sandusky, NY 14133

716-492-0961 ext 1

TO PAY IN PERSON

1188 Eagle St Mon 9:00AM-1PM

Wed 1-4PM (Jan only)

Thurs 1-4PM (Jan only) & 6-9PM

Fri 9:00AM-1PM Sat 9:00AM - Noon

Andrews Donald A Robinson Barbara PO Box 34

Freedom, NY 14065

SWIS S/B/L ADDRESS & LEGAL DESCRIPTION & CK DIGIT

13.002-1-27.12 044200

Address: 1738 Cheney Rd

Town of: Freedom

School: Yorkshire/pioneer

NYS Tax & Finance School District Code:

144,200

100.00

144,200

210 - 1 Family Res Roll Sect. 1 Parcel Acreage:

Account No.

Estimated State Aid:

Bank Code

CNTY 19,991,024

1.75

TOWN 101,000

PROPERTY TAXPAYER'S BILL OF RIGHTS

The Total Assessed Value of this property is:

For more information, call your assessor at 716/492-0961

The Uniform Percentage of Value used to establish assessments in your municipality was:

The assessor estimates the Full Market Value of this property as of July 1, 2012 was:

If you feel your assessment is too high, you have the right to seek a reduction in the future. For further information, please talk to your assessor or go to www.cattco.org/real_property. Please note that the period for filing complaints on the above assessment has passed.

Value Tax Purpose Full Value Estimate Value Exemption Exemption Tax Purpose Full Value Estimate

PROPERTY TAXI Taxing Purpose	E <u>S</u>	Total Tax Levy	% Change From <u>Prior Year</u>	Taxable Assessed Value or Units	Rates per \$1000 or per Unit	Tax Amount
County Tax - 2014		974,852	6.0	144,200.00	8.311893	1,198.57
Medicaid		572,071	-1.1	144,200.00	4.877657	703.36
Town Tax - 2014		470,669	0.5	144,200.00	4.008312	578.00
Arcade Fire	TOTAL	51,819	8.6	144,200.00	.610259	88.00
If 65 or over, and this is your primary residence, you may be						
eligible for a Sr. Citizen exemption. You must apply by 3/1.						

Property description(s): 14 06 04

PENALTY SCHEDULE	renaity/interest	Amount	10tai Due
Due By: 01/31/2014	0.00	2,567.93	2,567.93
02/28/2014	25.68	2,567.93	2,593.61
03/31/2014	51.36	2,567.93	2,619.29

TOTAL TAXES DUE

\$2,567.93

Apply For Third Party Notification By: 12/15/2014

CHECK BOX [] AND RETURN ENTIRE BILL FOR RECEIPT

Bill No. 000016 2014 TOWN & COUNTY TAXES 044200 13.002-1-27.12 RECEIVER'S STUB Freedom Town of: Pay By: 01/31/2014 **Bank Code** 0.00 2,567,93 2,567.93 School: Yorkshire/pioneer 02/28/2014 25.68 2,567.93 2,593.61 Property Address: TOTAL TAXES DUE 1738 Cheney Rd 03/31/2014 51.36 2,567.93 2,619.29 \$2,567.93

Andrews Donald A Robinson Barbara PO Box 34 Freedom, NY 14065



* For Fiscal Year 01/01/2014 to 12/31/2014

* Warrant Date 12/11/2013

Bill No. Sequence No.

000017 16 1 of 1

Page No.

MAKE CHECKS PAYABLE TO:

Freedom Tax Collector 1188 Eagle Street POB 89 Sandusky, NY 14133

716-492-0961 ext 1

TO PAY IN PERSON

1188 Eagle St Mon 9:00AM-1PM

Wed 1-4PM (Jan only)

Thurs 1-4PM (Jan only) & 6-9PM

Fri 9:00AM-1PM Sat 9:00AM - Noon

Antonio Phillip 11900 Rte. 98 Freedom, NY 14065 SWIS S/B/L ADDRESS & LEGAL DESCRIPTION & CK DIGIT

6.003-1-4.1 044200 Address: 11900 Rte 98

Town of: Freedom

Yorkshire/pioneer School:

NYS Tax & Finance School District Code:

210 - 1 Family Res Roll Sect. 1

4.60

Parcel Acreage: Account No.

Bank Code

CNTY 19,991,024 **Estimated State Aid:**

145,000

100.00

145,000

TOWN 101,000

PROPERTY TAXPAYER'S BILL OF RIGHTS

The Total Assessed Value of this property is:

The Uniform Percentage of Value used to establish assessments in your municipality was:

The assessor estimates the Full Market Value of this property as of July 1, 2012 was:

If you feel your assessment is too high, you have the right to seek a reduction in the future. For further information, please talk to your assessor or go to www.cattco.org/real_property. Please note that the period for filing complaints on the above assessment has passed.

For more information, call your assessor at 716/492-0961

Value Tax Purpose Full Value Estimate Value Exemption Exemption Tax Purpose Full Value Estimate 12,000 COUNTY/TOWN Wvet C/t 12,000

PROPERTY TAXES Taxing Purpose	<u>S</u>	Total Tax Levy	% Change From <u>Prior Year</u>	Taxable Assessed Value or Units	Rates per \$1000 or per Unit	Tax Amount
County Tax - 2014		974,852	6.0	133,000.00	8.311893	1,105.48
Medicaid		572,071	-1.1	133,000.00	4.877657	648.73
Town Tax - 2014		470,669	0.5	133,000.00	4.008312	533.11
Arcade Fire	TOTAL	51,819	8.6	145,000.00	.610259	88.49
If 65 or over, and this is your primary residence, you may be						
eligible for a Sr. Citizen exemption. You must apply by 3/1.						

Property description(s): 08 06 04

PENALTY SCHEDULE	Penaity/Interest	<u>Amount</u>	Total Due
Due By: 01/31/2014	0.00	2,375.81	2,375.81
02/28/2014	23.76	2,375.81	2,399.57
03/31/2014	47.52	2,375.81	2,423.33

TOTAL TAXES DUE

\$2,375.81

Apply For Third Party Notification By: 12/15/2014

CHECK BOX [] AND RETURN ENTIRE BILL FOR RECEIPT

Bill No. 000017 2014 TOWN & COUNTY TAXES 044200 RECEIVER'S STUB 6.003-1-4.1 Town of: Freedom Pay By: 01/31/2014 **Bank Code** 0.00 2.375.81 2,375.81 School: Yorkshire/pioneer 02/28/2014 23.76 2,375.81 2,399.57 Property Address: 11900 Rte 98 TOTAL TAXES DUE 03/31/2014 47.52 2,375.81 2,423.33 \$2,375.81

Antonio Phillip 11900 Rte. 98 Freedom, NY 14065



* For Fiscal Year 01/01/2014 to 12/31/2014

* Warrant Date 12/11/2013

Bill No. Sequence No.

000018 17

Page No. 1 of 1

MAKE CHECKS PAYABLE TO:

Freedom Tax Collector 1188 Eagle Street POB 89 Sandusky, NY 14133

716-492-0961 ext 1

Wvet C/t

TO PAY IN PERSON

1188 Eagle St Mon 9:00AM-1PM Wed 1-4PM (Jan only)

Thurs 1-4PM (Jan only) & 6-9PM

Fri 9:00AM-1PM Sat 9:00AM - Noon

Appleby Loren K 189 Freedom Rd Freedom, NY 14065

SWIS S/B/L ADDRESS & LEGAL DESCRIPTION & CK DIGIT

14.002-2-12.2 044200 Address: 189 Freedom Rd Town of: Freedom

Yorkshire/pioneer School:

NYS Tax & Finance School District Code:

95,900

100.00

95,900

210 - 1 Family Res Roll Sect. 1 1.50

Parcel Acreage: Account No.

Bank Code

Estimated State Aid:

CNTY 19,991,024

TOWN 101,000

PROPERTY TAXPAYER'S BILL OF RIGHTS

The Total Assessed Value of this property is:

For more information, call your assessor at 716/492-0961

The Uniform Percentage of Value used to establish assessments in your municipality was: The assessor estimates the Full Market Value of this property as of July 1, 2012 was:

12,000

If you feel your assessment is too high, you have the right to seek a reduction in the future. For further information, please talk to your assessor or go to www.cattco.org/real_property. Please note that the period for filing complaints

on the above assessment has passed. Value Tax Purpose Full Value Estimate Value Exemption Exemption Tax Purpose Full Value Estimate

PROPERTY TAX Taxing Purpose	<u>ES</u>	Total Tax Levy	% Change From <u>Prior Year</u>	Taxable Assessed Value or Units	Rates per \$1000 or per Unit	Tax Amount
County Tax - 2014		974,852	6.0	83,900.00	8.311893	697.37
Medicaid		572,071	-1.1	83,900.00	4.877657	409.24
Town Tax - 2014		470,669	0.5	83,900.00	4.008312	336.30
Arcade Fire	TOTAL	51,819	8.6	95,900.00	.610259	58.52
If 65 or over, and this is your primary residence, you may be						
eligible for a Sr. Citizen exemption. You must apply by 3/1.						

Property description(s): 05 06 03

Penalty/Interest	Amount	<u> 1 otal Due</u>
0.00	1,501.43	1,501.43
15.01	1,501.43	1,516.44
30.03	1,501.43	1,531.46
	0.00 15.01	15.01 1,501.43

12,000 COUNTY/TOWN

TOTAL TAXES DUE

\$1,501.43

Apply For Third Party Notification By: 12/15/2014

CHECK BOX [] AND RETURN ENTIRE BILL FOR RECEIPT

Bill No. 000018 2014 TOWN & COUNTY TAXES 044200 14.002-2-12.2 RECEIVER'S STUB Town of: Freedom Pay By: 01/31/2014 **Bank Code** 0.00 1.501.43 1,501.43 School: Yorkshire/pioneer 02/28/2014 15.01 1,501.43 1,516.44 Property Address: 189 Freedom Rd TOTAL TAXES DUE 03/31/2014 30.03 1,501.43 1,531.46 \$1,501.43

Appleby Loren K 189 Freedom Rd Freedom, NY 14065



* For Fiscal Year 01/01/2014 to 12/31/2014

* Warrant Date 12/11/2013

Bill No. Sequence No.

000020 18 1 of 1

Page No.

MAKE CHECKS PAYABLE TO:

Freedom Tax Collector 1188 Eagle Street POB 89 Sandusky, NY 14133

716-492-0961 ext 1

TO PAY IN PERSON

1188 Eagle St Mon 9:00AM-1PM Wed 1-4PM (Jan only)

Thurs 1-4PM (Jan only) & 6-9PM

Fri 9:00AM-1PM Sat 9:00AM - Noon

Aronson Barney Aronson Charlene 11520 Bixby Hill Rd Arcade, NY 14009

SWIS S/B/L ADDRESS & LEGAL DESCRIPTION & CK DIGIT

044200 13.002-1-2.4 Address: Bixby Hill Rd Town of: Freedom

School: Yorkshire/pioneer

NYS Tax & Finance School District Code:

20,600

100.00

20,600

105 - Vac farmland Roll Sect. 1 Parcel Acreage: 11.50

Account No. 1309

Bank Code

Estimated State Aid:

CNTY 19,991,024

TOWN 101,000

PROPERTY TAXPAYER'S BILL OF RIGHTS

The Total Assessed Value of this property is:

The Uniform Percentage of Value used to establish assessments in your municipality was: The assessor estimates the Full Market Value of this property as of July 1, 2012 was:

If you feel your assessment is too high, you have the right to seek a reduction in the future. For further information, please talk to your assessor or go to www.cattco.org/real_property. Please note that the period for filing complaints on the above assessment has passed.

Value Tax Purpose Full Value Estimate Value Tax Purpose Full Value Estimate Exemption Exemption Ag Dist 15,418 CO/TOWN/SCH 15,418

PROPERTY TAXE	E <u>S</u>		% Change From	Taxable Assessed Value or Units	Rates per \$1000	
Taxing Purpose		Total Tax Levy	Prior Year	14.14.0 12.55.55.0 V 4.14.0 02 01.14.5	or per Unit	Tax Amount
County Tax - 2014		974,852	6.0	5,182.00	8.311893	43.07
Medicaid		572,071	-1.1	5,182.00	4.877657	25.28
Town Tax - 2014		470,669	0.5	5,182.00	4.008312	20.77
Delevan Fire	TOTAL	9,000	0.0	20,600.00	.386094	7.95
If 65 or over, and this is your primary residence, you may be						
eligible for a Sr. Citizen exemption. You must apply by 3/1.						

MAY BE SUBJECT TO PAYMENT UNDER AG DIST LAW UNTIL 2017

For more information, call your assessor at 716/492-0961

Property description(s): 30 06 04

PENALTY SCHEDULE	Penalty/Interest	Amount	Total Due	TOTAL TAXECDIE
Due By: 01/31/2014	0.00	97.07	97.07	TOTAL TAXES DUE
02/28/2014	0.97	97.07	98.04	
03/31/2014	1.94	97.07	99.01	

\$97.07

Apply For Third Party Notification By: 12/15/2014

CHECK BOX [] AND RETURN ENTIRE BILL FOR RECEIPT

		2014 TOWN &		XES		Bill No.	000020
Town of:	Freedom	RECEIVER'	~ ~			044200 Ponk Code	13.002-1-2.4
School:	Yorkshire/pioneer	Pay By: 01/31/2014 02/28/2014	0.00 0.97	97.07 97.07	97.07 98.04	Bank Code	
Property Address:	Bixby Hill Rd	03/31/2014	1.94	97.07	98.04	TOTAL	FAXES DUE

Aronson Barney Aronson Charlene 11520 Bixby Hill Rd Arcade, NY 14009



* For Fiscal Year 01/01/2014 to 12/31/2014

* Warrant Date 12/11/2013

Bill No. Sequence No.

000021 19

Page No.

1 of 1

MAKE CHECKS PAYABLE TO:

Freedom Tax Collector 1188 Eagle Street POB 89 Sandusky, NY 14133

716-492-0961 ext 1

TO PAY IN PERSON

1188 Eagle St Mon 9:00AM-1PM Wed 1-4PM (Jan only)

Thurs 1-4PM (Jan only) & 6-9PM

Fri 9:00AM-1PM Sat 9:00AM - Noon

Aronson Barney P Aronson Charlene 11522 Bixby Hill Rd Arcade, NY 14009

SWIS S/B/L ADDRESS & LEGAL DESCRIPTION & CK DIGIT

13.002-1-1.2 044200

Address: 11522 Bixby Hill Rd

Town of: Freedom

School: Yorkshire/pioneer

NYS Tax & Finance School District Code:

275,600

100.00

275,600

210 - 1 Family Res Roll Sect. 1 5.00

Parcel Acreage: Account No.

Bank Code

Estimated State Aid:

CNTY 19,991,024

TOWN 101,000

PROPERTY TAXPAYER'S BILL OF RIGHTS

The Total Assessed Value of this property is:

The Uniform Percentage of Value used to establish assessments in your municipality was:

The assessor estimates the Full Market Value of this property as of July 1, 2012 was:

If you feel your assessment is too high, you have the right to seek a reduction in the future. For further information, please talk to your assessor or go to www.cattco.org/real_property. Please note that the period for filing complaints

on the above assessment has passed.

For more information, call your assessor at 716/492-0961

Value Tax Purpose Full Value Estimate Value Exemption Exemption Tax Purpose Full Value Estimate

PROPERTY TAX	<u>ES</u>		% Change From	Taxable Assessed Value or Units	Rates per \$1000	
Taxing Purpose		Total Tax Levy	Prior Year		or per Unit	Tax Amount
County Tax - 2014		974,852	6.0	275,600.00	8.311893	2,290.76
Medicaid		572,071	-1.1	275,600.00	4.877657	1,344.28
Town Tax - 2014		470,669	0.5	275,600.00	4.008312	1,104.69
Delevan Fire	TOTAL	9,000	0.0	275,600.00	.386094	106.41
If 65 or over, and this is your primary residence, you may be						
eligible for a Sr. Citizen exemption. You must apply by 3/1.						

Property description(s): 22 06 04

OLE renaity/interest	Amount	<u> 1 otai Due</u>
0.00	4,846.14	4,846.14
48.46	4,846.14	4,894.60
96.92	4,846.14	4,943.06
	0.00 48.46	0.00 4,846.14 48.46 4,846.14

TOTAL TAXES DUE

\$4,846.14

Apply For Third Party Notification By: 12/15/2014

Yorkshire/pioneer

11522 Bixby Hill Rd

CHECK BOX [] AND RETURN ENTIRE BILL FOR RECEIPT

2014 TOWN & COUNTY TAXES RECEIVER'S STUB Town of: Freedom

Pay By: 01/31/2014 0.00 02/28/2014

03/31/2014

4.846.14 48.46 4,846.14 96.92 4,846.14

Bill No.

4,894.60

4,943.06

000021 044200 13.002-1-1.2

Bank Code 4.846.14

TOTAL TAXES DUE

\$4,846.14

Aronson Barney P Aronson Charlene 11522 Bixby Hill Rd Arcade, NY 14009

School:



* For Fiscal Year 01/01/2014 to 12/31/2014

* Warrant Date 12/11/2013

Bill No. Sequence No.

95.20

000022 20 1 of 1

Page No.

MAKE CHECKS PAYABLE TO:

Freedom Tax Collector 1188 Eagle Street POB 89 Sandusky, NY 14133

716-492-0961 ext 1

TO PAY IN PERSON

1188 Eagle St Mon 9:00AM-1PM

Wed 1-4PM (Jan only)

Thurs 1-4PM (Jan only) & 6-9PM

Fri 9:00AM-1PM Sat 9:00AM - Noon

Aronson Josephine R 11520 Bixby Hill Rd Arcade, NY 14009-1701

SWIS S/B/L ADDRESS & LEGAL DESCRIPTION & CK DIGIT

13.002-1-1.1 044200

Address: 11520 Bixby Hill Rd

Town of: Freedom

School: Yorkshire/pioneer

NYS Tax & Finance School District Code:

304.300

100.00

304.300

555 - Ridng stable Roll Sect. 1

Parcel Acreage:

Account No. 0020

Bank Code

Estimated State Aid:

CNTY 19,991,024

TOWN 101,000

PROPERTY TAXPAYER'S BILL OF RIGHTS

The Total Assessed Value of this property is:

The Uniform Percentage of Value used to establish assessments in your municipality was:

The assessor estimates the Full Market Value of this property as of July 1, 2012 was:

If you feel your assessment is too high, you have the right to seek a reduction in the future. For further information, please talk to your assessor or go to www.cattco.org/real_property. Please note that the period for filing complaints on the above assessment has passed.

Value Tax Purpose Full Value Estimate Exemption Exemption Value Tax Purpose Full Value Estimate Ag Dist 23,388 CO/TOWN/SCH 23,388 Tmp Ghouse 78.900 CO/TOWN/SCH 78,900

PROPERTY TAXES Taxing Purpose	Total Tax Levy	% Change From <u>Prior Year</u>	Taxable Assessed Value or Units	Rates per \$1000 or per Unit	Tax Amount	
County Tax - 2014	974,852	6.0	202,012.00	8.311893	1,679.10	
Medicaid	572,071	-1.1	202,012.00	4.877657	985.35	
Town Tax - 2014	470,669	0.5	202,012.00	4.008312	809.73	
Delevan Fire TO	TAL 9,000	0.0	304,300.00	.386094	117.49	
If 65 or over, and this is your primary residence, you may be						
eligible for a Sr. Citizen exemption. You must apply by 3/1.						

MAY BE SUBJECT TO PAYMENT UNDER AG DIST LAW UNTIL 2017

For more information, call your assessor at 716/492-0961

Property description(s): 22 06 04

renaity/interest	Amount	Total Due
0.00	3,591.67	3,591.67
35.92	3,591.67	3,627.59
71.83	3,591.67	3,663.50
	0.00 35.92	0.00 3,591.67 35.92 3,591.67

TOTAL TAXES DUE

\$3,591.67

Apply For Third Party Notification By: 12/15/2014

CHECK BOX [] AND RETURN ENTIRE BILL FOR RECEIPT

Bill No. 000022 2014 TOWN & COUNTY TAXES 044200 13.002-1-1.1 RECEIVER'S STUB Town of: Freedom Pay By: 01/31/2014 **Bank Code** 0.00 3.591.67 3,591.67 School: Yorkshire/pioneer 02/28/2014 35.92 3,591.67 3,627.59 Property Address: 11520 Bixby Hill Rd TOTAL TAXES DUE 03/31/2014 71.83 3,591.67 3,663.50 \$3,591.67

Aronson Josephine R 11520 Bixby Hill Rd Arcade, NY 14009-1701



* For Fiscal Year 01/01/2014 to 12/31/2014

* Warrant Date 12/11/2013

Bill No. Sequence No.

000024 21 1 of 1

Page No.

MAKE CHECKS PAYABLE TO:

Freedom Tax Collector 1188 Eagle Street POB 89 Sandusky, NY 14133

716-492-0961 ext 1

TO PAY IN PERSON

1188 Eagle St Mon 9:00AM-1PM Wed 1-4PM (Jan only)

Thurs 1-4PM (Jan only) & 6-9PM

Fri 9:00AM-1PM Sat 9:00AM - Noon

Ashcroft Jeffrey 11891 Sunrise Ln Arcade, NY 14009

SWIS S/B/L ADDRESS & LEGAL DESCRIPTION & CK DIGIT

044200 6.003-4-19 Address: Beaver Ln Town of: Freedom

Yorkshire/pioneer School:

NYS Tax & Finance School District Code:

25,400

100.00

312 - Vac w/imprv Roll Sect. 1 **Parcel Dimensions:** 115.00 X 317.00

Account No.

Bank Code

Estimated State Aid:

CNTY 19,991,024

TOWN 101,000

PROPERTY TAXPAYER'S BILL OF RIGHTS

The Total Assessed Value of this property is:

The Uniform Percentage of Value used to establish assessments in your municipality was: The assessor estimates the Full Market Value of this property as of July 1, 2012 was:

25,400 If you feel your assessment is too high, you have the right to seek a reduction in the future. For further information, please talk to your assessor or go to www.cattco.org/real_property. Please note that the period for filing complaints

on the above assessment has passed.

Value Tax Purpose Full Value Estimate Value Tax Purpose Full Value Estimate Exemption Exemption

PROPERTY TAX	ES		% Change From	Taxable Assessed Value or Units	Rates per \$1000	
Taxing Purpose		Total Tax Levy	Prior Year		or per Unit	Tax Amount
County Tax - 2014		974,852	6.0	25,400.00	8.311893	211.12
Medicaid		572,071	-1.1	25,400.00	4.877657	123.89
Town Tax - 2014		470,669	0.5	25,400.00	4.008312	101.81
Arcade Fire	TOTAL	51,819	8.6	25,400.00	.610259	15.50
If 65 or over, and this is your primary residence, you may be						
eligible for a Sr. Citizen exemption. You must apply by 3/1.						

Roger Abell Sub Div Property description(s): 32 06 03

For more information, call your assessor at 716/492-0961

PENALTY SCHEDULE	Penalty/Interest	<u>Amount</u>	Total Due
Due By: 01/31/2014	0.00	452.32	452.32
02/28/2014	4.52	452.32	456.84
03/31/2014	9.05	452.32	461.37

TOTAL TAXES DUE

\$452.32

Apply For Third Party Notification By: 12/15/2014

CHECK BOX [] AND RETURN ENTIRE BILL FOR RECEIPT

		2014 TOWN & (COUNTY TA	XES		Bill No.	000024
Town of:	Freedom	RECEIVER'S	S STUB			044200	6.003-4-19
School:	Yorkshire/pioneer	Pay By: 01/31/2014	0.00	452.32	452.32	Bank Code	
Property Address:	Beaver Ln	02/28/2014	4.52	452.32	456.84	TOTAL T	AXES DUE
	Beaver En	03/31/2014	9.05	452.32	461.37	TOTAL I	\$452.32

Ashcroft Jeffrey 11891 Sunrise Ln Arcade, NY 14009



* For Fiscal Year 01/01/2014 to 12/31/2014

* Warrant Date 12/11/2013

Bill No. Sequence No.

000025 2.2. 1 of 1

Page No.

MAKE CHECKS PAYABLE TO:

Freedom Tax Collector 1188 Eagle Street POB 89 Sandusky, NY 14133

716-492-0961 ext 1

Exemption

County Tax - 2014

TO PAY IN PERSON

1188 Eagle St Mon 9:00AM-1PM

Wed 1-4PM (Jan only)

Thurs 1-4PM (Jan only) & 6-9PM

Fri 9:00AM-1PM Sat 9:00AM - Noon

SWIS S/B/L ADDRESS & LEGAL DESCRIPTION & CK DIGIT

14.005-2-42.1 044200 Address: 1229 Eagle St

Town of: Freedom

School: Yorkshire/pioneer

NYS Tax & Finance School District Code:

145,300

100.00

145,300

Tax Purpose

210 - 1 Family Res Roll Sect. 1

5.70

Parcel Acreage:

Account No.

Bank Code

Estimated State Aid:

Value

CNTY 19,991,024

TOWN 101,000

Full Value Estimate

PROPERTY TAXPAYER'S BILL OF RIGHTS

PO Box 123

Ashworth Brennan R

Sandusky, NY 14131

Value

Tax Purpose

974,852

The Total Assessed Value of this property is:

The Uniform Percentage of Value used to establish assessments in your municipality was:

The assessor estimates the Full Market Value of this property as of July 1, 2012 was:

If you feel your assessment is too high, you have the right to seek a reduction in the future. For further information,

please talk to your assessor or go to www.cattco.org/real_property. Please note that the period for filing complaints on the above assessment has passed.

Full Value Estimate Exemption

PROPERTY TAXES % Change From **Taxable Assessed Value or Units** Rates per \$1000 Total Tax Levy **Taxing Purpose**

Medicaid 572,071 Town Tax - 2014 470,669 Arcade Fire TOTAL 51,819 If 65 or over, and this is your primary residence, you may be eligible for a Sr. Citizen exemption. You must apply by 3/1. For more information, call your assessor at 716/492-0961

Prior Year or per Unit Tax Amount 6.0 145,300.00 8.311893 1,207.72 -1.1 145,300.00 4.877657 708.72 0.5 582.41 145,300.00 4.008312 145,300.00 .610259 88.67 8.6

Property description(s): 38 06 03

Penalty/Interest	<u>Amount</u>	Total Due
0.00	2,587.52	2,587.52
25.88	2,587.52	2,613.40
51.75	2,587.52	2,639.27
	25.88	0.00 2,587.52 25.88 2,587.52

TOTAL TAXES DUE

\$2,587.52

Apply For Third Party Notification By: 12/15/2014

Freedom

Yorkshire/pioneer

1229 Eagle St

CHECK BOX [] AND RETURN ENTIRE BILL FOR RECEIPT

2014 TOWN & COUNTY TAXES

RECEIVER'S STUB

Pay By: 01/31/2014 0.00 2.587.52 2,587.52 02/28/2014 25.88 2,587.52 2,613.40 03/31/2014 51.75 2,587.52 2,639.27

Bill No. 000025 044200 14.005-2-42.1

Bank Code

TOTAL TAXES DUE \$2,587.52

Ashworth Brennan R PO Box 123 Sandusky, NY 14131

Town of:

School:



* For Fiscal Year 01/01/2014 to 12/31/2014

* Warrant Date 12/11/2013

Bill No. Sequence No.

000026 23

Page No.

1 of 1

MAKE CHECKS PAYABLE TO:

Freedom Tax Collector 1188 Eagle Street POB 89 Sandusky, NY 14133

716-492-0961 ext 1

TO PAY IN PERSON

1188 Eagle St Mon 9:00AM-1PM

Wed 1-4PM (Jan only)

Thurs 1-4PM (Jan only) & 6-9PM

Fri 9:00AM-1PM Sat 9:00AM - Noon

Ashworth Brennan R

PO Box 123 Sandusky, NY 14131

SWIS S/B/L ADDRESS & LEGAL DESCRIPTION & CK DIGIT

14.005-2-42.2 044200 Address: 1239 Eagle St Town of: Freedom

School: Yorkshire/pioneer

NYS Tax & Finance School District Code:

127,000

100.00

127,000

433 - Auto body Roll Sect. 1 **Parcel Dimensions:** 176.80 X 120.00

Account No. 1510

Bank Code

Estimated State Aid:

CNTY 19,991,024

TOWN 101,000

PROPERTY TAXPAYER'S BILL OF RIGHTS

The Total Assessed Value of this property is:

For more information, call your assessor at 716/492-0961

The Uniform Percentage of Value used to establish assessments in your municipality was:

The assessor estimates the Full Market Value of this property as of July 1, 2012 was:

If you feel your assessment is too high, you have the right to seek a reduction in the future. For further information, please talk to your assessor or go to www.cattco.org/real_property. Please note that the period for filing complaints on the above assessment has passed.

Value Tax Purpose Full Value Estimate Value Exemption Exemption Tax Purpose Full Value Estimate 708 CO/TOWN/SCH Bus C/t/s 708

PROPERTY TAX <u>Taxing Purpose</u>	<u>ES</u>	Total Tax Levy	% Change From <u>Prior Year</u>	Taxable Assessed Value or Units	Rates per \$1000 or per Unit	Tax Amount	
County Tax - 2014		974,852	6.0	126,292.00	8.311893	1,049.73	
Medicaid		572,071	-1.1	126,292.00	4.877657	616.01	
Town Tax - 2014		470,669	0.5	126,292.00	4.008312	506.22	
Arcade Fire	TOTAL	51,819	8.6	127,000.00	.610259	77.50	
If 65 or over, and this is your primary residence, you may be							
eligible for a Sr. Ci	tizen exemption.	You must apply by 3/1.					

Property description(s): 38 06 03

Penalty/Interest	Amount	Total Due
0.00	2,249.46	2,249.46
22.49	2,249.46	2,271.95
44.99	2,249.46	2,294.45
	0.00 22.49	0.00 2,249.46 22.49 2,249.46

TOTAL TAXES DUE

\$2,249.46

Apply For Third Party Notification By: 12/15/2014

CHECK BOX [] AND RETURN ENTIRE BILL FOR RECEIPT

Bill No. 000026 2014 TOWN & COUNTY TAXES 044200 14.005-2-42.2 RECEIVER'S STUB Freedom Town of: Pay By: 01/31/2014 **Bank Code** 0.00 2,249,46 2,249,46 School: Yorkshire/pioneer 02/28/2014 22.49 2,249.46 2,271.95 Property Address: TOTAL TAXES DUE 1239 Eagle St 03/31/2014 44.99 2,249.46 2,294.45 \$2,249.46

Ashworth Brennan R PO Box 123 Sandusky, NY 14131



* For Fiscal Year 01/01/2014 to 12/31/2014

* Warrant Date 12/11/2013

Bill No. Sequence No.

000027

Page No.

24 1 of 1

MAKE CHECKS PAYABLE TO:

Freedom Tax Collector 1188 Eagle Street POB 89 Sandusky, NY 14133

716-492-0961 ext 1

TO PAY IN PERSON

1188 Eagle St Mon 9:00AM-1PM

Wed 1-4PM (Jan only)

Thurs 1-4PM (Jan only) & 6-9PM

Fri 9:00AM-1PM Sat 9:00AM - Noon

Ashworth Ronald H Ashworth Sandra K **PO Box 123**

Sandusky, NY 14133

SWIS S/B/L ADDRESS & LEGAL DESCRIPTION & CK DIGIT

14.005-2-43 044200

Address: 1235 Eagle St Town of: Freedom

School: Yorkshire/pioneer

NYS Tax & Finance School District Code:

210 - 1 Family Res Roll Sect. 1

Parcel Dimensions: 166.67 X 125.00

Account No.

Bank Code

Estimated State Aid:

CNTY 19,991,024

TOWN 101,000

PROPERTY TAXPAYER'S BILL OF RIGHTS

The Total Assessed Value of this property is:

The Uniform Percentage of Value used to establish assessments in your municipality was:

The assessor estimates the Full Market Value of this property as of July 1, 2012 was:

If you feel your assessment is too high, you have the right to seek a reduction in the future. For further information, please talk to your assessor or go to www.cattco.org/real_property. Please note that the period for filing complaints

on the above assessment has passed.

For more information, call your assessor at 716/492-0961

Value Tax Purpose Full Value Estimate Exemption Cvet C/t 20,000 COUNTY/TOWN 20,000

Value Exemption Tax Purpose Full Value Estimate

101.000

100.00

101.000

PROPERTY TAXES	<u>S</u>		% Change From	Taxable Assessed Value or Units	Rates per \$1000		
Taxing Purpose		Total Tax Levy	Prior Year		or per Unit	Tax Amount	
County Tax - 2014		974,852	6.0	81,000.00	8.311893	673.26	
Medicaid		572,071	-1.1	81,000.00	4.877657	395.09	
Town Tax - 2014		470,669	0.5	81,000.00	4.008312	324.67	
Arcade Fire	TOTAL	51,819	8.6	101,000.00	.610259	61.64	
If 65 or over, and this is your primary residence, you may be							
eligible for a Sr. Citizen exemption. You must apply by 3/1.							

Property description(s): 38 06 03

PENALTY SCHEDULE	Penalty/Interest	<u>Amount</u>	Total Due
Due By: 01/31/2014	0.00	1,454.66	1,454.66
02/28/2014	14.55	1,454.66	1,469.21
03/31/2014	29.09	1,454.66	1,483.75

TOTAL TAXES DUE

\$1,454.66

Apply For Third Party Notification By: 12/15/2014

Freedom

Yorkshire/pioneer

1235 Eagle St

CHECK BOX [] AND RETURN ENTIRE BILL FOR RECEIPT

2014 TOWN & COUNTY TAXES RECEIVER'S STUB

Pay By: 01/31/2014 0.00 1.454.66 02/28/2014 14.55 1,454.66 03/31/2014 29.09 1,454.66 1,483.75

1,469.21

Bill No.

044200

000027 14.005-2-43

Bank Code 1,454.66

> TOTAL TAXES DUE \$1,454.66

Ashworth Ronald H Ashworth Sandra K PO Box 123 Sandusky, NY 14133

Town of:

School:



* For Fiscal Year 01/01/2014 to 12/31/2014

* Warrant Date 12/11/2013

Bill No. Sequence No.

Page No.

MAKE CHECKS PAYABLE TO:

Freedom Tax Collector 1188 Eagle Street POB 89 Sandusky, NY 14133

716-492-0961 ext 1

TO PAY IN PERSON

1188 Eagle St Mon 9:00AM-1PM

Wed 1-4PM (Jan only)

Thurs 1-4PM (Jan only) & 6-9PM

Fri 9:00AM-1PM Sat 9:00AM - Noon

Atwater Jacqueline S. 6645 Route 362 Bliss, NY 14024

SWIS S/B/L ADDRESS & LEGAL DESCRIPTION & CK DIGIT

6.003-2-35 044200

Address: 1520 Green Rd Town of: Freedom

Yorkshire/pioneer School:

NYS Tax & Finance School District Code:

54,000

100.00

210 - 1 Family Res Roll Sect. 1

Parcel Acreage: Account No.

Bank Code

CNTY 19,991,024 **Estimated State Aid:**

1.38

TOWN 101,000

PROPERTY TAXPAYER'S BILL OF RIGHTS

The Total Assessed Value of this property is:

The Uniform Percentage of Value used to establish assessments in your municipality was:

The assessor estimates the Full Market Value of this property as of July 1, 2012 was:

54,000 If you feel your assessment is too high, you have the right to seek a reduction in the future. For further information, please talk to your assessor or go to www.cattco.org/real_property. Please note that the period for filing complaints

on the above assessment has passed.

eligible for a Sr. Citizen exemption. You must apply by 3/1. For more information, call your assessor at 716/492-0961

Value Tax Purpose Full Value Estimate Value Exemption Exemption Tax Purpose Full Value Estimate

PROPERTY TAX Taxing Purpose	<u>KES</u>	Total Tax Levy	% Change From Prior Year	Taxable Assessed Value or Units	Rates per \$1000 or per Unit	Tax Amount				
County Tax - 2014	L	974.852	6.0	54,000.00	8.311893	448.84				
Medicaid		572,071	-1.1	54,000.00	4.877657	263.39				
Town Tax - 2014		470,669	0.5	54,000.00	4.008312	216.45				
Arcade Fire	TOTAL	51,819	8.6	54,000.00	.610259	32.95				
Light	TOTAL	2,500	0.0	54,000.00	.245637	13.26				
If 65 or over, and t	If 65 or over, and this is your primary residence, you may be									

Property description(s): 07 06 04

PENALTY SCHEDULE	Penaity/Interest	<u>Amount</u>	Total Due
Due By: 01/31/2014	0.00	974.89	974.89
02/28/2014	9.75	974.89	984.64
03/31/2014	19.50	974.89	994.39

TOTAL TAXES DUE

\$974.89

Apply For Third Party Notification By: 12/15/2014

CHECK BOX [] AND RETURN ENTIRE BILL FOR RECEIPT

Bill No. 2014 TOWN & COUNTY TAXES 000028 RECEIVER'S STUB 044200 6.003-2-35 Freedom Town of: Pay By: 01/31/2014 **Bank Code** 0.00 974.89 974.89 School: Yorkshire/pioneer 02/28/2014 9.75 974.89 984.64 Property Address: 1520 Green Rd TOTAL TAXES DUE 994.39 03/31/2014 19.50 974.89 \$974.89

Atwater Jacqueline S. 6645 Route 362 Bliss, NY 14024



* For Fiscal Year 01/01/2014 to 12/31/2014

* Warrant Date 12/11/2013

Bill No. Sequence No.

3.95

000029 26

Page No. 1 of 1

MAKE CHECKS PAYABLE TO:

Freedom Tax Collector 1188 Eagle Street POB 89 Sandusky, NY 14133

716-492-0961 ext 1

TO PAY IN PERSON

1188 Eagle St Mon 9:00AM-1PM

Wed 1-4PM (Jan only)

Thurs 1-4PM (Jan only) & 6-9PM

Fri 9:00AM-1PM Sat 9:00AM - Noon

Atzrott Sonia 11296 Bixby Hill Rd Delevan, NÝ 14042

SWIS S/B/L ADDRESS & LEGAL DESCRIPTION & CK DIGIT

13.002-1-3.9 044200

Address: 11296 Bixby Hill Rd

Town of: Freedom

School: Yorkshire/pioneer

NYS Tax & Finance School District Code:

210 - 1 Family Res Roll Sect. 1

Parcel Acreage:

Account No.

Bank Code

CNTY 19,991,024 **Estimated State Aid:** 143,200

100.00

143,200

TOWN 101,000

PROPERTY TAXPAYER'S BILL OF RIGHTS

The Total Assessed Value of this property is:

The Uniform Percentage of Value used to establish assessments in your municipality was:

The assessor estimates the Full Market Value of this property as of July 1, 2012 was:

If you feel your assessment is too high, you have the right to seek a reduction in the future. For further information, please talk to your assessor or go to www.cattco.org/real_property. Please note that the period for filing complaints on the above assessment has passed.

For more information, call your assessor at 716/492-0961

Value Tax Purpose Full Value Estimate Value Exemption Exemption Tax Purpose Full Value Estimate

PROPERTY TAXE	<u>s</u>		% Change From	Taxable Assessed Value or Units	Rates per \$1000			
Taxing Purpose		Total Tax Levy	Prior Year		or per Unit	Tax Amount		
County Tax - 2014		974,852	6.0	143,200.00	8.311893	1,190.26		
Medicaid		572,071	-1.1	143,200.00	4.877657	698.48		
Town Tax - 2014		470,669	0.5	143,200.00	4.008312	573.99		
Delevan Fire	TOTAL	9,000	0.0	143,200.00	.386094	55.29		
If 65 or over, and this is your primary residence, you may be								
eligible for a Sr. Citizen exemption. You must apply by 3/1.								

Property description(s): 22 06 04

PENALTY SCHEDULE	Penalty/Interest	Amount	Total Due	
Due By: 01/31/2014	0.00	2,518.02	2,518.02	
02/28/2014	25.18	2,518.02	2,543.20	
03/31/2014	50.36	2,518.02	2,568.38	

TOTAL TAXES DUE

\$2,518.02

Apply For Third Party Notification By: 12/15/2014

CHECK BOX [] AND RETURN ENTIRE BILL FOR RECEIPT

Bill No. 000029 2014 TOWN & COUNTY TAXES 044200 13.002-1-3.9 RECEIVER'S STUB Freedom Town of: Pay By: 01/31/2014 **Bank Code** 0.00 2,518.02 2,518.02 School: Yorkshire/pioneer 02/28/2014 25.18 2,518.02 2,543.20 Property Address: 11296 Bixby Hill Rd TOTAL TAXES DUE 03/31/2014 50.36 2,518.02 2,568.38 \$2,518.02

Atzrott Sonja 11296 Bixby Hill Rd Delevan, NY 14042



* For Fiscal Year 01/01/2014 to 12/31/2014

* Warrant Date 12/11/2013

Bill No. Sequence No.

Page No.

000030 1 of 1

27

MAKE CHECKS PAYABLE TO:

Freedom Tax Collector 1188 Eagle Street POB 89 Sandusky, NY 14133

716-492-0961 ext 1

TO PAY IN PERSON

1188 Eagle St Mon 9:00AM-1PM Wed 1-4PM (Jan only)

Thurs 1-4PM (Jan only) & 6-9PM

Fri 9:00AM-1PM Sat 9:00AM - Noon

Atzrott Sonia L 11296 Bixby Hill Rd Delevan, NÝ 14042

SWIS S/B/L ADDRESS & LEGAL DESCRIPTION & CK DIGIT

13.002-1-3.5 044200

Address: 11294 Bixby Hill Rd

Town of: Freedom

School: Yorkshire/pioneer

NYS Tax & Finance School District Code:

34,400

100.00

34,400

270 - Mfg housing Roll Sect. 1 **Parcel Dimensions:** 228.00 X 176.30

Account No.

Bank Code

CNTY 19,991,024 **Estimated State Aid:**

TOWN 101,000

PROPERTY TAXPAYER'S BILL OF RIGHTS

The Total Assessed Value of this property is:

For more information, call your assessor at 716/492-0961

The Uniform Percentage of Value used to establish assessments in your municipality was:

The assessor estimates the Full Market Value of this property as of July 1, 2012 was:

If you feel your assessment is too high, you have the right to seek a reduction in the future. For further information,

please talk to your assessor or go to www.cattco.org/real_property. Please note that the period for filing complaints on the above assessment has passed.

Value Tax Purpose Full Value Estimate Value Exemption Exemption Tax Purpose Full Value Estimate

PROPERTY TAXE	E <u>S</u>		% Change From	Taxable Assessed Value or Units	Rates per \$1000			
Taxing Purpose		Total Tax Levy	Prior Year	Tunus Tabbesseu Vunue of Chins	or per Unit	Tax Amount		
County Tax - 2014		974,852	6.0	34,400.00	8.311893	285.93		
Medicaid		572,071	-1.1	34,400.00	4.877657	167.79		
Town Tax - 2014		470,669	0.5	34,400.00	4.008312	137.89		
Delevan Fire	TOTAL	9,000	0.0	34,400.00	.386094	13.28		
If 65 or over, and this is your primary residence, you may be								
eligible for a Sr. Citizen exemption. You must apply by 3/1.								

Property description(s): 22 06 04

PENALTY SCHEDULE	Penaity/Interest	<u>Amount</u>	Total Due
Due By: 01/31/2014	0.00	604.89	604.89
02/28/2014	6.05	604.89	610.94
03/31/2014	12.10	604.89	616.99

TOTAL TAXES DUE

\$604.89

Apply For Third Party Notification By: 12/15/2014

CHECK BOX [] AND RETURN ENTIRE BILL FOR RECEIPT

Bill No. 000030 2014 TOWN & COUNTY TAXES 044200 13.002-1-3.5 RECEIVER'S STUB Freedom Town of: Pay By: 01/31/2014 **Bank Code** 0.00 604.89 604.89 School: Yorkshire/pioneer 02/28/2014 6.05 604.89 610.94 Property Address: 11294 Bixby Hill Rd TOTAL TAXES DUE 03/31/2014 604.89 616.99 12.10 \$604.89

Atzrott Sonja L 11296 Bixby Hill Rd Delevan, NY 14042



* For Fiscal Year 01/01/2014 to 12/31/2014

* Warrant Date 12/11/2013

Bill No. Sequence No.

000031

Page No.

28 1 of 1

MAKE CHECKS PAYABLE TO:

Freedom Tax Collector 1188 Eagle Street POB 89 Sandusky, NY 14133

716-492-0961 ext 1

TO PAY IN PERSON

1188 Eagle St Mon 9:00AM-1PM

Wed 1-4PM (Jan only)

Thurs 1-4PM (Jan only) & 6-9PM

Fri 9:00AM-1PM Sat 9:00AM - Noon

Austin -Lacerais Deborah A 11712 Rte 98 Freedom, NY 14065

SWIS S/B/L ADDRESS & LEGAL DESCRIPTION & CK DIGIT

6.003-2-26 044200 Address: 11712 Rte 98 Town of: Freedom

Yorkshire/pioneer School:

NYS Tax & Finance School District Code:

92,700

210 - 1 Family Res Roll Sect. 1 **Parcel Dimensions:** 100.00 X 450.00

Account No.

Value

Bank Code

CNTY 19,991,024 **Estimated State Aid:**

TOWN 101,000

PROPERTY TAXPAYER'S BILL OF RIGHTS

The Total Assessed Value of this property is:

The Uniform Percentage of Value used to establish assessments in your municipality was: 100.00 The assessor estimates the Full Market Value of this property as of July 1, 2012 was: 92,700

If you feel your assessment is too high, you have the right to seek a reduction in the future. For further information, please talk to your assessor or go to www.cattco.org/real_property. Please note that the period for filing complaints

on the above assessment has passed. Tax Purpose Value

For more information, call your assessor at 716/492-0961

Exemption	Value	Tax Purpose	Full Value Estimate	Exemption	Value	Tax Purpose	Full Value Estimate

PROPERTY TAX Taxing Purpose	<u>KES</u>	Total Tax Levy	% Change From <u>Prior Year</u>	Taxable Assessed Value or Units	Rates per \$1000 or per Unit	Tax Amount		
County Tax - 2014		974,852	6.0	92,700.00	8.311893	770.51		
Medicaid		572,071	-1.1	92,700.00	4.877657	452.16		
Town Tax - 2014		470,669	0.5	92,700.00	4.008312	371.57		
Arcade Fire	TOTAL	51,819	8.6	92,700.00	.610259	56.57		
If 65 or over, and this is your primary residence, you may be								
eligible for a Sr. Citizen exemption. You must apply by 3/1.								

Property description(s): 07 06 04

PENALTY SCHEDULE	Penaity/Interest	<u>Amount</u>	Total Due
Due By: 01/31/2014	0.00	1,650.81	1,650.81
02/28/2014	16.51	1,650.81	1,667.32
03/31/2014	33.02	1,650.81	1,683.83

TOTAL TAXES DUE

\$1,650.81

000031

6.003-2-26

Apply For Third Party Notification By: 12/15/2014

CHECK BOX [] AND RETURN ENTIRE BILL FOR RECEIPT

2014 TOWN & COUNTY TAXES RECEIVER'S STUB Town of: Freedom Pay By: 01/31/2014 School: Yorkshire/pioneer

0.00 1.650.81 1.650.81 02/28/2014 16.51 1,650.81 1,667.32 03/31/2014 1,650.81 1,683.83 33.02

TOTAL TAXES DUE \$1,650.81

Bill No.

044200

Bank Code

Austin -Lacerais Deborah A 11712 Rte 98 Freedom, NY 14065

11712 Rte 98



* For Fiscal Year 01/01/2014 to 12/31/2014

* Warrant Date 12/11/2013

Bill No. Sequence No.

000032 29

Page No.

29 1 of 1

MAKE CHECKS PAYABLE TO:

Freedom Tax Collector 1188 Eagle Street POB 89 Sandusky, NY 14133

716-492-0961 ext 1

TO PAY IN PERSON

1188 Eagle St Mon 9:00AM-1PM Wed 1-4PM (Jan only)

Thurs 1-4PM (Jan only) & 6-9PM

Fri 9:00AM-1PM Sat 9:00AM - Noon

Backus James 3171 Center St Piffard, NY 14533

SWIS S/B/L ADDRESS & LEGAL DESCRIPTION & CK DIGIT

044200 22.002-3-4.22 Address: Maple Grove Rd

Town of: Freedom

School: Freedom Yorkshire

School: Yorkshire/pioneer

NYS Tax & Finance School District Code:

314 - Rural vac<10 **Roll Sect.** 1

Parcel Dimensions: 70.00 X 418.70

11.700

100.00

11.700

Account No. 1352

Bank Code

Estimated State Aid:

CNTY 19,991,024

TOWN 101,000

PROPERTY TAXPAYER'S BILL OF RIGHTS

The Total Assessed Value of this property is:

The **Uniform Percentage of Value** used to establish assessments in your municipality was: The assessor estimates the **Full Market Value** of this property **as of July 1, 2012 was:**

If you feel your assessment is too high, you have the right to seek a reduction in the future. For further information,

please talk to your assessment is too nigh, you have the right to seek a reduction in the future. For further information, please talk to your assessor or go to www.cattco.org/real_property. Please note that the period for filing complaints on the above assessment has passed.

<u>Exemption</u> <u>Value Tax Purpose</u> <u>Full Value Estimate</u> <u>Exemption</u> <u>Value Tax Purpose</u> <u>Full Value Estimate</u>

PROPERTY TAXES	<u>S</u>		% Change From	Taxable Assessed Value or Units	Rates per \$1000		
Taxing Purpose		Total Tax Levy	Prior Year	14.14.0 12.55.55.0 V 4.14.0 02 01.14.5	or per Unit	Tax Amount	
County Tax - 2014		974,852	6.0	11,700.00	8.311893	97.25	
Medicaid		572,071	-1.1	11,700.00	4.877657	57.07	
Town Tax - 2014		470,669	0.5	11,700.00	4.008312	46.90	
Famersville Fire	TOTAL	20,463	15.3	11,700.00	1.016363	11.89	
If 65 or over, and this is your primary residence, you may be							
eligible for a Sr. Citizen exemption. You must apply by 3/1.							
For more information, call your assessor at 716/492-0961							

Property description(s): 01/02 06 04

Penaity/Interest	<u>Amount</u>	<u> 1 otai Due</u>
0.00	213.11	213.11
2.13	213.11	215.24
4.26	213.11	217.37
	0.00 2.13	0.00 213.11 2.13 213.11

TOTAL TAXES DUE

\$213.11

Apply For Third Party Notification By: 12/15/2014

Taxes paid by _____CA CF

CHECK BOX [] AND RETURN ENTIRE BILL FOR RECEIPT

Bill No. 000032 2014 TOWN & COUNTY TAXES 044200 22.002-3-4.22 RECEIVER'S STUB Town of: Freedom Pay By: 01/31/2014 **Bank Code** 0.00 213.11 213.11 School: Yorkshire/pioneer 02/28/2014 2.13 213.11 215.24 Property Address: Maple Grove Rd TOTAL TAXES DUE 03/31/2014 213.11 217.37 4.26 \$213.11

Backus James 3171 Center St Piffard, NY 14533



* For Fiscal Year 01/01/2014 to 12/31/2014

* Warrant Date 12/11/2013

Bill No. Sequence No.

000033

Page No.

30 1 of 1

MAKE CHECKS PAYABLE TO:

Freedom Tax Collector 1188 Eagle Street POB 89 Sandusky, NY 14133

716-492-0961 ext 1

TO PAY IN PERSON

1188 Eagle St Mon 9:00AM-1PM Wed 1-4PM (Jan only)

Thurs 1-4PM (Jan only) & 6-9PM

Fri 9:00AM-1PM Sat 9:00AM - Noon

Bailey John P Bailey Erica

11446 Browns School House Rd

Freedom, NY 14065

SWIS S/B/L ADDRESS & LEGAL DESCRIPTION & CK DIGIT

13.002-1-14 044200

Address: 11446 Brown School House Rd

Town of: Freedom

School: Yorkshire/pioneer

NYS Tax & Finance School District Code:

210 - 1 Family Res Roll Sect. 1

Parcel Acreage: 3.39

Account No.

Bank Code

CNTY 19,991,024 **Estimated State Aid:**

130,000

100.00

130,000

TOWN 101,000

PROPERTY TAXPAYER'S BILL OF RIGHTS

The Total Assessed Value of this property is:

The Uniform Percentage of Value used to establish assessments in your municipality was: The assessor estimates the Full Market Value of this property as of July 1, 2012 was:

If you feel your assessment is too high, you have the right to seek a reduction in the future. For further information, please talk to your assessor or go to www.cattco.org/real_property. Please note that the period for filing complaints

on the above assessment has passed.

Exemption	<u>Value</u>	Tax Purpose	Full Value Estimate	Exemption	Value	Tax Purpose	Full Value Estimate
------------------	--------------	-------------	---------------------	------------------	-------	-------------	---------------------

PROPERTY TAX	<u>ES</u>	m . 1 m . T	% Change From	Taxable Assessed Value or Units	Rates per \$1000	T
Taxing Purpose		Total Tax Levy	<u>Prior Year</u>		<u>or per Unit</u>	Tax Amount
County Tax - 2014		974,852	6.0	130,000.00	8.311893	1,080.55
Medicaid		572,071	-1.1	130,000.00	4.877657	634.10
Town Tax - 2014		470,669	0.5	130,000.00	4.008312	521.08
Arcade Fire	TOTAL	51,819	8.6	130,000.00	.610259	79.33
If 65 or over, and this is your primary residence, you may be						
eligible for a Sr. Citizen exemption. You must apply by 3/1.						
For more information, call your assessor at 716/492-0961						

Property description(s): 14 06 04

PENALTY SCHEDULE	renaity/interest	Amount	1 otai Due
Due By: 01/31/2014	0.00	2,315.06	2,315.06
02/28/2014	23.15	2,315.06	2,338.21
03/31/2014	46.30	2,315.06	2,361.36

TOTAL TAXES DUE

\$2,315.06

Apply For Third Party Notification By: 12/15/2014

CHECK BOX [] AND RETURN ENTIRE BILL FOR RECEIPT

Bill No. 000033 2014 TOWN & COUNTY TAXES 044200 RECEIVER'S STUB 13.002-1-14 Town of: Freedom Pay By: 01/31/2014 **Bank Code** 0.00 2,315.06 2,315.06 School: Yorkshire/pioneer 02/28/2014 23.15 2,315.06 2,338.21 Property Address: 11446 Brown School House Rd TOTAL TAXES DUE 03/31/2014 46.30 2,361.36 2.315.06 \$2,315.06

Bailey John P Bailey Erica 11446 Browns School House Rd Freedom, NY 14065



* For Fiscal Year 01/01/2014 to 12/31/2014

* Warrant Date 12/11/2013

Bill No. Sequence No.

000034 31 1 of 1

Page No.

MAKE CHECKS PAYABLE TO:

Freedom Tax Collector 1188 Eagle Street POB 89 Sandusky, NY 14133

716-492-0961 ext 1

TO PAY IN PERSON

1188 Eagle St Mon 9:00AM-1PM Wed 1-4PM (Jan only)

Thurs 1-4PM (Jan only) & 6-9PM

Fri 9:00AM-1PM Sat 9:00AM - Noon

Bain William E 11482 98 Rte Freedom, NY 14065 SWIS S/B/L ADDRESS & LEGAL DESCRIPTION & CK DIGIT

14.005-1-30 044200 Address: 11482 Rte 98 Town of: Freedom

School: Yorkshire/pioneer

NYS Tax & Finance School District Code:

91.300

100.00

91,300

210 - 1 Family Res Roll Sect. 1 **Parcel Dimensions:** 64.88 X 182.76

Account No.

Bank Code

Estimated State Aid:

CNTY 19,991,024

TOWN 101,000

PROPERTY TAXPAYER'S BILL OF RIGHTS

The Total Assessed Value of this property is:

The Uniform Percentage of Value used to establish assessments in your municipality was:

The assessor estimates the Full Market Value of this property as of July 1, 2012 was:

If you feel your assessment is too high, you have the right to seek a reduction in the future. For further information, please talk to your assessor or go to www.cattco.org/real_property. Please note that the period for filing complaints on the above assessment has passed.

Value Tax Purpose Full Value Estimate Value Exemption Exemption Tax Purpose Full Value Estimate

PROPERTY TAXE	<u>S</u>		% Change From	Taxable Assessed Value or Units	Rates per \$1000	
Taxing Purpose		Total Tax Levy	Prior Year		or per Unit	Tax Amount
County Tax - 2014		974,852	6.0	91,300.00	8.311893	758.88
Medicaid		572,071	-1.1	91,300.00	4.877657	445.33
Town Tax - 2014		470,669	0.5	91,300.00	4.008312	365.96
School Relevy						936.83
Arcade Fire	TOTAL	51,819	8.6	91,300.00	.610259	55.72
Light	TOTAL	2,500	0.0	91,300.00	.245637	22.43

If 65 or over, and this is your primary residence, you may be eligible for a Sr. Citizen exemption. You must apply by 3/1.

For more information, call your assessor at 716/492-0961

Taxes from one or more prior levies remain due and owing as of 12/10/12. For payment information contact the County Treasurers

Office at 716/701-3296 or 716/938-2290.

CONTINUED FAILURE TO PAY ALL OF THE TAXES LEVIED AGAINST THE

Property description(s): 38 06 03

Penaity/Interest	Amount	<u> 1 otal Due</u>
0.00	2,585.15	2,585.15
25.85	2,585.15	2,611.00
51.70	2,585.15	2,636.85
	0.00 25.85	0.00 2,585.15 25.85 2,585.15

TOTAL TAXES DUE

\$2,585.15

000034

14.005-1-30

Apply For Third Party Notification By: 12/15/2014

Freedom

Yorkshire/pioneer

11482 Rte 98

CHECK BOX [] AND RETURN ENTIRE BILL FOR RECEIPT

2014 TOWN & COUNTY TAXES RECEIVER'S STUB

Pay By: 01/31/2014 0.00 2.585.15 2,585.15 02/28/2014 25.85 2,585.15 2,611.00 03/31/2014 51.70 2,585.15 2.636.85

Bank Code

Bill No.

044200

TOTAL TAXES DUE \$2,585.15

** Prior Taxes Due **

Bain William E 11482 98 Rte Freedom, NY 14065

Town of:

School:



* For Fiscal Year 01/01/2014 to 12/31/2014

* Warrant Date 12/11/2013

Bill No. Sequence No.

000035 32 1 of 1

Page No.

MAKE CHECKS PAYABLE TO:

Freedom Tax Collector

1188 Eagle Street POB 89 Sandusky, NY 14133

716-492-0961 ext 1

TO PAY IN PERSON

1188 Eagle St Mon 9:00AM-1PM

Wed 1-4PM (Jan only)

Thurs 1-4PM (Jan only) & 6-9PM

Fri 9:00AM-1PM Sat 9:00AM - Noon

Baird Barbara M 10745 Osmun Rd

Farmersville Station, NY 14060

SWIS S/B/L ADDRESS & LEGAL DESCRIPTION & CK DIGIT

13.002-1-27.1 044200

Address: Cheney Rd Town of: Freedom

School: Yorkshire/pioneer

NYS Tax & Finance School District Code:

47,500

100.00

47,500

322 - Rural vac>10 Roll Sect. 1

Parcel Acreage:

Account No.

Bank Code

CNTY 19,991,024 **Estimated State Aid:**

49.25

TOWN 101,000

PROPERTY TAXPAYER'S BILL OF RIGHTS

The Total Assessed Value of this property is:

The Uniform Percentage of Value used to establish assessments in your municipality was:

The assessor estimates the Full Market Value of this property as of July 1, 2012 was:

If you feel your assessment is too high, you have the right to seek a reduction in the future. For further information, please talk to your assessor or go to www.cattco.org/real_property. Please note that the period for filing complaints on the above assessment has passed.

Value Tax Purpose Full Value Estimate Value Exemption Exemption Tax Purpose Full Value Estimate Ag Distout 8,173 CO/TOWN/SCH 8,173

PROPERTY TAX Taxing Purpose	<u>ES</u>	Total Tax Levy	% Change From <u>Prior Year</u>	Taxable Assessed Value or Units	Rates per \$1000 or per Unit	Tax Amount
County Tax - 2014		974,852	6.0	39,327.00	8.311893	326.88
Medicaid		572,071	-1.1	39,327.00	4.877657	191.82
Town Tax - 2014		470,669	0.5	39,327.00	4.008312	157.63
Arcade Fire	TOTAL	51,819	8.6	47,500.00	.610259	28.99
If 65 or over, and this is your primary residence, you may be						
eligible for a Sr. Citizen exemption. You must apply by 3/1.						

MAY BE SUBJECT TO PAYMENT UNDER AG DIST LAW UNTIL 2020

For more information, call your assessor at 716/492-0961

Property description(s): 14 06 04 Ff 480.00

renaity/interest	Amount	Total Due
0.00	705.32	705.32
7.05	705.32	712.37
14.11	705.32	719.43
	0.00 7.05	7.05 705.32

TOTAL TAXES DUE

\$705.32

Apply For Third Party Notification By: 12/15/2014

CHECK BOX [] AND RETURN ENTIRE BILL FOR RECEIPT

Bill No. 000035 2014 TOWN & COUNTY TAXES 044200 13.002-1-27.1 RECEIVER'S STUB Town of: Freedom 705.32 Bank Code Pay By: 01/31/2014 0.00 705.32 School: Yorkshire/pioneer 02/28/2014 7.05 705.32 712.37 Property Address: TOTAL TAXES DUE Cheney Rd 03/31/2014 14.11 705.32 719.43 \$705.32

Baird Barbara M 10745 Osmun Rd

Farmersville Station.NY 14060



* For Fiscal Year 01/01/2014 to 12/31/2014

* Warrant Date 12/11/2013

Bill No. Sequence No.

000036

33

Page No. 1 of 1

MAKE CHECKS PAYABLE TO:

Freedom Tax Collector 1188 Eagle Street POB 89 Sandusky, NY 14133

716-492-0961 ext 1

TO PAY IN PERSON 1188 Eagle St Mon 9:00AM-1PM

Wed 1-4PM (Jan only)

Thurs 1-4PM (Jan only) & 6-9PM

Fri 9:00AM-1PM Sat 9:00AM - Noon

Baird Barbara M

10745 Osmun Rd

Farmersville Sta., NY 14060

SWIS S/B/L ADDRESS & LEGAL DESCRIPTION & CK DIGIT

13.002-1-27.14 044200

Address: Cheney Rd Town of: Freedom

School: Yorkshire/pioneer

NYS Tax & Finance School District Code:

322 - Rural vac>10 Roll Sect. 1

27.00

Parcel Acreage:

Account No. 1509

Bank Code

CNTY 19,991,024 **Estimated State Aid:** 26,400

100.00

26,400

TOWN 101,000

PROPERTY TAXPAYER'S BILL OF RIGHTS

The Total Assessed Value of this property is:

For more information, call your assessor at 716/492-0961

The Uniform Percentage of Value used to establish assessments in your municipality was:

The assessor estimates the Full Market Value of this property as of July 1, 2012 was:

If you feel your assessment is too high, you have the right to seek a reduction in the future. For further information, please talk to your assessor or go to www.cattco.org/real_property. Please note that the period for filing complaints on the above assessment has passed.

Value Tax Purpose Full Value Estimate Value Exemption Exemption Tax Purpose Full Value Estimate

PROPERTY TAX Taxing Purpose	<u>ES</u>	Total Tax Levy	% Change From <u>Prior Year</u>	Taxable Assessed Value or Units	Rates per \$1000 or per Unit	Tax Amount	
County Tax - 2014		974,852	6.0	26,400.00	8.311893	219.43	
Medicaid		572,071	-1.1	26,400.00	4.877657	128.77	
Town Tax - 2014		470,669	0.5	26,400.00	4.008312	105.82	
Arcade Fire	TOTAL	51,819	8.6	26,400.00	.610259	16.11	
If 65 or over, and this is your primary residence, you may be							
eligible for a Sr. Citizen exemption. You must apply by 3/1.							

PENALTY SCHEDULE	Penalty/Interest	Amount	Total Due	TOTAL TAXES DUE	\$470.13
Due By: 01/31/2014	0.00	470.13	470.13	IOIAL TAXES DUE	\$4/0.13
02/28/2014	4.70	470.13	474.83		
03/31/2014	0.40	470.13	470.53		

Apply For Third Party Notification By: 12/15/2014

CHECK BOX [] AND RETURN ENTIRE BILL FOR RECEIPT

Bill No. 000036 2014 TOWN & COUNTY TAXES 044200 13.002-1-27.14 RECEIVER'S STUB Town of: Freedom Pay By: 01/31/2014 **Bank Code** 0.00 470.13 470.13 School: Yorkshire/pioneer 02/28/2014 4.70 470.13 474.83 Property Address: TOTAL TAXES DUE Cheney Rd 470.13 03/31/2014 9.40 479.53 \$470.13

Baird Barbara M 10745 Osmun Rd Farmersville Sta., NY 14060



* For Fiscal Year 01/01/2014 to 12/31/2014

* Warrant Date 12/11/2013

Bill No. Sequence No.

000037 34

Page No.

1 of 1

MAKE CHECKS PAYABLE TO:

Freedom Tax Collector 1188 Eagle Street POB 89 Sandusky, NY 14133

716-492-0961 ext 1

TO PAY IN PERSON

1188 Eagle St Mon 9:00AM-1PM

Wed 1-4PM (Jan only)

Thurs 1-4PM (Jan only) & 6-9PM

Fri 9:00AM-1PM Sat 9:00AM - Noon

Baird Barbara M

10745 Osmun Rd Farmersville Station, NY 14065 SWIS S/B/L ADDRESS & LEGAL DESCRIPTION & CK DIGIT

13.002-1-27.15 044200

Address: Cheney Rd Town of: Freedom

School: Yorkshire/pioneer

NYS Tax & Finance School District Code:

314 - Rural vac<10 Roll Sect. 1

Parcel Acreage: 4.65

Account No.

Bank Code

CNTY 19,991,024 **Estimated State Aid:**

14,200

100.00

14,200

TOWN 101,000

PROPERTY TAXPAYER'S BILL OF RIGHTS

The Total Assessed Value of this property is:

The Uniform Percentage of Value used to establish assessments in your municipality was:

The assessor estimates the Full Market Value of this property as of July 1, 2012 was:

If you feel your assessment is too high, you have the right to seek a reduction in the future. For further information, please talk to your assessor or go to www.cattco.org/real_property. Please note that the period for filing complaints

on the above assessment has passed.

Value Tax Purpose Full Value Estimate Value Exemption Exemption Tax Purpose Full Value Estimate

PROPERTY TAXES <u>Taxing Purpose</u>	<u>Total Tax Levy</u>	% Change From <u>Prior Year</u>	Taxable Assessed Value or Units	Rates per \$1000 or per Unit	Tax Amount
County Tax - 2014	974,852	6.0	14,200.00	8.311893	118.03
Medicaid	572,071	-1.1	14,200.00	4.877657	69.26
Town Tax - 2014	470,669	0.5	14,200.00	4.008312	56.92
Arcade Fire TOTA	AL 51,819	8.6	14,200.00	.610259	8.67
If 65 or over, and this is your	primary residence, you may be				

eligible for a Sr. Citizen exemption. You must apply by 3/1. For more information, call your assessor at 716/492-0961

PENALTY SCHEDULE	Penalty/Interest	<u>Amount</u>	Total Due
Due By: 01/31/2014	0.00	252.88	252.88
02/28/2014	2.53	252.88	255.41
03/31/2014	5.06	252.88	257.94

TOTAL TAXES DUE

\$252.88

000037

Apply For Third Party Notification By: 12/15/2014

CHECK BOX [] AND RETURN ENTIRE BILL FOR RECEIPT

2014 TOWN & COUNTY TAXES

RECEIVER'S STUB

Pay By: 01/31/2014 0.00 252.88 252.88 02/28/2014 2.53 252.88 255.41 257.94 03/31/2014 5.06 252.88

044200 13.002-1-27.15 **Bank Code**

Bill No.

TOTAL TAXES DUE \$252.88

Baird Barbara M 10745 Osmun Rd Farmersville Station.NY 14065

Freedom

Cheney Rd

Yorkshire/pioneer

Town of:

School:



* For Fiscal Year 01/01/2014 to 12/31/2014

Baird Gwendolyn S

Lackawanna, NY 14218

Baird Ralph J 5428 Berg Rd

PROPERTY TAXPAYER'S BILL OF RIGHTS

For more information, call your assessor at 716/492-0961

* Warrant Date 12/11/2013

Bill No. Sequence No.

000038

35

Page No. 1 of 1

MAKE CHECKS PAYABLE TO:

Freedom Tax Collector 1188 Eagle Street POB 89 Sandusky, NY 14133

716-492-0961 ext 1

TO PAY IN PERSON

1188 Eagle St Mon 9:00AM-1PM Wed 1-4PM (Jan only)

Thurs 1-4PM (Jan only) & 6-9PM

Fri 9:00AM-1PM Sat 9:00AM - Noon

Yorkshire/pioneer School:

NYS Tax & Finance School District Code:

210 - 1 Family Res Roll Sect. 1

SWIS S/B/L ADDRESS & LEGAL DESCRIPTION & CK DIGIT

Parcel Acreage: 2.65

6.003-2-39

Freedom

11629 Rte 98

Account No.

Bank Code

044200

Address:

Town of:

CNTY 19,991,024 **Estimated State Aid:**

100.00

TOWN 101,000 123,600

The Total Assessed Value of this property is: The Uniform Percentage of Value used to establish assessments in your municipality was:

The assessor estimates the Full Market Value of this property as of July 1, 2012 was: 123,600 If you feel your assessment is too high, you have the right to seek a reduction in the future. For further information,

please talk to your assessor or go to www.cattco.org/real_property. Please note that the period for filing complaints on the above assessment has passed.

Value Tax Purpose Full Value Estimate Value Exemption Exemption Tax Purpose Full Value Estimate

PROPERTY TAXE Taxing Purpose	E <u>S</u>	Total Tax Levy	% Change From <u>Prior Year</u>	Taxable Assessed Value or Units	Rates per \$1000 or per Unit	Tax Amount
County Tax - 2014		974,852	6.0	123,600.00	8.311893	1,027.35
Medicaid		572,071	-1.1	123,600.00	4.877657	602.88
Town Tax - 2014		470,669	0.5	123,600.00	4.008312	495.43
Arcade Fire	TOTAL	51,819	8.6	123,600.00	.610259	75.43
Light	TOTAL	2,500	0.0	123,600.00	.245637	30.36
If 65 or over, and thi	is is your prima	ry residence, you may be				
eligible for a Sr. Citi	izen exemption.	You must apply by 3/1.				

Property description(s): 07 06 03

ı	PENALIY SCHEDULE	Penaity/Interest	Amount	<u> 1 otai Due</u>	$T \cap T$
]	Due By: 01/31/2014	0.00	2,231.45	2,231.45	TOT
	02/28/2014	22.31	2,231.45	2,253.76	
	03/31/2014	44.63	2,231.45	2,276.08	

TAL TAXES DUE

\$2,231.45

Apply For Third Party Notification By: 12/15/2014

CHECK BOX [] AND RETURN ENTIRE BILL FOR RECEIPT

		2014 TOWN &	COUNTY TA	AXES		Bill No.	000038
Town of:	Freedom	RECEIVER'	S STUB			044200	6.003-2-39
School:	Yorkshire/pioneer	Pay By: 01/31/2014	0.00	2,231.45	2,231.45	Bank Code	
Property Address:	11629 Rte 98	02/28/2014	22.31	2,231.45	2,253.76	TOTAL T	AXES DUE
1	1102) 1110 / 0	03/31/2014	44.63	2,231.45	2,276.08	1011121	\$2 231 45

Baird Gwendolyn S Baird Ralph J 5428 Berg Rd Lackawanna, NY 14218



* For Fiscal Year 01/01/2014 to 12/31/2014

* Warrant Date 12/11/2013

Bill No. Sequence No.

1.45

000039

Page No.

36 1 of 1

MAKE CHECKS PAYABLE TO:

Freedom Tax Collector 1188 Eagle Street POB 89 Sandusky, NY 14133

716-492-0961 ext 1

TO PAY IN PERSON

1188 Eagle St Mon 9:00AM-1PM

Wed 1-4PM (Jan only)

Thurs 1-4PM (Jan only) & 6-9PM

Fri 9:00AM-1PM Sat 9:00AM - Noon

Baird Ralph J Baird Barbara M 10745 Osmun Rd

Farmersville Station.NY 14060

SWIS S/B/L ADDRESS & LEGAL DESCRIPTION & CK DIGIT

14.004-1-28.2 044200

Address: 10745 Osmun Rd

Town of: Freedom

Yorkshire/pioneer School:

NYS Tax & Finance School District Code:

210 - 1 Family Res Roll Sect. 1

Parcel Acreage:

Account No.

Bank Code

Estimated State Aid:

110,000

100.00

CNTY 19,991,024

TOWN 101,000

PROPERTY TAXPAYER'S BILL OF RIGHTS

The Total Assessed Value of this property is:

The Uniform Percentage of Value used to establish assessments in your municipality was: The assessor estimates the Full Market Value of this property as of July 1, 2012 was:

110,000 If you feel your assessment is too high, you have the right to seek a reduction in the future. For further information, please talk to your assessor or go to www.cattco.org/real_property. Please note that the period for filing complaints

on the above assessment has passed.

Value Tax Purpose Full Value Estimate Value Exemption Exemption Tax Purpose Full Value Estimate

PROPERTY TAXE Taxing Purpose	<u>S</u>	Total Tax Levy	% Change From Prior Year	Taxable Assessed Value or Units	Rates per \$1000 or per Unit	Tax Amount
1 axing 1 ui pose		Total Tax Levy	11101 Tear		or per Cint	1 ax Amount
County Tax - 2014		974,852	6.0	110,000.00	8.311893	914.31
Medicaid		572,071	-1.1	110,000.00	4.877657	536.54
Town Tax - 2014		470,669	0.5	110,000.00	4.008312	440.91
Famersville Fire	TOTAL	20,463	15.3	110,000.00	1.016363	111.80
If 65 or over, and thi	s is your prima	ry residence, you may be				

eligible for a Sr. Citizen exemption. You must apply by 3/1. For more information, call your assessor at 716/492-0961

Property description(s): 19 06 03

PENALTY SCHEDULE	Penaity/Interest	Amount	t Total Due		
Due By: 01/31/2014	0.00	2,003.56	2,003.56	T	
02/28/2014	20.04	2,003.56	2,023.60		
03/31/2014	40.07	2,003.56	2,043.63		

ΓΟΤΑL TAXES DUE

\$2,003.56

000039

\$2,003.56

044200 14.004-1-28.2

TOTAL TAXES DUE

Bill No.

Bank Code

Apply For Third Party Notification By: 12/15/2014

CHECK BOX [] AND RETURN ENTIRE BILL FOR RECEIPT

2014 TOWN & COUNTY TAXES RECEIVER'S STUB

Pay By: 01/31/2014 0.00 2.003.56

2,003.56 02/28/2014 20.04 2,003.56 2,023.60 03/31/2014 40.07 2,003.56 2,043.63

Baird Ralph J Baird Barbara M 10745 Osmun Rd Farmersville Station, NY 14060

Freedom

Yorkshire/pioneer

10745 Osmun Rd

Town of:

School:



* For Fiscal Year 01/01/2014 to 12/31/2014

* Warrant Date 12/11/2013

Bill No. Sequence No.

000040 37

Page No. 1 of 1

MAKE CHECKS PAYABLE TO:

Freedom Tax Collector 1188 Eagle Street POB 89 Sandusky, NY 14133

716-492-0961 ext 1

TO PAY IN PERSON

1188 Eagle St Mon 9:00AM-1PM

Wed 1-4PM (Jan only)

Thurs 1-4PM (Jan only) & 6-9PM

Fri 9:00AM-1PM Sat 9:00AM - Noon

Baker Arthur J PO Box 30 Freedom, NY 14065 SWIS S/B/L ADDRESS & LEGAL DESCRIPTION & CK DIGIT

6.003-3-1.5 044200

Address: 1485 Sparks Rd

Town of: Freedom

School: Yorkshire/pioneer

NYS Tax & Finance School District Code:

167,700

100.00

167,700

283 - Res w/Comuse Roll Sect. 1

Parcel Acreage:

Account No.

Bank Code

CNTY 19,991,024 **Estimated State Aid:**

3.60

TOWN 101,000

PROPERTY TAXPAYER'S BILL OF RIGHTS

The Total Assessed Value of this property is:

The Uniform Percentage of Value used to establish assessments in your municipality was:

The assessor estimates the Full Market Value of this property as of July 1, 2012 was:

If you feel your assessment is too high, you have the right to seek a reduction in the future. For further information, please talk to your assessor or go to www.cattco.org/real_property. Please note that the period for filing complaints on the above assessment has passed.

Value Tax Purpose Full Value Estimate Value Exemption Exemption Tax Purpose Full Value Estimate

PROPERTY TAX Taxing Purpose	KES	Total Tax Levy	% Change From <u>Prior Year</u>	Taxable Assessed Value or Units	Rates per \$1000 or per Unit	Tax Amount
County Tax - 2014	ļ	974,852	6.0	167,700.00	8.311893	1,393.90
Medicaid		572,071	-1.1	167,700.00	4.877657	817.98
Town Tax - 2014		470,669	0.5	167,700.00	4.008312	672.19
Arcade Fire	TOTAL	51,819	8.6	167,700.00	.610259	102.34
If 65 or over, and t	his is your prima	ry residence, you may be				
		- 7	0.0	107,700100	101020	10210

eligible for a Sr. Citizen exemption. You must apply by 3/1. For more information, call your assessor at 716/492-0961

Property description(s): 40 06 03

PENALTY SCHEDULE	Penaity/Interest	<u>Amount</u>	Total Due
Due By: 01/31/2014	0.00	2,986.41	2,986.41
02/28/2014	29.86	2,986.41	3,016.27
03/31/2014	59.73	2,986.41	3,046.14

TOTAL TAXES DUE

\$2,986.41

Apply For Third Party Notification By: 12/15/2014

Freedom

Yorkshire/pioneer

1485 Sparks Rd

CHECK BOX [] AND RETURN ENTIRE BILL FOR RECEIPT

2014 TOWN & COUNTY TAXES RECEIVER'S STUB

03/31/2014

Pay By: 01/31/2014 0.00 2,986,41 02/28/2014 29.86 2,986.41

59.73

2,986,41 3,016.27 2,986.41 3,046.14

Bill No. 000040 044200 6.003-3-1.5

Bank Code

TOTAL TAXES DUE

\$2,986.41

Baker Arthur J PO Box 30 Freedom, NY 14065

Town of:

School:

Property Address:



* For Fiscal Year 01/01/2014 to 12/31/2014

* Warrant Date 12/11/2013

Bill No. Sequence No.

8.55

000041

Page No.

38 1 of 1

MAKE CHECKS PAYABLE TO:

Freedom Tax Collector 1188 Eagle Street POB 89 Sandusky, NY 14133

716-492-0961 ext 1

TO PAY IN PERSON

1188 Eagle St Mon 9:00AM-1PM

Wed 1-4PM (Jan only)

Thurs 1-4PM (Jan only) & 6-9PM

Fri 9:00AM-1PM Sat 9:00AM - Noon

Baker Arthur J 1485 Sparks Rd PO Box 30 Freedom, NY 14065 SWIS S/B/L ADDRESS & LEGAL DESCRIPTION & CK DIGIT

6.003-4-32 044200

Address: 11747 Sunrise Ln

Town of: Freedom

Yorkshire/pioneer School:

NYS Tax & Finance School District Code:

133.000

100.00

133.000

210 - 1 Family Res Roll Sect. 1

Parcel Acreage: Account No.

Bank Code

Estimated State Aid:

CNTY 19,991,024

TOWN 101,000

PROPERTY TAXPAYER'S BILL OF RIGHTS

The Total Assessed Value of this property is:

The Uniform Percentage of Value used to establish assessments in your municipality was: The assessor estimates the Full Market Value of this property as of July 1, 2012 was:

If you feel your assessment is too high, you have the right to seek a reduction in the future. For further information, please talk to your assessor or go to www.cattco.org/real_property. Please note that the period for filing complaints on the above assessment has passed.

Value Tax Purpose Full Value Estimate Value Exemption Exemption Tax Purpose Full Value Estimate

PROPERTY TAXE Taxing Purpose	<u> </u>	Total Tax Levy	% Change From <u>Prior Year</u>	Taxable Assessed Value or Units	Rates per \$1000 or per Unit	Tax Amount
County Tax - 2014		974,852	6.0	133,000.00	8.311893	1,105.48
Medicaid		572,071	-1.1	133,000.00	4.877657	648.73
Town Tax - 2014		470,669	0.5	133,000.00	4.008312	533.11
Arcade Fire	TOTAL	51,819	8.6	133,000.00	.610259	81.16
If 65 or over, and this is your primary residence, you may be						
eligible for a Sr. Citi	zen exemption.	You must apply by 3/1.				

Roger Abell Sd Lot 29 Property description(s): 31 06 03

For more information, call your assessor at 716/492-0961

2,368.48
2,392.16
2,415.85

TOTAL TAXES DUE

\$2,368.48

Apply For Third Party Notification By: 12/15/2014

CHECK BOX [] AND RETURN ENTIRE BILL FOR RECEIPT

Bill No. 000041 2014 TOWN & COUNTY TAXES 044200 RECEIVER'S STUB 6.003-4-32 Town of: Freedom Pay By: 01/31/2014 **Bank Code** 0.00 2,368,48 2,368,48 School: Yorkshire/pioneer 02/28/2014 23.68 2,368.48 2,392.16 Property Address: TOTAL TAXES DUE 11747 Sunrise Ln 03/31/2014 47.37 2,368.48 2,415.85 \$2,368.48

Baker Arthur J 1485 Sparks Rd PO Box 30 Freedom, NY 14065



* For Fiscal Year 01/01/2014 to 12/31/2014

* Warrant Date 12/11/2013

Bill No. Sequence No.

000042 39

Page No.

1 of 1

MAKE CHECKS PAYABLE TO:

Freedom Tax Collector 1188 Eagle Street POB 89 Sandusky, NY 14133

716-492-0961 ext 1

TO PAY IN PERSON

1188 Eagle St Mon 9:00AM-1PM Wed 1-4PM (Jan only)

Thurs 1-4PM (Jan only) & 6-9PM

Fri 9:00AM-1PM Sat 9:00AM - Noon

Baker Arthur J Freedom, NY 14065

PO Box 30

PROPERTY TAXPAYER'S BILL OF RIGHTS

The Total Assessed Value of this property is:

For more information, call your assessor at 716/492-0961

SWIS S/B/L ADDRESS & LEGAL DESCRIPTION & CK DIGIT

044200 6.003-5-2.1 Address: Sunrise Ln Town of: Freedom

Yorkshire/pioneer School:

NYS Tax & Finance School District Code:

322 - Rural vac>10 Roll Sect. 1 Parcel Acreage: 46.81

Account No.

Bank Code

CNTY 19,991,024

Estimated State Aid:

TOWN 101,000

44,000

The Uniform Percentage of Value used to establish assessments in your municipality was: 100.00 The assessor estimates the Full Market Value of this property as of July 1, 2012 was: 44,000

If you feel your assessment is too high, you have the right to seek a reduction in the future. For further information, please talk to your assessor or go to www.cattco.org/real_property. Please note that the period for filing complaints on the above assessment has passed.

Value Tax Purpose Full Value Estimate Value Exemption Exemption Tax Purpose Full Value Estimate

PROPERTY TAXES		% Change From	Taxable Assessed Value or Units	Rates per \$1000		
Taxing Purpose	Total Tax Levy	Prior Year		or per Unit	Tax Amount	
County Tax - 2014	974,852	6.0	44,000.00	8.311893	365.72	
Medicaid	572,071	-1.1	44,000.00	4.877657	214.62	
Town Tax - 2014	470,669	0.5	44,000.00	4.008312	176.37	
Arcade Fire TOTAL	51,819	8.6	44,000.00	.610259	26.85	
If 65 or over, and this is your primary residence, you may be						
eligible for a Sr. Citizen exemption.	You must apply by 3/1.					

Property description(s): 31 06 03

PENALTY SCHEDULE	Penaity/Interest	<u>Amount</u>	Total Due
Due By: 01/31/2014	0.00	783.56	783.56
02/28/2014	7.84	783.56	791.40
03/31/2014	15.67	783.56	799.23

TOTAL TAXES DUE

\$783.56

Apply For Third Party Notification By: 12/15/2014

CHECK BOX [] AND RETURN ENTIRE BILL FOR RECEIPT

Bill No. 000042 2014 TOWN & COUNTY TAXES 044200 RECEIVER'S STUB 6.003-5-2.1 Town of: Freedom Pay By: 01/31/2014 **Bank Code** 0.00 783.56 783.56 School: Yorkshire/pioneer 02/28/2014 7.84 783.56 791.40 Property Address: TOTAL TAXES DUE Sunrise Ln 03/31/2014 15.67 783.56 799.23 \$783.56

Baker Arthur J PO Box 30 Freedom, NY 14065



* For Fiscal Year 01/01/2014 to 12/31/2014

* Warrant Date 12/11/2013

Bill No. Sequence No.

3.95

000043 40

Page No.

1 of 1

MAKE CHECKS PAYABLE TO:

Freedom Tax Collector 1188 Eagle Street POB 89 Sandusky, NY 14133

716-492-0961 ext 1

TO PAY IN PERSON 1188 Eagle St Mon 9:00AM-1PM Wed 1-4PM (Jan only)

Thurs 1-4PM (Jan only) & 6-9PM

Fri 9:00AM-1PM Sat 9:00AM - Noon

Baker Elisabeth J Baker Phyllis J Russell Patricia A 30 Bigelow Rd

Cheektowaga, NY 14225

SWIS S/B/L ADDRESS & LEGAL DESCRIPTION & CK DIGIT

044200 22.002-2-18

Address: 10226 Delevan-Elton Rd

Town of: Freedom

Yorkshire/pioneer School:

NYS Tax & Finance School District Code:

210 - 1 Family Res Roll Sect. 1

Parcel Acreage: Account No.

Bank Code

Estimated State Aid:

CNTY 19,991,024

TOWN 101,000

PROPERTY TAXPAYER'S BILL OF RIGHTS The Total Assessed Value of this property is:

63,300 The Uniform Percentage of Value used to establish assessments in your municipality was: 100.00 The assessor estimates the Full Market Value of this property as of July 1, 2012 was: 63,300

If you feel your assessment is too high, you have the right to seek a reduction in the future. For further information, please talk to your assessor or go to www.cattco.org/real_property. Please note that the period for filing complaints

on the above assessment has passed. Value Tax Purnose Exemption

on the above as	seppinene na	s pusseu.					
Exemption	<u>Value</u>	Tax Purpose	Full Value Estimate	<u>Exemption</u>	<u>Value</u>	Tax Purpose	Full Value Estimate

PROPERTY TAX	E <u>S</u>		% Change From	Taxable Assessed Value or Units	Rates per \$1000	
Taxing Purpose		Total Tax Levy	Prior Year		<u>or per Unit</u>	Tax Amount
County Tax - 2014		974,852	6.0	63,300.00	8.311893	526.14
Medicaid		572,071	-1.1	63,300.00	4.877657	308.76
Town Tax - 2014		470,669	0.5	63,300.00	4.008312	253.73
Delevan Fire	TOTAL	9,000	0.0	63,300.00	.386094	24.44
If 65 or over, and th	is is your prima	ry residence, you may be				
eligible for a Sr. Cit	izen exemption.	You must apply by 3/1.				
For more information	n, call your ass	essor at 716/492-0961				

Property description(s): 18 06 04

PENALTY SCHEDULE	Penalty/Interest	Amount	Total Due	TOTAL TAVECDUE
Due By: 01/31/2014	0.00	1,113.07	1,113.07	TOTAL TAXES DUE
02/28/2014	11.13	1,113.07	1,124.20	
03/31/2014	22.26	1,113.07	1,135.33	

\$1,113.07

Apply For Third Party Notification By: 12/15/2014

CHECK BOX [] AND RETURN ENTIRE BILL FOR RECEIPT

		2014 TOWN &	COUNTY TA	AXES		Bill No.	000043
Town of:	Freedom	RECEIVER'	S STUB			044200	22.002-2-18
School:	Yorkshire/pioneer	Pay By: 01/31/2014	0.00	1,113.07	1,113.07	Bank Code	•
Property Address:	10226 Delevan-Elton Rd	02/28/2014	11.13	1,113.07	1,124.20	TOTAL 7	TAXES DUE
	_	03/31/2014	22.26	1,113.07	1,135.33		\$1,113.07

Baker Elisabeth J Baker Phyllis J Russell Patricia A 30 Bigelow Rd Cheektowaga, NY 14225



* For Fiscal Year 01/01/2014 to 12/31/2014

* Warrant Date 12/11/2013

Bill No. Sequence No.

8.00

000044

Page No.

41 1 of 1

MAKE CHECKS PAYABLE TO:

Freedom Tax Collector 1188 Eagle Street POB 89 Sandusky, NY 14133

716-492-0961 ext 1

TO PAY IN PERSON 1188 Eagle St Mon 9:00AM-1PM Wed 1-4PM (Jan only)

Thurs 1-4PM (Jan only) & 6-9PM

Fri 9:00AM-1PM Sat 9:00AM - Noon

Baker Michael H Baker Barbara A 1900 Clear Meadow Dr Freedom, NY 14065

SWIS S/B/L ADDRESS & LEGAL DESCRIPTION & CK DIGIT

5.004-1-15.10 044200

Address: 1900 Clear Meadow Dr

Town of: Freedom

School: Yorkshire/pioneer

NYS Tax & Finance School District Code:

210 - 1 Family Res Roll Sect. 1

Parcel Acreage: Account No.

Bank Code

CNTY 19,991,024 **Estimated State Aid:**

153,300

TOWN 101,000

The Total Assessed Value of this property is:

The Uniform Percentage of Value used to establish assessments in your municipality was: 100.00 The assessor estimates the Full Market Value of this property as of July 1, 2012 was: 153,300

If you feel your assessment is too high, you have the right to seek a reduction in the future. For further information, please talk to your assessor or go to www.cattco.org/real_property. Please note that the period for filing complaints

on the above assessment has passed.

PROPERTY TAXPAYER'S BILL OF RIGHTS

Exemption	Value	Tax Purpose	Full Value Estimate	<u>Exemption</u>	Value	Tax Purpose	Full Value Estimate
-----------	-------	-------------	---------------------	------------------	-------	-------------	---------------------

PROPERTY TAX	<u>ES</u>	TO . 4 . 1 TO	% Change From	Taxable Assessed Value or Units	Rates per \$1000	T
Taxing Purpose		Total Tax Levy	<u>Prior Year</u>		<u>or per Unit</u>	Tax Amount
County Tax - 2014		974,852	6.0	153,300.00	8.311893	1,274.21
Medicaid		572,071	-1.1	153,300.00	4.877657	747.74
Town Tax - 2014		470,669	0.5	153,300.00	4.008312	614.47
Arcade Fire	TOTAL	51,819	8.6	153,300.00	.610259	93.55
If 65 or over, and the	nis is your prima	ry residence, you may be				
eligible for a Sr. Ci	tizen exemption.	You must apply by 3/1.				
For more information	on, call your ass	essor at 716/492-0961				

Property description(s): 15 06 04

PENALTY SCHEDULE	renaity/interest	Amount	<u> 1 otai Due</u>	TOTA
Due By: 01/31/2014	0.00	2,729.97	2,729.97	TOTA
02/28/2014	27.30	2,729.97	2,757.27	
03/31/2014	54.60	2,729.97	2,784.57	

AL TAXES DUE

\$2,729.97

Apply For Third Party Notification By: 12/15/2014

CHECK BOX [] AND RETURN ENTIRE BILL FOR RECEIPT

Bill No. 000044 2014 TOWN & COUNTY TAXES 044200 5.004-1-15.10 RECEIVER'S STUB Town of: Freedom Pay By: 01/31/2014 **Bank Code** 0.00 2,729,97 2,729,97 School: Yorkshire/pioneer 02/28/2014 27.30 2,729.97 2,757.27 Property Address: TOTAL TAXES DUE 1900 Clear Meadow Dr 2,729.97 03/31/2014 54.60 2,784.57 \$2,729.97

Baker Michael H Baker Barbara A 1900 Clear Meadow Dr Freedom, NY 14065



* For Fiscal Year 01/01/2014 to 12/31/2014

* Warrant Date 12/11/2013

Bill No. Sequence No.

000045

42

Page No. 1 of 1

MAKE CHECKS PAYABLE TO:

Freedom Tax Collector 1188 Eagle Street POB 89 Sandusky, NY 14133

716-492-0961 ext 1

TO PAY IN PERSON 1188 Eagle St Mon 9:00AM-1PM Wed 1-4PM (Jan only)

Thurs 1-4PM (Jan only) & 6-9PM

Fri 9:00AM-1PM Sat 9:00AM - Noon

Baker Phyllis J 30 Bigelow Rd

Cheektowaga, NY 14225

SWIS S/B/L ADDRESS & LEGAL DESCRIPTION & CK DIGIT

22.002-2-17.2 044200

Address: Delevan-Elton Rd

Town of: Freedom

Yorkshire/pioneer School:

NYS Tax & Finance School District Code:

314 - Rural vac<10 Roll Sect. 1

Parcel Dimensions: 65.00 X 144.00

Account No.

Bank Code

Estimated State Aid:

CNTY 19,991,024

TOWN 101,000

PROPERTY TAXPAYER'S BILL OF RIGHTS

The Total Assessed Value of this property is:

5,900 The Uniform Percentage of Value used to establish assessments in your municipality was: 100.00 The assessor estimates the Full Market Value of this property as of July 1, 2012 was: 5,900

If you feel your assessment is too high, you have the right to seek a reduction in the future. For further information, please talk to your assessor or go to www.cattco.org/real_property. Please note that the period for filing complaints

on the above assessment has passed.

Exemption	<u>Value</u>	Tax Purpose	Full Value Estimate	Exemption	Value	Tax Purpose	Full Value Estimate
------------------	--------------	-------------	---------------------	------------------	-------	-------------	---------------------

PROPERTY TAX	E <u>S</u>		% Change From	Taxable Assessed Value or Units	Rates per \$1000	
Taxing Purpose		Total Tax Levy	<u>Prior Year</u>		<u>or per Unit</u>	Tax Amount
County Tax - 2014		974,852	6.0	5,900.00	8.311893	49.04
Medicaid		572,071	-1.1	5,900.00	4.877657	28.78
Town Tax - 2014		470,669	0.5	5,900.00	4.008312	23.65
Delevan Fire	TOTAL	9,000	0.0	5,900.00	.386094	2.28
If 65 or over, and this is your primary residence, you may be						
eligible for a Sr. Citizen exemption. You must apply by 3/1.						
For more information	on, call your ass	essor at 716/492-0961				

Property description(s): 18 06 04

PENALTY SCHEDULE	Penalty/Interest	<u>Amount</u>	<u> 1 otal Due</u>	TOTAL TAVECDUE
Due By: 01/31/2014	0.00	103.75	103.75	TOTAL TAXES DUE
02/28/2014	1.04	103.75	104.79	
03/31/2014	2.08	103.75	105.83	

\$103.75

Apply For Third Party Notification By: 12/15/2014

CHECK BOX [] AND RETURN ENTIRE BILL FOR RECEIPT

Bill No. 000045 2014 TOWN & COUNTY TAXES 044200 22.002-2-17.2 RECEIVER'S STUB Town of: Freedom Pay By: 01/31/2014 **Bank Code** 0.00 103.75 103.75 School: Yorkshire/pioneer 02/28/2014 1.04 103.75 104.79 Property Address: Delevan-Elton Rd TOTAL TAXES DUE 03/31/2014 2.08 103.75 105.83 \$103.75

Baker Phyllis J 30 Bigelow Rd

Cheektowaga, NY 14225



* For Fiscal Year 01/01/2014 to 12/31/2014

* Warrant Date 12/11/2013

Bill No. Sequence No.

1.15

000046

Page No.

43 1 of 1

Roll Sect. 1

MAKE CHECKS PAYABLE TO:

Freedom Tax Collector 1188 Eagle Street POB 89 Sandusky, NY 14133

716-492-0961 ext 1

TO PAY IN PERSON

1188 Eagle St Mon 9:00AM-1PM Wed 1-4PM (Jan only)

Thurs 1-4PM (Jan only) & 6-9PM

Fri 9:00AM-1PM Sat 9:00AM - Noon

Baker Richard Baker Barbara 1445 Bray Rd Arcade, NY 14009

SWIS S/B/L ADDRESS & LEGAL DESCRIPTION & CK DIGIT

6.003-5-13.6 044200 Address: 1035 Eagle St Town of: Freedom

School: Yorkshire/pioneer

NYS Tax & Finance School District Code:

89,300

100.00

89,300

210 - 1 Family Res

Parcel Acreage: Account No.

Bank Code

Estimated State Aid:

CNTY 19,991,024

TOWN 101,000

PROPERTY TAXPAYER'S BILL OF RIGHTS

The Total Assessed Value of this property is:

The Uniform Percentage of Value used to establish assessments in your municipality was: The assessor estimates the Full Market Value of this property as of July 1, 2012 was:

If you feel your assessment is too high, you have the right to seek a reduction in the future. For further information, please talk to your assessor or go to www.cattco.org/real_property. Please note that the period for filing complaints

on the above assessment has passed.

Exemption	Value	Tax Purpose	Full Value Estimate	Exemption	Value	Tax Purpose	Full Value Estimate
Exchiption	v aruc	Tux Turpose	I dii value Estillate	Excliption	v aruc	Tax Turpose	Tull value Estillate

PROPERTY TAXE	<u>S</u>		% Change From	Taxable Assessed Value or Units	Rates per \$1000	
Taxing Purpose		Total Tax Levy	Prior Year		or per Unit	Tax Amount
County Tax - 2014		974,852	6.0	89,300.00	8.311893	742.25
Medicaid		572,071	-1.1	89,300.00	4.877657	435.57
Town Tax - 2014		470,669	0.5	89,300.00	4.008312	357.94
Arcade Fire	TOTAL	51,819	8.6	89,300.00	.610259	54.50
If 65 or over, and this is your primary residence, you may be						
eligible for a Sr. Citizen exemption. You must apply by 3/1.						
For more information	, call your asse	essor at 716/492-0961				

L/p 765-598 Property description(s): 31 06 03

PENALTY SCHEDULE	Penalty/Interest	<u>Amount</u>	Total Due
Due By: 01/31/2014	0.00	1,590.26	1,590.26
02/28/2014	15.90	1,590.26	1,606.16
03/31/2014	31.81	1,590.26	1,622.07

TOTAL TAXES DUE

\$1,590.26

Apply For Third Party Notification By: 12/15/2014

CHECK BOX [] AND RETURN ENTIRE BILL FOR RECEIPT

Bill No. 000046 2014 TOWN & COUNTY TAXES 044200 6.003-5-13.6 RECEIVER'S STUB Freedom Town of: Pay By: 01/31/2014 **Bank Code** 0.00 1.590.26 1,590.26 School: Yorkshire/pioneer 02/28/2014 15.90 1,590.26 1,606.16 Property Address: TOTAL TAXES DUE 1035 Eagle St 03/31/2014 31.81 1,590.26 1,622.07 \$1,590.26

Baker Richard Baker Barbara 1445 Bray Rd Arcade, NY 14009



* For Fiscal Year 01/01/2014 to 12/31/2014

* Warrant Date 12/11/2013

Bill No. Sequence No.

000047

44

Page No. 1 of 1

MAKE CHECKS PAYABLE TO:

Freedom Tax Collector 1188 Eagle Street POB 89 Sandusky, NY 14133

716-492-0961 ext 1

TO PAY IN PERSON

1188 Eagle St Mon 9:00AM-1PM Wed 1-4PM (Jan only)

Thurs 1-4PM (Jan only) & 6-9PM

Fri 9:00AM-1PM Sat 9:00AM - Noon

Baker Richard J Baker Barbara A 1445 Bray Rd Arcade, NY 14009

SWIS S/B/L ADDRESS & LEGAL DESCRIPTION & CK DIGIT

6.003-3-1.1 044200 Address: 1445 Bray Rd Town of: Freedom

School: Yorkshire/pioneer

NYS Tax & Finance School District Code:

210,200

100.00

210,200

240 - Rural res Roll Sect. 1

20.15

Parcel Acreage: 0430

Account No.

Bank Code

Estimated State Aid:

CNTY 19,991,024

TOWN 101,000

PROPERTY TAXPAYER'S BILL OF RIGHTS

The Total Assessed Value of this property is:

The Uniform Percentage of Value used to establish assessments in your municipality was: The assessor estimates the Full Market Value of this property as of July 1, 2012 was:

If you feel your assessment is too high, you have the right to seek a reduction in the future. For further information, please talk to your assessor or go to www.cattco.org/real_property. Please note that the period for filing complaints

on the above assessment has passed.

For more information, call your assessor at 716/492-0961

Value Tax Purpose Full Value Estimate Value Exemption Exemption Tax Purpose Full Value Estimate

PROPERTY TAX	<u>ES</u>		% Change From	Taxable Assessed Value or Units	Rates per \$1000		
Taxing Purpose		Total Tax Levy	Prior Year	Tunus Tissessed (und of cinis	or per Unit	Tax Amount	
County Tax - 2014		974,852	6.0	210,200.00	8.311893	1,747.16	
Medicaid		572,071	-1.1	210,200.00	4.877657	1,025.28	
Town Tax - 2014		470,669	0.5	210,200.00	4.008312	842.55	
Arcade Fire	TOTAL	51,819	8.6	210,200.00	.610259	128.28	
If 65 or over, and the	If 65 or over, and this is your primary residence, you may be						
eligible for a Sr. Ci	tizen exemption.	You must apply by 3/1.					

Property description(s): 40 06 03

renaity/interest	Amount	1 otal Due
0.00	3,743.27	3,743.27
37.43	3,743.27	3,780.70
74.87	3,743.27	3,818.14
	0.00 37.43	0.00 3,743.27 37.43 3,743.27

TOTAL TAXES DUE

\$3,743.27

000047

6.003-3-1.1

Apply For Third Party Notification By: 12/15/2014

Freedom

Yorkshire/pioneer

1445 Bray Rd

CHECK BOX [] AND RETURN ENTIRE BILL FOR RECEIPT

2014 TOWN & COUNTY TAXES RECEIVER'S STUB

Pay By: 01/31/2014 0.00 3,743.27 3,743,27 02/28/2014 37.43 3,743.27 3,780.70 03/31/2014 74.87 3.743.27

TOTAL TAXES DUE 3,818.14 \$3,743.27

044200

Bank Code

Bill No.

Baker Richard J Baker Barbara A 1445 Bray Rd Arcade, NY 14009

Property Address:

Town of:

School:



* For Fiscal Year 01/01/2014 to 12/31/2014

* Warrant Date 12/11/2013

Bill No. Sequence No.

000048 45

Page No.

1 of 1

MAKE CHECKS PAYABLE TO:

Freedom Tax Collector 1188 Eagle Street POB 89 Sandusky, NY 14133

716-492-0961 ext 1

Exemption

TO PAY IN PERSON

1188 Eagle St Mon 9:00AM-1PM

Wed 1-4PM (Jan only)

Thurs 1-4PM (Jan only) & 6-9PM

Fri 9:00AM-1PM Sat 9:00AM - Noon

Baker Robert S Baker Sandra K PO Box 53 Arcade, NY 14009

SWIS S/B/L ADDRESS & LEGAL DESCRIPTION & CK DIGIT

14.003-1-26 044200 Address: 10572 Blue St Town of: Freedom

School: Yorkshire/pioneer

NYS Tax & Finance School District Code:

240 - Rural res Roll Sect. 1 Parcel Acreage:

48.42

Account No. 0677

Bank Code

Estimated State Aid:

CNTY 19,991,024

TOWN 101,000

PROPERTY TAXPAYER'S BILL OF RIGHTS

The Total Assessed Value of this property is:

The Uniform Percentage of Value used to establish assessments in your municipality was: The assessor estimates the Full Market Value of this property as of July 1, 2012 was:

Tax Purpose

If you feel your assessment is too high, you have the right to seek a reduction in the future. For further information, please talk to your assessor or go to www.cattco.org/real_property. Please note that the period for filing complaints

Full Value Estimate

on the above assessment has passed.

For more information, call your assessor at 716/492-0961

Value

Value Exemption Tax Purpose Full Value Estimate

213,900

100.00

213,900

PROPERTY TAXES Taxing Purpose	Total Tax Levy	% Change From <u>Prior Year</u>	Taxable Assessed Value or Units	Rates per \$1000 or per Unit	Tax Amount		
County Tax - 2014	974,852	6.0	213,900.00	8.311893	1,777.91		
Medicaid	572,071	-1.1	213,900.00	4.877657	1,043.33		
Town Tax - 2014	470,669	0.5	213,900.00	4.008312	857.38		
Famersville Fire TOTA	AL 20,463	15.3	213,900.00	1.016363	217.40		
If 65 or over, and this is your primary residence, you may be							
eligible for a Sr. Citizen exen	nption. You must apply by 3/1.						

Property description(s): 35 06 03

Penalty/Interest	Amount	<u> 1 otai Due</u>
0.00	3,896.02	3,896.02
38.96	3,896.02	3,934.98
77.92	3,896.02	3,973.94
	0.00 38.96	0.00 3,896.02 38.96 3,896.02

TOTAL TAXES DUE

\$3,896.02

Apply For Third Party Notification By: 12/15/2014

Yorkshire/pioneer

10572 Blue St

CHECK BOX [] AND RETURN ENTIRE BILL FOR RECEIPT

2014 TOWN & COUNTY TAXES RECEIVER'S STUB Freedom

Pay By: 01/31/2014 0.00

38.96

77.92

02/28/2014 03/31/2014 3.896.02 3,896.02 3,896.02

3,896.02 3,934.98 3,973.94

Bill No. 000048 044200 14.003-1-26

Bank Code

TOTAL TAXES DUE

\$3,896.02

Baker Robert S Baker Sandra K PO Box 53 Arcade, NY 14009

Property Address:

Town of:

School:



* For Fiscal Year 01/01/2014 to 12/31/2014

* Warrant Date 12/11/2013

Bill No. Sequence No.

000049 46 1 of 1

Page No.

MAKE CHECKS PAYABLE TO:

Freedom Tax Collector

716-492-0961 ext 1

Sandusky, NY 14133

1188 Eagle Street POB 89

TO PAY IN PERSON

1188 Eagle St Mon 9:00AM-1PM Wed 1-4PM (Jan only)

Thurs 1-4PM (Jan only) & 6-9PM

Fri 9:00AM-1PM Sat 9:00AM - Noon

Baker Ronald E 11814 Rte 98 Freedom, NY 14065

SWIS S/B/L ADDRESS & LEGAL DESCRIPTION & CK DIGIT

6.003-1-11 044200 Address: 11814 Rte 98 Town of: Freedom

School: Yorkshire/pioneer

NYS Tax & Finance School District Code:

74,000

100.00

74,000

210 - 1 Family Res Roll Sect. 1 **Parcel Dimensions:** 145.00 X 200.00

Account No.

Bank Code

Estimated State Aid:

CNTY 19,991,024

TOWN 101,000

PROPERTY TAXPAYER'S BILL OF RIGHTS

The Total Assessed Value of this property is:

The Uniform Percentage of Value used to establish assessments in your municipality was:

The assessor estimates the Full Market Value of this property as of July 1, 2012 was:

If you feel your assessment is too high, you have the right to seek a reduction in the future. For further information, please talk to your assessor or go to www.cattco.org/real_property. Please note that the period for filing complaints

on the above assessment has passed.

For more information, call your assessor at 716/492-0961

Exemption	<u>Value</u> <u>Tax Purpose</u>	Full Value Estimate	<u>Exemption</u>	<u>Value</u> <u>Tax Purpose</u>	Full Value Estimate
Aged C/t	14,800 COUNTY	14,800	Aged C/t	14,800 TOWN	14,800

PROPERTY TAXES Taxing Purpose	Total Tax Levy	% Change From <u>Prior Year</u>	Taxable Assessed Value or Units	Rates per \$1000 or per Unit	Tax Amount	
County Tax - 2014	974,852	6.0	59,200.00	8.311893	492.06	
Medicaid	572,071	-1.1	59,200.00	4.877657	288.76	
Town Tax - 2014	470,669	0.5	59,200.00	4.008312	237.29	
Arcade Fire TOT.	AL 51,819	8.6	74,000.00	.610259	45.16	
If 65 or over, and this is your primary residence, you may be						
eligible for a Sr. Citizen exemption. You must apply by 3/1.						

Property description(s): 07 06 04

PENALTY SCHEDULE	Penalty/Interest	<u>Amount</u>	Total Due
Due By: 01/31/2014	0.00	1,063.27	1,063.27
02/28/2014	10.63	1,063.27	1,073.90
03/31/2014	21.27	1.063.27	1.084.54

TOTAL TAXES DUE

\$1,063.27

Apply For Third Party Notification By: 12/15/2014

CHECK BOX [] AND RETURN ENTIRE BILL FOR RECEIPT

Bill No. 000049 2014 TOWN & COUNTY TAXES 044200 RECEIVER'S STUB 6.003-1-11 Town of: Freedom Pay By: 01/31/2014 **Bank Code** 0.00 1.063.27 1.063.27 School: Yorkshire/pioneer 02/28/2014 10.63 1,063.27 1,073.90 Property Address: 11814 Rte 98 TOTAL TAXES DUE 03/31/2014 1,084.54 21.27 1,063.27 \$1,063.27

Baker Ronald E 11814 Rte 98 Freedom, NY 14065



* For Fiscal Year 01/01/2014 to 12/31/2014

* Warrant Date 12/11/2013

Bill No. Sequence No.

000050

Page No. 1 of 1

47

MAKE CHECKS PAYABLE TO:

Freedom Tax Collector 1188 Eagle Street POB 89 Sandusky, NY 14133

716-492-0961 ext 1

TO PAY IN PERSON

1188 Eagle St Mon 9:00AM-1PM

Wed 1-4PM (Jan only)

Thurs 1-4PM (Jan only) & 6-9PM

Fri 9:00AM-1PM Sat 9:00AM - Noon

Baker Wavne H Baker Amber Lynn 2388 Edmunds Rd Delevan, NY 14042 SWIS S/B/L ADDRESS & LEGAL DESCRIPTION & CK DIGIT

13.004-1-2.3 044200

Address: 2388 Edmunds Rd

Town of: Freedom

Yorkshire/pioneer School:

NYS Tax & Finance School District Code:

140,000

100.00

140,000

210 - 1 Family Res Roll Sect. 1

Parcel Acreage:

Account No.

Bank Code

CNTY 19,991,024 **Estimated State Aid:**

1.50

TOWN 101,000

PROPERTY TAXPAYER'S BILL OF RIGHTS

The Total Assessed Value of this property is:

The Uniform Percentage of Value used to establish assessments in your municipality was:

The assessor estimates the Full Market Value of this property as of July 1, 2012 was:

If you feel your assessment is too high, you have the right to seek a reduction in the future. For further information, please talk to your assessor or go to www.cattco.org/real_property. Please note that the period for filing complaints

on the above assessment has passed.

For more information, call your assessor at 716/492-0961

Value Tax Purpose Full Value Estimate Value Exemption Exemption Tax Purpose Full Value Estimate

PROPERTY TAXI	<u>ES</u>		% Change From	Taxable Assessed Value or Units	Rates per \$1000			
Taxing Purpose		Total Tax Levy	Prior Year		or per Unit	Tax Amount		
County Tax - 2014		974,852	6.0	140,000.00	8.311893	1,163.67		
Medicaid		572,071	-1.1	140,000.00	4.877657	682.87		
Town Tax - 2014		470,669	0.5	140,000.00	4.008312	561.16		
Delevan Fire	TOTAL	9,000	0.0	140,000.00	.386094	54.05		
If 65 or over, and the	is is your prima	ry residence, you may be						
eligible for a Sr. Citi	eligible for a Sr. Citizen exemption. You must apply by 3/1.							

PENALTY SCHEDULE	Penalty/Interest	Amount	Total Due	TOTAL TAVES DIE
Due By: 01/31/2014	0.00	2,461.75	2,461.75	TOTAL TAXES DUE
02/28/2014	24.62	2,461.75	2,486.37	
03/31/2014	49.24	2 461 75	2 510 99	

\$2,461.75

Apply For Third Party Notification By: 12/15/2014

CHECK BOX [] AND RETURN ENTIRE BILL FOR RECEIPT

Bill No. 000050 2014 TOWN & COUNTY TAXES 044200 13.004-1-2.3 RECEIVER'S STUB Town of: Freedom Pay By: 01/31/2014 **Bank Code** 0.00 2,461.75 2,461.75 School: Yorkshire/pioneer 02/28/2014 24.62 2,461.75 2,486.37 Property Address: 2388 Edmunds Rd TOTAL TAXES DUE 03/31/2014 49.24 2,461.75 2,510.99 \$2,461.75

Baker Wayne H Baker Amber Lvnn 2388 Edmunds Rd Delevan, NY 14042



* For Fiscal Year 01/01/2014 to 12/31/2014

* Warrant Date 12/11/2013

Bill No. Sequence No.

3.10

000052 48 1 of 1

Page No.

MAKE CHECKS PAYABLE TO:

Freedom Tax Collector 1188 Eagle Street POB 89 Sandusky, NY 14133

716-492-0961 ext 1

TO PAY IN PERSON

1188 Eagle St Mon 9:00AM-1PM Wed 1-4PM (Jan only)

Thurs 1-4PM (Jan only) & 6-9PM

Fri 9:00AM-1PM Sat 9:00AM - Noon

Baldwin Lange Leslie 11400 Scotch Rd Freedom, NY 14065

SWIS S/B/L ADDRESS & LEGAL DESCRIPTION & CK DIGIT

6.004-1-37.9 044200

Address: 11400 Scotch Rd

Town of: Freedom

School: Yorkshire/pioneer

NYS Tax & Finance School District Code:

83,400

100.00

83,400

210 - 1 Family Res Roll Sect. 1

Parcel Acreage:

Account No.

Bank Code

Estimated State Aid:

CNTY 19,991,024

TOWN 101,000

PROPERTY TAXPAYER'S BILL OF RIGHTS

The Total Assessed Value of this property is:

The Uniform Percentage of Value used to establish assessments in your municipality was: The assessor estimates the Full Market Value of this property as of July 1, 2012 was:

If you feel your assessment is too high, you have the right to seek a reduction in the future. For further information, please talk to your assessor or go to www.cattco.org/real_property. Please note that the period for filing complaints

on the above assessment has passed.

Exemption	Value	Tax Purpose	Full Value Estimate	Exemption	Value	Tax Purpose	Full Value Estimate
Exchiption	v aruc	Tux Turpose	I dii value Estillate	Excliption	v aruc	Tax Turpose	Tull value Estillate

PROPERTY TAXE Taxing Purpose	<u>S</u>	Total Tax Levy	% Change From <u>Prior Year</u>	Taxable Assessed Value or Units	Rates per \$1000 or per Unit	Tax Amount
County Tax - 2014		974,852	6.0	83,400.00	8.311893	693.21
Medicaid		572,071	-1.1	83,400.00	4.877657	406.80
Town Tax - 2014		470,669	0.5	83,400.00	4.008312	334.29
School Relevy						817.00
Arcade Fire	TOTAL	51,819	8.6	83,400.00	.610259	50.90
If 65 or over, and this is your primary residence, you may be						
eligible for a Sr. Citi	zen exemption.	You must apply by 3/1.				
For more information	n, call your asse	essor at 716/492-0961				

Property description(s): 06 06 03

Ff 240.00

PENALTY SCHEDULE	Penalty/Interest	<u>Amount</u>	Total Due
Due By: 01/31/2014	0.00	2,302.20	2,302.20
02/28/2014	23.02	2,302.20	2,325.22
03/31/2014	46.04	2,302.20	2,348.24

TOTAL TAXES DUE

\$2,302.20

Apply For Third Party Notification By: 12/15/2014

CHECK BOX [] AND RETURN ENTIRE BILL FOR RECEIPT

2014 TOWN & COUNTY TAXES RECEIVER'S STUB

Bill No. 044200 6.004-1-37.9

000052

Pay By: 01/31/2014 **Bank Code** 0.00 2,302,20 2,302.20

02/28/2014 23.02 2,302.20 2,325.22 TOTAL TAXES DUE 03/31/2014 46.04 2,302.20 2,348.24

\$2,302.20

Baldwin Lange Leslie 11400 Scotch Rd Freedom, NY 14065

Freedom

Yorkshire/pioneer

11400 Scotch Rd

Town of:

School:

Property Address:



* For Fiscal Year 01/01/2014 to 12/31/2014

* Warrant Date 12/11/2013

Bill No. Sequence No.

000053

Page No.

MAKE CHECKS PAYABLE TO:

Freedom Tax Collector 1188 Eagle Street POB 89 Sandusky, NY 14133

716-492-0961 ext 1

TO PAY IN PERSON

1188 Eagle St Mon 9:00AM-1PM Wed 1-4PM (Jan only)

Thurs 1-4PM (Jan only) & 6-9PM

Fri 9:00AM-1PM Sat 9:00AM - Noon

Ballou Carole A Hoffman Roberta 11700 Rte 98 Freedom, NY 14065

SWIS S/B/L ADDRESS & LEGAL DESCRIPTION & CK DIGIT

6.003-2-24 044200 Address: 11700 Rte 98 Town of: Freedom

Yorkshire/pioneer School:

NYS Tax & Finance School District Code:

101.100

100.00

101.100

210 - 1 Family Res Roll Sect. 1 Parcel Acreage: 1.50

Account No.

Bank Code

Estimated State Aid:

CNTY 19,991,024

TOWN 101,000

PROPERTY TAXPAYER'S BILL OF RIGHTS

The Total Assessed Value of this property is:

The Uniform Percentage of Value used to establish assessments in your municipality was: The assessor estimates the Full Market Value of this property as of July 1, 2012 was:

If you feel your assessment is too high, you have the right to seek a reduction in the future. For further information, please talk to your assessor or go to www.cattco.org/real_property. Please note that the period for filing complaints

on the above assessment has passed.

For more information, call your assessor at 716/492-0961

Value Tax Purpose Full Value Estimate Value Exemption Exemption Tax Purpose Full Value Estimate

PROPERTY TAX Taxing Purpose	<u>ES</u>	Total Tax Levy	% Change From <u>Prior Year</u>	Taxable Assessed Value or Units	Rates per \$1000 or per Unit	Tax Amount	
County Tax - 2014		974,852	6.0	101,100.00	8.311893	840.33	
Medicaid		572,071	-1.1	101,100.00	4.877657	493.13	
Town Tax - 2014		470,669	0.5	101,100.00	4.008312	405.24	
Arcade Fire	TOTAL	51,819	8.6	101,100.00	.610259	61.70	
If 65 or over, and this is your primary residence, you may be							
eligible for a Sr. Citizen exemption. You must apply by 3/1.							

Property description(s): 07 06 04

PENALTY SCHEDULE	Penalty/Interest	Amount	Total Due
Due By: 01/31/2014	0.00	1,800.40	1,800.40
02/28/2014	18.00	1,800.40	1,818.40
03/31/2014	36.01	1.800.40	1.836.41

TOTAL TAXES DUE

\$1,800.40

Apply For Third Party Notification By: 12/15/2014

CHECK BOX [] AND RETURN ENTIRE BILL FOR RECEIPT

Bill No. 000053 2014 TOWN & COUNTY TAXES 044200 RECEIVER'S STUB 6.003-2-24 Town of: Freedom Pay By: 01/31/2014 **Bank Code** 0.00 1.800.40 1.800.40 School: Yorkshire/pioneer 02/28/2014 18.00 1,800.40 1,818.40 Property Address: 11700 Rte 98 TOTAL TAXES DUE 03/31/2014 1,800.40 1,836.41 36.01 \$1,800.40

Ballou Carole A Hoffman Roberta 11700 Rte 98 Freedom, NY 14065



* For Fiscal Year 01/01/2014 to 12/31/2014

* Warrant Date 12/11/2013

Bill No. Sequence No.

7.05

000054 50

Page No. 1 of 1

MAKE CHECKS PAYABLE TO:

Freedom Tax Collector 1188 Eagle Street POB 89 Sandusky, NY 14133

716-492-0961 ext 1

TO PAY IN PERSON

1188 Eagle St Mon 9:00AM-1PM Wed 1-4PM (Jan only)

Thurs 1-4PM (Jan only) & 6-9PM

Fri 9:00AM-1PM Sat 9:00AM - Noon

Barber Charles L Barber Janet

2242 Cheeseman Hill Rd Delevan, NY 14042

SWIS S/B/L ADDRESS & LEGAL DESCRIPTION & CK DIGIT

22.002-2-1.6 044200

Address: 2242 Cheeseman Hill Rd

Town of: Freedom

School: Yorkshire/pioneer

NYS Tax & Finance School District Code:

210 - 1 Family Res Roll Sect. 1

Parcel Acreage:

Account No.

Bank Code

CNTY 19,991,024 **Estimated State Aid:**

86,600

100.00

86,600

TOWN 101,000

PROPERTY TAXPAYER'S BILL OF RIGHTS

The Total Assessed Value of this property is:

The Uniform Percentage of Value used to establish assessments in your municipality was: The assessor estimates the Full Market Value of this property as of July 1, 2012 was:

If you feel your assessment is too high, you have the right to seek a reduction in the future. For further information, please talk to your assessor or go to www.cattco.org/real_property. Please note that the period for filing complaints

on the above assessment has passed.

For more information, call your assessor at 716/492-0961

Exemption	Value	Tax Purpose	Full Value Estimate	Exemption	Value	Tax Purpose	Full Value Estimate
Exchiption	v aruc	Tux Turpose	I dii value Estillate	Excliption	v aruc	Tax Turpose	Tull value Estillate

PROPERTY TAXI Taxing Purpose	<u>ES</u>	Total Tax Levy	% Change From <u>Prior Year</u>	Taxable Assessed Value or Units	Rates per \$1000 or per Unit	Tax Amount		
County Tax - 2014		974,852	6.0	86,600.00	8.311893	719.81		
Medicaid		572,071	-1.1	86,600.00	4.877657	422.41		
Town Tax - 2014		470,669	0.5	86,600.00	4.008312	347.12		
Delevan Fire	TOTAL	9,000	0.0	86,600.00	.386094	33.44		
If 65 or over, and this is your primary residence, you may be								
eligible for a Sr. Cit	eligible for a Sr. Citizen exemption. You must apply by 3/1.							

MAY BE SUBJECT TO PAYMENT UNDER AG DIST LAW UNTIL 2017

Property description(s): 18/19 06 04

PENALTY SCHEDULE	Penalty/Interest	Amount	Total Due	TOTAL TAXECULE
Due By: 01/31/2014	0.00	1,522.78	1,522.78	TOTAL TAXES DUE
02/28/2014	15.23	1,522.78	1,538.01	
03/31/2014	30.46	1,522.78	1,553.24	

\$1,522.78

Apply For Third Party Notification By: 12/15/2014

CHECK BOX [] AND RETURN ENTIRE BILL FOR RECEIPT

Bill No. 000054 2014 TOWN & COUNTY TAXES 044200 22.002-2-1.6 RECEIVER'S STUB Town of: Freedom Pay By: 01/31/2014 **Bank Code** 0.00 1,522,78 1,522,78 School: Yorkshire/pioneer 02/28/2014 15.23 1,522.78 1,538.01 Property Address: 2242 Cheeseman Hill Rd TOTAL TAXES DUE 03/31/2014 30.46 1,522.78 1,553.24 \$1,522.78

Barber Charles L Barber Janet 2242 Cheeseman Hill Rd Delevan, NY 14042



* For Fiscal Year 01/01/2014 to 12/31/2014

* Warrant Date 12/11/2013

Bill No. Sequence No.

000055 51

Page No.

1 of 1

MAKE CHECKS PAYABLE TO:

Freedom Tax Collector 1188 Eagle Street POB 89 Sandusky, NY 14133

716-492-0961 ext 1

TO PAY IN PERSON

1188 Eagle St Mon 9:00AM-1PM

Wed 1-4PM (Jan only)

Thurs 1-4PM (Jan only) & 6-9PM

Fri 9:00AM-1PM Sat 9:00AM - Noon

Barber Dorathy K 1770 Clear Meadow Dr Freedom, NY 14065

SWIS S/B/L ADDRESS & LEGAL DESCRIPTION & CK DIGIT

5.004-1-15.12 044200

Address: 1770 Clear Meadow Dr

Town of: Freedom

Yorkshire/pioneer School:

NYS Tax & Finance School District Code:

112,000

100.00

112,000

210 - 1 Family Res Roll Sect. 1

5.01

Account No.

Bank Code

Parcel Acreage:

Estimated State Aid:

CNTY 19,991,024

TOWN 101,000

PROPERTY TAXPAYER'S BILL OF RIGHTS

The Total Assessed Value of this property is:

The Uniform Percentage of Value used to establish assessments in your municipality was:

The assessor estimates the Full Market Value of this property as of July 1, 2012 was:

If you feel your assessment is too high, you have the right to seek a reduction in the future. For further information, please talk to your assessor or go to www.cattco.org/real_property. Please note that the period for filing complaints

on the above assessment has passed.

For more information, call your assessor at 716/492-0961

Value Tax Purpose Full Value Estimate Value Exemption Exemption Tax Purpose Full Value Estimate

PROPERTY TAX Taxing Purpose	<u>ES</u>	Total Tax Levy	% Change From <u>Prior Year</u>	Taxable Assessed Value or Units	Rates per \$1000 or per Unit	Tax Amount
County Tax - 2014		974,852	6.0	112,000.00	8.311893	930.93
Medicaid		572,071	-1.1	112,000.00	4.877657	546.30
Town Tax - 2014		470,669	0.5	112,000.00	4.008312	448.93
Arcade Fire	TOTAL	51,819	8.6	112,000.00	.610259	68.35
If 65 or over, and this is your primary residence, you may be						
eligible for a Sr. Ci	tizen exemption.	You must apply by 3/1.				

Property description(s): 15 06 04

PENALTY SCHEDULE	Penalty/Interest	Amount	Total Due
Due By: 01/31/2014	0.00	1,994.51	1,994.51
02/28/2014	19.95	1,994.51	2,014.46
03/31/2014	39.89	1.994.51	2.034.40

TOTAL TAXES DUE

\$1,994.51

Apply For Third Party Notification By: 12/15/2014

Yorkshire/pioneer

1770 Clear Meadow Dr

CHECK BOX [] AND RETURN ENTIRE BILL FOR RECEIPT

2014 TOWN & COUNTY TAXES RECEIVER'S STUB Freedom

Pay By: 01/31/2014 0.00 02/28/2014 19.95 39.89

03/31/2014

1,994.51 1.994.51 1,994.51 2,014.46 1,994.51 2,034.40

Bill No. 000055 044200 5.004-1-15.12

Bank Code

TOTAL TAXES DUE

\$1,994.51

Barber Dorathy K 1770 Clear Meadow Dr Freedom, NY 14065

Town of:

School:

Property Address:



* For Fiscal Year 01/01/2014 to 12/31/2014

* Warrant Date 12/11/2013

Bill No. Sequence No.

000056 52

Page No. 1 of 1

MAKE CHECKS PAYABLE TO:

Freedom Tax Collector 1188 Eagle Street POB 89 Sandusky, NY 14133

1188 Eagle St Mon 9:00AM-1PM Wed 1-4PM (Jan only) Thurs 1-4PM (Jan only) & 6-9PM

Fri 9:00AM-1PM Sat 9:00AM - Noon

TO PAY IN PERSON

716-492-0961 ext 1

Barber Gary W Barber Carol M 1831 Cheeseman Hill Rd Delevan, NY 14042

SWIS S/B/L ADDRESS & LEGAL DESCRIPTION & CK DIGIT

22.002-3-4.4 044200

Address: 1831 Cheeseman Hill Rd

Town of: Freedom

Yorkshire/pioneer School:

NYS Tax & Finance School District Code:

210 - 1 Family Res Roll Sect. 1

Parcel Acreage:

Account No.

Bank Code

CNTY 19,991,024 **Estimated State Aid:**

2.95

TOWN 101,000

PROPERTY TAXPAYER'S BILL OF RIGHTS

The Total Assessed Value of this property is:

134.000 The Uniform Percentage of Value used to establish assessments in your municipality was: 100.00 The assessor estimates the Full Market Value of this property as of July 1, 2012 was: 134.000

If you feel your assessment is too high, you have the right to seek a reduction in the future. For further information, please talk to your assessor or go to www.cattco.org/real_property. Please note that the period for filing complaints

on the above assessment has passed.

For more information, call your assessor at 716/492-0961

Exemption	<u>Value</u> <u>Tax Purpose</u> <u>Full Valu</u>	ue Estimate Exemption	<u>Value</u>	Tax Purpose	Full Value Estimate
Cvet C/t	20.000 COUNTY/TOWN 20	0.000			

PROPERTY TAXE Taxing Purpose	E <u>S</u>	Total Tax Levy	% Change From <u>Prior Year</u>	Taxable Assessed Value or Units	Rates per \$1000 or per Unit	Tax Amount
County Tax - 2014		974,852	6.0	114,000.00	8.311893	947.56
Medicaid		572,071	-1.1	114,000.00	4.877657	556.05
Town Tax - 2014		470,669	0.5	114,000.00	4.008312	456.95
Delevan Fire	TOTAL	9,000	0.0	134,000.00	.386094	51.74
If 65 or over, and this is your primary residence, you may be						
eligible for a Sr. Citi	zen exemption.	You must apply by 3/1.				

Property description(s): 10 06 04

Penaity/Interest	Amount	<u> 1 otai Due</u>	-	
0.00	2,012.30	2,012.30	_	
20.12	2,012.30	2,032.42		
40.25	2,012.30	2,052.55		
	0.00 20.12	0.00 2,012.30 20.12 2,012.30	0.00 2,012.30 2,012.30 20.12 2,012.30 2,032.42	

TOTAL TAXES DUE

\$2,012.30

Apply For Third Party Notification By: 12/15/2014

CHECK BOX [] AND RETURN ENTIRE BILL FOR RECEIPT

Bill No. 000056 2014 TOWN & COUNTY TAXES 044200 22.002-3-4.4 RECEIVER'S STUB Town of: Freedom Pay By: 01/31/2014 **Bank Code** 0.00 2.012.30 2,012.30 School: Yorkshire/pioneer 02/28/2014 20.12 2,012.30 2,032.42 Property Address: 1831 Cheeseman Hill Rd TOTAL TAXES DUE 03/31/2014 40.25 2,012.30 2,052.55 \$2,012.30

Barber Gary W Barber Carol M 1831 Cheeseman Hill Rd Delevan, NY 14042



* For Fiscal Year 01/01/2014 to 12/31/2014

* Warrant Date 12/11/2013

Bill No. Sequence No. Page No.

000057 53

1 of 1

MAKE CHECKS PAYABLE TO:

Freedom Tax Collector 1188 Eagle Street POB 89 Sandusky, NY 14133

716-492-0961 ext 1

TO PAY IN PERSON

1188 Eagle St Mon 9:00AM-1PM Wed 1-4PM (Jan only)

Thurs 1-4PM (Jan only) & 6-9PM

Fri 9:00AM-1PM Sat 9:00AM - Noon

Barber Randolph C 12430 Savage Rd Sardinia, NY 14134

SWIS S/B/L ADDRESS & LEGAL DESCRIPTION & CK DIGIT

22.002-2-1.3 044200

Address: Cheeseman Hill Rd

Town of: Freedom

School: Yorkshire/pioneer

NYS Tax & Finance School District Code:

13.500

100.00

13.500

314 - Rural vac<10 Roll Sect. 1

4.25

Parcel Acreage:

Account No.

Bank Code

Estimated State Aid:

CNTY 19,991,024

TOWN 101,000

PROPERTY TAXPAYER'S BILL OF RIGHTS

The Total Assessed Value of this property is:

For more information, call your assessor at 716/492-0961

The Uniform Percentage of Value used to establish assessments in your municipality was:

The assessor estimates the Full Market Value of this property as of July 1, 2012 was:

If you feel your assessment is too high, you have the right to seek a reduction in the future. For further information, please talk to your assessor or go to www.cattco.org/real_property. Please note that the period for filing complaints on the above assessment has passed.

Value Tax Purpose Full Value Estimate Value Exemption Exemption Tax Purpose Full Value Estimate

PROPERTY TAXE Taxing Purpose	<u>ES</u>	Total Tax Levy	% Change From <u>Prior Year</u>	Taxable Assessed Value or Units	Rates per \$1000 or per Unit	Tax Amount
County Tax - 2014		974,852	6.0	13,500.00	8.311893	112.21
Medicaid		572,071	-1.1	13,500.00	4.877657	65.85
Town Tax - 2014		470,669	0.5	13,500.00	4.008312	54.11
Delevan Fire	TOTAL	9,000	0.0	13,500.00	.386094	5.21
If 65 or over, and this is your primary residence, you may be						
eligible for a Sr. Citi	izen exemption.	You must apply by 3/1.				

Property description(s): 18 06 04

PENALTY SCHEDULE	Penaity/Interest	<u>Amount</u>	Total Due
Due By: 01/31/2014	0.00	237.38	237.38
02/28/2014	2.37	237.38	239.75
03/31/2014	4.75	237.38	242.13

TOTAL TAXES DUE

\$237.38

Apply For Third Party Notification By: 12/15/2014

CHECK BOX [] AND RETURN ENTIRE BILL FOR RECEIPT

Bill No. 2014 TOWN & COUNTY TAXES 000057 044200 22.002-2-1.3 RECEIVER'S STUB Town of: Freedom Pay By: 01/31/2014 **Bank Code** 0.00 237.38 237.38 School: Yorkshire/pioneer 02/28/2014 2.37 237.38 239.75 Property Address: TOTAL TAXES DUE Cheeseman Hill Rd 03/31/2014 4.75 242.13 237.38 \$237.38

Barber Randolph C 12430 Savage Rd Sardinia, NY 14134



* For Fiscal Year 01/01/2014 to 12/31/2014

* Warrant Date 12/11/2013

Bill No. Sequence No.

000058 54 1 of 1

Page No.

MAKE CHECKS PAYABLE TO:

Freedom Tax Collector 1188 Eagle Street POB 89 Sandusky, NY 14133

716-492-0961 ext 1

TO PAY IN PERSON

1188 Eagle St Mon 9:00AM-1PM Wed 1-4PM (Jan only)

Thurs 1-4PM (Jan only) & 6-9PM

Fri 9:00AM-1PM

Sat 9:00AM - Noon

Barber William L Barber Randolph C 2242 Cheeseman Hill Rd Delevan, NY 14042

SWIS S/B/L ADDRESS & LEGAL DESCRIPTION & CK DIGIT

044200 13.004-1-30.1

Address: Marble Springs Rd

Town of: Freedom

School: Yorkshire/pioneer

NYS Tax & Finance School District Code:

59,900

100.00

59,900

105 - Vac farmland Roll Sect. 1

Parcel Acreage:

Account No. 1443

Bank Code

Estimated State Aid: CNTY 19,991,024

57.65

TOWN 101,000

PROPERTY TAXPAYER'S BILL OF RIGHTS

The Total Assessed Value of this property is:

The **Uniform Percentage of Value** used to establish assessments in your municipality was:

The assessor estimates the **Full Market Value** of this property **as of July 1, 2012 was:**

If you feel your assessment is too high, you have the right to seek a reduction in the future. For further information, please talk to your assessor or go to www.cattco.org/real_property. Please note that the period for filing complaints

on the above assessment has passed.

Exemption	Value Tax Purpose	Full Value Estimate	<u>Exemption</u>	Value	Tax Purpose	Full Value Estimate
Ag Dist	28,144 CO/TOWN/SCH	28,144				

PROPERTY TAXI	<u>ES</u>	m . 1 m . r	% Change From	Taxable Assessed Value or Units	Rates per \$1000	T
Taxing Purpose		Total Tax Levy	Prior Year		<u>or per Unit</u>	Tax Amount
County Tax - 2014		974,852	6.0	31,756.00	8.311893	263.95
Medicaid		572,071	-1.1	31,756.00	4.877657	154.89
Town Tax - 2014		470,669	0.5	31,756.00	4.008312	127.29
Delevan Fire	TOTAL	9,000	0.0	59,900.00	.386094	23.13
If 65 or over, and this is your primary residence, you may be						
eligible for a Sr. Cit	izen exemption.	You must apply by 3/1.				
For more information	n, call your ass	essor at 716/492-0961				

MAY BE SUBJECT TO PAYMENT UNDER AG DIST LAW UNTIL 2017

Property description(s): 11,19 6 4 Split By 1018/22
PENALTY SCHEDULE Penalty/Interest Amount Total I

PENALTY SCHEDULE	Penalty/Interest	<u>Amount</u>	Total Due
Due By: 01/31/2014	0.00	569.26	569.26
02/28/2014	5.69	569.26	574.95
03/31/2014	11.39	569.26	580.65
03/31/2014	11.39	569.26	580

TOTAL TAXES DUE

\$569.26

Apply For Third Party Notification By: 12/15/2014

Taxes paid by _____CA CH

CHECK BOX [] AND RETURN ENTIRE BILL FOR RECEIPT

		2014 TOWN & 0		XES		Bill No.	000058
Town of:	Freedom	RECEIVER'S	STUB			044200	13.004-1-30.1
School:	Yorkshire/pioneer	Pay By: 01/31/2014	0.00	569.26	569.26	Bank Coo	de
Property Address:	Marble Springs Rd	02/28/2014	5.69	569.26	574.95	TOTAL	TAXES DUE
	1 6	03/31/2014	11.39	569.26	580.65		\$569.26

Barber William L Barber Randolph C 2242 Cheeseman Hill Rd Delevan, NY 14042



* For Fiscal Year 01/01/2014 to 12/31/2014

* Warrant Date 12/11/2013

Bill No. Sequence No.

Page No.

MAKE CHECKS PAYABLE TO:

Freedom Tax Collector 1188 Eagle Street POB 89 Sandusky, NY 14133

716-492-0961 ext 1

TO PAY IN PERSON

1188 Eagle St Mon 9:00AM-1PM

Wed 1-4PM (Jan only)

Thurs 1-4PM (Jan only) & 6-9PM

Fri 9:00AM-1PM Sat 9:00AM - Noon

Barber William L 10365 Ashcraft Rd Delevan, NY 14042-9664 SWIS S/B/L ADDRESS & LEGAL DESCRIPTION & CK DIGIT

22.002-2-1.2 044200

Address: 10365 Ashcraft Rd

Town of: Freedom

School: Yorkshire/pioneer

NYS Tax & Finance School District Code:

210 - 1 Family Res Roll Sect. 1

Parcel Acreage: 46.50

Account No.

Bank Code

CNTY 19,991,024 **Estimated State Aid:**

184,000

100.00

184,000

TOWN 101,000

PROPERTY TAXPAYER'S BILL OF RIGHTS

The Total Assessed Value of this property is:

The Uniform Percentage of Value used to establish assessments in your municipality was: The assessor estimates the Full Market Value of this property as of July 1, 2012 was:

If you feel your assessment is too high, you have the right to seek a reduction in the future. For further information, please talk to your assessor or go to www.cattco.org/real_property. Please note that the period for filing complaints

on the above assessment has passed.

Value Tax Purpose Full Value Estimate Value Exemption Exemption Tax Purpose Full Value Estimate Ag Dist 14,040 CO/TOWN/SCH 14,040

PROPERTY TAXE Taxing Purpose	<u>S</u>	Total Tax Levy	% Change From <u>Prior Year</u>	Taxable Assessed Value or Units	Rates per \$1000 or per Unit	Tax Amount	
County Tax - 2014		974,852	6.0	169,960.00	8.311893	1,412.69	
Medicaid		572,071	-1.1	169,960.00	4.877657	829.01	
Town Tax - 2014		470,669	0.5	169,960.00	4.008312	681.25	
Delevan Fire	TOTAL	9,000	0.0	184,000.00	.386094	71.04	
If 65 or over, and this is your primary residence, you may be							
eligible for a Sr. Citizen exemption. You must apply by 3/1.							

MAY BE SUBJECT TO PAYMENT UNDER AG DIST LAW UNTIL 2017

For more information, call your assessor at 716/492-0961

Property description(s): 11/19 06 04

PENALTY SCHEDULE	Penalty/Interest	Amount	Total Due	TOTAL TAVECDIE
Due By: 01/31/2014	0.00	2,993.99	2,993.99	TOTAL TAXES DUE
02/28/2014	29.94	2,993.99	3,023.93	
03/31/2014	59.88	2,993.99	3,053.87	

\$2,993.99

Apply For Third Party Notification By: 12/15/2014

CHECK BOX [] AND RETURN ENTIRE BILL FOR RECEIPT

Bill No. 2014 TOWN & COUNTY TAXES 000059 044200 22.002-2-1.2 RECEIVER'S STUB Town of: Freedom Pay By: 01/31/2014 **Bank Code** 0.00 2,993,99 2,993,99 School: Yorkshire/pioneer 02/28/2014 29.94 2,993.99 3,023.93 Property Address: 10365 Ashcraft Rd TOTAL TAXES DUE 3,053.87 03/31/2014 59.88 2,993.99 \$2,993.99

Barber William L 10365 Ashcraft Rd Delevan, NY 14042-9664



* For Fiscal Year 01/01/2014 to 12/31/2014

* Warrant Date 12/11/2013

Bill No. Sequence No.

000060

Page No.

MAKE CHECKS PAYABLE TO:

Freedom Tax Collector 1188 Eagle Street POB 89 Sandusky, NY 14133

716-492-0961 ext 1

TO PAY IN PERSON

1188 Eagle St Mon 9:00AM-1PM

Wed 1-4PM (Jan only)

Thurs 1-4PM (Jan only) & 6-9PM

Fri 9:00AM-1PM Sat 9:00AM - Noon

Barber.Irrevocable Trust Charl

Barber William L

2242 Cheeseman Hill Rd Delevan, NY 14042

SWIS S/B/L ADDRESS & LEGAL DESCRIPTION & CK DIGIT

22.002-2-1.1 044200

Address: 2242 Cheeseman Hill Rd

Town of: Freedom

School: Yorkshire/pioneer

NYS Tax & Finance School District Code:

112 - Dairy farm Roll Sect. 1

Parcel Acreage: 127.40

Account No. 0040

Bank Code

CNTY 19,991,024 **Estimated State Aid:**

216,800

100.00

216,800

TOWN 101,000

PROPERTY TAXPAYER'S BILL OF RIGHTS The Total Assessed Value of this property is:

The Uniform Percentage of Value used to establish assessments in your municipality was: The assessor estimates the Full Market Value of this property as of July 1, 2012 was:

If you feel your assessment is too high, you have the right to seek a reduction in the future. For further information, please talk to your assessor or go to www.cattco.org/real_property. Please note that the period for filing complaints

on the above assessment has passed.

Exemption	<u>Value</u> <u>Tax Purpose</u> <u>F</u>	Full Value Estimate	Exemption	Value	Tax Purpose	Full Value Estimate
Ag Dist	53,271 CO/TOWN/SCH	53,271				

PROPERTY TAX	<u>ES</u>		% Change From	Taxable Assessed Value or Units	Rates per \$1000	
Taxing Purpose		Total Tax Levy	Prior Year		or per Unit	Tax Amount
County Tax - 2014		974,852	6.0	163,529.00	8.311893	1,359.24
Medicaid		572,071	-1.1	163,529.00	4.877657	797.64
Town Tax - 2014		470,669	0.5	163,529.00	4.008312	655.48
Delevan Fire	TOTAL	9,000	0.0	216,800.00	.386094	83.71
If 65 or over, and this is your primary residence, you may be						
eligible for a Sr. Citizen exemption. You must apply by 3/1.						

MAY BE SUBJECT TO PAYMENT UNDER AG DIST LAW UNTIL 2017

For more information, call your assessor at 716/492-0961

Property description(s): 18/19 06 04

PENALTY SCHEDULE	Penalty/Interest	Amount	Total Due	TOTAL TAYED DIE
Due By: 01/31/2014	0.00	2,896.07	2,896.07	TOTAL TAXES DUE
02/28/2014	28.96	2,896.07	2,925.03	
03/31/2014	57.92	2,896.07	2,953.99	

\$2,896.07

Apply For Third Party Notification By: 12/15/2014

CHECK BOX [] AND RETURN ENTIRE BILL FOR RECEIPT

Bill No. 000060 2014 TOWN & COUNTY TAXES 044200 22.002-2-1.1 RECEIVER'S STUB Town of: Freedom Pay By: 01/31/2014 **Bank Code** 0.00 2,896.07 2,896.07 School: Yorkshire/pioneer 02/28/2014 28.96 2,896.07 2,925.03 Property Address: 2242 Cheeseman Hill Rd TOTAL TAXES DUE 03/31/2014 57.92 2,953.99 2.896.07 \$2,896.07

Barber, Irrevocable Trust Charl Barber William L 2242 Cheeseman Hill Rd Delevan, NY 14042



* For Fiscal Year 01/01/2014 to 12/31/2014

* Warrant Date 12/11/2013

Bill No. Sequence No. Page No.

000061 57

1 of 1

MAKE CHECKS PAYABLE TO:

Freedom Tax Collector 1188 Eagle Street POB 89 Sandusky, NY 14133

716-492-0961 ext 1

TO PAY IN PERSON

1188 Eagle St Mon 9:00AM-1PM Wed 1-4PM (Jan only)

Thurs 1-4PM (Jan only) & 6-9PM

Fri 9:00AM-1PM Sat 9:00AM - Noon

Barker Phillip 24 Rte 243

Farmersville Sta., NY 14060

SWIS S/B/L ADDRESS & LEGAL DESCRIPTION & CK DIGIT

23.002-2-11 044200 Address: 24 Rte 243 Town of: Freedom Cuba-Rush Cent School:

NYS Tax & Finance School District Code:

77,900

100.00

77,900

210 - 1 Family Res Roll Sect. 1 Parcel Acreage: 3.20

Account No.

Bank Code

Estimated State Aid:

CNTY 19,991,024

TOWN 101,000

PROPERTY TAXPAYER'S BILL OF RIGHTS

The Total Assessed Value of this property is:

For more information, call your assessor at 716/492-0961

The Uniform Percentage of Value used to establish assessments in your municipality was: The assessor estimates the Full Market Value of this property as of July 1, 2012 was:

If you feel your assessment is too high, you have the right to seek a reduction in the future. For further information, please talk to your assessor or go to www.cattco.org/real_property. Please note that the period for filing complaints on the above assessment has passed.

Value Tax Purpose Full Value Estimate Value Exemption Exemption Tax Purpose Full Value Estimate

PROPERTY TAXES		% Change From	Taxable Assessed Value or Units	Rates per \$1000		
Taxing Purpose	Total Tax Levy	Prior Year		or per Unit	Tax Amount	
County Tax - 2014	974,852	6.0	77,900.00	8.311893	647.50	
Medicaid	572,071	-1.1	77,900.00	4.877657	379.97	
Town Tax - 2014	470,669	0.5	77,900.00	4.008312	312.25	
Famersville Fire TOTAL	20,463	15.3	77,900.00	1.016363	79.17	
If 65 or over, and this is your primary residence, you may be						
eligible for a Sr. Citizen exemption. You must apply by 3/1.						

Property description(s): 01 06 03

PENALTY SCHEDULE	Penalty/Interest	<u>Amount</u>	Total Due
Due By: 01/31/2014	0.00	1,418.89	1,418.89
02/28/2014	14.19	1,418.89	1,433.08
03/31/2014	28.38	1,418.89	1,447.27

TOTAL TAXES DUE

\$1,418.89

Apply For Third Party Notification By: 12/15/2014

CHECK BOX [] AND RETURN ENTIRE BILL FOR RECEIPT

Bill No. 000061 2014 TOWN & COUNTY TAXES 044200 RECEIVER'S STUB 23.002-2-11 Freedom Town of: Pay By: 01/31/2014 **Bank Code** 0.00 1,418.89 1,418.89 School: Cuba-Rush Cent 02/28/2014 14.19 1,418.89 1,433.08 Property Address: 24 Rte 243 TOTAL TAXES DUE 03/31/2014 28.38 1,418.89 1,447.27 \$1,418.89

Barker Phillip 24 Rte 243

Farmersville Sta., NY 14060



* For Fiscal Year 01/01/2014 to 12/31/2014

* Warrant Date 12/11/2013

Bill No. Sequence No.

000062 58

Page No.

1 of 1

MAKE CHECKS PAYABLE TO:

Freedom Tax Collector 1188 Eagle Street POB 89 Sandusky, NY 14133

716-492-0961 ext 1

TO PAY IN PERSON

1188 Eagle St Mon 9:00AM-1PM

Wed 1-4PM (Jan only)

Thurs 1-4PM (Jan only) & 6-9PM

Fri 9:00AM-1PM Sat 9:00AM - Noon

Barkley Jude Barkley Stacy

10962 Brown School House Rd

Freedom, NY 14065

SWIS S/B/L ADDRESS & LEGAL DESCRIPTION & CK DIGIT

13.004-1-4.6 044200

Address: 10962 Brown School House Rd

Town of: Freedom

School: Yorkshire/pioneer

NYS Tax & Finance School District Code:

314 - Rural vac<10 Roll Sect. 1

5.20

Parcel Acreage: Account No.

Bank Code

CNTY 19,991,024 **Estimated State Aid:** 15,100

100.00

15,100

TOWN 101,000

PROPERTY TAXPAYER'S BILL OF RIGHTS The Total Assessed Value of this property is:

The Uniform Percentage of Value used to establish assessments in your municipality was:

The assessor estimates the Full Market Value of this property as of July 1, 2012 was:

If you feel your assessment is too high, you have the right to seek a reduction in the future. For further information, please talk to your assessor or go to www.cattco.org/real_property. Please note that the period for filing complaints on the above assessment has passed.

Value Tax Purpose Full Value Estimate Value Exemption Exemption Tax Purpose Full Value Estimate

PROPERTY TAXES Taxing Purpose	Total Tax Levy	% Change From <u>Prior Year</u>	Taxable Assessed Value or Units	Rates per \$1000 or per Unit	Tax Amount
County Tax - 2014	974,852	6.0	15,100.00	8.311893	125.51
Medicaid	572,071	-1.1	15,100.00	4.877657	73.65
Town Tax - 2014	470,669	0.5	15,100.00	4.008312	60.53
School Relevy					229.02
Arcade Fire TOTAL	51,819	8.6	15,100.00	.610259	9.21
If 65 or over, and this is your p	rimary residence, you may be				

eligible for a Sr. Citizen exemption. You must apply by 3/1. For more information, call your assessor at 716/492-0961

Taxes from one or more prior levies remain due and owing as of 12/10/12. For payment information contact the County Treasurers

Office at 716/701-3296 or 716/938-2290.

CONTINUED FAILURE TO PAY ALL OF THE TAXES LEVIED AGAINST THE

PROPERTY WILL RESULT IN THE LOSS OF YOUR PROPERTY.

Property description(s): 12 06 04

PENALTY SCHEDULE	Penalty/Interest	Amount	Total Due	TOTAL TAVECDIE
Due By: 01/31/2014	0.00	497.92	497.92	TOTAL TAXES DUE
02/28/2014	4.98	497.92	502.90	
03/31/2014	9.96	497.92	507.88	

\$497.92

** Prior Taxes Due **

Apply For Third Party Notification By: 12/15/2014



CHECK BOX [] AND RETURN ENTIRE BILL FOR RECEIPT

Bill No. 000062 2014 TOWN & COUNTY TAXES 044200 13.004-1-4.6 RECEIVER'S STUB Freedom Town of: Pay By: 01/31/2014 Bank Code 0.00 497.92 497.92 School: Yorkshire/pioneer 02/28/2014 4.98 497.92 502.90 Property Address: 10962 Brown School House Rd TOTAL TAXES DUE 497.92 03/31/2014 9.96 507.88 \$497.92

Barkley Jude Barkley Stacy 10962 Brown School House Rd Freedom, NY 14065



* For Fiscal Year 01/01/2014 to 12/31/2014

* Warrant Date 12/11/2013

Bill No. Sequence No.

000063

Page No.

59 1 of 1

MAKE CHECKS PAYABLE TO:

Freedom Tax Collector 1188 Eagle Street POB 89 Sandusky, NY 14133

716-492-0961 ext 1

TO PAY IN PERSON

Wed 1-4PM (Jan only)

Thurs 1-4PM (Jan only) & 6-9PM

1188 Eagle St Mon 9:00AM-1PM

Fri 9:00AM-1PM Sat 9:00AM - Noon

Barkley Jude L Barkley Stacy R

10962 Brown Schoolhouse Rd

Freedom, NY 14065

SWIS S/B/L ADDRESS & LEGAL DESCRIPTION & CK DIGIT

13.004-1-4.11 044200

Address: 10962 Brown School House Rd

Town of: Freedom

School: Yorkshire/pioneer

NYS Tax & Finance School District Code:

107,800

100.00

107,800

210 - 1 Family Res Roll Sect. 1

Parcel Acreage: 4.85

Account No.

Bank Code

Estimated State Aid:

CNTY 19,991,024

TOWN 101,000

PROPERTY TAXPAYER'S BILL OF RIGHTS

The Total Assessed Value of this property is:

The Uniform Percentage of Value used to establish assessments in your municipality was: The assessor estimates the Full Market Value of this property as of July 1, 2012 was:

If you feel your assessment is too high, you have the right to seek a reduction in the future. For further information, please talk to your assessor or go to www.cattco.org/real_property. Please note that the period for filing complaints

on the above assessment has passed.

Value Tax Purpose Full Value Estimate Value Exemption Exemption Tax Purpose Full Value Estimate

PROPERTY TAXES <u>Taxing Purpose</u>	Total Tax Levy	% Change From <u>Prior Year</u>	Taxable Assessed Value or Units	Rates per \$1000 or per Unit	Tax Amount
County Tax - 2014	974,852	6.0	107,800.00	8.311893	896.02
Medicaid	572,071	-1.1	107,800.00	4.877657	525.81
Town Tax - 2014	470,669	0.5	107,800.00	4.008312	432.10
School Relevy					1,187.09
Arcade Fire TOT	AL 51,819	8.6	107,800.00	.610259	65.79
If 65 or over, and this is you	r primary residence, you may be				

eligible for a Sr. Citizen exemption. You must apply by 3/1. For more information, call your assessor at 716/492-0961 Taxes from one or more prior levies remain due and owing as of

12/10/12. For payment information contact the County Treasurers

Office at 716/701-3296 or 716/938-2290.

CONTINUED FAILURE TO PAY ALL OF THE TAXES LEVIED AGAINST THE

PROPERTY WILL RESULT IN THE LOSS OF YOUR PROPERTY.

Property description(s): 12 06 04

PENALTY SCHEDUL	LE <u>Penalty/Interest</u>	<u>Amount</u>	Total Due
Due By: 01/31/2014	0.00	3,106.81	3,106.81
02/28/2014	31.07	3,106.81	3,137.88
03/31/2014	62.14	3,106.81	3,168.95
03/31/2014	62.14	3,106.81	3,168

TOTAL TAXES DUE

\$3,106.81

000063

Apply For Third Party Notification By: 12/15/2014

10962 Brown School House Rd

CHECK BOX [] AND RETURN ENTIRE BILL FOR RECEIPT

2014 TOWN & COUNTY TAXES RECEIVER'S STUB

Pay By: 01/31/2014 0.00 3.106.81 3.106.81 02/28/2014 31.07 3,106.81 3,137.88 03/31/2014 62.14 3,106.81 3,168.95

TOTAL TAXES DUE \$3,106.81

044200 13.004-1-4.11

** Prior Taxes Due **

Bill No.

Bank Code

Barkley Jude L Barkley Stacy R 10962 Brown Schoolhouse Rd Freedom, NY 14065

Freedom

Yorkshire/pioneer

Town of:

School:

Property Address:



* For Fiscal Year 01/01/2014 to 12/31/2014

* Warrant Date 12/11/2013

Bill No. Sequence No.

000064 60

Page No.

1 of 1

MAKE CHECKS PAYABLE TO:

Freedom Tax Collector 1188 Eagle Street POB 89 Sandusky, NY 14133

716-492-0961 ext 1

TO PAY IN PERSON

1188 Eagle St Mon 9:00AM-1PM Wed 1-4PM (Jan only)

Thurs 1-4PM (Jan only) & 6-9PM

Fri 9:00AM-1PM Sat 9:00AM - Noon

Barnetson William **Barnetson Tracey** 11125 Scotch Rď Freedom, NY 14065

SWIS S/B/L ADDRESS & LEGAL DESCRIPTION & CK DIGIT

044200 14.002-2-17 Address: 11125 Scotch Rd

Town of: Freedom

Yorkshire/pioneer School:

NYS Tax & Finance School District Code:

214,200

100.00

214,200

416 - Mfg hsing pk Roll Sect. 1

Parcel Acreage: 4.39

Account No.

Bank Code

Estimated State Aid:

CNTY 19,991,024

TOWN 101,000

PROPERTY TAXPAYER'S BILL OF RIGHTS

The Total Assessed Value of this property is:

For more information, call your assessor at 716/492-0961

The Uniform Percentage of Value used to establish assessments in your municipality was:

The assessor estimates the Full Market Value of this property as of July 1, 2012 was: If you feel your assessment is too high, you have the right to seek a reduction in the future. For further information,

please talk to your assessor or go to www.cattco.org/real_property. Please note that the period for filing complaints on the above assessment has passed.

Value Tax Purpose Full Value Estimate Value Exemption Exemption Tax Purpose Full Value Estimate

PROPERTY TAX Taxing Purpose	ŒS	Total Tax Levy	% Change From <u>Prior Year</u>	Taxable Assessed Value or Units	Rates per \$1000 or per Unit	Tax Amount
County Tax - 2014		974,852	6.0	214,200.00	8.311893	1,780.41
Medicaid		572,071	-1.1	214,200.00	4.877657	1,044.79
Town Tax - 2014		470,669	0.5	214,200.00	4.008312	858.58
Arcade Fire	TOTAL	51,819	8.6	214,200.00	.610259	130.72
If 65 or over, and this is your primary residence, you may be eligible for a Sr. Citizen exemption. You must apply by 3/1.						

Property description(s): 05	06 03 12	2 Trailers	Double Wide Home
PENALTY SCHEDULE	Penalty/Interest	Amount	Total Due
Due By: 01/31/2014	0.00	3,814.50	3,814.50
02/28/2014	38.15	3,814.50	3,852.65
03/31/2014	76.20	3 814 50	3 890 79

TOTAL TAXES DUE

\$3,814.50

Apply For Third Party Notification By: 12/15/2014

CHECK BOX [] AND RETURN ENTIRE BILL FOR RECEIPT

Bill No. 000064 2014 TOWN & COUNTY TAXES 044200 RECEIVER'S STUB 14.002-2-17 Town of: Freedom Pay By: 01/31/2014 **Bank Code** 0.00 3.814.50 3.814.50 School: Yorkshire/pioneer 02/28/2014 38.15 3,814.50 3,852.65 Property Address: 11125 Scotch Rd TOTAL TAXES DUE 03/31/2014 76.29 3,814.50 3,890.79 \$3,814.50

Barnetson William **Barnetson Tracey** 11125 Scotch Rd Freedom, NY 14065



* For Fiscal Year 01/01/2014 to 12/31/2014

* Warrant Date 12/11/2013

Bill No. Sequence No.

000065 61

Page No. 1 of 1

MAKE CHECKS PAYABLE TO:

Freedom Tax Collector 1188 Eagle Street POB 89 Sandusky, NY 14133

716-492-0961 ext 1

TO PAY IN PERSON

1188 Eagle St Mon 9:00AM-1PM Wed 1-4PM (Jan only)

Thurs 1-4PM (Jan only) & 6-9PM

Fri 9:00AM-1PM Sat 9:00AM - Noon

Barnett Dean C Barnett Roberta 11712 Sparks Rd Freedom, NY 14065

SWIS S/B/L ADDRESS & LEGAL DESCRIPTION & CK DIGIT

6.003-3-12 044200

Address: 11712 Sparks Rd

Town of: Freedom

School: Yorkshire/pioneer

NYS Tax & Finance School District Code:

210 - 1 Family Res Roll Sect. 1 3.41

Parcel Acreage: Account No.

Bank Code

CNTY 19,991,024 **Estimated State Aid:**

105,000

100.00

105,000

TOWN 101,000

PROPERTY TAXPAYER'S BILL OF RIGHTS

The Total Assessed Value of this property is:

The Uniform Percentage of Value used to establish assessments in your municipality was: The assessor estimates the Full Market Value of this property as of July 1, 2012 was:

If you feel your assessment is too high, you have the right to seek a reduction in the future. For further information, please talk to your assessor or go to www.cattco.org/real_property. Please note that the period for filing complaints on the above assessment has passed.

For more information, call your assessor at 716/492-0961

Value Tax Purpose Full Value Estimate Value Exemption Exemption Tax Purpose Full Value Estimate 1,380 COUNTY/TOWN Vet C/t 1,380

PROPERTY TAX	<u>ES</u>		% Change From	Taxable Assessed Value or Units	Rates per \$1000		
Taxing Purpose		Total Tax Levy	Prior Year		or per Unit	Tax Amount	
County Tax - 2014		974,852	6.0	103,620.00	8.311893	861.28	
Medicaid		572,071	-1.1	103,620.00	4.877657	505.42	
Town Tax - 2014		470,669	0.5	103,620.00	4.008312	415.34	
Arcade Fire	TOTAL	51,819	8.6	105,000.00	.610259	64.08	
If 65 or over, and this is your primary residence, you may be							
eligible for a Sr. Citizen exemption. You must apply by 3/1.							

Property description(s): 39 06 03

PENALTY SCHEDULE	Penaity/Interest	<u>Amount</u>	Total Due
Due By: 01/31/2014	0.00	1,846.12	1,846.12
02/28/2014	18.46	1,846.12	1,864.58
03/31/2014	36.92	1,846.12	1,883.04

TOTAL TAXES DUE

\$1,846.12

Apply For Third Party Notification By: 12/15/2014

CHECK BOX [] AND RETURN ENTIRE BILL FOR RECEIPT

Bill No. 2014 TOWN & COUNTY TAXES 000065 044200 RECEIVER'S STUB 6.003-3-12 Freedom Town of: Pay By: 01/31/2014 **Bank Code** 0.00 1.846.12 1.846.12 School: Yorkshire/pioneer 02/28/2014 18.46 1,846.12 1,864.58 Property Address: TOTAL TAXES DUE 11712 Sparks Rd 03/31/2014 36.92 1,846.12 1,883.04 \$1,846.12

Barnett Dean C Barnett Roberta 11712 Sparks Rd Freedom, NY 14065



* For Fiscal Year 01/01/2014 to 12/31/2014

* Warrant Date 12/11/2013

Bill No. Sequence No.

36.95

000066

Page No.

62 1 of 1

MAKE CHECKS PAYABLE TO:

Freedom Tax Collector 1188 Eagle Street POB 89 Sandusky, NY 14133

716-492-0961 ext 1

TO PAY IN PERSON

1188 Eagle St Mon 9:00AM-1PM Wed 1-4PM (Jan only)

Thurs 1-4PM (Jan only) & 6-9PM

Fri 9:00AM-1PM Sat 9:00AM - Noon

Baron Darin A 11713 North Rd Freedom, NY 14065

SWIS S/B/L ADDRESS & LEGAL DESCRIPTION & CK DIGIT

6.004-1-43.3 044200 Address: 11713 North Rd Town of: Freedom

School: Yorkshire/pioneer

NYS Tax & Finance School District Code:

85,000

100.00

85,000

260 - Seasonal res Roll Sect. 1

Parcel Acreage: Account No.

Bank Code

Estimated State Aid:

CNTY 19,991,024

TOWN 101,000

PROPERTY TAXPAYER'S BILL OF RIGHTS

The Total Assessed Value of this property is:

The Uniform Percentage of Value used to establish assessments in your municipality was:

The assessor estimates the Full Market Value of this property as of July 1, 2012 was:

If you feel your assessment is too high, you have the right to seek a reduction in the future. For further information, please talk to your assessor or go to www.cattco.org/real_property. Please note that the period for filing complaints on the above assessment has passed.

Value Tax Purpose Full Value Estimate Value Exemption Exemption Tax Purpose Full Value Estimate

PROPERTY TAX	<u>ES</u>		% Change From	Taxable Assessed Value or Units	Rates per \$1000	
Taxing Purpose		Total Tax Levy	Prior Year		or per Unit	Tax Amount
County Tax - 2014		974,852	6.0	85,000.00	8.311893	706.51
Medicaid		572,071	-1.1	85,000.00	4.877657	414.60
Town Tax - 2014		470,669	0.5	85,000.00	4.008312	340.71
School Relevy						1,289.26
Arcade Fire	TOTAL	51,819	8.6	85,000.00	.610259	51.87
If 65 or over, and the	nis is your prima	ry residence, you may be				
eligible for a Sr. Ci	tizen exemption.	You must apply by 3/1.				

Property description(s): 15 06 03 Ff 356.20

Freedom

Yorkshire/pioneer

11713 North Rd

For more information, call your assessor at 716/492-0961

PENALTY SCHEDULE Penalty/Interest Amount **Total Due** Due By: 01/31/2014 0.00 2,802.95 2,802,95 02/28/2014 2,802.95 2,830.98 28.03 03/31/2014 56.06 2,802.95 2,859.01

TOTAL TAXES DUE

28.03

56.06

\$2,802.95

Apply For Third Party Notification By: 12/15/2014

CHECK BOX [] AND RETURN ENTIRE BILL FOR RECEIPT

2014 TOWN & COUNTY TAXES RECEIVER'S STUB

Pay By: 01/31/2014 0.00

02/28/2014

03/31/2014

2,802,95 2,802.95 2,802.95

Bill No. 044200 6.004-1-43.3

000066

Bank Code

2,802,95 2,830.98 TOTAL TAXES DUE

2,859.01

\$2,802.95

Baron Darin A 11713 North Rd Freedom, NY 14065

Town of:

School:

Property Address:



* For Fiscal Year 01/01/2014 to 12/31/2014

* Warrant Date 12/11/2013

Bill No. Sequence No.

Page No.

MAKE CHECKS PAYABLE TO:

Freedom Tax Collector 1188 Eagle Street POB 89 Sandusky, NY 14133

716-492-0961 ext 1

TO PAY IN PERSON

1188 Eagle St Mon 9:00AM-1PM

Wed 1-4PM (Jan only)

Thurs 1-4PM (Jan only) & 6-9PM

Fri 9:00AM-1PM Sat 9:00AM - Noon

Barren Michael 350 Northrup RD Elma, NY 14059 SWIS S/B/L ADDRESS & LEGAL DESCRIPTION & CK DIGIT

044200 6.003-4-16.1

Address: Sunrise / Beaver Ln

Town of: Freedom

School: Yorkshire/pioneer

NYS Tax & Finance School District Code:

6,200

6,200

100.00

314 - Rural vac<10 **Roll Sect.** 1

Parcel Acreage: Account No. 0781

Account No. 0/81

Bank Code

Estimated State Aid: CNTY 19,991,024

1.10

TOWN 101,000

PROPERTY TAXPAYER'S BILL OF RIGHTS

The Total Assessed Value of this property is:

The Uniform Percentage of Value used to establish assessments in your municipality was:

The assessor estimates the Full Market Value of this property as of July 1, 2012 was:

If you feel your assessment is too high, you have the right to seek a reduction in the future. For further information, please talk to your assessor or go to www.cattco.org/real_property. Please note that the period for filing complaints on the above assessment has passed.

Exemption Value Tax Purpose Full Value Estimate **Exemption** Value Tax Purpose Full Value Estimate

PROPERTY TAXES <u>Taxing Purpose</u>	Total Tax Levy	% Change From <u>Prior Year</u>	Taxable Assessed Value or Units	Rates per \$1000 or per Unit	Tax Amount	
County Tax - 2014	974,852	6.0	6,200.00	8.311893	51.53	
Medicaid	572,071	-1.1	6,200.00	4.877657	30.24	
Town Tax - 2014	470,669	0.5	6,200.00	4.008312	24.85	
Arcade Fire TOTAL	51,819	8.6	6,200.00	.610259	3.78	
If 65 or over, and this is your primary residence, you may be						
eligible for a Sr. Citizen exemption. You must apply by 3/1.						

Property description(s): 32 06 03 Roger Abell Sd Lot 11

For more information, call your assessor at 716/492-0961

PENALTY SCHEDULE	Penaity/Interest	<u>Amount</u>	Total Due
Due By: 01/31/2014	0.00	110.40	110.40
02/28/2014	1.10	110.40	111.50
03/31/2014	2.21	110.40	112.61

TOTAL TAXES DUE

\$110.40

Apply For Third Party Notification By: 12/15/2014

Taxes paid by _____CA CH

CHECK BOX [] AND RETURN ENTIRE BILL FOR RECEIPT

Bill No. 2014 TOWN & COUNTY TAXES 000067 044200 6.003-4-16.1 RECEIVER'S STUB Town of: Freedom 110.40 Bank Code Pay By: 01/31/2014 0.00 110.40 School: Yorkshire/pioneer 02/28/2014 1.10 110.40 111.50 Property Address: TOTAL TAXES DUE Sunrise / Beaver Ln 03/31/2014 2.21 110.40 112.61 \$110.40

Barren Michael 350 Northrup RD Elma, NY 14059



* For Fiscal Year 01/01/2014 to 12/31/2014

* Warrant Date 12/11/2013

Bill No. Sequence No.

000068 65 1 of 1

Page No.

MAKE CHECKS PAYABLE TO:

Freedom Tax Collector

Sandusky, NY 14133

716-492-0961 ext 1

1188 Eagle Street POB 89

TO PAY IN PERSON

Wed 1-4PM (Jan only)

Fri 9:00AM-1PM

Sat 9:00AM - Noon

1188 Eagle St Mon 9:00AM-1PM

Thurs 1-4PM (Jan only) & 6-9PM

SWIS S/B/L ADDRESS & LEGAL DESCRIPTION & CK DIGIT 044200 14.001-1-10

Address: 1543 Cheney Rd

Town of: Freedom

School: Yorkshire/pioneer

NYS Tax & Finance School District Code:

32,500

100.00

32.500

271 - Mfg housings Roll Sect. 1

Parcel Acreage: Account No.

Bank Code

CNTY 19,991,024 **Estimated State Aid:**

1.21

TOWN 101,000

PROPERTY TAXPAYER'S BILL OF RIGHTS

Barrier Henry

Freedom, NY 14065

Box 211 1543 Cheney Rd

The Total Assessed Value of this property is:

The Uniform Percentage of Value used to establish assessments in your municipality was: The assessor estimates the Full Market Value of this property as of July 1, 2012 was:

If you feel your assessment is too high, you have the right to seek a reduction in the future. For further information, please talk to your assessor or go to www.cattco.org/real_property. Please note that the period for filing complaints

on the above assessment has passed. Value Tax Purpose

_	on the above abbed	,,,,,,,,,,,,,,,,,,,,,,,,,,,,,,,,,,,,,,,	is pussed.					
_	Exemption	Value	Tax Purpose	Full Value Estimate	<u>Exemption</u>	Value	Tax Purpose	Full Value Estimate

PROPERTY TAX Taxing Purpose	ES	<u>Total Tax Levy</u>	% Change From <u>Prior Year</u>	Taxable Assessed Value or Units	Rates per \$1000 or per Unit	Tax Amount	
County Tax - 2014		974,852	6.0	32,500.00	8.311893	270.14	
Medicaid		572,071	-1.1	32,500.00	4.877657	158.52	
Town Tax - 2014		470,669	0.5	32,500.00	4.008312	130.27	
Arcade Fire	TOTAL	51,819	8.6	32,500.00	.610259	19.83	
If 65 or over, and this is your primary residence, you may be							
eligible for a Sr. Cit	izen exemption	You must apply by 3/1.					
For more information	For more information, call your assessor at 716/492-0961						

Property description(s): 06 06 04

renaity/interest	Amount	1 otal Due	
0.00	578.76	578.76	T
5.79	578.76	584.55	
11.58	578.76	590.34	
	0.00 5.79	0.00 578.76 5.79 578.76	0.00 578.76 578.76 5.79 578.76 584.55

TOTAL TAXES DUE

\$578.76

Apply For Third Party Notification By: 12/15/2014

CHECK BOX [] AND RETURN ENTIRE BILL FOR RECEIPT

Bill No. 000068 2014 TOWN & COUNTY TAXES 044200 14.001-1-10 RECEIVER'S STUB Freedom Town of: 578.76 Bank Code Pay By: 01/31/2014 0.00 578.76 School: Yorkshire/pioneer 02/28/2014 5.79 578.76 584.55 Property Address: 1543 Cheney Rd TOTAL TAXES DUE 03/31/2014 11.58 578.76 590.34 \$578.76

Barrier Henry Box 211 1543 Chenev Rd Freedom, NY 14065



* For Fiscal Year 01/01/2014 to 12/31/2014

* Warrant Date 12/11/2013

Bill No. Sequence No.

000069

Page No.

66 1 of 1

MAKE CHECKS PAYABLE TO:

Freedom Tax Collector 1188 Eagle Street POB 89 Sandusky, NY 14133

716-492-0961 ext 1

TO PAY IN PERSON

1188 Eagle St Mon 9:00AM-1PM Wed 1-4PM (Jan only)

Thurs 1-4PM (Jan only) & 6-9PM

Fri 9:00AM-1PM Sat 9:00AM - Noon

Bauer August H Bauer Wanda S 1808 Edmunds Rd Freedom, NY 14065

SWIS S/B/L ADDRESS & LEGAL DESCRIPTION & CK DIGIT

13.004-1-6.4 044200

Address: 1808 Edmunds Rd

Town of: Freedom

Yorkshire/pioneer School:

NYS Tax & Finance School District Code:

210 - 1 Family Res Roll Sect. 1

Parcel Acreage: 7.90

Account No.

Bank Code

CNTY 19,991,024 **Estimated State Aid:** 58,700

100.00

58,700

TOWN 101,000

PROPERTY TAXPAYER'S BILL OF RIGHTS

The Total Assessed Value of this property is:

For more information, call your assessor at 716/492-0961

The Uniform Percentage of Value used to establish assessments in your municipality was:

The assessor estimates the Full Market Value of this property as of July 1, 2012 was:

If you feel your assessment is too high, you have the right to seek a reduction in the future. For further information, please talk to your assessor or go to www.cattco.org/real_property. Please note that the period for filing complaints on the above assessment has passed.

Value Tax Purpose Full Value Estimate Value Exemption Exemption Tax Purpose Full Value Estimate

PROPERTY TAX	<u>ES</u>		% Change From	Taxable Assessed Value or Units	Rates per \$1000			
Taxing Purpose		Total Tax Levy	Prior Year		or per Unit	Tax Amount		
County Tax - 2014		974,852	6.0	58,700.00	8.311893	487.91		
Medicaid		572,071	-1.1	58,700.00	4.877657	286.32		
Town Tax - 2014		470,669	0.5	58,700.00	4.008312	235.29		
Arcade Fire	TOTAL	51,819	8.6	58,700.00	.610259	35.82		
If 65 or over, and th	is is your prima	ry residence, you may be						
eligible for a Sr. Cit	eligible for a Sr. Citizen exemption. You must apply by 3/1.							

Property description(s): 12/13 06 04

Penalty/Interest	<u>Amount</u>	Total Due
0.00	1,045.34	1,045.34
10.45	1,045.34	1,055.79
20.91	1,045.34	1,066.25
	0.00 10.45	0.00 1,045.34 10.45 1,045.34

TOTAL TAXES DUE

\$1,045.34

Apply For Third Party Notification By: 12/15/2014

CHECK BOX [] AND RETURN ENTIRE BILL FOR RECEIPT

Bill No. 000069 2014 TOWN & COUNTY TAXES 044200 13.004-1-6.4 RECEIVER'S STUB Town of: Freedom Pay By: 01/31/2014 **Bank Code** 0.00 1.045.34 1.045.34 School: Yorkshire/pioneer 02/28/2014 10.45 1,045.34 1,055.79 Property Address: 1808 Edmunds Rd TOTAL TAXES DUE 03/31/2014 20.91 1,045.34 1,066.25 \$1,045.34

Bauer August H Bauer Wanda S 1808 Edmunds Rd Freedom, NY 14065



* For Fiscal Year 01/01/2014 to 12/31/2014

* Warrant Date 12/11/2013

Bill No. Sequence No.

6.70

000070

67

Page No.

1 of 1

MAKE CHECKS PAYABLE TO:

Freedom Tax Collector 1188 Eagle Street POB 89 Sandusky, NY 14133

716-492-0961 ext 1

TO PAY IN PERSON

1188 Eagle St Mon 9:00AM-1PM Wed 1-4PM (Jan only)

Thurs 1-4PM (Jan only) & 6-9PM

Fri 9:00AM-1PM Sat 9:00AM - Noon

Beaudoin Norman Beaudoin Cecile P PO Box 204 Arcade, NY 14009

SWIS S/B/L ADDRESS & LEGAL DESCRIPTION & CK DIGIT

13.002-1-2.5 044200

Address: 11455 Bixby Hill Rd

Town of: Freedom

School: Yorkshire/pioneer

NYS Tax & Finance School District Code:

181.000

100.00

210 - 1 Family Res Roll Sect. 1

Parcel Acreage:

Account No.

Bank Code

Estimated State Aid:

CNTY 19,991,024

TOWN 101,000

PROPERTY TAXPAYER'S BILL OF RIGHTS

The Total Assessed Value of this property is:

The Uniform Percentage of Value used to establish assessments in your municipality was: The assessor estimates the Full Market Value of this property as of July 1, 2012 was:

181,000 If you feel your assessment is too high, you have the right to seek a reduction in the future. For further information, please talk to your assessor or go to www.cattco.org/real_property. Please note that the period for filing complaints

on the above assessment has passed.

For more information, call your assessor at 716/492-0961

Value Tax Purpose Full Value Estimate Value Exemption Exemption Tax Purpose Full Value Estimate

PROPERTY TAXE Taxing Purpose	<u>s</u>	Total Tax Levy	% Change From <u>Prior Year</u>	Taxable Assessed Value or Units	Rates per \$1000 or per Unit	Tax Amount	
County Tax - 2014		974,852	6.0	181,000.00	8.311893	1,504.45	
Medicaid		572,071	-1.1	181,000.00	4.877657	882.86	
Town Tax - 2014		470,669	0.5	181,000.00	4.008312	725.50	
Delevan Fire	TOTAL	9,000	0.0	181,000.00	.386094	69.88	
If 65 or over, and this is your primary residence, you may be							
eligible for a Sr. Citizen exemption. You must apply by 3/1.							

Property description(s): 30 06 04

PENALTY SCHEDULE	Penalty/Interest	<u>Amount</u>	Total Due
Due By: 01/31/2014	0.00	3,182.69	3,182.69
02/28/2014	31.83	3,182.69	3,214.52
03/31/2014	63.65	3,182.69	3,246.34

TOTAL TAXES DUE

\$3,182.69

Apply For Third Party Notification By: 12/15/2014

Freedom

Yorkshire/pioneer

11455 Bixby Hill Rd

CHECK BOX [] AND RETURN ENTIRE BILL FOR RECEIPT

2014 TOWN & COUNTY TAXES RECEIVER'S STUB

03/31/2014

Pay By: 01/31/2014 0.00 3.182.69 02/28/2014 31.83 3,182.69

63.65

3.182.69 3,214.52 3,182.69 3,246.34

Bill No. 000070 044200 13.002-1-2.5

Bank Code

TOTAL TAXES DUE

\$3,182.69

Beaudoin Norman Beaudoin Cecile P PO Box 204 Arcade, NY 14009

Property Address:

Town of:

School:



* For Fiscal Year 01/01/2014 to 12/31/2014

* Warrant Date 12/11/2013

Bill No. Sequence No.

000071

Page No.

MAKE CHECKS PAYABLE TO:

Freedom Tax Collector

Sandusky, NY 14133

716-492-0961 ext 1

1188 Eagle Street POB 89

TO PAY IN PERSON 1188 Eagle St Mon 9:00AM-1PM

Wed 1-4PM (Jan only)

Thurs 1-4PM (Jan only) & 6-9PM

Fri 9:00AM-1PM Sat 9:00AM - Noon

Beaudoin Norman

SWIS S/B/L ADDRESS & LEGAL DESCRIPTION & CK DIGIT

044200 13.002-1-2.6 Address: Bixby Hill Rd Town of: Freedom

School: Yorkshire/pioneer

NYS Tax & Finance School District Code:

23,200

322 - Rural vac>10 Roll Sect. 1

Parcel Acreage: Account No.

11.95

Bank Code

Estimated State Aid:

CNTY 19,991,024

TOWN 101,000

PROPERTY TAXPAYER'S BILL OF RIGHTS

PO Box 204 Arcade, NY 14009

The Total Assessed Value of this property is:

The Uniform Percentage of Value used to establish assessments in your municipality was: The assessor estimates the Full Market Value of this property as of July 1, 2012 was:

100.00 23,200

If you feel your assessment is too high, you have the right to seek a reduction in the future. For further information, please talk to your assessor or go to www.cattco.org/real_property. Please note that the period for filing complaints

on the above assessment has passed.

For more information, call your assessor at 716/492-0961

Value Tax Purpose Full Value Estimate Value Exemption Exemption Tax Purpose Full Value Estimate

PROPERTY TAXE Taxing Purpose	E <u>S</u>	Total Tax Levy	% Change From <u>Prior Year</u>	Taxable Assessed Value or Units	Rates per \$1000 or per Unit	Tax Amount
County Tax - 2014		974,852	6.0	23,200.00	8.311893	192.84
Medicaid		572,071	-1.1	23,200.00	4.877657	113.16
Town Tax - 2014		470,669	0.5	23,200.00	4.008312	92.99
Delevan Fire	TOTAL	9,000	0.0	23,200.00	.386094	8.96
If 65 or over, and this is your primary residence, you may be						
eligible for a Sr. Citi	zen exemption.	You must apply by 3/1.				

Property description(s): 30 06 04 Ff 406.50

PENALTY SCHEDULE	Penalty/Interest	Amount	Total Due	
Due By: 01/31/2014	0.00	407.95	407.95	
02/28/2014	4.08	407.95	412.03	
03/31/2014	8.16	407.95	416.11	

TOTAL TAXES DUE

\$407.95

Apply For Third Party Notification By: 12/15/2014

CHECK BOX [] AND RETURN ENTIRE BILL FOR RECEIPT

Bill No. 000071 2014 TOWN & COUNTY TAXES 044200 13.002-1-2.6 RECEIVER'S STUB Freedom Town of: Pay By: 01/31/2014 Bank Code 0.00 407.95 407.95 School: Yorkshire/pioneer 02/28/2014 4.08 407.95 412.03 Property Address: Bixby Hill Rd TOTAL TAXES DUE 03/31/2014 407.95 416.11 8.16 \$407.95

Beaudoin Norman PO Box 204 Arcade, NY 14009



* For Fiscal Year 01/01/2014 to 12/31/2014

* Warrant Date 12/11/2013

Bill No. Sequence No.

5.10

Page No.

MAKE CHECKS PAYABLE TO:

Freedom Tax Collector 1188 Eagle Street POB 89 Sandusky, NY 14133

716-492-0961 ext 1

TO PAY IN PERSON

1188 Eagle St Mon 9:00AM-1PM

Wed 1-4PM (Jan only)

Thurs 1-4PM (Jan only) & 6-9PM

Fri 9:00AM-1PM Sat 9:00AM - Noon

Beaudoin Scott J PO Box 204 Arcade, NY 14009

SWIS S/B/L ADDRESS & LEGAL DESCRIPTION & CK DIGIT

22.002-3-4.33 044200

Address: Cheeseman Hill Rd

Town of: Freedom

Yorkshire/pioneer School:

NYS Tax & Finance School District Code:

19,000

100.00

19,000

314 - Rural vac<10 Roll Sect. 1

Parcel Acreage: Account No.

Bank Code

Estimated State Aid:

CNTY 19,991,024

TOWN 101,000

PROPERTY TAXPAYER'S BILL OF RIGHTS

The Total Assessed Value of this property is:

The Uniform Percentage of Value used to establish assessments in your municipality was:

The assessor estimates the Full Market Value of this property as of July 1, 2012 was:

If you feel your assessment is too high, you have the right to seek a reduction in the future. For further information, please talk to your assessor or go to www.cattco.org/real_property. Please note that the period for filing complaints

on the above assessment has passed.

For more information, call your assessor at 716/492-0961

Value Tax Purpose Full Value Estimate Value Exemption Exemption Tax Purpose Full Value Estimate

PROPERTY TAXE Taxing Purpose	<u>ES</u>	Total Tax Levy	% Change From <u>Prior Year</u>	Taxable Assessed Value or Units	Rates per \$1000 or per Unit	Tax Amount
County Tax - 2014		974,852	6.0	19,000.00	8.311893	157.93
Medicaid		572,071	-1.1	19,000.00	4.877657	92.68
Town Tax - 2014		470,669	0.5	19,000.00	4.008312	76.16
Delevan Fire	TOTAL	9,000	0.0	19,000.00	.386094	7.34
If 65 or over, and the	is is your prima	ry residence, you may be				
eligible for a Sr. Citi	izen exemption.	You must apply by 3/1.				

Property description(s): 10 06 04

PENALTY SCHEDULE	renaity/interest	Amount	1 otal Due
Due By: 01/31/2014	0.00	334.11	334.11
02/28/2014	3.34	334.11	337.45
03/31/2014	6.68	334.11	340.79

TOTAL TAXES DUE

\$334.11

Apply For Third Party Notification By: 12/15/2014

CHECK BOX [] AND RETURN ENTIRE BILL FOR RECEIPT

Bill No. 000072 2014 TOWN & COUNTY TAXES 044200 22.002-3-4.33 RECEIVER'S STUB Town of: Freedom Pay By: 01/31/2014 **Bank Code** 0.00 334.11 334.11 School: Yorkshire/pioneer 02/28/2014 3.34 334.11 337.45 Property Address: TOTAL TAXES DUE Cheeseman Hill Rd 340.79 03/31/2014 334.11 6.68 \$334.11

Beaudoin Scott J PO Box 204 Arcade, NY 14009



* For Fiscal Year 01/01/2014 to 12/31/2014

* Warrant Date 12/11/2013

Bill No. Sequence No.

000073 70

Page No.

1 of 1

MAKE CHECKS PAYABLE TO:

Freedom Tax Collector 1188 Eagle Street POB 89 Sandusky, NY 14133

716-492-0961 ext 1

TO PAY IN PERSON

1188 Eagle St Mon 9:00AM-1PM

Wed 1-4PM (Jan only)

Thurs 1-4PM (Jan only) & 6-9PM

Fri 9:00AM-1PM Sat 9:00AM - Noon

Beaver Lake Assoc Inc 115 Kenton Pl Hamburg, NY 14075

SWIS S/B/L ADDRESS & LEGAL DESCRIPTION & CK DIGIT

22.002-3-4.8 044200

Address: 10251 Maple Grove Rd

Town of: Freedom

School: Yorkshire/pioneer

NYS Tax & Finance School District Code:

322 - Rural vac>10 Roll Sect. 1

27.24

Parcel Acreage:

Account No. 1294

Bank Code

CNTY 19,991,024 **Estimated State Aid:** 38,400

TOWN 101,000

PROPERTY TAXPAYER'S BILL OF RIGHTS The Total Assessed Value of this property is:

The Uniform Percentage of Value used to establish assessments in your municipality was: 100.00 The assessor estimates the Full Market Value of this property as of July 1, 2012 was: 38,400

If you feel your assessment is too high, you have the right to seek a reduction in the future. For further information, please talk to your assessor or go to www.cattco.org/real_property. Please note that the period for filing complaints on the above assessment has passed.

For more information, call your assessor at 716/492-0961

Value Tax Purpose Full Value Estimate Value Exemption Exemption Tax Purpose Full Value Estimate

PROPERTY TAXES Taxing Purpose	<u>S</u>	Total Tax Levy	% Change From <u>Prior Year</u>	Taxable Assessed Value or Units	Rates per \$1000 or per Unit	Tax Amount	
County Tax - 2014		974,852	6.0	38,400.00	8.311893	319.18	
Medicaid		572,071	-1.1	38,400.00	4.877657	187.30	
Town Tax - 2014		470,669	0.5	38,400.00	4.008312	153.92	
Famersville Fire	TOTAL	20,463	15.3	38,400.00	1.016363	39.03	
If 65 or over, and this is your primary residence, you may be eligible for a Sr. Citizen exemption. You must apply by 3/1.							

Property description(s): 01/02 06 04

Penalty/Interest	<u>Amount</u>	Total Due
0.00	699.43	699.43
6.99	699.43	706.42
13.99	699.43	713.42
	0.00 6.99	0.00 699.43 6.99 699.43

TOTAL TAXES DUE

\$699,43

Apply For Third Party Notification By: 12/15/2014

CHECK BOX [] AND RETURN ENTIRE BILL FOR RECEIPT

Bill No. 000073 2014 TOWN & COUNTY TAXES 044200 22.002-3-4.8 RECEIVER'S STUB Freedom Town of: 699.43 Bank Code Pay By: 01/31/2014 0.00 699.43 School: Yorkshire/pioneer 02/28/2014 6.99 699.43 706.42 Property Address: TOTAL TAXES DUE 10251 Maple Grove Rd 03/31/2014 13.99 699.43 713.42 \$699.43

Beaver Lake Assoc Inc 115 Kenton Pl Hamburg, NY 14075



* For Fiscal Year 01/01/2014 to 12/31/2014

* Warrant Date 12/11/2013

Bill No. Sequence No.

5.10

000074

Page No.

71 1 of 1

MAKE CHECKS PAYABLE TO:

Freedom Tax Collector 1188 Eagle Street POB 89 Sandusky, NY 14133

716-492-0961 ext 1

TO PAY IN PERSON

1188 Eagle St Mon 9:00AM-1PM Wed 1-4PM (Jan only)

Thurs 1-4PM (Jan only) & 6-9PM

Fri 9:00AM-1PM Sat 9:00AM - Noon

Beaver Lake Assoc Inc 115 Kenton Pl Hamburg, NY 14075

SWIS S/B/L ADDRESS & LEGAL DESCRIPTION & CK DIGIT

22.002-3-4.16 044200

Address: Maple Grove Rd

Town of: Freedom

School: Yorkshire/pioneer

NYS Tax & Finance School District Code:

19,000

100.00

19,000

314 - Rural vac<10 Roll Sect. 1

Parcel Acreage:

Account No.

Bank Code

Estimated State Aid:

CNTY 19,991,024

TOWN 101,000

PROPERTY TAXPAYER'S BILL OF RIGHTS

The Total Assessed Value of this property is:

The Uniform Percentage of Value used to establish assessments in your municipality was:

The assessor estimates the Full Market Value of this property as of July 1, 2012 was:

If you feel your assessment is too high, you have the right to seek a reduction in the future. For further information, please talk to your assessor or go to www.cattco.org/real_property. Please note that the period for filing complaints

on the above assessment has passed.

Exemption	Value	Tax Purpose	Full Value Estimate	Exemption	Value	Tax Purpose	Full Value Estimate
Exchiption	v aruc	Tux Turpose	I dii value Estillate	Excliption	v aruc	Tax Turpose	Tull value Estillate

PROPERTY TAXES <u>Taxing Purpose</u>	Total Tax Levy	% Change From <u>Prior Year</u>	Taxable Assessed Value or Units	Rates per \$1000 or per Unit	Tax Amount	
County Tax - 2014	974,852	6.0	19,000.00	8.311893	157.93	
Medicaid	572,071	-1.1	19,000.00	4.877657	92.68	
Town Tax - 2014	470,669	0.5	19,000.00	4.008312	76.16	
Famersville Fire TOTAL	20,463	15.3	19,000.00	1.016363	19.31	
If 65 or over, and this is your primary residence, you may be						
eligible for a Sr. Citizen exemp	otion. You must apply by 3/1.					
For more information, call you	r assessor at 716/492-0961					

Property description(s): 01/02 06 04

PENALTY SCHEDULE	Penaity/Interest	<u>Amount</u>	Total Due
Due By: 01/31/2014	0.00	346.08	346.08
02/28/2014	3.46	346.08	349.54
03/31/2014	6.92	346.08	353.00

TOTAL TAXES DUE

\$346.08

Apply For Third Party Notification By: 12/15/2014

CHECK BOX [] AND RETURN ENTIRE BILL FOR RECEIPT

2014 TOWN & COUNTY TAXES RECEIVER'S STUB

Pay By: 01/31/2014 0.00 346.08 346.08 02/28/2014 3.46 346.08 349.54 03/31/2014 6.92 346.08 353.00

TOTAL TAXES DUE

044200 22.002-3-4.16

Bill No.

Bank Code

\$346.08

000074

Beaver Lake Assoc Inc 115 Kenton Pl Hamburg, NY 14075

Freedom

Yorkshire/pioneer

Maple Grove Rd

Town of:

School:

Property Address:



* For Fiscal Year 01/01/2014 to 12/31/2014

* Warrant Date 12/11/2013

Bill No. Sequence No.

4.10

000075

Page No.

72 1 of 1

MAKE CHECKS PAYABLE TO:

Freedom Tax Collector 1188 Eagle Street POB 89 Sandusky, NY 14133

716-492-0961 ext 1

TO PAY IN PERSON

1188 Eagle St Mon 9:00AM-1PM

Wed 1-4PM (Jan only)

Thurs 1-4PM (Jan only) & 6-9PM

Fri 9:00AM-1PM Sat 9:00AM - Noon

Beaver Lake Assoc Inc 115 Kenton Pl Hamburg, NY 14075

SWIS S/B/L ADDRESS & LEGAL DESCRIPTION & CK DIGIT

22.002-3-4.25 044200

Address: Maple Grove Rd

Town of: Freedom

School: Yorkshire/pioneer

NYS Tax & Finance School District Code:

13.300

100.00

13.300

314 - Rural vac<10 Roll Sect. 1

Parcel Acreage: Account No.

Bank Code

Estimated State Aid:

CNTY 19,991,024

TOWN 101,000

PROPERTY TAXPAYER'S BILL OF RIGHTS

The Total Assessed Value of this property is:

The Uniform Percentage of Value used to establish assessments in your municipality was:

The assessor estimates the Full Market Value of this property as of July 1, 2012 was:

If you feel your assessment is too high, you have the right to seek a reduction in the future. For further information, please talk to your assessor or go to www.cattco.org/real_property. Please note that the period for filing complaints

on the above assessment has passed.

For more information, call your assessor at 716/492-0961

Value Tax Purpose Full Value Estimate Value Exemption Exemption Tax Purpose Full Value Estimate

PROPERTY TAXES		% Change From	Taxable Assessed Value or Units	Rates per \$1000	
Taxing Purpose	Total Tax Levy	Prior Year		or per Unit	Tax Amount
County Tax - 2014	974,852	6.0	13,300.00	8.311893	110.55
Medicaid	572,071	-1.1	13,300.00	4.877657	64.87
Town Tax - 2014	470,669	0.5	13,300.00	4.008312	53.31
Famersville Fire TOTAL	20,463	15.3	13,300.00	1.016363	13.52
If 65 or over, and this is your pr	imary residence, you may be				
eligible for a Sr. Citizen exemp	ion. You must apply by 3/1.				

Property description(s): 01/02 06 04

PENALTY SCHEDULE	Penaity/Interest	<u>Amount</u>	Total Due
Due By: 01/31/2014	0.00	242.25	242.25
02/28/2014	2.42	242.25	244.67
03/31/2014	4.85	242.25	247.10

TOTAL TAXES DUE

4.85

\$242.25

\$242.25

Apply For Third Party Notification By: 12/15/2014

CHECK BOX [] AND RETURN ENTIRE BILL FOR RECEIPT

Bill No. 2014 TOWN & COUNTY TAXES 000075 044200 22.002-3-4.25 RECEIVER'S STUB Freedom Town of: Pay By: 01/31/2014 Bank Code 0.00 242.25 242.25 School: Yorkshire/pioneer 02/28/2014 2.42 242.25 244.67 Property Address: TOTAL TAXES DUE Maple Grove Rd 247.10

03/31/2014

Beaver Lake Assoc Inc 115 Kenton Pl Hamburg, NY 14075



242.25

* For Fiscal Year 01/01/2014 to 12/31/2014

* Warrant Date 12/11/2013

Bill No. Sequence No.

000076 73

Page No.

1 of 1

MAKE CHECKS PAYABLE TO:

Freedom Tax Collector 1188 Eagle Street POB 89 Sandusky, NY 14133

716-492-0961 ext 1

TO PAY IN PERSON

1188 Eagle St Mon 9:00AM-1PM Wed 1-4PM (Jan only)

Thurs 1-4PM (Jan only) & 6-9PM

Fri 9:00AM-1PM Sat 9:00AM - Noon

Bechdel William R 11489 Mutton Hollow Rd Arcade, NY 14009

SWIS S/B/L ADDRESS & LEGAL DESCRIPTION & CK DIGIT

14.005-1-59 044200

Address: 11489 Mutton Hollow Rd

Town of: Freedom

School: Yorkshire/pioneer

NYS Tax & Finance School District Code:

210 - 1 Family Res Roll Sect. 1 **Parcel Dimensions:** 200.00 X 200.00

Account No.

Bank Code

Estimated State Aid:

CNTY 19,991,024

TOWN 101,000

PROPERTY TAXPAYER'S BILL OF RIGHTS

The Total Assessed Value of this property is:

84,900 The Uniform Percentage of Value used to establish assessments in your municipality was: 100.00 The assessor estimates the Full Market Value of this property as of July 1, 2012 was: 84,900

If you feel your assessment is too high, you have the right to seek a reduction in the future. For further information, please talk to your assessor or go to www.cattco.org/real_property. Please note that the period for filing complaints

on the above assessment has passed.

For more information, call your assessor at 716/492-0961

Exemption	<u>Value</u>	Tax Purpose	Full Value Estimate	Exemption	Value	Tax Purpose	Full Value Estimate
------------------	--------------	-------------	---------------------	------------------	-------	-------------	---------------------

PROPERTY TAXI Taxing Purpose	E <u>S</u>	<u>Total Tax Levy</u>	% Change From <u>Prior Year</u>	Taxable Assessed Value or Units	Rates per \$1000 or per Unit	Tax Amount	
County Tax - 2014		974,852	6.0	84,900.00	8.311893	705.68	
Medicaid		572,071	-1.1	84,900.00	4.877657	414.11	
Town Tax - 2014		470,669	0.5	84,900.00	4.008312	340.31	
Arcade Fire	TOTAL	51,819	8.6	84,900.00	.610259	51.81	
Light	TOTAL	2,500	0.0	84,900.00	.245637	20.85	
If 65 or over, and this is your primary residence, you may be							
eligible for a Sr. Citizen exemption. You must apply by 3/1.							

Property description(s): 38 06 03

PENALTY SCHEDULE	renaity/interest	Amount	<u> 10tai Due</u>
Due By: 01/31/2014	0.00	1,532.76	1,532.76
02/28/2014	15.33	1,532.76	1,548.09
03/31/2014	30.66	1,532.76	1,563.42

TOTAL TAXES DUE

\$1,532.76

Apply For Third Party Notification By: 12/15/2014

CHECK BOX [] AND RETURN ENTIRE BILL FOR RECEIPT

Bill No. 000076 2014 TOWN & COUNTY TAXES 044200 RECEIVER'S STUB 14.005-1-59 Freedom Town of: Pay By: 01/31/2014 **Bank Code** 0.00 1,532,76 1,532,76 School: Yorkshire/pioneer 02/28/2014 15.33 1,532.76 1,548.09 Property Address: 11489 Mutton Hollow Rd TOTAL TAXES DUE 03/31/2014 30.66 1,532.76 1,563.42 \$1,532.76

Bechdel William R 11489 Mutton Hollow Rd Arcade, NY 14009



* For Fiscal Year 01/01/2014 to 12/31/2014

* Warrant Date 12/11/2013

Bill No. Sequence No.

1.30

000078 74

Page No.

1 of 1

MAKE CHECKS PAYABLE TO:

Freedom Tax Collector 1188 Eagle Street POB 89 Sandusky, NY 14133

716-492-0961 ext 1

TO PAY IN PERSON

1188 Eagle St Mon 9:00AM-1PM Wed 1-4PM (Jan only)

Thurs 1-4PM (Jan only) & 6-9PM

Fri 9:00AM-1PM Sat 9:00AM - Noon

Becker Randy A Becker Donna E 10362 Blue St Delevn, NY 14042

SWIS S/B/L ADDRESS & LEGAL DESCRIPTION & CK DIGIT

23.001-1-3.2 044200 Address: 10362 Blue St Town of: Freedom

Yorkshire/pioneer School:

NYS Tax & Finance School District Code:

141,600

100.00

141,600

210 - 1 Family Res Roll Sect. 1

Parcel Acreage:

Account No.

Estimated State Aid:

Bank Code

CNTY 19,991,024

TOWN 101,000

PROPERTY TAXPAYER'S BILL OF RIGHTS

The Total Assessed Value of this property is:

The Uniform Percentage of Value used to establish assessments in your municipality was:

The assessor estimates the Full Market Value of this property as of July 1, 2012 was: If you feel your assessment is too high, you have the right to seek a reduction in the future. For further information, please talk to your assessor or go to www.cattco.org/real_property. Please note that the period for filing complaints

on the above assessment has passed.

For more information, call your assessor at 716/492-0961

Value Tax Purpose Full Value Estimate Value Exemption Exemption Tax Purpose Full Value Estimate

PROPERTY TAXES Taxing Purpose	Total Tax Levy	% Change From <u>Prior Year</u>	Taxable Assessed Value or Units	Rates per \$1000 or per Unit	Tax Amount		
County Tax - 2014	974,852	6.0	141,600.00	8.311893	1,176.96		
Medicaid	572,071	-1.1	141,600.00	4.877657	690.68		
Town Tax - 2014	470,669	0.5	141,600.00	4.008312	567.58		
Famersville Fire TOTAL	20,463	15.3	141,600.00	1.016363	143.92		
If 65 or over, and this is your primary residence, you may be							
eligible for a Sr. Citizen exemption. You must apply by 3/1.							

Property description(s): 34 06 03

Penalty/Interest	Amount	<u> 1 otal Due</u>
0.00	2,579.14	2,579.14
25.79	2,579.14	2,604.93
51.58	2,579.14	2,630.72
	0.00 25.79	0.00 2,579.14 25.79 2,579.14

TOTAL TAXES DUE

\$2,579.14

000078

\$2,579.14

Apply For Third Party Notification By: 12/15/2014

CHECK BOX [] AND RETURN ENTIRE BILL FOR RECEIPT

Bill No. 2014 TOWN & COUNTY TAXES 044200 23.001-1-3.2 RECEIVER'S STUB Town of: Freedom Pay By: 01/31/2014 **Bank Code** 0.00 2,579.14 2,579.14 School: Yorkshire/pioneer 02/28/2014 25.79 2,579.14 2,604.93 Property Address: 10362 Blue St TOTAL TAXES DUE 03/31/2014 51.58 2,579.14 2,630.72

Becker Randy A Becker Donna E 10362 Blue St Delevn, NY 14042



* For Fiscal Year 01/01/2014 to 12/31/2014

* Warrant Date 12/11/2013

Bill No. Sequence No.

000079 75

Page No. 1 of 1

MAKE CHECKS PAYABLE TO:

Freedom Tax Collector 1188 Eagle Street POB 89 Sandusky, NY 14133

716-492-0961 ext 1

TO PAY IN PERSON 1188 Eagle St Mon 9:00AM-1PM

Wed 1-4PM (Jan only)

Thurs 1-4PM (Jan only) & 6-9PM

Fri 9:00AM-1PM Sat 9:00AM - Noon

Bedell Shawn

10345 Marble Springs Rd Delevan, NY 14042

SWIS S/B/L ADDRESS & LEGAL DESCRIPTION & CK DIGIT

22.002-1-9 044200

Address: 10345 Marble Springs Rd

Town of: Freedom

School: Yorkshire/pioneer

NYS Tax & Finance School District Code:

210 - 1 Family Res Roll Sect. 1

Parcel Dimensions: 122.40 X 195.00

78,100

100.00

78,100

Account No. 0224

Bank Code

Estimated State Aid:

CNTY 19,991,024

TOWN 101,000

PROPERTY TAXPAYER'S BILL OF RIGHTS

The Total Assessed Value of this property is:

The Uniform Percentage of Value used to establish assessments in your municipality was: The assessor estimates the Full Market Value of this property as of July 1, 2012 was:

If you feel your assessment is too high, you have the right to seek a reduction in the future. For further information, please talk to your assessor or go to www.cattco.org/real_property. Please note that the period for filing complaints on the above assessment has passed.

Value Tax Purpose Full Value Estimate Value Exemption Exemption Tax Purpose Full Value Estimate

PROPERTY TAXES <u>Taxing Purpose</u>	Total Tax Levy	% Change From <u>Prior Year</u>	Taxable Assessed Value or Units	Rates per \$1000 or per Unit	Tax Amount
County Tax - 2014	974,852	6.0	78,100.00	8.311893	649.16
Medicaid	572,071	-1.1	78,100.00	4.877657	380.95
Town Tax - 2014	470,669	0.5	78,100.00	4.008312	313.05
School Relevy					736.61
Delevan Fire TOT	AL 9,000	0.0	78,100.00	.386094	30.15
If 65 or over, and this is you	r primary residence, you may be				

eligible for a Sr. Citizen exemption. You must apply by 3/1. For more information, call your assessor at 716/492-0961 Taxes from one or more prior levies remain due and owing as of

12/10/12. For payment information contact the County Treasurers

Office at 716/701-3296 or 716/938-2290.

CONTINUED FAILURE TO PAY ALL OF THE TAXES LEVIED AGAINST THE

PROPERTY WILL RESULT IN THE LOSS OF YOUR PROPERTY.

Property description(s): 18 06 04

Penalty/Interest	<u>Amount</u>	Total Due
0.00	2,109.92	2,109.92
21.10	2,109.92	2,131.02
42.20	2,109.92	2,152.12
	0.00 21.10	0.00 2,109.92 21.10 2,109.92

TOTAL TAXES DUE

\$2,109.92

Apply For Third Party Notification By: 12/15/2014

CHECK BOX [] AND RETURN ENTIRE BILL FOR RECEIPT

2014 TOWN & COUNTY TAXES RECEIVER'S STUB

Pay By: 01/31/2014

02/28/2014 03/31/2014

0.00 2.109.92 21.10 2,109.92 42.20 2,109.92

2.109.92 2,131.02 2,152.12

Bill No. 000079 044200 22.002-1-9

Bank Code

TOTAL TAXES DUE \$2,109.92

** Prior Taxes Due **

Bedell Shawn 10345 Marble Springs Rd Delevan, NY 14042

Town of:

School:

Property Address:

Freedom

Yorkshire/pioneer

10345 Marble Springs Rd



* For Fiscal Year 01/01/2014 to 12/31/2014

* Warrant Date 12/11/2013

Bill No. Sequence No.

000080

Page No.

76

1 of 1

MAKE CHECKS PAYABLE TO:

Freedom Tax Collector 1188 Eagle Street POB 89 Sandusky, NY 14133

716-492-0961 ext 1

TO PAY IN PERSON 1188 Eagle St Mon 9:00AM-1PM

Wed 1-4PM (Jan only)

Thurs 1-4PM (Jan only) & 6-9PM

Fri 9:00AM-1PM Sat 9:00AM - Noon

School: Yorkshire/pioneer NYS Tax & Finance School District Code:

SWIS S/B/L ADDRESS & LEGAL DESCRIPTION & CK DIGIT

Brown School House Rd

Parcel Acreage: 20.95

13.004-1-5.4

Freedom

Account No.

Bank Code

044200

Address:

Town of:

CNTY 19,991,024

TOWN 101,000

Roll Sect. 1

322 - Rural vac>10

PROPERTY TAXPAYER'S BILL OF RIGHTS

Bednarek Paul S

6452 Hope Ln Lockport, NY 14094

Bednarek Lynn Living

The Total Assessed Value of this property is:

Estimated State Aid: 29,500

The Uniform Percentage of Value used to establish assessments in your municipality was: 100.00

The assessor estimates the Full Market Value of this property as of July 1, 2012 was: 29,500 If you feel your assessment is too high, you have the right to seek a reduction in the future. For further information, please talk to your assessor or go to www.cattco.org/real_property. Please note that the period for filing complaints

on the above assessment has passed. Value Tax Purpose Full Value Estimate Value Exemption Exemption Tax Purpose Full Value Estimate

PROPERTY TAXES Taxing Purpose	<u>!</u>	Total Tax Levy	% Change From Prior Year	Taxable Assessed Value or Units	Rates per \$1000 or per Unit	Tax Amount	
Tuning Tunpose		<u> </u>	11101 1001		or per come	<u> </u>	
County Tax - 2014		974,852	6.0	29,500.00	8.311893	245.20	
Medicaid		572,071	-1.1	29,500.00	4.877657	143.89	
Town Tax - 2014		470,669	0.5	29,500.00	4.008312	118.25	
Arcade Fire	TOTAL	51,819	8.6	29,500.00	.610259	18.00	
If 65 or over, and this is your primary residence, you may be							
eligible for a Sr. Citizen exemption. You must apply by 3/1.							
For more information, call your assessor at 716/492-0961							

Property description(s): 12/13 06 04 PENALTY SCHEDULE Penalty/Interest Amount **Total Due** Due By: 01/31/2014 0.00 525.34 525.34 02/28/2014 525.34 530.59 5.25 03/31/2014 10.51 525.34 535.85

TOTAL TAXES DUE

\$525.34

Apply For Third Party Notification By: 12/15/2014

CHECK BOX [] AND RETURN ENTIRE BILL FOR RECEIPT

Bill No. 000080 2014 TOWN & COUNTY TAXES 044200 13.004-1-5.4 RECEIVER'S STUB Town of: Freedom Pay By: 01/31/2014 **Bank Code** 0.00 525.34 525.34 School: Yorkshire/pioneer 02/28/2014 5.25 525.34 530.59 Property Address: TOTAL TAXES DUE Brown School House Rd 03/31/2014 10.51 525.34 535.85 \$525.34

Bednarek Paul S Bednarek Lynn Living 6452 Hope Ln Lockport, NY 14094



* For Fiscal Year 01/01/2014 to 12/31/2014

* Warrant Date 12/11/2013

Bill No. Sequence No.

000081 77 1 of 1

Page No.

MAKE CHECKS PAYABLE TO:

Freedom Tax Collector 1188 Eagle Street POB 89 Sandusky, NY 14133

716-492-0961 ext 1

TO PAY IN PERSON

1188 Eagle St Mon 9:00AM-1PM

Wed 1-4PM (Jan only)

Thurs 1-4PM (Jan only) & 6-9PM

Fri 9:00AM-1PM Sat 9:00AM - Noon

Beicke Edward Beicke Mark

Southern Tier Property Mang

11493 Broadway Alden, NY 14004 SWIS S/B/L ADDRESS & LEGAL DESCRIPTION & CK DIGIT

044200 22.002-3-4.27

Address: Maple Grove Rd

Town of: Freedom

School: Yorkshire/pioneer

NYS Tax & Finance School District Code:

8,500

8,500

100.00

314 - Rural vac<10 Roll Sect. 1

1.32

Parcel Acreage:

Account No.

Bank Code

CNTY 19,991,024 **Estimated State Aid:**

TOWN 101,000

PROPERTY TAXPAYER'S BILL OF RIGHTS

The Total Assessed Value of this property is:

The Uniform Percentage of Value used to establish assessments in your municipality was: The assessor estimates the Full Market Value of this property as of July 1, 2012 was:

If you feel your assessment is too high, you have the right to seek a reduction in the future. For further information, please talk to your assessor or go to www.cattco.org/real_property. Please note that the period for filing complaints

on the above assessment has passed. Value Tax Purpose

_	on the above abbed	,,,,,,,,,,,,,,,,,,,,,,,,,,,,,,,,,,,,,,,	is pussed.					
_	Exemption	Value	Tax Purpose	Full Value Estimate	<u>Exemption</u>	Value	Tax Purpose	Full Value Estimate

PROPERTY TAXI Taxing Purpose	<u>ES</u>	<u>Total Tax Levy</u>	% Change From <u>Prior Year</u>	Taxable Assessed Value or Units	Rates per \$1000 or per Unit	Tax Amount
County Tax - 2014		974,852	6.0	8,500.00	8.311893	70.65
Medicaid		572,071	-1.1	8,500.00	4.877657	41.46
Town Tax - 2014		470,669	0.5	8,500.00	4.008312	34.07
Famersville Fire	TOTAL	20,463	15.3	8,500.00	1.016363	8.64
If 65 or over, and this is your primary residence, you may be						
eligible for a Sr. Citizen exemption. You must apply by 3/1.						
For more information	n call vour ass	essor at 716/492-0961				

Property description(s): 01/02 06 04

Penaity/Interest	<u>Amount</u>	<u> 1 otai Due</u>
0.00	154.82	154.82
1.55	154.82	156.37
3.10	154.82	157.92
	0.00 1.55	0.00 154.82 1.55 154.82

TOTAL TAXES DUE

\$154.82

Apply For Third Party Notification By: 12/15/2014

CHECK BOX [] AND RETURN ENTIRE BILL FOR RECEIPT

Bill No. 000081 2014 TOWN & COUNTY TAXES 044200 22.002-3-4.27 RECEIVER'S STUB Town of: Freedom 154.82 Bank Code Pay By: 01/31/2014 0.00 154.82 School: Yorkshire/pioneer 02/28/2014 1.55 154.82 156.37 Property Address: Maple Grove Rd TOTAL TAXES DUE 03/31/2014 154.82 157.92 3.10 \$154.82

Beicke Edward Beicke Mark Southern Tier Property Mang 11493 Broadway Alden, NY 14004



* For Fiscal Year 01/01/2014 to 12/31/2014

* Warrant Date 12/11/2013

Bill No. Sequence No.

000082

Page No.

79 1 of 1

MAKE CHECKS PAYABLE TO:

Freedom Tax Collector 1188 Eagle Street POB 89 Sandusky, NY 14133

716-492-0961 ext 1

TO PAY IN PERSON

1188 Eagle St Mon 9:00AM-1PM Wed 1-4PM (Jan only)

Thurs 1-4PM (Jan only) & 6-9PM

Fri 9:00AM-1PM Sat 9:00AM - Noon

Beicke Scott 11493 Broadway St Alden, NY 14004

SWIS S/B/L ADDRESS & LEGAL DESCRIPTION & CK DIGIT

22.002-3-4.29 044200

Address: Maple Grove Rd

Town of: Freedom

School: Yorkshire/pioneer

NYS Tax & Finance School District Code:

314 - Rural vac<10 Roll Sect. 1

8,300

8,300

100.00

Parcel Acreage: Account No.

1.18

Bank Code

CNTY 19,991,024 **Estimated State Aid:**

TOWN 101,000

PROPERTY TAXPAYER'S BILL OF RIGHTS

The Total Assessed Value of this property is:

The Uniform Percentage of Value used to establish assessments in your municipality was:

The assessor estimates the Full Market Value of this property as of July 1, 2012 was:

If you feel your assessment is too high, you have the right to seek a reduction in the future. For further information, please talk to your assessor or go to www.cattco.org/real_property. Please note that the period for filing complaints on the above assessment has passed.

Value Tax Purpose Full Value Estimate Value Exemption Exemption Tax Purpose Full Value Estimate

PROPERTY TAXES Taxing Purpose		Total Tax Levy	% Change From Prior Year	Taxable Assessed Value or Units	Rates per \$1000 or per Unit	Tax Amount	
Taxing Turposc		Total Tax Levy	11101 Ital		or per cint	1 ax Amount	
County Tax - 2014		974,852	6.0	8,300.00	8.311893	68.99	
Medicaid		572,071	-1.1	8,300.00	4.877657	40.48	
Town Tax - 2014		470,669	0.5	8,300.00	4.008312	33.27	
Famersville Fire	TOTAL	20,463	15.3	8,300.00	1.016363	8.44	
If 65 or over, and this is your primary residence, you may be							
eligible for a Sr. Citizen exemption. You must apply by 3/1.							
For more information, call your assessor at 716/492-0961							

Property description(s): 01/02 06 04

Penaity/Interest	Amount	<u> 1 otal Due</u>
0.00	151.18	151.18
1.51	151.18	152.69
3.02	151.18	154.20
	0.00 1.51	0.00 151.18 1.51 151.18

TOTAL TAXES DUE

\$151.18

Apply For Third Party Notification By: 12/15/2014

CHECK BOX [] AND RETURN ENTIRE BILL FOR RECEIPT

Bill No. 000082 2014 TOWN & COUNTY TAXES 044200 22.002-3-4.29 RECEIVER'S STUB Town of: Freedom Pay By: 01/31/2014 Bank Code 0.00 151.18 151.18 School: Yorkshire/pioneer 02/28/2014 1.51 151.18 152.69 Property Address: TOTAL TAXES DUE Maple Grove Rd 151.18 03/31/2014 3.02 154.20 \$151.18

Beicke Scott 11493 Broadway St Alden, NY 14004



* For Fiscal Year 01/01/2014 to 12/31/2014

* Warrant Date 12/11/2013

Bill No. Sequence No.

1.25

Page No.

MAKE CHECKS PAYABLE TO:

Freedom Tax Collector 1188 Eagle Street POB 89 Sandusky, NY 14133

716-492-0961 ext 1

TO PAY IN PERSON

1188 Eagle St Mon 9:00AM-1PM Wed 1-4PM (Jan only)

Thurs 1-4PM (Jan only) & 6-9PM

Fri 9:00AM-1PM Sat 9:00AM - Noon

Beicke Scott 11493 Broadway St Alden, NY 14004

SWIS S/B/L ADDRESS & LEGAL DESCRIPTION & CK DIGIT

044200 22.002-3-4.30 Address: Maple Grove Rd

Town of: Freedom

School: Yorkshire/pioneer

NYS Tax & Finance School District Code:

314 - Rural vac<10 **Roll Sect.** 1

8,400

100.00

Parcel Acreage:

Account No. 1360

Bank Code

Estimated State Aid:

CNTY 19,991,024

TOWN 101,000

PROPERTY TAXPAYER'S BILL OF RIGHTS

The Total Assessed Value of this property is:

The **Uniform Percentage of Value** used to establish assessments in your municipality was: The assessor estimates the **Full Market Value** of this property **as of July 1, 2012 was:**

The assessor estimates the Full Market Value of this property as of July 1, 2012 was:

8,400

If you feel your assessment is too high, you have the right to seek a reduction in the future. For further information, please talk to your assessor or go to www.cattco.org/real_property. Please note that the period for filing complaints

on the above assessment has passed.

For more information, call your assessor at 716/492-0961

<u>Exemption</u> <u>Value Tax Purpose</u> <u>Full Value Estimate</u> <u>Exemption</u> <u>Value Tax Purpose</u> <u>Full Value Estimate</u>

PROPERTY TAXES			% Change From	Taxable Assessed Value or Units	Rates per \$1000		
Taxing Purpose		Total Tax Levy	Prior Year		or per Unit	Tax Amount	
County Tax - 2014		974,852	6.0	8,400.00	8.311893	69.82	
Medicaid		572,071	-1.1	8,400.00	4.877657	40.97	
Town Tax - 2014		470,669	0.5	8,400.00	4.008312	33.67	
Famersville Fire	TOTAL	20,463	15.3	8,400.00	1.016363	8.54	
If 65 or over, and this is your primary residence, you may be							
eligible for a Sr. Citizen exemption. You must apply by 3/1.							

Property description(s): 01/02 06 04

PENALTY SCHEDULE	Penaity/Interest	<u>Amount</u>	Total Due
Due By: 01/31/2014	0.00	153.00	153.00
02/28/2014	1.53	153.00	154.53
03/31/2014	3.06	153.00	156.06

TOTAL TAXES DUE

\$153.00

Apply For Third Party Notification By: 12/15/2014

Taxes paid by _____CA CH

CHECK BOX [] AND RETURN ENTIRE BILL FOR RECEIPT

Bill No. 000083 2014 TOWN & COUNTY TAXES 044200 22.002-3-4.30 RECEIVER'S STUB Town of: Freedom Pay By: 01/31/2014 **Bank Code** 0.00 153.00 153.00 School: Yorkshire/pioneer 02/28/2014 1.53 153.00 154.53 Property Address: TOTAL TAXES DUE Maple Grove Rd 03/31/2014 3.06 153.00 156.06 \$153.00

Beicke Scott 11493 Broadway St Alden, NY 14004



* For Fiscal Year 01/01/2014 to 12/31/2014

* Warrant Date 12/11/2013

Bill No. Sequence No.

000085 82

Page No.

1 of 1

MAKE CHECKS PAYABLE TO:

Freedom Tax Collector 1188 Eagle Street POB 89 Sandusky, NY 14133

716-492-0961 ext 1

TO PAY IN PERSON

1188 Eagle St Mon 9:00AM-1PM

Wed 1-4PM (Jan only)

Thurs 1-4PM (Jan only) & 6-9PM

Fri 9:00AM-1PM Sat 9:00AM - Noon

Bennett Donald G.

10396 Osmun Road Farmersville Station, NY 14060 SWIS S/B/L ADDRESS & LEGAL DESCRIPTION & CK DIGIT

14.004-1-18.12 044200

Address: East County Line Rd

Town of: Freedom

Cuba-Rush Cent School:

NYS Tax & Finance School District Code:

21,900

100.00

21,900

322 - Rural vac>10 Roll Sect. 1

Parcel Acreage: Account No.

20.62

Bank Code

Estimated State Aid:

CNTY 19,991,024

TOWN 101,000

PROPERTY TAXPAYER'S BILL OF RIGHTS

The Total Assessed Value of this property is:

The Uniform Percentage of Value used to establish assessments in your municipality was:

The assessor estimates the Full Market Value of this property as of July 1, 2012 was:

If you feel your assessment is too high, you have the right to seek a reduction in the future. For further information, please talk to your assessor or go to www.cattco.org/real_property. Please note that the period for filing complaints on the above assessment has passed.

Value Tax Purpose Full Value Estimate Value Exemption Exemption Tax Purpose Full Value Estimate

PROPERTY TAX Taxing Purpose	<u>ŒS</u>	Total Tax Levy	% Change From <u>Prior Year</u>	Taxable Assessed Value or Units	Rates per \$1000 or per Unit	Tax Amount	
County Tax - 2014		974,852	6.0	21,900.00	8.311893	182.03	
Medicaid		572,071	-1.1	21,900.00	4.877657	106.82	
Town Tax - 2014		470,669	0.5	21,900.00	4.008312	87.78	
School Relevy						376.65	
Arcade Fire	TOTAL	51,819	8.6	21,900.00	.610259	13.36	
If 65 or over, and t	his is your prima	ry residence, you may be					
eligible for a Sr. Ci	eligible for a Sr. Citizen exemption. You must apply by 3/1.						
For more informati	on, call your asso	essor at 716/492-0961					

PENALTY SCHEDULE	Penalty/Interest	Amount	Total Due	TOTAL TAVES DIE	\$766.64
Due By: 01/31/2014	0.00	766.64	766.64	TOTAL TAXES DUE	\$700.04
02/28/2014	7.67	766.64	774.31		
03/31/2014	15 33	766.64	781 07		

Apply For Third Party Notification By: 12/15/2014

CHECK BOX [] AND RETURN ENTIRE BILL FOR RECEIPT

East County Line Rd

2014 TOWN & COUNTY TAXES RECEIVER'S STUB Freedom Town of: School: Cuba-Rush Cent

Pay By: 01/31/2014 0.00 766.64 766.64 02/28/2014 7.67 766.64 03/31/2014 766.64 15.33

Bank Code 774.31 781.97

Bill No.

TOTAL TAXES DUE

044200 14.004-1-18.12

\$766.64

000085

Bennett Donald G. 10396 Osmun Road Farmersville Station.NY 14060

Property Address:



* For Fiscal Year 01/01/2014 to 12/31/2014

* Warrant Date 12/11/2013

Bill No. Sequence No.

17.00

000087

Page No.

83 1 of 1

MAKE CHECKS PAYABLE TO:

Freedom Tax Collector 1188 Eagle Street POB 89 Sandusky, NY 14133

716-492-0961 ext 1

TO PAY IN PERSON

1188 Eagle St Mon 9:00AM-1PM

Wed 1-4PM (Jan only)

Thurs 1-4PM (Jan only) & 6-9PM

Fri 9:00AM-1PM Sat 9:00AM - Noon

Benzel Garv C Jr PO Box 261 Arcade, NY 14009

PROPERTY TAXPAYER'S BILL OF RIGHTS

The Total Assessed Value of this property is:

For more information, call your assessor at 716/492-0961

SWIS S/B/L ADDRESS & LEGAL DESCRIPTION & CK DIGIT

14.001-1-1 044200

Address: 1741 Cheney Rd

Town of: Freedom

School: Yorkshire/pioneer

NYS Tax & Finance School District Code:

240 - Rural res Roll Sect. 1

Parcel Acreage: Account No. 0595

Bank Code

CNTY 19,991,024 **Estimated State Aid:**

TOWN 101,000 79,100

The Uniform Percentage of Value used to establish assessments in your municipality was: 100.00 The assessor estimates the Full Market Value of this property as of July 1, 2012 was: 79,100

If you feel your assessment is too high, you have the right to seek a reduction in the future. For further information, please talk to your assessor or go to www.cattco.org/real_property. Please note that the period for filing complaints on the above assessment has passed.

Value Tax Purpose Full Value Estimate Value Exemption Exemption Tax Purpose Full Value Estimate

PROPERTY TAX	<u>ES</u>		% Change From	Taxable Assessed Value or Units	Rates per \$1000			
Taxing Purpose		Total Tax Levy	Prior Year		or per Unit	Tax Amount		
County Tax - 2014		974,852	6.0	79,100.00	8.311893	657.47		
Medicaid		572,071	-1.1	79,100.00	4.877657	385.82		
Town Tax - 2014		470,669	0.5	79,100.00	4.008312	317.06		
Arcade Fire	TOTAL	51,819	8.6	79,100.00	.610259	48.27		
If 65 or over, and this is your primary residence, you may be								
eligible for a Sr. Ci	eligible for a Sr. Citizen exemption. You must apply by 3/1.							

Property description(s): 06 06 04

PENALTY SCHEDULE	Penalty/Interest	<u>Amount</u>	Total Due	TOTAL TAYER DIE
Due By: 01/31/2014	0.00	1,408.62	1,408.62	TOTAL TAXES DUE
02/28/2014	14.09	1,408.62	1,422.71	
03/31/2014	28.17	1.408.62	1.436.79	

\$1,408.62

Apply For Third Party Notification By: 12/15/2014

CHECK BOX [] AND RETURN ENTIRE BILL FOR RECEIPT

Bill No. 000087 2014 TOWN & COUNTY TAXES 044200 RECEIVER'S STUB 14.001-1-1 Town of: Freedom Pay By: 01/31/2014 **Bank Code** 0.00 1,408.62 1,408.62 School: Yorkshire/pioneer 02/28/2014 14.09 1,408.62 1,422.71 Property Address: 1741 Cheney Rd TOTAL TAXES DUE 03/31/2014 28.17 1,408.62 1,436.79 \$1,408.62

Benzel Gary C Jr PO Box 261 Arcade, NY 14009



* For Fiscal Year 01/01/2014 to 12/31/2014

* Warrant Date 12/11/2013

Bill No. Sequence No.

7.05

000088

Page No.

84

1 of 1

MAKE CHECKS PAYABLE TO:

Freedom Tax Collector 1188 Eagle Street POB 89 Sandusky, NY 14133

716-492-0961 ext 1

TO PAY IN PERSON

1188 Eagle St Mon 9:00AM-1PM

Wed 1-4PM (Jan only)

Thurs 1-4PM (Jan only) & 6-9PM

Fri 9:00AM-1PM Sat 9:00AM - Noon

Bernard David P Bernard Sherry M 328 Freedom Řd Freedom, NY 14065

SWIS S/B/L ADDRESS & LEGAL DESCRIPTION & CK DIGIT

14.002-2-31.1 044200

Address: 328 Freedom Rd

Town of: Freedom

Yorkshire/pioneer School:

NYS Tax & Finance School District Code:

210 - 1 Family Res Roll Sect. 1

Parcel Acreage: Account No.

Bank Code

CNTY 19,991,024 **Estimated State Aid:** 131.000

100.00

131.000

TOWN 101,000

PROPERTY TAXPAYER'S BILL OF RIGHTS

The Total Assessed Value of this property is:

The Uniform Percentage of Value used to establish assessments in your municipality was: The assessor estimates the Full Market Value of this property as of July 1, 2012 was:

If you feel your assessment is too high, you have the right to seek a reduction in the future. For further information, please talk to your assessor or go to www.cattco.org/real_property. Please note that the period for filing complaints

on the above assessment has passed.

Exemption	Value	Tax Purpose	Full Value Estimate	Exemption	Value	Tax Purpose	Full Value Estimate
Exchiption	v aruc	Tux Turpose	I dii value Estillate	Excliption	v aruc	Tax Turpose	Tull value Estillate

PROPERTY TAX Taxing Purpose	<u>ES</u>	<u>Total Tax Levy</u>	% Change From <u>Prior Year</u>	Taxable Assessed Value or Units	Rates per \$1000 or per Unit	Tax Amount		
County Tax - 2014		974,852	6.0	131,000.00	8.311893	1,088.86		
Medicaid		572,071	-1.1	131,000.00	4.877657	638.97		
Town Tax - 2014		470,669	0.5	131,000.00	4.008312	525.09		
Arcade Fire	TOTAL	51,819	8.6	131,000.00	.610259	79.94		
If 65 or over, and the	If 65 or over, and this is your primary residence, you may be							
eligible for a Sr. Ci	eligible for a Sr. Citizen exemption. You must apply by 3/1.							
For more information	on, call your asse	essor at 716/492-0961						

Property description(s): 13 06 03

Penaity/Interest	Amount	<u> 1 otal Due</u>	,
0.00	2,332.86	2,332.86	
23.33	2,332.86	2,356.19	
46.66	2,332.86	2,379.52	
	0.00 23.33	0.00 2,332.86 23.33 2,332.86	0.00 2,332.86 2,332.86 23.33 2,332.86 2,356.19

TOTAL TAXES DUE

\$2,332.86

Apply For Third Party Notification By: 12/15/2014

CHECK BOX [] AND RETURN ENTIRE BILL FOR RECEIPT

Bill No. 000088 2014 TOWN & COUNTY TAXES 044200 14.002-2-31.1 RECEIVER'S STUB Town of: Freedom Pay By: 01/31/2014 **Bank Code** 0.00 2,332.86 2,332.86 School: Yorkshire/pioneer 02/28/2014 23.33 2,332.86 2,356.19 Property Address: 328 Freedom Rd TOTAL TAXES DUE 03/31/2014 46.66 2,379.52 2.332.86 \$2,332.86

Bernard David P Bernard Sherry M 328 Freedom Rd Freedom, NY 14065



* For Fiscal Year 01/01/2014 to 12/31/2014

* Warrant Date 12/11/2013

Bill No. Sequence No.

4.35

Page No.

MAKE CHECKS PAYABLE TO:

Freedom Tax Collector 1188 Eagle Street POB 89 Sandusky, NY 14133

716-492-0961 ext 1

TO PAY IN PERSON

1188 Eagle St Mon 9:00AM-1PM

Wed 1-4PM (Jan only)

Thurs 1-4PM (Jan only) & 6-9PM

Fri 9:00AM-1PM Sat 9:00AM - Noon

Bernard David P Bernard Sherry M 328 Freedom Řd Freedom, NY 14065

SWIS S/B/L ADDRESS & LEGAL DESCRIPTION & CK DIGIT

14.002-2-32 044200

Address: 300 Freedom Rd

Town of: Freedom

Yorkshire/pioneer School:

NYS Tax & Finance School District Code:

68,200

100.00

312 - Vac w/imprv Roll Sect. 1

Parcel Acreage: Account No.

Bank Code

Estimated State Aid:

CNTY 19,991,024

TOWN 101,000

PROPERTY TAXPAYER'S BILL OF RIGHTS

The Total Assessed Value of this property is:

For more information, call your assessor at 716/492-0961

The Uniform Percentage of Value used to establish assessments in your municipality was:

The assessor estimates the Full Market Value of this property as of July 1, 2012 was:

68,200

If you feel your assessment is too high, you have the right to seek a reduction in the future. For further information, please talk to your assessor or go to www.cattco.org/real_property. Please note that the period for filing complaints on the above assessment has passed.

Value Tax Purpose Full Value Estimate Value Exemption Exemption Tax Purpose Full Value Estimate

PROPERTY TAXES Taxing Purpose	Total Tax Levy	% Change From <u>Prior Year</u>	Taxable Assessed Value or Units	Rates per \$1000 or per Unit	Tax Amount		
County Tax - 2014	974,852	6.0	68,200.00	8.311893	566.87		
Medicaid	572,071	-1.1	68,200.00	4.877657	332.66		
Town Tax - 2014	470,669	0.5	68,200.00	4.008312	273.37		
Arcade Fire TOTA	L 51,819	8.6	68,200.00	.610259	41.62		
If 65 or over, and this is your primary residence, you may be							
eligible for a Sr. Citizen exemption. You must apply by 3/1.							

Property description(s): 13 06 03

PENALTY SCHEDULE	Penaity/Interest	<u>Amount</u>	<u> 1 otal Due</u>
Due By: 01/31/2014	0.00	1,214.52	1,214.52
02/28/2014	12.15	1,214.52	1,226.67
03/31/2014	24.29	1,214.52	1,238.81

TOTAL TAXES DUE

\$1,214.52

\$1,214.52

Apply For Third Party Notification By: 12/15/2014

CHECK BOX [] AND RETURN ENTIRE BILL FOR RECEIPT

Bill No. 000089 2014 TOWN & COUNTY TAXES 044200 RECEIVER'S STUB 14.002-2-32 Town of: Freedom Pay By: 01/31/2014 **Bank Code** 0.00 1.214.52 1.214.52 School: Yorkshire/pioneer 02/28/2014 12.15 1,214.52 1,226.67 Property Address: 300 Freedom Rd TOTAL TAXES DUE 03/31/2014 24.29 1,214.52 1,238.81

Bernard David P Bernard Sherry M 328 Freedom Rd Freedom, NY 14065



* For Fiscal Year 01/01/2014 to 12/31/2014

Bill No. Sequence No.

000090 86

Page No. 1 of 1

* Warrant Date 12/11/2013

MAKE CHECKS PAYABLE TO:

Freedom Tax Collector 1188 Eagle Street POB 89 Sandusky, NY 14133

716-492-0961 ext 1

TO PAY IN PERSON

1188 Eagle St Mon 9:00AM-1PM Wed 1-4PM (Jan only)

Thurs 1-4PM (Jan only) & 6-9PM

Fri 9:00AM-1PM Sat 9:00AM - Noon

Besch James J Besch Tracy D 1000 Fawn Ln Arcade, NY 14009

SWIS S/B/L ADDRESS & LEGAL DESCRIPTION & CK DIGIT

6.003-4-22.2 044200 Address: 1000 Fawn Ln Town of: Freedom

Yorkshire/pioneer School:

NYS Tax & Finance School District Code:

41,200

100.00

41,200

210 - 1 Family Res Roll Sect. 1 2.20

Parcel Acreage: Account No.

Bank Code

Estimated State Aid:

CNTY 19,991,024

TOWN 101,000

PROPERTY TAXPAYER'S BILL OF RIGHTS

The Total Assessed Value of this property is:

The Uniform Percentage of Value used to establish assessments in your municipality was: The assessor estimates the Full Market Value of this property as of July 1, 2012 was:

If you feel your assessment is too high, you have the right to seek a reduction in the future. For further information, please talk to your assessor or go to www.cattco.org/real_property. Please note that the period for filing complaints on the above assessment has passed.

Value Tax Purpose Full Value Estimate Value Exemption Exemption Tax Purpose Full Value Estimate

PROPERTY TAXE Taxing Purpose	<u>ES</u>	Total Tax Levy	% Change From <u>Prior Year</u>	Taxable Assessed Value or Units	Rates per \$1000 or per Unit	Tax Amount		
County Tax - 2014		974,852	6.0	41,200.00	8.311893	342.45		
Medicaid		572,071	-1.1	41,200.00	4.877657	200.96		
Town Tax - 2014		470,669	0.5	41,200.00	4.008312	165.14		
Arcade Fire	TOTAL	51,819	8.6	41,200.00	.610259	25.14		
If 65 or over, and the	If 65 or over, and this is your primary residence, you may be							
eligible for a Sr. Citi	eligible for a Sr. Citizen exemption. You must apply by 3/1.							

Roger Abell Sub Div Property description(s): 32 06 03

For more information, call your assessor at 716/492-0961

renaity/interest	Amount	Total Due
0.00	733.69	733.69
7.34	733.69	741.03
14.67	733.69	748.36
	0.00 7.34	7.34 733.69

TOTAL TAXES DUE

\$733.69

Apply For Third Party Notification By: 12/15/2014

CHECK BOX [] AND RETURN ENTIRE BILL FOR RECEIPT

Bill No. 000090 2014 TOWN & COUNTY TAXES 044200 6.003-4-22.2 RECEIVER'S STUB Town of: Freedom Pay By: 01/31/2014 **Bank Code** 0.00 733.69 733.69 School: Yorkshire/pioneer 02/28/2014 7.34 733.69 741.03 Property Address: 1000 Fawn Ln TOTAL TAXES DUE 03/31/2014 14.67 748.36 733.69 \$733.69

Besch James J Besch Tracy D 1000 Fawn Ln Arcade, NY 14009



* For Fiscal Year 01/01/2014 to 12/31/2014

* Warrant Date 12/11/2013

Bill No. Sequence No.

000091

Page No.

88 1 of 1

MAKE CHECKS PAYABLE TO:

Freedom Tax Collector 1188 Eagle Street POB 89 Sandusky, NY 14133

716-492-0961 ext 1

TO PAY IN PERSON

1188 Eagle St Mon 9:00AM-1PM

Wed 1-4PM (Jan only)

Thurs 1-4PM (Jan only) & 6-9PM

Fri 9:00AM-1PM Sat 9:00AM - Noon

Moore Earl

10437 Galen Hill Rd Freedom, NY 14065

SWIS S/B/L ADDRESS & LEGAL DESCRIPTION & CK DIGIT

23.001-1-7.3 044200

Address: 10437 Galen Hill Road

Town of: Freedom

School: Yorkshire/pioneer

NYS Tax & Finance School District Code:

240 - Rural res Roll Sect. 1

Parcel Acreage: 42.45 Account No. 1511

Bank Code

CNTY 19,991,024 **Estimated State Aid:** 141.300

100.00

141.300

TOWN 101,000

PROPERTY TAXPAYER'S BILL OF RIGHTS

The Total Assessed Value of this property is:

The Uniform Percentage of Value used to establish assessments in your municipality was:

The assessor estimates the Full Market Value of this property as of July 1, 2012 was:

If you feel your assessment is too high, you have the right to seek a reduction in the future. For further information, please talk to your assessor or go to www.cattco.org/real_property. Please note that the period for filing complaints

on the above assessment has passed.

For more information, call your assessor at 716/492-0961

Value Tax Purpose Full Value Estimate Value Exemption Exemption Tax Purpose Full Value Estimate

PROPERTY TAXES Taxing Purpose	Total Tax Levy	% Change From <u>Prior Year</u>	Taxable Assessed Value or Units	Rates per \$1000 or per Unit	Tax Amount		
County Tax - 2014	974,852	6.0	141,300.00	8.311893	1,174.47		
Medicaid	572,071	-1.1	141,300.00	4.877657	689.21		
Town Tax - 2014	470,669	0.5	141,300.00	4.008312	566.37		
Famersville Fire TOTAL	20,463	15.3	141,300.00	1.016363	143.61		
If 65 or over, and this is your primary residence, you may be							
eligible for a Sr. Citizen exemption.	You must apply by 3/1.						

PENALTY SCHEDULE	Penalty/Interest	Amount	Total Due	TOTAL TAXES DUE	\$2 57 2 66
Due By: 01/31/2014	0.00	2,573.66	2,573.66	IUIAL IAAES DUE	\$2,573.66
02/28/2014	25.74	2,573.66	2,599.40		
03/31/2014	51.47	2 573 66	2 625 13		

Apply For Third Party Notification By: 12/15/2014

CHECK BOX [] AND RETURN ENTIRE BILL FOR RECEIPT

Bill No. 000091 2014 TOWN & COUNTY TAXES 044200 23.001-1-7.3 RECEIVER'S STUB Town of: Freedom Pay By: 01/31/2014 **Bank Code** 0.00 2,573.66 2,573.66 School: Yorkshire/pioneer 02/28/2014 25.74 2,573.66 2,599.40 Property Address: 10437 Galen Hill Road TOTAL TAXES DUE

03/31/2014

Moore Earl 10437 Galen Hill Rd Freedom, NY 14065



2.573.66

2,625.13

\$2,573.66

51.47

* For Fiscal Year 01/01/2014 to 12/31/2014

* Warrant Date 12/11/2013

Bill No. Sequence No.

000092

Page No.

89 1 of 1

MAKE CHECKS PAYABLE TO:

Freedom Tax Collector 1188 Eagle Street POB 89 Sandusky, NY 14133

716-492-0961 ext 1

TO PAY IN PERSON

1188 Eagle St Mon 9:00AM-1PM

Wed 1-4PM (Jan only)

Thurs 1-4PM (Jan only) & 6-9PM

Fri 9:00AM-1PM Sat 9:00AM - Noon

Bialy John D Bialy Marcia L 11806 Rte 98

Freedom, NY 14065-9789

SWIS S/B/L ADDRESS & LEGAL DESCRIPTION & CK DIGIT

6.003-1-13 044200 Address: 11806 Rte 98 Town of: Freedom

School: Yorkshire/pioneer

NYS Tax & Finance School District Code: 210 - 1 Family Res Roll Sect. 1

Parcel Dimensions: 100.00 X 285.00

Account No.

Bank Code

CNTY 19,991,024 **Estimated State Aid:**

86,600

100.00

TOWN 101,000

PROPERTY TAXPAYER'S BILL OF RIGHTS

The Total Assessed Value of this property is:

The Uniform Percentage of Value used to establish assessments in your municipality was: The assessor estimates the Full Market Value of this property as of July 1, 2012 was:

86,600 If you feel your assessment is too high, you have the right to seek a reduction in the future. For further information, please talk to your assessor or go to www.cattco.org/real_property. Please note that the period for filing complaints

on the above assessment has passed.

For more information, call your assessor at 716/492-0961

Value Tax Purpose Full Value Estimate Value Exemption Exemption Tax Purpose Full Value Estimate Cvet C/t 20,000 COUNTY/TOWN 20,000

PROPERTY TAX Taxing Purpose	<u>ES</u>	Total Tax Levy	% Change From <u>Prior Year</u>	Taxable Assessed Value or Units	Rates per \$1000 or per Unit	Tax Amount			
County Tax - 2014		974,852	6.0	66,600.00	8.311893	553.57			
Medicaid		572,071	-1.1	66,600.00	4.877657	324.85			
Town Tax - 2014		470,669	0.5	66,600.00	4.008312	266.95			
Arcade Fire	TOTAL	51,819	8.6	86,600.00	.610259	52.85			
If 65 or over, and th	If 65 or over, and this is your primary residence, you may be								
eligible for a Sr. Cit	eligible for a Sr. Citizen exemption. You must apply by 3/1.								

Property description(s): 07 06 04

PENALTY SCHEDULE	Penaity/Interest	<u>Amount</u>	Total Due
Due By: 01/31/2014	0.00	1,198.22	1,198.22
02/28/2014	11.98	1,198.22	1,210.20
03/31/2014	23.96	1,198.22	1,222.18

TOTAL TAXES DUE

\$1,198.22

Apply For Third Party Notification By: 12/15/2014

CHECK BOX [] AND RETURN ENTIRE BILL FOR RECEIPT

Bill No. 000092 2014 TOWN & COUNTY TAXES 044200 RECEIVER'S STUB 6.003-1-13 Town of: Freedom Pay By: 01/31/2014 **Bank Code** 0.00 1.198.22 1.198.22 School: Yorkshire/pioneer 02/28/2014 11.98 1,198.22 1,210.20 Property Address: 11806 Rte 98 TOTAL TAXES DUE 1,198.22 03/31/2014 23.96 1,222.18 \$1,198.22

Bialy John D Bialy Marcia L 11806 Rte 98 Freedom, NY 14065-9789



* For Fiscal Year 01/01/2014 to 12/31/2014

* Warrant Date 12/11/2013

Bill No. Sequence No.

Page No.

MAKE CHECKS PAYABLE TO:

Freedom Tax Collector 1188 Eagle Street POB 89 Sandusky, NY 14133

716-492-0961 ext 1

TO PAY IN PERSON

1188 Eagle St Mon 9:00AM-1PM

Wed 1-4PM (Jan only)

Thurs 1-4PM (Jan only) & 6-9PM

Fri 9:00AM-1PM Sat 9:00AM - Noon

Bigelow Robert L 11711 Rte 98 Freedom, NY 14065 SWIS S/B/L ADDRESS & LEGAL DESCRIPTION & CK DIGIT

6.003-2-4 044200 Address: 11711 Rte 98 Town of: Freedom

Yorkshire/pioneer School:

NYS Tax & Finance School District Code:

82,500

100.00

82,500

210 - 1 Family Res Roll Sect. 1 **Parcel Dimensions:** 100.00 X 416.90

Account No.

Bank Code

Estimated State Aid:

CNTY 19,991,024

TOWN 101,000

PROPERTY TAXPAYER'S BILL OF RIGHTS

The Total Assessed Value of this property is:

The Uniform Percentage of Value used to establish assessments in your municipality was:

The assessor estimates the Full Market Value of this property as of July 1, 2012 was:

If you feel your assessment is too high, you have the right to seek a reduction in the future. For further information,

please talk to your assessor or go to www.cattco.org/real_property. Please note that the period for filing complaints on the above assessment has passed.

For more information, call your assessor at 716/492-0961

Value Tax Purpose Full Value Estimate Value Exemption Exemption Tax Purpose Full Value Estimate

PROPERTY TAXES Taxing Purpose		Total Tax Levy	% Change From <u>Prior Year</u>	Taxable Assessed Value or Units	Rates per \$1000 or per Unit	Tax Amount			
County Tax - 2014		974,852	6.0	82,500.00	8.311893	685.73			
Medicaid		572,071	-1.1	82,500.00	4.877657	402.41			
Town Tax - 2014		470,669	0.5	82,500.00	4.008312	330.69			
Arcade Fire 7	ΓΟΤΑL	51,819	8.6	82,500.00	.610259	50.35			
If 65 or over, and this is	If 65 or over, and this is your primary residence, you may be								
eligible for a Sr. Citizen exemption. You must apply by 3/1.									

Property description(s): 07 06 04

Penalty/Interest	<u>Amount</u>	Total Due
0.00	1,469.18	1,469.18
14.69	1,469.18	1,483.87
29.38	1,469.18	1,498.56
	0.00 14.69	0.00 1,469.18 14.69 1,469.18

TOTAL TAXES DUE

\$1,469.18

Apply For Third Party Notification By: 12/15/2014

11711 Rte 98

CHECK BOX [] AND RETURN ENTIRE BILL FOR RECEIPT

2014 TOWN & COUNTY TAXES RECEIVER'S STUB Town of: Freedom School: Yorkshire/pioneer

Pay By: 01/31/2014 0.00 1,469.18 02/28/2014 14.69 1,469.18 1,469.18 03/31/2014 29.38

1,483.87 1,498.56 044200 6.003-2-4

000095

Bill No.

Bank Code 1,469.18

TOTAL TAXES DUE \$1,469.18

Bigelow Robert L 11711 Rte 98 Freedom, NY 14065

Property Address:



* For Fiscal Year 01/01/2014 to 12/31/2014

* Warrant Date 12/11/2013

Bill No. Sequence No.

000097 92

Page No.

1 of 1

MAKE CHECKS PAYABLE TO:

Freedom Tax Collector 1188 Eagle Street POB 89 Sandusky, NY 14133

716-492-0961 ext 1

TO PAY IN PERSON

Wed 1-4PM (Jan only)

Thurs 1-4PM (Jan only) & 6-9PM

1188 Eagle St Mon 9:00AM-1PM

Fri 9:00AM-1PM

Sat 9:00AM - Noon

School: Yorkshire/pioneer NYS Tax & Finance School District Code:

> 240 - Rural res Roll Sect. 1

SWIS S/B/L ADDRESS & LEGAL DESCRIPTION & CK DIGIT

1791 Cheeseman Hill Rd

Parcel Acreage:

22.002-3-4.3

Freedom

6.70

Account No.

Bank Code

044200

Address:

Town of:

CNTY 19,991,024 **Estimated State Aid:** 161.900

100.00

161.900

TOWN 101,000

PROPERTY TAXPAYER'S BILL OF RIGHTS

1791 Cheeseman Hill Rd

Delevan, NY 14042-9637

Biggs Edmund L

Biggs Helen

The Total Assessed Value of this property is:

The Uniform Percentage of Value used to establish assessments in your municipality was: The assessor estimates the Full Market Value of this property as of July 1, 2012 was:

If you feel your assessment is too high, you have the right to seek a reduction in the future. For further information, please talk to your assessor or go to www.cattco.org/real_property. Please note that the period for filing complaints

on the above assessment has passed.

For more information, call your assessor at 716/492-0961

Value Tax Purpose Full Value Estimate Value Exemption Exemption Tax Purpose Full Value Estimate Cvet C/t 20,000 COUNTY/TOWN 20,000

PROPERTY TAXE	<u>S</u>		% Change From	Taxable Assessed Value or Units	Rates per \$1000				
Taxing Purpose		Total Tax Levy	Prior Year		or per Unit	Tax Amount			
County Tax - 2014		974,852	6.0	141,900.00	8.311893	1,179.46			
Medicaid		572,071	-1.1	141,900.00	4.877657	692.14			
Town Tax - 2014		470,669	0.5	141,900.00	4.008312	568.78			
Delevan Fire	TOTAL	9,000	0.0	161,900.00	.386094	62.51			
If 65 or over, and this	If 65 or over, and this is your primary residence, you may be								
eligible for a Sr. Citizen exemption. You must apply by 3/1.									

Property description(s): 02/10 06 04

PENALTY SCHEDULE	Penalty/Interest Amount		Total Due	TO
Due By: 01/31/2014	0.00	2,502.89	2,502.89	TO
02/28/2014	25.03	2,502.89	2,527.92	
03/31/2014	50.06	2,502.89	2,552.95	

TAL TAXES DUE

\$2,502.89

Apply For Third Party Notification By: 12/15/2014

CHECK BOX [] AND RETURN ENTIRE BILL FOR RECEIPT

2014 TOWN & COUNTY TAXES RECEIVER'S STUB

> Pay By: 01/31/2014 0.00 2,502.89 2,502.89 02/28/2014 25.03 2,502.89 2,527.92 03/31/2014 50.06 2,552.95 2.502.89

Bank Code

Bill No.

TOTAL TAXES DUE \$2,502.89

044200 22.002-3-4.3

000097

Biggs Edmund L Biggs Helen 1791 Cheeseman Hill Rd Delevan, NY 14042-9637

Freedom

Yorkshire/pioneer

1791 Cheeseman Hill Rd

Town of:

School:

Property Address:



* For Fiscal Year 01/01/2014 to 12/31/2014

* Warrant Date 12/11/2013

Bill No. Sequence No.

Page No.

MAKE CHECKS PAYABLE TO:

Freedom Tax Collector 1188 Eagle Street POB 89 Sandusky, NY 14133

716-492-0961 ext 1

TO PAY IN PERSON

1188 Eagle St Mon 9:00AM-1PM

Wed 1-4PM (Jan only)

Thurs 1-4PM (Jan only) & 6-9PM

Fri 9:00AM-1PM Sat 9:00AM - Noon

Bishoff Allen L Bishoff Mary L 11340 North Rd Freedom, NY 14065

SWIS S/B/L ADDRESS & LEGAL DESCRIPTION & CK DIGIT

044200 14.002-2-1 Address: 11340 North Rd Freedom

School: Yorkshire/pioneer

NYS Tax & Finance School District Code:

353,000

100.00

353,000

240 - Rural res Roll Sect. 1

Parcel Acreage: 177.90

Account No. 0058

Bank Code

Estimated State Aid:

CNTY 19,991,024

TOWN 101,000

PROPERTY TAXPAYER'S BILL OF RIGHTS

The Total Assessed Value of this property is:

The **Uniform Percentage of Value** used to establish assessments in your municipality was:

The assessor estimates the **Full Market Value** of this property **as of July 1, 2012 was:**

If you feel your assessment is too high, you have the right to seek a reduction in the future. For further information, please talk to your assessor or go to www.cattco.org/real_property. Please note that the period for filing complaints

on the above assessment has passed.

Exemption	<u>Value</u> <u>Tax Purpose</u>	Full Value Estimate	<u>Exemption</u>	Value	Tax Purpose	Full Value Estimate
Wvet C/t	12,000 COUNTY/TOWN	N 12,000	Ag Dist	127,401	CO/TOWN/SCH	127,401

PROPERTY TAXE	<u>ES</u>		% Change From	Taxable Assessed Value or Units	Rates per \$1000				
Taxing Purpose		Total Tax Levy	Prior Year		or per Unit	Tax Amount			
County Tax - 2014		974,852	6.0	213,599.00	8.311893	1,775.41			
Medicaid		572,071	-1.1	213,599.00	4.877657	1,041.86			
Town Tax - 2014		470,669	0.5	213,599.00	4.008312	856.17			
Arcade Fire	TOTAL	51,819	8.6	353,000.00	.610259	215.42			
If 65 or over, and this is your primary residence, you may be									
eligible for a Sr. Citi	eligible for a Sr. Citizen exemption. You must apply by 3/1.								

MAY BE SUBJECT TO PAYMENT UNDER AG DIST LAW UNTIL 2017

For more information, call your assessor at 716/492-0961

Property description(s): 14 06 03

PENALTY SCHEDULE	Penalty/Interest	Amount	Total Due	TOTAL TAVECDIE
Due By: 01/31/2014	0.00	3,888.86	3,888.86	TOTAL TAXES DUE
02/28/2014	38.89	3,888.86	3,927.75	
03/31/2014	77.78	3,888.86	3,966.64	

\$3,888.86

Apply For Third Party Notification By: 12/15/2014

Taxes paid by _____CA CH

CHECK BOX [] AND RETURN ENTIRE BILL FOR RECEIPT

		2014 TOWN & 0	COUNTY TA	AXES		Bill No.	000098
Town of:	Freedom	RECEIVER'S	S STUB			044200	14.002-2-1
School:	Yorkshire/pioneer	Pay By: 01/31/2014	0.00	3,888.86	3,888.86	Bank Code	
Property Address:	11340 North Rd	02/28/2014	38.89	3,888.86	3,927.75	TOTAL T	AXES DUE
		03/31/2014	77.78	3,888.86	3,966.64	-	\$3,888.86

Bishoff Allen L Bishoff Mary L 11340 North Rd Freedom, NY 14065



* For Fiscal Year 01/01/2014 to 12/31/2014

* Warrant Date 12/11/2013

Bill No. Sequence No.

000099

Page No. 1 of 1

94

MAKE CHECKS PAYABLE TO:

Freedom Tax Collector 1188 Eagle Street POB 89 Sandusky, NY 14133

716-492-0961 ext 1

TO PAY IN PERSON

1188 Eagle St Mon 9:00AM-1PM Wed 1-4PM (Jan only)

Thurs 1-4PM (Jan only) & 6-9PM

Fri 9:00AM-1PM Sat 9:00AM - Noon

Bishoff Jennifer 1567 Cheney Rd Freedom, NY 14065

SWIS S/B/L ADDRESS & LEGAL DESCRIPTION & CK DIGIT

044200 14.001-1-9.2 Address: 1567 Cheney Rd Town of: Freedom

School:

Yorkshire/pioneer

NYS Tax & Finance School District Code:

210 - 1 Family Res Roll Sect. 1 3.75

161,700

100.00

161,700

Parcel Acreage: Account No.

Bank Code

Estimated State Aid:

CNTY 19,991,024

TOWN 101,000

PROPERTY TAXPAYER'S BILL OF RIGHTS

The Total Assessed Value of this property is:

The Uniform Percentage of Value used to establish assessments in your municipality was: The assessor estimates the Full Market Value of this property as of July 1, 2012 was:

If you feel your assessment is too high, you have the right to seek a reduction in the future. For further information, please talk to your assessor or go to www.cattco.org/real_property. Please note that the period for filing complaints on the above assessment has passed.

Value Tax Purpose Full Value Estimate Value Exemption Exemption Tax Purpose Full Value Estimate

PROPERTY TAXES Taxing Purpose	Total Tax 1	% Change From Levy Prior Year	Taxable Assessed Value or Units	Rates per \$1000 or per Unit	Tax Amount			
Turing Turpose		<u> </u>		or per cine	I WA TIMOUILE			
County Tax - 2014	97-	4,852 6.0	161,700.00	8.311893	1,344.03			
Medicaid	57	2,071 -1.1	161,700.00	4.877657	788.72			
Town Tax - 2014	47	0,669	161,700.00	4.008312	648.14			
Arcade Fire TO	OTAL 5	51,819 8.6	161,700.00	.610259	98.68			
If 65 or over, and this is yo	If 65 or over, and this is your primary residence, you may be							
eligible for a Sr. Citizen exemption. You must apply by 3/1.								
For more information, call	For more information, call your assessor at 716/492-0961							

Property description(s): 06 06 04

Ff 414.60

PENALTY SCHEDULE	Penalty/Interest	<u>Amount</u>	Total Due
Due By: 01/31/2014	0.00	2,879.57	2,879.57
02/28/2014	28.80	2,879.57	2,908.37
03/31/2014	57.59	2,879.57	2,937.16

TOTAL TAXES DUE

\$2,879.57

000099

\$2,879.57

Apply For Third Party Notification By: 12/15/2014

CHECK BOX [] AND RETURN ENTIRE BILL FOR RECEIPT

Bill No. 2014 TOWN & COUNTY TAXES 044200 14.001-1-9.2 RECEIVER'S STUB Freedom Town of: Pay By: 01/31/2014 **Bank Code** 0.00 2,879.57 2,879.57 School: Yorkshire/pioneer Property Address: 1567 Cheney Rd TOTAL TAXES DUE

02/28/2014 28.80 2,879.57 2,908.37 03/31/2014 57.59 2,879.57 2,937.16

Bishoff Jennifer 1567 Cheney Rd Freedom, NY 14065



* For Fiscal Year 01/01/2014 to 12/31/2014

* Warrant Date 12/11/2013

Bill No. Sequence No.

Page No.

000100 95 1 of 1

MAKE CHECKS PAYABLE TO:

Freedom Tax Collector 1188 Eagle Street POB 89 Sandusky, NY 14133

716-492-0961 ext 1

TO PAY IN PERSON

1188 Eagle St Mon 9:00AM-1PM Wed 1-4PM (Jan only)

Thurs 1-4PM (Jan only) & 6-9PM Fri 9:00AM-1PM

Sat 9:00AM - Noon

Bishoff Sandon A Bishoff Stacy L 11622 Scotch Rd Freedom, NY 14065

SWIS S/B/L ADDRESS & LEGAL DESCRIPTION & CK DIGIT

6.004-1-37.12 044200

Address: 11622 Scotch Rd

Town of: Freedom

Yorkshire/pioneer School:

NYS Tax & Finance School District Code:

145,200

100.00

145,200

210 - 1 Family Res Roll Sect. 1 1.30

Parcel Acreage: Account No.

Estimated State Aid:

Bank Code

CNTY 19,991,024

TOWN 101,000

PROPERTY TAXPAYER'S BILL OF RIGHTS

The Total Assessed Value of this property is:

The Uniform Percentage of Value used to establish assessments in your municipality was:

For more information, call your assessor at 716/492-0961

The assessor estimates the Full Market Value of this property as of July 1, 2012 was:

If you feel your assessment is too high, you have the right to seek a reduction in the future. For further information, please talk to your assessor or go to www.cattco.org/real_property. Please note that the period for filing complaints on the above assessment has passed.

Value Tax Purpose Full Value Estimate Value Exemption Exemption Tax Purpose Full Value Estimate

PROPERTY TAXI	E <u>S</u>		% Change From	Taxable Assessed Value or Units	Rates per \$1000	
Taxing Purpose		Total Tax Levy	Prior Year		or per Unit	Tax Amount
County Tax - 2014		974,852	6.0	145,200.00	8.311893	1,206.89
Medicaid		572,071	-1.1	145,200.00	4.877657	708.24
Town Tax - 2014		470,669	0.5	145,200.00	4.008312	582.01
Arcade Fire	TOTAL	51,819	8.6	145,200.00	.610259	88.61
If 65 or over, and this is your primary residence, you may be						
eligible for a Sr. Citizen exemption. You must apply by 3/1.						

Property description(s): 07 06 03

Penalty/Interest	Amount	<u> 1 otal Due</u>
0.00	2,585.75	2,585.75
25.86	2,585.75	2,611.61
51.72	2,585.75	2,637.47
	0.00 25.86	25.86 2,585.75

TOTAL TAXES DUE

\$2,585.75

Apply For Third Party Notification By: 12/15/2014

Freedom

Yorkshire/pioneer

11622 Scotch Rd

CHECK BOX [] AND RETURN ENTIRE BILL FOR RECEIPT

2014 TOWN & COUNTY TAXES RECEIVER'S STUB

Pay By: 01/31/2014

02/28/2014

03/31/2014

0.00 2.585.75 25.86 2,585.75 51.72 2,585.75 2,585.75 2,611.61 2,637.47

Bill No. 000100 044200 6.004-1-37.12

Bank Code

TOTAL TAXES DUE

\$2,585.75

Bishoff Sandon A Bishoff Stacy L 11622 Scotch Rd Freedom, NY 14065

Town of:

School:

Property Address:



* For Fiscal Year 01/01/2014 to 12/31/2014

* Warrant Date 12/11/2013

Bill No. Sequence No.

000102 96

Page No. 1 of 1

MAKE CHECKS PAYABLE TO:

Freedom Tax Collector 1188 Eagle Street POB 89 Sandusky, NY 14133

716-492-0961 ext 1

TO PAY IN PERSON 1188 Eagle St Mon 9:00AM-1PM

Wed 1-4PM (Jan only)

Thurs 1-4PM (Jan only) & 6-9PM

Fri 9:00AM-1PM Sat 9:00AM - Noon

Blasdell Jov B 1317 Elton Rd

PO Box 95

Farmersville Sta., NY 14060

SWIS S/B/L ADDRESS & LEGAL DESCRIPTION & CK DIGIT

22.002-3-11.5 044200

Address: 1585 Siloam Rd

Town of: Freedom

Yorkshire/pioneer School:

NYS Tax & Finance School District Code:

28,000

100.00

28,000

270 - Mfg housing Roll Sect. 1 **Parcel Dimensions:** 400.00 X 172.00

Account No. 1519

Estimated State Aid:

Bank Code

CNTY 19,991,024

TOWN 101,000

PROPERTY TAXPAYER'S BILL OF RIGHTS

The Total Assessed Value of this property is:

For more information, call your assessor at 716/492-0961

The Uniform Percentage of Value used to establish assessments in your municipality was:

The assessor estimates the Full Market Value of this property as of July 1, 2012 was:

If you feel your assessment is too high, you have the right to seek a reduction in the future. For further information, please talk to your assessor or go to www.cattco.org/real_property. Please note that the period for filing complaints on the above assessment has passed.

Value Tax Purpose Full Value Estimate Value Exemption Exemption Tax Purpose Full Value Estimate

PROPERTY TAXES Taxing Purpose	Total Tax Levy	% Change From <u>Prior Year</u>	Taxable Assessed Value or Units	Rates per \$1000 or per Unit	Tax Amount	
County Tax - 2014	974,852	6.0	28,000.00	8.311893	232.73	
Medicaid	572,071	-1.1	28,000.00	4.877657	136.57	
Town Tax - 2014	470,669	0.5	28,000.00	4.008312	112.23	
Famersville Fire TOTAL	20,463	15.3	28,000.00	1.016363	28.46	
If 65 or over, and this is your primary residence, you may be						
eligible for a Sr. Citizen exemption. You must apply by 3/1.						

PENALTY SCHEDULE	Penalty/Interest	Amount	Total Due	T.
Due By: 01/31/2014	0.00	509.99	509.99	T
02/28/2014	5.10	509.99	515.09	
03/31/2014	10.20	509.99	520.19	

OTAL TAXES DUE

\$509.99

Apply For Third Party Notification By: 12/15/2014

1585 Siloam Rd

CHECK BOX [] AND RETURN ENTIRE BILL FOR RECEIPT

2014 TOWN & COUNTY TAXES RECEIVER'S STUB Town of: Freedom School: Yorkshire/pioneer

Pay By: 01/31/2014 02/28/2014

03/31/2014

0.00 509.99 5.10 509.99 10.20 509.99

509.99 515.09

520.19

000102 044200 22.002-3-11.5

Bank Code

Bill No.

TOTAL TAXES DUE

\$509.99

Blasdell Joy B 1317 Elton Rd PO Box 95

Property Address:

Farmersville Sta., NY 14060



* For Fiscal Year 01/01/2014 to 12/31/2014

* Warrant Date 12/11/2013

Bill No. Sequence No.

000103

Page No.

97 1 of 1

MAKE CHECKS PAYABLE TO:

Freedom Tax Collector 1188 Eagle Street POB 89 Sandusky, NY 14133

716-492-0961 ext 1

TO PAY IN PERSON

1188 Eagle St Mon 9:00AM-1PM

Wed 1-4PM (Jan only)

Thurs 1-4PM (Jan only) & 6-9PM

Fri 9:00AM-1PM Sat 9:00AM - Noon

Blesv Daniel 10150 Trevett Rd Springville, NY 14141 SWIS S/B/L ADDRESS & LEGAL DESCRIPTION & CK DIGIT

14.005-2-10 044200 Address: 11423 Rte 98 Town of: Freedom

School: Yorkshire/pioneer

NYS Tax & Finance School District Code:

210 - 1 Family Res Roll Sect. 1 2.35

82,500

100.00

Parcel Acreage: Account No.

Bank Code

Estimated State Aid:

CNTY 19,991,024

TOWN 101,000

PROPERTY TAXPAYER'S BILL OF RIGHTS

The Total Assessed Value of this property is:

The Uniform Percentage of Value used to establish assessments in your municipality was:

The assessor estimates the Full Market Value of this property as of July 1, 2012 was: 82,500 If you feel your assessment is too high, you have the right to seek a reduction in the future. For further information, please talk to your assessor or go to www.cattco.org/real_property. Please note that the period for filing complaints

on the above assessment has passed.

For more information, call your assessor at 716/492-0961

Value Tax Purpose Full Value Estimate Value Exemption Exemption Tax Purpose Full Value Estimate

PROPERTY TAX	<u>KES</u>		% Change From	Taxable Assessed Value or Units	Rates per \$1000		
Taxing Purpose		Total Tax Levy	Prior Year	Tunusci i zisesseu Vuitue or einius	or per Unit	Tax Amount	
County Tax - 2014	1	974,852	6.0	82,500.00	8.311893	685.73	
Medicaid		572,071	-1.1	82,500.00	4.877657	402.41	
Town Tax - 2014		470,669	0.5	82,500.00	4.008312	330.69	
School Relevy						1,251.35	
Arcade Fire	TOTAL	51,819	8.6	82,500.00	.610259	50.35	
Light	TOTAL	2,500	0.0	82,500.00	.245637	20.27	
If 65 or over, and this is your primary residence, you may be							
eligible for a Sr. C	eligible for a Sr. Citizen exemption. You must apply by 3/1.						

Property description(s): 38 06 03

PENALTY SCHEDULE	Penalty/Interest	<u>Amount</u>	Total Due
Due By: 01/31/2014	0.00	2,740.80	2,740.80
02/28/2014	27.41	2,740.80	2,768.21
03/31/2014	54.82	2,740.80	2,795.62

TOTAL TAXES DUE

\$2,740.80

Apply For Third Party Notification By: 12/15/2014

CHECK BOX [] AND RETURN ENTIRE BILL FOR RECEIPT

Bill No. 000103 2014 TOWN & COUNTY TAXES 044200 RECEIVER'S STUB 14.005-2-10 Town of: Freedom Pay By: 01/31/2014 **Bank Code** 0.00 2,740.80 2,740.80 School: Yorkshire/pioneer 02/28/2014 27.41 2,740.80 2,768.21 Property Address: 11423 Rte 98 TOTAL TAXES DUE 03/31/2014 54.82 2,740.80 2,795.62 \$2,740.80

Blesy Daniel 10150 Trevett Rd Springville, NY 14141



* For Fiscal Year 01/01/2014 to 12/31/2014

* Warrant Date 12/11/2013

Bill No. Sequence No.

5.05

Page No.

000104

98 1 of 1

MAKE CHECKS PAYABLE TO: TO PAY IN PERSON

Freedom Tax Collector 1188 Eagle Street POB 89 Sandusky, NY 14133

716-492-0961 ext 1

1188 Eagle St Mon 9:00AM-1PM Wed 1-4PM (Jan only) Thurs 1-4PM (Jan only) & 6-9PM Fri 9:00AM-1PM

Sat 9:00AM - Noon

Blesv Dawn 44 Delevan Ave Delevan, NY 14042 SWIS S/B/L ADDRESS & LEGAL DESCRIPTION & CK DIGIT

22.002-3-4.31 044200

Address: Cheeseman Hill Rd

Town of: Freedom

Yorkshire/pioneer School:

NYS Tax & Finance School District Code:

18,900

100.00

314 - Rural vac<10 Roll Sect. 1

Parcel Acreage:

Account No.

Bank Code

CNTY 19,991,024 **Estimated State Aid:**

TOWN 101,000

The Total Assessed Value of this property is: The Uniform Percentage of Value used to establish assessments in your municipality was:

The assessor estimates the Full Market Value of this property as of July 1, 2012 was: 18,900 If you feel your assessment is too high, you have the right to seek a reduction in the future. For further information, please talk to your assessor or go to www.cattco.org/real_property. Please note that the period for filing complaints

on the above assessment has passed.

For more information, call your assessor at 716/492-0961

PROPERTY TAXPAYER'S BILL OF RIGHTS

Value Tax Purpose Full Value Estimate Value Exemption Exemption Tax Purpose Full Value Estimate

PROPERTY TAX Taxing Purpose	<u>ES</u>	Total Tax Levy	% Change From <u>Prior Year</u>	Taxable Assessed Value or Units	Rates per \$1000 or per Unit	Tax Amount		
County Tax - 2014		974,852	6.0	18,900.00	8.311893	157.09		
Medicaid		572,071	-1.1	18,900.00	4.877657	92.19		
Town Tax - 2014		470,669	0.5	18,900.00	4.008312	75.76		
Delevan Fire	TOTAL	9,000	0.0	18,900.00	.386094	7.30		
If 65 or over, and this is your primary residence, you may be								
eligible for a Sr. Cit	eligible for a Sr. Citizen exemption. You must apply by 3/1.							

Property description(s): 10 06 04

PENALTY SCHEDULE	renaity/interest	Amount	1 otal Due	7
Due By: 01/31/2014	0.00	332.34	332.34	_
02/28/2014	3.32	332.34	335.66	
03/31/2014	6.65	332.34	338.99	

TOTAL TAXES DUE

\$332.34

Apply For Third Party Notification By: 12/15/2014

CHECK BOX [] AND RETURN ENTIRE BILL FOR RECEIPT

Bill No. 2014 TOWN & COUNTY TAXES 000104 044200 22.002-3-4.31 RECEIVER'S STUB Town of: Freedom Pay By: 01/31/2014 **Bank Code** 0.00 332.34 332.34 School: Yorkshire/pioneer 02/28/2014 3.32 332.34 335.66 Property Address: TOTAL TAXES DUE Cheeseman Hill Rd 03/31/2014 332.34 338.99 6.65 \$332.34

Blesy Dawn 44 Delevan Ave Delevan, NY 14042



* For Fiscal Year 01/01/2014 to 12/31/2014

* Warrant Date 12/11/2013

Bill No. Sequence No.

000106 99 1 of 1

Page No.

MAKE CHECKS PAYABLE TO:

Freedom Tax Collector 1188 Eagle Street POB 89 Sandusky, NY 14133

716-492-0961 ext 1

TO PAY IN PERSON

1188 Eagle St Mon 9:00AM-1PM

Wed 1-4PM (Jan only)

Thurs 1-4PM (Jan only) & 6-9PM

Fri 9:00AM-1PM Sat 9:00AM - Noon

Bliss Dustin E 11791 Route 98 Freedom, NY 14065

SWIS S/B/L ADDRESS & LEGAL DESCRIPTION & CK DIGIT

6.003-1-28 044200 Address: 11791 Rte 98 Town of: Freedom

Yorkshire/pioneer School:

NYS Tax & Finance School District Code:

108.500

100.00

108,500

210 - 1 Family Res Roll Sect. 1 **Parcel Dimensions:** 125.00 X 167.00

Account No.

Bank Code

Estimated State Aid:

CNTY 19,991,024

TOWN 101,000

PROPERTY TAXPAYER'S BILL OF RIGHTS

The Total Assessed Value of this property is:

The Uniform Percentage of Value used to establish assessments in your municipality was:

The assessor estimates the Full Market Value of this property as of July 1, 2012 was:

If you feel your assessment is too high, you have the right to seek a reduction in the future. For further information, please talk to your assessor or go to www.cattco.org/real_property. Please note that the period for filing complaints on the above assessment has passed.

Value Tax Purpose Full Value Estimate Value Exemption Exemption Tax Purpose Full Value Estimate

PROPERTY TAX Taxing Purpose	<u>ES</u>	Total Tax Levy	% Change From Prior Year	Taxable Assessed Value or Units	Rates per \$1000 or per Unit	Tax Amount
			<u></u>	100 500 00		001.04
County Tax - 2014		974,852	6.0	108,500.00	8.311893	901.84
Medicaid		572,071	-1.1	108,500.00	4.877657	529.23
Town Tax - 2014		470,669	0.5	108,500.00	4.008312	434.90
Arcade Fire	TOTAL	51,819	8.6	108,500.00	.610259	66.21
If 65 or over, and this is your primary residence, you may be						
eligible for a Sr. Citizen exemption. You must apply by 3/1.						
For more information, call your assessor at 716/492-0961						

Property description(s): 07 06 04 Life Use

PENALTY SCHEDULE	Penalty/Interest	<u>Amount</u>	Total Due
Due By: 01/31/2014	0.00	1,932.18	1,932.18
02/28/2014	19.32	1,932.18	1,951.50
03/31/2014	38.64	1,932.18	1,970.82

TOTAL TAXES DUE

\$1,932.18

Apply For Third Party Notification By: 12/15/2014

CHECK BOX [] AND RETURN ENTIRE BILL FOR RECEIPT

Bill No. 000106 2014 TOWN & COUNTY TAXES 044200 RECEIVER'S STUB 6.003-1-28 Town of: Freedom Pay By: 01/31/2014 **Bank Code** 0.00 1.932.18 1.932.18 School: Yorkshire/pioneer 02/28/2014 19.32 1,932.18 1,951.50 Property Address: 11791 Rte 98 TOTAL TAXES DUE 03/31/2014 38.64 1,932.18 1,970.82 \$1,932.18

Bliss Dustin E 11791 Route 98 Freedom, NY 14065



* For Fiscal Year 01/01/2014 to 12/31/2014

* Warrant Date 12/11/2013

Bill No. Sequence No.

000107

Page No.

100 1 of 1

MAKE CHECKS PAYABLE TO:

Freedom Tax Collector 1188 Eagle Street POB 89 Sandusky, NY 14133

716-492-0961 ext 1

TO PAY IN PERSON

1188 Eagle St Mon 9:00AM-1PM

Wed 1-4PM (Jan only)

Thurs 1-4PM (Jan only) & 6-9PM

Fri 9:00AM-1PM Sat 9:00AM - Noon

Bliss Dustin E 11791 Rte.98 Freedom, NY 14065 SWIS S/B/L ADDRESS & LEGAL DESCRIPTION & CK DIGIT

6.003-1-29.3 044200

Address: Rte 98 Town of: Freedom

School: Yorkshire/pioneer

NYS Tax & Finance School District Code:

314 - Rural vac<10 Roll Sect. 1 **Parcel Dimensions:** 120.00 X 167.00

Account No.

Bank Code

CNTY 19,991,024 **Estimated State Aid:**

7,500

7,500

100.00

TOWN 101,000

PROPERTY TAXPAYER'S BILL OF RIGHTS

The Total Assessed Value of this property is:

The Uniform Percentage of Value used to establish assessments in your municipality was:

The assessor estimates the Full Market Value of this property as of July 1, 2012 was:

If you feel your assessment is too high, you have the right to seek a reduction in the future. For further information, please talk to your assessor or go to www.cattco.org/real_property. Please note that the period for filing complaints

on the above assessment has passed.

For more information, call your assessor at 716/492-0961

Value Tax Purpose Full Value Estimate Value Exemption Exemption Tax Purpose Full Value Estimate

PROPERTY TAXI	ES		% Change From	Taxable Assessed Value or Units	Rates per \$1000	
Taxing Purpose		Total Tax Levy	Prior Year	Tunusci i zisesseu Vuitue or einius	or per Unit	Tax Amount
County Tax - 2014		974,852	6.0	7,500.00	8.311893	62.34
Medicaid		572,071	-1.1	7,500.00	4.877657	36.58
Town Tax - 2014		470,669	0.5	7,500.00	4.008312	30.06
Arcade Fire	TOTAL	51,819	8.6	7,500.00	.610259	4.58
If 65 or over, and this is your primary residence, you may be						
eligible for a Sr. Citizen exemption. You must apply by 3/1.						

Property description(s): 07 06 04

Penalty/Interest	<u>Amount</u>	Total Due
0.00	133.56	133.56
1.34	133.56	134.90
2.67	133.56	136.23
	0.00 1.34	0.00 133.56 1.34 133.56

TOTAL TAXES DUE

\$133.56

Apply For Third Party Notification By: 12/15/2014

CHECK BOX [] AND RETURN ENTIRE BILL FOR RECEIPT

Bill No. 2014 TOWN & COUNTY TAXES 000107 044200 6.003-1-29.3 RECEIVER'S STUB Freedom Town of: Pay By: 01/31/2014 **Bank Code** 0.00 133.56 133.56 School: Yorkshire/pioneer 02/28/2014 1.34 133.56 134.90 Property Address: TOTAL TAXES DUE Rte 98 2.67 03/31/2014 133.56 136.23 \$133.56

Bliss Dustin E 11791 Rte.98 Freedom, NY 14065



* For Fiscal Year 01/01/2014 to 12/31/2014

* Warrant Date 12/11/2013

Bill No. Sequence No.

000108 101

1 of 1

Page No.

MAKE CHECKS PAYABLE TO:

Freedom Tax Collector 1188 Eagle Street POB 89 Sandusky, NY 14133

716-492-0961 ext 1

Exemption

TO PAY IN PERSON

1188 Eagle St Mon 9:00AM-1PM Wed 1-4PM (Jan only)

Thurs 1-4PM (Jan only) & 6-9PM

Fri 9:00AM-1PM Sat 9:00AM - Noon

Bliss Ernestine L Jeffery Pringle 247 Bray Rd Arcade, NY 14009

SWIS S/B/L ADDRESS & LEGAL DESCRIPTION & CK DIGIT

6.004-1-4.4 044200 Address: 247 Bray Rd Town of: Freedom

School: Yorkshire/pioneer

NYS Tax & Finance School District Code:

270 - Mfg housing Roll Sect. 1 2.30

Parcel Acreage: Account No.

Bank Code

CNTY 19,991,024 **Estimated State Aid:**

100.00

24,400

Tax Purpose

TOWN 101,000

PROPERTY TAXPAYER'S BILL OF RIGHTS

The Total Assessed Value of this property is:

The Uniform Percentage of Value used to establish assessments in your municipality was: The assessor estimates the Full Market Value of this property as of July 1, 2012 was:

If you feel your assessment is too high, you have the right to seek a reduction in the future. For further information,

Full Value Estimate

on the above assessment has passed.

Value

Tax Purpose

24,400

Value

please talk to your assessor or go to www.cattco.org/real_property. Please note that the period for filing complaints

Full Value Estimate

PROPERTY TAXES <u>Taxing Purpose</u>		Total Tax Levy	% Change From <u>Prior Year</u>	Taxable Assessed Value or Units	Rates per \$1000 or per Unit	Tax Amount
County Tax - 2014		974,852	6.0	24,400.00	8.311893	202.81
Medicaid		572,071	-1.1	24,400.00	4.877657	119.01
Town Tax - 2014		470,669	0.5	24,400.00	4.008312	97.80
Arcade Fire	TOTAL	51,819	8.6	24,400.00	.610259	14.89
If 65 or over, and this is your primary residence, you may be						
eligible for a Sr. Citizen exemption. You must apply by 3/1.						
For more information, ca	For more information, call your assessor at 716/492-0961					

Property description(s): 08/16 06 03

Penalty/Interest	Amount	<u> 1 otal Due</u>
0.00	434.51	434.51
4.35	434.51	438.86
8.69	434.51	443.20
	0.00 4.35	0.00 434.51 4.35 434.51

TOTAL TAXES DUE

Exemption

\$434.51

Apply For Third Party Notification By: 12/15/2014

CHECK BOX [] AND RETURN ENTIRE BILL FOR RECEIPT

Bill No. 000108 2014 TOWN & COUNTY TAXES 044200 RECEIVER'S STUB 6.004-1-4.4 Freedom Town of: Pay By: 01/31/2014 **Bank Code** 0.00 434.51 434.51 School: Yorkshire/pioneer 02/28/2014 4.35 434.51 438.86 Property Address: TOTAL TAXES DUE 247 Bray Rd 03/31/2014 434.51 443.20 8.69 \$434.51

Bliss Ernestine L Jeffery Pringle 247 Bray Rd Arcade, NY 14009



* For Fiscal Year 01/01/2014 to 12/31/2014

* Warrant Date 12/11/2013

Bill No. Sequence No.

000110 102 1 of 1

Page No.

MAKE CHECKS PAYABLE TO:

Freedom Tax Collector 1188 Eagle Street POB 89 Sandusky, NY 14133

716-492-0961 ext 1

TO PAY IN PERSON

1188 Eagle St Mon 9:00AM-1PM Wed 1-4PM (Jan only)

Thurs 1-4PM (Jan only) & 6-9PM

Fri 9:00AM-1PM

Sat 9:00AM - Noon

Bliss Stephen R Bliss Patricia 819 Eagle St Arcade, NY 14009 SWIS S/B/L ADDRESS & LEGAL DESCRIPTION & CK DIGIT

6.004-1-51.4 044200 Address: 819 Eagle St

Town of: Freedom School:

Yorkshire/pioneer NYS Tax & Finance School District Code:

270 - Mfg housing Roll Sect. 1

Parcel Dimensions: 141.27 X 153.10

39,200

100.00

39,200

Account No. 1134

Bank Code

Estimated State Aid:

CNTY 19,991,024

TOWN 101,000

PROPERTY TAXPAYER'S BILL OF RIGHTS

The Total Assessed Value of this property is:

The Uniform Percentage of Value used to establish assessments in your municipality was:

The assessor estimates the Full Market Value of this property as of July 1, 2012 was:

If you feel your assessment is too high, you have the right to seek a reduction in the future. For further information, please talk to your assessor or go to www.cattco.org/real_property. Please note that the period for filing complaints

on the above assessment has passed.

For more information, call your assessor at 716/492-0961

Value Tax Purpose Full Value Estimate Value Exemption Exemption Tax Purpose Full Value Estimate

PROPERTY TAX Taxing Purpose	<u>ES</u>	Total Tax Levy	% Change From <u>Prior Year</u>	Taxable Assessed Value or Units	Rates per \$1000 or per Unit	Tax Amount
County Tax - 2014		974,852	6.0	39,200.00	8.311893	325.83
Medicaid		572,071	-1.1	39,200.00	4.877657	191.20
Town Tax - 2014		470,669	0.5	39,200.00	4.008312	157.13
Arcade Fire	TOTAL	51,819	8.6	39,200.00	.610259	23.92
If 65 or over, and th	nis is your prima	ry residence, you may be				
eligible for a Sr. Citizen exemption. You must apply by 3/1.						

Property description(s): 24 06 03

PENALTY SCHEDULE	Penalty/Interest	Amount	Total Due
Due By: 01/31/2014	0.00	698.08	698.08
02/28/2014	6.98	698.08	705.06
03/31/2014	13.96	698.08	712.04

TOTAL TAXES DUE

\$698.08

000110

\$698.08

Apply For Third Party Notification By: 12/15/2014

CHECK BOX [] AND RETURN ENTIRE BILL FOR RECEIPT

Bill No. 2014 TOWN & COUNTY TAXES 044200 6.004-1-51.4 RECEIVER'S STUB Freedom Town of: Pay By: 01/31/2014 **Bank Code** 0.00 698.08 698.08 School: Yorkshire/pioneer 02/28/2014 6.98 698.08 705.06 Property Address: TOTAL TAXES DUE 819 Eagle St 03/31/2014 13.96 698.08 712.04

Bliss Stephen R Bliss Patricia 819 Eagle St Arcade, NY 14009



* For Fiscal Year 01/01/2014 to 12/31/2014

* Warrant Date 12/11/2013

Bill No. Sequence No.

000111 103

Page No.

1 of 1

MAKE CHECKS PAYABLE TO:

Freedom Tax Collector 1188 Eagle Street POB 89 Sandusky, NY 14133

716-492-0961 ext 1

TO PAY IN PERSON

1188 Eagle St Mon 9:00AM-1PM

Wed 1-4PM (Jan only)

Thurs 1-4PM (Jan only) & 6-9PM

Fri 9:00AM-1PM Sat 9:00AM - Noon

Bliss Steven R Bliss Patricia A 819 Eagle St Aracade, NY 14009 SWIS S/B/L ADDRESS & LEGAL DESCRIPTION & CK DIGIT

6.004-1-51.5 044200

Address: Eagle St Town of: Freedom

School: Yorkshire/pioneer

NYS Tax & Finance School District Code:

10.300

100.00

10.300

314 - Rural vac<10 Roll Sect. 1

Parcel Acreage:

2.35

Account No. 1569

Bank Code

Estimated State Aid:

CNTY 19,991,024

TOWN 101,000

PROPERTY TAXPAYER'S BILL OF RIGHTS

The Total Assessed Value of this property is:

The Uniform Percentage of Value used to establish assessments in your municipality was:

The assessor estimates the Full Market Value of this property as of July 1, 2012 was:

If you feel your assessment is too high, you have the right to seek a reduction in the future. For further information, please talk to your assessor or go to www.cattco.org/real_property. Please note that the period for filing complaints

on the above assessment has passed.

For more information, call your assessor at 716/492-0961

Value Tax Purpose Full Value Estimate Value Exemption Exemption Tax Purpose Full Value Estimate

PROPERTY TAX	<u>ES</u>	m . 1 m . x	% Change From	Taxable Assessed Value or Units	Rates per \$1000	T
Taxing Purpose		Total Tax Levy	Prior Year		<u>or per Unit</u>	Tax Amount
County Tax - 2014		974,852	6.0	10,300.00	8.311893	85.61
Medicaid		572,071	-1.1	10,300.00	4.877657	50.24
Town Tax - 2014		470,669	0.5	10,300.00	4.008312	41.29
Arcade Fire	TOTAL	51,819	8.6	10,300.00	.610259	6.29
If 65 or over, and the	nis is your prima	ry residence, you may be				
eligible for a Sr. Citizen exemption. You must apply by 3/1.						

Property description(s): 23/24 06 03

PENALTY SCHEDULE	Penalty/Interest	Amount	Total Due	
Due By: 01/31/2014	0.00	183.43	183.43	
02/28/2014	1.83	183.43	185.26	
03/31/2014	3.67	183.43	187.10	

TOTAL TAXES DUE

\$183.43

Apply For Third Party Notification By: 12/15/2014

CHECK BOX [] AND RETURN ENTIRE BILL FOR RECEIPT

Bill No. 000111 2014 TOWN & COUNTY TAXES 044200 6.004-1-51.5 RECEIVER'S STUB Freedom Town of: 183.43 Bank Code Pay By: 01/31/2014 0.00 183.43 School: Yorkshire/pioneer 02/28/2014 1.83 183.43 185.26 Property Address: TOTAL TAXES DUE Eagle St 187.10 03/31/2014 183.43 3.67 \$183.43

Bliss Steven R Bliss Patricia A 819 Eagle St Aracade, NY 14009



* For Fiscal Year 01/01/2014 to 12/31/2014

* Warrant Date 12/11/2013

Bill No. Sequence No.

000112 104

Page No.

1 of 1

MAKE CHECKS PAYABLE TO:

Freedom Tax Collector 1188 Eagle Street POB 89 Sandusky, NY 14133

716-492-0961 ext 1

TO PAY IN PERSON

1188 Eagle St Mon 9:00AM-1PM Wed 1-4PM (Jan only)

Thurs 1-4PM (Jan only) & 6-9PM

Fri 9:00AM-1PM

Sat 9:00AM - Noon

Block Gary C Block Carl H 222 Stenzel St

North Tonawanda, NY 14120

SWIS S/B/L ADDRESS & LEGAL DESCRIPTION & CK DIGIT

044200 22.002-3-4.19

Address: Maple Grove Rd

Town of: Freedom

School: Yorkshire/pioneer

NYS Tax & Finance School District Code:

50,400

100.00

260 - Seasonal res Roll Sect. 1 **Parcel Dimensions:** 78.10 X 342.90

Account No.

Bank Code

CNTY 19,991,024 **Estimated State Aid:**

TOWN 101,000

PROPERTY TAXPAYER'S BILL OF RIGHTS

The Total Assessed Value of this property is:

The Uniform Percentage of Value used to establish assessments in your municipality was: The assessor estimates the Full Market Value of this property as of July 1, 2012 was:

50,400 If you feel your assessment is too high, you have the right to seek a reduction in the future. For further information, please talk to your assessor or go to www.cattco.org/real_property. Please note that the period for filing complaints

on the above assessment has passed.

eligible for a Sr. Citizen exemption. You must apply by 3/1. For more information, call your assessor at 716/492-0961

Value Tax Purpose Full Value Estimate Value Tax Purpose Exemption Exemption Full Value Estimate

PROPERTY TAXES <u>Taxing Purpose</u>	Total Tax Levy	% Change From <u>Prior Year</u>	Taxable Assessed Value or Units	Rates per \$1000 or per Unit	Tax Amount
County Tax - 2014	974,852	6.0	50,400.00	8.311893	418.92
Medicaid	572,071	-1.1	50,400.00	4.877657	245.83
Town Tax - 2014	470,669	0.5	50,400.00	4.008312	202.02
Famersville Fire TOTAL	20,463	15.3	50,400.00	1.016363	51.22
If 65 or over, and this is your prin	mary residence, you may be				

Property description(s): 01/02 06 04

PENALTY SCHEDULE	Penalty/Interest	Amount	Total Due	TO
Due By: 01/31/2014	0.00	917.99	917.99	TO
02/28/2014	9.18	917.99	927.17	
03/31/2014	18.36	917.99	936.35	

TAL TAXES DUE

\$917.99

Apply For Third Party Notification By: 12/15/2014

CHECK BOX [] AND RETURN ENTIRE BILL FOR RECEIPT

Bill No. 000112 2014 TOWN & COUNTY TAXES 044200 22.002-3-4.19 RECEIVER'S STUB Freedom Town of: Pay By: 01/31/2014 Bank Code 0.00 917.99 917.99 School: Yorkshire/pioneer 02/28/2014 9.18 917.99 927.17 Property Address: Maple Grove Rd TOTAL TAXES DUE 03/31/2014 18.36 917.99 936.35 \$917.99

Block Gary C Block Carl H 222 Stenzel St North Tonawanda, NY 14120



* For Fiscal Year 01/01/2014 to 12/31/2014

* Warrant Date 12/11/2013

Bill No. Sequence No.

000115 105

Page No.

1 of 1

MAKE CHECKS PAYABLE TO:

Freedom Tax Collector 1188 Eagle Street POB 89 Sandusky, NY 14133

716-492-0961 ext 1

TO PAY IN PERSON

1188 Eagle St Mon 9:00AM-1PM Wed 1-4PM (Jan only)

Thurs 1-4PM (Jan only) & 6-9PM

Fri 9:00AM-1PM Sat 9:00AM - Noon

Blooming Hill Inc Julie Wigdarski 391 Villa Ave Buffalo, NY 14216

SWIS S/B/L ADDRESS & LEGAL DESCRIPTION & CK DIGIT

6.004-1-11 044200

Address: 8111 Scotch/ Blooming Hill Rd

Town of: Freedom

School: Yorkshire/pioneer

NYS Tax & Finance School District Code:

312 - Vac w/imprv Roll Sect. 1

Parcel Acreage:

164.75

Account No.

Bank Code

CNTY 19,991,024 **Estimated State Aid:** 119,500

100.00

119,500

TOWN 101,000

PROPERTY TAXPAYER'S BILL OF RIGHTS

The Total Assessed Value of this property is:

The Uniform Percentage of Value used to establish assessments in your municipality was:

The assessor estimates the Full Market Value of this property as of July 1, 2012 was:

If you feel your assessment is too high, you have the right to seek a reduction in the future. For further information, please talk to your assessor or go to www.cattco.org/real_property. Please note that the period for filing complaints on the above assessment has passed.

Value Tax Purpose Full Value Estimate Value Exemption Exemption Tax Purpose Full Value Estimate

PROPERTY TAX Taxing Purpose	<u>ES</u>	Total Tax Levy	% Change From <u>Prior Year</u>	Taxable Assessed Value or Units	Rates per \$1000 or per Unit	Tax Amount
County Tax - 2014		974,852	6.0	119,500.00	8.311893	993.27
Medicaid		572,071	-1.1	119,500.00	4.877657	582.88
Town Tax - 2014		470,669	0.5	119,500.00	4.008312	478.99
Arcade Fire	TOTAL	51,819	8.6	119,500.00	.610259	72.93
If 65 or over, and the	nis is your prima	ry residence, you may be				
eligible for a Sr. Ci	tizen exemption.	You must apply by 3/1.				

Property description(s): 07 06 03 Blooming Hill Sub Div

For more information, call your assessor at 716/492-0961

PENALTY SCHEDULE	Penaity/Interest	<u>Amount</u>	Total Due
Due By: 01/31/2014	0.00	2,128.07	2,128.07
02/28/2014	21.28	2,128.07	2,149.35
03/31/2014	42.56	2,128.07	2,170.63

TOTAL TAXES DUE

\$2,128.07

Apply For Third Party Notification By: 12/15/2014

CHECK BOX [] AND RETURN ENTIRE BILL FOR RECEIPT

Bill No. 000115 2014 TOWN & COUNTY TAXES RECEIVER'S STUB 044200 6.004-1-11 Town of: Freedom Pay By: 01/31/2014 **Bank Code** 0.00 2,128.07 2.128.07 School: Yorkshire/pioneer 02/28/2014 21.28 2,128.07 2,149.35 Property Address: 8111 Scotch/ Blooming Hill Rd TOTAL TAXES DUE 03/31/2014 42.56 2,170.63 2.128.07 \$2,128.07

Blooming Hill Inc Julie Wigdarski 391 Villa Ave Buffalo, NY 14216



* For Fiscal Year 01/01/2014 to 12/31/2014

* Warrant Date 12/11/2013

Bill No. Sequence No.

000116

Page No.

106 1 of 1

TO PAY IN PERSON

MAKE CHECKS PAYABLE TO:

Freedom Tax Collector 1188 Eagle Street POB 89 Sandusky, NY 14133

716-492-0961 ext 1

1188 Eagle St Mon 9:00AM-1PM

Wed 1-4PM (Jan only)

Thurs 1-4PM (Jan only) & 6-9PM

Fri 9:00AM-1PM Sat 9:00AM - Noon

Blv Alan L

10781 Sandbank Rd Freedom, NY 14065 SWIS S/B/L ADDRESS & LEGAL DESCRIPTION & CK DIGIT

044200 14.003-1-18.2 Address: Sandbank Rd Town of: Freedom

Yorkshire/pioneer School:

NYS Tax & Finance School District Code:

144,700

100.00

144,700

314 - Rural vac<10 Roll Sect. 1

Parcel Acreage: 131.30 1563

Account No.

Bank Code

Estimated State Aid:

CNTY 19,991,024

TOWN 101,000

PROPERTY TAXPAYER'S BILL OF RIGHTS

The Total Assessed Value of this property is:

The Uniform Percentage of Value used to establish assessments in your municipality was: The assessor estimates the Full Market Value of this property as of July 1, 2012 was:

If you feel your assessment is too high, you have the right to seek a reduction in the future. For further information,

please talk to your assessor or go to www.cattco.org/real_property. Please note that the period for filing complaints on the above assessment has passed.

Value Tax Purpose Full Value Estimate Value Exemption Exemption Tax Purpose Full Value Estimate Ag Dist 40,806 CO/TOWN/SCH 40,806

PROPERTY TAXES		% Change From	Taxable Assessed Value or Units	Rates per \$1000		
Taxing Purpose	Total Tax Levy	Prior Year		or per Unit	Tax Amount	
County Tax - 2014	974,852	6.0	103,894.00	8.311893	863.56	
Medicaid	572,071	-1.1	103,894.00	4.877657	506.76	
Town Tax - 2014	470,669	0.5	103,894.00	4.008312	416.44	
Famersville Fire TOTA	L 20,463	15.3	144,700.00	1.016363	147.07	
If 65 or over, and this is your primary residence, you may be						
eligible for a Sr. Citizen exemption. You must apply by 3/1.						

MAY BE SUBJECT TO PAYMENT UNDER AG DIST LAW UNTIL 2017

For more information, call your assessor at 716/492-0961

Property description(s): 35 06 03

PENALTY SCHEDULE	Penalty/Interest	Amount	Total Due	TOTAL
Due By: 01/31/2014	0.00	1,933.83	1,933.83	TOTAL T
02/28/2014	19.34	1,933.83	1,953.17	
03/31/2014	38.68	1,933.83	1,972.51	

TAXES DUE

38.68

\$1,933.83

000116

\$1,933.83

TOTAL TAXES DUE

Apply For Third Party Notification By: 12/15/2014

Sandbank Rd

1,972.51

CHECK BOX [] AND RETURN ENTIRE BILL FOR RECEIPT

Bill No. 2014 TOWN & COUNTY TAXES 044200 14.003-1-18.2 RECEIVER'S STUB Freedom Pay By: 01/31/2014 **Bank Code** 0.00 1.933.83 1.933.83 Yorkshire/pioneer 02/28/2014 19.34 1,933.83 1,953.17

03/31/2014

Bly Alan L 10781 Sandbank Rd Freedom, NY 14065

Town of:

School:

Property Address:



1,933.83

* For Fiscal Year 01/01/2014 to 12/31/2014

* Warrant Date 12/11/2013

Bill No. Sequence No.

000117

Page No.

107 1 of 1

MAKE CHECKS PAYABLE TO:

Freedom Tax Collector 1188 Eagle Street POB 89 Sandusky, NY 14133

716-492-0961 ext 1

TO PAY IN PERSON

1188 Eagle St Mon 9:00AM-1PM

Wed 1-4PM (Jan only)

Thurs 1-4PM (Jan only) & 6-9PM

Fri 9:00AM-1PM Sat 9:00AM - Noon

Blv Alan L

10781 Sandbank Rd Freedom, NY 14065

SWIS S/B/L ADDRESS & LEGAL DESCRIPTION & CK DIGIT

14.003-1-20.3 044200

Address: 10781 Sandbank Rd

Town of: Freedom

School: Yorkshire/pioneer

NYS Tax & Finance School District Code:

195,000

100.00

195,000

240 - Rural res Roll Sect. 1

Parcel Acreage: 24.00

Account No. 0986

Bank Code

Estimated State Aid:

CNTY 19,991,024

TOWN 101,000

PROPERTY TAXPAYER'S BILL OF RIGHTS

The Total Assessed Value of this property is:

The Uniform Percentage of Value used to establish assessments in your municipality was: The assessor estimates the Full Market Value of this property as of July 1, 2012 was:

If you feel your assessment is too high, you have the right to seek a reduction in the future. For further information, please talk to your assessor or go to www.cattco.org/real_property. Please note that the period for filing complaints on the above assessment has passed.

Value Tax Purpose Full Value Estimate Value Exemption Exemption Tax Purpose Full Value Estimate

PROPERTY TAXES			% Change From	Taxable Assessed Value or Units	Rates per \$1000	
Taxing Purpose		Total Tax Levy	Prior Year		or per Unit	Tax Amount
County Tax - 2014		974,852	6.0	195,000.00	8.311893	1,620.82
Medicaid		572,071	-1.1	195,000.00	4.877657	951.14
Town Tax - 2014		470,669	0.5	195,000.00	4.008312	781.62
Famersville Fire	TOTAL	20,463	15.3	195,000.00	1.016363	198.19
If 65 or over, and this	is your prima	ry residence, you may be				
eligible for a Sr. Citize	en exemption.	You must apply by 3/1.				
For more information,	call your asso	essor at 716/492-0961				

Property description(s): 36 06 03

Freedom

Yorkshire/pioneer

10781 Sandbank Rd

PENALTY SCHEDULE Penalty/Interest Amount **Total Due** Due By: 01/31/2014 0.00 3,551.77 3.551.77 02/28/2014 3,551.77 3,587.29 35.52 03/31/2014 71.04 3,551.77 3,622.81

Ff 835.00

TOTAL TAXES DUE

\$3,551.77

000117

\$3,551.77

044200 14.003-1-20.3

TOTAL TAXES DUE

Bill No.

Bank Code

Apply For Third Party Notification By: 12/15/2014

CHECK BOX [] AND RETURN ENTIRE BILL FOR RECEIPT

2014 TOWN & COUNTY TAXES RECEIVER'S STUB

Pay By: 01/31/2014 0.00 3.551.77 3,551.77 02/28/2014 35.52 3,551.77 3,587.29 03/31/2014 71.04 3,551.77 3,622.81

Bly Alan L 10781 Sandbank Rd Freedom, NY 14065

Town of:

School:

Property Address:



* For Fiscal Year 01/01/2014 to 12/31/2014

* Warrant Date 12/11/2013

Bill No. Sequence No.

000118 108

Page No.

1 of 1

MAKE CHECKS PAYABLE TO:

Freedom Tax Collector 1188 Eagle Street POB 89 Sandusky, NY 14133

716-492-0961 ext 1

TO PAY IN PERSON

1188 Eagle St Mon 9:00AM-1PM Wed 1-4PM (Jan only)

Thurs 1-4PM (Jan only) & 6-9PM

Fri 9:00AM-1PM Sat 9:00AM - Noon

Blv Joan Skretny Elaine S 11639 Rte 98 PO Box 15 Arcade, NY 14133

SWIS S/B/L ADDRESS & LEGAL DESCRIPTION & CK DIGIT

6.003-2-14 044200 Address: 11639 Rte 98 Town of: Freedom

School: Yorkshire/pioneer

NYS Tax & Finance School District Code:

106,200

100.00

210 - 1 Family Res Roll Sect. 1 **Parcel Dimensions:** 160.00 X 390.00

Account No.

Bank Code

Estimated State Aid:

CNTY 19,991,024

TOWN 101,000

PROPERTY TAXPAYER'S BILL OF RIGHTS

The Total Assessed Value of this property is:

The Uniform Percentage of Value used to establish assessments in your municipality was: The assessor estimates the Full Market Value of this property as of July 1, 2012 was:

106,200 If you feel your assessment is too high, you have the right to seek a reduction in the future. For further information, please talk to your assessor or go to www.cattco.org/real_property. Please note that the period for filing complaints

on the above assessment has passed.

For more information, call your assessor at 716/492-0961

	-					
Exemption	Value <u>Tax Purpose</u>	Full Value Estimate	<u>Exemption</u>	Value	Tax Purpose	Full Value Estimate
Aged C/t	53,100 COUNTY	53,100	Aged C/t	53,100) TOWN	53,100

PROPERTY TAX	KES		% Change From	Taxable Assessed Value or Units	Rates per \$1000	
Taxing Purpose		Total Tax Levy	<u>Prior Year</u>		<u>or per Unit</u>	Tax Amount
County Tax - 2014	1	974,852	6.0	53,100.00	8.311893	441.36
Medicaid		572,071	-1.1	53,100.00	4.877657	259.00
Town Tax - 2014		470,669	0.5	53,100.00	4.008312	212.84
Arcade Fire	TOTAL	51,819	8.6	106,200.00	.610259	64.81
Light	TOTAL	2,500	0.0	106,200.00	.245637	26.09
If 65 or over, and	his is your prima	ry residence, you may be				
eligible for a Sr. C	itizen exemption.	You must apply by 3/1.				

Property description(s): 07 06 04

PENALTY SCHEDULE	renaity/interest	Amount	1 otal Due
Due By: 01/31/2014	0.00	1,004.10	1,004.10
02/28/2014	10.04	1,004.10	1,014.14
03/31/2014	20.08	1,004.10	1,024.18

TOTAL TAXES DUE

\$1,004.10

Apply For Third Party Notification By: 12/15/2014

CHECK BOX [] AND RETURN ENTIRE BILL FOR RECEIPT

Bill No. 000118 2014 TOWN & COUNTY TAXES 044200 RECEIVER'S STUB 6.003-2-14 Town of: Freedom Pay By: 01/31/2014 **Bank Code** 0.00 1.004.10 1.004.10 School: Yorkshire/pioneer 02/28/2014 10.04 1,004.10 1,014.14 Property Address: 11639 Rte 98 TOTAL TAXES DUE 03/31/2014 20.08 1,004.10 1,024.18 \$1,004.10

Bly Joan Skretny Elaine S 11639 Rte 98 PO Box 15 Arcade, NY 14133



* For Fiscal Year 01/01/2014 to 12/31/2014

* Warrant Date 12/11/2013

Bill No. Sequence No.

Page No.

000119

109 1 of 1

MAKE CHECKS PAYABLE TO:

Freedom Tax Collector 1188 Eagle Street POB 89 Sandusky, NY 14133

716-492-0961 ext 1

TO PAY IN PERSON

Wed 1-4PM (Jan only)

Thurs 1-4PM (Jan only) & 6-9PM

1188 Eagle St Mon 9:00AM-1PM

Fri 9:00AM-1PM Sat 9:00AM - Noon

Bob Mckerrow & Sons Inc

PO Box 125

Sandusky, NY 14133

SWIS S/B/L ADDRESS & LEGAL DESCRIPTION & CK DIGIT

14.005-1-31.2 044200

Address: Eagle St Town of: Freedom

School: Yorkshire/pioneer

NYS Tax & Finance School District Code:

314 - Rural vac<10 Roll Sect. 1

Parcel Dimensions: 23.00 X 35.00

100

Account No.

Bank Code

Estimated State Aid:

CNTY 19,991,024

TOWN 101,000

PROPERTY TAXPAYER'S BILL OF RIGHTS

The Total Assessed Value of this property is:

The Uniform Percentage of Value used to establish assessments in your municipality was: The assessor estimates the Full Market Value of this property as of July 1, 2012 was:

100.00 100

If you feel your assessment is too high, you have the right to seek a reduction in the future. For further information, please talk to your assessor or go to www.cattco.org/real_property. Please note that the period for filing complaints

on the above assessment has passed.

eligible for a Sr. Citizen exemption. You must apply by 3/1. For more information, call your assessor at 716/492-0961

Value Tax Purpose Full Value Estimate Value Exemption Exemption Tax Purpose Full Value Estimate

PROPERTY TAX Taxing Purpose	<u>KES</u>	Total Tax Levy	% Change From <u>Prior Year</u>	Taxable Assessed Value or Units	Rates per \$1000 or per Unit	Tax Amount
County Tax - 2014		974,852	6.0	100.00	8.311893	0.83
Medicaid		572,071	-1.1	100.00	4.877657	0.49
Town Tax - 2014		470,669	0.5	100.00	4.008312	0.40
Arcade Fire	TOTAL	51,819	8.6	100.00	.610259	0.06
Light	TOTAL	2,500	0.0	100.00	.245637	0.02
If 65 or over, and t	his is your prima	ry residence, you may be				

Property description(s): 38 06 03

PENALTY SCHEDULE	Penaity/Interest	<u>Amount</u>	Total Due
Due By: 01/31/2014	0.00	1.80	1.80
02/28/2014	0.02	1.80	1.82
03/31/2014	0.04	1.80	1.84

TOTAL TAXES DUE

\$1.80

Apply For Third Party Notification By: 12/15/2014

CHECK BOX [] AND RETURN ENTIRE BILL FOR RECEIPT

Bill No. 000119 2014 TOWN & COUNTY TAXES 044200 14.005-1-31.2 RECEIVER'S STUB Town of: Freedom 1.80 Bank Code Pay By: 01/31/2014 0.00 1.80 School: Yorkshire/pioneer 02/28/2014 0.02 1.80 1.82 Property Address: TOTAL TAXES DUE Eagle St 03/31/2014 0.04 1.80 1.84 \$1.80

Bob Mckerrow & Sons Inc

PO Box 125

Sandusky, NY 14133



* For Fiscal Year 01/01/2014 to 12/31/2014

* Warrant Date 12/11/2013

Bill No. Sequence No.

000120

Page No.

110 1 of 1

MAKE CHECKS PAYABLE TO:

Freedom Tax Collector 1188 Eagle Street POB 89 Sandusky, NY 14133

716-492-0961 ext 1

TO PAY IN PERSON

1188 Eagle St Mon 9:00AM-1PM Wed 1-4PM (Jan only)

Thurs 1-4PM (Jan only) & 6-9PM

Fri 9:00AM-1PM

Sat 9:00AM - Noon

Bob McKerrow & Sons Inc

PO Box 125

Sandusky, NY 14133

SWIS S/B/L ADDRESS & LEGAL DESCRIPTION & CK DIGIT

044200 14.005-1-34 Address: 11460 Rte 98 Town of: Freedom

Yorkshire/pioneer School:

NYS Tax & Finance School District Code:

500

500

100.00

314 - Rural vac<10 Roll Sect. 1 **Parcel Dimensions:** 122.64 X 69.96

Account No.

Bank Code

Estimated State Aid:

CNTY 19,991,024

TOWN 101,000

PROPERTY TAXPAYER'S BILL OF RIGHTS

The Total Assessed Value of this property is:

The Uniform Percentage of Value used to establish assessments in your municipality was: The assessor estimates the Full Market Value of this property as of July 1, 2012 was:

If you feel your assessment is too high, you have the right to seek a reduction in the future. For further information, please talk to your assessor or go to www.cattco.org/real_property. Please note that the period for filing complaints

on the above assessment has passed.

For more information, call your assessor at 716/492-0961

Exemption	<u>Value</u>	Tax Purpose	Full Value Estimate	Exemption	Value	Tax Purpose	Full Value Estimate
------------------	--------------	-------------	---------------------	------------------	-------	-------------	---------------------

PROPERTY TA Taxing Purpose		Total Tax Levy	% Change From <u>Prior Year</u>	Taxable Assessed Value or Units	Rates per \$1000 or per Unit	Tax Amount
County Tax - 201	4	974,852	6.0	500.00	8.311893	4.16
Medicaid		572,071	-1.1	500.00	4.877657	2.44
Town Tax - 2014		470,669	0.5	500.00	4.008312	2.00
Arcade Fire	TOTAL	51,819	8.6	500.00	.610259	0.31
Light	TOTAL	2,500	0.0	500.00	.245637	0.12
If 65 or over, and	this is your prima	ry residence, you may be				
eligible for a Sr. C	Citizen exemption	You must apply by 3/1.				

Property description(s): 38 06 03

PENALTY SCHEDULE	Penaity/Interest	Amount	<u> 1 otal Due</u>	TOTAT
Due By: 01/31/2014	0.00	9.03	9.03	TOTAL
02/28/2014	0.09	9.03	9.12	
03/31/2014	0.18	9.03	9.21	

L TAXES DUE

\$9.03

Apply For Third Party Notification By: 12/15/2014

CHECK BOX [] AND RETURN ENTIRE BILL FOR RECEIPT

		2014 TOWN & (COUNTY TAX	XES		Bill No.	000120
Town of:	Freedom	RECEIVER'S	STUB			044200	14.005-1-34
School:	Yorkshire/pioneer	Pay By: 01/31/2014	0.00	9.03	9.03	Bank Code	
Property Address:	11460 Rte 98	02/28/2014	0.09	9.03	9.12	TOTAL T	AXES DUE
		03/31/2014	0.18	9.03	9.21		\$9.03

Bob McKerrow & Sons Inc

PO Box 125

Sandusky, NY 14133



* For Fiscal Year 01/01/2014 to 12/31/2014

* Warrant Date 12/11/2013

Bill No. Sequence No.

000121 111

Page No.

1 of 1

MAKE CHECKS PAYABLE TO:

Freedom Tax Collector 1188 Eagle Street POB 89 Sandusky, NY 14133

716-492-0961 ext 1

TO PAY IN PERSON

1188 Eagle St Mon 9:00AM-1PM

Wed 1-4PM (Jan only)

Thurs 1-4PM (Jan only) & 6-9PM

Fri 9:00AM-1PM Sat 9:00AM - Noon

Boberg Alan F Boberg Georgette E 2322 Edmunds Rd Delevan, NY 14042

SWIS S/B/L ADDRESS & LEGAL DESCRIPTION & CK DIGIT

13.004-1-2.2 044200

Address: 2322 Edmunds Rd

Town of: Freedom

School: Yorkshire/pioneer

NYS Tax & Finance School District Code:

333,400

100.00

333,400

112 - Dairy farm Roll Sect. 1

Parcel Acreage: 195.75

Account No. 1127

Bank Code

CNTY 19,991,024 **Estimated State Aid:**

TOWN 101,000

PROPERTY TAXPAYER'S BILL OF RIGHTS

The Total Assessed Value of this property is:

The Uniform Percentage of Value used to establish assessments in your municipality was:

The assessor estimates the Full Market Value of this property as of July 1, 2012 was:

If you feel your assessment is too high, you have the right to seek a reduction in the future. For further information, please talk to your assessor or go to www.cattco.org/real_property. Please note that the period for filing complaints

on the above assessment has passed.

Value Tax Purpose Full Value Estimate Value Exemption Exemption Tax Purpose Full Value Estimate Ag Distout 103,046 CO/TOWN/SCH 103,046

PROPERTY TAXE	<u>S</u>	m . 1 m . r	% Change From	Taxable Assessed Value or Units	Rates per \$1000	T
Taxing Purpose		Total Tax Levy	<u>Prior Year</u>		<u>or per Unit</u>	Tax Amount
County Tax - 2014		974,852	6.0	230,354.00	8.311893	1,914.68
Medicaid		572,071	-1.1	230,354.00	4.877657	1,123.59
Town Tax - 2014		470,669	0.5	230,354.00	4.008312	923.33
Delevan Fire	TOTAL	9,000	0.0	333,400.00	.386094	128.72
If 65 or over, and this	s is your prima	ry residence, you may be				

MAY BE SUBJECT TO PAYMENT UNDER AG DIST LAW UNTIL 2020

eligible for a Sr. Citizen exemption. You must apply by 3/1. For more information, call your assessor at 716/492-0961

Property description(s): 12/20 06 04

Penalty/Interest	<u>Amount</u>	Total Due
0.00	4,090.32	4,090.32
40.90	4,090.32	4,131.22
81.81	4,090.32	4,172.13
	0.00 40.90	0.00 4,090.32 40.90 4,090.32

TOTAL TAXES DUE

\$4,090.32

Apply For Third Party Notification By: 12/15/2014

Freedom

Yorkshire/pioneer

2322 Edmunds Rd

CHECK BOX [] AND RETURN ENTIRE BILL FOR RECEIPT

2014 TOWN & COUNTY TAXES RECEIVER'S STUB

Pay By: 01/31/2014 0.00

02/28/2014

03/31/2014

40.90 81.81

4,090.32 4,090.32

4,090.32 Bank Code 4,131.22 4,172.13

044200 13.004-1-2.2

Bill No.

TOTAL TAXES DUE

\$4,090.32

000121

Boberg Alan F Boberg Georgette E 2322 Edmunds Rd Delevan, NY 14042

Town of:

School:

Property Address:



4,090.32

* For Fiscal Year 01/01/2014 to 12/31/2014

* Warrant Date 12/11/2013

Bill No. Sequence No.

000122

Page No.

112

1 of 1

MAKE CHECKS PAYABLE TO:

Freedom Tax Collector 1188 Eagle Street POB 89 Sandusky, NY 14133

716-492-0961 ext 1

TO PAY IN PERSON

1188 Eagle St Mon 9:00AM-1PM Wed 1-4PM (Jan only)

Thurs 1-4PM (Jan only) & 6-9PM

Fri 9:00AM-1PM Sat 9:00AM - Noon

Boberg Daniel F

11123 Brown School House

Freedom, NY 14065

SWIS S/B/L ADDRESS & LEGAL DESCRIPTION & CK DIGIT

13.002-1-21.1 044200

Address: 11123 Brown School House Rd

Town of: Freedom

School: Yorkshire/pioneer

NYS Tax & Finance School District Code:

112 - Dairy farm Roll Sect. 1

Parcel Acreage: 216.32

Account No. 0065

Bank Code

CNTY 19,991,024 **Estimated State Aid:** 324,600

100.00

324,600

TOWN 101,000

PROPERTY TAXPAYER'S BILL OF RIGHTS

The Total Assessed Value of this property is:

The Uniform Percentage of Value used to establish assessments in your municipality was: The assessor estimates the Full Market Value of this property as of July 1, 2012 was:

If you feel your assessment is too high, you have the right to seek a reduction in the future. For further information, please talk to your assessor or go to www.cattco.org/real_property. Please note that the period for filing complaints

on the above assessment has passed.

Full Value Estimate Value Exemption Value Tax Purpose Exemption Tax Purpose Full Value Estimate Ag Dist 96,152 CO/TOWN/SCH 96,152

PROPERTY TAXE Taxing Purpose	<u>SS</u>	Total Tax Levy	% Change From <u>Prior Year</u>	Taxable Assessed Value or Units	Rates per \$1000 or per Unit	<u>Tax Amount</u>
County Tax - 2014		974,852	6.0	228,448.00	8.311893	1,898.84
Medicaid		572,071	-1.1	228,448.00	4.877657	1,114.29
Town Tax - 2014		470,669	0.5	228,448.00	4.008312	915.69
Arcade Fire	TOTAL	51,819	8.6	324,600.00	.610259	198.09
If 65 or over, and thi	s is your prima	ry residence, you may be				

eligible for a Sr. Citizen exemption. You must apply by 3/1. For more information, call your assessor at 716/492-0961

MAY BE SUBJECT TO PAYMENT UNDER AG DIST LAW UNTIL 2017

Property description(s): 13 06 04

PENALTY SCHEDULE	Penalty/Interest	<u>Amount</u>	Total Due	TOTAL
Due By: 01/31/2014	0.00	4,126.91	4,126.91	TOTAI
02/28/2014	41.27	4,126.91	4,168.18	
03/31/2014	82.54	4,126.91	4,209.45	

L TAXES DUE

\$4,126.91

\$4,126.91

Apply For Third Party Notification By: 12/15/2014

CHECK BOX [] AND RETURN ENTIRE BILL FOR RECEIPT

Bill No. 000122 2014 TOWN & COUNTY TAXES 044200 13.002-1-21.1 RECEIVER'S STUB Town of: Freedom Pay By: 01/31/2014 **Bank Code** 0.00 4.126.91 4.126.91 School: Yorkshire/pioneer 02/28/2014 41.27 4,126.91 4,168.18 Property Address: 11123 Brown School House Rd TOTAL TAXES DUE 03/31/2014 82.54 4,126.91 4,209.45

Boberg Daniel F 11123 Brown School House Freedom, NY 14065



* For Fiscal Year 01/01/2014 to 12/31/2014

* Warrant Date 12/11/2013

Bill No. Sequence No.

2.00

Page No.

000123 113

1 of 1

MAKE CHECKS PAYABLE TO:

Freedom Tax Collector 1188 Eagle Street POB 89 Sandusky, NY 14133

716-492-0961 ext 1

TO PAY IN PERSON 1188 Eagle St Mon 9:00AM-1PM

Wed 1-4PM (Jan only)

Thurs 1-4PM (Jan only) & 6-9PM

Fri 9:00AM-1PM Sat 9:00AM - Noon

Boberg Frederick F Boberg Agnes 2298 Edmunds Rd Delevan, NY 14042-9674

SWIS S/B/L ADDRESS & LEGAL DESCRIPTION & CK DIGIT

13.004-1-2.1 044200

Address: 2298 Edmunds Rd

Town of: Freedom

School: Yorkshire/pioneer

NYS Tax & Finance School District Code:

210 - 1 Family Res Roll Sect. 1

Parcel Acreage:

Account No.

Bank Code

CNTY 19,991,024 **Estimated State Aid:** 96,400

100.00

96,400

TOWN 101,000

PROPERTY TAXPAYER'S BILL OF RIGHTS

The Total Assessed Value of this property is:

The Uniform Percentage of Value used to establish assessments in your municipality was: The assessor estimates the Full Market Value of this property as of July 1, 2012 was:

If you feel your assessment is too high, you have the right to seek a reduction in the future. For further information, please talk to your assessor or go to www.cattco.org/real_property. Please note that the period for filing complaints

on the above assessment has passed.

For more information, call your assessor at 716/492-0961

Exemption	<u>Value</u> <u>Tax Purpose</u>	Full Value Estimate	<u>Exemption</u>	<u>Value</u> <u>Tax Purpose</u>	Full Value Estimate
Aged C/t	48,200 COUNTY	48,200	Aged C/t	48,200 TOWN	48,200

PROPERTY TAXE Taxing Purpose	<u>ES</u>	<u>Total Tax Levy</u>	% Change From <u>Prior Year</u>	Taxable Assessed Value or Units	Rates per \$1000 or per Unit	Tax Amount
County Tax - 2014		974,852	6.0	48,200.00	8.311893	400.63
Medicaid		572,071	-1.1	48,200.00	4.877657	235.10
Town Tax - 2014		470,669	0.5	48,200.00	4.008312	193.20
Delevan Fire	TOTAL	9,000	0.0	96,400.00	.386094	37.22
If 65 or over, and this is your primary residence, you may be						
eligible for a Sr. Citizen exemption. You must apply by 3/1.						

Property description(s): 12/20 06 04

Penalty/Interest	Amount	<u> 1 otal Due</u>
0.00	866.15	866.15
8.66	866.15	874.81
17.32	866.15	883.47
	0.00 8.66	0.00 866.15 8.66 866.15

TOTAL TAXES DUE

\$866.15

Apply For Third Party Notification By: 12/15/2014

CHECK BOX [] AND RETURN ENTIRE BILL FOR RECEIPT

Bill No. 000123 2014 TOWN & COUNTY TAXES 044200 13.004-1-2.1 RECEIVER'S STUB Town of: Freedom 866.15 Bank Code Pay By: 01/31/2014 0.00 866.15 School: Yorkshire/pioneer 02/28/2014 8.66 866.15 874.81 Property Address: 2298 Edmunds Rd TOTAL TAXES DUE 03/31/2014 883.47 17.32 866.15 \$866.15

Boberg Frederick F Boberg Agnes 2298 Edmunds Rd Delevan, NY 14042-9674



* For Fiscal Year 01/01/2014 to 12/31/2014

* Warrant Date 12/11/2013

Bill No. Sequence No.

000124

Page No.

114 1 of 1

MAKE CHECKS PAYABLE TO:

Freedom Tax Collector 1188 Eagle Street POB 89 Sandusky, NY 14133

716-492-0961 ext 1

TO PAY IN PERSON

1188 Eagle St Mon 9:00AM-1PM

Wed 1-4PM (Jan only)

Thurs 1-4PM (Jan only) & 6-9PM

Fri 9:00AM-1PM Sat 9:00AM - Noon

School:

044200

Address:

Town of:

NYS Tax & Finance School District Code:

Yorkshire/pioneer

Freedom

210 - 1 Family Res Roll Sect. 1

155,600

100.00

155,600

SWIS S/B/L ADDRESS & LEGAL DESCRIPTION & CK DIGIT

10716 Marble Springs Rd

Parcel Acreage: 3.20

13.004-1-11.3

Account No.

Estimated State Aid:

Bank Code

CNTY 19,991,024 TOWN 101,000

Boberg Joseph F Boberg Cindy S

10716 Marble Springs Rd Delevan, NY 14042

PROPERTY TAXPAYER'S BILL OF RIGHTS

The Total Assessed Value of this property is:

The Uniform Percentage of Value used to establish assessments in your municipality was:

The assessor estimates the Full Market Value of this property as of July 1, 2012 was:

If you feel your assessment is too high, you have the right to seek a reduction in the future. For further information, please talk to your assessor or go to www.cattco.org/real_property. Please note that the period for filing complaints on the above assessment has passed.

For more information, call your assessor at 716/492-0961

Value Tax Purpose Full Value Estimate Value Exemption Exemption Tax Purpose Full Value Estimate

PROPERTY TAXE Taxing Purpose	<u>s</u>	Total Tax Levy	% Change From Prior Year	Taxable Assessed Value or Units	Rates per \$1000 or per Unit	Tax Amount
Taxing Turposc		Total Tax Levy	11101 Ital		or per cint	1 ax Amount
County Tax - 2014		974,852	6.0	155,600.00	8.311893	1,293.33
Medicaid		572,071	-1.1	155,600.00	4.877657	758.96
Town Tax - 2014		470,669	0.5	155,600.00	4.008312	623.69
Delevan Fire	TOTAL	9,000	0.0	155,600.00	.386094	60.08
If 65 or over, and this is your primary residence, you may be						
eligible for a Sr. Citizen exemption. You must apply by 3/1.						

Property description(s): 19 06 05

PENALTY SCHEDULE	Penalty/Interest	Amount	Total Due	
Due By: 01/31/2014	0.00	2,736.06	2,736.06	
02/28/2014	27.36	2,736.06	2,763.42	
03/31/2014	54.72	2,736.06	2,790.78	

TOTAL TAXES DUE

\$2,736.06

000124

Apply For Third Party Notification By: 12/15/2014

Yorkshire/pioneer

10716 Marble Springs Rd

CHECK BOX [] AND RETURN ENTIRE BILL FOR RECEIPT

2014 TOWN & COUNTY TAXES RECEIVER'S STUB Freedom

Pay By: 01/31/2014 0.00 2,736.06 2,736.06 02/28/2014 27.36 2,736.06 2,763.42 03/31/2014 54.72 2,736.06 2,790.78

TOTAL TAXES DUE \$2,736.06

044200 13.004-1-11.3

Bill No.

Bank Code

Boberg Joseph F Boberg Cindy S 10716 Marble Springs Rd Delevan, NY 14042

Town of:

School:

Property Address:



* For Fiscal Year 01/01/2014 to 12/31/2014

* Warrant Date 12/11/2013

Bill No. Sequence No.

000125 115 1 of 1

Roll Sect. 1

Page No.

MAKE CHECKS PAYABLE TO:

Freedom Tax Collector 1188 Eagle Street POB 89 Sandusky, NY 14133

716-492-0961 ext 1

TO PAY IN PERSON

1188 Eagle St Mon 9:00AM-1PM

Wed 1-4PM (Jan only)

Thurs 1-4PM (Jan only) & 6-9PM

Fri 9:00AM-1PM Sat 9:00AM - Noon

Bonds Heidi L 11233 Scotch Rd Freedom, NY 14065

SWIS S/B/L ADDRESS & LEGAL DESCRIPTION & CK DIGIT

14.002-2-37.1 044200

Address: 11233 Scotch Rd

Town of: Freedom

Yorkshire/pioneer School:

NYS Tax & Finance School District Code:

270 - Mfg housing 1.60

37,300

100.00

37,300

Parcel Acreage: Account No.

Bank Code

Estimated State Aid:

CNTY 19,991,024

TOWN 101,000

PROPERTY TAXPAYER'S BILL OF RIGHTS

The Total Assessed Value of this property is:

The Uniform Percentage of Value used to establish assessments in your municipality was:

The assessor estimates the Full Market Value of this property as of July 1, 2012 was:

If you feel your assessment is too high, you have the right to seek a reduction in the future. For further information, please talk to your assessor or go to www.cattco.org/real_property. Please note that the period for filing complaints on the above assessment has passed.

<u>Exemption</u>	<u>Value Tax Purpose</u> <u>Full</u>	Value Estimate	Exemption	<u>Value</u> <u>Tax Purpose</u>	Full Value Estimate
Wvet C/t	5,595 COUNTY/TOWN	5,595	Dvet C/t	11,190 COUNTY/TO	WN 11,190

PROPERTY TAX Taxing Purpose	ŒS	<u>Total Tax Levy</u>	% Change From <u>Prior Year</u>	Taxable Assessed Value or Units	Rates per \$1000 or per Unit	Tax Amount
County Tax - 2014		974,852	6.0	20,515.00	8.311893	170.52
Medicaid		572,071	-1.1	20,515.00	4.877657	100.07
Town Tax - 2014		470,669	0.5	20,515.00	4.008312	82.23
Arcade Fire	TOTAL	51,819	8.6	37,300.00	.610259	22.76
If 65 or over, and this is your primary residence, you may be						
eligible for a Sr. Citizen exemption. You must apply by 3/1.						
For more information, call your assessor at 716/492-0961						

Property description(s): 05 06 03 Ff 108.80

PENALTY SCHEDULE	Penalty/Interest	Amount	Total Due
Due By: 01/31/2014	0.00	375.58	375.58
02/28/2014	3.76	375.58	379.34
03/31/2014	7.51	375.58	383.09

TOTAL TAXES DUE

\$375.58

Apply For Third Party Notification By: 12/15/2014

CHECK BOX [] AND RETURN ENTIRE BILL FOR RECEIPT

Bill No. 000125 2014 TOWN & COUNTY TAXES 044200 14.002-2-37.1 RECEIVER'S STUB Town of: Freedom Pay By: 01/31/2014 **Bank Code** 0.00 375.58 375.58 School: Yorkshire/pioneer 02/28/2014 3.76 375.58 379.34 Property Address: 11233 Scotch Rd TOTAL TAXES DUE 03/31/2014 7.51 375.58 383.09 \$375.58

Bonds Heidi L 11233 Scotch Rd Freedom, NY 14065



* For Fiscal Year 01/01/2014 to 12/31/2014

* Warrant Date 12/11/2013

Bill No. Sequence No.

2.83

000126

Page No.

116 1 of 1

MAKE CHECKS PAYABLE TO:

Freedom Tax Collector 1188 Eagle Street POB 89 Sandusky, NY 14133

716-492-0961 ext 1

TO PAY IN PERSON

1188 Eagle St Mon 9:00AM-1PM

Wed 1-4PM (Jan only)

Thurs 1-4PM (Jan only) & 6-9PM

Fri 9:00AM-1PM Sat 9:00AM - Noon

Bookmiller Charles F Bookmiller Kathleen A 11801 Sparks Rd Freedom, NY 14065

SWIS S/B/L ADDRESS & LEGAL DESCRIPTION & CK DIGIT

6.003-1-8 044200

Address: 11801 Sparks Rd

Town of: Freedom

School: Yorkshire/pioneer

NYS Tax & Finance School District Code:

25,100

100.00

25,100

270 - Mfg housing Roll Sect. 1

Parcel Acreage:

Account No.

Estimated State Aid:

Bank Code

CNTY 19,991,024

TOWN 101,000

PROPERTY TAXPAYER'S BILL OF RIGHTS

The Total Assessed Value of this property is:

The Uniform Percentage of Value used to establish assessments in your municipality was:

The assessor estimates the Full Market Value of this property as of July 1, 2012 was:

If you feel your assessment is too high, you have the right to seek a reduction in the future. For further information, please talk to your assessor or go to www.cattco.org/real_property. Please note that the period for filing complaints on the above assessment has passed.

For more information, call your assessor at 716/492-0961

Value Tax Purpose Full Value Estimate Value Exemption Exemption Tax Purpose Full Value Estimate 3,765 COUNTY/TOWN Wvet C/t 3,765

PROPERTY TAXES Taxing Purpose	Total Tax Levy	% Change From <u>Prior Year</u>	Taxable Assessed Value or Units	Rates per \$1000 or per Unit	Tax Amount
County Tax - 2014	974,852	6.0	21,335.00	8.311893	177.33
Medicaid	572,071	-1.1	21,335.00	4.877657	104.06
Town Tax - 2014	470,669	0.5	21,335.00	4.008312	85.52
Arcade Fire TOTAI	51,819	8.6	25,100.00	.610259	15.32
If 65 or over, and this is your primary residence, you may be					
eligible for a Sr. Citizen exemption. You must apply by 3/1.					

Property description(s): 07 06 04

PENALTY SCHEDULE	Penaity/Interest	<u>Amount</u>	Total Due
Due By: 01/31/2014	0.00	382.23	382.23
02/28/2014	3.82	382.23	386.05
03/31/2014	7.64	382.23	389.87

TOTAL TAXES DUE

\$382.23

Apply For Third Party Notification By: 12/15/2014

CHECK BOX [] AND RETURN ENTIRE BILL FOR RECEIPT

Bill No. 000126 2014 TOWN & COUNTY TAXES RECEIVER'S STUB 044200 6.003-1-8 Freedom Town of: Pay By: 01/31/2014 **Bank Code** 0.00 382.23 382.23 School: Yorkshire/pioneer 02/28/2014 3.82 382.23 386.05 Property Address: TOTAL TAXES DUE 11801 Sparks Rd 03/31/2014 7.64 382.23 389.87 \$382.23

Bookmiller Charles F Bookmiller Kathleen A 11801 Sparks Rd Freedom, NY 14065



* For Fiscal Year 01/01/2014 to 12/31/2014

* Warrant Date 12/11/2013

Bill No. Sequence No.

000127 117

Page No.

1 of 1

MAKE CHECKS PAYABLE TO:

Freedom Tax Collector 1188 Eagle Street POB 89 Sandusky, NY 14133

716-492-0961 ext 1

TO PAY IN PERSON

1188 Eagle St Mon 9:00AM-1PM

Wed 1-4PM (Jan only)

Thurs 1-4PM (Jan only) & 6-9PM

Fri 9:00AM-1PM Sat 9:00AM - Noon

Yorkshire/pioneer School: NYS Tax & Finance School District Code:

22.002-2-8.2

Freedom

SWIS S/B/L ADDRESS & LEGAL DESCRIPTION & CK DIGIT

210 - 1 Family Res Roll Sect. 1

9.45

2054 Cheeseman Hill Rd

Parcel Acreage: Account No.

Bank Code

044200

Address:

Town of:

Estimated State Aid:

CNTY 19,991,024

TOWN 101,000

PROPERTY TAXPAYER'S BILL OF RIGHTS

Boquard Gregg

2054 Cheeseman Hill Rd Delevan, NY 14042

The Total Assessed Value of this property is:

For more information, call your assessor at 716/492-0961

The Uniform Percentage of Value used to establish assessments in your municipality was:

The assessor estimates the Full Market Value of this property as of July 1, 2012 was:

If you feel your assessment is too high, you have the right to seek a reduction in the future. For further information, please talk to your assessor or go to www.cattco.org/real_property. Please note that the period for filing complaints on the above assessment has passed.

Value Tax Purpose Full Value Estimate Exemption

Value Exemption Tax Purpose Full Value Estimate

182,600

100.00

182,600

PROPERTY TAXE	<u>ES</u>		% Change From	Taxable Assessed Value or Units	Rates per \$1000	
Taxing Purpose		Total Tax Levy	Prior Year	Tunusci i zisesseu Vuitue or einius	or per Unit	Tax Amount
County Tax - 2014		974,852	6.0	182,600.00	8.311893	1,517.75
Medicaid		572,071	-1.1	182,600.00	4.877657	890.66
Town Tax - 2014		470,669	0.5	182,600.00	4.008312	731.92
Delevan Fire	TOTAL	9,000	0.0	182,600.00	.386094	70.50
If 65 or over, and this is your primary residence, you may be						
eligible for a Sr. Citizen exemption. You must apply by 3/1.						

Property description(s): 10 06 04

PENALTY SCHEDULE	Penalty/Interest	<u>Amount</u>	Total Due
Due By: 01/31/2014	0.00	3,210.83	3,210.83
02/28/2014	32.11	3,210.83	3,242.94
03/31/2014	64.22	3,210.83	3,275.05

TOTAL TAXES DUE

\$3,210.83

Apply For Third Party Notification By: 12/15/2014

CHECK BOX [] AND RETURN ENTIRE BILL FOR RECEIPT

2014 TOWN & COUNTY TAXES RECEIVER'S STUB

Pay By: 01/31/2014 0.00 3.210.83 02/28/2014 32.11 3,210.83 03/31/2014 64.22 3,210.83 3.210.83 3,242.94 3,275.05

Bill No. 000127 044200 22.002-2-8.2

Bank Code

TOTAL TAXES DUE

\$3,210.83

Boquard Gregg 2054 Cheeseman Hill Rd Delevan, NY 14042

Town of:

School:

Property Address:

Freedom

Yorkshire/pioneer

2054 Cheeseman Hill Rd



* For Fiscal Year 01/01/2014 to 12/31/2014

* Warrant Date 12/11/2013

Bill No. Sequence No.

000128 118

Page No.

1 of 1

MAKE CHECKS PAYABLE TO:

Freedom Tax Collector 1188 Eagle Street POB 89 Sandusky, NY 14133

716-492-0961 ext 1

TO PAY IN PERSON

1188 Eagle St Mon 9:00AM-1PM Wed 1-4PM (Jan only)

Thurs 1-4PM (Jan only) & 6-9PM

Fri 9:00AM-1PM Sat 9:00AM - Noon

Borer John M Borer Bethany A 10946 Osmun Rd Freedom, NY 14065

SWIS S/B/L ADDRESS & LEGAL DESCRIPTION & CK DIGIT

6.004-1-10.3 044200 Address: 175 Bray Rd Town of: Freedom

School: Yorkshire/pioneer

NYS Tax & Finance School District Code:

120 - Field crops Roll Sect. 1

Parcel Acreage: 208.80

Account No.

Bank Code

CNTY 19,991,024 **Estimated State Aid:** 212,600

100.00

212,600

TOWN 101,000

PROPERTY TAXPAYER'S BILL OF RIGHTS

The Total Assessed Value of this property is:

The Uniform Percentage of Value used to establish assessments in your municipality was: The assessor estimates the Full Market Value of this property as of July 1, 2012 was:

If you feel your assessment is too high, you have the right to seek a reduction in the future. For further information, please talk to your assessor or go to www.cattco.org/real_property. Please note that the period for filing complaints on the above assessment has passed.

Exemption	<u>Value</u> <u>Tax Purpose</u> <u>Full Value E</u>	stimate Exemption	<u>Value</u> <u>Tax Purpose</u>	Full Value Estimate
Ag Dist	113,351 CO/TOWN/SCH 113,35	1		

PROPERTY TAX Taxing Purpose	<u>ES</u>	Total Tax Levy	% Change From <u>Prior Year</u>	Taxable Assessed Value or Units	Rates per \$1000 or per Unit	Tax Amount
County Tax - 2014		974,852	6.0	99,249.00	8.311893	824.95
Medicaid		572,071	-1.1	99,249.00	4.877657	484.10
Town Tax - 2014		470,669	0.5	99,249.00	4.008312	397.82
Arcade Fire	TOTAL	51,819	8.6	212,600.00	.610259	129.74
If 65 or over, and this is your primary residence, you may be						
eligible for a Sr. Citizen exemption. You must apply by 3/1.						

MAY BE SUBJECT TO PAYMENT UNDER AG DIST LAW UNTIL 2017

For more information, call your assessor at 716/492-0961

Property description(s): 08 06 03

Penalty/Interest	<u>Amount</u>	<u> 1 otai Due</u>
0.00	1,836.61	1,836.61
18.37	1,836.61	1,854.98
36.73	1,836.61	1,873.34
	0.00 18.37	0.00 1,836.61 18.37 1,836.61

TOTAL TAXES DUE

\$1,836.61

Apply For Third Party Notification By: 12/15/2014

CHECK BOX [] AND RETURN ENTIRE BILL FOR RECEIPT

Bill No. 000128 2014 TOWN & COUNTY TAXES 044200 6.004-1-10.3 RECEIVER'S STUB Freedom Town of: Pay By: 01/31/2014 **Bank Code** 0.00 1.836.61 1.836.61 School: Yorkshire/pioneer 02/28/2014 18.37 1,836.61 1,854.98 Property Address: TOTAL TAXES DUE 175 Bray Rd 03/31/2014 1,836.61 1,873.34 36.73 \$1,836.61

Borer John M Borer Bethany A 10946 Osmun Rd Freedom, NY 14065



* For Fiscal Year 01/01/2014 to 12/31/2014

* Warrant Date 12/11/2013

Bill No. Sequence No.

000129

Page No.

119 1 of 1

MAKE CHECKS PAYABLE TO:

Freedom Tax Collector 1188 Eagle Street POB 89 Sandusky, NY 14133

716-492-0961 ext 1

Ag Dist

TO PAY IN PERSON

1188 Eagle St Mon 9:00AM-1PM Wed 1-4PM (Jan only)

Thurs 1-4PM (Jan only) & 6-9PM

Fri 9:00AM-1PM Sat 9:00AM - Noon

Borer Marianne 17 Deacon Dr Arcade, NY 1409

SWIS S/B/L ADDRESS & LEGAL DESCRIPTION & CK DIGIT

14.002-2-16 044200

Address: Scotch Rd & Dow Rd

Town of: Freedom

School: Yorkshire/pioneer

NYS Tax & Finance School District Code:

23,300

100.00

23,300

322 - Rural vac>10 Roll Sect. 1

Parcel Acreage:

Account No. 0830

Bank Code

CNTY 19,991,024 **Estimated State Aid:**

13.78

TOWN 101,000

PROPERTY TAXPAYER'S BILL OF RIGHTS

The Total Assessed Value of this property is:

The Uniform Percentage of Value used to establish assessments in your municipality was:

12,428 CO/TOWN/SCH

The assessor estimates the Full Market Value of this property as of July 1, 2012 was:

If you feel your assessment is too high, you have the right to seek a reduction in the future. For further information,

12,428

please talk to your assessor or go to www.cattco.org/real_property. Please note that the period for filing complaints on the above assessment has passed. Full Value Estimate Value Exemption Value Tax Purpose Exemption Tax Purpose Full Value Estimate

PROPERTY TAX Taxing Purpose	KES	<u>Total Tax Levy</u>	% Change From <u>Prior Year</u>	Taxable Assessed Value or Units	Rates per \$1000 or per Unit	Tax Amount
County Tax - 2014	ļ	974,852	6.0	10,872.00	8.311893	90.37
Medicaid		572,071	-1.1	10,872.00	4.877657	53.03
Town Tax - 2014		470,669	0.5	10,872.00	4.008312	43.58
Arcade Fire	TOTAL	51,819	8.6	23,300.00	.610259	14.22

Arcade Fire TOTAL 51,819 If 65 or over, and this is your primary residence, you may be eligible for a Sr. Citizen exemption. You must apply by 3/1. For more information, call your assessor at 716/492-0961

MAY BE SUBJECT TO PAYMENT UNDER AG DIST LAW UNTIL 2017

Property description(s): 05 06 03

PENALTY SCHEDULE	Penalty/Interest	<u>Amount</u>	Total Due
Due By: 01/31/2014	0.00	201.20	201.20
02/28/2014	2.01	201.20	203.21
03/31/2014	4.02	201.20	205.22

TOTAL TAXES DUE

\$201.20

Apply For Third Party Notification By: 12/15/2014

Freedom

Yorkshire/pioneer

Scotch Rd & Dow Rd

CHECK BOX [] AND RETURN ENTIRE BILL FOR RECEIPT

2014 TOWN & COUNTY TAXES RECEIVER'S STUB

Pay By: 01/31/2014 0.00 201.20

201.20 02/28/2014 2.01 201.20 203.21 03/31/2014 201.20 205.22 4.02

TOTAL TAXES DUE

Bill No.

044200

Bank Code

\$201.20

000129

14.002-2-16

Borer Marianne 17 Deacon Dr Arcade, NY 1409

Property Address:

Town of:

School:



* For Fiscal Year 01/01/2014 to 12/31/2014

* Warrant Date 12/11/2013

Bill No. Sequence No.

1.58

000130 120

Page No. 1 of 1

MAKE CHECKS PAYABLE TO:

Freedom Tax Collector 1188 Eagle Street POB 89 Sandusky, NY 14133

716-492-0961 ext 1

TO PAY IN PERSON

1188 Eagle St Mon 9:00AM-1PM

Wed 1-4PM (Jan only)

Thurs 1-4PM (Jan only) & 6-9PM

Fri 9:00AM-1PM Sat 9:00AM - Noon

Borer Marianne 10838 Osmun Rd Freedom, NY 14065

SWIS S/B/L ADDRESS & LEGAL DESCRIPTION & CK DIGIT

044200 14.002-3-9

Address: 507 Freedom Rd

Town of: Freedom

Yorkshire/pioneer School:

NYS Tax & Finance School District Code:

118,000

100.00

118,000

210 - 1 Family Res Roll Sect. 1

Parcel Acreage: Account No.

Estimated State Aid:

Bank Code

CNTY 19,991,024

TOWN 101,000

PROPERTY TAXPAYER'S BILL OF RIGHTS

The Total Assessed Value of this property is:

The Uniform Percentage of Value used to establish assessments in your municipality was:

The assessor estimates the Full Market Value of this property as of July 1, 2012 was:

If you feel your assessment is too high, you have the right to seek a reduction in the future. For further information, please talk to your assessor or go to www.cattco.org/real_property. Please note that the period for filing complaints

on the above assessment has passed.

For more information, call your assessor at 716/492-0961

Value Tax Purpose Full Value Estimate Value Exemption Exemption Tax Purpose Full Value Estimate

PROPERTY TAXES		% Change From	Taxable Assessed Value or Units	Rates per \$1000	
Taxing Purpose	Total Tax Levy	Prior Year		or per Unit	Tax Amount
County Tax - 2014	974,852	6.0	118,000.00	8.311893	980.80
Medicaid	572,071	-1.1	118,000.00	4.877657	575.56
Town Tax - 2014	470,669	0.5	118,000.00	4.008312	472.98
Arcade Fire TOTAL	51,819	8.6	118,000.00	.610259	72.01
If 65 or over, and this is your primary residence, you may be					
eligible for a Sr. Citizen exemption.	You must apply by 3/1.				

Property description(s): 21 06 03

PENALTY SCHEDULE	Penalty/Interest	<u>Amount</u>	Total Due
Due By: 01/31/2014	0.00	2,101.35	2,101.35
02/28/2014	21.01	2,101.35	2,122.36
03/31/2014	42.03	2,101.35	2,143.38

TOTAL TAXES DUE

\$2,101.35

Apply For Third Party Notification By: 12/15/2014

Yorkshire/pioneer

507 Freedom Rd

CHECK BOX [] AND RETURN ENTIRE BILL FOR RECEIPT

2014 TOWN & COUNTY TAXES RECEIVER'S STUB Town of: Freedom

Pay By: 01/31/2014 0.00 2.101.35 2.101.35 02/28/2014 21.01 2,101.35 03/31/2014 42.03 2,101.35

2,122.36 2,143.38

044200 14.002-3-9 **Bank Code**

Bill No.

TOTAL TAXES DUE \$2,101.35

000130

Borer Marianne 10838 Osmun Rd Freedom, NY 14065

School:

Property Address:



* For Fiscal Year 01/01/2014 to 12/31/2014

* Warrant Date 12/11/2013

Bill No. Sequence No.

000131

Page No.

MAKE CHECKS PAYABLE TO:

Freedom Tax Collector 1188 Eagle Street POB 89 Sandusky, NY 14133

716-492-0961 ext 1

TO PAY IN PERSON

1188 Eagle St Mon 9:00AM-1PM

Wed 1-4PM (Jan only)

Thurs 1-4PM (Jan only) & 6-9PM

Fri 9:00AM-1PM Sat 9:00AM - Noon

Borer Marianne A 17 Deacon Dr Arcade, NY 14009 SWIS S/B/L ADDRESS & LEGAL DESCRIPTION & CK DIGIT

14.004-1-7.2 044200 Address: 250 Baird Rd Town of: Freedom

School: Yorkshire/pioneer

NYS Tax & Finance School District Code:

414.500

100.00

240 - Rural res Roll Sect. 1 Parcel Acreage: 125.60

Account No.

Bank Code

Estimated State Aid:

CNTY 19,991,024

TOWN 101,000

PROPERTY TAXPAYER'S BILL OF RIGHTS

The Total Assessed Value of this property is:

The Uniform Percentage of Value used to establish assessments in your municipality was:

The assessor estimates the Full Market Value of this property as of July 1, 2012 was:

414,500 If you feel your assessment is too high, you have the right to seek a reduction in the future. For further information, please talk to your assessor or go to www.cattco.org/real_property. Please note that the period for filing complaints

on the above assessment has passed.

Value Tax Purpose Full Value Estimate Value Exemption Exemption Tax Purpose Full Value Estimate Ag Dist 70,244 CO/TOWN/SCH 70,244

PROPERTY TAXE	E <u>S</u>		% Change From	Taxable Assessed Value or Units	Rates per \$1000	
Taxing Purpose		Total Tax Levy	Prior Year	Tunus Tabbesseu Vunue of China	or per Unit	Tax Amount
County Tax - 2014		974,852	6.0	344,256.00	8.311893	2,861.42
Medicaid		572,071	-1.1	344,256.00	4.877657	1,679.16
Town Tax - 2014		470,669	0.5	344,256.00	4.008312	1,379.89
Arcade Fire	TOTAL	51,819	8.6	414,500.00	.610259	252.95
If 65 or over, and thi	is is your prima	ry residence, you may be				
eligible for a Sr. Citizen exemption. You must apply by 3/1.						

MAY BE SUBJECT TO PAYMENT UNDER AG DIST LAW UNTIL 2017

For more information, call your assessor at 716/492-0961

PENALTY SCHEDULE	Penalty/Interest	Amount	Total Due	TOTAL TAXES DUE	¢6 172 12
Due By: 01/31/2014	0.00	6,173.42	6,173.42	TOTAL TAXES DUE	\$6,173.42
02/28/2014	61.73	6,173.42	6,235.15		
03/31/2014	123 47	6 173 42	6 296 89		

Apply For Third Party Notification By: 12/15/2014

CHECK BOX [] AND RETURN ENTIRE BILL FOR RECEIPT

Bill No. 000131 2014 TOWN & COUNTY TAXES 044200 14.004-1-7.2 RECEIVER'S STUB Town of: Freedom Pay By: 01/31/2014 **Bank Code** 0.00 6.173.42 6.173.42 School: Yorkshire/pioneer 02/28/2014 61.73 6,173.42 6,235.15 250 Baird Rd Property Address: TOTAL TAXES DUE 03/31/2014 123.47 6,173.42 6,296.89 \$6,173.42

Borer Marianne A 17 Deacon Dr Arcade, NY 14009



* For Fiscal Year 01/01/2014 to 12/31/2014

* Warrant Date 12/11/2013

Bill No. Sequence No.

4.90

000132 122

Page No. 1 of 1

MAKE CHECKS PAYABLE TO:

Freedom Tax Collector 1188 Eagle Street POB 89 Sandusky, NY 14133

716-492-0961 ext 1

TO PAY IN PERSON

1188 Eagle St Mon 9:00AM-1PM

Wed 1-4PM (Jan only)

Thurs 1-4PM (Jan only) & 6-9PM

Fri 9:00AM-1PM Sat 9:00AM - Noon

Borth Karen A 7553 Scotland Rd Akron, NY 14009 SWIS S/B/L ADDRESS & LEGAL DESCRIPTION & CK DIGIT

13.002-1-3.4 044200

Address: 11272 Bixby Hill Rd

Town of: Freedom

School: Yorkshire/pioneer

NYS Tax & Finance School District Code:

14,600

100.00

14,600

314 - Rural vac<10 Roll Sect. 1

Parcel Acreage: Account No.

Bank Code

Estimated State Aid:

CNTY 19,991,024

TOWN 101,000

PROPERTY TAXPAYER'S BILL OF RIGHTS

The Total Assessed Value of this property is:

The Uniform Percentage of Value used to establish assessments in your municipality was:

The assessor estimates the Full Market Value of this property as of July 1, 2012 was:

If you feel your assessment is too high, you have the right to seek a reduction in the future. For further information, please talk to your assessor or go to www.cattco.org/real_property. Please note that the period for filing complaints

on the above assessment has passed.

For more information, call your assessor at 716/492-0961

Value Tax Purpose Full Value Estimate Value Exemption Exemption Tax Purpose Full Value Estimate

PROPERTY TAXE	<u>ES</u>		% Change From	Taxable Assessed Value or Units	Rates per \$1000	
Taxing Purpose		Total Tax Levy	Prior Year	Tunusci i zisesseu Vuitue or einius	or per Unit	Tax Amount
County Tax - 2014		974,852	6.0	14,600.00	8.311893	121.35
Medicaid		572,071	-1.1	14,600.00	4.877657	71.21
Town Tax - 2014		470,669	0.5	14,600.00	4.008312	58.52
Delevan Fire	TOTAL	9,000	0.0	14,600.00	.386094	5.64
If 65 or over, and this is your primary residence, you may be						
eligible for a Sr. Citizen exemption. You must apply by 3/1.						

Property description(s): 22 06 04

PENALTY SCHEDULE	Penalty/Interest	Amount	Total Due	
Due By: 01/31/2014	0.00	256.72	256.72	
02/28/2014	2.57	256.72	259.29	
03/31/2014	5.13	256.72	261.85	

TOTAL TAXES DUE

\$256.72

Apply For Third Party Notification By: 12/15/2014

CHECK BOX [] AND RETURN ENTIRE BILL FOR RECEIPT

Bill No. 000132 2014 TOWN & COUNTY TAXES 044200 13.002-1-3.4 RECEIVER'S STUB Freedom Town of: Pay By: 01/31/2014 **Bank Code** 0.00 256.72 256.72 School: Yorkshire/pioneer 02/28/2014 2.57 256.72 259.29 Property Address: 11272 Bixby Hill Rd TOTAL TAXES DUE 03/31/2014 5.13 256.72 261.85 \$256.72

Borth Karen A 7553 Scotland Rd Akron, NY 14009



* For Fiscal Year 01/01/2014 to 12/31/2014

* Warrant Date 12/11/2013

Bill No. Sequence No.

000133

Page No.

123 1 of 1

MAKE CHECKS PAYABLE TO:

Freedom Tax Collector 1188 Eagle Street POB 89 Sandusky, NY 14133

716-492-0961 ext 1

TO PAY IN PERSON

1188 Eagle St Mon 9:00AM-1PM Wed 1-4PM (Jan only)

Thurs 1-4PM (Jan only) & 6-9PM

Fri 9:00AM-1PM Sat 9:00AM - Noon

Borth Michael F 13456 Stage Rd Akron, NY 14001

SWIS S/B/L ADDRESS & LEGAL DESCRIPTION & CK DIGIT

044200 13.002-1-3.1

Address: 11334 Bixby Hill Rd

Town of: Freedom

School: Yorkshire/pioneer

NYS Tax & Finance School District Code:

118,900

100.00

118,900

270 - Mfg housing Roll Sect. 1

Parcel Acreage: 121.40 Account No.

Bank Code

Estimated State Aid:

CNTY 19,991,024

TOWN 101,000

PROPERTY TAXPAYER'S BILL OF RIGHTS

The Total Assessed Value of this property is:

The Uniform Percentage of Value used to establish assessments in your municipality was:

The assessor estimates the Full Market Value of this property as of July 1, 2012 was:

If you feel your assessment is too high, you have the right to seek a reduction in the future. For further information, please talk to your assessor or go to www.cattco.org/real_property. Please note that the period for filing complaints

on the above assessment has passed.

Value Tax Purpose Full Value Estimate Value Exemption Exemption Tax Purpose Full Value Estimate

PROPERTY TAXES Taxing Purpose	Total Tax Levy	% Change From <u>Prior Year</u>	Taxable Assessed Value or Units	Rates per \$1000 or per Unit	Tax Amount	
County Tax - 2014	974,852	6.0	118,900.00	8.311893	988.28	
Medicaid	572,071	-1.1	118,900.00	4.877657	579.95	
Town Tax - 2014	470,669	0.5	118,900.00	4.008312	476.59	
School Relevy					1,803.46	
Delevan Fire TOTAL	9,000	0.0	118,900.00	.386094	45.91	
If 65 or over, and this is your primary residence, you may be						
eligible for a Sr. Citizen exemption. You must apply by 3/1.						

Property description(s): 22 06 04

For more information, call your assessor at 716/492-0961

Ff 348.14

PENALTY SCHEDULE Penalty/Interest Amount **Total Due** Due By: 01/31/2014 0.00 3,894.19 3.894.19 02/28/2014 38.94 3,894.19 3.933.13 03/31/2014 77.88 3,894.19 3,972.07

TOTAL TAXES DUE

0.00

38.94

77.88

\$3,894.19

Apply For Third Party Notification By: 12/15/2014

CHECK BOX [] AND RETURN ENTIRE BILL FOR RECEIPT

2014 TOWN & COUNTY TAXES RECEIVER'S STUB

Bank Code 3.894.19

Bill No.

000133 044200 13.002-1-3.1

School: Property Address:

Town of:

Freedom Yorkshire/pioneer

11334 Bixby Hill Rd

Pay By: 01/31/2014 02/28/2014

03/31/2014

3.894.19 3,894.19

3,894.19

3,933.13 3,972.07

TOTAL TAXES DUE

\$3,894.19

Borth Michael F 13456 Stage Rd Akron, NY 14001



* For Fiscal Year 01/01/2014 to 12/31/2014

* Warrant Date 12/11/2013

Bill No. Sequence No.

65.06

000134

Page No.

124 1 of 1

MAKE CHECKS PAYABLE TO:

Freedom Tax Collector 1188 Eagle Street POB 89 Sandusky, NY 14133

716-492-0961 ext 1

TO PAY IN PERSON

1188 Eagle St Mon 9:00AM-1PM

Wed 1-4PM (Jan only)

Thurs 1-4PM (Jan only) & 6-9PM

Fri 9:00AM-1PM Sat 9:00AM - Noon

Bowers William S 10544 Sandbank Rd Freedom, NY 14065

SWIS S/B/L ADDRESS & LEGAL DESCRIPTION & CK DIGIT

044200 14.003-1-16

Address: 10544 Sandbank Rd

Town of: Freedom

School: Yorkshire/pioneer

NYS Tax & Finance School District Code:

129,900

100.00

240 - Rural res Roll Sect. 1

Parcel Acreage: Account No.

Bank Code

Estimated State Aid:

CNTY 19,991,024

TOWN 101,000

PROPERTY TAXPAYER'S BILL OF RIGHTS

The Total Assessed Value of this property is:

The Uniform Percentage of Value used to establish assessments in your municipality was:

The assessor estimates the Full Market Value of this property as of July 1, 2012 was:

129,900 If you feel your assessment is too high, you have the right to seek a reduction in the future. For further information, please talk to your assessor or go to www.cattco.org/real_property. Please note that the period for filing complaints on the above assessment has passed.

Value Tax Purpose Full Value Estimate Exemption Exemption Value Tax Purpose Full Value Estimate 10,522 COUNTY/TOWN Wvet C/t 10,522 Ag Dist 19.030 CO/TOWN/SCH 19,030

PROPERTY TAXES Taxing Purpose	Total Tax Levy	% Change From Prior Year	Taxable Assessed Value or Units	Rates per \$1000 or per Unit	Tax Amount		
County Tax - 2014	974.852	6.0	100.348.00	8.311893	834.08		
•	,						
Medicaid	572,071	-1.1	100,348.00	4.877657	489.46		
Town Tax - 2014	470,669	0.5	100,348.00	4.008312	402.23		
Famersville Fire TOT	AL 20,463	15.3	129,900.00	1.016363	132.03		
If 65 or over, and this is your primary residence, you may be							
eligible for a Sr. Citizen exemption. You must apply by 3/1.							

MAY BE SUBJECT TO PAYMENT UNDER AG DIST LAW UNTIL 2017

For more information, call your assessor at 716/492-0961

Property description(s): 27/35 06 03

PENALTY SCHEDULE	Penalty/Interest	Amount	Total Due	TOTAL TAX
Due By: 01/31/2014	0.00	1,857.80	1,857.80	TOTAL TAX
02/28/2014	18.58	1,857.80	1,876.38	
03/31/2014	37.16	1,857.80	1,894.96	

ES DUE

37.16

\$1,857.80

000134

\$1,857.80

14.003-1-16

044200

Apply For Third Party Notification By: 12/15/2014

1,894.96

CHECK BOX [] AND RETURN ENTIRE BILL FOR RECEIPT

Bill No. 2014 TOWN & COUNTY TAXES RECEIVER'S STUB Town of: Freedom Pay By: 01/31/2014 **Bank Code** 0.00 1.857.80 1.857.80 School: Yorkshire/pioneer 02/28/2014 18.58 1,857.80 1,876.38 Property Address: 10544 Sandbank Rd TOTAL TAXES DUE

03/31/2014

Bowers William S 10544 Sandbank Rd Freedom, NY 14065



1,857.80

* For Fiscal Year 01/01/2014 to 12/31/2014

* Warrant Date 12/11/2013

Bill No. Sequence No.

27.00

000135 125

Page No.

1 of 1

MAKE CHECKS PAYABLE TO:

Freedom Tax Collector 1188 Eagle Street POB 89 Sandusky, NY 14133

716-492-0961 ext 1

TO PAY IN PERSON

1188 Eagle St Mon 9:00AM-1PM

Wed 1-4PM (Jan only)

Thurs 1-4PM (Jan only) & 6-9PM

Fri 9:00AM-1PM Sat 9:00AM - Noon

Brasky James P PO Box 163 Sandusky, NY 14133 SWIS S/B/L ADDRESS & LEGAL DESCRIPTION & CK DIGIT

044200 6.003-3-4.9

Address: Sparks Rd (Off)

Town of: Freedom

School: Yorkshire/pioneer

NYS Tax & Finance School District Code:

26,400

100.00

322 - Rural vac>10 Roll Sect. 1

Parcel Acreage:

Account No.

Bank Code

Estimated State Aid:

CNTY 19,991,024

TOWN 101,000

PROPERTY TAXPAYER'S BILL OF RIGHTS

The Total Assessed Value of this property is:

The Uniform Percentage of Value used to establish assessments in your municipality was: The assessor estimates the Full Market Value of this property as of July 1, 2012 was:

26,400 If you feel your assessment is too high, you have the right to seek a reduction in the future. For further information, please talk to your assessor or go to www.cattco.org/real_property. Please note that the period for filing complaints

on the above assessment has passed.

Value Tax Purpose Full Value Estimate Value Exemption Exemption Tax Purpose Full Value Estimate

PROPERTY TAXE Taxing Purpose	<u>ES</u>	Total Tax Levy	% Change From <u>Prior Year</u>	Taxable Assessed Value or Units	Rates per \$1000 or per Unit	Tax Amount
County Tax - 2014		974,852	6.0	26,400.00	8.311893	219.43
Medicaid		572,071	-1.1	26,400.00	4.877657	128.77
Town Tax - 2014		470,669	0.5	26,400.00	4.008312	105.82
School Relevy						400.44
Arcade Fire	TOTAL	51,819	8.6	26,400.00	.610259	16.11
If 65 or over, and thi	s is your prima	ry residence, you may be				

eligible for a Sr. Citizen exemption. You must apply by 3/1. For more information, call your assessor at 716/492-0961

Taxes from one or more prior levies remain due and owing as of

12/10/12. For payment information contact the County Treasurers

Office at 716/701-3296 or 716/938-2290.

CONTINUED FAILURE TO PAY ALL OF THE TAXES LEVIED AGAINST THE

PROPERTY WILL RESULT IN THE LOSS OF YOUR PROPERTY.

Property description(s): 39 06 03

PENALTY SCHEDULE	Penalty/Interest	Amount	Total Due	TOTAL
Due By: 01/31/2014	0.00	870.57	870.57	TOTAL T
02/28/2014	8.71	870.57	879.28	
03/31/2014	17.41	870.57	887.98	

TAXES DUE

\$870.57

Apply For Third Party Notification By: 12/15/2014

Freedom

Yorkshire/pioneer

Sparks Rd (Off)

CHECK BOX [] AND RETURN ENTIRE BILL FOR RECEIPT

2014 TOWN & COUNTY TAXES RECEIVER'S STUB

03/31/2014

Pay By: 01/31/2014 0.00 870.57 02/28/2014 8.71 17.41

870.57 870.57 879.28 887.98 870.57

Bill No. 000135 044200 6.003-3-4.9

Bank Code

TOTAL TAXES DUE \$870.57

** Prior Taxes Due **

Brasky James P PO Box 163 Sandusky, NY 14133

Town of:

School:

Property Address:



* For Fiscal Year 01/01/2014 to 12/31/2014

* Warrant Date 12/11/2013

Bill No. Sequence No.

1.24

000136

Page No.

126 1 of 1

MAKE CHECKS PAYABLE TO:

Freedom Tax Collector 1188 Eagle Street POB 89 Sandusky, NY 14133

716-492-0961 ext 1

TO PAY IN PERSON

1188 Eagle St Mon 9:00AM-1PM

Wed 1-4PM (Jan only)

Thurs 1-4PM (Jan only) & 6-9PM

Fri 9:00AM-1PM Sat 9:00AM - Noon

Brasky Joseph Brasky Joyce 283 Rt 39 Bliss, NY 14024 SWIS S/B/L ADDRESS & LEGAL DESCRIPTION & CK DIGIT

14.005-1-4 044200 Address: 11545 Rte 98 Town of: Freedom

School: Yorkshire/pioneer

NYS Tax & Finance School District Code:

270 - Mfg housing Roll Sect. 1

Parcel Acreage:

Account No.

Bank Code

CNTY 19,991,024 **Estimated State Aid:** 8,600

100.00

8,600

TOWN 101,000

PROPERTY TAXPAYER'S BILL OF RIGHTS

The Total Assessed Value of this property is:

The Uniform Percentage of Value used to establish assessments in your municipality was:

The assessor estimates the Full Market Value of this property as of July 1, 2012 was:

If you feel your assessment is too high, you have the right to seek a reduction in the future. For further information, please talk to your assessor or go to www.cattco.org/real_property. Please note that the period for filing complaints

on the above assessment has passed.

Value Tax Purpose Full Value Estimate Value Exemption Exemption Tax Purpose Full Value Estimate

PROPERTY TAXES Taxing Purpose	<u>S</u>	Total Tax Levy	% Change From <u>Prior Year</u>	Taxable Assessed Value or Units	Rates per \$1000 or per Unit	Tax Amount
County Tax - 2014		974,852	6.0	8,600.00	8.311893	71.48
Medicaid		572,071	-1.1	8,600.00	4.877657	41.95
Town Tax - 2014		470,669	0.5	8,600.00	4.008312	34.47
School Relevy						130.44
Arcade Fire	TOTAL	51,819	8.6	8,600.00	.610259	5.25
Light	TOTAL	2,500	0.0	8,600.00	.245637	2.11

If 65 or over, and this is your primary residence, you may be eligible for a Sr. Citizen exemption. You must apply by 3/1.

For more information, call your assessor at 716/492-0961

Taxes from one or more prior levies remain due and owing as of

12/10/12. For payment information contact the County Treasurers

Office at 716/701-3296 or 716/938-2290.

CONTINUED FAILURE TO PAY ALL OF THE TAXES LEVIED AGAINST THE

Property description(s): 06/38 06 04

PENALTY SCHEDULE	Penalty/Interest	Amount	Total Due	TOTAL
Due By: 01/31/2014	0.00	285.70	285.70	TOTAI
02/28/2014	2.86	285.70	288.56	
03/31/2014	5.71	285.70	291.41	

L TAXES DUE

\$285.70

000136

\$285.70

14.005-1-4

Apply For Third Party Notification By: 12/15/2014

11545 Rte 98

CHECK BOX [] AND RETURN ENTIRE BILL FOR RECEIPT

2014 TOWN & COUNTY TAXES RECEIVER'S STUB Town of: Freedom Pay By: 01/31/2014 0.00 School: Yorkshire/pioneer

285.70 285.70 02/28/2014 2.86 285.70 288.56 03/31/2014 5.71 285.70 291.41

Bank Code TOTAL TAXES DUE

Bill No.

044200

** Prior Taxes Due **

Brasky Joseph Brasky Joyce 283 Rt 39 Bliss, NY 14024

Property Address:



* For Fiscal Year 01/01/2014 to 12/31/2014

* Warrant Date 12/11/2013

Bill No. Sequence No.

000137 127

Page No.

127 1 of 1

MAKE CHECKS PAYABLE TO:

Freedom Tax Collector 1188 Eagle Street POB 89 Sandusky, NY 14133

716-492-0961 ext 1

TO PAY IN PERSON

1188 Eagle St Mon 9:00AM-1PM Wed 1-4PM (Jan only)

Thurs 1-4PM (Jan only) & 6-9PM

Fri 9:00AM-1PM Sat 9:00AM - Noon

Bray Brian M Bray Meg A 10940 Witt Rd Freedom, NY 14065

SWIS S/B/L ADDRESS & LEGAL DESCRIPTION & CK DIGIT

044200 14.004-1-9.4 Address: 10940 Witt Rd **Town of:** Freedom

School: Yorkshire/pioneer

NYS Tax & Finance School District Code:

152,600

100.00

152,600

210 - 1 Family Res Roll Sect. 1
Parcel Acreage: 5.10

Account No. 1367

Bank Code

Estimated State Aid:

CNTY 19,991,024

TOWN 101,000

PROPERTY TAXPAYER'S BILL OF RIGHTS

The Total Assessed Value of this property is:

The **Uniform Percentage of Value** used to establish assessments in your municipality was:

The assessor estimates the **Full Market Value** of this property **as of July 1, 2012 was:**

If you feel your assessment is too high, you have the right to seek a reduction in the future. For further information, please talk to your assessor or go to www.cattco.org/real_property. Please note that the period for filing complaints on the above assessment has passed.

Exemption Value Tax Purpose Full Value Estimate Exemption Value Tax Purpose Full Value Estimate

PROPERTY TAX Taxing Purpose	<u>ES</u>	Total Tax Levy	% Change From <u>Prior Year</u>	Taxable Assessed Value or Units	Rates per \$1000 or per Unit	Tax Amount	
County Tax - 2014		974,852	6.0	152,600.00	8.311893	1,268.39	
Medicaid		572,071	-1.1	152,600.00	4.877657	744.33	
Town Tax - 2014		470,669	0.5	152,600.00	4.008312	611.67	
Arcade Fire	TOTAL	51,819	8.6	152,600.00	.610259	93.13	
If 65 or over, and this is your primary residence, you may be							
eligible for a Sr. Ci	eligible for a Sr. Citizen exemption. You must apply by 3/1.						

Property description(s): 04 06 03 Ff 90.00

For more information, call your assessor at 716/492-0961

renaity/interest	Amount	Total Due
0.00	2,717.52	2,717.52
27.18	2,717.52	2,744.70
54.35	2,717.52	2,771.87
	0.00 27.18	0.00 2,717.52 27.18 2,717.52

TOTAL TAXES DUE

\$2,717.52

Apply For Third Party Notification By: 12/15/2014

Taxes paid by _____CA CH

CHECK BOX [] AND RETURN ENTIRE BILL FOR RECEIPT

Bill No. 000137 2014 TOWN & COUNTY TAXES 044200 14.004-1-9.4 RECEIVER'S STUB Town of: Freedom **Bank Code** Pay By: 01/31/2014 0.00 2.717.52 2.717.52 School: Yorkshire/pioneer 02/28/2014 27.18 2,717.52 2,744.70 Property Address: 10940 Witt Rd TOTAL TAXES DUE 03/31/2014 54.35 2,771.87 2.717.52 \$2,717.52

Bray Brian M Bray Meg A 10940 Witt Rd Freedom, NY 14065



* For Fiscal Year 01/01/2014 to 12/31/2014

* Warrant Date 12/11/2013

Bill No. Sequence No.

1.86

000138

Page No. 1 of 1

128

MAKE CHECKS PAYABLE TO:

Freedom Tax Collector 1188 Eagle Street POB 89 Sandusky, NY 14133

716-492-0961 ext 1

TO PAY IN PERSON

1188 Eagle St Mon 9:00AM-1PM

Wed 1-4PM (Jan only)

Thurs 1-4PM (Jan only) & 6-9PM

Fri 9:00AM-1PM Sat 9:00AM - Noon

Brav Gordon R Bray Martha E 663 Freedom Rd PO Box 73

Freedom, NY 14065

SWIS S/B/L ADDRESS & LEGAL DESCRIPTION & CK DIGIT

14.002-3-18.2 044200

Address: 663 Freedom Rd

Town of: Freedom

Yorkshire/pioneer School:

NYS Tax & Finance School District Code:

95,300

100.00

95,300

280 - Res Multiple Roll Sect. 1

Account No.

Bank Code

Parcel Acreage:

CNTY 19,991,024 **Estimated State Aid:**

TOWN 101,000

PROPERTY TAXPAYER'S BILL OF RIGHTS The Total Assessed Value of this property is:

The Uniform Percentage of Value used to establish assessments in your municipality was:

The assessor estimates the Full Market Value of this property as of July 1, 2012 was:

If you feel your assessment is too high, you have the right to seek a reduction in the future. For further information, please talk to your assessor or go to www.cattco.org/real_property. Please note that the period for filing complaints on the above assessment has passed.

eligible for a Sr. Citizen exemption. You must apply by 3/1. For more information, call your assessor at 716/492-0961

Value Tax Purpose Full Value Estimate Value Exemption Exemption Tax Purpose Full Value Estimate 12,000 COUNTY Wvet Co 12,000

PROPERTY TAXES <u>Taxing Purpose</u>	Total Tax Levy	% Change From <u>Prior Year</u>	Taxable Assessed Value or Units	Rates per \$1000 or per Unit	Tax Amount
County Tax - 2014	974,852	6.0	83,300.00	8.311893	692.38
Medicaid	572,071	-1.1	83,300.00	4.877657	406.31
Town Tax - 2014	470,669	0.5	95,300.00	4.008312	381.99
Arcade Fire TOTAL	51,819	8.6	95,300.00	.610259	58.16
If 65 or over, and this is your primary residence, you may be					

Property description(s): 21 06 03

Penalty/Interest	<u>Amount</u>	Total Due
0.00	1,538.84	1,538.84
15.39	1,538.84	1,554.23
30.78	1,538.84	1,569.62
	0.00 15.39	0.00 1,538.84 15.39 1,538.84

TOTAL TAXES DUE

\$1,538.84

Apply For Third Party Notification By: 12/15/2014

CHECK BOX [] AND RETURN ENTIRE BILL FOR RECEIPT

Bill No. 000138 2014 TOWN & COUNTY TAXES 044200 14.002-3-18.2 RECEIVER'S STUB Town of: Freedom Pay By: 01/31/2014 **Bank Code** 0.00 1.538.84 1,538.84 School: Yorkshire/pioneer 02/28/2014 15.39 1,538.84 1,554.23 Property Address: 663 Freedom Rd TOTAL TAXES DUE 03/31/2014 30.78 1,538.84 1,569.62 \$1,538.84

Bray Gordon R Bray Martha E 663 Freedom Rd PO Box 73 Freedom, NY 14065



* For Fiscal Year 01/01/2014 to 12/31/2014

* Warrant Date 12/11/2013

Bill No. Sequence No.

Page No.

000139 129

1 of 1

MAKE CHECKS PAYABLE TO:

Freedom Tax Collector 1188 Eagle Street POB 89 Sandusky, NY 14133

716-492-0961 ext 1

TO PAY IN PERSON

1188 Eagle St Mon 9:00AM-1PM

Wed 1-4PM (Jan only)

Thurs 1-4PM (Jan only) & 6-9PM Fri 9:00AM-1PM

Sat 9:00AM - Noon

Bray Gordon R Bray Martha E 663 Freedom Rd PO Box 73

Freedom, NY 14065

SWIS S/B/L ADDRESS & LEGAL DESCRIPTION & CK DIGIT

044200 14.004-1-9.1 Address: 10900 Witt Rd Town of: Freedom

School: Yorkshire/pioneer

NYS Tax & Finance School District Code:

24,500

100.00

24,500

322 - Rural vac>10 Roll Sect. 1

13.80

Parcel Acreage: Account No.

Bank Code

CNTY 19,991,024 **Estimated State Aid:**

TOWN 101,000

PROPERTY TAXPAYER'S BILL OF RIGHTS

The Total Assessed Value of this property is: The Uniform Percentage of Value used to establish assessments in your municipality was:

The assessor estimates the Full Market Value of this property as of July 1, 2012 was:

If you feel your assessment is too high, you have the right to seek a reduction in the future. For further information, please talk to your assessor or go to www.cattco.org/real_property. Please note that the period for filing complaints

on the above assessment has passed.

For more information, call your assessor at 716/492-0961

Value Tax Purpose Full Value Estimate Value Exemption Exemption Tax Purpose Full Value Estimate

PROPERTY TAX Taxing Purpose	<u>ES</u>	Total Tax Levy	% Change From <u>Prior Year</u>	Taxable Assessed Value or Units	Rates per \$1000 or per Unit	Tax Amount
County Tax - 2014		974,852	6.0	24,500.00	8.311893	203.64
Medicaid		572,071	-1.1	24,500.00	4.877657	119.50
Town Tax - 2014		470,669	0.5	24,500.00	4.008312	98.20
Arcade Fire	TOTAL	51,819	8.6	24,500.00	.610259	14.95
If 65 or over, and this is your primary residence, you may be						
eligible for a Sr. Citizen exemption. You must apply by 3/1.						

Property description(s): 04 06 03

PENALTY SCHEDULE	Penalty/Interest	<u>Amount</u>	Total Due
Due By: 01/31/2014	0.00	436.29	436.29
02/28/2014	4.36	436.29	440.65
03/31/2014	8.73	436.29	445.02

TOTAL TAXES DUE


\$436.29

Apply For Third Party Notification By: 12/15/2014

CHECK BOX [] AND RETURN ENTIRE BILL FOR RECEIPT

Bill No. 2014 TOWN & COUNTY TAXES 000139 044200 14.004-1-9.1 RECEIVER'S STUB Town of: Freedom Pay By: 01/31/2014 **Bank Code** 0.00 436.29 436.29 School: Yorkshire/pioneer 02/28/2014 4.36 436.29 440.65 Property Address: 10900 Witt Rd TOTAL TAXES DUE 03/31/2014 8.73 436.29 445.02 \$436.29

Bray Gordon R Bray Martha E 663 Freedom Rd PO Box 73 Freedom, NY 14065



* For Fiscal Year 01/01/2014 to 12/31/2014

* Warrant Date 12/11/2013

Bill No. Sequence No.

Page No.

000140 130

1 of 1

MAKE CHECKS PAYABLE TO:

Freedom Tax Collector 1188 Eagle Street POB 89 Sandusky, NY 14133

716-492-0961 ext 1

TO PAY IN PERSON

1188 Eagle St Mon 9:00AM-1PM

Wed 1-4PM (Jan only)

Thurs 1-4PM (Jan only) & 6-9PM

Fri 9:00AM-1PM Sat 9:00AM - Noon

School: Yorkshire/pioneer

044200

Address:

Town of:

NYS Tax & Finance School District Code:

57,800

SWIS S/B/L ADDRESS & LEGAL DESCRIPTION & CK DIGIT

14.005-1-14

Freedom

11497 Rte 98

210 - 1 Family Res Roll Sect. 1

Parcel Dimensions: 102.00 X 200.00

Account No.

Bank Code

Estimated State Aid:

CNTY 19,991,024

TOWN 101,000

PROPERTY TAXPAYER'S BILL OF RIGHTS

Bray John Paul

Bray Lillian Beth Harder

PO Box 206

Sandusky, NY 14133

The Total Assessed Value of this property is:

The Uniform Percentage of Value used to establish assessments in your municipality was: 100.00 The assessor estimates the Full Market Value of this property as of July 1, 2012 was: 57,800

If you feel your assessment is too high, you have the right to seek a reduction in the future. For further information, please talk to your assessor or go to www.cattco.org/real_property. Please note that the period for filing complaints

on the above assessment has passed.

Value Tax Purpose Full Value Estimate Value Exemption Exemption Tax Purpose Full Value Estimate

PROPERTY TAXES Taxing Purpose		Total Tax Levy	% Change From <u>Prior Year</u>	Taxable Assessed Value or Units	Rates per \$1000 or per Unit	Tax Amount
County Tax - 2014		974,852	6.0	57,800.00	8.311893	480.43
Medicaid		572,071	-1.1	57,800.00	4.877657	281.93
Town Tax - 2014		470,669	0.5	57,800.00	4.008312	231.68
Arcade Fire	TOTAL	51,819	8.6	57,800.00	.610259	35.27
Light	TOTAL	2,500	0.0	57,800.00	.245637	14.20
If 65 or over, and this is your primary residence, you may be						

Property description(s): 38 06 03 L/u - Lillian

eligible for a Sr. Citizen exemption. You must apply by 3/1. For more information, call your assessor at 716/492-0961

PENALTY SCHEDULE	Penalty/Interest	<u>Amount</u>	Total Due
Due By: 01/31/2014	0.00	1,043.51	1,043.51
02/28/2014	10.44	1,043.51	1,053.95
03/31/2014	20.87	1,043.51	1,064.38

TOTAL TAXES DUE

\$1,043.51

Apply For Third Party Notification By: 12/15/2014

CHECK BOX [] AND RETURN ENTIRE BILL FOR RECEIPT

Bill No. 000140 2014 TOWN & COUNTY TAXES 044200 RECEIVER'S STUB 14.005-1-14 Town of: Freedom Pay By: 01/31/2014 **Bank Code** 0.00 1.043.51 1.043.51 School: Yorkshire/pioneer 02/28/2014 10.44 1,043.51 1,053.95 Property Address: 11497 Rte 98 TOTAL TAXES DUE 03/31/2014 20.87 1,043.51 1,064.38 \$1,043.51

Bray John Paul Bray Lillian Beth Harder PO Box 206 Sandusky, NY 14133



* For Fiscal Year 01/01/2014 to 12/31/2014

* Warrant Date 12/11/2013

Bill No. Sequence No.

1.35

Page No.

000141

131 1 of 1

MAKE CHECKS PAYABLE TO:

Freedom Tax Collector 1188 Eagle Street POB 89 Sandusky, NY 14133

716-492-0961 ext 1

TO PAY IN PERSON

1188 Eagle St Mon 9:00AM-1PM Wed 1-4PM (Jan only)

Thurs 1-4PM (Jan only) & 6-9PM

Fri 9:00AM-1PM Sat 9:00AM - Noon

Brav Leland E Bray Barbara J 1248 Bray Rd Arcade, NY 14009

SWIS S/B/L ADDRESS & LEGAL DESCRIPTION & CK DIGIT

6.003-1-1 044200 Address: 1667 Bray Rd Town of: Freedom

School: Yorkshire/pioneer

NYS Tax & Finance School District Code:

210 - 1 Family Res Roll Sect. 1 Parcel Acreage:

Account No.

Bank Code

CNTY 19,991,024 **Estimated State Aid:**

140,000

100.00

140,000

TOWN 101,000

PROPERTY TAXPAYER'S BILL OF RIGHTS

The Total Assessed Value of this property is:

The Uniform Percentage of Value used to establish assessments in your municipality was: The assessor estimates the Full Market Value of this property as of July 1, 2012 was:

If you feel your assessment is too high, you have the right to seek a reduction in the future. For further information, please talk to your assessor or go to www.cattco.org/real_property. Please note that the period for filing complaints

on the above assessment has passed.

For more information, call your assessor at 716/492-0961

Value Tax Purpose Full Value Estimate Value Exemption Exemption Tax Purpose Full Value Estimate Wvet C/t 12,000 COUNTY/TOWN 12,000

PROPERTY TAXE	E <u>S</u>		% Change From	Taxable Assessed Value or Units	Rates per \$1000	
Taxing Purpose		Total Tax Levy	Prior Year		or per Unit	Tax Amount
County Tax - 2014		974,852	6.0	128,000.00	8.311893	1,063.92
Medicaid		572,071	-1.1	128,000.00	4.877657	624.34
Town Tax - 2014		470,669	0.5	128,000.00	4.008312	513.06
Arcade Fire	TOTAL	51,819	8.6	140,000.00	.610259	85.44
If 65 or over, and this is your primary residence, you may be						
eligible for a Sr. Citizen exemption. You must apply by 3/1.						

Property description(s): 08 06 04

Penaity/Interest	<u>Amount</u>	<u> 1 otai Due</u>
0.00	2,286.76	2,286.76
22.87	2,286.76	2,309.63
45.74	2,286.76	2,332.50
	0.00 22.87	0.00 2,286.76 22.87 2,286.76

TOTAL TAXES DUE

\$2,286.76

Apply For Third Party Notification By: 12/15/2014

CHECK BOX [] AND RETURN ENTIRE BILL FOR RECEIPT

Bill No. 000141 2014 TOWN & COUNTY TAXES RECEIVER'S STUB 044200 6.003-1-1 Freedom Town of: Pay By: 01/31/2014 **Bank Code** 0.00 2,286,76 2,286,76 School: Yorkshire/pioneer 02/28/2014 22.87 2,286.76 2,309.63 Property Address: TOTAL TAXES DUE 1667 Bray Rd 03/31/2014 45.74 2,286.76 2,332.50 \$2,286.76

Bray Leland E Bray Barbara J 1248 Brav Rd Arcade, NY 14009



* For Fiscal Year 01/01/2014 to 12/31/2014

* Warrant Date 12/11/2013

Bill No. Sequence No.

000142 132

Page No.

1 of 1

MAKE CHECKS PAYABLE TO:

Freedom Tax Collector 1188 Eagle Street POB 89 Sandusky, NY 14133

716-492-0961 ext 1

TO PAY IN PERSON

1188 Eagle St Mon 9:00AM-1PM

Wed 1-4PM (Jan only)

Thurs 1-4PM (Jan only) & 6-9PM

Fri 9:00AM-1PM Sat 9:00AM - Noon

Bray Randy J 681 Freedom Rd Freedom, NY 14065

SWIS S/B/L ADDRESS & LEGAL DESCRIPTION & CK DIGIT

14.002-3-13 044200

Address: 681 Freedom Rd

Town of: Freedom

Yorkshire/pioneer School:

NYS Tax & Finance School District Code:

210 - 1 Family Res Roll Sect. 1 **Parcel Dimensions:** 177.00 X 140.00

Account No.

Bank Code

Estimated State Aid:

CNTY 19,991,024

TOWN 101,000

PROPERTY TAXPAYER'S BILL OF RIGHTS

The Total Assessed Value of this property is:

For more information, call your assessor at 716/492-0961

104,000

The Uniform Percentage of Value used to establish assessments in your municipality was: 100.00 The assessor estimates the Full Market Value of this property as of July 1, 2012 was: 104,000

If you feel your assessment is too high, you have the right to seek a reduction in the future. For further information, please talk to your assessor or go to www.cattco.org/real_property. Please note that the period for filing complaints on the above assessment has passed.

Value Tax Purpose Full Value Estimate Value Exemption Exemption Tax Purpose Full Value Estimate

PROPERTY TAXI	ES		% Change From	Taxable Assessed Value or Units	Rates per \$1000	
Taxing Purpose		Total Tax Levy	Prior Year	Tunusci i zisesseu Vuitue or einius	or per Unit	Tax Amount
County Tax - 2014		974,852	6.0	104,000.00	8.311893	864.44
Medicaid		572,071	-1.1	104,000.00	4.877657	507.28
Town Tax - 2014		470,669	0.5	104,000.00	4.008312	416.86
Arcade Fire	TOTAL	51,819	8.6	104,000.00	.610259	63.47
If 65 or over, and th	is is your prima	ry residence, you may be				
eligible for a Sr. Cit	izen exemption.	You must apply by 3/1.				

Property description(s): 21 06 03

Penaity/Interest	Amount	<u> 1 otai Due</u>
0.00	1,852.05	1,852.05
18.52	1,852.05	1,870.57
37.04	1,852.05	1,889.09
	0.00 18.52	0.00 1,852.05 18.52 1,852.05

TOTAL TAXES DUE

\$1,852.05

000142

14.002-3-13

044200

Apply For Third Party Notification By: 12/15/2014

CHECK BOX [] AND RETURN ENTIRE BILL FOR RECEIPT

Bill No. 2014 TOWN & COUNTY TAXES RECEIVER'S STUB Freedom Pay By: 01/31/2014 **Bank Code** 0.00 1.852.05 1.852.05 Yorkshire/pioneer Property Address: 681 Freedom Rd

02/28/2014 18.52 1,852.05 1,870.57 TOTAL TAXES DUE 03/31/2014 37.04 1,852.05 1,889.09

\$1,852.05

Bray Randy J 681 Freedom Rd Freedom, NY 14065

Town of:

School:



* For Fiscal Year 01/01/2014 to 12/31/2014

* Warrant Date 12/11/2013

Bill No. Sequence No.

2.30

Page No.

000143 133

1 of 1

MAKE CHECKS PAYABLE TO:

Freedom Tax Collector 1188 Eagle Street POB 89 Sandusky, NY 14133

716-492-0961 ext 1

TO PAY IN PERSON

1188 Eagle St Mon 9:00AM-1PM Wed 1-4PM (Jan only)

Thurs 1-4PM (Jan only) & 6-9PM

Fri 9:00AM-1PM Sat 9:00AM - Noon

Bray Randy J 681 Freedom Rd Freedom, NY 14065

SWIS S/B/L ADDRESS & LEGAL DESCRIPTION & CK DIGIT

044200 14.002-3-18.3

Address: 681 Freedom Rd (Off)

Town of: Freedom

School: Yorkshire/pioneer

NYS Tax & Finance School District Code:

3,900

3,900

100.00

314 - Rural vac<10 **Roll Sect.** 1

Parcel Acreage: Account No. 0777

Account No. 0777

Estimated State Aid:

Bank Code

CNTY 19,991,024

TOWN 101,000

PROPERTY TAXPAYER'S BILL OF RIGHTS

The Total Assessed Value of this property is:

The **Uniform Percentage of Value** used to establish assessments in your municipality was:

The assessor estimates the Full Market Value of this property as of July 1, 2012 was:

If you feel your assessment is too high, you have the right to seek a reduction in the future. For further information, please talk to your assessor or go to www.cattco.org/real_property. Please note that the period for filing complaints on the above assessment has passed.

Exemption Value Tax Purpose Full Value Estimate Exemption Value Tax Purpose Full Value Estimate

PROPERTY TAX	<u>ES</u>		% Change From	Taxable Assessed Value or Units	Rates per \$1000	
Taxing Purpose		Total Tax Levy	Prior Year	Tunusci i zisesseu Vuitue or einius	or per Unit	Tax Amount
County Tax - 2014		974,852	6.0	3,900.00	8.311893	32.42
Medicaid		572,071	-1.1	3,900.00	4.877657	19.02
Town Tax - 2014		470,669	0.5	3,900.00	4.008312	15.63
Arcade Fire	TOTAL	51,819	8.6	3,900.00	.610259	2.38
If 65 or over, and this is your primary residence, you may be						
eligible for a Sr. Citizen exemption. You must apply by 3/1.						
For more information, call your assessor at 716/492-0961						

Property description(s): 21 06 03

Penaity/Interest	<u>Amount</u>	<u> 1 otai Due</u>
0.00	69.45	69.45
0.69	69.45	70.14
1.39	69.45	70.84
	0.00 0.69	0.00 69.45 0.69 69.45

TOTAL TAXES DUE

\$69.45

Apply For Third Party Notification By: 12/15/2014

Taxes paid by _____CA CH

CHECK BOX [] AND RETURN ENTIRE BILL FOR RECEIPT

Bill No. 000143 2014 TOWN & COUNTY TAXES 044200 14.002-3-18.3 RECEIVER'S STUB Town of: Freedom Pay By: 01/31/2014 Bank Code 0.00 69.45 69.45 School: Yorkshire/pioneer 02/28/2014 0.69 69.45 70.14 Property Address: TOTAL TAXES DUE 681 Freedom Rd (Off) 03/31/2014 1.39 69.45 70.84 \$69.45

Bray Randy J 681 Freedom Rd Freedom, NY 14065



* For Fiscal Year 01/01/2014 to 12/31/2014

* Warrant Date 12/11/2013

Bill No. Sequence No.

000144 134

Page No.

1 of 1

MAKE CHECKS PAYABLE TO:

Freedom Tax Collector 1188 Eagle Street POB 89 Sandusky, NY 14133

716-492-0961 ext 1

TO PAY IN PERSON

1188 Eagle St Mon 9:00AM-1PM

Wed 1-4PM (Jan only)

Thurs 1-4PM (Jan only) & 6-9PM

Fri 9:00AM-1PM Sat 9:00AM - Noon

SWIS S/B/L ADDRESS & LEGAL DESCRIPTION & CK DIGIT

044200 14.002-3-2

Address: 439 Freedom Rd

Town of: Freedom

Yorkshire/pioneer School:

NYS Tax & Finance School District Code:

94,500

100.00

210 - 1 Family Res Roll Sect. 1 **Parcel Dimensions:** 150.00 X 140.00

Account No.

Bank Code

Estimated State Aid:

CNTY 19,991,024

TOWN 101,000

Briggs Grace A

Briggs Gary L 439 Freedom Rd

Freedom, NY 14065-9732

PROPERTY TAXPAYER'S BILL OF RIGHTS

The Total Assessed Value of this property is:

The Uniform Percentage of Value used to establish assessments in your municipality was: The assessor estimates the Full Market Value of this property as of July 1, 2012 was:

94,500 If you feel your assessment is too high, you have the right to seek a reduction in the future. For further information, please talk to your assessor or go to www.cattco.org/real_property. Please note that the period for filing complaints

on the above assessment has passed.

Exemption	<u>Value</u> <u>Tax Purpose</u> <u>Full Value Estimate</u>	Exemption	<u>Value</u> <u>Tax Purpose</u>	Full Value Estimate
Clergy	1,500 CO/TOWN/SCH 1,500	Aged C/t/s	46,500 COUNTY	46,500
Aged C/t/s	46,500 TOWN 46,500			

PROPERTY TAXE Taxing Purpose	<u>ES</u>	Total Tax Levy	% Change From <u>Prior Year</u>	Taxable Assessed Value or Units	Rates per \$1000 or per Unit	Tax Amount
County Tax - 2014		974,852	6.0	46,500.00	8.311893	386.50
Medicaid		572,071	-1.1	46,500.00	4.877657	226.81
Town Tax - 2014		470,669	0.5	46,500.00	4.008312	186.39
Arcade Fire	TOTAL	51,819	8.6	94,500.00	.610259	57.67
If 65 or over, and the	is is your prima	ry residence, you may be				
eligible for a Sr. Citizen exemption. You must apply by 3/1.						

Property description(s): 13 06 03 L/u - Arthur-Lois

For more information, call your assessor at 716/492-0961

Penalty/Interest	<u>Amount</u>	Total Due
0.00	857.37	857.37
8.57	857.37	865.94
17.15	857.37	874.52
	0.00 8.57	0.00 857.37 8.57 857.37

TOTAL TAXES DUE

\$857.37

Apply For Third Party Notification By: 12/15/2014

CHECK BOX [] AND RETURN ENTIRE BILL FOR RECEIPT

Bill No. 000144 2014 TOWN & COUNTY TAXES 044200 RECEIVER'S STUB 14.002-3-2 Town of: Freedom Pay By: 01/31/2014 **Bank Code** 0.00 857.37 857.37 School: Yorkshire/pioneer 02/28/2014 8.57 857.37 865.94 TOTAL TAXES DUE Property Address: 439 Freedom Rd 03/31/2014 17.15 874.52 857.37 \$857.37

Briggs Grace A Briggs Gary L 439 Freedom Rd Freedom, NY 14065-9732



* For Fiscal Year 01/01/2014 to 12/31/2014

* Warrant Date 12/11/2013

Bill No. Sequence No.

000145

Page No.

135 1 of 1

MAKE CHECKS PAYABLE TO:

Freedom Tax Collector 1188 Eagle Street POB 89 Sandusky, NY 14133

716-492-0961 ext 1

TO PAY IN PERSON

1188 Eagle St Mon 9:00AM-1PM Wed 1-4PM (Jan only)

Thurs 1-4PM (Jan only) & 6-9PM

Fri 9:00AM-1PM Sat 9:00AM - Noon

Brooks David Brooks Beverly 2423 Sullivan Rd Arcade, NY 14009

SWIS S/B/L ADDRESS & LEGAL DESCRIPTION & CK DIGIT

6.003-5-7.4 044200 Address: 905 Eagle St Town of: Freedom

School: Yorkshire/pioneer

NYS Tax & Finance School District Code:

22,700

100.00

22,700

322 - Rural vac>10 Roll Sect. 1 11.25

Parcel Acreage: 1540 Account No.

Estimated State Aid:

Bank Code

CNTY 19,991,024 TOWN 101,000

PROPERTY TAXPAYER'S BILL OF RIGHTS

The Total Assessed Value of this property is:

For more information, call your assessor at 716/492-0961

The Uniform Percentage of Value used to establish assessments in your municipality was: The assessor estimates the Full Market Value of this property as of July 1, 2012 was:

If you feel your assessment is too high, you have the right to seek a reduction in the future. For further information, please talk to your assessor or go to www.cattco.org/real_property. Please note that the period for filing complaints on the above assessment has passed.

Value Tax Purpose Full Value Estimate Value Exemption Exemption Tax Purpose Full Value Estimate

PROPERTY TAX Taxing Purpose	ŒS.	Total Tax Levy	% Change From <u>Prior Year</u>	Taxable Assessed Value or Units	Rates per \$1000 or per Unit	Tax Amount
County Tax - 2014		974,852	6.0	22,700.00	8.311893	188.68
Medicaid		572,071	-1.1	22,700.00	4.877657	110.72
Town Tax - 2014		470,669	0.5	22,700.00	4.008312	90.99
Arcade Fire	TOTAL	51,819	8.6	22,700.00	.610259	13.85
If 65 or over, and the	his is your prima	ry residence, you may be				
eligible for a Sr. Ci	tizen exemption.	You must apply by 3/1.				

Property description(s): 31 06 03

PENALTY SCHEDULE	Penalty/Interest	Amount	Total Due
Due By: 01/31/2014	0.00	404.24	404.24
02/28/2014	4.04	404.24	408.28
03/31/2014	8.08	404.24	412.32

TOTAL TAXES DUE

\$404.24

Apply For Third Party Notification By: 12/15/2014

CHECK BOX [] AND RETURN ENTIRE BILL FOR RECEIPT

Bill No. 000145 2014 TOWN & COUNTY TAXES 044200 RECEIVER'S STUB 6.003-5-7.4 Town of: Freedom Pay By: 01/31/2014 **Bank Code** 0.00 404.24 404.24 School: Yorkshire/pioneer 02/28/2014 4.04 404.24 408.28 Property Address: 905 Eagle St TOTAL TAXES DUE 404.24 03/31/2014 8.08 412.32 \$404.24

Brooks David Brooks Beverly 2423 Sullivan Rd Arcade, NY 14009



* For Fiscal Year 01/01/2014 to 12/31/2014

* Warrant Date 12/11/2013

Bill No. Sequence No.

000146 136

1 of 1

Page No.

MAKE CHECKS PAYABLE TO:

Freedom Tax Collector 1188 Eagle Street POB 89 Sandusky, NY 14133

716-492-0961 ext 1

TO PAY IN PERSON

1188 Eagle St Mon 9:00AM-1PM

Wed 1-4PM (Jan only)

Thurs 1-4PM (Jan only) & 6-9PM

Fri 9:00AM-1PM Sat 9:00AM - Noon

Brotka Matthew M Brotka Marti L

SWIS S/B/L ADDRESS & LEGAL DESCRIPTION & CK DIGIT

13.004-1-4.10 044200

Address: Brown School House Rd

Town of: Freedom

School: Yorkshire/pioneer

NYS Tax & Finance School District Code:

314 - Rural vac<10 Roll Sect. 1

Parcel Acreage:

4.50 Account No.

Bank Code

CNTY 19,991,024 **Estimated State Aid:**

14.000

100.00

14,000

TOWN 101,000

PROPERTY TAXPAYER'S BILL OF RIGHTS

8465 Rte. 305

Belfast, NY 14711

The Total Assessed Value of this property is:

For more information, call your assessor at 716/492-0961

The Uniform Percentage of Value used to establish assessments in your municipality was:

The assessor estimates the Full Market Value of this property as of July 1, 2012 was:

If you feel your assessment is too high, you have the right to seek a reduction in the future. For further information, please talk to your assessor or go to www.cattco.org/real_property. Please note that the period for filing complaints on the above assessment has passed.

Value Tax Purpose Full Value Estimate Value Exemption Exemption Tax Purpose Full Value Estimate

PROPERTY TAXE	<u>S</u>		% Change From	Taxable Assessed Value or Units	Rates per \$1000	
Taxing Purpose		Total Tax Levy	Prior Year		or per Unit	Tax Amount
County Tax - 2014		974,852	6.0	14,000.00	8.311893	116.37
Medicaid		572,071	-1.1	14,000.00	4.877657	68.29
Town Tax - 2014		470,669	0.5	14,000.00	4.008312	56.12
Arcade Fire	TOTAL	51,819	8.6	14,000.00	.610259	8.54
If 65 or over, and thi	s is your prima	ry residence, you may be				
eligible for a Sr. Citi	zen exemption.	You must apply by 3/1.				

Property description(s): 12 06 04 Ff 1055.00

PENALTY SCHED	ULE <u>Penaity/Interest</u>	<u>Amount</u>	Total Due
Due By: 01/31/2014	0.00	249.32	249.32
02/28/2014	2.49	249.32	251.81
03/31/2014	4.99	249.32	254.31

TOTAL TAXES DUE

\$249.32

Apply For Third Party Notification By: 12/15/2014

CHECK BOX [] AND RETURN ENTIRE BILL FOR RECEIPT

Bill No. 000146 2014 TOWN & COUNTY TAXES 044200 13.004-1-4.10 RECEIVER'S STUB Town of: Freedom 249.32 Bank Code Pay By: 01/31/2014 0.00 249.32 School: Yorkshire/pioneer 02/28/2014 2.49 249.32 251.81 Property Address: TOTAL TAXES DUE Brown School House Rd 03/31/2014 4.99 249.32 254.31 \$249.32

Brotka Matthew M Brotka Marti L 8465 Rte. 305 Belfast, NY 14711



* For Fiscal Year 01/01/2014 to 12/31/2014

* Warrant Date 12/11/2013

Bill No. Sequence No.

000149

137

Page No. 1 of 1

MAKE CHECKS PAYABLE TO:

Freedom Tax Collector 1188 Eagle Street POB 89 Sandusky, NY 14133

716-492-0961 ext 1

TO PAY IN PERSON

1188 Eagle St Mon 9:00AM-1PM Wed 1-4PM (Jan only)

Thurs 1-4PM (Jan only) & 6-9PM

Fri 9:00AM-1PM Sat 9:00AM - Noon

Brown David M Brown Michelle A 451 Freedom Rd Freedom, NY 14065

SWIS S/B/L ADDRESS & LEGAL DESCRIPTION & CK DIGIT

044200 14.002-3-6.4 Address: Freedom Rd Town of: Freedom

Yorkshire/pioneer School:

NYS Tax & Finance School District Code:

311 - Res vac land Roll Sect. 1

1.49

Parcel Acreage:

Account No.

Bank Code

CNTY 19,991,024 **Estimated State Aid:**

8,800

8,800

100.00

TOWN 101,000

PROPERTY TAXPAYER'S BILL OF RIGHTS

The Total Assessed Value of this property is:

The Uniform Percentage of Value used to establish assessments in your municipality was: The assessor estimates the Full Market Value of this property as of July 1, 2012 was:

If you feel your assessment is too high, you have the right to seek a reduction in the future. For further information, please talk to your assessor or go to www.cattco.org/real_property. Please note that the period for filing complaints

on the above assessment has passed.

Exemption	Value	Tax Purpose	Full Value Estimate	Exemption	Value	Tax Purpose	Full Value Estimate
Exchiption	v aruc	Tux Turpose	I dii value Estillate	Excliption	v aruc	Tax Turpose	Tull value Estillate

PROPERTY TAXI Taxing Purpose	ES	Total Tax Levy	% Change From <u>Prior Year</u>	Taxable Assessed Value or Units	Rates per \$1000 or per Unit	Tax Amount		
County Tax - 2014		974,852	6.0	8,800.00	8.311893	73.14		
Medicaid		572,071	-1.1	8,800.00	4.877657	42.92		
Town Tax - 2014		470,669	0.5	8,800.00	4.008312	35.27		
Arcade Fire	TOTAL	51,819	8.6	8,800.00	.610259	5.37		
If 65 or over, and th	If 65 or over, and this is your primary residence, you may be							
eligible for a Sr. Citizen exemption. You must apply by 3/1.								
For more information	on, call your ass	essor at 716/492-0961						

Property description(s): 13 06 03

PENALTY SCHEDULE	Penalty/Interest	Amount	Total Due	TOT
Due By: 01/31/2014	0.00	156.70	156.70	TOT
02/28/2014	1.57	156.70	158.27	
03/31/2014	3.13	156.70	159.83	

TAL TAXES DUE

\$156.70

Apply For Third Party Notification By: 12/15/2014

CHECK BOX [] AND RETURN ENTIRE BILL FOR RECEIPT

Bill No. 000149 2014 TOWN & COUNTY TAXES 044200 14.002-3-6.4 RECEIVER'S STUB Town of: Freedom 156.70 Bank Code Pay By: 01/31/2014 0.00 156.70 School: Yorkshire/pioneer 02/28/2014 1.57 156.70 158.27 Property Address: Freedom Rd TOTAL TAXES DUE 03/31/2014 159.83 3.13 156.70 \$156.70

Brown David M Brown Michelle A 451 Freedom Rd Freedom, NY 14065



* For Fiscal Year 01/01/2014 to 12/31/2014

* Warrant Date 12/11/2013

Bill No. Sequence No.

000150

Page No.

138 1 of 1

MAKE CHECKS PAYABLE TO:

Freedom Tax Collector 1188 Eagle Street POB 89 Sandusky, NY 14133

716-492-0961 ext 1

TO PAY IN PERSON

1188 Eagle St Mon 9:00AM-1PM

Wed 1-4PM (Jan only)

Thurs 1-4PM (Jan only) & 6-9PM

Fri 9:00AM-1PM Sat 9:00AM - Noon

Brown Garth A Brown Linda D 321 Freedom Rd Freedom, NY 14065

SWIS S/B/L ADDRESS & LEGAL DESCRIPTION & CK DIGIT

14.002-2-21 044200

Address: 321 Freedom Rd

Town of: Freedom

Yorkshire/pioneer School:

NYS Tax & Finance School District Code:

210 - 1 Family Res Roll Sect. 1 0.50

93.500

100.00

93.500

Parcel Acreage: Account No.

Bank Code

Estimated State Aid:

CNTY 19,991,024

TOWN 101,000

PROPERTY TAXPAYER'S BILL OF RIGHTS

The Total Assessed Value of this property is:

The Uniform Percentage of Value used to establish assessments in your municipality was:

The assessor estimates the Full Market Value of this property as of July 1, 2012 was:

If you feel your assessment is too high, you have the right to seek a reduction in the future. For further information, please talk to your assessor or go to www.cattco.org/real_property. Please note that the period for filing complaints

on the above assessment has passed.

For more information, call your assessor at 716/492-0961

Value Tax Purpose Full Value Estimate Value Exemption Exemption Tax Purpose Full Value Estimate

PROPERTY TAX Taxing Purpose	ŒS	Total Tax Levy	% Change From Prior Year	Taxable Assessed Value or Units	Rates per \$1000 or per Unit	Tax Amount		
					<u></u>			
County Tax - 2014		974,852	6.0	93,500.00	8.311893	777.16		
Medicaid		572,071	-1.1	93,500.00	4.877657	456.06		
Town Tax - 2014		470,669	0.5	93,500.00	4.008312	374.78		
Arcade Fire	TOTAL	51,819	8.6	93,500.00	.610259	57.06		
If 65 or over, and this is your primary residence, you may be								
eligible for a Sr. Ci	eligible for a Sr. Citizen exemption. You must apply by 3/1.							

Property description(s): 13 06 03

PENALTY SCHEDULE	Penalty/Interest	<u>Amount</u>	Total Due
Due By: 01/31/2014	0.00	1,665.06	1,665.06
02/28/2014	16.65	1,665.06	1,681.71
03/31/2014	33.30	1,665.06	1,698.36

TOTAL TAXES DUE

\$1,665.06

Apply For Third Party Notification By: 12/15/2014

321 Freedom Rd

CHECK BOX [] AND RETURN ENTIRE BILL FOR RECEIPT

2014 TOWN & COUNTY TAXES RECEIVER'S STUB Town of: Freedom School: Yorkshire/pioneer

Pay By: 01/31/2014 0.00

02/28/2014

03/31/2014

1,665.06 16.65 1,665.06 33.30 1,665.06 1,665.06 1,681.71

1,698.36

Bill No. 000150 044200 14.002-2-21

Bank Code

TOTAL TAXES DUE

\$1,665.06

Brown Garth A Brown Linda D 321 Freedom Rd Freedom, NY 14065

Property Address:



* For Fiscal Year 01/01/2014 to 12/31/2014

* Warrant Date 12/11/2013

Bill No. Sequence No.

2.40

000151

Page No.

139 1 of 1

MAKE CHECKS PAYABLE TO:

Freedom Tax Collector 1188 Eagle Street POB 89 Sandusky, NY 14133

716-492-0961 ext 1

TO PAY IN PERSON

1188 Eagle St Mon 9:00AM-1PM

Wed 1-4PM (Jan only)

Thurs 1-4PM (Jan only) & 6-9PM

Fri 9:00AM-1PM Sat 9:00AM - Noon

Brown John Michael Brown Kim M 244 Freedom Rd Freedom, NY 14065

SWIS S/B/L ADDRESS & LEGAL DESCRIPTION & CK DIGIT

14.002-2-18.2 044200

Address: 244 Freedom Rd

Town of: Freedom

Yorkshire/pioneer School:

NYS Tax & Finance School District Code:

210 - 1 Family Res Roll Sect. 1

Parcel Acreage:

Account No.

Bank Code

Estimated State Aid:

CNTY 19,991,024

TOWN 101,000 133,300

100.00

133,300

The Uniform Percentage of Value used to establish assessments in your municipality was: The assessor estimates the Full Market Value of this property as of July 1, 2012 was:

If you feel your assessment is too high, you have the right to seek a reduction in the future. For further information, please talk to your assessor or go to www.cattco.org/real_property. Please note that the period for filing complaints

on the above assessment has passed.

For more information, call your assessor at 716/492-0961

PROPERTY TAXPAYER'S BILL OF RIGHTS

The Total Assessed Value of this property is:

Value Tax Purpose Full Value Estimate Value Exemption Exemption Tax Purpose Full Value Estimate

PROPERTY TAXE	E <u>S</u>		% Change From	Taxable Assessed Value or Units	Rates per \$1000			
Taxing Purpose		Total Tax Levy	Prior Year		or per Unit	Tax Amount		
County Tax - 2014		974,852	6.0	133,300.00	8.311893	1,107.98		
Medicaid		572,071	-1.1	133,300.00	4.877657	650.19		
Town Tax - 2014		470,669	0.5	133,300.00	4.008312	534.31		
Arcade Fire	TOTAL	51,819	8.6	133,300.00	.610259	81.35		
If 65 or over, and this is your primary residence, you may be								
eligible for a Sr. Citi	eligible for a Sr. Citizen exemption. You must apply by 3/1.							

Property description(s): 05 06 03

Penalty/Interest	Amount	<u> 1 otal Due</u>
0.00	2,373.83	2,373.83
23.74	2,373.83	2,397.57
47.48	2,373.83	2,421.31
	0.00 23.74	23.74 2,373.83

TOTAL TAXES DUE

\$2,373.83

Apply For Third Party Notification By: 12/15/2014

CHECK BOX [] AND RETURN ENTIRE BILL FOR RECEIPT

Bill No. 000151 2014 TOWN & COUNTY TAXES 044200 14.002-2-18.2 RECEIVER'S STUB Town of: Freedom Pay By: 01/31/2014 **Bank Code** 0.00 2,373.83 2,373.83 School: Yorkshire/pioneer 02/28/2014 23.74 2,373.83 2,397.57 Property Address: 244 Freedom Rd TOTAL TAXES DUE 03/31/2014 47.48 2,421.31 2.373.83 \$2,373.83

Brown John Michael Brown Kim M 244 Freedom Rd Freedom, NY 14065



* For Fiscal Year 01/01/2014 to 12/31/2014

* Warrant Date 12/11/2013

Bill No. Sequence No.

9.71

000152 140

Page No.

1 of 1

MAKE CHECKS PAYABLE TO:

Freedom Tax Collector 1188 Eagle Street POB 89 Sandusky, NY 14133

716-492-0961 ext 1

TO PAY IN PERSON

1188 Eagle St Mon 9:00AM-1PM

Wed 1-4PM (Jan only)

Thurs 1-4PM (Jan only) & 6-9PM

Fri 9:00AM-1PM Sat 9:00AM - Noon

Brown Raymond L 2541 California Hill Rd Delevan, NY 14042

SWIS S/B/L ADDRESS & LEGAL DESCRIPTION & CK DIGIT

13.002-1-24.5 044200

Address: 2541 California Hill Rd

Town of: Freedom

School: Yorkshire/pioneer

NYS Tax & Finance School District Code:

270 - Mfg housing Roll Sect. 1

Parcel Acreage: Account No.

Bank Code

CNTY 19,991,024 **Estimated State Aid:** 49,600

TOWN 101,000

PROPERTY TAXPAYER'S BILL OF RIGHTS

The Total Assessed Value of this property is:

The Uniform Percentage of Value used to establish assessments in your municipality was: 100.00 The assessor estimates the Full Market Value of this property as of July 1, 2012 was: 49,600

If you feel your assessment is too high, you have the right to seek a reduction in the future. For further information, please talk to your assessor or go to www.cattco.org/real_property. Please note that the period for filing complaints

on the above assessment has passed.

Exemption	<u>Value</u>	Tax Purpose	Full Value Estimate	Exemption	Value	Tax Purpose	Full Value Estimate
------------------	--------------	-------------	---------------------	------------------	-------	-------------	---------------------

PROPERTY TAX	ES		% Change From	Taxable Assessed Value or Units	Rates per \$1000			
Taxing Purpose		Total Tax Levy	Prior Year		or per Unit	Tax Amount		
County Tax - 2014		974,852	6.0	49,600.00	8.311893	412.27		
Medicaid		572,071	-1.1	49,600.00	4.877657	241.93		
Town Tax - 2014		470,669	0.5	49,600.00	4.008312	198.81		
Delevan Fire	TOTAL	9,000	0.0	49,600.00	.386094	19.15		
If 65 or over, and th	If 65 or over, and this is your primary residence, you may be							
eligible for a Sr. Citizen exemption. You must apply by 3/1.								
For more information	on, call your ass	essor at 716/492-0961						

Property description(s): 29 06 04

PENALTY SCHEDULE	renaity/interest	Amount	1 otal Due	
Due By: 01/31/2014	0.00	872.16	872.16	T(
02/28/2014	8.72	872.16	880.88	
03/31/2014	17.44	872.16	889.60	

OTAL TAXES DUE \$872.16

Apply For Third Party Notification By: 12/15/2014

CHECK BOX [] AND RETURN ENTIRE BILL FOR RECEIPT

Bill No. 000152 2014 TOWN & COUNTY TAXES 044200 13.002-1-24.5 RECEIVER'S STUB Freedom Town of: Pay By: 01/31/2014 **Bank Code** 0.00 872.16 872.16 School: Yorkshire/pioneer 02/28/2014 8.72 872.16 880.88 Property Address: 2541 California Hill Rd TOTAL TAXES DUE 03/31/2014 17.44 872.16 889.60 \$872.16

Brown Raymond L 2541 California Hill Rd Delevan, NY 14042



* For Fiscal Year 01/01/2014 to 12/31/2014

* Warrant Date 12/11/2013

Bill No. Sequence No.

Page No.

000153 141

1 of 1

Roll Sect. 1

MAKE CHECKS PAYABLE TO:

Freedom Tax Collector 1188 Eagle Street POB 89 Sandusky, NY 14133

716-492-0961 ext 1

TO PAY IN PERSON

1188 Eagle St Mon 9:00AM-1PM

Wed 1-4PM (Jan only)

Thurs 1-4PM (Jan only) & 6-9PM

Fri 9:00AM-1PM Sat 9:00AM - Noon

Brown Richard R Brown Joan M 618 Keeneland Terrace Woodstock, GA 30189

SWIS S/B/L ADDRESS & LEGAL DESCRIPTION & CK DIGIT

6.003-4-25 044200 Address: Fawn Ln

Town of: Freedom

Yorkshire/pioneer School:

NYS Tax & Finance School District Code:

270 - Mfg housing 1.93

7,700

7,700

100.00

Parcel Acreage: Account No.

Estimated State Aid:

Bank Code

CNTY 19,991,024

TOWN 101,000

PROPERTY TAXPAYER'S BILL OF RIGHTS

The Total Assessed Value of this property is:

The Uniform Percentage of Value used to establish assessments in your municipality was:

The assessor estimates the Full Market Value of this property as of July 1, 2012 was:

If you feel your assessment is too high, you have the right to seek a reduction in the future. For further information, please talk to your assessor or go to www.cattco.org/real_property. Please note that the period for filing complaints

on the above assessment has passed.

Value Tax Purpose Full Value Estimate Value Exemption Exemption Tax Purpose Full Value Estimate

PROPERTY TAX Taxing Purpose	<u>XES</u>	Total Tax Levy	% Change From <u>Prior Year</u>	Taxable Assessed Value or Units	Rates per \$1000 or per Unit	Tax Amount
County Tax - 2014	1	974,852	6.0	7,700.00	8.311893	64.00
Medicaid		572,071	-1.1	7,700.00	4.877657	37.56
Town Tax - 2014		470,669	0.5	7,700.00	4.008312	30.86
Arcade Fire	TOTAL	51,819	8.6	7,700.00	.610259	4.70
If 65 or over, and	this is your prima	ry residence, you may be				
eligible for a Sr. C	itizen exemption.	You must apply by 3/1.				

Property description(s): 32 06 03 Roger Abell Sd Lot 21

For more information, call your assessor at 716/492-0961

PENALTY SCHEDULE	Penalty/Interest	<u>Amount</u>	Total Due
Due By: 01/31/2014	0.00	137.12	137.12
02/28/2014	1.37	137.12	138.49
03/31/2014	2.74	137.12	139.86

TOTAL TAXES DUE

\$137.12

Apply For Third Party Notification By: 12/15/2014

CHECK BOX [] AND RETURN ENTIRE BILL FOR RECEIPT

Bill No. 2014 TOWN & COUNTY TAXES 000153 044200 RECEIVER'S STUB 6.003-4-25 Town of: Freedom 137.12 Bank Code Pay By: 01/31/2014 0.00 137.12 School: Yorkshire/pioneer 02/28/2014 1.37 137.12 138.49 TOTAL TAXES DUE Property Address: Fawn Ln 03/31/2014 2.74 137.12 139.86 \$137.12

Brown Richard R Brown Joan M 618 Keeneland Terrace Woodstock, GA 30189



* For Fiscal Year 01/01/2014 to 12/31/2014

* Warrant Date 12/11/2013

Bill No. Sequence No.

000154 142

Page No.

1 of 1

MAKE CHECKS PAYABLE TO:

Freedom Tax Collector 1188 Eagle Street POB 89 Sandusky, NY 14133

716-492-0961 ext 1

TO PAY IN PERSON

1188 Eagle St Mon 9:00AM-1PM Wed 1-4PM (Jan only)

Thurs 1-4PM (Jan only) & 6-9PM

Fri 9:00AM-1PM Sat 9:00AM - Noon

Brown Ronald W Brown Rhonda J 11614 North Rd Freedom, NY 14065

SWIS S/B/L ADDRESS & LEGAL DESCRIPTION & CK DIGIT

6.004-1-44.3 044200 Address: 11614 North Rd Town of: Freedom

Yorkshire/pioneer School:

NYS Tax & Finance School District Code:

162,600

100.00

240 - Rural res Roll Sect. 1

Parcel Acreage: 12.65

Account No.

Bank Code

Estimated State Aid:

CNTY 19,991,024

TOWN 101,000

PROPERTY TAXPAYER'S BILL OF RIGHTS

The Total Assessed Value of this property is:

The Uniform Percentage of Value used to establish assessments in your municipality was: The assessor estimates the Full Market Value of this property as of July 1, 2012 was:

162,600 If you feel your assessment is too high, you have the right to seek a reduction in the future. For further information, please talk to your assessor or go to www.cattco.org/real_property. Please note that the period for filing complaints

on the above assessment has passed.

Exemption	Value Tax Purpose	Full Value Estimate	Exemption	Value	Tax Purpose	Full Value Estimate
-----------	-------------------	---------------------	-----------	-------	-------------	---------------------

PROPERTY TAX Taxing Purpose	<u>ES</u>	<u>Total Tax Levy</u>	% Change From <u>Prior Year</u>	Taxable Assessed Value or Units	Rates per \$1000 or per Unit	Tax Amount
County Tax - 2014		974,852	6.0	162,600.00	8.311893	1,351.51
Medicaid		572,071	-1.1	162,600.00	4.877657	793.11
Town Tax - 2014		470,669	0.5	162,600.00	4.008312	651.75
Arcade Fire	TOTAL	51,819	8.6	162,600.00	.610259	99.23
If 65 or over, and th	is is your prima	ry residence, you may be				
eligible for a Sr. Cit	izen exemption.	You must apply by 3/1.				
For more information	on, call your asse	essor at 716/492-0961				

Property description(s): 15 06 03

PENALTY SCHEDULE	Penalty/Interest	<u>Amount</u>	Total Due
Due By: 01/31/2014	0.00	2,895.60	2,895.60
02/28/2014	28.96	2,895.60	2,924.56
03/31/2014	57.91	2.895.60	2.953.51

TOTAL TAXES DUE

\$2,895.60

000154

Apply For Third Party Notification By: 12/15/2014

Yorkshire/pioneer

11614 North Rd

CHECK BOX [] AND RETURN ENTIRE BILL FOR RECEIPT

2014 TOWN & COUNTY TAXES RECEIVER'S STUB Freedom

Pay By: 01/31/2014 0.00 2,895.60 2,895.60 02/28/2014 28.96 2,895.60 2,924.56 03/31/2014 57.91 2,895.60 2,953.51

TOTAL TAXES DUE \$2,895.60

044200 6.004-1-44.3

Bill No.

Bank Code

Brown Ronald W Brown Rhonda J 11614 North Rd Freedom, NY 14065

Town of:

School:

Property Address:



* For Fiscal Year 01/01/2014 to 12/31/2014

* Warrant Date 12/11/2013

Bill No. Sequence No.

000155

Page No.

143 1 of 1

MAKE CHECKS PAYABLE TO:

Freedom Tax Collector 1188 Eagle Street POB 89 Sandusky, NY 14133

716-492-0961 ext 1

TO PAY IN PERSON

1188 Eagle St Mon 9:00AM-1PM

Wed 1-4PM (Jan only)

Thurs 1-4PM (Jan only) & 6-9PM

Fri 9:00AM-1PM Sat 9:00AM - Noon

Brown Scott L Day Ardean E 11966 Rte. 98

Aarcade, NY 14009

SWIS S/B/L ADDRESS & LEGAL DESCRIPTION & CK DIGIT

6.003-1-2 044200 Address: 11966 Rte 98

Town of: Freedom

School: Yorkshire/pioneer

NYS Tax & Finance School District Code:

100.00

113 - Cattle farm Roll Sect. 1

Parcel Acreage:

Account No. 0176

Bank Code

CNTY 19,991,024

TOWN 101,000

PROPERTY TAXPAYER'S BILL OF RIGHTS

The Total Assessed Value of this property is:

The Uniform Percentage of Value used to establish assessments in your municipality was:

The assessor estimates the Full Market Value of this property as of July 1, 2012 was:

If you feel your assessment is too high, you have the right to seek a reduction in the future. For further information,

on the above assessment has passed.

Estimated State Aid:

156,900

87.00

156,900

Value Tax Purpose Full Value Estimate Value Exemption Exemption Tax Purpose Full Value Estimate Ag Dist 17,226 CO/TOWN/SCH 17,226

please talk to your assessor or go to www.cattco.org/real_property. Please note that the period for filing complaints

PROPERTY TAX Taxing Purpose	ŒS_	Total Tax Levy	% Change From <u>Prior Year</u>	Taxable Assessed Value or Units	Rates per \$1000 or per Unit	Tax Amount
County Tax - 2014		974,852	6.0	139,674.00	8.311893	1,160.96
Medicaid		572,071	-1.1	139,674.00	4.877657	681.28
Town Tax - 2014		470,669	0.5	139,674.00	4.008312	559.86
Arcade Fire	TOTAL	51,819	8.6	156,900.00	.610259	95.75
If 65 or over, and the	his is your prima	ry residence, you may be				
eligible for a Sr. Ci	tizen exemption.	You must apply by 3/1.				

MAY BE SUBJECT TO PAYMENT UNDER AG DIST LAW UNTIL 2017

Property description(s): 08 06 04 L/u - Ardean Day P

For more information, call your assessor at 716/492-0961

PENALT	Y SCHEDULE	Penalty/Interest	<u>Amount</u>	Total Due
Due By:	01/31/2014	0.00	2,497.85	2,497.85
	02/28/2014	24.98	2,497.85	2,522.83
	03/31/2014	49.96	2,497.85	2,547.81

TOTAL TAXES DUE

\$2,497.85

Apply For Third Party Notification By: 12/15/2014

Freedom

Yorkshire/pioneer

11966 Rte 98

CHECK BOX [] AND RETURN ENTIRE BILL FOR RECEIPT

2014 TOWN & COUNTY TAXES RECEIVER'S STUB

Pay By: 01/31/2014

02/28/2014

03/31/2014

0.00 2,497.85 24.98 2,497.85 49.96 2,497.85 2,497.85 2,522.83 2,547.81

Bill No. 000155 044200 6.003-1-2

Bank Code

TOTAL TAXES DUE \$2,497.85

Brown Scott L Day Ardean E 11966 Rte. 98 Aarcade, NY 14009

Town of:

School:

Property Address:



* For Fiscal Year 01/01/2014 to 12/31/2014

* Warrant Date 12/11/2013

Bill No. Sequence No.

000156 144

Page No.

1 of 1

MAKE CHECKS PAYABLE TO:

Freedom Tax Collector 1188 Eagle Street POB 89 Sandusky, NY 14133

716-492-0961 ext 1

TO PAY IN PERSON

1188 Eagle St Mon 9:00AM-1PM

Wed 1-4PM (Jan only)

Thurs 1-4PM (Jan only) & 6-9PM

Fri 9:00AM-1PM Sat 9:00AM - Noon

Brown Timothy L 11447 North Rd Freedom, NY 14065

SWIS S/B/L ADDRESS & LEGAL DESCRIPTION & CK DIGIT

14.002-1-2.4 044200 Address: 11447 North Rd

Town of: Freedom

Yorkshire/pioneer School:

NYS Tax & Finance School District Code:

51,100

100.00

51.100

270 - Mfg housing Roll Sect. 1

Parcel Acreage: 7.28 Account No.

Bank Code

Estimated State Aid:

CNTY 19,991,024

TOWN 101,000

PROPERTY TAXPAYER'S BILL OF RIGHTS

The Total Assessed Value of this property is:

The Uniform Percentage of Value used to establish assessments in your municipality was:

For more information, call your assessor at 716/492-0961

The assessor estimates the Full Market Value of this property as of July 1, 2012 was:

If you feel your assessment is too high, you have the right to seek a reduction in the future. For further information, please talk to your assessor or go to www.cattco.org/real_property. Please note that the period for filing complaints on the above assessment has passed.

Value Tax Purpose Full Value Estimate Value Tax Purpose Exemption Exemption Full Value Estimate

PROPERTY TAX Taxing Purpose	KES	Total Tax Levy	% Change From <u>Prior Year</u>	Taxable Assessed Value or Units	Rates per \$1000 or per Unit	Tax Amount
County Tax - 2014	ļ	974,852	6.0	51,100.00	8.311893	424.74
Medicaid		572,071	-1.1	51,100.00	4.877657	249.25
Town Tax - 2014		470,669	0.5	51,100.00	4.008312	204.82
Arcade Fire	TOTAL	51,819	8.6	51,100.00	.610259	31.18
If 65 or over, and t	his is your prima	ry residence, you may be				
eligible for a Sr. C	itizen exemption.	You must apply by 3/1.				

Property description(s): 14 06 03

PENALTY SCHEDULE	Penalty/Interest	Amount	Total Due
Due By: 01/31/2014	0.00	909.99	909.99
02/28/2014	9.10	909.99	919.09
03/31/2014	18.20	909.99	928.19

TOTAL TAXES DUE

\$909.99

000156

\$909.99

044200 14.002-1-2.4

Bill No.

Bank Code

Apply For Third Party Notification By: 12/15/2014

CHECK BOX [] AND RETURN ENTIRE BILL FOR RECEIPT

2014 TOWN & COUNTY TAXES RECEIVER'S STUB Town of: Freedom Pay By: 01/31/2014 School: Yorkshire/pioneer

0.00 909.99 909.99 02/28/2014 9.10 909.99 919.09

Property Address: 11447 North Rd TOTAL TAXES DUE 909.99 03/31/2014 18.20 928.19

Brown Timothy L 11447 North Rd Freedom, NY 14065



* For Fiscal Year 01/01/2014 to 12/31/2014

* Warrant Date 12/11/2013

Bill No. Sequence No.

000158 145

Page No.

145 1 of 1

MAKE CHECKS PAYABLE TO:

Freedom Tax Collector

Sandusky, NY 14133

716-492-0961 ext 1

1188 Eagle Street POB 89

TO PAY IN PERSON
1188 Eagle St Mon 9:00AM-1PM

Thurs 1-4PM (Jan only) & 6-9PM

Fri 9:00AM-1PM Sat 9:00AM - Noon

Wed 1-4PM (Jan only)

Brzezicki Brian 10320 Sandbank Rd Freedom, NY 14065 SWIS S/B/L ADDRESS & LEGAL DESCRIPTION & CK DIGIT

044200 23.001-1-19.6

Address: 10320 Sandbank Rd

Town of: Freedom

School: Yorkshire/pioneer

NYS Tax & Finance School District Code:

144,800

210 - 1 Family Res **Roll Sect.** 1 **Parcel Dimensions:** 203.30 X 0.00

Account No. 1334

Bank Code

Estimated State Aid:

CNTY 19,991,024

TOWN 101,000

PROPERTY TAXPAYER'S BILL OF RIGHTS

The Total Assessed Value of this property is:

The **Uniform Percentage of Value** used to establish assessments in your municipality was: 100.00

The assessor estimates the **Full Market Value** of this property **as of July 1, 2012 was:** 144,800

If you feel your assessment is too high, you have the right to seek a reduction in the future. For further information, please talk to your assessor or go to www.cattco.org/real_property. Please note that the period for filing complaints

on the above assessment has passed.

Exemption	<u>Value</u>	Tax Purpose	Full Value Estimate	Exemption	Value	Tax Purpose	Full Value Estimate
------------------	--------------	-------------	---------------------	------------------	-------	-------------	---------------------

PROPERTY TAXES Taxing Purpose		Total Tax Levy	% Change From <u>Prior Year</u>	Taxable Assessed Value or Units	Rates per \$1000 or per Unit	Tax Amount
County Tax - 2014		974,852	6.0	144,800.00	8.311893	1,203.56
Medicaid		572,071	-1.1	144,800.00	4.877657	706.28
Town Tax - 2014		470,669	0.5	144,800.00	4.008312	580.40
Famersville Fire	TOTAL	20,463	15.3	144,800.00	1.016363	147.17
If 65 or over, and this is	your primary	residence, you may be				
eligible for a Sr. Citizen	exemption.	You must apply by 3/1.				
For more information, ca	all your asses	sor at 716/492-0961				

Property description(s): 34 06 03

renaity/interest	Amount	<u> 1 otai Due</u>
0.00	2,637.41	2,637.41
26.37	2,637.41	2,663.78
52.75	2,637.41	2,690.16
	0.00 26.37	0.00 2,637.41 26.37 2,637.41

TOTAL TAXES DUE

\$2,637.41

Apply For Third Party Notification By: 12/15/2014

Taxes paid by _____CA CI

CHECK BOX [] AND RETURN ENTIRE BILL FOR RECEIPT

Bill No. 000158 2014 TOWN & COUNTY TAXES 044200 23.001-1-19.6 RECEIVER'S STUB Town of: Freedom Pay By: 01/31/2014 **Bank Code** 0.00 2.637.41 2,637,41 School: Yorkshire/pioneer 02/28/2014 26.37 2,637.41 2,663.78 Property Address: 10320 Sandbank Rd TOTAL TAXES DUE 03/31/2014 52.75 2,690.16 2,637.41 \$2,637.41

Brzezicki Brian 10320 Sandbank Rd Freedom, NY 14065



* For Fiscal Year 01/01/2014 to 12/31/2014

* Warrant Date 12/11/2013

Bill No. Sequence No.

000159

Page No.

146 1 of 1

MAKE CHECKS PAYABLE TO:

Freedom Tax Collector 1188 Eagle Street POB 89 Sandusky, NY 14133

716-492-0961 ext 1

TO PAY IN PERSON

1188 Eagle St Mon 9:00AM-1PM Wed 1-4PM (Jan only)

Thurs 1-4PM (Jan only) & 6-9PM

Fri 9:00AM-1PM Sat 9:00AM - Noon

Buchanan James L Buchanan Deborah M 12080 Gales Court Chaffee, NY 14030

SWIS S/B/L ADDRESS & LEGAL DESCRIPTION & CK DIGIT

6.003-1-24 044200 Address: 11734 Rte 98 Town of: Freedom

Yorkshire/pioneer School:

NYS Tax & Finance School District Code:

74,800

100.00

74,800

210 - 1 Family Res Roll Sect. 1 **Parcel Dimensions:** 100.00 X 317.00

Account No.

Bank Code

Estimated State Aid:

CNTY 19,991,024

TOWN 101,000

PROPERTY TAXPAYER'S BILL OF RIGHTS

The Total Assessed Value of this property is:

The Uniform Percentage of Value used to establish assessments in your municipality was: The assessor estimates the Full Market Value of this property as of July 1, 2012 was:

If you feel your assessment is too high, you have the right to seek a reduction in the future. For further information, please talk to your assessor or go to www.cattco.org/real_property. Please note that the period for filing complaints

on the above assessment has passed.

For more information, call your assessor at 716/492-0961

Exemption	<u>Value</u>	Tax Purpose	Full Value Estimate	<u>Exemption</u>	<u>Value</u>	Tax Purpose	Full Value Estimate

PROPERTY TAXE Taxing Purpose	<u>S</u>	<u>Total Tax Levy</u>	% Change From <u>Prior Year</u>	Taxable Assessed Value or Units	Rates per \$1000 or per Unit	Tax Amount
County Tax - 2014		974,852	6.0	74,800.00	8.311893	621.73
Medicaid		572,071	-1.1	74,800.00	4.877657	364.85
Town Tax - 2014		470,669	0.5	74,800.00	4.008312	299.82
Arcade Fire	TOTAL	51,819	8.6	74,800.00	.610259	45.65
If 65 or over, and this	s is your prima	ry residence, you may be				
eligible for a Sr. Citiz	zen exemption.	You must apply by 3/1.				

Property description(s): 07 06 04

Penalty/Interest	Amount	<u> 1 otal Due</u>
0.00	1,332.05	1,332.05
13.32	1,332.05	1,345.37
26.64	1,332.05	1,358.69
	0.00 13.32	13.32 1,332.05

TOTAL TAXES DUE

\$1,332.05

Apply For Third Party Notification By: 12/15/2014

CHECK BOX [] AND RETURN ENTIRE BILL FOR RECEIPT

Bill No. 000159 2014 TOWN & COUNTY TAXES 044200 RECEIVER'S STUB 6.003-1-24 Town of: Freedom Pay By: 01/31/2014 **Bank Code** 0.00 1.332.05 1.332.05 School: Yorkshire/pioneer 02/28/2014 13.32 1,332.05 1,345.37 Property Address: 11734 Rte 98 TOTAL TAXES DUE 03/31/2014 26.64 1,332.05 1,358.69 \$1,332.05

Buchanan James L Buchanan Deborah M 12080 Gales Court Chaffee, NY 14030



* For Fiscal Year 01/01/2014 to 12/31/2014

PROPERTY TAXPAYER'S BILL OF RIGHTS

For more information, call your assessor at 716/492-0961

MAKE CHECKS PAYABLE TO:

* Warrant Date 12/11/2013

Bill No. Sequence No. Page No.

000160 147

1 of 1

SWIS S/B/L ADDRESS & LEGAL DESCRIPTION & CK DIGIT TO PAY IN PERSON

Freedom Tax Collector 1188 Eagle Street POB 89 Sandusky, NY 14133

716-492-0961 ext 1

1188 Eagle St Mon 9:00AM-1PM Wed 1-4PM (Jan only) Thurs 1-4PM (Jan only) & 6-9PM

> Fri 9:00AM-1PM Sat 9:00AM - Noon

Buchner Bruce R Buchner Mary K 6235 Country Walk Ct Clarence Center, NY 14032

044200 23.002-1-16

Address: East County Line Rd

Town of: Freedom School: Cuba-Rush Cent

NYS Tax & Finance School District Code:

322 - Rural vac>10 Roll Sect. 1

Parcel Acreage: 13.30 Account No.

Bank Code

CNTY 19,991,024 **Estimated State Aid:** TOWN 101,000

The Total Assessed Value of this property is: 16,800 The Uniform Percentage of Value used to establish assessments in your municipality was: 100.00 The assessor estimates the Full Market Value of this property as of July 1, 2012 was: 16,800

If you feel your assessment is too high, you have the right to seek a reduction in the future. For further information, please talk to your assessor or go to www.cattco.org/real_property. Please note that the period for filing complaints on the above assessment has passed.

Value Tax Purpose Full Value Estimate Value Exemption Exemption Tax Purpose Full Value Estimate

PROPERTY TAXI Taxing Purpose	<u>ES</u>	Total Tax Levy	% Change From <u>Prior Year</u>	Taxable Assessed Value or Units	Rates per \$1000 or per Unit	Tax Amount
County Tax - 2014		974,852	6.0	16,800.00	8.311893	139.64
Medicaid		572,071	-1.1	16,800.00	4.877657	81.94
Town Tax - 2014		470,669	0.5	16,800.00	4.008312	67.34
Arcade Fire	TOTAL	51,819	8.6	16,800.00	.610259	10.25
If 65 or over, and th	is is your prima	ry residence, you may be				
eligible for a Sr. Cit	izen exemption.	You must apply by 3/1.				

PENALTY SCHEDULE	Penalty/Interest	Amount	Total Due	TOTAL TAXES DUE	\$299.17
Due By: 01/31/2014	0.00	299.17	299.17	TOTAL TAXES DUE	\$499.17
02/28/2014	2.99	299.17	302.16		
03/31/2014	5.98	299.17	305.15		

Apply For Third Party Notification By: 12/15/2014

CHECK BOX [] AND RETURN ENTIRE BILL FOR RECEIPT

Bill No. 000160 2014 TOWN & COUNTY TAXES 044200 RECEIVER'S STUB 23.002-1-16 Freedom Town of: Pay By: 01/31/2014 Bank Code 0.00 299.17 299.17 School: Cuba-Rush Cent 02/28/2014 2.99 299.17 302.16 Property Address: TOTAL TAXES DUE East County Line Rd 03/31/2014 5.98 299.17 305.15 \$299.17

Buchner Bruce R Buchner Mary K 6235 Country Walk Ct Clarence Center, NY 14032



* For Fiscal Year 01/01/2014 to 12/31/2014

* Warrant Date 12/11/2013

Bill No. Sequence No.

2.35

000161 148

Page No. 1 of 1

MAKE CHECKS PAYABLE TO:

Freedom Tax Collector 1188 Eagle Street POB 89 Sandusky, NY 14133

716-492-0961 ext 1

TO PAY IN PERSON

1188 Eagle St Mon 9:00AM-1PM Wed 1-4PM (Jan only)

Thurs 1-4PM (Jan only) & 6-9PM

Fri 9:00AM-1PM Sat 9:00AM - Noon

Buck Dana 1616 Green Rd Freedom, NY 14065

SWIS S/B/L ADDRESS & LEGAL DESCRIPTION & CK DIGIT

6.003-2-40.11 044200

Address: Green Rd Town of: Freedom

Yorkshire/pioneer School:

NYS Tax & Finance School District Code:

10.300

100.00

10.300

314 - Rural vac<10 Roll Sect. 1

Parcel Acreage: Account No.

Bank Code

Estimated State Aid:

CNTY 19,991,024

TOWN 101,000

PROPERTY TAXPAYER'S BILL OF RIGHTS

The Total Assessed Value of this property is:

The Uniform Percentage of Value used to establish assessments in your municipality was: The assessor estimates the Full Market Value of this property as of July 1, 2012 was:

If you feel your assessment is too high, you have the right to seek a reduction in the future. For further information, please talk to your assessor or go to www.cattco.org/real_property. Please note that the period for filing complaints

on the above assessment has passed.

For more information, call your assessor at 716/492-0961

Value Tax Purpose Full Value Estimate Value Exemption Exemption Tax Purpose Full Value Estimate

PROPERTY TAX Taxing Purpose	ŒS.	Total Tax Levy	% Change From <u>Prior Year</u>	Taxable Assessed Value or Units	Rates per \$1000 or per Unit	Tax Amount
County Tax - 2014		974,852	6.0	10,300.00	8.311893	85.61
Medicaid		572,071	-1.1	10,300.00	4.877657	50.24
Town Tax - 2014		470,669	0.5	10,300.00	4.008312	41.29
Arcade Fire	TOTAL	51,819	8.6	10,300.00	.610259	6.29
If 65 or over, and the	his is your prima	ry residence, you may be				
eligible for a Sr. Ci	tizen exemption.	You must apply by 3/1.				

PENALTY SCHEDULE	Penalty/Interest	Amount	Total Due	TOTAL TAXES DUE	\$183.43
Due By: 01/31/2014	0.00	183.43	183.43	IOIAL IAXES DUE	\$103.43
02/28/2014	1.83	183.43	185.26		
03/31/2014	3 67	183 43	187 10		

Apply For Third Party Notification By: 12/15/2014

CHECK BOX [] AND RETURN ENTIRE BILL FOR RECEIPT

Bill No. 000161 2014 TOWN & COUNTY TAXES 044200 6.003-2-40.11 RECEIVER'S STUB Town of: Freedom Pay By: 01/31/2014 **Bank Code** 0.00 183.43 183.43 School: Yorkshire/pioneer 02/28/2014 1.83 183.43 185.26 Property Address: TOTAL TAXES DUE Green Rd 03/31/2014 183.43 187.10 3.67 \$183.43

Buck Dana 1616 Green Rd Freedom, NY 14065



* For Fiscal Year 01/01/2014 to 12/31/2014

* Warrant Date 12/11/2013

Bill No. Sequence No.

000162 149

Page No.

149 1 of 1

MAKE CHECKS PAYABLE TO:

Freedom Tax Collector 1188 Eagle Street POB 89 Sandusky, NY 14133

716-492-0961 ext 1

TO PAY IN PERSON

1188 Eagle St Mon 9:00AM-1PM Wed 1-4PM (Jan only)

Thurs 1-4PM (Jan only) & 6-9PM

Fri 9:00AM-1PM Sat 9:00AM - Noon

Buck Dana C 1616 Green Rd Freedom, NY 14065

SWIS S/B/L ADDRESS & LEGAL DESCRIPTION & CK DIGIT

044200 6.003-2-40.3 Address: 1616 Green Rd **Town of:** Freedom

School: Yorkshire/pioneer

NYS Tax & Finance School District Code:

33,100

100.00

33,100

270 - Mfg housing **Roll Sect.** 1 **Parcel Dimensions:** 144.00 X 277.75

Account No. 0778

Bank Code

Estimated State Aid:

CNTY 19,991,024

TOWN 101,000

PROPERTY TAXPAYER'S BILL OF RIGHTS

The Total Assessed Value of this property is:

The **Uniform Percentage of Value** used to establish assessments in your municipality was:

The assessor estimates the **Full Market Value** of this property **as of July 1, 2012 was:**

If you feel your assessment is too high, you have the right to seek a reduction in the future. For further information, please talk to your assessor or go to www.cattco.org/real_property. Please note that the period for filing complaints

on the above assessment has passed.

Exemption	Value	Tax Purpose	Full Value Estimate	Exemption	Value	Tax Purpose	Full Value Estimate
Exchiption	V arac	Tax Turpose	I dil Valde Estillate	Excliption	v aruc	Tax Turpose	Tull value Estillate

PROPERTY TAX Taxing Purpose	<u>ŒS</u>	Total Tax Levy	% Change From <u>Prior Year</u>	Taxable Assessed Value or Units	Rates per \$1000 or per Unit	Tax Amount
County Tax - 2014		974,852	6.0	33,100.00	8.311893	275.12
Medicaid		572,071	-1.1	33,100.00	4.877657	161.45
Town Tax - 2014		470,669	0.5	33,100.00	4.008312	132.68
Arcade Fire	TOTAL	51,819	8.6	33,100.00	.610259	20.20
If 65 or over, and t	his is your prima	ry residence, you may be				
eligible for a Sr. Ci	itizen exemption	You must apply by 3/1.				
For more informati	on, call your ass	essor at 716/492-0961				

Property description(s): 07 06 04

PENALTY SCHEDULE	Penaity/Interest	<u>Amount</u>	Total Due
Due By: 01/31/2014	0.00	589.45	589.45
02/28/2014	5.89	589.45	595.34
03/31/2014	11.79	589.45	601.24

TOTAL TAXES DUE

\$589.45

Apply For Third Party Notification By: 12/15/2014

Taxes paid by _____CA CH

CHECK BOX [] AND RETURN ENTIRE BILL FOR RECEIPT

Bill No. 000162 2014 TOWN & COUNTY TAXES 044200 6.003-2-40.3 RECEIVER'S STUB Town of: Freedom Pay By: 01/31/2014 **Bank Code** 0.00 589.45 589.45 School: Yorkshire/pioneer 02/28/2014 5.89 589.45 595.34 Property Address: 1616 Green Rd TOTAL TAXES DUE 03/31/2014 11.79 589.45 601.24 \$589.45

Buck Dana C 1616 Green Rd Freedom, NY 14065



* For Fiscal Year 01/01/2014 to 12/31/2014

* Warrant Date 12/11/2013

Bill No. Sequence No.

000164

Page No.

150 1 of 1

MAKE CHECKS PAYABLE TO:

Freedom Tax Collector 1188 Eagle Street POB 89 Sandusky, NY 14133

716-492-0961 ext 1

TO PAY IN PERSON 1188 Eagle St Mon 9:00AM-1PM

Wed 1-4PM (Jan only)

Thurs 1-4PM (Jan only) & 6-9PM

Fri 9:00AM-1PM Sat 9:00AM - Noon

Bukaty Gordon D 36 Breezewood Dr Orchard Park, NY 14127

SWIS S/B/L ADDRESS & LEGAL DESCRIPTION & CK DIGIT

14.001-1-18.2 044200

Address: 11729 Maple Grove Rd

Town of: Freedom

School: Yorkshire/pioneer

NYS Tax & Finance School District Code:

312 - Vac w/imprv Roll Sect. 1

Parcel Acreage:

237.20

Account No. 1251

Bank Code

CNTY 19,991,024

Estimated State Aid:

TOWN 101,000 164,600

The Total Assessed Value of this property is: The Uniform Percentage of Value used to establish assessments in your municipality was: 100.00 The assessor estimates the Full Market Value of this property as of July 1, 2012 was: 164,600

If you feel your assessment is too high, you have the right to seek a reduction in the future. For further information, please talk to your assessor or go to www.cattco.org/real_property. Please note that the period for filing complaints on the above assessment has passed.

PROPERTY TAXPAYER'S BILL OF RIGHTS

Value Tax Purpose Full Value Estimate Value Exemption Exemption Tax Purpose Full Value Estimate Ag Dist 1,994 CO/TOWN/SCH 1,994

PROPERTY TAX	<u>ES</u>		% Change From	Taxable Assessed Value or Units	Rates per \$1000	
Taxing Purpose		Total Tax Levy	Prior Year		or per Unit	Tax Amount
County Tax - 2014		974,852	6.0	162,606.00	8.311893	1,351.56
Medicaid		572,071	-1.1	162,606.00	4.877657	793.14
Town Tax - 2014		470,669	0.5	162,606.00	4.008312	651.78
Arcade Fire	TOTAL	51,819	8.6	164,600.00	.610259	100.45
If 65 or over, and th	nis is your prima	ry residence, you may be				
eligible for a Sr. Cit	tizen exemption.	You must apply by 3/1.				

MAY BE SUBJECT TO PAYMENT UNDER AG DIST LAW UNTIL 2017

For more information, call your assessor at 716/492-0961

Property description(s): 05/06/37/38 06 04

PENALTY SCHEDULE	Penalty/Interest	Amount	Total Due	TOTAL TAVECDIE
Due By: 01/31/2014	0.00	2,896.93	2,896.93	TOTAL TAXES DUE
02/28/2014	28.97	2,896.93	2,925.90	
03/31/2014	57.94	2,896.93	2,954.87	

\$2,896.93

Apply For Third Party Notification By: 12/15/2014

CHECK BOX [] AND RETURN ENTIRE BILL FOR RECEIPT

Bill No. 000164 2014 TOWN & COUNTY TAXES 044200 14.001-1-18.2 RECEIVER'S STUB Town of: Freedom Pay By: 01/31/2014 **Bank Code** 0.00 2,896,93 2,896,93 School: Yorkshire/pioneer 02/28/2014 28.97 2,896.93 2,925.90 Property Address: 11729 Maple Grove Rd TOTAL TAXES DUE 03/31/2014 57.94 2,896.93 2,954.87 \$2,896.93

Bukaty Gordon D 36 Breezewood Dr Orchard Park, NY 14127



* For Fiscal Year 01/01/2014 to 12/31/2014

* Warrant Date 12/11/2013

Bill No. Sequence No.

000165 151

Page No.

1 of 1

MAKE CHECKS PAYABLE TO:

Freedom Tax Collector 1188 Eagle Street POB 89 Sandusky, NY 14133

716-492-0961 ext 1

TO PAY IN PERSON

1188 Eagle St Mon 9:00AM-1PM Wed 1-4PM (Jan only)

Thurs 1-4PM (Jan only) & 6-9PM

Fri 9:00AM-1PM Sat 9:00AM - Noon

Buncy Jeffery Buncy Bonnie 10086 Blue St Delevan, NY 14042

SWIS S/B/L ADDRESS & LEGAL DESCRIPTION & CK DIGIT

23.001-1-16 044200 Address: 10084 Blue St Town of: Freedom

Yorkshire/pioneer School:

NYS Tax & Finance School District Code:

102,600

100.00

102,600

210 - 1 Family Res Roll Sect. 1 **Parcel Dimensions:** 125.00 X 175.00

Account No.

Estimated State Aid:

Bank Code

CNTY 19,991,024

TOWN 101,000

PROPERTY TAXPAYER'S BILL OF RIGHTS

The Total Assessed Value of this property is:

The Uniform Percentage of Value used to establish assessments in your municipality was: The assessor estimates the Full Market Value of this property as of July 1, 2012 was:

If you feel your assessment is too high, you have the right to seek a reduction in the future. For further information, please talk to your assessor or go to www.cattco.org/real_property. Please note that the period for filing complaints

on the above assessment has passed.

For more information, call your assessor at 716/492-0961

Value Tax Purpose Full Value Estimate Value Exemption Exemption Tax Purpose Full Value Estimate

PROPERTY TAXE	<u>S</u>		% Change From	Taxable Assessed Value or Units	Rates per \$1000	
Taxing Purpose		Total Tax Levy	Prior Year	Tunus Tabbesseu Vunue of Chins	or per Unit	Tax Amount
County Tax - 2014		974,852	6.0	102,600.00	8.311893	852.80
Medicaid		572,071	-1.1	102,600.00	4.877657	500.45
Town Tax - 2014		470,669	0.5	102,600.00	4.008312	411.25
Famersville Fire	TOTAL	20,463	15.3	102,600.00	1.016363	104.28
If 65 or over, and this is your primary residence, you may be						
eligible for a Sr. Citiz	zen exemption.	You must apply by 3/1.				

Property description(s): 33 06 04

PENALTY	SCHEDULE	Penalty/Interest	<u>Amount</u>	Total Due
Due By:	01/31/2014	0.00	1,868.78	1,868.78
	02/28/2014	18.69	1,868.78	1,887.47
	03/31/2014	37.38	1,868.78	1,906.16

TOTAL TAXES DUE

\$1,868.78

Apply For Third Party Notification By: 12/15/2014

Freedom

Yorkshire/pioneer

10084 Blue St

CHECK BOX [] AND RETURN ENTIRE BILL FOR RECEIPT

2014 TOWN & COUNTY TAXES RECEIVER'S STUB

Pay By: 01/31/2014 0.00 1.868.78 02/28/2014 18.69 1,868.78 03/31/2014 37.38 1,868.78

1.868.78 1,887.47 1,906.16

000165 044200 23.001-1-16

Bank Code

Bill No.

TOTAL TAXES DUE \$1,868.78

Buncy Jeffery Buncy Bonnie 10086 Blue St Delevan, NY 14042

Town of:

School:

Property Address:



* For Fiscal Year 01/01/2014 to 12/31/2014

* Warrant Date 12/11/2013

Bill No. Sequence No.

000166

Page No.

152 1 of 1

MAKE CHECKS PAYABLE TO:

Freedom Tax Collector 1188 Eagle Street POB 89 Sandusky, NY 14133

716-492-0961 ext 1

TO PAY IN PERSON

1188 Eagle St Mon 9:00AM-1PM Wed 1-4PM (Jan only)

Thurs 1-4PM (Jan only) & 6-9PM

Fri 9:00AM-1PM Sat 9:00AM - Noon

Buncy John D 22 Mill St Arcade, NY 14065

SWIS S/B/L ADDRESS & LEGAL DESCRIPTION & CK DIGIT

044200 14.003-1-18.1 Address: Sandbank Rd Town of: Freedom

Yorkshire/pioneer School:

NYS Tax & Finance School District Code:

38,600

100.00

38,600

322 - Rural vac>10 Roll Sect. 1 Parcel Acreage: 34.42

Account No.

Bank Code

Estimated State Aid:

CNTY 19,991,024

TOWN 101,000

PROPERTY TAXPAYER'S BILL OF RIGHTS

The Total Assessed Value of this property is:

The Uniform Percentage of Value used to establish assessments in your municipality was: The assessor estimates the Full Market Value of this property as of July 1, 2012 was:

If you feel your assessment is too high, you have the right to seek a reduction in the future. For further information, please talk to your assessor or go to www.cattco.org/real_property. Please note that the period for filing complaints

on the above assessment has passed.

For more information, call your assessor at 716/492-0961

Value Tax Purpose Full Value Estimate Value Exemption Exemption Tax Purpose Full Value Estimate

PROPERTY TAXES Taxing Purpose	<u>i</u>	Total Tax Levy	% Change From <u>Prior Year</u>	Taxable Assessed Value or Units	Rates per \$1000 or per Unit	Tax Amount
County Tax - 2014		974,852	6.0	38,600.00	8.311893	320.84
Medicaid		572,071	-1.1	38,600.00	4.877657	188.28
Town Tax - 2014		470,669	0.5	38,600.00	4.008312	154.72
Famersville Fire	TOTAL	20,463	15.3	38,600.00	1.016363	39.23
If 65 or over, and this	is your primai	ry residence, you may be				
eligible for a Sr. Citize	en exemption.	You must apply by 3/1.				

Property description(s): 35 06 03

PENALTY SCHEDULE	Penalty/Interest	Amount	Total Due
Due By: 01/31/2014	0.00	703.07	703.07
02/28/2014	7.03	703.07	710.10
03/31/2014	14.06	703.07	717.13

TOTAL TAXES DUE

\$703.07

Apply For Third Party Notification By: 12/15/2014

CHECK BOX [] AND RETURN ENTIRE BILL FOR RECEIPT

Bill No. 000166 2014 TOWN & COUNTY TAXES 044200 14.003-1-18.1 RECEIVER'S STUB Freedom Town of: Pay By: 01/31/2014 Bank Code 0.00 703.07 703.07 School: Yorkshire/pioneer 02/28/2014 7.03 703.07 710.10 Property Address: Sandbank Rd TOTAL TAXES DUE 03/31/2014 14.06 703.07 717.13 \$703.07

Buncy John D 22 Mill St

Arcade, NY 14065



* For Fiscal Year 01/01/2014 to 12/31/2014

* Warrant Date 12/11/2013

Bill No. Sequence No.

000167

Page No.

153

1 of 1

MAKE CHECKS PAYABLE TO:

Freedom Tax Collector 1188 Eagle Street POB 89 Sandusky, NY 14133

716-492-0961 ext 1

TO PAY IN PERSON

1188 Eagle St Mon 9:00AM-1PM Wed 1-4PM (Jan only)

Thurs 1-4PM (Jan only) & 6-9PM

Fri 9:00AM-1PM Sat 9:00AM - Noon

Buncy John D PO Box 234 Sandusky, NY 14133

SWIS S/B/L ADDRESS & LEGAL DESCRIPTION & CK DIGIT

14.005-1-15 044200 Address: 14193 Rte 98 Town of: Freedom

School: Yorkshire/pioneer

NYS Tax & Finance School District Code:

92,800

100.00

92,800

230 - 3 Family Res Roll Sect. 1 **Parcel Dimensions:** 105.00 X 190.00

Account No.

Bank Code

Estimated State Aid:

CNTY 19,991,024

TOWN 101,000

PROPERTY TAXPAYER'S BILL OF RIGHTS

The Total Assessed Value of this property is:

The Uniform Percentage of Value used to establish assessments in your municipality was: The assessor estimates the Full Market Value of this property as of July 1, 2012 was:

If you feel your assessment is too high, you have the right to seek a reduction in the future. For further information, please talk to your assessor or go to www.cattco.org/real_property. Please note that the period for filing complaints

on the above assessment has passed.

For more information, call your assessor at 716/492-0961

Exemption	Value	Tax Purpose	Full Value Estimate	Exemption	<u>Value</u>	Tax Purpose	Full Value Estimate

PROPERTY TAX	KES		% Change From	Taxable Assessed Value or Units	Rates per \$1000	
Taxing Purpose		Total Tax Levy	<u>Prior Year</u>		<u>or per Unit</u>	Tax Amount
County Tax - 2014	1	974,852	6.0	92,800.00	8.311893	771.34
Medicaid		572,071	-1.1	92,800.00	4.877657	452.65
Town Tax - 2014		470,669	0.5	92,800.00	4.008312	371.97
Arcade Fire	TOTAL	51,819	8.6	92,800.00	.610259	56.63
Light	TOTAL	2,500	0.0	92,800.00	.245637	22.80
If 65 or over, and	his is your prima	ry residence, you may be				
eligible for a Sr. C	itizen exemption.	You must apply by 3/1.				

Property description(s): 38 06 03

PENALTY SCHEDULE	renaity/interest	Amount	1 otai Due
Due By: 01/31/2014	0.00	1,675.39	1,675.39
02/28/2014	16.75	1,675.39	1,692.14
03/31/2014	33.51	1,675.39	1,708.90

TOTAL TAXES DUE

\$1,675.39

Apply For Third Party Notification By: 12/15/2014

CHECK BOX [] AND RETURN ENTIRE BILL FOR RECEIPT

Bill No. 000167 2014 TOWN & COUNTY TAXES 044200 RECEIVER'S STUB 14.005-1-15 Town of: Freedom Pay By: 01/31/2014 **Bank Code** 0.00 1.675.39 1.675.39 School: Yorkshire/pioneer 02/28/2014 16.75 1,675.39 1,692.14 Property Address: 14193 Rte 98 TOTAL TAXES DUE 03/31/2014 1,675.39 1,708.90 33.51 \$1,675.39

Buncy John D PO Box 234 Sandusky, NY 14133



* For Fiscal Year 01/01/2014 to 12/31/2014

* Warrant Date 12/11/2013

Bill No. Sequence No.

000168 154

Page No.

1 of 1

MAKE CHECKS PAYABLE TO:

Freedom Tax Collector 1188 Eagle Street POB 89 Sandusky, NY 14133

716-492-0961 ext 1

TO PAY IN PERSON

1188 Eagle St Mon 9:00AM-1PM Wed 1-4PM (Jan only)

Thurs 1-4PM (Jan only) & 6-9PM

Fri 9:00AM-1PM Sat 9:00AM - Noon

Burch Steven B Burch Lorraine P 369 Freedom Rd Freedom, NY 14065

SWIS S/B/L ADDRESS & LEGAL DESCRIPTION & CK DIGIT

14.002-2-29 044200

Address: 369 Freedom Rd

Town of: Freedom

Yorkshire/pioneer School:

NYS Tax & Finance School District Code:

93,900

100.00

210 - 1 Family Res Roll Sect. 1 **Parcel Dimensions:**

Account No.

99.00 X 302.03

Bank Code

Estimated State Aid:

CNTY 19,991,024

TOWN 101,000

PROPERTY TAXPAYER'S BILL OF RIGHTS

The Total Assessed Value of this property is:

The Uniform Percentage of Value used to establish assessments in your municipality was:

The assessor estimates the Full Market Value of this property as of July 1, 2012 was:

93,900 If you feel your assessment is too high, you have the right to seek a reduction in the future. For further information, please talk to your assessor or go to www.cattco.org/real_property. Please note that the period for filing complaints

on the above assessment has passed.

For more information, call your assessor at 716/492-0961

Value Tax Purpose Full Value Estimate Value Exemption Exemption Tax Purpose Full Value Estimate

PROPERTY TAX Taxing Purpose	<u>ES</u>	Total Tax Levy	% Change From <u>Prior Year</u>	Taxable Assessed Value or Units	Rates per \$1000 or per Unit	Tax Amount
County Tax - 2014		974,852	6.0	93,900.00	8.311893	780.49
Medicaid		572,071	-1.1	93,900.00	4.877657	458.01
Town Tax - 2014		470,669	0.5	93,900.00	4.008312	376.38
Arcade Fire	TOTAL	51,819	8.6	93,900.00	.610259	57.30
If 65 or over, and the	his is your prima	ry residence, you may be				
eligible for a Sr. Ci	tizen exemption.	You must apply by 3/1.				

Property description(s): 13 06 03

Penalty/Interest	Amount	<u> 1 otal Due</u>
0.00	1,672.18	1,672.18
16.72	1,672.18	1,688.90
33.44	1,672.18	1,705.62
	0.00 16.72	0.00 1,672.18 16.72 1,672.18

TOTAL TAXES DUE

33.44

\$1,672.18

000168

\$1,672.18

14.002-2-29

Apply For Third Party Notification By: 12/15/2014

1,705.62

CHECK BOX [] AND RETURN ENTIRE BILL FOR RECEIPT

Bill No. 2014 TOWN & COUNTY TAXES 044200 RECEIVER'S STUB Town of: Freedom Pay By: 01/31/2014 **Bank Code** 0.00 1.672.18 1,672.18 School: Yorkshire/pioneer 02/28/2014 16.72 1,672.18 1,688.90 Property Address: 369 Freedom Rd TOTAL TAXES DUE

03/31/2014

Burch Steven B Burch Lorraine P 369 Freedom Rd Freedom, NY 14065



1,672.18

* For Fiscal Year 01/01/2014 to 12/31/2014

* Warrant Date 12/11/2013

Bill No. Sequence No.

10.18

000169 155 1 of 1

Page No.

MAKE CHECKS PAYABLE TO:

Freedom Tax Collector 1188 Eagle Street POB 89 Sandusky, NY 14133

716-492-0961 ext 1

TO PAY IN PERSON

1188 Eagle St Mon 9:00AM-1PM

Wed 1-4PM (Jan only)

Thurs 1-4PM (Jan only) & 6-9PM

Fri 9:00AM-1PM Sat 9:00AM - Noon

Burgess Bertha A 10590 Blue St Delevan, NY 14042

SWIS S/B/L ADDRESS & LEGAL DESCRIPTION & CK DIGIT

14.003-1-25 044200 Address: 10590 Blue St Town of: Freedom

Yorkshire/pioneer School:

NYS Tax & Finance School District Code:

210 - 1 Family Res Roll Sect. 1

Parcel Acreage: Account No.

Bank Code

CNTY 19,991,024 **Estimated State Aid:** 85,200

100.00

85,200

TOWN 101,000

PROPERTY TAXPAYER'S BILL OF RIGHTS

The Total Assessed Value of this property is:

The Uniform Percentage of Value used to establish assessments in your municipality was: The assessor estimates the Full Market Value of this property as of July 1, 2012 was:

If you feel your assessment is too high, you have the right to seek a reduction in the future. For further information, please talk to your assessor or go to www.cattco.org/real_property. Please note that the period for filing complaints on the above assessment has passed.

For more information, call your assessor at 716/492-0961

Value Tax Purpose Full Value Estimate Value Exemption Exemption Tax Purpose Full Value Estimate Wvet C/t 12,000 COUNTY/TOWN 12,000

PROPERTY TAXES <u>Taxing Purpose</u>	<u>Total Tax Levy</u>	% Change From <u>Prior Year</u>	Taxable Assessed Value or Units	Rates per \$1000 or per Unit	Tax Amount
County Tax - 2014	974,852	6.0	73,200.00	8.311893	608.43
Medicaid	572,071	-1.1	73,200.00	4.877657	357.04
Town Tax - 2014	470,669	0.5	73,200.00	4.008312	293.41
Famersville Fire TOTAL	20,463	15.3	85,200.00	1.016363	86.59
If 65 or over, and this is your prima	ry residence, you may be				
eligible for a Sr. Citizen exemption.	You must apply by 3/1.				

Property description(s): 35 06 03

Penaity/Interest	<u>Amount</u>	<u> 1 otai Due</u>
0.00	1,345.47	1,345.47
13.45	1,345.47	1,358.92
26.91	1,345.47	1,372.38
	0.00 13.45	0.00 1,345.47 13.45 1,345.47

TOTAL TAXES DUE

\$1,345.47

Apply For Third Party Notification By: 12/15/2014

CHECK BOX [] AND RETURN ENTIRE BILL FOR RECEIPT

Bill No. 2014 TOWN & COUNTY TAXES 000169 044200 RECEIVER'S STUB 14.003-1-25 Town of: Freedom Pay By: 01/31/2014 **Bank Code** 0.00 1.345.47 1,345.47 School: Yorkshire/pioneer 02/28/2014 13.45 1,345.47 1,358.92 Property Address: 10590 Blue St TOTAL TAXES DUE 03/31/2014 26.91 1,345.47 1,372.38 \$1,345.47

Burgess Bertha A 10590 Blue St Delevan, NY 14042



* For Fiscal Year 01/01/2014 to 12/31/2014

* Warrant Date 12/11/2013

Bill No. Sequence No.

000170

Page No.

MAKE CHECKS PAYABLE TO:

Freedom Tax Collector 1188 Eagle Street POB 89 Sandusky, NY 14133

716-492-0961 ext 1

TO PAY IN PERSON

1188 Eagle St Mon 9:00AM-1PM

Wed 1-4PM (Jan only)

Thurs 1-4PM (Jan only) & 6-9PM

Fri 9:00AM-1PM Sat 9:00AM - Noon

Burns Eric L Kirchmeyer Sandra J 2091 Edmunds Rd Freedom, NY 14065

SWIS S/B/L ADDRESS & LEGAL DESCRIPTION & CK DIGIT

13.004-1-4.7 044200

Address: 2091 Edmunds Rd

Town of: Freedom

School: Yorkshire/pioneer

NYS Tax & Finance School District Code:

181.000

100.00

181.000

240 - Rural res Roll Sect. 1

20.65

Parcel Acreage:

Account No. 1208

Bank Code

Estimated State Aid:

CNTY 19,991,024

TOWN 101,000

PROPERTY TAXPAYER'S BILL OF RIGHTS

The Total Assessed Value of this property is:

The Uniform Percentage of Value used to establish assessments in your municipality was: The assessor estimates the Full Market Value of this property as of July 1, 2012 was:

If you feel your assessment is too high, you have the right to seek a reduction in the future. For further information, please talk to your assessor or go to www.cattco.org/real_property. Please note that the period for filing complaints

on the above assessment has passed.

Exemption	Value <u>Tax Purpose</u> <u>Full Value Estimate</u>	Exemption	<u>Value Tax Purpose</u> <u>F</u>	Full Value Estimate
Ag Dist	7,036 CO/TOWN/SCH 7,036	Ag Bldg	26,000 CO/TOWN/SCH	26,000
Ag Bldg	7,600 CO/TOWN/SCH 7,600	Ag Bldg	1,000 CO/TOWN/SCH	1,000

PROPERTY TAX Taxing Purpose	<u>ES</u>	Total Tax Levy	% Change From <u>Prior Year</u>	Taxable Assessed Value or Units	Rates per \$1000 or per Unit	Tax Amount			
County Tax - 2014		974,852	6.0	139,364.00	8.311893	1,158.38			
Medicaid		572,071	-1.1	139,364.00	4.877657	679.77			
Town Tax - 2014		470,669	0.5	139,364.00	4.008312	558.61			
Arcade Fire	TOTAL	51,819	8.6	181,000.00	.610259	110.46			
If 65 or over, and this is your primary residence, you may be									
eligible for a Sr. Ci	eligible for a Sr. Citizen exemption. You must apply by 3/1.								

MAY BE SUBJECT TO PAYMENT UNDER RPTL 483 UNTIL 2020

For more information, call your assessor at 716/492-0961

Property description(s): 12 06 04

renaity/interest	Amount	1 otal Due
0.00	2,507.22	2,507.22
25.07	2,507.22	2,532.29
50.14	2,507.22	2,557.36
	0.00 25.07	0.00 2,507.22 25.07 2,507.22

TOTAL TAXES DUE

\$2,507.22

Apply For Third Party Notification By: 12/15/2014

CHECK BOX [] AND RETURN ENTIRE BILL FOR RECEIPT

Bill No. 000170 2014 TOWN & COUNTY TAXES 044200 13.004-1-4.7 RECEIVER'S STUB Town of: Freedom 2,507.22 Bank Code Pay By: 01/31/2014 0.00 2,507.22 School: Yorkshire/pioneer 02/28/2014 25.07 2,507.22 2,532.29 Property Address: 2091 Edmunds Rd TOTAL TAXES DUE 03/31/2014 50.14 2,507.22 2,557.36 \$2,507.22

Burns Eric L Kirchmever Sandra J 2091 Edmunds Rd Freedom, NY 14065



* For Fiscal Year 01/01/2014 to 12/31/2014

* Warrant Date 12/11/2013

Bill No. Sequence No.

1.70

000171

Page No.

157 1 of 1

MAKE CHECKS PAYABLE TO:

Freedom Tax Collector 1188 Eagle Street POB 89 Sandusky, NY 14133

716-492-0961 ext 1

TO PAY IN PERSON

1188 Eagle St Mon 9:00AM-1PM Wed 1-4PM (Jan only)

Thurs 1-4PM (Jan only) & 6-9PM

Fri 9:00AM-1PM Sat 9:00AM - Noon

Burns James Burns Amy 1512 Cheney Rd Freedom, NY 14065

SWIS S/B/L ADDRESS & LEGAL DESCRIPTION & CK DIGIT

14.001-1-11.4 044200 Address: 1512 Cheney Rd Town of: Freedom

School: Yorkshire/pioneer

NYS Tax & Finance School District Code:

41,700

100.00

41,700

270 - Mfg housing Roll Sect. 1

Parcel Acreage: Account No.

Bank Code

Estimated State Aid:

CNTY 19,991,024

TOWN 101,000

PROPERTY TAXPAYER'S BILL OF RIGHTS

The Total Assessed Value of this property is:

The Uniform Percentage of Value used to establish assessments in your municipality was: The assessor estimates the Full Market Value of this property as of July 1, 2012 was:

If you feel your assessment is too high, you have the right to seek a reduction in the future. For further information, please talk to your assessor or go to www.cattco.org/real_property. Please note that the period for filing complaints

on the above assessment has passed.

Exemption	Value	Tax Purpose	Full Value Estimate	Exemption	Value	Tax Purpose	Full Value Estimate
Exchiption	v aruc	Tux Turpose	I dii value Estillate	Excliption	v aruc	Tax Turpose	Tull value Estillate

PROPERTY TAXE	E <u>S</u>		% Change From	Taxable Assessed Value or Units	Rates per \$1000	
Taxing Purpose		Total Tax Levy	Prior Year		or per Unit	Tax Amount
County Tax - 2014		974,852	6.0	41,700.00	8.311893	346.61
Medicaid		572,071	-1.1	41,700.00	4.877657	203.40
Town Tax - 2014		470,669	0.5	41,700.00	4.008312	167.15
Arcade Fire	TOTAL	51,819	8.6	41,700.00	.610259	25.45
If 65 or over, and this is your primary residence, you may be						
eligible for a Sr. Citizen exemption. You must apply by 3/1.						
For more informatio	n, call your ass	essor at 716/492-0961				

Property description(s): 06 06 04

PENALTY SCHEDULE	renaity/interest	Amount	Total Due
Due By: 01/31/2014	0.00	742.61	742.61
02/28/2014	7.43	742.61	750.04
03/31/2014	14.85	742.61	757.46

TOTAL TAXES DUE

\$742.61

Apply For Third Party Notification By: 12/15/2014

CHECK BOX [] AND RETURN ENTIRE BILL FOR RECEIPT

Bill No. 000171 2014 TOWN & COUNTY TAXES 044200 14.001-1-11.4 RECEIVER'S STUB Freedom Town of: Pay By: 01/31/2014 **Bank Code** 0.00 742.61 742.61 School: Yorkshire/pioneer 02/28/2014 7.43 742.61 750.04 Property Address: TOTAL TAXES DUE 1512 Cheney Rd 03/31/2014 14.85 742.61 757.46 \$742.61

Burns James Burns Amy 1512 Cheney Rd Freedom, NY 14065



* For Fiscal Year 01/01/2014 to 12/31/2014

* Warrant Date 12/11/2013

Bill No. Sequence No.

000172

Page No.

158 1 of 1

MAKE CHECKS PAYABLE TO:

Freedom Tax Collector 1188 Eagle Street POB 89 Sandusky, NY 14133

716-492-0961 ext 1

TO PAY IN PERSON

1188 Eagle St Mon 9:00AM-1PM Wed 1-4PM (Jan only)

Thurs 1-4PM (Jan only) & 6-9PM

Fri 9:00AM-1PM Sat 9:00AM - Noon

Burns Jason Burns Eric L. 2091 Edmunds Rd Freedom, NY 14065

SWIS S/B/L ADDRESS & LEGAL DESCRIPTION & CK DIGIT

13.002-1-20.5 044200

Address: Brown School House Rd

Town of: Freedom

Yorkshire/pioneer School:

NYS Tax & Finance School District Code:

24,500

100.00

24,500

322 - Rural vac>10 Roll Sect. 1

13.85

Parcel Acreage: Account No. 1496

Bank Code

CNTY 19,991,024 **Estimated State Aid:**

TOWN 101,000

PROPERTY TAXPAYER'S BILL OF RIGHTS

The Total Assessed Value of this property is:

The Uniform Percentage of Value used to establish assessments in your municipality was: The assessor estimates the Full Market Value of this property as of July 1, 2012 was:

If you feel your assessment is too high, you have the right to seek a reduction in the future. For further information, please talk to your assessor or go to www.cattco.org/real_property. Please note that the period for filing complaints on the above assessment has passed.

Value Tax Purpose Full Value Estimate Value Exemption Exemption Tax Purpose Full Value Estimate

PROPERTY TAX Taxing Purpose	<u>ES</u>	Total Tax Levy	% Change From Prior Year	Taxable Assessed Value or Units	Rates per \$1000 or per Unit	Tax Amount
		<u> </u>				
County Tax - 2014		974,852	6.0	24,500.00	8.311893	203.64
Medicaid		572,071	-1.1	24,500.00	4.877657	119.50
Town Tax - 2014		470,669	0.5	24,500.00	4.008312	98.20
Arcade Fire	TOTAL	51,819	8.6	24,500.00	.610259	14.95
If 65 or over, and this is your primary residence, you may be						
eligible for a Sr. Citizen exemption. You must apply by 3/1.						
For more informati	on, call your ass	essor at 716/492-0961				

PENALTY SCHEDULE	Penalty/Interest	Amount	Total Due	TOTAL TAXES DUE
Due By: 01/31/2014	0.00	436.29	436.29	TOTAL TAXES DUE
02/28/2014	4.36	436.29	440.65	
03/31/2014	8 73	436.29	445.02	

\$436.29

Apply For Third Party Notification By: 12/15/2014

CHECK BOX [] AND RETURN ENTIRE BILL FOR RECEIPT

Bill No. 000172 2014 TOWN & COUNTY TAXES 044200 13.002-1-20.5 RECEIVER'S STUB Town of: Freedom Pay By: 01/31/2014 **Bank Code** 0.00 436.29 436.29 School: Yorkshire/pioneer 02/28/2014 4.36 436.29 440.65 Property Address: Brown School House Rd TOTAL TAXES DUE 03/31/2014 8.73 436.29 445.02 \$436.29

Burns Jason Burns Eric L. 2091 Edmunds Rd Freedom, NY 14065



* For Fiscal Year 01/01/2014 to 12/31/2014

* Warrant Date 12/11/2013

Bill No. Sequence No.

000173

Page No.

159 1 of 1

MAKE CHECKS PAYABLE TO:

Freedom Tax Collector 1188 Eagle Street POB 89 Sandusky, NY 14133

716-492-0961 ext 1

TO PAY IN PERSON

Wed 1-4PM (Jan only)

Fri 9:00AM-1PM

Sat 9:00AM - Noon

1188 Eagle St Mon 9:00AM-1PM

Thurs 1-4PM (Jan only) & 6-9PM

14.004-1-19.2 044200

Address: 187 Baird Rd Town of: Freedom

Yorkshire/pioneer School:

NYS Tax & Finance School District Code:

57,700

100.00

57,700

SWIS S/B/L ADDRESS & LEGAL DESCRIPTION & CK DIGIT

260 - Seasonal res Roll Sect. 1 Parcel Acreage: 49.56

Account No.

Bank Code

Estimated State Aid:

CNTY 19,991,024

TOWN 101,000

Burrows William E Tomasik Grace 253 Baird Rd

Farmersville Sta, NY 14060

PROPERTY TAXPAYER'S BILL OF RIGHTS

The Total Assessed Value of this property is:

The Uniform Percentage of Value used to establish assessments in your municipality was:

The assessor estimates the Full Market Value of this property as of July 1, 2012 was:

If you feel your assessment is too high, you have the right to seek a reduction in the future. For further information, please talk to your assessor or go to www.cattco.org/real_property. Please note that the period for filing complaints

on the above assessment has passed.

Value Tax Purpose Full Value Estimate Value Exemption Exemption Tax Purpose Full Value Estimate

PROPERTY TAX Taxing Purpose	E <u>S</u>	Total Tax Levy	% Change From <u>Prior Year</u>	Taxable Assessed Value or Units	Rates per \$1000 or per Unit	Tax Amount	
County Tax - 2014		974,852	6.0	57,700.00	8.311893	479.60	
Medicaid		572,071	-1.1	57,700.00	4.877657	281.44	
Town Tax - 2014		470,669	0.5	57,700.00	4.008312	231.28	
Arcade Fire	TOTAL	51,819	8.6	57,700.00	.610259	35.21	
If 65 or over, and this is your primary residence, you may be							

eligible for a Sr. Citizen exemption. You must apply by 3/1. For more information, call your assessor at 716/492-0961

Property description(s): 03 06 03

PENALTY SCHEDULE	Penalty/Interest	<u>Amount</u>	Total Due
Due By: 01/31/2014	0.00	1,027.53	1,027.53
02/28/2014	10.28	1,027.53	1,037.81
03/31/2014	20.55	1,027.53	1,048.08

TOTAL TAXES DUE

\$1,027.53

Apply For Third Party Notification By: 12/15/2014

187 Baird Rd

CHECK BOX [] AND RETURN ENTIRE BILL FOR RECEIPT

2014 TOWN & COUNTY TAXES RECEIVER'S STUB Town of: Freedom School: Yorkshire/pioneer

Pay By: 01/31/2014 0.00 1.027.53 02/28/2014 10.28 1,027.53 03/31/2014 20.55 1,027.53

1.027.53 1,037.81 1,048.08

044200 14.004-1-19.2

000173

Bank Code

Bill No.

TOTAL TAXES DUE \$1,027.53

Burrows William E Tomasik Grace 253 Baird Rd Farmersville Sta, NY 14060

Property Address:



* For Fiscal Year 01/01/2014 to 12/31/2014

* Warrant Date 12/11/2013

Bill No. Sequence No.

000174

160

Page No. 1 of 1

MAKE CHECKS PAYABLE TO:

Freedom Tax Collector 1188 Eagle Street POB 89 Sandusky, NY 14133

716-492-0961 ext 1

TO PAY IN PERSON

1188 Eagle St Mon 9:00AM-1PM

Wed 1-4PM (Jan only)

Thurs 1-4PM (Jan only) & 6-9PM

Fri 9:00AM-1PM

Sat 9:00AM - Noon

Burrows William Earl 253 Baird Rd

Farmersville Sta, NY 14060

SWIS S/B/L ADDRESS & LEGAL DESCRIPTION & CK DIGIT

044200 14.004-1-19.1 Address: 253 Baird Rd Town of: Freedom

Yorkshire/pioneer School:

NYS Tax & Finance School District Code:

Roll Sect. 1 270 - Mfg housing

Parcel Acreage: Account No.

33.82

42,200

100.00

42,200

Bank Code

CNTY 19,991,024 **Estimated State Aid:**

TOWN 101,000

PROPERTY TAXPAYER'S BILL OF RIGHTS

The Total Assessed Value of this property is:

The Uniform Percentage of Value used to establish assessments in your municipality was:

The assessor estimates the Full Market Value of this property as of July 1, 2012 was:

If you feel your assessment is too high, you have the right to seek a reduction in the future. For further information, please talk to your assessor or go to www.cattco.org/real_property. Please note that the period for filing complaints

on the above assessment has passed.

Exemption	Value	Tax Purpose	Full Value Estimate	Exemption	<u>Value</u>	Tax Purpose	Full Value Estimate

PROPERTY TAX Taxing Purpose	<u>ES</u>	Total Tax Levy	% Change From Prior Year	Taxable Assessed Value or Units	Rates per \$1000 or per Unit	Tax Amount
Tuning Tun post		Total Tail Devi	11101 1011		or per cine	<u> </u>
County Tax - 2014		974,852	6.0	42,200.00	8.311893	350.76
Medicaid		572,071	-1.1	42,200.00	4.877657	205.84
Town Tax - 2014		470,669	0.5	42,200.00	4.008312	169.15
Arcade Fire	TOTAL	51,819	8.6	42,200.00	.610259	25.75
If 65 or over, and this is your primary residence, you may be						
eligible for a Sr. Citizen exemption. You must apply by 3/1.						
For more information	on, call your ass	essor at 716/492-0961				

MAY BE SUBJECT TO PAYMENT UNDER AG DIST LAW UNTIL 2016

Property description(s): 03 06 03

PENALTY SCHEDULE	Penalty/Interest	Amount	Total Due	TOTAL TAYES DIE
Due By: 01/31/2014	0.00	751.50	751.50	TOTAL TAXES DUE
02/28/2014	7.52	751.50	759.02	
03/31/2014	15.03	751.50	766.53	

\$751.50

Apply For Third Party Notification By: 12/15/2014

CHECK BOX [] AND RETURN ENTIRE BILL FOR RECEIPT

		2014 TOWN & 0	COUNTY TA	XES		Bill No. 000174
Town of:	Freedom	RECEIVER'S	S STUB			044200 14.004-1-19.1
School:	Yorkshire/pioneer	Pay By: 01/31/2014	0.00	751.50	751.50	Bank Code
Property Address:	253 Baird Rd	02/28/2014	7.52	751.50	759.02	TOTAL TAXES DUE
	255 Build Rd	03/31/2014	15.03	751.50	766.53	\$751.50

Burrows William Earl 253 Baird Rd

Farmersville Sta. NY 14060



* For Fiscal Year 01/01/2014 to 12/31/2014

* Warrant Date 12/11/2013

Bill No. Sequence No.

000176

Page No.

161 1 of 1

MAKE CHECKS PAYABLE TO:

Freedom Tax Collector 1188 Eagle Street POB 89 Sandusky, NY 14133

716-492-0961 ext 1

TO PAY IN PERSON

1188 Eagle St Mon 9:00AM-1PM Wed 1-4PM (Jan only)

Thurs 1-4PM (Jan only) & 6-9PM

Fri 9:00AM-1PM Sat 9:00AM - Noon

Bvers Michelle Byers John 1551 Green Rd Freedom, NY 14065

SWIS S/B/L ADDRESS & LEGAL DESCRIPTION & CK DIGIT

044200 14.001-1-5.8 Address: 1551 Green Rd Town of: Freedom

Yorkshire/pioneer School:

NYS Tax & Finance School District Code:

270 - Mfg housing Roll Sect. 1 Parcel Acreage: 4.00

Account No.

Bank Code

CNTY 19,991,024 **Estimated State Aid:** 49,300

100.00

49,300

TOWN 101,000

PROPERTY TAXPAYER'S BILL OF RIGHTS

The Total Assessed Value of this property is:

The Uniform Percentage of Value used to establish assessments in your municipality was: The assessor estimates the Full Market Value of this property as of July 1, 2012 was:

If you feel your assessment is too high, you have the right to seek a reduction in the future. For further information, please talk to your assessor or go to www.cattco.org/real property. Please note that the period for filing complaints on the above assessment has passed.

Exemption	<u>Value</u>	Tax Purpose	Full Value Estimate	Exemption	Value	Tax Purpose	Full Value Estimate
------------------	--------------	-------------	---------------------	------------------	-------	-------------	---------------------

PROPERTY TAXE Taxing Purpose	<u>S</u>	Total Tax Levy	% Change From <u>Prior Year</u>	Taxable Assessed Value or Units	Rates per \$1000 or per Unit	Tax Amount
County Tax - 2014		974,852	6.0	49,300.00	8.311893	409.78
Medicaid		572,071	-1.1	49,300.00	4.877657	240.47
Town Tax - 2014		470,669	0.5	49,300.00	4.008312	197.61
Arcade Fire	TOTAL	51,819	8.6	49,300.00	.610259	30.09
If 65 or over, and this	s is your prima	ry residence, you may be				

eligible for a Sr. Citizen exemption. You must apply by 3/1. For more information, call your assessor at 716/492-0961 Taxes from one or more prior levies remain due and owing as of 12/10/12. For payment information contact the County Treasurers Office at 716/701-3296 or 716/938-2290.

CONTINUED FAILURE TO PAY ALL OF THE TAXES LEVIED AGAINST THE

PROPERTY WILL RESULT IN THE LOSS OF YOUR PROPERTY.

Property description(s): 06 06 04

PENALTY SCHEDULE	Penalty/Interest	Amount	Total Due	TOTAL TAX
Due By: 01/31/2014	0.00	877.95	877.95	TOTAL TAXI
02/28/2014	8.78	877.95	886.73	
03/31/2014	17.56	877.95	895.51	

ES DUE

17.56

\$877.95

Apply For Third Party Notification By: 12/15/2014

895.51

CHECK BOX [] AND RETURN ENTIRE BILL FOR RECEIPT

2014 TOWN & COUNTY TAXES RECEIVER'S STUB Freedom Town of: Pay By: 01/31/2014 0.00 877.95 877.95 School: Yorkshire/pioneer 02/28/2014 8.78 877.95 886.73 Property Address: 1551 Green Rd

03/31/2014

Byers Michelle Byers John 1551 Green Rd Freedom, NY 14065

877.95

Bill No. 000176

044200 14.001-1-5.8 Bank Code

TOTAL TAXES DUE

\$877.95 ** Prior Taxes Due **

* For Fiscal Year 01/01/2014 to 12/31/2014

MAKE CHECKS PAYABLE TO:

* Warrant Date 12/11/2013

Bill No. Sequence No.

46.90

Page No.

000177 162

1 of 1

SWIS S/B/L ADDRESS & LEGAL DESCRIPTION & CK DIGIT TO PAY IN PERSON

Freedom Tax Collector 1188 Eagle Street POB 89 Sandusky, NY 14133

716-492-0961 ext 1

1188 Eagle St Mon 9:00AM-1PM

C J Dairy Farms Inc

Wed 1-4PM (Jan only) Thurs 1-4PM (Jan only) & 6-9PM Fri 9:00AM-1PM Sat 9:00AM - Noon

2679 Hooper Rd Delevan, NY 14042

22.002-1-24 044200 Address: Co Rd 73 Town of: Freedom

Yorkshire/pioneer School:

NYS Tax & Finance School District Code:

105 - Vac farmland Roll Sect. 1

65,600

Parcel Acreage: Account No.

Bank Code

Estimated State Aid:

CNTY 19,991,024

TOWN 101,000

PROPERTY TAXPAYER'S BILL OF RIGHTS

The Total Assessed Value of this property is:

The Uniform Percentage of Value used to establish assessments in your municipality was: 100.00 The assessor estimates the Full Market Value of this property as of July 1, 2012 was: 65,600

If you feel your assessment is too high, you have the right to seek a reduction in the future. For further information, please talk to your assessor or go to www.cattco.org/real_property. Please note that the period for filing complaints on the above assessment has passed.

Value Tax Purpose Full Value Estimate Value Exemption Exemption Tax Purpose Full Value Estimate Ag Dist 23,345 CO/TOWN/SCH 23,345

PROPERTY TAXE	<u>ES</u>		% Change From	Taxable Assessed Value or Units	Rates per \$1000				
Taxing Purpose		Total Tax Levy	Prior Year	Tunusci i zisesseu Vuitue or einius	or per Unit	Tax Amount			
County Tax - 2014		974,852	6.0	42,255.00	8.311893	351.22			
Medicaid		572,071	-1.1	42,255.00	4.877657	206.11			
Town Tax - 2014		470,669	0.5	42,255.00	4.008312	169.37			
Delevan Fire	TOTAL	9,000	0.0	65,600.00	.386094	25.33			
If 65 or over, and this is your primary residence, you may be									
eligible for a Sr. Citi	zen exemption.	eligible for a Sr. Citizen exemption. You must apply by 3/1.							

MAY BE SUBJECT TO PAYMENT UNDER AG DIST LAW UNTIL 2017

For more information, call your assessor at 716/492-0961

Property description(s): 17/25 06 04

Penaity/Interest	Amount	<u> 1 otal Due</u>
0.00	752.03	752.03
7.52	752.03	759.55
15.04	752.03	767.07
	0.00 7.52	0.00 752.03 7.52 752.03

TOTAL TAXES DUE

\$752.03

Apply For Third Party Notification By: 12/15/2014

CHECK BOX [] AND RETURN ENTIRE BILL FOR RECEIPT

Bill No. 2014 TOWN & COUNTY TAXES 000177 044200 22.002-1-24 RECEIVER'S STUB Town of: Freedom Pay By: 01/31/2014 **Bank Code** 0.00 752.03 752.03 School: Yorkshire/pioneer 02/28/2014 7.52 752.03 759.55 Property Address: Co Rd 73 TOTAL TAXES DUE 03/31/2014 15.04 752.03 767.07 \$752.03

C J Dairy Farms Inc 2679 Hooper Rd Delevan, NY 14042



* For Fiscal Year 01/01/2014 to 12/31/2014

* Warrant Date 12/11/2013

Bill No. Sequence No.

1.38

000178

Page No. 1 of 1

163

MAKE CHECKS PAYABLE TO:

Freedom Tax Collector 1188 Eagle Street POB 89 Sandusky, NY 14133

716-492-0961 ext 1

TO PAY IN PERSON

1188 Eagle St Mon 9:00AM-1PM Wed 1-4PM (Jan only)

Thurs 1-4PM (Jan only) & 6-9PM

Fri 9:00AM-1PM Sat 9:00AM - Noon

C J Dairy Farms Inc 2679 Hooper Rd Delevan, NY 14042

SWIS S/B/L ADDRESS & LEGAL DESCRIPTION & CK DIGIT

22.002-1-25 044200

Address: 10131 Pigeon Hill Rd

Town of: Freedom

School: Yorkshire/pioneer

NYS Tax & Finance School District Code:

137,100

100.00

137,100

210 - 1 Family Res Roll Sect. 1

Parcel Acreage:

Account No.

Estimated State Aid:

Bank Code

CNTY 19,991,024

TOWN 101,000

PROPERTY TAXPAYER'S BILL OF RIGHTS

The Total Assessed Value of this property is:

For more information, call your assessor at 716/492-0961

The Uniform Percentage of Value used to establish assessments in your municipality was:

The assessor estimates the Full Market Value of this property as of July 1, 2012 was:

If you feel your assessment is too high, you have the right to seek a reduction in the future. For further information, please talk to your assessor or go to www.cattco.org/real_property. Please note that the period for filing complaints on the above assessment has passed.

Value Tax Purpose Full Value Estimate Value Exemption Exemption Tax Purpose Full Value Estimate

PROPERTY TAX Taxing Purpose	<u>ES</u>	Total Tax Levy	% Change From <u>Prior Year</u>	Taxable Assessed Value or Units	Rates per \$1000 or per Unit	Tax Amount
County Tax - 2014		974,852	6.0	137,100.00	8.311893	1,139.56
Medicaid		572,071	-1.1	137,100.00	4.877657	668.73
Town Tax - 2014		470,669	0.5	137,100.00	4.008312	549.54
Delevan Fire	TOTAL	9,000	0.0	137,100.00	.386094	52.93
If 65 or over, and this is your primary residence, you may be						
eligible for a Sr. Cit	tizen exemption.	You must apply by 3/1.				

Property description(s): 17 06 04

PENALTY SCHEDULE	Penaity/Interest	<u>Amount</u>	Total Due
Due By: 01/31/2014	0.00	2,410.76	2,410.76
02/28/2014	24.11	2,410.76	2,434.87
03/31/2014	48.22	2,410.76	2,458.98

TOTAL TAXES DUE

0.00

24.11

48.22

\$2,410.76

Apply For Third Party Notification By: 12/15/2014

CHECK BOX [] AND RETURN ENTIRE BILL FOR RECEIPT

2014 TOWN & COUNTY TAXES RECEIVER'S STUB

2,410.76

000178 22.002-1-25

044200 **Bank Code**

Bill No.

School: Yorkshire/pioneer Property Address: 10131 Pigeon Hill Rd

Freedom

Pay By: 01/31/2014 02/28/2014 03/31/2014 2,410.76 2,410.76 2,410.76

2,434.87 2,458.98

TOTAL TAXES DUE \$2,410.76

C J Dairy Farms Inc 2679 Hooper Rd Delevan, NY 14042

Town of:



* For Fiscal Year 01/01/2014 to 12/31/2014

* Warrant Date 12/11/2013

Bill No. Sequence No.

000179 164

Page No.

1 of 1

MAKE CHECKS PAYABLE TO:

Freedom Tax Collector 1188 Eagle Street POB 89 Sandusky, NY 14133

716-492-0961 ext 1

TO PAY IN PERSON

1188 Eagle St Mon 9:00AM-1PM Wed 1-4PM (Jan only)

Thurs 1-4PM (Jan only) & 6-9PM

Fri 9:00AM-1PM Sat 9:00AM - Noon

C J Dairy Farms Inc 2679 Hooper Rd Delevan, NY 14042

SWIS S/B/L ADDRESS & LEGAL DESCRIPTION & CK DIGIT

22.002-1-27 044200 Address: Railroad St Town of: Freedom

Yorkshire/pioneer School:

NYS Tax & Finance School District Code:

61.700

100.00

61.700

105 - Vac farmland Roll Sect. 1

Parcel Acreage: Account No.

50.36

Bank Code

Estimated State Aid:

CNTY 19,991,024

TOWN 101,000

PROPERTY TAXPAYER'S BILL OF RIGHTS

The Total Assessed Value of this property is:

The Uniform Percentage of Value used to establish assessments in your municipality was: The assessor estimates the Full Market Value of this property as of July 1, 2012 was:

If you feel your assessment is too high, you have the right to seek a reduction in the future. For further information, please talk to your assessor or go to www.cattco.org/real_property. Please note that the period for filing complaints on the above assessment has passed.

Value Tax Purpose Full Value Estimate Value Exemption Exemption Tax Purpose Full Value Estimate Ag Dist 39,643 CO/TOWN/SCH 39,643

PROPERTY TAXE Taxing Purpose	E <u>S</u>	Total Tax Levy	% Change From <u>Prior Year</u>	Taxable Assessed Value or Units	Rates per \$1000 or per Unit	Tax Amount	
County Tax - 2014		974,852	6.0	22,057.00	8.311893	183.34	
Medicaid		572,071	-1.1	22,057.00	4.877657	107.59	
Town Tax - 2014		470,669	0.5	22,057.00	4.008312	88.41	
Delevan Fire	TOTAL	9,000	0.0	61,700.00	.386094	23.82	
If 65 or over, and this is your primary residence, you may be							
eligible for a Sr. Citi	zen exemption.	You must apply by 3/1.					

MAY BE SUBJECT TO PAYMENT UNDER AG DIST LAW UNTIL 2017

For more information, call your assessor at 716/492-0961

Property description(s): 25 06 04

PENALTY SCHEDULE	Penaity/Interest	<u>Amount</u>	Total Due
Due By: 01/31/2014	0.00	403.16	403.16
02/28/2014	4.03	403.16	407.19
03/31/2014	8.06	403.16	411.22

TOTAL TAXES DUE

\$403.16

Apply For Third Party Notification By: 12/15/2014

CHECK BOX [] AND RETURN ENTIRE BILL FOR RECEIPT

Bill No. 2014 TOWN & COUNTY TAXES 000179 044200 RECEIVER'S STUB 22.002-1-27 Town of: Freedom Pay By: 01/31/2014 Bank Code 0.00 403.16 403.16 School: Yorkshire/pioneer 02/28/2014 4.03 403.16 407.19 Property Address: TOTAL TAXES DUE Railroad St 03/31/2014 403.16 411.22 8.06 \$403.16

C J Dairy Farms Inc 2679 Hooper Rd Delevan, NY 14042



* For Fiscal Year 01/01/2014 to 12/31/2014

* Warrant Date 12/11/2013

Bill No. Sequence No.

000180

Page No.

165 1 of 1

MAKE CHECKS PAYABLE TO:

Freedom Tax Collector 1188 Eagle Street POB 89 Sandusky, NY 14133

716-492-0961 ext 1

TO PAY IN PERSON

1188 Eagle St Mon 9:00AM-1PM

Wed 1-4PM (Jan only)

Thurs 1-4PM (Jan only) & 6-9PM

Fri 9:00AM-1PM Sat 9:00AM - Noon

C J Dairy Farms Inc 2679 Hooper Rd Delevan, NY 14042

SWIS S/B/L ADDRESS & LEGAL DESCRIPTION & CK DIGIT

22.002-2-8.1 044200

Address: 2240 Delevan-Elton Rd

Town of: Freedom

School: Yorkshire/pioneer

NYS Tax & Finance School District Code:

379,300

100.00

379,300

112 - Dairy farm Roll Sect. 1

Parcel Acreage: 243.55

Account No.

Bank Code

CNTY 19,991,024 **Estimated State Aid:**

TOWN 101,000

PROPERTY TAXPAYER'S BILL OF RIGHTS

The Total Assessed Value of this property is:

The Uniform Percentage of Value used to establish assessments in your municipality was:

The assessor estimates the Full Market Value of this property as of July 1, 2012 was:

If you feel your assessment is too high, you have the right to seek a reduction in the future. For further information, please talk to your assessor or go to www.cattco.org/real_property. Please note that the period for filing complaints

on the above assessment has passed.

Value Tax Purpose Full Value Estimate Value Exemption Exemption Tax Purpose Full Value Estimate Ag Dist 134,545 CO/TOWN/SCH 134,545

PROPERTY TAXI Taxing Purpose	E <u>S</u>	Total Tax Levy	% Change From <u>Prior Year</u>	Taxable Assessed Value or Units	Rates per \$1000 or per Unit	Tax Amount
County Tax - 2014		974,852	6.0	244,755.00	8.311893	2,034.38
Medicaid		572,071	-1.1	244,755.00	4.877657	1,193.83
Town Tax - 2014		470,669	0.5	244,755.00	4.008312	981.05
Delevan Fire	TOTAL	9,000	0.0	379,300.00	.386094	146.45
If 65 or over, and this is your primary residence, you may be						
eligible for a Sr. Citizen exemption. You must apply by 3/1.						

MAY BE SUBJECT TO PAYMENT UNDER AG DIST LAW UNTIL 2017

For more information, call your assessor at 716/492-0961

Property description(s): 09/17 06 04

Penalty/Interest	<u>Amount</u>	Total Due
0.00	4,355.71	4,355.71
43.56	4,355.71	4,399.27
87.11	4,355.71	4,442.82
	0.00 43.56	43.56 4,355.71

TOTAL TAXES DUE

\$4,355.71

Apply For Third Party Notification By: 12/15/2014

CHECK BOX [] AND RETURN ENTIRE BILL FOR RECEIPT

Bill No. 000180 2014 TOWN & COUNTY TAXES 044200 22.002-2-8.1 RECEIVER'S STUB Town of: Freedom Pay By: 01/31/2014 **Bank Code** 0.00 4,355,71 4.355.71 School: Yorkshire/pioneer 02/28/2014 43.56 4,355.71 4,399.27 Property Address: 2240 Delevan-Elton Rd TOTAL TAXES DUE 03/31/2014 87.11 4,355.71 4,442.82 \$4,355.71

C J Dairy Farms Inc 2679 Hooper Rd Delevan, NY 14042



* For Fiscal Year 01/01/2014 to 12/31/2014

* Warrant Date 12/11/2013

Bill No. Sequence No.

000181

Page No.

166 1 of 1

MAKE CHECKS PAYABLE TO:

Freedom Tax Collector 1188 Eagle Street POB 89 Sandusky, NY 14133

716-492-0961 ext 1

TO PAY IN PERSON

1188 Eagle St Mon 9:00AM-1PM Wed 1-4PM (Jan only)

Thurs 1-4PM (Jan only) & 6-9PM

Fri 9:00AM-1PM Sat 9:00AM - Noon

Cadle Robert D Jr Herdzik Mary L 163 Ameriage Pk Rochester, NY 14617

SWIS S/B/L ADDRESS & LEGAL DESCRIPTION & CK DIGIT

5.004-1-11.9 044200 Address: Bixby Hill Rd Town of: Freedom

School: Yorkshire/pioneer

NYS Tax & Finance School District Code:

37,700

100.00

37,700

312 - Vac w/imprv Roll Sect. 1 28.20

Parcel Acreage: Account No. 1030

Bank Code

CNTY 19,991,024 **Estimated State Aid:**

TOWN 101,000

PROPERTY TAXPAYER'S BILL OF RIGHTS

The Total Assessed Value of this property is:

The Uniform Percentage of Value used to establish assessments in your municipality was: The assessor estimates the Full Market Value of this property as of July 1, 2012 was:

If you feel your assessment is too high, you have the right to seek a reduction in the future. For further information, please talk to your assessor or go to www.cattco.org/real_property. Please note that the period for filing complaints

on the above assessment has passed.

Exemption	Value	Tax Purpose	Full Value Estimate	Exemption	Value	Tax Purpose	Full Value Estimate
Exchiption	v aruc	Tux Turpose	I dii value Estillate	Excliption	v aruc	Tax Turpose	Tull value Estillate

PROPERTY TAXE	<u>S</u>		% Change From	Taxable Assessed Value or Units	Rates per \$1000	
Taxing Purpose		Total Tax Levy	Prior Year		or per Unit	Tax Amount
County Tax - 2014		974,852	6.0	37,700.00	8.311893	313.36
Medicaid		572,071	-1.1	37,700.00	4.877657	183.89
Town Tax - 2014		470,669	0.5	37,700.00	4.008312	151.11
Arcade Fire	TOTAL	51,819	8.6	37,700.00	.610259	23.01
If 65 or over, and this is your primary residence, you may be						
eligible for a Sr. Citizen exemption. You must apply by 3/1.						
For more information, call your assessor at 716/492-0961						

Property description(s): 23 06 04

renaity/interest	Amount	1 otal Due	
0.00	671.37	671.37	1
6.71	671.37	678.08	
13.43	671.37	684.80	
	0.00 6.71	0.00 671.37 6.71 671.37	0.00 671.37 671.37 6.71 671.37 678.08

TOTAL TAXES DUE

\$671.37

Apply For Third Party Notification By: 12/15/2014

CHECK BOX [] AND RETURN ENTIRE BILL FOR RECEIPT

Bill No. 000181 2014 TOWN & COUNTY TAXES 044200 5.004-1-11.9 RECEIVER'S STUB Town of: Freedom Pay By: 01/31/2014 **Bank Code** 0.00 671.37 671.37 School: Yorkshire/pioneer 02/28/2014 6.71 671.37 678.08 Property Address: Bixby Hill Rd TOTAL TAXES DUE 03/31/2014 671.37 684.80 13.43 \$671.37

Cadle Robert D Jr Herdzik Mary L 163 Ameriage Pk Rochester, NY 14617



* For Fiscal Year 01/01/2014 to 12/31/2014

* Warrant Date 12/11/2013

Bill No. Sequence No.

000182 167 1 of 1

Page No.

MAKE CHECKS PAYABLE TO:

Freedom Tax Collector 1188 Eagle Street POB 89 Sandusky, NY 14133

716-492-0961 ext 1

TO PAY IN PERSON

1188 Eagle St Mon 9:00AM-1PM

Wed 1-4PM (Jan only)

Thurs 1-4PM (Jan only) & 6-9PM

Fri 9:00AM-1PM Sat 9:00AM - Noon

Cady Michael P Cady Patricia PO Box 307 Delevan, NY 14042

SWIS S/B/L ADDRESS & LEGAL DESCRIPTION & CK DIGIT

22.002-2-5 044200 Address: 2140 Elton Rd Town of: Freedom

Yorkshire/pioneer School:

NYS Tax & Finance School District Code:

105.500

100.00

105,500

210 - 1 Family Res Roll Sect. 1 Parcel Acreage: 4.60

Account No.

Bank Code

Estimated State Aid:

CNTY 19,991,024

TOWN 101,000

PROPERTY TAXPAYER'S BILL OF RIGHTS

The Total Assessed Value of this property is:

The Uniform Percentage of Value used to establish assessments in your municipality was:

The assessor estimates the Full Market Value of this property as of July 1, 2012 was:

If you feel your assessment is too high, you have the right to seek a reduction in the future. For further information, please talk to your assessor or go to www.cattco.org/real_property. Please note that the period for filing complaints

on the above assessment has passed.

For more information, call your assessor at 716/492-0961

Value Tax Purpose Full Value Estimate Value Exemption Exemption Tax Purpose Full Value Estimate

PROPERTY TAXE Taxing Purpose	E <u>S</u>	Total Tax Levy	% Change From <u>Prior Year</u>	Taxable Assessed Value or Units	Rates per \$1000 or per Unit	Tax Amount
County Tax - 2014		974,852	6.0	105,500.00	8.311893	876.90
Medicaid		572,071	-1.1	105,500.00	4.877657	514.59
Town Tax - 2014		470,669	0.5	105,500.00	4.008312	422.88
Delevan Fire	TOTAL	9,000	0.0	105,500.00	.386094	40.73
If 65 or over, and this is your primary residence, you may be						
eligible for a Sr. Citizen exemption. You must apply by 3/1.						

Property description(s): 09 06 04

renaity/interest	Amount	Total Due
0.00	1,855.10	1,855.10
18.55	1,855.10	1,873.65
37.10	1,855.10	1,892.20
	0.00 18.55	0.00 1,855.10 18.55 1,855.10

TOTAL TAXES DUE

\$1,855.10

Apply For Third Party Notification By: 12/15/2014

CHECK BOX [] AND RETURN ENTIRE BILL FOR RECEIPT

Bill No. 000182 2014 TOWN & COUNTY TAXES 044200 RECEIVER'S STUB 22.002-2-5 Town of: Freedom Pay By: 01/31/2014 **Bank Code** 0.00 1.855.10 1.855.10 School: Yorkshire/pioneer 02/28/2014 18.55 1,855.10 1,873.65 Property Address: 2140 Elton Rd TOTAL TAXES DUE 03/31/2014 37.10 1,855.10 1,892.20 \$1,855.10

Cady Michael P Cady Patricia PO Box 307 Delevan, NY 14042



* For Fiscal Year 01/01/2014 to 12/31/2014

* Warrant Date 12/11/2013

Bill No. Sequence No.

000183 168 1 of 1

Page No.

MAKE CHECKS PAYABLE TO:

Freedom Tax Collector 1188 Eagle Street POB 89 Sandusky, NY 14133

716-492-0961 ext 1

TO PAY IN PERSON

1188 Eagle St Mon 9:00AM-1PM Wed 1-4PM (Jan only)

Thurs 1-4PM (Jan only) & 6-9PM

Fri 9:00AM-1PM Sat 9:00AM - Noon

Campanella Brett Campanella Dean 345 MacAruther

Williamsville, NY 14221

SWIS S/B/L ADDRESS & LEGAL DESCRIPTION & CK DIGIT

23.002-1-14 044200

Address: Rte 98 Town of: Freedom

School: Yorkshire/pioneer

NYS Tax & Finance School District Code:

46,500

100.00

46,500

260 - Seasonal res Roll Sect. 1

Parcel Acreage: 49.62

Account No.

Estimated State Aid:

Bank Code

CNTY 19,991,024

TOWN 101,000

PROPERTY TAXPAYER'S BILL OF RIGHTS

The Total Assessed Value of this property is:

For more information, call your assessor at 716/492-0961

The Uniform Percentage of Value used to establish assessments in your municipality was:

The assessor estimates the Full Market Value of this property as of July 1, 2012 was:

If you feel your assessment is too high, you have the right to seek a reduction in the future. For further information, please talk to your assessor or go to www.cattco.org/real_property. Please note that the period for filing complaints on the above assessment has passed.

Value Tax Purpose Full Value Estimate Value Exemption Exemption Tax Purpose Full Value Estimate

PROPERTY TAXES Taxing Purpose	<u>Total Tax Levy</u>	% Change From <u>Prior Year</u>	Taxable Assessed Value or Units	Rates per \$1000 or per Unit	Tax Amount	
County Tax - 2014	974,852	6.0	46,500.00	8.311893	386.50	
Medicaid	572,071	-1.1	46,500.00	4.877657	226.81	
Town Tax - 2014	470,669	0.5	46,500.00	4.008312	186.39	
Famersville Fire TOTAL	20,463	15.3	46,500.00	1.016363	47.26	
If 65 or over, and this is your primary residence, you may be						
eligible for a Sr. Citizen exemption. You must apply by 3/1.						

Property description(s): 17/18 06 03

Penalty/Interest	Amount	<u> 1 otal Due</u>
0.00	846.96	846.96
8.47	846.96	855.43
16.94	846.96	863.90
	0.00 8.47	0.00 846.96 8.47 846.96

TOTAL TAXES DUE

\$846.96

Apply For Third Party Notification By: 12/15/2014

Yorkshire/pioneer

Rte 98

CHECK BOX [] AND RETURN ENTIRE BILL FOR RECEIPT

2014 TOWN & COUNTY TAXES RECEIVER'S STUB Town of: Freedom

Pay By: 01/31/2014 0.00 02/28/2014

03/31/2014

846.96 8.47 846.96 16.94 846.96

Bill No. 000183 044200 23.002-1-14

Bank Code

846.96

855.43

863.90

TOTAL TAXES DUE

\$846.96

Campanella Brett Campanella Dean 345 MacAruther Williamsville, NY 14221

School:

Property Address:



* For Fiscal Year 01/01/2014 to 12/31/2014

* Warrant Date 12/11/2013

Bill No. Sequence No.

89.58

000184 169

Page No.

1 of 1

MAKE CHECKS PAYABLE TO:

Freedom Tax Collector 1188 Eagle Street POB 89 Sandusky, NY 14133

716-492-0961 ext 1

TO PAY IN PERSON

1188 Eagle St Mon 9:00AM-1PM

Wed 1-4PM (Jan only)

Thurs 1-4PM (Jan only) & 6-9PM

Fri 9:00AM-1PM Sat 9:00AM - Noon

Campanella Dean Campanella Jeffrey 22 Canterbury LN Kenmore, NY 14217

SWIS S/B/L ADDRESS & LEGAL DESCRIPTION & CK DIGIT

23.002-2-1 044200 Address: 10233 Rte 98 Town of: Freedom

School: Yorkshire/pioneer

NYS Tax & Finance School District Code:

164,000

100.00

164,000

210 - 1 Family Res Roll Sect. 1

Parcel Acreage:

Account No.

Bank Code

CNTY 19,991,024 **Estimated State Aid:**

TOWN 101,000

PROPERTY TAXPAYER'S BILL OF RIGHTS

The Total Assessed Value of this property is:

The Uniform Percentage of Value used to establish assessments in your municipality was:

The assessor estimates the Full Market Value of this property as of July 1, 2012 was:

If you feel your assessment is too high, you have the right to seek a reduction in the future. For further information, please talk to your assessor or go to www.cattco.org/real_property. Please note that the period for filing complaints

on the above assessment has passed.

For more information, call your assessor at 716/492-0961

Value Tax Purpose Full Value Estimate Value Exemption Exemption Tax Purpose Full Value Estimate

PROPERTY TAXES Taxing Purpose	Total Tax Levy	% Change From Prior Year	Taxable Assessed Value or Units	Rates per \$1000 or per Unit	Tax Amount	
				<u></u>		
County Tax - 2014	974,852	6.0	164,000.00	8.311893	1,363.15	
Medicaid	572,071	-1.1	164,000.00	4.877657	799.94	
Town Tax - 2014	470,669	0.5	164,000.00	4.008312	657.36	
Famersville Fire TOTAL	20,463	15.3	164,000.00	1.016363	166.68	
If 65 or over, and this is your primary residence, you may be						
eligible for a Sr. Citizen exemption. You must apply by 3/1.						

Property description(s): 17 06 03

Penalty/Interest	Amount	<u> 1 otal Due</u>
0.00	2,987.13	2,987.13
29.87	2,987.13	3,017.00
59.74	2,987.13	3,046.87
	0.00 29.87	29.87 2,987.13

TOTAL TAXES DUE

\$2,987.13

\$2,987.13

Apply For Third Party Notification By: 12/15/2014

CHECK BOX [] AND RETURN ENTIRE BILL FOR RECEIPT

Bill No. 000184 2014 TOWN & COUNTY TAXES 044200 RECEIVER'S STUB 23.002-2-1 Town of: Freedom Pay By: 01/31/2014 **Bank Code** 0.00 2.987.13 2.987.13 School: Yorkshire/pioneer 02/28/2014 29.87 2,987.13 3,017.00 Property Address: 10233 Rte 98 TOTAL TAXES DUE 03/31/2014 59.74 2,987.13 3,046.87

Campanella Dean Campanella Jeffrey 22 Canterbury LN Kenmore, NY 14217



* For Fiscal Year 01/01/2014 to 12/31/2014

* Warrant Date 12/11/2013

Bill No. Sequence No.

1.88

000185 170

Page No.

1 of 1

MAKE CHECKS PAYABLE TO:

Freedom Tax Collector 1188 Eagle Street POB 89 Sandusky, NY 14133

716-492-0961 ext 1

TO PAY IN PERSON

1188 Eagle St Mon 9:00AM-1PM Wed 1-4PM (Jan only)

Thurs 1-4PM (Jan only) & 6-9PM

Fri 9:00AM-1PM Sat 9:00AM - Noon

Campbell Eric Campbell Katherine 11726 Rte 98 Freedom, NY 14065

SWIS S/B/L ADDRESS & LEGAL DESCRIPTION & CK DIGIT

6.003-1-25 044200 Address: 11726 Rte 98 Town of: Freedom

Yorkshire/pioneer School:

NYS Tax & Finance School District Code:

210 - 1 Family Res Roll Sect. 1

88,100

100.00

88,100

Parcel Acreage:

Account No.

Bank Code

Estimated State Aid:

CNTY 19,991,024

TOWN 101,000

PROPERTY TAXPAYER'S BILL OF RIGHTS

The Total Assessed Value of this property is:

The Uniform Percentage of Value used to establish assessments in your municipality was: The assessor estimates the Full Market Value of this property as of July 1, 2012 was:

If you feel your assessment is too high, you have the right to seek a reduction in the future. For further information, please talk to your assessor or go to www.cattco.org/real_property. Please note that the period for filing complaints on the above assessment has passed.

Value Tax Purpose Exemption

For more information, call your assessor at 716/492-0961

Wvet C/t 12,000 COUNTY/TOWN 12,000

Full Value Estimate Value Exemption Tax Purpose Full Value Estimate

PROPERTY TAXI Taxing Purpose	<u>ES</u>	Total Tax Levy	% Change From <u>Prior Year</u>	Taxable Assessed Value or Units	Rates per \$1000 or per Unit	Tax Amount
County Tax - 2014		974,852	6.0	76,100.00	8.311893	632.54
Medicaid		572,071	-1.1	76,100.00	4.877657	371.19
Town Tax - 2014		470,669	0.5	76,100.00	4.008312	305.03
Arcade Fire	TOTAL	51,819	8.6	88,100.00	.610259	53.76
If 65 or over, and this is your primary residence, you may be						
eligible for a Sr. Citizen exemption. You must apply by 3/1.						

Property description(s): 07 06 04

Penalty/Interest	<u>Amount</u>	Total Due
0.00	1,362.52	1,362.52
13.63	1,362.52	1,376.15
27.25	1,362.52	1,389.77
	13.63	0.00 1,362.52 13.63 1,362.52

TOTAL TAXES DUE

\$1,362.52

Apply For Third Party Notification By: 12/15/2014

CHECK BOX [] AND RETURN ENTIRE BILL FOR RECEIPT

Bill No. 000185 2014 TOWN & COUNTY TAXES 044200 RECEIVER'S STUB 6.003-1-25 Town of: Freedom Pay By: 01/31/2014 **Bank Code** 0.00 1.362.52 1.362.52 School: Yorkshire/pioneer 02/28/2014 13.63 1,362.52 1,376.15 11726 Rte 98 Property Address: TOTAL TAXES DUE 03/31/2014 27.25 1,362.52 1,389.77 \$1,362.52

Campbell Eric Campbell Katherine 11726 Rte 98 Freedom, NY 14065



* For Fiscal Year 01/01/2014 to 12/31/2014

* Warrant Date 12/11/2013

Bill No. Sequence No.

000186 171

Page No. 1 of 1

MAKE CHECKS PAYABLE TO:

Freedom Tax Collector 1188 Eagle Street POB 89 Sandusky, NY 14133

716-492-0961 ext 1

TO PAY IN PERSON

1188 Eagle St Mon 9:00AM-1PM

Wed 1-4PM (Jan only)

Thurs 1-4PM (Jan only) & 6-9PM

Fri 9:00AM-1PM Sat 9:00AM - Noon

Campbell Jovce M 1576 Green Rd PO Box 45 Sandusky, NY 14133 SWIS S/B/L ADDRESS & LEGAL DESCRIPTION & CK DIGIT

6.003-2-40.2 044200 Address: 1576 Green Rd Town of: Freedom

Yorkshire/pioneer School:

NYS Tax & Finance School District Code:

90,800

100.00

90,800

210 - 1 Family Res Roll Sect. 1 **Parcel Dimensions:** 200.00 X 193.05

Account No.

Bank Code

Estimated State Aid:

CNTY 19,991,024

TOWN 101,000

PROPERTY TAXPAYER'S BILL OF RIGHTS

The Total Assessed Value of this property is:

The Uniform Percentage of Value used to establish assessments in your municipality was: The assessor estimates the Full Market Value of this property as of July 1, 2012 was:

If you feel your assessment is too high, you have the right to seek a reduction in the future. For further information, please talk to your assessor or go to www.cattco.org/real_property. Please note that the period for filing complaints

on the above assessment has passed.

For more information, call your assessor at 716/492-0961

Value Tax Purpose Full Value Estimate Value Exemption Exemption Tax Purpose Full Value Estimate

PROPERTY TAXI	ERTY TAXES		% Change From Taxable Assessed Value or Units		Rates per \$1000	
Taxing Purpose		Total Tax Levy	Prior Year		or per Unit	Tax Amount
County Tax - 2014		974,852	6.0	90,800.00	8.311893	754.72
Medicaid		572,071	-1.1	90,800.00	4.877657	442.89
Town Tax - 2014		470,669	0.5	90,800.00	4.008312	363.95
School Relevy						929.23
Arcade Fire	TOTAL	51,819	8.6	90,800.00	.610259	55.41
If 65 or over, and th	is is your prima	ry residence, you may be				
eligible for a Sr. Cit	izen exemption.	You must apply by 3/1.				

Property description(s): 07 06 04

Penaity/Interest	Amount	<u> 1 otai Due</u>
0.00	2,546.20	2,546.20
25.46	2,546.20	2,571.66
50.92	2,546.20	2,597.12
	25.46	0.00 2,546.20 25.46 2,546.20

TOTAL TAXES DUE

\$2,546.20

000186

Apply For Third Party Notification By: 12/15/2014

CHECK BOX [] AND RETURN ENTIRE BILL FOR RECEIPT

Bill No. 2014 TOWN & COUNTY TAXES 044200 6.003-2-40.2 RECEIVER'S STUB Town of: Freedom **Bank Code** Pay By: 01/31/2014 0.00 2,546,20 2,546.20 School: Yorkshire/pioneer Property Address: 1576 Green Rd

02/28/2014 25.46 2,546.20 2,571.66 TOTAL TAXES DUE 03/31/2014 50.92 2,546.20 2,597.12

\$2,546.20

Campbell Joyce M 1576 Green Rd PO Box 45 Sandusky, NY 14133



* For Fiscal Year 01/01/2014 to 12/31/2014

* Warrant Date 12/11/2013

Bill No. Sequence No.

000187

Page No.

172 1 of 1

MAKE CHECKS PAYABLE TO:

Freedom Tax Collector 1188 Eagle Street POB 89 Sandusky, NY 14133

716-492-0961 ext 1

TO PAY IN PERSON

1188 Eagle St Mon 9:00AM-1PM Wed 1-4PM (Jan only)

Thurs 1-4PM (Jan only) & 6-9PM

Fri 9:00AM-1PM Sat 9:00AM - Noon

Carley Edward D

Carley Kimberly J 11821 Brown School House

Freedom, NY 14065

SWIS S/B/L ADDRESS & LEGAL DESCRIPTION & CK DIGIT

5.004-1-15.33 044200

Address: 11821 Brown School House Rd

Town of: Freedom

School: Yorkshire/pioneer

NYS Tax & Finance School District Code:

244,100

100.00

244,100

283 - Res w/Comuse Roll Sect. 1

Parcel Acreage:

Account No.

Bank Code

CNTY 19,991,024 **Estimated State Aid:**

1.85

TOWN 101,000

PROPERTY TAXPAYER'S BILL OF RIGHTS

The Total Assessed Value of this property is:

The Uniform Percentage of Value used to establish assessments in your municipality was:

The assessor estimates the Full Market Value of this property as of July 1, 2012 was:

If you feel your assessment is too high, you have the right to seek a reduction in the future. For further information, please talk to your assessor or go to www.cattco.org/real_property. Please note that the period for filing complaints on the above assessment has passed.

Value Tax Purpose Full Value Estimate Value Exemption Exemption Tax Purpose Full Value Estimate Bus C/t/s 37,333 CO/TOWN/SCH 37,333

PROPERTY TAXE	<u>S</u>		% Change From	Taxable Assessed Value or Units	Rates per \$1000	
Taxing Purpose		Total Tax Levy	Prior Year		or per Unit	Tax Amount
County Tax - 2014		974,852	6.0	206,767.00	8.311893	1,718.63
Medicaid		572,071	-1.1	206,767.00	4.877657	1,008.54
Town Tax - 2014		470,669	0.5	206,767.00	4.008312	828.79
Arcade Fire	TOTAL	51,819	8.6	244,100.00	.610259	148.96
If 65 or over, and thi	s is your prima	ry residence, you may be				
eligible for a Sr. Citi	zen exemption.	You must apply by 3/1.				

Property description(s): 7,8,15&16 06 04

For more information, call your assessor at 716/492-0961

Penalty/Interest	<u>Amount</u>	Total Due
0.00	3,704.92	3,704.92
37.05	3,704.92	3,741.97
74.10	3,704.92	3,779.02
	0.00 37.05	0.00 3,704.92 37.05 3,704.92

TOTAL TAXES DUE

\$3,704.92

Apply For Third Party Notification By: 12/15/2014

11821 Brown School House Rd

CHECK BOX [] AND RETURN ENTIRE BILL FOR RECEIPT

2014 TOWN & COUNTY TAXES RECEIVER'S STUB

Pay By: 01/31/2014

02/28/2014

03/31/2014

0.00 3,704.92 37.05 3,704.92 74.10 3,704.92

3,741.97

3,779.02

Bill No. 000187 044200 5.004-1-15.33

3,704.92 Bank Code

TOTAL TAXES DUE

\$3,704.92

Carley Edward D Carley Kimberly J 11821 Brown School House Freedom, NY 14065

Freedom

Yorkshire/pioneer

Town of:

School:

Property Address:



* For Fiscal Year 01/01/2014 to 12/31/2014

* Warrant Date 12/11/2013

Bill No. Sequence No.

1.72

000188 173

1 of 1

Page No.

MAKE CHECKS PAYABLE TO:

Freedom Tax Collector 1188 Eagle Street POB 89 Sandusky, NY 14133

716-492-0961 ext 1

Exemption

TO PAY IN PERSON

1188 Eagle St Mon 9:00AM-1PM Wed 1-4PM (Jan only)

Thurs 1-4PM (Jan only) & 6-9PM

Fri 9:00AM-1PM Sat 9:00AM - Noon

Carlson William C Carlson Joan B 11606 Sparks Rd Freedom, NY 14065

SWIS S/B/L ADDRESS & LEGAL DESCRIPTION & CK DIGIT

6.003-3-10 044200

Address: 11606 Sparks Rd

Town of: Freedom

School: Yorkshire/pioneer

NYS Tax & Finance School District Code:

210 - 1 Family Res Roll Sect. 1

67,300

100.00

67,300

Parcel Acreage: Account No.

Estimated State Aid:

Value

Bank Code

CNTY 19,991,024

TOWN 101,000

PROPERTY TAXPAYER'S BILL OF RIGHTS

The Total Assessed Value of this property is:

The Uniform Percentage of Value used to establish assessments in your municipality was:

Value <u>Tax Purpose</u>

The assessor estimates the Full Market Value of this property as of July 1, 2012 was:

If you feel your assessment is too high, you have the right to seek a reduction in the future. For further information,

please talk to your assessor or go to www.cattco.org/real_property. Please note that the period for filing complaints on the above assessment has passed.

For more information, call your assessor at 716/492-0961

Full Value Estimate

Exemption

Tax Purpose

Full Value Estimate

Wvet C/t	10,095 COUNTY/TOWN	10,095			
PROPERTY TAXES		% Changa Fram	Toyobla Assessed Volue or Units	Datas non \$1000	

Taxing Purpose	<u> </u>	Total Tax Levy	% Change From <u>Prior Year</u>	Taxable Assessed value or Units	Rates per \$1000 <u>or per Unit</u>	Tax Amount
County Tax - 2014		974,852	6.0	57,205.00	8.311893	475.48
Medicaid		572,071	-1.1	57,205.00	4.877657	279.03
Town Tax - 2014		470,669	0.5	57,205.00	4.008312	229.30
Arcade Fire	TOTAL	51,819	8.6	67,300.00	.610259	41.07
Light	TOTAL	2,500	0.0	67,300.00	.245637	16.53
If 65 or over, and this	s is your prima	ry residence, you may be				
eligible for a Sr. Citiz	zen exemption.	You must apply by 3/1.				

Property description(s): 39 06 03

PENALT	Y SCHEDULE	Penalty/Interest	<u>Amount</u>	Total Due
Due By:	01/31/2014	0.00	1,041.41	1,041.41
	02/28/2014	10.41	1,041.41	1,051.82
	03/31/2014	20.83	1,041.41	1,062.24

TOTAL TAXES DUE

\$1,041.41

Apply For Third Party Notification By: 12/15/2014

CHECK BOX [] AND RETURN ENTIRE BILL FOR RECEIPT

Bill No. 000188 2014 TOWN & COUNTY TAXES 044200 RECEIVER'S STUB 6.003-3-10 Town of: Freedom Pay By: 01/31/2014 **Bank Code** 0.00 1.041.41 1.041.41 School: Yorkshire/pioneer 02/28/2014 10.41 1,041.41 1,051.82 Property Address: TOTAL TAXES DUE 11606 Sparks Rd 03/31/2014 20.83 1,041.41 1,062.24 \$1,041.41

Carlson William C Carlson Joan B 11606 Sparks Rd Freedom, NY 14065



* For Fiscal Year 01/01/2014 to 12/31/2014

* Warrant Date 12/11/2013

Bill No. Sequence No.

000189 174

Page No.

1 of 1

MAKE CHECKS PAYABLE TO:

Freedom Tax Collector 1188 Eagle Street POB 89 Sandusky, NY 14133

716-492-0961 ext 1

TO PAY IN PERSON

1188 Eagle St Mon 9:00AM-1PM

Wed 1-4PM (Jan only)

Thurs 1-4PM (Jan only) & 6-9PM

Fri 9:00AM-1PM Sat 9:00AM - Noon

Carnahan Justin R 880 Hughes Rd Freedom, NY 14065

SWIS S/B/L ADDRESS & LEGAL DESCRIPTION & CK DIGIT

6.004-1-48.2 044200 Address: 800 Hughes Rd Town of: Freedom

School: Yorkshire/pioneer

NYS Tax & Finance School District Code:

107,200

100.00

107,200

210 - 1 Family Res Roll Sect. 1

Parcel Acreage: 3.75

Account No.

Bank Code

Estimated State Aid:

CNTY 19,991,024

TOWN 101,000

PROPERTY TAXPAYER'S BILL OF RIGHTS

The Total Assessed Value of this property is:

The Uniform Percentage of Value used to establish assessments in your municipality was: The assessor estimates the Full Market Value of this property as of July 1, 2012 was:

If you feel your assessment is too high, you have the right to seek a reduction in the future. For further information, please talk to your assessor or go to www.cattco.org/real_property. Please note that the period for filing complaints on the above assessment has passed.

For more information, call your assessor at 716/492-0961

Value Tax Purpose Full Value Estimate Value Exemption Exemption Tax Purpose Full Value Estimate

PROPERTY TAXI	E <u>S</u>		% Change From	Taxable Assessed Value or Units	Rates per \$1000	
Taxing Purpose		Total Tax Levy	Prior Year	Tunus Tabbesseu Vunue of Chins	or per Unit	Tax Amount
County Tax - 2014		974,852	6.0	107,200.00	8.311893	891.03
Medicaid		572,071	-1.1	107,200.00	4.877657	522.88
Town Tax - 2014		470,669	0.5	107,200.00	4.008312	429.69
Arcade Fire	TOTAL	51,819	8.6	107,200.00	.610259	65.42
If 65 or over, and th	is is your prima	ry residence, you may be				
eligible for a Sr. Cit	izen exemption.	You must apply by 3/1.				

Property description(s): 23 06 03

PENALTY SCHEDULE	Penaity/Interest	<u>Amount</u>	Total Due
Due By: 01/31/2014	0.00	1,909.02	1,909.02
02/28/2014	19.09	1,909.02	1,928.11
03/31/2014	38.18	1,909.02	1,947.20

TOTAL TAXES DUE

\$1,909.02

Apply For Third Party Notification By: 12/15/2014

CHECK BOX [] AND RETURN ENTIRE BILL FOR RECEIPT

Bill No. 000189 2014 TOWN & COUNTY TAXES 044200 6.004-1-48.2 RECEIVER'S STUB Freedom Town of: 1,909.02 Bank Code Pay By: 01/31/2014 0.00 1,909.02 School: Yorkshire/pioneer 02/28/2014 19.09 1,909.02 1,928.11 Property Address: 800 Hughes Rd TOTAL TAXES DUE 1,909.02 1,947.20 03/31/2014 38.18 \$1,909.02

Carnahan Justin R 880 Hughes Rd Freedom, NY 14065



* For Fiscal Year 01/01/2014 to 12/31/2014

* Warrant Date 12/11/2013

Bill No. Sequence No.

000191 175

Page No.

1 of 1

MAKE CHECKS PAYABLE TO:

Freedom Tax Collector 1188 Eagle Street POB 89 Sandusky, NY 14133

716-492-0961 ext 1

TO PAY IN PERSON

1188 Eagle St Mon 9:00AM-1PM

Wed 1-4PM (Jan only)

Thurs 1-4PM (Jan only) & 6-9PM

Fri 9:00AM-1PM Sat 9:00AM - Noon

Carolus Alan E Carolus Doris E 388 Freedom Rd Freedom, NY 14065 SWIS S/B/L ADDRESS & LEGAL DESCRIPTION & CK DIGIT

14.002-1-5 044200 Address: 388 North Rd Town of: Freedom

School: Yorkshire/pioneer

NYS Tax & Finance School District Code:

149,100

100.00

240 - Rural res Roll Sect. 1

Account No. 0116

Parcel Acreage:

Bank Code

CNTY 19,991,024 **Estimated State Aid:**

32.28

TOWN 101,000

PROPERTY TAXPAYER'S BILL OF RIGHTS

The Total Assessed Value of this property is:

The Uniform Percentage of Value used to establish assessments in your municipality was: The assessor estimates the Full Market Value of this property as of July 1, 2012 was:

149,100 If you feel your assessment is too high, you have the right to seek a reduction in the future. For further information, please talk to your assessor or go to www.cattco.org/real_property. Please note that the period for filing complaints

on the above assessment has passed.

Value Tax Purpose Full Value Estimate Value Exemption Exemption Tax Purpose Full Value Estimate Ag Dist 5,278 CO/TOWN/SCH 5,278

PROPERTY TAX	ROPERTY TAXES		% Change From Taxable Assessed Value or Units		Rates per \$1000	
Taxing Purpose		Total Tax Levy	Prior Year		or per Unit	Tax Amount
County Tax - 2014		974,852	6.0	143,822.00	8.311893	1,195.43
Medicaid		572,071	-1.1	143,822.00	4.877657	701.51
Town Tax - 2014		470,669	0.5	143,822.00	4.008312	576.48
Arcade Fire	TOTAL	51,819	8.6	149,100.00	.610259	90.99
If 65 or over, and th	nis is your prima	ry residence, you may be				
eligible for a Sr. Cit	tizen exemption.	You must apply by 3/1.				

MAY BE SUBJECT TO PAYMENT UNDER AG DIST LAW UNTIL 2017

For more information, call your assessor at 716/492-0961

Property description(s): 13 06 03

$T \cap T$
TOT

AL TAXES DUE

\$2,564.41

Apply For Third Party Notification By: 12/15/2014

CHECK BOX [] AND RETURN ENTIRE BILL FOR RECEIPT

Bill No. 000191 2014 TOWN & COUNTY TAXES 044200 RECEIVER'S STUB 14.002-1-5 Town of: Freedom Pay By: 01/31/2014 **Bank Code** 0.00 2,564,41 2,564,41 School: Yorkshire/pioneer 02/28/2014 25.64 2,564.41 2,590.05 388 North Rd Property Address: TOTAL TAXES DUE 03/31/2014 51.29 2,564.41 2,615.70 \$2,564.41

Carolus Alan E Carolus Doris E 388 Freedom Rd Freedom, NY 14065



* For Fiscal Year 01/01/2014 to 12/31/2014

* Warrant Date 12/11/2013

Bill No. Sequence No.

1.34

000192 176

Page No.

1 of 1

MAKE CHECKS PAYABLE TO:

Freedom Tax Collector 1188 Eagle Street POB 89 Sandusky, NY 14133

716-492-0961 ext 1

TO PAY IN PERSON

1188 Eagle St Mon 9:00AM-1PM Wed 1-4PM (Jan only)

Thurs 1-4PM (Jan only) & 6-9PM

Fri 9:00AM-1PM Sat 9:00AM - Noon

Carpenter Marjorie 10638 Maple Grove Rd Freedom, NY 14065

SWIS S/B/L ADDRESS & LEGAL DESCRIPTION & CK DIGIT

14.003-1-22.2 044200

Address: 10638 Maple Grove Rd

Town of: Freedom

School: Yorkshire/pioneer

NYS Tax & Finance School District Code:

68,100

100.00

68,100

210 - 1 Family Res Roll Sect. 1

Parcel Acreage:

Account No.

Estimated State Aid:

Bank Code

CNTY 19,991,024

TOWN 101,000

PROPERTY TAXPAYER'S BILL OF RIGHTS

The Total Assessed Value of this property is:

The Uniform Percentage of Value used to establish assessments in your municipality was:

The assessor estimates the Full Market Value of this property as of July 1, 2012 was:

If you feel your assessment is too high, you have the right to seek a reduction in the future. For further information,

please talk to your assessor or go to www.cattco.org/real_property. Please note that the period for filing complaints on the above assessment has passed.

Exemption	<u>Value</u> <u>Tax Purpose</u>	Full Value Estimate	<u>Exemption</u>	Value <u>Tax Purpose</u>	Full Value Estimate
Aged C/t	17,025 COUNTY	17,025	Aged C/t	17,025 TOWN	17,025

PROPERTY TAX	KES	Total Tax Levy	% Change From Prior Year	Taxable Assessed Value or Units	Rates per \$1000 or per Unit	Tax Amount
County Tax - 2014		974,852	6.0	51,075.00	8.311893	424.53
Medicaid		572,071	-1.1	51,075.00	4.877657	249.13
Town Tax - 2014		470,669	0.5	51,075.00	4.008312	204.72
Arcade Fire	TOTAL	51,819	8.6	68,100.00	.610259	41.56
If 65 or over, and this is your primary residence, you may be						
eligible for a Sr. Citizen exemption. You must apply by 3/1.						
For more information, call your assessor at 716/492-0961						

Property description(s): 35 06 03

Penalty/Interest	<u>Amount</u>	<u> 1 otai Due</u>
0.00	919.94	919.94
9.20	919.94	929.14
18.40	919.94	938.34
	0.00 9.20	0.00 919.94 9.20 919.94

TOTAL TAXES DUE

18.40

\$919.94

\$919.94

Apply For Third Party Notification By: 12/15/2014

938.34

CHECK BOX [] AND RETURN ENTIRE BILL FOR RECEIPT

Bill No. 000192 2014 TOWN & COUNTY TAXES 044200 14.003-1-22.2 RECEIVER'S STUB Town of: Freedom 919.94 Bank Code Pay By: 01/31/2014 0.00 919.94 School: Yorkshire/pioneer 02/28/2014 9.20 919.94 929.14 Property Address: 10638 Maple Grove Rd TOTAL TAXES DUE 919.94

03/31/2014

Carpenter Marjorie 10638 Maple Grove Rd Freedom, NY 14065



* For Fiscal Year 01/01/2014 to 12/31/2014

* Warrant Date 12/11/2013

Bill No. Sequence No.

000193 177

Page No.

1 of 1

MAKE CHECKS PAYABLE TO:

Freedom Tax Collector 1188 Eagle Street POB 89 Sandusky, NY 14133

716-492-0961 ext 1

TO PAY IN PERSON

1188 Eagle St Mon 9:00AM-1PM Wed 1-4PM (Jan only)

Thurs 1-4PM (Jan only) & 6-9PM

Fri 9:00AM-1PM Sat 9:00AM - Noon

Carroll Bogusia 195 Holly St Buffalo, NY 14206

SWIS S/B/L ADDRESS & LEGAL DESCRIPTION & CK DIGIT

22.002-3-4.15 044200

Address: Maple Grove Rd

Town of: Freedom

School: Yorkshire/pioneer

NYS Tax & Finance School District Code:

12,700

100.00

312 - Vac w/imprv Roll Sect. 1 **Parcel Dimensions:** 73.60 X 316.50

Account No.

Bank Code

CNTY 19,991,024 **Estimated State Aid:**

TOWN 101,000

PROPERTY TAXPAYER'S BILL OF RIGHTS

The Total Assessed Value of this property is:

The Uniform Percentage of Value used to establish assessments in your municipality was:

The assessor estimates the Full Market Value of this property as of July 1, 2012 was:

12,700 If you feel your assessment is too high, you have the right to seek a reduction in the future. For further information, please talk to your assessor or go to www.cattco.org/real_property. Please note that the period for filing complaints on the above assessment has passed.

Value Tax Purpose Full Value Estimate Value Exemption Exemption Tax Purpose Full Value Estimate

PROPERTY TAXE	<u>S</u>		% Change From	Taxable Assessed Value or Units	Rates per \$1000	
Taxing Purpose		Total Tax Levy	Prior Year	Tunus Tabbesseu Vunue of Chins	or per Unit	Tax Amount
County Tax - 2014		974,852	6.0	12,700.00	8.311893	105.56
Medicaid		572,071	-1.1	12,700.00	4.877657	61.95
Town Tax - 2014		470,669	0.5	12,700.00	4.008312	50.91
Famersville Fire	TOTAL	20,463	15.3	12,700.00	1.016363	12.91
If 65 or over, and this is your primary residence, you may be						
eligible for a Sr. Citizen exemption. You must apply by 3/1.						
For more information, call your assessor at 716/492-0961						

Property description(s): 01/02 06 04

Penaity/Interest	Amount	<u> 1 otal Due</u>
0.00	231.33	231.33
2.31	231.33	233.64
4.63	231.33	235.96
	0.00 2.31	0.00 231.33 2.31 231.33

TOTAL TAXES DUE

\$231.33

Apply For Third Party Notification By: 12/15/2014

CHECK BOX [] AND RETURN ENTIRE BILL FOR RECEIPT

Bill No. 000193 2014 TOWN & COUNTY TAXES 044200 22.002-3-4.15 RECEIVER'S STUB Town of: Freedom Pay By: 01/31/2014 **Bank Code** 0.00 231.33 231.33 School: Yorkshire/pioneer 02/28/2014 2.31 231.33 233.64 Property Address: Maple Grove Rd TOTAL TAXES DUE 231.33 03/31/2014 235.96 4.63 \$231.33

Carroll Bogusia 195 Holly St Buffalo, NY 14206



* For Fiscal Year 01/01/2014 to 12/31/2014

* Warrant Date 12/11/2013

Bill No. Sequence No.

000194 178 1 of 1

Page No.

MAKE CHECKS PAYABLE TO:

Freedom Tax Collector 1188 Eagle Street POB 89 Sandusky, NY 14133

716-492-0961 ext 1

TO PAY IN PERSON

1188 Eagle St Mon 9:00AM-1PM

Wed 1-4PM (Jan only)

Thurs 1-4PM (Jan only) & 6-9PM

Fri 9:00AM-1PM Sat 9:00AM - Noon

Caserta Joseph N 605 Bird Ave Unit A Buffalo, NY 14222

SWIS S/B/L ADDRESS & LEGAL DESCRIPTION & CK DIGIT

6.004-1-16 044200

Address: 11755 Scotch/Blooming Hill Rd

Town of: Freedom

School: Yorkshire/pioneer

NYS Tax & Finance School District Code:

66,900

100.00

66,900

260 - Seasonal res Roll Sect. 1 **Parcel Dimensions:** 152.00 X 304.00

Account No. 0132

Bank Code

CNTY 19,991,024 **Estimated State Aid:**

TOWN 101,000

PROPERTY TAXPAYER'S BILL OF RIGHTS

The Total Assessed Value of this property is:

The Uniform Percentage of Value used to establish assessments in your municipality was:

The assessor estimates the Full Market Value of this property as of July 1, 2012 was:

If you feel your assessment is too high, you have the right to seek a reduction in the future. For further information, please talk to your assessor or go to www.cattco.org/real_property. Please note that the period for filing complaints

on the above assessment has passed.

For more information, call your assessor at 716/492-0961

Value Tax Purpose Full Value Estimate Value Exemption Exemption Tax Purpose Full Value Estimate

PROPERTY TAX Taxing Purpose	<u>ES</u>	Total Tax Levy	% Change From <u>Prior Year</u>	Taxable Assessed Value or Units	Rates per \$1000 or per Unit	Tax Amount	
County Tax - 2014		974,852	6.0	66,900.00	8.311893	556.07	
Medicaid		572,071	-1.1	66,900.00	4.877657	326.32	
Town Tax - 2014		470,669	0.5	66,900.00	4.008312	268.16	
Arcade Fire	TOTAL	51,819	8.6	66,900.00	.610259	40.83	
If 65 or over, and this is your primary residence, you may be							
eligible for a Sr. Cit	tizen exemption.	You must apply by 3/1.					

Property description(s): 07 06 03 Blooming Hill Sd Lot 11

PENALTY SCHEDULE	Penalty/Interest	Amount	Total Due
Due By: 01/31/2014	0.00	1,191.38	1,191.38
02/28/2014	11.91	1,191.38	1,203.29
03/31/2014	23.83	1.191.38	1.215.21

TOTAL TAXES DUE

\$1,191.38

Apply For Third Party Notification By: 12/15/2014

CHECK BOX [] AND RETURN ENTIRE BILL FOR RECEIPT

Bill No. 000194 2014 TOWN & COUNTY TAXES 044200 RECEIVER'S STUB 6.004-1-16 Town of: Freedom Pay By: 01/31/2014 **Bank Code** 0.00 1.191.38 1.191.38 School: Yorkshire/pioneer 02/28/2014 11.91 1,191.38 1,203.29 Property Address: 11755 Scotch/Blooming Hill Rd TOTAL TAXES DUE 03/31/2014 1,191.38 1,215.21 23.83 \$1,191.38

Caserta Joseph N 605 Bird Ave Unit A Buffalo, NY 14222



* For Fiscal Year 01/01/2014 to 12/31/2014

* Warrant Date 12/11/2013

Bill No. Sequence No.

000195 179

Page No.

1 of 1

MAKE CHECKS PAYABLE TO:

Freedom Tax Collector 1188 Eagle Street POB 89 Sandusky, NY 14133

716-492-0961 ext 1

TO PAY IN PERSON

1188 Eagle St Mon 9:00AM-1PM Wed 1-4PM (Jan only)

Thurs 1-4PM (Jan only) & 6-9PM

Fri 9:00AM-1PM Sat 9:00AM - Noon

Casev Jeremiah F Casey Barbara E 11779 North Rd Freedom, NY 14065

SWIS S/B/L ADDRESS & LEGAL DESCRIPTION & CK DIGIT

6.004-1-43.6 044200 Address: 11779 North Rd Town of: Freedom

Yorkshire/pioneer School:

NYS Tax & Finance School District Code:

210 - 1 Family Res Roll Sect. 1

8.00

Parcel Acreage: Account No.

Bank Code

CNTY 19,991,024 **Estimated State Aid:**

109,200

100.00

109,200

TOWN 101,000

PROPERTY TAXPAYER'S BILL OF RIGHTS

The Total Assessed Value of this property is:

The Uniform Percentage of Value used to establish assessments in your municipality was: The assessor estimates the Full Market Value of this property as of July 1, 2012 was:

If you feel your assessment is too high, you have the right to seek a reduction in the future. For further information, please talk to your assessor or go to www.cattco.org/real_property. Please note that the period for filing complaints on the above assessment has passed.

For more information, call your assessor at 716/492-0961

Value Tax Purpose Full Value Estimate Value Exemption Exemption Tax Purpose Full Value Estimate 20,000 COUNTY/TOWN Cvet C/t 20,000

PROPERTY TAXE	<u> S</u>		% Change From	Taxable Assessed Value or Units	Rates per \$1000		
Taxing Purpose		Total Tax Levy	Prior Year		or per Unit	Tax Amount	
County Tax - 2014		974,852	6.0	89,200.00	8.311893	741.42	
Medicaid		572,071	-1.1	89,200.00	4.877657	435.09	
Town Tax - 2014		470,669	0.5	89,200.00	4.008312	357.54	
Arcade Fire	TOTAL	51,819	8.6	109,200.00	.610259	66.64	
If 65 or over, and this is your primary residence, you may be							
eligible for a Sr. Citizen exemption. You must apply by 3/1.							

Property description(s): 16 06 03

Penaity/Interest	<u>Amount</u>	1 otal Due
0.00	1,600.69	1,600.69
16.01	1,600.69	1,616.70
32.01	1,600.69	1,632.70
	0.00 16.01	0.00 1,600.69 16.01 1,600.69

TOTAL TAXES DUE

32.01

\$1,600.69

000195

\$1,600.69

Apply For Third Party Notification By: 12/15/2014

1,632.70

CHECK BOX [] AND RETURN ENTIRE BILL FOR RECEIPT

Bill No. 2014 TOWN & COUNTY TAXES 044200 6.004-1-43.6 RECEIVER'S STUB Town of: Freedom Pay By: 01/31/2014 **Bank Code** 0.00 1,600.69 1,600.69 School: Yorkshire/pioneer 02/28/2014 16.01 1,600.69 1,616.70 Property Address: 11779 North Rd TOTAL TAXES DUE

03/31/2014

Casey Jeremiah F Casey Barbara E 11779 North Rd Freedom, NY 14065



1,600.69

* For Fiscal Year 01/01/2014 to 12/31/2014

* Warrant Date 12/11/2013

Bill No. Sequence No.

Page No.

000197 180

1 of 1

MAKE CHECKS PAYABLE TO:

Freedom Tax Collector 1188 Eagle Street POB 89 Sandusky, NY 14133

716-492-0961 ext 1

TO PAY IN PERSON

1188 Eagle St Mon 9:00AM-1PM Wed 1-4PM (Jan only)

Thurs 1-4PM (Jan only) & 6-9PM

Fri 9:00AM-1PM Sat 9:00AM - Noon

Casillo Jeffrey M Casillo Lynn M 797 W Hughes Rd Arcade, NY 14009

SWIS S/B/L ADDRESS & LEGAL DESCRIPTION & CK DIGIT

6.004-1-46.5 044200 Address: Hughes Rd Town of: Freedom

School: Yorkshire/pioneer

NYS Tax & Finance School District Code:

17,800

100.00

314 - Rural vac<10 Roll Sect. 1 7.12

Parcel Acreage: Account No.

Estimated State Aid:

Bank Code

CNTY 19,991,024

TOWN 101,000

PROPERTY TAXPAYER'S BILL OF RIGHTS

The Total Assessed Value of this property is:

The Uniform Percentage of Value used to establish assessments in your municipality was:

The assessor estimates the Full Market Value of this property as of July 1, 2012 was: 17,800 If you feel your assessment is too high, you have the right to seek a reduction in the future. For further information, please talk to your assessor or go to www.cattco.org/real_property. Please note that the period for filing complaints

on the above assessment has passed.

For more information, call your assessor at 716/492-0961

Value Tax Purpose Full Value Estimate Value Exemption Exemption Tax Purpose Full Value Estimate

PROPERTY TAX Taxing Purpose	<u>ES</u>	Total Tax Levy	% Change From <u>Prior Year</u>	Taxable Assessed Value or Units	Rates per \$1000 or per Unit	Tax Amount	
County Tax - 2014		974,852	6.0	17,800.00	8.311893	147.95	
Medicaid		572,071	-1.1	17,800.00	4.877657	86.82	
Town Tax - 2014		470,669	0.5	17,800.00	4.008312	71.35	
Arcade Fire	TOTAL	51,819	8.6	17,800.00	.610259	10.86	
If 65 or over, and this is your primary residence, you may be							
eligible for a Sr. Ci	tizen exemption.	You must apply by 3/1.					

Property description(s): 22 06 03

Penalty/Interest	<u>Amount</u>	Total Due
0.00	316.98	316.98
3.17	316.98	320.15
6.34	316.98	323.32
	0.00 3.17	0.00 316.98 3.17 316.98

TOTAL TAXES DUE

\$316.98

Apply For Third Party Notification By: 12/15/2014

CHECK BOX [] AND RETURN ENTIRE BILL FOR RECEIPT

Bill No. 000197 2014 TOWN & COUNTY TAXES 044200 6.004-1-46.5 RECEIVER'S STUB Town of: Freedom Pay By: 01/31/2014 **Bank Code** 0.00 316.98 316.98 School: Yorkshire/pioneer 02/28/2014 3.17 316.98 320.15 Property Address: TOTAL TAXES DUE Hughes Rd 03/31/2014 316.98 323.32 6.34 \$316.98

Casillo Jeffrey M Casillo Lynn M 797 W Hughes Rd Arcade, NY 14009



* For Fiscal Year 01/01/2014 to 12/31/2014

* Warrant Date 12/11/2013

Bill No. Sequence No.

000198

Page No.

181

1 of 1

MAKE CHECKS PAYABLE TO:

Freedom Tax Collector 1188 Eagle Street POB 89 Sandusky, NY 14133

716-492-0961 ext 1

TO PAY IN PERSON

1188 Eagle St Mon 9:00AM-1PM Wed 1-4PM (Jan only)

Thurs 1-4PM (Jan only) & 6-9PM

Fri 9:00AM-1PM Sat 9:00AM - Noon

Cass Daniel M Sr Cass Peggy A 1370 Eagle St PO Box 164 Sandusky, NY 14133

SWIS S/B/L ADDRESS & LEGAL DESCRIPTION & CK DIGIT

044200 14.005-1-43 Address: 1370 Eagle St Town of: Freedom

School: Yorkshire/pioneer

NYS Tax & Finance School District Code:

69,000

100.00

69,000

210 - 1 Family Res Roll Sect. 1 **Parcel Dimensions:** 140.00 X 179.00

Account No.

Bank Code

Estimated State Aid:

CNTY 19,991,024

TOWN 101,000

PROPERTY TAXPAYER'S BILL OF RIGHTS

The Total Assessed Value of this property is:

The Uniform Percentage of Value used to establish assessments in your municipality was: The assessor estimates the Full Market Value of this property as of July 1, 2012 was:

If you feel your assessment is too high, you have the right to seek a reduction in the future. For further information, please talk to your assessor or go to www.cattco.org/real_property. Please note that the period for filing complaints

on the above assessment has passed.

Exemption	Value	Tax Purpose	Full Value Estimate	Exemption	Value	Tax Purpose	Full Value Estimate
Exchiption	v aruc	Tux Turpose	I dii value Estillate	Excliption	v aruc	Tax Turpose	Tull value Estillate

PROPERTY TAX Taxing Purpose	<u>ES</u>	Total Tax Levy	% Change From <u>Prior Year</u>	Taxable Assessed Value or Units	Rates per \$1000 or per Unit	Tax Amount
County Tax - 2014		974,852	6.0	69,000.00	8.311893	573.52
Medicaid		572,071	-1.1	69,000.00	4.877657	336.56
Town Tax - 2014		470,669	0.5	69,000.00	4.008312	276.57
Arcade Fire	TOTAL	51,819	8.6	69,000.00	.610259	42.11
Light	TOTAL	2,500	0.0	69,000.00	.245637	16.95
If 65 or over, and th	is is your prima	ry residence, you may be				
eligible for a Sr. Cit	izen exemption.	You must apply by 3/1.				

For more information, call your assessor at 716/492-0961 Taxes from one or more prior levies remain due and owing as of

12/10/12. For payment information contact the County Treasurers

Office at 716/701-3296 or 716/938-2290.

CONTINUED FAILURE TO PAY ALL OF THE TAXES LEVIED AGAINST THE

PROPERTY WILL RESULT IN THE LOSS OF YOUR PROPERTY.

Property description(s): 38 06 03 L/p 962-726

PENALTY SCHEDULE	Penaity/Interest	<u>Amount</u>	Total Due
Due By: 01/31/2014	0.00	1,245.71	1,245.71
02/28/2014	12.46	1,245.71	1,258.17
03/31/2014	24.91	1,245.71	1,270.62

TOTAL TAXES DUE

\$1,245.71

000198

\$1,245.71

** Prior Taxes Due **

Apply For Third Party Notification By: 12/15/2014

CHECK BOX [] AND RETURN ENTIRE BILL FOR RECEIPT

Bill No. 2014 TOWN & COUNTY TAXES 044200 14.005-1-43 RECEIVER'S STUB Freedom Town of: Pay By: 01/31/2014 **Bank Code** 0.00 1,245,71 1,245.71 School: Yorkshire/pioneer 02/28/2014 12.46 1,245.71 1,258.17 TOTAL TAXES DUE Property Address: 1370 Eagle St 03/31/2014 24.91 1,245.71 1,270.62

Cass Daniel M Sr Cass Peggy A 1370 Eagle St PO Box 164 Sandusky, NY 14133

* For Fiscal Year 01/01/2014 to 12/31/2014

* Warrant Date 12/11/2013

Bill No. Sequence No.

000199 182

Page No. 1 of 1

MAKE CHECKS PAYABLE TO:

Freedom Tax Collector 1188 Eagle Street POB 89 Sandusky, NY 14133

716-492-0961 ext 1

TO PAY IN PERSON

1188 Eagle St Mon 9:00AM-1PM

Wed 1-4PM (Jan only)

Thurs 1-4PM (Jan only) & 6-9PM

Fri 9:00AM-1PM Sat 9:00AM - Noon

Cavanaugh Martha E PO Box 848936

Pembroke Pines, FL 33084

SWIS S/B/L ADDRESS & LEGAL DESCRIPTION & CK DIGIT

14.001-3-31.3 044200

Address: 11272 Maple Grove Rd

Town of: Freedom

School: Yorkshire/pioneer

NYS Tax & Finance School District Code:

210 - 1 Family Res Roll Sect. 1

Parcel Acreage: 1.50

Account No.

Bank Code

CNTY 19,991,024 **Estimated State Aid:** 104,000

100.00

104,000

TOWN 101,000

PROPERTY TAXPAYER'S BILL OF RIGHTS

The Total Assessed Value of this property is:

The Uniform Percentage of Value used to establish assessments in your municipality was: The assessor estimates the Full Market Value of this property as of July 1, 2012 was:

If you feel your assessment is too high, you have the right to seek a reduction in the future. For further information, please talk to your assessor or go to www.cattco.org/real_property. Please note that the period for filing complaints

on the above assessment has passed.

Value Tax Purpose Full Value Estimate Value Exemption Exemption Tax Purpose Full Value Estimate

PROPERTY TAXES		% Change From	Taxable Assessed Value or Units	Rates per \$1000	
Taxing Purpose	Total Tax Levy	Prior Year		or per Unit	Tax Amount
County Tax - 2014	974,852	6.0	104,000.00	8.311893	864.44
Medicaid	572,071	-1.1	104,000.00	4.877657	507.28
Town Tax - 2014	470,669	0.5	104,000.00	4.008312	416.86
Arcade Fire TOT	AL 51,819	8.6	104,000.00	.610259	63.47
If 65 or over, and this is you	r primary residence, you may be				

eligible for a Sr. Citizen exemption. You must apply by 3/1. For more information, call your assessor at 716/492-0961

Property description(s): 37 06 03

PENALTY SCHEDULE	Penalty/Interest	Amount	Total Due
Due By: 01/31/2014	0.00	1,852.05	1,852.05
02/28/2014	18.52	1,852.05	1,870.57
03/31/2014	37.04	1,852.05	1,889.09

TOTAL TAXES DUE

\$1,852.05

Apply For Third Party Notification By: 12/15/2014

1,889.09

CHECK BOX [] AND RETURN ENTIRE BILL FOR RECEIPT

2014 TOWN & COUNTY TAXES RECEIVER'S STUB

03/31/2014

Pay By: 01/31/2014 0.00 1.852.05 1.852.05 02/28/2014 18.52 1,852.05 1,870.57

37.04

Bank Code

Bill No.

TOTAL TAXES DUE \$1,852.05

044200 14.001-3-31.3

000199

Cavanaugh Martha E PO Box 848936 Pembroke Pines, FL 33084

Town of:

School:

Property Address:

Freedom

Yorkshire/pioneer

11272 Maple Grove Rd



1,852.05

* For Fiscal Year 01/01/2014 to 12/31/2014

* Warrant Date 12/11/2013

Bill No. Sequence No.

000200

Page No.

183 1 of 1

MAKE CHECKS PAYABLE TO:

Freedom Tax Collector 1188 Eagle Street POB 89 Sandusky, NY 14133

716-492-0961 ext 1

TO PAY IN PERSON

1188 Eagle St Mon 9:00AM-1PM

Wed 1-4PM (Jan only)

Thurs 1-4PM (Jan only) & 6-9PM

Fri 9:00AM-1PM Sat 9:00AM - Noon

Celotto Michael 1139 Eagle St Arcade, NY 14009 SWIS S/B/L ADDRESS & LEGAL DESCRIPTION & CK DIGIT

14.001-2-14.2 044200 Address: 1139 Eagle St Town of: Freedom

School: Yorkshire/pioneer

NYS Tax & Finance School District Code:

145,500

100.00

145,500

210 - 1 Family Res Roll Sect. 1 **Parcel Dimensions:** 250.00 X 0.00

Account No.

Bank Code

CNTY 19,991,024 **Estimated State Aid:**

TOWN 101,000

PROPERTY TAXPAYER'S BILL OF RIGHTS

The Total Assessed Value of this property is:

The Uniform Percentage of Value used to establish assessments in your municipality was:

The assessor estimates the Full Market Value of this property as of July 1, 2012 was:

If you feel your assessment is too high, you have the right to seek a reduction in the future. For further information, please talk to your assessor or go to www.cattco.org/real_property. Please note that the period for filing complaints

on the above assessment has passed.

For more information, call your assessor at 716/492-0961

Value Tax Purpose Full Value Estimate Value Exemption Exemption Tax Purpose Full Value Estimate

PROPERTY TAX Taxing Purpose	<u>ES</u>	Total Tax Levy	% Change From <u>Prior Year</u>	Taxable Assessed Value or Units	Rates per \$1000 or per Unit	Tax Amount
County Tax - 2014		974,852	6.0	145,500.00	8.311893	1,209.38
Medicaid		572,071	-1.1	145,500.00	4.877657	709.70
Town Tax - 2014		470,669	0.5	145,500.00	4.008312	583.21
Arcade Fire	TOTAL	51,819	8.6	145,500.00	.610259	88.79
If 65 or over, and th	nis is your prima	ry residence, you may be				
eligible for a Sr. Cit	tizen exemption.	You must apply by 3/1.				

Property description(s): 38 06 03

PENALTY SCHEDULE	Penaity/Interest	Amount	<u> 1 otal Due</u>	$T \cap T$
Due By: 01/31/2014	0.00	2,591.08	2,591.08	TOT
02/28/2014	25.91	2,591.08	2,616.99	
03/31/2014	51.82	2,591.08	2,642.90	

TAL TAXES DUE

\$2,591.08

Apply For Third Party Notification By: 12/15/2014

CHECK BOX [] AND RETURN ENTIRE BILL FOR RECEIPT

Bill No. 000200 2014 TOWN & COUNTY TAXES 044200 14.001-2-14.2 RECEIVER'S STUB Freedom Town of: Pay By: 01/31/2014 **Bank Code** 0.00 2.591.08 2,591.08 School: Yorkshire/pioneer 02/28/2014 25.91 2,591.08 2,616.99 Property Address: TOTAL TAXES DUE 1139 Eagle St 03/31/2014 51.82 2,591.08 2,642.90 \$2,591.08

Celotto Michael 1139 Eagle St Arcade, NY 14009



* For Fiscal Year 01/01/2014 to 12/31/2014

* Warrant Date 12/11/2013

Bill No. Sequence No.

000201

Page No.

MAKE CHECKS PAYABLE TO:

Freedom Tax Collector 1188 Eagle Street POB 89 Sandusky, NY 14133

716-492-0961 ext 1

TO PAY IN PERSON

1188 Eagle St Mon 9:00AM-1PM Wed 1-4PM (Jan only)

Thurs 1-4PM (Jan only) & 6-9PM

Fri 9:00AM-1PM Sat 9:00AM - Noon

Chamberlain Gary Chamberlain Jacklyn 1419 Eagle St Sandusky, NY 14133

SWIS S/B/L ADDRESS & LEGAL DESCRIPTION & CK DIGIT

14.005-2-27 044200 Address: 1419 Eagle St Town of: Freedom

School: Yorkshire/pioneer

NYS Tax & Finance School District Code:

92,800

92,800

210 - 1 Family Res Roll Sect. 1 **Parcel Dimensions:** 156.00 X 142.00

Account No.

Bank Code

Estimated State Aid:

CNTY 19,991,024

TOWN 101,000

PROPERTY TAXPAYER'S BILL OF RIGHTS

The Total Assessed Value of this property is:

eligible for a Sr. Citizen exemption. You must apply by 3/1. For more information, call your assessor at 716/492-0961

The Uniform Percentage of Value used to establish assessments in your municipality was: 100.00 The assessor estimates the Full Market Value of this property as of July 1, 2012 was:

If you feel your assessment is too high, you have the right to seek a reduction in the future. For further information, please talk to your assessor or go to www.cattco.org/real_property. Please note that the period for filing complaints on the above assessment has passed.

Value Tax Purpose Full Value Estimate Value Exemption Exemption Tax Purpose Full Value Estimate

PROPERTY TAX	<u>ES</u>		% Change From	Taxable Assessed Value or Units	Rates per \$1000	
Taxing Purpose		Total Tax Levy	Prior Year	Tunus Tabbesseu Vunue of Chins	or per Unit	Tax Amount
County Tax - 2014		974,852	6.0	92,800.00	8.311893	771.34
Medicaid		572,071	-1.1	92,800.00	4.877657	452.65
Town Tax - 2014		470,669	0.5	92,800.00	4.008312	371.97
Arcade Fire	TOTAL	51,819	8.6	92,800.00	.610259	56.63
Light	TOTAL	2,500	0.0	92,800.00	.245637	22.80
If 65 or over, and th	is is your prima	ry residence, you may be				

Property description(s): 38 06 03

PENALTY SCHEDULE	renaity/interest	Amount	1 otal Due
Due By: 01/31/2014	0.00	1,675.39	1,675.39
02/28/2014	16.75	1,675.39	1,692.14
03/31/2014	33.51	1,675.39	1,708.90

TOTAL TAXES DUE

\$1,675.39

Apply For Third Party Notification By: 12/15/2014

CHECK BOX [] AND RETURN ENTIRE BILL FOR RECEIPT

Bill No. 000201 2014 TOWN & COUNTY TAXES 044200 RECEIVER'S STUB 14.005-2-27 Town of: Freedom Pay By: 01/31/2014 **Bank Code** 0.00 1.675.39 1.675.39 School: Yorkshire/pioneer 02/28/2014 16.75 1,675.39 1,692.14 Property Address: TOTAL TAXES DUE 1419 Eagle St 03/31/2014 1,675.39 1,708.90 33.51 \$1,675.39

Chamberlain Gary Chamberlain Jacklyn 1419 Eagle St Sandusky, NY 14133



* For Fiscal Year 01/01/2014 to 12/31/2014

* Warrant Date 12/11/2013

Bill No. Sequence No.

1.11

000203

185

Page No. 1 of 1

MAKE CHECKS PAYABLE TO:

Freedom Tax Collector 1188 Eagle Street POB 89 Sandusky, NY 14133

716-492-0961 ext 1

TO PAY IN PERSON

1188 Eagle St Mon 9:00AM-1PM Wed 1-4PM (Jan only)

Thurs 1-4PM (Jan only) & 6-9PM

Fri 9:00AM-1PM Sat 9:00AM - Noon

Chase Charles R Chase Charles R III 55 Timber Brook Ln Penfield, NY 14526

SWIS S/B/L ADDRESS & LEGAL DESCRIPTION & CK DIGIT

6.004-1-15 044200

Address: 11767 Scotch/Blooming Hill Rd

Town of: Freedom

School: Yorkshire/pioneer

NYS Tax & Finance School District Code:

36,000

100.00

36,000

260 - Seasonal res Roll Sect. 1

Parcel Acreage: Account No.

Estimated State Aid:

Bank Code

CNTY 19,991,024

TOWN 101,000

PROPERTY TAXPAYER'S BILL OF RIGHTS

The Total Assessed Value of this property is:

The Uniform Percentage of Value used to establish assessments in your municipality was:

The assessor estimates the Full Market Value of this property as of July 1, 2012 was:

If you feel your assessment is too high, you have the right to seek a reduction in the future. For further information, please talk to your assessor or go to www.cattco.org/real_property. Please note that the period for filing complaints

on the above assessment has passed.

For more information, call your assessor at 716/492-0961

Value Tax Purpose Full Value Estimate Value Exemption Exemption Tax Purpose Full Value Estimate

PROPERTY TAX Taxing Purpose	<u>ES</u>	Total Tax Levy	% Change From <u>Prior Year</u>	Taxable Assessed Value or Units	Rates per \$1000 or per Unit	Tax Amount
County Tax - 2014		974,852	6.0	36,000.00	8.311893	299.23
Medicaid		572,071	-1.1	36,000.00	4.877657	175.60
Town Tax - 2014		470,669	0.5	36,000.00	4.008312	144.30
Arcade Fire	TOTAL	51,819	8.6	36,000.00	.610259	21.97
If 65 or over, and the	his is your prima	ry residence, you may be				
eligible for a Sr. Ci	tizen exemption.	You must apply by 3/1.				

Property description(s): 07 06 03 Blooming Hill Sub Div

Penaity/Interest	Amount	<u> 1 otai Due</u>
0.00	641.10	641.10
6.41	641.10	647.51
12.82	641.10	653.92
	0.00 6.41	0.00 641.10 6.41 641.10

TOTAL TAXES DUE

\$641.10

\$641.10

Apply For Third Party Notification By: 12/15/2014

CHECK BOX [] AND RETURN ENTIRE BILL FOR RECEIPT

Bill No. 000203 2014 TOWN & COUNTY TAXES RECEIVER'S STUB 044200 6.004-1-15 Town of: Freedom Pay By: 01/31/2014 **Bank Code** 0.00 641.10 641.10 School: Yorkshire/pioneer 02/28/2014 6.41 641.10 647.51 Property Address: 11767 Scotch/Blooming Hill Rd TOTAL TAXES DUE 03/31/2014 641.10 653.92 12.82

Chase Charles R Chase Charles R III 55 Timber Brook Ln Penfield, NY 14526



* For Fiscal Year 01/01/2014 to 12/31/2014

* Warrant Date 12/11/2013

Bill No. Sequence No.

10.26

000205

Page No.

186 1 of 1

MAKE CHECKS PAYABLE TO:

Freedom Tax Collector 1188 Eagle Street POB 89 Sandusky, NY 14133

716-492-0961 ext 1

TO PAY IN PERSON

1188 Eagle St Mon 9:00AM-1PM

Wed 1-4PM (Jan only)

Thurs 1-4PM (Jan only) & 6-9PM

Fri 9:00AM-1PM Sat 9:00AM - Noon

Cheney Developement LLC

10968 Rte. 98 Freedom, NY 14625

SWIS S/B/L ADDRESS & LEGAL DESCRIPTION & CK DIGIT

13.002-1-18.1 044200 Address: 1771 Cheney Rd

Town of: Freedom

School: Yorkshire/pioneer

NYS Tax & Finance School District Code:

240 - Rural res Roll Sect. 1

Parcel Acreage:

Account No.

Bank Code

CNTY 19,991,024 **Estimated State Aid:**

130,000

100.00

TOWN 101,000

PROPERTY TAXPAYER'S BILL OF RIGHTS

The Total Assessed Value of this property is:

For more information, call your assessor at 716/492-0961

The Uniform Percentage of Value used to establish assessments in your municipality was:

The assessor estimates the Full Market Value of this property as of July 1, 2012 was: 130,000 If you feel your assessment is too high, you have the right to seek a reduction in the future. For further information,

please talk to your assessor or go to www.cattco.org/real_property. Please note that the period for filing complaints on the above assessment has passed.

Value Tax Purpose Full Value Estimate Value Exemption Exemption Tax Purpose Full Value Estimate

PROPERTY TAX	<u>ES</u>		% Change From	Taxable Assessed Value or Units	Rates per \$1000		
Taxing Purpose		Total Tax Levy	Prior Year		or per Unit	Tax Amount	
County Tax - 2014		974,852	6.0	130,000.00	8.311893	1,080.55	
Medicaid		572,071	-1.1	130,000.00	4.877657	634.10	
Town Tax - 2014		470,669	0.5	130,000.00	4.008312	521.08	
Arcade Fire	TOTAL	51,819	8.6	130,000.00	.610259	79.33	
If 65 or over, and the	If 65 or over, and this is your primary residence, you may be						
eligible for a Sr. Ci	eligible for a Sr. Citizen exemption. You must apply by 3/1.						

Property description(s): 14 06 04

Penaity/Interest	Amount	<u> 1 otai Due</u>
0.00	2,315.06	2,315.06
23.15	2,315.06	2,338.21
46.30	2,315.06	2,361.36
	0.00 23.15	0.00 2,315.06 23.15 2,315.06

TOTAL TAXES DUE

\$2,315.06

Apply For Third Party Notification By: 12/15/2014

CHECK BOX [] AND RETURN ENTIRE BILL FOR RECEIPT

Bill No. 000205 2014 TOWN & COUNTY TAXES 044200 13.002-1-18.1 RECEIVER'S STUB Town of: Freedom Pay By: 01/31/2014 **Bank Code** 0.00 2,315.06 2,315.06 School: Yorkshire/pioneer 02/28/2014 23.15 2,315.06 2,338.21 Property Address: TOTAL TAXES DUE 1771 Cheney Rd 03/31/2014 46.30 2,315.06 2,361.36 \$2,315.06

Cheney Developement LLC 10968 Rte. 98 Freedom, NY 14625



* For Fiscal Year 01/01/2014 to 12/31/2014

* Warrant Date 12/11/2013

Bill No. Sequence No.

000206

Page No.

MAKE CHECKS PAYABLE TO:

Freedom Tax Collector 1188 Eagle Street POB 89 Sandusky, NY 14133

716-492-0961 ext 1

TO PAY IN PERSON

Wed 1-4PM (Jan only)

Thurs 1-4PM (Jan only) & 6-9PM

1188 Eagle St Mon 9:00AM-1PM

Fri 9:00AM-1PM Sat 9:00AM - Noon

Cheney Development LLC

10968 Rte. 98 Freedom, NY 14625

SWIS S/B/L ADDRESS & LEGAL DESCRIPTION & CK DIGIT

14.002-3-19 044200 Address: 10968 Rte 98 Town of: Freedom

School: Yorkshire/pioneer

NYS Tax & Finance School District Code:

148,800

100.00

148,800

271 - Mfg housings Roll Sect. 1 1.47

Parcel Acreage:

Account No.

Bank Code

Estimated State Aid:

CNTY 19,991,024

TOWN 101,000

PROPERTY TAXPAYER'S BILL OF RIGHTS

The Total Assessed Value of this property is:

The Uniform Percentage of Value used to establish assessments in your municipality was: The assessor estimates the Full Market Value of this property as of July 1, 2012 was:

If you feel your assessment is too high, you have the right to seek a reduction in the future. For further information, please talk to your assessor or go to www.cattco.org/real_property. Please note that the period for filing complaints

on the above assessment has passed.

Value Tax Purpose Full Value Estimate Value Exemption Exemption Tax Purpose Full Value Estimate

PROPERTY TAX	<u>ES</u>		% Change From	Taxable Assessed Value or Units	Rates per \$1000			
Taxing Purpose		Total Tax Levy	Prior Year	Tunusci i zisesseu Vuitue or einius	or per Unit	Tax Amount		
County Tax - 2014		974,852	6.0	148,800.00	8.311893	1,236.81		
Medicaid		572,071	-1.1	148,800.00	4.877657	725.80		
Town Tax - 2014		470,669	0.5	148,800.00	4.008312	596.44		
Arcade Fire	TOTAL	51,819	8.6	148,800.00	.610259	90.81		
If 65 or over, and this is your primary residence, you may be								
eligible for a Sr. Citizen exemption. You must apply by 3/1.								
For more information	For more information, call your assessor at 716/492-0961							

Property description(s): 21 06 03 Ff 248.00 Moore Rd Ff 225.00 Nys Rte 98

PENALTY SCHEDULE	Penalty/Interest	Amount	Total Due	TOTAL TAVES DIE
Due By: 01/31/2014	0.00	2,649.86	2,649.86	TOTAL TAXES DUE
02/28/2014	26.50	2,649.86	2,676.36	
03/31/2014	53.00	2,649.86	2,702.86	

\$2,649.86

Apply For Third Party Notification By: 12/15/2014

CHECK BOX [] AND RETURN ENTIRE BILL FOR RECEIPT

2014 TOWN & COUNTY TAXES RECEIVER'S STUB

Pay By: 01/31/2014 0.00 2,649.86 2,649.86 02/28/2014 26.50 2,649.86 2,676.36 03/31/2014 53.00 2,649.86 2,702.86

TOTAL TAXES DUE

Bill No.

044200

Bank Code

\$2,649.86

000206

14.002-3-19

Cheney Development LLC 10968 Rte. 98 Freedom, NY 14625

Freedom

Yorkshire/pioneer

10968 Rte 98

Town of:

School:

Property Address:



* For Fiscal Year 01/01/2014 to 12/31/2014

* Warrant Date 12/11/2013

Bill No. Sequence No.

5.70

000208

Page No.

188 1 of 1

MAKE CHECKS PAYABLE TO:

Freedom Tax Collector 1188 Eagle Street POB 89 Sandusky, NY 14133

716-492-0961 ext 1

TO PAY IN PERSON

1188 Eagle St Mon 9:00AM-1PM Wed 1-4PM (Jan only)

Thurs 1-4PM (Jan only) & 6-9PM

Fri 9:00AM-1PM Sat 9:00AM - Noon

Chmiel Robert A Chmiel Lorrie C 152 Hagerdon Rd Freedom, NY 14065

SWIS S/B/L ADDRESS & LEGAL DESCRIPTION & CK DIGIT

6.004-1-37.16 044200 Address: Hagerdon Rd Town of: Freedom

School: Yorkshire/pioneer

NYS Tax & Finance School District Code:

16,000

100.00

16,000

314 - Rural vac<10 Roll Sect. 1

Account No.

Parcel Acreage:

Bank Code

Estimated State Aid:

CNTY 19,991,024

TOWN 101,000

PROPERTY TAXPAYER'S BILL OF RIGHTS

The Total Assessed Value of this property is:

The Uniform Percentage of Value used to establish assessments in your municipality was: The assessor estimates the Full Market Value of this property as of July 1, 2012 was:

If you feel your assessment is too high, you have the right to seek a reduction in the future. For further information, please talk to your assessor or go to www.cattco.org/real_property. Please note that the period for filing complaints

on the above assessment has passed.

Exemption	Value	Tax Purpose	Full Value Estimate	Exemption	Value	Tax Purpose	Full Value Estimate
Exchiption	v aruc	Tux Turpose	I dii value Estillate	Excliption	v aruc	Tax Turpose	Tull value Estillate

PROPERTY TAXI Taxing Purpose	<u>ES</u>	Total Tax Levy	% Change From Prior Year	Taxable Assessed Value or Units	Rates per \$1000 or per Unit	Tax Amount
Tuning Tun pooce		Total Tail Devi	11101 1011		or per cine	<u> </u>
County Tax - 2014		974,852	6.0	16,000.00	8.311893	132.99
Medicaid		572,071	-1.1	16,000.00	4.877657	78.04
Town Tax - 2014		470,669	0.5	16,000.00	4.008312	64.13
Arcade Fire	TOTAL	51,819	8.6	16,000.00	.610259	9.76
If 65 or over, and this is your primary residence, you may be						
eligible for a Sr. Citizen exemption. You must apply by 3/1.						
For more information	n, call your ass	essor at 716/492-0961				

Property description(s): 6 6 3

PENALTY SCHEDULE	Penaity/Interest	Amount	<u> 1 otai Due</u>	r
Due By: 01/31/2014	0.00	284.92	284.92	
02/28/2014	2.85	284.92	287.77	
03/31/2014	5.70	284.92	290.62	

TOTAL TAXES DUE

\$284.92

Apply For Third Party Notification By: 12/15/2014

CHECK BOX [] AND RETURN ENTIRE BILL FOR RECEIPT

Bill No. 000208 2014 TOWN & COUNTY TAXES 044200 6.004-1-37.16 RECEIVER'S STUB Town of: Freedom 284.92 Bank Code Pay By: 01/31/2014 0.00 284.92 School: Yorkshire/pioneer 02/28/2014 2.85 284.92 287.77 Property Address: TOTAL TAXES DUE Hagerdon Rd 03/31/2014 5.70 284.92 290.62 \$284.92

Chmiel Robert A Chmiel Lorrie C 152 Hagerdon Rd Freedom, NY 14065



* For Fiscal Year 01/01/2014 to 12/31/2014

* Warrant Date 12/11/2013

Bill No. Sequence No.

000209 189

Page No.

1 of 1

MAKE CHECKS PAYABLE TO:

Freedom Tax Collector 1188 Eagle Street POB 89 Sandusky, NY 14133

716-492-0961 ext 1

TO PAY IN PERSON

1188 Eagle St Mon 9:00AM-1PM Wed 1-4PM (Jan only)

Thurs 1-4PM (Jan only) & 6-9PM

Fri 9:00AM-1PM Sat 9:00AM - Noon

Churchville Business Park, Inc

53 Marway Cir Rochester, NY 14624

SWIS S/B/L ADDRESS & LEGAL DESCRIPTION & CK DIGIT

13.002-1-24.18 044200

Address: Marble Springs Rd

Town of: Freedom

School: Yorkshire/pioneer

NYS Tax & Finance School District Code:

314 - Rural vac<10 Roll Sect. 1

Parcel Acreage:

Account No.

Bank Code

CNTY 19,991,024 **Estimated State Aid:**

7,800

7,800

100.00

0.67

TOWN 101,000

PROPERTY TAXPAYER'S BILL OF RIGHTS

The Total Assessed Value of this property is:

The Uniform Percentage of Value used to establish assessments in your municipality was:

The assessor estimates the Full Market Value of this property as of July 1, 2012 was:

If you feel your assessment is too high, you have the right to seek a reduction in the future. For further information, please talk to your assessor or go to www.cattco.org/real_property. Please note that the period for filing complaints

on the above assessment has passed.

For more information, call your assessor at 716/492-0961

Value Tax Purpose Full Value Estimate Value Exemption Exemption Tax Purpose Full Value Estimate

PROPERTY TAXE	<u>ES</u>		% Change From	Taxable Assessed Value or Units	Rates per \$1000			
Taxing Purpose		Total Tax Levy	Prior Year		or per Unit	Tax Amount		
County Tax - 2014		974,852	6.0	7,800.00	8.311893	64.83		
Medicaid		572,071	-1.1	7,800.00	4.877657	38.05		
Town Tax - 2014		470,669	0.5	7,800.00	4.008312	31.26		
Delevan Fire	TOTAL	9,000	0.0	7,800.00	.386094	3.01		
If 65 or over, and thi	If 65 or over, and this is your primary residence, you may be							
eligible for a Sr. Citizen exemption. You must apply by 3/1.								

Property description(s): 29 06 04

PENALTY SCHEDULE	Penaity/Interest	<u>Amount</u>	Total Due
Due By: 01/31/2014	0.00	137.15	137.15
02/28/2014	1.37	137.15	138.52
03/31/2014	2.74	137.15	139.89

TOTAL TAXES DUE

\$137.15

Apply For Third Party Notification By: 12/15/2014

CHECK BOX [] AND RETURN ENTIRE BILL FOR RECEIPT

Bill No. 2014 TOWN & COUNTY TAXES 000209 044200 13.002-1-24.18 RECEIVER'S STUB Freedom Town of: Pay By: 01/31/2014 **Bank Code** 0.00 137.15 137.15 School: Yorkshire/pioneer 02/28/2014 1.37 137.15 138.52 Property Address: TOTAL TAXES DUE Marble Springs Rd 03/31/2014 2.74 137.15 139.89 \$137.15

Churchville Business Park, Inc

53 Marway Cir

Rochester, NY 14624



* For Fiscal Year 01/01/2014 to 12/31/2014

* Warrant Date 12/11/2013

Bill No. Sequence No.

000210

Page No.

190

1 of 1

MAKE CHECKS PAYABLE TO:

Freedom Tax Collector 1188 Eagle Street POB 89 Sandusky, NY 14133

716-492-0961 ext 1

TO PAY IN PERSON

1188 Eagle St Mon 9:00AM-1PM

Wed 1-4PM (Jan only)

Thurs 1-4PM (Jan only) & 6-9PM

Fri 9:00AM-1PM Sat 9:00AM - Noon

Churchville Business Park.Inc

53 Marway Cir Rochester, NY 14624

SWIS S/B/L ADDRESS & LEGAL DESCRIPTION & CK DIGIT

13.002-1-24.17 044200

Address: Co Rd 73 Town of: Freedom

School: Yorkshire/pioneer

NYS Tax & Finance School District Code:

522 - Racetrack Roll Sect. 1

Parcel Acreage: 24.30

Account No. 1567

Bank Code

Estimated State Aid:

CNTY 19,991,024

TOWN 101,000

PROPERTY TAXPAYER'S BILL OF RIGHTS

The Total Assessed Value of this property is:

145,500 The Uniform Percentage of Value used to establish assessments in your municipality was: 100.00 The assessor estimates the Full Market Value of this property as of July 1, 2012 was: 145,500

If you feel your assessment is too high, you have the right to seek a reduction in the future. For further information, please talk to your assessor or go to www.cattco.org/real_property. Please note that the period for filing complaints

on the above assessment has passed.

Exemption	Value	Tax Purpose	Full Value Estimate	Exemption	Value	Tax Purpose	Full Value Estimate

PROPERTY TAXES Taxing Purpose	Total Tax Levy	% Change From Prior Year	Taxable Assessed Value or Units	Rates per \$1000 or per Unit	Tax Amount		
Taxing Turpose	Total Tax Ecvy	THOI Ital		or per cint	Tux / Tinount		
County Tax - 2014	974,852	6.0	145,500.00	8.311893	1,209.38		
Medicaid	572,071	-1.1	145,500.00	4.877657	709.70		
Town Tax - 2014	470,669	0.5	145,500.00	4.008312	583.21		
Delevan Fire TOTA	AL 9,000	0.0	145,500.00	.386094	56.18		
If 65 or over, and this is your	If 65 or over, and this is your primary residence, you may be						
eligible for a Sr. Citizen exemption. You must apply by 3/1.							
For more information, call yo	For more information, call your assessor at 716/492-0961						

Property description(s): 29 06 04

PENALTY SCHEDULE	renaity/interest	Amount	10tai Due
Due By: 01/31/2014	0.00	2,558.47	2,558.47
02/28/2014	25.58	2,558.47	2,584.05
03/31/2014	51.17	2,558.47	2,609.64

TOTAL TAXES DUE

\$2,558.47

000210

Apply For Third Party Notification By: 12/15/2014

Yorkshire/pioneer

Co Rd 73

CHECK BOX [] AND RETURN ENTIRE BILL FOR RECEIPT

2014 TOWN & COUNTY TAXES RECEIVER'S STUB Town of: Freedom

Pay By: 01/31/2014 0.00 2,558,47 2,558,47 02/28/2014 25.58 2,558.47 2,584.05 03/31/2014 51.17 2,558.47 2,609.64

TOTAL TAXES DUE \$2,558.47

044200 13.002-1-24.17

Bill No.

Bank Code

Churchville Business Park,Inc 53 Marway Cir

Rochester, NY 14624

School:

Property Address:



* For Fiscal Year 01/01/2014 to 12/31/2014

* Warrant Date 12/11/2013

Bill No. Sequence No.

19.78

000211 191

Page No.

1 of 1

MAKE CHECKS PAYABLE TO:

Freedom Tax Collector 1188 Eagle Street POB 89 Sandusky, NY 14133

716-492-0961 ext 1

TO PAY IN PERSON

1188 Eagle St Mon 9:00AM-1PM Wed 1-4PM (Jan only)

Thurs 1-4PM (Jan only) & 6-9PM

Fri 9:00AM-1PM Sat 9:00AM - Noon

Cielencki Kevin 116 Cunard Rd Buffalo, NY 14216 SWIS S/B/L ADDRESS & LEGAL DESCRIPTION & CK DIGIT

14.004-1-18.1 044200

Address: East County Line Rd

Town of: Freedom Cuba-Rush Cent School:

NYS Tax & Finance School District Code:

322 - Rural vac>10 Roll Sect. 1

Parcel Acreage: Account No.

Estimated State Aid:

21.300

100.00

21.300

Bank Code

CNTY 19,991,024

TOWN 101,000

PROPERTY TAXPAYER'S BILL OF RIGHTS

The Total Assessed Value of this property is:

The Uniform Percentage of Value used to establish assessments in your municipality was:

The assessor estimates the Full Market Value of this property as of July 1, 2012 was:

If you feel your assessment is too high, you have the right to seek a reduction in the future. For further information, please talk to your assessor or go to www.cattco.org/real_property. Please note that the period for filing complaints on the above assessment has passed.

Value Tax Purpose Full Value Estimate Value Exemption Exemption Tax Purpose Full Value Estimate

PROPERTY TAXES	<u> </u>		% Change From	Taxable Assessed Value or Units	Rates per \$1000	
Taxing Purpose		Total Tax Levy	Prior Year		or per Unit	Tax Amount
County Tax - 2014		974,852	6.0	21,300.00	8.311893	177.04
Medicaid		572,071	-1.1	21,300.00	4.877657	103.89
Town Tax - 2014		470,669	0.5	21,300.00	4.008312	85.38
Arcade Fire	TOTAL	51,819	8.6	21,300.00	.610259	13.00
If 65 or over, and this	is your prima	ry residence, you may be				
eligible for a Sr. Citiz	en exemption.	You must apply by 3/1.				
For more information.	, call your asse	essor at 716/492-0961				

Property description(s): 03 06 03 Ff 390.00

Penaity/Interest	Amount	<u> 1 otal Due</u>
0.00	379.31	379.31
3.79	379.31	383.10
7.59	379.31	386.90
	0.00 3.79	0.00 379.31 3.79 379.31

TOTAL TAXES DUE

\$379.31

Apply For Third Party Notification By: 12/15/2014

CHECK BOX [] AND RETURN ENTIRE BILL FOR RECEIPT

Bill No. 000211 2014 TOWN & COUNTY TAXES 044200 14.004-1-18.1 RECEIVER'S STUB Freedom Town of: Pay By: 01/31/2014 **Bank Code** 0.00 379.31 379.31 School: Cuba-Rush Cent 02/28/2014 3.79 379.31 383.10 Property Address: TOTAL TAXES DUE East County Line Rd 03/31/2014 7.59 379.31 386.90 \$379.31

Cielencki Kevin 116 Cunard Rd Buffalo, NY 14216



* For Fiscal Year 01/01/2014 to 12/31/2014

* Warrant Date 12/11/2013

Bill No. Sequence No.

000212 192

Page No.

1 of 1

MAKE CHECKS PAYABLE TO:

Freedom Tax Collector 1188 Eagle Street POB 89 Sandusky, NY 14133

716-492-0961 ext 1

TO PAY IN PERSON

1188 Eagle St Mon 9:00AM-1PM

Wed 1-4PM (Jan only)

Thurs 1-4PM (Jan only) & 6-9PM

Fri 9:00AM-1PM Sat 9:00AM - Noon

Cielencki Kevin 116 Cunard Rd Buffalo, NY 14216 SWIS S/B/L ADDRESS & LEGAL DESCRIPTION & CK DIGIT

14.004-1-18.16 044200

Address: East County Line Rd

Town of: Freedom

School: Yorkshire/pioneer

NYS Tax & Finance School District Code:

44,700

100.00

312 - Vac w/imprv Roll Sect. 1

Parcel Acreage:

37.40

Account No.

Bank Code

Estimated State Aid:

CNTY 19,991,024

TOWN 101,000

PROPERTY TAXPAYER'S BILL OF RIGHTS

The Total Assessed Value of this property is:

The Uniform Percentage of Value used to establish assessments in your municipality was:

The assessor estimates the Full Market Value of this property as of July 1, 2012 was:

44,700 If you feel your assessment is too high, you have the right to seek a reduction in the future. For further information, please talk to your assessor or go to www.cattco.org/real_property. Please note that the period for filing complaints

on the above assessment has passed.

Value Tax Purpose Full Value Estimate Value Exemption Exemption Tax Purpose Full Value Estimate

PROPERTY TAX	<u>ES</u>	m	% Change From	Taxable Assessed Value or Units	Rates per \$1000	
Taxing Purpose		Total Tax Levy	Prior Year		or per Unit	Tax Amount
County Tax - 2014		974,852	6.0	44,700.00	8.311893	371.54
Medicaid		572,071	-1.1	44,700.00	4.877657	218.03
Town Tax - 2014		470,669	0.5	44,700.00	4.008312	179.17
Arcade Fire	TOTAL	51,819	8.6	44,700.00	.610259	27.28
If 65 or over, and the	nis is your prima	ry residence, you may be				
eligible for a Sr. Ci	tizen exemption.	You must apply by 3/1.				
For more information	on, call your ass	essor at 716/492-0961				

PENALTY SCHEDULE	Penalty/Interest	Amount	Total Due	TOTAL TAXES DUE
Due By: 01/31/2014	0.00	796.02	796.02	TOTAL TAXES DUE
02/28/2014	7.96	796.02	803.98	
03/31/2014	15.92	796.02	811 94	

Apply For Third Party Notification By: 12/15/2014

CHECK BOX [] AND RETURN ENTIRE BILL FOR RECEIPT

Yorkshire/pioneer

East County Line Rd

2014 TOWN & COUNTY TAXES RECEIVER'S STUB Freedom Town of:

Pay By: 01/31/2014 0.00 796.02 02/28/2014 7.96 796.02

796.02 803.98 03/31/2014 15.92 796.02 811.94

TOTAL TAXES DUE

044200 14.004-1-18.16

Bill No.

Bank Code

\$796.02

000212

\$796.02

Cielencki Kevin 116 Cunard Rd Buffalo, NY 14216

School:

Property Address:



* For Fiscal Year 01/01/2014 to 12/31/2014

* Warrant Date 12/11/2013

Bill No. Sequence No.

52.08

000213

193

Page No. 1 of 1

MAKE CHECKS PAYABLE TO:

Freedom Tax Collector 1188 Eagle Street POB 89 Sandusky, NY 14133

716-492-0961 ext 1

TO PAY IN PERSON

1188 Eagle St Mon 9:00AM-1PM

Wed 1-4PM (Jan only)

Thurs 1-4PM (Jan only) & 6-9PM

Fri 9:00AM-1PM Sat 9:00AM - Noon

Cielencki Kevin J 116 Cunard Rd Buffalo, NY 14216

SWIS S/B/L ADDRESS & LEGAL DESCRIPTION & CK DIGIT

23.002-1-17 044200 Address: Town Line Rd Town of: Freedom Cuba-Rush Cent **School:**

NYS Tax & Finance School District Code:

41,500

100.00

41,500

322 - Rural vac>10 Roll Sect. 1

Parcel Acreage: 1488

Account No.

Bank Code

CNTY 19,991,024 **Estimated State Aid:**

TOWN 101,000

PROPERTY TAXPAYER'S BILL OF RIGHTS

The Total Assessed Value of this property is:

The Uniform Percentage of Value used to establish assessments in your municipality was: The assessor estimates the Full Market Value of this property as of July 1, 2012 was:

If you feel your assessment is too high, you have the right to seek a reduction in the future. For further information, please talk to your assessor or go to www.cattco.org/real_property. Please note that the period for filing complaints

on the above assessment has passed.

Exemption	Value Tax Purpose	Full Value Estimate	Exemption	<u>Value</u> <u>Tax Purpose</u>	Full Value Estimate
-----------	-------------------	---------------------	------------------	---------------------------------	---------------------

PROPERTY TAXES			% Change From	Taxable Assessed Value or Units	Rates per \$1000	
Taxing Purpose	<u>T</u>	otal Tax Levy	Prior Year		or per Unit	Tax Amount
County Tax - 2014		974,852	6.0	41,500.00	8.311893	344.94
Medicaid		572,071	-1.1	41,500.00	4.877657	202.42
Town Tax - 2014		470,669	0.5	41,500.00	4.008312	166.34
Arcade Fire TO	OTAL	51,819	8.6	41,500.00	.610259	25.33
If 65 or over, and this is y	our primary resi	idence, you may be				
eligible for a Sr. Citizen exemption. You must apply by 3/1.						
For more information, cal	ll your assessor a	at 716/492-0961				

PENALTY SCHEDULE	Penalty/Interest	Amount	Total Due	TOTAL TAXES DUE	\$739.03
Due By: 01/31/2014	0.00	739.03	739.03	IOIAL IAXES DUE	\$739.03
02/28/2014	7.39	739.03	746.42		
03/31/2014	14 78	739.03	753.81		

Apply For Third Party Notification By: 12/15/2014

CHECK BOX [] AND RETURN ENTIRE BILL FOR RECEIPT

Bill No. 000213 2014 TOWN & COUNTY TAXES 044200 23.002-1-17 RECEIVER'S STUB Freedom Town of: Pay By: 01/31/2014 Bank Code 0.00 739.03 739.03 School: Cuba-Rush Cent 02/28/2014 7.39 739.03 746.42 Property Address: Town Line Rd TOTAL TAXES DUE 03/31/2014 14.78 739.03 753.81 \$739.03

Cielencki Kevin J 116 Cunard Rd Buffalo, NY 14216



* For Fiscal Year 01/01/2014 to 12/31/2014

MAKE CHECKS PAYABLE TO:

* Warrant Date 12/11/2013

Bill No. Sequence No.

000214

Page No.

194 1 of 1

Freedom Tax Collector 1188 Eagle Street POB 89 Sandusky, NY 14133

716-492-0961 ext 1

TO PAY IN PERSON

1188 Eagle St Mon 9:00AM-1PM Wed 1-4PM (Jan only)

Thurs 1-4PM (Jan only) & 6-9PM

Fri 9:00AM-1PM Sat 9:00AM - Noon

Ciesielski Robert M Ciesielski Jane 63 Shoshone St Apt 1 Buffalo, NY 14214

SWIS S/B/L ADDRESS & LEGAL DESCRIPTION & CK DIGIT

6.004-1-31 044200

Address: Scotch/Blooming Hill Rd

Town of: Freedom

School: Yorkshire/pioneer

NYS Tax & Finance School District Code:

2,000

2,000

100.00

314 - Rural vac<10 Roll Sect. 1 195.00 X 225.00

Parcel Dimensions: Account No.

Bank Code

Estimated State Aid:

CNTY 19,991,024

TOWN 101,000

PROPERTY TAXPAYER'S BILL OF RIGHTS

The Total Assessed Value of this property is:

The Uniform Percentage of Value used to establish assessments in your municipality was:

The assessor estimates the Full Market Value of this property as of July 1, 2012 was: If you feel your assessment is too high, you have the right to seek a reduction in the future. For further information, please talk to your assessor or go to www.cattco.org/real_property. Please note that the period for filing complaints

on the above assessment has passed.

For more information, call your assessor at 716/492-0961

Value Tax Purpose Full Value Estimate Value Exemption Exemption Tax Purpose Full Value Estimate

PROPERTY TAXE <u>Taxing Purpose</u>	E <u>S</u>	Total Tax Levy	% Change From <u>Prior Year</u>	Taxable Assessed Value or Units	Rates per \$1000 or per Unit	Tax Amount		
County Tax - 2014		974,852	6.0	2,000.00	8.311893	16.62		
Medicaid		572,071	-1.1	2,000.00	4.877657	9.76		
Town Tax - 2014		470,669	0.5	2,000.00	4.008312	8.02		
Arcade Fire	TOTAL	51,819	8.6	2,000.00	.610259	1.22		
If 65 or over, and the	If 65 or over, and this is your primary residence, you may be							
eligible for a Sr. Citi	izen exemption.	You must apply by 3/1.						

Property description(s): 07 06 03 Blooming Hill Sd Lot 7

PENALT	Y SCHEDULE	Penalty/Interest	Amount	Total Due
Due By:	01/31/2014	0.00	35.62	35.62
	02/28/2014	0.36	35.62	35.98
	03/31/2014	0.71	35.62	36.33

TOTAL TAXES DUE

\$35.62

Apply For Third Party Notification By: 12/15/2014

CHECK BOX [] AND RETURN ENTIRE BILL FOR RECEIPT

Bill No. 000214 2014 TOWN & COUNTY TAXES RECEIVER'S STUB 044200 6.004-1-31 Town of: Freedom Pay By: 01/31/2014 **Bank Code** 0.00 35.62 35.62 School: Yorkshire/pioneer 02/28/2014 0.36 35.62 35.98 Property Address: Scotch/Blooming Hill Rd TOTAL TAXES DUE 03/31/2014 0.71 35.62 36.33 \$35.62

Ciesielski Robert M Ciesielski Jane 63 Shoshone St Apt 1 Buffalo, NY 14214



* For Fiscal Year 01/01/2014 to 12/31/2014

* Warrant Date 12/11/2013

Bill No. Sequence No.

000215

195

Page No. 1 of 1

MAKE CHECKS PAYABLE TO:

Freedom Tax Collector 1188 Eagle Street POB 89 Sandusky, NY 14133

716-492-0961 ext 1

TO PAY IN PERSON

1188 Eagle St Mon 9:00AM-1PM Wed 1-4PM (Jan only)

Thurs 1-4PM (Jan only) & 6-9PM

Fri 9:00AM-1PM Sat 9:00AM - Noon

Ciraola Danielle Ciraolo Joseph 62 Freedom Rd Freedom, NY 14065

PROPERTY TAXPAYER'S BILL OF RIGHTS

SWIS S/B/L ADDRESS & LEGAL DESCRIPTION & CK DIGIT

14.002-2-7.6 044200 Address: 62 Freedom Rd Town of: Freedom

Yorkshire/pioneer School:

NYS Tax & Finance School District Code:

270 - Mfg housing Roll Sect. 1 5.00

Parcel Acreage: Account No.

Bank Code

CNTY 19,991,024 **Estimated State Aid:**

25,500

100.00

25,500

TOWN 101,000

The Total Assessed Value of this property is: The Uniform Percentage of Value used to establish assessments in your municipality was: The assessor estimates the Full Market Value of this property as of July 1, 2012 was:

If you feel your assessment is too high, you have the right to seek a reduction in the future. For further information, please talk to your assessor or go to www.cattco.org/real_property. Please note that the period for filing complaints on the above assessment has passed.

Value Tax Purpose Full Value Estimate Value Exemption Exemption Tax Purpose Full Value Estimate

PROPERTY TAX	<u>ES</u>		% Change From	Taxable Assessed Value or Units	Rates per \$1000	
Taxing Purpose		Total Tax Levy	Prior Year	Tunusci i zisesseu Vuitue or einius	or per Unit	Tax Amount
County Tax - 2014		974,852	6.0	25,500.00	8.311893	211.95
Medicaid		572,071	-1.1	25,500.00	4.877657	124.38
Town Tax - 2014		470,669	0.5	25,500.00	4.008312	102.21
School Relevy						386.78
Arcade Fire	TOTAL	51,819	8.6	25,500.00	.610259	15.56
If 65 or over, and the	nis is your prima	ry residence, you may be				
eligible for a Sr. Cit	tizen exemption.	You must apply by 3/1.				

Property description(s): 05 06 03

For more information, call your assessor at 716/492-0961

PENALTY SCHEDULE	renaity/interest	Amount	1 otal Due
Due By: 01/31/2014	0.00	840.88	840.88
02/28/2014	8.41	840.88	849.29
03/31/2014	16.82	840.88	857.70

TOTAL TAXES DUE

\$840.88

Apply For Third Party Notification By: 12/15/2014

CHECK BOX [] AND RETURN ENTIRE BILL FOR RECEIPT

Bill No. 000215 2014 TOWN & COUNTY TAXES 044200 14.002-2-7.6 RECEIVER'S STUB Town of: Freedom Pay By: 01/31/2014 **Bank Code** 0.00 840.88 840.88 School: Yorkshire/pioneer 02/28/2014 8.41 840.88 849.29 Property Address: 62 Freedom Rd TOTAL TAXES DUE 03/31/2014 840.88 857.70 16.82 \$840.88

Ciraola Danielle Ciraolo Joseph 62 Freedom Rd Freedom, NY 14065



* For Fiscal Year 01/01/2014 to 12/31/2014

* Warrant Date 12/11/2013

Bill No. Sequence No.

000216

Page No.

196 1 of 1

MAKE CHECKS PAYABLE TO:

Freedom Tax Collector 1188 Eagle Street POB 89

Sandusky, NY 14133

716-492-0961 ext 1

TO PAY IN PERSON

1188 Eagle St Mon 9:00AM-1PM

Wed 1-4PM (Jan only)

Thurs 1-4PM (Jan only) & 6-9PM

Fri 9:00AM-1PM Sat 9:00AM - Noon

Ciszak Patricia Ann 1861 Cheeseman Hill Rd Delevan, NY 14042

SWIS S/B/L ADDRESS & LEGAL DESCRIPTION & CK DIGIT

22.002-3-3.2 044200

Address: 1861 Cheeseman Hill Rd

Town of: Freedom

Yorkshire/pioneer School:

NYS Tax & Finance School District Code:

35,000

100.00

35,000

210 - 1 Family Res Roll Sect. 1 **Parcel Dimensions:** 121.00 X 372.00

Account No.

Bank Code

Estimated State Aid:

CNTY 19,991,024

TOWN 101,000

PROPERTY TAXPAYER'S BILL OF RIGHTS

The Total Assessed Value of this property is:

The Uniform Percentage of Value used to establish assessments in your municipality was:

The assessor estimates the Full Market Value of this property as of July 1, 2012 was:

If you feel your assessment is too high, you have the right to seek a reduction in the future. For further information, please talk to your assessor or go to www.cattco.org/real_property. Please note that the period for filing complaints

on the above assessment has passed.

For more information, call your assessor at 716/492-0961

Value Tax Purpose Full Value Estimate Value Exemption Exemption Tax Purpose Full Value Estimate

PROPERTY TAX	<u>ES</u>		% Change From	Taxable Assessed Value or Units	Rates per \$1000	
Taxing Purpose		Total Tax Levy	Prior Year	Tunuse Tassessed Value of Chilis	or per Unit	Tax Amount
County Tax - 2014		974,852	6.0	35,000.00	8.311893	290.92
Medicaid		572,071	-1.1	35,000.00	4.877657	170.72
Town Tax - 2014		470,669	0.5	35,000.00	4.008312	140.29
Delevan Fire	TOTAL	9,000	0.0	35,000.00	.386094	13.51
If 65 or over, and th	is is your prima	ry residence, you may be				
eligible for a Sr. Cit	izen exemption.	You must apply by 3/1.				

Property description(s): 10 06 04

PENALTY SCHEDULE	Penaity/Interest	<u>Amount</u>	Total Due
Due By: 01/31/2014	0.00	615.44	615.44
02/28/2014	6.15	615.44	621.59
03/31/2014	12.31	615.44	627.75

TOTAL TAXES DUE

\$615.44

Apply For Third Party Notification By: 12/15/2014

CHECK BOX [] AND RETURN ENTIRE BILL FOR RECEIPT

Bill No. 000216 2014 TOWN & COUNTY TAXES 044200 22.002-3-3.2 RECEIVER'S STUB Freedom Town of: Pay By: 01/31/2014 **Bank Code** 0.00 615.44 615.44 School: Yorkshire/pioneer 02/28/2014 6.15 615.44 621.59 Property Address: TOTAL TAXES DUE 1861 Cheeseman Hill Rd 627.75 03/31/2014 12.31 615.44 \$615.44

Ciszak Patricia Ann 1861 Cheeseman Hill Rd Delevan, NY 14042



* For Fiscal Year 01/01/2014 to 12/31/2014

* Warrant Date 12/11/2013

Bill No. Sequence No.

000217

1 of 1

197

Page No.

1.00

MAKE CHECKS PAYABLE TO:

Freedom Tax Collector 1188 Eagle Street POB 89 Sandusky, NY 14133

716-492-0961 ext 1

TO PAY IN PERSON

1188 Eagle St Mon 9:00AM-1PM

Wed 1-4PM (Jan only)

Thurs 1-4PM (Jan only) & 6-9PM

Fri 9:00AM-1PM Sat 9:00AM - Noon

Ciszek James Ciszek Ramona 643 Plymouth St Buffalo, NY 14213

SWIS S/B/L ADDRESS & LEGAL DESCRIPTION & CK DIGIT

6.004-1-32 044200

Address: Scotch/Blooming Hill Rd

Town of: Freedom

School: Yorkshire/pioneer

NYS Tax & Finance School District Code:

260 - Seasonal res Roll Sect. 1

55,700

100.00

55,700

Parcel Acreage: Account No. 0212

Bank Code

Estimated State Aid:

CNTY 19,991,024

TOWN 101,000

PROPERTY TAXPAYER'S BILL OF RIGHTS

The Total Assessed Value of this property is:

The Uniform Percentage of Value used to establish assessments in your municipality was:

The assessor estimates the Full Market Value of this property as of July 1, 2012 was:

If you feel your assessment is too high, you have the right to seek a reduction in the future. For further information, please talk to your assessor or go to www.cattco.org/real_property. Please note that the period for filing complaints

on the above assessment has passed.

Value Tax Purpose Full Value Estimate Value Exemption Exemption Tax Purpose Full Value Estimate

PROPERTY TAXE <u>Taxing Purpose</u>	<u> </u>	Total Tax Levy	% Change From <u>Prior Year</u>	Taxable Assessed Value or Units	Rates per \$1000 or per Unit	Tax Amount
County Tax - 2014		974,852	6.0	55,700.00	8.311893	462.97
Medicaid		572,071	-1.1	55,700.00	4.877657	271.69
Town Tax - 2014		470,669	0.5	55,700.00	4.008312	223.26
Arcade Fire	TOTAL	51,819	8.6	55,700.00	.610259	33.99
If 65 or over, and thi	s is your prima	ry residence, you may be				
eligible for a Sr. Citi	zen exemption.	You must apply by 3/1.				

Property description(s): 07 06 03 Blooming Hill Sd Lot-6

For more information, call your assessor at 716/492-0961

PENALTY SCHEDULE	Penalty/Interest	<u>Amount</u>	Total Due
Due By: 01/31/2014	0.00	991.91	991.91
02/28/2014	9.92	991.91	1,001.83
03/31/2014	19.84	991.91	1,011.75

TOTAL TAXES DUE

\$991.91

Apply For Third Party Notification By: 12/15/2014

Freedom

Yorkshire/pioneer

Scotch/Blooming Hill Rd

991.91

1,001.83

1,011.75

CHECK BOX [] AND RETURN ENTIRE BILL FOR RECEIPT

2014 TOWN & COUNTY TAXES RECEIVER'S STUB

Pay By: 01/31/2014 0.00

02/28/2014

03/31/2014

991.91 9.92 991.91 991.91 19.84

Bill No. 044200

000217 6.004-1-32

Bank Code

TOTAL TAXES DUE

\$991.91

Ciszek James Ciszek Ramona 643 Plymouth St Buffalo, NY 14213

Property Address:

Town of:

School:



* For Fiscal Year 01/01/2014 to 12/31/2014

* Warrant Date 12/11/2013

Bill No. Sequence No.

1.95

000218 198

Page No.

1 of 1

MAKE CHECKS PAYABLE TO:

Freedom Tax Collector 1188 Eagle Street POB 89 Sandusky, NY 14133

716-492-0961 ext 1

TO PAY IN PERSON

1188 Eagle St Mon 9:00AM-1PM

Wed 1-4PM (Jan only)

Thurs 1-4PM (Jan only) & 6-9PM

Fri 9:00AM-1PM Sat 9:00AM - Noon

Clark Brian T Clark Sheryl L 445 Bray Řd Arcade, NY 14009 SWIS S/B/L ADDRESS & LEGAL DESCRIPTION & CK DIGIT

6.004-1-4.22 044200 Address: 445 Bray Rd Town of: Freedom

School: Yorkshire/pioneer

NYS Tax & Finance School District Code:

101.800

100.00

101,800

210 - 1 Family Res Roll Sect. 1

Parcel Acreage: Account No.

Bank Code

Estimated State Aid:

CNTY 19,991,024

TOWN 101,000

PROPERTY TAXPAYER'S BILL OF RIGHTS

The Total Assessed Value of this property is:

The Uniform Percentage of Value used to establish assessments in your municipality was: The assessor estimates the Full Market Value of this property as of July 1, 2012 was:

If you feel your assessment is too high, you have the right to seek a reduction in the future. For further information, please talk to your assessor or go to www.cattco.org/real_property. Please note that the period for filing complaints

on the above assessment has passed.

For more information, call your assessor at 716/492-0961

Value Tax Purpose Full Value Estimate Value Exemption Exemption Tax Purpose Full Value Estimate

PROPERTY TAX Taxing Purpose	<u>KES</u>	Total Tax Levy	% Change From <u>Prior Year</u>	Taxable Assessed Value or Units	Rates per \$1000 or per Unit	Tax Amount
County Tax - 2014	ļ	974,852	6.0	101,800.00	8.311893	846.15
Medicaid		572,071	-1.1	101,800.00	4.877657	496.55
Town Tax - 2014		470,669	0.5	101,800.00	4.008312	408.05
School Relevy						1,096.09
Arcade Fire	TOTAL	51,819	8.6	101,800.00	.610259	62.12
If 65 or over, and t	his is your prima	ry residence, you may be				
eligible for a Sr. C	itizen exemption	. You must apply by 3/1.				

Property description(s): 16 06 03

Penalty/Interest	Amount	<u> 1 otal Due</u>
0.00	2,908.96	2,908.96
29.09	2,908.96	2,938.05
58.18	2,908.96	2,967.14
	0.00 29.09	0.00 2,908.96 29.09 2,908.96

TOTAL TAXES DUE

\$2,908.96

Apply For Third Party Notification By: 12/15/2014

Freedom

445 Bray Rd

Yorkshire/pioneer

CHECK BOX [] AND RETURN ENTIRE BILL FOR RECEIPT

2014 TOWN & COUNTY TAXES RECEIVER'S STUB

Pay By: 01/31/2014 0.00 2,908.96 2,908.96 02/28/2014 29.09 2,908.96 2,938.05 03/31/2014 58.18 2,908.96 2,967.14

TOTAL TAXES DUE

044200 6.004-1-4.22

Bill No.

Bank Code

\$2,908.96

000218

Clark Brian T Clark Shervl L 445 Brav Rd Arcade, NY 14009

Property Address:

Town of:

School:



* For Fiscal Year 01/01/2014 to 12/31/2014

* Warrant Date 12/11/2013

Bill No. Sequence No.

000220 199

Page No.

199 1 of 1

MAKE CHECKS PAYABLE TO:

Freedom Tax Collector 1188 Eagle Street POB 89 Sandusky, NY 14133

716-492-0961 ext 1

TO PAY IN PERSON

1188 Eagle St Mon 9:00AM-1PM Wed 1-4PM (Jan only)

Thurs 1-4PM (Jan only) & 6-9PM

Fri 9:00AM-1PM Sat 9:00AM - Noon

Clark Ryan M Clark Megan A. 380 Southview Dr Arcade, NY 14009

SWIS S/B/L ADDRESS & LEGAL DESCRIPTION & CK DIGIT

044200 13.004-1-6.1

Address: 1850 Edmunds Rd

Town of: Freedom

School: Yorkshire/pioneer

NYS Tax & Finance School District Code:

270 - Mfg housing **Roll Sect.** 1

30,600

100.00

30,600

Parcel Acreage: Account No. 0378

Account No. 037

Bank Code

Estimated State Aid: CNTY 19,991,024

9.10

TOWN 101,000

PROPERTY TAXPAYER'S BILL OF RIGHTS

The Total Assessed Value of this property is:

For more information, call your assessor at 716/492-0961

The Uniform Percentage of Value used to establish assessments in your municipality was:

The assessor estimates the Full Market Value of this property as of July 1, 2012 was:

If you feel your assessment is too high, you have the right to seek a reduction in the future. For further information, please talk to your assessor or go to www.cattco.org/real_property. Please note that the period for filing complaints on the above assessment has passed.

Exemption Value Tax Purpose Full Value Estimate Exemption Value Tax Purpose Full Value Estimate

PROPERTY TAX Taxing Purpose	<u>ES</u>	Total Tax Levy	% Change From <u>Prior Year</u>	Taxable Assessed Value or Units	Rates per \$1000 or per Unit	Tax Amount	
County Tax - 2014		974,852	6.0	30,600.00	8.311893	254.34	
Medicaid		572,071	-1.1	30,600.00	4.877657	149.26	
Town Tax - 2014		470,669	0.5	30,600.00	4.008312	122.65	
Arcade Fire	TOTAL	51,819	8.6	30,600.00	.610259	18.67	
If 65 or over, and this is your primary residence, you may be							
eligible for a Sr. Cit	tizen exemption.	You must apply by 3/1.					

Property description(s): 12/13 06 04

PENALTY SCHEDULE	Penaity/Interest	Amount	Total Due
Due By: 01/31/2014	0.00	544.92	544.92
02/28/2014	5.45	544.92	550.37
03/31/2014	10.90	544.92	555.82

TOTAL TAXES DUE

\$544.92

Apply For Third Party Notification By: 12/15/2014

Taxes paid by _____CA CH

CHECK BOX [] AND RETURN ENTIRE BILL FOR RECEIPT

Bill No. 000220 2014 TOWN & COUNTY TAXES 044200 13.004-1-6.1 RECEIVER'S STUB Town of: Freedom 544.92 Bank Code Pay By: 01/31/2014 0.00 544.92 School: Yorkshire/pioneer 02/28/2014 5.45 544.92 550.37 Property Address: 1850 Edmunds Rd TOTAL TAXES DUE 03/31/2014 10.90 544.92 555.82 \$544.92

Clark Ryan M Clark Megan A. 380 Southview Dr Arcade, NY 14009



* For Fiscal Year 01/01/2014 to 12/31/2014

* Warrant Date 12/11/2013

Bill No. Sequence No.

60.50

000221

Page No.

200 1 of 1

MAKE CHECKS PAYABLE TO:

Freedom Tax Collector 1188 Eagle Street POB 89 Sandusky, NY 14133

716-492-0961 ext 1

TO PAY IN PERSON

1188 Eagle St Mon 9:00AM-1PM

Wed 1-4PM (Jan only)

Thurs 1-4PM (Jan only) & 6-9PM

Fri 9:00AM-1PM Sat 9:00AM - Noon

Clement Guv 50 Mapleview Dr

Cheektowaga, NY 14225

SWIS S/B/L ADDRESS & LEGAL DESCRIPTION & CK DIGIT

23.002-1-1.1 044200

Address: 10379 Osmun Rd

Town of: Freedom

School: Yorkshire/pioneer

NYS Tax & Finance School District Code:

240 - Rural res Roll Sect. 1

Parcel Acreage:

Account No. 0312

Bank Code

CNTY 19,991,024 **Estimated State Aid:** 190,800

100.00

190,800

TOWN 101,000

PROPERTY TAXPAYER'S BILL OF RIGHTS

The Total Assessed Value of this property is:

The Uniform Percentage of Value used to establish assessments in your municipality was: The assessor estimates the Full Market Value of this property as of July 1, 2012 was:

If you feel your assessment is too high, you have the right to seek a reduction in the future. For further information, please talk to your assessor or go to www.cattco.org/real_property. Please note that the period for filing complaints

on the above assessment has passed.

Exemption	Value	Tax Purpose	Full Value Estimate	Exemption	Value	Tax Purpose	Full Value Estimate
Exchiption	v aruc	Tux Turpose	I dii value Estillate	Excliption	v aruc	Tax Turpose	Tull value Estillate

PROPERTY TAXES Taxing Purpose	<u> </u>	Total Tax Levy	% Change From Prior Year	Taxable Assessed Value or Units	Rates per \$1000 or per Unit	Tax Amount		
					<u> </u>			
County Tax - 2014		974,852	6.0	190,800.00	8.311893	1,585.91		
Medicaid		572,071	-1.1	190,800.00	4.877657	930.66		
Town Tax - 2014		470,669	0.5	190,800.00	4.008312	764.79		
Famersville Fire	TOTAL	20,463	15.3	190,800.00	1.016363	193.92		
If 65 or over, and this is your primary residence, you may be								
eligible for a Sr. Citizen exemption. You must apply by 3/1.								
For more information, call your assessor at 716/492-0961								

Property description(s): 18 06 03

PENALTY SCHEDULE	Penaity/Interest	<u>Amount</u>	<u> 1 otai Due</u>
Due By: 01/31/2014	0.00	3,475.28	3,475.28
02/28/2014	34.75	3,475.28	3,510.03
03/31/2014	69.51	3,475.28	3,544.79

TOTAL TAXES DUE

69.51

\$3,475.28

000221

\$3,475.28

Apply For Third Party Notification By: 12/15/2014

3,544.79

CHECK BOX [] AND RETURN ENTIRE BILL FOR RECEIPT

Bill No. 2014 TOWN & COUNTY TAXES 044200 23.002-1-1.1 RECEIVER'S STUB Town of: Freedom Pay By: 01/31/2014 **Bank Code** 0.00 3,475.28 3,475.28 School: Yorkshire/pioneer 02/28/2014 34.75 3,475.28 3,510.03 Property Address: 10379 Osmun Rd TOTAL TAXES DUE

03/31/2014

Clement Guy 50 Mapleview Dr Cheektowaga, NY 14225



3,475.28

* For Fiscal Year 01/01/2014 to 12/31/2014

* Warrant Date 12/11/2013

Bill No. Sequence No.

000222

Page No. 1 of 1

201

MAKE CHECKS PAYABLE TO:

Freedom Tax Collector 1188 Eagle Street POB 89 Sandusky, NY 14133

716-492-0961 ext 1

TO PAY IN PERSON

1188 Eagle St Mon 9:00AM-1PM Wed 1-4PM (Jan only)

Thurs 1-4PM (Jan only) & 6-9PM

Fri 9:00AM-1PM Sat 9:00AM - Noon

Cleveland Daniel J Cleveland Lisa A

11580 Brown School House Freedom, NY 14065

SWIS S/B/L ADDRESS & LEGAL DESCRIPTION & CK DIGIT

5.004-1-27.2 044200

Address: 11580 Brown School House Rd

Town of: Freedom

School: Yorkshire/pioneer

NYS Tax & Finance School District Code:

270 - Mfg housing Roll Sect. 1 **Parcel Dimensions:** 70.00 X 220.00

Account No.

Bank Code

CNTY 19,991,024 **Estimated State Aid:**

33,000

100.00

33,000

TOWN 101,000

PROPERTY TAXPAYER'S BILL OF RIGHTS

The Total Assessed Value of this property is:

The Uniform Percentage of Value used to establish assessments in your municipality was:

The assessor estimates the Full Market Value of this property as of July 1, 2012 was:

If you feel your assessment is too high, you have the right to seek a reduction in the future. For further information, please talk to your assessor or go to www.cattco.org/real_property. Please note that the period for filing complaints on the above assessment has passed.

Tax Purpose Value Exemption

For more information, call your assessor at 716/492-0961

Exemption	Value	Tax Purpose	Full Value Estimate	Exemption_	Value	Tax Purpose	Full Value Estimate

PROPERTY TAXES Taxing Purpose	Total Tax Levy	% Change From <u>Prior Year</u>	Taxable Assessed Value or Units	Rates per \$1000 or per Unit	Tax Amount			
County Tax - 2014	974,852	6.0	33,000.00	8.311893	274.29			
Medicaid	572,071	-1.1	33,000.00	4.877657	160.96			
Town Tax - 2014	470,669	0.5	33,000.00	4.008312	132.27			
School Relevy					500.55			
Arcade Fire TOTAL	51,819	8.6	33,000.00	.610259	20.14			
If 65 or over, and this is your primary residence, you may be								
eligible for a Sr. Citizen exemption. You must apply by 3/1.								

Property description(s): 15 06 04

PENALTY SCHEDULE	renaity/interest	Amount	<u> 10tai Due</u>
Due By: 01/31/2014	0.00	1,088.21	1,088.21
02/28/2014	10.88	1,088.21	1,099.09
03/31/2014	21.76	1,088.21	1,109.97

TOTAL TAXES DUE

\$1,088.21

\$1,088.21

Apply For Third Party Notification By: 12/15/2014

CHECK BOX [] AND RETURN ENTIRE BILL FOR RECEIPT

Bill No. 000222 2014 TOWN & COUNTY TAXES 044200 5.004-1-27.2 RECEIVER'S STUB Town of: Freedom Pay By: 01/31/2014 **Bank Code** 0.00 1.088.21 1.088.21 School: Yorkshire/pioneer 02/28/2014 10.88 1,088.21 1,099.09 Property Address: 11580 Brown School House Rd TOTAL TAXES DUE 03/31/2014 21.76 1,088.21 1,109.97

Cleveland Daniel J Cleveland Lisa A 11580 Brown School House Freedom, NY 14065



* For Fiscal Year 01/01/2014 to 12/31/2014

* Warrant Date 12/11/2013

Bill No. Sequence No.

2.75

000223

Page No.

202 1 of 1

MAKE CHECKS PAYABLE TO:

Freedom Tax Collector 1188 Eagle Street POB 89 Sandusky, NY 14133

716-492-0961 ext 1

TO PAY IN PERSON

1188 Eagle St Mon 9:00AM-1PM

Wed 1-4PM (Jan only)

Thurs 1-4PM (Jan only) & 6-9PM

Fri 9:00AM-1PM Sat 9:00AM - Noon

Cleveland Leigh Jr Cleveland Linda

11586 Brown School House

Freedom, NY 14065

SWIS S/B/L ADDRESS & LEGAL DESCRIPTION & CK DIGIT

5.004-1-27.1 044200

Address: 11586 Brown School House Rd

Town of: Freedom

School: Yorkshire/pioneer

NYS Tax & Finance School District Code:

210 - 1 Family Res Roll Sect. 1 Parcel Acreage:

Account No.

Bank Code

CNTY 19,991,024 **Estimated State Aid:**

95,900

100.00

95,900

TOWN 101,000

PROPERTY TAXPAYER'S BILL OF RIGHTS

The Total Assessed Value of this property is:

The Uniform Percentage of Value used to establish assessments in your municipality was: The assessor estimates the Full Market Value of this property as of July 1, 2012 was:

If you feel your assessment is too high, you have the right to seek a reduction in the future. For further information, please talk to your assessor or go to www.cattco.org/real_property. Please note that the period for filing complaints

on the above assessment has passed.

eligible for a Sr. Citizen exemption. You must apply by 3/1. For more information, call your assessor at 716/492-0961

Value Tax Purpose Full Value Estimate Value Exemption Exemption Tax Purpose Full Value Estimate

PROPERTY TAXES Taxing Purpose	<u>S</u>	Total Tax Levy	% Change From <u>Prior Year</u>	Taxable Assessed Value or Units	Rates per \$1000 or per Unit	Tax Amount
County Tax - 2014		974,852	6.0	95,900.00	8.311893	797.11
Medicaid		572,071	-1.1	95,900.00	4.877657	467.77
Town Tax - 2014		470,669	0.5	95,900.00	4.008312	384.40
Arcade Fire	TOTAL	51,819	8.6	95,900.00	.610259	58.52
If 65 or over, and this	s is your prima	ry residence, you may be				

Property description(s): 15 06 04

PENALTY SCHEDULE	Penalty/Interest	Amount	Total Due	TOTAL TAVECDIE
Due By: 01/31/2014	0.00	1,707.80	1,707.80	TOTAL TAXES DUE
02/28/2014	17.08	1,707.80	1,724.88	
03/31/2014	34.16	1,707.80	1,741.96	

\$1,707.80

Apply For Third Party Notification By: 12/15/2014

CHECK BOX [] AND RETURN ENTIRE BILL FOR RECEIPT

Bill No. 000223 2014 TOWN & COUNTY TAXES 044200 5.004-1-27.1 RECEIVER'S STUB Town of: Freedom Pay By: 01/31/2014 **Bank Code** 0.00 1,707.80 1,707.80 School: Yorkshire/pioneer 02/28/2014 17.08 1,707.80 1,724.88 Property Address: 11586 Brown School House Rd TOTAL TAXES DUE 03/31/2014 34.16 1,707.80 1,741.96 \$1,707.80

Cleveland Leigh Jr Cleveland Linda 11586 Brown School House Freedom, NY 14065



* For Fiscal Year 01/01/2014 to 12/31/2014

* Warrant Date 12/11/2013

Bill No. Sequence No.

1.81

000224 203

Page No.

1 of 1

MAKE CHECKS PAYABLE TO:

Freedom Tax Collector 1188 Eagle Street POB 89 Sandusky, NY 14133

716-492-0961 ext 1

TO PAY IN PERSON

1188 Eagle St Mon 9:00AM-1PM

Wed 1-4PM (Jan only)

Thurs 1-4PM (Jan only) & 6-9PM

Fri 9:00AM-1PM Sat 9:00AM - Noon

Cleveland Paul A 9412 Peavy Rd Fillmore, NY 14735 SWIS S/B/L ADDRESS & LEGAL DESCRIPTION & CK DIGIT

22.002-2-19 044200

Address: 10324 Co Rd 73

Town of: Freedom

School: Yorkshire/pioneer

NYS Tax & Finance School District Code:

15.900

100.00

15.900

312 - Vac w/imprv Roll Sect. 1

Parcel Acreage:

Account No.

Bank Code

Estimated State Aid:

CNTY 19,991,024

TOWN 101,000

PROPERTY TAXPAYER'S BILL OF RIGHTS

The Total Assessed Value of this property is:

The Uniform Percentage of Value used to establish assessments in your municipality was:

The assessor estimates the Full Market Value of this property as of July 1, 2012 was:

If you feel your assessment is too high, you have the right to seek a reduction in the future. For further information, please talk to your assessor or go to www.cattco.org/real_property. Please note that the period for filing complaints

on the above assessment has passed.

Exemption	Value	Tax Purpose	Full Value Estimate	Exemption	Value	Tax Purpose	Full Value Estimate
Exchiption	v aruc	Tux Turpose	I dii value Estillate	Excliption	v aruc	Tax Turpose	Tull value Estillate

PROPERTY TAX Taxing Purpose	<u>ES</u>	Total Tax Levy	% Change From Prior Year	Taxable Assessed Value or Units	Rates per \$1000 or per Unit	Tax Amount	
Taxing Ful pose		Total Tax Levy	riioi ieai		or per cint	1 ax Amount	
County Tax - 2014		974,852	6.0	15,900.00	8.311893	132.16	
Medicaid		572,071	-1.1	15,900.00	4.877657	77.55	
Town Tax - 2014		470,669	0.5	15,900.00	4.008312	63.73	
Delevan Fire	TOTAL	9,000	0.0	15,900.00	.386094	6.14	
If 65 or over, and this is your primary residence, you may be							
eligible for a Sr. Cit	tizen exemption.	You must apply by 3/1.					
For more information	on, call your ass	essor at 716/492-0961					

Property description(s): 18 06 04

Penaity/Interest	<u>Amount</u>	<u> 1 otai Due</u>
0.00	279.58	279.58
2.80	279.58	282.38
5.59	279.58	285.17
	0.00 2.80	0.00 279.58 2.80 279.58

TOTAL TAXES DUE

\$279.58

Apply For Third Party Notification By: 12/15/2014

CHECK BOX [] AND RETURN ENTIRE BILL FOR RECEIPT

Bill No. 2014 TOWN & COUNTY TAXES 000224 044200 22.002-2-19 RECEIVER'S STUB Town of: Freedom Pay By: 01/31/2014 **Bank Code** 0.00 279.58 279.58 School: Yorkshire/pioneer 02/28/2014 2.80 279.58 282.38 Property Address: 10324 Co Rd 73 TOTAL TAXES DUE 03/31/2014 5.59 279.58 285.17 \$279.58

Cleveland Paul A 9412 Peavy Rd Fillmore, NY 14735



* For Fiscal Year 01/01/2014 to 12/31/2014

* Warrant Date 12/11/2013

Bill No. Sequence No.

000225 204

204 1 of 1

Page No.

* For Fiscal Year 01/01/2014 to 12/31/201

MAKE CHECKS PAYABLE TO:

Freedom Tax Collector 1188 Eagle Street POB 89 Sandusky, NY 14133

716-492-0961 ext 1

TO PAY IN PERSON

1188 Eagle St Mon 9:00AM-1PM Wed 1-4PM (Jan only)

Thurs 1-4PM (Jan only) & 6-9PM

Fri 9:00AM-1PM Sat 9:00AM - Noon

Clinch Donna M 11684 Rte. 98 Freedom, NY 14065

SWIS S/B/L ADDRESS & LEGAL DESCRIPTION & CK DIGIT

044200 6.003-2-21 Address: 11684 Rte 98 **Town of:** Freedom

School: Yorkshire/pioneer

NYS Tax & Finance School District Code: 210 - 1 Family Res Roll Sect. 1

61.900

100.00

61.900

Parcel Dimensions: 100.00 X 220.00

Account No. 0837

Bank Code

Estimated State Aid:

CNTY 19,991,024

TOWN 101,000

PROPERTY TAXPAYER'S BILL OF RIGHTS

The Total Assessed Value of this property is:

For more information, call your assessor at 716/492-0961

The Uniform Percentage of Value used to establish assessments in your municipality was:

The assessor estimates the Full Market Value of this property as of July 1, 2012 was:

If you feel your assessment is too high, you have the right to seek a reduction in the future. For further information, please talk to your assessor or go to www.cattco.org/real_property. Please note that the period for filing complaints on the above assessment has passed.

Exemption Value Tax Purpose Full Value Estimate Exemption Value Tax Purpose Full Value Estimate

PROPERTY TAXE Taxing Purpose	<u>ES</u>	Total Tax Levy	% Change From Prior Year	Taxable Assessed Value or Units	Rates per \$1000 or per Unit	Tax Amount
					<u></u>	
County Tax - 2014		974,852	6.0	61,900.00	8.311893	514.51
Medicaid		572,071	-1.1	61,900.00	4.877657	301.93
Town Tax - 2014		470,669	0.5	61,900.00	4.008312	248.11
Arcade Fire	TOTAL	51,819	8.6	61,900.00	.610259	37.78
Light	TOTAL	2,500	0.0	61,900.00	.245637	15.20
If 65 or over, and the	is is your prima	ry residence, you may be				
eligible for a Sr. Citi	izen exemption.	You must apply by 3/1.				

Property description(s): 07 06 04

Penaity/Interest	Amount	<u> 1 otai Due</u>
0.00	1,117.53	1,117.53
11.18	1,117.53	1,128.71
22.35	1,117.53	1,139.88
	0.00 11.18	0.00 1,117.53 11.18 1,117.53

TOTAL TAXES DUE

\$1,117.53

Apply For Third Party Notification By: 12/15/2014

Taxes paid by _____CA CH

CHECK BOX [] AND RETURN ENTIRE BILL FOR RECEIPT

Bill No. 000225 2014 TOWN & COUNTY TAXES 044200 RECEIVER'S STUB 6.003-2-21 Town of: Freedom Pay By: 01/31/2014 **Bank Code** 0.00 1.117.53 1.117.53 School: Yorkshire/pioneer 02/28/2014 11.18 1,117.53 1,128.71 Property Address: 11684 Rte 98 TOTAL TAXES DUE 03/31/2014 22.35 1,117.53 1,139.88 \$1,117.53

Clinch Donna M 11684 Rte. 98 Freedom, NY 14065



* For Fiscal Year 01/01/2014 to 12/31/2014

* Warrant Date 12/11/2013

Bill No. Sequence No.

000226

Page No.

205 1 of 1

MAKE CHECKS PAYABLE TO:

Freedom Tax Collector 1188 Eagle Street POB 89 Sandusky, NY 14133

716-492-0961 ext 1

TO PAY IN PERSON

1188 Eagle St Mon 9:00AM-1PM Wed 1-4PM (Jan only)

Thurs 1-4PM (Jan only) & 6-9PM

Fri 9:00AM-1PM Sat 9:00AM - Noon

Close Daniel W Close Martha 375 Bray Rd Arcade, NY 14009

SWIS S/B/L ADDRESS & LEGAL DESCRIPTION & CK DIGIT

044200 6.004-1-4.28 Address: 375 Bray Rd Town of: Freedom

School: Yorkshire/pioneer

NYS Tax & Finance School District Code:

117,000

100.00

117,000

210 - 1 Family Res Roll Sect. 1 Parcel Acreage: 2.65

Account No.

Bank Code

Estimated State Aid:

CNTY 19,991,024

TOWN 101,000

PROPERTY TAXPAYER'S BILL OF RIGHTS

The Total Assessed Value of this property is:

The Uniform Percentage of Value used to establish assessments in your municipality was: The assessor estimates the Full Market Value of this property as of July 1, 2012 was:

If you feel your assessment is too high, you have the right to seek a reduction in the future. For further information, please talk to your assessor or go to www.cattco.org/real_property. Please note that the period for filing complaints

on the above assessment has passed.

Exemption	Value Tax Purpose	Full Value Estimate	Exemption	Value	Tax Purpose	Full Value Estimate

PROPERTY TAX Taxing Purpose	<u>ES</u>	Total Tax Levy	% Change From <u>Prior Year</u>	Taxable Assessed Value or Units	Rates per \$1000 or per Unit	Tax Amount	
County Tax - 2014		974,852	6.0	117,000.00	8.311893	972.49	
Medicaid		572,071	-1.1	117,000.00	4.877657	570.69	
Town Tax - 2014		470,669	0.5	117,000.00	4.008312	468.97	
School Relevy						1,326.64	
Arcade Fire	TOTAL	51,819	8.6	117,000.00	.610259	71.40	
If 65 or over, and this is your primary residence, you may be							
eligible for a Sr. Cit	tizen exemption.	You must apply by 3/1.					
For more information	on, call your asse	essor at 716/492-0961					

Property description(s): 16 06 03

PENALTY SCHEDULE	renaity/interest	Amount	1 otal Due
Due By: 01/31/2014	0.00	3,410.19	3,410.19
02/28/2014	34.10	3,410.19	3,444.29
03/31/2014	68.20	3,410.19	3,478.39

TOTAL TAXES DUE

\$3,410.19

Apply For Third Party Notification By: 12/15/2014

CHECK BOX [] AND RETURN ENTIRE BILL FOR RECEIPT

Bill No. 000226 2014 TOWN & COUNTY TAXES 044200 6.004-1-4.28 RECEIVER'S STUB Town of: Freedom Pay By: 01/31/2014 **Bank Code** 0.00 3,410.19 3,410.19 School: Yorkshire/pioneer 02/28/2014 34.10 3,410.19 3,444.29 Property Address: TOTAL TAXES DUE 375 Bray Rd 03/31/2014 68.20 3,410.19 3,478.39 \$3,410.19

Close Daniel W Close Martha 375 Bray Rd Arcade, NY 14009



* For Fiscal Year 01/01/2014 to 12/31/2014

* Warrant Date 12/11/2013

Bill No. Sequence No.

000228 206

Page No. 1 of 1

MAKE CHECKS PAYABLE TO:

Freedom Tax Collector 1188 Eagle Street POB 89 Sandusky, NY 14133

716-492-0961 ext 1

TO PAY IN PERSON

1188 Eagle St Mon 9:00AM-1PM Wed 1-4PM (Jan only)

Thurs 1-4PM (Jan only) & 6-9PM

Fri 9:00AM-1PM Sat 9:00AM - Noon

Close Richard A Jr 1432 Jones Rd Sandusky, NY 14133

SWIS S/B/L ADDRESS & LEGAL DESCRIPTION & CK DIGIT

6.003-3-6 044200 Address: 1400 Jones Rd Town of: Freedom

Yorkshire/pioneer School:

NYS Tax & Finance School District Code:

69,500

100.00

69,500

210 - 1 Family Res Roll Sect. 1

Parcel Acreage:

Account No.

Bank Code

CNTY 19,991,024 **Estimated State Aid:**

3.13

TOWN 101,000

PROPERTY TAXPAYER'S BILL OF RIGHTS

The Total Assessed Value of this property is:

The Uniform Percentage of Value used to establish assessments in your municipality was: The assessor estimates the Full Market Value of this property as of July 1, 2012 was:

If you feel your assessment is too high, you have the right to seek a reduction in the future. For further information, please talk to your assessor or go to www.cattco.org/real_property. Please note that the period for filing complaints

on the above assessment has passed.

Exemption	<u>Value</u>	Tax Purpose	Full Value Estimate	Exemption	Value	Tax Purpose	Full Value Estimate
------------------	--------------	-------------	---------------------	------------------	-------	-------------	---------------------

PROPERTY TAX Taxing Purpose	<u>ES</u>	Total Tax Levy	% Change From Prior Year	Taxable Assessed Value or Units	Rates per \$1000 or per Unit	Tax Amount
County Tax - 2014		974,852	6.0	69,500.00	8.311893	577.68
Medicaid		572,071	-1.1	69,500.00	4.877657	339.00
Town Tax - 2014		470,669	0.5	69,500.00	4.008312	278.58
Arcade Fire	TOTAL	51,819	8.6	69,500.00	.610259	42.41
If 65 or over, and this is your primary residence, you may be						
eligible for a Sr. Citizen exemption. You must apply by 3/1.						
For more informati	on, call your ass	essor at 716/492-0961				

Property description(s): 39 06 03

PENALTY SCHEDULE	renaity/interest	Amount	10tai Due
Due By: 01/31/2014	0.00	1,237.67	1,237.67
02/28/2014	12.38	1,237.67	1,250.05
03/31/2014	24.75	1,237.67	1,262.42

TOTAL TAXES DUE

\$1,237.67

Apply For Third Party Notification By: 12/15/2014

CHECK BOX [] AND RETURN ENTIRE BILL FOR RECEIPT

Bill No. 000228 2014 TOWN & COUNTY TAXES RECEIVER'S STUB 044200 6.003-3-6 Town of: Freedom Pay By: 01/31/2014 **Bank Code** 0.00 1.237.67 1,237.67 School: Yorkshire/pioneer 02/28/2014 12.38 1,237.67 1,250.05 Property Address: 1400 Jones Rd TOTAL TAXES DUE 03/31/2014 24.75 1,262.42 1,237.67 \$1,237.67

Close Richard A Jr 1432 Jones Rd Sandusky, NY 14133



* For Fiscal Year 01/01/2014 to 12/31/2014

* Warrant Date 12/11/2013

Bill No. Sequence No.

000229 207

Page No. 1 of 1

MAKE CHECKS PAYABLE TO:

Freedom Tax Collector 1188 Eagle Street POB 89 Sandusky, NY 14133

716-492-0961 ext 1

TO PAY IN PERSON

1188 Eagle St Mon 9:00AM-1PM Wed 1-4PM (Jan only)

Thurs 1-4PM (Jan only) & 6-9PM

Fri 9:00AM-1PM Sat 9:00AM - Noon

Close Richard Jr 1432 Jones Rd Sandusky, NY 14133

SWIS S/B/L ADDRESS & LEGAL DESCRIPTION & CK DIGIT

6.003-3-4.7 044200 Address: Jones Rd Town of: Freedom

Yorkshire/pioneer School:

NYS Tax & Finance School District Code:

322 - Rural vac>10 Roll Sect. 1

30.00

Parcel Acreage: Account No. 0880

Bank Code

CNTY 19,991,024 **Estimated State Aid:**

28,500

100.00

28,500

TOWN 101,000

PROPERTY TAXPAYER'S BILL OF RIGHTS

The Total Assessed Value of this property is:

For more information, call your assessor at 716/492-0961

The Uniform Percentage of Value used to establish assessments in your municipality was: The assessor estimates the Full Market Value of this property as of July 1, 2012 was:

If you feel your assessment is too high, you have the right to seek a reduction in the future. For further information, please talk to your assessor or go to www.cattco.org/real_property. Please note that the period for filing complaints on the above assessment has passed.

Value Tax Purpose Full Value Estimate Value Exemption Exemption Tax Purpose Full Value Estimate

PROPERTY TAXES Taxing Purpose	Total Tax Levy	% Change From <u>Prior Year</u>	Taxable Assessed Value or Units	Rates per \$1000 or per Unit	Tax Amount	
County Tax - 2014	974,852	6.0	28,500.00	8.311893	236.89	
Medicaid	572,071	-1.1	28,500.00	4.877657	139.01	
Town Tax - 2014	470,669	0.5	28,500.00	4.008312	114.24	
Arcade Fire TO	ΓAL 51,819	8.6	28,500.00	.610259	17.39	
If 65 or over, and this is yo	ur primary residence, you may	be be				
eligible for a Sr. Citizen ex	eligible for a Sr. Citizen exemption. You must apply by 3/1.					

Property description(s): 39 06 03

Penaity/Interest	<u>Amount</u>	<u> 1 otai Due</u>
0.00	507.53	507.53
5.08	507.53	512.61
10.15	507.53	517.68
	0.00 5.08	0.00 507.53 5.08 507.53

TOTAL TAXES DUE

\$507.53

Apply For Third Party Notification By: 12/15/2014

CHECK BOX [] AND RETURN ENTIRE BILL FOR RECEIPT

Bill No. 000229 2014 TOWN & COUNTY TAXES 044200 RECEIVER'S STUB 6.003-3-4.7 Town of: Freedom Pay By: 01/31/2014 **Bank Code** 0.00 507.53 507.53 School: Yorkshire/pioneer 02/28/2014 5.08 507.53 512.61 Property Address: TOTAL TAXES DUE Jones Rd 03/31/2014 10.15 507.53 517.68 \$507.53

Close Richard Jr 1432 Jones Rd Sandusky, NY 14133



* For Fiscal Year 01/01/2014 to 12/31/2014

* Warrant Date 12/11/2013

Bill No. Sequence No.

Page No.

000230 208

1 of 1

MAKE CHECKS PAYABLE TO:

Freedom Tax Collector 1188 Eagle Street POB 89 Sandusky, NY 14133

716-492-0961 ext 1

TO PAY IN PERSON

1188 Eagle St Mon 9:00AM-1PM

Wed 1-4PM (Jan only)

Thurs 1-4PM (Jan only) & 6-9PM

Fri 9:00AM-1PM Sat 9:00AM - Noon

Coller Berton 206 Jane Sowers Rd Statesville, NC 28625

SWIS S/B/L ADDRESS & LEGAL DESCRIPTION & CK DIGIT

13.004-1-21 044200

Address: 10513 Delevan-Elton Rd

Town of: Freedom

School: Yorkshire/pioneer

NYS Tax & Finance School District Code:

93,100

100.00

93,100

210 - 1 Family Res Roll Sect. 1

Parcel Acreage:

Account No.

Bank Code

CNTY 19,991,024 **Estimated State Aid:**

1.79

TOWN 101,000

PROPERTY TAXPAYER'S BILL OF RIGHTS

The Total Assessed Value of this property is:

The Uniform Percentage of Value used to establish assessments in your municipality was:

The assessor estimates the Full Market Value of this property as of July 1, 2012 was:

If you feel your assessment is too high, you have the right to seek a reduction in the future. For further information, please talk to your assessor or go to www.cattco.org/real_property. Please note that the period for filing complaints on the above assessment has passed.

Value Tax Purpose Full Value Estimate Value Exemption Exemption Tax Purpose Full Value Estimate

PROPERTY TAXES <u>Taxing Purpose</u>	Total Tax Levy	% Change From <u>Prior Year</u>	Taxable Assessed Value or Units	Rates per \$1000 or per Unit	Tax Amount	
County Tax - 2014	974,852	6.0	93,100.00	8.311893	773.84	
Medicaid	572,071	-1.1	93,100.00	4.877657	454.11	
Town Tax - 2014	470,669	0.5	93,100.00	4.008312	373.17	
School Relevy					1,412.13	
Delevan Fire TOTA	AL 9,000	0.0	93,100.00	.386094	35.95	
If 65 or over, and this is your primary residence, you may be						

eligible for a Sr. Citizen exemption. You must apply by 3/1. For more information, call your assessor at 716/492-0961 Taxes from one or more prior levies remain due and owing as of

12/10/12. For payment information contact the County Treasurers

Office at 716/701-3296 or 716/938-2290.

CONTINUED FAILURE TO PAY ALL OF THE TAXES LEVIED AGAINST THE

PROPERTY WILL RESULT IN THE LOSS OF YOUR PROPERTY.

Property description(s): 27 06 04

PENALTY SCHEDULE	Penalty/Interest	Amount	Total Due
Due By: 01/31/2014	0.00	3,049.20	3,049.20
02/28/2014	30.49	3,049.20	3,079.69
03/31/2014	60.98	3,049.20	3,110.18

TOTAL TAXES DUE

\$3,049.20

Apply For Third Party Notification By: 12/15/2014

CHECK BOX [] AND RETURN ENTIRE BILL FOR RECEIPT

2014 TOWN & COUNTY TAXES RECEIVER'S STUB

Pay By: 01/31/2014 0.00

02/28/2014 30.49 03/31/2014 60.98

3.049.20 3.049.20 3,049.20 3,079.69 3,049.20 3,110.18

Bill No. 000230 044200 13.004-1-21

Bank Code

TOTAL TAXES DUE \$3,049.20

** Prior Taxes Due **

Coller Berton 206 Jane Sowers Rd Statesville, NC 28625

Freedom

Yorkshire/pioneer

10513 Delevan-Elton Rd

Town of:

School:

Property Address:



* For Fiscal Year 01/01/2014 to 12/31/2014

* Warrant Date 12/11/2013

Bill No. Sequence No.

000231 209

Roll Sect. 1

Page No. 1 of 1

MAKE CHECKS PAYABLE TO:

Freedom Tax Collector 1188 Eagle Street POB 89 Sandusky, NY 14133

716-492-0961 ext 1

TO PAY IN PERSON

1188 Eagle St Mon 9:00AM-1PM

Wed 1-4PM (Jan only)

Thurs 1-4PM (Jan only) & 6-9PM

Fri 9:00AM-1PM Sat 9:00AM - Noon

Comisarek Donald K Comisarek Joanne 12820 Vaughn St Springville, NY 14141 SWIS S/B/L ADDRESS & LEGAL DESCRIPTION & CK DIGIT

14.001-3-5.1 044200 Address: 11226 Rte 98 Town of: Freedom

312 - Vac w/imprv

School: Yorkshire/pioneer

NYS Tax & Finance School District Code:

Parcel Acreage: 22.30

Account No. 0562

Bank Code

CNTY 19,991,024 **Estimated State Aid:**

68,500

100.00

68,500

TOWN 101,000

PROPERTY TAXPAYER'S BILL OF RIGHTS

The Total Assessed Value of this property is:

The Uniform Percentage of Value used to establish assessments in your municipality was: The assessor estimates the Full Market Value of this property as of July 1, 2012 was:

If you feel your assessment is too high, you have the right to seek a reduction in the future. For further information, please talk to your assessor or go to www.cattco.org/real_property. Please note that the period for filing complaints

on the above assessment has passed.

For more information, call your assessor at 716/492-0961

Value Tax Purpose Full Value Estimate Value Exemption Exemption Tax Purpose Full Value Estimate

PROPERTY TAXE	<u>S</u>		% Change From	Taxable Assessed Value or Units	Rates per \$1000	
Taxing Purpose		Total Tax Levy	Prior Year		or per Unit	Tax Amount
County Tax - 2014		974,852	6.0	68,500.00	8.311893	569.36
Medicaid		572,071	-1.1	68,500.00	4.877657	334.12
Town Tax - 2014		470,669	0.5	68,500.00	4.008312	274.57
Arcade Fire	TOTAL	51,819	8.6	68,500.00	.610259	41.80
If 65 or over, and thi	s is your prima	ry residence, you may be				
eligible for a Sr. Citi	zen exemption.	You must apply by 3/1.				

Property description(s): 29/37 06 03

Ff 500

PENALTY SCHEDULE		Penalty/Interest	Amount	Total Due	
Due By:	01/31/2014	0.00	1,219.85	1,219.85	
	02/28/2014	12.20	1,219.85	1,232.05	
	03/31/2014	24.40	1,219.85	1,244.25	

TOTAL TAXES DUE

\$1,219.85

Apply For Third Party Notification By: 12/15/2014

11226 Rte 98

CHECK BOX [] AND RETURN ENTIRE BILL FOR RECEIPT

2014 TOWN & COUNTY TAXES RECEIVER'S STUB Freedom Town of: School: Yorkshire/pioneer

Pay By: 01/31/2014 0.00 1.219.85 1.219.85 02/28/2014 12.20 1,219.85 1,232.05 03/31/2014 24.40 1,219.85 1,244.25

TOTAL TAXES DUE

044200 14.001-3-5.1

Bill No.

Bank Code

\$1,219.85

000231

Comisarek Donald K Comisarek Joanne 12820 Vaughn St Springville, NY 14141

Property Address:



* For Fiscal Year 01/01/2014 to 12/31/2014

* Warrant Date 12/11/2013

Bill No. Sequence No.

3.20

Page No.

000233

210 1 of 1

MAKE CHECKS PAYABLE TO:

Freedom Tax Collector 1188 Eagle Street POB 89 Sandusky, NY 14133

716-492-0961 ext 1

TO PAY IN PERSON

1188 Eagle St Mon 9:00AM-1PM

Wed 1-4PM (Jan only)

Thurs 1-4PM (Jan only) & 6-9PM

Fri 9:00AM-1PM Sat 9:00AM - Noon

Connelly Lawrence T 227 North Ave

West Seneca, NY 14224

SWIS S/B/L ADDRESS & LEGAL DESCRIPTION & CK DIGIT

23.001-1-19.4 044200 Address: Sandbank Rd Town of: Freedom

Yorkshire/pioneer School:

NYS Tax & Finance School District Code:

11.700

100.00

11.700

314 - Rural vac<10 Roll Sect. 1

Parcel Acreage: Account No.

1066

Bank Code

Estimated State Aid:

CNTY 19,991,024

TOWN 101,000

PROPERTY TAXPAYER'S BILL OF RIGHTS

The Total Assessed Value of this property is:

The Uniform Percentage of Value used to establish assessments in your municipality was: The assessor estimates the Full Market Value of this property as of July 1, 2012 was:

If you feel your assessment is too high, you have the right to seek a reduction in the future. For further information,

please talk to your assessor or go to www.cattco.org/real_property. Please note that the period for filing complaints on the above assessment has passed.

Value Tax Purpose Full Value Estimate Value Exemption Exemption Tax Purpose Full Value Estimate

PROPERTY TAXES Taxing Purpose	Total Tax Levy	% Change From Prior Year	Taxable Assessed Value or Units	Rates per \$1000 or per Unit	Tax Amount
Taxing Turpose	Total Tax Levy	11101 1 Cal		or per cint	1 ax Amount
County Tax - 2014	974,852	6.0	11,700.00	8.311893	97.25
Medicaid	572,071	-1.1	11,700.00	4.877657	57.07
Town Tax - 2014	470,669	0.5	11,700.00	4.008312	46.90
Famersville Fire TOT	AL 20,463	15.3	11,700.00	1.016363	11.89
If 65 or over, and this is your primary residence, you may be					
eligible for a Sr. Citizen exemption. You must apply by 3/1.					
For more information, call y	our assessor at 716/492-0961				

Property description(s): 34 06 03

Penalty/Interest	Amount	<u> 1 otal Due</u>
0.00	213.11	213.11
2.13	213.11	215.24
4.26	213.11	217.37
	0.00 2.13	0.00 213.11 2.13 213.11

TOTAL TAXES DUE

\$213.11

Apply For Third Party Notification By: 12/15/2014

CHECK BOX [] AND RETURN ENTIRE BILL FOR RECEIPT

Bill No. 2014 TOWN & COUNTY TAXES 000233 044200 23.001-1-19.4 RECEIVER'S STUB Freedom Town of: 213.11 Bank Code Pay By: 01/31/2014 0.00 213.11 School: Yorkshire/pioneer 02/28/2014 2.13 213.11 215.24 Property Address: Sandbank Rd TOTAL TAXES DUE 03/31/2014 213.11 217.37 4.26 \$213.11

Connelly Lawrence T 227 North Ave West Seneca, NY 14224



* For Fiscal Year 01/01/2014 to 12/31/2014

* Warrant Date 12/11/2013

Bill No. Sequence No.

3.63

000234 211

Page No. 1 of 1

MAKE CHECKS PAYABLE TO:

Freedom Tax Collector 1188 Eagle Street POB 89 Sandusky, NY 14133

716-492-0961 ext 1

TO PAY IN PERSON

1188 Eagle St Mon 9:00AM-1PM Wed 1-4PM (Jan only)

Thurs 1-4PM (Jan only) & 6-9PM

Fri 9:00AM-1PM Sat 9:00AM - Noon

Conner Dustin J 891 Bray Rd Arcade, NY 14009

SWIS S/B/L ADDRESS & LEGAL DESCRIPTION & CK DIGIT

6.003-5-4 044200 Address: 891 Bray Rd Town of: Freedom

School: Yorkshire/pioneer

NYS Tax & Finance School District Code:

85,000

100.00

85,000

210 - 1 Family Res Roll Sect. 1

Parcel Acreage: Account No.

Bank Code

Estimated State Aid:

CNTY 19,991,024

TOWN 101,000

PROPERTY TAXPAYER'S BILL OF RIGHTS

The Total Assessed Value of this property is:

The Uniform Percentage of Value used to establish assessments in your municipality was: The assessor estimates the Full Market Value of this property as of July 1, 2012 was:

If you feel your assessment is too high, you have the right to seek a reduction in the future. For further information,

please talk to your assessor or go to www.cattco.org/real_property. Please note that the period for filing complaints on the above assessment has passed.

For more information, call your assessor at 716/492-0961

Value Tax Purpose Full Value Estimate Value Exemption Exemption Tax Purpose Full Value Estimate

PROPERTY TAXES Taxing Purpose	Total Tax Levy	% Change From <u>Prior Year</u>	Taxable Assessed Value or Units	Rates per \$1000 or per Unit	Tax Amount	
County Tax - 2014	974,852	6.0	85,000.00	8.311893	706.51	
Medicaid	572,071	-1.1	85,000.00	4.877657	414.60	
Town Tax - 2014	470,669	0.5	85,000.00	4.008312	340.71	
Arcade Fire TC	TAL 51,819	8.6	85,000.00	.610259	51.87	
If 65 or over, and this is yo	our primary residence, you may b	be				
eligible for a Sr. Citizen exemption. You must apply by 3/1.						

Property description(s): 32 06 03

Penalty/Interest	Amount	<u> 1 otal Due</u>
0.00	1,513.69	1,513.69
15.14	1,513.69	1,528.83
30.27	1,513.69	1,543.96
	0.00 15.14	0.00 1,513.69 15.14 1,513.69

TOTAL TAXES DUE

\$1,513.69

Apply For Third Party Notification By: 12/15/2014

CHECK BOX [] AND RETURN ENTIRE BILL FOR RECEIPT

Bill No. 2014 TOWN & COUNTY TAXES 000234 RECEIVER'S STUB 044200 6.003-5-4 Freedom Town of: Pay By: 01/31/2014 **Bank Code** 0.00 1.513.69 1.513.69 School: Yorkshire/pioneer 02/28/2014 15.14 1,513.69 1,528.83 Property Address: 891 Bray Rd TOTAL TAXES DUE 03/31/2014 30.27 1,513.69 1,543.96 \$1,513.69

Conner Dustin J 891 Brav Rd Arcade, NY 14009



* For Fiscal Year 01/01/2014 to 12/31/2014

* Warrant Date 12/11/2013

Bill No. Sequence No.

000237 212

Page No. 1 of 1

MAKE CHECKS PAYABLE TO:

Freedom Tax Collector 1188 Eagle Street POB 89 Sandusky, NY 14133

716-492-0961 ext 1

TO PAY IN PERSON

1188 Eagle St Mon 9:00AM-1PM

Wed 1-4PM (Jan only)

Thurs 1-4PM (Jan only) & 6-9PM

Fri 9:00AM-1PM Sat 9:00AM - Noon

Conrad Carol 1585 Cheney Rd Freedom, NY 14065

SWIS S/B/L ADDRESS & LEGAL DESCRIPTION & CK DIGIT

044200 14.001-1-9.1

Address: 1585 Cheney Rd

Town of: Freedom

School: Yorkshire/pioneer

NYS Tax & Finance School District Code:

137.800

100.00

137.800

210 - 1 Family Res Roll Sect. 1 Parcel Acreage: 3.50

Account No.

Bank Code

Estimated State Aid:

CNTY 19,991,024

TOWN 101,000

PROPERTY TAXPAYER'S BILL OF RIGHTS

The Total Assessed Value of this property is:

The Uniform Percentage of Value used to establish assessments in your municipality was:

The assessor estimates the Full Market Value of this property as of July 1, 2012 was:

If you feel your assessment is too high, you have the right to seek a reduction in the future. For further information, please talk to your assessor or go to www.cattco.org/real_property. Please note that the period for filing complaints on the above assessment has passed.

For more information, call your assessor at 716/492-0961

Value Tax Purpose Full Value Estimate Value Exemption Exemption Tax Purpose Full Value Estimate

PROPERTY TAX	<u>ES</u>		% Change From	Taxable Assessed Value or Units	Rates per \$1000	
Taxing Purpose		Total Tax Levy	Prior Year		or per Unit	Tax Amount
County Tax - 2014		974,852	6.0	137,800.00	8.311893	1,145.38
Medicaid		572,071	-1.1	137,800.00	4.877657	672.14
Town Tax - 2014		470,669	0.5	137,800.00	4.008312	552.35
Arcade Fire	TOTAL	51,819	8.6	137,800.00	.610259	84.09
If 65 or over, and this is your primary residence, you may be						
eligible for a Sr. Ci	tizen exemption	You must apply by 3/1.				

Property description(s): 06 06 04

Ff 578.50

PENALTY SCHEDULE	Penalty/Interest	Amount	Total Due
Due By: 01/31/2014	0.00	2,453.96	2,453.96
02/28/2014	24.54	2,453.96	2,478.50
03/31/2014	49.08	2,453.96	2,503.04

TOTAL TAXES DUE

\$2,453.96

Apply For Third Party Notification By: 12/15/2014

CHECK BOX [] AND RETURN ENTIRE BILL FOR RECEIPT

2014 TOWN & COUNTY TAXES RECEIVER'S STUB

2,453,96

000237 044200 14.001-1-9.1

Bank Code

Bill No.

School: Yorkshire/pioneer Property Address: 1585 Cheney Rd

Freedom

Pay By: 01/31/2014 0.00 2,453,96 02/28/2014 24.54 2,453.96 2,478.50 03/31/2014 49.08 2,453.96 2,503.04

TOTAL TAXES DUE \$2,453.96

Conrad Carol 1585 Cheney Rd Freedom, NY 14065

Town of:



* For Fiscal Year 01/01/2014 to 12/31/2014

* Warrant Date 12/11/2013

Bill No. Sequence No.

000238 213

Page No. 1 of 1

MAKE CHECKS PAYABLE TO:

Freedom Tax Collector 1188 Eagle Street POB 89 Sandusky, NY 14133

716-492-0961 ext 1

TO PAY IN PERSON 1188 Eagle St Mon 9:00AM-1PM

Wed 1-4PM (Jan only)

Thurs 1-4PM (Jan only) & 6-9PM

Fri 9:00AM-1PM Sat 9:00AM - Noon

Conrad Mathew S Conrad Tabitha L 2220 Cheeseman hill Rd Delevan, NY 14042

SWIS S/B/L ADDRESS & LEGAL DESCRIPTION & CK DIGIT

22.002-2-2.5 044200

Address: 2220 Cheeseman Hill Rd

Town of: Freedom

School: Yorkshire/pioneer

NYS Tax & Finance School District Code:

240 - Rural res Roll Sect. 1

Parcel Acreage: 22.80

Account No. 1520

Bank Code

CNTY 19,991,024 **Estimated State Aid:**

124,000

100.00

124,000

TOWN 101,000

PROPERTY TAXPAYER'S BILL OF RIGHTS

The Total Assessed Value of this property is:

The Uniform Percentage of Value used to establish assessments in your municipality was: The assessor estimates the Full Market Value of this property as of July 1, 2012 was:

If you feel your assessment is too high, you have the right to seek a reduction in the future. For further information, please talk to your assessor or go to www.cattco.org/real_property. Please note that the period for filing complaints

on the above assessment has passed.

Exemption	<u>Value</u> <u>Tax Purpose</u>	Full Value Estimate	<u>Exemption</u>	Value	Tax Purpose	Full Value Estimate
Ag Dist	13,780 CO/TOWN/SCH	13,780				

PROPERTY TAXE	E <u>S</u>	m	% Change From	Taxable Assessed Value or Units	Rates per \$1000		
Taxing Purpose		Total Tax Levy	Prior Year		<u>or per Unit</u>	Tax Amount	
County Tax - 2014		974,852	6.0	110,220.00	8.311893	916.14	
Medicaid		572,071	-1.1	110,220.00	4.877657	537.62	
Town Tax - 2014		470,669	0.5	110,220.00	4.008312	441.80	
Delevan Fire	TOTAL	9,000	0.0	124,000.00	.386094	47.88	
If 65 or over, and this is your primary residence, you may be							
eligible for a Sr. Citizen exemption. You must apply by 3/1.							
For more informatio	n, call your ass	essor at 716/492-0961					

MAY BE SUBJECT TO PAYMENT UNDER AG DIST LAW UNTIL 2017

Property description(s): 18 06 04

PENALTY SCHEDULE	Penaity/Interest	<u>Amount</u>	<u> 1 otal Due</u>
Due By: 01/31/2014	0.00	1,943.44	1,943.44
02/28/2014	19.43	1,943.44	1,962.87
03/31/2014	38.87	1,943.44	1,982.31

TOTAL TAXES DUE

\$1,943.44

Apply For Third Party Notification By: 12/15/2014

CHECK BOX [] AND RETURN ENTIRE BILL FOR RECEIPT

Bill No. 000238 2014 TOWN & COUNTY TAXES 044200 22.002-2-2.5 RECEIVER'S STUB Town of: Freedom Pay By: 01/31/2014 **Bank Code** 0.00 1.943.44 1.943.44 School: Yorkshire/pioneer 02/28/2014 19.43 1,943.44 1,962.87 Property Address: 2220 Cheeseman Hill Rd TOTAL TAXES DUE 03/31/2014 38.87 1,943.44 1,982.31 \$1,943.44

Conrad Mathew S Conrad Tabitha L 2220 Cheeseman hill Rd Delevan, NY 14042



* For Fiscal Year 01/01/2014 to 12/31/2014

* Warrant Date 12/11/2013

Bill No. Sequence No.

000239

Page No.

214 1 of 1

MAKE CHECKS PAYABLE TO:

Freedom Tax Collector 1188 Eagle Street POB 89

Sandusky, NY 14133

716-492-0961 ext 1

TO PAY IN PERSON

1188 Eagle St Mon 9:00AM-1PM

Wed 1-4PM (Jan only)

Thurs 1-4PM (Jan only) & 6-9PM

Fri 9:00AM-1PM Sat 9:00AM - Noon

Cook Howard Cook Christine

10561 Maple Grove Rd Delevan, NY 14042

SWIS S/B/L ADDRESS & LEGAL DESCRIPTION & CK DIGIT

14.003-1-32 044200

Address: 10561 Maple Grove Rd

Town of: Freedom

School: Yorkshire/pioneer

NYS Tax & Finance School District Code:

316,300

100.00

316,300

112 - Dairy farm Roll Sect. 1

Parcel Acreage: 146.82

Account No. 0138

Bank Code

CNTY 19,991,024 **Estimated State Aid:**

TOWN 101,000

PROPERTY TAXPAYER'S BILL OF RIGHTS

The Total Assessed Value of this property is:

The Uniform Percentage of Value used to establish assessments in your municipality was:

The assessor estimates the Full Market Value of this property as of July 1, 2012 was:

If you feel your assessment is too high, you have the right to seek a reduction in the future. For further information, please talk to your assessor or go to www.cattco.org/real_property. Please note that the period for filing complaints

on the above assessment has passed.

Exemption	<u>Value</u> <u>Tax Purpose</u>	Full Value Estimate	Exemption	<u>Value</u> <u>Tax Purpose</u>	Full Value Estimate
Aged C/t/s	158,150 COUNTY	158,150	Aged C/t/s	158,150 TOWN	158,150

PROPERTY TAXES <u>Taxing Purpose</u>	Total Tax Levy	% Change From <u>Prior Year</u>	Taxable Assessed Value or Units	Rates per \$1000 or per Unit	Tax Amount		
County Tax - 2014	974,852	6.0	158,150.00	8.311893	1,314.53		
Medicaid	572,071	-1.1	158,150.00	4.877657	771.40		
Town Tax - 2014	470,669	0.5	158,150.00	4.008312	633.91		
Arcade Fire TOTA	L 51,819	8.6	316,300.00	.610259	193.02		
If 65 or over, and this is your	If 65 or over, and this is your primary residence, you may be						
eligible for a Sr. Citizen exemption. You must apply by 3/1.							
For more information, call yo	ur assessor at 716/492-0961						

Property description(s): 03 06 04 Dblwide Home PENALTY SCHEDULE Penalty/Interest Amount

Freedom

Yorkshire/pioneer

10561 Maple Grove Rd

Due By: 01/31/2014 2,912.86 2,912.86 0.00 02/28/2014 2,941.99 29.13 2.912.86 03/31/2014 58.26 2,912.86 2,971.12

TOTAL TAXES DUE

\$2,912.86

Apply For Third Party Notification By: 12/15/2014

2,941.99

2,971.12

CHECK BOX [] AND RETURN ENTIRE BILL FOR RECEIPT

2014 TOWN & COUNTY TAXES RECEIVER'S STUB

Total Due

Pay By: 01/31/2014 02/28/2014

03/31/2014

0.00 2,912.86 29.13 2,912.86 2,912.86 58.26

Bill No. 044200

000239 14.003-1-32

Bank Code 2,912.86

TOTAL TAXES DUE

\$2,912.86

Cook Howard Cook Christine 10561 Maple Grove Rd Delevan, ÑY 14042

Town of:

School:

Property Address:



* For Fiscal Year 01/01/2014 to 12/31/2014

* Warrant Date 12/11/2013

Bill No. Sequence No.

Page No.

000240

215 1 of 1

MAKE CHECKS PAYABLE TO:

Freedom Tax Collector 1188 Eagle Street POB 89

716-492-0961 ext 1

Sandusky, NY 14133

TO PAY IN PERSON

1188 Eagle St Mon 9:00AM-1PM

Wed 1-4PM (Jan only)

Thurs 1-4PM (Jan only) & 6-9PM

Fri 9:00AM-1PM Sat 9:00AM - Noon

Cook Ronald H Cook Margaret M 77 Montebleu Dr Getzville, NY 14068 SWIS S/B/L ADDRESS & LEGAL DESCRIPTION & CK DIGIT

23.002-1-5.2 044200 Address: B&S Rd Town of: Freedom Cuba-Rush Cent School:

NYS Tax & Finance School District Code:

36,700

100.00

36,700

322 - Rural vac>10 Roll Sect. 1

Parcel Acreage: 43.70 1506

Account No.

Bank Code

Estimated State Aid:

CNTY 19,991,024

TOWN 101,000

PROPERTY TAXPAYER'S BILL OF RIGHTS

The Total Assessed Value of this property is:

The Uniform Percentage of Value used to establish assessments in your municipality was: The assessor estimates the Full Market Value of this property as of July 1, 2012 was:

If you feel your assessment is too high, you have the right to seek a reduction in the future. For further information, please talk to your assessor or go to www.cattco.org/real_property. Please note that the period for filing complaints

on the above assessment has passed.

Value Tax Purpose Full Value Estimate Value Exemption Exemption Tax Purpose Full Value Estimate

PROPERTY TAXES Taxing Purpose	Total Tax Levy	% Change From Prior Year	Taxable Assessed Value or Units	Rates per \$1000 or per Unit	Tax Amount	
Tuning Tun pose		11101 1001		or per cane	- WILL T. LING WILL	
County Tax - 2014	974,852	6.0	36,700.00	8.311893	305.05	
Medicaid	572,071	-1.1	36,700.00	4.877657	179.01	
Town Tax - 2014	470,669	0.5	36,700.00	4.008312	147.11	
Famersville Fire TOTA	L 20,463	15.3	36,700.00	1.016363	37.30	
If 65 or over, and this is your primary residence, you may be						
eligible for a Sr. Citizen exem	ption. You must apply by 3/1.					
For more information, call you	r assessor at 716/492-0961					

PENALTY SCHEDULE	Penalty/Interest	Amount	Total Due	TOTAL TAXES DUE
Due By: 01/31/2014	0.00	668.47	668.47	IOIAL IAXES DUE
02/28/2014	6.68	668.47	675.15	
03/31/2014	13 37	668 47	681.84	

\$668.47

Apply For Third Party Notification By: 12/15/2014

CHECK BOX [] AND RETURN ENTIRE BILL FOR RECEIPT

RECEIVER'S STUB Freedom Town of: Pay By: 01/31/2014 0.00 668.47 School: Cuba-Rush Cent 02/28/2014 6.68 668.47 Property Address: B&S Rd

Cook Ronald H Cook Margaret M 77 Montebleu Dr Getzville, NY 14068

Bill No. 000240 2014 TOWN & COUNTY TAXES 044200 23.002-1-5.2 **Bank Code** 668.47 675.15 TOTAL TAXES DUE 03/31/2014 668.47 681.84 13.37 \$668.47



* For Fiscal Year 01/01/2014 to 12/31/2014

* Warrant Date 12/11/2013

Bill No. Sequence No.

000241 216

Page No.

1 of 1

MAKE CHECKS PAYABLE TO:

Freedom Tax Collector 1188 Eagle Street POB 89 Sandusky, NY 14133

716-492-0961 ext 1

TO PAY IN PERSON

1188 Eagle St Mon 9:00AM-1PM

Wed 1-4PM (Jan only)

Thurs 1-4PM (Jan only) & 6-9PM Fri 9:00AM-1PM

Sat 9:00AM - Noon

Cook Susan

2451 California Hill Rd Delevan, NY 14042-9646

SWIS S/B/L ADDRESS & LEGAL DESCRIPTION & CK DIGIT

13.002-1-24.13 044200

Address: 2451 California Hill Rd

Town of: Freedom

School: Yorkshire/pioneer

NYS Tax & Finance School District Code:

210 - 1 Family Res Roll Sect. 1

1.65

Parcel Acreage:

Account No.

Bank Code

CNTY 19,991,024 **Estimated State Aid:** 66,000

100.00

66,000

TOWN 101,000

PROPERTY TAXPAYER'S BILL OF RIGHTS

The Total Assessed Value of this property is:

For more information, call your assessor at 716/492-0961

The Uniform Percentage of Value used to establish assessments in your municipality was:

The assessor estimates the Full Market Value of this property as of July 1, 2012 was:

If you feel your assessment is too high, you have the right to seek a reduction in the future. For further information, please talk to your assessor or go to www.cattco.org/real_property. Please note that the period for filing complaints on the above assessment has passed.

Value Tax Purpose Full Value Estimate Value Exemption Exemption Tax Purpose Full Value Estimate

PROPERTY TAX Taxing Purpose	<u>ES</u>	Total Tax Levy	% Change From <u>Prior Year</u>	Taxable Assessed Value or Units	Rates per \$1000 or per Unit	Tax Amount
County Tax - 2014		974,852	6.0	66,000.00	8.311893	548.58
Medicaid		572,071	-1.1	66,000.00	4.877657	321.93
Town Tax - 2014		470,669	0.5	66,000.00	4.008312	264.55
Delevan Fire	TOTAL	9,000	0.0	66,000.00	.386094	25.48
If 65 or over, and this is your primary residence, you may be						
eligible for a Sr. Cit	izen exemption.	You must apply by 3/1.				

Property description(s): 29 06 04

PENALTY SCHEDULE	Penaity/Interest	<u>Amount</u>	Total Due
Due By: 01/31/2014	0.00	1,160.54	1,160.54
02/28/2014	11.61	1,160.54	1,172.15
03/31/2014	23.21	1,160.54	1,183.75

TOTAL TAXES DUE

\$1,160.54

Apply For Third Party Notification By: 12/15/2014

CHECK BOX [] AND RETURN ENTIRE BILL FOR RECEIPT

Bill No. 000241 2014 TOWN & COUNTY TAXES 044200 13.002-1-24.13 RECEIVER'S STUB Town of: Freedom Pay By: 01/31/2014 **Bank Code** 0.00 1.160.54 1.160.54 School: Yorkshire/pioneer 02/28/2014 11.61 1,160.54 1,172.15 Property Address: 2451 California Hill Rd TOTAL TAXES DUE 1,160.54 03/31/2014 1,183.75 23.21 \$1,160.54

Cook Susan

2451 California Hill Rd Delevan, NY 14042-9646



* For Fiscal Year 01/01/2014 to 12/31/2014

* Warrant Date 12/11/2013

Bill No. Sequence No.

000242

Page No. 1 of 1

217

MAKE CHECKS PAYABLE TO:

Freedom Tax Collector 1188 Eagle Street POB 89 Sandusky, NY 14133

716-492-0961 ext 1

TO PAY IN PERSON

1188 Eagle St Mon 9:00AM-1PM

Wed 1-4PM (Jan only)

Thurs 1-4PM (Jan only) & 6-9PM

Fri 9:00AM-1PM Sat 9:00AM - Noon

Cooney Peter B 10987 Galen Hill Rd Freedom, NY 14065

SWIS S/B/L ADDRESS & LEGAL DESCRIPTION & CK DIGIT

14.003-1-7 044200

Address: 10997 Galen Hill Rd

Town of: Freedom

School: Yorkshire/pioneer

NYS Tax & Finance School District Code:

280 - Res Multiple Roll Sect. 1

Parcel Acreage: 151.86

Account No. 0139

Bank Code

CNTY 19,991,024 **Estimated State Aid:** 231.000

100.00

231.000

TOWN 101,000

PROPERTY TAXPAYER'S BILL OF RIGHTS The Total Assessed Value of this property is:

The Uniform Percentage of Value used to establish assessments in your municipality was: The assessor estimates the Full Market Value of this property as of July 1, 2012 was:

If you feel your assessment is too high, you have the right to seek a reduction in the future. For further information, please talk to your assessor or go to www.cattco.org/real_property. Please note that the period for filing complaints

on the above assessment has passed.

For more information, call your assessor at 716/492-0961

Value Tax Purpose Full Value Estimate Value Exemption Exemption Tax Purpose Full Value Estimate

PROPERTY TAXES		% Change From	Taxable Assessed Value or Units	Rates per \$1000			
Taxing Purpose	Total Tax Levy	Prior Year		or per Unit	Tax Amount		
County Tax - 2014	974,852	6.0	231,000.00	8.311893	1,920.05		
Medicaid	572,071	-1.1	231,000.00	4.877657	1,126.74		
Town Tax - 2014	470,669	0.5	231,000.00	4.008312	925.92		
Famersville Fire TOTAL	20,463	15.3	231,000.00	1.016363	234.78		
If 65 or over, and this is your primary residence, you may be							
eligible for a Sr. Citizen exemption. You must apply by 3/1.							

Property description(s): 28 06 03

PENALTY SCHEDULE	Penalty/Interest	<u>Amount</u>	Total Due
Due By: 01/31/2014	0.00	4,207.49	4,207.49
02/28/2014	42.07	4,207.49	4,249.56
03/31/2014	84.15	4,207.49	4,291.64

TOTAL TAXES DUE

\$4,207.49

Apply For Third Party Notification By: 12/15/2014

CHECK BOX [] AND RETURN ENTIRE BILL FOR RECEIPT

Bill No. 2014 TOWN & COUNTY TAXES 000242 044200 RECEIVER'S STUB 14.003-1-7 Town of: Freedom Pay By: 01/31/2014 **Bank Code** 0.00 4,207,49 4,207,49 School: Yorkshire/pioneer 02/28/2014 42.07 4,207.49 4,249.56 Property Address: 10997 Galen Hill Rd TOTAL TAXES DUE 03/31/2014 84.15 4,207.49 4,291.64 \$4,207.49

Cooney Peter B 10987 Galen Hill Rd Freedom, NY 14065



* For Fiscal Year 01/01/2014 to 12/31/2014

* Warrant Date 12/11/2013

Bill No. Sequence No.

000243

Page No.

218 1 of 1

MAKE CHECKS PAYABLE TO:

Freedom Tax Collector 1188 Eagle Street POB 89 Sandusky, NY 14133

716-492-0961 ext 1

TO PAY IN PERSON

1188 Eagle St Mon 9:00AM-1PM Wed 1-4PM (Jan only)

Thurs 1-4PM (Jan only) & 6-9PM

Fri 9:00AM-1PM Sat 9:00AM - Noon

Copeland David Copeland Robin 23 Glenwood Dr Arcade, NY 14009

SWIS S/B/L ADDRESS & LEGAL DESCRIPTION & CK DIGIT

13.002-1-27.7 044200 Address: Cheney Rd Town of: Freedom

School: Yorkshire/pioneer NYS Tax & Finance School District Code:

314 - Rural vac<10 Roll Sect. 1

9,500

9,500

100.00

Parcel Acreage: 1.88 Account No.

Bank Code

Estimated State Aid:

CNTY 19,991,024

TOWN 101,000

PROPERTY TAXPAYER'S BILL OF RIGHTS

The Total Assessed Value of this property is:

The Uniform Percentage of Value used to establish assessments in your municipality was: The assessor estimates the Full Market Value of this property as of July 1, 2012 was:

If you feel your assessment is too high, you have the right to seek a reduction in the future. For further information, please talk to your assessor or go to www.cattco.org/real_property. Please note that the period for filing complaints

on the above assessment has passed.

For more information, call your assessor at 716/492-0961

Value Tax Purpose Full Value Estimate Value Exemption Exemption Tax Purpose Full Value Estimate

PROPERTY TAX Taxing Purpose	<u>ES</u>	Total Tax Levy	% Change From <u>Prior Year</u>	Taxable Assessed Value or Units	Rates per \$1000 or per Unit	Tax Amount	
County Tax - 2014		974,852	6.0	9,500.00	8.311893	78.96	
Medicaid		572,071	-1.1	9,500.00	4.877657	46.34	
Town Tax - 2014		470,669	0.5	9,500.00	4.008312	38.08	
Arcade Fire	TOTAL	51,819	8.6	9,500.00	.610259	5.80	
If 65 or over, and this is your primary residence, you may be							
eligible for a Sr. Citizen exemption. You must apply by 3/1.							

Property description(s): 14 06 04

Penalty/Interest	Amount	<u> 1 otai Due</u>
0.00	169.18	169.18
1.69	169.18	170.87
3.38	169.18	172.56
	0.00 1.69	0.00 169.18 1.69 169.18

TOTAL TAXES DUE

\$169.18

Apply For Third Party Notification By: 12/15/2014

CHECK BOX [] AND RETURN ENTIRE BILL FOR RECEIPT

Bill No. 2014 TOWN & COUNTY TAXES 000243 044200 13.002-1-27.7 RECEIVER'S STUB Town of: Freedom Pay By: 01/31/2014 Bank Code 0.00 169.18 169.18 School: Yorkshire/pioneer 02/28/2014 1.69 169.18 170.87 Property Address: TOTAL TAXES DUE Cheney Rd 03/31/2014 169.18 172.56 3.38 \$169.18

Copeland David Copeland Robin 23 Glenwood Dr Arcade, NY 14009



* For Fiscal Year 01/01/2014 to 12/31/2014

* Warrant Date 12/11/2013

Bill No. Sequence No.

000245 219

Page No.

219 1 of 1

MAKE CHECKS PAYABLE TO:

Freedom Tax Collector 1188 Eagle Street POB 89 Sandusky, NY 14133

716-492-0961 ext 1

TO PAY IN PERSON

1188 Eagle St Mon 9:00AM-1PM Wed 1-4PM (Jan only)

Thurs 1-4PM (Jan only) & 6-9PM

Fri 9:00AM-1PM Sat 9:00AM - Noon

Corwin Matthew Corwin Charlene 931 Eagle St Arcade, NY 14009

SWIS S/B/L ADDRESS & LEGAL DESCRIPTION & CK DIGIT

044200 6.003-5-7.5 Address: 931 Eagle St **Town of:** Freedom

School: Yorkshire/pioneer

NYS Tax & Finance School District Code:

240 - Rural res Roll Sect. 1
Parcel Acreage: 26.65

Account No. 1554

Account No. 133

Bank Code

Estimated State Aid: CNTY 19,991,024

148,600

TOWN 101,000

PROPERTY TAXPAYER'S BILL OF RIGHTS

The Total Assessed Value of this property is:

The **Uniform Percentage of Value** used to establish assessments in your municipality was: 100.00

The assessor estimates the **Full Market Value** of this property **as of July 1, 2012 was:** 148,600

If you feel your assessment is too high, you have the right to seek a reduction in the future. For further information, please talk to your assessor or go to www.cattco.org/real_property. Please note that the period for filing complaints

on the above assessment has passed.

For more information, call your assessor at 716/492-0961

<u>Exemption</u> <u>Value Tax Purpose</u> <u>Full Value Estimate</u> <u>Exemption</u> <u>Value Tax Purpose</u> <u>Full Value Estimate</u>

PROPERTY TAX Taxing Purpose	<u>ES</u>	Total Tax Levy	% Change From <u>Prior Year</u>	Taxable Assessed Value or Units	Rates per \$1000 or per Unit	Tax Amount	
County Tax - 2014		974,852	6.0	148,600.00	8.311893	1,235.15	
Medicaid		572,071	-1.1	148,600.00	4.877657	724.82	
Town Tax - 2014		470,669	0.5	148,600.00	4.008312	595.64	
Arcade Fire	TOTAL	51,819	8.6	148,600.00	.610259	90.68	
If 65 or over, and the	his is your prima	ry residence, you may be					
eligible for a Sr. Citizen exemption. You must apply by 3/1.							

Property description(s): 31 06 03

Penaity/Interest	Amount	<u> 1 otai Due</u>
0.00	2,646.29	2,646.29
26.46	2,646.29	2,672.75
52.93	2,646.29	2,699.22
	0.00 26.46	0.00 2,646.29 26.46 2,646.29

TOTAL TAXES DUE

\$2,646.29

Apply For Third Party Notification By: 12/15/2014

Taxes paid by _____CA CI

CHECK BOX [] AND RETURN ENTIRE BILL FOR RECEIPT

Bill No. 000245 2014 TOWN & COUNTY TAXES 044200 RECEIVER'S STUB 6.003-5-7.5 Town of: Freedom Pay By: 01/31/2014 **Bank Code** 0.00 2,646,29 2,646.29 School: Yorkshire/pioneer 02/28/2014 26.46 2,646.29 2,672.75 Property Address: TOTAL TAXES DUE 931 Eagle St 03/31/2014 52.93 2,646.29 2,699.22 \$2,646.29

Corwin Matthew Corwin Charlene 931 Eagle St Arcade, NY 14009



* For Fiscal Year 01/01/2014 to 12/31/2014

* Warrant Date 12/11/2013

Bill No. Sequence No. Page No.

000246

220 1 of 1

MAKE CHECKS PAYABLE TO:

Freedom Tax Collector 1188 Eagle Street POB 89 Sandusky, NY 14133

716-492-0961 ext 1

TO PAY IN PERSON

1188 Eagle St Mon 9:00AM-1PM

Wed 1-4PM (Jan only) Thurs 1-4PM (Jan only) & 6-9PM

Fri 9:00AM-1PM

Sat 9:00AM - Noon

Cottrill William P., as Trus The Crystal Lake Trust 216 Noth St Daytona, FL 32114

SWIS S/B/L ADDRESS & LEGAL DESCRIPTION & CK DIGIT

14.019-1-6 044200

Address: 10652 Crystal Lake Rd

Town of: Freedom

School: Yorkshire/pioneer

NYS Tax & Finance School District Code:

65,000

260 - Seasonal res Roll Sect. 1

Parcel Dimensions: 116.00 X 185.00

Account No. 0221

Bank Code

Estimated State Aid:

CNTY 19,991,024

TOWN 101,000

PROPERTY TAXPAYER'S BILL OF RIGHTS

The Total Assessed Value of this property is:

The Uniform Percentage of Value used to establish assessments in your municipality was: 100.00 The assessor estimates the Full Market Value of this property as of July 1, 2012 was: 65,000

If you feel your assessment is too high, you have the right to seek a reduction in the future. For further information, please talk to your assessor or go to www.cattco.org/real_property. Please note that the period for filing complaints

on the above assessment has passed.

Exemption	Value	Tax Purpose	Full Value Estimate	Exemption	Value	Tax Purpose	Full Value Estimate
Exchiption	v arac	Tax Turpose	I dil Valde Estillate	Excliption	v aruc	Tax Turpose	Tull value Estillate

PROPERTY TAXES Taxing Purpose	<u> </u>	Total Tax Levy	% Change From Prior Year	Taxable Assessed Value or Units	Rates per \$1000 or per Unit	Tax Amount
Taxing I ut pose		Total Tax Levy	11101 1 Cal		or per Cint	1 ax Amount
County Tax - 2014		974,852	6.0	65,000.00	8.311893	540.27
Medicaid		572,071	-1.1	65,000.00	4.877657	317.05
Town Tax - 2014		470,669	0.5	65,000.00	4.008312	260.54
Famersville Fire	TOTAL	20,463	15.3	65,000.00	1.016363	66.06
If 65 or over, and this is your primary residence, you may be						
eligible for a Sr. Citizen exemption. You must apply by 3/1.						
For more information	, call your asso	essor at 716/492-0961				

Property description(s): 18 06 03

	Amount	<u> 10tai Due</u>	
0.00	1,183.92	1,183.92	T
11.84	1,183.92	1,195.76	
23.68	1,183.92	1,207.60	
	11.84	0.00 1,183.92 11.84 1,183.92	0.00 1,183.92 1,183.92 11.84 1,183.92 1,195.76

TOTAL TAXES DUE

\$1,183.92

Apply For Third Party Notification By: 12/15/2014

CHECK BOX [] AND RETURN ENTIRE BILL FOR RECEIPT

Bill No. 000246 2014 TOWN & COUNTY TAXES 044200 RECEIVER'S STUB 14.019-1-6 Town of: Freedom Pay By: 01/31/2014 **Bank Code** 0.00 1.183.92 1.183.92 School: Yorkshire/pioneer 02/28/2014 11.84 1,183.92 1,195.76 Property Address: TOTAL TAXES DUE 10652 Crystal Lake Rd 03/31/2014 1,183.92 1,207.60 23.68 \$1,183.92

Cottrill William P., as Trus The Crystal Lake Trust 216 Noth St Daytona, FL 32114



* For Fiscal Year 01/01/2014 to 12/31/2014

* Warrant Date 12/11/2013

Bill No. Sequence No.

000247

Page No.

221 1 of 1

MAKE CHECKS PAYABLE TO:

Freedom Tax Collector 1188 Eagle Street POB 89 Sandusky, NY 14133

716-492-0961 ext 1

TO PAY IN PERSON

1188 Eagle St Mon 9:00AM-1PM Wed 1-4PM (Jan only)

Thurs 1-4PM (Jan only) & 6-9PM

Fri 9:00AM-1PM Sat 9:00AM - Noon

Covert Phillip L Sr. Covert Barbara 1700 Siloam Rd Delevan, NY 14042

SWIS S/B/L ADDRESS & LEGAL DESCRIPTION & CK DIGIT

22.002-3-6.2 044200 Address: 1700 Siloam Rd Town of: Freedom

Yorkshire/pioneer School:

NYS Tax & Finance School District Code:

210 - 1 Family Res Roll Sect. 1 Parcel Acreage: 8.05

Account No.

Bank Code

Estimated State Aid:

CNTY 19,991,024

TOWN 101,000 110,600

The Total Assessed Value of this property is: The Uniform Percentage of Value used to establish assessments in your municipality was: 100.00 The assessor estimates the Full Market Value of this property as of July 1, 2012 was: 110,600

If you feel your assessment is too high, you have the right to seek a reduction in the future. For further information, please talk to your assessor or go to www.cattco.org/real_property. Please note that the period for filing complaints on the above assessment has passed.

PROPERTY TAXPAYER'S BILL OF RIGHTS

on the above asses	ssincin na	s passeu.					
Exemption	Value	Tax Purpose	Full Value Estimate	Exemption	Value	Tax Purpose	Full Value Estimate

PROPERTY TAXE Taxing Purpose	<u>S</u>	Total Tax Levy	% Change From Prior Year	Taxable Assessed Value or Units	Rates per \$1000 or per Unit	Tax Amount	
Gt T 2014		074.952		110,000,00	<u> </u>	010.20	
County Tax - 2014		974,852	6.0	110,600.00	8.311893	919.30	
Medicaid		572,071	-1.1	110,600.00	4.877657	539.47	
Town Tax - 2014		470,669	0.5	110,600.00	4.008312	443.32	
School Relevy						781.56	
Famersville Fire	TOTAL	20,463	15.3	110,600.00	1.016363	112.41	
If 65 or over, and this is your primary residence, you may be							
eligible for a Sr. Citizen exemption. You must apply by 3/1.							
For more information	n, call your asse	essor at 716/492-0961					

Property description(s): 01 06 04

PENALTY SCHEDULE	Penalty/Interest	Amount	Total Due
Due By: 01/31/2014	0.00	2,796.06	2,796.06
02/28/2014	27.96	2,796.06	2,824.02
03/31/2014	55.92	2,796.06	2,851.98

TOTAL TAXES DUE

\$2,796.06

Apply For Third Party Notification By: 12/15/2014

CHECK BOX [] AND RETURN ENTIRE BILL FOR RECEIPT

Bill No. 000247 2014 TOWN & COUNTY TAXES 044200 22.002-3-6.2 RECEIVER'S STUB Town of: Freedom 2,796.06 Bank Code Pay By: 01/31/2014 0.00 2,796.06 School: Yorkshire/pioneer 02/28/2014 27.96 2,796.06 2,824.02 Property Address: 1700 Siloam Rd TOTAL TAXES DUE 03/31/2014 55.92 2,796.06 2,851.98 \$2,796.06

Covert Phillip L Sr. Covert Barbara 1700 Siloam Rd Delevan, NY 14042



* For Fiscal Year 01/01/2014 to 12/31/2014

* Warrant Date 12/11/2013

Bill No. Sequence No. Page No.

000248

222 1 of 1

MAKE CHECKS PAYABLE TO:

Freedom Tax Collector 1188 Eagle Street POB 89 Sandusky, NY 14133

716-492-0961 ext 1

TO PAY IN PERSON

1188 Eagle St Mon 9:00AM-1PM

Wed 1-4PM (Jan only)

Thurs 1-4PM (Jan only) & 6-9PM

Fri 9:00AM-1PM

Sat 9:00AM - Noon

Covert Willard Covert Patricia

SWIS S/B/L ADDRESS & LEGAL DESCRIPTION & CK DIGIT

6.003-1-31 044200

Address: 11779 Rte 98 Town of: Freedom

School: Yorkshire/pioneer

NYS Tax & Finance School District Code:

240 - Rural res Roll Sect. 1

16.55

Parcel Acreage:

Account No. 0142

Bank Code

CNTY 19,991,024 **Estimated State Aid:**

113,400

100.00

113,400

TOWN 101,000

PROPERTY TAXPAYER'S BILL OF RIGHTS

11779 Rte 98

Freedom, NY 14065

The Total Assessed Value of this property is:

The Uniform Percentage of Value used to establish assessments in your municipality was:

The assessor estimates the Full Market Value of this property as of July 1, 2012 was:

If you feel your assessment is too high, you have the right to seek a reduction in the future. For further information, please talk to your assessor or go to www.cattco.org/real_property. Please note that the period for filing complaints on the above assessment has passed.

Exemption	<u>Value</u> <u>Tax Purpose</u>	Full Value Estimate	<u>Exemption</u>	<u>Value</u> <u>Tax Purpose</u>	Full Value Estimate
Aged C/t	51,030 COUNTY	51,030	Aged C/t	51,030 TOWN	51,030

PROPERTY TAX Taxing Purpose	<u>ES</u>	Total Tax Levy	% Change From Prior Year	Taxable Assessed Value or Units	Rates per \$1000 or per Unit	Tax Amount
Tuning Tun pose		Total Tail Devi	11101 1011		or per cine	
County Tax - 2014		974,852	6.0	62,370.00	8.311893	518.41
Medicaid		572,071	-1.1	62,370.00	4.877657	304.22
Town Tax - 2014		470,669	0.5	62,370.00	4.008312	250.00
Arcade Fire	TOTAL	51,819	8.6	113,400.00	.610259	69.20
If 65 or over, and this is your primary residence, you may be						
eligible for a Sr. Citizen exemption. You must apply by 3/1.						
For more information, call your assessor at 716/492-0961						

Property description(s): 07 06 04

Penaity/Interest	Amount	<u> 1 otal Due</u>
0.00	1,141.83	1,141.83
11.42	1,141.83	1,153.25
22.84	1,141.83	1,164.67
	0.00 11.42	0.00 1,141.83 11.42 1,141.83

TOTAL TAXES DUE


\$1,141.83

Apply For Third Party Notification By: 12/15/2014

CHECK BOX [] AND RETURN ENTIRE BILL FOR RECEIPT

Bill No. 000248 2014 TOWN & COUNTY TAXES RECEIVER'S STUB 044200 6.003-1-31 Town of: Freedom Pay By: 01/31/2014 **Bank Code** 0.00 1.141.83 1.141.83 School: Yorkshire/pioneer 02/28/2014 11.42 1,141.83 1,153.25 Property Address: 11779 Rte 98 TOTAL TAXES DUE 03/31/2014 22.84 1,141.83 1,164.67 \$1,141.83

Covert Willard Covert Patricia 11779 Rte 98 Freedom, NY 14065



* For Fiscal Year 01/01/2014 to 12/31/2014

* Warrant Date 12/11/2013

Bill No. Sequence No.

000249

Page No.

223 1 of 1

MAKE CHECKS PAYABLE TO:

Freedom Tax Collector 1188 Eagle Street POB 89 Sandusky, NY 14133

716-492-0961 ext 1

TO PAY IN PERSON

1188 Eagle St Mon 9:00AM-1PM

Wed 1-4PM (Jan only)

Thurs 1-4PM (Jan only) & 6-9PM

Fri 9:00AM-1PM

Sat 9:00AM - Noon

Crabb Oil And Propane Inc. 2440 Sheridan Dr Šte 301 Tonawanda, NY 14151-0268

SWIS S/B/L ADDRESS & LEGAL DESCRIPTION & CK DIGIT

5.004-1-15.7 044200 Address: 11951 Rte 98 Town of: Freedom

School: Yorkshire/pioneer

NYS Tax & Finance School District Code:

147,200

100.00

147,200

441 - Fuel Store&D Roll Sect. 1 2.67

Parcel Acreage:

Account No.

Bank Code

Estimated State Aid:

CNTY 19,991,024

TOWN 101,000

PROPERTY TAXPAYER'S BILL OF RIGHTS

The Total Assessed Value of this property is:

For more information, call your assessor at 716/492-0961

The Uniform Percentage of Value used to establish assessments in your municipality was:

The assessor estimates the Full Market Value of this property as of July 1, 2012 was:

If you feel your assessment is too high, you have the right to seek a reduction in the future. For further information, please talk to your assessor or go to www.cattco.org/real_property. Please note that the period for filing complaints on the above assessment has passed.

Value Tax Purpose Full Value Estimate Value Exemption Exemption Tax Purpose Full Value Estimate

PROPERTY TAX Taxing Purpose	ŒS	Total Tax Levy	% Change From Prior Year	Taxable Assessed Value or Units	Rates per \$1000 or per Unit	Tax Amount
County Tax - 2014		974,852	6.0	147,200.00	8.311893	1,223.51
Medicaid		572,071	-1.1	147,200.00	4.877657	717.99
Town Tax - 2014		470,669	0.5	147,200.00	4.008312	590.02
Arcade Fire	TOTAL	51,819	8.6	147,200.00	.610259	89.83
If 65 or over, and this is your primary residence, you may be						
eligible for a Sr. Ci	tizen exemption.	You must apply by 3/1.				

Property description(s): 08/16 06 04

Penalty/Interest	Amount	<u> 1 otai Due</u>
0.00	2,621.35	2,621.35
26.21	2,621.35	2,647.56
52.43	2,621.35	2,673.78
	0.00 26.21	0.00 2,621.35 26.21 2,621.35

TOTAL TAXES DUE

\$2,621.35

Apply For Third Party Notification By: 12/15/2014

CHECK BOX [] AND RETURN ENTIRE BILL FOR RECEIPT

Bill No. 000249 2014 TOWN & COUNTY TAXES 044200 5.004-1-15.7 RECEIVER'S STUB Town of: Freedom Pay By: 01/31/2014 **Bank Code** 0.00 2,621.35 2,621.35 School: Yorkshire/pioneer 02/28/2014 26.21 2,621.35 2,647.56 Property Address: 11951 Rte 98 TOTAL TAXES DUE 03/31/2014 2,621.35 2,673.78 52.43 \$2,621.35

Crabb Oil And Propane Inc. 2440 Sheridan Dr Ste 301 Tonawanda, NY 14151-0268



* For Fiscal Year 01/01/2014 to 12/31/2014

* Warrant Date 12/11/2013

Bill No. Sequence No.

1.65

000250

Page No.

224 1 of 1

MAKE CHECKS PAYABLE TO:

Freedom Tax Collector 1188 Eagle Street POB 89 Sandusky, NY 14133

716-492-0961 ext 1

TO PAY IN PERSON

1188 Eagle St Mon 9:00AM-1PM Wed 1-4PM (Jan only)

Thurs 1-4PM (Jan only) & 6-9PM

Fri 9:00AM-1PM Sat 9:00AM - Noon

Crane Frederick Jr Crane Tracy 11332 Route 98 Freedom, NY 14065

SWIS S/B/L ADDRESS & LEGAL DESCRIPTION & CK DIGIT

14.001-3-1.3 044200 Address: 11332 Rte 98 Town of: Freedom

Yorkshire/pioneer School:

NYS Tax & Finance School District Code:

82,000

100.00

82,000

210 - 1 Family Res Roll Sect. 1

Parcel Acreage: Account No.

Bank Code

Estimated State Aid:

CNTY 19,991,024

TOWN 101,000

PROPERTY TAXPAYER'S BILL OF RIGHTS

The Total Assessed Value of this property is:

The Uniform Percentage of Value used to establish assessments in your municipality was: The assessor estimates the Full Market Value of this property as of July 1, 2012 was:

If you feel your assessment is too high, you have the right to seek a reduction in the future. For further information, please talk to your assessor or go to www.cattco.org/real_property. Please note that the period for filing complaints

on the above assessment has passed.

Exemption	<u>Value</u>	Tax Purpose	Full Value Estimate	Exemption	Value	Tax Purpose	Full Value Estimate
------------------	--------------	-------------	---------------------	------------------	-------	-------------	---------------------

PROPERTY TAX	<u>ES</u>		% Change From	Taxable Assessed Value or Units	Rates per \$1000	
Taxing Purpose		Total Tax Levy	Prior Year	Tunuse Tablessed Value of Chills	or per Unit	Tax Amount
County Tax - 2014		974,852	6.0	82,000.00	8.311893	681.58
Medicaid		572,071	-1.1	82,000.00	4.877657	399.97
Town Tax - 2014		470,669	0.5	82,000.00	4.008312	328.68
School Relevy						795.76
Arcade Fire	TOTAL	51,819	8.6	82,000.00	.610259	50.04
If 65 or over, and this is your primary residence, you may be						
eligible for a Sr. Citizen exemption. You must apply by 3/1.						
For more information, call your assessor at 716/492-0961						

Property description(s): 37 06 03

Penaity/Interest	Amount	<u> 1 otai Due</u>
0.00	2,256.03	2,256.03
22.56	2,256.03	2,278.59
45.12	2,256.03	2,301.15
	0.00 22.56	0.00 2,256.03 22.56 2,256.03

TOTAL TAXES DUE

\$2,256.03

Apply For Third Party Notification By: 12/15/2014

CHECK BOX [] AND RETURN ENTIRE BILL FOR RECEIPT

Bill No. 2014 TOWN & COUNTY TAXES 000250 044200 14.001-3-1.3 RECEIVER'S STUB Town of: Freedom Pay By: 01/31/2014 **Bank Code** 0.00 2,256.03 2,256.03 School: Yorkshire/pioneer 02/28/2014 22.56 2,256.03 2,278.59 Property Address: 11332 Rte 98 TOTAL TAXES DUE 03/31/2014 45.12 2,256.03 2,301.15 \$2,256.03

Crane Frederick Jr Crane Tracy 11332 Route 98 Freedom, NY 14065



* For Fiscal Year 01/01/2014 to 12/31/2014

* Warrant Date 12/11/2013

Bill No. Sequence No.

000251

Page No.

225 1 of 1

MAKE CHECKS PAYABLE TO:

Freedom Tax Collector 1188 Eagle Street POB 89 Sandusky, NY 14133

716-492-0961 ext 1

TO PAY IN PERSON

1188 Eagle St Mon 9:00AM-1PM Wed 1-4PM (Jan only)

Thurs 1-4PM (Jan only) & 6-9PM

Fri 9:00AM-1PM Sat 9:00AM - Noon

Crown Castle USA Inc Powell Kevin

Property Tax Dept 4017 Washington Rd

PO Box 353

McMurray, PA 15317

SWIS S/B/L ADDRESS & LEGAL DESCRIPTION & CK DIGIT

5.004-1-29./3 044200 Address: Bixby Hill Rd

Town of: Freedom

School: Yorkshire/pioneer

NYS Tax & Finance School District Code:

146,500

100.00

146,500

312 - Vac w/imprv Roll Sect. 1 Parcel Acreage: 5.00

Account No.

Bank Code

Estimated State Aid:

CNTY 19,991,024

TOWN 101,000

PROPERTY TAXPAYER'S BILL OF RIGHTS

The Total Assessed Value of this property is:

The Uniform Percentage of Value used to establish assessments in your municipality was:

The assessor estimates the Full Market Value of this property as of July 1, 2012 was:

If you feel your assessment is too high, you have the right to seek a reduction in the future. For further information, please talk to your assessor or go to www.cattco.org/real_property. Please note that the period for filing complaints

on the above assessment has passed.

For more information, call your assessor at 716/492-0961

Value Tax Purpose Full Value Estimate Value Exemption Exemption Tax Purpose Full Value Estimate

PROPERTY TAXE Taxing Purpose	<u>s</u>	Total Tax Levy	% Change From Prior Year	Taxable Assessed Value or Units	Rates per \$1000 or per Unit	Tax Amount
County Tax - 2014		974.852	6.0	146,500.00	8.311893	1,217.69
•		,	0.0	-,		*
Medicaid		572,071	-1.1	146,500.00	4.877657	714.58
Town Tax - 2014		470,669	0.5	146,500.00	4.008312	587.22
Delevan Fire	TOTAL	9,000	0.0	146,500.00	.386094	56.56
If 65 or over, and this is your primary residence, you may be						
eligible for a Sr. Citizen exemption. You must apply by 3/1.						

PENALTY SCHEDULE		Penalty/Interest	Amount	Total Due	
Due By:	01/31/2014	0.00	2,576.05	2,576.05	
	02/28/2014	25.76	2,576.05	2,601.81	
	03/31/2014	51.52	2,576.05	2,627.57	

TOTAL TAXES DUE

0.00

25.76

51.52

\$2,576.05

CHECK BOX [] AND RETURN ENTIRE BILL FOR RECEIPT

2014 TOWN & COUNTY TAXES RECEIVER'S STUB

Pay By: 01/31/2014

02/28/2014

03/31/2014

2,576.05 2,576.05 2,576.05 2,601.81 2,576.05 2,627.57

Bill No. 000251 044200 5.004-1-29./3

Bank Code

TOTAL TAXES DUE \$2,576.05

Crown Castle USA Inc Powell Kevin Property Tax Dept 4017 Washington Rd PO Box 353 McMurray, PA 15317

Town of:

School:

Property Address:

Freedom

Yorkshire/pioneer

Bixby Hill Rd



Apply For Third Party Notification By: 12/15/2014

* For Fiscal Year 01/01/2014 to 12/31/2014

* Warrant Date 12/11/2013

Bill No. Sequence No.

000252 226

Page No.

1 of 1

MAKE CHECKS PAYABLE TO:

Freedom Tax Collector 1188 Eagle Street POB 89 Sandusky, NY 14133

716-492-0961 ext 1

TO PAY IN PERSON 1188 Eagle St Mon 9:00AM-1PM Wed 1-4PM (Jan only)

Thurs 1-4PM (Jan only) & 6-9PM Fri 9:00AM-1PM Sat 9:00AM - Noon

Crystal Lake Trust William Cottrill P 216 North St

Daytona Beach, FL 32114

SWIS S/B/L ADDRESS & LEGAL DESCRIPTION & CK DIGIT

14.004-1-30 044200 Address: 10633 Rte 98 Town of: Freedom

Yorkshire/pioneer School:

NYS Tax & Finance School District Code: 270 - Mfg housing Roll Sect. 1

Parcel Dimensions: 59.70 X 240.00

Account No.

Bank Code

Estimated State Aid:

CNTY 19,991,024

TOWN 101,000

PROPERTY TAXPAYER'S BILL OF RIGHTS

The Total Assessed Value of this property is: 18,700 The Uniform Percentage of Value used to establish assessments in your municipality was: 100.00 The assessor estimates the Full Market Value of this property as of July 1, 2012 was: 18,700

If you feel your assessment is too high, you have the right to seek a reduction in the future. For further information, please talk to your assessor or go to www.cattco.org/real_property. Please note that the period for filing complaints

on the above assessment has passed.

Value Tax Purpose Full Value Estimate Value Exemption Exemption Tax Purpose Full Value Estimate

PROPERTY TAXES	<u> </u>		% Change From	Taxable Assessed Value or Units	Rates per \$1000	
Taxing Purpose		Total Tax Levy	Prior Year		or per Unit	Tax Amount
County Tax - 2014		974,852	6.0	18,700.00	8.311893	155.43
Medicaid		572,071	-1.1	18,700.00	4.877657	91.21
Town Tax - 2014		470,669	0.5	18,700.00	4.008312	74.96
Famersville Fire	TOTAL	20,463	15.3	18,700.00	1.016363	19.01
If 65 or over, and this is your primary residence, you may be						
eligible for a Sr. Citizen exemption. You must apply by 3/1.						
For more information, call your assessor at 716/492-0961						

Property description(s): 19 06 03

Penaity/Interest	Amount	<u> 1 otai Due</u>
0.00	340.61	340.61
3.41	340.61	344.02
6.81	340.61	347.42
	0.00 3.41	0.00 340.61 3.41 340.61

TOTAL TAXES DUE

\$340.61

Apply For Third Party Notification By: 12/15/2014

CHECK BOX [] AND RETURN ENTIRE BILL FOR RECEIPT

Bill No. 000252 2014 TOWN & COUNTY TAXES 044200 RECEIVER'S STUB 14.004-1-30 Town of: Freedom Pay By: 01/31/2014 **Bank Code** 0.00 340.61 340.61 School: Yorkshire/pioneer 02/28/2014 3.41 340.61 344.02 Property Address: 10633 Rte 98 TOTAL TAXES DUE 03/31/2014 340.61 347.42 6.81 \$340.61

Crystal Lake Trust William Cottrill P 216 North St Daytona Beach, FL 32114



* For Fiscal Year 01/01/2014 to 12/31/2014

* Warrant Date 12/11/2013

Bill No. Sequence No.

000253 227

Page No. 1 of 1

MAKE CHECKS PAYABLE TO:

Freedom Tax Collector 1188 Eagle Street POB 89 Sandusky, NY 14133

716-492-0961 ext 1

TO PAY IN PERSON

1188 Eagle St Mon 9:00AM-1PM Wed 1-4PM (Jan only)

Thurs 1-4PM (Jan only) & 6-9PM Fri 9:00AM-1PM

Sat 9:00AM - Noon

Crystal Lake Trust Cottrill William P 216 North St

Daytona Beach, FL 32114

SWIS S/B/L ADDRESS & LEGAL DESCRIPTION & CK DIGIT

044200 14.019-1-5

Address: 10658 Crystal Lake Rd

Town of: Freedom

School: Yorkshire/pioneer

NYS Tax & Finance School District Code:

43,400

100.00

43,400

260 - Seasonal res Roll Sect. 1 **Parcel Dimensions:** 50.00 X 221.00

Account No.

Bank Code

Estimated State Aid:

CNTY 19,991,024

TOWN 101,000

PROPERTY TAXPAYER'S BILL OF RIGHTS

The Total Assessed Value of this property is:

The Uniform Percentage of Value used to establish assessments in your municipality was: The assessor estimates the Full Market Value of this property as of July 1, 2012 was:

If you feel your assessment is too high, you have the right to seek a reduction in the future. For further information, please talk to your assessor or go to www.cattco.org/real_property. Please note that the period for filing complaints

on the above assessment has passed.

For more information, call your assessor at 716/492-0961

Value Tax Purpose Full Value Estimate Value Exemption Exemption Tax Purpose Full Value Estimate

PROPERTY TAXES		% Change From	Taxable Assessed Value or Units	Rates per \$1000	
Taxing Purpose	Total Tax Levy	Prior Year		or per Unit	Tax Amount
County Tax - 2014	974,852	6.0	43,400.00	8.311893	360.74
Medicaid	572,071	-1.1	43,400.00	4.877657	211.69
Town Tax - 2014	470,669	0.5	43,400.00	4.008312	173.96
Famersville Fire TOTA	AL 20,463	15.3	43,400.00	1.016363	44.11
If 65 or over, and this is your	primary residence, you may be				
eligible for a Sr. Citizen exen	nption. You must apply by 3/1.				

Property description(s): 19 06 03

PENALTY SCHEDULE	Penalty/Interest	Amount	Total Due
Due By: 01/31/2014	0.00	790.50	790.50
02/28/2014	7.91	790.50	798.41
03/31/2014	15.81	790.50	806.31

TOTAL TAXES DUE

\$790.50

Apply For Third Party Notification By: 12/15/2014

CHECK BOX [] AND RETURN ENTIRE BILL FOR RECEIPT

Bill No. 2014 TOWN & COUNTY TAXES 000253 044200 RECEIVER'S STUB 14.019-1-5 Freedom Town of: Pay By: 01/31/2014 **Bank Code** 0.00 790.50 790.50 School: Yorkshire/pioneer 02/28/2014 7.91 790.50 798.41 Property Address: TOTAL TAXES DUE 10658 Crystal Lake Rd 03/31/2014 15.81 790.50 806.31 \$790.50

Crystal Lake Trust Cottrill William P 216 North St Daytona Beach, FL 32114



* For Fiscal Year 01/01/2014 to 12/31/2014

* Warrant Date 12/11/2013

Bill No. Sequence No.

000254 228

Page No.

1 of 1

MAKE CHECKS PAYABLE TO:

Freedom Tax Collector 1188 Eagle Street POB 89 Sandusky, NY 14133

716-492-0961 ext 1

TO PAY IN PERSON

1188 Eagle St Mon 9:00AM-1PM

Wed 1-4PM (Jan only)

Thurs 1-4PM (Jan only) & 6-9PM

Fri 9:00AM-1PM Sat 9:00AM - Noon

Cummings Patrick M Cummings Gail M 10546 Delevan-Elton Rd

Delevan, NY 14042

SWIS S/B/L ADDRESS & LEGAL DESCRIPTION & CK DIGIT

13.004-1-20 044200

Address: 10546 Delevan-Elton Rd

Town of: Freedom

School: Yorkshire/pioneer

NYS Tax & Finance School District Code:

167,200

100.00

167,200

280 - Res Multiple Roll Sect. 1

Parcel Acreage: 7.04

Account No.

Bank Code

CNTY 19,991,024 **Estimated State Aid:**

TOWN 101,000

PROPERTY TAXPAYER'S BILL OF RIGHTS

The Total Assessed Value of this property is:

The Uniform Percentage of Value used to establish assessments in your municipality was:

The assessor estimates the Full Market Value of this property as of July 1, 2012 was:

If you feel your assessment is too high, you have the right to seek a reduction in the future. For further information, please talk to your assessor or go to www.cattco.org/real_property. Please note that the period for filing complaints

on the above assessment has passed.

Value Tax Purpose Full Value Estimate Value Exemption Exemption Tax Purpose Full Value Estimate

PROPERTY TAXE	<u> </u>		% Change From	Taxable Assessed Value or Units	Rates per \$1000	
Taxing Purpose		Total Tax Levy	Prior Year		or per Unit	Tax Amount
County Tax - 2014		974,852	6.0	167,200.00	8.311893	1,389.75
Medicaid		572,071	-1.1	167,200.00	4.877657	815.54
Town Tax - 2014		470,669	0.5	167,200.00	4.008312	670.19
Delevan Fire	TOTAL	9,000	0.0	167,200.00	.386094	64.55
If 65 or over, and thi	s is your prima	ry residence, you may be				
eligible for a Sr. Citi	zen exemption.	You must apply by 3/1.				

Property description(s): 27 06 04 Mobil Home PENALTY SCHEDULE Penalty/Interest Amount

Freedom

Yorkshire/pioneer

10546 Delevan-Elton Rd

For more information, call your assessor at 716/492-0961

Total Due Due By: 01/31/2014 2,940.03 2,940.03 0.00 2.969.43 02/28/2014 2,940.03 29.40 03/31/2014 58.80 2,940.03 2,998.83

TOTAL TAXES DUE

\$2,940.03

Apply For Third Party Notification By: 12/15/2014

CHECK BOX [] AND RETURN ENTIRE BILL FOR RECEIPT

2014 TOWN & COUNTY TAXES

RECEIVER'S STUB

03/31/2014

Pay By: 01/31/2014 0.00 02/28/2014

2,940.03 29.40 2,940.03 58.80 2,940.03 2,940.03 2,969.43 2,998.83

Bill No. 000254 044200 13.004-1-20

Bank Code

TOTAL TAXES DUE

\$2,940.03

Cummings Patrick M Cummings Gail M 10546 Delevan-Elton Rd Delevan, NY 14042

Town of:

School:

Property Address:



* For Fiscal Year 01/01/2014 to 12/31/2014

* Warrant Date 12/11/2013

Bill No. Sequence No.

000255 229

Page No.

229 1 of 1

MAKE CHECKS PAYABLE TO:

Freedom Tax Collector 1188 Eagle Street POB 89 Sandusky, NY 14133

716-492-0961 ext 1

TO PAY IN PERSON

1188 Eagle St Mon 9:00AM-1PM Wed 1-4PM (Jan only)

Thurs 1-4PM (Jan only) & 6-9PM

Fri 9:00AM-1PM Sat 9:00AM - Noon

Cutler Joshua 1349 Cross Rd Freedom, NY 14065

SWIS S/B/L ADDRESS & LEGAL DESCRIPTION & CK DIGIT

 044200
 23.001-1-4.7

 Address:
 1349 Cross Rd

 Town of:
 Freedom

School: Yorkshire/pioneer

NYS Tax & Finance School District Code:

210 - 1 Family Res Roll Sect. 1
Parcel Acreage: 1.90

Account No. 1369

Bank Code

Estimated State Aid: CNTY 19,991,024

61,400

100.00

61,400

TOWN 101,000

PROPERTY TAXPAYER'S BILL OF RIGHTS

The Total Assessed Value of this property is:

The **Uniform Percentage of Value** used to establish assessments in your municipality was:
The assessor estimates the **Full Market Value** of this property **as of July 1, 2012 was:**

If you feel your assessment is too high, you have the right to seek a reduction in the future. For further information, please talk to your assessor or go to www.cattco.org/real_property. Please note that the period for filing complaints

on the above assessment has passed.

For more information, call your assessor at 716/492-0961

<u>Exemption</u> <u>Value Tax Purpose</u> <u>Full Value Estimate</u> <u>Exemption</u> <u>Value Tax Purpose</u> <u>Full Value Estimate</u>

PROPERTY TAXES <u>Taxing Purpose</u>	<u>Total Tax Levy</u>	% Change From <u>Prior Year</u>	Taxable Assessed Value or Units	Rates per \$1000 or per Unit	Tax Amount
County Tax - 2014	974,852	6.0	61,400.00	8.311893	510.35
Medicaid	572,071	-1.1	61,400.00	4.877657	299.49
Town Tax - 2014	470,669	0.5	61,400.00	4.008312	246.11
Famersville Fire TOTAL	20,463	15.3	61,400.00	1.016363	62.40
If 65 or over, and this is your pri	mary residence, you may be				
eligible for a Sr. Citizen exempti	on. You must apply by 3/1.				

Property description(s): 34 06 03 Ff 195.30

PENALTY SCHEDUL	E Penalty/Interest	<u>Amount</u>	Total Due
Due By: 01/31/2014	0.00	1,118.35	1,118.35
02/28/2014	11.18	1,118.35	1,129.53
03/31/2014	22.37	1,118.35	1,140.72

TOTAL TAXES DUE

\$1,118.35

Apply For Third Party Notification By: 12/15/2014

Taxes paid by _____CA CH

CHECK BOX [] AND RETURN ENTIRE BILL FOR RECEIPT

Bill No. 000255 2014 TOWN & COUNTY TAXES 044200 23.001-1-4.7 RECEIVER'S STUB Town of: Freedom Pay By: 01/31/2014 **Bank Code** 0.00 1.118.35 1.118.35 School: Yorkshire/pioneer 02/28/2014 11.18 1,118.35 1,129.53 Property Address: 1349 Cross Rd TOTAL TAXES DUE 03/31/2014 22.37 1,118.35 1,140.72 \$1,118.35

Cutler Joshua 1349 Cross Rd Freedom, NY 14065



* For Fiscal Year 01/01/2014 to 12/31/2014

* Warrant Date 12/11/2013

Bill No. Sequence No.

000256

Page No.

230 1 of 1

MAKE CHECKS PAYABLE TO:

Freedom Tax Collector 1188 Eagle Street POB 89 Sandusky, NY 14133

716-492-0961 ext 1

TO PAY IN PERSON

1188 Eagle St Mon 9:00AM-1PM

Wed 1-4PM (Jan only)

Thurs 1-4PM (Jan only) & 6-9PM

Fri 9:00AM-1PM Sat 9:00AM - Noon

Czarniak Henry L 10704 Sandbank Rd Freedom, NY 14065 SWIS S/B/L ADDRESS & LEGAL DESCRIPTION & CK DIGIT

14.003-1-10 044200

Address: 10704 Sandbank Rd

Town of: Freedom

School: Yorkshire/pioneer

NYS Tax & Finance School District Code:

270 - Mfg housing Roll Sect. 1 5.72

35,300

100.00

35,300

Parcel Acreage: Account No.

Bank Code

Estimated State Aid:

CNTY 19,991,024

TOWN 101,000

PROPERTY TAXPAYER'S BILL OF RIGHTS

The Total Assessed Value of this property is:

The Uniform Percentage of Value used to establish assessments in your municipality was:

The assessor estimates the Full Market Value of this property as of July 1, 2012 was:

If you feel your assessment is too high, you have the right to seek a reduction in the future. For further information,

please talk to your assessor or go to www.cattco.org/real_property. Please note that the period for filing complaints on the above assessment has passed.

For more information, call your assessor at 716/492-0961

Value Tax Purpose Full Value Estimate Value Exemption Exemption Tax Purpose Full Value Estimate

PROPERTY TAXES Taxing Purpose	Total Tax Levy	% Change From Prior Year	Taxable Assessed Value or Units	Rates per \$1000 or per Unit	Tax Amount
County Tax - 2014	974.852	6.0	35,300.00	8.311893	293.41
•	, , , , , , , , , , , , , , , , , , , ,		•		
Medicaid	572,071	-1.1	35,300.00	4.877657	172.18
Town Tax - 2014	470,669	0.5	35,300.00	4.008312	141.49
Famersville Fire TOTA	L 20,463	15.3	35,300.00	1.016363	35.88
If 65 or over, and this is your	orimary residence, you may be				
eligible for a Sr. Citizen exem	ption. You must apply by 3/1.				

Property description(s): 35 06 03

PENALTY SCHEDULE	Penalty/Interest	<u>Amount</u>	Total Due
Due By: 01/31/2014	0.00	642.96	642.96
02/28/2014	6.43	642.96	649.39
03/31/2014	12.86	642.96	655.82

TOTAL TAXES DUE

\$642.96

Apply For Third Party Notification By: 12/15/2014

CHECK BOX [] AND RETURN ENTIRE BILL FOR RECEIPT

Bill No. 2014 TOWN & COUNTY TAXES 000256 044200 RECEIVER'S STUB 14.003-1-10 Town of: Freedom Pay By: 01/31/2014 **Bank Code** 0.00 642.96 642.96 School: Yorkshire/pioneer 02/28/2014 6.43 642.96 649.39 Property Address: 10704 Sandbank Rd TOTAL TAXES DUE 03/31/2014 12.86 642.96 655.82 \$642.96

Czarniak Henry L 10704 Sandbank Rd Freedom, NY 14065



* For Fiscal Year 01/01/2014 to 12/31/2014

* Warrant Date 12/11/2013

Bill No. Sequence No.

000257

Page No.

231 1 of 1

MAKE CHECKS PAYABLE TO:

Freedom Tax Collector 1188 Eagle Street POB 89 Sandusky, NY 14133

716-492-0961 ext 1

TO PAY IN PERSON

1188 Eagle St Mon 9:00AM-1PM

Wed 1-4PM (Jan only)

Thurs 1-4PM (Jan only) & 6-9PM

Fri 9:00AM-1PM Sat 9:00AM - Noon

Czelusta Daniel P Monin Kathleen J 11686 Cary Rd Alden, NY 14004

SWIS S/B/L ADDRESS & LEGAL DESCRIPTION & CK DIGIT

23.002-2-12.1 044200

Address: Rte 243 Town of: Freedom Cuba-Rush Cent School:

NYS Tax & Finance School District Code:

154,400

100.00

105 - Vac farmland Roll Sect. 1

Parcel Acreage: 164.39

Account No. 0152

Bank Code

Estimated State Aid:

CNTY 19,991,024

TOWN 101,000

PROPERTY TAXPAYER'S BILL OF RIGHTS

The Total Assessed Value of this property is:

The Uniform Percentage of Value used to establish assessments in your municipality was: The assessor estimates the Full Market Value of this property as of July 1, 2012 was:

154,400 If you feel your assessment is too high, you have the right to seek a reduction in the future. For further information, please talk to your assessor or go to www.cattco.org/real_property. Please note that the period for filing complaints

on the above assessment has passed.

Value Tax Purpose Full Value Estimate Value Exemption Exemption Tax Purpose Full Value Estimate Ag Dist 34,098 CO/TOWN/SCH 34,098

PROPERTY TAXES		% Change From	Taxable Assessed Value or Units	Rates per \$1000	
Taxing Purpose	Total Tax Levy	Prior Year		or per Unit	Tax Amount
County Tax - 2014	974,852	6.0	120,302.00	8.311893	999.94
Medicaid	572,071	-1.1	120,302.00	4.877657	586.79
Town Tax - 2014	470,669	0.5	120,302.00	4.008312	482.21
Famersville Fire TOTA	L 20,463	15.3	154,400.00	1.016363	156.93
If 65 or over, and this is your	orimary residence, you may be				
eligible for a Sr. Citizen exem	ption. You must apply by 3/1.				

MAY BE SUBJECT TO PAYMENT UNDER AG DIST LAW UNTIL 2017

L/p 678-392 Property description(s): 09 06 03

Freedom

Rte 243

Cuba-Rush Cent

For more information, call your assessor at 716/492-0961

PENALTY SCHEDULE	Penalty/Interest	Amount	Total Due
Due By: 01/31/2014	0.00	2,225.87	2,225.87
02/28/2014	22.26	2,225.87	2,248.13
03/31/2014	44.52	2,225.87	2,270.39

TOTAL TAXES DUE

\$2,225.87

000257

Apply For Third Party Notification By: 12/15/2014

CHECK BOX [] AND RETURN ENTIRE BILL FOR RECEIPT

2014 TOWN & COUNTY TAXES RECEIVER'S STUB

Pay By: 01/31/2014 Bank Code 0.00 2,225.87 2,225.87 02/28/2014 22.26 2,225.87 2,248.13 03/31/2014 44.52 2,225.87 2,270.39

TOTAL TAXES DUE \$2,225.87

044200 23.002-2-12.1

Bill No.

Czelusta Daniel P Monin Kathleen J 11686 Carv Rd Alden, NY 14004

Town of:

School:

Property Address:



* For Fiscal Year 01/01/2014 to 12/31/2014

* Warrant Date 12/11/2013

Bill No. Sequence No.

Page No.

000258

232 1 of 1

MAKE CHECKS PAYABLE TO:

Freedom Tax Collector 1188 Eagle Street POB 89 Sandusky, NY 14133

716-492-0961 ext 1

Czvrny Edward R PO Box 629

TO PAY IN PERSON

1188 Eagle St Mon 9:00AM-1PM

Wed 1-4PM (Jan only)

Thurs 1-4PM (Jan only) & 6-9PM

Fri 9:00AM-1PM Sat 9:00AM - Noon

Delevan, NY 140425

SWIS S/B/L ADDRESS & LEGAL DESCRIPTION & CK DIGIT

13.004-1-1.3 044200

Address: 11023 Marble Springs Rd

Town of: Freedom

School: Yorkshire/pioneer

NYS Tax & Finance School District Code:

150,300

100.00

150,300

240 - Rural res Roll Sect. 1 39.95

Parcel Acreage: Account No. 1279

Bank Code

Estimated State Aid:

CNTY 19,991,024

TOWN 101,000

PROPERTY TAXPAYER'S BILL OF RIGHTS

The Total Assessed Value of this property is:

The Uniform Percentage of Value used to establish assessments in your municipality was: The assessor estimates the Full Market Value of this property as of July 1, 2012 was:

If you feel your assessment is too high, you have the right to seek a reduction in the future. For further information, please talk to your assessor or go to www.cattco.org/real_property. Please note that the period for filing complaints on the above assessment has passed.

For more information, call your assessor at 716/492-0961

Value Tax Purpose Full Value Estimate Value Exemption Exemption Tax Purpose Full Value Estimate

PROPERTY TAXES <u>Taxing Purpose</u>	Total Tax Levy	% Change From <u>Prior Year</u>	Taxable Assessed Value or Units	Rates per \$1000 or per Unit	Tax Amount
County Tax - 2014	974,852	6.0	150,300.00	8.311893	1,249.28
Medicaid	572,071	-1.1	150,300.00	4.877657	733.11
Town Tax - 2014	470,669	0.5	150,300.00	4.008312	602.45
Delevan Fire TOTAL	9,000	0.0	150,300.00	.386094	58.03
If 65 or over, and this is your prin	nary residence, you may be				
eligible for a Sr. Citizen exemptio	n. You must apply by 3/1.				

Property description(s): 29 07 04

PENALTY SCHEDULE	Penalty/Interest	<u>Amount</u>	Total Due
Due By: 01/31/2014	0.00	2,642.87	2,642.87
02/28/2014	26.43	2,642.87	2,669.30
03/31/2014	52.86	2,642.87	2,695.73

TOTAL TAXES DUE

52.86

\$2,642.87

000258

\$2,642.87

Apply For Third Party Notification By: 12/15/2014

2,695.73

CHECK BOX [] AND RETURN ENTIRE BILL FOR RECEIPT

Bill No. 2014 TOWN & COUNTY TAXES 044200 13.004-1-1.3 RECEIVER'S STUB Freedom Pay By: 01/31/2014 **Bank Code** 0.00 2,642.87 2,642.87 Yorkshire/pioneer 02/28/2014 26.43 2,642.87 2,669.30 Property Address: 11023 Marble Springs Rd TOTAL TAXES DUE

03/31/2014

Czyrny Edward R PO Box 629 Delevan, NY 140425

Town of:

School:



2,642.87

* For Fiscal Year 01/01/2014 to 12/31/2014

* Warrant Date 12/11/2013

Bill No. Sequence No.

000259

Page No.

233 1 of 1

MAKE CHECKS PAYABLE TO:

Freedom Tax Collector 1188 Eagle Street POB 89 Sandusky, NY 14133

716-492-0961 ext 1

TO PAY IN PERSON

1188 Eagle St Mon 9:00AM-1PM Wed 1-4PM (Jan only)

Thurs 1-4PM (Jan only) & 6-9PM

Fri 9:00AM-1PM Sat 9:00AM - Noon

D & H Excavating Inc 11939 Rte. 98 Rte Arcade, NY 14009

SWIS S/B/L ADDRESS & LEGAL DESCRIPTION & CK DIGIT

14.001-3-10.1 044200 Address: 11124 Rte 98 Town of: Freedom

School: Yorkshire/pioneer NYS Tax & Finance School District Code:

322 - Rural vac>10 Roll Sect. 1

Parcel Acreage: 35.40

39,100

Account No. 0528

Bank Code

Estimated State Aid:

CNTY 19,991,024

TOWN 101,000

PROPERTY TAXPAYER'S BILL OF RIGHTS

The Total Assessed Value of this property is:

The Uniform Percentage of Value used to establish assessments in your municipality was:

100.00 The assessor estimates the Full Market Value of this property as of July 1, 2012 was: 39,100

If you feel your assessment is too high, you have the right to seek a reduction in the future. For further information, please talk to your assessor or go to www.cattco.org/real_property. Please note that the period for filing complaints on the above assessment has passed.

Exemption	<u>Value</u>	Tax Purpose	Full Value Estimate	Exemption	<u>Value</u>	Tax Purpose	Full Value Estimate
-----------	--------------	-------------	---------------------	------------------	--------------	-------------	---------------------

PROPERTY TAX Taxing Purpose	<u>ES</u>	<u>Total Tax Levy</u>	% Change From <u>Prior Year</u>	Taxable Assessed Value or Units	Rates per \$1000 or per Unit	Tax Amount
County Tax - 2014		974,852	6.0	39,100.00	8.311893	325.00
Medicaid		572,071	-1.1	39,100.00	4.877657	190.72
Town Tax - 2014		470,669	0.5	39,100.00	4.008312	156.73
Arcade Fire	TOTAL	51,819	8.6	39,100.00	.610259	23.86
If 65 or over, and this is your primary residence, you may be						
eligible for a Sr. Citizen exemption. You must apply by 3/1.						
For more information	For more information, call your assessor at 716/492-0961					

Property description(s): 29/30 06 03

Penaity/Interest	Amount	<u> 1 otai Due</u>
0.00	696.31	696.31
6.96	696.31	703.27
13.93	696.31	710.24
	0.00 6.96	0.00 696.31 6.96 696.31

TOTAL TAXES DUE

\$696.31

Apply For Third Party Notification By: 12/15/2014

CHECK BOX [] AND RETURN ENTIRE BILL FOR RECEIPT

Bill No. 000259 2014 TOWN & COUNTY TAXES 044200 14.001-3-10.1 RECEIVER'S STUB Town of: Freedom Pay By: 01/31/2014 **Bank Code** 0.00 696.31 696.31 School: Yorkshire/pioneer 02/28/2014 6.96 696.31 703.27 Property Address: 11124 Rte 98 TOTAL TAXES DUE 03/31/2014 13.93 696.31 710.24 \$696.31

D & H Excavating Inc 11939 Rte. 98 Rte Arcade, NY 14009



* For Fiscal Year 01/01/2014 to 12/31/2014

* Warrant Date 12/11/2013

Bill No. Sequence No.

000260

Page No.

234 1 of 1

MAKE CHECKS PAYABLE TO:

Freedom Tax Collector 1188 Eagle Street POB 89 Sandusky, NY 14133

716-492-0961 ext 1

TO PAY IN PERSON

1188 Eagle St Mon 9:00AM-1PM Wed 1-4PM (Jan only)

Thurs 1-4PM (Jan only) & 6-9PM

Fri 9:00AM-1PM Sat 9:00AM - Noon

D & H Materials, Inc 11939 Rte 98 Arcade, NY 14009

SWIS S/B/L ADDRESS & LEGAL DESCRIPTION & CK DIGIT

14.001-2-1.6 044200

Address: Mutton Hollow Rd

Town of: Freedom

School: Yorkshire/pioneer

NYS Tax & Finance School District Code:

90,800

100.00

90,800

322 - Rural vac>10 Roll Sect. 1

45.85

Parcel Acreage:

Account No.

Bank Code

Estimated State Aid:

CNTY 19,991,024

TOWN 101,000

PROPERTY TAXPAYER'S BILL OF RIGHTS

The Total Assessed Value of this property is:

The Uniform Percentage of Value used to establish assessments in your municipality was:

The assessor estimates the Full Market Value of this property as of July 1, 2012 was:

If you feel your assessment is too high, you have the right to seek a reduction in the future. For further information, please talk to your assessor or go to www.cattco.org/real_property. Please note that the period for filing complaints

on the above assessment has passed.

For more information, call your assessor at 716/492-0961

Value Tax Purpose Full Value Estimate Value Exemption Exemption Tax Purpose Full Value Estimate

PROPERTY TAX Taxing Purpose	<u>ES</u>	Total Tax Levy	% Change From <u>Prior Year</u>	Taxable Assessed Value or Units	Rates per \$1000 or per Unit	Tax Amount
County Tax - 2014		974,852	6.0	90,800.00	8.311893	754.72
Medicaid		572,071	-1.1	90,800.00	4.877657	442.89
Town Tax - 2014		470,669	0.5	90,800.00	4.008312	363.95
Arcade Fire	TOTAL	51,819	8.6	90,800.00	.610259	55.41
If 65 or over, and this is your primary residence, you may be						
eligible for a Sr. Ci	tizen exemption.	You must apply by 3/1.				

Property description(s): 38 06 03

PENALTY SCHEDULE	renaity/interest	Amount	Total Due
Due By: 01/31/2014	0.00	1,616.97	1,616.97
02/28/2014	16.17	1,616.97	1,633.14
03/31/2014	32.34	1,616.97	1,649.31

TOTAL TAXES DUE

\$1,616.97

Apply For Third Party Notification By: 12/15/2014

Yorkshire/pioneer

Mutton Hollow Rd

CHECK BOX [] AND RETURN ENTIRE BILL FOR RECEIPT

2014 TOWN & COUNTY TAXES RECEIVER'S STUB Town of: Freedom

Pay By: 01/31/2014 0.00 1.616.97

1.616.97 02/28/2014 16.17 1,616.97 1,633.14 03/31/2014 32.34 1,616.97 1,649.31

Bill No. 000260 044200 14.001-2-1.6

Bank Code TOTAL TAXES DUE

\$1,616.97

D & H Materials, Inc 11939 Rte 98 Arcade, NY 14009

School:

Property Address:



* For Fiscal Year 01/01/2014 to 12/31/2014

* Warrant Date 12/11/2013

Bill No. Sequence No.

1.10

000261 235

Page No. 235

MAKE CHECKS PAYABLE TO:

Freedom Tax Collector 1188 Eagle Street POB 89 Sandusky, NY 14133

716-492-0961 ext 1

TO PAY IN PERSON

1188 Eagle St Mon 9:00AM-1PM

Wed 1-4PM (Jan only)

Thurs 1-4PM (Jan only) & 6-9PM

Fri 9:00AM-1PM Sat 9:00AM - Noon

Dabolt Donald A Dabolt Jane M 381 Freedom Rd Freedom, NY 14065

SWIS S/B/L ADDRESS & LEGAL DESCRIPTION & CK DIGIT

044200 14.002-2-33.2 Address: 381 Freedom Rd

Town of: Freedom

School: Yorkshire/pioneer

NYS Tax & Finance School District Code:

210 - 1 Family Res Roll Sect. 1

Parcel Acreage:

Account No. 1109

Bank Code

Estimated State Aid: CNTY 19,991,024

103,100

100.00

TOWN 101,000

PROPERTY TAXPAYER'S BILL OF RIGHTS

The Total Assessed Value of this property is:

The **Uniform Percentage of Value** used to establish assessments in your municipality was: The assessor estimates the **Full Market Value** of this property **as of July 1, 2012 was:**

The assessor estimates the **Full Market Value** of this property **as of July 1, 2012 was:** 103,100

If you feel your assessment is too high, you have the right to seek a reduction in the future. For further information, please talk to your assessor or go to www.cattco.org/real_property. Please note that the period for filing complaints

on the above assessment has passed.

For more information, call your assessor at 716/492-0961

<u>Exemption</u> <u>Value Tax Purpose</u> <u>Full Value Estimate</u> <u>Exemption</u> <u>Value Tax Purpose</u> <u>Full Value Estimate</u>

PROPERTY TAXES Taxing Purpose		Total Tax Levy	% Change From <u>Prior Year</u>	Taxable Assessed Value or Units	Rates per \$1000 or per Unit	Tax Amount
County Tax - 2014		974,852	6.0	103,100.00	8.311893	856.96
Medicaid		572,071	-1.1	103,100.00	4.877657	502.89
Town Tax - 2014		470,669	0.5	103,100.00	4.008312	413.26
Arcade Fire T	TOTAL	51,819	8.6	103,100.00	.610259	62.92
If 65 or over, and this is your primary residence, you may be						
eligible for a Sr. Citizen exemption. You must apply by 3/1.						

Property description(s): 13 06 03

PENALTY SCHEDULE	Penaity/Interest	<u>Amount</u>	Total Due
Due By: 01/31/2014	0.00	1,836.03	1,836.03
02/28/2014	18.36	1,836.03	1,854.39
03/31/2014	36.72	1,836.03	1,872.75

TOTAL TAXES DUE

\$1,836.03

\$1,836.03

Apply For Third Party Notification By: 12/15/2014

Taxes paid by _____CA CI

CHECK BOX [] AND RETURN ENTIRE BILL FOR RECEIPT

Bill No. 2014 TOWN & COUNTY TAXES 000261 044200 14.002-2-33.2 RECEIVER'S STUB Town of: Freedom Pay By: 01/31/2014 **Bank Code** 0.00 1.836.03 1.836.03 School: Yorkshire/pioneer 02/28/2014 18.36 1,836.03 1,854.39 Property Address: 381 Freedom Rd TOTAL TAXES DUE 03/31/2014 36.72 1,836.03 1,872.75

Dabolt Donald A Dabolt Jane M 381 Freedom Rd Freedom, NY 14065



* For Fiscal Year 01/01/2014 to 12/31/2014

* Warrant Date 12/11/2013

Bill No. Sequence No.

000262 236

Page No.

236 1 of 1

MAKE CHECKS PAYABLE TO:

Freedom Tax Collector 1188 Eagle Street POB 89 Sandusky, NY 14133

716-492-0961 ext 1

TO PAY IN PERSON

1188 Eagle St Mon 9:00AM-1PM Wed 1-4PM (Jan only)

Thurs 1-4PM (Jan only) & 6-9PM

Fri 9:00AM-1PM

Sat 9:00AM - Noon

Darling (L/U) Bradley R Darling Jon & Timothy 11691 Brown School House Rd

Freedom, NY 14065

SWIS S/B/L ADDRESS & LEGAL DESCRIPTION & CK DIGIT

044200 5.004-1-24.1

Address: 11691 Brown School House Rd

Town of: Freedom

School: Yorkshire/pioneer

NYS Tax & Finance School District Code:

234,400

100.00

234,400

240 - Rural res Roll Sect. 1

Parcel Acreage: 104.55

Account No. 0477

Bank Code

Estimated State Aid: CNTY 19,991,024

TOWN 101,000

PROPERTY TAXPAYER'S BILL OF RIGHTS

The Total Assessed Value of this property is:

For more information, call your assessor at 716/492-0961

The **Uniform Percentage of Value** used to establish assessments in your municipality was: The assessor estimates the **Full Market Value** of this property **as of July 1, 2012 was:**

If you feel your assessment is too high, you have the right to seek a reduction in the future. For further information, please talk to your assessor or go to www.cattco.org/real_property. Please note that the period for filing complaints on the above assessment has passed.

 Exemption
 Value
 Tax Purpose
 Full Value Estimate
 Exemption
 Value
 Tax Purpose
 Full Value Estimate

 Cw_15_vet/
 12,000 COUNTY
 12,000
 Aged C/t
 88,960 COUNTY
 88,960

 Aged C/t
 93,760 TOWN
 93,760
 93,760
 88,960 COUNTY
 88,960 COUNTY

PROPERTY TAX	ES		% Change From	Taxable Assessed Value or Units	Rates per \$1000	
Taxing Purpose		Total Tax Levy	Prior Year		or per Unit	Tax Amount
County Tax - 2014		974,852	6.0	133,440.00	8.311893	1,109.14
Medicaid		572,071	-1.1	133,440.00	4.877657	650.87
Town Tax - 2014		470,669	0.5	140,640.00	4.008312	563.73
Arcade Fire	TOTAL	51,819	8.6	234,400.00	.610259	143.04
If 65 or over, and this is your primary residence, you may be						
eligible for a Sr. Citizen exemption. You must apply by 3/1.						

Property description(s): 15 06 04

Penaity/Interest	<u>Amount</u>	<u> 1 otai Due</u>
0.00	2,466.78	2,466.78
24.67	2,466.78	2,491.45
49.34	2,466.78	2,516.12
	0.00 24.67	0.00 2,466.78 24.67 2,466.78

TOTAL TAXES DUE

\$2,466.78

Apply For Third Party Notification By: 12/15/2014

Taxes paid by _____CA CI

CHECK BOX [] AND RETURN ENTIRE BILL FOR RECEIPT

Bill No. 000262 2014 TOWN & COUNTY TAXES 044200 5.004-1-24.1 RECEIVER'S STUB Town of: Freedom Pay By: 01/31/2014 **Bank Code** 0.00 2,466.78 2,466.78 School: Yorkshire/pioneer 02/28/2014 24.67 2,466.78 2,491.45 Property Address: 11691 Brown School House Rd TOTAL TAXES DUE 03/31/2014 49.34 2,466.78 2,516.12 \$2,466.78

Darling (L/U) Bradley R Darling Jon & Timothy 11691 Brown School House Rd Freedom, NY 14065



* For Fiscal Year 01/01/2014 to 12/31/2014

* Warrant Date 12/11/2013

Bill No. Sequence No.

000263 237

Page No.

1 of 1

MAKE CHECKS PAYABLE TO:

Freedom Tax Collector 1188 Eagle Street POB 89 Sandusky, NY 14133

716-492-0961 ext 1

TO PAY IN PERSON

1188 Eagle St Mon 9:00AM-1PM Wed 1-4PM (Jan only)

Thurs 1-4PM (Jan only) & 6-9PM

Fri 9:00AM-1PM Sat 9:00AM - Noon

Darling Seth P Darling Keelan L 1755 Člearmeadow Dr Freedom, NY 14065

SWIS S/B/L ADDRESS & LEGAL DESCRIPTION & CK DIGIT

5.004-1-15.18 044200

Address: 1755 Clear Meadow Dr

Town of: Freedom

School: Yorkshire/pioneer

NYS Tax & Finance School District Code:

151,700

100.00

151,700

210 - 1 Family Res Roll Sect. 1 Parcel Acreage: 5.01

Account No.

Bank Code

Estimated State Aid:

CNTY 19,991,024

TOWN 101,000

PROPERTY TAXPAYER'S BILL OF RIGHTS

The Total Assessed Value of this property is:

The Uniform Percentage of Value used to establish assessments in your municipality was: The assessor estimates the Full Market Value of this property as of July 1, 2012 was:

If you feel your assessment is too high, you have the right to seek a reduction in the future. For further information, please talk to your assessor or go to www.cattco.org/real_property. Please note that the period for filing complaints on the above assessment has passed.

Value Tax Purpose Full Value Estimate Value Exemption Exemption Tax Purpose Full Value Estimate

PROPERTY TAX	<u>ES</u>		% Change From	Taxable Assessed Value or Units	Rates per \$1000	
Taxing Purpose		Total Tax Levy	Prior Year	Tunusci i zisesseu Vuitue or einius	or per Unit	Tax Amount
County Tax - 2014		974,852	6.0	151,700.00	8.311893	1,260.91
Medicaid		572,071	-1.1	151,700.00	4.877657	739.94
Town Tax - 2014		470,669	0.5	151,700.00	4.008312	608.06
Arcade Fire	TOTAL	51,819	8.6	151,700.00	.610259	92.58
If 65 or over, and this is your primary residence, you may be						
eligible for a Sr. Citizen exemption. You must apply by 3/1.						
For more information, call your assessor at 716/492-0961						

Property description(s): 15 06 04

Penaity/Interest	Amount	<u> 1 otai Due</u>
0.00	2,701.49	2,701.49
27.01	2,701.49	2,728.50
54.03	2,701.49	2,755.52
	0.00 27.01	0.00 2,701.49 27.01 2,701.49

TOTAL TAXES DUE

\$2,701.49

Apply For Third Party Notification By: 12/15/2014

CHECK BOX [] AND RETURN ENTIRE BILL FOR RECEIPT

Bill No. 2014 TOWN & COUNTY TAXES 000263 044200 5.004-1-15.18 RECEIVER'S STUB Town of: Freedom Pay By: 01/31/2014 **Bank Code** 0.00 2,701.49 2,701.49 School: Yorkshire/pioneer 02/28/2014 27.01 2,701.49 2,728.50 Property Address: TOTAL TAXES DUE 1755 Clear Meadow Dr 03/31/2014 54.03 2,701.49 2,755.52 \$2,701.49

Darling Seth P Darling Keelan L 1755 Clearmeadow Dr Freedom, NY 14065



* For Fiscal Year 01/01/2014 to 12/31/2014

* Warrant Date 12/11/2013

Bill No. Sequence No.

000264 238

Page No.

238 1 of 1

MAKE CHECKS PAYABLE TO:

Freedom Tax Collector 1188 Eagle Street POB 89 Sandusky, NY 14133

716-492-0961 ext 1

TO PAY IN PERSON

1188 Eagle St Mon 9:00AM-1PM Wed 1-4PM (Jan only)

Thurs 1-4PM (Jan only) & 6-9PM

Fri 9:00AM-1PM Sat 9:00AM - Noon

Darling Seth P Darling Keelan L 1755 Clearmeadow Dr Freedom, NY 14065

SWIS S/B/L ADDRESS & LEGAL DESCRIPTION & CK DIGIT

044200 5.004-1-15.30 Address: Clear Meadow Dr

duress: Clear Meado

Town of: Freedom

School: Yorkshire/pioneer

NYS Tax & Finance School District Code:

314 - Rural vac<10 **Roll Sect.** 1 **Parcel Acreage:** 5.10

15.000

100.00

15.000

Parcel Acreage: Account No. 1427

account No. 1427

Bank Code

Estimated State Aid:

CNTY 19,991,024

TOWN 101,000

PROPERTY TAXPAYER'S BILL OF RIGHTS

The Total Assessed Value of this property is:

The **Uniform Percentage of Value** used to establish assessments in your municipality was: The assessor estimates the **Full Market Value** of this property **as of July 1, 2012 was:**

If you feel your assessment is too high, you have the right to seek a reduction in the future. For further information, please talk to your assessor or go to www.cattco.org/real_property. Please note that the period for filing complaints

on the above assessment has passed.

For more information, call your assessor at 716/492-0961

Exemption Value Tax Purpose Full Value Estimate Exemption Value Tax Purpose Full Value Estimate

PROPERTY TAXI	E <u>S</u>		% Change From	Taxable Assessed Value or Units	Rates per \$1000	
Taxing Purpose		Total Tax Levy	Prior Year	Tunusci i zisesseu Vuitue or einius	or per Unit	Tax Amount
County Tax - 2014		974,852	6.0	15,000.00	8.311893	124.68
Medicaid		572,071	-1.1	15,000.00	4.877657	73.16
Town Tax - 2014		470,669	0.5	15,000.00	4.008312	60.12
Arcade Fire	TOTAL	51,819	8.6	15,000.00	.610259	9.15
If 65 or over, and this is your primary residence, you may be						
eligible for a Sr. Citizen exemption. You must apply by 3/1.						

Property description(s): 15 6 4

PENALTY SCHEDULE	Penalty/Interest	<u>Amount</u>	Total Due
Due By: 01/31/2014	0.00	267.11	267.11
02/28/2014	2.67	267.11	269.78
03/31/2014	5.34	267.11	272.45

TOTAL TAXES DUE

\$267.11

Apply For Third Party Notification By: 12/15/2014

Taxes paid by _____CA CF

CHECK BOX [] AND RETURN ENTIRE BILL FOR RECEIPT

Bill No. 000264 2014 TOWN & COUNTY TAXES 044200 5.004-1-15.30 RECEIVER'S STUB Town of: Freedom Pay By: 01/31/2014 **Bank Code** 0.00 267.11 267.11 School: Yorkshire/pioneer 02/28/2014 2.67 267.11 269.78 Property Address: TOTAL TAXES DUE Clear Meadow Dr 03/31/2014 5.34 267.11 272.45 \$267.11

Darling Seth P Darling Keelan L 1755 Clearmeadow Dr Freedom, NY 14065



* For Fiscal Year 01/01/2014 to 12/31/2014

* Warrant Date 12/11/2013

Bill No. Sequence No.

19.80

000265

Page No. 1 of 1

239

MAKE CHECKS PAYABLE TO:

Freedom Tax Collector 1188 Eagle Street POB 89 Sandusky, NY 14133

716-492-0961 ext 1

TO PAY IN PERSON

1188 Eagle St Mon 9:00AM-1PM

Wed 1-4PM (Jan only)

Thurs 1-4PM (Jan only) & 6-9PM

Fri 9:00AM-1PM Sat 9:00AM - Noon

Darling Timothy Darling Constance 1706 Green Rd Freedom, NY 14065 SWIS S/B/L ADDRESS & LEGAL DESCRIPTION & CK DIGIT

6.003-2-44 044200

Address: 1706 Green Rd Town of: Freedom

School: Yorkshire/pioneer

NYS Tax & Finance School District Code:

240 - Rural res Roll Sect. 1

Parcel Acreage: 0274

Account No.

Bank Code

CNTY 19,991,024 **Estimated State Aid:** 159,600

100.00

159,600

TOWN 101,000

PROPERTY TAXPAYER'S BILL OF RIGHTS

The Total Assessed Value of this property is:

The Uniform Percentage of Value used to establish assessments in your municipality was: The assessor estimates the Full Market Value of this property as of July 1, 2012 was:

If you feel your assessment is too high, you have the right to seek a reduction in the future. For further information, please talk to your assessor or go to www.cattco.org/real_property. Please note that the period for filing complaints

on the above assessment has passed.

For more information, call your assessor at 716/492-0961

Value Tax Purpose Full Value Estimate Value Exemption Exemption Tax Purpose Full Value Estimate

PROPERTY TAXES Taxing Purpose		Total Tax Levy	% Change From <u>Prior Year</u>	Taxable Assessed Value or Units	Rates per \$1000 or per Unit	Tax Amount	
County Tax - 2014		974,852	6.0	159,600.00	8.311893	1,326.58	
Medicaid		572,071	-1.1	159,600.00	4.877657	778.47	
Town Tax - 2014		470,669	0.5	159,600.00	4.008312	639.73	
Arcade Fire	TOTAL	51,819	8.6	159,600.00	.610259	97.40	
If 65 or over, and this is your primary residence, you may be							
eligible for a Sr. Citizen exemption. You must apply by 3/1.							

Property description(s): 07 06 04

renaity/interest	Amount	1 otal Due
0.00	2,842.18	2,842.18
28.42	2,842.18	2,870.60
56.84	2,842.18	2,899.02
	0.00 28.42	28.42 2,842.18

TOTAL TAXES DUE

\$2,842.18

Apply For Third Party Notification By: 12/15/2014

CHECK BOX [] AND RETURN ENTIRE BILL FOR RECEIPT

Bill No. 2014 TOWN & COUNTY TAXES 000265 044200 RECEIVER'S STUB 6.003-2-44 Town of: Freedom Pay By: 01/31/2014 **Bank Code** 0.00 2.842.18 2.842.18 School: Yorkshire/pioneer 02/28/2014 28.42 2,842.18 2,870.60 Property Address: 1706 Green Rd TOTAL TAXES DUE 03/31/2014 56.84 2,842.18 2,899.02 \$2,842.18

Darling Timothy Darling Constance 1706 Green Rd Freedom, NY 14065



* For Fiscal Year 01/01/2014 to 12/31/2014

* Warrant Date 12/11/2013

Bill No. Sequence No.

Page No.

000266

240 1 of 1

MAKE CHECKS PAYABLE TO:

Freedom Tax Collector 1188 Eagle Street POB 89 Sandusky, NY 14133

716-492-0961 ext 1

TO PAY IN PERSON

1188 Eagle St Mon 9:00AM-1PM Wed 1-4PM (Jan only)

Thurs 1-4PM (Jan only) & 6-9PM

Fri 9:00AM-1PM

Sat 9:00AM - Noon

Darnley David J 10957 Maple Grove Rd Freedom, NY

SWIS S/B/L ADDRESS & LEGAL DESCRIPTION & CK DIGIT

14.003-1-3.9 044200

Address: 10957 Maple Grove Rd

Town of: Freedom

School: Yorkshire/pioneer

NYS Tax & Finance School District Code:

210 - 1 Family Res Roll Sect. 1

Parcel Dimensions: 145.00 X 232.00

62,100

100.00

62,100

Account No.

Bank Code

Estimated State Aid:

CNTY 19,991,024

TOWN 101,000

PROPERTY TAXPAYER'S BILL OF RIGHTS

The Total Assessed Value of this property is:

The Uniform Percentage of Value used to establish assessments in your municipality was:

The assessor estimates the Full Market Value of this property as of July 1, 2012 was:

If you feel your assessment is too high, you have the right to seek a reduction in the future. For further information, please talk to your assessor or go to www.cattco.org/real_property. Please note that the period for filing complaints on the above assessment has passed.

Value Tax Purpose Full Value Estimate Value Exemption Exemption Tax Purpose Full Value Estimate

PROPERTY TAX Taxing Purpose	ES	Total Tax Levy	% Change From <u>Prior Year</u>	Taxable Assessed Value or Units	Rates per \$1000 or per Unit	Tax Amount
County Tax - 2014		974,852	6.0	62,100.00	8.311893	516.17
Medicaid		572,071	-1.1	62,100.00	4.877657	302.90
Town Tax - 2014		470,669	0.5	62,100.00	4.008312	248.92
Arcade Fire	TOTAL	51,819	8.6	62,100.00	.610259	37.90
If 65 or over, and this is your primary residence, you may be						
eligible for a Sr. Citizen exemption. You must apply by 3/1.						
For more information, call your assessor at 716/492-0961						

Property description(s): 36 06 04

Ff 263.50

Penaity/Interest	Amount	<u> 1 otai Due</u>
0.00	1,105.89	1,105.89
11.06	1,105.89	1,116.95
22.12	1,105.89	1,128.01
	0.00 11.06	0.00 1,105.89 11.06 1,105.89

TOTAL TAXES DUE

\$1,105.89

Apply For Third Party Notification By: 12/15/2014

CHECK BOX [] AND RETURN ENTIRE BILL FOR RECEIPT

2014 TOWN & COUNTY TAXES RECEIVER'S STUB

Pay By: 01/31/2014

02/28/2014

03/31/2014

0.00 1.105.89

11.06

22.12

1.105.89 1,116.95 1,128.01

000266 044200 14.003-1-3.9

Bank Code

Bill No.

TOTAL TAXES DUE

\$1,105.89

Darnley David J 10957 Maple Grove Rd Freedom, NY

Freedom

Yorkshire/pioneer

10957 Maple Grove Rd

Town of:

School:

Property Address:



1,105.89

1,105.89

* For Fiscal Year 01/01/2014 to 12/31/2014

* Warrant Date 12/11/2013

Bill No. Sequence No.

Page No.

000267 241

1 of 1

MAKE CHECKS PAYABLE TO:

Freedom Tax Collector 1188 Eagle Street POB 89 Sandusky, NY 14133

716-492-0961 ext 1

TO PAY IN PERSON

1188 Eagle St Mon 9:00AM-1PM

Wed 1-4PM (Jan only)

Thurs 1-4PM (Jan only) & 6-9PM

Fri 9:00AM-1PM

Sat 9:00AM - Noon

SWIS S/B/L ADDRESS & LEGAL DESCRIPTION & CK DIGIT

14.005-1-23 044200 Address: 11566 Rte 98 Town of: Freedom

Yorkshire/pioneer School:

NYS Tax & Finance School District Code:

146,200

100.00

146,200

280 - Res Multiple Roll Sect. 1 1.30

Parcel Acreage:

Account No.

Estimated State Aid:

Bank Code

CNTY 19,991,024

TOWN 101,000

PROPERTY TAXPAYER'S BILL OF RIGHTS

The Total Assessed Value of this property is:

For more information, call your assessor at 716/492-0961

The Uniform Percentage of Value used to establish assessments in your municipality was:

Davidson George H

Freedom, NY 14065

Davidson Susan K PO Box 76

The assessor estimates the Full Market Value of this property as of July 1, 2012 was:

If you feel your assessment is too high, you have the right to seek a reduction in the future. For further information, please talk to your assessor or go to www.cattco.org/real_property. Please note that the period for filing complaints on the above assessment has passed.

Value Tax Purpose Full Value Estimate Value Exemption Exemption Tax Purpose Full Value Estimate

PROPERTY TA Taxing Purpose		Total Tax Levy	% Change From <u>Prior Year</u>	Taxable Assessed Value or Units	Rates per \$1000 or per Unit	Tax Amount
County Tax - 201	4	974,852	6.0	146,200.00	8.311893	1,215.20
Medicaid		572,071	-1.1	146,200.00	4.877657	713.11
Town Tax - 2014		470,669	0.5	146,200.00	4.008312	586.02
Arcade Fire	TOTAL	51,819	8.6	146,200.00	.610259	89.22
Light	TOTAL	2,500	0.0	146,200.00	.245637	35.91
If 65 or over, and this is your primary residence, you may be						
eligible for a Sr. C	itizen exemption	You must apply by 3/1				

Property description(s): 39 06 03

PENALTY SCHEDULE	Penaity/Interest	<u>Amount</u>	Total Due
Due By: 01/31/2014	0.00	2,639.46	2,639.46
02/28/2014	26.39	2,639.46	2,665.85
03/31/2014	52.79	2,639.46	2,692.25

TOTAL TAXES DUE

\$2,639.46

000267

14.005-1-23

Apply For Third Party Notification By: 12/15/2014

11566 Rte 98

CHECK BOX [] AND RETURN ENTIRE BILL FOR RECEIPT

2014 TOWN & COUNTY TAXES RECEIVER'S STUB Town of: Freedom School: Yorkshire/pioneer

Pay By: 01/31/2014 0.00 2,639,46 2,639,46 02/28/2014 26.39 2,639.46 2,665.85 03/31/2014 52.79

TOTAL TAXES DUE 2,639.46 2,692.25 \$2,639.46

Bill No.

044200

Bank Code

Davidson George H Davidson Susan K PO Box 76 Freedom, NY 14065

Property Address:



* For Fiscal Year 01/01/2014 to 12/31/2014

* Warrant Date 12/11/2013

Bill No. Sequence No.

000268

Page No. 1 of 1

242

MAKE CHECKS PAYABLE TO:

Freedom Tax Collector 1188 Eagle Street POB 89 Sandusky, NY 14133

716-492-0961 ext 1

TO PAY IN PERSON

1188 Eagle St Mon 9:00AM-1PM Wed 1-4PM (Jan only)

Thurs 1-4PM (Jan only) & 6-9PM

Fri 9:00AM-1PM Sat 9:00AM - Noon

Davidson Gerald B Davidson Sandra 11591 Ritter Ln Freedom, NY 14065

SWIS S/B/L ADDRESS & LEGAL DESCRIPTION & CK DIGIT

6.003-2-40.5 044200 Address: 11591 Ritter Ln Town of: Freedom

Yorkshire/pioneer School:

NYS Tax & Finance School District Code:

36,400

100.00

270 - Mfg housing Roll Sect. 1 2.55

Parcel Acreage: Account No.

Estimated State Aid:

Bank Code

CNTY 19,991,024

TOWN 101,000

PROPERTY TAXPAYER'S BILL OF RIGHTS

The Total Assessed Value of this property is:

The Uniform Percentage of Value used to establish assessments in your municipality was: The assessor estimates the Full Market Value of this property as of July 1, 2012 was:

36,400 If you feel your assessment is too high, you have the right to seek a reduction in the future. For further information, please talk to your assessor or go to www.cattco.org/real_property. Please note that the period for filing complaints

on the above assessment has passed.

Exemption	<u>Value Tax Purpose</u> <u>Full Value Estimate</u>	Exemption \	Value Tax Purpose Full Value Estimate
Wvet C/t	5,460 COUNTY/TOWN 5,460	Dvet C/t	14,560 COUNTY/TOWN 14,560

PROPERTY TAXES	<u>S</u>		% Change From	Taxable Assessed Value or Units	Rates per \$1000	
Taxing Purpose		Total Tax Levy	Prior Year	Tunusci i zisesseu Vuitue or einius	or per Unit	Tax Amount
County Tax - 2014		974,852	6.0	16,380.00	8.311893	136.15
Medicaid		572,071	-1.1	16,380.00	4.877657	79.90
Town Tax - 2014		470,669	0.5	16,380.00	4.008312	65.66
Arcade Fire	TOTAL	51,819	8.6	36,400.00	.610259	22.21
If 65 or over, and this is your primary residence, you may be						
eligible for a Sr. Citizen exemption. You must apply by 3/1.						
For more information	, call your asse	essor at 716/492-0961				

Property description(s): 07 06 09

PENALTY SCHEDULE	Penalty/Interest	Amount	Total Due	TOTAL TAYES DIE
Due By: 01/31/2014	0.00	303.92	303.92	TOTAL TAXES DUE
02/28/2014	3.04	303.92	306.96	
03/31/2014	6.08	303.92	310.00	

\$303.92

Apply For Third Party Notification By: 12/15/2014

CHECK BOX [] AND RETURN ENTIRE BILL FOR RECEIPT

Bill No. 000268 2014 TOWN & COUNTY TAXES 044200 6.003-2-40.5 RECEIVER'S STUB Town of: Freedom 303.92 Bank Code Pay By: 01/31/2014 0.00 303.92 School: Yorkshire/pioneer 02/28/2014 3.04 303.92 306.96 Property Address: 11591 Ritter Ln TOTAL TAXES DUE 03/31/2014 303.92 310.00 6.08 \$303.92

Davidson Gerald B Davidson Sandra 11591 Ritter Ln Freedom, NY 14065



* For Fiscal Year 01/01/2014 to 12/31/2014

* Warrant Date 12/11/2013

Bill No. Sequence No.

000269

Page No.

243 1 of 1

MAKE CHECKS PAYABLE TO:

Freedom Tax Collector 1188 Eagle Street POB 89 Sandusky, NY 14133

716-492-0961 ext 1

TO PAY IN PERSON

1188 Eagle St Mon 9:00AM-1PM

Wed 1-4PM (Jan only)

Thurs 1-4PM (Jan only) & 6-9PM

Fri 9:00AM-1PM Sat 9:00AM - Noon

Davidson James H Davidson Shirley 11044 Rte 98

Freedom, NY 14065-9736

SWIS S/B/L ADDRESS & LEGAL DESCRIPTION & CK DIGIT

14.002-1-14.1 044200 Address: 11044 Rte 98 Town of: Freedom

School: Yorkshire/pioneer

NYS Tax & Finance School District Code:

75,000

100.00

75,000

210 - 1 Family Res Roll Sect. 1 **Parcel Dimensions:** 200.00 X 230.00

Account No.

Estimated State Aid:

Bank Code

CNTY 19,991,024

TOWN 101,000

PROPERTY TAXPAYER'S BILL OF RIGHTS

The Total Assessed Value of this property is:

The Uniform Percentage of Value used to establish assessments in your municipality was: The assessor estimates the Full Market Value of this property as of July 1, 2012 was:

If you feel your assessment is too high, you have the right to seek a reduction in the future. For further information, please talk to your assessor or go to www.cattco.org/real_property. Please note that the period for filing complaints

on the above assessment has passed.

For more information, call your assessor at 716/492-0961

Exemption	Value	Tax Purpose	Full Value Estimate	Exemption	<u>Value</u>	Tax Purpose	Full Value Estimate

PROPERTY TAXE	<u>ES</u>		% Change From	Taxable Assessed Value or Units	Rates per \$1000	
Taxing Purpose		Total Tax Levy	Prior Year	Tunus Tabbesseu Vunue of Chins	or per Unit	Tax Amount
County Tax - 2014		974,852	6.0	75,000.00	8.311893	623.39
Medicaid		572,071	-1.1	75,000.00	4.877657	365.82
Town Tax - 2014		470,669	0.5	75,000.00	4.008312	300.62
Arcade Fire	TOTAL	51,819	8.6	75,000.00	.610259	45.77
If 65 or over, and this is your primary residence, you may be						
eligible for a Sr. Citizen exemption. You must apply by 3/1.						

Property description(s): 21 06 03

PENALTY SCHEDULE	Penalty/Interest	<u>Amount</u>	Total Due	TOTAL TAVECDIE
Due By: 01/31/2014	0.00	1,335.60	1,335.60	TOTAL TAXES DUE
02/28/2014	13.36	1,335.60	1,348.96	
03/31/2014	26.71	1.335.60	1.362.31	

\$1,335.60

Apply For Third Party Notification By: 12/15/2014

CHECK BOX [] AND RETURN ENTIRE BILL FOR RECEIPT

Bill No. 000269 2014 TOWN & COUNTY TAXES 044200 14.002-1-14.1 RECEIVER'S STUB Town of: Freedom Pay By: 01/31/2014 **Bank Code** 0.00 1.335.60 1,335,60 School: Yorkshire/pioneer 02/28/2014 13.36 1,335.60 1,348.96 Property Address: 11044 Rte 98 TOTAL TAXES DUE 03/31/2014 1,335.60 1,362.31 26.71 \$1,335.60

Davidson James H **Davidson Shirley** 11044 Rte 98 Freedom, NY 14065-9736



* For Fiscal Year 01/01/2014 to 12/31/2014

* Warrant Date 12/11/2013

Bill No. Sequence No. Page No.

000270

244 1 of 1

SWIS S/B/L ADDRESS & LEGAL DESCRIPTION & CK DIGIT

MAKE CHECKS PAYABLE TO:

Freedom Tax Collector 1188 Eagle Street POB 89 Sandusky, NY 14133

716-492-0961 ext 1

TO PAY IN PERSON 1188 Eagle St Mon 9:00AM-1PM

Wed 1-4PM (Jan only)

Thurs 1-4PM (Jan only) & 6-9PM

Fri 9:00AM-1PM Sat 9:00AM - Noon

Davidson Keith A Davidson Theresa

11748 Brown School House

Freedom, NY 14065

5.004-1-21 044200

11748 Brown School House Rd Address:

Town of: Freedom

School: Yorkshire/pioneer

NYS Tax & Finance School District Code:

210 - 1 Family Res Roll Sect. 1

Parcel Acreage: 6.28

Account No.

Bank Code

Estimated State Aid:

139,600

100.00

CNTY 19,991,024

TOWN 101,000

PROPERTY TAXPAYER'S BILL OF RIGHTS

The Total Assessed Value of this property is:

The Uniform Percentage of Value used to establish assessments in your municipality was:

The assessor estimates the Full Market Value of this property as of July 1, 2012 was:

139,600 If you feel your assessment is too high, you have the right to seek a reduction in the future. For further information, please talk to your assessor or go to www.cattco.org/real_property. Please note that the period for filing complaints

on the above assessment has passed.

For more information, call your assessor at 716/492-0961

Value Tax Purpose Full Value Estimate Value Exemption Exemption Tax Purpose Full Value Estimate

PROPERTY TAXES Taxing Purpose	Total Tax Levy	% Change From <u>Prior Year</u>	Taxable Assessed Value or Units	Rates per \$1000 or per Unit	Tax Amount
County Tax - 2014	974,852	6.0	139,600.00	8.311893	1,160.34
Medicaid	572,071	-1.1	139,600.00	4.877657	680.92
Town Tax - 2014	470,669	0.5	139,600.00	4.008312	559.56
Arcade Fire TOT	AL 51,819	8.6	139,600.00	.610259	85.19
If 65 or over, and this is you	r primary residence, you may be				
eligible for a Sr. Citizen exe	nption. You must apply by 3/1.				

Property description(s): 07/15 06 04

PENALTY SCHEDULE	Penalty/Interest	<u>Amount</u>	Total Due
Due By: 01/31/2014	0.00	2,486.01	2,486.01
02/28/2014	24.86	2,486.01	2,510.87
03/31/2014	49.72	2,486.01	2,535.73

TOTAL TAXES DUE

\$2,486.01

Apply For Third Party Notification By: 12/15/2014

2,486.01

2,486.01

2,486.01

11748 Brown School House Rd

CHECK BOX [] AND RETURN ENTIRE BILL FOR RECEIPT

2014 TOWN & COUNTY TAXES RECEIVER'S STUB

Pay By: 01/31/2014

02/28/2014

03/31/2014

0.00

24.86

49.72

2,486.01 2,510.87

2,535.73

000270 5.004-1-21

044200 **Bank Code**

Bill No.

TOTAL TAXES DUE

\$2,486.01

Davidson Keith A Davidson Theresa 11748 Brown School House Freedom, NY 14065

Freedom

Yorkshire/pioneer

Town of:

School:

Property Address:



* For Fiscal Year 01/01/2014 to 12/31/2014

* Warrant Date 12/11/2013

Bill No. Sequence No.

Page No.

000271 245

1 of 1

MAKE CHECKS PAYABLE TO:

Freedom Tax Collector 1188 Eagle Street POB 89 Sandusky, NY 14133

716-492-0961 ext 1

TO PAY IN PERSON

Wed 1-4PM (Jan only)

Thurs 1-4PM (Jan only) & 6-9PM

1188 Eagle St Mon 9:00AM-1PM

Fri 9:00AM-1PM Sat 9:00AM - Noon

Davidson Kenneth R Davidson Linda

9732 Church St

Farmersville Station.NY 14060

SWIS S/B/L ADDRESS & LEGAL DESCRIPTION & CK DIGIT

14.002-1-14.2 044200

Address: Rte 98 Town of: Freedom

Yorkshire/pioneer School:

NYS Tax & Finance School District Code:

7,700

100.00

314 - Rural vac<10 Roll Sect. 1 177.00 X 150.00

Parcel Dimensions: Account No.

Estimated State Aid:

Bank Code

CNTY 19,991,024

TOWN 101,000

PROPERTY TAXPAYER'S BILL OF RIGHTS

The Total Assessed Value of this property is:

The Uniform Percentage of Value used to establish assessments in your municipality was:

The assessor estimates the Full Market Value of this property as of July 1, 2012 was:

7,700 If you feel your assessment is too high, you have the right to seek a reduction in the future. For further information, please talk to your assessor or go to www.cattco.org/real_property. Please note that the period for filing complaints

on the above assessment has passed.

For more information, call your assessor at 716/492-0961

Value Tax Purpose Full Value Estimate Value Exemption Exemption Tax Purpose Full Value Estimate

PROPERTY TAXI	E <u>S</u>		% Change From	Taxable Assessed Value or Units	Rates per \$1000	
Taxing Purpose		Total Tax Levy	Prior Year	Tunusci i zisesseu Vuitue or einius	or per Unit	Tax Amount
County Tax - 2014		974,852	6.0	7,700.00	8.311893	64.00
Medicaid		572,071	-1.1	7,700.00	4.877657	37.56
Town Tax - 2014		470,669	0.5	7,700.00	4.008312	30.86
Arcade Fire	TOTAL	51,819	8.6	7,700.00	.610259	4.70
If 65 or over, and th	is is your prima	ry residence, you may be				
eligible for a Sr. Cit	izen exemption.	You must apply by 3/1.				

Property description(s): 21 06 03

Penalty/Interest	Amount	<u> 1 otal Due</u>
0.00	137.12	137.12
1.37	137.12	138.49
2.74	137.12	139.86
	0.00 1.37	0.00 137.12 1.37 137.12

TOTAL TAXES DUE

\$137.12

Apply For Third Party Notification By: 12/15/2014

CHECK BOX [] AND RETURN ENTIRE BILL FOR RECEIPT

Bill No. 2014 TOWN & COUNTY TAXES 000271 044200 14.002-1-14.2 RECEIVER'S STUB Town of: Freedom 137.12 Bank Code Pay By: 01/31/2014 0.00 137.12 School: Yorkshire/pioneer 02/28/2014 1.37 137.12 138.49 Property Address: TOTAL TAXES DUE Rte 98 03/31/2014 2.74 137.12 139.86 \$137.12

Davidson Kenneth R Davidson Linda 9732 Church St Farmersville Station, NY 14060



* For Fiscal Year 01/01/2014 to 12/31/2014

* Warrant Date 12/11/2013

Bill No. Sequence No.

000272

Page No. 1 of 1

246

MAKE CHECKS PAYABLE TO:

Freedom Tax Collector 1188 Eagle Street POB 89 Sandusky, NY 14133

716-492-0961 ext 1

TO PAY IN PERSON

1188 Eagle St Mon 9:00AM-1PM Wed 1-4PM (Jan only)

Thurs 1-4PM (Jan only) & 6-9PM

Fri 9:00AM-1PM Sat 9:00AM - Noon

Davidson Luann C Fodor Scot 1592 Green Rd Sandusky, NY 14133

SWIS S/B/L ADDRESS & LEGAL DESCRIPTION & CK DIGIT

6.003-2-40.1 044200 Address: 1592 Green Rd Town of: Freedom

School: Yorkshire/pioneer

NYS Tax & Finance School District Code:

240 - Rural res Roll Sect. 1 Parcel Acreage: 13.20

Account No.

Bank Code

CNTY 19,991,024 **Estimated State Aid:** 117,100

100.00

117,100

TOWN 101,000

PROPERTY TAXPAYER'S BILL OF RIGHTS

The Total Assessed Value of this property is:

For more information, call your assessor at 716/492-0961

The Uniform Percentage of Value used to establish assessments in your municipality was: The assessor estimates the Full Market Value of this property as of July 1, 2012 was:

If you feel your assessment is too high, you have the right to seek a reduction in the future. For further information, please talk to your assessor or go to www.cattco.org/real_property. Please note that the period for filing complaints on the above assessment has passed.

Value Tax Purpose Full Value Estimate Value Exemption Exemption Tax Purpose Full Value Estimate

PROPERTY TAX Taxing Purpose	<u>ES</u>	Total Tax Levy	% Change From <u>Prior Year</u>	Taxable Assessed Value or Units	Rates per \$1000 or per Unit	Tax Amount
County Tax - 2014		974,852	6.0	117,100.00	8.311893	973.32
Medicaid		572,071	-1.1	117,100.00	4.877657	571.17
Town Tax - 2014		470,669	0.5	117,100.00	4.008312	469.37
Arcade Fire	TOTAL	51,819	8.6	117,100.00	.610259	71.46
If 65 or over, and th	nis is your prima	ry residence, you may be				
eligible for a Sr. Cit	tizen exemption.	You must apply by 3/1.				

Property description(s): 07 06 04

Penalty/Interest	<u>Amount</u>	Total Due
0.00	2,085.32	2,085.32
20.85	2,085.32	2,106.17
41.71	2,085.32	2,127.03
	0.00 20.85	0.00 2,085.32 20.85 2,085.32

TOTAL TAXES DUE

\$2,085.32

Apply For Third Party Notification By: 12/15/2014

CHECK BOX [] AND RETURN ENTIRE BILL FOR RECEIPT

Bill No. 000272 2014 TOWN & COUNTY TAXES 044200 6.003-2-40.1 RECEIVER'S STUB Town of: Freedom Pay By: 01/31/2014 **Bank Code** 0.00 2.085.32 2.085.32 School: Yorkshire/pioneer 02/28/2014 20.85 2,085.32 2,106.17 Property Address: TOTAL TAXES DUE 1592 Green Rd 03/31/2014 2,085.32 2,127.03 41.71 \$2,085.32

Davidson Luann C Fodor Scot 1592 Green Rd Sandusky, NY 14133



* For Fiscal Year 01/01/2014 to 12/31/2014

* Warrant Date 12/11/2013

Bill No. Sequence No.

000273 247

Page No. 1 of 1

MAKE CHECKS PAYABLE TO:

Freedom Tax Collector 1188 Eagle Street POB 89 Sandusky, NY 14133

716-492-0961 ext 1

TO PAY IN PERSON

1188 Eagle St Mon 9:00AM-1PM Wed 1-4PM (Jan only)

Thurs 1-4PM (Jan only) & 6-9PM

Fri 9:00AM-1PM Sat 9:00AM - Noon

Davies Clifford L Davies Marcia 632 Moore Rd Freedom, NY 14065

SWIS S/B/L ADDRESS & LEGAL DESCRIPTION & CK DIGIT

14.002-3-11.1 044200 Address: 632 Moore Rd Town of: Freedom

Yorkshire/pioneer School:

NYS Tax & Finance School District Code:

210 - 1 Family Res Roll Sect. 1 Parcel Acreage: 1.00

98,500

100.00

98,500

Account No.

Bank Code

Estimated State Aid:

CNTY 19,991,024

TOWN 101,000

PROPERTY TAXPAYER'S BILL OF RIGHTS

The Total Assessed Value of this property is:

The Uniform Percentage of Value used to establish assessments in your municipality was: The assessor estimates the Full Market Value of this property as of July 1, 2012 was:

If you feel your assessment is too high, you have the right to seek a reduction in the future. For further information, please talk to your assessor or go to www.cattco.org/real_property. Please note that the period for filing complaints

on the above assessment has passed.

Exemption	Value	Tax Purpose	Full Value Estimate	Exemption	Value	Tax Purpose	Full Value Estimate
Exchiption	v aruc	Tux Turpose	I dii value Estillate	Excliption	v aruc	Tax Turpose	Tull value Estillate

PROPERTY TAX	<u>ES</u>		% Change From	Taxable Assessed Value or Units	Rates per \$1000	
Taxing Purpose		Total Tax Levy	Prior Year	Tunusci i zisesseu Vuitue or einius	or per Unit	Tax Amount
County Tax - 2014		974,852	6.0	98,500.00	8.311893	818.72
Medicaid		572,071	-1.1	98,500.00	4.877657	480.45
Town Tax - 2014		470,669	0.5	98,500.00	4.008312	394.82
Arcade Fire	TOTAL	51,819	8.6	98,500.00	.610259	60.11
If 65 or over, and this is your primary residence, you may be						
eligible for a Sr. Cit	tizen exemption	You must apply by 3/1.				
For more information, call your assessor at 716/492-0961						

Property description(s): 21 06 03

renaity/interest	Amount	1 otal Due
0.00	1,754.10	1,754.10
17.54	1,754.10	1,771.64
35.08	1,754.10	1,789.18
	0.00 17.54	0.00 1,754.10 17.54 1,754.10

TOTAL TAXES DUE

\$1,754.10

Apply For Third Party Notification By: 12/15/2014

CHECK BOX [] AND RETURN ENTIRE BILL FOR RECEIPT

Bill No. 000273 2014 TOWN & COUNTY TAXES 044200 14.002-3-11.1 RECEIVER'S STUB Town of: Freedom Pay By: 01/31/2014 **Bank Code** 0.00 1.754.10 1,754.10 School: Yorkshire/pioneer 02/28/2014 17.54 1,754.10 1,771.64 Property Address: TOTAL TAXES DUE 632 Moore Rd 03/31/2014 35.08 1,754.10 1,789.18 \$1,754.10

Davies Clifford L Davies Marcia 632 Moore Rd Freedom, NY 14065



* For Fiscal Year 01/01/2014 to 12/31/2014

* Warrant Date 12/11/2013

Bill No. Sequence No.

000274

Page No.

248 1 of 1

MAKE CHECKS PAYABLE TO:

Freedom Tax Collector 1188 Eagle Street POB 89 Sandusky, NY 14133

716-492-0961 ext 1

TO PAY IN PERSON

1188 Eagle St Mon 9:00AM-1PM

Wed 1-4PM (Jan only)

Thurs 1-4PM (Jan only) & 6-9PM

Fri 9:00AM-1PM Sat 9:00AM - Noon

Davies Cynthia, Gerald Mead Candace Davies Gloria 10982 Osmun Rd Freedom, NY 14065

SWIS S/B/L ADDRESS & LEGAL DESCRIPTION & CK DIGIT

14.002-3-7.2 044200

Address: 10982 Osmun Rd

Town of: Freedom

Yorkshire/pioneer School:

NYS Tax & Finance School District Code:

210 - 1 Family Res Roll Sect. 1 9.00

Parcel Acreage: Account No.

Bank Code

CNTY 19,991,024 **Estimated State Aid:** 147,600

100.00

TOWN 101,000

PROPERTY TAXPAYER'S BILL OF RIGHTS

The Total Assessed Value of this property is:

The Uniform Percentage of Value used to establish assessments in your municipality was:

The assessor estimates the Full Market Value of this property as of July 1, 2012 was:

147,600 If you feel your assessment is too high, you have the right to seek a reduction in the future. For further information, please talk to your assessor or go to www.cattco.org/real_property. Please note that the period for filing complaints

on the above assessment has passed.

For more information, call your assessor at 716/492-0961

Exemption	<u>Value Tax Purpose Full Value Estimate</u>	Exemption	Value <u>Tax Purpose</u>	Full Value Estimate
Cvet C/t	20,000 COUNTY/TOWN 20,000	Aged C/t	25,520 COUNTY	25,520
Aged C/t	25,520 TOWN 25,520			

PROPERTY TAXI	<u>ES</u>	Total Tax Levy	% Change From <u>Prior Year</u>	Taxable Assessed Value or Units	Rates per \$1000 or per Unit	Tax Amount
County Tax - 2014		974,852	6.0	102,080.00	8.311893	848.48
Medicaid		572,071	-1.1	102,080.00	4.877657	497.91
Town Tax - 2014		470,669	0.5	102,080.00	4.008312	409.17
Arcade Fire	TOTAL	51,819	8.6	147,600.00	.610259	90.07
If 65 or over, and th	is is your prima	ry residence, you may be				
eligible for a Sr. Cit	izen exemption.	You must apply by 3/1.				

Property description(s): 12/13 06 03

Penaity/Interest	Amount	<u> 1 otal Due</u>
0.00	1,845.63	1,845.63
18.46	1,845.63	1,864.09
36.91	1,845.63	1,882.54
	0.00 18.46	0.00 1,845.63 18.46 1,845.63

TOTAL TAXES DUE

\$1,845.63

Apply For Third Party Notification By: 12/15/2014

CHECK BOX [] AND RETURN ENTIRE BILL FOR RECEIPT

Bill No. 2014 TOWN & COUNTY TAXES 000274 044200 14.002-3-7.2 RECEIVER'S STUB Town of: Freedom Pay By: 01/31/2014 **Bank Code** 0.00 1.845.63 1.845.63 School: Yorkshire/pioneer 02/28/2014 18.46 1,845.63 1,864.09 Property Address: 10982 Osmun Rd TOTAL TAXES DUE 03/31/2014 1,845.63 1,882.54 36.91 \$1,845.63

Davies Cynthia, Gerald Mead Candace Davies Gloria 10982 Osmun Rd Freedom, NY 14065



* For Fiscal Year 01/01/2014 to 12/31/2014

* Warrant Date 12/11/2013

Bill No. Sequence No.

8.75

000275 249

Page No. 1 of

249 1 of 1

MAKE CHECKS PAYABLE TO:

Freedom Tax Collector 1188 Eagle Street POB 89 Sandusky, NY 14133

716-492-0961 ext 1

TO PAY IN PERSON

1188 Eagle St Mon 9:00AM-1PM Wed 1-4PM (Jan only)

Thurs 1-4PM (Jan only) & 6-9PM

Fri 9:00AM-1PM Sat 9:00AM - Noon

Davies Donald Pawela JoAnn 616 Moore Rd Freedom, NY 14065

SWIS S/B/L ADDRESS & LEGAL DESCRIPTION & CK DIGIT

044200 14.002-3-11.2 Address: Moore Rd **Town of:** Freedom

School: Yorkshire/pioneer

NYS Tax & Finance School District Code:

28,300

100.00

28,300

312 - Vac w/imprv Roll Sect. 1

Parcel Acreage: Account No. 1561

Bank Code

Estimated State Aid:

CNTY 19,991,024

TOWN 101,000

PROPERTY TAXPAYER'S BILL OF RIGHTS

The Total Assessed Value of this property is:

The **Uniform Percentage of Value** used to establish assessments in your municipality was:

The assessor estimates the **Full Market Value** of this property **as of July 1, 2012 was:**

If you feel your assessment is too high, you have the right to seek a reduction in the future. For further information, please talk to your assessor or go to www.cattco.org/real_property. Please note that the period for filing complaints

on the above assessment has passed.

Exemption	Value	Tax Purpose	Full Value Estimate	Exemption	Value	Tax Purpose	Full Value Estimate
Exchiption	v aruc	Tux Turpose	I dii value Estillate	Excliption	v aruc	Tax Turpose	Tull value Estillate

PROPERTY TAX	<u>ES</u>		% Change From	Taxable Assessed Value or Units	Rates per \$1000		
Taxing Purpose		Total Tax Levy	Prior Year	Tunusci i zisesseu Vuitue or einius	or per Unit	Tax Amount	
County Tax - 2014		974,852	6.0	28,300.00	8.311893	235.23	
Medicaid		572,071	-1.1	28,300.00	4.877657	138.04	
Town Tax - 2014		470,669	0.5	28,300.00	4.008312	113.44	
Arcade Fire	TOTAL	51,819	8.6	28,300.00	.610259	17.27	
If 65 or over, and this is your primary residence, you may be							
eligible for a Sr. Citizen exemption. You must apply by 3/1.							
For more information	For more information, call your assessor at 716/492-0961						

Property description(s): 21 06 03

Penaity/Interest	Amount	<u> 1 otai Due</u>
0.00	503.98	503.98
5.04	503.98	509.02
10.08	503.98	514.06
	0.00 5.04	0.00 503.98 5.04 503.98

TOTAL TAXES DUE

\$503.98

Apply For Third Party Notification By: 12/15/2014

Taxes paid by _____CA CH

CHECK BOX [] AND RETURN ENTIRE BILL FOR RECEIPT

Bill No. 000275 2014 TOWN & COUNTY TAXES 044200 14.002-3-11.2 RECEIVER'S STUB Town of: Freedom Pay By: 01/31/2014 **Bank Code** 0.00 503.98 503.98 School: Yorkshire/pioneer 02/28/2014 5.04 503.98 509.02 Property Address: TOTAL TAXES DUE Moore Rd 03/31/2014 10.08 503.98 514.06 \$503.98

Davies Donald Pawela JoAnn 616 Moore Rd Freedom, NY 14065



* For Fiscal Year 01/01/2014 to 12/31/2014

* Warrant Date 12/11/2013

Bill No. Sequence No.

6.60

000277 250

Page No. 1 of 1

MAKE CHECKS PAYABLE TO:

Freedom Tax Collector 1188 Eagle Street POB 89 Sandusky, NY 14133

716-492-0961 ext 1

TO PAY IN PERSON

1188 Eagle St Mon 9:00AM-1PM

Wed 1-4PM (Jan only)

Thurs 1-4PM (Jan only) & 6-9PM

Fri 9:00AM-1PM Sat 9:00AM - Noon

Davies Thomas J 11030 Rte 98 Freedom, NY 14065

SWIS S/B/L ADDRESS & LEGAL DESCRIPTION & CK DIGIT

14.002-3-18.1 044200 Address: 11030 Rte 98 Town of: Freedom

School: Yorkshire/pioneer

NYS Tax & Finance School District Code:

210 - 1 Family Res Roll Sect. 1

Parcel Acreage:

Account No.

Bank Code

CNTY 19,991,024 **Estimated State Aid:**

113,300

100.00

TOWN 101,000

PROPERTY TAXPAYER'S BILL OF RIGHTS

The Total Assessed Value of this property is:

The Uniform Percentage of Value used to establish assessments in your municipality was: The assessor estimates the Full Market Value of this property as of July 1, 2012 was:

113,300 If you feel your assessment is too high, you have the right to seek a reduction in the future. For further information, please talk to your assessor or go to www.cattco.org/real_property. Please note that the period for filing complaints

on the above assessment has passed.

For more information, call your assessor at 716/492-0961

Value Tax Purpose Full Value Estimate Value Exemption Exemption Tax Purpose Full Value Estimate

PROPERTY TAXES <u>Taxing Purpose</u>	Total Tax Levy	% Change From <u>Prior Year</u>	Taxable Assessed Value or Units	Rates per \$1000 or per Unit	Tax Amount	
County Tax - 2014	974,852	6.0	113,300.00	8.311893	941.74	
Medicaid	572,071	-1.1	113,300.00	4.877657	552.64	
Town Tax - 2014	470,669	0.5	113,300.00	4.008312	454.14	
Arcade Fire TOTAL	51,819	8.6	113,300.00	.610259	69.14	
If 65 or over, and this is your primary residence, you may be						
eligible for a Sr. Citizen exemption. You must apply by 3/1.						

Ff 430.00 Property description(s): 21 06 03

PENALTY SCHEDULE Penalty/Interest Amount **Total Due** Due By: 01/31/2014 0.00 2.017.66 2.017.66 02/28/2014 2,017.66 2,037.84 20.18 03/31/2014 40.35 2,017.66 2,058.01

TOTAL TAXES DUE

\$2,017.66

000277

Apply For Third Party Notification By: 12/15/2014

CHECK BOX [] AND RETURN ENTIRE BILL FOR RECEIPT

2014 TOWN & COUNTY TAXES RECEIVER'S STUB

Pay By: 01/31/2014 0.00 2.017.66 2.017.66 02/28/2014 20.18 2,017.66 2,037.84 03/31/2014 40.35 2,017.66 2,058.01

TOTAL TAXES DUE \$2,017.66

044200 14.002-3-18.1

Bill No.

Bank Code

Davies Thomas J 11030 Rte 98

Yorkshire/pioneer

11030 Rte 98

Freedom

Town of:

School:

Property Address:

Freedom, NY 14065



* For Fiscal Year 01/01/2014 to 12/31/2014

* Warrant Date 12/11/2013

Bill No. Sequence No.

000278

Page No. 1 of 1

251

MAKE CHECKS PAYABLE TO:

Freedom Tax Collector 1188 Eagle Street POB 89 Sandusky, NY 14133

716-492-0961 ext 1

TO PAY IN PERSON

1188 Eagle St Mon 9:00AM-1PM

Wed 1-4PM (Jan only)

Thurs 1-4PM (Jan only) & 6-9PM

Fri 9:00AM-1PM Sat 9:00AM - Noon

Davis Katherine E 11852 Bixby Hill Rd Arcade, NY 14009

SWIS S/B/L ADDRESS & LEGAL DESCRIPTION & CK DIGIT

5.004-1-10.2 044200 Address: Bixby Hill Rd Town of: Freedom

School: Yorkshire/pioneer

NYS Tax & Finance School District Code:

312 - Vac w/imprv Roll Sect. 1 Parcel Acreage: 2.03

Account No.

Bank Code

Estimated State Aid:

4,500

4,500

100.00

CNTY 19,991,024 TOWN 101,000

PROPERTY TAXPAYER'S BILL OF RIGHTS

The Total Assessed Value of this property is:

The Uniform Percentage of Value used to establish assessments in your municipality was: The assessor estimates the Full Market Value of this property as of July 1, 2012 was:

If you feel your assessment is too high, you have the right to seek a reduction in the future. For further information, please talk to your assessor or go to www.cattco.org/real_property. Please note that the period for filing complaints

on the above assessment has passed.

For more information, call your assessor at 716/492-0961

Value Tax Purpose Full Value Estimate Value Exemption Exemption Tax Purpose Full Value Estimate

PROPERTY TAXES <u>Taxing Purpose</u>	Total Tax Levy	% Change From <u>Prior Year</u>	Taxable Assessed Value or Units	Rates per \$1000 or per Unit	Tax Amount	
County Tax - 2014	974,852	6.0	4,500.00	8.311893	37.40	
Medicaid	572,071	-1.1	4,500.00	4.877657	21.95	
Town Tax - 2014	470,669	0.5	4,500.00	4.008312	18.04	
Arcade Fire TOTAL	51,819	8.6	4,500.00	.610259	2.75	
If 65 or over, and this is your primary residence, you may be						
eligible for a Sr. Citizen exemption.	You must apply by 3/1.					

Property description(s): 24 06 04

Penaity/Interest	Amount	<u> 1 otai Due</u>
0.00	80.14	80.14
0.80	80.14	80.94
1.60	80.14	81.74
	0.00 0.80	0.00 80.14 0.80 80.14

TOTAL TAXES DUE

\$80.14

Apply For Third Party Notification By: 12/15/2014

CHECK BOX [] AND RETURN ENTIRE BILL FOR RECEIPT

Bill No. 2014 TOWN & COUNTY TAXES 000278 044200 5.004-1-10.2 RECEIVER'S STUB Town of: Freedom Pay By: 01/31/2014 **Bank Code** 0.00 80.14 80.14 School: Yorkshire/pioneer 02/28/2014 0.80 80.14 80.94 Property Address: Bixby Hill Rd TOTAL TAXES DUE 80.14 81.74 03/31/2014 1.60 \$80.14

Davis Katherine E 11852 Bixby Hill Rd Arcade, NY 14009



* For Fiscal Year 01/01/2014 to 12/31/2014

* Warrant Date 12/11/2013

Bill No. Sequence No.

2.35

000279 252

Page No. 1 of 1

MAKE CHECKS PAYABLE TO:

Freedom Tax Collector 1188 Eagle Street POB 89 Sandusky, NY 14133

716-492-0961 ext 1

TO PAY IN PERSON

1188 Eagle St Mon 9:00AM-1PM Wed 1-4PM (Jan only)

Thurs 1-4PM (Jan only) & 6-9PM

Fri 9:00AM-1PM Sat 9:00AM - Noon

Davis Katherine E 11852 Bixby Hill Rd Arcade, NY 14009

SWIS S/B/L ADDRESS & LEGAL DESCRIPTION & CK DIGIT

5.004-1-10.3 044200

Address: 11852 Bixby Hill Rd

Town of: Freedom

School: Yorkshire/pioneer

NYS Tax & Finance School District Code:

138,600

100.00

138,600

210 - 1 Family Res Roll Sect. 1

Parcel Acreage: Account No.

Bank Code

Estimated State Aid:

CNTY 19,991,024

TOWN 101,000

PROPERTY TAXPAYER'S BILL OF RIGHTS

The Total Assessed Value of this property is:

The Uniform Percentage of Value used to establish assessments in your municipality was:

The assessor estimates the Full Market Value of this property as of July 1, 2012 was:

If you feel your assessment is too high, you have the right to seek a reduction in the future. For further information, please talk to your assessor or go to www.cattco.org/real_property. Please note that the period for filing complaints on the above assessment has passed.

Exemption	<u>Value</u>	Tax Purpose	Full Value Estimate	<u>Exemption</u>	<u>Value</u>	Tax Purpose	Full Value Estimate

PROPERTY TAX	<u>ES</u>	TD-4-1 TD- T	% Change From	Taxable Assessed Value or Units	Rates per \$1000	T
Taxing Purpose		Total Tax Levy	<u>Prior Year</u>		<u>or per Unit</u>	Tax Amount
County Tax - 2014		974,852	6.0	138,600.00	8.311893	1,152.03
Medicaid		572,071	-1.1	138,600.00	4.877657	676.04
Town Tax - 2014		470,669	0.5	138,600.00	4.008312	555.55
Arcade Fire	TOTAL	51,819	8.6	138,600.00	.610259	84.58
If 65 or over, and this is your primary residence, you may be						
eligible for a Sr. Citizen exemption. You must apply by 3/1.						
For more information, call your assessor at 716/492-0961						

Property description(s): 24 06 04

Penaity/Interest	<u>Amount</u>	<u> 1 otai Due</u>
0.00	2,468.20	2,468.20
24.68	2,468.20	2,492.88
49.36	2,468.20	2,517.56
	0.00 24.68	0.00 2,468.20 24.68 2,468.20

TOTAL TAXES DUE

\$2,468.20

Apply For Third Party Notification By: 12/15/2014

Freedom

Yorkshire/pioneer

11852 Bixby Hill Rd

CHECK BOX [] AND RETURN ENTIRE BILL FOR RECEIPT

2014 TOWN & COUNTY TAXES RECEIVER'S STUB

Pay By: 01/31/2014 0.00 2,468.20 2,468.20 02/28/2014 24.68 2,468.20 03/31/2014 49.36 2,468.20

2,492.88 2,517.56

Bill No. 000279 044200 5.004-1-10.3

Bank Code

TOTAL TAXES DUE

\$2,468.20

Davis Katherine E 11852 Bixby Hill Rd Arcade, NY 14009

Town of:

School:

Property Address:



* For Fiscal Year 01/01/2014 to 12/31/2014

* Warrant Date 12/11/2013

Bill No. Sequence No.

000281

Page No.

253 1 of 1

MAKE CHECKS PAYABLE TO:

Freedom Tax Collector 1188 Eagle Street POB 89 Sandusky, NY 14133

716-492-0961 ext 1

TO PAY IN PERSON

1188 Eagle St Mon 9:00AM-1PM Wed 1-4PM (Jan only)

Thurs 1-4PM (Jan only) & 6-9PM

Fri 9:00AM-1PM Sat 9:00AM - Noon

Delaney Eugene 11700 Grove St Delevan, NY 14042

SWIS S/B/L ADDRESS & LEGAL DESCRIPTION & CK DIGIT

6.003-2-40.6 044200 Address: 1588 Green Rd Town of: Freedom

Yorkshire/pioneer School:

NYS Tax & Finance School District Code: 210 - 1 Family Res Roll Sect. 1

95,300

100.00

95,300

Parcel Dimensions: 200.00 X 193.05

Account No.

Bank Code

Estimated State Aid:

CNTY 19,991,024

TOWN 101,000

PROPERTY TAXPAYER'S BILL OF RIGHTS

The Total Assessed Value of this property is:

The Uniform Percentage of Value used to establish assessments in your municipality was: The assessor estimates the Full Market Value of this property as of July 1, 2012 was:

If you feel your assessment is too high, you have the right to seek a reduction in the future. For further information, please talk to your assessor or go to www.cattco.org/real_property. Please note that the period for filing complaints

on the above assessment has passed.

Exemption	<u>Value</u>	Tax Purpose	Full Value Estimate	Exemption	Value	Tax Purpose	Full Value Estimate
------------------	--------------	-------------	---------------------	------------------	-------	-------------	---------------------

PROPERTY TAXE Taxing Purpose	<u>S</u>	Total Tax Levy	% Change From <u>Prior Year</u>	Taxable Assessed Value or Units	Rates per \$1000 or per Unit	Tax Amount
County Tax - 2014		974,852	6.0	95,300.00	8.311893	792.12
Medicaid		572,071	-1.1	95,300.00	4.877657	464.84
Town Tax - 2014		470,669	0.5	95,300.00	4.008312	381.99
School Relevy						1,445.51
Arcade Fire	TOTAL	51,819	8.6	95,300.00	.610259	58.16
If 65 or over, and this is your primary residence, you may be						
eligible for a Sr. Citizen exemption. You must apply by 3/1.						
For more information	n, call your asse	ssor at 716/492-0961				

Property description(s): 07 06 04

PENALTY SCHEDULE	Penaity/Interest	Amount	<u> 1 otai Due</u>
Due By: 01/31/2014	0.00	3,142.62	3,142.62
02/28/2014	31.43	3,142.62	3,174.05
03/31/2014	62.85	3,142.62	3,205.47

TOTAL TAXES DUE

\$3,142.62

Apply For Third Party Notification By: 12/15/2014

CHECK BOX [] AND RETURN ENTIRE BILL FOR RECEIPT

Bill No. 000281 2014 TOWN & COUNTY TAXES 044200 6.003-2-40.6 RECEIVER'S STUB Town of: Freedom Pay By: 01/31/2014 **Bank Code** 0.00 3.142.62 3.142.62 School: Yorkshire/pioneer 02/28/2014 31.43 3,142.62 3,174.05 Property Address: 1588 Green Rd TOTAL TAXES DUE 03/31/2014 62.85 3,142.62 3,205.47 \$3,142.62

Delaney Eugene 11700 Grove St Delevan, NY 14042



* For Fiscal Year 01/01/2014 to 12/31/2014

* Warrant Date 12/11/2013

Bill No. Sequence No.

49.55

000284

Page No. 1 of 1

254

MAKE CHECKS PAYABLE TO:

Freedom Tax Collector 1188 Eagle Street POB 89 Sandusky, NY 14133

716-492-0961 ext 1

TO PAY IN PERSON

1188 Eagle St Mon 9:00AM-1PM

Wed 1-4PM (Jan only)

Thurs 1-4PM (Jan only) & 6-9PM

Fri 9:00AM-1PM Sat 9:00AM - Noon

Derkovitz Norman J Derkovitz Jeffrey N 24 Kennedy St Lancaster, NY 14086 SWIS S/B/L ADDRESS & LEGAL DESCRIPTION & CK DIGIT

23.001-1-19.1 044200 Address: Sandbank Rd Town of: Freedom

Yorkshire/pioneer School:

NYS Tax & Finance School District Code:

322 - Rural vac>10 Roll Sect. 1

Parcel Acreage: Account No.

Bank Code

CNTY 19,991,024 **Estimated State Aid:**

47,600

100.00

47,600

TOWN 101,000

PROPERTY TAXPAYER'S BILL OF RIGHTS The Total Assessed Value of this property is:

The Uniform Percentage of Value used to establish assessments in your municipality was: The assessor estimates the Full Market Value of this property as of July 1, 2012 was:

If you feel your assessment is too high, you have the right to seek a reduction in the future. For further information, please talk to your assessor or go to www.cattco.org/real_property. Please note that the period for filing complaints

on the above assessment has passed.

on the above assessment has passed.							
Exemption	Value	Tax Purpose	Full Value Estimate	<u>Exemption</u>	Value	Tax Purpose	Full Value Estimate

PROPERTY TAXES Taxing Purpose	Total Tax Levy	% Change From <u>Prior Year</u>	Taxable Assessed Value or Units	Rates per \$1000 or per Unit	Tax Amount	
County Tax - 2014	974,852	6.0	47,600.00	8.311893	395.65	
Medicaid	572,071	-1.1	47,600.00	4.877657	232.18	
Town Tax - 2014	470,669	0.5	47,600.00	4.008312	190.80	
Famersville Fire TOTAL	20,463	15.3	47,600.00	1.016363	48.38	
If 65 or over, and this is your primary residence, you may be						
eligible for a Sr. Citizen exemption. You must apply by 3/1.						
For more information, call your asses	ssor at 716/492-0961					

Property description(s): 34 06 03

Ff 440.30

PENALTY SCHEDULE	Penalty/Interest	Amount	Total Due
Due By: 01/31/2014	0.00	867.01	867.01
02/28/2014	8.67	867.01	875.68
03/31/2014	17.34	867.01	884.35

TOTAL TAXES DUE

\$867.01

Apply For Third Party Notification By: 12/15/2014

CHECK BOX [] AND RETURN ENTIRE BILL FOR RECEIPT

Bill No. 000284 2014 TOWN & COUNTY TAXES 044200 23.001-1-19.1 RECEIVER'S STUB Freedom Town of: Pay By: 01/31/2014 **Bank Code** 0.00 867.01 867.01 School: Yorkshire/pioneer 02/28/2014 8.67 867.01 875.68 Property Address: Sandbank Rd TOTAL TAXES DUE 03/31/2014 17.34 867.01 884.35 \$867.01

Derkovitz Norman J Derkovitz Jeffrey N 24 Kennedy St Lancaster, NY 14086



* For Fiscal Year 01/01/2014 to 12/31/2014

* Warrant Date 12/11/2013

Bill No. Sequence No.

9.60

000285 255

1 of 1

Page No.

MAKE CHECKS PAYABLE TO:

Freedom Tax Collector 1188 Eagle Street POB 89 Sandusky, NY 14133

716-492-0961 ext 1

TO PAY IN PERSON

1188 Eagle St Mon 9:00AM-1PM

Wed 1-4PM (Jan only)

Thurs 1-4PM (Jan only) & 6-9PM

Fri 9:00AM-1PM Sat 9:00AM - Noon

DeRouche Richard A 1890 Edmunds Rd Freedom, NY 14065

SWIS S/B/L ADDRESS & LEGAL DESCRIPTION & CK DIGIT

13.004-1-6.7 044200

Address: 1890 Edmunds Rd

Town of: Freedom

Yorkshire/pioneer School:

NYS Tax & Finance School District Code:

210 - 1 Family Res Roll Sect. 1

Parcel Acreage: Account No.

Bank Code

CNTY 19,991,024 **Estimated State Aid:**

94,800

100.00

TOWN 101,000

PROPERTY TAXPAYER'S BILL OF RIGHTS

The Total Assessed Value of this property is:

The Uniform Percentage of Value used to establish assessments in your municipality was:

The assessor estimates the Full Market Value of this property as of July 1, 2012 was:

94,800 If you feel your assessment is too high, you have the right to seek a reduction in the future. For further information, please talk to your assessor or go to www.cattco.org/real_property. Please note that the period for filing complaints

on the above assessment has passed.

For more information, call your assessor at 716/492-0961

Value Tax Purpose Full Value Estimate Value Exemption Exemption Tax Purpose Full Value Estimate 12,000 COUNTY/TOWN Wvet C/t 12,000

PROPERTY TAX	ŒS.		% Change From	Taxable Assessed Value or Units	Rates per \$1000	
Taxing Purpose		Total Tax Levy	Prior Year		or per Unit	Tax Amount
County Tax - 2014		974,852	6.0	82,800.00	8.311893	688.22
Medicaid		572,071	-1.1	82,800.00	4.877657	403.87
Town Tax - 2014		470,669	0.5	82,800.00	4.008312	331.89
Arcade Fire	TOTAL	51,819	8.6	94,800.00	.610259	57.85
If 65 or over, and the	his is your prima	ry residence, you may be				
eligible for a Sr. Ci	tizen exemption.	You must apply by 3/1.				

Property description(s): 12/13 06 04

PENALTY SCHEDULE	Penaity/Interest	<u>Amount</u>	Total Due
Due By: 01/31/2014	0.00	1,481.83	1,481.83
02/28/2014	14.82	1,481.83	1,496.65
03/31/2014	29.64	1,481.83	1,511.47

TOTAL TAXES DUE

\$1,481.83

Apply For Third Party Notification By: 12/15/2014

CHECK BOX [] AND RETURN ENTIRE BILL FOR RECEIPT

Bill No. 000285 2014 TOWN & COUNTY TAXES 044200 13.004-1-6.7 RECEIVER'S STUB Freedom Town of: Pay By: 01/31/2014 **Bank Code** 0.00 1,481.83 1,481.83 School: Yorkshire/pioneer 02/28/2014 14.82 1,481.83 1,496.65 Property Address: TOTAL TAXES DUE 1890 Edmunds Rd 03/31/2014 29.64 1,481.83 1,511.47 \$1,481.83

DeRouche Richard A 1890 Edmunds Rd Freedom, NY 14065



* For Fiscal Year 01/01/2014 to 12/31/2014

* Warrant Date 12/11/2013

Bill No. Sequence No.

000286 256

Page No.

1 of 1

MAKE CHECKS PAYABLE TO:

Freedom Tax Collector 1188 Eagle Street POB 89 Sandusky, NY 14133

716-492-0961 ext 1

TO PAY IN PERSON

1188 Eagle St Mon 9:00AM-1PM

Wed 1-4PM (Jan only)

Thurs 1-4PM (Jan only) & 6-9PM

Fri 9:00AM-1PM Sat 9:00AM - Noon

Dick Jack F Dick Ann M 1519 Green Rd Freedom, NY 14065 SWIS S/B/L ADDRESS & LEGAL DESCRIPTION & CK DIGIT

14.001-1-5.1 044200 Address: 1551 Green Rd

Town of: Freedom School: Yorkshire/pioneer

NYS Tax & Finance School District Code:

22,000

100.00

22,000

322 - Rural vac>10 Roll Sect. 1

10.55

Parcel Acreage:

Account No.

Estimated State Aid:

Bank Code

CNTY 19,991,024

TOWN 101,000

PROPERTY TAXPAYER'S BILL OF RIGHTS

The Total Assessed Value of this property is:

The Uniform Percentage of Value used to establish assessments in your municipality was:

The assessor estimates the Full Market Value of this property as of July 1, 2012 was:

If you feel your assessment is too high, you have the right to seek a reduction in the future. For further information, please talk to your assessor or go to www.cattco.org/real_property. Please note that the period for filing complaints

on the above assessment has passed.

Exemption	Value	Tax Purpose	Full Value Estimate	Exemption	Value	Tax Purpose	Full Value Estimate

PROPERTY TAXES <u>Taxing Purpose</u>	<u>S</u>	Total Tax Levy	% Change From <u>Prior Year</u>	Taxable Assessed Value or Units	Rates per \$1000 or per Unit	Tax Amount
County Tax - 2014		974,852	6.0	22,000.00	8.311893	182.86
Medicaid		572,071	-1.1	22,000.00	4.877657	107.31
Town Tax - 2014		470,669	0.5	22,000.00	4.008312	88.18
School Relevy						333.69
Arcade Fire	TOTAL	51,819	8.6	22,000.00	.610259	13.43
If 65 or over, and this	is your prima	ry residence, you may be				

eligible for a Sr. Citizen exemption. You must apply by 3/1. For more information, call your assessor at 716/492-0961 Taxes from one or more prior levies remain due and owing as of

12/10/12. For payment information contact the County Treasurers Office at 716/701-3296 or 716/938-2290.

CONTINUED FAILURE TO PAY ALL OF THE TAXES LEVIED AGAINST THE

PROPERTY WILL RESULT IN THE LOSS OF YOUR PROPERTY.

Property description(s): 06 06 03

PENALTY SCHEDULE	Penalty/Interest	<u>Amount</u>	Total Due	TOTAL
Due By: 01/31/2014	0.00	725.47	725.47	TOTAL
02/28/2014	7.25	725.47	732.72	
03/31/2014	14.51	725.47	739.98	

L TAXES DUE

\$725.47

000286

Apply For Third Party Notification By: 12/15/2014

Yorkshire/pioneer

1551 Green Rd

CHECK BOX [] AND RETURN ENTIRE BILL FOR RECEIPT

2014 TOWN & COUNTY TAXES RECEIVER'S STUB Town of: Freedom

Pay By: 01/31/2014 0.00 725.47 725.47 02/28/2014 7.25 725.47 732.72 03/31/2014 14.51 725.47 739.98

TOTAL TAXES DUE \$725.47

044200 14.001-1-5.1

Bill No.

Bank Code

** Prior Taxes Due **

Dick Jack F Dick Ann M 1519 Green Rd Freedom, NY 14065

School:

Property Address:



* For Fiscal Year 01/01/2014 to 12/31/2014

* Warrant Date 12/11/2013

Bill No. Sequence No.

000287 257

Page No.

1 of 1

MAKE CHECKS PAYABLE TO:

Freedom Tax Collector 1188 Eagle Street POB 89 Sandusky, NY 14133

716-492-0961 ext 1

TO PAY IN PERSON

1188 Eagle St Mon 9:00AM-1PM

Wed 1-4PM (Jan only)

Thurs 1-4PM (Jan only) & 6-9PM

Fri 9:00AM-1PM Sat 9:00AM - Noon

Dick Jack F Dick Ann M 1519 Green Rd Freedom, NY 14065

SWIS S/B/L ADDRESS & LEGAL DESCRIPTION & CK DIGIT

14.005-1-1.1 044200 Address: 1519 Green Rd Town of: Freedom

Yorkshire/pioneer School:

NYS Tax & Finance School District Code:

77,900

100.00

77,900

210 - 1 Family Res Roll Sect. 1 **Parcel Dimensions:** 163.00 X 240.00

Account No.

Bank Code

Estimated State Aid:

CNTY 19,991,024

TOWN 101,000

PROPERTY TAXPAYER'S BILL OF RIGHTS

The Total Assessed Value of this property is:

The Uniform Percentage of Value used to establish assessments in your municipality was:

The assessor estimates the Full Market Value of this property as of July 1, 2012 was:

If you feel your assessment is too high, you have the right to seek a reduction in the future. For further information, please talk to your assessor or go to www.cattco.org/real_property. Please note that the period for filing complaints

on the above assessment has passed.

Exemption	Value	Tax Purpose	Full Value Estimate	Exemption	Value	Tax Purpose	Full Value Estimate
Exchiption	V arac	Tax Turpose	I dil Valde Estillate	Excliption	v aruc	Tax Turpose	Tull value Estillate

x Amount
647.50
379.97
312.25
733.58
47.54
19.14
2

If 65 or over, and this is your primary residence, you may be eligible for a Sr. Citizen exemption. You must apply by 3/1.

For more information, call your assessor at 716/492-0961

Taxes from one or more prior levies remain due and owing as of

12/10/12. For payment information contact the County Treasurers

Office at 716/701-3296 or 716/938-2290.

CONTINUED FAILURE TO PAY ALL OF THE TAXES LEVIED AGAINST THE

Property description(s): 06/39 06 03

Penaity/Interest	Amount	<u> 1 otai Due</u>
0.00	2,139.98	2,139.98
21.40	2,139.98	2,161.38
42.80	2,139.98	2,182.78
	0.00 21.40	0.00 2,139.98 21.40 2,139.98

TOTAL TAXES DUE

\$2,139.98

000287

Apply For Third Party Notification By: 12/15/2014

Yorkshire/pioneer

1519 Green Rd

CHECK BOX [] AND RETURN ENTIRE BILL FOR RECEIPT

2014 TOWN & COUNTY TAXES RECEIVER'S STUB Town of: Freedom

Pay By: 01/31/2014 0.00 2.139.98 2.139.98 02/28/2014 21.40 2,139.98 2,161.38

Dick Jack F Dick Ann M 1519 Green Rd Freedom, NY 14065

School:

Property Address:

2,182.78 03/31/2014 42.80 2,139.98

TOTAL TAXES DUE \$2,139,98

044200 14.005-1-1.1

** Prior Taxes Due **

Bill No.

Bank Code



* For Fiscal Year 01/01/2014 to 12/31/2014

* Warrant Date 12/11/2013

Bill No. Sequence No.

109.55

Page No.

000288

258 1 of 1

SWIS S/B/L ADDRESS & LEGAL DESCRIPTION & CK DIGIT

MAKE CHECKS PAYABLE TO:

Freedom Tax Collector 1188 Eagle Street POB 89 Sandusky, NY 14133

716-492-0961 ext 1

TO PAY IN PERSON 1188 Eagle St Mon 9:00AM-1PM Wed 1-4PM (Jan only) Thurs 1-4PM (Jan only) & 6-9PM

> Fri 9:00AM-1PM Sat 9:00AM - Noon

Diehl Helmut Diehl Sonja

5285 Vista Ave

Williamsville, NY 14221

13.004-1-7 044200

Address: 1983 Edmunds Rd

Town of: Freedom

School: Yorkshire/pioneer

NYS Tax & Finance School District Code:

240 - Rural res Roll Sect. 1

Parcel Acreage: Account No. 0541

Bank Code

CNTY 19,991,024 **Estimated State Aid:** 158,600

100.00

158,600

TOWN 101,000

PROPERTY TAXPAYER'S BILL OF RIGHTS

The Total Assessed Value of this property is:

The Uniform Percentage of Value used to establish assessments in your municipality was:

The assessor estimates the Full Market Value of this property as of July 1, 2012 was:

If you feel your assessment is too high, you have the right to seek a reduction in the future. For further information, please talk to your assessor or go to www.cattco.org/real_property. Please note that the period for filing complaints on the above assessment has passed.

Value Tax Purpose Full Value Estimate Value Exemption Exemption Tax Purpose Full Value Estimate

PROPERTY TAX Taxing Purpose	<u>ES</u>	<u>Total Tax Levy</u>	% Change From <u>Prior Year</u>	Taxable Assessed Value or Units	Rates per \$1000 or per Unit	Tax Amount
County Tax - 2014		974,852	6.0	158,600.00	8.311893	1,318.27
Medicaid		572,071	-1.1	158,600.00	4.877657	773.60
Town Tax - 2014		470,669	0.5	158,600.00	4.008312	635.72
Arcade Fire	TOTAL	51,819	8.6	158,600.00	.610259	96.79
If 65 or over, and this is your primary residence, you may be						
eligible for a Sr. Citizen exemption. You must apply by 3/1.						
For more information	on, call your asse	essor at 716/492-0961				

Property description(s): 12 06 04

Penaity/Interest	Amount	<u> 1 otai Due</u>
0.00	2,824.38	2,824.38
28.24	2,824.38	2,852.62
56.49	2,824.38	2,880.87
	0.00 28.24	0.00 2,824.38 28.24 2,824.38

TOTAL TAXES DUE

\$2,824.38

000288

13.004-1-7

Apply For Third Party Notification By: 12/15/2014

CHECK BOX [] AND RETURN ENTIRE BILL FOR RECEIPT

Bill No. 2014 TOWN & COUNTY TAXES RECEIVER'S STUB 044200 Town of: Freedom Pay By: 01/31/2014 **Bank Code** 0.00 2.824.38 2.824.38 School: Yorkshire/pioneer 02/28/2014 28.24 2,824.38 2,852.62

Property Address: 1983 Edmunds Rd TOTAL TAXES DUE 03/31/2014 56.49 2,824.38 2,880.87 \$2,824.38 Diehl Helmut

Diehl Sonia 5285 Vista Ave Williamsville, NY 14221



* For Fiscal Year 01/01/2014 to 12/31/2014

* Warrant Date 12/11/2013

Bill No. Sequence No.

51.69

000289 259

Page No. 1 of 1

MAKE CHECKS PAYABLE TO:

Freedom Tax Collector 1188 Eagle Street POB 89 Sandusky, NY 14133

716-492-0961 ext 1

TO PAY IN PERSON 1188 Eagle St Mon 9:00AM-1PM Wed 1-4PM (Jan only) Thurs 1-4PM (Jan only) & 6-9PM

Fri 9:00AM-1PM Sat 9:00AM - Noon

Diehl Helmut A Sonja M 5285 Vista Ave

Williamsville, NY 14221

SWIS S/B/L ADDRESS & LEGAL DESCRIPTION & CK DIGIT

14.003-1-1 044200

Address: 1983 Edmunds Rd

Town of: Freedom

School: Yorkshire/pioneer

NYS Tax & Finance School District Code:

105 - Vac farmland Roll Sect. 1

Parcel Acreage: Account No.

Bank Code

CNTY 19,991,024 **Estimated State Aid:** 63,100

100.00

63,100

TOWN 101,000

PROPERTY TAXPAYER'S BILL OF RIGHTS

The Total Assessed Value of this property is:

The Uniform Percentage of Value used to establish assessments in your municipality was: The assessor estimates the Full Market Value of this property as of July 1, 2012 was:

If you feel your assessment is too high, you have the right to seek a reduction in the future. For further information, please talk to your assessor or go to www.cattco.org/real_property. Please note that the period for filing complaints

on the above assessment has passed.

Exemption	<u>Value</u>	Tax Purpose	Full Value Estimate	Exemption	Value	Tax Purpose	Full Value Estimate
------------------	--------------	-------------	---------------------	------------------	-------	-------------	---------------------

PROPERTY TAX	KES		% Change From	Taxable Assessed Value or Units	Rates per \$1000	
Taxing Purpose		Total Tax Levy	Prior Year	Tunuse Tassessed Value of Chills	or per Unit	Tax Amount
County Tax - 2014	ļ	974,852	6.0	63,100.00	8.311893	524.48
Medicaid		572,071	-1.1	63,100.00	4.877657	307.78
Town Tax - 2014		470,669	0.5	63,100.00	4.008312	252.92
Arcade Fire	TOTAL	51,819	8.6	63,100.00	.610259	38.51
If 65 or over, and this is your primary residence, you may be						
eligible for a Sr. Citizen exemption. You must apply by 3/1.						
For more information, call your assessor at 716/492-0961						

Property description(s): 04 06 03

PENALTY SCHEDULE	renaity/interest	Amount	1 otal Due
Due By: 01/31/2014	0.00	1,123.69	1,123.69
02/28/2014	11.24	1,123.69	1,134.93
03/31/2014	22.47	1,123.69	1,146.16

TOTAL TAXES DUE

\$1,123.69

Apply For Third Party Notification By: 12/15/2014

CHECK BOX [] AND RETURN ENTIRE BILL FOR RECEIPT

Bill No. 2014 TOWN & COUNTY TAXES 000289 044200 RECEIVER'S STUB 14.003-1-1 Town of: Freedom Pay By: 01/31/2014 **Bank Code** 0.00 1.123.69 1.123.69 School: Yorkshire/pioneer 02/28/2014 11.24 1,123.69 1,134.93 Property Address: 1983 Edmunds Rd TOTAL TAXES DUE 03/31/2014 22.47 1,123.69 1,146.16 \$1,123.69

Diehl Helmut A Sonia M 5285 Vista Ave Williamsville, NY 14221



* For Fiscal Year 01/01/2014 to 12/31/2014

* Warrant Date 12/11/2013

Bill No. Sequence No.

000291

Page No.

260 1 of 1

MAKE CHECKS PAYABLE TO:

Freedom Tax Collector 1188 Eagle Street POB 89 Sandusky, NY 14133

716-492-0961 ext 1

1188 Eagle St Mon 9:00AM-1PM Wed 1-4PM (Jan only)

TO PAY IN PERSON

Thurs 1-4PM (Jan only) & 6-9PM

Fri 9:00AM-1PM Sat 9:00AM - Noon

Dixon Richard T Dixon Debra A

2425 California Hill Rd Delevan, NY 14042

SWIS S/B/L ADDRESS & LEGAL DESCRIPTION & CK DIGIT

13.002-1-24.9 044200

Address: 2425 California Hill Rd

Town of: Freedom

School: Yorkshire/pioneer

NYS Tax & Finance School District Code:

210 - 1 Family Res Roll Sect. 1

Parcel Acreage: 2.80

Account No.

Bank Code

Estimated State Aid:

CNTY 19,991,024

TOWN 101,000

PROPERTY TAXPAYER'S BILL OF RIGHTS

The Total Assessed Value of this property is:

For more information, call your assessor at 716/492-0961

99,500

The Uniform Percentage of Value used to establish assessments in your municipality was: 100.00 The assessor estimates the Full Market Value of this property as of July 1, 2012 was: 99,500

If you feel your assessment is too high, you have the right to seek a reduction in the future. For further information, please talk to your assessor or go to www.cattco.org/real_property. Please note that the period for filing complaints on the above assessment has passed.

Value Tax Purpose Full Value Estimate Value Exemption Exemption Tax Purpose Full Value Estimate

PROPERTY TAXE	<u>S</u>		% Change From	Taxable Assessed Value or Units	Rates per \$1000	
Taxing Purpose		Total Tax Levy	Prior Year		or per Unit	Tax Amount
County Tax - 2014		974,852	6.0	99,500.00	8.311893	827.03
Medicaid		572,071	-1.1	99,500.00	4.877657	485.33
Town Tax - 2014		470,669	0.5	99,500.00	4.008312	398.83
Delevan Fire	TOTAL	9,000	0.0	99,500.00	.386094	38.42
If 65 or over, and this is your primary residence, you may be						
eligible for a Sr. Citizen exemption. You must apply by 3/1.						

Property description(s): 29 06 04

PENALTY SCHEDU	LE renaity/interest	Amount	<u> 1 otai Due</u>
Due By: 01/31/2014	0.00	1,749.61	1,749.61
02/28/2014	17.50	1,749.61	1,767.11
03/31/2014	34.99	1,749.61	1,784.60

TOTAL TAXES DUE

34.99

\$1,749.61

000291

\$1,749.61

Apply For Third Party Notification By: 12/15/2014

1,784.60

CHECK BOX [] AND RETURN ENTIRE BILL FOR RECEIPT

Bill No. 2014 TOWN & COUNTY TAXES 044200 13.002-1-24.9 RECEIVER'S STUB Town of: Freedom Pay By: 01/31/2014 **Bank Code** 0.00 1,749.61 1,749.61 School: Yorkshire/pioneer 02/28/2014 17.50 1,749.61 1,767.11 Property Address: 2425 California Hill Rd TOTAL TAXES DUE

03/31/2014

Dixon Richard T Dixon Debra A 2425 California Hill Rd Delevan, NY 14042



1,749.61

* For Fiscal Year 01/01/2014 to 12/31/2014

* Warrant Date 12/11/2013

Bill No. Sequence No.

Page No.

000292

1 of 1

261

MAKE CHECKS PAYABLE TO:

Freedom Tax Collector

Sandusky, NY 14133

716-492-0961 ext 1

1188 Eagle Street POB 89

TO PAY IN PERSON 1188 Eagle St Mon 9:00AM-1PM

> Wed 1-4PM (Jan only) Thurs 1-4PM (Jan only) & 6-9PM

Fri 9:00AM-1PM Sat 9:00AM - Noon

Dollas Edward J Dollas Rebecca J

5771 Woodside Rd Springville, NY 14141 SWIS S/B/L ADDRESS & LEGAL DESCRIPTION & CK DIGIT

6.003-1-15 044200 Address: 11794 Rte 98 Town of: Freedom

Yorkshire/pioneer School:

NYS Tax & Finance School District Code:

270 - Mfg housing Roll Sect. 1 **Parcel Dimensions:** 100.00 X 271.00

Account No.

Bank Code

CNTY 19,991,024 **Estimated State Aid:**

27,200

100.00

27,200

TOWN 101,000

PROPERTY TAXPAYER'S BILL OF RIGHTS

The Total Assessed Value of this property is:

For more information, call your assessor at 716/492-0961

The Uniform Percentage of Value used to establish assessments in your municipality was: The assessor estimates the Full Market Value of this property as of July 1, 2012 was:

If you feel your assessment is too high, you have the right to seek a reduction in the future. For further information, please talk to your assessor or go to www.cattco.org/real_property. Please note that the period for filing complaints on the above assessment has passed.

Value Tax Purpose Full Value Estimate Value Exemption Exemption Tax Purpose Full Value Estimate

PROPERTY TAX Taxing Purpose	ŒS	Total Tax Levy	% Change From <u>Prior Year</u>	Taxable Assessed Value or Units	Rates per \$1000 or per Unit	Tax Amount
County Tax - 2014	-	974,852	6.0	27,200.00	8.311893	226.08
Medicaid		572,071	-1.1	27,200.00	4.877657	132.67
Town Tax - 2014		470,669	0.5	27,200.00	4.008312	109.03
Arcade Fire	TOTAL	51,819	8.6	27,200.00	.610259	16.60
If 65 or over, and this is your primary residence, you may be						
eligible for a Sr. Citizen exemption. You must apply by 3/1.						

Property description(s): 07 06 04

Penaity/Interest	Amount	<u> 1 otai Due</u>
0.00	484.38	484.38
4.84	484.38	489.22
9.69	484.38	494.07
	0.00 4.84	0.00 484.38 4.84 484.38

TOTAL TAXES DUE

\$484.38

Apply For Third Party Notification By: 12/15/2014

CHECK BOX [] AND RETURN ENTIRE BILL FOR RECEIPT

Bill No. 000292 2014 TOWN & COUNTY TAXES RECEIVER'S STUB 044200 6.003-1-15 Town of: Freedom Pay By: 01/31/2014 **Bank Code** 0.00 484.38 484.38 School: Yorkshire/pioneer 02/28/2014 4.84 484.38 489.22 Property Address: 11794 Rte 98 TOTAL TAXES DUE 9.69 03/31/2014 484.38 494.07 \$484.38

Dollas Edward J Dollas Rebecca J 5771 Woodside Rd Springville, NY 14141



* For Fiscal Year 01/01/2014 to 12/31/2014

* Warrant Date 12/11/2013

Bill No. Sequence No.

000293

Page No.

262

1 of 1

MAKE CHECKS PAYABLE TO:

Freedom Tax Collector 1188 Eagle Street POB 89 Sandusky, NY 14133

716-492-0961 ext 1

TO PAY IN PERSON

1188 Eagle St Mon 9:00AM-1PM

Wed 1-4PM (Jan only)

Thurs 1-4PM (Jan only) & 6-9PM

Fri 9:00AM-1PM Sat 9:00AM - Noon

Domblewski Patricia 10317 Sandbank Rd Freedom, NY 14065

PROPERTY TAXPAYER'S BILL OF RIGHTS

The Total Assessed Value of this property is:

SWIS S/B/L ADDRESS & LEGAL DESCRIPTION & CK DIGIT

23.001-1-19.7 044200

Address: 10317 Sandbank Rd

Town of: Freedom

School: Yorkshire/pioneer

NYS Tax & Finance School District Code:

240 - Rural res Roll Sect. 1

74.45

Parcel Acreage:

Account No. 1460

Bank Code

Estimated State Aid:

CNTY 19,991,024 TOWN 101,000

266,300

The Uniform Percentage of Value used to establish assessments in your municipality was: 100.00 The assessor estimates the Full Market Value of this property as of July 1, 2012 was: 266,300

If you feel your assessment is too high, you have the right to seek a reduction in the future. For further information, please talk to your assessor or go to www.cattco.org/real_property. Please note that the period for filing complaints on the above assessment has passed.

Value Tax Purpose Full Value Estimate Value Exemption Exemption Tax Purpose Full Value Estimate

PROPERTY TAXES Taxing Purpose	Total Tax Levy	% Change From Prior Year	Taxable Assessed Value or Units	Rates per \$1000 or per Unit	Tax Amount		
							
County Tax - 2014	974,852	6.0	266,300.00	8.311893	2,213.46		
Medicaid	572,071	-1.1	266,300.00	4.877657	1,298.92		
Town Tax - 2014	470,669	0.5	266,300.00	4.008312	1,067.41		
Famersville Fire TOTAL	20,463	15.3	266,300.00	1.016363	270.66		
If 65 or over, and this is your primary residence, you may be							
eligible for a Sr. Citizen exemption. You must apply by 3/1.							

Ff 440.30 Property description(s): 34 06 03

For more information, call your assessor at 716/492-0961

PENALTY SCHEDULE	Penalty/Interest	Amount	Total Due
Due By: 01/31/2014	0.00	4,850.45	4,850.45
02/28/2014	48.50	4,850.45	4,898.95
03/31/2014	97.01	4,850.45	4,947.46

TOTAL TAXES DUE

\$4,850.45

Apply For Third Party Notification By: 12/15/2014

Freedom

Yorkshire/pioneer

10317 Sandbank Rd

CHECK BOX [] AND RETURN ENTIRE BILL FOR RECEIPT

2014 TOWN & COUNTY TAXES RECEIVER'S STUB

Pay By: 01/31/2014 0.00 4.850.45 4.850.45 02/28/2014 48.50 4,850.45 4,898.95 97.01 03/31/2014 4,850.45 4,947.46

Bank Code TOTAL TAXES DUE

Bill No.

\$4,850.45

044200 23.001-1-19.7

000293

Domblewski Patricia 10317 Sandbank Rd Freedom, NY 14065

Town of:

School:



* For Fiscal Year 01/01/2014 to 12/31/2014

* Warrant Date 12/11/2013

Bill No. Sequence No.

000294 263

Page No. 1 of 1

MAKE CHECKS PAYABLE TO:

Freedom Tax Collector 1188 Eagle Street POB 89 Sandusky, NY 14133

716-492-0961 ext 1

TO PAY IN PERSON

1188 Eagle St Mon 9:00AM-1PM

Wed 1-4PM (Jan only)

Thurs 1-4PM (Jan only) & 6-9PM

Fri 9:00AM-1PM Sat 9:00AM - Noon

Domes Robert I Domes Marilyn L 961 Bray Rd Arcade, NY 14009 SWIS S/B/L ADDRESS & LEGAL DESCRIPTION & CK DIGIT

6.003-4-5 044200 Address: 961 Bray Rd Town of: Freedom

School: Yorkshire/pioneer

NYS Tax & Finance School District Code:

210 - 1 Family Res Roll Sect. 1 200.00 X 200.00

Parcel Dimensions:

123,900

100.00

123,900

Account No.

Bank Code

Estimated State Aid:

CNTY 19,991,024

TOWN 101,000

PROPERTY TAXPAYER'S BILL OF RIGHTS

The Total Assessed Value of this property is:

The Uniform Percentage of Value used to establish assessments in your municipality was:

The assessor estimates the Full Market Value of this property as of July 1, 2012 was:

If you feel your assessment is too high, you have the right to seek a reduction in the future. For further information, please talk to your assessor or go to www.cattco.org/real_property. Please note that the period for filing complaints on the above assessment has passed.

Value Tax Purpose Full Value Estimate Value Exemption Exemption Tax Purpose Full Value Estimate

PROPERTY TAXE	<u>ES</u>		% Change From	Taxable Assessed Value or Units	Rates per \$1000	
Taxing Purpose		Total Tax Levy	<u>Prior Year</u>		<u>or per Unit</u>	Tax Amount
County Tax - 2014		974,852	6.0	123,900.00	8.311893	1,029.84
Medicaid		572,071	-1.1	123,900.00	4.877657	604.34
Town Tax - 2014		470,669	0.5	123,900.00	4.008312	496.63
Arcade Fire	TOTAL	51,819	8.6	123,900.00	.610259	75.61
If 65 or over, and this is your primary residence, you may be						
eligible for a Sr. Citizen exemption. You must apply by 3/1.						

Roger Abell Sub Div Property description(s): 32 06 03

For more information, call your assessor at 716/492-0961

PENALTY SCHEDULE	Penalty/Interest	<u>Amount</u>	Total Due
Due By: 01/31/2014	0.00	2,206.42	2,206.42
02/28/2014	22.06	2,206.42	2,228.48
03/31/2014	44.13	2,206.42	2,250.55

TOTAL TAXES DUE

\$2,206.42

Apply For Third Party Notification By: 12/15/2014

CHECK BOX [] AND RETURN ENTIRE BILL FOR RECEIPT

Bill No. 000294 2014 TOWN & COUNTY TAXES RECEIVER'S STUB 044200 6.003-4-5 Freedom Town of: Pay By: 01/31/2014 **Bank Code** 0.00 2,206,42 2,206,42 School: Yorkshire/pioneer 02/28/2014 22.06 2,206.42 2,228.48 Property Address: TOTAL TAXES DUE 961 Bray Rd 03/31/2014 44.13 2,206.42 2,250.55 \$2,206.42

Domes Robert I Domes Marilyn L 961 Bray Rd Arcade, NY 14009



* For Fiscal Year 01/01/2014 to 12/31/2014

* Warrant Date 12/11/2013

Bill No. Sequence No.

000295 264

Page No. 1 of 1

MAKE CHECKS PAYABLE TO:

Freedom Tax Collector 1188 Eagle Street POB 89 Sandusky, NY 14133

716-492-0961 ext 1

TO PAY IN PERSON

1188 Eagle St Mon 9:00AM-1PM Wed 1-4PM (Jan only)

Thurs 1-4PM (Jan only) & 6-9PM

Fri 9:00AM-1PM Sat 9:00AM - Noon

Dominesey Lawrence 3008 Route 39 W Arcade, NY 14009

SWIS S/B/L ADDRESS & LEGAL DESCRIPTION & CK DIGIT

23.002-1-11 044200

Address: 10273 Osmun Rd

Town of: Freedom

School: Yorkshire/pioneer

NYS Tax & Finance School District Code:

24,400

100.00

24,400

312 - Vac w/imprv Roll Sect. 1

Parcel Acreage: Account No.

10.10

Estimated State Aid:

Bank Code

CNTY 19,991,024

TOWN 101,000

PROPERTY TAXPAYER'S BILL OF RIGHTS

The Total Assessed Value of this property is:

The Uniform Percentage of Value used to establish assessments in your municipality was:

The assessor estimates the Full Market Value of this property as of July 1, 2012 was:

If you feel your assessment is too high, you have the right to seek a reduction in the future. For further information, please talk to your assessor or go to www.cattco.org/real_property. Please note that the period for filing complaints

on the above assessment has passed.

For more information, call your assessor at 716/492-0961

Value Tax Purpose Full Value Estimate Value Exemption Exemption Tax Purpose Full Value Estimate

PROPERTY TAXES Taxing Purpose	Total Tax Levy	% Change From <u>Prior Year</u>	Taxable Assessed Value or Units	Rates per \$1000 or per Unit	Tax Amount	
County Tax - 2014	974,852	6.0	24,400.00	8.311893	202.81	
Medicaid	572,071	-1.1	24,400.00	4.877657	119.01	
Town Tax - 2014	470,669	0.5	24,400.00	4.008312	97.80	
Famersville Fire TOTAL	20,463	15.3	24,400.00	1.016363	24.80	
If 65 or over, and this is your primar	y residence, you may be					
eligible for a Sr. Citizen exemption. You must apply by 3/1.						

Property description(s): 18 06 03

renaity/interest	Amount	1 otal Due
0.00	444.42	444.42
4.44	444.42	448.86
8.89	444.42	453.31
	0.00 4.44	0.00 444.42 4.44 444.42

TOTAL TAXES DUE

\$444,42

Apply For Third Party Notification By: 12/15/2014

CHECK BOX [] AND RETURN ENTIRE BILL FOR RECEIPT

Bill No. 2014 TOWN & COUNTY TAXES 000295 044200 RECEIVER'S STUB 23.002-1-11 Town of: Freedom 444.42 Bank Code Pay By: 01/31/2014 0.00 444.42 School: Yorkshire/pioneer 02/28/2014 4.44 444.42 448.86 Property Address: 10273 Osmun Rd TOTAL TAXES DUE 444.42 03/31/2014 8.89 453.31 \$444.42

Dominesey Lawrence 3008 Route 39 W Arcade, NY 14009



* For Fiscal Year 01/01/2014 to 12/31/2014

* Warrant Date 12/11/2013

Bill No. Sequence No.

000296

Roll Sect. 1

Page No.

265 1 of 1

MAKE CHECKS PAYABLE TO:

Freedom Tax Collector 1188 Eagle Street POB 89

716-492-0961 ext 1

Sandusky, NY 14133

TO PAY IN PERSON

1188 Eagle St Mon 9:00AM-1PM Wed 1-4PM (Jan only)

Thurs 1-4PM (Jan only) & 6-9PM

Fri 9:00AM-1PM Sat 9:00AM - Noon

Donathen James Donathen Mary Ellen 131 Tralee Ter East Amherst, 14051

SWIS S/B/L ADDRESS & LEGAL DESCRIPTION & CK DIGIT

6.004-1-21 044200

Address: Scotch/Blooming Hill Rd

Town of: Freedom

School: Yorkshire/pioneer

NYS Tax & Finance School District Code:

270 - Mfg housing Parcel Acreage:

1.00

Account No.

Bank Code

CNTY 19,991,024 **Estimated State Aid:** 11.300

100.00

TOWN 101,000

PROPERTY TAXPAYER'S BILL OF RIGHTS

The Total Assessed Value of this property is:

The Uniform Percentage of Value used to establish assessments in your municipality was: The assessor estimates the Full Market Value of this property as of July 1, 2012 was:

11.300 If you feel your assessment is too high, you have the right to seek a reduction in the future. For further information, please talk to your assessor or go to www.cattco.org/real_property. Please note that the period for filing complaints

on the above assessment has passed.

For more information, call your assessor at 716/492-0961

Value Tax Purpose Full Value Estimate Value Exemption Exemption Tax Purpose Full Value Estimate

PROPERTY TAXE	<u>S</u>		% Change From	Taxable Assessed Value or Units	Rates per \$1000	
Taxing Purpose		Total Tax Levy	Prior Year	Tunus Tabbesseu Vunue of Chins	or per Unit	Tax Amount
County Tax - 2014		974,852	6.0	11,300.00	8.311893	93.92
Medicaid		572,071	-1.1	11,300.00	4.877657	55.12
Town Tax - 2014		470,669	0.5	11,300.00	4.008312	45.29
Arcade Fire	TOTAL	51,819	8.6	11,300.00	.610259	6.90
If 65 or over, and this is your primary residence, you may be						
eligible for a Sr. Citizen exemption. You must apply by 3/1.						

Property description(s): 07 06 03 Blooming Hill Sd Lot 17 Ff 196.0 PENALTY SCHEDULE Penalty/Interest Amount **Total Due** Due By: 01/31/2014 0.00 201.23 201.23 02/28/2014 201.23 203.24 2.01 03/31/2014 4.02 201.23 205.25

TOTAL TAXES DUE

\$201.23

\$201.23

Apply For Third Party Notification By: 12/15/2014

CHECK BOX [] AND RETURN ENTIRE BILL FOR RECEIPT

Bill No. 000296 2014 TOWN & COUNTY TAXES RECEIVER'S STUB 044200 6.004-1-21 Town of: Freedom Pay By: 01/31/2014 **Bank Code** 0.00 201.23 201.23 School: Yorkshire/pioneer 02/28/2014 2.01 201.23 203.24 Property Address: Scotch/Blooming Hill Rd TOTAL TAXES DUE 03/31/2014 4.02 201.23 205.25

Donathen James Donathen Mary Ellen 131 Tralee Ter East Amherst, 14051



* For Fiscal Year 01/01/2014 to 12/31/2014

* Warrant Date 12/11/2013

Bill No. Sequence No.

000297

266

Page No. 1 of 1

MAKE CHECKS PAYABLE TO:

Freedom Tax Collector

Sandusky, NY 14133

716-492-0961 ext 1

1188 Eagle Street POB 89

TO PAY IN PERSON

1188 Eagle St Mon 9:00AM-1PM

Wed 1-4PM (Jan only)

Thurs 1-4PM (Jan only) & 6-9PM

Fri 9:00AM-1PM Sat 9:00AM - Noon

Donnelly Patrick Lorna Donnelly 10125 Osmun Rd

Farmersville Station.NY 14060

SWIS S/B/L ADDRESS & LEGAL DESCRIPTION & CK DIGIT

23.002-2-13.2 044200

Address: 10125 Osmum Rd

Town of: Freedom

School: Yorkshire/pioneer

NYS Tax & Finance School District Code:

42,000

100.00

210 - 1 Family Res Roll Sect. 1

Parcel Acreage: 1.61 Account No.

Bank Code

Estimated State Aid:

CNTY 19,991,024

TOWN 101,000

PROPERTY TAXPAYER'S BILL OF RIGHTS

The Total Assessed Value of this property is:

The Uniform Percentage of Value used to establish assessments in your municipality was:

The assessor estimates the Full Market Value of this property as of July 1, 2012 was:

42,000 If you feel your assessment is too high, you have the right to seek a reduction in the future. For further information, please talk to your assessor or go to www.cattco.org/real_property. Please note that the period for filing complaints

on the above assessment has passed.

<u>Exemption</u>	<u>Value</u> <u>Tax Purpose</u>	Full Value Estimate	<u>Exemption</u>	<u>Value</u> <u>Tax Purpose</u>	Full Value Estimate
Aged C/t	8,400 COUNTY	8,400	Aged C/t	8,400 TOWN	8,400

PROPERTY TAXI Taxing Purpose	<u>ES</u>	Total Tax Levy	% Change From <u>Prior Year</u>	Taxable Assessed Value or Units	Rates per \$1000 or per Unit		
County Tax - 2014		974,852	6.0	33,600.00	8.311893		
Medicaid		572,071	-1.1	33,600.00	4.877657		
Town Tax - 2014		470,669	0.5	33,600.00	4.008312		
School Relevy							
Famersville Fire	TOTAL	20,463	15.3	42,000.00	1.016363		
If 65 or over, and the	is is your prima	ry residence, you may be					
eligible for a Sr. Citi	izen exemption.	You must apply by 3/1.					
For more informatio	n, call your ass	essor at 716/492-0961					
Taxes from one or more prior levies remain due and owing as of							
12/10/12. For payment information contact the County Treasurers							
Office at 716/701-3296 or 716/938-2290.							
CONTINUED FAIL	URE TO PAY	ALL OF THE TAXES LEVIE	D AGAINST THE				

Property description(s): 17 06 03

PENALTY SCHEDULE	Penalty/Interest	Amount	Total Due	
Due By: 01/31/2014	0.00	630.39	630.39	
02/28/2014	6.30	630.39	636.69	
03/31/2014	12.61	630.39	643.00	

TOTAL TAXES DUE

\$630.39

** Prior Taxes Due **

Tax Amount 279.28 163.89 134.68 9.85 42.69

Apply For Third Party Notification By: 12/15/2014



PROPERTY WILL RESULT IN THE LOSS OF YOUR PROPERTY.

CHECK BOX [] AND RETURN ENTIRE BILL FOR RECEIPT

Bill No. 000297 2014 TOWN & COUNTY TAXES 044200 23.002-2-13.2 RECEIVER'S STUB Town of: Freedom Pay By: 01/31/2014 **Bank Code** 0.00 630.39 630.39 School: Yorkshire/pioneer 02/28/2014 6.30 630.39 636.69 Property Address: 10125 Osmum Rd TOTAL TAXES DUE 03/31/2014 630.39 643.00 12.61 \$630.39

Donnelly Patrick Lorna Donnelly 10125 Osmun Rd Farmersville Station, NY 14060



* For Fiscal Year 01/01/2014 to 12/31/2014

* Warrant Date 12/11/2013

Bill No. Sequence No.

Page No.

000298

267 1 of 1

MAKE CHECKS PAYABLE TO:

Freedom Tax Collector 1188 Eagle Street POB 89 Sandusky, NY 14133

716-492-0961 ext 1

TO PAY IN PERSON

1188 Eagle St Mon 9:00AM-1PM

Wed 1-4PM (Jan only)

Thurs 1-4PM (Jan only) & 6-9PM

Fri 9:00AM-1PM Sat 9:00AM - Noon

Downer Roger P Lora Lee PO Box 344 Delevan, NY 14042 SWIS S/B/L ADDRESS & LEGAL DESCRIPTION & CK DIGIT

13.004-1-14.2 044200

Address: 10774 Marble Springs Rd

Town of: Freedom

School: Yorkshire/pioneer

NYS Tax & Finance School District Code:

161,200

100.00

161,200

240 - Rural res Roll Sect. 1

10.00

Parcel Acreage:

Account No. 0968

Bank Code

Estimated State Aid:

CNTY 19,991,024

TOWN 101,000

PROPERTY TAXPAYER'S BILL OF RIGHTS

The Total Assessed Value of this property is:

For more information, call your assessor at 716/492-0961

The Uniform Percentage of Value used to establish assessments in your municipality was:

The assessor estimates the Full Market Value of this property as of July 1, 2012 was:

If you feel your assessment is too high, you have the right to seek a reduction in the future. For further information, please talk to your assessor or go to www.cattco.org/real_property. Please note that the period for filing complaints on the above assessment has passed.

Value Tax Purpose Full Value Estimate Value Exemption Exemption Tax Purpose Full Value Estimate

PROPERTY TAXE <u>Taxing Purpose</u>	E <u>S</u>	Total Tax Levy	% Change From <u>Prior Year</u>	Taxable Assessed Value or Units	Rates per \$1000 or per Unit	Tax Amount
County Tax - 2014		974,852	6.0	161,200.00	8.311893	1,339.88
Medicaid		572,071	-1.1	161,200.00	4.877657	786.28
Town Tax - 2014		470,669	0.5	161,200.00	4.008312	646.14
Delevan Fire	TOTAL	9,000	0.0	161,200.00	.386094	62.24
If 65 or over, and this is your primary residence, you may be						
eligible for a Sr. Citizen exemption. You must apply by 3/1.						

Property description(s): 20 06 04

Penaity/Interest	Amount	<u> 1 otai Due</u>
0.00	2,834.54	2,834.54
28.35	2,834.54	2,862.89
56.69	2,834.54	2,891.23
	0.00 28.35	0.00 2,834.54 28.35 2,834.54

TOTAL TAXES DUE

56.69

\$2,834.54

\$2,834.54

Apply For Third Party Notification By: 12/15/2014

2,891.23

CHECK BOX [] AND RETURN ENTIRE BILL FOR RECEIPT

Bill No. 000298 2014 TOWN & COUNTY TAXES 044200 13.004-1-14.2 RECEIVER'S STUB Freedom Town of: Pay By: 01/31/2014 **Bank Code** 0.00 2.834.54 2,834.54 School: Yorkshire/pioneer 02/28/2014 28.35 2,834.54 2,862.89 Property Address: TOTAL TAXES DUE 10774 Marble Springs Rd

03/31/2014

Downer Roger P Lora Lee PO Box 344 Delevan, NY 14042



2,834.54

* For Fiscal Year 01/01/2014 to 12/31/2014

* Warrant Date 12/11/2013

Bill No. Sequence No.

73.49

000300

Page No.

268 1 of 1

MAKE CHECKS PAYABLE TO:

Freedom Tax Collector 1188 Eagle Street POB 89 Sandusky, NY 14133

716-492-0961 ext 1

TO PAY IN PERSON

1188 Eagle St Mon 9:00AM-1PM

Wed 1-4PM (Jan only)

Thurs 1-4PM (Jan only) & 6-9PM

Fri 9:00AM-1PM Sat 9:00AM - Noon

Drake Inc C M 520 W Main St Arcade, NY 14009

SWIS S/B/L ADDRESS & LEGAL DESCRIPTION & CK DIGIT

5.004-1-3 044200

Address: 11993 Bixby Hill Rd

Town of: Freedom

School: Yorkshire/pioneer

NYS Tax & Finance School District Code:

312 - Vac w/imprv Roll Sect. 1

Parcel Acreage:

Account No.

Bank Code

CNTY 19,991,024 **Estimated State Aid:**

110,000

100.00

110,000

TOWN 101,000

PROPERTY TAXPAYER'S BILL OF RIGHTS

The Total Assessed Value of this property is:

The Uniform Percentage of Value used to establish assessments in your municipality was:

The assessor estimates the Full Market Value of this property as of July 1, 2012 was:

If you feel your assessment is too high, you have the right to seek a reduction in the future. For further information, please talk to your assessor or go to www.cattco.org/real_property. Please note that the period for filing complaints on the above assessment has passed.

Value Tax Purpose Full Value Estimate Value Exemption Exemption Tax Purpose Full Value Estimate Ag Dist 44,930 CO/TOWN/SCH 44,930

PROPERTY TAXI	E <u>S</u>		% Change From	Taxable Assessed Value or Units	Rates per \$1000	
Taxing Purpose		Total Tax Levy	Prior Year	Tunus Tabbesseu Vunue of Chins	or per Unit	Tax Amount
County Tax - 2014		974,852	6.0	65,070.00	8.311893	540.85
Medicaid		572,071	-1.1	65,070.00	4.877657	317.39
Town Tax - 2014		470,669	0.5	65,070.00	4.008312	260.82
Arcade Fire	TOTAL	51,819	8.6	110,000.00	.610259	67.13
If 65 or over, and this is your primary residence, you may be						
eligible for a Sr. Citizen exemption. You must apply by 3/1.						

MAY BE SUBJECT TO PAYMENT UNDER AG DIST LAW UNTIL 2017

For more information, call your assessor at 716/492-0961

Property description(s): 32 06 04

PENALTY SCHEDULE	renaity/interest	Amount	1 otal Due
Due By: 01/31/2014	0.00	1,186.19	1,186.19
02/28/2014	11.86	1,186.19	1,198.05
03/31/2014	23.72	1,186.19	1,209.91

TOTAL TAXES DUE

\$1,186.19

Apply For Third Party Notification By: 12/15/2014

CHECK BOX [] AND RETURN ENTIRE BILL FOR RECEIPT

Bill No. 000300 2014 TOWN & COUNTY TAXES RECEIVER'S STUB 044200 5.004-1-3 Freedom Town of: Pay By: 01/31/2014 **Bank Code** 0.00 1.186.19 1.186.19 School: Yorkshire/pioneer 02/28/2014 11.86 1,186.19 1,198.05 Property Address: 11993 Bixby Hill Rd TOTAL TAXES DUE 03/31/2014 1,186.19 1,209.91 23.72 \$1,186.19

Drake Inc C M 520 W Main St Arcade, NY 14009



* For Fiscal Year 01/01/2014 to 12/31/2014

* Warrant Date 12/11/2013

Bill No. Sequence No.

000301

Page No.

269 1 of 1

MAKE CHECKS PAYABLE TO:

Freedom Tax Collector 1188 Eagle Street POB 89 Sandusky, NY 14133

716-492-0961 ext 1

TO PAY IN PERSON

1188 Eagle St Mon 9:00AM-1PM

Wed 1-4PM (Jan only)

Thurs 1-4PM (Jan only) & 6-9PM

Fri 9:00AM-1PM Sat 9:00AM - Noon

Drake Milford 520 West Main St Arcade, NY 14009

SWIS S/B/L ADDRESS & LEGAL DESCRIPTION & CK DIGIT

13.002-1-26.1 044200

Address: 11545 Bixby Hill Rd

Town of: Freedom

School: Yorkshire/pioneer

NYS Tax & Finance School District Code:

120 - Field crops Roll Sect. 1

Parcel Acreage: 196.75

Account No.

Value

Bank Code

CNTY 19,991,024 **Estimated State Aid:**

220,900

100.00

220,900

Tax Purpose

TOWN 101,000

Full Value Estimate

PROPERTY TAXPAYER'S BILL OF RIGHTS

The Total Assessed Value of this property is:

The Uniform Percentage of Value used to establish assessments in your municipality was: The assessor estimates the Full Market Value of this property as of July 1, 2012 was:

If you feel your assessment is too high, you have the right to seek a reduction in the future. For further information,

please talk to your assessor or go to www.cattco.org/real_property. Please note that the period for filing complaints on the above assessment has passed.

E-11 Volue Feti Exemption

<u>value</u>	Tax Purpose	Full Value Estima
138,743	CO/TOWN/SCH	138,743

Ag Dist	138,743 CO/TOWN/SCH	138,743		

PROPERTY TAXE Taxing Purpose	<u>S</u>	Total Tax Levy	% Change From <u>Prior Year</u>	Taxable Assessed Value or Units	Rates per \$1000 or per Unit	Tax Amount
County Tax - 2014		974,852	6.0	82,157.00	8.311893	682.88
Medicaid		572,071	-1.1	82,157.00	4.877657	400.73
Town Tax - 2014		470,669	0.5	82,157.00	4.008312	329.31
Delevan Fire	TOTAL	9,000	0.0	220,900.00	.386094	85.29
If 65 or over, and this	s is your prima	ry residence, you may be				
eligible for a Sr. Citiz	zen exemption.	You must apply by 3/1.				

MAY BE SUBJECT TO PAYMENT UNDER AG DIST LAW UNTIL 2017

For more information, call your assessor at 716/492-0961

Property description(s): 30 06 03

PENALTY SCHEDULE	Penalty/Interest	Amount	Total Due
Due By: 01/31/2014	0.00	1,498.21	1,498.21
02/28/2014	14.98	1,498.21	1,513.19
03/31/2014	29.96	1.498.21	1.528.17

TOTAL TAXES DUE

Exemption

\$1,498.21

\$1,498.21

Apply For Third Party Notification By: 12/15/2014

CHECK BOX [] AND RETURN ENTIRE BILL FOR RECEIPT

Bill No. 000301 2014 TOWN & COUNTY TAXES 044200 13.002-1-26.1 RECEIVER'S STUB Freedom Town of: Pay By: 01/31/2014 **Bank Code** 0.00 1,498,21 1,498.21 School: Yorkshire/pioneer 02/28/2014 14.98 1,498.21 1,513.19 Property Address: 11545 Bixby Hill Rd TOTAL TAXES DUE 03/31/2014 29.96 1,498.21 1,528.17

Drake Milford 520 West Main St Arcade, NY 14009



* For Fiscal Year 01/01/2014 to 12/31/2014

* Warrant Date 12/11/2013

Bill No. Sequence No.

000302 270

Page No. 1 of 1

MAKE CHECKS PAYABLE TO:

Freedom Tax Collector 1188 Eagle Street POB 89

716-492-0961 ext 1

Sandusky, NY 14133

TO PAY IN PERSON

1188 Eagle St Mon 9:00AM-1PM Wed 1-4PM (Jan only)

Thurs 1-4PM (Jan only) & 6-9PM

Fri 9:00AM-1PM Sat 9:00AM - Noon

Drake Milford C 520 W Main St Arcade, NY 14009 SWIS S/B/L ADDRESS & LEGAL DESCRIPTION & CK DIGIT

5.004-1-33.1 044200

Address: 1301 Bixby Hill Rd

Town of: Freedom

School: Yorkshire/pioneer

NYS Tax & Finance School District Code:

228,600

100.00

105 - Vac farmland Roll Sect. 1

Parcel Acreage: 243.45 Account No. 0192

Estimated State Aid:

Bank Code

CNTY 19,991,024

TOWN 101,000

PROPERTY TAXPAYER'S BILL OF RIGHTS

The Total Assessed Value of this property is:

The Uniform Percentage of Value used to establish assessments in your municipality was:

The assessor estimates the Full Market Value of this property as of July 1, 2012 was:

228,600 If you feel your assessment is too high, you have the right to seek a reduction in the future. For further information,

please talk to your assessor or go to www.cattco.org/real_property. Please note that the period for filing complaints on the above assessment has passed.

<u>Exemption</u>	Value <u>Tax Purpose</u> I	Full Value Estimate	<u>Exemption</u>	Value	Tax Purpose	Full Value Estimate
Ag Dist	109,272 CO/TOWN/SCH	109,272				

PROPERTY TAXE	<u>S</u>		% Change From	Taxable Assessed Value or Units	Rates per \$1000	
Taxing Purpose		Total Tax Levy	Prior Year	Tunus Tabbesseu Vunue of Chins	or per Unit	Tax Amount
County Tax - 2014		974,852	6.0	119,328.00	8.311893	991.84
Medicaid		572,071	-1.1	119,328.00	4.877657	582.04
Town Tax - 2014		470,669	0.5	119,328.00	4.008312	478.30
Delevan Fire	TOTAL	9,000	0.0	228,600.00	.386094	88.26
If 65 or over, and this	s is your prima	ry residence, you may be				
eligible for a Sr. Citiz	zen exemption.	You must apply by 3/1.				

MAY BE SUBJECT TO PAYMENT UNDER AG DIST LAW UNTIL 2017

For more information, call your assessor at 716/492-0961

Property description(s): 31 06 04

PENALTY SCHEDULE	Penalty/Interest Amount		Total Due	
Due By: 01/31/2014	0.00	2,140.44	2,140.44	
02/28/2014	21.40	2,140.44	2,161.84	
03/31/2014	42.81	2,140.44	2,183.25	

TOTAL TAXES DUE

\$2,140.44

Apply For Third Party Notification By: 12/15/2014

CHECK BOX [] AND RETURN ENTIRE BILL FOR RECEIPT

Bill No. 000302 2014 TOWN & COUNTY TAXES 044200 5.004-1-33.1 RECEIVER'S STUB Town of: Freedom Pay By: 01/31/2014 **Bank Code** 0.00 2.140.44 2,140,44 School: Yorkshire/pioneer 02/28/2014 21.40 2,140.44 2,161.84 Property Address: 1301 Bixby Hill Rd TOTAL TAXES DUE 03/31/2014 2,140.44 2,183.25 42.81 \$2,140.44

Drake Milford C 520 W Main St Arcade, NY 14009



* For Fiscal Year 01/01/2014 to 12/31/2014

* Warrant Date 12/11/2013

Bill No. Sequence No.

25.35

000304 271

Page No.

1 of 1

MAKE CHECKS PAYABLE TO:

Freedom Tax Collector 1188 Eagle Street POB 89 Sandusky, NY 14133

716-492-0961 ext 1

TO PAY IN PERSON

1188 Eagle St Mon 9:00AM-1PM Wed 1-4PM (Jan only)

Thurs 1-4PM (Jan only) & 6-9PM

Fri 9:00AM-1PM

Sat 9:00AM - Noon

Dryden Christine A 10900 Witt Rd Freedom, NY 14065

SWIS S/B/L ADDRESS & LEGAL DESCRIPTION & CK DIGIT

14.004-1-9.3 044200 Address: 10900 Witt Rd Town of: Freedom

School: Yorkshire/pioneer

NYS Tax & Finance School District Code:

75.500

100.00

75.500

240 - Rural res Roll Sect. 1 Parcel Acreage:

Account No. 1201

Bank Code

Estimated State Aid:

CNTY 19,991,024

TOWN 101,000

PROPERTY TAXPAYER'S BILL OF RIGHTS

The Total Assessed Value of this property is:

For more information, call your assessor at 716/492-0961

The Uniform Percentage of Value used to establish assessments in your municipality was: The assessor estimates the Full Market Value of this property as of July 1, 2012 was:

If you feel your assessment is too high, you have the right to seek a reduction in the future. For further information,

please talk to your assessor or go to www.cattco.org/real_property. Please note that the period for filing complaints on the above assessment has passed.

Value Tax Purpose Full Value Estimate Value Exemption Exemption Tax Purpose Full Value Estimate

PROPERTY TAXES <u>Taxing Purpose</u>	Total Tax Levy	% Change From <u>Prior Year</u>	Taxable Assessed Value or Units	Rates per \$1000 or per Unit	Tax Amount
County Tax - 2014	974,852	6.0	75,500.00	8.311893	627.55
Medicaid	572,071	-1.1	75,500.00	4.877657	368.26
Town Tax - 2014	470,669	0.5	75,500.00	4.008312	302.63
School Relevy					697.18
Arcade Fire TOTAL	51,819	8.6	75,500.00	.610259	46.07
If 65 or over, and this is your primary	y residence, you may be				
eligible for a Sr. Citizen exemption.	You must apply by 3/1.				

Property description(s): 04 06 03

Penaity/Interest	Amount	<u> 1 otal Due</u>
0.00	2,041.69	2,041.69
20.42	2,041.69	2,062.11
40.83	2,041.69	2,082.52
	20.42	0.00 2,041.69 20.42 2,041.69

TOTAL TAXES DUE

\$2,041.69

Apply For Third Party Notification By: 12/15/2014

CHECK BOX [] AND RETURN ENTIRE BILL FOR RECEIPT

Bill No. 2014 TOWN & COUNTY TAXES 000304 044200 14.004-1-9.3 RECEIVER'S STUB Town of: Freedom Pay By: 01/31/2014 **Bank Code** 0.00 2.041.69 2.041.69 School: Yorkshire/pioneer 02/28/2014 20.42 2,041.69 2,062.11 Property Address: 10900 Witt Rd TOTAL TAXES DUE 03/31/2014 40.83 2,041.69 2,082.52 \$2,041.69

Dryden Christine A 10900 Witt Rd Freedom, NY 14065



* For Fiscal Year 01/01/2014 to 12/31/2014

* Warrant Date 12/11/2013

Bill No. Sequence No.

000305 272

Page No. 1 of 1

MAKE CHECKS PAYABLE TO:

Freedom Tax Collector 1188 Eagle Street POB 89 Sandusky, NY 14133

716-492-0961 ext 1

TO PAY IN PERSON

1188 Eagle St Mon 9:00AM-1PM

Wed 1-4PM (Jan only)

Thurs 1-4PM (Jan only) & 6-9PM

Fri 9:00AM-1PM Sat 9:00AM - Noon

Drvndas David Dryndas Wendy 11339 Hughes Rd Freedom, NY 14065

SWIS S/B/L ADDRESS & LEGAL DESCRIPTION & CK DIGIT

14.002-1-20.2 044200

Address: 11339 Hughes Rd

Town of: Freedom

School: Yorkshire/pioneer

NYS Tax & Finance School District Code:

91,900

100.00

91.900

210 - 1 Family Res Roll Sect. 1

Parcel Acreage: Account No.

Bank Code

CNTY 19,991,024 **Estimated State Aid:**

1.85

TOWN 101,000

PROPERTY TAXPAYER'S BILL OF RIGHTS

The Total Assessed Value of this property is:

The Uniform Percentage of Value used to establish assessments in your municipality was:

The assessor estimates the Full Market Value of this property as of July 1, 2012 was:

If you feel your assessment is too high, you have the right to seek a reduction in the future. For further information, please talk to your assessor or go to www.cattco.org/real_property. Please note that the period for filing complaints on the above assessment has passed.

Exemption	Value	Tax Purpose	Full Value Estimate	Exemption	Value	Tax Purpose	Full Value Estimate
Exchiption	v aruc	Tux Turpose	I dii value Estillate	Excliption	v aruc	Tax Turpose	Tull value Estillate

PROPERTY TAX Taxing Purpose	<u>ES</u>	Total Tax Levy	% Change From Prior Year	Taxable Assessed Value or Units	Rates per \$1000 or per Unit	Tax Amount
Tuning Turpose		Total Tax Devy	THOI TOUT		or per cine	Tux minount
County Tax - 2014		974,852	6.0	91,900.00	8.311893	763.86
Medicaid		572,071	-1.1	91,900.00	4.877657	448.26
Town Tax - 2014		470,669	0.5	91,900.00	4.008312	368.36
Arcade Fire	TOTAL	51,819	8.6	91,900.00	.610259	56.08
If 65 or over, and the	nis is your prima	ry residence, you may be				
eligible for a Sr. Ci	tizen exemption.	You must apply by 3/1.				
For more information	on, call your ass	essor at 716/492-0961				

Property description(s): 22 06 03

PENALTY SCHEDULE	Penalty/Interest	<u>Amount</u>	Total Due
Due By: 01/31/2014	0.00	1,636.56	1,636.56
02/28/2014	16.37	1,636.56	1,652.93
03/31/2014	32.73	1.636.56	1.669.29

TOTAL TAXES DUE

\$1,636.56

\$1,636.56

Apply For Third Party Notification By: 12/15/2014

CHECK BOX [] AND RETURN ENTIRE BILL FOR RECEIPT

Bill No. 000305 2014 TOWN & COUNTY TAXES 044200 14.002-1-20.2 RECEIVER'S STUB Freedom Town of: Pay By: 01/31/2014 **Bank Code** 0.00 1.636.56 1,636.56 School: Yorkshire/pioneer 02/28/2014 16.37 1,636.56 1,652.93 Property Address: 11339 Hughes Rd TOTAL TAXES DUE 03/31/2014 32.73 1,636.56 1,669.29

Dryndas David Dryndas Wendy 11339 Hughes Rd Freedom, NY 14065



* For Fiscal Year 01/01/2014 to 12/31/2014

* Warrant Date 12/11/2013

Bill No. Sequence No.

000306

Page No.

MAKE CHECKS PAYABLE TO:

Freedom Tax Collector 1188 Eagle Street POB 89 Sandusky, NY 14133

716-492-0961 ext 1

TO PAY IN PERSON

1188 Eagle St Mon 9:00AM-1PM Wed 1-4PM (Jan only)

Thurs 1-4PM (Jan only) & 6-9PM

Fri 9:00AM-1PM Sat 9:00AM - Noon

Drvndas David Dryndas Wendy 11339 Hughes Rd Freedom, NY 14065

SWIS S/B/L ADDRESS & LEGAL DESCRIPTION & CK DIGIT

044200 14.002-1-20.3 Address: Hughes Rd Town of: Freedom

School: Yorkshire/pioneer

NYS Tax & Finance School District Code:

312 - Vac w/imprv Roll Sect. 1 1.85

Parcel Acreage:

Account No. 1028

Bank Code

CNTY 19,991,024 **Estimated State Aid:**

26,600

100.00

26,600

TOWN 101,000

PROPERTY TAXPAYER'S BILL OF RIGHTS

The Total Assessed Value of this property is:

The Uniform Percentage of Value used to establish assessments in your municipality was: The assessor estimates the Full Market Value of this property as of July 1, 2012 was:

If you feel your assessment is too high, you have the right to seek a reduction in the future. For further information,

please talk to your assessor or go to www.cattco.org/real_property. Please note that the period for filing complaints on the above assessment has passed.

Exemption	<u>Value</u>	Tax Purpose	Full Value Estimate	Exemption	Value	Tax Purpose	Full Value Estimate
------------------	--------------	-------------	---------------------	------------------	-------	-------------	---------------------

PROPERTY TAX Taxing Purpose	<u>ES</u>	Total Tax Levy	% Change From Prior Year	Taxable Assessed Value or Units	Rates per \$1000 or per Unit	Tax Amount	
							
County Tax - 2014		974,852	6.0	26,600.00	8.311893	221.10	
Medicaid		572,071	-1.1	26,600.00	4.877657	129.75	
Town Tax - 2014		470,669	0.5	26,600.00	4.008312	106.62	
Arcade Fire	TOTAL	51,819	8.6	26,600.00	.610259	16.23	
If 65 or over, and this is your primary residence, you may be							
eligible for a Sr. Citizen exemption. You must apply by 3/1.							
For more information	For more information, call your assessor at 716/492-0961						

Property description(s): 22 06 03

PENALTY SCHEDULE	Penaity/Interest	<u>Amount</u>	Total Due
Due By: 01/31/2014	0.00	473.70	473.70
02/28/2014	4.74	473.70	478.44
03/31/2014	9.47	473.70	483.17

TOTAL TAXES DUE

\$473.70

Apply For Third Party Notification By: 12/15/2014

CHECK BOX [] AND RETURN ENTIRE BILL FOR RECEIPT

Bill No. 2014 TOWN & COUNTY TAXES 000306 044200 14.002-1-20.3 RECEIVER'S STUB Town of: Freedom 473.70 Bank Code Pay By: 01/31/2014 0.00 473.70 School: Yorkshire/pioneer 02/28/2014 4.74 473.70 478.44 Property Address: TOTAL TAXES DUE Hughes Rd 03/31/2014 9.47 473.70 483.17 \$473.70

Dryndas David Dryndas Wendy 11339 Hughes Rd Freedom, NY 14065



* For Fiscal Year 01/01/2014 to 12/31/2014

* Warrant Date 12/11/2013

Bill No. Sequence No.

000307 274

Page No.

1 of 1

MAKE CHECKS PAYABLE TO:

Freedom Tax Collector 1188 Eagle Street POB 89 Sandusky, NY 14133

716-492-0961 ext 1

TO PAY IN PERSON

1188 Eagle St Mon 9:00AM-1PM

Wed 1-4PM (Jan only)

Thurs 1-4PM (Jan only) & 6-9PM

Fri 9:00AM-1PM Sat 9:00AM - Noon

Drvndas Wendv M Dryndas David W 11339 Hughes Rd Freedom, NY 14065

SWIS S/B/L ADDRESS & LEGAL DESCRIPTION & CK DIGIT

14.002-1-20.1 044200

Address: 11345 Hughes Rd

Town of: Freedom

School: Yorkshire/pioneer

NYS Tax & Finance School District Code:

116,900

100.00

116,900

210 - 1 Family Res Roll Sect. 1

Parcel Acreage:

Account No.

Bank Code

CNTY 19,991,024 **Estimated State Aid:**

2.80

TOWN 101,000

Full Value Estimate

PROPERTY TAXPAYER'S BILL OF RIGHTS

The Total Assessed Value of this property is:

For more information, call your assessor at 716/492-0961

The Uniform Percentage of Value used to establish assessments in your municipality was:

The assessor estimates the Full Market Value of this property as of July 1, 2012 was:

If you feel your assessment is too high, you have the right to seek a reduction in the future. For further information, please talk to your assessor or go to www.cattco.org/real_property. Please note that the period for filing complaints

on the above assessment has passed. Value Tax Purpose Full Value Estimate Value Exemption Exemption Tax Purpose

PROPERTY TAX	ES		% Change From	Taxable Assessed Value or Units	Rates per \$1000		
Taxing Purpose		Total Tax Levy	Prior Year		or per Unit	Tax Amount	
County Tax - 2014		974,852	6.0	116,900.00	8.311893	971.66	
Medicaid		572,071	-1.1	116,900.00	4.877657	570.20	
Town Tax - 2014		470,669	0.5	116,900.00	4.008312	468.57	
Arcade Fire	TOTAL	51,819	8.6	116,900.00	.610259	71.34	
If 65 or over, and this is your primary residence, you may be							
eligible for a Sr. Cit	eligible for a Sr. Citizen exemption. You must apply by 3/1.						

Property description(s): 22 06 03

renaity/interest	Amount	<u> 10tai Due</u>
0.00	2,081.77	2,081.77
20.82	2,081.77	2,102.59
41.64	2,081.77	2,123.41
	0.00 20.82	0.00 2,081.77 20.82 2,081.77

TOTAL TAXES DUE

\$2,081.77

Apply For Third Party Notification By: 12/15/2014

CHECK BOX [] AND RETURN ENTIRE BILL FOR RECEIPT

Bill No. 2014 TOWN & COUNTY TAXES 000307 044200 14.002-1-20.1 RECEIVER'S STUB Town of: Freedom Pay By: 01/31/2014 **Bank Code** 0.00 2.081.77 2.081.77 School: Yorkshire/pioneer 02/28/2014 20.82 2,081.77 2,102.59 Property Address: 11345 Hughes Rd TOTAL TAXES DUE 2,081.77 03/31/2014 41.64 2,123.41 \$2,081.77

Dryndas Wendy M Dryndas David W 11339 Hughes Rd Freedom, NY 14065



* For Fiscal Year 01/01/2014 to 12/31/2014

* Warrant Date 12/11/2013

Bill No. Sequence No.

Page No.

000308

1 of 1

Roll Sect. 1

275

MAKE CHECKS PAYABLE TO:

Freedom Tax Collector 1188 Eagle Street POB 89 Sandusky, NY 14133

716-492-0961 ext 1

1188 Eagle St Mon 9:00AM-1PM Wed 1-4PM (Jan only)

TO PAY IN PERSON

Thurs 1-4PM (Jan only) & 6-9PM

Fri 9:00AM-1PM Sat 9:00AM - Noon

Dufour Joseph Dufour Cindy Hebert Cora 4255 Sunshine Rd Henderson, TN 38340

SWIS S/B/L ADDRESS & LEGAL DESCRIPTION & CK DIGIT

044200 6.003-4-35 Address: Sunset Ln Town of: Freedom

Yorkshire/pioneer School:

NYS Tax & Finance School District Code:

7,200

7,200

100.00

314 - Rural vac<10 Parcel Acreage: 1.69 Account No.

Bank Code

Estimated State Aid:

CNTY 19,991,024

TOWN 101,000

PROPERTY TAXPAYER'S BILL OF RIGHTS

The Total Assessed Value of this property is:

The Uniform Percentage of Value used to establish assessments in your municipality was: The assessor estimates the Full Market Value of this property as of July 1, 2012 was:

If you feel your assessment is too high, you have the right to seek a reduction in the future. For further information, please talk to your assessor or go to www.cattco.org/real_property. Please note that the period for filing complaints

on the above assessment has passed.

Exemption	<u>Value</u>	Tax Purpose	Full Value Estimate	Exemption	Value	Tax Purpose	Full Value Estimate
------------------	--------------	-------------	---------------------	------------------	-------	-------------	---------------------

PROPERTY TAXES <u>Taxing Purpose</u>		Total Tax Levy	% Change From <u>Prior Year</u>	Taxable Assessed Value or Units	Rates per \$1000 or per Unit	Tax Amount
County Tax - 2014		974,852	6.0	7,200.00	8.311893	59.85
Medicaid		572,071	-1.1	7,200.00	4.877657	35.12
Town Tax - 2014		470,669	0.5	7,200.00	4.008312	28.86
Arcade Fire	TOTAL	51,819	8.6	7,200.00	.610259	4.39
If 65 or over, and this is your primary residence, you may be						
eligible for a Sr. Citizen exemption. You must apply by 3/1.						
For more information,	call your assess	sor at 716/492-0961				

Property description(s): 31 06 03 Roger Abell Sub Div

PENALTY SCHEDULE	Penaity/Interest	<u>Amount</u>	Total Due
Due By: 01/31/2014	0.00	128.22	128.22
02/28/2014	1.28	128.22	129.50
03/31/2014	2.56	128.22	130.78

TOTAL TAXES DUE

\$128.22

Apply For Third Party Notification By: 12/15/2014

CHECK BOX [] AND RETURN ENTIRE BILL FOR RECEIPT

Bill No. 2014 TOWN & COUNTY TAXES 000308 044200 RECEIVER'S STUB 6.003-4-35 Town of: Freedom 128.22 Bank Code Pay By: 01/31/2014 0.00 128.22 School: Yorkshire/pioneer 02/28/2014 1.28 128.22 129.50 TOTAL TAXES DUE Property Address: Sunset Ln 03/31/2014 2.56 128.22 130.78 \$128.22

Dufour Joseph Dufour Cindy Hebert Cora 4255 Sunshine Rd Henderson, TN 38340



* For Fiscal Year 01/01/2014 to 12/31/2014

* Warrant Date 12/11/2013

Bill No. Sequence No.

1.96

000309 276

Page No.

276 1 of 1

MAKE CHECKS PAYABLE TO:

Freedom Tax Collector 1188 Eagle Street POB 89 Sandusky, NY 14133

716-492-0961 ext 1

TO PAY IN PERSON

1188 Eagle St Mon 9:00AM-1PM Wed 1-4PM (Jan only)

Thurs 1-4PM (Jan only) & 6-9PM

Fri 9:00AM-1PM Sat 9:00AM - Noon

Dufour Joseph Dufour Cindy 4255 Sunshine Rd Henderson, TN 38340

SWIS S/B/L ADDRESS & LEGAL DESCRIPTION & CK DIGIT

044200 6.003-4-36

Address: 11730 Sunset Ln

Town of: Freedom

School: Yorkshire/pioneer

NYS Tax & Finance School District Code:

271 - Mfg housings Roll Sect. 1

33,200

100.00

33,200

Parcel Acreage: Account No. 0016

Estimated State Aid:

Bank Code

CNTY 19,991,024

TOWN 101,000

PROPERTY TAXPAYER'S BILL OF RIGHTS

The Total Assessed Value of this property is:

The **Uniform Percentage of Value** used to establish assessments in your municipality was: The assessor estimates the **Full Market Value** of this property **as of July 1, 2012 was:**

If you feel your assessment is too high, you have the right to seek a reduction in the future. For further information, please talk to your assessor or go to www.cattco.org/real_property. Please note that the period for filing complaints

on the above assessment has passed.

Exemption	Value	Tax Purpose	Full Value Estimate	Exemption	Value	Tax Purpose	Full Value Estimate
Exchiption	v aruc	Tux Turpose	I dii value Estillate	Excliption	v aruc	Tax Turpose	Tull value Estillate

PROPERTY TAXES	<u> </u>		% Change From	Taxable Assessed Value or Units	Rates per \$1000		
Taxing Purpose		Total Tax Levy	Prior Year		or per Unit	Tax Amount	
County Tax - 2014		974,852	6.0	33,200.00	8.311893	275.95	
Medicaid		572,071	-1.1	33,200.00	4.877657	161.94	
Town Tax - 2014		470,669	0.5	33,200.00	4.008312	133.08	
Arcade Fire	TOTAL	51,819	8.6	33,200.00	.610259	20.26	
If 65 or over, and this is your primary residence, you may be							
eligible for a Sr. Citizen exemption. You must apply by 3/1.							
For more information,	For more information, call your assessor at 716/492-0961						

Property description(s): 31 06 03 Roger Abell Sub Div

PENALTY SCHEDULE	Penaity/Interest	<u>Amount</u>	Total Due
Due By: 01/31/2014	0.00	591.23	591.23
02/28/2014	5.91	591.23	597.14
03/31/2014	11.82	591.23	603.05

TOTAL TAXES DUE

\$591.23

Apply For Third Party Notification By: 12/15/2014

Taxes paid by _____CA CF

CHECK BOX [] AND RETURN ENTIRE BILL FOR RECEIPT

Bill No. 2014 TOWN & COUNTY TAXES 000309 044200 RECEIVER'S STUB 6.003-4-36 Freedom Town of: Pay By: 01/31/2014 Bank Code 0.00 591.23 591.23 School: Yorkshire/pioneer 02/28/2014 5.91 591.23 597.14 TOTAL TAXES DUE Property Address: 11730 Sunset Ln 03/31/2014 11.82 591.23 603.05 \$591.23

Dufour Joseph Dufour Cindy 4255 Sunshine Rd Henderson, TN 38340



* For Fiscal Year 01/01/2014 to 12/31/2014

* Warrant Date 12/11/2013

Bill No. Sequence No.

5.75

000310 277

Page No.

277 1 of 1

MAKE CHECKS PAYABLE TO:

Freedom Tax Collector
1188 Eagle Street POB 89

Sandusky, NY 14133 716-492-0961 ext 1 TO PAY IN PERSON

1188 Eagle St Mon 9:00AM-1PM Wed 1-4PM (Jan only)

wed 1-4PM (Jan only)

Thurs 1-4PM (Jan only) & 6-9PM

Fri 9:00AM-1PM Sat 9:00AM - Noon

Dunn Riley O Dunn Patricia A 23 Windridge Ln Hamburg, NY 14075 SWIS S/B/L ADDRESS & LEGAL DESCRIPTION & CK DIGIT

044200 6.004-1-37.1 Address: Hagerdon Rd

Town of:

School: Yorkshire/pioneer

Freedom

NYS Tax & Finance School District Code:

314 - Rural vac<10 **Roll Sect.** 1

Parcel Acreage: Account No. 0244

Account No. 0242

Bank Code

Estimated State Aid: CNTY 19,991,024

12,000

100.00

12,000

TOWN 101,000

PROPERTY TAXPAYER'S BILL OF RIGHTS

The Total Assessed Value of this property is:

The **Uniform Percentage of Value** used to establish assessments in your municipality was:

The assessor estimates the Full Market Value of this property as of July 1, 2012 was:

If you feel your assessment is too high, you have the right to seek a reduction in the future. For further information, please talk to your assessor or go to www.cattco.org/real_property. Please note that the period for filing complaints

on the above assessment has passed.

For more information, call your assessor at 716/492-0961

<u>Exemption</u> <u>Value Tax Purpose</u> <u>Full Value Estimate</u> <u>Exemption</u> <u>Value Tax Purpose</u> <u>Full Value Estimate</u>

PROPERTY TAXES <u>Taxing Purpose</u>		Total Tax Levy	% Change From <u>Prior Year</u>	Taxable Assessed Value or Units	Rates per \$1000 or per Unit	Tax Amount
County Tax - 2014		974,852	6.0	12,000.00	8.311893	99.74
Medicaid		572,071	-1.1	12,000.00	4.877657	58.53
Town Tax - 2014		470,669	0.5	12,000.00	4.008312	48.10
Arcade Fire	TOTAL	51,819	8.6	12,000.00	.610259	7.32
If 65 or over, and this is your primary residence, you may be						
eligible for a Sr. Citizer	n exemption.	You must apply by 3/1.				

Property description(s): 06 06 03

PENALTY SCHEDULE	Penalty/Interest	<u>Amount</u>	Total Due
Due By: 01/31/2014	0.00	213.69	213.69
02/28/2014	2.14	213.69	215.83
03/31/2014	4.27	213.69	217.96

TOTAL TAXES DUE

\$213.69

Apply For Third Party Notification By: 12/15/2014

Taxes paid by _____CA CH

CHECK BOX [] AND RETURN ENTIRE BILL FOR RECEIPT

Bill No. 2014 TOWN & COUNTY TAXES 000310 044200 6.004-1-37.1 RECEIVER'S STUB Town of: Freedom Pay By: 01/31/2014 **Bank Code** 0.00 213.69 213.69 School: Yorkshire/pioneer 02/28/2014 2.14 213.69 215.83 Property Address: TOTAL TAXES DUE Hagerdon Rd 03/31/2014 4.27 213.69 217.96 \$213.69

Dunn Riley O Dunn Patricia A 23 Windridge Ln Hamburg, NY 14075



* For Fiscal Year 01/01/2014 to 12/31/2014

* Warrant Date 12/11/2013

Bill No. Sequence No.

1.12

000311

Page No.

278 1 of 1

MAKE CHECKS PAYABLE TO:

Freedom Tax Collector 1188 Eagle Street POB 89 Sandusky, NY 14133

716-492-0961 ext 1

TO PAY IN PERSON

1188 Eagle St Mon 9:00AM-1PM Wed 1-4PM (Jan only)

Thurs 1-4PM (Jan only) & 6-9PM

Fri 9:00AM-1PM Sat 9:00AM - Noon

Durham Dennis 12 Willowlane Ct Amherst, NY 14228

SWIS S/B/L ADDRESS & LEGAL DESCRIPTION & CK DIGIT

6.004-1-26 044200 Address: Scotch Rd Town of: Freedom

Yorkshire/pioneer School:

NYS Tax & Finance School District Code:

11.900

100.00

11.900

270 - Mfg housing Roll Sect. 1

Parcel Acreage:

Account No.

Bank Code

Estimated State Aid:

CNTY 19,991,024

TOWN 101,000

PROPERTY TAXPAYER'S BILL OF RIGHTS

The Total Assessed Value of this property is:

The Uniform Percentage of Value used to establish assessments in your municipality was: The assessor estimates the Full Market Value of this property as of July 1, 2012 was:

If you feel your assessment is too high, you have the right to seek a reduction in the future. For further information, please talk to your assessor or go to www.cattco.org/real_property. Please note that the period for filing complaints

on the above assessment has passed.

For more information, call your assessor at 716/492-0961

Value Tax Purpose Full Value Estimate Value Exemption Exemption Tax Purpose Full Value Estimate

PROPERTY TAX Taxing Purpose	<u>ES</u>	Total Tax Levy	% Change From <u>Prior Year</u>	Taxable Assessed Value or Units	Rates per \$1000 or per Unit	Tax Amount
County Tax - 2014		974,852	6.0	11,900.00	8.311893	98.91
Medicaid		572,071	-1.1	11,900.00	4.877657	58.04
Town Tax - 2014		470,669	0.5	11,900.00	4.008312	47.70
Arcade Fire	TOTAL	51,819	8.6	11,900.00	.610259	7.26
If 65 or over, and th	nis is your prima	ry residence, you may be				
eligible for a Sr. Citizen exemption. You must apply by 3/1.						

Property description(s): 07 06 03 Blooming Hill Sd Lot 44

Penaity/Interest	Amount	<u> 1 otal Due</u>
0.00	211.91	211.91
2.12	211.91	214.03
4.24	211.91	216.15
	2.12	0.00 211.91 2.12 211.91

TOTAL TAXES DUE

\$211.91

Apply For Third Party Notification By: 12/15/2014

CHECK BOX [] AND RETURN ENTIRE BILL FOR RECEIPT

Bill No. 000311 2014 TOWN & COUNTY TAXES 044200 RECEIVER'S STUB 6.004-1-26 Town of: Freedom Pay By: 01/31/2014 **Bank Code** 0.00 211.91 211.91 School: Yorkshire/pioneer 02/28/2014 2.12 211.91 214.03 Property Address: TOTAL TAXES DUE Scotch Rd 03/31/2014 211.91 216.15 4.24 \$211.91

Durham Dennis 12 Willowlane Ct Amherst, NY 14228



* For Fiscal Year 01/01/2014 to 12/31/2014

Freedom Tax Collector

Sandusky, NY 14133

716-492-0961 ext 1

1188 Eagle Street POB 89

* Warrant Date 12/11/2013

Bill No. Sequence No.

000312

Roll Sect. 1

Page No.

279 1 of 1

SWIS S/B/L ADDRESS & LEGAL DESCRIPTION & CK DIGIT MAKE CHECKS PAYABLE TO: TO PAY IN PERSON

1188 Eagle St Mon 9:00AM-1PM

Wed 1-4PM (Jan only) Thurs 1-4PM (Jan only) & 6-9PM

Fri 9:00AM-1PM Sat 9:00AM - Noon

Durick Joseph

Durick Dawn

63 Elm St Tonawanda, NY 14150 044200 6.003-4-9.2

Address: Sunset Ln Town of: Freedom

Yorkshire/pioneer School:

NYS Tax & Finance School District Code:

6,000

6,000

100.00

Parcel Dimensions: 206.00 X 190.00

Account No.

314 - Rural vac<10

Bank Code

Estimated State Aid:

CNTY 19,991,024

TOWN 101,000

PROPERTY TAXPAYER'S BILL OF RIGHTS

The Total Assessed Value of this property is:

The Uniform Percentage of Value used to establish assessments in your municipality was: The assessor estimates the Full Market Value of this property as of July 1, 2012 was:

If you feel your assessment is too high, you have the right to seek a reduction in the future. For further information, please talk to your assessor or go to www.cattco.org/real_property. Please note that the period for filing complaints

on the above assessment has passed.

Value Tax Purpose Full Value Estimate Value Exemption Exemption Tax Purpose Full Value Estimate

PROPERTY TAX Taxing Purpose	<u>ES</u>	Total Tax Levy	% Change From <u>Prior Year</u>	Taxable Assessed Value or Units	Rates per \$1000 or per Unit	Tax Amount		
County Tax - 2014		974,852	6.0	6,000.00	8.311893	49.87		
Medicaid		572,071	-1.1	6,000.00	4.877657	29.27		
Town Tax - 2014		470,669	0.5	6,000.00	4.008312	24.05		
Arcade Fire	TOTAL	51,819	8.6	6,000.00	.610259	3.66		
If 65 or over, and this is your primary residence, you may be								
eligible for a Sr. Ci	eligible for a Sr. Citizen exemption. You must apply by 3/1.							

Roger Abell Sub Div Property description(s): 32 06 03

For more information, call your assessor at 716/492-0961

Due By: 01/31/2014 0.00 106.85 10	6.85
02/28/2014 1.07 106.85 10	7.92
03/31/2014 2.14 106.85 10	8.99

TOTAL TAXES DUE

\$106.85

Apply For Third Party Notification By: 12/15/2014

CHECK BOX [] AND RETURN ENTIRE BILL FOR RECEIPT

Bill No. 2014 TOWN & COUNTY TAXES 000312 044200 RECEIVER'S STUB 6.003-4-9.2 Town of: Freedom Pay By: 01/31/2014 **Bank Code** 0.00 106.85 106.85 School: Yorkshire/pioneer 02/28/2014 1.07 106.85 107.92 TOTAL TAXES DUE Property Address: Sunset Ln 03/31/2014 106.85 108.99 2.14 \$106.85

Durick Joseph Durick Dawn 63 Elm St Tonawanda, NY 14150



* For Fiscal Year 01/01/2014 to 12/31/2014

* Warrant Date 12/11/2013

Bill No. Sequence No.

000313

Page No.

280 1 of 1

MAKE CHECKS PAYABLE TO:

Freedom Tax Collector 1188 Eagle Street POB 89 Sandusky, NY 14133

716-492-0961 ext 1

TO PAY IN PERSON

1188 Eagle St Mon 9:00AM-1PM Wed 1-4PM (Jan only)

Thurs 1-4PM (Jan only) & 6-9PM

Fri 9:00AM-1PM Sat 9:00AM - Noon

Eaton Carl D Jr Eaton Deborah 1509 Cheney Rd Sandusky, NY 14133

SWIS S/B/L ADDRESS & LEGAL DESCRIPTION & CK DIGIT

14.005-1-12 044200 Address: 1509 Cheney Rd

Town of: Freedom

School: Yorkshire/pioneer

NYS Tax & Finance School District Code:

97,100

100.00

97,100

210 - 1 Family Res Roll Sect. 1 **Parcel Dimensions:** 182.00 X 140.00

Account No.

Bank Code

Estimated State Aid:

CNTY 19,991,024

TOWN 101,000

PROPERTY TAXPAYER'S BILL OF RIGHTS

The Total Assessed Value of this property is:

eligible for a Sr. Citizen exemption. You must apply by 3/1. For more information, call your assessor at 716/492-0961

The Uniform Percentage of Value used to establish assessments in your municipality was: The assessor estimates the Full Market Value of this property as of July 1, 2012 was:

If you feel your assessment is too high, you have the right to seek a reduction in the future. For further information, please talk to your assessor or go to www.cattco.org/real_property. Please note that the period for filing complaints on the above assessment has passed.

Value Tax Purpose Full Value Estimate Value Exemption Exemption Tax Purpose Full Value Estimate

PROPERTY TAX Taxing Purpose	<u>KES</u>	Total Tax Levy	% Change From <u>Prior Year</u>	Taxable Assessed Value or Units	Rates per \$1000 or per Unit	Tax Amount
County Tax - 2014	1	974,852	6.0	97,100.00	8.311893	807.08
Medicaid		572,071	-1.1	97,100.00	4.877657	473.62
Town Tax - 2014		470,669	0.5	97,100.00	4.008312	389.21
Arcade Fire	TOTAL	51,819	8.6	97,100.00	.610259	59.26
Light	TOTAL	2,500	0.0	97,100.00	.245637	23.85
If 65 or over, and this is your primary residence, you may be						

Property description(s): 38/06 06 03/04

Penaity/Interest	<u>Amount</u>	<u> 1 otai Due</u>
0.00	1,753.02	1,753.02
17.53	1,753.02	1,770.55
35.06	1,753.02	1,788.08
	0.00 17.53	0.00 1,753.02 17.53 1,753.02

TOTAL TAXES DUE

\$1,753.02

Apply For Third Party Notification By: 12/15/2014

CHECK BOX [] AND RETURN ENTIRE BILL FOR RECEIPT

Bill No. 000313 2014 TOWN & COUNTY TAXES 044200 RECEIVER'S STUB 14.005-1-12 Town of: Freedom Pay By: 01/31/2014 **Bank Code** 0.00 1.753.02 1,753.02 School: Yorkshire/pioneer 02/28/2014 17.53 1,753.02 1,770.55 Property Address: 1509 Cheney Rd TOTAL TAXES DUE 03/31/2014 1,753.02 1,788.08 35.06 \$1,753.02

Eaton Carl D Jr Eaton Deborah 1509 Cheney Rd Sandusky, NY 14133



* For Fiscal Year 01/01/2014 to 12/31/2014

* Warrant Date 12/11/2013

Bill No. Sequence No.

1.70

000314 281

Page No.

1 of 1

MAKE CHECKS PAYABLE TO:

Freedom Tax Collector 1188 Eagle Street POB 89 Sandusky, NY 14133

716-492-0961 ext 1

TO PAY IN PERSON

1188 Eagle St Mon 9:00AM-1PM

Wed 1-4PM (Jan only)

Thurs 1-4PM (Jan only) & 6-9PM

Fri 9:00AM-1PM Sat 9:00AM - Noon

Eberl Christina B 80 Woodbridge Ave Buffalo, NY 14214

SWIS S/B/L ADDRESS & LEGAL DESCRIPTION & CK DIGIT

13.004-1-11.2 044200

Address: 10630 Marble Springs Rd

Town of: Freedom

School: Yorkshire/pioneer

NYS Tax & Finance School District Code:

207,000

100.00

207,000

210 - 1 Family Res Roll Sect. 1

Parcel Acreage: Account No.

Bank Code

Estimated State Aid:

CNTY 19,991,024

TOWN 101,000

PROPERTY TAXPAYER'S BILL OF RIGHTS

The Total Assessed Value of this property is:

The Uniform Percentage of Value used to establish assessments in your municipality was:

The assessor estimates the Full Market Value of this property as of July 1, 2012 was:

If you feel your assessment is too high, you have the right to seek a reduction in the future. For further information, please talk to your assessor or go to www.cattco.org/real_property. Please note that the period for filing complaints

on the above assessment has passed.

For more information, call your assessor at 716/492-0961

Value Tax Purpose Full Value Estimate Value Exemption Exemption Tax Purpose Full Value Estimate

PROPERTY TAXE <u>Taxing Purpose</u>	E <u>S</u>	Total Tax Levy	% Change From <u>Prior Year</u>	Taxable Assessed Value or Units	Rates per \$1000 or per Unit	Tax Amount	
County Tax - 2014		974,852	6.0	207,000.00	8.311893	1,720.56	
Medicaid		572,071	-1.1	207,000.00	4.877657	1,009.68	
Town Tax - 2014		470,669	0.5	207,000.00	4.008312	829.72	
Delevan Fire	TOTAL	9,000	0.0	207,000.00	.386094	79.92	
If 65 or over, and this is your primary residence, you may be							
eligible for a Sr. Citizen exemption. You must apply by 3/1.							

Property description(s): 19 06 04

Penalty/Interest	<u>Amount</u>	Total Due
0.00	3,639.88	3,639.88
36.40	3,639.88	3,676.28
72.80	3,639.88	3,712.68
	0.00 36.40	0.00 3,639.88 36.40 3,639.88

TOTAL TAXES DUE

\$3,639.88

Apply For Third Party Notification By: 12/15/2014

Freedom

Yorkshire/pioneer

10630 Marble Springs Rd

CHECK BOX [] AND RETURN ENTIRE BILL FOR RECEIPT

2014 TOWN & COUNTY TAXES RECEIVER'S STUB

Pay By: 01/31/2014 0.00 3,639,88

3,639.88 02/28/2014 36.40 3,639.88 3,676.28 03/31/2014 72.80 3,639.88 3,712.68

Bill No. 000314 044200 13.004-1-11.2

Bank Code

TOTAL TAXES DUE

\$3,639.88

Eberl Christina B 80 Woodbridge Ave Buffalo, NY 14214

Town of:

School:



* For Fiscal Year 01/01/2014 to 12/31/2014

* Warrant Date 12/11/2013

Bill No. Sequence No.

Page No.

000315

282 1 of 1

SWIS S/B/L ADDRESS & LEGAL DESCRIPTION & CK DIGIT

MAKE CHECKS PAYABLE TO:

Freedom Tax Collector 1188 Eagle Street POB 89 Sandusky, NY 14133

716-492-0961 ext 1

TO PAY IN PERSON

1188 Eagle St Mon 9:00AM-1PM Wed 1-4PM (Jan only)

Thurs 1-4PM (Jan only) & 6-9PM

Fri 9:00AM-1PM

Sat 9:00AM - Noon

Eberl George & Christina Shannon James V Mary M 80 Woodbridge Ave Buffalo, NY 14214

13.004-1-11.1 044200

Address: Marble Springs Rd

Town of: Freedom

School: Yorkshire/pioneer

NYS Tax & Finance School District Code:

169,600

100.00

169,600

312 - Vac w/imprv Roll Sect. 1

Parcel Acreage: 165.55

Account No.

Bank Code

CNTY 19,991,024 **Estimated State Aid:**

TOWN 101,000

PROPERTY TAXPAYER'S BILL OF RIGHTS

The Total Assessed Value of this property is:

The Uniform Percentage of Value used to establish assessments in your municipality was:

The assessor estimates the Full Market Value of this property as of July 1, 2012 was:

If you feel your assessment is too high, you have the right to seek a reduction in the future. For further information, please talk to your assessor or go to www.cattco.org/real_property. Please note that the period for filing complaints on the above assessment has passed.

Value Tax Purpose Full Value Estimate Exemption Exemption Value Tax Purpose Full Value Estimate Ag Bldg 14,900 CO/TOWN/SCH 14,900 Ag Distout 54.546 CO/TOWN/SCH 54,546

PROPERTY TAXE	<u>S</u>		% Change From	Taxable Assessed Value or Units	Rates per \$1000	
Taxing Purpose		Total Tax Levy	Prior Year		or per Unit	Tax Amount
County Tax - 2014		974,852	6.0	100,154.00	8.311893	832.47
Medicaid		572,071	-1.1	100,154.00	4.877657	488.52
Town Tax - 2014		470,669	0.5	100,154.00	4.008312	401.45
Delevan Fire	TOTAL	9,000	0.0	169,600.00	.386094	65.48
If 65 or over, and this is your primary residence, you may be						
eligible for a Sr. Citiz	zen exemption.	You must apply by 3/1.				

MAY BE SUBJECT TO PAYMENT UNDER AG DIST LAW UNTIL 2020

For more information, call your assessor at 716/492-0961

Property description(s): 19 06 05

PENALTY	SCHEDULE	Penaity/Interest	<u>Amount</u>	Total Due
Due By:	01/31/2014	0.00	1,787.92	1,787.92
(02/28/2014	17.88	1,787.92	1,805.80
(03/31/2014	35.76	1,787.92	1,823.68

TOTAL TAXES DUE

\$1,787.92

Apply For Third Party Notification By: 12/15/2014

CHECK BOX [] AND RETURN ENTIRE BILL FOR RECEIPT

2014 TOWN & COUNTY TAXES RECEIVER'S STUB

Pay By: 01/31/2014 0.00 1.787.92 02/28/2014 17.88 1,787.92 03/31/2014 35.76 1.787.92

1,787.92 1,805.80 1,823.68

Bill No. 000315 044200 13.004-1-11.1

Bank Code

TOTAL TAXES DUE

\$1,787.92

Eberl George & Christina Shannon James V Mary M 80 Woodbridge Ave Buffalo, NY 14214

Freedom

Yorkshire/pioneer

Marble Springs Rd

Town of:

School:



* For Fiscal Year 01/01/2014 to 12/31/2014

* Warrant Date 12/11/2013

Bill No. Sequence No.

Page No.

000316

283 1 of 1

MAKE CHECKS PAYABLE TO:

Freedom Tax Collector 1188 Eagle Street POB 89 Sandusky, NY 14133

716-492-0961 ext 1

TO PAY IN PERSON

1188 Eagle St Mon 9:00AM-1PM Wed 1-4PM (Jan only)

Thurs 1-4PM (Jan only) & 6-9PM

Fri 9:00AM-1PM Sat 9:00AM - Noon

Ebert Daniel H Ebert Jacqueline 875 Bray Rd Arcade, NY 14009

SWIS S/B/L ADDRESS & LEGAL DESCRIPTION & CK DIGIT

 044200
 6.003-5-5.1

 Address:
 875 Bray Rd

 Town of:
 Freedom

School: Yorkshire/pioneer

NYS Tax & Finance School District Code:

351.800

100.00

351,800

280 - Res Multiple Roll Sect. 1
Parcel Acreage: 49.95

Account No. 0523

Estimated State Aid:

Bank Code

CNTY 19,991,024

TOWN 101,000

PROPERTY TAXPAYER'S BILL OF RIGHTS

The Total Assessed Value of this property is:

For more information, call your assessor at 716/492-0961

The **Uniform Percentage of Value** used to establish assessments in your municipality was: The assessor estimates the **Full Market Value** of this property **as of July 1, 2012 was:**

If you feel your assessment is too high, you have the right to seek a reduction in the future. For further information, please talk to your assessor or go to www.cattco.org/real_property. Please note that the period for filing complaints on the above assessment has passed.

Exemption Value Tax Purpose Full Value Estimate Exemption Value Tax Purpose Full Value Estimate

PROPERTY TAXI Taxing Purpose	E <u>S</u>	<u>Total Tax Levy</u>	% Change From <u>Prior Year</u>	Taxable Assessed Value or Units	Rates per \$1000 or per Unit	Tax Amount	
County Tax - 2014		974,852	6.0	351,800.00	8.311893	2,924.12	
Medicaid		572,071	-1.1	351,800.00	4.877657	1,715.96	
Town Tax - 2014		470,669	0.5	351,800.00	4.008312	1,410.12	
Arcade Fire	TOTAL	51,819	8.6	351,800.00	.610259	214.69	
If 65 or over, and this is your primary residence, you may be							
eligible for a Sr. Citi	eligible for a Sr. Citizen exemption. You must apply by 3/1.						

Property description(s): 31/32 06 03

PENALTY SCHEDULE	Penaity/Interest	<u>Amount</u>	<u> 1 otai Due</u>
Due By: 01/31/2014	0.00	6,264.89	6,264.89
02/28/2014	62.65	6,264.89	6,327.54
03/31/2014	125.30	6,264.89	6,390.19

TOTAL TAXES DUE

\$6,264.89

Apply For Third Party Notification By: 12/15/2014

875 Bray Rd

Taxes paid by _____CA CH

CHECK BOX [] AND RETURN ENTIRE BILL FOR RECEIPT

 2014 TOWN & COUNTY TAXES

 Town of:
 Freedom
 RECEIVER'S STUB

 School:
 Yorkshire/pioneer
 Pay By: 01/31/2014 0.00 6,2

Pay By: 01/31/2014 02/28/2014 03/31/2014
 0.00
 6,264.89

 62.65
 6,264.89

 125.30
 6,264.89

6,264.89 1 6,327.54

6,390.19

Bill No. 000316 044200 6.003-5-5.1

Bank Code

TOTAL TAXES DUE

\$6,264.89

Ebert Daniel H Ebert Jacqueline 875 Bray Rd Arcade, NY 14009



* For Fiscal Year 01/01/2014 to 12/31/2014

* Warrant Date 12/11/2013

Bill No. Sequence No.

000317

284

Page No. 1 of 1

MAKE CHECKS PAYABLE TO:

Freedom Tax Collector 1188 Eagle Street POB 89

Sandusky, NY 14133 716-492-0961 ext 1

TO PAY IN PERSON

1188 Eagle St Mon 9:00AM-1PM

Wed 1-4PM (Jan only)

Thurs 1-4PM (Jan only) & 6-9PM

Fri 9:00AM-1PM Sat 9:00AM - Noon

Eckert Tanva L 11524 Route 98

Freedom, NY 14065

SWIS S/B/L ADDRESS & LEGAL DESCRIPTION & CK DIGIT

044200 14.005-1-24 Address: 11524 Rte 98 Town of: Freedom

Yorkshire/pioneer School:

NYS Tax & Finance School District Code:

210 - 1 Family Res Roll Sect. 1 **Parcel Dimensions:** 245.00 X 0.00

Account No.

Bank Code

CNTY 19,991,024 **Estimated State Aid:** 94,800

100.00

94,800

TOWN 101,000

PROPERTY TAXPAYER'S BILL OF RIGHTS

The Total Assessed Value of this property is:

The Uniform Percentage of Value used to establish assessments in your municipality was:

The assessor estimates the Full Market Value of this property as of July 1, 2012 was:

If you feel your assessment is too high, you have the right to seek a reduction in the future. For further information, please talk to your assessor or go to www.cattco.org/real_property. Please note that the period for filing complaints

on the above assessment has passed.

For more information, call your assessor at 716/492-0961

Exemption	Value	Tax Purpose	Full Value Estimate	Exemption	Value	Tax Purpose	Full Value Estimate
Exchiption	v aruc	Tux Turpose	I dii value Estillate	Excliption	v aruc	Tax Turpose	Tull value Estillate

PROPERTY TA Taxing Purpose		Total Tax Levy	% Change From <u>Prior Year</u>	Taxable Assessed Value or Units	Rates per \$1000 or per Unit	Tax Amount
County Tax - 201	4	974,852	6.0	94,800.00	8.311893	787.97
Medicaid		572,071	-1.1	94,800.00	4.877657	462.40
Town Tax - 2014		470,669	0.5	94,800.00	4.008312	379.99
Arcade Fire	TOTAL	51,819	8.6	94,800.00	.610259	57.85
Light	TOTAL	2,500	0.0	94,800.00	.245637	23.29
If 65 or over, and	this is your prima	ary residence, you may be				
eligible for a Sr. C	Citizen exemption	You must apply by 3/1.				

Property description(s): 38 06 03

PENALTY SCHEDULE	Penalty/Interest	Amount	Total Due	TOTAL TAXES DIE
Due By: 01/31/2014	0.00	1,711.50	1,711.50	TOTAL TAXES DUE
02/28/2014	17.12	1,711.50	1,728.62	
03/31/2014	34.23	1,711.50	1,745.73	

\$1,711.50

Apply For Third Party Notification By: 12/15/2014

CHECK BOX [] AND RETURN ENTIRE BILL FOR RECEIPT

Bill No. 000317 2014 TOWN & COUNTY TAXES 044200 RECEIVER'S STUB 14.005-1-24 Town of: Freedom 1,711.50 Bank Code Pay By: 01/31/2014 0.00 1.711.50 School: Yorkshire/pioneer 02/28/2014 17.12 1,711.50 1,728.62 Property Address: 11524 Rte 98 TOTAL TAXES DUE 03/31/2014 34.23 1,711.50 1,745.73 \$1,711.50

Eckert Tanya L 11524 Route 98 Freedom, NY 14065



* For Fiscal Year 01/01/2014 to 12/31/2014

* Warrant Date 12/11/2013

Bill No. Sequence No.

118.65

000318

Page No.

285 1 of 1

MAKE CHECKS PAYABLE TO:

Freedom Tax Collector 1188 Eagle Street POB 89 Sandusky, NY 14133

716-492-0961 ext 1

TO PAY IN PERSON

1188 Eagle St Mon 9:00AM-1PM

Wed 1-4PM (Jan only)

Thurs 1-4PM (Jan only) & 6-9PM

Fri 9:00AM-1PM Sat 9:00AM - Noon

Edelweiss Farms Inc 10826 Osmun Rd Freedom, NY 14065

SWIS S/B/L ADDRESS & LEGAL DESCRIPTION & CK DIGIT

14.002-1-10 044200 Address: Freedom Rd Town of: Freedom

Yorkshire/pioneer School:

NYS Tax & Finance School District Code:

120 - Field crops Roll Sect. 1

Parcel Acreage: Account No.

Bank Code

Estimated State Aid:

132,400

100.00

132,400

CNTY 19,991,024

TOWN 101,000

PROPERTY TAXPAYER'S BILL OF RIGHTS

The Total Assessed Value of this property is:

The Uniform Percentage of Value used to establish assessments in your municipality was:

The assessor estimates the Full Market Value of this property as of July 1, 2012 was:

If you feel your assessment is too high, you have the right to seek a reduction in the future. For further information, please talk to your assessor or go to www.cattco.org/real_property. Please note that the period for filing complaints on the above assessment has passed.

Value Tax Purpose Full Value Estimate Value Exemption Exemption Tax Purpose Full Value Estimate Ag Dist 75,006 CO/TOWN/SCH 75,006

PROPERTY TAX Taxing Purpose	<u>ES</u>	Total Tax Levy	% Change From <u>Prior Year</u>	Taxable Assessed Value or Units	Rates per \$1000 or per Unit	Tax Amount
County Tax - 2014		974,852	6.0	57,394.00	8.311893	477.05
Medicaid		572,071	-1.1	57,394.00	4.877657	279.95
Town Tax - 2014		470,669	0.5	57,394.00	4.008312	230.05
Arcade Fire	TOTAL	51,819	8.6	132,400.00	.610259	80.80
If 65 or over, and this is your primary residence, you may be						
eligible for a Sr. Cit	tizen exemption.	You must apply by 3/1.				

MAY BE SUBJECT TO PAYMENT UNDER AG DIST LAW UNTIL 2017

For more information, call your assessor at 716/492-0961

Property description(s): 21 06 03

PENALTY SCHEDULE	Penaity/Interest	<u>Amount</u>	Total Due
Due By: 01/31/2014	0.00	1,067.85	1,067.85
02/28/2014	10.68	1,067.85	1,078.53
03/31/2014	21.36	1,067.85	1,089.21

TOTAL TAXES DUE

\$1,067.85

Apply For Third Party Notification By: 12/15/2014

CHECK BOX [] AND RETURN ENTIRE BILL FOR RECEIPT

Bill No. 2014 TOWN & COUNTY TAXES 000318 044200 RECEIVER'S STUB 14.002-1-10 Town of: Freedom Pay By: 01/31/2014 **Bank Code** 0.00 1.067.85 1.067.85 School: Yorkshire/pioneer 02/28/2014 10.68 1,067.85 1,078.53 Property Address: Freedom Rd TOTAL TAXES DUE 03/31/2014 21.36 1,067.85 1,089.21 \$1,067.85

Edelweiss Farms Inc 10826 Osmun Rd Freedom, NY 14065



* For Fiscal Year 01/01/2014 to 12/31/2014

* Warrant Date 12/11/2013

Bill No. Sequence No.

000319 286

Page No.

1 of 1

MAKE CHECKS PAYABLE TO:

Freedom Tax Collector 1188 Eagle Street POB 89 Sandusky, NY 14133

716-492-0961 ext 1

TO PAY IN PERSON

1188 Eagle St Mon 9:00AM-1PM Wed 1-4PM (Jan only)

Thurs 1-4PM (Jan only) & 6-9PM

Fri 9:00AM-1PM Sat 9:00AM - Noon

Edelweiss Farms Inc 10826 Osmun Rd Freedom, NY 14065

SWIS S/B/L ADDRESS & LEGAL DESCRIPTION & CK DIGIT

044200 14.002-2-20.3

Address: Witt Rd Town of: Freedom

Yorkshire/pioneer School:

NYS Tax & Finance School District Code:

105 - Vac farmland Roll Sect. 1

17.80

Parcel Acreage: 1228

Account No.

Bank Code

CNTY 19,991,024 **Estimated State Aid:** 28,200

100.00

28,200

TOWN 101,000

PROPERTY TAXPAYER'S BILL OF RIGHTS

The Total Assessed Value of this property is:

The Uniform Percentage of Value used to establish assessments in your municipality was: The assessor estimates the Full Market Value of this property as of July 1, 2012 was:

If you feel your assessment is too high, you have the right to seek a reduction in the future. For further information, please talk to your assessor or go to www.cattco.org/real_property. Please note that the period for filing complaints

on the above assessment has passed.

Value Tax Purpose Full Value Estimate Value Exemption Exemption Tax Purpose Full Value Estimate Ag Dist 15,252 CO/TOWN/SCH 15,252

PROPERTY TAXI	<u>ES</u>	Total Tax Levy	% Change From <u>Prior Year</u>	Taxable Assessed Value or Units	Rates per \$1000 or per Unit	Tax Amount	
County Tax - 2014		974,852	6.0	12,948.00	8.311893	107.62	
Medicaid		572,071	-1.1	12,948.00	4.877657	63.16	
Town Tax - 2014		470,669	0.5	12,948.00	4.008312	51.90	
Arcade Fire	TOTAL	51,819	8.6	28,200.00	.610259	17.21	
If 65 or over, and th	If 65 or over, and this is your primary residence, you may be						
eligible for a Sr. Citizen exemption. You must apply by 3/1.							

MAY BE SUBJECT TO PAYMENT UNDER AG DIST LAW UNTIL 2017

For more information, call your assessor at 716/492-0961

Property description(s): 13 06 03

PENALTY SCHEDULE	Penalty/Interest	Amount	Total Due	TOTAL TA
Due By: 01/31/2014	0.00	239.89	239.89	TOTAL TA
02/28/2014	2.40	239.89	242.29	
03/31/2014	4.80	239.89	244.69	

XES DUE \$239.89

Apply For Third Party Notification By: 12/15/2014

CHECK BOX [] AND RETURN ENTIRE BILL FOR RECEIPT

Bill No. 000319 2014 TOWN & COUNTY TAXES 044200 14.002-2-20.3 RECEIVER'S STUB Freedom Town of: Pay By: 01/31/2014 **Bank Code** 0.00 239.89 239.89 School: Yorkshire/pioneer 02/28/2014 2.40 239.89 242.29 Property Address: Witt Rd TOTAL TAXES DUE 03/31/2014 4.80 239.89 244.69 \$239.89

Edelweiss Farms Inc 10826 Osmun Rd Freedom, NY 14065



* For Fiscal Year 01/01/2014 to 12/31/2014

* Warrant Date 12/11/2013

Bill No. Sequence No.

000320 287

Page No.

1 of 1

MAKE CHECKS PAYABLE TO:

Freedom Tax Collector 1188 Eagle Street POB 89 Sandusky, NY 14133

716-492-0961 ext 1

TO PAY IN PERSON

1188 Eagle St Mon 9:00AM-1PM Wed 1-4PM (Jan only)

Thurs 1-4PM (Jan only) & 6-9PM

Fri 9:00AM-1PM Sat 9:00AM - Noon

Edelweiss Farms Inc 10826 Osmun Rd Freedom, NY 14065

SWIS S/B/L ADDRESS & LEGAL DESCRIPTION & CK DIGIT

14.002-3-6.2 044200 Address: Osmun Rd Town of: Freedom

Yorkshire/pioneer School:

NYS Tax & Finance School District Code:

120 - Field crops Roll Sect. 1 Parcel Acreage: 12.95

22,300

100.00

22,300

Tax Purpose

Account No.

Bank Code

Estimated State Aid:

Value

CNTY 19,991,024

Full Value Estimate

TOWN 101,000

PROPERTY TAXPAYER'S BILL OF RIGHTS

The Total Assessed Value of this property is:

The Uniform Percentage of Value used to establish assessments in your municipality was:

The assessor estimates the Full Market Value of this property as of July 1, 2012 was:

If you feel your assessment is too high, you have the right to seek a reduction in the future. For further information,

please talk to your assessor or go to www.cattco.org/real_property. Please note that the period for filing complaints on the above assessment has passed.

Value Tax Purpose Full Value Estimate Exemption Ag Dist 11,782 CO/TOWN/SCH 11,782

PROPERTY TAX Taxing Purpose	<u>ES</u>	Total Tax Levy	% Change From <u>Prior Year</u>	Taxable Assessed Value or Units	Rates per \$1000 or per Unit	Tax Amount	
County Tax - 2014		974,852	6.0	10,518.00	8.311893	87.42	
Medicaid		572,071	-1.1	10,518.00	4.877657	51.30	
Town Tax - 2014		470,669	0.5	10,518.00	4.008312	42.16	
Arcade Fire	TOTAL	51,819	8.6	22,300.00	.610259	13.61	
If 65 or over, and this is your primary residence, you may be							
eligible for a Sr. Cit	eligible for a Sr. Citizen exemption. You must apply by 3/1.						

MAY BE SUBJECT TO PAYMENT UNDER AG DIST LAW UNTIL 2017

For more information, call your assessor at 716/492-0961

Property description(s): 13 06 03

PENALTY SCHEDULE	Penaity/Interest	<u>Amount</u>	Total Due
Due By: 01/31/2014	0.00	194.49	194.49
02/28/2014	1.94	194.49	196.43
03/31/2014	3.89	194.49	198.38

TOTAL TAXES DUE

Exemption

\$194.49

Apply For Third Party Notification By: 12/15/2014

CHECK BOX [] AND RETURN ENTIRE BILL FOR RECEIPT

Bill No. 2014 TOWN & COUNTY TAXES 000320 044200 14.002-3-6.2 RECEIVER'S STUB Town of: Freedom Pay By: 01/31/2014 **Bank Code** 0.00 194.49 194.49 School: Yorkshire/pioneer 02/28/2014 1.94 194.49 196.43 Property Address: TOTAL TAXES DUE Osmun Rd 194.49 03/31/2014 3.89 198.38 \$194.49

Edelweiss Farms Inc 10826 Osmun Rd Freedom, NY 14065



* For Fiscal Year 01/01/2014 to 12/31/2014

* Warrant Date 12/11/2013

Bill No. Sequence No.

000321

Page No.

288 1 of 1

MAKE CHECKS PAYABLE TO:

Freedom Tax Collector 1188 Eagle Street POB 89

716-492-0961 ext 1

Sandusky, NY 14133

TO PAY IN PERSON

1188 Eagle St Mon 9:00AM-1PM

Wed 1-4PM (Jan only)

Thurs 1-4PM (Jan only) & 6-9PM

Fri 9:00AM-1PM Sat 9:00AM - Noon

Edelweiss Farms Inc 10826 Osmun Rd Freedom, NY 14065

SWIS S/B/L ADDRESS & LEGAL DESCRIPTION & CK DIGIT

14.004-1-7.1 044200

Address: 10826 Osmun Rd

Town of: Freedom

School: Yorkshire/pioneer

NYS Tax & Finance School District Code:

1.138,200

100.00

112 - Dairy farm Roll Sect. 1

196.00

Parcel Acreage: Account No.

Bank Code

Estimated State Aid:

CNTY 19,991,024

TOWN 101,000

PROPERTY TAXPAYER'S BILL OF RIGHTS

The Total Assessed Value of this property is:

The Uniform Percentage of Value used to establish assessments in your municipality was:

The assessor estimates the Full Market Value of this property as of July 1, 2012 was:

1,138,200 If you feel your assessment is too high, you have the right to seek a reduction in the future. For further information,

please talk to your assessor or go to www.cattco.org/real_property. Please note that the period for filing complaints on the above assessment has passed.

Value Tax Purpose Full Value Estimate Exemption Exemption Value Tax Purpose Full Value Estimate Ag Dist 138,958 CO/TOWN/SCH 138,958 Silo T/c/s 333,400 CO/TOWN/SCH 333,400

PROPERTY TAX	<u>ES</u>		% Change From	Taxable Assessed Value or Units	Rates per \$1000	
Taxing Purpose		Total Tax Levy	Prior Year		or per Unit	Tax Amount
County Tax - 2014		974,852	6.0	665,842.00	8.311893	5,534.41
Medicaid		572,071	-1.1	665,842.00	4.877657	3,247.75
Town Tax - 2014		470,669	0.5	665,842.00	4.008312	2,668.90
Arcade Fire	TOTAL	51,819	8.6	1138,200.00	.610259	694.60
If 65 or over, and this is your primary residence, you may be						
eligible for a Sr. Cit	tizen exemption.	You must apply by 3/1.				

MAY BE SUBJECT TO PAYMENT UNDER AG DIST LAW UNTIL 2017

For more information, call your assessor at 716/492-0961

Property description(s): 12 06 03

PENALI	Y SCHEDULE	Penalty/Interest	<u>Amount</u>	Total Due
Due By:	01/31/2014	0.00	12,145.66	12,145.66
	02/28/2014	121.46	12,145.66	12,267.12
	03/31/2014	242.91	12,145.66	12,388.57

TOTAL TAXES DUE

\$12,145.66

Apply For Third Party Notification By: 12/15/2014

Freedom

Yorkshire/pioneer

10826 Osmun Rd

CHECK BOX [] AND RETURN ENTIRE BILL FOR RECEIPT

2014 TOWN & COUNTY TAXES

02/28/2014

03/31/2014

RECEIVER'S STUB Pay By: 01/31/2014

0.00 12,145,66 121.46 12,145.66

242.91

12,145,66 12,267.12 12,388.57

Bill No. 000321 044200 14.004-1-7.1

Bank Code

TOTAL TAXES DUE


\$12,145.66

Edelweiss Farms Inc 10826 Osmun Rd Freedom, NY 14065

Town of:

School:

Property Address:



12,145.66

* For Fiscal Year 01/01/2014 to 12/31/2014

* Warrant Date 12/11/2013

Bill No. Sequence No.

000322 289

Page No.

1 of 1

MAKE CHECKS PAYABLE TO:

Freedom Tax Collector 1188 Eagle Street POB 89 Sandusky, NY 14133

716-492-0961 ext 1

TO PAY IN PERSON

1188 Eagle St Mon 9:00AM-1PM Wed 1-4PM (Jan only)

Thurs 1-4PM (Jan only) & 6-9PM

Fri 9:00AM-1PM Sat 9:00AM - Noon

Edelweiss Land LLC 250 Baird Rd

Farmersville Station, NY 14060

SWIS S/B/L ADDRESS & LEGAL DESCRIPTION & CK DIGIT

5.004-1-14.1 044200

Address: Brown School House Rd

Town of: Freedom

Yorkshire/pioneer School:

NYS Tax & Finance School District Code:

77,900

120 - Field crops Roll Sect. 1

Parcel Acreage: 64.89

Account No.

Bank Code

Estimated State Aid:

CNTY 19,991,024

TOWN 101,000

PROPERTY TAXPAYER'S BILL OF RIGHTS

The Total Assessed Value of this property is:

The Uniform Percentage of Value used to establish assessments in your municipality was: 100.00 The assessor estimates the Full Market Value of this property as of July 1, 2012 was: 77,900

If you feel your assessment is too high, you have the right to seek a reduction in the future. For further information, please talk to your assessor or go to www.cattco.org/real_property. Please note that the period for filing complaints

on the above assessment has passed.

Value Tax Purpose Full Value Estimate Value Exemption Exemption Tax Purpose Full Value Estimate Ag Dist 46,784 CO/TOWN/SCH 46,784

PROPERTY TAX Taxing Purpose	<u>ES</u>	Total Tax Levy	% Change From <u>Prior Year</u>	Taxable Assessed Value or Units	Rates per \$1000 or per Unit	Tax Amount	
County Tax - 2014		974,852	6.0	31,116.00	8.311893	258.63	
Medicaid		572,071	-1.1	31,116.00	4.877657	151.77	
Town Tax - 2014		470,669	0.5	31,116.00	4.008312	124.72	
Arcade Fire	TOTAL	51,819	8.6	77,900.00	.610259	47.54	
If 65 or over, and this is your primary residence, you may be							
eligible for a Sr. Cit	eligible for a Sr. Citizen exemption. You must apply by 3/1.						

MAY BE SUBJECT TO PAYMENT UNDER AG DIST LAW UNTIL 2017

For more information, call your assessor at 716/492-0961

Property description(s): 16 06 04

PENALTY SCHEDULE	Penaity/Interest	Amount	<u> 1 otai Due</u>
Due By: 01/31/2014	0.00	582.66	582.66
02/28/2014	5.83	582.66	588.49
03/31/2014	11.65	582.66	594.31

TOTAL TAXES DUE

\$582.66

Apply For Third Party Notification By: 12/15/2014

CHECK BOX [] AND RETURN ENTIRE BILL FOR RECEIPT

Bill No. 000322 2014 TOWN & COUNTY TAXES 044200 5.004-1-14.1 RECEIVER'S STUB Freedom Town of: Pay By: 01/31/2014 **Bank Code** 0.00 582.66 582.66 School: Yorkshire/pioneer 02/28/2014 5.83 582.66 588.49 Property Address: Brown School House Rd TOTAL TAXES DUE 03/31/2014 582.66 594.31 11.65 \$582.66

Edelweiss Land LLC 250 Baird Rd

Farmersville Station.NY 14060



* For Fiscal Year 01/01/2014 to 12/31/2014

* Warrant Date 12/11/2013

Bill No. Sequence No.

000323 290

Page No.

1 of 1

SWIS S/B/L ADDRESS & LEGAL DESCRIPTION & CK DIGIT

MAKE CHECKS PAYABLE TO:

Freedom Tax Collector 1188 Eagle Street POB 89 Sandusky, NY 14133

716-492-0961 ext 1

TO PAY IN PERSON 1188 Eagle St Mon 9:00AM-1PM Wed 1-4PM (Jan only) Thurs 1-4PM (Jan only) & 6-9PM

Fri 9:00AM-1PM Sat 9:00AM - Noon

Edelweiss Land LLC

250 Baird Rd

Farmersville Station, NY 14060

6.003-1-4.2 044200

Address: 11900 Rte 98 Town of: Freedom

School: Yorkshire/pioneer

NYS Tax & Finance School District Code:

120 - Field crops Roll Sect. 1 Parcel Acreage:

81.85

Account No.

Bank Code

CNTY 19,991,024 **Estimated State Aid:**

62,500

TOWN 101,000

PROPERTY TAXPAYER'S BILL OF RIGHTS

The Total Assessed Value of this property is:

The Uniform Percentage of Value used to establish assessments in your municipality was: 100.00 The assessor estimates the Full Market Value of this property as of July 1, 2012 was: 62,500

If you feel your assessment is too high, you have the right to seek a reduction in the future. For further information, please talk to your assessor or go to www.cattco.org/real_property. Please note that the period for filing complaints

on the above assessment has passed.

Value Tax Purpose Full Value Estimate Value Exemption Exemption Tax Purpose Full Value Estimate Ag Dist 14,930 CO/TOWN/SCH 14,930

PROPERTY TAX	<u>ES</u>		% Change From	Taxable Assessed Value or Units	Rates per \$1000	
Taxing Purpose		Total Tax Levy	Prior Year	Tunus Tabbesseu Vuide 62 Cinus	or per Unit	Tax Amount
County Tax - 2014		974,852	6.0	47,570.00	8.311893	395.40
Medicaid		572,071	-1.1	47,570.00	4.877657	232.03
Town Tax - 2014		470,669	0.5	47,570.00	4.008312	190.68
Arcade Fire	TOTAL	51,819	8.6	62,500.00	.610259	38.14
If 65 or over, and this is your primary residence, you may be						
eligible for a Sr. Cit	izen exemption.	You must apply by 3/1.				

MAY BE SUBJECT TO PAYMENT UNDER AG DIST LAW UNTIL 2017

For more information, call your assessor at 716/492-0961

Property description(s): 08 06 04

Penaity/Interest	<u>Amount</u>	<u> 1 otai Due</u>
0.00	856.25	856.25
8.56	856.25	864.81
17.13	856.25	873.38
	0.00 8.56	0.00 856.25 8.56 856.25

TOTAL TAXES DUE

\$856.25

Apply For Third Party Notification By: 12/15/2014

CHECK BOX [] AND RETURN ENTIRE BILL FOR RECEIPT

Bill No. 2014 TOWN & COUNTY TAXES 000323 044200 RECEIVER'S STUB 6.003-1-4.2 Freedom Pay By: 01/31/2014 Bank Code 0.00 856.25 856.25 Yorkshire/pioneer 02/28/2014 8.56 856.25 864.81 11900 Rte 98 TOTAL TAXES DUE 03/31/2014 17.13 856.25 873.38 \$856.25

Edelweiss Land LLC 250 Baird Rd

Town of:

School:

Property Address:

Farmersville Station.NY 14060



* For Fiscal Year 01/01/2014 to 12/31/2014

* Warrant Date 12/11/2013

Bill No. Sequence No. Page No.

000324

1 of 1

291

MAKE CHECKS PAYABLE TO:

Freedom Tax Collector 1188 Eagle Street POB 89 Sandusky, NY 14133

716-492-0961 ext 1

TO PAY IN PERSON

1188 Eagle St Mon 9:00AM-1PM

Wed 1-4PM (Jan only)

Thurs 1-4PM (Jan only) & 6-9PM

Fri 9:00AM-1PM

Sat 9:00AM - Noon

Edelweiss Land LLC 250 Baird Rd

PROPERTY TAXPAYER'S BILL OF RIGHTS

The Total Assessed Value of this property is:

Farmersville Station, NY 14060

SWIS S/B/L ADDRESS & LEGAL DESCRIPTION & CK DIGIT

6.003-3-1.6 044200

Address: Bray Rd Town of: Freedom

School: Yorkshire/pioneer

NYS Tax & Finance School District Code:

105 - Vac farmland Roll Sect. 1

Parcel Acreage: Account No.

64.20

Bank Code

CNTY 19,991,024

Estimated State Aid:

TOWN 101,000

82,300

The Uniform Percentage of Value used to establish assessments in your municipality was: 100.00 The assessor estimates the Full Market Value of this property as of July 1, 2012 was: 82,300

If you feel your assessment is too high, you have the right to seek a reduction in the future. For further information, please talk to your assessor or go to www.cattco.org/real_property. Please note that the period for filing complaints on the above assessment has passed.

Value Tax Purpose Full Value Estimate Value Exemption Exemption Tax Purpose Full Value Estimate Ag Dist 56,074 CO/TOWN/SCH 56,074

PROPERTY TAXES <u>Taxing Purpose</u>		Total Tax Levy	% Change From <u>Prior Year</u>	Taxable Assessed Value or Units	Rates per \$1000 or per Unit	Tax Amount
County Tax - 2014		974,852	6.0	26,226.00	8.311893	217.99
Medicaid		572,071	-1.1	26,226.00	4.877657	127.92
Town Tax - 2014		470,669	0.5	26,226.00	4.008312	105.12
Arcade Fire	TOTAL	51,819	8.6	82,300.00	.610259	50.22
If 65 or over, and this	is your primar	y residence, you may be				
eligible for a Sr. Citize	en exemption.	You must apply by 3/1.				

MAY BE SUBJECT TO PAYMENT UNDER AG DIST LAW UNTIL 2017

Property description(s): 40 06 03 L/p 944-502

For more information, call your assessor at 716/492-0961

PENALTY SCHEDULE	Penalty/Interest	<u>Amount</u>	Total Due	TO
Due By: 01/31/2014	0.00	501.25	501.25	TO
02/28/2014	5.01	501.25	506.26	
03/31/2014	10.03	501.25	511.28	

DTAL TAXES DUE

\$501.25

Apply For Third Party Notification By: 12/15/2014

CHECK BOX [] AND RETURN ENTIRE BILL FOR RECEIPT

Bill No. 2014 TOWN & COUNTY TAXES 000324 044200 RECEIVER'S STUB 6.003-3-1.6 Freedom Town of: Pay By: 01/31/2014 Bank Code 0.00 501.25 501.25 School: Yorkshire/pioneer 02/28/2014 5.01 501.25 506.26 Property Address: TOTAL TAXES DUE Bray Rd 03/31/2014 10.03 501.25 511.28 \$501.25

Edelweiss Land LLC 250 Baird Rd

Farmersville Station.NY 14060



* For Fiscal Year 01/01/2014 to 12/31/2014

* Warrant Date 12/11/2013

Bill No. Sequence No.

000325

Page No.

292 1 of 1

SWIS S/B/L ADDRESS & LEGAL DESCRIPTION & CK DIGIT

MAKE CHECKS PAYABLE TO: Freedom Tax Collector 1188 Eagle Street POB 89

Sandusky, NY 14133

716-492-0961 ext 1

Wed 1-4PM (Jan only) Thurs 1-4PM (Jan only) & 6-9PM Fri 9:00AM-1PM

Sat 9:00AM - Noon

TO PAY IN PERSON

1188 Eagle St Mon 9:00AM-1PM

Edelweiss Land LLC 250 Baird Rd

Farmersville Station, NY 14060

6.003-3-3.1 044200

Address: 11880 Sparks Rd

Town of: Freedom

School: Yorkshire/pioneer

NYS Tax & Finance School District Code:

173,000

100.00

173,000

312 - Vac w/imprv Roll Sect. 1

Parcel Acreage: 144.12

Account No.

Estimated State Aid:

Bank Code

CNTY 19,991,024

TOWN 101,000

PROPERTY TAXPAYER'S BILL OF RIGHTS

The Total Assessed Value of this property is:

The Uniform Percentage of Value used to establish assessments in your municipality was: The assessor estimates the Full Market Value of this property as of July 1, 2012 was:

If you feel your assessment is too high, you have the right to seek a reduction in the future. For further information, please talk to your assessor or go to www.cattco.org/real_property. Please note that the period for filing complaints on the above assessment has passed.

Value Tax Purpose Full Value Estimate Value Exemption Exemption Tax Purpose Full Value Estimate Ag Dist 78,100 CO/TOWN/SCH 78,100

PROPERTY TAX	<u>ES</u>		% Change From	Taxable Assessed Value or Units	Rates per \$1000	
Taxing Purpose		Total Tax Levy	Prior Year		or per Unit	Tax Amount
County Tax - 2014		974,852	6.0	94,900.00	8.311893	788.80
Medicaid		572,071	-1.1	94,900.00	4.877657	462.89
Town Tax - 2014		470,669	0.5	94,900.00	4.008312	380.39
Arcade Fire	TOTAL	51,819	8.6	173,000.00	.610259	105.57
If 65 or over, and th	is is your prima	ry residence, you may be				

eligible for a Sr. Citizen exemption. You must apply by 3/1. For more information, call your assessor at 716/492-0961

MAY BE SUBJECT TO PAYMENT UNDER AG DIST LAW UNTIL 2017

Property description(s): 40 06 03

PENALTY SCHEDULE	Penaity/Interest	<u>Amount</u>	Total Due	7
Due By: 01/31/2014	0.00	1,737.65	1,737.65	_
02/28/2014	17.38	1,737.65	1,755.03	
03/31/2014	34.75	1,737.65	1,772.40	

TOTAL TAXES DUE

\$1,737.65

Apply For Third Party Notification By: 12/15/2014

CHECK BOX [] AND RETURN ENTIRE BILL FOR RECEIPT

2014 TOWN & COUNTY TAXES RECEIVER'S STUB

Pay By: 01/31/2014 0.00 1.737.65 1.737.65 02/28/2014 17.38 1,737.65 03/31/2014 34.75 1,737.65

1,755.03 1,772.40 Bill No. 000325 044200 6.003-3-3.1

Bank Code

TOTAL TAXES DUE

\$1,737.65

Edelweiss Land LLC 250 Baird Rd

Town of:

School:

Property Address:

Farmersville Station.NY 14060

Freedom

Yorkshire/pioneer

11880 Sparks Rd



* For Fiscal Year 01/01/2014 to 12/31/2014

* Warrant Date 12/11/2013

Bill No. Sequence No.

000326 293

Page No.

1 of 1

MAKE CHECKS PAYABLE TO:

Freedom Tax Collector 1188 Eagle Street POB 89 Sandusky, NY 14133

716-492-0961 ext 1

TO PAY IN PERSON

1188 Eagle St Mon 9:00AM-1PM Wed 1-4PM (Jan only)

Thurs 1-4PM (Jan only) & 6-9PM

Fri 9:00AM-1PM Sat 9:00AM - Noon

Edelweiss Land LLC 250 Baird Rd

Farmersville Station, NY 14060

SWIS S/B/L ADDRESS & LEGAL DESCRIPTION & CK DIGIT

044200 6.003-3-4.2

Address: Sparks Rd (Off)

Town of: Freedom

School: Yorkshire/pioneer

NYS Tax & Finance School District Code:

43,600

100.00

43,600

322 - Rural vac>10 Roll Sect. 1

40.05

Parcel Acreage:

Account No.

Estimated State Aid:

Bank Code

CNTY 19,991,024

TOWN 101,000

PROPERTY TAXPAYER'S BILL OF RIGHTS

The Total Assessed Value of this property is:

The Uniform Percentage of Value used to establish assessments in your municipality was:

The assessor estimates the Full Market Value of this property as of July 1, 2012 was:

If you feel your assessment is too high, you have the right to seek a reduction in the future. For further information, please talk to your assessor or go to www.cattco.org/real_property. Please note that the period for filing complaints on the above assessment has passed.

Value Tax Purpose Full Value Estimate Value Exemption Exemption Tax Purpose Full Value Estimate Ag Dist 25,486 CO/TOWN/SCH 25,486

PROPERTY TAXES Taxing Purpose	Total Tax Levy	% Change From <u>Prior Year</u>	Taxable Assessed Value or Units	Rates per \$1000 or per Unit	Tax Amount
County Tax - 2014	974,852	6.0	18,114.00	8.311893	150.56
Medicaid	572,071	-1.1	18,114.00	4.877657	88.35
Town Tax - 2014	470,669	0.5	18,114.00	4.008312	72.61
Arcade Fire TOTAL	51,819	8.6	43,600.00	.610259	26.61
If 65 or over, and this is your pr	imary residence, you may be				
eligible for a Sr. Citizen exempt	ion. You must apply by 3/1.				

MAY BE SUBJECT TO PAYMENT UNDER AG DIST LAW UNTIL 2017

For more information, call your assessor at 716/492-0961

Property description(s): 39/40 06 03

PENALTY SCHEDULE	Penalty/Interest	Amount	Total Due	TOT
Due By: 01/31/2014	0.00	338.13	338.13	TOT
02/28/2014	3.38	338.13	341.51	
03/31/2014	6.76	338.13	344.89	

TAL TAXES DUE

\$338.13

000326

6.003-3-4.2

Apply For Third Party Notification By: 12/15/2014

Sparks Rd (Off)

Bill No.

044200

CHECK BOX [] AND RETURN ENTIRE BILL FOR RECEIPT

2014 TOWN & COUNTY TAXES RECEIVER'S STUB Freedom Town of: Pay By: 01/31/2014 0.00 338.13 School: Yorkshire/pioneer

Bank Code 338.13 02/28/2014 3.38 338.13 341.51 TOTAL TAXES DUE 03/31/2014 6.76 338.13 344.89 \$338.13

Edelweiss Land LLC 250 Baird Rd Farmersville Station.NY 14060



* For Fiscal Year 01/01/2014 to 12/31/2014

* Warrant Date 12/11/2013

Bill No. Sequence No.

000327

294

Page No. 1 of 1

MAKE CHECKS PAYABLE TO:

Freedom Tax Collector 1188 Eagle Street POB 89 Sandusky, NY 14133

716-492-0961 ext 1

TO PAY IN PERSON

1188 Eagle St Mon 9:00AM-1PM

Wed 1-4PM (Jan only)

Thurs 1-4PM (Jan only) & 6-9PM

Fri 9:00AM-1PM Sat 9:00AM - Noon

Edelweiss Land LLC Meyers Jusius & Marg.

250 Baird Rd

Farmersville Station.NY 14060

SWIS S/B/L ADDRESS & LEGAL DESCRIPTION & CK DIGIT

6.003-3-5 044200

Address: 11560 Mutton Hollow Rd

Town of: Freedom

School: Yorkshire/pioneer

NYS Tax & Finance School District Code:

144,300

100.00

120 - Field crops Roll Sect. 1 Parcel Acreage: 143.74

Account No.

Estimated State Aid:

Bank Code

CNTY 19,991,024

TOWN 101,000

PROPERTY TAXPAYER'S BILL OF RIGHTS

The Total Assessed Value of this property is:

The Uniform Percentage of Value used to establish assessments in your municipality was:

The assessor estimates the Full Market Value of this property as of July 1, 2012 was:

144,300 If you feel your assessment is too high, you have the right to seek a reduction in the future. For further information, please talk to your assessor or go to www.cattco.org/real_property. Please note that the period for filing complaints on the above assessment has passed.

Exemption	<u>Value</u> <u>Tax Purpose</u> <u>Full V</u>	Value Estimate	Exemption	<u>Value</u>	Tax Purpose	Full Value Estimate
Ag Dist	70,175 CO/TOWN/SCH	70,175				

PROPERTY TAXES <u>Taxing Purpose</u>	Total Tax Levy	% Change From <u>Prior Year</u>	Taxable Assessed Value or Units	Rates per \$1000 or per Unit	Tax Amount	
County Tax - 2014	974,852	6.0	74,125.00	8.311893	616.12	
Medicaid	572,071	-1.1	74,125.00	4.877657	361.56	
Town Tax - 2014	470,669	0.5	74,125.00	4.008312	297.12	
Arcade Fire TOTAL	51,819	8.6	144,300.00	.610259	88.06	
If 65 or over, and this is your primary residence, you may be						
eligible for a Sr. Citizen exemption. You must apply by 3/1.						

MAY BE SUBJECT TO PAYMENT UNDER AG DIST LAW UNTIL 2017

For more information, call your assessor at 716/492-0961

Property description(s): 39 06 03

Penalty/Interest	<u>Amount</u>	Total Due
0.00	1,362.86	1,362.86
13.63	1,362.86	1,376.49
27.26	1,362.86	1,390.12
	0.00 13.63	0.00 1,362.86 13.63 1,362.86

TOTAL TAXES DUE

\$1,362.86

\$1,362.86

Apply For Third Party Notification By: 12/15/2014

CHECK BOX [] AND RETURN ENTIRE BILL FOR RECEIPT

Bill No. 000327 2014 TOWN & COUNTY TAXES RECEIVER'S STUB 044200 6.003-3-5 Freedom Town of: Pay By: 01/31/2014 **Bank Code** 0.00 1.362.86 1.362.86 School: Yorkshire/pioneer 02/28/2014 13.63 1,362.86 1,376.49 Property Address: TOTAL TAXES DUE 11560 Mutton Hollow Rd 03/31/2014 27.26 1,362.86 1,390.12

Edelweiss Land LLC Meyers Jusius & Marg. 250 Baird Rd Farmersville Station, NY 14060



* For Fiscal Year 01/01/2014 to 12/31/2014

* Warrant Date 12/11/2013

Bill No. Sequence No.

000328

Page No.

295 1 of 1

MAKE CHECKS PAYABLE TO:

Freedom Tax Collector 1188 Eagle Street POB 89 Sandusky, NY 14133

716-492-0961 ext 1

TO PAY IN PERSON

1188 Eagle St Mon 9:00AM-1PM Wed 1-4PM (Jan only)

Thurs 1-4PM (Jan only) & 6-9PM

Fri 9:00AM-1PM Sat 9:00AM - Noon

Edelweiss Land LLC 250 Baird Road

Farmersville Station.NY 14060

SWIS S/B/L ADDRESS & LEGAL DESCRIPTION & CK DIGIT

6.003-5-17.2 044200 Address: Eagle St Town of: Freedom

School: Yorkshire/pioneer

NYS Tax & Finance School District Code:

139,500

100.00

139,500

120 - Field crops Roll Sect. 1

Parcel Acreage: 118.90

Account No.

Estimated State Aid:

Bank Code

CNTY 19,991,024

TOWN 101,000

PROPERTY TAXPAYER'S BILL OF RIGHTS

The Total Assessed Value of this property is:

The Uniform Percentage of Value used to establish assessments in your municipality was: The assessor estimates the Full Market Value of this property as of July 1, 2012 was:

If you feel your assessment is too high, you have the right to seek a reduction in the future. For further information, please talk to your assessor or go to www.cattco.org/real_property. Please note that the period for filing complaints on the above assessment has passed.

Value Tax Purpose Full Value Estimate Value Exemption Exemption Tax Purpose Full Value Estimate Ag Dist 50,687 CO/TOWN/SCH 50,687

PROPERTY TAXES <u>Taxing Purpose</u>	<u>Total Tax Levy</u>	% Change From <u>Prior Year</u>	Taxable Assessed Value or Units	Rates per \$1000 or per Unit	Tax Amount
County Tax - 2014	974,852	6.0	88,813.00	8.311893	738.20
Medicaid	572,071	-1.1	88,813.00	4.877657	433.20
Town Tax - 2014	470,669	0.5	88,813.00	4.008312	355.99
Arcade Fire TOT.	L 51,819	8.6	139,500.00	.610259	85.13
If 65 or over, and this is your	primary residence, you may be				

MAY BE SUBJECT TO PAYMENT UNDER AG DIST LAW UNTIL 2017

eligible for a Sr. Citizen exemption. You must apply by 3/1. For more information, call your assessor at 716/492-0961

Property description(s): 31 06 03

Penaity/Interest	Amount	<u> 1 otal Due</u>	<u>Due</u>	
0.00	1,612.52	1,612.52	I	
16.13	1,612.52	1,628.65		
32.25	1,612.52	1,644.77		
	0.00 16.13	0.00 1,612.52 16.13 1,612.52	0.00 1,612.52 1,612.52 16.13 1,612.52 1,628.65	

TOTAL TAXES DUE

\$1,612.52

Apply For Third Party Notification By: 12/15/2014

CHECK BOX [] AND RETURN ENTIRE BILL FOR RECEIPT

Bill No. 2014 TOWN & COUNTY TAXES 000328 044200 6.003-5-17.2 RECEIVER'S STUB Freedom Town of: Pay By: 01/31/2014 Bank Code 0.00 1.612.52 1,612,52 School: Yorkshire/pioneer 02/28/2014 16.13 1,612.52 1,628.65 Property Address: TOTAL TAXES DUE Eagle St 03/31/2014 32.25 1,612.52 1,644.77 \$1,612.52

Edelweiss Land LLC 250 Baird Road



* For Fiscal Year 01/01/2014 to 12/31/2014

* Warrant Date 12/11/2013

Bill No. Sequence No.

000329 296

Page No.

296 1 of 1

MAKE CHECKS PAYABLE TO:

Freedom Tax Collector 1188 Eagle Street POB 89 Sandusky, NY 14133

716-492-0961 ext 1

TO PAY IN PERSON

1188 Eagle St Mon 9:00AM-1PM Wed 1-4PM (Jan only)

Thurs 1-4PM (Jan only) & 6-9PM

Fri 9:00AM-1PM Sat 9:00AM - Noon

Edelweiss Land LLC 250 Baird Rd

Farmersville Station, NY 14060

SWIS S/B/L ADDRESS & LEGAL DESCRIPTION & CK DIGIT

044200 14.001-3-13 Address: 11139 Rte 98 Freedom

School: Yorkshire/pioneer

NYS Tax & Finance School District Code:

7,900

7,900

100.00

314 - Rural vac<10 **Roll Sect.** 1 **Parcel Dimensions:** 268.00 X 140.00

Account No. 0573

Bank Code

Estimated State Aid:

CNTY 19,991,024

TOWN 101,000

PROPERTY TAXPAYER'S BILL OF RIGHTS

The Total Assessed Value of this property is:

For more information, call your assessor at 716/492-0961

The Uniform Percentage of Value used to establish assessments in your municipality was:
The assessor estimates the Full Market Value of this property as of July 1, 2012 was:

If you feel your assessment is too high, you have the right to seek a reduction in the future. For further information, please talk to your assessor or go to www.cattco.org/real_property. Please note that the period for filing complaints on the above assessment has passed.

Exemption Value Tax Purpose Full Value Estimate Exemption Value Tax Purpose Full Value Estimate

PROPERTY TAX Taxing Purpose	<u>ŒS</u>	Total Tax Levy	% Change From <u>Prior Year</u>	Taxable Assessed Value or Units	Rates per \$1000 or per Unit	Tax Amount
County Tax - 2014		974,852	6.0	7,900.00	8.311893	65.66
Medicaid		572,071	-1.1	7,900.00	4.877657	38.53
Town Tax - 2014		470,669	0.5	7,900.00	4.008312	31.67
Arcade Fire	TOTAL	51,819	8.6	7,900.00	.610259	4.82
If 65 or over, and t	his is your prima	ry residence, you may be				
eligible for a Sr. Ci	itizen exemption.	You must apply by 3/1.				

Property description(s): 29 06 03

Penaity/Interest	Amount	<u> 1 otal Due</u>
0.00	140.68	140.68
1.41	140.68	142.09
2.81	140.68	143.49
	0.00 1.41	0.00 140.68 1.41 140.68

TOTAL TAXES DUE

\$140.68

Apply For Third Party Notification By: 12/15/2014

Taxes paid by _____CA CH

CHECK BOX [] AND RETURN ENTIRE BILL FOR RECEIPT

Bill No. 2014 TOWN & COUNTY TAXES 000329 044200 14.001-3-13 RECEIVER'S STUB Freedom Town of: Pay By: 01/31/2014 **Bank Code** 0.00 140.68 140.68 School: Yorkshire/pioneer 02/28/2014 1.41 140.68 142.09 Property Address: 11139 Rte 98 TOTAL TAXES DUE 140.68 03/31/2014 2.81 143.49 \$140.68

Edelweiss Land LLC 250 Baird Rd



* For Fiscal Year 01/01/2014 to 12/31/2014

* Warrant Date 12/11/2013

Bill No. Sequence No.

000330

Page No.

297 1 of 1

MAKE CHECKS PAYABLE TO:

Freedom Tax Collector 1188 Eagle Street POB 89 Sandusky, NY 14133

716-492-0961 ext 1

TO PAY IN PERSON

1188 Eagle St Mon 9:00AM-1PM

Wed 1-4PM (Jan only)

Thurs 1-4PM (Jan only) & 6-9PM

Fri 9:00AM-1PM Sat 9:00AM - Noon

Edelweiss Land LLC 250 Baird Rd

Farmersville Station, NY 14060

SWIS S/B/L ADDRESS & LEGAL DESCRIPTION & CK DIGIT

14.001-3-20 044200 Address: Galen Hill Rd Town of: Freedom

Yorkshire/pioneer School:

NYS Tax & Finance School District Code:

45,300

100.00

45,300

105 - Vac farmland Roll Sect. 1

30.00

Parcel Acreage: Account No.

Bank Code

Estimated State Aid:

CNTY 19,991,024

TOWN 101,000

PROPERTY TAXPAYER'S BILL OF RIGHTS

The Total Assessed Value of this property is:

The Uniform Percentage of Value used to establish assessments in your municipality was: The assessor estimates the Full Market Value of this property as of July 1, 2012 was:

If you feel your assessment is too high, you have the right to seek a reduction in the future. For further information, please talk to your assessor or go to www.cattco.org/real_property. Please note that the period for filing complaints

on the above assessment has passed.

<u>Exemption</u>	<u>Value Tax Purpose</u> <u>Full Value Estimate</u>	<u>Exemption</u>	<u>Value</u> <u>Tax Purpose</u>	Full Value Estimate
Ag Dist	18,929 CO/TOWN/SCH 18,929			

PROPERTY TAXES <u>Taxing Purpose</u>	Total Tax Levy	% Change From <u>Prior Year</u>	Taxable Assessed Value or Units	Rates per \$1000 or per Unit	Tax Amount
County Tax - 2014	974,852	6.0	26,371.00	8.311893	219.19
Medicaid	572,071	-1.1	26,371.00	4.877657	128.63
Town Tax - 2014	470,669	0.5	26,371.00	4.008312	105.70
Famersville Fire TOTAL	20,463	15.3	45,300.00	1.016363	46.04
If 65 or over, and this is your primary residence, you may be					
eligible for a Sr. Citizen exemption.	You must apply by 3/1.				

MAY BE SUBJECT TO PAYMENT UNDER AG DIST LAW UNTIL 2017

For more information, call your assessor at 716/492-0961

Property description(s): 29 06 03

PENALTY SCHEDULE	Penalty/Interest	<u>Amount</u>	Total Due
Due By: 01/31/2014	0.00	499.56	499.56
02/28/2014	5.00	499.56	504.56
03/31/2014	9.99	499.56	509.55

TOTAL TAXES DUE

\$499.56

Apply For Third Party Notification By: 12/15/2014

CHECK BOX [] AND RETURN ENTIRE BILL FOR RECEIPT

Bill No. 000330 2014 TOWN & COUNTY TAXES 044200 14.001-3-20 RECEIVER'S STUB Freedom Town of: 499,56 Bank Code Pay By: 01/31/2014 0.00 499.56 School: Yorkshire/pioneer 02/28/2014 5.00 499.56 504.56 Property Address: Galen Hill Rd TOTAL TAXES DUE 03/31/2014 9.99 499.56 509.55 \$499.56

Edelweiss Land LLC 250 Baird Rd



* For Fiscal Year 01/01/2014 to 12/31/2014

* Warrant Date 12/11/2013

Bill No. Sequence No.

000331

Page No.

298 1 of 1

MAKE CHECKS PAYABLE TO:

Freedom Tax Collector 1188 Eagle Street POB 89 Sandusky, NY 14133

716-492-0961 ext 1

TO PAY IN PERSON

1188 Eagle St Mon 9:00AM-1PM Wed 1-4PM (Jan only)

Thurs 1-4PM (Jan only) & 6-9PM

Fri 9:00AM-1PM Sat 9:00AM - Noon

Edelweiss Land LLC 250 Baird Rd

Farmersville Station, NY 14060

SWIS S/B/L ADDRESS & LEGAL DESCRIPTION & CK DIGIT

14.002-1-1 044200

Address: 11417 Hughes Rd

Town of: Freedom

School: Yorkshire/pioneer

NYS Tax & Finance School District Code:

112 - Dairy farm Roll Sect. 1

Parcel Acreage: 192.25

Account No. 0408

Bank Code

CNTY 19,991,024 **Estimated State Aid:** 216,800

TOWN 101,000

PROPERTY TAXPAYER'S BILL OF RIGHTS The Total Assessed Value of this property is:

The Uniform Percentage of Value used to establish assessments in your municipality was: 100.00 The assessor estimates the Full Market Value of this property as of July 1, 2012 was: 216,800

If you feel your assessment is too high, you have the right to seek a reduction in the future. For further information, please talk to your assessor or go to www.cattco.org/real_property. Please note that the period for filing complaints

on the above assessment has passed.

Exemption	Value <u>Tax Purpose</u> <u>Full Value Estimate</u>	Exemption	<u>Value Tax Purpose</u> F	Full Value Estimate
Vet C/t	648 COUNTY/TOWN 648	Ag Dist	68,967 CO/TOWN/SCH	68,967
Aged C/t	73,593 COUNTY 73,593	Aged C/t	73,593 TOWN	73,593

PROPERTY TAX	ES		% Change From	Taxable Assessed Value or Units	Rates per \$1000		
Taxing Purpose		Total Tax Levy	Prior Year		or per Unit	Tax Amount	
County Tax - 2014		974,852	6.0	73,592.00	8.311893	611.69	
Medicaid		572,071	-1.1	73,592.00	4.877657	358.96	
Town Tax - 2014		470,669	0.5	73,592.00	4.008312	294.98	
Arcade Fire	TOTAL	51,819	8.6	216,800.00	.610259	132.30	
If 65 or over, and th	If 65 or over, and this is your primary residence, you may be						

eligible for a Sr. Citizen exemption. You must apply by 3/1. For more information, call your assessor at 716/492-0961

MAY BE SUBJECT TO PAYMENT UNDER AG DIST LAW UNTIL 2017

Property description(s): 22 06 03 Life Use

PENALTY SCHEDULE	renaity/interest	Amount	Total Due
Due By: 01/31/2014	0.00	1,397.93	1,397.93
02/28/2014	13.98	1,397.93	1,411.91
03/31/2014	27.96	1,397.93	1,425.89

TOTAL TAXES DUE

\$1,397.93

Apply For Third Party Notification By: 12/15/2014

CHECK BOX [] AND RETURN ENTIRE BILL FOR RECEIPT

Bill No. 000331 2014 TOWN & COUNTY TAXES 044200 RECEIVER'S STUB 14.002-1-1 Freedom Town of: Pay By: 01/31/2014 **Bank Code** 0.00 1.397.93 1.397.93 School: Yorkshire/pioneer 02/28/2014 13.98 1,397.93 1,411.91 Property Address: 11417 Hughes Rd TOTAL TAXES DUE 03/31/2014 27.96 1,397.93 1,425.89 \$1,397.93

Edelweiss Land LLC 250 Baird Rd



* For Fiscal Year 01/01/2014 to 12/31/2014

* Warrant Date 12/11/2013

Bill No. Sequence No.

000332

Page No.

299 1 of 1

MAKE CHECKS PAYABLE TO:

Freedom Tax Collector 1188 Eagle Street POB 89 Sandusky, NY 14133

716-492-0961 ext 1

TO PAY IN PERSON

1188 Eagle St Mon 9:00AM-1PM Wed 1-4PM (Jan only)

Thurs 1-4PM (Jan only) & 6-9PM

Fri 9:00AM-1PM Sat 9:00AM - Noon

Edelweiss Land LLC

250 Baird Rd

Farmersville Station, NY 14060

SWIS S/B/L ADDRESS & LEGAL DESCRIPTION & CK DIGIT

14.002-1-7.6 044200 Address: Freedom Rd Town of: Freedom

Yorkshire/pioneer School:

NYS Tax & Finance School District Code:

1.900

100.00

314 - Rural vac<10 Roll Sect. 1

Parcel Acreage: 4.80

Account No.

Bank Code

Estimated State Aid:

CNTY 19,991,024

TOWN 101,000

PROPERTY TAXPAYER'S BILL OF RIGHTS

The Total Assessed Value of this property is:

The Uniform Percentage of Value used to establish assessments in your municipality was: The assessor estimates the Full Market Value of this property as of July 1, 2012 was:

1.900 If you feel your assessment is too high, you have the right to seek a reduction in the future. For further information, please talk to your assessor or go to www.cattco.org/real_property. Please note that the period for filing complaints

on the above assessment has passed.

Value Tax Purpose Full Value Estimate Value Exemption Exemption Tax Purpose Full Value Estimate Ag Dist CO/TOWN/SCH

PROPERTY TAXE	<u>ES</u>		% Change From	Taxable Assessed Value or Units	Rates per \$1000	
Taxing Purpose		Total Tax Levy	Prior Year		or per Unit	Tax Amount
County Tax - 2014		974,852	6.0	1,900.00	8.311893	15.79
Medicaid		572,071	-1.1	1,900.00	4.877657	9.27
Town Tax - 2014		470,669	0.5	1,900.00	4.008312	7.62
Arcade Fire	TOTAL	51,819	8.6	1,900.00	.610259	1.16
If 65 or over, and thi	s is your prima	ry residence, you may be				
eligible for a Sr. Citi	zen exemption.	You must apply by 3/1.				

MAY BE SUBJECT TO PAYMENT UNDER AG DIST LAW UNTIL 2017

For more information, call your assessor at 716/492-0961

Property description(s): 13 06 03

PENALTY SCHEDULE	Penalty/Interest	<u>Amount</u>	Total Due	T
Due By: 01/31/2014	0.00	33.84	33.84	TO
02/28/2014	0.34	33.84	34.18	
03/31/2014	0.68	33.84	34.52	

OTAL TAXES DUE

\$33.84

Apply For Third Party Notification By: 12/15/2014

CHECK BOX [] AND RETURN ENTIRE BILL FOR RECEIPT

Bill No. 2014 TOWN & COUNTY TAXES 000332 044200 14.002-1-7.6 RECEIVER'S STUB Town of: Freedom Pay By: 01/31/2014 Bank Code 0.00 33.84 33.84 School: Yorkshire/pioneer 02/28/2014 0.34 33.84 34.18 Property Address: Freedom Rd TOTAL TAXES DUE 03/31/2014 0.68 33.84 34.52 \$33.84

Edelweiss Land LLC 250 Baird Rd



* For Fiscal Year 01/01/2014 to 12/31/2014

* Warrant Date 12/11/2013

Bill No. Sequence No.

000333

Page No.

300 1 of 1

MAKE CHECKS PAYABLE TO:

Freedom Tax Collector 1188 Eagle Street POB 89 Sandusky, NY 14133

716-492-0961 ext 1

TO PAY IN PERSON

1188 Eagle St Mon 9:00AM-1PM Wed 1-4PM (Jan only)

Thurs 1-4PM (Jan only) & 6-9PM

Fri 9:00AM-1PM Sat 9:00AM - Noon

Edelweiss Land LLC

Farmersville Station, NY 14060

SWIS S/B/L ADDRESS & LEGAL DESCRIPTION & CK DIGIT

14.002-1-11.2 044200 Address: Freedom Rd Town of: Freedom

Yorkshire/pioneer School:

NYS Tax & Finance School District Code:

105 - Vac farmland Roll Sect. 1

Parcel Acreage: 127.25

Account No.

Bank Code

CNTY 19,991,024 **Estimated State Aid:**

159,500

100.00

159,500

TOWN 101,000

PROPERTY TAXPAYER'S BILL OF RIGHTS

250 Baird Rd

The Total Assessed Value of this property is:

The Uniform Percentage of Value used to establish assessments in your municipality was: The assessor estimates the Full Market Value of this property as of July 1, 2012 was:

If you feel your assessment is too high, you have the right to seek a reduction in the future. For further information, please talk to your assessor or go to www.cattco.org/real_property. Please note that the period for filing complaints

on the above assessment has passed.

Value Tax Purpose Full Value Estimate Value Exemption Exemption Tax Purpose Full Value Estimate Ag Dist 40,414 CO/TOWN/SCH 40,414

PROPERTY TAXI	E <u>S</u>		% Change From	Taxable Assessed Value or Units	Rates per \$1000	
Taxing Purpose		Total Tax Levy	Prior Year		or per Unit	Tax Amount
County Tax - 2014		974,852	6.0	119,086.00	8.311893	989.83
Medicaid		572,071	-1.1	119,086.00	4.877657	580.86
Town Tax - 2014		470,669	0.5	119,086.00	4.008312	477.33
Arcade Fire	TOTAL	51,819	8.6	159,500.00	.610259	97.34
If 65 or over, and this is your primary residence, you may be						
eligible for a Sr. Citizen exemption. You must apply by 3/1.						

MAY BE SUBJECT TO PAYMENT UNDER AG DIST LAW UNTIL 2017

For more information, call your assessor at 716/492-0961

Property description(s): 21 06 03

PENALTY SCHEDULE	Penaity/Interest	Amount	Total Due
Due By: 01/31/2014	0.00	2,145.36	2,145.36
02/28/2014	21.45	2,145.36	2,166.81
03/31/2014	42.91	2,145.36	2,188.27

TOTAL TAXES DUE

\$2,145.36

\$2,145.36

Apply For Third Party Notification By: 12/15/2014

CHECK BOX [] AND RETURN ENTIRE BILL FOR RECEIPT

Bill No. 2014 TOWN & COUNTY TAXES 000333 044200 14.002-1-11.2 RECEIVER'S STUB Town of: Freedom Pay By: 01/31/2014 **Bank Code** 0.00 2.145.36 2.145.36 School: Yorkshire/pioneer 02/28/2014 21.45 2,145.36 2,166.81 Property Address: Freedom Rd TOTAL TAXES DUE 03/31/2014 42.91 2,145.36 2,188.27

Edelweiss Land LLC 250 Baird Rd



* For Fiscal Year 01/01/2014 to 12/31/2014

* Warrant Date 12/11/2013

Bill No. Sequence No.

000334 301

Page No. 1 of 1

MAKE CHECKS PAYABLE TO: Freedom Tax Collector

Sandusky, NY 14133 716-492-0961 ext 1

1188 Eagle Street POB 89

TO PAY IN PERSON

1188 Eagle St Mon 9:00AM-1PM

Wed 1-4PM (Jan only)

Thurs 1-4PM (Jan only) & 6-9PM

Fri 9:00AM-1PM

Sat 9:00AM - Noon

Edelweiss Land LLC 250 Baird Rd

Farmersville Station, NY 14060

SWIS S/B/L ADDRESS & LEGAL DESCRIPTION & CK DIGIT

14.002-1-11.3 044200

Address: 740 Freedom Rd

Town of: Freedom

Yorkshire/pioneer School:

NYS Tax & Finance School District Code:

22,400

100.00

105 - Vac farmland Roll Sect. 1

Parcel Acreage: Account No.

Bank Code

CNTY 19,991,024 **Estimated State Aid:**

13.00

TOWN 101,000

PROPERTY TAXPAYER'S BILL OF RIGHTS

The Total Assessed Value of this property is:

The Uniform Percentage of Value used to establish assessments in your municipality was:

The assessor estimates the Full Market Value of this property as of July 1, 2012 was:

22,400 If you feel your assessment is too high, you have the right to seek a reduction in the future. For further information, please talk to your assessor or go to www.cattco.org/real_property. Please note that the period for filing complaints

on the above assessment has passed.

Value Tax Purpose Full Value Estimate Value Exemption Exemption Tax Purpose Full Value Estimate Ag Dist 12,772 CO/TOWN/SCH 12,772

PROPERTY TAX Taxing Purpose		Total Tax Levy	% Change From <u>Prior Year</u>	Taxable Assessed Value or Units	Rates per \$1000 or per Unit	Tax Amount
County Tax - 2014	4	974,852	6.0	9,628.00	8.311893	80.03
Medicaid		572,071	-1.1	9,628.00	4.877657	46.96
Town Tax - 2014		470,669	0.5	9,628.00	4.008312	38.59
Arcade Fire	TOTAL	51,819	8.6	22,400.00	.610259	13.67
If 65 or over, and this is your primary residence, you may be						

MAY BE SUBJECT TO PAYMENT UNDER AG DIST LAW UNTIL 2017

eligible for a Sr. Citizen exemption. You must apply by 3/1. For more information, call your assessor at 716/492-0961

Property description(s): 21 06 03

ENALTY SCHEDULE	Penalty/Interest	<u>Amount</u>	<u> 1 otal Due</u>	r
Oue By: 01/31/2014	0.00	179.25	179.25	_
02/28/2014	1.79	179.25	181.04	
03/31/2014	3.59	179.25	182.84	
0-1-01-01	1.,,			

TOTAL TAXES DUE

\$179.25

Apply For Third Party Notification By: 12/15/2014

CHECK BOX [] AND RETURN ENTIRE BILL FOR RECEIPT

Bill No. 2014 TOWN & COUNTY TAXES 000334 044200 14.002-1-11.3 RECEIVER'S STUB Freedom Town of: Pay By: 01/31/2014 Bank Code 0.00 179.25 179.25 School: Yorkshire/pioneer 02/28/2014 1.79 179.25 181.04 Property Address: 740 Freedom Rd TOTAL TAXES DUE 03/31/2014 3.59 179.25 182.84 \$179.25

Edelweiss Land LLC 250 Baird Rd



* For Fiscal Year 01/01/2014 to 12/31/2014

* Warrant Date 12/11/2013

Bill No. Sequence No.

000335 302

Page No.

1 of 1

MAKE CHECKS PAYABLE TO:

Freedom Tax Collector 1188 Eagle Street POB 89 Sandusky, NY 14133

716-492-0961 ext 1

TO PAY IN PERSON

1188 Eagle St Mon 9:00AM-1PM

Wed 1-4PM (Jan only)

Thurs 1-4PM (Jan only) & 6-9PM

Fri 9:00AM-1PM Sat 9:00AM - Noon

Edelweiss Land LLC

250 Baird Rd

Farmersville Station, NY 14060

SWIS S/B/L ADDRESS & LEGAL DESCRIPTION & CK DIGIT

14.002-1-16.1 044200 Address: 11064 Rte 98

School: Yorkshire/pioneer

Freedom

NYS Tax & Finance School District Code:

312 - Vac w/imprv Roll Sect. 1

163.85

Parcel Acreage:

Account No.

Bank Code

Town of:

Estimated State Aid:

173,900

CNTY 19,991,024

TOWN 101,000

PROPERTY TAXPAYER'S BILL OF RIGHTS

The Total Assessed Value of this property is:

The Uniform Percentage of Value used to establish assessments in your municipality was: The assessor estimates the Full Market Value of this property as of July 1, 2012 was:

100.00 173,900

If you feel your assessment is too high, you have the right to seek a reduction in the future. For further information, please talk to your assessor or go to www.cattco.org/real_property. Please note that the period for filing complaints

on the above assessment has passed.

Value Tax Purpose Full Value Estimate Value Exemption Exemption Tax Purpose Full Value Estimate Ag Dist 47,788 CO/TOWN/SCH 47,788

PROPERTY TAXES <u>Taxing Purpose</u>	Total Tax Levy	% Change From <u>Prior Year</u>	Taxable Assessed Value or Units	Rates per \$1000 or per Unit	Tax Amount
County Tax - 2014	974,852	6.0	126,112.00	8.311893	1,048.23
Medicaid	572,071	-1.1	126,112.00	4.877657	615.13
Town Tax - 2014	470,669	0.5	126,112.00	4.008312	505.50
Arcade Fire TOT	L 51,819	8.6	173,900.00	.610259	106.12
If 65 or over, and this is your primary residence, you may be					

MAY BE SUBJECT TO PAYMENT UNDER AG DIST LAW UNTIL 2017

eligible for a Sr. Citizen exemption. You must apply by 3/1. For more information, call your assessor at 716/492-0961

Property description(s): 21 06 03

PENALTY SCHEDULE	Penaity/Interest	<u>Amount</u>	Total Due
Due By: 01/31/2014	0.00	2,274.98	2,274.98
02/28/2014	22.75	2,274.98	2,297.73
03/31/2014	45.50	2,274.98	2,320.48

TOTAL TAXES DUE

\$2,274.98

Apply For Third Party Notification By: 12/15/2014

CHECK BOX [] AND RETURN ENTIRE BILL FOR RECEIPT

2014 TOWN & COUNTY TAXES RECEIVER'S STUB

02/28/2014

03/31/2014

2,274,98 2,297.73 2,320.48

000335 044200 14.002-1-16.1

Pay By: 01/31/2014 **Bank Code** 0.00 2,274,98

22.75

45.50

Bill No.

TOTAL TAXES DUE

\$2,274.98

Edelweiss Land LLC 250 Baird Rd

Town of:

School:

Property Address:

Farmersville Station.NY 14060

Freedom

Yorkshire/pioneer

11064 Rte 98



2,274.98

2,274.98

* For Fiscal Year 01/01/2014 to 12/31/2014

* Warrant Date 12/11/2013

Bill No. Sequence No.

Page No.

000336 303

1 of 1

MAKE CHECKS PAYABLE TO:

Freedom Tax Collector 1188 Eagle Street POB 89 Sandusky, NY 14133

716-492-0961 ext 1

Exemption

TO PAY IN PERSON

1188 Eagle St Mon 9:00AM-1PM Wed 1-4PM (Jan only)

Thurs 1-4PM (Jan only) & 6-9PM

Fri 9:00AM-1PM

Sat 9:00AM - Noon

Edelweiss Land LLC 250 Baird Rd

Farmersville Station, NY 14060

SWIS S/B/L ADDRESS & LEGAL DESCRIPTION & CK DIGIT

14.002-1-16.2 044200 Address: 11064 Rte 98 Town of: Freedom

School: Yorkshire/pioneer

NYS Tax & Finance School District Code:

8,000

Tax Purpose

314 - Rural vac<10 Roll Sect. 1

Parcel Acreage: 1.00

Account No.

Estimated State Aid:

Value

Bank Code

CNTY 19,991,024

TOWN 101,000

Full Value Estimate

PROPERTY TAXPAYER'S BILL OF RIGHTS

The Total Assessed Value of this property is:

The Uniform Percentage of Value used to establish assessments in your municipality was: 100.00 The assessor estimates the Full Market Value of this property as of July 1, 2012 was: 8,000

Full Value Estimate

If you feel your assessment is too high, you have the right to seek a reduction in the future. For further information, please talk to your assessor or go to www.cattco.org/real_property. Please note that the period for filing complaints

on the above assessment has passed. Value Tax Purpose

PROPERTY TAX Taxing Purpose	<u>ES</u>	Total Tax Levy	% Change From Prior Year	Taxable Assessed Value or Units	Rates per \$1000 or per Unit	Toy Amount
raxing rurpose		10tal Tax Levy	rrior rear		or per Omt	Tax Amount
County Tax - 2014		974,852	6.0	8,000.00	8.311893	66.50
Medicaid		572,071	-1.1	8,000.00	4.877657	39.02
Town Tax - 2014		470,669	0.5	8,000.00	4.008312	32.07
Arcade Fire	TOTAL	51,819	8.6	8,000.00	.610259	4.88
If 65 or over, and this is your primary residence, you may be						
eligible for a Sr. Citizen exemption. You must apply by 3/1.						
For more information	on, call your ass	essor at 716/492-0961				

Property description(s): 21 06 03

renaity/interest	Amount	Total Due
0.00	142.47	142.47
1.42	142.47	143.89
2.85	142.47	145.32
	0.00 1.42	0.00 142.47 1.42 142.47

TOTAL TAXES DUE

Exemption

\$142.47

Apply For Third Party Notification By: 12/15/2014

CHECK BOX [] AND RETURN ENTIRE BILL FOR RECEIPT

Bill No. 2014 TOWN & COUNTY TAXES 000336 044200 14.002-1-16.2 RECEIVER'S STUB Freedom Town of: Pay By: 01/31/2014 **Bank Code** 0.00 142.47 142.47 School: Yorkshire/pioneer 02/28/2014 1.42 142.47 143.89 Property Address: 11064 Rte 98 TOTAL TAXES DUE 03/31/2014 142.47 145.32 2.85 \$142.47

Edelweiss Land LLC 250 Baird Rd



* For Fiscal Year 01/01/2014 to 12/31/2014

* Warrant Date 12/11/2013

Bill No. Sequence No.

000337 304

Page No. 1 of 1

MAKE CHECKS PAYABLE TO:

Freedom Tax Collector 1188 Eagle Street POB 89 Sandusky, NY 14133

716-492-0961 ext 1

Ag Dist

Town Tax - 2014

TO PAY IN PERSON

1188 Eagle St Mon 9:00AM-1PM

Wed 1-4PM (Jan only)

Thurs 1-4PM (Jan only) & 6-9PM

Fri 9:00AM-1PM Sat 9:00AM - Noon

Edelweiss Land LLC 250 Baird Rd

Farmersville Station, NY 14060

13,671 CO/TOWN/SCH

SWIS S/B/L ADDRESS & LEGAL DESCRIPTION & CK DIGIT

14.002-1-17 044200 Address: Hughes Rd Town of: Freedom

School: Yorkshire/pioneer

NYS Tax & Finance School District Code:

26,800

100.00

4.008312

.610259

322 - Rural vac>10 Roll Sect. 1 Parcel Acreage: 16.64

Account No.

Estimated State Aid:

Bank Code

CNTY 19,991,024

Full Value Estimate

52.63

16.35

TOWN 101,000

PROPERTY TAXPAYER'S BILL OF RIGHTS

The Total Assessed Value of this property is:

The Uniform Percentage of Value used to establish assessments in your municipality was: The assessor estimates the Full Market Value of this property as of July 1, 2012 was:

470,669

26,800 If you feel your assessment is too high, you have the right to seek a reduction in the future. For further information,

13,671

please talk to your assessor or go to www.cattco.org/real_property. Please note that the period for filing complaints on the above assessment has passed. Value Tax Purpose Full Value Estimate Value Exemption Exemption Tax Purpose

0.5

8.6

PROPERTY TAXES Taxing Purpose	Total Tax Levy	% Change From <u>Prior Year</u>	Taxable Assessed Value or Units	Rates per \$1000 or per Unit	Tax Amount
County Tax - 2014	974,852	6.0	13,129.00	8.311893	109.13
Medicaid	572,071	-1.1	13,129.00	4.877657	64.04

Arcade Fire TOTAL 51.819 If 65 or over, and this is your primary residence, you may be eligible for a Sr. Citizen exemption. You must apply by 3/1. For more information, call your assessor at 716/492-0961

MAY BE SUBJECT TO PAYMENT UNDER AG DIST LAW UNTIL 2017

Property description(s): 21 06 03

Penalty/Interest	Amount	<u> 1 otai Due</u>
0.00	242.15	242.15
2.42	242.15	244.57
4.84	242.15	246.99
	2.42	0.00 242.15 2.42 242.15

TOTAL TAXES DUE

13,129.00

26,800.00

\$242.15

000337

14.002-1-17

Apply For Third Party Notification By: 12/15/2014

Bill No.

CHECK BOX [] AND RETURN ENTIRE BILL FOR RECEIPT

2014 TOWN & COUNTY TAXES RECEIVER'S STUB

044200 Pay By: 01/31/2014 **Bank Code** 0.00 242.15 242.15

Edelweiss Land LLC 250 Baird Rd Farmersville Station.NY 14060

Freedom

Hughes Rd

Yorkshire/pioneer

Town of:

School:

Property Address:

02/28/2014 2.42 242.15 244.57 TOTAL TAXES DUE 246.99 03/31/2014 242.15 4.84 \$242.15



* For Fiscal Year 01/01/2014 to 12/31/2014

* Warrant Date 12/11/2013

Bill No. Sequence No.

000338

Page No.

305 1 of 1

MAKE CHECKS PAYABLE TO:

Freedom Tax Collector 1188 Eagle Street POB 89 Sandusky, NY 14133

716-492-0961 ext 1

TO PAY IN PERSON

1188 Eagle St Mon 9:00AM-1PM

Wed 1-4PM (Jan only)

Thurs 1-4PM (Jan only) & 6-9PM

Fri 9:00AM-1PM

Sat 9:00AM - Noon

Edelweiss Land LLC 250 Baird Rd

Farmersville Station, NY 14060

SWIS S/B/L ADDRESS & LEGAL DESCRIPTION & CK DIGIT

14.002-2-12.1 044200

Address: Witt Rd Town of: Freedom

School: Yorkshire/pioneer

NYS Tax & Finance School District Code:

322 - Rural vac>10 Roll Sect. 1

27.50

Parcel Acreage:

Account No.

Bank Code

CNTY 19,991,024 **Estimated State Aid:** 39,800

100.00

39,800

TOWN 101,000

PROPERTY TAXPAYER'S BILL OF RIGHTS

The Total Assessed Value of this property is:

The Uniform Percentage of Value used to establish assessments in your municipality was: The assessor estimates the Full Market Value of this property as of July 1, 2012 was:

If you feel your assessment is too high, you have the right to seek a reduction in the future. For further information, please talk to your assessor or go to www.cattco.org/real_property. Please note that the period for filing complaints

on the above assessment has passed.

<u>Exemption</u>	<u>Value</u> <u>Tax Purpose</u> <u>F</u>	ull Value Estimate	<u>Exemption</u>	<u>Value</u>	Tax Purpose	Full Value Estimate
Ag Dist	21,454 CO/TOWN/SCH	21,454				

PROPERTY TAXE	<u>S</u>		% Change From	Taxable Assessed Value or Units	Rates per \$1000		
Taxing Purpose		Total Tax Levy	Prior Year		or per Unit	Tax Amount	
County Tax - 2014		974,852	6.0	18,346.00	8.311893	152.49	
Medicaid		572,071	-1.1	18,346.00	4.877657	89.49	
Town Tax - 2014		470,669	0.5	18,346.00	4.008312	73.54	
Arcade Fire	TOTAL	51,819	8.6	39,800.00	.610259	24.29	
If 65 or over, and thi	If 65 or over, and this is your primary residence, you may be						
eligible for a Sr. Citi	eligible for a Sr. Citizen exemption. You must apply by 3/1.						

MAY BE SUBJECT TO PAYMENT UNDER AG DIST LAW UNTIL 2017

For more information, call your assessor at 716/492-0961

Property description(s): 05 06 03

PENALTY SCHEDULE	Penalty/Interest	Amount	Total Due	TOTAL TAXES
Due By: 01/31/2014	0.00	339.81	339.81	TOTAL TAXES
02/28/2014	3.40	339.81	343.21	
03/31/2014	6.80	339.81	346.61	

DUE \$339.81

Apply For Third Party Notification By: 12/15/2014

CHECK BOX [] AND RETURN ENTIRE BILL FOR RECEIPT

Bill No. 000338 2014 TOWN & COUNTY TAXES 044200 14.002-2-12.1 RECEIVER'S STUB Freedom Town of: Pay By: 01/31/2014 **Bank Code** 0.00 339.81 339.81 School: Yorkshire/pioneer 02/28/2014 3.40 339.81 343.21 Property Address: Witt Rd TOTAL TAXES DUE 03/31/2014 339.81 346.61 6.80 \$339.81

Edelweiss Land LLC 250 Baird Rd



* For Fiscal Year 01/01/2014 to 12/31/2014

* Warrant Date 12/11/2013

Bill No. Sequence No.

000339 306

Page No.

1 of 1

MAKE CHECKS PAYABLE TO:

Freedom Tax Collector 1188 Eagle Street POB 89 Sandusky, NY 14133

716-492-0961 ext 1

TO PAY IN PERSON

1188 Eagle St Mon 9:00AM-1PM Wed 1-4PM (Jan only)

Thurs 1-4PM (Jan only) & 6-9PM

Fri 9:00AM-1PM Sat 9:00AM - Noon

Edelweiss Land LLC 250 Baird Rd

Farmersville Station, NY 14060

SWIS S/B/L ADDRESS & LEGAL DESCRIPTION & CK DIGIT

14.002-2-20.1 044200 Address: Freedom Rd Town of: Freedom

Yorkshire/pioneer School:

NYS Tax & Finance School District Code:

314 - Rural vac<10 Roll Sect. 1

4.30

Parcel Acreage:

Account No.

Bank Code

CNTY 19,991,024 **Estimated State Aid:**

TOWN 101,000

PROPERTY TAXPAYER'S BILL OF RIGHTS

The Total Assessed Value of this property is:

11,100 The Uniform Percentage of Value used to establish assessments in your municipality was: 100.00 The assessor estimates the Full Market Value of this property as of July 1, 2012 was: 11.100

If you feel your assessment is too high, you have the right to seek a reduction in the future. For further information, please talk to your assessor or go to www.cattco.org/real_property. Please note that the period for filing complaints

on the above assessment has passed.

Exemption	Value <u>Tax Purpose</u> Fi	ıll Value Estimate	Exemption	Value	Tax Purpose	Full Value Estimate
Ag Dist	5.463 CO/TOWN/SCH	5,463				

PROPERTY TAXES Taxing Purpose	<u>Total Tax Levy</u>	% Change From <u>Prior Year</u>	Taxable Assessed Value or Units	Rates per \$1000 or per Unit	Tax Amount		
County Tax - 2014	974,852	6.0	5,637.00	8.311893	46.85		
Medicaid	572,071	-1.1	5,637.00	4.877657	27.50		
Town Tax - 2014	470,669	0.5	5,637.00	4.008312	22.59		
Arcade Fire TO	TAL 51,819	8.6	11,100.00	.610259	6.77		
If 65 or over, and this is your primary residence, you may be							
eligible for a Sr. Citizen exe	eligible for a Sr. Citizen exemption. You must apply by 3/1.						

MAY BE SUBJECT TO PAYMENT UNDER AG DIST LAW UNTIL 2017

For more information, call your assessor at 716/492-0961

Property description(s): 13 06 03

PENALTY SCHEDULE	renaity/interest	Amount	Total Due
Due By: 01/31/2014	0.00	103.71	103.71
02/28/2014	1.04	103.71	104.75
03/31/2014	2.07	103.71	105.78

TOTAL TAXES DUE

\$103.71

Apply For Third Party Notification By: 12/15/2014

CHECK BOX [] AND RETURN ENTIRE BILL FOR RECEIPT

Bill No. 2014 TOWN & COUNTY TAXES 000339 044200 14.002-2-20.1 RECEIVER'S STUB Town of: Freedom 103.71 Bank Code Pay By: 01/31/2014 0.00 103.71 School: Yorkshire/pioneer 02/28/2014 1.04 103.71 104.75 Property Address: Freedom Rd TOTAL TAXES DUE 03/31/2014 2.07 105.78 103.71 \$103.71

Edelweiss Land LLC 250 Baird Rd



* For Fiscal Year 01/01/2014 to 12/31/2014

* Warrant Date 12/11/2013

Bill No. Sequence No.

1.00

000340

Page No.

307 1 of 1

MAKE CHECKS PAYABLE TO:

Freedom Tax Collector 1188 Eagle Street POB 89 Sandusky, NY 14133

716-492-0961 ext 1

TO PAY IN PERSON

Wed 1-4PM (Jan only)

Thurs 1-4PM (Jan only) & 6-9PM

1188 Eagle St Mon 9:00AM-1PM

Fri 9:00AM-1PM Sat 9:00AM - Noon

Edelweiss Land LLC

250 Baird Rd

Farmersville Station, NY 14060

SWIS S/B/L ADDRESS & LEGAL DESCRIPTION & CK DIGIT

14.002-3-7.3 044200

Address: 10946 Osmun Rd

Town of: Freedom

School: Yorkshire/pioneer

NYS Tax & Finance School District Code:

210 - 1 Family Res Roll Sect. 1

Parcel Acreage:

Account No.

Bank Code

CNTY 19,991,024 **Estimated State Aid:** 75,700

100.00

75,700

TOWN 101,000

PROPERTY TAXPAYER'S BILL OF RIGHTS

The Total Assessed Value of this property is:

The Uniform Percentage of Value used to establish assessments in your municipality was:

The assessor estimates the Full Market Value of this property as of July 1, 2012 was:

If you feel your assessment is too high, you have the right to seek a reduction in the future. For further information, please talk to your assessor or go to www.cattco.org/real_property. Please note that the period for filing complaints

on the above assessment has passed.

eligible for a Sr. Citizen exemption. You must apply by 3/1. For more information, call your assessor at 716/492-0961

Value Tax Purpose Full Value Estimate Value Exemption Exemption Tax Purpose Full Value Estimate

PROPERTY TAXES <u>Taxing Purpose</u>	Total Tax Levy	% Change From <u>Prior Year</u>	Taxable Assessed Value or Units	Rates per \$1000 or per Unit	Tax Amount
County Tax - 2014	974,852	6.0	75,700.00	8.311893	629.21
Medicaid	572,071	-1.1	75,700.00	4.877657	369.24
Town Tax - 2014	470,669	0.5	75,700.00	4.008312	303.43
Arcade Fire TOTA	L 51,819	8.6	75,700.00	.610259	46.20
If 65 or over, and this is your	primary residence, you may be				

Property description(s): 12 06 03

PENALTY SCHEDULE	Penaity/Interest	<u>Amount</u>	Total Due
Due By: 01/31/2014	0.00	1,348.08	1,348.08
02/28/2014	13.48	1,348.08	1,361.56
03/31/2014	26.96	1,348.08	1,375.04

TOTAL TAXES DUE

\$1,348.08

000340

Apply For Third Party Notification By: 12/15/2014

CHECK BOX [] AND RETURN ENTIRE BILL FOR RECEIPT

2014 TOWN & COUNTY TAXES RECEIVER'S STUB

Pay By: 01/31/2014 0.00 1.348.08 1,348.08 02/28/2014 13.48 1,348.08 1,361.56 03/31/2014 26.96 1,348.08 1,375.04

TOTAL TAXES DUE \$1,348.08

044200 14.002-3-7.3

Bill No.

Bank Code

Edelweiss Land LLC 250 Baird Rd

Town of:

School:

Property Address:

Farmersville Station.NY 14060

Freedom

Yorkshire/pioneer

10946 Osmun Rd



* For Fiscal Year 01/01/2014 to 12/31/2014

* Warrant Date 12/11/2013

Bill No. Sequence No.

000341

Page No.

308 1 of 1

TO PAY IN PERSON

MAKE CHECKS PAYABLE TO:

Freedom Tax Collector 1188 Eagle Street POB 89 Sandusky, NY 14133

1188 Eagle St Mon 9:00AM-1PM

Wed 1-4PM (Jan only) Thurs 1-4PM (Jan only) & 6-9PM

Fri 9:00AM-1PM Sat 9:00AM - Noon

716-492-0961 ext 1

Edelweiss Land LLC 250 Baird Rd

Farmersville Station, NY 14060

SWIS S/B/L ADDRESS & LEGAL DESCRIPTION & CK DIGIT

14.002-3-10.1 044200 Address: Freedom Rd Town of: Freedom

Yorkshire/pioneer School:

NYS Tax & Finance School District Code:

62,500

100.00

62,500

120 - Field crops Roll Sect. 1

Parcel Acreage: 46.40

Account No.

Bank Code

Estimated State Aid:

CNTY 19,991,024

TOWN 101,000

PROPERTY TAXPAYER'S BILL OF RIGHTS

The Total Assessed Value of this property is:

The Uniform Percentage of Value used to establish assessments in your municipality was: The assessor estimates the Full Market Value of this property as of July 1, 2012 was:

If you feel your assessment is too high, you have the right to seek a reduction in the future. For further information, please talk to your assessor or go to www.cattco.org/real_property. Please note that the period for filing complaints on the above assessment has passed.

Value Tax Purpose Full Value Estimate Value Exemption Exemption Tax Purpose Full Value Estimate Ag Dist 24,389 CO/TOWN/SCH 24,389

PROPERTY TAX Taxing Purpose	<u>ES</u>	Total Tax Levy	% Change From <u>Prior Year</u>	Taxable Assessed Value or Units	Rates per \$1000 or per Unit	Tax Amount	
County Tax - 2014		974,852	6.0	38,111.00	8.311893	316.77	
Medicaid		572,071	-1.1	38,111.00	4.877657	185.89	
Town Tax - 2014		470,669	0.5	38,111.00	4.008312	152.76	
Arcade Fire	TOTAL	51,819	8.6	62,500.00	.610259	38.14	
If 65 or over, and this is your primary residence, you may be							
eligible for a Sr. Cit	eligible for a Sr. Citizen exemption. You must apply by 3/1.						

MAY BE SUBJECT TO PAYMENT UNDER AG DIST LAW UNTIL 2017

For more information, call your assessor at 716/492-0961

Property description(s): 21 06 03

PENALTY SCHEDULE	Penalty/Interest	Amount	Total Due	
Due By: 01/31/2014	0.00	693.56	693.56	T
02/28/2014	6.94	693.56	700.50	
03/31/2014	13.87	693.56	707.43	

TOTAL TAXES DUE

\$693.56

Apply For Third Party Notification By: 12/15/2014

CHECK BOX [] AND RETURN ENTIRE BILL FOR RECEIPT

Bill No. 000341 2014 TOWN & COUNTY TAXES 044200 14.002-3-10.1 RECEIVER'S STUB Town of: Freedom Pay By: 01/31/2014 Bank Code 0.00 693.56 693.56 School: Yorkshire/pioneer 02/28/2014 6.94 693.56 700.50 Property Address: Freedom Rd TOTAL TAXES DUE 03/31/2014 13.87 693.56 707.43 \$693.56

Edelweiss Land LLC 250 Baird Rd



* For Fiscal Year 01/01/2014 to 12/31/2014

* Warrant Date 12/11/2013

Bill No. Sequence No.

000342 309

Page No.

1 of 1

MAKE CHECKS PAYABLE TO:

Freedom Tax Collector 1188 Eagle Street POB 89 Sandusky, NY 14133

716-492-0961 ext 1

TO PAY IN PERSON

1188 Eagle St Mon 9:00AM-1PM

Wed 1-4PM (Jan only)

Thurs 1-4PM (Jan only) & 6-9PM

Fri 9:00AM-1PM Sat 9:00AM - Noon

Edelweiss Land LLC

Farmersville Station, NY 14060

SWIS S/B/L ADDRESS & LEGAL DESCRIPTION & CK DIGIT

14.004-1-10 044200 Address: Baird Rd

Town of: Freedom

Yorkshire/pioneer School:

NYS Tax & Finance School District Code:

63,100

105 - Vac farmland Roll Sect. 1

50.26

Parcel Acreage:

Estimated State Aid:

Account No.

Bank Code

CNTY 19,991,024

TOWN 101,000

PROPERTY TAXPAYER'S BILL OF RIGHTS

250 Baird Rd

The Total Assessed Value of this property is:

The Uniform Percentage of Value used to establish assessments in your municipality was:

The assessor estimates the Full Market Value of this property as of July 1, 2012 was:

100.00 63,100 If you feel your assessment is too high, you have the right to seek a reduction in the future. For further information,

please talk to your assessor or go to www.cattco.org/real_property. Please note that the period for filing complaints on the above assessment has passed.

<u>Exemption</u>	Value <u>Tax Purpose</u> l	Full Value Estimate	<u>Exemption</u>	Value	Tax Purpose	Full Value Estimate
Ag Dist	43,920 CO/TOWN/SCH	43,920				

PROPERTY TAX Taxing Purpose	<u>ES</u>	Total Tax Levy	% Change From <u>Prior Year</u>	Taxable Assessed Value or Units	Rates per \$1000 or per Unit	Tax Amount		
County Tax - 2014		974,852	6.0	19,180.00	8.311893	159.42		
Medicaid		572,071	-1.1	19,180.00	4.877657	93.55		
Town Tax - 2014		470,669	0.5	19,180.00	4.008312	76.88		
Arcade Fire	TOTAL	51,819	8.6	63,100.00	.610259	38.51		
If 65 or over, and th	If 65 or over, and this is your primary residence, you may be							
eligible for a Sr. Cit	tizen exemption.	You must apply by 3/1.						

MAY BE SUBJECT TO PAYMENT UNDER AG DIST LAW UNTIL 2017

For more information, call your assessor at 716/492-0961

Property description(s): 04 06 03

PENALTY SCHEDULE	Penaity/Interest	Amount	Total Due
Due By: 01/31/2014	0.00	368.36	368.36
02/28/2014	3.68	368.36	372.04
03/31/2014	7.37	368.36	375.73

TOTAL TAXES DUE

\$368.36

Apply For Third Party Notification By: 12/15/2014

CHECK BOX [] AND RETURN ENTIRE BILL FOR RECEIPT

Bill No. 000342 2014 TOWN & COUNTY TAXES 044200 14.004-1-10 RECEIVER'S STUB Town of: Freedom Pay By: 01/31/2014 **Bank Code** 0.00 368.36 368.36 School: Yorkshire/pioneer 02/28/2014 3.68 368.36 372.04 Property Address: Baird Rd TOTAL TAXES DUE 03/31/2014 7.37 368.36 375.73 \$368.36

Edelweiss Land LLC 250 Baird Rd



* For Fiscal Year 01/01/2014 to 12/31/2014

* Warrant Date 12/11/2013

Bill No. Sequence No.

000343

Page No.

310 1 of 1

MAKE CHECKS PAYABLE TO:

Freedom Tax Collector 1188 Eagle Street POB 89 Sandusky, NY 14133

716-492-0961 ext 1

TO PAY IN PERSON

1188 Eagle St Mon 9:00AM-1PM

Wed 1-4PM (Jan only)

Thurs 1-4PM (Jan only) & 6-9PM

Fri 9:00AM-1PM Sat 9:00AM - Noon

Edelweiss Land LLC 250 Baird Rd

Farmersville Station, NY 14060

SWIS S/B/L ADDRESS & LEGAL DESCRIPTION & CK DIGIT

14.004-1-20.2 044200

Address: Baird Rd Town of: Freedom

Yorkshire/pioneer School:

NYS Tax & Finance School District Code:

223,200

100.00

312 - Vac w/imprv Roll Sect. 1

236.55

Parcel Acreage:

Estimated State Aid:

Account No. 1316

Bank Code

CNTY 19,991,024

TOWN 101,000

PROPERTY TAXPAYER'S BILL OF RIGHTS

The Total Assessed Value of this property is:

The Uniform Percentage of Value used to establish assessments in your municipality was:

The assessor estimates the Full Market Value of this property as of July 1, 2012 was:

223,200 If you feel your assessment is too high, you have the right to seek a reduction in the future. For further information, please talk to your assessor or go to www.cattco.org/real_property. Please note that the period for filing complaints

on the above assessment has passed. Value Tax Purpose Full Value Estimate Value Exemption Exemption Tax Purpose

Full Value Estimate Ag Dist 116,605 CO/TOWN/SCH 116,605

PROPERTY TAX Taxing Purpose	<u>KES</u>	Total Tax Levy	% Change From <u>Prior Year</u>	Taxable Assessed Value or Units	Rates per \$1000 or per Unit	Tax Amount
County Tax - 2014	1	974,852	6.0	106,595.00	8.311893	886.01
Medicaid		572,071	-1.1	106,595.00	4.877657	519.93
Town Tax - 2014		470,669	0.5	106,595.00	4.008312	427.27
Arcade Fire	TOTAL	51,819	8.6	223,200.00	.610259	136.21
If 65 or over, and t	his is vour prima	arv residence, you may be				

eligible for a Sr. Citizen exemption. You must apply by 3/1. For more information, call your assessor at 716/492-0961

MAY BE SUBJECT TO PAYMENT UNDER AG DIST LAW UNTIL 2017

Property description(s): 11 06 03

PENALTY SCHEDULE	Penaity/Interest	<u>Amount</u>	Total Due
Due By: 01/31/2014	0.00	1,969.42	1,969.42
02/28/2014	19.69	1,969.42	1,989.11
03/31/2014	39.39	1,969.42	2,008.81

TOTAL TAXES DUE

\$1,969.42

Apply For Third Party Notification By: 12/15/2014

CHECK BOX [] AND RETURN ENTIRE BILL FOR RECEIPT

2014 TOWN & COUNTY TAXES RECEIVER'S STUB

03/31/2014

Pay By: 01/31/2014 0.00 1,969,42 02/28/2014 19.69 1,969.42

39.39

1,969,42 1,989.11 2,008.81

044200 14.004-1-20.2

Bank Code TOTAL TAXES DUE

Bill No.

\$1,969.42

000343

Edelweiss Land LLC 250 Baird Rd

Town of:

School:

Property Address:

Farmersville Station.NY 14060

Freedom

Baird Rd

Yorkshire/pioneer



1,969.42

* For Fiscal Year 01/01/2014 to 12/31/2014

* Warrant Date 12/11/2013

Bill No. Sequence No.

000344

311

Page No. 1 of 1

MAKE CHECKS PAYABLE TO:

Freedom Tax Collector 1188 Eagle Street POB 89 Sandusky, NY 14133

716-492-0961 ext 1

TO PAY IN PERSON

1188 Eagle St Mon 9:00AM-1PM

Wed 1-4PM (Jan only)

Thurs 1-4PM (Jan only) & 6-9PM

Fri 9:00AM-1PM Sat 9:00AM - Noon

Edelweiss Land LLC 250 Baird Rd

Farmersville Station, NY 14060

SWIS S/B/L ADDRESS & LEGAL DESCRIPTION & CK DIGIT

14.004-1-28.1 044200 Address: Osmun Rd

Town of: Freedom

Yorkshire/pioneer School:

NYS Tax & Finance School District Code:

25,400

100.00

25,400

322 - Rural vac>10 Roll Sect. 1

15.50

Parcel Acreage:

Account No.

Estimated State Aid:

Bank Code

CNTY 19,991,024

TOWN 101,000

PROPERTY TAXPAYER'S BILL OF RIGHTS

The Total Assessed Value of this property is:

The Uniform Percentage of Value used to establish assessments in your municipality was:

The assessor estimates the Full Market Value of this property as of July 1, 2012 was:

If you feel your assessment is too high, you have the right to seek a reduction in the future. For further information, please talk to your assessor or go to www.cattco.org/real_property. Please note that the period for filing complaints on the above assessment has passed.

eligible for a Sr. Citizen exemption. You must apply by 3/1. For more information, call your assessor at 716/492-0961

Value Tax Purpose Full Value Estimate Value Exemption Exemption Tax Purpose Full Value Estimate

PROPERTY TAXE	<u>S</u>		% Change From	Taxable Assessed Value or Units	Rates per \$1000				
Taxing Purpose		Total Tax Levy	Prior Year	Tunus Tabbesseu Vuide 62 Cinus	or per Unit	Tax Amount			
County Tax - 2014		974,852	6.0	25,400.00	8.311893	211.12			
Medicaid		572,071	-1.1	25,400.00	4.877657	123.89			
Town Tax - 2014		470,669	0.5	25,400.00	4.008312	101.81			
Famersville Fire	TOTAL	20,463	15.3	25,400.00	1.016363	25.82			
If 65 or over, and this	If 65 or over, and this is your primary residence, you may be								

Property description(s): 19 06 03

PENALTY SCHEDULE	Penalty/Interest	Amount	Total Due
Due By: 01/31/2014	0.00	462.64	462.64
02/28/2014	4.63	462.64	467.27
03/31/2014	9.25	462.64	471.89

TOTAL TAXES DUE

\$462.64

Apply For Third Party Notification By: 12/15/2014

CHECK BOX [] AND RETURN ENTIRE BILL FOR RECEIPT

Bill No. 000344 2014 TOWN & COUNTY TAXES 044200 14.004-1-28.1 RECEIVER'S STUB Freedom Town of: Pay By: 01/31/2014 **Bank Code** 0.00 462.64 462.64 School: Yorkshire/pioneer 02/28/2014 4.63 462.64 467.27 Property Address: TOTAL TAXES DUE Osmun Rd 03/31/2014 9.25 462.64 471.89 \$462.64

Edelweiss Land LLC 250 Baird Rd



* For Fiscal Year 01/01/2014 to 12/31/2014

* Warrant Date 12/11/2013

Bill No. Sequence No.

000345

Page No.

312 1 of 1

MAKE CHECKS PAYABLE TO:

Freedom Tax Collector 1188 Eagle Street POB 89 Sandusky, NY 14133

716-492-0961 ext 1

TO PAY IN PERSON

1188 Eagle St Mon 9:00AM-1PM Wed 1-4PM (Jan only)

Thurs 1-4PM (Jan only) & 6-9PM

Fri 9:00AM-1PM Sat 9:00AM - Noon

Edelweiss Land LLC 250 Baird Rd

Farmersville Station, NY 14060

SWIS S/B/L ADDRESS & LEGAL DESCRIPTION & CK DIGIT

23.002-1-3.1 044200 Address: Osmun Rd Town of: Freedom

Yorkshire/pioneer School:

NYS Tax & Finance School District Code:

105 - Vac farmland Roll Sect. 1 176.00

Parcel Acreage: Account No.

Bank Code

CNTY 19,991,024 **Estimated State Aid:**

167,800

100.00

167,800

TOWN 101,000

PROPERTY TAXPAYER'S BILL OF RIGHTS

The Total Assessed Value of this property is:

The Uniform Percentage of Value used to establish assessments in your municipality was: The assessor estimates the Full Market Value of this property as of July 1, 2012 was:

If you feel your assessment is too high, you have the right to seek a reduction in the future. For further information, please talk to your assessor or go to www.cattco.org/real_property. Please note that the period for filing complaints

on the above assessment has passed.

Exemption	<u>Value</u> <u>Tax Purpose</u>	Full Value Estimate	<u>Exemption</u>	Value	Tax Purpose	Full Value Estimate
Ag Dist	93,696 CO/TOWN/SCH	93,696				

PROPERTY TAXE	<u>s</u>		% Change From	Taxable Assessed Value or Units	Rates per \$1000				
Taxing Purpose		Total Tax Levy	Prior Year		or per Unit	Tax Amount			
County Tax - 2014		974,852	6.0	74,104.00	8.311893	615.94			
Medicaid		572,071	-1.1	74,104.00	4.877657	361.45			
Town Tax - 2014		470,669	0.5	74,104.00	4.008312	297.03			
Famersville Fire	TOTAL	20,463	15.3	167,800.00	1.016363	170.55			
If 65 or over, and this	If 65 or over, and this is your primary residence, you may be								
eligible for a Sr. Citiz	en exemption.	You must apply by 3/1.							

MAY BE SUBJECT TO PAYMENT UNDER AG DIST LAW UNTIL 2017

For more information, call your assessor at 716/492-0961

Property description(s): 10 06 03

PENALTY SCHEDULE	Penalty/Interest	Amount	Total Due	TOTAL TAVECDUE	•
Due By: 01/31/2014	0.00	1,444.97	1,444.97	TOTAL TAXES DUE	
02/28/2014	14.45	1,444.97	1,459.42		
03/31/2014	28.90	1,444.97	1,473.87		

\$1,444.97

Apply For Third Party Notification By: 12/15/2014

CHECK BOX [] AND RETURN ENTIRE BILL FOR RECEIPT

Bill No. 000345 2014 TOWN & COUNTY TAXES 044200 23.002-1-3.1 RECEIVER'S STUB Town of: Freedom Pay By: 01/31/2014 **Bank Code** 0.00 1,444.97 1,444.97 School: Yorkshire/pioneer 02/28/2014 14.45 1,444.97 1,459.42 Property Address: TOTAL TAXES DUE Osmun Rd 03/31/2014 28.90 1,444.97 1,473.87 \$1,444.97

Edelweiss Land LLC 250 Baird Rd



* For Fiscal Year 01/01/2014 to 12/31/2014

* Warrant Date 12/11/2013

Bill No. Sequence No.

000346

Page No.

MAKE CHECKS PAYABLE TO:

Freedom Tax Collector 1188 Eagle Street POB 89 Sandusky, NY 14133

716-492-0961 ext 1

TO PAY IN PERSON

1188 Eagle St Mon 9:00AM-1PM Wed 1-4PM (Jan only)

Thurs 1-4PM (Jan only) & 6-9PM

Fri 9:00AM-1PM Sat 9:00AM - Noon

Edelweiss Land LLC 250 Baird Rd

Farmersville Station, NY 14060

SWIS S/B/L ADDRESS & LEGAL DESCRIPTION & CK DIGIT

23.002-2-13.3 044200 Address: Gilmor Rd Town of: Freedom

Yorkshire/pioneer School:

NYS Tax & Finance School District Code: 105 - Vac farmland Roll Sect. 1

Parcel Acreage: 55.25

66,500

100.00

66,500

Account No. 0908

Bank Code

CNTY 19,991,024 **Estimated State Aid:**

TOWN 101,000

PROPERTY TAXPAYER'S BILL OF RIGHTS

The Total Assessed Value of this property is:

The Uniform Percentage of Value used to establish assessments in your municipality was: The assessor estimates the Full Market Value of this property as of July 1, 2012 was:

If you feel your assessment is too high, you have the right to seek a reduction in the future. For further information, please talk to your assessor or go to www.cattco.org/real_property. Please note that the period for filing complaints on the above assessment has passed.

For more information, call your assessor at 716/492-0961

Value Tax Purpose Full Value Estimate Value Exemption Exemption Tax Purpose Full Value Estimate Ag Dist 24,304 CO/TOWN/SCH 24,304

PROPERTY TAXES		% Change From	Taxable Assessed Value or Units	Rates per \$1000	
Taxing Purpose	Total Tax Levy	Prior Year		or per Unit	Tax Amount
County Tax - 2014	974,852	6.0	42,196.00	8.311893	350.73
Medicaid	572,071	-1.1	42,196.00	4.877657	205.82
Town Tax - 2014	470,669	0.5	42,196.00	4.008312	169.13
Famersville Fire TOTA	L 20,463	15.3	66,500.00	1.016363	67.59
If 65 or over, and this is your	orimary residence, you may be				
eligible for a Sr. Citizen exem	ption. You must apply by 3/1.				

MAY BE SUBJECT TO PAYMENT UNDER AG DIST LAW UNTIL 2017

Property description(s): 17 06 03

PENALTY SCHEDULE	Penalty/Interest	<u>Amount</u>	Total Due	
Due By: 01/31/2014	0.00	793.27	793.27	T
02/28/2014	7.93	793.27	801.20	
03/31/2014	15.87	793.27	809.14	

TOTAL TAXES DUE

\$793.27

Apply For Third Party Notification By: 12/15/2014

CHECK BOX [] AND RETURN ENTIRE BILL FOR RECEIPT

Bill No. 000346 2014 TOWN & COUNTY TAXES 044200 23.002-2-13.3 RECEIVER'S STUB Freedom Town of: Pay By: 01/31/2014 **Bank Code** 0.00 793.27 793.27 School: Yorkshire/pioneer 02/28/2014 7.93 793.27 801.20 Property Address: Gilmor Rd TOTAL TAXES DUE 03/31/2014 15.87 793.27 809.14 \$793.27

Edelweiss Land LLC 250 Baird Rd



* For Fiscal Year 01/01/2014 to 12/31/2014

* Warrant Date 12/11/2013

Bill No. Sequence No.

1.35

000347

Page No.

314 1 of 1

MAKE CHECKS PAYABLE TO:

Freedom Tax Collector 1188 Eagle Street POB 89 Sandusky, NY 14133

716-492-0961 ext 1

TO PAY IN PERSON

1188 Eagle St Mon 9:00AM-1PM Wed 1-4PM (Jan only)

Thurs 1-4PM (Jan only) & 6-9PM

Fri 9:00AM-1PM Sat 9:00AM - Noon

Edmunds Bernice Boese - Edmunds Patricia 2331 Edmunds Rd Delevan, NY 14042

SWIS S/B/L ADDRESS & LEGAL DESCRIPTION & CK DIGIT

044200 13.004-1-4.5

Address: 2331 Edmunds Rd

Town of: Freedom

Yorkshire/pioneer School:

NYS Tax & Finance School District Code:

210 - 1 Family Res Roll Sect. 1

Parcel Acreage:

Account No.

Bank Code

CNTY 19,991,024 **Estimated State Aid:**

80,200

100.00

80,200

TOWN 101,000

PROPERTY TAXPAYER'S BILL OF RIGHTS

The Total Assessed Value of this property is:

The Uniform Percentage of Value used to establish assessments in your municipality was: The assessor estimates the Full Market Value of this property as of July 1, 2012 was:

If you feel your assessment is too high, you have the right to seek a reduction in the future. For further information, please talk to your assessor or go to www.cattco.org/real_property. Please note that the period for filing complaints on the above assessment has passed.

Exemption	<u>Value</u> <u>Tax Purpose</u>	Full Value Estimate	Exemption	<u>Value</u> <u>Tax Purpose</u>	Full Value Estimate
Aged C/t	40,100 COUNTY	40,100	Aged C/t	40,100 TOWN	40,100

PROPERTY TAX	ES		% Change From	Taxable Assessed Value or Units	Rates per \$1000	
Taxing Purpose		Total Tax Levy	Prior Year		or per Unit	Tax Amount
County Tax - 2014		974,852	6.0	40,100.00	8.311893	333.31
Medicaid		572,071	-1.1	40,100.00	4.877657	195.59
Town Tax - 2014		470,669	0.5	40,100.00	4.008312	160.73
Delevan Fire	TOTAL	9,000	0.0	80,200.00	.386094	30.96
If 65 or over, and this is your primary residence, you may be						
eligible for a Sr. Citizen exemption. You must apply by 3/1.						
For more information, call your assessor at 716/492-0961						

Property description(s): 20 06 04

PENALTY SCHEDULE	Penalty/Interest	<u>Amount</u>	Total Due	TOTAL TAYES DIE
Due By: 01/31/2014	0.00	720.59	720.59	TOTAL TAXES DUE
02/28/2014	7.21	720.59	727.80	
03/31/2014	14.41	720.59	735.00	

\$720.59

Apply For Third Party Notification By: 12/15/2014

CHECK BOX [] AND RETURN ENTIRE BILL FOR RECEIPT

Bill No. 000347 2014 TOWN & COUNTY TAXES 044200 13.004-1-4.5 RECEIVER'S STUB Freedom Town of: Pay By: 01/31/2014 **Bank Code** 0.00 720.59 720.59 School: Yorkshire/pioneer 02/28/2014 7.21 720.59 727.80 Property Address: 2331 Edmunds Rd TOTAL TAXES DUE 03/31/2014 14.41 720.59 735.00 \$720.59

Edmunds Bernice Boese - Edmunds Patricia 2331 Edmunds Rd Delevan, NY 14042



* For Fiscal Year 01/01/2014 to 12/31/2014

MAKE CHECKS PAYABLE TO:

* Warrant Date 12/11/2013

Bill No. Sequence No. Page No.

000348

315 1 of 1

TO PAY IN PERSON

Fri 9:00AM-1PM

Sat 9:00AM - Noon

Freedom Tax Collector 1188 Eagle Street POB 89 Sandusky, NY 14133

716-492-0961 ext 1

1188 Eagle St Mon 9:00AM-1PM Wed 1-4PM (Jan only) Thurs 1-4PM (Jan only) & 6-9PM

Town of: Freedom

044200

Address:

School: Yorkshire/pioneer

NYS Tax & Finance School District Code: 113 - Cattle farm Roll Sect. 1

SWIS S/B/L ADDRESS & LEGAL DESCRIPTION & CK DIGIT

10833 Marble Springs Rd

13.004-1-27.1

Parcel Acreage: 122.10

Account No. 0201

Bank Code

CNTY 19,991,024 **Estimated State Aid:**

195,200

100.00

195,200

TOWN 101,000

Edmunds Richard Edmunds Constance PO Box 295

Delevan, NY 14042-0295

PROPERTY TAXPAYER'S BILL OF RIGHTS

The Total Assessed Value of this property is:

The Uniform Percentage of Value used to establish assessments in your municipality was:

The assessor estimates the Full Market Value of this property as of July 1, 2012 was:

If you feel your assessment is too high, you have the right to seek a reduction in the future. For further information, please talk to your assessor or go to www.cattco.org/real_property. Please note that the period for filing complaints on the above assessment has passed.

For more information, call your assessor at 716/492-0961

Value Tax Purpose Full Value Estimate Value Exemption Exemption Tax Purpose Full Value Estimate

PROPERTY TAXE	<u>S</u>		% Change From	Taxable Assessed Value or Units	Rates per \$1000			
Taxing Purpose		Total Tax Levy	Prior Year		or per Unit	Tax Amount		
County Tax - 2014		974,852	6.0	195,200.00	8.311893	1,622.48		
Medicaid		572,071	-1.1	195,200.00	4.877657	952.12		
Town Tax - 2014		470,669	0.5	195,200.00	4.008312	782.42		
School Relevy						2,512.78		
Delevan Fire	TOTAL	9,000	0.0	195,200.00	.386094	75.37		
If 65 or over, and this is your primary residence, you may be								
eligible for a Sr. Citiz	eligible for a Sr. Citizen exemption. You must apply by 3/1.							

Property description(s): 28 06 04

Penaity/Interest	Amount	<u> 1 otai Due</u>
0.00	5,945.17	5,945.17
59.45	5,945.17	6,004.62
118.90	5,945.17	6,064.07
	0.00 59.45	0.00 5,945.17 59.45 5,945.17

TOTAL TAXES DUE

\$5,945.17

Apply For Third Party Notification By: 12/15/2014

CHECK BOX [] AND RETURN ENTIRE BILL FOR RECEIPT

Bill No. 000348 2014 TOWN & COUNTY TAXES 044200 13.004-1-27.1 RECEIVER'S STUB Town of: Freedom Pay By: 01/31/2014 **Bank Code** 0.00 5,945.17 5,945.17 School: Yorkshire/pioneer 02/28/2014 59.45 5,945.17 6,004.62 Property Address: TOTAL TAXES DUE 10833 Marble Springs Rd 03/31/2014 118.90 5,945.17 6,064.07 \$5,945.17

Edmunds Richard Edmunds Constance PO Box 295 Delevan, NY 14042-0295



* For Fiscal Year 01/01/2014 to 12/31/2014

* Warrant Date 12/11/2013

Bill No. Sequence No. Page No.

000349 316

1 of 1

MAKE CHECKS PAYABLE TO:

Freedom Tax Collector 1188 Eagle Street POB 89

716-492-0961 ext 1

Sandusky, NY 14133

TO PAY IN PERSON

1188 Eagle St Mon 9:00AM-1PM

Wed 1-4PM (Jan only)

Thurs 1-4PM (Jan only) & 6-9PM

Fri 9:00AM-1PM Sat 9:00AM - Noon

Eiss Michael 123 Maple Dr

Bowmansville, NY 14206

SWIS S/B/L ADDRESS & LEGAL DESCRIPTION & CK DIGIT

6.003-4-18 044200 Address: Sunrise Ln Town of: Freedom

Yorkshire/pioneer School:

NYS Tax & Finance School District Code:

7,800

314 - Rural vac<10 Roll Sect. 1 Parcel Acreage: 2.06

Account No.

Bank Code

Estimated State Aid:

CNTY 19,991,024

TOWN 101,000

PROPERTY TAXPAYER'S BILL OF RIGHTS

The Total Assessed Value of this property is:

The Uniform Percentage of Value used to establish assessments in your municipality was: The assessor estimates the Full Market Value of this property as of July 1, 2012 was:

100.00 7,800

If you feel your assessment is too high, you have the right to seek a reduction in the future. For further information, please talk to your assessor or go to www.cattco.org/real_property. Please note that the period for filing complaints

on the above assessment has passed.

Value Tax Purpose Full Value Estimate Value Exemption Exemption Tax Purpose Full Value Estimate

PROPERTY TAX	<u>ES</u>		% Change From	Taxable Assessed Value or Units	Rates per \$1000	
Taxing Purpose		Total Tax Levy	Prior Year		or per Unit	Tax Amount
County Tax - 2014		974,852	6.0	7,800.00	8.311893	64.83
Medicaid		572,071	-1.1	7,800.00	4.877657	38.05
Town Tax - 2014		470,669	0.5	7,800.00	4.008312	31.26
Arcade Fire	TOTAL	51,819	8.6	7,800.00	.610259	4.76
If 65 or over, and this is your primary residence, you may be						
eligible for a Sr. Citizen exemption. You must apply by 3/1.						

Roger Abell Sub Div Property description(s): 32 06 03

For more information, call your assessor at 716/492-0961

Penalty/Interest	<u>Amount</u>	Total Due
0.00	138.90	138.90
1.39	138.90	140.29
2.78	138.90	141.68
	0.00 1.39	0.00 138.90 1.39 138.90

TOTAL TAXES DUE

\$138.90

Apply For Third Party Notification By: 12/15/2014

CHECK BOX [] AND RETURN ENTIRE BILL FOR RECEIPT

Bill No. 2014 TOWN & COUNTY TAXES 000349 RECEIVER'S STUB 044200 6.003-4-18 Town of: Freedom Pay By: 01/31/2014 **Bank Code** 0.00 138.90 138.90 School: Yorkshire/pioneer 02/28/2014 1.39 138.90 140.29 Property Address: TOTAL TAXES DUE Sunrise Ln 03/31/2014 2.78 138.90 141.68 \$138.90

Eiss Michael 123 Maple Dr

Bowmansville, NY 14206



* For Fiscal Year 01/01/2014 to 12/31/2014

* Warrant Date 12/11/2013

Bill No. Sequence No.

9.50

000350

Page No.

317 1 of 1

MAKE CHECKS PAYABLE TO:

Freedom Tax Collector 1188 Eagle Street POB 89 Sandusky, NY 14133

716-492-0961 ext 1

TO PAY IN PERSON

1188 Eagle St Mon 9:00AM-1PM Wed 1-4PM (Jan only)

Thurs 1-4PM (Jan only) & 6-9PM

Fri 9:00AM-1PM Sat 9:00AM - Noon

Ekroth Robert C 10219 Pigeon Hill Rd Delevan, NY 14742

SWIS S/B/L ADDRESS & LEGAL DESCRIPTION & CK DIGIT

22.002-1-20.1 044200

Address: 10219 Pigeon Hill Rd

Town of: Freedom

School: Yorkshire/pioneer

NYS Tax & Finance School District Code:

270 - Mfg housing Roll Sect. 1

Parcel Acreage:

Account No.

Bank Code

CNTY 19,991,024 **Estimated State Aid:** 42,400

100.00

42,400

TOWN 101,000

PROPERTY TAXPAYER'S BILL OF RIGHTS

The Total Assessed Value of this property is:

The Uniform Percentage of Value used to establish assessments in your municipality was: The assessor estimates the Full Market Value of this property as of July 1, 2012 was:

If you feel your assessment is too high, you have the right to seek a reduction in the future. For further information, please talk to your assessor or go to www.cattco.org/real_property. Please note that the period for filing complaints

on the above assessment has passed.

Exemption	<u>Value Tax Purpose F</u>	ull Value Estimate	<u>Exemption</u>	Value	Tax Purpose	Full Value Estimate
Cvet C/t	10,600 COUNTY/TOWN	10,600	Dvet C/t	6,360) COUNTY/TOW	N 6,360

PROPERTY TAXI	E <u>S</u>	T-4-1 T I	% Change From	Taxable Assessed Value or Units	Rates per \$1000	T A4
Taxing Purpose		Total Tax Levy	Prior Year		or per Unit	Tax Amount
County Tax - 2014		974,852	6.0	25,440.00	8.311893	211.45
Medicaid		572,071	-1.1	25,440.00	4.877657	124.09
Town Tax - 2014		470,669	0.5	25,440.00	4.008312	101.97
Delevan Fire	TOTAL	9,000	0.0	42,400.00	.386094	16.37
If 65 or over, and this is your primary residence, you may be						
eligible for a Sr. Citizen exemption. You must apply by 3/1.						
For more information, call your assessor at 716/492-0961						

Property description(s): 18 06 04

<u>i Due</u>	7	
453.88	1	
458.42		
462.96		
	453.88 458.42 462.96	

TOTAL TAXES DUE

\$453.88

Apply For Third Party Notification By: 12/15/2014

CHECK BOX [] AND RETURN ENTIRE BILL FOR RECEIPT

Bill No. 000350 2014 TOWN & COUNTY TAXES 044200 22.002-1-20.1 RECEIVER'S STUB Town of: Freedom Pay By: 01/31/2014 **Bank Code** 0.00 453.88 453.88 School: Yorkshire/pioneer 02/28/2014 4.54 453.88 458.42 Property Address: 10219 Pigeon Hill Rd TOTAL TAXES DUE 03/31/2014 9.08 453.88 462.96 \$453.88

Ekroth Robert C 10219 Pigeon Hill Rd Delevan, NY 14742



* For Fiscal Year 01/01/2014 to 12/31/2014

* Warrant Date 12/11/2013

Bill No. Sequence No.

000351 318

Page No.

1 of 1

MAKE CHECKS PAYABLE TO:

Freedom Tax Collector 1188 Eagle Street POB 89 Sandusky, NY 14133

716-492-0961 ext 1

TO PAY IN PERSON

1188 Eagle St Mon 9:00AM-1PM Wed 1-4PM (Jan only)

Thurs 1-4PM (Jan only) & 6-9PM

Fri 9:00AM-1PM Sat 9:00AM - Noon

Ellingson Gerald W 7473 Hiram Rd Lot 78 Arcade, NY 14009

SWIS S/B/L ADDRESS & LEGAL DESCRIPTION & CK DIGIT

13.002-1-5.1 044200

Address: 11363 Brown School House Rd

Town of: Freedom

School: Yorkshire/pioneer

NYS Tax & Finance School District Code:

312 - Vac w/imprv Roll Sect. 1

39.35

Parcel Acreage:

Account No.

Bank Code

CNTY 19,991,024 **Estimated State Aid:**

44,300

100.00

44,300

TOWN 101,000

PROPERTY TAXPAYER'S BILL OF RIGHTS

The Total Assessed Value of this property is:

The Uniform Percentage of Value used to establish assessments in your municipality was:

The assessor estimates the Full Market Value of this property as of July 1, 2012 was:

If you feel your assessment is too high, you have the right to seek a reduction in the future. For further information, please talk to your assessor or go to www.cattco.org/real_property. Please note that the period for filing complaints

on the above assessment has passed.

For more information, call your assessor at 716/492-0961

Value Tax Purpose Full Value Estimate Value Exemption Exemption Tax Purpose Full Value Estimate

PROPERTY TAX <u>Taxing Purpose</u>	<u>ES</u>	Total Tax Levy	% Change From <u>Prior Year</u>	Taxable Assessed Value or Units	Rates per \$1000 or per Unit	Tax Amount	
County Tax - 2014		974,852	6.0	44,300.00	8.311893	368.22	
Medicaid		572,071	-1.1	44,300.00	4.877657	216.08	
Town Tax - 2014		470,669	0.5	44,300.00	4.008312	177.57	
Arcade Fire	TOTAL	51,819	8.6	44,300.00	.610259	27.03	
If 65 or over, and the	nis is your prima	ry residence, you may be					
eligible for a Sr. Ci	eligible for a Sr. Citizen exemption. You must apply by 3/1.						

Property description(s): 14 06 04

Penaity/Interest	<u>Amount</u>	<u> 1 otai Due</u>
0.00	788.90	788.90
7.89	788.90	796.79
15.78	788.90	804.68
	0.00 7.89	0.00 788.90 7.89 788.90

TOTAL TAXES DUE

\$788.90

Apply For Third Party Notification By: 12/15/2014

CHECK BOX [] AND RETURN ENTIRE BILL FOR RECEIPT

Bill No. 000351 2014 TOWN & COUNTY TAXES 044200 13.002-1-5.1 RECEIVER'S STUB Freedom Town of: Pay By: 01/31/2014 **Bank Code** 0.00 788.90 788.90 School: Yorkshire/pioneer 02/28/2014 7.89 788.90 796.79 Property Address: 11363 Brown School House Rd TOTAL TAXES DUE 03/31/2014 15.78 788.90 804.68 \$788.90

Ellingson Gerald W 7473 Hiram Rd Lot 78 Arcade, NY 14009



* For Fiscal Year 01/01/2014 to 12/31/2014

* Warrant Date 12/11/2013

Bill No. Sequence No.

1.47

000352 319

Page No.

319 1 of 1

MAKE CHECKS PAYABLE TO:

Freedom Tax Collector 1188 Eagle Street POB 89 Sandusky, NY 14133

716-492-0961 ext 1

TO PAY IN PERSON

1188 Eagle St Mon 9:00AM-1PM Wed 1-4PM (Jan only)

Thurs 1-4PM (Jan only) & 6-9PM

Fri 9:00AM-1PM Sat 9:00AM - Noon

Elliot Rosemary W 38 E Chateau Ter Snyder, NY 14226

SWIS S/B/L ADDRESS & LEGAL DESCRIPTION & CK DIGIT

044200 6.004-1-28

Address: 11703 Scotch Rd

Town of: Freedom

School: Yorkshire/pioneer

NYS Tax & Finance School District Code:

260 - Seasonal res Roll Sect. 1

Parcel Acreage: Account No. 0802

n i G i

Bank Code

Estimated State Aid: CNTY 19,991,024

73,700

100.00

73,700

TOWN 101,000

PROPERTY TAXPAYER'S BILL OF RIGHTS

The Total Assessed Value of this property is:

The Uniform Percentage of Value used to establish assessments in your municipality was:

The assessor estimates the Full Market Value of this property as of July 1, 2012 was:

If you feel your assessment is too high, you have the right to seek a reduction in the future. For further information, please talk to your assessor or go to www.cattco.org/real_property. Please note that the period for filing complaints

on the above assessment has passed.

Exemption	Value	Tax Purpose	Full Value Estimate	Exemption	Value	Tax Purpose	Full Value Estimate
Exchiption	v aruc	Tux Turpose	I dii value Estillate	Excliption	v aruc	Tax Turpose	Tull value Estillate

PROPERTY TAX Taxing Purpose	<u>ES</u>	<u>Total Tax Levy</u>	% Change From <u>Prior Year</u>	Taxable Assessed Value or Units	Rates per \$1000 or per Unit	Tax Amount
County Tax - 2014		974,852	6.0	73,700.00	8.311893	612.59
Medicaid		572,071	-1.1	73,700.00	4.877657	359.48
Town Tax - 2014		470,669	0.5	73,700.00	4.008312	295.41
Arcade Fire	TOTAL	51,819	8.6	73,700.00	.610259	44.98
If 65 or over, and this is your primary residence, you may be						
eligible for a Sr. Citizen exemption. You must apply by 3/1.						
For more information	on, call your asse	essor at 716/492-0961				

Property description(s): 07 06 03 Blooming Hill Sd Lot 46

PENALTY SCHEDULE	Penalty/Interest	Amount	Total Due	
Due By: 01/31/2014	0.00	1,312.46	1,312.46	
02/28/2014	13.12	1,312.46	1,325.58	
03/31/2014	26.25	1.312.46	1.338.71	

TOTAL TAXES DUE

\$1,312.46

Apply For Third Party Notification By: 12/15/2014

Taxes paid by _____CA CH

CHECK BOX [] AND RETURN ENTIRE BILL FOR RECEIPT

Bill No. 000352 2014 TOWN & COUNTY TAXES 044200 RECEIVER'S STUB 6.004-1-28 Town of: Freedom Pay By: 01/31/2014 **Bank Code** 0.00 1.312.46 1.312.46 School: Yorkshire/pioneer 02/28/2014 13.12 1,312.46 1,325.58 Property Address: 11703 Scotch Rd TOTAL TAXES DUE 03/31/2014 26.25 1,312.46 1,338.71 \$1,312.46

Elliot Rosemary W 38 E Chateau Ter Snyder, NY 14226



* For Fiscal Year 01/01/2014 to 12/31/2014

* Warrant Date 12/11/2013

Bill No. Sequence No.

14.70

000353

Page No.

320 1 of 1

MAKE CHECKS PAYABLE TO:

Freedom Tax Collector 1188 Eagle Street POB 89 Sandusky, NY 14133

716-492-0961 ext 1

TO PAY IN PERSON

1188 Eagle St Mon 9:00AM-1PM

Wed 1-4PM (Jan only)

Thurs 1-4PM (Jan only) & 6-9PM

Fri 9:00AM-1PM Sat 9:00AM - Noon

Ellis Brandon M Ellis Katie J 925 Bray Rd Arcade, NY 14009

SWIS S/B/L ADDRESS & LEGAL DESCRIPTION & CK DIGIT

6.003-5-2.2 044200 Address: 925 Bray Rd Town of: Freedom

School: Yorkshire/pioneer

NYS Tax & Finance School District Code:

240 - Rural res Roll Sect. 1

Parcel Acreage:

Account No. 1528

Bank Code

CNTY 19,991,024 **Estimated State Aid:** 144,000

100.00

144,000

TOWN 101,000

PROPERTY TAXPAYER'S BILL OF RIGHTS

The Total Assessed Value of this property is:

The Uniform Percentage of Value used to establish assessments in your municipality was:

The assessor estimates the Full Market Value of this property as of July 1, 2012 was:

If you feel your assessment is too high, you have the right to seek a reduction in the future. For further information, please talk to your assessor or go to www.cattco.org/real_property. Please note that the period for filing complaints on the above assessment has passed.

For more information, call your assessor at 716/492-0961

Value Tax Purpose Full Value Estimate Value Exemption Exemption Tax Purpose Full Value Estimate

PROPERTY TAXE	<u>ES</u>		% Change From	Taxable Assessed Value or Units	Rates per \$1000	
Taxing Purpose		Total Tax Levy	<u>Prior Year</u>		<u>or per Unit</u>	Tax Amount
County Tax - 2014		974,852	6.0	144,000.00	8.311893	1,196.91
Medicaid		572,071	-1.1	144,000.00	4.877657	702.38
Town Tax - 2014		470,669	0.5	144,000.00	4.008312	577.20
School Relevy						1,736.17
Arcade Fire	TOTAL	51,819	8.6	144,000.00	.610259	87.88
If 65 or over, and this is your primary residence, you may be						
eligible for a Sr. Citi	izen exemption.	You must apply by 3/1.				

Property description(s): 31 06 03

Penalty/Interest	<u>Amount</u>	Total Due
0.00	4,300.54	4,300.54
43.01	4,300.54	4,343.55
86.01	4,300.54	4,386.55
	0.00 43.01	0.00 4,300.54 43.01 4,300.54

TOTAL TAXES DUE

\$4,300.54

000353

6.003-5-2.2

Apply For Third Party Notification By: 12/15/2014

CHECK BOX [] AND RETURN ENTIRE BILL FOR RECEIPT

2014 TOWN & COUNTY TAXES RECEIVER'S STUB Town of: Freedom Pay By: 01/31/2014 0.00 4,300.54 School: Yorkshire/pioneer Property Address: 925 Bray Rd

4,300.54 02/28/2014 43.01 4,300.54 4,343.55 03/31/2014 86.01 4,300.54 4,386.55

TOTAL TAXES DUE \$4,300.54

Bill No.

044200

Bank Code

Ellis Brandon M Ellis Katie J 925 Bray Rd Arcade, NY 14009



* For Fiscal Year 01/01/2014 to 12/31/2014

* Warrant Date 12/11/2013

Bill No. Sequence No.

000354 321

Page No. 1 of 1

MAKE CHECKS PAYABLE TO:

Freedom Tax Collector 1188 Eagle Street POB 89 Sandusky, NY 14133

716-492-0961 ext 1

TO PAY IN PERSON

1188 Eagle St Mon 9:00AM-1PM

Wed 1-4PM (Jan only)

Thurs 1-4PM (Jan only) & 6-9PM

Fri 9:00AM-1PM

Ellis Chad PO Box 53 Freedom, NY 14065

Sat 9:00AM - Noon

SWIS S/B/L ADDRESS & LEGAL DESCRIPTION & CK DIGIT

6.003-3-11.6 044200 Address: Sparks Rd Town of: Freedom

School: Yorkshire/pioneer

NYS Tax & Finance School District Code:

314 - Rural vac<10 Roll Sect. 1

700

700

100.00

Parcel Acreage: Account No.

Bank Code

CNTY 19,991,024 **Estimated State Aid:**

1.70

TOWN 101,000

PROPERTY TAXPAYER'S BILL OF RIGHTS

The Total Assessed Value of this property is:

The Uniform Percentage of Value used to establish assessments in your municipality was:

The assessor estimates the Full Market Value of this property as of July 1, 2012 was:

If you feel your assessment is too high, you have the right to seek a reduction in the future. For further information, please talk to your assessor or go to www.cattco.org/real_property. Please note that the period for filing complaints on the above assessment has passed.

Value Tax Purpose Full Value Estimate Value Exemption Exemption Tax Purpose Full Value Estimate

PROPERTY TAX	ES		% Change From	Taxable Assessed Value or Units	Rates per \$1000	
Taxing Purpose		Total Tax Levy	Prior Year	Tunus Tabbesseu Vunue of Chins	or per Unit	Tax Amount
County Tax - 2014		974,852	6.0	700.00	8.311893	5.82
Medicaid		572,071	-1.1	700.00	4.877657	3.41
Town Tax - 2014		470,669	0.5	700.00	4.008312	2.81
Arcade Fire	TOTAL	51,819	8.6	700.00	.610259	0.43
If 65 or over, and this is your primary residence, you may be						
eligible for a Sr. Cit	izen exemption	You must apply by 3/1.				
For more information	on, call your ass	essor at 716/492-0961				

Ff 405.00 Property description(s): 39 06 03

Total Due
17 12.47
17 12.59
17 12.72

TOTAL TAXES DUE

\$12.47

Apply For Third Party Notification By: 12/15/2014

CHECK BOX [] AND RETURN ENTIRE BILL FOR RECEIPT

Bill No. 2014 TOWN & COUNTY TAXES 000354 044200 6.003-3-11.6 RECEIVER'S STUB Freedom Town of: Pay By: 01/31/2014 **Bank Code** 0.00 12.47 12.47 School: Yorkshire/pioneer 02/28/2014 0.12 12.47 12.59 Property Address: TOTAL TAXES DUE Sparks Rd 12.72 03/31/2014 12.47 0.25 \$12.47

Ellis Chad PO Box 53 Freedom, NY 14065



* For Fiscal Year 01/01/2014 to 12/31/2014

* Warrant Date 12/11/2013

Bill No. Sequence No.

13.45

000355 322

Page No. 1 of 1

MAKE CHECKS PAYABLE TO:

Freedom Tax Collector 1188 Eagle Street POB 89 Sandusky, NY 14133

716-492-0961 ext 1

TO PAY IN PERSON

1188 Eagle St Mon 9:00AM-1PM

Wed 1-4PM (Jan only)

Thurs 1-4PM (Jan only) & 6-9PM

Fri 9:00AM-1PM Sat 9:00AM - Noon

Ellis Chad Vacinek Jennifer 11652 Sparks Rd Freedom, NY 14065

SWIS S/B/L ADDRESS & LEGAL DESCRIPTION & CK DIGIT

6.003-3-11.8 044200

Address: 11652 Sparks Rd

Town of: Freedom

School: Yorkshire/pioneer

NYS Tax & Finance School District Code:

240 - Rural res Roll Sect. 1

176,000

100.00

176,000

Account No.

Bank Code

Parcel Acreage:

Estimated State Aid:

CNTY 19,991,024

TOWN 101,000

PROPERTY TAXPAYER'S BILL OF RIGHTS

The Total Assessed Value of this property is:

The Uniform Percentage of Value used to establish assessments in your municipality was:

The assessor estimates the Full Market Value of this property as of July 1, 2012 was:

If you feel your assessment is too high, you have the right to seek a reduction in the future. For further information, please talk to your assessor or go to www.cattco.org/real_property. Please note that the period for filing complaints on the above assessment has passed.

For more information, call your assessor at 716/492-0961

Value Tax Purpose Full Value Estimate Value Exemption Exemption Tax Purpose Full Value Estimate

PROPERTY TAX	ES		% Change From	Taxable Assessed Value or Units	Rates per \$1000	
Taxing Purpose		Total Tax Levy	Prior Year		or per Unit	Tax Amount
County Tax - 2014		974,852	6.0	176,000.00	8.311893	1,462.89
Medicaid		572,071	-1.1	176,000.00	4.877657	858.47
Town Tax - 2014		470,669	0.5	176,000.00	4.008312	705.46
Arcade Fire	TOTAL	51,819	8.6	176,000.00	.610259	107.41
If 65 or over, and this is your primary residence, you may be						
eligible for a Sr. Cit	izen exemption.	You must apply by 3/1.				

Property description(s): 39 6 3

PENALTY SCHEDULE	renaity/interest	Amount	Total Due
Due By: 01/31/2014	0.00	3,134.23	3,134.23
02/28/2014	31.34	3,134.23	3,165.57
03/31/2014	62.68	3,134.23	3,196.91

TOTAL TAXES DUE

\$3,134.23

Apply For Third Party Notification By: 12/15/2014

CHECK BOX [] AND RETURN ENTIRE BILL FOR RECEIPT

Bill No. 000355 2014 TOWN & COUNTY TAXES 044200 6.003-3-11.8 RECEIVER'S STUB Town of: Freedom Pay By: 01/31/2014 **Bank Code** 0.00 3.134.23 3.134.23 School: Yorkshire/pioneer 02/28/2014 31.34 3,134.23 3,165.57 Property Address: TOTAL TAXES DUE 11652 Sparks Rd 03/31/2014 62.68 3,134.23 3,196.91 \$3,134.23

Ellis Chad Vacinek Jennifer 11652 Sparks Rd Freedom, NY 14065



* For Fiscal Year 01/01/2014 to 12/31/2014

* Warrant Date 12/11/2013

Bill No. Sequence No.

000356 323

Page No. 1 of 1

MAKE CHECKS PAYABLE TO:

Freedom Tax Collector 1188 Eagle Street POB 89 Sandusky, NY 14133

716-492-0961 ext 1

TO PAY IN PERSON

1188 Eagle St Mon 9:00AM-1PM

Wed 1-4PM (Jan only)

Thurs 1-4PM (Jan only) & 6-9PM

Fri 9:00AM-1PM

Sat 9:00AM - Noon

Ellis Matthew D Ellis Zan P 30 Hardy Crn. Rd

Frankilinville, NY 14737

SWIS S/B/L ADDRESS & LEGAL DESCRIPTION & CK DIGIT

23.002-1-12 044200 Address: 10328 Rte 98 Town of: Freedom

School: Yorkshire/pioneer

NYS Tax & Finance School District Code:

55,000

100.00

55,000

280 - Res Multiple Roll Sect. 1 Parcel Acreage: 1.50

Account No.

Estimated State Aid:

Bank Code

CNTY 19,991,024

TOWN 101,000

PROPERTY TAXPAYER'S BILL OF RIGHTS

The Total Assessed Value of this property is:

The Uniform Percentage of Value used to establish assessments in your municipality was: The assessor estimates the Full Market Value of this property as of July 1, 2012 was:

If you feel your assessment is too high, you have the right to seek a reduction in the future. For further information, please talk to your assessor or go to www.cattco.org/real_property. Please note that the period for filing complaints

on the above assessment has passed.

Exemption	<u>Value</u>	Tax Purpose	Full Value Estimate	Exemption	Value	Tax Purpose	Full Value Estimate
------------------	--------------	-------------	---------------------	------------------	-------	-------------	---------------------

PROPERTY TAXES <u>Taxing Purpose</u>	Total Tax Levy	% Change From <u>Prior Year</u>	Taxable Assessed Value or Units	Rates per \$1000 or per Unit	Tax Amount
County Tax - 2014	974,852	6.0	55,000.00	8.311893	457.15
Medicaid	572,071	-1.1	55,000.00	4.877657	268.27
Town Tax - 2014	470,669	0.5	55,000.00	4.008312	220.46
School Relevy					834.24
Famersville Fire TOTAL	20,463	15.3	55,000.00	1.016363	55.90
If 65 or over, and this is your prima	ary residence, you may be				

eligible for a Sr. Citizen exemption. You must apply by 3/1. For more information, call your assessor at 716/492-0961 Taxes from one or more prior levies remain due and owing as of

12/10/12. For payment information contact the County Treasurers

Office at 716/701-3296 or 716/938-2290.

CONTINUED FAILURE TO PAY ALL OF THE TAXES LEVIED AGAINST THE

PROPERTY WILL RESULT IN THE LOSS OF YOUR PROPERTY.

Property description(s): 18 06 03

PENALTY SCHEDULE	Penalty/Interest	Amount	Total Due	TOTAL TAVECDIE	¢1 927 03
Due By: 01/31/2014	0.00	1,836.02	1,836.02	TOTAL TAXES DUE	\$1,836.02
02/28/2014	18.36	1,836.02	1,854.38		
03/31/2014	36.72	1,836.02	1,872.74		

Apply For Third Party Notification By: 12/15/2014

1,872.74

CHECK BOX [] AND RETURN ENTIRE BILL FOR RECEIPT

2014 TOWN & COUNTY TAXES RECEIVER'S STUB Town of: Freedom Pay By: 01/31/2014 0.00 1.836.02 1.836.02 School: Yorkshire/pioneer 02/28/2014 18.36 1,836.02 1,854.38 Property Address: 10328 Rte 98 36.72

03/31/2014

Ellis Matthew D Ellis Zan P 30 Hardy Crn. Rd Frankilinville, NY 14737

1,836.02

Bill No. 000356 044200 23.002-1-12

Bank Code

TOTAL TAXES DUE \$1.836.02

** Prior Taxes Due **

* For Fiscal Year 01/01/2014 to 12/31/2014

* Warrant Date 12/11/2013

Bill No. Sequence No.

000357

Page No.

324 1 of 1

MAKE CHECKS PAYABLE TO:

Freedom Tax Collector 1188 Eagle Street POB 89 Sandusky, NY 14133

716-492-0961 ext 1

TO PAY IN PERSON

1188 Eagle St Mon 9:00AM-1PM Wed 1-4PM (Jan only)

Thurs 1-4PM (Jan only) & 6-9PM

Fri 9:00AM-1PM Sat 9:00AM - Noon

Ellis Robert M 11375 Bolton Rd Springville, NY 14141

SWIS S/B/L ADDRESS & LEGAL DESCRIPTION & CK DIGIT

044200 6.004-1-37.4 Address: Hagerdon Rd Town of: Freedom

School: Yorkshire/pioneer

NYS Tax & Finance School District Code: 322 - Rural vac>10 Roll Sect. 1

13.500

100.00

13.500

Parcel Dimensions: 395.80 X 0.00

Account No.

Bank Code

Estimated State Aid:

CNTY 19,991,024

TOWN 101,000

PROPERTY TAXPAYER'S BILL OF RIGHTS

The Total Assessed Value of this property is:

The Uniform Percentage of Value used to establish assessments in your municipality was: The assessor estimates the Full Market Value of this property as of July 1, 2012 was:

If you feel your assessment is too high, you have the right to seek a reduction in the future. For further information, please talk to your assessor or go to www.cattco.org/real_property. Please note that the period for filing complaints on the above assessment has passed.

Value Tax Purpose Full Value Estimate Value Exemption Exemption Tax Purpose Full Value Estimate

PROPERTY TAX	ES		% Change From	Taxable Assessed Value or Units	Rates per \$1000		
Taxing Purpose		Total Tax Levy	Prior Year	1	or per Unit	Tax Amount	
County Tax - 2014		974,852	6.0	13,500.00	8.311893	112.21	
Medicaid		572,071	-1.1	13,500.00	4.877657	65.85	
Town Tax - 2014		470,669	0.5	13,500.00	4.008312	54.11	
Arcade Fire	TOTAL	51,819	8.6	13,500.00	.610259	8.24	
If 65 or over, and this is your primary residence, you may be							
eligible for a Sr. Citizen exemption. You must apply by 3/1.							
For more information, call your assessor at 716/492-0961							

Property description(s): 06 06 03

PENALTY SCHEDULE	Penalty/Interest	Amount	Total Due
Due By: 01/31/2014	0.00	240.41	240.41
02/28/2014	2.40	240.41	242.81
03/31/2014	4.81	240.41	245.22

TOTAL TAXES DUE

\$240.41

Apply For Third Party Notification By: 12/15/2014

CHECK BOX [] AND RETURN ENTIRE BILL FOR RECEIPT

Bill No. 2014 TOWN & COUNTY TAXES 000357 044200 6.004-1-37.4 RECEIVER'S STUB Freedom Town of: Pay By: 01/31/2014 **Bank Code** 0.00 240.41 240.41 School: Yorkshire/pioneer 02/28/2014 2.40 240.41 242.81 Property Address: TOTAL TAXES DUE Hagerdon Rd 240.41 245.22 03/31/2014 4.81 \$240.41

Ellis Robert M 11375 Bolton Rd Springville, NY 14141



* For Fiscal Year 01/01/2014 to 12/31/2014

* Warrant Date 12/11/2013

Bill No. Sequence No. Page No.

000358

325 1 of 1

MAKE CHECKS PAYABLE TO:

Freedom Tax Collector 1188 Eagle Street POB 89 Sandusky, NY 14133

716-492-0961 ext 1

TO PAY IN PERSON

1188 Eagle St Mon 9:00AM-1PM Wed 1-4PM (Jan only)

Thurs 1-4PM (Jan only) & 6-9PM

Fri 9:00AM-1PM Sat 9:00AM - Noon

Ellis Robert M 11375 Bolton Rd Springville, NY 14141

SWIS S/B/L ADDRESS & LEGAL DESCRIPTION & CK DIGIT

6.004-1-37.7 044200

Address: 114 Hagerdon Rd

Town of: Freedom

School: Yorkshire/pioneer

NYS Tax & Finance School District Code:

239,300

100.00

239,300

117 - Horse farm Roll Sect. 1 **Parcel Dimensions:** 600.00 X 0.00

Account No.

Bank Code

Estimated State Aid:

CNTY 19,991,024

TOWN 101,000

PROPERTY TAXPAYER'S BILL OF RIGHTS

The Total Assessed Value of this property is:

The Uniform Percentage of Value used to establish assessments in your municipality was:

The assessor estimates the Full Market Value of this property as of July 1, 2012 was:

If you feel your assessment is too high, you have the right to seek a reduction in the future. For further information, please talk to your assessor or go to www.cattco.org/real_property. Please note that the period for filing complaints on the above assessment has passed.

Exemption	Value	Tax Purpose	Full Value Estimate	Exemption	Value	Tax Purpose	Full Value Estimate
Exchiption	v aruc	Tux Turpose	I dii value Estillate	Excliption	v aruc	Tax Turpose	Tull value Estillate

PROPERTY TAX	ES		% Change From	Taxable Assessed Value or Units	Rates per \$1000			
Taxing Purpose		Total Tax Levy	Prior Year	Tunus Tabbesseu Vunue of Chins	or per Unit	Tax Amount		
County Tax - 2014		974,852	6.0	239,300.00	8.311893	1,989.04		
Medicaid		572,071	-1.1	239,300.00	4.877657	1,167.22		
Town Tax - 2014		470,669	0.5	239,300.00	4.008312	959.19		
Arcade Fire	TOTAL	51,819	8.6	239,300.00	.610259	146.03		
If 65 or over, and this is your primary residence, you may be								
eligible for a Sr. Citizen exemption. You must apply by 3/1.								
For more information	For more information, call your assessor at 716/492-0961							

Property description(s): 06 06 03

Penalty/Interest	Amount	<u> 1 otal Due</u>
0.00	4,261.48	4,261.48
42.61	4,261.48	4,304.09
85.23	4,261.48	4,346.71
	0.00 42.61	0.00 4,261.48 42.61 4,261.48

TOTAL TAXES DUE

\$4,261.48

Apply For Third Party Notification By: 12/15/2014

114 Hagerdon Rd

CHECK BOX [] AND RETURN ENTIRE BILL FOR RECEIPT

Bill No. 2014 TOWN & COUNTY TAXES RECEIVER'S STUB Freedom Town of: Pay By: 01/31/2014 0.00 4.261.48 4.261.48 School: Yorkshire/pioneer Property Address:

Ellis Robert M 11375 Bolton Rd

02/28/2014 03/31/2014 42.61 4,261.48 85.23 4,261.48 4,304.09 4,346.71

044200 6.004-1-37.7

000358

Bank Code

TOTAL TAXES DUE \$4,261.48

Springville, NY 14141

* For Fiscal Year 01/01/2014 to 12/31/2014

* Warrant Date 12/11/2013

Bill No. Sequence No.

000359 326

Page No.

1 of 1

MAKE CHECKS PAYABLE TO:

Freedom Tax Collector 1188 Eagle Street POB 89 Sandusky, NY 14133

716-492-0961 ext 1

TO PAY IN PERSON

1188 Eagle St Mon 9:00AM-1PM

Wed 1-4PM (Jan only)

Thurs 1-4PM (Jan only) & 6-9PM

Fri 9:00AM-1PM Sat 9:00AM - Noon

Ellis Robert M 11375 Bolton Rd Springville, NY 14141 SWIS S/B/L ADDRESS & LEGAL DESCRIPTION & CK DIGIT

6.004-1-37.10 044200 Address: Hagerdon Rd

Town of: Freedom

School: Yorkshire/pioneer

NYS Tax & Finance School District Code:

314 - Rural vac<10 Roll Sect. 1 **Parcel Dimensions:** 121.00 X 100.00

Account No.

Bank Code

CNTY 19,991,024 **Estimated State Aid:** 500

500

100.00

TOWN 101,000

PROPERTY TAXPAYER'S BILL OF RIGHTS

The Total Assessed Value of this property is:

The Uniform Percentage of Value used to establish assessments in your municipality was:

The assessor estimates the Full Market Value of this property as of July 1, 2012 was:

If you feel your assessment is too high, you have the right to seek a reduction in the future. For further information, please talk to your assessor or go to www.cattco.org/real_property. Please note that the period for filing complaints on the above assessment has passed.

Value Tax Purpose Full Value Estimate Value Exemption Exemption Tax Purpose Full Value Estimate

PROPERTY TAX Taxing Purpose	<u>ES</u>	Total Tax Levy	% Change From Prior Year	Taxable Assessed Value or Units	Rates per \$1000 or per Unit	Tax Amount
					<u></u>	
County Tax - 2014		974,852	6.0	500.00	8.311893	4.16
Medicaid		572,071	-1.1	500.00	4.877657	2.44
Town Tax - 2014		470,669	0.5	500.00	4.008312	2.00
Arcade Fire	TOTAL	51,819	8.6	500.00	.610259	0.31
If 65 or over, and this is your primary residence, you may be						
eligible for a Sr. Ci	tizen exemption.	You must apply by 3/1.				
For more information, call your assessor at 716/492-0961						

Property description(s): 06/07 06 03

PENALTY SCHEDULE	Penalty/Interest	Amount	Total Due	TOTAL TAYED DIE
Due By: 01/31/2014	0.00	8.91	8.91	TOTAL TAXES DUE
02/28/2014	0.09	8.91	9.00	
03/31/2014	0.18	8.91	9.09	

\$8.91

Apply For Third Party Notification By: 12/15/2014

CHECK BOX [] AND RETURN ENTIRE BILL FOR RECEIPT

Bill No. 2014 TOWN & COUNTY TAXES 000359 044200 6.004-1-37.10 RECEIVER'S STUB Freedom Town of: Pay By: 01/31/2014 **Bank Code** 0.00 8.91 8.91 School: Yorkshire/pioneer 02/28/2014 0.09 8.91 9.00 Property Address: TOTAL TAXES DUE Hagerdon Rd 8.91 03/31/2014 0.18 9.09 \$8.91

Ellis Robert M 11375 Bolton Rd Springville, NY 14141



* For Fiscal Year 01/01/2014 to 12/31/2014

* Warrant Date 12/11/2013

Bill No. Sequence No.

1.40

000360 327

Page No.

327 1 of 1

MAKE CHECKS PAYABLE TO:

Freedom Tax Collector 1188 Eagle Street POB 89 Sandusky, NY 14133

716-492-0961 ext 1

TO PAY IN PERSON

1188 Eagle St Mon 9:00AM-1PM Wed 1-4PM (Jan only)

Thurs 1-4PM (Jan only) & 6-9PM

Fri 9:00AM-1PM Sat 9:00AM - Noon

Ellis Roger P Ellis Deborah L 865 Bray Rd Arcade, NY 14009 SWIS S/B/L ADDRESS & LEGAL DESCRIPTION & CK DIGIT

044200 6.003-5-5.2 Address: 865 Bray Rd **Town of:** Freedom

School: Yorkshire/pioneer

NYS Tax & Finance School District Code:

210 - 1 Family Res Roll Sect. 1

Parcel Acreage: Account No. 1137

Bank Code

Estimated State Aid: CNTY 19,991,024

78,300

100.00

78,300

TOWN 101,000

PROPERTY TAXPAYER'S BILL OF RIGHTS

The Total Assessed Value of this property is:

The **Uniform Percentage of Value** used to establish assessments in your municipality was: The assessor estimates the **Full Market Value** of this property **as of July 1, 2012 was:**

If you feel your assessment is too high, you have the right to seek a reduction in the future. For further information, please talk to your assessor or go to www.cattco.org/real_property. Please note that the period for filing complaints

on the above assessment has passed.

For more information, call your assessor at 716/492-0961

<u>Exemption</u> <u>Value Tax Purpose</u> <u>Full Value Estimate</u> <u>Exemption</u> <u>Value Tax Purpose</u> <u>Full Value Estimate</u>

PROPERTY TAXI Taxing Purpose	<u>ES</u>	Total Tax Levy	% Change From <u>Prior Year</u>	Taxable Assessed Value or Units	Rates per \$1000 or per Unit	Tax Amount	
County Tax - 2014		974,852	6.0	78,300.00	8.311893	650.82	
Medicaid		572,071	-1.1	78,300.00	4.877657	381.92	
Town Tax - 2014		470,669	0.5	78,300.00	4.008312	313.85	
Arcade Fire	TOTAL	51,819	8.6	78,300.00	.610259	47.78	
If 65 or over, and this is your primary residence, you may be							
eligible for a Sr. Citizen exemption. You must apply by 3/1.							

Property description(s): 32 06 03

Penalty/Interest	<u>Amount</u>	<u> 1 otai Due</u>
0.00	1,394.37	1,394.37
13.94	1,394.37	1,408.31
27.89	1,394.37	1,422.26
	0.00 13.94	0.00 1,394.37 13.94 1,394.37

TOTAL TAXES DUE

\$1,394.37

Apply For Third Party Notification By: 12/15/2014

Taxes paid by _____CA CH

CHECK BOX [] AND RETURN ENTIRE BILL FOR RECEIPT

Bill No. 2014 TOWN & COUNTY TAXES 000360 044200 RECEIVER'S STUB 6.003-5-5.2 Freedom Town of: Pay By: 01/31/2014 **Bank Code** 0.00 1.394.37 1,394,37 School: Yorkshire/pioneer 02/28/2014 13.94 1,394.37 1,408.31 TOTAL TAXES DUE Property Address: 865 Bray Rd 03/31/2014 27.89 1,394.37 1,422.26 \$1,394.37

Ellis Roger P Ellis Deborah L 865 Bray Rd Arcade, NY 14009



* For Fiscal Year 01/01/2014 to 12/31/2014

* Warrant Date 12/11/2013

Bill No. Sequence No.

000362

Page No.

328 1 of 1

MAKE CHECKS PAYABLE TO:

Freedom Tax Collector 1188 Eagle Street POB 89 Sandusky, NY 14133

716-492-0961 ext 1

TO PAY IN PERSON

1188 Eagle St Mon 9:00AM-1PM

Wed 1-4PM (Jan only)

Thurs 1-4PM (Jan only) & 6-9PM

Fri 9:00AM-1PM Sat 9:00AM - Noon

Emerling Mark R Osborne Jessica L 2084 Cheeseman Hill Rd Delevan, NY 14042

SWIS S/B/L ADDRESS & LEGAL DESCRIPTION & CK DIGIT

22.002-2-8.4 044200

Address: 2084 Cheeseman Hill Rd

Town of: Freedom

School: Yorkshire/pioneer

NYS Tax & Finance School District Code:

210 - 1 Family Res Roll Sect. 1

Parcel Dimensions: 248.00 X 150.00

Account No.

Bank Code

Estimated State Aid:

CNTY 19,991,024

TOWN 101,000

PROPERTY TAXPAYER'S BILL OF RIGHTS

The Total Assessed Value of this property is:

82,800

The Uniform Percentage of Value used to establish assessments in your municipality was: 100.00 The assessor estimates the Full Market Value of this property as of July 1, 2012 was: 82,800

If you feel your assessment is too high, you have the right to seek a reduction in the future. For further information, please talk to your assessor or go to www.cattco.org/real_property. Please note that the period for filing complaints

on the above assessment has passed.

Exemption	Value	Tax Purpose	Full Value Estimate	Exemption	Value	Tax Purpose	Full Value Estimate
Exchiption	v aruc	Tux Turpose	I dii value Estillate	Excliption	v aruc	Tax Turpose	Tull value Estillate

PROPERTY TAXI	<u>ES</u>	Total Tax Levy	% Change From Prior Year	Taxable Assessed Value or Units	Rates per \$1000 or per Unit	Tax Amount
Taxing Turposc		Total Tax Levy	11101 Ital		or per cint	1 ax Amount
County Tax - 2014		974,852	6.0	82,800.00	8.311893	688.22
Medicaid		572,071	-1.1	82,800.00	4.877657	403.87
Town Tax - 2014		470,669	0.5	82,800.00	4.008312	331.89
Delevan Fire	TOTAL	9,000	0.0	82,800.00	.386094	31.97
If 65 or over, and this is your primary residence, you may be						
eligible for a Sr. Cit	izen exemption.	You must apply by 3/1.				
For more information, call your assessor at 716/492-0961						

Property description(s): 10 06 04

renaity/interest	Amount	Total Due
0.00	1,455.95	1,455.95
14.56	1,455.95	1,470.51
29.12	1,455.95	1,485.07
	0.00 14.56	0.00 1,455.95 14.56 1,455.95

TOTAL TAXES DUE

29.12

\$1,455.95

000362

\$1,455.95

Apply For Third Party Notification By: 12/15/2014

1,485.07

CHECK BOX [] AND RETURN ENTIRE BILL FOR RECEIPT

Bill No. 2014 TOWN & COUNTY TAXES 044200 22.002-2-8.4 RECEIVER'S STUB Town of: Freedom Pay By: 01/31/2014 **Bank Code** 0.00 1.455.95 1,455.95 School: Yorkshire/pioneer 02/28/2014 14.56 1,455.95 1,470.51 Property Address: 2084 Cheeseman Hill Rd TOTAL TAXES DUE

03/31/2014

Emerling Mark R Osborne Jessica L 2084 Cheeseman Hill Rd Delevan, NY 14042



1,455.95

* For Fiscal Year 01/01/2014 to 12/31/2014

* Warrant Date 12/11/2013

Bill No. Sequence No.

000363

Page No.

329 1 of 1

MAKE CHECKS PAYABLE TO:

Freedom Tax Collector 1188 Eagle Street POB 89 Sandusky, NY 14133

716-492-0961 ext 1

TO PAY IN PERSON 1188 Eagle St Mon 9:00AM-1PM Wed 1-4PM (Jan only)

Thurs 1-4PM (Jan only) & 6-9PM

Fri 9:00AM-1PM Sat 9:00AM - Noon

Emerling Robert Emerling Dolleen

10294 Delevan-Elton Rd Delevan, NY 14042

SWIS S/B/L ADDRESS & LEGAL DESCRIPTION & CK DIGIT

22.002-1-13.2 044200

Address: Elton Rd Town of: Freedom

Yorkshire/pioneer School:

NYS Tax & Finance School District Code:

97,900

100.00

97,900

210 - 1 Family Res Roll Sect. 1

Parcel Acreage: 2.30

Account No.

Bank Code

CNTY 19,991,024 **Estimated State Aid:**

TOWN 101,000

PROPERTY TAXPAYER'S BILL OF RIGHTS

The Total Assessed Value of this property is:

For more information, call your assessor at 716/492-0961

The Uniform Percentage of Value used to establish assessments in your municipality was: The assessor estimates the Full Market Value of this property as of July 1, 2012 was:

If you feel your assessment is too high, you have the right to seek a reduction in the future. For further information, please talk to your assessor or go to www.cattco.org/real_property. Please note that the period for filing complaints on the above assessment has passed.

Value Tax Purpose Full Value Estimate Value Exemption Exemption Tax Purpose Full Value Estimate

PROPERTY TAX	<u>ES</u>		% Change From	Taxable Assessed Value or Units	Rates per \$1000		
Taxing Purpose		Total Tax Levy	Prior Year		or per Unit	Tax Amount	
County Tax - 2014		974,852	6.0	97,900.00	8.311893	813.73	
Medicaid		572,071	-1.1	97,900.00	4.877657	477.52	
Town Tax - 2014		470,669	0.5	97,900.00	4.008312	392.41	
Delevan Fire	TOTAL	9,000	0.0	97,900.00	.386094	37.80	
If 65 or over, and this is your primary residence, you may be							
eligible for a Sr. Citizen exemption. You must apply by 3/1.							

Property description(s): 18 06 04

PENALTY SCHEDULE	renaity/interest	Amount	1 otal Due	TO
Due By: 01/31/2014	0.00	1,721.46	1,721.46	TO
02/28/2014	17.21	1,721.46	1,738.67	
03/31/2014	34.43	1,721.46	1,755.89	

OTAL TAXES DUE

\$1,721.46

Apply For Third Party Notification By: 12/15/2014

CHECK BOX [] AND RETURN ENTIRE BILL FOR RECEIPT

Bill No. 000363 2014 TOWN & COUNTY TAXES 044200 22.002-1-13.2 RECEIVER'S STUB Town of: Freedom Pay By: 01/31/2014 **Bank Code** 0.00 1,721,46 1,721.46 School: Yorkshire/pioneer 02/28/2014 17.21 1,721.46 1,738.67 Property Address: Elton Rd TOTAL TAXES DUE 03/31/2014 34.43 1,721.46 1,755.89 \$1,721.46

Emerling Robert Emerling Dolleen 10294 Delevan-Elton Rd Delevan, NY 14042



* For Fiscal Year 01/01/2014 to 12/31/2014

* Warrant Date 12/11/2013

Bill No. Sequence No.

000364

Page No.

330 1 of 1

MAKE CHECKS PAYABLE TO:

Freedom Tax Collector 1188 Eagle Street POB 89 Sandusky, NY 14133

716-492-0961 ext 1

TO PAY IN PERSON

1188 Eagle St Mon 9:00AM-1PM Wed 1-4PM (Jan only)

Thurs 1-4PM (Jan only) & 6-9PM

Fri 9:00AM-1PM Sat 9:00AM - Noon

Empfield Brad Empfield Tammy 6 Traceway Rd Lancaster, NY 14086

SWIS S/B/L ADDRESS & LEGAL DESCRIPTION & CK DIGIT

6.003-2-42.1 044200 Address: Green Rd Town of: Freedom

Yorkshire/pioneer School:

NYS Tax & Finance School District Code: 322 - Rural vac>10 Roll Sect. 1

Parcel Acreage: 43.80

Account No. 0263

Bank Code

CNTY 19,991,024 **Estimated State Aid:**

44,200

100.00

44,200

TOWN 101,000

PROPERTY TAXPAYER'S BILL OF RIGHTS

The Total Assessed Value of this property is:

The Uniform Percentage of Value used to establish assessments in your municipality was: The assessor estimates the Full Market Value of this property as of July 1, 2012 was:

If you feel your assessment is too high, you have the right to seek a reduction in the future. For further information, please talk to your assessor or go to www.cattco.org/real_property. Please note that the period for filing complaints

on the above assessment has passed.

on the above asse	ssment nas passeu.					
Exemption	Value Tax Purpose	Full Value Estimate	<u>Exemption</u>	<u>Value</u>	Tax Purpose	Full Value Estimate

PROPERTY TAXES <u>Taxing Purpose</u>		Total Tax Levy	% Change From <u>Prior Year</u>	Taxable Assessed Value or Units	Rates per \$1000 or per Unit	Tax Amount
County Tax - 2014		974,852	6.0	44,200.00	8.311893	367.39
Medicaid		572,071	-1.1	44,200.00	4.877657	215.59
Town Tax - 2014		470,669	0.5	44,200.00	4.008312	177.17
Arcade Fire	TOTAL	51,819	8.6	44,200.00	.610259	26.97
If 65 or over, and this is your primary residence, you may be						
eligible for a Sr. Citizen exemption. You must apply by 3/1.						
For more information, o	call your assess	sor at 716/492-0961				

Property description(s): 07 06 04

SCHEDULE	renaity/interest	Amount	1 otal Due
01/31/2014	0.00	787.12	787.12
02/28/2014	7.87	787.12	794.99
03/31/2014	15.74	787.12	802.86
	01/31/2014 02/28/2014	01/31/2014 0.00 02/28/2014 7.87	01/31/2014 0.00 787.12 02/28/2014 7.87 787.12

TOTAL TAXES DUE

\$787.12

Apply For Third Party Notification By: 12/15/2014

CHECK BOX [] AND RETURN ENTIRE BILL FOR RECEIPT

Bill No. 000364 2014 TOWN & COUNTY TAXES 044200 6.003-2-42.1 RECEIVER'S STUB Town of: Freedom 787.12 Bank Code Pay By: 01/31/2014 0.00 787.12 School: Yorkshire/pioneer 02/28/2014 7.87 787.12 794.99 Property Address: TOTAL TAXES DUE Green Rd 03/31/2014 15.74 787.12 802.86 \$787.12

Empfield Brad Empfield Tammy 6 Traceway Rd Lancaster, NY 14086



* For Fiscal Year 01/01/2014 to 12/31/2014

* Warrant Date 12/11/2013

Bill No. Sequence No.

000365 331

Page No.

1 of 1

MAKE CHECKS PAYABLE TO:

Freedom Tax Collector 1188 Eagle Street POB 89 Sandusky, NY 14133

716-492-0961 ext 1

TO PAY IN PERSON

1188 Eagle St Mon 9:00AM-1PM

Wed 1-4PM (Jan only)

Thurs 1-4PM (Jan only) & 6-9PM

Fri 9:00AM-1PM Sat 9:00AM - Noon

Environmental Holdings of Freed

M Alexandra 11381 North Rd Freedom, NY 14065

SWIS S/B/L ADDRESS & LEGAL DESCRIPTION & CK DIGIT

14.002-1-3.1 044200 Address: 11381 North Rd Town of: Freedom

School: Yorkshire/pioneer

NYS Tax & Finance School District Code:

204,700

100.00

204,700

240 - Rural res Roll Sect. 1

Parcel Acreage: Account No. 0007

Bank Code

CNTY 19,991,024 **Estimated State Aid:**

14.77

TOWN 101,000

PROPERTY TAXPAYER'S BILL OF RIGHTS

The Total Assessed Value of this property is:

The Uniform Percentage of Value used to establish assessments in your municipality was: The assessor estimates the Full Market Value of this property as of July 1, 2012 was:

If you feel your assessment is too high, you have the right to seek a reduction in the future. For further information, please talk to your assessor or go to www.cattco.org/real_property. Please note that the period for filing complaints

on the above assessment has passed.

Exemption	Value	Tax Purpose	Full Value Estimate	Exemption	<u>Value</u>	Tax Purpose	Full Value Estimate

PROPERTY TAXI Taxing Purpose	<u>ES</u>	Total Tax Levy	% Change From <u>Prior Year</u>	Taxable Assessed Value or Units	Rates per \$1000 or per Unit	Tax Amount
County Tax - 2014		974,852	6.0	204,700.00	8.311893	1,701.44
Medicaid		572,071	-1.1	204,700.00	4.877657	998.46
Town Tax - 2014		470,669	0.5	204,700.00	4.008312	820.50
School Relevy						3,104.87
Arcade Fire	TOTAL	51,819	8.6	204,700.00	.610259	124.92
If 65 or over, and th	is is your prima	ry residence, you may be				
eligible for a Sr. Citizen exemption. You must apply by 3/1.						
For more information	n, call your asse	essor at 716/492-0961				

Property description(s): 14 06 03

PENALTY SCHEDULE	renaity/interest	Amount	Total Due
Due By: 01/31/2014	0.00	6,750.19	6,750.19
02/28/2014	67.50	6,750.19	6,817.69
03/31/2014	135.00	6,750.19	6,885.19

TOTAL TAXES DUE

\$6,750.19

Apply For Third Party Notification By: 12/15/2014

CHECK BOX [] AND RETURN ENTIRE BILL FOR RECEIPT

2014 TOWN & COUNTY TAXES RECEIVER'S STUB Town of: Freedom School: Yorkshire/pioneer

Pay By: 01/31/2014 0.00 02/28/2014 67.50 03/31/2014 135.00

6,750.19 6,750.19 6,750.19 6.750.19 6,817.69

6.885.19

Bill No. 000365 044200 14.002-1-3.1

Bank Code

TOTAL TAXES DUE

\$6,750.19

Environmental Holdings of Freed M Alexandra 11381 North Rd Freedom, NY 14065

11381 North Rd

Property Address:



* For Fiscal Year 01/01/2014 to 12/31/2014

* Warrant Date 12/11/2013

Bill No. Sequence No.

000367

Page No.

332 1 of 1

MAKE CHECKS PAYABLE TO:

Freedom Tax Collector 1188 Eagle Street POB 89 Sandusky, NY 14133

716-492-0961 ext 1

TO PAY IN PERSON

1188 Eagle St Mon 9:00AM-1PM

Wed 1-4PM (Jan only)

Thurs 1-4PM (Jan only) & 6-9PM

Fri 9:00AM-1PM

Sat 9:00AM - Noon

Esposito Rodney J 6943 Campos Ave Unit C Jber, AK 99506

SWIS S/B/L ADDRESS & LEGAL DESCRIPTION & CK DIGIT

14.001-1-7.1 044200

Address: 1562 Cheney Rd

Town of: Freedom

School: Yorkshire/pioneer

NYS Tax & Finance School District Code:

312 - Vac w/imprv Roll Sect. 1 Parcel Acreage: 7.75

Account No. 0117

Bank Code

Estimated State Aid:

20,300

CNTY 19,991,024 TOWN 101,000

PROPERTY TAXPAYER'S BILL OF RIGHTS

The Total Assessed Value of this property is:

For more information, call your assessor at 716/492-0961

The Uniform Percentage of Value used to establish assessments in your municipality was: 100.00 The assessor estimates the Full Market Value of this property as of July 1, 2012 was: 20,300

If you feel your assessment is too high, you have the right to seek a reduction in the future. For further information, please talk to your assessor or go to www.cattco.org/real_property. Please note that the period for filing complaints on the above assessment has passed.

Value Tax Purpose Full Value Estimate Value Exemption Exemption Tax Purpose Full Value Estimate

PROPERTY TAX Taxing Purpose	<u>ES</u>	Total Tax Levy	% Change From <u>Prior Year</u>	Taxable Assessed Value or Units	Rates per \$1000 or per Unit	Tax Amount
County Tax - 2014		974,852	6.0	20,300.00	8.311893	168.73
Medicaid		572,071	-1.1	20,300.00	4.877657	99.02
Town Tax - 2014		470,669	0.5	20,300.00	4.008312	81.37
Arcade Fire	TOTAL	51,819	8.6	20,300.00	.610259	12.39
If 65 or over, and the	his is your prima	ry residence, you may be				
eligible for a Sr. Ci	tizen exemption.	You must apply by 3/1.				

Property description(s): 06 06 03

Penaity/Interest	Amount	<u> 1 otai Due</u>
0.00	361.51	361.51
3.62	361.51	365.13
7.23	361.51	368.74
	0.00 3.62	0.00 361.51 3.62 361.51

TOTAL TAXES DUE

\$361.51

Apply For Third Party Notification By: 12/15/2014

CHECK BOX [] AND RETURN ENTIRE BILL FOR RECEIPT

Bill No. 000367 2014 TOWN & COUNTY TAXES 044200 14.001-1-7.1 RECEIVER'S STUB Town of: Freedom Pay By: 01/31/2014 **Bank Code** 0.00 361.51 361.51 School: Yorkshire/pioneer 02/28/2014 3.62 361.51 365.13 Property Address: TOTAL TAXES DUE 1562 Cheney Rd 03/31/2014 7.23 368.74 361.51 \$361.51

Esposito Rodney J 6943 Campos Ave Unit C Jber, AK 99506



* For Fiscal Year 01/01/2014 to 12/31/2014

* Warrant Date 12/11/2013

Bill No. Sequence No.

000368

Page No.

334 1 of 1

MAKE CHECKS PAYABLE TO:

Freedom Tax Collector 1188 Eagle Street POB 89 Sandusky, NY 14133

716-492-0961 ext 1

TO PAY IN PERSON

1188 Eagle St Mon 9:00AM-1PM Wed 1-4PM (Jan only)

Thurs 1-4PM (Jan only) & 6-9PM

Fri 9:00AM-1PM Sat 9:00AM - Noon

Esposito Rodney J 1384 Eagle St Arcade, NY 14009

SWIS S/B/L ADDRESS & LEGAL DESCRIPTION & CK DIGIT

044200 14.001-1-7.2 Address: Cheney Rd Town of: Freedom

School: Yorkshire/pioneer

NYS Tax & Finance School District Code:

5,000

100.00

314 - Rural vac<10 Roll Sect. 1 1.40

Parcel Acreage: Account No.

Bank Code

Estimated State Aid:

CNTY 19,991,024

TOWN 101,000

PROPERTY TAXPAYER'S BILL OF RIGHTS

The Total Assessed Value of this property is:

The Uniform Percentage of Value used to establish assessments in your municipality was:

The assessor estimates the Full Market Value of this property as of July 1, 2012 was:

5,000 If you feel your assessment is too high, you have the right to seek a reduction in the future. For further information, please talk to your assessor or go to www.cattco.org/real_property. Please note that the period for filing complaints

on the above assessment has passed. Value Tax Purpose Full Value Estimate Value Exemption Exemption Tax Purpose Full Value Estimate

PROPERTY TAX	<u>ES</u>		% Change From	Taxable Assessed Value or Units	Rates per \$1000	
Taxing Purpose		Total Tax Levy	Prior Year	Tunuse Tablessed Value of Chills	or per Unit	Tax Amount
County Tax - 2014		974,852	6.0	5,000.00	8.311893	41.56
Medicaid		572,071	-1.1	5,000.00	4.877657	24.39
Town Tax - 2014		470,669	0.5	5,000.00	4.008312	20.04
School Relevy						75.83
Arcade Fire	TOTAL	51,819	8.6	5,000.00	.610259	3.05
If 65 or over, and this is your primary residence, you may be						
eligible for a Sr. Cit	izen exemption.	You must apply by 3/1.				
For more information	on, call your asse	essor at 716/492-0961				

Property description(s): 140

PENALTY SCHEDULE	Penaity/Interest	<u>Amount</u>	Total Due
Due By: 01/31/2014	0.00	164.87	164.87
02/28/2014	1.65	164.87	166.52
03/31/2014	3.30	164.87	168.17

TOTAL TAXES DUE

\$164.87

Apply For Third Party Notification By: 12/15/2014

CHECK BOX [] AND RETURN ENTIRE BILL FOR RECEIPT

Bill No. 2014 TOWN & COUNTY TAXES 000368 044200 14.001-1-7.2 RECEIVER'S STUB Town of: Freedom Pay By: 01/31/2014 **Bank Code** 0.00 164.87 164.87 School: Yorkshire/pioneer 02/28/2014 1.65 164.87 166.52 Property Address: TOTAL TAXES DUE Cheney Rd 03/31/2014 164.87 168.17 3.30 \$164.87

Esposito Rodney J 1384 Eagle St Arcade, NY 14009



* For Fiscal Year 01/01/2014 to 12/31/2014

* Warrant Date 12/11/2013

Bill No. Sequence No. Page No.

000369

335 1 of 1

MAKE CHECKS PAYABLE TO:

Freedom Tax Collector 1188 Eagle Street POB 89 Sandusky, NY 14133

716-492-0961 ext 1

TO PAY IN PERSON

1188 Eagle St Mon 9:00AM-1PM Wed 1-4PM (Jan only)

Thurs 1-4PM (Jan only) & 6-9PM

Fri 9:00AM-1PM Sat 9:00AM - Noon

Evans Albert Evans Karen 7781 Ridge Rd Gasport, NY 14067

SWIS S/B/L ADDRESS & LEGAL DESCRIPTION & CK DIGIT

14.019-1-15 044200

Address: 10574 Crystal Lake Rd

Town of: Freedom

School: Yorkshire/pioneer

NYS Tax & Finance School District Code:

58,000

100.00

58,000

210 - 1 Family Res Roll Sect. 1 **Parcel Dimensions:**

Account No.

86.00 X 110.00

Bank Code

Estimated State Aid:

CNTY 19,991,024

TOWN 101,000

PROPERTY TAXPAYER'S BILL OF RIGHTS

The Total Assessed Value of this property is:

The Uniform Percentage of Value used to establish assessments in your municipality was:

The assessor estimates the Full Market Value of this property as of July 1, 2012 was:

If you feel your assessment is too high, you have the right to seek a reduction in the future. For further information, please talk to your assessor or go to www.cattco.org/real_property. Please note that the period for filing complaints on the above assessment has passed.

For more information, call your assessor at 716/492-0961

Value Tax Purpose Full Value Estimate Value Exemption Exemption Tax Purpose Full Value Estimate

PROPERTY TAXE	<u>S</u>		% Change From	Taxable Assessed Value or Units	Rates per \$1000		
Taxing Purpose		Total Tax Levy	Prior Year	Tunus Tabbesseu Vunue of Chins	or per Unit	Tax Amount	
County Tax - 2014		974,852	6.0	58,000.00	8.311893	482.09	
Medicaid		572,071	-1.1	58,000.00	4.877657	282.90	
Town Tax - 2014		470,669	0.5	58,000.00	4.008312	232.48	
Famersville Fire	TOTAL	20,463	15.3	58,000.00	1.016363	58.95	
If 65 or over, and this	s is your prima	ry residence, you may be					
eligible for a Sr. Citizen exemption. You must apply by 3/1.							

Property description(s): 19 06 03

PENALTY SCHEDULE	Penalty/Interest	<u>Amount</u>	Total Due
Due By: 01/31/2014	0.00	1,056.42	1,056.42
02/28/2014	10.56	1,056.42	1,066.98
03/31/2014	21.13	1,056.42	1,077.55
		-,	-,

TOTAL TAXES DUE

\$1,056.42

Apply For Third Party Notification By: 12/15/2014

CHECK BOX [] AND RETURN ENTIRE BILL FOR RECEIPT

Bill No. 000369 2014 TOWN & COUNTY TAXES 044200 RECEIVER'S STUB 14.019-1-15 Freedom Town of: Pay By: 01/31/2014 **Bank Code** 0.00 1.056.42 1.056.42 School: Yorkshire/pioneer 02/28/2014 10.56 1,056.42 1,066.98 Property Address: TOTAL TAXES DUE 10574 Crystal Lake Rd 03/31/2014 21.13 1,056.42 1,077.55 \$1,056.42

Evans Albert Evans Karen 7781 Ridge Rd Gasport, NY 14067



* For Fiscal Year 01/01/2014 to 12/31/2014

* Warrant Date 12/11/2013

Bill No. Sequence No.

000370 336

Page No. 1 of 1

MAKE CHECKS PAYABLE TO:

Freedom Tax Collector 1188 Eagle Street POB 89 Sandusky, NY 14133

716-492-0961 ext 1

TO PAY IN PERSON

1188 Eagle St Mon 9:00AM-1PM

Wed 1-4PM (Jan only)

Thurs 1-4PM (Jan only) & 6-9PM

Fri 9:00AM-1PM Sat 9:00AM - Noon

Evrard Richard C Evrard Tina M 294 Ward Rd

North Tonawanda, NY 14120

SWIS S/B/L ADDRESS & LEGAL DESCRIPTION & CK DIGIT

14.004-1-18.7 044200

Address: East County Line Rd

Town of: Freedom Cuba-Rush Cent School:

NYS Tax & Finance School District Code:

260 - Seasonal res Roll Sect. 1

29.53

Parcel Acreage:

Account No. 1385

Bank Code

CNTY 19,991,024 **Estimated State Aid:** 73.500

100.00

73.500

TOWN 101,000

PROPERTY TAXPAYER'S BILL OF RIGHTS

The Total Assessed Value of this property is:

The Uniform Percentage of Value used to establish assessments in your municipality was: The assessor estimates the Full Market Value of this property as of July 1, 2012 was:

If you feel your assessment is too high, you have the right to seek a reduction in the future. For further information, please talk to your assessor or go to www.cattco.org/real_property. Please note that the period for filing complaints

on the above assessment has passed.

Value Tax Purpose Full Value Estimate Value Exemption Exemption Tax Purpose Full Value Estimate

PROPERTY TAXES <u>Taxing Purpose</u>		Total Tax Levy	% Change From <u>Prior Year</u>	Taxable Assessed Value or Units	Rates per \$1000 or per Unit	Tax Amount
County Tax - 2014		974,852	6.0	73,500.00	8.311893	610.92
Medicaid		572,071	-1.1	73,500.00	4.877657	358.51
Town Tax - 2014		470,669	0.5	73,500.00	4.008312	294.61
School Relevy						1,264.12
Arcade Fire	TOTAL	51,819	8.6	73,500.00	.610259	44.85
If 65 or over, and this is your primary residence, you may be						

eligible for a Sr. Citizen exemption. You must apply by 3/1. For more information, call your assessor at 716/492-0961 Taxes from one or more prior levies remain due and owing as of

12/10/12. For payment information contact the County Treasurers

Office at 716/701-3296 or 716/938-2290.

CONTINUED FAILURE TO PAY ALL OF THE TAXES LEVIED AGAINST THE

PROPERTY WILL RESULT IN THE LOSS OF YOUR PROPERTY.

Property description(s): 02	/03 06 03 L/ _J	p 704-557	Ff 660.00
PENALTY SCHEDULE	Penalty/Interest	Amount	Total Due
Due By: 01/31/2014	0.00	2,573.01	2,573.01
02/28/2014	25.73	2,573.01	2,598.74
03/31/2014	51.46	2 573 01	2 624 43

TOTAL TAXES DUE

\$2,573.01

000370

Apply For Third Party Notification By: 12/15/2014

CHECK BOX [] AND RETURN ENTIRE BILL FOR RECEIPT

2014 TOWN & COUNTY TAXES RECEIVER'S STUB

Pay By: 01/31/2014 0.00 2.573.01 2,573.01 02/28/2014 25.73 2,573.01 2,598.74 03/31/2014 51.46 2,624.47 2,573.01

TOTAL TAXES DUE \$2,573.01

044200 14.004-1-18.7

Bill No.

Bank Code

** Prior Taxes Due **

Evrard Richard C Evrard Tina M 294 Ward Rd

Town of:

School:

Property Address:

North Tonawanda, NY 14120

Freedom

Cuba-Rush Cent

East County Line Rd



* For Fiscal Year 01/01/2014 to 12/31/2014

* Warrant Date 12/11/2013

Bill No. Sequence No.

000371

337

Page No. 1 of 1

MAKE CHECKS PAYABLE TO:

Freedom Tax Collector 1188 Eagle Street POB 89 Sandusky, NY 14133

716-492-0961 ext 1

TO PAY IN PERSON

1188 Eagle St Mon 9:00AM-1PM

Wed 1-4PM (Jan only)

Thurs 1-4PM (Jan only) & 6-9PM

Fri 9:00AM-1PM Sat 9:00AM - Noon

Ewell Randolph B 362 Taunton Pl Buffalo, NY 14216 SWIS S/B/L ADDRESS & LEGAL DESCRIPTION & CK DIGIT

14.001-2-15 044200 Address: Eagle St (Off) Town of: Freedom

School: Yorkshire/pioneer

NYS Tax & Finance School District Code:

260 - Seasonal res Roll Sect. 1 1.43

43,600

100.00

43,600

Parcel Acreage: Account No. 0258

Bank Code

Estimated State Aid:

CNTY 19,991,024

TOWN 101,000

PROPERTY TAXPAYER'S BILL OF RIGHTS

The Total Assessed Value of this property is:

For more information, call your assessor at 716/492-0961

The Uniform Percentage of Value used to establish assessments in your municipality was:

The assessor estimates the Full Market Value of this property as of July 1, 2012 was:

If you feel your assessment is too high, you have the right to seek a reduction in the future. For further information,

please talk to your assessor or go to www.cattco.org/real_property. Please note that the period for filing complaints on the above assessment has passed.

Value Tax Purpose Full Value Estimate Value Exemption Exemption Tax Purpose Full Value Estimate

PROPERTY TAXE	<u>ES</u>		% Change From	Taxable Assessed Value or Units	Rates per \$1000	
Taxing Purpose		Total Tax Levy	Prior Year	1	or per Unit	Tax Amount
County Tax - 2014		974,852	6.0	43,600.00	8.311893	362.40
Medicaid		572,071	-1.1	43,600.00	4.877657	212.67
Town Tax - 2014		470,669	0.5	43,600.00	4.008312	174.76
Arcade Fire	TOTAL	51,819	8.6	43,600.00	.610259	26.61
If 65 or over, and this is your primary residence, you may be						
eligible for a Sr. Citizen exemption. You must apply by 3/1.						

Property description(s): 38 06 03

Penaity/Interest	Amount	<u> 1 otal Due</u>
0.00	776.44	776.44
7.76	776.44	784.20
15.53	776.44	791.97
	0.00 7.76	0.00 776.44 7.76 776.44

TOTAL TAXES DUE

\$776.44

Apply For Third Party Notification By: 12/15/2014

CHECK BOX [] AND RETURN ENTIRE BILL FOR RECEIPT

Bill No. 000371 2014 TOWN & COUNTY TAXES 044200 RECEIVER'S STUB 14.001-2-15 Town of: Freedom Pay By: 01/31/2014 **Bank Code** 0.00 776.44 776.44 School: Yorkshire/pioneer 02/28/2014 7.76 776.44 784.20 Property Address: TOTAL TAXES DUE Eagle St (Off) 03/31/2014 15.53 776.44 791.97 \$776.44

Ewell Randolph B 362 Taunton Pl Buffalo, NY 14216



* For Fiscal Year 01/01/2014 to 12/31/2014

* Warrant Date 12/11/2013

Bill No. Sequence No.

000372 338

Page No.

1 of 1

MAKE CHECKS PAYABLE TO:

Freedom Tax Collector 1188 Eagle Street POB 89 Sandusky, NY 14133

716-492-0961 ext 1

TO PAY IN PERSON

1188 Eagle St Mon 9:00AM-1PM

Wed 1-4PM (Jan only)

Thurs 1-4PM (Jan only) & 6-9PM

Fri 9:00AM-1PM Sat 9:00AM - Noon

Evsaman Douglas D Eysaman Arlene 11279 North Rd Freedom, NY 14065

SWIS S/B/L ADDRESS & LEGAL DESCRIPTION & CK DIGIT

044200 14.002-1-4.2 Address: 11279 North Rd

Town of: Freedom

Yorkshire/pioneer School:

NYS Tax & Finance School District Code:

210 - 1 Family Res Roll Sect. 1

Parcel Acreage: Account No.

Estimated State Aid:

Bank Code

CNTY 19,991,024 TOWN 101,000

6.10

PROPERTY TAXPAYER'S BILL OF RIGHTS

The Total Assessed Value of this property is:

112,900

The Uniform Percentage of Value used to establish assessments in your municipality was: The assessor estimates the Full Market Value of this property as of July 1, 2012 was:

100.00 112,900

If you feel your assessment is too high, you have the right to seek a reduction in the future. For further information, please talk to your assessor or go to www.cattco.org/real_property. Please note that the period for filing complaints

on the above assessment has passed.

For more information, call your assessor at 716/492-0961

Value Tax Purpose Full Value Estimate Exemption 20,000 COUNTY/TOWN Cvet C/t 20,000

Value Exemption Tax Purpose Full Value Estimate

PROPERTY TAXE Taxing Purpose	E <u>S</u>	Total Tax Levy	% Change From	Taxable Assessed Value or Units	Rates per \$1000	Tax Amount
<u>1 axing Purpose</u>		Total Tax Levy	<u>Prior Year</u>		<u>or per Unit</u>	1 ax Amount
County Tax - 2014		974,852	6.0	92,900.00	8.311893	772.17
Medicaid		572,071	-1.1	92,900.00	4.877657	453.13
Town Tax - 2014		470,669	0.5	92,900.00	4.008312	372.37
Arcade Fire	TOTAL	51,819	8.6	112,900.00	.610259	68.90
If 65 or over, and thi	s is your prima	ry residence, you may be				
eligible for a Sr. Citizen exemption. You must apply by 3/1.						

Property description(s): 14 06 03

Ff 240.50

Penalty/Interest	<u>Amount</u>	Total Due	
0.00	1,666.57	1,666.57	
16.67	1,666.57	1,683.24	
33.33	1,666.57	1,699.90	
	0.00 16.67	0.00 1,666.57 16.67 1,666.57	

TOTAL TAXES DUE

\$1,666.57

Apply For Third Party Notification By: 12/15/2014

CHECK BOX [] AND RETURN ENTIRE BILL FOR RECEIPT

2014 TOWN & COUNTY TAXES RECEIVER'S STUB

Bill No. 000372 044200 14.002-1-4.2

Bank Code

School: Yorkshire/pioneer Property Address: 11279 North Rd

Freedom

Pay By: 01/31/2014 0.00 1.666.57 1,666.57 02/28/2014 16.67 1,666.57 1,683.24 1,699.90 03/31/2014 1,666.57 33.33

TOTAL TAXES DUE \$1,666.57

Eysaman Douglas D Eysaman Arlene 11279 North Rd Freedom, NY 14065

Town of:



* For Fiscal Year 01/01/2014 to 12/31/2014

* Warrant Date 12/11/2013

Bill No. Sequence No.

000374 339

Page No. 1 of 1

MAKE CHECKS PAYABLE TO:

Freedom Tax Collector 1188 Eagle Street POB 89 Sandusky, NY 14133

716-492-0961 ext 1

TO PAY IN PERSON

1188 Eagle St Mon 9:00AM-1PM

Wed 1-4PM (Jan only)

Thurs 1-4PM (Jan only) & 6-9PM

Fri 9:00AM-1PM Sat 9:00AM - Noon

Fahv Alex S 11081 Galen Hill Rd Freedom, NY 14065

SWIS S/B/L ADDRESS & LEGAL DESCRIPTION & CK DIGIT

14.005-2-46 044200 Address: 1538 Pratt Rd Town of: Freedom

Yorkshire/pioneer School:

NYS Tax & Finance School District Code:

210 - 1 Family Res Roll Sect. 1 3.95

Parcel Acreage: Account No. 0766

Bank Code

CNTY 19,991,024 **Estimated State Aid:**

123,900

100.00

123,900

TOWN 101,000

PROPERTY TAXPAYER'S BILL OF RIGHTS

The Total Assessed Value of this property is:

The Uniform Percentage of Value used to establish assessments in your municipality was: The assessor estimates the Full Market Value of this property as of July 1, 2012 was:

If you feel your assessment is too high, you have the right to seek a reduction in the future. For further information, please talk to your assessor or go to www.cattco.org/real_property. Please note that the period for filing complaints

on the above assessment has passed.

For more information, call your assessor at 716/492-0961

Value Tax Purpose Full Value Estimate Value Exemption Exemption Tax Purpose Full Value Estimate

PROPERTY TAXI Taxing Purpose	<u>ES</u>	Total Tax Levy	% Change From <u>Prior Year</u>	Taxable Assessed Value or Units	Rates per \$1000 or per Unit	Tax Amount
County Tax - 2014		974,852	6.0	123,900.00	8.311893	1,029.84
Medicaid		572,071	-1.1	123,900.00	4.877657	604.34
Town Tax - 2014		470,669	0.5	123,900.00	4.008312	496.63
Arcade Fire	TOTAL	51,819	8.6	123,900.00	.610259	75.61
If 65 or over, and this is your primary residence, you may be eligible for a Sr. Citizen exemption. You must apply by 3/1.						

Property description(s): 38 06 03

PENALTY SC	HEDULE	Penaity/Interest	<u>Amount</u>	Total Due
Due By: 01/31	/2014	0.00	2,206.42	2,206.42
02/28	3/2014	22.06	2,206.42	2,228.48
03/31	/2014	44.13	2,206.42	2,250.55

TOTAL TAXES DUE

\$2,206.42

000374

\$2,206.42

14.005-2-46

044200

Apply For Third Party Notification By: 12/15/2014

CHECK BOX [] AND RETURN ENTIRE BILL FOR RECEIPT

Bill No. 2014 TOWN & COUNTY TAXES RECEIVER'S STUB Town of: Freedom Pay By: 01/31/2014 **Bank Code** 0.00 2,206,42 2,206,42 School: Yorkshire/pioneer Property Address: 1538 Pratt Rd

02/28/2014 22.06 2,206.42 2,228.48 TOTAL TAXES DUE 03/31/2014 44.13 2,206.42 2,250.55

Fahy Alex S 11081 Galen Hill Rd Freedom, NY 14065



* For Fiscal Year 01/01/2014 to 12/31/2014

* Warrant Date 12/11/2013

Bill No. Sequence No.

000376

Page No.

340 1 of 1

MAKE CHECKS PAYABLE TO:

Freedom Tax Collector 1188 Eagle Street POB 89 Sandusky, NY 14133

716-492-0961 ext 1

TO PAY IN PERSON

1188 Eagle St Mon 9:00AM-1PM Wed 1-4PM (Jan only)

Thurs 1-4PM (Jan only) & 6-9PM

Fri 9:00AM-1PM Sat 9:00AM - Noon

Falcone Angelo Falcone Rita 396 Villa Ave Buffalo, NY 14216

SWIS S/B/L ADDRESS & LEGAL DESCRIPTION & CK DIGIT

6.004-1-14 044200

Address: Scotch/Blooming Hill Rd

Town of: Freedom

School: Yorkshire/pioneer

NYS Tax & Finance School District Code:

10,000

100.00

312 - Vac w/imprv Roll Sect. 1 **Parcel Dimensions:** 217.90 X 205.00

Account No.

Bank Code

Estimated State Aid:

CNTY 19,991,024

TOWN 101,000

PROPERTY TAXPAYER'S BILL OF RIGHTS

The Total Assessed Value of this property is:

The Uniform Percentage of Value used to establish assessments in your municipality was:

The assessor estimates the Full Market Value of this property as of July 1, 2012 was:

10,000 If you feel your assessment is too high, you have the right to seek a reduction in the future. For further information, please talk to your assessor or go to www.cattco.org/real_property. Please note that the period for filing complaints on the above assessment has passed.

Value Tax Purpose Full Value Estimate Value Exemption Exemption Tax Purpose Full Value Estimate

PROPERTY TAXE	<u>S</u>		% Change From	Taxable Assessed Value or Units	Rates per \$1000	
Taxing Purpose		Total Tax Levy	Prior Year	Tulium 12 125505500 Vulue 02 Claus	or per Unit	Tax Amount
County Tax - 2014		974,852	6.0	10,000.00	8.311893	83.12
Medicaid		572,071	-1.1	10,000.00	4.877657	48.78
Town Tax - 2014		470,669	0.5	10,000.00	4.008312	40.08
Arcade Fire	TOTAL	51,819	8.6	10,000.00	.610259	6.10
If 65 or over, and this is your primary residence, you may be						
eligible for a Sr. Citizen exemption. You must apply by 3/1.						

Property description(s): 07 06 03 Blooming Hill Sd Lot 14

For more information, call your assessor at 716/492-0961

PENALTY SCHEDULE	renaity/interest	Amount	Total Due
Due By: 01/31/2014	0.00	178.08	178.08
02/28/2014	1.78	178.08	179.86
03/31/2014	3.56	178.08	181.64

TOTAL TAXES DUE

3.56

\$178.08

000376

\$178.08

Apply For Third Party Notification By: 12/15/2014

CHECK BOX [] AND RETURN ENTIRE BILL FOR RECEIPT

Bill No. 2014 TOWN & COUNTY TAXES RECEIVER'S STUB 044200 6.004-1-14 Town of: Freedom Pay By: 01/31/2014 **Bank Code** 0.00 178.08 178.08 School: Yorkshire/pioneer 02/28/2014 1.78 178.08 179.86 Property Address: Scotch/Blooming Hill Rd TOTAL TAXES DUE 03/31/2014 178.08 181.64

Falcone Angelo Falcone Rita 396 Villa Ave Buffalo, NY 14216



* For Fiscal Year 01/01/2014 to 12/31/2014

* Warrant Date 12/11/2013

Bill No. Sequence No.

000377

341

Page No. 1 of 1

MAKE CHECKS PAYABLE TO:

Freedom Tax Collector 1188 Eagle Street POB 89 Sandusky, NY 14133

716-492-0961 ext 1

TO PAY IN PERSON

1188 Eagle St Mon 9:00AM-1PM

Wed 1-4PM (Jan only)

Thurs 1-4PM (Jan only) & 6-9PM

Fri 9:00AM-1PM Sat 9:00AM - Noon

Farm East, LLC 890 McLean Rd Cortland, NY 13045

SWIS S/B/L ADDRESS & LEGAL DESCRIPTION & CK DIGIT

14.003-1-27.9 044200 Address: 1410 Cross Rd

Town of: Freedom

Yorkshire/pioneer School:

NYS Tax & Finance School District Code:

210 - 1 Family Res Roll Sect. 1 4.70

Parcel Acreage: Account No.

Bank Code

CNTY 19,991,024 **Estimated State Aid:** 103,700

100.00

103,700

TOWN 101,000

PROPERTY TAXPAYER'S BILL OF RIGHTS

The Total Assessed Value of this property is:

The Uniform Percentage of Value used to establish assessments in your municipality was:

The assessor estimates the Full Market Value of this property as of July 1, 2012 was:

If you feel your assessment is too high, you have the right to seek a reduction in the future. For further information, please talk to your assessor or go to www.cattco.org/real_property. Please note that the period for filing complaints

on the above assessment has passed.

For more information, call your assessor at 716/492-0961

Value Tax Purpose Full Value Estimate Value Exemption Exemption Tax Purpose Full Value Estimate

PROPERTY TAXES <u>Taxing Purpose</u>	<u>Total Tax Levy</u>	% Change From <u>Prior Year</u>	Taxable Assessed Value or Units	Rates per \$1000 or per Unit	Tax Amount
County Tax - 2014	974,852	6.0	103,700.00	8.311893	861.94
Medicaid	572,071	-1.1	103,700.00	4.877657	505.81
Town Tax - 2014	470,669	0.5	103,700.00	4.008312	415.66
Famersville Fire TOTAL	20,463	15.3	103,700.00	1.016363	105.40
If 65 or over, and this is your pri	mary residence, you may be				
eligible for a Sr. Citizen exempti	on. You must apply by 3/1.				

Property description(s): 35 06 03

PENALTY SCHEDULE	renaity/interest	Amount	<u> 1 otai Due</u>
Due By: 01/31/2014	0.00	1,888.81	1,888.81
02/28/2014	18.89	1,888.81	1,907.70
03/31/2014	37.78	1,888.81	1,926.59

TOTAL TAXES DUE

\$1,888.81

Apply For Third Party Notification By: 12/15/2014

1410 Cross Rd

CHECK BOX [] AND RETURN ENTIRE BILL FOR RECEIPT

2014 TOWN & COUNTY TAXES RECEIVER'S STUB Town of: Freedom 0.00 School: Yorkshire/pioneer

Pay By: 01/31/2014 02/28/2014

03/31/2014

1.888.81 18.89 1,888.81 37.78 1,888.81

1.888.81 1,907.70 1,926.59

000377 044200 14.003-1-27.9

Bank Code

Bill No.

TOTAL TAXES DUE

\$1,888.81

Farm East, LLC 890 McLean Rd Cortland, NY 13045

Property Address:



* For Fiscal Year 01/01/2014 to 12/31/2014

* Warrant Date 12/11/2013

Bill No. Sequence No.

000378

Roll Sect. 1

Page No.

342 1 of 1

MAKE CHECKS PAYABLE TO:

Freedom Tax Collector 1188 Eagle Street POB 89 Sandusky, NY 14133

716-492-0961 ext 1

TO PAY IN PERSON 1188 Eagle St Mon 9:00AM-1PM

Wed 1-4PM (Jan only)

Thurs 1-4PM (Jan only) & 6-9PM

Fri 9:00AM-1PM Sat 9:00AM - Noon

Farnham Charles M Farnham Judith 499 Adam St

Tonawanda, NY 14150

SWIS S/B/L ADDRESS & LEGAL DESCRIPTION & CK DIGIT

6.003-4-13 044200 Address: Beaver Ln Town of: Freedom

Yorkshire/pioneer School:

260 - Seasonal res

NYS Tax & Finance School District Code:

Parcel Acreage: 2.42

Account No. 0706

Bank Code

CNTY 19,991,024 **Estimated State Aid:**

49,500

100.00

49,500

TOWN 101,000

PROPERTY TAXPAYER'S BILL OF RIGHTS

The Total Assessed Value of this property is:

The Uniform Percentage of Value used to establish assessments in your municipality was: The assessor estimates the Full Market Value of this property as of July 1, 2012 was:

If you feel your assessment is too high, you have the right to seek a reduction in the future. For further information, please talk to your assessor or go to www.cattco.org/real_property. Please note that the period for filing complaints

on the above assessment has passed.

For more information, call your assessor at 716/492-0961

Value Tax Purpose Full Value Estimate Value Exemption Exemption Tax Purpose Full Value Estimate

PROPERTY TAXI	<u>ES</u>	Total Tax Levy	% Change From <u>Prior Year</u>	Taxable Assessed Value or Units	Rates per \$1000 or per Unit	Tax Amount
County Tax - 2014		974,852	6.0	49,500.00	8.311893	411.44
Medicaid		572,071	-1.1	49,500.00	4.877657	241.44
Town Tax - 2014		470,669	0.5	49,500.00	4.008312	198.41
Arcade Fire	TOTAL	51,819	8.6	49,500.00	.610259	30.21
If 65 or over, and this is your primary residence, you may be eligible for a Sr. Citizen exemption. You must apply by 3/1.						

Roger Abell Sub Div Lot 8 Property description(s): 32 06 03

PENALTY SCHEDULE	Penalty/Interest	Amount	Total Due
Due By: 01/31/2014	0.00	881.50	881.50
02/28/2014	8.82	881.50	890.32
03/31/2014	17.63	881.50	899.13

TOTAL TAXES DUE

\$881.50

Apply For Third Party Notification By: 12/15/2014

CHECK BOX [] AND RETURN ENTIRE BILL FOR RECEIPT

Bill No. 2014 TOWN & COUNTY TAXES 000378 RECEIVER'S STUB 044200 6.003-4-13 Town of: Freedom Pay By: 01/31/2014 **Bank Code** 0.00 881.50 881.50 School: Yorkshire/pioneer 02/28/2014 8.82 881.50 890.32 Property Address: TOTAL TAXES DUE Beaver Ln 03/31/2014 881.50 899.13 17.63 \$881.50

Farnham Charles M Farnham Judith 499 Adam St Tonawanda, NY 14150



* For Fiscal Year 01/01/2014 to 12/31/2014

* Warrant Date 12/11/2013

TO PAY IN PERSON

Sat 9:00AM - Noon

Bill No. Sequence No.

000379 343

Page No.

1 of 1

MAKE CHECKS PAYABLE TO:

Freedom Tax Collector 1188 Eagle Street POB 89 Sandusky, NY 14133

716-492-0961 ext 1

1188 Eagle St Mon 9:00AM-1PM Wed 1-4PM (Jan only) Thurs 1-4PM (Jan only) & 6-9PM Fri 9:00AM-1PM

Farnham Charles M Farnham Judith

499 Adam St Tonawanda, NY 14150

SWIS S/B/L ADDRESS & LEGAL DESCRIPTION & CK DIGIT

6.003-4-14 044200 Address: Beaver Ln Town of: Freedom

Yorkshire/pioneer School:

NYS Tax & Finance School District Code:

314 - Rural vac<10 Roll Sect. 1 2.13

Parcel Acreage:

Account No.

Bank Code

CNTY 19,991,024 **Estimated State Aid:** 9,900

100.00

9,900

TOWN 101,000

PROPERTY TAXPAYER'S BILL OF RIGHTS The Total Assessed Value of this property is:

The Uniform Percentage of Value used to establish assessments in your municipality was:

The assessor estimates the Full Market Value of this property as of July 1, 2012 was:

If you feel your assessment is too high, you have the right to seek a reduction in the future. For further information, please talk to your assessor or go to www.cattco.org/real_property. Please note that the period for filing complaints

on the above assessment has passed. Value Tax Purpose Full Value Estimate Value Exemption Exemption Tax Purpose Full Value Estimate

PROPERTY TAXE	<u>ES</u>		% Change From	Taxable Assessed Value or Units	Rates per \$1000	
Taxing Purpose		Total Tax Levy	Prior Year		or per Unit	Tax Amount
County Tax - 2014		974,852	6.0	9,900.00	8.311893	82.29
Medicaid		572,071	-1.1	9,900.00	4.877657	48.29
Town Tax - 2014		470,669	0.5	9,900.00	4.008312	39.68
Arcade Fire	TOTAL	51,819	8.6	9,900.00	.610259	6.04
If 65 or over, and thi	is is your prima	ry residence, you may be				
eligible for a Sr. Citizen exemption. You must apply by 3/1.						

Roger Abell Sub Div Lot 9 Property description(s): 32 06 03

For more information, call your assessor at 716/492-0961

PENALTY SCHEDUL	E <u>Penaity/Interest</u>	<u>Amount</u>	Total Due
Due By: 01/31/2014	0.00	176.30	176.30
02/28/2014	1.76	176.30	178.06
03/31/2014	3.53	176.30	179.83

TOTAL TAXES DUE

\$176.30

Apply For Third Party Notification By: 12/15/2014

CHECK BOX [] AND RETURN ENTIRE BILL FOR RECEIPT

Bill No. 000379 2014 TOWN & COUNTY TAXES RECEIVER'S STUB 044200 6.003-4-14 Town of: Freedom Pay By: 01/31/2014 **Bank Code** 0.00 176.30 176.30 School: Yorkshire/pioneer 02/28/2014 1.76 176.30 178.06 Property Address: TOTAL TAXES DUE Beaver Ln 03/31/2014 179.83 3.53 176.30 \$176.30

Farnham Charles M Farnham Judith 499 Adam St Tonawanda, NY 14150



* For Fiscal Year 01/01/2014 to 12/31/2014

* Warrant Date 12/11/2013

Bill No. Sequence No.

000380 344

Page No.

1 of 1

MAKE CHECKS PAYABLE TO:

Freedom Tax Collector 1188 Eagle Street POB 89 Sandusky, NY 14133

716-492-0961 ext 1

TO PAY IN PERSON

1188 Eagle St Mon 9:00AM-1PM Wed 1-4PM (Jan only)

Thurs 1-4PM (Jan only) & 6-9PM

Fri 9:00AM-1PM Sat 9:00AM - Noon

Farrell Thomas J Farrell Diane D 10 Dorita Dr Delevan, NY 14042

SWIS S/B/L ADDRESS & LEGAL DESCRIPTION & CK DIGIT

044200 14.019-1-2

Address: 10668 Crystal Lake Rd

Town of: Freedom

School: Yorkshire/pioneer

NYS Tax & Finance School District Code:

312 - Vac w/imprv Roll Sect. 1 **Parcel Dimensions:** 50.00 X 200.00

Account No.

8,200

8,200

100.00

Bank Code

Estimated State Aid:

CNTY 19,991,024

TOWN 101,000

PROPERTY TAXPAYER'S BILL OF RIGHTS

The Total Assessed Value of this property is:

The Uniform Percentage of Value used to establish assessments in your municipality was: The assessor estimates the Full Market Value of this property as of July 1, 2012 was:

If you feel your assessment is too high, you have the right to seek a reduction in the future. For further information, please talk to your assessor or go to www.cattco.org/real_property. Please note that the period for filing complaints

on the above assessment has passed.

For more information, call your assessor at 716/492-0961

Value Tax Purpose Full Value Estimate Value Exemption Exemption Tax Purpose Full Value Estimate

PROPERTY TAXES Taxing Purpose	Total Tax Levy	% Change From <u>Prior Year</u>	Taxable Assessed Value or Units	Rates per \$1000 or per Unit	Tax Amount	
County Tax - 2014	974,852	6.0	8,200.00	8.311893	68.16	
Medicaid	572,071	-1.1	8,200.00	4.877657	40.00	
Town Tax - 2014	470,669	0.5	8,200.00	4.008312	32.87	
Famersville Fire TOTAL	20,463	15.3	8,200.00	1.016363	8.33	
If 65 or over, and this is your primary residence, you may be						
eligible for a Sr. Citizen exemption. You must apply by 3/1.						

Property description(s): 19 06 03

Penalty/Interest	<u>Amount</u>	Total Due	
0.00	149.36	149.36	
1.49	149.36	150.85	
2.99	149.36	152.35	
	0.00 1.49	0.00 149.36 1.49 149.36	

TOTAL TAXES DUE

\$149.36

Apply For Third Party Notification By: 12/15/2014

CHECK BOX [] AND RETURN ENTIRE BILL FOR RECEIPT

Bill No. 2014 TOWN & COUNTY TAXES 000380 044200 RECEIVER'S STUB 14.019-1-2 Freedom Town of: Pay By: 01/31/2014 **Bank Code** 0.00 149.36 149.36 School: Yorkshire/pioneer 02/28/2014 1.49 149.36 150.85 Property Address: 10668 Crystal Lake Rd TOTAL TAXES DUE 03/31/2014 2.99 149.36 152.35 \$149.36

Farrell Thomas J Farrell Diane D 10 Dorita Dr Delevan, NY 14042



* For Fiscal Year 01/01/2014 to 12/31/2014

* Warrant Date 12/11/2013

Bill No. Sequence No.

000381 345

Page No. 1 of 1

MAKE CHECKS PAYABLE TO:

Freedom Tax Collector 1188 Eagle Street POB 89 Sandusky, NY 14133

716-492-0961 ext 1

TO PAY IN PERSON

1188 Eagle St Mon 9:00AM-1PM Wed 1-4PM (Jan only)

Thurs 1-4PM (Jan only) & 6-9PM

Fri 9:00AM-1PM Sat 9:00AM - Noon

Fassbinder Emilie 191 Royal Ave Buffalo, NY 14207

SWIS S/B/L ADDRESS & LEGAL DESCRIPTION & CK DIGIT

14.005-2-25 044200 Address: 11430 Rte 98 Town of: Freedom

Yorkshire/pioneer School:

NYS Tax & Finance School District Code:

61.500

100.00

61.500

210 - 1 Family Res Roll Sect. 1 **Parcel Dimensions:** 66.00 X 188.00

Estimated State Aid:

Account No.

Bank Code

CNTY 19,991,024

TOWN 101,000

PROPERTY TAXPAYER'S BILL OF RIGHTS

The Total Assessed Value of this property is:

For more information, call your assessor at 716/492-0961

The Uniform Percentage of Value used to establish assessments in your municipality was:

The assessor estimates the Full Market Value of this property as of July 1, 2012 was:

If you feel your assessment is too high, you have the right to seek a reduction in the future. For further information, please talk to your assessor or go to www.cattco.org/real_property. Please note that the period for filing complaints on the above assessment has passed.

Value Tax Purpose Full Value Estimate Value Exemption Exemption Tax Purpose Full Value Estimate

PROPERTY TAX	<u>ES</u>	m	% Change From	Taxable Assessed Value or Units	Rates per \$1000	
Taxing Purpose		Total Tax Levy	Prior Year		<u>or per Unit</u>	Tax Amount
County Tax - 2014		974,852	6.0	61,500.00	8.311893	511.18
Medicaid		572,071	-1.1	61,500.00	4.877657	299.98
Town Tax - 2014		470,669	0.5	61,500.00	4.008312	246.51
Arcade Fire	TOTAL	51,819	8.6	61,500.00	.610259	37.53
Light	TOTAL	2,500	0.0	61,500.00	.245637	15.11
If 65 or over, and the	nis is your prima	ry residence, you may be				
eligible for a Sr. Ci	tizen exemption.	You must apply by 3/1.				

Property description(s): 38 06 03

renaity/interest	Amount	Total Due
0.00	1,110.31	1,110.31
11.10	1,110.31	1,121.41
22.21	1,110.31	1,132.52
	0.00 11.10	11.10 1,110.31

TOTAL TAXES DUE

\$1,110.31

000381

\$1,110.31

14.005-2-25

Bill No.

044200

Apply For Third Party Notification By: 12/15/2014

CHECK BOX [] AND RETURN ENTIRE BILL FOR RECEIPT

2014 TOWN & COUNTY TAXES RECEIVER'S STUB Town of: Freedom Pay By: 01/31/2014 0.00 1.110.31 School: Yorkshire/pioneer Property Address: 11430 Rte 98

Bank Code 1.110.31 02/28/2014 11.10 1,110.31 1,121.41 TOTAL TAXES DUE 03/31/2014 22.21 1,110.31 1,132.52

Fassbinder Emilie 191 Royal Ave Buffalo, NY 14207



* For Fiscal Year 01/01/2014 to 12/31/2014

* Warrant Date 12/11/2013

Bill No. Sequence No.

000382

Page No.

346 1 of 1

MAKE CHECKS PAYABLE TO:

Freedom Tax Collector 1188 Eagle Street POB 89 Sandusky, NY 14133

716-492-0961 ext 1

TO PAY IN PERSON

1188 Eagle St Mon 9:00AM-1PM

Wed 1-4PM (Jan only)

Thurs 1-4PM (Jan only) & 6-9PM

Fri 9:00AM-1PM Sat 9:00AM - Noon

Fave-De LLC 6991 McElroy Rd Bliss, NY 14024

SWIS S/B/L ADDRESS & LEGAL DESCRIPTION & CK DIGIT

6.004-1-49.2 044200 Address: 849 Eagle St Town of: Freedom

School: Yorkshire/pioneer

NYS Tax & Finance School District Code:

113 - Cattle farm Roll Sect. 1

Parcel Acreage: 156.19

Account No. 0767

Bank Code

CNTY 19,991,024 **Estimated State Aid:**

170,100

100.00

170,100

TOWN 101,000

PROPERTY TAXPAYER'S BILL OF RIGHTS

The Total Assessed Value of this property is:

The Uniform Percentage of Value used to establish assessments in your municipality was: The assessor estimates the Full Market Value of this property as of July 1, 2012 was:

If you feel your assessment is too high, you have the right to seek a reduction in the future. For further information, please talk to your assessor or go to www.cattco.org/real_property. Please note that the period for filing complaints

on the above assessment has passed.

Value Tax Purpose Full Value Estimate Value Exemption Exemption Tax Purpose Full Value Estimate Ag Dist 97,097 CO/TOWN/SCH 97,097

PROPERTY TAXE	E <u>S</u>		% Change From	Taxable Assessed Value or Units	Rates per \$1000	
Taxing Purpose		Total Tax Levy	Prior Year		or per Unit	Tax Amount
County Tax - 2014		974,852	6.0	73,003.00	8.311893	606.79
Medicaid		572,071	-1.1	73,003.00	4.877657	356.08
Town Tax - 2014		470,669	0.5	73,003.00	4.008312	292.62
Arcade Fire	TOTAL	51,819	8.6	170,100.00	.610259	103.81
If 65 or over, and this is your primary residence, you may be						
eligible for a Sr. Citizen exemption. You must apply by 3/1.						

MAY BE SUBJECT TO PAYMENT UNDER AG DIST LAW UNTIL 2017

For more information, call your assessor at 716/492-0961

Property description(s): 23 06 03

ity/interest	Amount	Total Due	,
0.00	1,359.30	1,359.30	
13.59	1,359.30	1,372.89	
27.19	1,359.30	1,386.49	
	0.00 13.59	0.00 1,359.30 13.59 1,359.30	13.59 1,359.30 1,372.89

TOTAL TAXES DUE

\$1,359.30

Apply For Third Party Notification By: 12/15/2014

CHECK BOX [] AND RETURN ENTIRE BILL FOR RECEIPT

Bill No. 000382 2014 TOWN & COUNTY TAXES 044200 6.004-1-49.2 RECEIVER'S STUB Freedom Town of: Pay By: 01/31/2014 **Bank Code** 0.00 1.359.30 1,359.30 School: Yorkshire/pioneer 02/28/2014 13.59 1,359.30 1,372.89 Property Address: TOTAL TAXES DUE 849 Eagle St 03/31/2014 27.19 1,359.30 1,386.49 \$1,359.30

Faye-De LLC 6991 McElroy Rd Bliss, NY 14024



* For Fiscal Year 01/01/2014 to 12/31/2014

* Warrant Date 12/11/2013

Bill No. Sequence No.

000383

Page No.

347 1 of 1

MAKE CHECKS PAYABLE TO:

Freedom Tax Collector 1188 Eagle Street POB 89 Sandusky, NY 14133

716-492-0961 ext 1

TO PAY IN PERSON

1188 Eagle St Mon 9:00AM-1PM Wed 1-4PM (Jan only)

Thurs 1-4PM (Jan only) & 6-9PM

Fri 9:00AM-1PM Sat 9:00AM - Noon

Fave-De, LLC 6991 McElroy Rd Bliss, NY 14024

SWIS S/B/L ADDRESS & LEGAL DESCRIPTION & CK DIGIT

6.004-1-51.1 044200 Address: 849 Eagle St Town of: Freedom

School: Yorkshire/pioneer

NYS Tax & Finance School District Code:

227,000

100.00

112 - Dairy farm Roll Sect. 1

Parcel Acreage: 203.85 0060

Account No.

Bank Code

Estimated State Aid:

CNTY 19,991,024

TOWN 101,000

PROPERTY TAXPAYER'S BILL OF RIGHTS

The Total Assessed Value of this property is:

The Uniform Percentage of Value used to establish assessments in your municipality was:

The assessor estimates the Full Market Value of this property as of July 1, 2012 was: 227,000 If you feel your assessment is too high, you have the right to seek a reduction in the future. For further information, please talk to your assessor or go to www.cattco.org/real_property. Please note that the period for filing complaints

on the above assessment has passed.

Value Tax Purpose Full Value Estimate Value Exemption Exemption Tax Purpose Full Value Estimate Ag Dist 83,906 CO/TOWN/SCH 83,906

PROPERTY TAXE	E <u>S</u>		% Change From	Taxable Assessed Value or Units	Rates per \$1000	
Taxing Purpose		Total Tax Levy	Prior Year		or per Unit	Tax Amount
County Tax - 2014		974,852	6.0	143,094.00	8.311893	1,189.38
Medicaid		572,071	-1.1	143,094.00	4.877657	697.96
Town Tax - 2014		470,669	0.5	143,094.00	4.008312	573.57
Arcade Fire	TOTAL	51,819	8.6	227,000.00	.610259	138.53
If 65 or over, and the	is is your prima	ry residence, you may be				
eligible for a Sr. Citizen exemption. You must apply by 3/1.						

MAY BE SUBJECT TO PAYMENT UNDER AG DIST LAW UNTIL 2017

For more information, call your assessor at 716/492-0961

Property description(s): 23/24 06 03

Penalty/Interest	<u>Amount</u>	Total Due
0.00	2,599.44	2,599.44
25.99	2,599.44	2,625.43
51.99	2,599.44	2,651.43
	0.00 25.99	0.00 2,599.44 25.99 2,599.44

TOTAL TAXES DUE

\$2,599.44

Apply For Third Party Notification By: 12/15/2014

849 Eagle St

CHECK BOX [] AND RETURN ENTIRE BILL FOR RECEIPT

2014 TOWN & COUNTY TAXES RECEIVER'S STUB Freedom Yorkshire/pioneer

Pay By: 01/31/2014 0.00 2,599,44 2,599,44 02/28/2014 25.99 2,599.44 2,625.43 2.599.44 03/31/2014 51.99

Bank Code TOTAL TAXES DUE 2,651.43

Bill No.

\$2,599.44

044200 6.004-1-51.1

000383

Faye-De, LLC 6991 McElroy Rd Bliss, NY 14024

Property Address:

Town of:

School:



* For Fiscal Year 01/01/2014 to 12/31/2014

* Warrant Date 12/11/2013

Bill No. Sequence No.

000384

348

Page No. 1 of 1

MAKE CHECKS PAYABLE TO:

Freedom Tax Collector 1188 Eagle Street POB 89 Sandusky, NY 14133

716-492-0961 ext 1

TO PAY IN PERSON

1188 Eagle St Mon 9:00AM-1PM Wed 1-4PM (Jan only)

Thurs 1-4PM (Jan only) & 6-9PM

Fri 9:00AM-1PM Sat 9:00AM - Noon

Federal National Mortgage Asso 14221 Dallas Pkwy Ste 1000

Dallas, TX 75254

SWIS S/B/L ADDRESS & LEGAL DESCRIPTION & CK DIGIT

14.002-2-25 044200

Address: 363 Freedom Rd

Town of: Freedom

School: Yorkshire/pioneer

NYS Tax & Finance School District Code:

68,300

100.00

68,300

230 - 3 Family Res Roll Sect. 1

Parcel Dimensions: 132.00 X 82.00

Account No.

Bank Code

Estimated State Aid:

CNTY 19,991,024

TOWN 101,000

PROPERTY TAXPAYER'S BILL OF RIGHTS

The Total Assessed Value of this property is:

The Uniform Percentage of Value used to establish assessments in your municipality was: The assessor estimates the Full Market Value of this property as of July 1, 2012 was:

If you feel your assessment is too high, you have the right to seek a reduction in the future. For further information, please talk to your assessor or go to www.cattco.org/real_property. Please note that the period for filing complaints

on the above assessment has passed.

Exemption	Value	Tax Purpose	Full Value Estimate	Exemption	Value	Tax Purpose	Full Value Estimate
Exchiption	v aruc	Tux Turpose	I dii value Estillate	Excliption	v aruc	Tax Turpose	Tull value Estillate

PROPERTY TAX Taxing Purpose	<u>ES</u>	Total Tax Levy	% Change From Prior Year	Taxable Assessed Value or Units	Rates per \$1000 or per Unit	Tax Amount
Tuxing Turpose		Total Tax Devy	THOI TCUI		or per eme	Tux Amount
County Tax - 2014		974,852	6.0	68,300.00	8.311893	567.70
Medicaid		572,071	-1.1	68,300.00	4.877657	333.14
Town Tax - 2014		470,669	0.5	68,300.00	4.008312	273.77
Arcade Fire	TOTAL	51,819	8.6	68,300.00	.610259	41.68
If 65 or over, and the	nis is your prima	ry residence, you may be				
eligible for a Sr. Citizen exemption. You must apply by 3/1.						
For more information	on, call your ass	essor at 716/492-0961				

Property description(s): 13 06 03

PENALTY SCHEDULE	renaity/interest	Amount	10tal Due	
Due By: 01/31/2014	0.00	1,216.29	1,216.29	
02/28/2014	12.16	1,216.29	1,228.45	
03/31/2014	24.33	1,216.29	1,240.62	

TOTAL TAXES DUE

\$1,216.29

Apply For Third Party Notification By: 12/15/2014

CHECK BOX [] AND RETURN ENTIRE BILL FOR RECEIPT

Bill No. 000384 2014 TOWN & COUNTY TAXES 044200 RECEIVER'S STUB 14.002-2-25 Town of: Freedom Pay By: 01/31/2014 **Bank Code** 0.00 1,216,29 1,216,29 School: Yorkshire/pioneer 02/28/2014 12.16 1,216.29 1,228.45 Property Address: TOTAL TAXES DUE 363 Freedom Rd 03/31/2014 24.33 1,216.29 1,240.62 \$1,216.29

Federal National Mortgage Asso 14221 Dallas Pkwy Ste 1000 Dallas, TX 75254



* For Fiscal Year 01/01/2014 to 12/31/2014

* Warrant Date 12/11/2013

Bill No. Sequence No.

3.00

Page No.

000385

1 of 1

349

MAKE CHECKS PAYABLE TO:

Freedom Tax Collector 1188 Eagle Street POB 89 Sandusky, NY 14133

716-492-0961 ext 1

TO PAY IN PERSON

1188 Eagle St Mon 9:00AM-1PM Wed 1-4PM (Jan only)

Thurs 1-4PM (Jan only) & 6-9PM

Fri 9:00AM-1PM Sat 9:00AM - Noon

Federico Glen P Federico Ellen C PO Box 194 Sandusky, NY 14133

SWIS S/B/L ADDRESS & LEGAL DESCRIPTION & CK DIGIT

14.001-3-10.2 044200 Address: 11181 Fox Rd Town of: Freedom

Yorkshire/pioneer School:

NYS Tax & Finance School District Code:

87,000

100.00

87,000

210 - 1 Family Res Roll Sect. 1

Parcel Acreage: Account No.

Bank Code

Estimated State Aid:

CNTY 19,991,024

TOWN 101,000

PROPERTY TAXPAYER'S BILL OF RIGHTS

The Total Assessed Value of this property is:

The Uniform Percentage of Value used to establish assessments in your municipality was:

The assessor estimates the Full Market Value of this property as of July 1, 2012 was:

If you feel your assessment is too high, you have the right to seek a reduction in the future. For further information, please talk to your assessor or go to www.cattco.org/real_property. Please note that the period for filing complaints

on the above assessment has passed.

For more information, call your assessor at 716/492-0961

Value Tax Purpose Full Value Estimate Value Exemption Exemption Tax Purpose Full Value Estimate

PROPERTY TAX	<u>ES</u>		% Change From	Taxable Assessed Value or Units	Rates per \$1000	
Taxing Purpose		Total Tax Levy	Prior Year	Tunuse Tablessed Value of Chills	or per Unit	Tax Amount
County Tax - 2014		974,852	6.0	87,000.00	8.311893	723.13
Medicaid		572,071	-1.1	87,000.00	4.877657	424.36
Town Tax - 2014		470,669	0.5	87,000.00	4.008312	348.72
Arcade Fire	TOTAL	51,819	8.6	87,000.00	.610259	53.09
If 65 or over, and the	his is your prima	ry residence, you may be				
eligible for a Sr. Ci	tizen exemption.	You must apply by 3/1.				

Property description(s): 29/30 06 03

Penalty/Interest	Amount	<u> 1 otal Due</u>
0.00	1,549.30	1,549.30
15.49	1,549.30	1,564.79
30.99	1,549.30	1,580.29
	0.00 15.49	0.00 1,549.30 15.49 1,549.30

TOTAL TAXES DUE

\$1,549.30

000385

\$1,549.30

044200 14.001-3-10.2

TOTAL TAXES DUE

Apply For Third Party Notification By: 12/15/2014

CHECK BOX [] AND RETURN ENTIRE BILL FOR RECEIPT

Bill No. 2014 TOWN & COUNTY TAXES RECEIVER'S STUB Town of: Freedom Pay By: 01/31/2014 **Bank Code** 0.00 1,549.30 1,549.30 School: Yorkshire/pioneer 11181 Fox Rd Property Address:

02/28/2014 15.49 1,549.30 1,564.79 03/31/2014 30.99 1,549.30 1,580.29

Federico Glen P Federico Ellen C PO Box 194 Sandusky, NY 14133



* For Fiscal Year 01/01/2014 to 12/31/2014

* Warrant Date 12/11/2013

Bill No. Sequence No.

000386

Page No.

350 1 of 1

MAKE CHECKS PAYABLE TO:

Freedom Tax Collector 1188 Eagle Street POB 89 Sandusky, NY 14133

716-492-0961 ext 1

TO PAY IN PERSON

1188 Eagle St Mon 9:00AM-1PM

Wed 1-4PM (Jan only)

Thurs 1-4PM (Jan only) & 6-9PM

Fri 9:00AM-1PM Sat 9:00AM - Noon

Fehringer Paul A Fehringer Beverly 11511 Bixby Hill Rd Delevan, NY 14042

SWIS S/B/L ADDRESS & LEGAL DESCRIPTION & CK DIGIT

13.002-1-2.7 044200

Address: 11511 Bixby Hill Rd

Town of: Freedom

School: Yorkshire/pioneer

NYS Tax & Finance School District Code:

132,300

100.00

132,300

240 - Rural res Roll Sect. 1

Parcel Acreage: Account No. 1315

Bank Code

CNTY 19,991,024 **Estimated State Aid:**

11.80

TOWN 101,000

PROPERTY TAXPAYER'S BILL OF RIGHTS

The Total Assessed Value of this property is:

The Uniform Percentage of Value used to establish assessments in your municipality was: The assessor estimates the Full Market Value of this property as of July 1, 2012 was:

If you feel your assessment is too high, you have the right to seek a reduction in the future. For further information, please talk to your assessor or go to www.cattco.org/real_property. Please note that the period for filing complaints on the above assessment has passed.

Exemption	Value	Tax Purpose	Full Value Estimate	Exemption	Value	Tax Purpose	Full Value Estimate
Exchiption	v aruc	Tux Turpose	I dii value Estillate	Excliption	v aruc	Tax Turpose	Tull value Estillate

PROPERTY TAX	<u>ES</u>		% Change From	Taxable Assessed Value or Units	Rates per \$1000	
Taxing Purpose		Total Tax Levy	Prior Year		or per Unit	Tax Amount
County Tax - 2014		974,852	6.0	132,300.00	8.311893	1,099.66
Medicaid		572,071	-1.1	132,300.00	4.877657	645.31
Town Tax - 2014		470,669	0.5	132,300.00	4.008312	530.30
Delevan Fire	TOTAL	9,000	0.0	132,300.00	.386094	51.08
If 65 or over, and th	is is your prima	ry residence, you may be				
eligible for a Sr. Cit	izen exemption.	You must apply by 3/1.				
For more information	on, call your asso	essor at 716/492-0961				

Property description(s): 30 06 04

Penaity/Interest	Amount	<u> 1 otal Due</u>	T
0.00	2,326.35	2,326.35	T
23.26	2,326.35	2,349.61	
46.53	2,326.35	2,372.88	
	0.00 23.26	0.00 2,326.35 23.26 2,326.35	0.00 2,326.35 2,326.35 23.26 2,326.35 2,349.61

TOTAL TAXES DUE

\$2,326.35

Apply For Third Party Notification By: 12/15/2014

CHECK BOX [] AND RETURN ENTIRE BILL FOR RECEIPT

Bill No. 000386 2014 TOWN & COUNTY TAXES 044200 13.002-1-2.7 RECEIVER'S STUB Town of: Freedom Pay By: 01/31/2014 **Bank Code** 0.00 2,326,35 2,326,35 School: Yorkshire/pioneer 02/28/2014 23.26 2,326.35 2,349.61 Property Address: 11511 Bixby Hill Rd TOTAL TAXES DUE 03/31/2014 46.53 2,372.88 2.326.35 \$2,326.35

Fehringer Paul A Fehringer Beverly 11511 Bixby Hill Rd Delevan, NY 14042



* For Fiscal Year 01/01/2014 to 12/31/2014

* Warrant Date 12/11/2013

Bill No. Sequence No.

000387

351

Page No. 1 of 1

MAKE CHECKS PAYABLE TO:

Freedom Tax Collector 1188 Eagle Street POB 89 Sandusky, NY 14133

716-492-0961 ext 1

TO PAY IN PERSON

1188 Eagle St Mon 9:00AM-1PM Wed 1-4PM (Jan only)

Thurs 1-4PM (Jan only) & 6-9PM

Fri 9:00AM-1PM Sat 9:00AM - Noon

Feldman Norman Feldman Sherrilyn

11630 Brown School House Freedom, NY 14065

SWIS S/B/L ADDRESS & LEGAL DESCRIPTION & CK DIGIT

5.004-1-25 044200

11630 Brown School House Rd Address:

Town of: Freedom

School: Yorkshire/pioneer

Estimated State Aid:

NYS Tax & Finance School District Code:

97,600

97,600

210 - 1 Family Res Roll Sect. 1

Parcel Acreage: 2.73

Account No.

Bank Code

CNTY 19,991,024

TOWN 101,000

PROPERTY TAXPAYER'S BILL OF RIGHTS

The Total Assessed Value of this property is:

For more information, call your assessor at 716/492-0961

The Uniform Percentage of Value used to establish assessments in your municipality was:

100.00 The assessor estimates the Full Market Value of this property as of July 1, 2012 was:

If you feel your assessment is too high, you have the right to seek a reduction in the future. For further information, please talk to your assessor or go to www.cattco.org/real_property. Please note that the period for filing complaints on the above assessment has passed.

Value Tax Purpose Full Value Estimate Value Exemption Exemption Tax Purpose Full Value Estimate

PROPERTY TAX Taxing Purpose	<u>ES</u>	Total Tax Levy	% Change From <u>Prior Year</u>	Taxable Assessed Value or Units	Rates per \$1000 or per Unit	Tax Amount
County Tax - 2014		974,852	6.0	97,600.00	8.311893	811.24
Medicaid		572,071	-1.1	97,600.00	4.877657	476.06
Town Tax - 2014		470,669	0.5	97,600.00	4.008312	391.21
Arcade Fire	TOTAL	51,819	8.6	97,600.00	.610259	59.56
If 65 or over, and th	nis is your prima	ry residence, you may be				
eligible for a Sr. Cit	tizen exemption.	You must apply by 3/1.				

Property description(s): 15 06 04

Penaity/Interest	Amount	<u> 1 otal Due</u>
0.00	1,738.07	1,738.07
17.38	1,738.07	1,755.45
34.76	1,738.07	1,772.83
	0.00 17.38	0.00 1,738.07 17.38 1,738.07

TOTAL TAXES DUE

\$1,738.07

000387

5.004-1-25

044200

Apply For Third Party Notification By: 12/15/2014

CHECK BOX [] AND RETURN ENTIRE BILL FOR RECEIPT

Bill No. 2014 TOWN & COUNTY TAXES RECEIVER'S STUB Town of: Freedom Pay By: 01/31/2014 **Bank Code** 0.00 1,738.07 1.738.07 School: Yorkshire/pioneer Property Address:

02/28/2014 17.38 1,738.07 1,755.45 11630 Brown School House Rd TOTAL TAXES DUE 03/31/2014 34.76 1,738.07 1,772.83 \$1,738.07

Feldman Norman Feldman Sherrilyn 11630 Brown School House Freedom, NY 14065



* For Fiscal Year 01/01/2014 to 12/31/2014

* Warrant Date 12/11/2013

Bill No. Sequence No.

000388

352

Page No. 1 of 1

MAKE CHECKS PAYABLE TO:

Freedom Tax Collector 1188 Eagle Street POB 89 Sandusky, NY 14133

716-492-0961 ext 1

TO PAY IN PERSON

1188 Eagle St Mon 9:00AM-1PM Wed 1-4PM (Jan only)

Thurs 1-4PM (Jan only) & 6-9PM

Fri 9:00AM-1PM

Sat 9:00AM - Noon

Feldman Norman A Feldman Sherrilyn M

11630 Brown Schoolhouse Rd

Freedom, NY 14065

SWIS S/B/L ADDRESS & LEGAL DESCRIPTION & CK DIGIT

044200 5.004-1-26.2 Address: Green St Town of: Freedom

Yorkshire/pioneer School:

NYS Tax & Finance School District Code:

2,500

2,500

100.00

314 - Rural vac<10 Roll Sect. 1 **Parcel Dimensions:**

Account No.

51.00 X 400.00

Bank Code

Estimated State Aid:

CNTY 19,991,024

TOWN 101,000

PROPERTY TAXPAYER'S BILL OF RIGHTS

The Total Assessed Value of this property is:

The Uniform Percentage of Value used to establish assessments in your municipality was:

The assessor estimates the Full Market Value of this property as of July 1, 2012 was:

If you feel your assessment is too high, you have the right to seek a reduction in the future. For further information, please talk to your assessor or go to www.cattco.org/real_property. Please note that the period for filing complaints

on the above assessment has passed.

Exemption	Value	Tax Purpose	Full Value Estimate	Exemption	Value	Tax Purpose	Full Value Estimate
Exchiption	v aruc	Tux Turpose	I dii value Estillate	Excliption	v aruc	Tax Turpose	Tull value Estillate

PROPERTY TAX Taxing Purpose	ES	<u>Total Tax Levy</u>	% Change From <u>Prior Year</u>	Taxable Assessed Value or Units	Rates per \$1000 or per Unit	Tax Amount
County Tax - 2014		974,852	6.0	2,500.00	8.311893	20.78
Medicaid		572,071	-1.1	2,500.00	4.877657	12.19
Town Tax - 2014		470,669	0.5	2,500.00	4.008312	10.02
Arcade Fire	TOTAL	51,819	8.6	2,500.00	.610259	1.53
If 65 or over, and th	nis is your prima	ry residence, you may be				
eligible for a Sr. Citizen exemption. You must apply by 3/1.						
For more information	on, call your ass	essor at 716/492-0961				

PENALTY SCHEDULE	Penalty/Interest	Amount	Total Due	TOTAL TAYES DIE	¢11 50
Due By: 01/31/2014	0.00	44.52	44.52	TOTAL TAXES DUE	\$44.52
02/28/2014	0.45	44.52	44.97		
03/31/2014	0.89	44 52	45 41		

Apply For Third Party Notification By: 12/15/2014

CHECK BOX [] AND RETURN ENTIRE BILL FOR RECEIPT

		2014 TOWN & (XES		044200 5.004-1-20	
Town of:	Freedom	RECEIVER'S	8 81 UB			044200 5.004-1-20	3.2
School:	Yorkshire/pioneer	Pay By: 01/31/2014	0.00	44.52	44.52	Bank Code	
Property Address:	Green St	02/28/2014	0.45	44.52	44.97	TOTAL TAXES D	UE
1. 7	0.000.00	03/31/2014	0.89	44.52	45.41	\$44	

Feldman Norman A Feldman Sherrilvn M 11630 Brown Schoolhouse Rd Freedom, NY 14065



* For Fiscal Year 01/01/2014 to 12/31/2014

* Warrant Date 12/11/2013

Bill No. Sequence No.

11.20

000389 353

Page No. 1 of 1

MAKE CHECKS PAYABLE TO:

Freedom Tax Collector 1188 Eagle Street POB 89 Sandusky, NY 14133

716-492-0961 ext 1

TO PAY IN PERSON

1188 Eagle St Mon 9:00AM-1PM

Wed 1-4PM (Jan only)

Thurs 1-4PM (Jan only) & 6-9PM

Fri 9:00AM-1PM Sat 9:00AM - Noon

Felschow Mark H Felschow Patty A 11943 North Řd Freedom, NY 14065

SWIS S/B/L ADDRESS & LEGAL DESCRIPTION & CK DIGIT

6.004-1-4.19 044200 Address: 11943 North Rd

Town of: Freedom

School: Yorkshire/pioneer

NYS Tax & Finance School District Code:

122,000

100.00

240 - Rural res Roll Sect. 1

Parcel Acreage: Account No. 1255

Bank Code

Estimated State Aid:

CNTY 19,991,024

TOWN 101,000

PROPERTY TAXPAYER'S BILL OF RIGHTS

The Total Assessed Value of this property is:

The Uniform Percentage of Value used to establish assessments in your municipality was: The assessor estimates the Full Market Value of this property as of July 1, 2012 was:

122,000 If you feel your assessment is too high, you have the right to seek a reduction in the future. For further information, please talk to your assessor or go to www.cattco.org/real_property. Please note that the period for filing complaints

on the above assessment has passed.

Value Tax Purpose Full Value Estimate Value Exemption Exemption Tax Purpose Full Value Estimate

PROPERTY TAX Taxing Purpose	<u>ES</u>	Total Tax Levy	% Change From Prior Year	Taxable Assessed Value or Units	Rates per \$1000 or per Unit	Tax Amount
County Tax - 2014		974.852	6.0	122.000.00	8.311893	1,014.05
Medicaid		572,071	-1.1	122,000.00	4.877657	595.07
Town Tax - 2014		470,669	0.5	122,000.00	4.008312	489.01
Arcade Fire	TOTAL	51,819	8.6	122,000.00	.610259	74.45
If 65 or over, and the	his is your prima	ry residence, you may be				
eligible for a Sr. Ci	tizen exemption.	You must apply by 3/1.				

Property description(s): 16 06 03 L/p 949-736

For more information, call your assessor at 716/492-0961

Due
72.58
94.31
16.03

TOTAL TAXES DUE

\$2,172.58

Apply For Third Party Notification By: 12/15/2014

CHECK BOX [] AND RETURN ENTIRE BILL FOR RECEIPT

Bill No. 2014 TOWN & COUNTY TAXES 000389 044200 6.004-1-4.19 RECEIVER'S STUB Town of: Freedom Pay By: 01/31/2014 **Bank Code** 0.00 2.172.58 2.172.58 School: Yorkshire/pioneer 02/28/2014 21.73 2,172.58 2,194.31 Property Address: 11943 North Rd TOTAL TAXES DUE 03/31/2014 2,216.03 43.45 2.172.58 \$2,172.58

Felschow Mark H Felschow Patty A 11943 North Rd Freedom, NY 14065



* For Fiscal Year 01/01/2014 to 12/31/2014

* Warrant Date 12/11/2013

Bill No. Sequence No.

5.50

000390 354

Page No. 1 of 1

MAKE CHECKS PAYABLE TO:

Freedom Tax Collector 1188 Eagle Street POB 89 Sandusky, NY 14133

716-492-0961 ext 1

TO PAY IN PERSON

1188 Eagle St Mon 9:00AM-1PM Wed 1-4PM (Jan only)

Thurs 1-4PM (Jan only) & 6-9PM

Fri 9:00AM-1PM Sat 9:00AM - Noon

Felser Douglas W Felser Donna M 10602 Osmun Rd

Farmersville Station.NY 14060

SWIS S/B/L ADDRESS & LEGAL DESCRIPTION & CK DIGIT

14.004-1-22 044200

Address: 10602 Osmun Rd

Town of: Freedom

Yorkshire/pioneer School:

NYS Tax & Finance School District Code:

49,800

100.00

49,800

210 - 1 Family Res Roll Sect. 1

Parcel Acreage:

Estimated State Aid:

Account No.

Bank Code

CNTY 19,991,024

TOWN 101,000

PROPERTY TAXPAYER'S BILL OF RIGHTS

The Total Assessed Value of this property is:

The Uniform Percentage of Value used to establish assessments in your municipality was:

The assessor estimates the Full Market Value of this property as of July 1, 2012 was:

If you feel your assessment is too high, you have the right to seek a reduction in the future. For further information, please talk to your assessor or go to www.cattco.org/real_property. Please note that the period for filing complaints on the above assessment has passed.

Exemption	<u>Value</u> <u>Tax Purpose</u>	Full Value Estimate	<u>Exemption</u>	Value	Tax Purpose	Full Value Estimate
Vet C/t	3,000 COUNTY/TOW	'N 3,000				

PROPERTY TAXES <u>Taxing Purpose</u>		Total Tax Levy	% Change From <u>Prior Year</u>	Taxable Assessed Value or Units	Rates per \$1000 or per Unit	Tax Amount					
County Tax - 2014		974,852	6.0	46,800.00	8.311893	389.00					
Medicaid		572,071	-1.1	46,800.00	4.877657	228.27					
Town Tax - 2014		470,669	0.5	46,800.00	4.008312	187.59					
School Relevy						755.37					
Famersville Fire	TOTAL	20,463	15.3	49,800.00	1.016363	50.61					
If 65 or over, and this is your primary residence, you may be											
eligible for a Sr. Citizen	eligible for a Sr. Citizen exemption. You must apply by 3/1.										
For more information, c	all your assesso	r at 716/492-0961									

Property description(s): 11 06 03

PENALTY SCHEDULE	Penaity/Interest	<u>Amount</u>	<u> 1 otai Due</u>
Due By: 01/31/2014	0.00	1,610.84	1,610.84
02/28/2014	16.11	1,610.84	1,626.95
03/31/2014	32.22	1,610.84	1,643.06

TOTAL TAXES DUE

\$1,610.84

Apply For Third Party Notification By: 12/15/2014

CHECK BOX [] AND RETURN ENTIRE BILL FOR RECEIPT

Bill No. 000390 2014 TOWN & COUNTY TAXES 044200 RECEIVER'S STUB 14.004-1-22 Town of: Freedom Pay By: 01/31/2014 **Bank Code** 0.00 1.610.84 1,610.84 School: Yorkshire/pioneer 02/28/2014 16.11 1,610.84 1,626.95 Property Address: 10602 Osmun Rd TOTAL TAXES DUE 32.22 03/31/2014 1,610.84 1,643.06 \$1,610.84

Felser Douglas W Felser Donna M 10602 Osmun Rd Farmersville Station, NY 14060



* For Fiscal Year 01/01/2014 to 12/31/2014

* Warrant Date 12/11/2013

Bill No. Sequence No.

000391

Page No.

355 1 of 1

MAKE CHECKS PAYABLE TO:

Freedom Tax Collector 1188 Eagle Street POB 89 Sandusky, NY 14133

716-492-0961 ext 1

TO PAY IN PERSON

1188 Eagle St Mon 9:00AM-1PM Wed 1-4PM (Jan only)

Thurs 1-4PM (Jan only) & 6-9PM

Fri 9:00AM-1PM Sat 9:00AM - Noon

Feltz Wavne D

11214 Brown School House

Freedom, NY 14065

SWIS S/B/L ADDRESS & LEGAL DESCRIPTION & CK DIGIT

13.002-1-21.2 044200

Address: 11214 Brown School House Rd

Town of: Freedom

School: Yorkshire/pioneer

NYS Tax & Finance School District Code:

143,400

100.00

143,400

210 - 1 Family Res Roll Sect. 1

Parcel Acreage: 4.59

Account No.

Bank Code

CNTY 19,991,024 **Estimated State Aid:**

TOWN 101,000

PROPERTY TAXPAYER'S BILL OF RIGHTS

The Total Assessed Value of this property is:

The Uniform Percentage of Value used to establish assessments in your municipality was:

The assessor estimates the Full Market Value of this property as of July 1, 2012 was:

If you feel your assessment is too high, you have the right to seek a reduction in the future. For further information, please talk to your assessor or go to www.cattco.org/real_property. Please note that the period for filing complaints

on the above assessment has passed.

Exemption	Value	Tax Purpose	Full Value Estimate	Exemption	<u>Value</u>	Tax Purpose	Full Value Estimate

PROPERTY TAXES <u>Taxing Purpose</u>	Total Tax Levy	% Change From <u>Prior Year</u>	Taxable Assessed Value or Units	Rates per \$1000 or per Unit	Tax Amount
County Tax - 2014	974,852	6.0	143,400.00	8.311893	1,191.93
Medicaid	572,071	-1.1	143,400.00	4.877657	699.46
Town Tax - 2014	470,669	0.5	143,400.00	4.008312	574.79
School Relevy					1,727.08
Arcade Fire TOTAL	51,819	8.6	143,400.00	.610259	87.51
If 65 or over, and this is your p	rimary residence, you may be				

eligible for a Sr. Citizen exemption. You must apply by 3/1. For more information, call your assessor at 716/492-0961 Taxes from one or more prior levies remain due and owing as of

12/10/12. For payment information contact the County Treasurers

Office at 716/701-3296 or 716/938-2290.

CONTINUED FAILURE TO PAY ALL OF THE TAXES LEVIED AGAINST THE

PROPERTY WILL RESULT IN THE LOSS OF YOUR PROPERTY.

Property description(s): 13 06 04

PENALTY SCHEDULE	Penaity/Interest	Amount	<u> 1 otai Due</u>	TOTAL
Due By: 01/31/2014	0.00	4,280.77	4,280.77	TOTAL
02/28/2014	42.81	4,280.77	4,323.58	
03/31/2014	85.62	4,280.77	4,366.39	

L TAXES DUE

\$4,280.77

Apply For Third Party Notification By: 12/15/2014

11214 Brown School House Rd

CHECK BOX [] AND RETURN ENTIRE BILL FOR RECEIPT

2014 TOWN & COUNTY TAXES RECEIVER'S STUB

Pay By: 01/31/2014 0.00 4,280,77 4,280,77 02/28/2014 42.81 4,280.77 4,323.58 03/31/2014 4,280.77 4,366.39 85.62

Bank Code

Bill No.

TOTAL TAXES DUE \$4,280,77

044200 13.002-1-21.2

000391

** Prior Taxes Due **

Feltz Wayne D 11214 Brown School House Freedom, NY 14065

Freedom

Yorkshire/pioneer

Town of:

School:

Property Address:



* For Fiscal Year 01/01/2014 to 12/31/2014

* Warrant Date 12/11/2013

Bill No. Sequence No.

2.45

000393 356

Page No. 1 of 1

MAKE CHECKS PAYABLE TO:

Freedom Tax Collector 1188 Eagle Street POB 89 Sandusky, NY 14133

716-492-0961 ext 1

TO PAY IN PERSON

1188 Eagle St Mon 9:00AM-1PM

Wed 1-4PM (Jan only)

Thurs 1-4PM (Jan only) & 6-9PM

Fri 9:00AM-1PM Sat 9:00AM - Noon

Ferington Keith R Box 502

Arcade, NY 14009

SWIS S/B/L ADDRESS & LEGAL DESCRIPTION & CK DIGIT

6.003-3-11.5 044200

Address: 11664 Sparks Rd

Town of: Freedom

School: Yorkshire/pioneer

NYS Tax & Finance School District Code:

52,900

100.00

52,900

270 - Mfg housing Roll Sect. 1

Parcel Acreage:

Account No.

Bank Code

Estimated State Aid:

CNTY 19,991,024

TOWN 101,000

PROPERTY TAXPAYER'S BILL OF RIGHTS

The Total Assessed Value of this property is:

The Uniform Percentage of Value used to establish assessments in your municipality was:

The assessor estimates the Full Market Value of this property as of July 1, 2012 was:

If you feel your assessment is too high, you have the right to seek a reduction in the future. For further information, please talk to your assessor or go to www.cattco.org/real_property. Please note that the period for filing complaints on the above assessment has passed.

Value Tax Purpose Full Value Estimate Value Exemption Exemption Tax Purpose Full Value Estimate

PROPERTY TAX Taxing Purpose	<u>ES</u>	Total Tax Levy	% Change From Prior Year	Taxable Assessed Value or Units	Rates per \$1000 or per Unit	Tax Amount
					<u></u>	
County Tax - 2014		974,852	6.0	52,900.00	8.311893	439.70
Medicaid		572,071	-1.1	52,900.00	4.877657	258.03
Town Tax - 2014		470,669	0.5	52,900.00	4.008312	212.04
Arcade Fire	TOTAL	51,819	8.6	52,900.00	.610259	32.28
If 65 or over, and th	is is your prima	ry residence, you may be				
eligible for a Sr. Cit	izen exemption	You must apply by 3/1.				
For more information	on, call your ass	essor at 716/492-0961				

Property description(s): 39 06 03

PENALTY SCHEDULE Penalty/Interest Amount **Total Due** Due By: 01/31/2014 0.00 942.05 942.05 02/28/2014 9.42 942.05 951.47 03/31/2014 18.84 942.05 960.89

Ff 175.00

TOTAL TAXES DUE

\$942.05

Apply For Third Party Notification By: 12/15/2014

CHECK BOX [] AND RETURN ENTIRE BILL FOR RECEIPT

Bill No. 000393 2014 TOWN & COUNTY TAXES 044200 6.003-3-11.5 RECEIVER'S STUB Freedom Town of: Pay By: 01/31/2014 Bank Code 0.00 942.05 942.05 School: Yorkshire/pioneer 02/28/2014 9.42 942.05 951.47 Property Address: TOTAL TAXES DUE 11664 Sparks Rd 960.89 03/31/2014 18.84 942.05 \$942.05

Ferington Keith R Box 502

Arcade, NY 14009



* For Fiscal Year 01/01/2014 to 12/31/2014

* Warrant Date 12/11/2013

Bill No. Sequence No.

4.05

000394

Page No.

357 1 of 1

MAKE CHECKS PAYABLE TO:

Freedom Tax Collector 1188 Eagle Street POB 89 Sandusky, NY 14133

716-492-0961 ext 1

TO PAY IN PERSON

1188 Eagle St Mon 9:00AM-1PM

Wed 1-4PM (Jan only)

Thurs 1-4PM (Jan only) & 6-9PM

Fri 9:00AM-1PM

Sat 9:00AM - Noon

FF&S Gun Club

Attn: Gary Morgan Treas

1409 Eagle St PO Box 145

Sandusky, NY 14133

SWIS S/B/L ADDRESS & LEGAL DESCRIPTION & CK DIGIT

044200 14.001-3-6

Address: 11189 Rte 98 Town of: Freedom

School: Yorkshire/pioneer

NYS Tax & Finance School District Code:

51,200

100.00

534 - Social org. Roll Sect. 1

Parcel Acreage:

Account No.

Bank Code

Estimated State Aid:

CNTY 19,991,024

TOWN 101,000

PROPERTY TAXPAYER'S BILL OF RIGHTS

The Total Assessed Value of this property is:

The Uniform Percentage of Value used to establish assessments in your municipality was: The assessor estimates the Full Market Value of this property as of July 1, 2012 was:

51,200 If you feel your assessment is too high, you have the right to seek a reduction in the future. For further information, please talk to your assessor or go to www.cattco.org/real_property. Please note that the period for filing complaints

on the above assessment has passed.

Value Tax Purpose Full Value Estimate Value Exemption Exemption Tax Purpose Full Value Estimate

PROPERTY TAXES Taxing Purpose		Total Tax Levy	% Change From <u>Prior Year</u>	Taxable Assessed Value or Units	Rates per \$1000 or per Unit	Tax Amount
County Tax - 2014		974,852	6.0	51,200.00	8.311893	425.57
Medicaid		572,071	-1.1	51,200.00	4.877657	249.74
Town Tax - 2014		470,669	0.5	51,200.00	4.008312	205.23
Arcade Fire TO	OTAL	51,819	8.6	51,200.00	.610259	31.25
If 65 or over, and this is y	our primary	residence, you may be				

Property description(s): 29 06 03 Ff 870.00

eligible for a Sr. Citizen exemption. You must apply by 3/1. For more information, call your assessor at 716/492-0961

PENALTY SCHEDULE	Penalty/Interest	Amount	Total Due
Due By: 01/31/2014	0.00	911.79	911.79
02/28/2014	9.12	911.79	920.91
03/31/2014	18.24	911.79	930.03

TOTAL TAXES DUE

\$911.79

Apply For Third Party Notification By: 12/15/2014

CHECK BOX [] AND RETURN ENTIRE BILL FOR RECEIPT

Bill No. 2014 TOWN & COUNTY TAXES 000394 044200 RECEIVER'S STUB 14.001-3-6 Freedom Town of: Pay By: 01/31/2014 **Bank Code** 0.00 911.79 911.79 School: Yorkshire/pioneer 02/28/2014 9.12 911.79 920.91 Property Address: 11189 Rte 98 TOTAL TAXES DUE 03/31/2014 18.24 911.79 930.03 \$911.79

FF&S Gun Club Attn: Gary Morgan Treas 1409 Eagle St PO Box 145 Sandusky, NY 14133



* For Fiscal Year 01/01/2014 to 12/31/2014

* Warrant Date 12/11/2013

Bill No. Sequence No.

000396

Page No.

358 1 of 1

MAKE CHECKS PAYABLE TO:

Freedom Tax Collector 1188 Eagle Street POB 89 Sandusky, NY 14133

716-492-0961 ext 1

Ag Dist

TO PAY IN PERSON

1188 Eagle St Mon 9:00AM-1PM Wed 1-4PM (Jan only)

Thurs 1-4PM (Jan only) & 6-9PM

Fri 9:00AM-1PM Sat 9:00AM - Noon

Finch Thomas R 930 Elton Rd

Farmersville Station, NY 14060

SWIS S/B/L ADDRESS & LEGAL DESCRIPTION & CK DIGIT

14.003-1-11.1 044200

Address: 10448 Galen Hill Rd

Town of: Freedom

School: Yorkshire/pioneer

NYS Tax & Finance School District Code:

110,800

100.00

1.016363

105 - Vac farmland Roll Sect. 1

Parcel Acreage: 130.37

Account No. 0215

Estimated State Aid:

Bank Code

CNTY 19,991,024

TOWN 101,000

PROPERTY TAXPAYER'S BILL OF RIGHTS

The Total Assessed Value of this property is:

The Uniform Percentage of Value used to establish assessments in your municipality was:

41,050 CO/TOWN/SCH

The assessor estimates the Full Market Value of this property as of July 1, 2012 was:

110,800 If you feel your assessment is too high, you have the right to seek a reduction in the future. For further information, please talk to your assessor or go to www.cattco.org/real_property. Please note that the period for filing complaints

41,050

on the above assessment has passed. Full Value Estimate Value Exemption Value Tax Purpose Exemption Tax Purpose Full Value Estimate

15.3

PROPERTY TAXES Taxing Purpose	<u>Total Tax Levy</u>	% Change From <u>Prior Year</u>	Taxable Assessed Value or Units	Rates per \$1000 or per Unit	Tax Amount
County Tax - 2014	974,852	6.0	69,750.00	8.311893	579.75
Medicaid	572,071	-1.1	69,750.00	4.877657	340.22
Town Tax - 2014	470,669	0.5	69,750.00	4.008312	279.58

Famersville Fire TOTAL 20,463 If 65 or over, and this is your primary residence, you may be eligible for a Sr. Citizen exemption. You must apply by 3/1. For more information, call your assessor at 716/492-0961

MAY BE SUBJECT TO PAYMENT UNDER AG DIST LAW UNTIL 2017

Property description(s): 27/35 06 03

PENALTY SCHEDULE	Penalty/Interest	Amount	Total Due
Due By: 01/31/2014	0.00	1,312.16	1,312.16
02/28/2014	13.12	1,312.16	1,325.28
03/31/2014	26.24	1,312.16	1,338.40

TOTAL TAXES DUE

110,800.00

\$1,312.16

112.61

Apply For Third Party Notification By: 12/15/2014

1,325.28

1,338.40

CHECK BOX [] AND RETURN ENTIRE BILL FOR RECEIPT

2014 TOWN & COUNTY TAXES RECEIVER'S STUB

Pay By: 01/31/2014 0.00 02/28/2014

03/31/2014

1.312.16 13.12 1,312.16 26.24 1,312.16 Bill No. 044200 14.003-1-11.1

000396

Bank Code 1.312.16

> TOTAL TAXES DUE \$1,312.16

Finch Thomas R 930 Elton Rd

Property Address:

Town of:

School:

Farmersville Station.NY 14060

Freedom

Yorkshire/pioneer

10448 Galen Hill Rd



* For Fiscal Year 01/01/2014 to 12/31/2014

* Warrant Date 12/11/2013

Bill No. Sequence No.

000397 359

Page No.

1 of 1

MAKE CHECKS PAYABLE TO:

Freedom Tax Collector 1188 Eagle Street POB 89 Sandusky, NY 14133

716-492-0961 ext 1

TO PAY IN PERSON

1188 Eagle St Mon 9:00AM-1PM Wed 1-4PM (Jan only)

Thurs 1-4PM (Jan only) & 6-9PM

Fri 9:00AM-1PM Sat 9:00AM - Noon

Finch Thomas R 930 Elton Rd

Farmersville Station, NY 14060

SWIS S/B/L ADDRESS & LEGAL DESCRIPTION & CK DIGIT

23.001-1-11 044200

Address: 10048 Galen Hill Rd

Town of: Freedom Cuba-Rush Cent School:

NYS Tax & Finance School District Code:

162,100

100.00

162,100

112 - Dairy farm Roll Sect. 1

Parcel Acreage: 109.65

Account No. 0214

Estimated State Aid:

Bank Code

CNTY 19,991,024

TOWN 101,000

PROPERTY TAXPAYER'S BILL OF RIGHTS

The Total Assessed Value of this property is:

The Uniform Percentage of Value used to establish assessments in your municipality was: The assessor estimates the Full Market Value of this property as of July 1, 2012 was:

If you feel your assessment is too high, you have the right to seek a reduction in the future. For further information, please talk to your assessor or go to www.cattco.org/real_property. Please note that the period for filing complaints on the above assessment has passed.

Value Tax Purpose Full Value Estimate Value Exemption Exemption Tax Purpose Full Value Estimate Ag Dist 63,365 CO/TOWN/SCH 63,365

PROPERTY TAXE Taxing Purpose	<u>SS</u>	Total Tax Levy	% Change From Prior Year	Taxable Assessed Value or Units	Rates per \$1000 or per Unit	Tax Amount
Turing Turpose		Total Tax Devy	THOI ICUI		or per eme	Tux Timount
County Tax - 2014		974,852	6.0	98,735.00	8.311893	820.67
Medicaid		572,071	-1.1	98,735.00	4.877657	481.60
Town Tax - 2014		470,669	0.5	98,735.00	4.008312	395.76
Famersville Fire	TOTAL	20,463	15.3	162,100.00	1.016363	164.75
If 65 or over, and thi	s is your prima	ry residence, you may be				

eligible for a Sr. Citizen exemption. You must apply by 3/1. For more information, call your assessor at 716/492-0961

MAY BE SUBJECT TO PAYMENT UNDER AG DIST LAW UNTIL 2017

Property description(s): 25 06 03

PENALTY	SCHEDULE	Penalty/Interest	Amount	Total Due
Due By: 0	1/31/2014	0.00	1,862.78	1,862.78
0	2/28/2014	18.63	1,862.78	1,881.41
0	3/31/2014	37.26	1,862.78	1,900.04

TOTAL TAXES DUE

\$1,862.78

Apply For Third Party Notification By: 12/15/2014

Cuba-Rush Cent

10048 Galen Hill Rd

CHECK BOX [] AND RETURN ENTIRE BILL FOR RECEIPT

2014 TOWN & COUNTY TAXES RECEIVER'S STUB Freedom

Pay By: 01/31/2014 0.00 1.862.78 02/28/2014 18.63 1,862.78 03/31/2014

1.862.78 1,881.41 37.26 1,862.78 1,900.04

044200 23.001-1-11 **Bank Code**

Bill No.

TOTAL TAXES DUE

\$1,862.78

000397

Finch Thomas R 930 Elton Rd

Property Address:

Town of:

School:

Farmersville Station.NY 14060



* For Fiscal Year 01/01/2014 to 12/31/2014

* Warrant Date 12/11/2013

Bill No. Sequence No.

1.03

000398

Page No.

360 1 of 1

MAKE CHECKS PAYABLE TO:

Freedom Tax Collector 1188 Eagle Street POB 89 Sandusky, NY 14133

716-492-0961 ext 1

TO PAY IN PERSON

1188 Eagle St Mon 9:00AM-1PM

Wed 1-4PM (Jan only)

Thurs 1-4PM (Jan only) & 6-9PM

Fri 9:00AM-1PM Sat 9:00AM - Noon

Fish Larry PO Box 33 Freedom, NY 14065

SWIS S/B/L ADDRESS & LEGAL DESCRIPTION & CK DIGIT

14.002-3-15 044200

Address: 729 Freedom Rd

Town of: Freedom

School: Yorkshire/pioneer

NYS Tax & Finance School District Code:

91,500

100.00

91,500

210 - 1 Family Res Roll Sect. 1

Parcel Acreage: Account No.

Bank Code

Estimated State Aid:

CNTY 19,991,024

TOWN 101,000

PROPERTY TAXPAYER'S BILL OF RIGHTS

The Total Assessed Value of this property is:

For more information, call your assessor at 716/492-0961

The Uniform Percentage of Value used to establish assessments in your municipality was:

The assessor estimates the Full Market Value of this property as of July 1, 2012 was:

If you feel your assessment is too high, you have the right to seek a reduction in the future. For further information, please talk to your assessor or go to www.cattco.org/real_property. Please note that the period for filing complaints on the above assessment has passed.

Exemption	<u>Value Tax Purpose Full Value Estimate</u>	Exemption	<u>Value Tax Purpose</u> <u>Full Value Estimate</u>
Wvet C/t	12,000 COUNTY/TOWN 12,000	Wvet C/t	12,000 COUNTY/TOWN 12,000
Dyet C/t	40,000, COUNTY/TOWN 40,000		

PROPERTY TAXES Taxing Purpose	Total Tax Levy	% Change From <u>Prior Year</u>	Taxable Assessed Value or Units	Rates per \$1000 or per Unit	Tax Amount
County Tax - 2014	974,852	6.0	27,500.00	8.311893	228.58
Medicaid	572,071	-1.1	27,500.00	4.877657	134.14
Town Tax - 2014	470,669	0.5	27,500.00	4.008312	110.23
Arcade Fire TOTAL	51,819	8.6	91,500.00	.610259	55.84
If 65 or over, and this is your primary residence, you may be					
eligible for a Sr. Citizen exemption	. You must apply by 3/1.				

Property description(s): 21 06 03

Penaity/Interest	<u>Amount</u>	<u> 1 otai Due</u>
0.00	528.79	528.79
5.29	528.79	534.08
10.58	528.79	539.37
	0.00 5.29	0.00 528.79 5.29 528.79

TOTAL TAXES DUE

\$528.79

Apply For Third Party Notification By: 12/15/2014



CHECK BOX [] AND RETURN ENTIRE BILL FOR RECEIPT

Bill No. 000398 2014 TOWN & COUNTY TAXES 044200 14.002-3-15 RECEIVER'S STUB Town of: Freedom Pay By: 01/31/2014 **Bank Code** 0.00 528.79 528.79 School: Yorkshire/pioneer 02/28/2014 5.29 528.79 534.08 Property Address: 729 Freedom Rd TOTAL TAXES DUE 03/31/2014 539.37 10.58 528.79 \$528.79

Fish Larry PO Box 33 Freedom, NY 14065



* For Fiscal Year 01/01/2014 to 12/31/2014

* Warrant Date 12/11/2013

Bill No. Sequence No. Page No.

000399 361

1 of 1

MAKE CHECKS PAYABLE TO:

Freedom Tax Collector 1188 Eagle Street POB 89 Sandusky, NY 14133

716-492-0961 ext 1

TO PAY IN PERSON 1188 Eagle St Mon 9:00AM-1PM

Wed 1-4PM (Jan only)

Thurs 1-4PM (Jan only) & 6-9PM

Fri 9:00AM-1PM Sat 9:00AM - Noon

Fish Larry Jr

11481 Mutton Hollow Rd Arcade, NY 14009

SWIS S/B/L ADDRESS & LEGAL DESCRIPTION & CK DIGIT

14.005-1-58 044200

Address: 11481 Mutton Hollow Rd

Town of: Freedom

School: Yorkshire/pioneer

NYS Tax & Finance School District Code:

15,700

100.00

270 - Mfg housing Roll Sect. 1

Parcel Dimensions: 160.60 X 200.00

Account No.

Bank Code

Estimated State Aid:

CNTY 19,991,024

TOWN 101,000

PROPERTY TAXPAYER'S BILL OF RIGHTS

The Total Assessed Value of this property is:

For more information, call your assessor at 716/492-0961

The Uniform Percentage of Value used to establish assessments in your municipality was:

The assessor estimates the Full Market Value of this property as of July 1, 2012 was: 15,700 If you feel your assessment is too high, you have the right to seek a reduction in the future. For further information,

please talk to your assessor or go to www.cattco.org/real_property. Please note that the period for filing complaints on the above assessment has passed.

Exemption	<u>Value</u>	Tax Purpose	Full Value Estimate	Exemption	Value	Tax Purpose	Full Value Estimate
------------------	--------------	-------------	---------------------	------------------	-------	-------------	---------------------

PROPERTY TAX	KES		% Change From	Taxable Assessed Value or Units	Rates per \$1000	
Taxing Purpose		Total Tax Levy	<u>Prior Year</u>		<u>or per Unit</u>	Tax Amount
County Tax - 2014	1	974,852	6.0	15,700.00	8.311893	130.50
Medicaid		572,071	-1.1	15,700.00	4.877657	76.58
Town Tax - 2014		470,669	0.5	15,700.00	4.008312	62.93
Arcade Fire	TOTAL	51,819	8.6	15,700.00	.610259	9.58
Light	TOTAL	2,500	0.0	15,700.00	.245637	3.86
If 65 or over, and	his is your prima	ry residence, you may be				
eligible for a Sr. C	itizen exemption.	You must apply by 3/1.				

Property description(s): 38 06 03

PENALTY SCHEDULE	Penaity/Interest	<u>Amount</u>	Total Due
Due By: 01/31/2014	0.00	283.45	283.45
02/28/2014	2.83	283.45	286.28
03/31/2014	5.67	283.45	289.12

TOTAL TAXES DUE

\$283.45

Apply For Third Party Notification By: 12/15/2014

CHECK BOX [] AND RETURN ENTIRE BILL FOR RECEIPT

Bill No. 000399 2014 TOWN & COUNTY TAXES 044200 14.005-1-58 RECEIVER'S STUB Freedom Town of: Pay By: 01/31/2014 Bank Code 0.00 283.45 283.45 School: Yorkshire/pioneer 02/28/2014 2.83 283.45 286.28 Property Address: 11481 Mutton Hollow Rd TOTAL TAXES DUE 03/31/2014 283.45 289.12 5.67 \$283.45

Fish Larry Jr

11481 Mutton Hollow Rd Arcade, NY 14009



* For Fiscal Year 01/01/2014 to 12/31/2014

* Warrant Date 12/11/2013

Bill No. Sequence No.

000400

Page No.

362 1 of 1

MAKE CHECKS PAYABLE TO:

Freedom Tax Collector 1188 Eagle Street POB 89 Sandusky, NY 14133

716-492-0961 ext 1

TO PAY IN PERSON

1188 Eagle St Mon 9:00AM-1PM Wed 1-4PM (Jan only)

Thurs 1-4PM (Jan only) & 6-9PM

Fri 9:00AM-1PM Sat 9:00AM - Noon

Fiske Gary P Fiske Cindy L 10674 Osmun Rd

Farmersville Station.NY 14060

SWIS S/B/L ADDRESS & LEGAL DESCRIPTION & CK DIGIT

14.004-1-21.7 044200 Address: 10674 Osmun Rd

Town of: Freedom

Yorkshire/pioneer School:

NYS Tax & Finance School District Code:

270 - Mfg housing Roll Sect. 1 **Parcel Dimensions:** 165.00 X 240.00

Account No.

Bank Code

CNTY 19,991,024 **Estimated State Aid:**

19,900

100.00

19,900

TOWN 101,000

PROPERTY TAXPAYER'S BILL OF RIGHTS

The Total Assessed Value of this property is:

The Uniform Percentage of Value used to establish assessments in your municipality was: The assessor estimates the Full Market Value of this property as of July 1, 2012 was:

If you feel your assessment is too high, you have the right to seek a reduction in the future. For further information, please talk to your assessor or go to www.cattco.org/real_property. Please note that the period for filing complaints

on the above assessment has passed.

Exemption	<u>Value Tax Purpose Full Value Estimate</u>	Exemption Value	<u>Tax Purpose</u> <u>Full Value Estimate</u>
Cvet C/t	4,975 COUNTY/TOWN 4,975	Dvet C/t 9,99	50 COUNTY/TOWN 9,950

PROPERTY TAXES			% Change From	Taxable Assessed Value or Units	Rates per \$1000	
Taxing Purpose		Total Tax Levy	Prior Year		or per Unit	Tax Amount
County Tax - 2014		974,852	6.0	4,975.00	8.311893	41.35
Medicaid		572,071	-1.1	4,975.00	4.877657	24.27
Town Tax - 2014		470,669	0.5	4,975.00	4.008312	19.94
Famersville Fire	TOTAL	20,463	15.3	19,900.00	1.016363	20.23
If 65 or over, and this is your primary residence, you may be						
eligible for a Sr. Citizen exemption. You must apply by 3/1.						
For more information, call your assessor at 716/492-0961						

Property description(s): 11 06 03

PENALTY SCHEDULE	Penalty/Interest	<u>Amount</u>	Total Due
Due By: 01/31/2014	0.00	105.79	105.79
02/28/2014	1.06	105.79	106.85
03/31/2014	2.12	105.79	107.91

TOTAL TAXES DUE

\$105.79

Apply For Third Party Notification By: 12/15/2014

CHECK BOX [] AND RETURN ENTIRE BILL FOR RECEIPT

Bill No. 000400 2014 TOWN & COUNTY TAXES 044200 14.004-1-21.7 RECEIVER'S STUB Town of: Freedom Pay By: 01/31/2014 **Bank Code** 0.00 105.79 105.79 School: Yorkshire/pioneer 02/28/2014 1.06 105.79 106.85 Property Address: 10674 Osmun Rd TOTAL TAXES DUE 03/31/2014 105.79 107.91 2.12 \$105.79

Fiske Gary P Fiske Cindy L 10674 Osmun Rd Farmersville Station, NY 14060



* For Fiscal Year 01/01/2014 to 12/31/2014

* Warrant Date 12/11/2013

Bill No. Sequence No.

6.80

Page No.

000404

1 of 1

363

MAKE CHECKS PAYABLE TO:

Freedom Tax Collector 1188 Eagle Street POB 89 Sandusky, NY 14133

716-492-0961 ext 1

TO PAY IN PERSON

1188 Eagle St Mon 9:00AM-1PM

Wed 1-4PM (Jan only)

Thurs 1-4PM (Jan only) & 6-9PM

Fri 9:00AM-1PM Sat 9:00AM - Noon

Fox Karen Louise 11509 North Rd Freedom, NY 14065

SWIS S/B/L ADDRESS & LEGAL DESCRIPTION & CK DIGIT

14.002-1-2.3 044200 Address: 11509 North Rd Town of: Freedom

Yorkshire/pioneer School:

NYS Tax & Finance School District Code:

126,400

100.00

126,400

210 - 1 Family Res Roll Sect. 1

Parcel Acreage: Account No.

Bank Code

Estimated State Aid:

CNTY 19,991,024

TOWN 101,000

PROPERTY TAXPAYER'S BILL OF RIGHTS

The Total Assessed Value of this property is:

The Uniform Percentage of Value used to establish assessments in your municipality was:

The assessor estimates the Full Market Value of this property as of July 1, 2012 was:

If you feel your assessment is too high, you have the right to seek a reduction in the future. For further information,

please talk to your assessor or go to www.cattco.org/real_property. Please note that the period for filing complaints on the above assessment has passed.

Value Tax Purpose Full Value Estimate Value Exemption Exemption Tax Purpose Full Value Estimate

PROPERTY TAX	<u>ES</u>	T-4-1 T I	% Change From	Taxable Assessed Value or Units	Rates per \$1000	T A
Taxing Purpose		Total Tax Levy	Prior Year		or per Unit	Tax Amount
County Tax - 2014		974,852	6.0	126,400.00	8.311893	1,050.62
Medicaid		572,071	-1.1	126,400.00	4.877657	616.54
Town Tax - 2014		470,669	0.5	126,400.00	4.008312	506.65
Arcade Fire	TOTAL	51,819	8.6	126,400.00	.610259	77.14
If 65 or over, and this is your primary residence, you may be						
eligible for a Sr. Citizen exemption. You must apply by 3/1.						
For more information, call your assessor at 716/492-0961						

Property description(s): 14 06 03

renaity/interest	Amount	1 otal Due
0.00	2,250.95	2,250.95
22.51	2,250.95	2,273.46
45.02	2,250.95	2,295.97
	0.00 22.51	0.00 2,250.95 22.51 2,250.95

TOTAL TAXES DUE

\$2,250.95

000404

\$2,250.95

044200 14.002-1-2.3

TOTAL TAXES DUE

Bill No.

Bank Code

Apply For Third Party Notification By: 12/15/2014

11509 North Rd

2,295.97

CHECK BOX [] AND RETURN ENTIRE BILL FOR RECEIPT

2014 TOWN & COUNTY TAXES RECEIVER'S STUB Town of: Freedom School: Yorkshire/pioneer

Pay By: 01/31/2014 0.00 2,250,95 2,250,95 02/28/2014 22.51 2,250.95 2,273.46

45.02

03/31/2014

Fox Karen Louise 11509 North Rd Freedom, NY 14065

Property Address:

2,250.95

* For Fiscal Year 01/01/2014 to 12/31/2014

* Warrant Date 12/11/2013

Bill No. Sequence No.

000405 364

Page No. 1 of 1

MAKE CHECKS PAYABLE TO:

Freedom Tax Collector 1188 Eagle Street POB 89 Sandusky, NY 14133

716-492-0961 ext 1

TO PAY IN PERSON

1188 Eagle St Mon 9:00AM-1PM

Wed 1-4PM (Jan only)

Thurs 1-4PM (Jan only) & 6-9PM

Fri 9:00AM-1PM Sat 9:00AM - Noon

Fox Nathanael Z Fox Lori S 1019 Eagle St Arcade, NY 14009 SWIS S/B/L ADDRESS & LEGAL DESCRIPTION & CK DIGIT

044200 6.003-5-10 Address: 1019 Eagle St Town of: Freedom

School: Yorkshire/pioneer

NYS Tax & Finance School District Code:

133,700

100.00

133,700

283 - Res w/Comuse Roll Sect. 1 **Parcel Dimensions:** 465.00 X 0.00

Account No. 0124

Bank Code

CNTY 19,991,024 **Estimated State Aid:**

TOWN 101,000

PROPERTY TAXPAYER'S BILL OF RIGHTS

The Total Assessed Value of this property is:

The Uniform Percentage of Value used to establish assessments in your municipality was:

The assessor estimates the Full Market Value of this property as of July 1, 2012 was:

If you feel your assessment is too high, you have the right to seek a reduction in the future. For further information, please talk to your assessor or go to www.cattco.org/real_property. Please note that the period for filing complaints on the above assessment has passed.

For more information, call your assessor at 716/492-0961

Exemption	<u>Value Tax Purpose Full Value Estimate</u>	Exemption	<u>Value</u> <u>Tax Purpose</u>	Full Value Estimate
Cvet C/t	20,000 COUNTY/TOWN 20,000	Aged C/t/s	56,850 COUNTY	56,850
Aged C/t/s	56,850 TOWN 56,850			

PROPERTY TAX Taxing Purpose	ŒS	Total Tax Levy	% Change From <u>Prior Year</u>	Taxable Assessed Value or Units	Rates per \$1000 or per Unit	Tax Amount
County Tax - 2014		974,852	6.0	56,850.00	8.311893	472.53
Medicaid		572,071	-1.1	56,850.00	4.877657	277.29
Town Tax - 2014		470,669	0.5	56,850.00	4.008312	227.87
Arcade Fire	TOTAL	51,819	8.6	133,700.00	.610259	81.59
If 65 or over, and the	his is your prima	ry residence, you may be				
eligible for a Sr. Ci	tizen exemption.	You must apply by 3/1.				

Property description(s): 31 06 03

Penaity/Interest	<u>Amount</u>	<u> 1 otai Due</u>
0.00	1,059.28	1,059.28
10.59	1,059.28	1,069.87
21.19	1,059.28	1,080.47
	0.00 10.59	0.00 1,059.28 10.59 1,059.28

TOTAL TAXES DUE

\$1,059.28

Apply For Third Party Notification By: 12/15/2014

CHECK BOX [] AND RETURN ENTIRE BILL FOR RECEIPT

Bill No. 000405 2014 TOWN & COUNTY TAXES RECEIVER'S STUB 044200 6.003-5-10 Town of: Freedom Pay By: 01/31/2014 **Bank Code** 0.00 1.059.28 1.059.28 School: Yorkshire/pioneer 02/28/2014 10.59 1,059.28 1,069.87 Property Address: TOTAL TAXES DUE 1019 Eagle St 03/31/2014 1,059.28 1,080.47 21.19 \$1,059.28

Fox Nathanael Z Fox Lori S 1019 Eagle St Arcade, NY 14009



* For Fiscal Year 01/01/2014 to 12/31/2014

* Warrant Date 12/11/2013

Bill No. Sequence No.

50.00

Page No.

000407

365 1 of 1

MAKE CHECKS PAYABLE TO:

Freedom Tax Collector 1188 Eagle Street POB 89 Sandusky, NY 14133

716-492-0961 ext 1

TO PAY IN PERSON

1188 Eagle St Mon 9:00AM-1PM

Wed 1-4PM (Jan only)

Thurs 1-4PM (Jan only) & 6-9PM

Fri 9:00AM-1PM Sat 9:00AM - Noon

Franco Christopher Franco Tameeka 1098 Woodstock Ave Tonawanda, NY 14150

SWIS S/B/L ADDRESS & LEGAL DESCRIPTION & CK DIGIT

23.002-2-10.1 044200 Address: 122 Rte 243 Town of: Freedom Cuba-Rush Cent School:

NYS Tax & Finance School District Code:

48,900

100.00

48,900

312 - Vac w/imprv Roll Sect. 1

Parcel Acreage: Account No.

Bank Code

Estimated State Aid:

CNTY 19,991,024

TOWN 101,000

PROPERTY TAXPAYER'S BILL OF RIGHTS

The Total Assessed Value of this property is:

The Uniform Percentage of Value used to establish assessments in your municipality was: The assessor estimates the Full Market Value of this property as of July 1, 2012 was:

If you feel your assessment is too high, you have the right to seek a reduction in the future. For further information, please talk to your assessor or go to www.cattco.org/real_property. Please note that the period for filing complaints

on the above assessment has passed.

Exemption	Value Tax Purpose	Full Value Estimate	Exemption	Value	Tax Purpose	Full Value Estimate

PROPERTY TAXES Taxing Purpose	<u>Total Tax Levy</u>	% Change From <u>Prior Year</u>	Taxable Assessed Value or Units	Rates per \$1000 or per Unit	Tax Amount	
County Tax - 2014	974,852	6.0	48,900.00	8.311893	406.45	
Medicaid	572,071	-1.1	48,900.00	4.877657	238.52	
Town Tax - 2014	470,669	0.5	48,900.00	4.008312	196.01	
Famersville Fire TOTA	L 20,463	15.3	48,900.00	1.016363	49.70	
If 65 or over, and this is your primary residence, you may be						
eligible for a Sr. Citizen exemption. You must apply by 3/1.						
For more information, call you	ır assessor at 716/492-0961					

Property description(s): 01 06 03

PENALTY SCHEDULE	Penalty/Interest	Amount	Total Due
Due By: 01/31/2014	0.00	890.68	890.68
02/28/2014	8.91	890.68	899.59
03/31/2014	17.81	890.68	908.49

TOTAL TAXES DUE

\$890.68

Apply For Third Party Notification By: 12/15/2014

CHECK BOX [] AND RETURN ENTIRE BILL FOR RECEIPT

Bill No. 000407 2014 TOWN & COUNTY TAXES 044200 23.002-2-10.1 RECEIVER'S STUB Freedom Town of: Pay By: 01/31/2014 **Bank Code** 0.00 890.68 890.68 School: Cuba-Rush Cent 02/28/2014 8.91 890.68 899.59 Property Address: 122 Rte 243 TOTAL TAXES DUE 03/31/2014 17.81 890.68 908.49 \$890.68

Franco Christopher Franco Tameeka 1098 Woodstock Ave Tonawanda, NY 14150



* For Fiscal Year 01/01/2014 to 12/31/2014

* Warrant Date 12/11/2013

Bill No. Sequence No.

000408 366

1 of 1

Page No.

MAKE CHECKS PAYABLE TO:

Freedom Tax Collector 1188 Eagle Street POB 89 Sandusky, NY 14133

716-492-0961 ext 1

TO PAY IN PERSON

1188 Eagle St Mon 9:00AM-1PM Wed 1-4PM (Jan only)

Thurs 1-4PM (Jan only) & 6-9PM

Fri 9:00AM-1PM Sat 9:00AM - Noon

Frank Erik J Frank Brandi S 1809 Cheney Rd Freedom, NY 14065

SWIS S/B/L ADDRESS & LEGAL DESCRIPTION & CK DIGIT

13.002-1-17.2 044200 Address: 1809 Cheney Rd Town of: Freedom

School: Yorkshire/pioneer NYS Tax & Finance School District Code:

> 210 - 1 Family Res Roll Sect. 1 Parcel Acreage: 4.87

> > 149,900

Account No.

Bank Code

Estimated State Aid:

CNTY 19,991,024

TOWN 101,000

PROPERTY TAXPAYER'S BILL OF RIGHTS

The Total Assessed Value of this property is:

The Uniform Percentage of Value used to establish assessments in your municipality was: 100.00 The assessor estimates the Full Market Value of this property as of July 1, 2012 was: 149,900

If you feel your assessment is too high, you have the right to seek a reduction in the future. For further information, please talk to your assessor or go to www.cattco.org/real_property. Please note that the period for filing complaints on the above assessment has passed.

For more information, call your assessor at 716/492-0961

Value Tax Purpose Full Value Estimate Value Exemption Exemption Tax Purpose Full Value Estimate

PROPERTY TAX Taxing Purpose	<u>ES</u>	Total Tax Levy	% Change From <u>Prior Year</u>	Taxable Assessed Value or Units	Rates per \$1000 or per Unit	Tax Amount
County Tax - 2014		974,852	6.0	149,900.00	8.311893	1,245.95
Medicaid		572,071	-1.1	149,900.00	4.877657	731.16
Town Tax - 2014		470,669	0.5	149,900.00	4.008312	600.85
Arcade Fire	TOTAL	51,819	8.6	149,900.00	.610259	91.48
If 65 or over, and the	his is your prima	ry residence, you may be				
eligible for a Sr. Citizen exemption. You must apply by 3/1.						

Property description(s): 14 06 04

Penalty/Interest	Amount	Total Due
0.00	2,669.44	2,669.44
26.69	2,669.44	2,696.13
53.39	2,669.44	2,722.83
	26.69	0.00 2,669.44 26.69 2,669.44

TOTAL TAXES DUE

\$2,669.44

Apply For Third Party Notification By: 12/15/2014

CHECK BOX [] AND RETURN ENTIRE BILL FOR RECEIPT

Bill No. 000408 2014 TOWN & COUNTY TAXES 044200 13.002-1-17.2 RECEIVER'S STUB Town of: Freedom Pay By: 01/31/2014 **Bank Code** 0.00 2,669,44 2,669,44 School: Yorkshire/pioneer 02/28/2014 26.69 2,669.44 2,696.13 Property Address: TOTAL TAXES DUE 1809 Cheney Rd 03/31/2014 53.39 2,669.44 2,722.83 \$2,669.44

Frank Erik J Frank Brandi S 1809 Cheney Rd Freedom, NY 14065



* For Fiscal Year 01/01/2014 to 12/31/2014

* Warrant Date 12/11/2013

Bill No. Sequence No.

000409 367

Page No.

367 1 of 1

MAKE CHECKS PAYABLE TO:

Freedom Tax Collector
1188 Eagle Street POB 89

716-492-0961 ext 1

Sandusky, NY 14133

TO PAY IN PERSON

1188 Eagle St Mon 9:00AM-1PM

Wed 1-4PM (Jan only)

Thurs 1-4PM (Jan only) & 6-9PM

Fri 9:00AM-1PM Sat 9:00AM - Noon

Frank Ruth M PO Box 223 Sandusky, NY 14133 SWIS S/B/L ADDRESS & LEGAL DESCRIPTION & CK DIGIT

044200 6.003-2-8 Address: 11689 Rte 98 **Town of:** Freedom

School: Yorkshire/pioneer

NYS Tax & Finance School District Code:

34,600

100.00

34,600

271 - Mfg housings Roll Sect. 1

1.00

Parcel Acreage:

Account No. 0080

Bank Code

Estimated State Aid:

CNTY 19,991,024

TOWN 101,000

PROPERTY TAXPAYER'S BILL OF RIGHTS

The Total Assessed Value of this property is:

The **Uniform Percentage of Value** used to establish assessments in your municipality was:

The assessor estimates the **Full Market Value** of this property **as of July 1, 2012 was:**

If you feel your assessment is too high, you have the right to seek a reduction in the future. For further information, please talk to your assessor or go to www.cattco.org/real_property. Please note that the period for filing complaints

on the above assessment has passed.

Exemption	Value Tax Purpose	Full Value Estimate	<u>Exemption</u>	<u>Value</u> <u>Tax Purpose</u>	Full Value Estimate
Aged C/t	11,418 COUNTY	11,418	Aged C/t	11,418 TOWN	11,418

PROPERTY TAXE	<u>S</u>		% Change From	Taxable Assessed Value or Units	Rates per \$1000	
Taxing Purpose		Total Tax Levy	Prior Year		or per Unit	Tax Amount
County Tax - 2014		974,852	6.0	23,182.00	8.311893	192.69
Medicaid		572,071	-1.1	23,182.00	4.877657	113.07
Town Tax - 2014		470,669	0.5	23,182.00	4.008312	92.92
Arcade Fire	TOTAL	51,819	8.6	34,600.00	.610259	21.11
If 65 or over, and this is your primary residence, you may be						
eligible for a Sr. Citiz	zen exemption.	You must apply by 3/1.				
For more information	, call your asso	essor at 716/492-0961				

Property description(s): 07 06 04

PENALTY SCHEDULE	renaity/interest	Amount	1 otal Due	T
Due By: 01/31/2014	0.00	419.79	419.79	T(
02/28/2014	4.20	419.79	423.99	
03/31/2014	8.40	419.79	428.19	
0-1-01-01				

TOTAL TAXES DUE

\$419.79

Apply For Third Party Notification By: 12/15/2014



Taxes paid by _____CA CH

CHECK BOX [] AND RETURN ENTIRE BILL FOR RECEIPT

Bill No. 000409 2014 TOWN & COUNTY TAXES RECEIVER'S STUB 044200 6.003-2-8 Town of: Freedom Pay By: 01/31/2014 **Bank Code** 0.00 419.79 419.79 School: Yorkshire/pioneer 02/28/2014 4.20 419.79 423.99 Property Address: 11689 Rte 98 TOTAL TAXES DUE 03/31/2014 8.40 419.79 428.19 \$419.79

Frank Ruth M PO Box 223 Sandusky, NY 14133



* For Fiscal Year 01/01/2014 to 12/31/2014

* Warrant Date 12/11/2013

Bill No. Sequence No.

Page No.

000410

368 1 of 1

MAKE CHECKS PAYABLE TO:

Freedom Tax Collector 1188 Eagle Street POB 89 Sandusky, NY 14133

716-492-0961 ext 1

TO PAY IN PERSON

1188 Eagle St Mon 9:00AM-1PM

Wed 1-4PM (Jan only)

Thurs 1-4PM (Jan only) & 6-9PM

Fri 9:00AM-1PM Sat 9:00AM - Noon

Frank Stephen H Jr Frank Stella 11399 North Rd Freedom, NY 14065 SWIS S/B/L ADDRESS & LEGAL DESCRIPTION & CK DIGIT

14.002-1-3.3 044200 Address: 11399 North Rd

Town of: Freedom

Yorkshire/pioneer School:

NYS Tax & Finance School District Code:

35,000

100.00

35,000

270 - Mfg housing Roll Sect. 1 Parcel Acreage: 2.83

Account No.

Estimated State Aid:

Bank Code

TOWN 101,000

CNTY 19,991,024

PROPERTY TAXPAYER'S BILL OF RIGHTS

The Total Assessed Value of this property is:

For more information, call your assessor at 716/492-0961

The Uniform Percentage of Value used to establish assessments in your municipality was:

The assessor estimates the Full Market Value of this property as of July 1, 2012 was:

If you feel your assessment is too high, you have the right to seek a reduction in the future. For further information,

please talk to your assessor or go to www.cattco.org/real_property. Please note that the period for filing complaints on the above assessment has passed.

Value Tax Purpose Full Value Estimate Value Exemption Exemption Tax Purpose Full Value Estimate

PROPERTY TAXES <u>Taxing Purpose</u>		Total Tax Levy	% Change From <u>Prior Year</u>	Taxable Assessed Value or Units	Rates per \$1000 or per Unit	Tax Amount
County Tax - 2014		974,852	6.0	35,000.00	8.311893	290.92
Medicaid		572,071	-1.1	35,000.00	4.877657	170.72
Town Tax - 2014		470,669	0.5	35,000.00	4.008312	140.29
Arcade Fire	TOTAL	51,819	8.6	35,000.00	.610259	21.36
If 65 or over, and this	is your primar	ry residence, you may be				
eligible for a Sr. Citize	en exemption.	You must apply by 3/1.				

Property description(s): 14 06 03

PENALTY SCHEDULE	Penalty/Interest	Amount	Total Due	TOTAL
Due By: 01/31/2014	0.00	623.29	623.29	TOTAL '
02/28/2014	6.23	623.29	629.52	
03/31/2014	12.47	623.29	635.76	

\$623.29

Apply For Third Party Notification By: 12/15/2014

TAXES DUE

CHECK BOX [] AND RETURN ENTIRE BILL FOR RECEIPT

Bill No. 000410 2014 TOWN & COUNTY TAXES 044200 14.002-1-3.3 RECEIVER'S STUB Town of: Freedom Pay By: 01/31/2014 **Bank Code** 0.00 623.29 623.29 School: Yorkshire/pioneer 02/28/2014 6.23 623.29 629.52 Property Address: 11399 North Rd TOTAL TAXES DUE 03/31/2014 12.47 623.29 635.76 \$623.29

Frank Stephen H Jr Frank Stella 11399 North Rd Freedom, NY 14065



* For Fiscal Year 01/01/2014 to 12/31/2014

* Warrant Date 12/11/2013

Bill No. Sequence No.

Page No.

000411 369

1 of 1

Roll Sect. 1

MAKE CHECKS PAYABLE TO:

Freedom Tax Collector 1188 Eagle Street POB 89 Sandusky, NY 14133

716-492-0961 ext 1

TO PAY IN PERSON

1188 Eagle St Mon 9:00AM-1PM Wed 1-4PM (Jan only)

Thurs 1-4PM (Jan only) & 6-9PM

Fri 9:00AM-1PM Sat 9:00AM - Noon

Frank, Jr. Stephen H Frank Stella L 11399 North Rd Freedom, NY 14065

SWIS S/B/L ADDRESS & LEGAL DESCRIPTION & CK DIGIT

6.004-1-44.2 044200 Address: North Rd Town of: Freedom

Yorkshire/pioneer School:

NYS Tax & Finance School District Code:

322 - Rural vac>10 Parcel Acreage: 19.27

28,300

100.00

28,300

Account No.

Bank Code

Estimated State Aid:

CNTY 19,991,024

TOWN 101,000

PROPERTY TAXPAYER'S BILL OF RIGHTS

The Total Assessed Value of this property is:

The Uniform Percentage of Value used to establish assessments in your municipality was: The assessor estimates the Full Market Value of this property as of July 1, 2012 was:

If you feel your assessment is too high, you have the right to seek a reduction in the future. For further information, please talk to your assessor or go to www.cattco.org/real_property. Please note that the period for filing complaints

on the above assessment has passed.

For more information, call your assessor at 716/492-0961

Value Tax Purpose Full Value Estimate Value Exemption Exemption Tax Purpose Full Value Estimate

PROPERTY TAX	<u>ES</u>		% Change From	Taxable Assessed Value or Units	Rates per \$1000	
Taxing Purpose		Total Tax Levy	Prior Year		or per Unit	Tax Amount
County Tax - 2014		974,852	6.0	28,300.00	8.311893	235.23
Medicaid		572,071	-1.1	28,300.00	4.877657	138.04
Town Tax - 2014		470,669	0.5	28,300.00	4.008312	113.44
Arcade Fire	TOTAL	51,819	8.6	28,300.00	.610259	17.27
If 65 or over, and the	nis is your prima	ry residence, you may be				
eligible for a Sr. Ci	tizen exemption.	You must apply by 3/1.				

Property description(s): 15 06 03

PENALTY SCHEDULE	Penaity/Interest	<u>Amount</u>	Total Due
Due By: 01/31/2014	0.00	503.98	503.98
02/28/2014	5.04	503.98	509.02
03/31/2014	10.08	503.98	514.06

TOTAL TAXES DUE

\$503.98

Apply For Third Party Notification By: 12/15/2014

CHECK BOX [] AND RETURN ENTIRE BILL FOR RECEIPT

Bill No. 000411 2014 TOWN & COUNTY TAXES 044200 6.004-1-44.2 RECEIVER'S STUB Town of: Freedom Pay By: 01/31/2014 **Bank Code** 0.00 503.98 503.98 School: Yorkshire/pioneer 02/28/2014 5.04 503.98 509.02 Property Address: TOTAL TAXES DUE North Rd 03/31/2014 10.08 503.98 514.06 \$503.98

Frank, Jr. Stephen H Frank Stella L 11399 North Rd Freedom, NY 14065



* For Fiscal Year 01/01/2014 to 12/31/2014

* Warrant Date 12/11/2013

Bill No. Sequence No.

000412 370

Roll Sect. 1

Page No.

1 of 1

MAKE CHECKS PAYABLE TO:

Freedom Tax Collector 1188 Eagle Street POB 89 Sandusky, NY 14133

716-492-0961 ext 1

TO PAY IN PERSON

1188 Eagle St Mon 9:00AM-1PM Wed 1-4PM (Jan only)

Thurs 1-4PM (Jan only) & 6-9PM

Fri 9:00AM-1PM Sat 9:00AM - Noon

Franz Dawn Marie Franz Donald W 11745 Rte 98 Freedom, NY 14065

SWIS S/B/L ADDRESS & LEGAL DESCRIPTION & CK DIGIT

6.003-1-26.4 044200 Address: 11745 Rte 98 Town of: Freedom

Yorkshire/pioneer School:

NYS Tax & Finance School District Code:

270 - Mfg housing Parcel Acreage: 1.45

Account No. 0866

Bank Code

CNTY 19,991,024 **Estimated State Aid:** 31,400

100.00

31,400

TOWN 101,000

PROPERTY TAXPAYER'S BILL OF RIGHTS

The Total Assessed Value of this property is:

The Uniform Percentage of Value used to establish assessments in your municipality was: The assessor estimates the Full Market Value of this property as of July 1, 2012 was:

If you feel your assessment is too high, you have the right to seek a reduction in the future. For further information, please talk to your assessor or go to www.cattco.org/real_property. Please note that the period for filing complaints

on the above assessment has passed.

For more information, call your assessor at 716/492-0961

Value Tax Purpose Full Value Estimate Value Exemption Exemption Tax Purpose Full Value Estimate 4,710 COUNTY/TOWN Wvet C/t 4,710

PROPERTY TAX Taxing Purpose	<u>ES</u>	Total Tax Levy	% Change From <u>Prior Year</u>	Taxable Assessed Value or Units	Rates per \$1000 or per Unit	Tax Amount
County Tax - 2014		974,852	6.0	26,690.00	8.311893	221.84
Medicaid		572,071	-1.1	26,690.00	4.877657	130.18
Town Tax - 2014		470,669	0.5	26,690.00	4.008312	106.98
Arcade Fire	TOTAL	51,819	8.6	31,400.00	.610259	19.16
If 65 or over, and the	his is your prima	ry residence, you may be				
eligible for a Sr. Ci	tizen exemption.	You must apply by 3/1.				

Property description(s): 07 06 04

Penalty/Interest	<u>Amount</u>	Total Due
0.00	478.16	478.16
4.78	478.16	482.94
9.56	478.16	487.72
	0.00 4.78	0.00 478.16 4.78 478.16

TOTAL TAXES DUE

\$478.16

Apply For Third Party Notification By: 12/15/2014

CHECK BOX [] AND RETURN ENTIRE BILL FOR RECEIPT

Bill No. 000412 2014 TOWN & COUNTY TAXES 044200 6.003-1-26.4 RECEIVER'S STUB Town of: Freedom Pay By: 01/31/2014 Bank Code 0.00 478.16 478.16 School: Yorkshire/pioneer 02/28/2014 4.78 478.16 482.94 Property Address: 11745 Rte 98 TOTAL TAXES DUE 487.72 03/31/2014 9.56 478.16 \$478.16

Franz Dawn Marie Franz Donald W 11745 Rte 98 Freedom, NY 14065



* For Fiscal Year 01/01/2014 to 12/31/2014

* Warrant Date 12/11/2013

Bill No. Sequence No.

000413

Page No.

371 1 of 1

MAKE CHECKS PAYABLE TO:

Freedom Tax Collector 1188 Eagle Street POB 89 Sandusky, NY 14133

716-492-0961 ext 1

TO PAY IN PERSON

1188 Eagle St Mon 9:00AM-1PM Wed 1-4PM (Jan only)

Thurs 1-4PM (Jan only) & 6-9PM

Fri 9:00AM-1PM Sat 9:00AM - Noon

Frazier Dennis Siddle Amy 873 Eagle St Arcade, NY 14009

SWIS S/B/L ADDRESS & LEGAL DESCRIPTION & CK DIGIT

6.004-1-50 044200 Address: 873 Eagle St Town of: Freedom

School: Yorkshire/pioneer

NYS Tax & Finance School District Code:

71,200

100.00

71,200

210 - 1 Family Res Roll Sect. 1 **Parcel Dimensions:** 170.00 X 110.00

Account No.

Bank Code

Estimated State Aid:

CNTY 19,991,024

TOWN 101,000

PROPERTY TAXPAYER'S BILL OF RIGHTS

The Total Assessed Value of this property is:

For more information, call your assessor at 716/492-0961

The Uniform Percentage of Value used to establish assessments in your municipality was: The assessor estimates the Full Market Value of this property as of July 1, 2012 was:

If you feel your assessment is too high, you have the right to seek a reduction in the future. For further information, please talk to your assessor or go to www.cattco.org/real_property. Please note that the period for filing complaints on the above assessment has passed.

Value Tax Purpose Full Value Estimate Value Exemption Exemption Tax Purpose Full Value Estimate

PROPERTY TAXE Taxing Purpose	E <u>S</u>	Total Tax Levy	% Change From <u>Prior Year</u>	Taxable Assessed Value or Units	Rates per \$1000 or per Unit	Tax Amount
County Tax - 2014		974,852	6.0	71,200.00	8.311893	591.81
Medicaid		572,071	-1.1	71,200.00	4.877657	347.29
Town Tax - 2014		470,669	0.5	71,200.00	4.008312	285.39
Arcade Fire	TOTAL	51,819	8.6	71,200.00	.610259	43.45
If 65 or over, and this is your primary residence, you may be						
eligible for a Sr. Citizen exemption. You must apply by 3/1.						

Property description(s): 24 06 03

PENALTY SCHEDULE	Penaity/Interest	<u>Amount</u>	Total Due
Due By: 01/31/2014	0.00	1,267.94	1,267.94
02/28/2014	12.68	1,267.94	1,280.62
03/31/2014	25.36	1,267.94	1,293.30

TOTAL TAXES DUE

\$1,267.94

Apply For Third Party Notification By: 12/15/2014

CHECK BOX [] AND RETURN ENTIRE BILL FOR RECEIPT

Bill No. 000413 2014 TOWN & COUNTY TAXES 044200 RECEIVER'S STUB 6.004-1-50 Freedom Town of: Pay By: 01/31/2014 **Bank Code** 0.00 1,267,94 1,267,94 School: Yorkshire/pioneer 02/28/2014 12.68 1,267.94 1,280.62 Property Address: TOTAL TAXES DUE 873 Eagle St 03/31/2014 25.36 1,267.94 1,293.30 \$1,267.94

Frazier Dennis Siddle Amy 873 Eagle St Arcade, NY 14009



* For Fiscal Year 01/01/2014 to 12/31/2014

* Warrant Date 12/11/2013

Bill No. Sequence No.

000414 372

Page No.

1 of 1

MAKE CHECKS PAYABLE TO:

Freedom Tax Collector 1188 Eagle Street POB 89 Sandusky, NY 14133

716-492-0961 ext 1

TO PAY IN PERSON

1188 Eagle St Mon 9:00AM-1PM Wed 1-4PM (Jan only)

Thurs 1-4PM (Jan only) & 6-9PM

Fri 9:00AM-1PM Sat 9:00AM - Noon

Frazier Norman E Offers Kelly Lynn 1348 Eagle St Arcade, NY 14009 SWIS S/B/L ADDRESS & LEGAL DESCRIPTION & CK DIGIT

14.005-1-46 044200 Address: 1348 Eagle St Town of: Freedom

School: Yorkshire/pioneer

NYS Tax & Finance School District Code:

112,000

100.00

112,000

210 - 1 Family Res Roll Sect. 1 **Parcel Dimensions:** 120.00 X 140.00

Account No.

Bank Code

Estimated State Aid:

CNTY 19,991,024

TOWN 101,000

PROPERTY TAXPAYER'S BILL OF RIGHTS

The Total Assessed Value of this property is:

The Uniform Percentage of Value used to establish assessments in your municipality was:

The assessor estimates the Full Market Value of this property as of July 1, 2012 was:

If you feel your assessment is too high, you have the right to seek a reduction in the future. For further information, please talk to your assessor or go to www.cattco.org/real_property. Please note that the period for filing complaints

on the above assessment has passed.

For more information, call your assessor at 716/492-0961

Value Tax Purpose Full Value Estimate Value Exemption Exemption Tax Purpose Full Value Estimate

PROPERTY TAX	<u>ES</u>		% Change From	Taxable Assessed Value or Units	Rates per \$1000	
Taxing Purpose		Total Tax Levy	Prior Year		or per Unit	Tax Amount
County Tax - 2014		974,852	6.0	112,000.00	8.311893	930.93
Medicaid		572,071	-1.1	112,000.00	4.877657	546.30
Town Tax - 2014		470,669	0.5	112,000.00	4.008312	448.93
Arcade Fire	TOTAL	51,819	8.6	112,000.00	.610259	68.35
Light	TOTAL	2,500	0.0	112,000.00	.245637	27.51
If 65 or over, and the	his is your prima	ry residence, you may be				
eligible for a Sr. Citizen exemption. You must apply by 3/1.						

Property description(s): 38 06 03

Penaity/Interest	Amount	<u> 1 otal Due</u>
0.00	2,022.02	2,022.02
20.22	2,022.02	2,042.24
40.44	2,022.02	2,062.46
	0.00 20.22	0.00 2,022.02 20.22 2,022.02

TOTAL TAXES DUE

\$2,022.02

Apply For Third Party Notification By: 12/15/2014

Freedom

Yorkshire/pioneer

1348 Eagle St

CHECK BOX [] AND RETURN ENTIRE BILL FOR RECEIPT

2014 TOWN & COUNTY TAXES RECEIVER'S STUB

Pay By: 01/31/2014 0.00 2,022,02 2,022.02 02/28/2014 20.22 2,022.02 03/31/2014 40.44 2,022.02

2,042.24 2,062.46 044200 14.005-1-46

Bank Code

Bill No.

TOTAL TAXES DUE

\$2,022.02

000414

Frazier Norman E Offers Kelly Lynn 1348 Eagle St Arcade, NY 14009

Property Address:

Town of:

School:



* For Fiscal Year 01/01/2014 to 12/31/2014

* Warrant Date 12/11/2013

Bill No. Sequence No.

000417

Page No.

373 1 of 1

MAKE CHECKS PAYABLE TO:

Freedom Tax Collector 1188 Eagle Street POB 89 Sandusky, NY 14133

716-492-0961 ext 1

TO PAY IN PERSON

1188 Eagle St Mon 9:00AM-1PM Wed 1-4PM (Jan only)

Thurs 1-4PM (Jan only) & 6-9PM

Fri 9:00AM-1PM Sat 9:00AM - Noon

Froebel Rodd 13298 Rail Road St Alden, NY 14004

SWIS S/B/L ADDRESS & LEGAL DESCRIPTION & CK DIGIT

14.004-1-18.10 044200

Address: East County Line/ Tower R

Town of: Freedom Cuba-Rush Cent School:

NYS Tax & Finance School District Code:

18,700

100.00

18,700

322 - Rural vac>10 Roll Sect. 1

Parcel Acreage:

Account No.

Bank Code

CNTY 19,991,024 **Estimated State Aid:**

11.30

TOWN 101,000

PROPERTY TAXPAYER'S BILL OF RIGHTS

The Total Assessed Value of this property is:

The Uniform Percentage of Value used to establish assessments in your municipality was:

The assessor estimates the Full Market Value of this property as of July 1, 2012 was:

If you feel your assessment is too high, you have the right to seek a reduction in the future. For further information, please talk to your assessor or go to www.cattco.org/real_property. Please note that the period for filing complaints on the above assessment has passed.

Value Tax Purpose Full Value Estimate Value Exemption Exemption Tax Purpose Full Value Estimate

PROPERTY TAX	<u>ES</u>		% Change From	Taxable Assessed Value or Units	Rates per \$1000			
Taxing Purpose		Total Tax Levy	Prior Year	Tunus Tabbesseu Vunue of Chins	or per Unit	Tax Amount		
County Tax - 2014		974,852	6.0	18,700.00	8.311893	155.43		
Medicaid		572,071	-1.1	18,700.00	4.877657	91.21		
Town Tax - 2014		470,669	0.5	18,700.00	4.008312	74.96		
Arcade Fire	TOTAL	51,819	8.6	18,700.00	.610259	11.41		
If 65 or over, and th	is is your prima	ry residence, you may be						
eligible for a Sr. Citizen exemption. You must apply by 3/1.								
For more information	For more information, call your assessor at 716/492-0961							

Property	description(s): 02/	03 06 03 L/p	704-557	Ff 660.00
PENALT	Y SCHEDULE	Penalty/Interest	Amount	Total Due
Due By:	01/31/2014	0.00	333.01	333.01
	02/28/2014	3.33	333.01	336.34
	03/31/2014	6.66	333.01	339.67

TOTAL TAXES DUE

\$333.01

Apply For Third Party Notification By: 12/15/2014

CHECK BOX [] AND RETURN ENTIRE BILL FOR RECEIPT

Bill No. 000417 2014 TOWN & COUNTY TAXES 044200 14.004-1-18.10 RECEIVER'S STUB Freedom Town of: Pay By: 01/31/2014 **Bank Code** 0.00 333.01 333.01 School: Cuba-Rush Cent 02/28/2014 3.33 333.01 336.34 Property Address: TOTAL TAXES DUE East County Line/ Tower R 03/31/2014 339.67 6.66 333.01 \$333.01

Froebel Rodd 13298 Rail Road St Alden, NY 14004



* For Fiscal Year 01/01/2014 to 12/31/2014

* Warrant Date 12/11/2013

Bill No. Sequence No.

000418

Page No.

374 1 of 1

MAKE CHECKS PAYABLE TO:

Freedom Tax Collector 1188 Eagle Street POB 89 Sandusky, NY 14133

716-492-0961 ext 1

TO PAY IN PERSON

1188 Eagle St Mon 9:00AM-1PM Wed 1-4PM (Jan only)

Thurs 1-4PM (Jan only) & 6-9PM

Fri 9:00AM-1PM Sat 9:00AM - Noon

Fuller Charles L Fuller Shelby 11032 Nys Řte 98 Freedom, NY 14065

SWIS S/B/L ADDRESS & LEGAL DESCRIPTION & CK DIGIT

14.002-3-17 044200 Address: 11026 Rte 98 Town of: Freedom

School: Yorkshire/pioneer

NYS Tax & Finance School District Code:

72,000

100.00

72,000

210 - 1 Family Res Roll Sect. 1 Parcel Acreage: 1.02

Account No.

Bank Code

Estimated State Aid:

CNTY 19,991,024

TOWN 101,000

PROPERTY TAXPAYER'S BILL OF RIGHTS

The Total Assessed Value of this property is:

The Uniform Percentage of Value used to establish assessments in your municipality was:

The assessor estimates the Full Market Value of this property as of July 1, 2012 was:

If you feel your assessment is too high, you have the right to seek a reduction in the future. For further information, please talk to your assessor or go to www.cattco.org/real_property. Please note that the period for filing complaints on the above assessment has passed.

Exemption	Value	Tax Purpose	Full Value Estimate	Exemption	<u>Value</u>	Tax Purpose	Full Value Estimate

PROPERTY TAX Taxing Purpose	<u>ES</u>	Total Tax Levy	% Change From <u>Prior Year</u>	Taxable Assessed Value or Units	Rates per \$1000 or per Unit	Tax Amount		
County Tax - 2014		974,852	6.0	72,000.00	8.311893	598.46		
Medicaid		572,071	-1.1	72,000.00	4.877657	351.19		
Town Tax - 2014		470,669	0.5	72,000.00	4.008312	288.60		
Arcade Fire	TOTAL	51,819	8.6	72,000.00	.610259	43.94		
If 65 or over, and th	is is your prima	ry residence, you may be						
eligible for a Sr. Citizen exemption. You must apply by 3/1.								
For more information	For more information, call your assessor at 716/492-0961							

Ff 208.00 Property description(s): 21 06 03

PENALTY SCHEDULE	Penalty/Interest	Amount	Total Due
Due By: 01/31/2014	0.00	1,282.19	1,282.19
02/28/2014	12.82	1,282.19	1,295.01
03/31/2014	25.64	1.282.19	1.307.83

TOTAL TAXES DUE

\$1,282.19

000418

\$1,282.19

14.002-3-17

TOTAL TAXES DUE

Bill No.

044200

Bank Code

Apply For Third Party Notification By: 12/15/2014

Freedom

Yorkshire/pioneer

11026 Rte 98

CHECK BOX [] AND RETURN ENTIRE BILL FOR RECEIPT

2014 TOWN & COUNTY TAXES RECEIVER'S STUB

Pay By: 01/31/2014 0.00 1,282,19 1,282,19 02/28/2014 12.82 1,282.19 1,295.01 03/31/2014 25.64 1,282.19 1,307.83

Fuller Charles L Fuller Shelby 11032 Nys Rte 98 Freedom, NY 14065

Town of:

School:

Property Address:



* For Fiscal Year 01/01/2014 to 12/31/2014

* Warrant Date 12/11/2013

Bill No. Sequence No.

2.35

000420

375

Page No. 1 of 1

MAKE CHECKS PAYABLE TO:

Freedom Tax Collector 1188 Eagle Street POB 89 Sandusky, NY 14133

716-492-0961 ext 1

TO PAY IN PERSON

1188 Eagle St Mon 9:00AM-1PM Wed 1-4PM (Jan only)

Thurs 1-4PM (Jan only) & 6-9PM

Fri 9:00AM-1PM Sat 9:00AM - Noon

Fura Michael J Fura Cecelia K 201 Corinthia St

Lockport, NY 14094-2042

SWIS S/B/L ADDRESS & LEGAL DESCRIPTION & CK DIGIT

23.002-1-3.3 044200 Address: 10476 Osmun Rd

Town of: Freedom

School: Yorkshire/pioneer

NYS Tax & Finance School District Code:

312 - Vac w/imprv Roll Sect. 1

16,400

100.00

16,400

Parcel Acreage:

Account No.

Estimated State Aid:

Bank Code

CNTY 19,991,024

TOWN 101,000

PROPERTY TAXPAYER'S BILL OF RIGHTS

The Total Assessed Value of this property is:

The Uniform Percentage of Value used to establish assessments in your municipality was: The assessor estimates the Full Market Value of this property as of July 1, 2012 was:

If you feel your assessment is too high, you have the right to seek a reduction in the future. For further information, please talk to your assessor or go to www.cattco.org/real_property. Please note that the period for filing complaints on the above assessment has passed.

For more information, call your assessor at 716/492-0961

Value Tax Purpose Full Value Estimate Value Exemption Exemption Tax Purpose Full Value Estimate

PROPERTY TAXES Taxing Purpose	Total Tax Levy	% Change From <u>Prior Year</u>	Taxable Assessed Value or Units	Rates per \$1000 or per Unit	Tax Amount			
County Tax - 2014	974,852	6.0	16,400.00	8.311893	136.32			
Medicaid	572,071	-1.1	16,400.00	4.877657	79.99			
Town Tax - 2014	470,669	0.5	16,400.00	4.008312	65.74			
Famersville Fire TOTAL	20,463	15.3	16,400.00	1.016363	16.67			
If 65 or over, and this is your prima	If 65 or over, and this is your primary residence, you may be							
eligible for a Sr. Citizen exemption. You must apply by 3/1.								

Property description(s): 10/11 06 03

renaity/interest	Amount	Total Due
0.00	298.72	298.72
2.99	298.72	301.71
5.97	298.72	304.69
	0.00 2.99	0.00 298.72 2.99 298.72

TOTAL TAXES DUE

\$298.72

Apply For Third Party Notification By: 12/15/2014



CHECK BOX [] AND RETURN ENTIRE BILL FOR RECEIPT

Bill No. 2014 TOWN & COUNTY TAXES 000420 044200 23.002-1-3.3 RECEIVER'S STUB Town of: Freedom 298.72 Bank Code Pay By: 01/31/2014 0.00 298.72 School: Yorkshire/pioneer 02/28/2014 2.99 298.72 301.71 Property Address: 10476 Osmun Rd TOTAL TAXES DUE 03/31/2014 5.97 298.72 304.69 \$298.72

Fura Michael J Fura Cecelia K 201 Corinthia St Lockport, NY 14094-2042



* For Fiscal Year 01/01/2014 to 12/31/2014

* Warrant Date 12/11/2013

Bill No. Sequence No. Page No.

000422 376

1 of 1

MAKE CHECKS PAYABLE TO:

Freedom Tax Collector 1188 Eagle Street POB 89 Sandusky, NY 14133

716-492-0961 ext 1

TO PAY IN PERSON

1188 Eagle St Mon 9:00AM-1PM

Wed 1-4PM (Jan only)

Thurs 1-4PM (Jan only) & 6-9PM

Fri 9:00AM-1PM Sat 9:00AM - Noon

Gamble Carol (Latham) 1707 Green Rd Freedom, NY 14065

SWIS S/B/L ADDRESS & LEGAL DESCRIPTION & CK DIGIT

13.002-1-27.9 044200 Address: 1707 Green Rd Town of: Freedom

Yorkshire/pioneer School:

NYS Tax & Finance School District Code:

94,900

210 - 1 Family Res Roll Sect. 1 Parcel Acreage: 2.35

Account No.

Bank Code

CNTY 19,991,024 **Estimated State Aid:**

TOWN 101,000

PROPERTY TAXPAYER'S BILL OF RIGHTS

The Total Assessed Value of this property is:

The Uniform Percentage of Value used to establish assessments in your municipality was: 100.00 The assessor estimates the Full Market Value of this property as of July 1, 2012 was: 94,900

If you feel your assessment is too high, you have the right to seek a reduction in the future. For further information, please talk to your assessor or go to www.cattco.org/real_property. Please note that the period for filing complaints

on the above assessment has passed.

Exemption	<u>Value</u>	Tax Purpose	Full Value Estimate	Exemption	Value	Tax Purpose	Full Value Estimate
------------------	--------------	-------------	---------------------	------------------	-------	-------------	---------------------

PROPERTY TAXES			% Change From	Taxable Assessed Value or Units	Rates per \$1000	
Taxing Purpose		Total Tax Levy	Prior Year		or per Unit	Tax Amount
County Tax - 2014		974,852	6.0	94,900.00	8.311893	788.80
Medicaid		572,071	-1.1	94,900.00	4.877657	462.89
Town Tax - 2014		470,669	0.5	94,900.00	4.008312	380.39
Arcade Fire	TOTAL	51,819	8.6	94,900.00	.610259	57.91
If 65 or over, and this is your primary residence, you may be						
eligible for a Sr. Citizen exemption. You must apply by 3/1.						
For more information, call your assessor at 716/492-0961						

Property description(s): 14 06 04

PENALTY SCHEDULE	renaity/interest	Amount	1 otal Due
Due By: 01/31/2014	0.00	1,689.99	1,689.99
02/28/2014	16.90	1,689.99	1,706.89
03/31/2014	33.80	1,689.99	1,723.79

TOTAL TAXES DUE

\$1,689.99

Apply For Third Party Notification By: 12/15/2014

CHECK BOX [] AND RETURN ENTIRE BILL FOR RECEIPT

Bill No. 000422 2014 TOWN & COUNTY TAXES 044200 13.002-1-27.9 RECEIVER'S STUB Freedom Town of: Pay By: 01/31/2014 **Bank Code** 0.00 1,689,99 1,689,99 School: Yorkshire/pioneer 02/28/2014 16.90 1,689.99 1,706.89 Property Address: 1707 Green Rd TOTAL TAXES DUE 1,689.99 03/31/2014 33.80 1,723.79 \$1,689.99

Gamble Carol (Latham) 1707 Green Rd Freedom, NY 14065



* For Fiscal Year 01/01/2014 to 12/31/2014

* Warrant Date 12/11/2013

Bill No. Sequence No.

000423 377

Page No.

377 1 of 1

MAKE CHECKS PAYABLE TO:

Freedom Tax Collector 1188 Eagle Street POB 89 Sandusky, NY 14133

716-492-0961 ext 1

TO PAY IN PERSON

1188 Eagle St Mon 9:00AM-1PM Wed 1-4PM (Jan only)

Thurs 1-4PM (Jan only) & 6-9PM

Fri 9:00AM-1PM Sat 9:00AM - Noon

Gardner Audrey M 108 Ridgedale Cir Tonawanda, NY 14150

SWIS S/B/L ADDRESS & LEGAL DESCRIPTION & CK DIGIT

044200 6.003-4-9.1 Address: Beaver Ln **Town of:** Freedom

School: Yorkshire/pioneer

NYS Tax & Finance School District Code:

6,100

6,100

100.00

314 - Rural vac<10 **Roll Sect.** 1 **Parcel Dimensions:** 239.80 X 190.00

Account No. 0345

Deed Cala

Bank Code

Estimated State Aid: CNTY 19,991,024

TOWN 101,000

PROPERTY TAXPAYER'S BILL OF RIGHTS

The Total Assessed Value of this property is:

The Uniform Percentage of Value used to establish assessments in your municipality was:

The assessor estimates the Full Market Value of this property as of July 1, 2012 was:

If you feel your assessment is too high, you have the right to seek a reduction in the future. For further information, please talk to your assessor or go to www.cattco.org/real_property. Please note that the period for filing complaints on the above assessment has passed.

Exemption Value Tax Purpose Full Value Estimate Exemption Value Tax Purpose Full Value Estimate

PROPERTY TAXE	<u>S</u>		% Change From	Taxable Assessed Value or Units	Rates per \$1000		
Taxing Purpose		Total Tax Levy	Prior Year		or per Unit	Tax Amount	
County Tax - 2014		974,852	6.0	6,100.00	8.311893	50.70	
Medicaid		572,071	-1.1	6,100.00	4.877657	29.75	
Town Tax - 2014		470,669	0.5	6,100.00	4.008312	24.45	
Arcade Fire	TOTAL	51,819	8.6	6,100.00	.610259	3.72	
If 65 or over, and this is your primary residence, you may be							
eligible for a Sr. Citizen exemption. You must apply by 3/1.							

Property description(s): 32 06 03 Roger Abell Sub Div Lot 7

For more information, call your assessor at 716/492-0961

PENALTY SCHEDULE	Penalty/Interest	Amount	Total Due
Due By: 01/31/2014	0.00	108.62	108.62
02/28/2014	1.09	108.62	109.71
03/31/2014	2.17	108.62	110.79

TOTAL TAXES DUE

\$108.62

Apply For Third Party Notification By: 12/15/2014

Taxes paid by _____CA CH

CHECK BOX [] AND RETURN ENTIRE BILL FOR RECEIPT

Bill No. 2014 TOWN & COUNTY TAXES 000423 044200 RECEIVER'S STUB 6.003-4-9.1 Town of: Freedom 108.62 Bank Code Pay By: 01/31/2014 0.00 108.62 School: Yorkshire/pioneer 02/28/2014 1.09 108.62 109.71 TOTAL TAXES DUE Property Address: Beaver Ln 03/31/2014 2.17 108.62 110.79 \$108.62

Gardner Audrey M 108 Ridgedale Cir Tonawanda, NY 14150



* For Fiscal Year 01/01/2014 to 12/31/2014

Garver Newton

PROPERTY TAXPAYER'S BILL OF RIGHTS

11253 Springville-Boston Rd East Concord, NY 14055

MAKE CHECKS PAYABLE TO:

Freedom Tax Collector

Sandusky, NY 14133

716-492-0961 ext 1

1188 Eagle Street POB 89

* Warrant Date 12/11/2013

1188 Eagle St Mon 9:00AM-1PM

Thurs 1-4PM (Jan only) & 6-9PM

Wed 1-4PM (Jan only)

Fri 9:00AM-1PM

Sat 9:00AM - Noon

Bill No. Sequence No. Page No.

000425

378 1 of 1

SWIS S/B/L ADDRESS & LEGAL DESCRIPTION & CK DIGIT TO PAY IN PERSON

6.004-1-36 044200

> Address: Scotch/Blooming Hill Rd

Town of: Freedom

School: Yorkshire/pioneer

NYS Tax & Finance School District Code:

314 - Rural vac<10 Roll Sect. 1 Parcel Acreage: 1.10

Account No.

Bank Code

CNTY 19,991,024

TOWN 101,000

Estimated State Aid:

The Total Assessed Value of this property is: 6,200 The Uniform Percentage of Value used to establish assessments in your municipality was: 100.00 The assessor estimates the Full Market Value of this property as of July 1, 2012 was: 6,200

If you feel your assessment is too high, you have the right to seek a reduction in the future. For further information, please talk to your assessor or go to www.cattco.org/real_property. Please note that the period for filing complaints on the above assessment has passed.

Value Tax Purpose Full Value Estimate Value Exemption Exemption Tax Purpose Full Value Estimate

PROPERTY TAX Taxing Purpose		Total Tax Levy	% Change From <u>Prior Year</u>	Taxable Assessed Value or Units	Rates per \$1000 or per Unit	Tax Amount
County Tax - 2014	1	974,852	6.0	6,200.00	8.311893	51.53
Medicaid		572,071	-1.1	6,200.00	4.877657	30.24
Town Tax - 2014		470,669	0.5	6,200.00	4.008312	24.85
Arcade Fire	TOTAL	51,819	8.6	6,200.00	.610259	3.78
If 65 or over, and t	this is your prima	ry residence, you may be				

eligible for a Sr. Citizen exemption. You must apply by 3/1. For more information, call your assessor at 716/492-0961 Taxes from one or more prior levies remain due and owing as of 12/10/12. For payment information contact the County Treasurers

Office at 716/701-3296 or 716/938-2290.

CONTINUED FAILURE TO PAY ALL OF THE TAXES LEVIED AGAINST THE

PROPERTY WILL RESULT IN THE LOSS OF YOUR PROPERTY.

Property description(s): 07 06 03 Blooming Hill Sd Lot 1

PENALTY SCHEDULE	Penalty/Interest	Amount	Total Due	TOTAL TAVECDUE
Due By: 01/31/2014	0.00	110.40	110.40	TOTAL TAXES DUE
02/28/2014	1.10	110.40	111.50	
03/31/2014	2.21	110.40	112.61	

\$110.40

** Prior Taxes Due **

Apply For Third Party Notification By: 12/15/2014

CHECK BOX [] AND RETURN ENTIRE BILL FOR RECEIPT

Bill No. 000425 2014 TOWN & COUNTY TAXES RECEIVER'S STUB 044200 6.004-1-36 Freedom Town of: Pay By: 01/31/2014 **Bank Code** 0.00 110.40 110.40 School: Yorkshire/pioneer 02/28/2014 1.10 110.40 111.50 Property Address: Scotch/Blooming Hill Rd TOTAL TAXES DUE 03/31/2014 2.21 110.40 112.61 \$110.40

Garver Newton 11253 Springville-Boston Rd East Concord, NY 14055

* For Fiscal Year 01/01/2014 to 12/31/2014

* Warrant Date 12/11/2013

Bill No. Sequence No.

000426 379

Page No.

1 of 1

MAKE CHECKS PAYABLE TO:

Freedom Tax Collector 1188 Eagle Street POB 89 Sandusky, NY 14133

716-492-0961 ext 1

TO PAY IN PERSON

1188 Eagle St Mon 9:00AM-1PM Wed 1-4PM (Jan only)

Thurs 1-4PM (Jan only) & 6-9PM

Fri 9:00AM-1PM Sat 9:00AM - Noon

Gaskill Patrick Gaskill Patricia 875 Hughes Rd Arcade, NY 14009

SWIS S/B/L ADDRESS & LEGAL DESCRIPTION & CK DIGIT

14.001-2-12.2 044200 Address: 875 Hughes Rd Town of: Freedom

School: Yorkshire/pioneer

NYS Tax & Finance School District Code:

150,600

100.00

150,600

210 - 1 Family Res Roll Sect. 1 Parcel Acreage: 3.65

Account No. 1056

Bank Code

CNTY 19,991,024 **Estimated State Aid:**

TOWN 101,000

PROPERTY TAXPAYER'S BILL OF RIGHTS

The Total Assessed Value of this property is:

The Uniform Percentage of Value used to establish assessments in your municipality was:

The assessor estimates the Full Market Value of this property as of July 1, 2012 was: If you feel your assessment is too high, you have the right to seek a reduction in the future. For further information, please talk to your assessor or go to www.cattco.org/real_property. Please note that the period for filing complaints

on the above assessment has passed.

For more information, call your assessor at 716/492-0961

Value Tax Purpose Full Value Estimate Value Exemption Exemption Tax Purpose Full Value Estimate

PROPERTY TAXE Taxing Purpose	<u>S</u>	Total Tax Levy	% Change From Prior Year	Taxable Assessed Value or Units	Rates per \$1000 or per Unit	Tax Amount
County Tax - 2014		974,852	6.0	150,600.00	8.311893	1,251.77
Medicaid		572,071	-1.1	150,600.00	4.877657	734.58
Town Tax - 2014		470,669	0.5	150,600.00	4.008312	603.65
Arcade Fire	TOTAL	51,819	8.6	150,600.00	.610259	91.91
If 65 or over, and this	s is your prima	ry residence, you may be				
eligible for a Sr. Citiz	zen exemption.	You must apply by 3/1.				

Property description(s): 30 06 03

Penalty/Interest	<u>Amount</u>	Total Due
0.00	2,681.91	2,681.91
26.82	2,681.91	2,708.73
53.64	2,681.91	2,735.55
	0.00 26.82	0.00 2,681.91 26.82 2,681.91

TOTAL TAXES DUE

\$2,681.91

000426

\$2,681.91

044200 14.001-2-12.2

TOTAL TAXES DUE

Bill No.

Bank Code

Apply For Third Party Notification By: 12/15/2014

875 Hughes Rd

CHECK BOX [] AND RETURN ENTIRE BILL FOR RECEIPT

2014 TOWN & COUNTY TAXES RECEIVER'S STUB Freedom Town of: School: Yorkshire/pioneer

Pay By: 01/31/2014 0.00 2.681.91 2,681.91 02/28/2014 26.82 2,681.91 2,708.73 03/31/2014 53.64 2,681.91 2,735.55

Gaskill Patrick Gaskill Patricia 875 Hughes Rd Arcade, NY 14009

Property Address:



* For Fiscal Year 01/01/2014 to 12/31/2014

* Warrant Date 12/11/2013

Bill No. Sequence No. Page No.

000427 380

1 of 1

MAKE CHECKS PAYABLE TO:

Freedom Tax Collector 1188 Eagle Street POB 89 Sandusky, NY 14133

716-492-0961 ext 1

TO PAY IN PERSON

1188 Eagle St Mon 9:00AM-1PM

Wed 1-4PM (Jan only)

Thurs 1-4PM (Jan only) & 6-9PM

Fri 9:00AM-1PM Sat 9:00AM - Noon

George Carl J George Barbara D 10365 Maple Grove Rd Delevan, NY 14042-9634

SWIS S/B/L ADDRESS & LEGAL DESCRIPTION & CK DIGIT

22.002-3-1 044200

Address: 10453 Maple Grove Rd

Town of: Freedom

School: Yorkshire/pioneer

NYS Tax & Finance School District Code:

112 - Dairy farm Roll Sect. 1

139.57

Account No. 0615

Bank Code

Parcel Acreage:

CNTY 19,991,024 **Estimated State Aid:**

189,000

TOWN 101,000

PROPERTY TAXPAYER'S BILL OF RIGHTS

The Total Assessed Value of this property is:

189,000 The Uniform Percentage of Value used to establish assessments in your municipality was: 100.00 The assessor estimates the Full Market Value of this property as of July 1, 2012 was:

If you feel your assessment is too high, you have the right to seek a reduction in the future. For further information, please talk to your assessor or go to www.cattco.org/real_property. Please note that the period for filing complaints

on the above assessment has passed.

Value Tax Purpose Full Value Estimate Value Exemption Exemption Tax Purpose Full Value Estimate Ag Dist 71,824 CO/TOWN/SCH 71,824

PROPERTY TAX Taxing Purpose	<u>ES</u>	Total Tax Levy	% Change From <u>Prior Year</u>	Taxable Assessed Value or Units	Rates per \$1000 or per Unit	Tax Amount
County Tax - 2014		974,852	6.0	117,176.00	8.311893	973.95
Medicaid		572,071	-1.1	117,176.00	4.877657	571.54
Town Tax - 2014		470,669	0.5	117,176.00	4.008312	469.68
Arcade Fire	TOTAL	51,819	8.6	189,000.00	.610259	115.34
If 65 or over, and the	his is your prima	ry residence, you may be				
eligible for a Sr. Ci	tizen exemption.	You must apply by 3/1.				

MAY BE SUBJECT TO PAYMENT UNDER AG DIST LAW UNTIL 2017

For more information, call your assessor at 716/492-0961

Property description(s): 02 06 04

PENALTY SCHEDULE	Penalty/Interest	Amount	Total Due	TOTAL TAYES DUE
Due By: 01/31/2014	0.00	2,130.51	2,130.51	TOTAL TAXES DUE
02/28/2014	21.31	2,130.51	2,151.82	
03/31/2014	42.61	2,130.51	2,173.12	

\$2,130.51

Apply For Third Party Notification By: 12/15/2014

CHECK BOX [] AND RETURN ENTIRE BILL FOR RECEIPT

Bill No. 000427 2014 TOWN & COUNTY TAXES 044200 RECEIVER'S STUB 22.002-3-1 Town of: Freedom Pay By: 01/31/2014 **Bank Code** 0.00 2.130.51 2.130.51 School: Yorkshire/pioneer 02/28/2014 21.31 2,130.51 2,151.82 Property Address: 10453 Maple Grove Rd TOTAL TAXES DUE 03/31/2014 2,130.51 2,173.12 42.61 \$2,130.51

George Carl J George Barbara D 10365 Maple Grove Rd Delevan, NY 14042-9634



* For Fiscal Year 01/01/2014 to 12/31/2014

* Warrant Date 12/11/2013

Bill No. Sequence No.

000428

Page No.

381 1 of 1

MAKE CHECKS PAYABLE TO:

Freedom Tax Collector 1188 Eagle Street POB 89 Sandusky, NY 14133

716-492-0961 ext 1

TO PAY IN PERSON

1188 Eagle St Mon 9:00AM-1PM

Wed 1-4PM (Jan only)

Thurs 1-4PM (Jan only) & 6-9PM

Fri 9:00AM-1PM Sat 9:00AM - Noon

George Carl J Jr George Barbara D 10365 Maple Grove Rd Delevan, NY 14042

SWIS S/B/L ADDRESS & LEGAL DESCRIPTION & CK DIGIT

13.002-1-22.2 044200

Address: 2272 Fisher Blake Rd

Town of: Freedom

School: Yorkshire/pioneer

NYS Tax & Finance School District Code:

112 - Dairy farm Roll Sect. 1

Parcel Acreage: 105.70

Account No.

Bank Code

CNTY 19,991,024 **Estimated State Aid:**

249,800

100.00

249,800

TOWN 101,000

PROPERTY TAXPAYER'S BILL OF RIGHTS

The Total Assessed Value of this property is:

The Uniform Percentage of Value used to establish assessments in your municipality was:

The assessor estimates the Full Market Value of this property as of July 1, 2012 was:

If you feel your assessment is too high, you have the right to seek a reduction in the future. For further information, please talk to your assessor or go to www.cattco.org/real_property. Please note that the period for filing complaints on the above assessment has passed.

Value Tax Purpose Full Value Estimate Value Exemption Exemption Tax Purpose Full Value Estimate Ag Dist 70,692 CO/TOWN/SCH 70,692

PROPERTY TAXE	<u> </u>		% Change From	Taxable Assessed Value or Units	Rates per \$1000	
Taxing Purpose		Total Tax Levy	Prior Year		or per Unit	Tax Amount
County Tax - 2014		974,852	6.0	179,108.00	8.311893	1,488.73
Medicaid		572,071	-1.1	179,108.00	4.877657	873.63
Town Tax - 2014		470,669	0.5	179,108.00	4.008312	717.92
Delevan Fire	TOTAL	9,000	0.0	249,800.00	.386094	96.45
If 65 or over, and thi	s is your prima	ry residence, you may be				
eligible for a Sr. Citi	zen exemption.	You must apply by 3/1.				

MAY BE SUBJECT TO PAYMENT UNDER AG DIST LAW UNTIL 2017

For more information, call your assessor at 716/492-0961

Property description(s): 21 06 04

PENALT	Y SCHEDULE	Penaity/Interest	<u>Amount</u>	Total Due
Due By:	01/31/2014	0.00	3,176.73	3,176.73
	02/28/2014	31.77	3,176.73	3,208.50
	03/31/2014	63.53	3,176.73	3,240.26

TOTAL TAXES DUE

\$3,176.73

\$3,176.73

Apply For Third Party Notification By: 12/15/2014

CHECK BOX [] AND RETURN ENTIRE BILL FOR RECEIPT

Bill No. 000428 2014 TOWN & COUNTY TAXES 044200 13.002-1-22.2 RECEIVER'S STUB Town of: Freedom Pay By: 01/31/2014 **Bank Code** 0.00 3.176.73 3.176.73 School: Yorkshire/pioneer 02/28/2014 31.77 3,176.73 3,208.50 Property Address: 2272 Fisher Blake Rd TOTAL TAXES DUE 03/31/2014 3,240.26 63.53 3.176.73

George Carl J Jr George Barbara D 10365 Maple Grove Rd Delevan, NY 14042



* For Fiscal Year 01/01/2014 to 12/31/2014

* Warrant Date 12/11/2013

Bill No. Sequence No.

53.20

000429

Page No.

382 1 of 1

MAKE CHECKS PAYABLE TO:

Freedom Tax Collector 1188 Eagle Street POB 89 Sandusky, NY 14133

716-492-0961 ext 1

TO PAY IN PERSON

1188 Eagle St Mon 9:00AM-1PM Wed 1-4PM (Jan only)

Thurs 1-4PM (Jan only) & 6-9PM

Fri 9:00AM-1PM Sat 9:00AM - Noon

George Carl J Jr George Barbara D 10365 Maple Grove Rd Delevan, NY 14042

SWIS S/B/L ADDRESS & LEGAL DESCRIPTION & CK DIGIT

044200 14.003-1-20.1

Address: Maple Grove Rd

Town of: Freedom

School: Yorkshire/pioneer

NYS Tax & Finance School District Code:

70,600

100.00

70,600

322 - Rural vac>10 Roll Sect. 1

Parcel Acreage: Account No.

Bank Code

Estimated State Aid:

CNTY 19,991,024

TOWN 101,000

PROPERTY TAXPAYER'S BILL OF RIGHTS

The Total Assessed Value of this property is:

The Uniform Percentage of Value used to establish assessments in your municipality was:

The assessor estimates the Full Market Value of this property as of July 1, 2012 was:

If you feel your assessment is too high, you have the right to seek a reduction in the future. For further information, please talk to your assessor or go to www.cattco.org/real_property. Please note that the period for filing complaints on the above assessment has passed.

Value Tax Purpose Full Value Estimate Value Exemption Exemption Tax Purpose Full Value Estimate Ag Dist 35,232 CO/TOWN/SCH 35,232

PROPERTY TAX Taxing Purpose	<u>ES</u>	Total Tax Levy	% Change From <u>Prior Year</u>	Taxable Assessed Value or Units	Rates per \$1000 or per Unit	Tax Amount
County Tax - 2014		974,852	6.0	35,368.00	8.311893	293.98
Medicaid		572,071	-1.1	35,368.00	4.877657	172.51
Town Tax - 2014		470,669	0.5	35,368.00	4.008312	141.77
Arcade Fire	TOTAL	51,819	8.6	70,600.00	.610259	43.08
If 65 or over, and th	nis is your prima	ry residence, you may be				
eligible for a Sr. Ci	tizen exemption.	You must apply by 3/1.				

MAY BE SUBJECT TO PAYMENT UNDER AG DIST LAW UNTIL 2017

For more information, call your assessor at 716/492-0961

Ff 50.0 Property description(s): 36 06 03

PENALTY SCHEDULE	Penalty/Interest	<u>Amount</u>	Total Due
Due By: 01/31/2014	0.00	651.34	651.34
02/28/2014	6.51	651.34	657.85
03/31/2014	13.03	651.34	664.37

TOTAL TAXES DUE

\$651.34

Apply For Third Party Notification By: 12/15/2014

CHECK BOX [] AND RETURN ENTIRE BILL FOR RECEIPT

Bill No. 2014 TOWN & COUNTY TAXES 000429 044200 14.003-1-20.1 RECEIVER'S STUB Town of: Freedom Pay By: 01/31/2014 **Bank Code** 0.00 651.34 651.34 School: Yorkshire/pioneer 02/28/2014 6.51 651.34 657.85 Property Address: Maple Grove Rd TOTAL TAXES DUE 03/31/2014 13.03 651.34 664.37 \$651.34

George Carl J Jr George Barbara D 10365 Maple Grove Rd Delevan, NY 14042



* For Fiscal Year 01/01/2014 to 12/31/2014

* Warrant Date 12/11/2013

Bill No. Sequence No.

000430

Page No.

383

1 of 1

MAKE CHECKS PAYABLE TO:

Freedom Tax Collector 1188 Eagle Street POB 89 Sandusky, NY 14133

716-492-0961 ext 1

TO PAY IN PERSON

1188 Eagle St Mon 9:00AM-1PM

Wed 1-4PM (Jan only)

Thurs 1-4PM (Jan only) & 6-9PM

Fri 9:00AM-1PM

Sat 9:00AM - Noon

George Carl J Jr George Barbara

10365 Maple Grove Rd Delevan, NY 14042-9634

SWIS S/B/L ADDRESS & LEGAL DESCRIPTION & CK DIGIT

22.002-3-2 044200

Address: 10365 Maple Grove Rd

Town of: Freedom

School: Yorkshire/pioneer

NYS Tax & Finance School District Code:

112 - Dairy farm Roll Sect. 1

Parcel Acreage: 175.00

Account No. 0226

Bank Code

CNTY 19,991,024 **Estimated State Aid:**

724,700

100.00

TOWN 101,000

PROPERTY TAXPAYER'S BILL OF RIGHTS

The Total Assessed Value of this property is:

The Uniform Percentage of Value used to establish assessments in your municipality was:

The assessor estimates the Full Market Value of this property as of July 1, 2012 was:

724,700 If you feel your assessment is too high, you have the right to seek a reduction in the future. For further information, please talk to your assessor or go to www.cattco.org/real_property. Please note that the period for filing complaints

on the above assessment has passed.

Exemption	<u>Value</u> <u>Tax Purpose</u> Fr	ull Value Estimate	Exemption	Value	Tax Purpose	Full Value Estimate
Ag Dist	57,222 CO/TOWN/SCH	57,222	Silo T/c/s	58,00	0 CO/TOWN/SCH	58,000

PROPERTY TAX Taxing Purpose	<u>ES</u>	Total Tax Levy	% Change From <u>Prior Year</u>	Taxable Assessed Value or Units	Rates per \$1000 or per Unit	Tax Amount
County Tax - 2014		974,852	6.0	609,478.00	8.311893	5,065.92
Medicaid		572,071	-1.1	609,478.00	4.877657	2,972.82
Town Tax - 2014		470,669	0.5	609,478.00	4.008312	2,442.98
Arcade Fire	TOTAL	51,819	8.6	724,700.00	.610259	442.25
If 65 or over, and this is your primary residence, you may be						
eligible for a Sr. Cit	tizen exemption.	You must apply by 3/1.				

MAY BE SUBJECT TO PAYMENT UNDER AG DIST LAW UNTIL 2017

For more information, call your assessor at 716/492-0961

Property description(s): 02/10 06 04

PENALTY SCHEDULE	Penalty/Interest	Amount	Total Due	TOTAL
Due By: 01/31/2014	0.00	10,923.97	10,923.97	TOTAL
02/28/2014	109.24	10,923.97	11,033.21	
03/31/2014	218.48	10,923.97	11,142.45	

TAXES DUE

\$10,923.97

Apply For Third Party Notification By: 12/15/2014

Yorkshire/pioneer

10365 Maple Grove Rd

CHECK BOX [] AND RETURN ENTIRE BILL FOR RECEIPT

2014 TOWN & COUNTY TAXES RECEIVER'S STUB Freedom

Pay By: 01/31/2014 0.00

02/28/2014

03/31/2014

10,923,97 109.24 10,923.97 218.48 10,923.97 10,923,97 11,033.21 11,142.45

Bill No. 000430 044200 22.002-3-2

Bank Code

TOTAL TAXES DUE

\$10,923.97

George Carl J Jr George Barbara 10365 Maple Grove Rd Delevan, NY 14042-9634

Town of:

School:

Property Address:



* For Fiscal Year 01/01/2014 to 12/31/2014

* Warrant Date 12/11/2013

Bill No. Sequence No.

000431

Page No.

384 1 of 1

MAKE CHECKS PAYABLE TO:

Freedom Tax Collector 1188 Eagle Street POB 89

Sandusky, NY 14133

716-492-0961 ext 1

TO PAY IN PERSON

1188 Eagle St Mon 9:00AM-1PM Wed 1-4PM (Jan only)

Thurs 1-4PM (Jan only) & 6-9PM

Fri 9:00AM-1PM Sat 9:00AM - Noon

George Carl J Jr George Barbara 10365 Maple Grove Rd Delevan, NY 14042-9634 SWIS S/B/L ADDRESS & LEGAL DESCRIPTION & CK DIGIT

22.002-3-6.1 044200

Address: 1700 Siloam Rd & Blue St

Town of: Freedom

School: Yorkshire/pioneer

NYS Tax & Finance School District Code:

124,100

105 - Vac farmland Roll Sect. 1

105.60

Parcel Acreage:

Account No. 0227

Bank Code

CNTY 19,991,024 **Estimated State Aid:**

TOWN 101,000

PROPERTY TAXPAYER'S BILL OF RIGHTS The Total Assessed Value of this property is:

The Uniform Percentage of Value used to establish assessments in your municipality was: 100.00 The assessor estimates the Full Market Value of this property as of July 1, 2012 was: 124,100

If you feel your assessment is too high, you have the right to seek a reduction in the future. For further information, please talk to your assessor or go to www.cattco.org/real_property. Please note that the period for filing complaints

on the above assessment has passed.

Value Tax Purpose Full Value Estimate Value Exemption Exemption Tax Purpose Full Value Estimate Ag Dist 41,446 CO/TOWN/SCH 41,446

PROPERTY TAXE	<u>S</u>		% Change From	Taxable Assessed Value or Units	Rates per \$1000	
Taxing Purpose		Total Tax Levy	Prior Year		or per Unit	Tax Amount
County Tax - 2014		974,852	6.0	82,654.00	8.311893	687.01
Medicaid		572,071	-1.1	82,654.00	4.877657	403.16
Town Tax - 2014		470,669	0.5	82,654.00	4.008312	331.30
Famersville Fire	TOTAL	20,463	15.3	124,100.00	1.016363	126.13
If 65 or over, and this	s is your prima	ry residence, you may be				
eligible for a Sr. Citiz	zen exemption.	You must apply by 3/1.				

MAY BE SUBJECT TO PAYMENT UNDER AG DIST LAW UNTIL 2017

For more information, call your assessor at 716/492-0961

Property description(s): 01 06 04

PENALTY SCHEDULE	Penalty/Interest	Amount	Total Due	тот
Due By: 01/31/2014	0.00	1,547.60	1,547.60	TOT
02/28/2014	15.48	1,547.60	1,563.08	
03/31/2014	30.95	1,547.60	1,578.55	

TAL TAXES DUE

\$1,547.60

Apply For Third Party Notification By: 12/15/2014

CHECK BOX [] AND RETURN ENTIRE BILL FOR RECEIPT

Bill No. 000431 2014 TOWN & COUNTY TAXES 044200 22.002-3-6.1 RECEIVER'S STUB Town of: Freedom Pay By: 01/31/2014 **Bank Code** 0.00 1.547.60 1,547.60 School: Yorkshire/pioneer 02/28/2014 15.48 1,547.60 1,563.08 Property Address: 1700 Siloam Rd & Blue St TOTAL TAXES DUE 03/31/2014 30.95 1.547.60 1,578.55 \$1,547.60

George Carl J Jr George Barbara 10365 Maple Grove Rd Delevan, NY 14042-9634



* For Fiscal Year 01/01/2014 to 12/31/2014

* Warrant Date 12/11/2013

Bill No. Sequence No.

000432

Page No.

385 1 of 1

MAKE CHECKS PAYABLE TO:

Freedom Tax Collector 1188 Eagle Street POB 89 Sandusky, NY 14133

716-492-0961 ext 1

TO PAY IN PERSON

1188 Eagle St Mon 9:00AM-1PM Wed 1-4PM (Jan only)

Thurs 1-4PM (Jan only) & 6-9PM

Fri 9:00AM-1PM Sat 9:00AM - Noon

George Steven D George Lynn M 1889 Clear Meadow Dr Freedom, NY 14065

SWIS S/B/L ADDRESS & LEGAL DESCRIPTION & CK DIGIT

5.004-1-15.22 044200

Address: 1889 Clear Meadow Dr

Town of: Freedom

Yorkshire/pioneer School:

NYS Tax & Finance School District Code:

155,400

100.00

155,400

210 - 1 Family Res Roll Sect. 1

Parcel Acreage: 5.01

Account No.

Bank Code

Estimated State Aid:

CNTY 19,991,024

TOWN 101,000

PROPERTY TAXPAYER'S BILL OF RIGHTS

The Total Assessed Value of this property is:

The Uniform Percentage of Value used to establish assessments in your municipality was: The assessor estimates the Full Market Value of this property as of July 1, 2012 was:

If you feel your assessment is too high, you have the right to seek a reduction in the future. For further information, please talk to your assessor or go to www.cattco.org/real_property. Please note that the period for filing complaints

on the above assessment has passed.

For more information, call your assessor at 716/492-0961

Value Tax Purpose Full Value Estimate Value Exemption Exemption Tax Purpose Full Value Estimate

PROPERTY TAX	<u>ES</u>		% Change From	Taxable Assessed Value or Units	Rates per \$1000	
Taxing Purpose		Total Tax Levy	Prior Year		or per Unit	Tax Amount
County Tax - 2014		974,852	6.0	155,400.00	8.311893	1,291.67
Medicaid		572,071	-1.1	155,400.00	4.877657	757.99
Town Tax - 2014		470,669	0.5	155,400.00	4.008312	622.89
Arcade Fire	TOTAL	51,819	8.6	155,400.00	.610259	94.83
If 65 or over, and the	nis is your prima	ry residence, you may be				
eligible for a Sr. Ci	tizen exemption.	You must apply by 3/1.				

Property description(s): 15 06 04

PENALTY SCHEDULE	Penalty/Interest	<u>Amount</u>	Total Due
Due By: 01/31/2014	0.00	2,767.38	2,767.38
02/28/2014	27.67	2,767.38	2,795.05
03/31/2014	55.35	2,767.38	2,822.73

TOTAL TAXES DUE

\$2,767.38

Apply For Third Party Notification By: 12/15/2014

CHECK BOX [] AND RETURN ENTIRE BILL FOR RECEIPT

2014 TOWN & COUNTY TAXES RECEIVER'S STUB

Pay By: 01/31/2014 0.00 2,767.38

2,767.38 02/28/2014 27.67 2,767.38 2,795.05 03/31/2014 55.35 2,767.38 2,822.73

044200 5.004-1-15.22 **Bank Code**

Bill No.

TOTAL TAXES DUE \$2,767.38

000432

George Steven D George Lynn M 1889 Clear Meadow Dr Freedom, NY 14065

Freedom

Yorkshire/pioneer

1889 Clear Meadow Dr

Town of:

School:

Property Address:



* For Fiscal Year 01/01/2014 to 12/31/2014

* Warrant Date 12/11/2013

Bill No. Sequence No.

Page No.

000433

386 1 of 1

MAKE CHECKS PAYABLE TO:

Freedom Tax Collector 1188 Eagle Street POB 89 Sandusky, NY 14133

716-492-0961 ext 1

TO PAY IN PERSON

1188 Eagle St Mon 9:00AM-1PM Wed 1-4PM (Jan only)

Thurs 1-4PM (Jan only) & 6-9PM Fri 9:00AM-1PM

Sat 9:00AM - Noon

Geris William 968 Newton St Irving, NY 14081

SWIS S/B/L ADDRESS & LEGAL DESCRIPTION & CK DIGIT

044200 14.001-1-8 Address: Cheney Rd Town of: Freedom

School: Yorkshire/pioneer

NYS Tax & Finance School District Code: 314 - Rural vac<10 Roll Sect. 1

Parcel Dimensions: 100.00 X 215.00

Account No. 0266

Bank Code

CNTY 19,991,024 **Estimated State Aid:**

7,600

7,600

100.00

TOWN 101,000

PROPERTY TAXPAYER'S BILL OF RIGHTS

The Total Assessed Value of this property is:

For more information, call your assessor at 716/492-0961

The Uniform Percentage of Value used to establish assessments in your municipality was:

The assessor estimates the Full Market Value of this property as of July 1, 2012 was:

If you feel your assessment is too high, you have the right to seek a reduction in the future. For further information, please talk to your assessor or go to www.cattco.org/real_property. Please note that the period for filing complaints on the above assessment has passed.

Value Tax Purpose Full Value Estimate Value Tax Purpose Exemption Exemption Full Value Estimate

PROPERTY TAX Taxing Purpose	<u>ES</u>	Total Tax Levy	% Change From <u>Prior Year</u>	Taxable Assessed Value or Units	Rates per \$1000 or per Unit	Tax Amount
County Tax - 2014		974,852	6.0	7,600.00	8.311893	63.17
Medicaid		572,071	-1.1	7,600.00	4.877657	37.07
Town Tax - 2014		470,669	0.5	7,600.00	4.008312	30.46
Arcade Fire	TOTAL	51,819	8.6	7,600.00	.610259	4.64
If 65 or over, and this is your primary residence, you may be						
eligible for a Sr. Cit	tizen exemption.	You must apply by 3/1.				

Property description(s): 06 06 04

PENALTY SCHEDULE	Penalty/Interest	Amount	Total Due	TOTAL TAXES DIE
Due By: 01/31/2014	0.00	135.34	135.34	TOTAL TAXES DUE
02/28/2014	1.35	135.34	136.69	
03/31/2014	2.71	135.34	138.05	

\$135.34

Apply For Third Party Notification By: 12/15/2014

CHECK BOX [] AND RETURN ENTIRE BILL FOR RECEIPT

		2014 TOWN &	COUNTY TA	XES		Bill No.	000433
Town of:	Freedom	RECEIVER	S STUB			044200	14.001-1-8
School:	Yorkshire/pioneer	Pay By: 01/31/2014	0.00	135.34	135.34	Bank Code	
Property Address:	Chenev Rd	02/28/2014	1.35	135.34	136.69	TOTAL T	AXES DUE
1	eneme, ru	03/31/2014	2.71	135.34	138.05		\$135.34

Geris William 968 Newton St Irving, NY 14081



* For Fiscal Year 01/01/2014 to 12/31/2014

* Warrant Date 12/11/2013

Bill No. Sequence No.

000434 387

Page No.

1 of 1

MAKE CHECKS PAYABLE TO:

Freedom Tax Collector 1188 Eagle Street POB 89 Sandusky, NY 14133

716-492-0961 ext 1

TO PAY IN PERSON

1188 Eagle St Mon 9:00AM-1PM

Wed 1-4PM (Jan only)

Thurs 1-4PM (Jan only) & 6-9PM

Fri 9:00AM-1PM Sat 9:00AM - Noon

Gernatt Asphalt Prod Inc 13870 Taylor Rd Collins, NY 14034

SWIS S/B/L ADDRESS & LEGAL DESCRIPTION & CK DIGIT

14.001-2-13.2 044200 Address: 11216 Rte 98 Town of: Freedom

School: Yorkshire/pioneer

NYS Tax & Finance School District Code:

720 - Mine/quarry Roll Sect. 1

Parcel Acreage: Account No.

Bank Code

Estimated State Aid: TOWN 101,000

394,000

100.00

394,000

CNTY 19,991,024

38.70

PROPERTY TAXPAYER'S BILL OF RIGHTS

The Total Assessed Value of this property is:

The Uniform Percentage of Value used to establish assessments in your municipality was:

The assessor estimates the Full Market Value of this property as of July 1, 2012 was:

If you feel your assessment is too high, you have the right to seek a reduction in the future. For further information, please talk to your assessor or go to www.cattco.org/real_property. Please note that the period for filing complaints on the above assessment has passed.

For more information, call your assessor at 716/492-0961

Value Tax Purpose Full Value Estimate Value Exemption Exemption Tax Purpose Full Value Estimate

PROPERTY TAXES Taxing Purpose	Total Tax Levy	% Change From <u>Prior Year</u>	Taxable Assessed Value or Units	Rates per \$1000 or per Unit	Tax Amount
County Tax - 2014	974,852	6.0	394,000.00	8.311893	3,274.89
Medicaid	572,071	-1.1	394,000.00	4.877657	1,921.80
Town Tax - 2014	470,669	0.5	394,000.00	4.008312	1,579.27
Arcade Fire TOTAL	51,819	8.6	394,000.00	.610259	240.44
If 65 or over, and this is your primary residence, you may be					
eligible for a Sr. Citizen exemp	otion. You must apply by 3/1.				

Property description(s): 29/30 06 03

PENALTY SCHEDULE	Penalty/Interest	<u>Amount</u>	Total Due	T
Due By: 01/31/2014	0.00	7,016.40	7,016.40	T
02/28/2014	70.16	7,016.40	7,086.56	
03/31/2014	140.33	7,016.40	7,156.73	

OTAL TAXES DUE

\$7,016.40

Apply For Third Party Notification By: 12/15/2014

CHECK BOX [] AND RETURN ENTIRE BILL FOR RECEIPT

2014 TOWN & COUNTY TAXES RECEIVER'S STUB Town of: Freedom Pay By: 01/31/2014 0.00 7.016.40 7.016.40 School: Yorkshire/pioneer 02/28/2014 70.16 7,016.40 7,086.56 Property Address: 11216 Rte 98

140.33 03/31/2014 7,016.40 7,156.73

TOTAL TAXES DUE

044200 14.001-2-13.2

Bill No.

Bank Code

\$7,016.40

000434

Gernatt Asphalt Prod Inc 13870 Taylor Rd Collins, NY 14034



* For Fiscal Year 01/01/2014 to 12/31/2014

* Warrant Date 12/11/2013

Bill No. Sequence No.

000435

Page No.

388 1 of 1

MAKE CHECKS PAYABLE TO:

Freedom Tax Collector 1188 Eagle Street POB 89 Sandusky, NY 14133

716-492-0961 ext 1

TO PAY IN PERSON

1188 Eagle St Mon 9:00AM-1PM Wed 1-4PM (Jan only)

Thurs 1-4PM (Jan only) & 6-9PM

Fri 9:00AM-1PM Sat 9:00AM - Noon

Gernatt Asphalt Products Inc

13870 Taylor Rd Collins, NY 14034

SWIS S/B/L ADDRESS & LEGAL DESCRIPTION & CK DIGIT

14.001-1-19.2 044200

Address: Maple Grove Rd

Town of: Freedom

School: Yorkshire/pioneer

NYS Tax & Finance School District Code:

720 - Mine/quarry Roll Sect. 1

Parcel Acreage: Account No.

25.45

Bank Code

Estimated State Aid:

CNTY 19,991,024

TOWN 101,000

PROPERTY TAXPAYER'S BILL OF RIGHTS

The Total Assessed Value of this property is:

65,200 The Uniform Percentage of Value used to establish assessments in your municipality was: 100.00 The assessor estimates the Full Market Value of this property as of July 1, 2012 was: 65,200

If you feel your assessment is too high, you have the right to seek a reduction in the future. For further information, please talk to your assessor or go to www.cattco.org/real_property. Please note that the period for filing complaints

on the above assessment has passed.

<u>Exemption</u>	Value Tax Purpose	Full Value Estimate	Exemption Exemption	Value	Tax Purpose	Full Value Estimate
Ag Dist	42,491 CO/TOWN/SCH	42,491				

PROPERTY TAX Taxing Purpose	<u>ES</u>	Total Tax Levy	% Change From <u>Prior Year</u>	Taxable Assessed Value or Units	Rates per \$1000 or per Unit	<u>Tax Amount</u>
County Tax - 2014		974,852	6.0	22,709.00	8.311893	188.75
Medicaid		572,071	-1.1	22,709.00	4.877657	110.77
Town Tax - 2014		470,669	0.5	22,709.00	4.008312	91.02
Arcade Fire	TOTAL	51,819	8.6	65,200.00	.610259	39.79
If 65 or over, and this is your primary residence, you may be						
eligible for a Sr. Ci	tizen exemption.	You must apply by 3/1.				

MAY BE SUBJECT TO PAYMENT UNDER AG DIST LAW UNTIL 2017

For more information, call your assessor at 716/492-0961

Property description(s): 37 06 03

PENALTY SCHEDULE	Penaity/Interest	Amount	Total Due	TOT
Due By: 01/31/2014	0.00	430.33	430.33	TOT
02/28/2014	4.30	430.33	434.63	
03/31/2014	8.61	430.33	438.94	

TAL TAXES DUE

\$430.33

Apply For Third Party Notification By: 12/15/2014

CHECK BOX [] AND RETURN ENTIRE BILL FOR RECEIPT

Bill No. 000435 2014 TOWN & COUNTY TAXES 044200 14.001-1-19.2 RECEIVER'S STUB Town of: Freedom 430,33 Bank Code Pay By: 01/31/2014 0.00 430.33 School: Yorkshire/pioneer 02/28/2014 4.30 430.33 434.63 Property Address: Maple Grove Rd TOTAL TAXES DUE 03/31/2014 430.33 438.94 8.61 \$430.33

Gernatt Asphalt Products Inc 13870 Taylor Rd Collins, NY 14034

* For Fiscal Year 01/01/2014 to 12/31/2014

* Warrant Date 12/11/2013

Bill No. Sequence No.

000436

389

Page No. 1 of 1

MAKE CHECKS PAYABLE TO:

Freedom Tax Collector 1188 Eagle Street POB 89

Sandusky, NY 14133

716-492-0961 ext 1

TO PAY IN PERSON 1188 Eagle St Mon 9:00AM-1PM

Wed 1-4PM (Jan only)

Thurs 1-4PM (Jan only) & 6-9PM

Fri 9:00AM-1PM Sat 9:00AM - Noon

School: Yorkshire/pioneer NYS Tax & Finance School District Code:

Freedom

14.001-2-13.1

Rte 98 (Off)

105 - Vac farmland Roll Sect. 1

SWIS S/B/L ADDRESS & LEGAL DESCRIPTION & CK DIGIT

Parcel Acreage: 134.50

Account No.

Bank Code

044200

Address:

Town of:

Estimated State Aid:

158,900

100.00

158,900

TOWN 101,000

CNTY 19,991,024

PROPERTY TAXPAYER'S BILL OF RIGHTS

The Total Assessed Value of this property is:

The Uniform Percentage of Value used to establish assessments in your municipality was:

13870 Taylor Rd Collins, NY 14034

Gernatt Asphalt Products Inc

The assessor estimates the Full Market Value of this property as of July 1, 2012 was:

If you feel your assessment is too high, you have the right to seek a reduction in the future. For further information,

please talk to your assessor or go to www.cattco.org/real_property. Please note that the period for filing complaints on the above assessment has passed.

Value Tax Purpose Full Value Estimate Value Exemption Exemption Tax Purpose Full Value Estimate Ag Distout 47,651 CO/TOWN/SCH 47,651

PROPERTY TAXE <u>Taxing Purpose</u>	<u>es</u>	Total Tax Levy	% Change From <u>Prior Year</u>	Taxable Assessed Value or Units	Rates per \$1000 or per Unit	Tax Amount
County Tax - 2014		974,852	6.0	111,249.00	8.311893	924.69
Medicaid		572,071	-1.1	111,249.00	4.877657	542.63
Town Tax - 2014		470,669	0.5	111,249.00	4.008312	445.92
Arcade Fire	TOTAL	51,819	8.6	158,900.00	.610259	96.97
If 65 or over, and thi	s is your prima	ry residence, you may be				
eligible for a Sr. Citi	zen exemption.	You must apply by 3/1.				

MAY BE SUBJECT TO PAYMENT UNDER AG DIST LAW UNTIL 2020

For more information, call your assessor at 716/492-0961

Property description(s): 29/30 06 05

PENALTY SCHEDULE	Penalty/Interest	Amount	Total Due	TOTAL TAVECDIE
Due By: 01/31/2014	0.00	2,010.21	2,010.21	TOTAL TAXES DUE
02/28/2014	20.10	2,010.21	2,030.31	
03/31/2014	40.20	2,010.21	2,050.41	

\$2,010.21

Apply For Third Party Notification By: 12/15/2014

CHECK BOX [] AND RETURN ENTIRE BILL FOR RECEIPT

2014 TOWN & COUNTY TAXES RECEIVER'S STUB Town of: Freedom

Pay By: 01/31/2014 02/28/2014 03/31/2014 2.010.21 2,010.21 2,010.21

0.00

20.10

40.20

2.010.21 2,030.31 2,050.41

Bill No. 000436 044200 14.001-2-13.1

Bank Code

TOTAL TAXES DUE \$2,010.21

Gernatt Asphalt Products Inc 13870 Taylor Rd Collins, NY 14034

Yorkshire/pioneer

Rte 98 (Off)

School:

Property Address:



* For Fiscal Year 01/01/2014 to 12/31/2014

* Warrant Date 12/11/2013

Bill No. Sequence No.

000437 390

Page No.

1 of 1

MAKE CHECKS PAYABLE TO:

Freedom Tax Collector 1188 Eagle Street POB 89 Sandusky, NY 14133

716-492-0961 ext 1

TO PAY IN PERSON

1188 Eagle St Mon 9:00AM-1PM

Wed 1-4PM (Jan only)

Thurs 1-4PM (Jan only) & 6-9PM

Fri 9:00AM-1PM

Sat 9:00AM - Noon

Gernatt Asphalt Products Inc

13870 Taylor Rd Collins, NY 14034

SWIS S/B/L ADDRESS & LEGAL DESCRIPTION & CK DIGIT

14.001-3-5.2 044200

Address: Rte 98 Town of: Freedom

School: Yorkshire/pioneer

NYS Tax & Finance School District Code:

720 - Mine/quarry Roll Sect. 1

Parcel Acreage: 20.34

Account No.

Bank Code

Estimated State Aid:

213,300

100.00

CNTY 19,991,024

TOWN 101,000

PROPERTY TAXPAYER'S BILL OF RIGHTS

The Total Assessed Value of this property is:

The Uniform Percentage of Value used to establish assessments in your municipality was:

The assessor estimates the Full Market Value of this property as of July 1, 2012 was:

213,300 If you feel your assessment is too high, you have the right to seek a reduction in the future. For further information, please talk to your assessor or go to www.cattco.org/real_property. Please note that the period for filing complaints

on the above assessment has passed.

Value Tax Purpose Full Value Estimate Value Exemption Exemption Tax Purpose Full Value Estimate

PROPERTY TAXES <u>Taxing Purpose</u>	Total Tax Levy	% Change From <u>Prior Year</u>	Taxable Assessed Value or Units	Rates per \$1000 or per Unit	Tax Amount	
County Tax - 2014	974,852	6.0	213,300.00	8.311893	1,772.93	
Medicaid	572,071	-1.1	213,300.00	4.877657	1,040.40	
Town Tax - 2014	470,669	0.5	213,300.00	4.008312	854.97	
Arcade Fire TOTAL	51,819	8.6	213,300.00	.610259	130.17	
If 65 or over, and this is your primary residence, you may be						

eligible for a Sr. Citizen exemption. You must apply by 3/1. For more information, call your assessor at 716/492-0961

Property description(s): 29 06 03

Penaity/Interest	<u>Amount</u>	<u> 1 otai Due</u>
0.00	3,798.47	3,798.47
37.98	3,798.47	3,836.45
75.97	3,798.47	3,874.44
	0.00 37.98	0.00 3,798.47 37.98 3,798.47

TOTAL TAXES DUE

\$3,798.47

Apply For Third Party Notification By: 12/15/2014

CHECK BOX [] AND RETURN ENTIRE BILL FOR RECEIPT

2014 TOWN & COUNTY TAXES RECEIVER'S STUB

03/31/2014

Pay By: 01/31/2014 0.00 3,798.47 02/28/2014 37.98 3,798.47

75.97

3,798,47 3,836.45 3,874.44

044200 14.001-3-5.2

Bank Code

Bill No.

TOTAL TAXES DUE

\$3,798.47

000437

Gernatt Asphalt Products Inc 13870 Taylor Rd Collins, NY 14034

Freedom

Rte 98

Yorkshire/pioneer

Town of:

School:

Property Address:



3,798.47

* For Fiscal Year 01/01/2014 to 12/31/2014

* Warrant Date 12/11/2013

Bill No. Sequence No.

Page No.

MAKE CHECKS PAYABLE TO:

Freedom Tax Collector 1188 Eagle Street POB 89 Sandusky, NY 14133

716-492-0961 ext 1

TO PAY IN PERSON

1188 Eagle St Mon 9:00AM-1PM Wed 1-4PM (Jan only)

Thurs 1-4PM (Jan only) & 6-9PM

Fri 9:00AM-1PM Sat 9:00AM - Noon

Gernatt Asphalt Products Inc.

13870 Taylor Rd Collins, NY 14034

SWIS S/B/L ADDRESS & LEGAL DESCRIPTION & CK DIGIT

14.001-2-12.6 044200 Address: 951 Hughes Rd Town of: Freedom

School: Yorkshire/pioneer

NYS Tax & Finance School District Code:

322 - Rural vac>10 Roll Sect. 1

76.45

Parcel Acreage: 1503

Account No.

Bank Code

CNTY 19,991,024 **Estimated State Aid:**

TOWN 101,000

PROPERTY TAXPAYER'S BILL OF RIGHTS

The Total Assessed Value of this property is:

98,500 The Uniform Percentage of Value used to establish assessments in your municipality was: 100.00 The assessor estimates the Full Market Value of this property as of July 1, 2012 was: 98,500

If you feel your assessment is too high, you have the right to seek a reduction in the future. For further information, please talk to your assessor or go to www.cattco.org/real_property. Please note that the period for filing complaints on the above assessment has passed.

Exemption	<u>Value</u>	Tax Purpose	Full Value Estimate	Exemption	<u>Value</u>	Tax Purpose	Full Value Estimate
-----------	--------------	-------------	---------------------	------------------	--------------	-------------	---------------------

PROPERTY TAXES <u>Taxing Purpose</u>	<u>Total Tax Levy</u>	% Change From <u>Prior Year</u>	Taxable Assessed Value or Units	Rates per \$1000 or per Unit	Tax Amount	
County Tax - 2014	974,852	6.0	98,500.00	8.311893	818.72	
Medicaid	572,071	-1.1	98,500.00	4.877657	480.45	
Town Tax - 2014	470,669	0.5	98,500.00	4.008312	394.82	
Arcade Fire TOTAL	51,819	8.6	98,500.00	.610259	60.11	
If 65 or over, and this is your primary residence, you may be						
eligible for a Sr. Citizen exemption.	You must apply by 3/1.					
For more information, call your asso	essor at 716/492-0961					

PENALTY SCHEDULE	Penalty/Interest	Amount	Total Due	TOTAL TAXES DUE
Due By: 01/31/2014	0.00	1,754.10	1,754.10	IOIAL IAXES DUE
02/28/2014	17.54	1,754.10	1,771.64	
03/31/2014	35.08	1.754.10	1 789 18	

\$1,754.10

Apply For Third Party Notification By: 12/15/2014

CHECK BOX [] AND RETURN ENTIRE BILL FOR RECEIPT

Bill No. 000438 2014 TOWN & COUNTY TAXES 044200 14.001-2-12.6 RECEIVER'S STUB Town of: Freedom Pay By: 01/31/2014 **Bank Code** 0.00 1.754.10 1.754.10 School: Yorkshire/pioneer 02/28/2014 17.54 1,754.10 1,771.64 Property Address: 951 Hughes Rd TOTAL TAXES DUE 03/31/2014 35.08 1,754.10 1,789.18 \$1,754.10

Gernatt Asphalt Products Inc.

13870 Taylor Rd Collins, NY 14034



* For Fiscal Year 01/01/2014 to 12/31/2014

* Warrant Date 12/11/2013

Bill No. Sequence No.

3.96

000439 392

Page No.

1 of 1

MAKE CHECKS PAYABLE TO:

Freedom Tax Collector 1188 Eagle Street POB 89 Sandusky, NY 14133

716-492-0961 ext 1

TO PAY IN PERSON

Wed 1-4PM (Jan only)

Thurs 1-4PM (Jan only) & 6-9PM

1188 Eagle St Mon 9:00AM-1PM

Fri 9:00AM-1PM Sat 9:00AM - Noon

Gernatt Asphalt Products Inc.

13870 Taylor Rd Collins, NY 14034

SWIS S/B/L ADDRESS & LEGAL DESCRIPTION & CK DIGIT

14.001-3-7 044200 Address: Rte 98 Town of: Freedom

School: Yorkshire/pioneer

NYS Tax & Finance School District Code:

720 - Mine/quarry Roll Sect. 1

Parcel Acreage:

Account No.

Bank Code

Estimated State Aid:

CNTY 19,991,024

TOWN 101,000

PROPERTY TAXPAYER'S BILL OF RIGHTS

The Total Assessed Value of this property is:

49,600 The Uniform Percentage of Value used to establish assessments in your municipality was: 100.00

The assessor estimates the Full Market Value of this property as of July 1, 2012 was: 49,600 If you feel your assessment is too high, you have the right to seek a reduction in the future. For further information,

please talk to your assessor or go to www.cattco.org/real_property. Please note that the period for filing complaints on the above assessment has passed.

Value Tax Purpose Full Value Estimate Value Exemption Exemption Tax Purpose Full Value Estimate

PROPERTY TAXI Taxing Purpose	ES	Total Tax Levy	% Change From Prior Year	Taxable Assessed Value or Units	Rates per \$1000 or per Unit	Tax Amount
County Tax - 2014		974,852	6.0	49,600.00	8.311893	412.27
Medicaid		572,071	-1.1	49,600.00	4.877657	241.93
Town Tax - 2014		470,669	0.5	49,600.00	4.008312	198.81
Arcade Fire	TOTAL	51,819	8.6	49,600.00	.610259	30.27
If 65 or over, and th	is is your prima	ry residence, you may be				
11 11 1 0 0 0		** 1 1 0/4				

eligible for a Sr. Citizen exemption. You must apply by 3/1. For more information, call your assessor at 716/492-0961

Property description(s): 29 06 03

PENALTY SCHEDULE	Penalty/Interest	Amount	Total Due	тот
Due By: 01/31/2014	0.00	883.28	883.28	TOT
02/28/2014	8.83	883.28	892.11	
03/31/2014	17.67	883.28	900.95	

ΓAL TAXES DUE

17.67

\$883.28

000439

\$883.28

14.001-3-7

044200

Apply For Third Party Notification By: 12/15/2014

900.95

CHECK BOX [] AND RETURN ENTIRE BILL FOR RECEIPT

Bill No. 2014 TOWN & COUNTY TAXES RECEIVER'S STUB Town of: Freedom Pay By: 01/31/2014 **Bank Code** 0.00 883.28 883.28 School: Yorkshire/pioneer 02/28/2014 8.83 883.28 892.11 Property Address: TOTAL TAXES DUE Rte 98

03/31/2014

Gernatt Asphalt Products Inc.

13870 Taylor Rd Collins, NY 14034



883.28

* For Fiscal Year 01/01/2014 to 12/31/2014

* Warrant Date 12/11/2013

Bill No. Sequence No.

000440 393

Page No.

1 of 1

MAKE CHECKS PAYABLE TO:

Freedom Tax Collector

Sandusky, NY 14133

1188 Eagle Street POB 89

TO PAY IN PERSON 1188 Eagle St Mon 9:00AM-1PM

Wed 1-4PM (Jan only)

Thurs 1-4PM (Jan only) & 6-9PM

Fri 9:00AM-1PM

716-492-0961 ext 1 Sat 9:00AM - Noon

> Gernatt Asphalt Products, Inc. 13870 Taylor Rd Colliins, NY 14034

SWIS S/B/L ADDRESS & LEGAL DESCRIPTION & CK DIGIT

14.001-3-9 044200 Address: Rte 98 Town of: Freedom

School: Yorkshire/pioneer

NYS Tax & Finance School District Code:

96,800

100.00

96,800

322 - Rural vac>10 Roll Sect. 1

Parcel Acreage:

Account No.

Bank Code

CNTY 19,991,024 **Estimated State Aid:**

50.89

TOWN 101,000

PROPERTY TAXPAYER'S BILL OF RIGHTS

The Total Assessed Value of this property is:

The Uniform Percentage of Value used to establish assessments in your municipality was: The assessor estimates the Full Market Value of this property as of July 1, 2012 was:

If you feel your assessment is too high, you have the right to seek a reduction in the future. For further information, please talk to your assessor or go to www.cattco.org/real_property. Please note that the period for filing complaints

on the above assessment has passed.

on the above asses	ssinciit iia	s passeu.					
Exemption	Value	Tax Purpose	Full Value Estimate	Exemption	Value	Tax Purpose	Full Value Estimate

PROPERTY TAXES Taxing Purpose	<u>S</u>	Total Tax Levy	% Change From <u>Prior Year</u>	Taxable Assessed Value or Units	Rates per \$1000 or per Unit	Tax Amount	
County Tax - 2014		974,852	6.0	96,800.00	8.311893	804.59	
Medicaid		572,071	-1.1	96,800.00	4.877657	472.16	
Town Tax - 2014		470,669	0.5	96,800.00	4.008312	388.00	
Arcade Fire	TOTAL	51,819	8.6	96,800.00	.610259	59.07	
If 65 or over, and this	is your prima	ry residence, you may be					
eligible for a Sr. Citize	eligible for a Sr. Citizen exemption. You must apply by 3/1.						
For more information,	, call your asse	essor at 716/492-0961					

Property description(s): 29/30 06 03

PENALTY SCHEDULE	Penalty/Interest	<u>Amount</u>	Total Due	TOTAL TAVECDIE
Due By: 01/31/2014	0.00	1,723.82	1,723.82	TOTAL TAXES DUE
02/28/2014	17.24	1,723.82	1,741.06	
03/31/2014	34.48	1.723.82	1.758.30	

\$1,723.82

Apply For Third Party Notification By: 12/15/2014

CHECK BOX [] AND RETURN ENTIRE BILL FOR RECEIPT

Bill No. 000440 2014 TOWN & COUNTY TAXES 044200 RECEIVER'S STUB 14.001-3-9 Town of: Freedom Pay By: 01/31/2014 **Bank Code** 0.00 1,723.82 1,723.82 School: Yorkshire/pioneer 02/28/2014 17.24 1,723.82 1,741.06 Property Address: TOTAL TAXES DUE Rte 98 03/31/2014 34.48 1,723.82 1,758.30 \$1,723.82

Gernatt Asphalt Products, Inc. 13870 Taylor Rd

Collins, NY 14034



* For Fiscal Year 01/01/2014 to 12/31/2014

* Warrant Date 12/11/2013

Bill No. Sequence No.

000441

Page No.

394 1 of 1

MAKE CHECKS PAYABLE TO:

Freedom Tax Collector 1188 Eagle Street POB 89 Sandusky, NY 14133

716-492-0961 ext 1

TO PAY IN PERSON

1188 Eagle St Mon 9:00AM-1PM

Wed 1-4PM (Jan only)

Thurs 1-4PM (Jan only) & 6-9PM

Fri 9:00AM-1PM Sat 9:00AM - Noon

Gernstl Tracv 11924 North Rd Freedom, NY 14065 SWIS S/B/L ADDRESS & LEGAL DESCRIPTION & CK DIGIT

6.004-1-4.30 044200

Address: Bray Rd Town of: Freedom

School: Yorkshire/pioneer

NYS Tax & Finance School District Code:

81.500

100.00

81.500

210 - 1 Family Res Roll Sect. 1

Parcel Acreage:

Account No.

Bank Code

CNTY 19,991,024 **Estimated State Aid:**

3.25

TOWN 101,000

PROPERTY TAXPAYER'S BILL OF RIGHTS

The Total Assessed Value of this property is:

The Uniform Percentage of Value used to establish assessments in your municipality was:

The assessor estimates the Full Market Value of this property as of July 1, 2012 was:

If you feel your assessment is too high, you have the right to seek a reduction in the future. For further information, please talk to your assessor or go to www.cattco.org/real_property. Please note that the period for filing complaints

on the above assessment has passed.

For more information, call your assessor at 716/492-0961

Value Tax Purpose Full Value Estimate Value Exemption Exemption Tax Purpose Full Value Estimate

PROPERTY TAX Taxing Purpose	<u>ES</u>	Total Tax Levy	% Change From <u>Prior Year</u>	Taxable Assessed Value or Units	Rates per \$1000 or per Unit	Tax Amount
County Tax - 2014		974,852	6.0	81,500.00	8.311893	677.42
Medicaid		572,071	-1.1	81,500.00	4.877657	397.53
Town Tax - 2014		470,669	0.5	81,500.00	4.008312	326.68
Arcade Fire	TOTAL	51,819	8.6	81,500.00	.610259	49.74
If 65 or over, and this is your primary residence, you may be						
eligible for a Sr. Ci	tizen exemption.	You must apply by 3/1.				

Property description(s): 16 06 03

Penaity/Interest	<u>Amount</u>	<u> 1 otai Due</u>
0.00	1,451.37	1,451.37
14.51	1,451.37	1,465.88
29.03	1,451.37	1,480.40
	0.00 14.51	0.00 1,451.37 14.51 1,451.37

TOTAL TAXES DUE

\$1,451.37

Apply For Third Party Notification By: 12/15/2014

CHECK BOX [] AND RETURN ENTIRE BILL FOR RECEIPT

Bill No. 000441 2014 TOWN & COUNTY TAXES 044200 6.004-1-4.30 RECEIVER'S STUB Town of: Freedom Pay By: 01/31/2014 **Bank Code** 0.00 1,451.37 1,451.37 School: Yorkshire/pioneer 02/28/2014 14.51 1,451.37 1,465.88 Property Address: TOTAL TAXES DUE Bray Rd 03/31/2014 29.03 1,451.37 1,480.40 \$1,451.37

Gernstl Tracy 11924 North Rd Freedom, NY 14065



* For Fiscal Year 01/01/2014 to 12/31/2014

* Warrant Date 12/11/2013

Bill No. Sequence No.

000442 395

Page No. 1 of 1

MAKE CHECKS PAYABLE TO:

Freedom Tax Collector 1188 Eagle Street POB 89 Sandusky, NY 14133

716-492-0961 ext 1

TO PAY IN PERSON

1188 Eagle St Mon 9:00AM-1PM Wed 1-4PM (Jan only)

Thurs 1-4PM (Jan only) & 6-9PM

Fri 9:00AM-1PM Sat 9:00AM - Noon

Gernstl Tracy J 11924 North Rd Freedom, NY 14065

SWIS S/B/L ADDRESS & LEGAL DESCRIPTION & CK DIGIT

6.004-1-4.24 044200 Address: 11924 North Rd Town of: Freedom

School: Yorkshire/pioneer

NYS Tax & Finance School District Code:

11.600

100.00

11.600

311 - Res vac land Roll Sect. 1

Parcel Acreage: 4.90

Account No.

Bank Code

CNTY 19,991,024 **Estimated State Aid:**

TOWN 101,000

PROPERTY TAXPAYER'S BILL OF RIGHTS The Total Assessed Value of this property is:

The Uniform Percentage of Value used to establish assessments in your municipality was: The assessor estimates the Full Market Value of this property as of July 1, 2012 was:

If you feel your assessment is too high, you have the right to seek a reduction in the future. For further information, please talk to your assessor or go to www.cattco.org/real_property. Please note that the period for filing complaints

on the above assessment has passed.

on the above asses	ssinciit iia	s passeu.					
Exemption	Value	Tax Purpose	Full Value Estimate	Exemption	Value	Tax Purpose	Full Value Estimate

PROPERTY TAXE	<u>S</u>		% Change From	Taxable Assessed Value or Units	Rates per \$1000	
Taxing Purpose		Total Tax Levy	Prior Year		or per Unit	Tax Amount
County Tax - 2014		974,852	6.0	11,600.00	8.311893	96.42
Medicaid		572,071	-1.1	11,600.00	4.877657	56.58
Town Tax - 2014		470,669	0.5	11,600.00	4.008312	46.50
Arcade Fire	TOTAL	51,819	8.6	11,600.00	.610259	7.08
If 65 or over, and thi	s is your prima	ry residence, you may be				
eligible for a Sr. Citi	zen exemption.	You must apply by 3/1.				
For more information	n, call your ass	essor at 716/492-0961				

Property description(s): 16 06 03

Ff 174.00

PENALTY SCHEDULE	Penalty/Interest	Amount	Total Due
Due By: 01/31/2014	0.00	206.58	206.58
02/28/2014	2.07	206.58	208.65
03/31/2014	4.13	206.58	210.71

TOTAL TAXES DUE

4.13

\$206.58

Apply For Third Party Notification By: 12/15/2014

210.71

CHECK BOX [] AND RETURN ENTIRE BILL FOR RECEIPT

2014 TOWN & COUNTY TAXES RECEIVER'S STUB Town of: Freedom Pay By: 01/31/2014 0.00 206.58 206.58 School: Yorkshire/pioneer 02/28/2014 2.07 206.58 208.65 Property Address: 11924 North Rd

03/31/2014

Gernstl Tracy J 11924 North Rd Freedom, NY 14065



206.58

Bill No. 044200 6.004-1-4.24

000442

Bank Code

TOTAL TAXES DUE

\$206.58

* For Fiscal Year 01/01/2014 to 12/31/2014

* Warrant Date 12/11/2013

Bill No. Sequence No.

4.90

000443

Page No.

396 1 of 1

MAKE CHECKS PAYABLE TO:

Freedom Tax Collector 1188 Eagle Street POB 89 Sandusky, NY 14133

716-492-0961 ext 1

TO PAY IN PERSON

1188 Eagle St Mon 9:00AM-1PM

Wed 1-4PM (Jan only)

Thurs 1-4PM (Jan only) & 6-9PM

Fri 9:00AM-1PM Sat 9:00AM - Noon

Gernstl Tracy J 11924 North Rd Freedom, NY 14065 SWIS S/B/L ADDRESS & LEGAL DESCRIPTION & CK DIGIT

6.004-1-4.32 044200 Address: 11924 North Rd

Town of: Freedom

Yorkshire/pioneer School:

NYS Tax & Finance School District Code:

125,300

100.00

125,300

210 - 1 Family Res Roll Sect. 1

Parcel Acreage: Account No.

Bank Code

Estimated State Aid:

CNTY 19,991,024

TOWN 101,000

PROPERTY TAXPAYER'S BILL OF RIGHTS

The Total Assessed Value of this property is:

The Uniform Percentage of Value used to establish assessments in your municipality was:

The assessor estimates the Full Market Value of this property as of July 1, 2012 was:

If you feel your assessment is too high, you have the right to seek a reduction in the future. For further information, please talk to your assessor or go to www.cattco.org/real_property. Please note that the period for filing complaints

on the above assessment has passed.

For more information, call your assessor at 716/492-0961

Value Tax Purpose Full Value Estimate Value Exemption Exemption Tax Purpose Full Value Estimate

PROPERTY TAX	<u>ES</u>		% Change From	Taxable Assessed Value or Units	Rates per \$1000		
Taxing Purpose		Total Tax Levy	Prior Year		or per Unit	Tax Amount	
County Tax - 2014		974,852	6.0	125,300.00	8.311893	1,041.48	
Medicaid		572,071	-1.1	125,300.00	4.877657	611.17	
Town Tax - 2014		470,669	0.5	125,300.00	4.008312	502.24	
Arcade Fire	TOTAL	51,819	8.6	125,300.00	.610259	76.47	
If 65 or over, and th	If 65 or over, and this is your primary residence, you may be						
eligible for a Sr. Cit	tizen exemption.	You must apply by 3/1.					

Property description(s): 16 06 03

Ff 174.00

PENALTY S	SCHEDULE	Penalty/Interest	Amount	Total Due
Due By: 01	/31/2014	0.00	2,231.36	2,231.36
02	/28/2014	22.31	2,231.36	2,253.67
03	/31/2014	44.63	2,231.36	2,275.99

TOTAL TAXES DUE

\$2,231.36

Apply For Third Party Notification By: 12/15/2014

Freedom

Yorkshire/pioneer

11924 North Rd

CHECK BOX [] AND RETURN ENTIRE BILL FOR RECEIPT

2014 TOWN & COUNTY TAXES

Pay By: 01/31/2014

02/28/2014

03/31/2014

RECEIVER'S STUB

44.63

0.00 2.231.36 22.31 2,231.36 2,231,36 2,253.67

2,275.99

Bill No. 000443 044200 6.004-1-4.32

Bank Code

TOTAL TAXES DUE

\$2,231.36

Gernstl Tracy J 11924 North Rd Freedom, NY 14065

Town of:

School:

Property Address:



2,231.36

* For Fiscal Year 01/01/2014 to 12/31/2014

* Warrant Date 12/11/2013

Bill No. Sequence No.

000444 397

Page No.

397 1 of 1

MAKE CHECKS PAYABLE TO:

Freedom Tax Collector 1188 Eagle Street POB 89 Sandusky, NY 14133

716-492-0961 ext 1

TO PAY IN PERSON

1188 Eagle St Mon 9:00AM-1PM Wed 1-4PM (Jan only)

Thurs 1-4PM (Jan only) & 6-9PM

Fri 9:00AM-1PM Sat 9:00AM - Noon

Gertis Willaim A 11744 Rte 98 Freedom, NY 14065

SWIS S/B/L ADDRESS & LEGAL DESCRIPTION & CK DIGIT

044200 6.003-1-22 Address: 11744 Rte 98 **Town of:** Freedom

School: Yorkshire/pioneer

NYS Tax & Finance School District Code:

106,200

100.00

210 - 1 Family Res **Roll Sect.** 1 **Parcel Dimensions:** 110.00 X 317.00

Account No. 0525

Bank Code

Estimated State Aid:

CNTY 19,991,024

TOWN 101,000

PROPERTY TAXPAYER'S BILL OF RIGHTS

The Total Assessed Value of this property is:

The Uniform Percentage of Value used to establish assessments in your municipality was:

The assessor estimates the **Full Market Value** of this property **as of July 1, 2012 was:** 106,200 If you feel your assessment is too high, you have the right to seek a reduction in the future. For further information, please talk to your assessor or go to www.cattco.org/real_property. Please note that the period for filing complaints

on the above assessment has passed.

For more information, call your assessor at 716/492-0961

Exemption Value Tax Purpose Full Value Estimate Exemption Value Tax Purpose Full Value Estimate

PROPERTY TAX Taxing Purpose	ŒS.	Total Tax Levy	% Change From <u>Prior Year</u>	Taxable Assessed Value or Units	Rates per \$1000 or per Unit	Tax Amount
County Tax - 2014		974,852	6.0	106,200.00	8.311893	882.72
Medicaid		572,071	-1.1	106,200.00	4.877657	518.01
Town Tax - 2014		470,669	0.5	106,200.00	4.008312	425.68
Arcade Fire	TOTAL	51,819	8.6	106,200.00	.610259	64.81
If 65 or over, and the	his is your prima	ry residence, you may be				
eligible for a Sr. Ci	tizen exemption.	You must apply by 3/1.				

Property description(s): 07 06 04

IEDULE <u>Penaity/i</u>	mterest Amo	<u> 10 </u>	tai Due
2014	0.00 1,	891.22	1,891.22
2014	8.91 1,	,891.22	1,910.13
2014 3	7.82 1,	891.22	1,929.04
2	014 014 1	014 0.00 1, 014 18.91 1,	014 0.00 1,891.22 014 18.91 1,891.22

TOTAL TAXES DUE

\$1,891.22

Apply For Third Party Notification By: 12/15/2014

Taxes paid by _____CA CF

CHECK BOX [] AND RETURN ENTIRE BILL FOR RECEIPT

Bill No. 000444 2014 TOWN & COUNTY TAXES RECEIVER'S STUB 044200 6.003-1-22 Town of: Freedom Pay By: 01/31/2014 **Bank Code** 0.00 1.891.22 1.891.22 School: Yorkshire/pioneer 02/28/2014 18.91 1,891.22 1,910.13 Property Address: 11744 Rte 98 TOTAL TAXES DUE 1,891.22 03/31/2014 37.82 1,929.04 \$1,891.22

Gertis Willaim A 11744 Rte 98 Freedom, NY 14065



* For Fiscal Year 01/01/2014 to 12/31/2014

* Warrant Date 12/11/2013

Bill No. Sequence No.

000445

Page No.

398 1 of 1

MAKE CHECKS PAYABLE TO:

Freedom Tax Collector 1188 Eagle Street POB 89 Sandusky, NY 14133

716-492-0961 ext 1

TO PAY IN PERSON

1188 Eagle St Mon 9:00AM-1PM Wed 1-4PM (Jan only)

Thurs 1-4PM (Jan only) & 6-9PM

Fri 9:00AM-1PM Sat 9:00AM - Noon

Gertis William A Gertis Maria 11744 Nys Rte 98 Freedom, NY 14065

SWIS S/B/L ADDRESS & LEGAL DESCRIPTION & CK DIGIT

14.001-1-11.1 044200 Address: Cheney Rd Town of: Freedom

School: Yorkshire/pioneer

NYS Tax & Finance School District Code:

10.500

100.00

10.500

314 - Rural vac<10 Roll Sect. 1

2.45

Parcel Acreage: Account No.

Bank Code

Estimated State Aid:

CNTY 19,991,024

TOWN 101,000

PROPERTY TAXPAYER'S BILL OF RIGHTS

The Total Assessed Value of this property is:

The Uniform Percentage of Value used to establish assessments in your municipality was: The assessor estimates the Full Market Value of this property as of July 1, 2012 was:

If you feel your assessment is too high, you have the right to seek a reduction in the future. For further information, please talk to your assessor or go to www.cattco.org/real_property. Please note that the period for filing complaints

on the above assessment has passed.

For more information, call your assessor at 716/492-0961

Value Tax Purpose Full Value Estimate Value Exemption Exemption Tax Purpose Full Value Estimate

PROPERTY TAX	<u>ES</u>		% Change From	Taxable Assessed Value or Units	Rates per \$1000	
Taxing Purpose		Total Tax Levy	Prior Year	Tunuse Tablessed Value of Chills	or per Unit	Tax Amount
County Tax - 2014		974,852	6.0	10,500.00	8.311893	87.27
Medicaid		572,071	-1.1	10,500.00	4.877657	51.22
Town Tax - 2014		470,669	0.5	10,500.00	4.008312	42.09
School Relevy						159.26
Arcade Fire	TOTAL	51,819	8.6	10,500.00	.610259	6.41
If 65 or over, and the	nis is your prima	ry residence, you may be				
eligible for a Sr. Ci	tizen exemption.	You must apply by 3/1.				

Property description(s): 06 06 04

PENALTY SCHEDULE	Penaity/Interest	<u>Amount</u>	Total Due
Due By: 01/31/2014	0.00	346.25	346.25
02/28/2014	3.46	346.25	349.71
03/31/2014	6.93	346.25	353.18

TOTAL TAXES DUE

\$346.25

Apply For Third Party Notification By: 12/15/2014

CHECK BOX [] AND RETURN ENTIRE BILL FOR RECEIPT

Bill No. 000445 2014 TOWN & COUNTY TAXES 044200 14.001-1-11.1 RECEIVER'S STUB Town of: Freedom Pay By: 01/31/2014 **Bank Code** 0.00 346.25 346.25 School: Yorkshire/pioneer 02/28/2014 3.46 346.25 349.71 Property Address: TOTAL TAXES DUE Cheney Rd 03/31/2014 6.93 346.25 353.18 \$346.25

Gertis William A Gertis Maria 11744 Nvs Rte 98 Freedom, NY 14065



* For Fiscal Year 01/01/2014 to 12/31/2014

* Warrant Date 12/11/2013

Bill No. Sequence No.

Page No.

000447 399

1 of 1

MAKE CHECKS PAYABLE TO:

TO PAY IN PERSON 1188 Eagle St Mon 9:00AM-1PM

> Wed 1-4PM (Jan only) Thurs 1-4PM (Jan only) & 6-9PM

Fri 9:00AM-1PM Sat 9:00AM - Noon

716-492-0961 ext 1

Freedom Tax Collector

Sandusky, NY 14133

1188 Eagle Street POB 89

Gibson Frederick Gibson Judy 526 Irving Dr Lewiston, NY 14092 SWIS S/B/L ADDRESS & LEGAL DESCRIPTION & CK DIGIT

6.003-4-26.2 044200 Address: Sunrise Ln Town of: Freedom

Yorkshire/pioneer School:

NYS Tax & Finance School District Code: 314 - Rural vac<10 Roll Sect. 1

7,700

7,700

100.00

Parcel Dimensions: 143.20 X 0.00

Account No.

Bank Code

Estimated State Aid:

CNTY 19,991,024 TOWN 101,000

PROPERTY TAXPAYER'S BILL OF RIGHTS

The Total Assessed Value of this property is:

For more information, call your assessor at 716/492-0961

The Uniform Percentage of Value used to establish assessments in your municipality was: The assessor estimates the Full Market Value of this property as of July 1, 2012 was:

If you feel your assessment is too high, you have the right to seek a reduction in the future. For further information, please talk to your assessor or go to www.cattco.org/real_property. Please note that the period for filing complaints on the above assessment has passed.

Value Tax Purpose Full Value Estimate Value Exemption Exemption Tax Purpose Full Value Estimate

PROPERTY TAXE	<u>S</u>		% Change From	Taxable Assessed Value or Units	Rates per \$1000	
Taxing Purpose		Total Tax Levy	Prior Year	Tunus Tabbesseu Vunue of Chins	or per Unit	Tax Amount
County Tax - 2014		974,852	6.0	7,700.00	8.311893	64.00
Medicaid		572,071	-1.1	7,700.00	4.877657	37.56
Town Tax - 2014		470,669	0.5	7,700.00	4.008312	30.86
Arcade Fire	TOTAL	51,819	8.6	7,700.00	.610259	4.70
If 65 or over, and this	s is your prima	ry residence, you may be				
eligible for a Sr. Citiz	zen exemption.	You must apply by 3/1.				

Property description(s): 32 06 03

renaity/interest	Amount	1 otai Due
0.00	137.12	137.12
1.37	137.12	138.49
2.74	137.12	139.86
	0.00 1.37	0.00 137.12 1.37 137.12

TOTAL TAXES DUE

\$137.12

Apply For Third Party Notification By: 12/15/2014

CHECK BOX [] AND RETURN ENTIRE BILL FOR RECEIPT

Bill No. 000447 2014 TOWN & COUNTY TAXES 044200 6.003-4-26.2 RECEIVER'S STUB Town of: Freedom 137.12 Bank Code Pay By: 01/31/2014 0.00 137.12 School: Yorkshire/pioneer 02/28/2014 1.37 137.12 138.49 Property Address: TOTAL TAXES DUE Sunrise Ln 03/31/2014 2.74 137.12 139.86 \$137.12

Gibson Frederick Gibson Judy 526 Irving Dr Lewiston, NY 14092



* For Fiscal Year 01/01/2014 to 12/31/2014

* Warrant Date 12/11/2013

Bill No. Sequence No.

000449

Page No.

400 1 of 1

MAKE CHECKS PAYABLE TO:

Freedom Tax Collector 1188 Eagle Street POB 89 Sandusky, NY 14133

716-492-0961 ext 1

TO PAY IN PERSON

1188 Eagle St Mon 9:00AM-1PM

Wed 1-4PM (Jan only)

Thurs 1-4PM (Jan only) & 6-9PM

Fri 9:00AM-1PM Sat 9:00AM - Noon

Gilbert Edward S Gilbert Deborah M

11354 Brown School House Freedom, NY 14065

SWIS S/B/L ADDRESS & LEGAL DESCRIPTION & CK DIGIT

13.002-1-5.2 044200

11354 Brown School House Rd Address:

Town of: Freedom

School: Yorkshire/pioneer

NYS Tax & Finance School District Code:

210 - 1 Family Res Roll Sect. 1

Parcel Acreage: 9.50

Account No.

Bank Code

CNTY 19,991,024 **Estimated State Aid:**

91,100

100.00

91,100

TOWN 101,000

PROPERTY TAXPAYER'S BILL OF RIGHTS

The Total Assessed Value of this property is:

The Uniform Percentage of Value used to establish assessments in your municipality was: The assessor estimates the Full Market Value of this property as of July 1, 2012 was:

If you feel your assessment is too high, you have the right to seek a reduction in the future. For further information, please talk to your assessor or go to www.cattco.org/real_property. Please note that the period for filing complaints on the above assessment has passed.

For more information, call your assessor at 716/492-0961

Value Tax Purpose Full Value Estimate Value Exemption Exemption Tax Purpose Full Value Estimate

PROPERTY TAXI	ES		% Change From	Taxable Assessed Value or Units	Rates per \$1000	
Taxing Purpose		Total Tax Levy	Prior Year	Tunuse Tablessed Value of Chills	or per Unit	Tax Amount
County Tax - 2014		974,852	6.0	91,100.00	8.311893	757.21
Medicaid		572,071	-1.1	91,100.00	4.877657	444.35
Town Tax - 2014		470,669	0.5	91,100.00	4.008312	365.16
Arcade Fire	TOTAL	51,819	8.6	91,100.00	.610259	55.59
If 65 or over, and th	is is your prima	ry residence, you may be				
eligible for a Sr. Cit	izen exemption.	You must apply by 3/1.				

Property description(s): 14 06 04

Penaity/Interest	Amount	<u> 1 otal Due</u>
0.00	1,622.31	1,622.31
16.22	1,622.31	1,638.53
32.45	1,622.31	1,654.76
	0.00 16.22	0.00 1,622.31 16.22 1,622.31

TOTAL TAXES DUE

\$1,622.31

\$1,622.31

Apply For Third Party Notification By: 12/15/2014

CHECK BOX [] AND RETURN ENTIRE BILL FOR RECEIPT

Bill No. 000449 2014 TOWN & COUNTY TAXES 044200 13.002-1-5.2 RECEIVER'S STUB Town of: Freedom Pay By: 01/31/2014 **Bank Code** 0.00 1,622,31 1,622,31 School: Yorkshire/pioneer 02/28/2014 16.22 1,622.31 1,638.53 Property Address: 11354 Brown School House Rd TOTAL TAXES DUE 03/31/2014 32.45 1,622.31 1,654.76

Gilbert Edward S Gilbert Deborah M 11354 Brown School House Freedom, NY 14065



* For Fiscal Year 01/01/2014 to 12/31/2014

* Warrant Date 12/11/2013

Bill No. Sequence No.

000451

Page No. 1 of 1

401

MAKE CHECKS PAYABLE TO:

Freedom Tax Collector 1188 Eagle Street POB 89 Sandusky, NY 14133

716-492-0961 ext 1

TO PAY IN PERSON

Wed 1-4PM (Jan only)

Thurs 1-4PM (Jan only) & 6-9PM

1188 Eagle St Mon 9:00AM-1PM

Fri 9:00AM-1PM Sat 9:00AM - Noon

Glen Phillippi Lumber Company

10968 Rte. 98

Freedom, NY 14065

SWIS S/B/L ADDRESS & LEGAL DESCRIPTION & CK DIGIT

044200 14.002-2-19 Address: Freedom Rd Town of: Freedom

Yorkshire/pioneer School:

NYS Tax & Finance School District Code:

444 - Lumber yd/ml Roll Sect. 1

Parcel Acreage: 2.61

210,000

100.00

210,000

Account No.

Bank Code

CNTY 19,991,024 **Estimated State Aid:**

TOWN 101,000

PROPERTY TAXPAYER'S BILL OF RIGHTS

The Total Assessed Value of this property is:

The Uniform Percentage of Value used to establish assessments in your municipality was:

The assessor estimates the Full Market Value of this property as of July 1, 2012 was:

If you feel your assessment is too high, you have the right to seek a reduction in the future. For further information, please talk to your assessor or go to www.cattco.org/real_property. Please note that the period for filing complaints on the above assessment has passed.

<u>Exemption</u> <u>Value Tax Purpose Full Value Estimate</u> <u>Exemption</u> <u>Value Tax Purpose Full Value Stimate</u> <u>Exemption</u>	Value Estimate
---	----------------

PROPERTY TAX	<u>ES</u>		% Change From	Taxable Assessed Value or Units	Rates per \$1000	
Taxing Purpose		Total Tax Levy	Prior Year	Tunuse Tablessed Value of Chills	or per Unit	Tax Amount
County Tax - 2014		974,852	6.0	210,000.00	8.311893	1,745.50
Medicaid		572,071	-1.1	210,000.00	4.877657	1,024.31
Town Tax - 2014		470,669	0.5	210,000.00	4.008312	841.75
Arcade Fire	TOTAL	51,819	8.6	210,000.00	.610259	128.15
If 65 or over, and the	nis is your prima	ry residence, you may be				
eligible for a Sr. Ci	tizen exemption	You must apply by 3/1.				
For more informati	on, call your ass	essor at 716/492-0961				

Property description(s): 13 06 03

PENALTY SCHEDULE	Penalty/Interest	Amount	Total Due	
Due By: 01/31/2014	0.00	3,739.71	3,739.71	
02/28/2014	37.40	3,739.71	3,777.11	
03/31/2014	74.79	3,739.71	3,814.50	

TOTAL TAXES DUE

\$3,739.71

Apply For Third Party Notification By: 12/15/2014

CHECK BOX [] AND RETURN ENTIRE BILL FOR RECEIPT

2014 TOWN & COUNTY TAXES RECEIVER'S STUB

Pay By: 01/31/2014 0.00 3,739,71 3,739,71 02/28/2014 37.40 3,739.71 03/31/2014 74.79 3,739.71

Bank Code 3,777.11 3,814.50

Bill No.

044200

TOTAL TAXES DUE

\$3,739.71

000451

14.002-2-19

Glen Phillippi Lumber Company

Freedom

Yorkshire/pioneer

Freedom Rd

10968 Rte. 98 Freedom, NY 14065

Town of:

School:

Property Address:



* For Fiscal Year 01/01/2014 to 12/31/2014

* Warrant Date 12/11/2013

Bill No. Sequence No.

000452

Page No.

402 1 of 1

MAKE CHECKS PAYABLE TO:

Freedom Tax Collector 1188 Eagle Street POB 89 Sandusky, NY 14133

716-492-0961 ext 1

TO PAY IN PERSON

1188 Eagle St Mon 9:00AM-1PM

Wed 1-4PM (Jan only)

Thurs 1-4PM (Jan only) & 6-9PM

Fri 9:00AM-1PM Sat 9:00AM - Noon

Glen Phillippi Trustee of the

Revocalbe Trust 10968 Rte. 98 Freedom, NY 14065

SWIS S/B/L ADDRESS & LEGAL DESCRIPTION & CK DIGIT

14.004-1-4.1 044200 Address: 10968 Rte 98 Town of: Freedom

School: Yorkshire/pioneer

NYS Tax & Finance School District Code:

210 - 1 Family Res Roll Sect. 1

Parcel Acreage: Account No.

1.15

Bank Code

Estimated State Aid:

CNTY 19,991,024 TOWN 101,000

115.800

The Total Assessed Value of this property is: The Uniform Percentage of Value used to establish assessments in your municipality was: 100.00 The assessor estimates the Full Market Value of this property as of July 1, 2012 was: 115,800

If you feel your assessment is too high, you have the right to seek a reduction in the future. For further information, please talk to your assessor or go to www.cattco.org/real_property. Please note that the period for filing complaints on the above assessment has passed.

PROPERTY TAXPAYER'S BILL OF RIGHTS

Value Tax Purpose Full Value Estimate Value Exemption Exemption Tax Purpose Full Value Estimate

PROPERTY TAXES <u>Taxing Purpose</u>	<u>Total Tax Levy</u>	% Change From <u>Prior Year</u>	Taxable Assessed Value or Units	Rates per \$1000 or per Unit	Tax Amount
County Tax - 2014	974,852	6.0	115,800.00	8.311893	962.52
Medicaid	572,071	-1.1	115,800.00	4.877657	564.83
Town Tax - 2014	470,669	0.5	115,800.00	4.008312	464.16
Famersville Fire TOTAL	20,463	15.3	115,800.00	1.016363	117.69
If 65 or over, and this is your p	rimary residence, you may be				
-1: -: 1-1- f C C:+:	4: V1 1 2/1				

eligible for a Sr. Citizen exemption. You must apply by 3/1. For more information, call your assessor at 716/492-0961

Property description(s): 20 06 03

PENALTY SCHEDULE	Penaity/Interest	Amount	Total Due
Due By: 01/31/2014	0.00	2,109.20	2,109.20
02/28/2014	21.09	2,109.20	2,130.29
03/31/2014	42.18	2,109.20	2,151.38

TOTAL TAXES DUE

\$2,109.20

000452

Apply For Third Party Notification By: 12/15/2014

CHECK BOX [] AND RETURN ENTIRE BILL FOR RECEIPT

2014 TOWN & COUNTY TAXES RECEIVER'S STUB

Pay By: 01/31/2014 0.00 2,109,20 2.109.20 02/28/2014 21.09 2,109.20 2,130.29 03/31/2014 42.18 2,109.20 2,151.38

TOTAL TAXES DUE \$2,109.20

044200 14.004-1-4.1

Bill No.

Bank Code

Glen Phillippi Trustee of the Revocalbe Trust 10968 Rte. 98 Freedom, NY 14065

Freedom

Yorkshire/pioneer

10968 Rte 98

Town of:

School:

Property Address:



* For Fiscal Year 01/01/2014 to 12/31/2014

* Warrant Date 12/11/2013

Bill No. Sequence No.

000453 403

Page No.

1 of 1

MAKE CHECKS PAYABLE TO:

Freedom Tax Collector 1188 Eagle Street POB 89 Sandusky, NY 14133

716-492-0961 ext 1

TO PAY IN PERSON

1188 Eagle St Mon 9:00AM-1PM Wed 1-4PM (Jan only)

Thurs 1-4PM (Jan only) & 6-9PM

Fri 9:00AM-1PM Sat 9:00AM - Noon

Gloss Amanda J Kaiser Daniel P 10239 Pigeon Hill Rd Delevan, NY 14042

SWIS S/B/L ADDRESS & LEGAL DESCRIPTION & CK DIGIT

22.002-1-21 044200

Address: 10239 Pigeon Hill Rd

Town of: Freedom

School: Yorkshire/pioneer

NYS Tax & Finance School District Code:

68,500

100.00

68,500

210 - 1 Family Res Roll Sect. 1 **Parcel Dimensions:** 175.00 X 140.00

Account No.

Bank Code

Estimated State Aid:

CNTY 19,991,024

TOWN 101,000

PROPERTY TAXPAYER'S BILL OF RIGHTS

The Total Assessed Value of this property is:

The Uniform Percentage of Value used to establish assessments in your municipality was: The assessor estimates the Full Market Value of this property as of July 1, 2012 was:

If you feel your assessment is too high, you have the right to seek a reduction in the future. For further information, please talk to your assessor or go to www.cattco.org/real_property. Please note that the period for filing complaints

on the above assessment has passed.

For more information, call your assessor at 716/492-0961

Value Tax Purpose Full Value Estimate Value Exemption Exemption Tax Purpose Full Value Estimate

PROPERTY TAXE <u>Taxing Purpose</u>	E <u>S</u>	Total Tax Levy	% Change From <u>Prior Year</u>	Taxable Assessed Value or Units	Rates per \$1000 or per Unit	Tax Amount	
County Tax - 2014		974,852	6.0	68,500.00	8.311893	569.36	
Medicaid		572,071	-1.1	68,500.00	4.877657	334.12	
Town Tax - 2014		470,669	0.5	68,500.00	4.008312	274.57	
Delevan Fire	TOTAL	9,000	0.0	68,500.00	.386094	26.45	
If 65 or over, and this is your primary residence, you may be							
eligible for a Sr. Citi	eligible for a Sr. Citizen exemption. You must apply by 3/1.						

Property description(s): 18 06 04

PENALTY SCHEDULE	Penalty/Interest	Amount	Total Due
Due By: 01/31/2014	0.00	1,204.50	1,204.50
02/28/2014	12.05	1,204.50	1,216.55
03/31/2014	24.09	1,204.50	1,228.59

TOTAL TAXES DUE

24.09

\$1,204.50

\$1,204.50

Apply For Third Party Notification By: 12/15/2014

1,228.59

CHECK BOX [] AND RETURN ENTIRE BILL FOR RECEIPT

Bill No. 2014 TOWN & COUNTY TAXES 000453 044200 22.002-1-21 RECEIVER'S STUB Freedom Town of: Pay By: 01/31/2014 **Bank Code** 0.00 1,204.50 1,204.50 School: Yorkshire/pioneer 02/28/2014 12.05 1,204.50 1,216.55 Property Address: 10239 Pigeon Hill Rd TOTAL TAXES DUE

03/31/2014

Gloss Amanda J Kaiser Daniel P 10239 Pigeon Hill Rd Delevan, NY 14042



1,204.50

* For Fiscal Year 01/01/2014 to 12/31/2014

* Warrant Date 12/11/2013

Bill No. Sequence No.

14.65

000454 404

Roll Sect. 1

Page No.

1 of 1

MAKE CHECKS PAYABLE TO:

Freedom Tax Collector 1188 Eagle Street POB 89 Sandusky, NY 14133

716-492-0961 ext 1

TO PAY IN PERSON

1188 Eagle St Mon 9:00AM-1PM

Wed 1-4PM (Jan only)

Thurs 1-4PM (Jan only) & 6-9PM

Fri 9:00AM-1PM Sat 9:00AM - Noon

Gominiak Paul 11389 Scotch Rd Freedom, NY 14065

SWIS S/B/L ADDRESS & LEGAL DESCRIPTION & CK DIGIT

14.002-2-2.2 044200

Address: 11389 Scotch Rd

Town of: Freedom

Yorkshire/pioneer School:

NYS Tax & Finance School District Code:

50,900

100.00

50,900

270 - Mfg housing

Parcel Acreage: Account No.

Estimated State Aid:

Bank Code

CNTY 19,991,024

TOWN 101,000

PROPERTY TAXPAYER'S BILL OF RIGHTS

The Total Assessed Value of this property is:

The Uniform Percentage of Value used to establish assessments in your municipality was:

The assessor estimates the Full Market Value of this property as of July 1, 2012 was:

If you feel your assessment is too high, you have the right to seek a reduction in the future. For further information, please talk to your assessor or go to www.cattco.org/real_property. Please note that the period for filing complaints on the above assessment has passed.

Value Tax Purpose Full Value Estimate Value Exemption Exemption Tax Purpose Full Value Estimate 2,010 COUNTY/TOWN Vet C/t 2,010

PROPERTY TAX	ES		% Change From	Taxable Assessed Value or Units	Rates per \$1000	
Taxing Purpose		Total Tax Levy	Prior Year	Tunuse Tablessed Value of Chills	or per Unit	Tax Amount
County Tax - 2014		974,852	6.0	48,890.00	8.311893	406.37
Medicaid		572,071	-1.1	48,890.00	4.877657	238.47
Town Tax - 2014		470,669	0.5	48,890.00	4.008312	195.97
Arcade Fire	TOTAL	51,819	8.6	50,900.00	.610259	31.06
If 65 or over, and this is your primary residence, you may be						
eligible for a Sr. Citizen exemption. You must apply by 3/1.						
For more information	on, call your ass	essor at 716/492-0961				

Property description(s): 06 06 03 Inc. Trailer

PENALTY SCHEDULE	Penalty/Interest	<u>Amount</u>	Total Due
Due By: 01/31/2014	0.00	871.87	871.87
02/28/2014	8.72	871.87	880.59
03/31/2014	17.44	871.87	889.31

TOTAL TAXES DUE

17.44

\$871.87

000454

\$871.87

Apply For Third Party Notification By: 12/15/2014

889.31

CHECK BOX [] AND RETURN ENTIRE BILL FOR RECEIPT

Bill No. 2014 TOWN & COUNTY TAXES 044200 14.002-2-2.2 RECEIVER'S STUB Town of: Freedom Pay By: 01/31/2014 **Bank Code** 0.00 871.87 871.87 School: Yorkshire/pioneer 02/28/2014 8.72 871.87 880.59 Property Address: 11389 Scotch Rd TOTAL TAXES DUE

03/31/2014

Gominiak Paul 11389 Scotch Rd Freedom, NY 14065



871.87

* For Fiscal Year 01/01/2014 to 12/31/2014

* Warrant Date 12/11/2013

Bill No. Sequence No.

4.80

000455

Page No.

405 1 of 1

MAKE CHECKS PAYABLE TO:

Freedom Tax Collector 1188 Eagle Street POB 89 Sandusky, NY 14133

716-492-0961 ext 1

TO PAY IN PERSON

1188 Eagle St Mon 9:00AM-1PM

Wed 1-4PM (Jan only)

Thurs 1-4PM (Jan only) & 6-9PM

Fri 9:00AM-1PM Sat 9:00AM - Noon

Gominiak Paul 11389 Scotch Rd Freedom, NY 14065 SWIS S/B/L ADDRESS & LEGAL DESCRIPTION & CK DIGIT

14.002-2-36 044200

Address: 11219 Scotch Rd

Town of: Freedom

Yorkshire/pioneer School:

NYS Tax & Finance School District Code:

45,000

100.00

270 - Mfg housing Roll Sect. 1

Parcel Acreage:

Account No.

Bank Code

Estimated State Aid:

CNTY 19,991,024

TOWN 101,000

PROPERTY TAXPAYER'S BILL OF RIGHTS

The Total Assessed Value of this property is:

The Uniform Percentage of Value used to establish assessments in your municipality was:

The assessor estimates the Full Market Value of this property as of July 1, 2012 was:

45,000 If you feel your assessment is too high, you have the right to seek a reduction in the future. For further information, please talk to your assessor or go to www.cattco.org/real_property. Please note that the period for filing complaints

on the above assessment has passed.

For more information, call your assessor at 716/492-0961

Value Tax Purpose Full Value Estimate Value Exemption Exemption Tax Purpose Full Value Estimate

PROPERTY TAX Taxing Purpose	<u>ES</u>	Total Tax Levy	% Change From <u>Prior Year</u>	Taxable Assessed Value or Units	Rates per \$1000 or per Unit	Tax Amount
County Tax - 2014		974,852	6.0	45,000.00	8.311893	374.04
Medicaid		572,071	-1.1	45,000.00	4.877657	219.49
Town Tax - 2014		470,669	0.5	45,000.00	4.008312	180.37
Arcade Fire	TOTAL	51,819	8.6	45,000.00	.610259	27.46
If 65 or over, and the	his is your prima	ry residence, you may be				
eligible for a Sr. Ci	tizen exemption.	You must apply by 3/1.				

Property de	escription(s): 05	06	03	Lot 3		Ff 326.5	0
PENALTY	SCHEDULE	Pe	nalty	/Interest	Amount		Total Due
Due By:	01/31/2014			0.00	801.3	86	801.36
(02/28/2014			8.01	801.3	36	809.37
(03/31/2014			16.03	801.3	86	817.39

TOTAL TAXES DUE

\$801.36

Apply For Third Party Notification By: 12/15/2014

CHECK BOX [] AND RETURN ENTIRE BILL FOR RECEIPT

Bill No. 000455 2014 TOWN & COUNTY TAXES 044200 RECEIVER'S STUB 14.002-2-36 Town of: Freedom Pay By: 01/31/2014 **Bank Code** 0.00 801.36 801.36 School: Yorkshire/pioneer 02/28/2014 8.01 801.36 809.37 Property Address: 11219 Scotch Rd TOTAL TAXES DUE 03/31/2014 801.36 817.39 16.03 \$801.36

Gominiak Paul 11389 Scotch Rd Freedom, NY 14065



* For Fiscal Year 01/01/2014 to 12/31/2014

* Warrant Date 12/11/2013

Bill No. Sequence No.

Page No.

000456

406 1 of 1

MAKE CHECKS PAYABLE TO:

Freedom Tax Collector 1188 Eagle Street POB 89 Sandusky, NY 14133

716-492-0961 ext 1

TO PAY IN PERSON

1188 Eagle St Mon 9:00AM-1PM Wed 1-4PM (Jan only)

Thurs 1-4PM (Jan only) & 6-9PM

Fri 9:00AM-1PM Sat 9:00AM - Noon

Goodfellow Therese 11658 Rte 98 Freedom, NY 14065

SWIS S/B/L ADDRESS & LEGAL DESCRIPTION & CK DIGIT

6.003-2-17 044200 Address: 11658 Rte 98 Town of: Freedom

School: Yorkshire/pioneer

NYS Tax & Finance School District Code: 210 - 1 Family Res Roll Sect. 1

89,700

100.00

89,700

Parcel Dimensions: 80.00 X 150.00

Account No.

Bank Code

Estimated State Aid:

CNTY 19,991,024

TOWN 101,000

PROPERTY TAXPAYER'S BILL OF RIGHTS

The Total Assessed Value of this property is:

For more information, call your assessor at 716/492-0961

The Uniform Percentage of Value used to establish assessments in your municipality was:

The assessor estimates the Full Market Value of this property as of July 1, 2012 was:

If you feel your assessment is too high, you have the right to seek a reduction in the future. For further information,

please talk to your assessor or go to www.cattco.org/real_property. Please note that the period for filing complaints on the above assessment has passed.

Exemption	<u>Value</u> <u>Tax Purpose</u>	Full Value Estimate	Exemption	<u>Value</u> <u>Tax Purpose</u>	Full Value Estimate
Aged C/t	44,850 COUNTY	44,850	Aged C/t	44,850 TOWN	44,850

PROPERTY TAX	KES		% Change From	Taxable Assessed Value or Units	Rates per \$1000	
Taxing Purpose		Total Tax Levy	Prior Year		or per Unit	Tax Amount
County Tax - 2014	ļ	974,852	6.0	44,850.00	8.311893	372.79
Medicaid		572,071	-1.1	44,850.00	4.877657	218.76
Town Tax - 2014		470,669	0.5	44,850.00	4.008312	179.77
Arcade Fire	TOTAL	51,819	8.6	89,700.00	.610259	54.74
Light	TOTAL	2,500	0.0	89,700.00	.245637	22.03
If 65 or over, and t	his is your prima	ry residence, you may be				
eligible for a Sr. C	itizen exemption.	You must apply by 3/1.				

Property description(s): 07 06 04

PENALTY SCHEDULE	Penalty/Interest	<u>Amount</u>	<u> 1 otal Due</u>
Due By: 01/31/2014	0.00	848.09	848.09
02/28/2014	8.48	848.09	856.57
03/31/2014	16.96	848.09	865.05

TOTAL TAXES DUE

\$848.09

Apply For Third Party Notification By: 12/15/2014

CHECK BOX [] AND RETURN ENTIRE BILL FOR RECEIPT

Bill No. 000456 2014 TOWN & COUNTY TAXES RECEIVER'S STUB 044200 6.003-2-17 Town of: Freedom Pay By: 01/31/2014 **Bank Code** 0.00 848.09 848.09 School: Yorkshire/pioneer 02/28/2014 8.48 848.09 856.57 Property Address: 11658 Rte 98 TOTAL TAXES DUE 03/31/2014 16.96 848.09 865.05 \$848.09

Goodfellow Therese 11658 Rte 98 Freedom, NY 14065



* For Fiscal Year 01/01/2014 to 12/31/2014

* Warrant Date 12/11/2013

Bill No. Sequence No.

1.60

Page No.

000457

407 1 of 1

MAKE CHECKS PAYABLE TO:

Freedom Tax Collector 1188 Eagle Street POB 89 Sandusky, NY 14133

716-492-0961 ext 1

TO PAY IN PERSON

1188 Eagle St Mon 9:00AM-1PM Wed 1-4PM (Jan only)

Thurs 1-4PM (Jan only) & 6-9PM

Fri 9:00AM-1PM Sat 9:00AM - Noon

Gorny Valerie Gorny Evelyn 11682 North Rd Freedom, NY 14065

SWIS S/B/L ADDRESS & LEGAL DESCRIPTION & CK DIGIT

6.004-1-40.1 044200 Address: 11682 North Rd Town of: Freedom

Yorkshire/pioneer School:

NYS Tax & Finance School District Code:

30,000

100.00

30,000

210 - 1 Family Res Roll Sect. 1

Parcel Acreage:

Account No.

Bank Code

Estimated State Aid:

CNTY 19,991,024

TOWN 101,000

PROPERTY TAXPAYER'S BILL OF RIGHTS

The Total Assessed Value of this property is:

The Uniform Percentage of Value used to establish assessments in your municipality was: The assessor estimates the Full Market Value of this property as of July 1, 2012 was:

If you feel your assessment is too high, you have the right to seek a reduction in the future. For further information, please talk to your assessor or go to www.cattco.org/real_property. Please note that the period for filing complaints on the above assessment has passed.

Value Tax Purpose Full Value Estimate Value Exemption Exemption Tax Purpose Full Value Estimate

PROPERTY TAX Taxing Purpose	<u>ES</u>	Total Tax Levy	% Change From <u>Prior Year</u>	Taxable Assessed Value or Units	Rates per \$1000 or per Unit	Tax Amount
County Tax - 2014		974,852	6.0	30,000.00	8.311893	249.36
Medicaid		572,071	-1.1	30,000.00	4.877657	146.33
Town Tax - 2014		470,669	0.5	30,000.00	4.008312	120.25
Arcade Fire	TOTAL	51,819	8.6	30,000.00	.610259	18.31
If 65 or over, and t	his is your prima	ry residence, you may be				

eligible for a Sr. Citizen exemption. You must apply by 3/1. For more information, call your assessor at 716/492-0961 Taxes from one or more prior levies remain due and owing as of

12/10/12. For payment information contact the County Treasurers

Office at 716/701-3296 or 716/938-2290.

CONTINUED FAILURE TO PAY ALL OF THE TAXES LEVIED AGAINST THE

PROPERTY WILL RESULT IN THE LOSS OF YOUR PROPERTY.

Property description(s): 15 06 03

PENALTY SCHEDULE	renaity/interest	Amount	1 otai Due
Due By: 01/31/2014	0.00	534.25	534.25
02/28/2014	5.34	534.25	539.59
03/31/2014	10.69	534.25	544.94

TOTAL TAXES DUE

\$534.25

000457

Apply For Third Party Notification By: 12/15/2014

CHECK BOX [] AND RETURN ENTIRE BILL FOR RECEIPT

2014 TOWN & COUNTY TAXES 044200 6.004-1-40.1 RECEIVER'S STUB Freedom Pay By: 01/31/2014 **Bank Code** 0.00 534.25 534.25 Yorkshire/pioneer 02/28/2014 5.34 534.25 539.59 11682 North Rd 10.69 03/31/2014 534.25 544.94

Gorny Valerie Gorny Evelyn 11682 North Rd Freedom, NY 14065

Town of:

School:

Property Address:

TOTAL TAXES DUE \$534.25 ** Prior Taxes Due **

Bill No.

* For Fiscal Year 01/01/2014 to 12/31/2014

* Warrant Date 12/11/2013

Bill No. Sequence No.

000458

Page No.

408 1 of 1

MAKE CHECKS PAYABLE TO:

Freedom Tax Collector 1188 Eagle Street POB 89 Sandusky, NY 14133

716-492-0961 ext 1

TO PAY IN PERSON

1188 Eagle St Mon 9:00AM-1PM Wed 1-4PM (Jan only)

Thurs 1-4PM (Jan only) & 6-9PM

Fri 9:00AM-1PM Sat 9:00AM - Noon

Granger David R Granger Lisa L 10620 Delevan-Elton Rd Delevan, NY 14042

SWIS S/B/L ADDRESS & LEGAL DESCRIPTION & CK DIGIT

13.004-1-25 044200

Address: 10620 Delevan-Elton Rd

Town of: Freedom

School: Yorkshire/pioneer

NYS Tax & Finance School District Code:

102,400

100.00

210 - 1 Family Res Roll Sect. 1

Parcel Acreage: 1.35

Account No.

Estimated State Aid:

Bank Code

CNTY 19,991,024

TOWN 101,000

PROPERTY TAXPAYER'S BILL OF RIGHTS

The Total Assessed Value of this property is:

The Uniform Percentage of Value used to establish assessments in your municipality was:

The assessor estimates the Full Market Value of this property as of July 1, 2012 was:

102,400 If you feel your assessment is too high, you have the right to seek a reduction in the future. For further information, please talk to your assessor or go to www.cattco.org/real_property. Please note that the period for filing complaints

on the above assessment has passed. Value Tax Purpose Full Value Estimate Value Exemption Exemption Tax Purpose Full Value Estimate

PROPERTY TAX Taxing Purpose	<u>ES</u>	Total Tax Levy	% Change From Prior Year	Taxable Assessed Value or Units	Rates per \$1000 or per Unit	Tax Amount
Taxing Turposc		Total Tax Ecvy	11101 Ital		or per cint	1 ax Amount
County Tax - 2014		974,852	6.0	102,400.00	8.311893	851.14
Medicaid		572,071	-1.1	102,400.00	4.877657	499.47
Town Tax - 2014		470,669	0.5	102,400.00	4.008312	410.45
Delevan Fire	TOTAL	9,000	0.0	102,400.00	.386094	39.54
If 65 or over, and this is your primary residence, you may be						
eligible for a Sr. Citizen exemption. You must apply by 3/1.						
For more information	on, call your ass	essor at 716/492-0961				

Property description(s): 27 06 04

PENALTY SCHEDULE	Penalty/Interest	<u>Amount</u>	Total Due
Due By: 01/31/2014	0.00	1,800.60	1,800.60
02/28/2014	18.01	1,800.60	1,818.61
03/31/2014	36.01	1.800.60	1.836.61

TOTAL TAXES DUE

\$1,800.60

Apply For Third Party Notification By: 12/15/2014

CHECK BOX [] AND RETURN ENTIRE BILL FOR RECEIPT

2014 TOWN & COUNTY TAXES RECEIVER'S STUB

Pay By: 01/31/2014 0.00

02/28/2014

03/31/2014

1.800.60 18.01 1,800.60 1,800.60 36.01

1.800.60 1,818.61 1,836.61

Bill No. 000458 044200 13.004-1-25

Bank Code

TOTAL TAXES DUE

\$1,800.60

Granger David R Granger Lisa L 10620 Delevan-Elton Rd Delevan, NY 14042

Freedom

Yorkshire/pioneer

10620 Delevan-Elton Rd

Town of:

School:



* For Fiscal Year 01/01/2014 to 12/31/2014

* Warrant Date 12/11/2013

Bill No. Sequence No.

000459 409

Page No. 1 of 1

MAKE CHECKS PAYABLE TO:

Freedom Tax Collector 1188 Eagle Street POB 89 Sandusky, NY 14133

716-492-0961 ext 1

TO PAY IN PERSON

1188 Eagle St Mon 9:00AM-1PM Wed 1-4PM (Jan only)

Thurs 1-4PM (Jan only) & 6-9PM

Fri 9:00AM-1PM

Sat 9:00AM - Noon

Gratton John C 10507 Galen Hill Rd Freedom, NY 14065

SWIS S/B/L ADDRESS & LEGAL DESCRIPTION & CK DIGIT

14.003-1-15 044200

Address: 10507 Galen Hill Rd

Town of: Freedom

School: Yorkshire/pioneer

NYS Tax & Finance School District Code:

210 - 1 Family Res Roll Sect. 1

Parcel Dimensions: 231.00 X 140.00

66,000

100.00

66,000

Account No. 0237

Bank Code

Estimated State Aid:

CNTY 19,991,024

TOWN 101,000

PROPERTY TAXPAYER'S BILL OF RIGHTS

The Total Assessed Value of this property is:

For more information, call your assessor at 716/492-0961

The Uniform Percentage of Value used to establish assessments in your municipality was:

The assessor estimates the Full Market Value of this property as of July 1, 2012 was:

If you feel your assessment is too high, you have the right to seek a reduction in the future. For further information, please talk to your assessor or go to www.cattco.org/real_property. Please note that the period for filing complaints on the above assessment has passed.

Exemption	<u>Value Tax Purpose</u> <u>Full Value Estimate</u>	<u>Exemption</u>	<u>Value</u> <u>Tax Purpose</u>	Full Value Estimate
Cvet C/t	16,500 COUNTY/TOWN 16,500	Aged C/t/s	24,750 COUNTY	24,750
Aged C/t/s	24,750 TOWN 24,750			

PROPERTY TAXES			% Change From	Taxable Assessed Value or Units	Rates per \$1000		
Taxing Purpose		Total Tax Levy	Prior Year		or per Unit	Tax Amount	
County Tax - 2014		974,852	6.0	24,750.00	8.311893	205.72	
Medicaid		572,071	-1.1	24,750.00	4.877657	120.72	
Town Tax - 2014		470,669	0.5	24,750.00	4.008312	99.21	
Famersville Fire T	TOTAL	20,463	15.3	66,000.00	1.016363	67.08	
If 65 or over, and this is your primary residence, you may be							
eligible for a Sr. Citizen of	exemption.	You must apply by 3/1.					

Property description(s): 27 06 03

PENALTY SCHEDULE	Penaity/Interest	<u>Amount</u>	Total Due
Due By: 01/31/2014	0.00	492.73	492.73
02/28/2014	4.93	492.73	497.66
03/31/2014	9.85	492.73	502.58

TOTAL TAXES DUE

\$492.73

Apply For Third Party Notification By: 12/15/2014

CHECK BOX [] AND RETURN ENTIRE BILL FOR RECEIPT

Bill No. 000459 2014 TOWN & COUNTY TAXES 044200 14.003-1-15 RECEIVER'S STUB Town of: Freedom Pay By: 01/31/2014 Bank Code 0.00 492.73 492.73 School: Yorkshire/pioneer 02/28/2014 4.93 492.73 497.66 Property Address: 10507 Galen Hill Rd TOTAL TAXES DUE 03/31/2014 492.73 502.58 9.85 \$492.73

Gratton John C 10507 Galen Hill Rd Freedom, NY 14065



* For Fiscal Year 01/01/2014 to 12/31/2014

* Warrant Date 12/11/2013

Bill No. Sequence No.

7.60

Page No.

000461 410

1 of 1

MAKE CHECKS PAYABLE TO:

Freedom Tax Collector 1188 Eagle Street POB 89 Sandusky, NY 14133

716-492-0961 ext 1

TO PAY IN PERSON

1188 Eagle St Mon 9:00AM-1PM Wed 1-4PM (Jan only)

Thurs 1-4PM (Jan only) & 6-9PM

Fri 9:00AM-1PM Sat 9:00AM - Noon

Green Jeffery Green Wendy 11354 Scotch Rd Freedom, NY 14065 SWIS S/B/L ADDRESS & LEGAL DESCRIPTION & CK DIGIT

14.002-2-2.5 044200

Address: 11354 Scotch Rd

Town of: Freedom

School: Yorkshire/pioneer

NYS Tax & Finance School District Code:

210 - 1 Family Res Roll Sect. 1

271,000

100.00

271,000

Parcel Acreage: Account No.

Bank Code

Estimated State Aid:

CNTY 19,991,024

TOWN 101,000

PROPERTY TAXPAYER'S BILL OF RIGHTS

The Total Assessed Value of this property is:

The Uniform Percentage of Value used to establish assessments in your municipality was: The assessor estimates the Full Market Value of this property as of July 1, 2012 was:

If you feel your assessment is too high, you have the right to seek a reduction in the future. For further information, please talk to your assessor or go to www.cattco.org/real_property. Please note that the period for filing complaints

on the above assessment has passed.

For more information, call your assessor at 716/492-0961

Exemption	Value	Tax Purpose	Full Value Estimate	Exemption	Value	Tax Purpose	Full Value Estimate
Exchiption	v aruc	Tux Turpose	I dii value Estillate	Excliption	v aruc	Tax Turpose	Tull value Estillate

PROPERTY TAXES			% Change From	Taxable Assessed Value or Units	Rates per \$1000			
Taxing Purpose		Total Tax Levy	Prior Year		or per Unit	Tax Amount		
County Tax - 2014		974,852	6.0	271,000.00	8.311893	2,252.52		
Medicaid		572,071	-1.1	271,000.00	4.877657	1,321.85		
Town Tax - 2014		470,669	0.5	271,000.00	4.008312	1,086.25		
School Relevy						3,662.50		
Arcade Fire TO	OTAL	51,819	8.6	271,000.00	.610259	165.38		
If 65 or over, and this is your primary residence, you may be								
eligible for a Sr. Citizen exemption. You must apply by 3/1.								

Property description(s): 6 6 3

PENALTY SCHEDULE	Penalty/Interest	Amount	Total Due	TOTA
Due By: 01/31/2014	0.00	8,488.50	8,488.50	TOTA
02/28/2014	84.89	8,488.50	8,573.39	
03/31/2014	169.77	8,488.50	8.658.27	

AL TAXES DUE

\$8,488.50

Apply For Third Party Notification By: 12/15/2014

CHECK BOX [] AND RETURN ENTIRE BILL FOR RECEIPT

Bill No. 000461 2014 TOWN & COUNTY TAXES 044200 14.002-2-2.5 RECEIVER'S STUB Town of: Freedom Pay By: 01/31/2014 **Bank Code** 0.00 8,488.50 8,488.50 School: Yorkshire/pioneer 02/28/2014 84.89 8,488.50 8,573.39 Property Address: 11354 Scotch Rd TOTAL TAXES DUE 03/31/2014 169.77 8,488.50 8,658.27 \$8,488.50

Green Jeffery Green Wendy 11354 Scotch Rd Freedom, NY 14065



* For Fiscal Year 01/01/2014 to 12/31/2014

* Warrant Date 12/11/2013

Bill No. Sequence No.

Page No.

000462

412 1 of 1

MAKE CHECKS PAYABLE TO:

Freedom Tax Collector 1188 Eagle Street POB 89 Sandusky, NY 14133

716-492-0961 ext 1

TO PAY IN PERSON

1188 Eagle St Mon 9:00AM-1PM

Wed 1-4PM (Jan only)

Thurs 1-4PM (Jan only) & 6-9PM

Fri 9:00AM-1PM Sat 9:00AM - Noon

Green Edwin Attn: Shirley Green 1454 Pratt Řd PO Box 203 Sandusky, NY 14133 SWIS S/B/L ADDRESS & LEGAL DESCRIPTION & CK DIGIT

14.005-2-8 044200 Address: 1454 Pratt Rd Town of: Freedom

Yorkshire/pioneer School:

NYS Tax & Finance School District Code:

210 - 1 Family Res Roll Sect. 1 **Parcel Dimensions:** 99.00 X 118.00

Account No.

Bank Code

CNTY 19,991,024 **Estimated State Aid:**

60,900

TOWN 101,000

PROPERTY TAXPAYER'S BILL OF RIGHTS The Total Assessed Value of this property is:

The Uniform Percentage of Value used to establish assessments in your municipality was: 100.00 The assessor estimates the Full Market Value of this property as of July 1, 2012 was: 60,900

If you feel your assessment is too high, you have the right to seek a reduction in the future. For further information, please talk to your assessor or go to www.cattco.org/real property. Please note that the period for filing complaints on the above assessment has passed.

Exemption	<u>Value</u>	Tax Purpose	Full Value Estimate	Exemption	Value	Tax Purpose	Full Value Estimate
------------------	--------------	-------------	---------------------	------------------	-------	-------------	---------------------

PROPERTY TAXE <u>Taxing Purpose</u>	<u>S</u>	Total Tax Levy	% Change From <u>Prior Year</u>	Taxable Assessed Value or Units	Rates per \$1000 or per Unit	Tax Amount	
County Tax - 2014		974,852	6.0	60,900.00	8.311893	506.19	
Medicaid		572,071	-1.1	60,900.00	4.877657	297.05	
Town Tax - 2014		470,669	0.5	60,900.00	4.008312	244.11	
Arcade Fire	TOTAL	51,819	8.6	60,900.00	.610259	37.16	
Light	TOTAL	2,500	0.0	60,900.00	.245637	14.96	
If 65 or over, and this is your primary residence, you may be							

eligible for a Sr. Citizen exemption. You must apply by 3/1. For more information, call your assessor at 716/492-0961

Taxes from one or more prior levies remain due and owing as of

12/10/12. For payment information contact the County Treasurers

Office at 716/701-3296 or 716/938-2290.

CONTINUED FAILURE TO PAY ALL OF THE TAXES LEVIED AGAINST THE

PROPERTY WILL RESULT IN THE LOSS OF YOUR PROPERTY.

Property description(s): 38 06 03

PENALTY SCHEDULE	Penalty/Interest	Amount	Total Due	TOTAL TAYED DIE
Due By: 01/31/2014	0.00	1,099.47	1,099.47	TOTAL TAXES DUE
02/28/2014	10.99	1,099.47	1,110.46	
03/31/2014	21.99	1,099.47	1,121.46	

\$1,099.47

** Prior Taxes Due **

Apply For Third Party Notification By: 12/15/2014

CHECK BOX [] AND RETURN ENTIRE BILL FOR RECEIPT

Bill No. 000462 2014 TOWN & COUNTY TAXES 044200 RECEIVER'S STUB 14.005-2-8 Freedom Town of: Pay By: 01/31/2014 **Bank Code** 0.00 1.099.47 1.099.47 School: Yorkshire/pioneer 02/28/2014 10.99 1,099.47 1,110.46 TOTAL TAXES DUE Property Address: 1454 Pratt Rd 03/31/2014 21.99 1.099.47 1,121.46 \$1,099,47

Green Edwin Attn: Shirley Green 1454 Pratt Rd PO Box 203 Sandusky, NY 14133



* For Fiscal Year 01/01/2014 to 12/31/2014

* Warrant Date 12/11/2013

Bill No. Sequence No.

000463 413

Page No. 1 of 1

MAKE CHECKS PAYABLE TO:

Freedom Tax Collector 1188 Eagle Street POB 89 Sandusky, NY 14133

716-492-0961 ext 1

TO PAY IN PERSON

1188 Eagle St Mon 9:00AM-1PM Wed 1-4PM (Jan only)

Thurs 1-4PM (Jan only) & 6-9PM

Fri 9:00AM-1PM Sat 9:00AM - Noon

Green Tree Servicing, LLC 3 Executive Park Dr Bedford, NH 03110

SWIS S/B/L ADDRESS & LEGAL DESCRIPTION & CK DIGIT

14.005-1-1.2 044200 Address: 11565 Rte 98 Town of: Freedom

School: Yorkshire/pioneer

NYS Tax & Finance School District Code:

210 - 1 Family Res Roll Sect. 1

1.20

Parcel Acreage: Account No.

Bank Code

Estimated State Aid:

CNTY 19,991,024

TOWN 101,000

PROPERTY TAXPAYER'S BILL OF RIGHTS

The Total Assessed Value of this property is:

62,100

The Uniform Percentage of Value used to establish assessments in your municipality was: 100.00 The assessor estimates the Full Market Value of this property as of July 1, 2012 was: 62,100

If you feel your assessment is too high, you have the right to seek a reduction in the future. For further information, please talk to your assessor or go to www.cattco.org/real_property. Please note that the period for filing complaints on the above assessment has passed.

Value Tax Purpose Full Value Estimate Value Exemption Exemption Tax Purpose Full Value Estimate

PROPERTY TA Taxing Purpose		Total Tax Levy	% Change From <u>Prior Year</u>	Taxable Assessed Value or Units	Rates per \$1000 or per Unit	Tax Amount
County Tax - 201	4	974,852	6.0	62,100.00	8.311893	516.17
Medicaid		572,071	-1.1	62,100.00	4.877657	302.90
Town Tax - 2014		470,669	0.5	62,100.00	4.008312	248.92
School Relevy						941.92
Arcade Fire	TOTAL	51,819	8.6	62,100.00	.610259	37.90
Light	TOTAL	2,500	0.0	62,100.00	.245637	15.25
If 65 or over and	this is your prima	ry residence, you may be				

If 65 or over, and this is your primary residence, you may be eligible for a Sr. Citizen exemption. You must apply by 3/1.

For more information, call your assessor at 716/492-0961

Taxes from one or more prior levies remain due and owing as of 12/10/12. For payment information contact the County Treasurers

Office at 716/701-3296 or 716/938-2290.

CONTINUED FAILURE TO PAY ALL OF THE TAXES LEVIED AGAINST THE

Property description(s): 39& 6 6 3 & 4

PENALTY SCHEDULE	renaity/interest	Amount	Total Due
Due By: 01/31/2014	0.00	2,063.06	2,063.06
02/28/2014	20.63	2,063.06	2,083.69
03/31/2014	41.26	2,063.06	2,104.32

TOTAL TAXES DUE

\$2,063.06

Apply For Third Party Notification By: 12/15/2014

CHECK BOX [] AND RETURN ENTIRE BILL FOR RECEIPT

RECEIVER'S STUB

2014 TOWN & COUNTY TAXES

Pay By: 01/31/2014 0.00 2.063.06 2,063.06 02/28/2014 20.63 2,063.06 2,083.69 03/31/2014 41.26 2,063.06 2,104.32

Bill No. 000463 044200 14.005-1-1.2

Bank Code

TOTAL TAXES DUE \$2,063.06

** Prior Taxes Due **

Green Tree Servicing, LLC 3 Executive Park Dr Bedford, NH 03110

Freedom

Yorkshire/pioneer

11565 Rte 98

Town of:

School:



* For Fiscal Year 01/01/2014 to 12/31/2014

* Warrant Date 12/11/2013

Bill No. Sequence No.

000464 414

Page No.

1 of 1

MAKE CHECKS PAYABLE TO:

Freedom Tax Collector 1188 Eagle Street POB 89 Sandusky, NY 14133

716-492-0961 ext 1

TO PAY IN PERSON

1188 Eagle St Mon 9:00AM-1PM Wed 1-4PM (Jan only)

Thurs 1-4PM (Jan only) & 6-9PM

Fri 9:00AM-1PM

Sat 9:00AM - Noon

Green Wendy Green Jeffery 11354 Scotch Rd Freedom, NY 14065 SWIS S/B/L ADDRESS & LEGAL DESCRIPTION & CK DIGIT

14.002-2-2.6 044200 Address: Scotch Rd Town of: Freedom

Yorkshire/pioneer School:

NYS Tax & Finance School District Code:

9,900

9,900

100.00

314 - Rural vac<10 Roll Sect. 1 6.20

Parcel Acreage: Account No.

Bank Code

Estimated State Aid:

CNTY 19,991,024

TOWN 101,000

PROPERTY TAXPAYER'S BILL OF RIGHTS

The Total Assessed Value of this property is:

For more information, call your assessor at 716/492-0961

The Uniform Percentage of Value used to establish assessments in your municipality was:

The assessor estimates the Full Market Value of this property as of July 1, 2012 was:

If you feel your assessment is too high, you have the right to seek a reduction in the future. For further information, please talk to your assessor or go to www.cattco.org/real_property. Please note that the period for filing complaints on the above assessment has passed.

Value Tax Purpose Full Value Estimate Value Exemption Exemption Tax Purpose Full Value Estimate

PROPERTY TAXES		% Change From	Taxable Assessed Value or Units	Rates per \$1000	
Taxing Purpose	Total Tax Levy	Prior Year		or per Unit	Tax Amount
County Tax - 2014	974,852	6.0	9,900.00	8.311893	82.29
Medicaid	572,071	-1.1	9,900.00	4.877657	48.29
Town Tax - 2014	470,669	0.5	9,900.00	4.008312	39.68
School Relevy					150.16
Arcade Fire TOTAL	51,819	8.6	9,900.00	.610259	6.04
If 65 or over, and this is your primary residence, you may be					
eligible for a Sr. Citizen exemption.	You must apply by 3/1.				

PENALTY SCHEDULE	Penalty/Interest	Amount	Total Due	TOTAL TAXES DUE	\$326.46
Due By: 01/31/2014	0.00	326.46	326.46	TOTAL TAXES DUE	\$320.40
02/28/2014	3.26	326.46	329.72		
03/31/2014	6.53	326.46	332 99		

Apply For Third Party Notification By: 12/15/2014

CHECK BOX [] AND RETURN ENTIRE BILL FOR RECEIPT

Bill No. 000464 2014 TOWN & COUNTY TAXES 044200 14.002-2-2.6 RECEIVER'S STUB Town of: Freedom Pay By: 01/31/2014 **Bank Code** 0.00 326.46 326.46 School: Yorkshire/pioneer 02/28/2014 3.26 326.46 329.72 Property Address: Scotch Rd TOTAL TAXES DUE 03/31/2014 326.46 332.99 6.53 \$326.46

Green Wendy Green Jeffery 11354 Scotch Rd Freedom, NY 14065



* For Fiscal Year 01/01/2014 to 12/31/2014

* Warrant Date 12/11/2013

Bill No. Sequence No.

000465

Page No.

415 1 of 1

MAKE CHECKS PAYABLE TO:

Freedom Tax Collector 1188 Eagle Street POB 89 Sandusky, NY 14133

716-492-0961 ext 1

TO PAY IN PERSON

1188 Eagle St Mon 9:00AM-1PM Wed 1-4PM (Jan only)

Thurs 1-4PM (Jan only) & 6-9PM

Fri 9:00AM-1PM Sat 9:00AM - Noon

Groff Frederick C Groff Delnora 889 Eagle St Arcade, NY 14009

SWIS S/B/L ADDRESS & LEGAL DESCRIPTION & CK DIGIT

6.004-1-49.3 044200 Address: 889 Eagle St Town of: Freedom

School: Yorkshire/pioneer

NYS Tax & Finance School District Code:

79,100

100.00

79,100

210 - 1 Family Res Roll Sect. 1 **Parcel Dimensions:** 126.80 X 263.00

Account No. 1138

Bank Code

Estimated State Aid:

CNTY 19,991,024

TOWN 101,000

PROPERTY TAXPAYER'S BILL OF RIGHTS

The Total Assessed Value of this property is:

The Uniform Percentage of Value used to establish assessments in your municipality was: The assessor estimates the Full Market Value of this property as of July 1, 2012 was:

If you feel your assessment is too high, you have the right to seek a reduction in the future. For further information,

please talk to your assessor or go to www.cattco.org/real_property. Please note that the period for filing complaints on the above assessment has passed.

Exemption	<u>Value</u>	Tax Purpose	Full Value Estimate	Exemption	Value	Tax Purpose	Full Value Estimate
------------------	--------------	-------------	---------------------	------------------	-------	-------------	---------------------

PROPERTY TAX	<u>ES</u>		% Change From	Taxable Assessed Value or Units	Rates per \$1000		
Taxing Purpose		Total Tax Levy	Prior Year	Tunuse Tablessed Value of Chills	or per Unit	Tax Amount	
County Tax - 2014		974,852	6.0	79,100.00	8.311893	657.47	
Medicaid		572,071	-1.1	79,100.00	4.877657	385.82	
Town Tax - 2014		470,669	0.5	79,100.00	4.008312	317.06	
Arcade Fire	TOTAL	51,819	8.6	79,100.00	.610259	48.27	
If 65 or over, and this is your primary residence, you may be							
eligible for a Sr. Citizen exemption. You must apply by 3/1.							
For more information, call your assessor at 716/492-0961							

Property description(s): 23 06 03 Life Use

Penaity/Interest	Amount	<u> 1 otai Due</u>
0.00	1,408.62	1,408.62
14.09	1,408.62	1,422.71
28.17	1,408.62	1,436.79
	0.00 14.09	0.00 1,408.62 14.09 1,408.62

TOTAL TAXES DUE

\$1,408.62

\$1,408.62

Apply For Third Party Notification By: 12/15/2014

CHECK BOX [] AND RETURN ENTIRE BILL FOR RECEIPT

Bill No. 000465 2014 TOWN & COUNTY TAXES 044200 6.004-1-49.3 RECEIVER'S STUB Freedom Town of: 1,408.62 Bank Code Pay By: 01/31/2014 0.00 1.408.62 School: Yorkshire/pioneer 02/28/2014 14.09 1,408.62 1,422.71 Property Address: TOTAL TAXES DUE 889 Eagle St 03/31/2014 28.17 1,408.62 1,436.79

Groff Frederick C Groff Delnora 889 Eagle St Arcade, NY 14009



* For Fiscal Year 01/01/2014 to 12/31/2014

* Warrant Date 12/11/2013

Bill No. Sequence No.

000466

Page No.

416 1 of 1

MAKE CHECKS PAYABLE TO:

Freedom Tax Collector 1188 Eagle Street POB 89 Sandusky, NY 14133

716-492-0961 ext 1

TO PAY IN PERSON

1188 Eagle St Mon 9:00AM-1PM

Wed 1-4PM (Jan only)

Thurs 1-4PM (Jan only) & 6-9PM

Fri 9:00AM-1PM Sat 9:00AM - Noon

Gross Donald D Gross Lynn Y 1316 Cross Rd Freedom, NY 14065 SWIS S/B/L ADDRESS & LEGAL DESCRIPTION & CK DIGIT

14.003-1-17.2 044200 Address: 1316 Cross Rd Town of: Freedom

Yorkshire/pioneer School:

NYS Tax & Finance School District Code:

165,900

100.00

165,900

210 - 1 Family Res Roll Sect. 1 9.30

Parcel Acreage: Account No.

Bank Code

Estimated State Aid:

CNTY 19,991,024

TOWN 101,000

PROPERTY TAXPAYER'S BILL OF RIGHTS

The Total Assessed Value of this property is:

The Uniform Percentage of Value used to establish assessments in your municipality was: The assessor estimates the Full Market Value of this property as of July 1, 2012 was:

If you feel your assessment is too high, you have the right to seek a reduction in the future. For further information, please talk to your assessor or go to www.cattco.org/real_property. Please note that the period for filing complaints on the above assessment has passed.

For more information, call your assessor at 716/492-0961

Value Tax Purpose Full Value Estimate Value Exemption Exemption Tax Purpose Full Value Estimate

PROPERTY TAXES		% Change From	Taxable Assessed Value or Units	Rates per \$1000		
Taxing Purpose	Total Tax Levy	Prior Year		<u>or per Unit</u>	Tax Amount	
County Tax - 2014	974,852	6.0	165,900.00	8.311893	1,378.94	
Medicaid	572,071	-1.1	165,900.00	4.877657	809.20	
Town Tax - 2014	470,669	0.5	165,900.00	4.008312	664.98	
Famersville Fire TOTAL	20,463	15.3	165,900.00	1.016363	168.61	
If 65 or over, and this is your primary residence, you may be						
eligible for a Sr. Citizen exemption.	You must apply by 3/1.					

Ff 350.00 Property description(s): 35 06 03

PENALTY SCHEDULE	Penalty/Interest	Amount	Total Due
Due By: 01/31/2014	0.00	3,021.73	3,021.73
02/28/2014	30.22	3,021.73	3,051.95
03/31/2014	60.43	3,021.73	3,082.16

TOTAL TAXES DUE

\$3,021.73

Apply For Third Party Notification By: 12/15/2014

CHECK BOX [] AND RETURN ENTIRE BILL FOR RECEIPT

Bill No. 000466 2014 TOWN & COUNTY TAXES 044200 14.003-1-17.2 RECEIVER'S STUB Town of: Freedom Pay By: 01/31/2014 **Bank Code** 0.00 3.021.73 3.021.73 School: Yorkshire/pioneer 02/28/2014 30.22 3,021.73 3,051.95 Property Address: 1316 Cross Rd TOTAL TAXES DUE 03/31/2014 60.43 3,021.73 3,082.16 \$3,021.73

Gross Donald D Gross Lynn Y 1316 Cross Rd Freedom, NY 14065



* For Fiscal Year 01/01/2014 to 12/31/2014

* Warrant Date 12/11/2013

Bill No. Sequence No.

000467

Page No.

417 1 of 1

MAKE CHECKS PAYABLE TO:

Freedom Tax Collector 1188 Eagle Street POB 89 Sandusky, NY 14133

716-492-0961 ext 1

TO PAY IN PERSON

1188 Eagle St Mon 9:00AM-1PM Wed 1-4PM (Jan only)

Thurs 1-4PM (Jan only) & 6-9PM

Fri 9:00AM-1PM Sat 9:00AM - Noon

Grubb James R Grubb Janice H 37 Northwood Dr Depew, NY 14043

SWIS S/B/L ADDRESS & LEGAL DESCRIPTION & CK DIGIT

6.003-4-24 044200 Address: Fawn Ln Town of: Freedom

Yorkshire/pioneer School:

NYS Tax & Finance School District Code:

8,100

8,100

100.00

314 - Rural vac<10 Roll Sect. 1 Parcel Acreage: 2.25

Account No.

Estimated State Aid:

Bank Code

CNTY 19,991,024

TOWN 101,000

PROPERTY TAXPAYER'S BILL OF RIGHTS

The Total Assessed Value of this property is:

The Uniform Percentage of Value used to establish assessments in your municipality was:

The assessor estimates the Full Market Value of this property as of July 1, 2012 was:

If you feel your assessment is too high, you have the right to seek a reduction in the future. For further information, please talk to your assessor or go to www.cattco.org/real_property. Please note that the period for filing complaints on the above assessment has passed.

For more information, call your assessor at 716/492-0961

Value Tax Purpose Full Value Estimate Value Exemption Exemption Tax Purpose Full Value Estimate

PROPERTY TAX Taxing Purpose	<u>KES</u>	Total Tax Levy	% Change From <u>Prior Year</u>	Taxable Assessed Value or Units	Rates per \$1000 or per Unit	Tax Amount
County Tax - 2014		974,852	6.0	8,100.00	8.311893	67.33
Medicaid		572,071	-1.1	8,100.00	4.877657	39.51
Town Tax - 2014		470,669	0.5	8,100.00	4.008312	32.47
Arcade Fire	TOTAL	51,819	8.6	8,100.00	.610259	4.94
If 65 or over, and t	his is your prima	ry residence, you may be				
eligible for a Sr. Ci	itizen exemption.	You must apply by 3/1.				

Property description(s): 32 06 03 Roger Abell Sd Lot 16

renaity/interest	Amount	Total Due
0.00	144.25	144.25
1.44	144.25	145.69
2.89	144.25	147.14
	0.00 1.44	1.44 144.25

TOTAL TAXES DUE

\$144.25

Apply For Third Party Notification By: 12/15/2014

CHECK BOX [] AND RETURN ENTIRE BILL FOR RECEIPT

Bill No. 2014 TOWN & COUNTY TAXES 000467 RECEIVER'S STUB 044200 6.003-4-24 Town of: Freedom Pay By: 01/31/2014 **Bank Code** 0.00 144.25 144.25 School: Yorkshire/pioneer 02/28/2014 1.44 144.25 145.69 TOTAL TAXES DUE Property Address: Fawn Ln 03/31/2014 2.89 144.25 147.14 \$144.25

Grubb James R Grubb Janice H 37 Northwood Dr Depew, NY 14043



* For Fiscal Year 01/01/2014 to 12/31/2014

* Warrant Date 12/11/2013

Bill No. Sequence No.

4.85

000468 418

1 of 1

Page No.

MAKE CHECKS PAYABLE TO:

Freedom Tax Collector 1188 Eagle Street POB 89 Sandusky, NY 14133

716-492-0961 ext 1

TO PAY IN PERSON

1188 Eagle St Mon 9:00AM-1PM

Wed 1-4PM (Jan only)

Thurs 1-4PM (Jan only) & 6-9PM

Fri 9:00AM-1PM Sat 9:00AM - Noon

Guenther Robert Guenther Roberta J 11713 Sparks Rd Freedom, NY 14065 SWIS S/B/L ADDRESS & LEGAL DESCRIPTION & CK DIGIT

6.003-2-29.1 044200

Address: 11713 Sparks Rd

Town of: Freedom

School: Yorkshire/pioneer

NYS Tax & Finance School District Code:

210 - 1 Family Res Roll Sect. 1

Parcel Acreage: Account No.

Bank Code

CNTY 19,991,024 **Estimated State Aid:** 70,600

100.00

TOWN 101,000

PROPERTY TAXPAYER'S BILL OF RIGHTS

The Total Assessed Value of this property is:

The Uniform Percentage of Value used to establish assessments in your municipality was:

The assessor estimates the Full Market Value of this property as of July 1, 2012 was:

70,600 If you feel your assessment is too high, you have the right to seek a reduction in the future. For further information, please talk to your assessor or go to www.cattco.org/real_property. Please note that the period for filing complaints

on the above assessment has passed.

Value Tax Purpose Full Value Estimate Value Exemption Exemption Tax Purpose Full Value Estimate

PROPERTY TAXES <u>Taxing Purpose</u>	Total Tax Levy	% Change From <u>Prior Year</u>	Taxable Assessed Value or Units	Rates per \$1000 or per Unit	Tax Amount
County Tax - 2014	974,852	6.0	70,600.00	8.311893	586.82
Medicaid	572,071	-1.1	70,600.00	4.877657	344.36
Town Tax - 2014	470,669	0.5	70,600.00	4.008312	282.99
School Relevy					622.84
Arcade Fire TOTAL	51,819	8.6	70,600.00	.610259	43.08
If 65 or over, and this is your prim	ary residence, you may be				

eligible for a Sr. Citizen exemption. You must apply by 3/1. For more information, call your assessor at 716/492-0961 Taxes from one or more prior levies remain due and owing as of

12/10/12. For payment information contact the County Treasurers

Office at 716/701-3296 or 716/938-2290.

CONTINUED FAILURE TO PAY ALL OF THE TAXES LEVIED AGAINST THE

PROPERTY WILL RESULT IN THE LOSS OF YOUR PROPERTY.

Property description(s): 07 06 04

Penaity/Interest	Amount	<u> 1 otai Due</u>
0.00	1,880.09	1,880.09
18.80	1,880.09	1,898.89
37.60	1,880.09	1,917.69
	0.00 18.80	0.00 1,880.09 18.80 1,880.09

TOTAL TAXES DUE

\$1,880.09

000468

Apply For Third Party Notification By: 12/15/2014

Freedom

Yorkshire/pioneer

11713 Sparks Rd

CHECK BOX [] AND RETURN ENTIRE BILL FOR RECEIPT

2014 TOWN & COUNTY TAXES RECEIVER'S STUB

Pay By: 01/31/2014 0.00 1.880.09 1.880.09 02/28/2014 18.80 1,880.09 1,898.89 1,917.69 03/31/2014 37.60 1,880.09

TOTAL TAXES DUE \$1,880.09

044200 6.003-2-29.1

Bill No.

Bank Code

** Prior Taxes Due **

Guenther Robert Guenther Roberta J 11713 Sparks Rd Freedom, NY 14065

Town of:

School:



* For Fiscal Year 01/01/2014 to 12/31/2014

* Warrant Date 12/11/2013

Bill No. Sequence No.

000469

Page No.

419 1 of 1

MAKE CHECKS PAYABLE TO:

Freedom Tax Collector

Sandusky, NY 14133

716-492-0961 ext 1

1188 Eagle Street POB 89

TO PAY IN PERSON 1188 Eagle St Mon 9:00AM-1PM Wed 1-4PM (Jan only)

Thurs 1-4PM (Jan only) & 6-9PM

Fri 9:00AM-1PM Sat 9:00AM - Noon

Guenther Robert L Guenther Roberta

11713 Sparks Rd Freedom, NY 14065 SWIS S/B/L ADDRESS & LEGAL DESCRIPTION & CK DIGIT

044200 14.005-1-5 Address: 11537 Rte 98 Town of: Freedom

School: Yorkshire/pioneer

NYS Tax & Finance School District Code: 220 - 2 Family Res Roll Sect. 1

Parcel Acreage: 3.95 Account No.

89,900

Bank Code

CNTY 19,991,024 **Estimated State Aid:**

TOWN 101,000

PROPERTY TAXPAYER'S BILL OF RIGHTS

The Total Assessed Value of this property is:

The Uniform Percentage of Value used to establish assessments in your municipality was: 100.00 The assessor estimates the Full Market Value of this property as of July 1, 2012 was: 89,900

If you feel your assessment is too high, you have the right to seek a reduction in the future. For further information, please talk to your assessor or go to www.cattco.org/real_property. Please note that the period for filing complaints

on the above assessment has passed. Value Tax Purnose Exemption

on the above t							
Exemption	<u>Value</u>	Tax Purpose	Full Value Estimate	<u>Exemption</u>	<u>Value</u>	Tax Purpose	Full Value Estimate

PROPERTY TAXE Taxing Purpose	E <u>S</u>	Total Tax Levy	% Change From <u>Prior Year</u>	Taxable Assessed Value or Units	Rates per \$1000 or per Unit	Tax Amount
County Tax - 2014		974,852	6.0	89,900.00	8.311893	747.24
Medicaid		572,071	-1.1	89,900.00	4.877657	438.50
Town Tax - 2014		470,669	0.5	89,900.00	4.008312	360.35
School Relevy						1,363.60
Arcade Fire	TOTAL	51,819	8.6	89,900.00	.610259	54.86
Light	TOTAL	2,500	0.0	89,900.00	.245637	22.08

If 65 or over, and this is your primary residence, you may be eligible for a Sr. Citizen exemption. You must apply by 3/1.

For more information, call your assessor at 716/492-0961

Taxes from one or more prior levies remain due and owing as of 12/10/12. For payment information contact the County Treasurers

Office at 716/701-3296 or 716/938-2290.

CONTINUED FAILURE TO PAY ALL OF THE TAXES LEVIED AGAINST THE

Property description(s): 06/38 06 03

PENALTY SCHEDULE	Penaity/Interest	<u>Amount</u>	Total Due	r
Due By: 01/31/2014	0.00	2,986.63	2,986.63	_
02/28/2014	29.87	2,986.63	3,016.50	
03/31/2014	59.73	2,986.63	3,046.36	

TOTAL TAXES DUE

\$2,986.63

000469

\$2,986.63

14.005-1-5

044200

Apply For Third Party Notification By: 12/15/2014

3,046.36

CHECK BOX [] AND RETURN ENTIRE BILL FOR RECEIPT

Bill No. 2014 TOWN & COUNTY TAXES RECEIVER'S STUB Town of: Freedom Pay By: 01/31/2014 **Bank Code** 0.00 2,986.63 2,986.63 School: Yorkshire/pioneer 02/28/2014 29.87 2,986.63 3,016.50 TOTAL TAXES DUE Property Address: 11537 Rte 98

03/31/2014

Guenther Robert L Guenther Roberta 11713 Sparks Rd Freedom, NY 14065

** Prior Taxes Due **

59.73



2,986.63

* For Fiscal Year 01/01/2014 to 12/31/2014

* Warrant Date 12/11/2013

Bill No. Sequence No.

22.30

000470

Page No.

420 1 of 1

MAKE CHECKS PAYABLE TO:

Freedom Tax Collector 1188 Eagle Street POB 89 Sandusky, NY 14133

716-492-0961 ext 1

TO PAY IN PERSON 1188 Eagle St Mon 9:00AM-1PM

Wed 1-4PM (Jan only)

Thurs 1-4PM (Jan only) & 6-9PM

Fri 9:00AM-1PM Sat 9:00AM - Noon

Gutchess Freedom Inc 880 McLean Est PO Box 5478 Cortland, NY 13045

SWIS S/B/L ADDRESS & LEGAL DESCRIPTION & CK DIGIT

044200 14.003-1-21.3

Address: Maple Grove Rd

Town of: Freedom

School: Yorkshire/pioneer

NYS Tax & Finance School District Code:

330 - Vacant comm Roll Sect. 1

Parcel Acreage:

Account No. 5038

Bank Code

CNTY 19,991,024 **Estimated State Aid:**

38,400

100.00

38,400

TOWN 101,000

PROPERTY TAXPAYER'S BILL OF RIGHTS

The Total Assessed Value of this property is:

The Uniform Percentage of Value used to establish assessments in your municipality was:

The assessor estimates the Full Market Value of this property as of July 1, 2012 was:

If you feel your assessment is too high, you have the right to seek a reduction in the future. For further information, please talk to your assessor or go to www.cattco.org/real_property. Please note that the period for filing complaints on the above assessment has passed.

Value Tax Purpose Full Value Estimate Value Exemption Exemption Tax Purpose Full Value Estimate

PROPERTY TAXE Taxing Purpose	<u>S</u>	Total Tax Levy	% Change From <u>Prior Year</u>	Taxable Assessed Value or Units	Rates per \$1000 or per Unit	Tax Amount
County Tax - 2014		974,852	6.0	38,400.00	8.311893	319.18
Medicaid		572,071	-1.1	38,400.00	4.877657	187.30
Town Tax - 2014		470,669	0.5	38,400.00	4.008312	153.92
Arcade Fire	TOTAL	51,819	8.6	38,400.00	.610259	23.43
If 65 or over, and this is your primary residence, you may be						

MAY BE SUBJECT TO PAYMENT UNDER AG DIST LAW UNTIL 2016

eligible for a Sr. Citizen exemption. You must apply by 3/1. For more information, call your assessor at 716/492-0961

Property description(s): 35 06 03

Penaity/Interest	Amount	<u> 1 otai Due</u>
0.00	683.83	683.83
6.84	683.83	690.67
13.68	683.83	697.51
	0.00 6.84	0.00 683.83 6.84 683.83

TOTAL TAXES DUE

\$683.83

Apply For Third Party Notification By: 12/15/2014

CHECK BOX [] AND RETURN ENTIRE BILL FOR RECEIPT

Bill No. 2014 TOWN & COUNTY TAXES 000470 044200 14.003-1-21.3 RECEIVER'S STUB Town of: Freedom Pay By: 01/31/2014 **Bank Code** 0.00 683.83 683.83 School: Yorkshire/pioneer 02/28/2014 6.84 683.83 690.67 Property Address: TOTAL TAXES DUE Maple Grove Rd 03/31/2014 683.83 697.51 13.68 \$683.83

Gutchess Freedom Inc 880 McLean Est PO Box 5478 Cortland, NY 13045



* For Fiscal Year 01/01/2014 to 12/31/2014

* Warrant Date 12/11/2013

Bill No. Sequence No.

000471 421

1 of 1

Page No.

MAKE CHECKS PAYABLE TO:

Freedom Tax Collector 1188 Eagle Street POB 89 Sandusky, NY 14133

716-492-0961 ext 1

TO PAY IN PERSON

1188 Eagle St Mon 9:00AM-1PM

Wed 1-4PM (Jan only)

Thurs 1-4PM (Jan only) & 6-9PM

Fri 9:00AM-1PM Sat 9:00AM - Noon

Gutchess Freedom Inc 150 McLean Rd

Cortland, NY 13045

SWIS S/B/L ADDRESS & LEGAL DESCRIPTION & CK DIGIT

044200 14.003-1-22.1

Address: 10668 Maple Grove Rd

Town of: Freedom

School: Yorkshire/pioneer

NYS Tax & Finance School District Code:

11.000

100.00

11.000

331 - Com vac w/im Roll Sect. 1

Parcel Acreage:

Account No.

Bank Code

CNTY 19,991,024 **Estimated State Aid:**

1.91

TOWN 101,000

PROPERTY TAXPAYER'S BILL OF RIGHTS

The Total Assessed Value of this property is:

The Uniform Percentage of Value used to establish assessments in your municipality was:

The assessor estimates the Full Market Value of this property as of July 1, 2012 was:

If you feel your assessment is too high, you have the right to seek a reduction in the future. For further information, please talk to your assessor or go to www.cattco.org/real_property. Please note that the period for filing complaints

on the above assessment has passed.

For more information, call your assessor at 716/492-0961

Value Tax Purpose Full Value Estimate Value Exemption Exemption Tax Purpose Full Value Estimate

PROPERTY TAXES Taxing Purpose	<u>Total Tax Levy</u>	% Change From <u>Prior Year</u>	Taxable Assessed Value or Units	Rates per \$1000 or per Unit	Tax Amount	
County Tax - 2014	974,852	6.0	11,000.00	8.311893	91.43	
Medicaid	572,071	-1.1	11,000.00	4.877657	53.65	
Town Tax - 2014	470,669	0.5	11,000.00	4.008312	44.09	
Arcade Fire TOTA	L 51,819	8.6	11,000.00	.610259	6.71	
If 65 or over, and this is your primary residence, you may be						
eligible for a Sr. Citizen exemption. You must apply by 3/1.						

Property description(s): 35 06 03

Penalty/Interest Amount		<u> 1 otai Due</u>	
0.00	195.88	195.88	
1.96	195.88	197.84	
3.92	195.88	199.80	
	1.96	0.00 195.88 1.96 195.88	

TOTAL TAXES DUE

\$195.88

Apply For Third Party Notification By: 12/15/2014

CHECK BOX [] AND RETURN ENTIRE BILL FOR RECEIPT

Bill No. 000471 2014 TOWN & COUNTY TAXES 044200 14.003-1-22.1 RECEIVER'S STUB Town of: Freedom Pay By: 01/31/2014 **Bank Code** 0.00 195.88 195.88 School: Yorkshire/pioneer 02/28/2014 1.96 195.88 197.84 Property Address: TOTAL TAXES DUE 10668 Maple Grove Rd 03/31/2014 3.92 195.88 199.80 \$195.88

Gutchess Freedom Inc 150 McLean Rd Cortland, NY 13045



* For Fiscal Year 01/01/2014 to 12/31/2014

* Warrant Date 12/11/2013

Bill No. Sequence No.

1.38

000472 422

Page No. 1 of 1

MAKE CHECKS PAYABLE TO:

Freedom Tax Collector 1188 Eagle Street POB 89 Sandusky, NY 14133

716-492-0961 ext 1

TO PAY IN PERSON

1188 Eagle St Mon 9:00AM-1PM

Wed 1-4PM (Jan only)

Thurs 1-4PM (Jan only) & 6-9PM

Fri 9:00AM-1PM

Sat 9:00AM - Noon

Gutchess Freedom Inc 150 McLean Rd Cortland, NY 13045

SWIS S/B/L ADDRESS & LEGAL DESCRIPTION & CK DIGIT

14.003-1-22.3 044200

Address: 10643 Maple Grove Rd

Town of: Freedom

School: Yorkshire/pioneer

NYS Tax & Finance School District Code:

330 - Vacant comm Roll Sect. 1

Parcel Acreage: Account No.

Bank Code

CNTY 19,991,024 **Estimated State Aid:**

16,600

100.00

16,600

TOWN 101,000

PROPERTY TAXPAYER'S BILL OF RIGHTS

The Total Assessed Value of this property is:

The Uniform Percentage of Value used to establish assessments in your municipality was:

The assessor estimates the Full Market Value of this property as of July 1, 2012 was:

If you feel your assessment is too high, you have the right to seek a reduction in the future. For further information, please talk to your assessor or go to www.cattco.org/real_property. Please note that the period for filing complaints

on the above assessment has passed.

For more information, call your assessor at 716/492-0961

Value Tax Purpose Full Value Estimate Value Exemption Exemption Tax Purpose Full Value Estimate

PROPERTY TAX Taxing Purpose	<u>ES</u>	Total Tax Levy	% Change From <u>Prior Year</u>	Taxable Assessed Value or Units	Rates per \$1000 or per Unit	Tax Amount
County Tax - 2014		974,852	6.0	16,600.00	8.311893	137.98
Medicaid		572,071	-1.1	16,600.00	4.877657	80.97
Town Tax - 2014		470,669	0.5	16,600.00	4.008312	66.54
Arcade Fire	TOTAL	51,819	8.6	16,600.00	.610259	10.13
If 65 or over, and th	nis is your prima	ry residence, you may be				
eligible for a Sr. Cit	tizen exemption.	You must apply by 3/1.				

Property description(s): 35 06 03

PENALTY SCHEDULE	Penaity/Interest Amount		Total Due	
Due By: 01/31/2014	0.00	295.62	295.62	
02/28/2014	2.96	295.62	298.58	
03/31/2014	5.91	295.62	301.53	

TOTAL TAXES DUE

\$295.62

Apply For Third Party Notification By: 12/15/2014

CHECK BOX [] AND RETURN ENTIRE BILL FOR RECEIPT

Bill No. 2014 TOWN & COUNTY TAXES 000472 044200 14.003-1-22.3 RECEIVER'S STUB Town of: Freedom Pay By: 01/31/2014 **Bank Code** 0.00 295.62 295.62 School: Yorkshire/pioneer 02/28/2014 2.96 295.62 298.58 Property Address: 10643 Maple Grove Rd TOTAL TAXES DUE 03/31/2014 5.91 295.62 301.53 \$295.62

Gutchess Freedom Inc 150 McLean Rd Cortland, NY 13045



* For Fiscal Year 01/01/2014 to 12/31/2014

* Warrant Date 12/11/2013

Bill No. Sequence No.

000473 423

Page No. 1 of 1

MAKE CHECKS PAYABLE TO:

Freedom Tax Collector 1188 Eagle Street POB 89 Sandusky, NY 14133

716-492-0961 ext 1

TO PAY IN PERSON

1188 Eagle St Mon 9:00AM-1PM Wed 1-4PM (Jan only)

Thurs 1-4PM (Jan only) & 6-9PM

Fri 9:00AM-1PM Sat 9:00AM - Noon

Gutchess Freedom Inc 150 McLean Rd Cortland, NY 13045

SWIS S/B/L ADDRESS & LEGAL DESCRIPTION & CK DIGIT

14.003-1-33.1 044200

Address: 10699 Maple Grove Rd

Town of: Freedom

School: Yorkshire/pioneer

NYS Tax & Finance School District Code:

897,000

100.00

897,000

444 - Lumber yd/ml Roll Sect. 1

9.70

Parcel Acreage:

Account No.

Bank Code

CNTY 19,991,024 **Estimated State Aid:**

TOWN 101,000

PROPERTY TAXPAYER'S BILL OF RIGHTS

The Total Assessed Value of this property is:

The Uniform Percentage of Value used to establish assessments in your municipality was:

The assessor estimates the Full Market Value of this property as of July 1, 2012 was:

If you feel your assessment is too high, you have the right to seek a reduction in the future. For further information, please talk to your assessor or go to www.cattco.org/real_property. Please note that the period for filing complaints

on the above assessment has passed.

Value Tax Purpose Full Value Estimate Value Exemption Exemption Tax Purpose Full Value Estimate

PROPERTY TAX	<u>ES</u>	m	% Change From	Taxable Assessed Value or Units	Rates per \$1000	
Taxing Purpose		Total Tax Levy	<u>Prior Year</u>		<u>or per Unit</u>	Tax Amount
County Tax - 2014		974,852	6.0	897,000.00	8.311893	7,455.77
Medicaid		572,071	-1.1	897,000.00	4.877657	4,375.26
Town Tax - 2014		470,669	0.5	897,000.00	4.008312	3,595.46
Arcade Fire	TOTAL	51,819	8.6	897,000.00	.610259	547.40
If 65 or over, and this is your primary residence, you may be						
eligible for a Sr. Citizen exemption. You must apply by 3/1.						
For more information, call your assessor at 716/492-0961						

Property description(s): 03/35 06 03

PENALTY SCHEDULE	renaity/interest	Amount	Total Due
Due By: 01/31/2014	0.00	15,973.89	15,973.89
02/28/2014	159.74	15,973.89	16,133.63
03/31/2014	319.48	15,973.89	16,293.37

TOTAL TAXES DUE

\$15,973.89

Apply For Third Party Notification By: 12/15/2014

Freedom

Yorkshire/pioneer

10699 Maple Grove Rd

16,133.63

16,293.37

CHECK BOX [] AND RETURN ENTIRE BILL FOR RECEIPT

2014 TOWN & COUNTY TAXES RECEIVER'S STUB

02/28/2014

03/31/2014

Pay By: 01/31/2014 0.00 15,973.89

159.74 15,973.89 319.48 15,973.89 Bill No.

000473 044200 14.003-1-33.1

Bank Code 15,973.89

TOTAL TAXES DUE

\$15,973.89

Gutchess Freedom Inc 150 McLean Rd Cortland, NY 13045

Town of:

School:



* For Fiscal Year 01/01/2014 to 12/31/2014

* Warrant Date 12/11/2013

Bill No. Sequence No.

1.48

000474 424

Page No. 1 of 1

MAKE CHECKS PAYABLE TO:

Freedom Tax Collector 1188 Eagle Street POB 89 Sandusky, NY 14133

716-492-0961 ext 1

TO PAY IN PERSON

1188 Eagle St Mon 9:00AM-1PM

Wed 1-4PM (Jan only)

Thurs 1-4PM (Jan only) & 6-9PM

Fri 9:00AM-1PM Sat 9:00AM - Noon

Gutchess Freedom Inc 150 Mc Lean Rd Cortland, NY 13045

SWIS S/B/L ADDRESS & LEGAL DESCRIPTION & CK DIGIT

044200 14.003-1-34 Address: 62 Co Rd. 22 Town of: Freedom

Yorkshire/pioneer School:

NYS Tax & Finance School District Code:

314 - Rural vac<10 Roll Sect. 1

8,800

8,800

100.00

Parcel Acreage: Account No.

Bank Code

Estimated State Aid:

CNTY 19,991,024

TOWN 101,000

PROPERTY TAXPAYER'S BILL OF RIGHTS

The Total Assessed Value of this property is:

The Uniform Percentage of Value used to establish assessments in your municipality was:

The assessor estimates the Full Market Value of this property as of July 1, 2012 was:

If you feel your assessment is too high, you have the right to seek a reduction in the future. For further information, please talk to your assessor or go to www.cattco.org/real_property. Please note that the period for filing complaints

on the above assessment has passed.

For more information, call your assessor at 716/492-0961

Value Tax Purpose Full Value Estimate Value Exemption Exemption Tax Purpose Full Value Estimate

PROPERTY TAXES <u>Taxing Purpose</u>	Total Tax Levy	% Change From <u>Prior Year</u>	Taxable Assessed Value or Units	Rates per \$1000 or per Unit	Tax Amount	
County Tax - 2014	974,852	6.0	8,800.00	8.311893	73.14	
Medicaid	572,071	-1.1	8,800.00	4.877657	42.92	
Town Tax - 2014	470,669	0.5	8,800.00	4.008312	35.27	
Arcade Fire TOTAL	51,819	8.6	8,800.00	.610259	5.37	
If 65 or over, and this is your primary residence, you may be						
eligible for a Sr. Citizen exemption. You must apply by 3/1.						

Property description(s): 35 06 03

PENALTY SCHEDULE	Penaity/Interest	<u>Amount</u>	Total Due
Due By: 01/31/2014	0.00	156.70	156.70
02/28/2014	1.57	156.70	158.27
03/31/2014	3.13	156.70	159.83

TOTAL TAXES DUE

\$156.70

Apply For Third Party Notification By: 12/15/2014

CHECK BOX [] AND RETURN ENTIRE BILL FOR RECEIPT

Bill No. 2014 TOWN & COUNTY TAXES 000474 044200 14.003-1-34 RECEIVER'S STUB Freedom Town of: Pay By: 01/31/2014 Bank Code 0.00 156.70 156.70 School: Yorkshire/pioneer 02/28/2014 1.57 156.70 158.27 Property Address: 62 Co Rd. 22 TOTAL TAXES DUE 03/31/2014 159.83 3.13 156.70 \$156.70

Gutchess Freedom Inc 150 Mc Lean Rd Cortland, NY 13045



* For Fiscal Year 01/01/2014 to 12/31/2014

* Warrant Date 12/11/2013

Bill No. Sequence No.

000475 425

Page No.

1 of 1

MAKE CHECKS PAYABLE TO:

Freedom Tax Collector

Sandusky, NY 14133

716-492-0961 ext 1

1188 Eagle Street POB 89

TO PAY IN PERSON 1188 Eagle St Mon 9:00AM-1PM

Wed 1-4PM (Jan only)

Thurs 1-4PM (Jan only) & 6-9PM

Fri 9:00AM-1PM Sat 9:00AM - Noon

Gutchess West, LLC 150 McLean Rd Cortland, NY 13045

SWIS S/B/L ADDRESS & LEGAL DESCRIPTION & CK DIGIT

14.003-1-33.4 044200

Address: 10643 Maple Grove

Town of: Freedom

School: Yorkshire/pioneer

NYS Tax & Finance School District Code:

240 - Rural res Roll Sect. 1

76.40

Parcel Acreage:

Account No. 1402

Bank Code

CNTY 19,991,024 **Estimated State Aid:**

237,700

100.00

237,700

TOWN 101,000

PROPERTY TAXPAYER'S BILL OF RIGHTS

The Total Assessed Value of this property is:

The Uniform Percentage of Value used to establish assessments in your municipality was: The assessor estimates the Full Market Value of this property as of July 1, 2012 was:

If you feel your assessment is too high, you have the right to seek a reduction in the future. For further information, please talk to your assessor or go to www.cattco.org/real_property. Please note that the period for filing complaints on the above assessment has passed.

Value Tax Purpose Full Value Estimate Value Exemption Exemption Tax Purpose Full Value Estimate

PROPERTY TAX Taxing Purpose	<u>ES</u>	Total Tax Levy	% Change From Prior Year	Taxable Assessed Value or Units	Rates per \$1000 or per Unit	Tax Amount
Tuning Turpose		Total Tax Devy	THOI TCUI		or per cine	Tux minount
County Tax - 2014		974,852	6.0	237,700.00	8.311893	1,975.74
Medicaid		572,071	-1.1	237,700.00	4.877657	1,159.42
Town Tax - 2014		470,669	0.5	237,700.00	4.008312	952.78
Arcade Fire	TOTAL	51,819	8.6	237,700.00	.610259	145.06
If 65 or over, and this is your primary residence, you may be						
eligible for a Sr. Citizen exemption. You must apply by 3/1.						
For more information, call your assessor at 716/492-0961						

Property description(s): 35 06 03 & 03 06 04

Penalty/Interest	<u>Amount</u>	Total Due
0.00	4,233.00	4,233.00
42.33	4,233.00	4,275.33
84.66	4,233.00	4,317.66
	0.00 42.33	0.00 4,233.00 42.33 4,233.00

TOTAL TAXES DUE

84.66

\$4,233.00

Apply For Third Party Notification By: 12/15/2014

4,317.66

CHECK BOX [] AND RETURN ENTIRE BILL FOR RECEIPT

2014 TOWN & COUNTY TAXES 044200 14.003-1-33.4 RECEIVER'S STUB Town of: Freedom Pay By: 01/31/2014 **Bank Code** 0.00 4.233.00 4,233.00 School: Yorkshire/pioneer 02/28/2014 42.33 4,233.00 4,275.33 Property Address: 10643 Maple Grove

03/31/2014

Gutchess West, LLC 150 McLean Rd Cortland, NY 13045

4,233.00

TOTAL TAXES DUE \$4,233.00

000475

Bill No.

* For Fiscal Year 01/01/2014 to 12/31/2014

* Warrant Date 12/11/2013

Bill No. Sequence No.

000476 426

Page No. 1 of 1

MAKE CHECKS PAYABLE TO:

Freedom Tax Collector 1188 Eagle Street POB 89 Sandusky, NY 14133

716-492-0961 ext 1

TO PAY IN PERSON

Wed 1-4PM (Jan only)

Thurs 1-4PM (Jan only) & 6-9PM

1188 Eagle St Mon 9:00AM-1PM

Fri 9:00AM-1PM Sat 9:00AM - Noon

Hackett John D Hackett Ann M

11909 Brown School House Rd

Freedom, NY 14065

SWIS S/B/L ADDRESS & LEGAL DESCRIPTION & CK DIGIT

5.004-1-15.5 044200

Address: 11909 Brown School House Rd

Town of: Freedom

School: Yorkshire/pioneer

NYS Tax & Finance School District Code:

210 - 1 Family Res Roll Sect. 1

Parcel Acreage: 1.50

Account No.

Bank Code

CNTY 19,991,024 **Estimated State Aid:** 97,400

TOWN 101,000

PROPERTY TAXPAYER'S BILL OF RIGHTS The Total Assessed Value of this property is:

The Uniform Percentage of Value used to establish assessments in your municipality was: 100.00 The assessor estimates the Full Market Value of this property as of July 1, 2012 was: 97,400

If you feel your assessment is too high, you have the right to seek a reduction in the future. For further information, please talk to your assessor or go to www.cattco.org/real_property. Please note that the period for filing complaints

on the above assessment has passed.

Exemption	<u>Value</u> <u>Tax Purpose</u>	Full Value Estimate	<u>Exemption</u>	Value Tax Purpose	Full Value Estimate
Aged C/t/s	48,700 COUNTY	48,700	Aged C/t/s	48,700 TOWN	48,700

PROPERTY TAXE <u>Taxing Purpose</u>	<u>S</u>	<u>Total Tax Levy</u>	% Change From <u>Prior Year</u>	Taxable Assessed Value or Units	Rates per \$1000 or per Unit	Tax Amount
County Tax - 2014		974,852	6.0	48,700.00	8.311893	404.79
Medicaid		572,071	-1.1	48,700.00	4.877657	237.54
Town Tax - 2014		470,669	0.5	48,700.00	4.008312	195.20
Arcade Fire	TOTAL	51,819	8.6	97,400.00	.610259	59.44
If 65 or over, and this is your primary residence, you may be						
eligible for a Sr. Citizen exemption. You must apply by 3/1.						
For more information, call your assessor at 716/492-0961						

Property description(s): 08 06 04

PENALTY SCHEDULE	Penalty/Interest	<u>Amount</u>	Total Due	TOTAL TAXES DIE
Due By: 01/31/2014	0.00	896.97	896.97	TOTAL TAXES DUE
02/28/2014	8.97	896.97	905.94	
03/31/2014	17.94	896.97	914.91	

\$896.97

Apply For Third Party Notification By: 12/15/2014

CHECK BOX [] AND RETURN ENTIRE BILL FOR RECEIPT

Bill No. 000476 2014 TOWN & COUNTY TAXES 044200 5.004-1-15.5 RECEIVER'S STUB Town of: Freedom **Bank Code** Pay By: 01/31/2014 0.00 896.97 896.97 School: Yorkshire/pioneer 02/28/2014 8.97 896.97 905.94 Property Address: 11909 Brown School House Rd TOTAL TAXES DUE 03/31/2014 17.94 896.97 914.91 \$896.97

Hackett John D Hackett Ann M 11909 Brown School House Rd Freedom, NY 14065



* For Fiscal Year 01/01/2014 to 12/31/2014

* Warrant Date 12/11/2013

Bill No. Sequence No.

6.20

000477 427

Page No.

427 1 of 1

MAKE CHECKS PAYABLE TO:

Freedom Tax Collector 1188 Eagle Street POB 89 Sandusky, NY 14133

716-492-0961 ext 1

TO PAY IN PERSON

1188 Eagle St Mon 9:00AM-1PM Wed 1-4PM (Jan only)

Thurs 1-4PM (Jan only) & 6-9PM

Fri 9:00AM-1PM Sat 9:00AM - Noon

Hackett Joseph D Hackett Joyce M 1511 Edmunds Rd Freedom, NY 14065

SWIS S/B/L ADDRESS & LEGAL DESCRIPTION & CK DIGIT

044200 14.003-1-3.5

Address: 1511 Edmunds Rd

Town of: Freedom

School: Yorkshire/pioneer

NYS Tax & Finance School District Code:

210 - 1 Family Res Roll Sect. 1

Parcel Acreage:

Account No. 1123

Bank Code

Estimated State Aid: CNTY 19,991,024

165,000

100.00

165,000

TOWN 101,000

PROPERTY TAXPAYER'S BILL OF RIGHTS

The Total Assessed Value of this property is:

The Uniform Percentage of Value used to establish assessments in your municipality was:

The assessor estimates the Full Market Value of this property as of July 1, 2012 was:

If you feel your assessment is too high, you have the right to seek a reduction in the future. For further information, please talk to your assessor or go to www.cattco.org/real_property. Please note that the period for filing complaints on the above assessment has passed.

<u>Exemption</u> <u>Value Tax Purpose Full Value Estimate</u> <u>Exemption</u> <u>Value Tax Purpose Full Value Estimate</u>

Cw_15_vet/ 12,000 COUNTY/TOWN 12,000

PROPERTY TAX Taxing Purpose	<u>ES</u>	Total Tax Levy	% Change From <u>Prior Year</u>	Taxable Assessed Value or Units	Rates per \$1000 or per Unit	Tax Amount
County Tax - 2014		974,852	6.0	153,000.00	8.311893	1,271.72
Medicaid		572,071	-1.1	153,000.00	4.877657	746.28
Town Tax - 2014		470,669	0.5	153,000.00	4.008312	613.27
Arcade Fire	TOTAL	51,819	8.6	165,000.00	.610259	100.69
If 65 or over, and this is your primary residence, you may be						
eligible for a Sr. Citizen exemption. You must apply by 3/1.						

Property description(s): 04/36 06 03/04

For more information, call your assessor at 716/492-0961

Penalty/Interest	Amount	Total Due
0.00	2,731.96	2,731.96
27.32	2,731.96	2,759.28
54.64	2,731.96	2,786.60
	27.32	0.00 2,731.96 27.32 2,731.96

TOTAL TAXES DUE

\$2,731.96

Apply For Third Party Notification By: 12/15/2014

Taxes paid by _____CA CH

CHECK BOX [] AND RETURN ENTIRE BILL FOR RECEIPT

Bill No. 2014 TOWN & COUNTY TAXES 000477 044200 14.003-1-3.5 RECEIVER'S STUB Town of: Freedom Pay By: 01/31/2014 **Bank Code** 0.00 2,731.96 2,731.96 School: Yorkshire/pioneer 02/28/2014 27.32 2,731.96 2,759.28 Property Address: 1511 Edmunds Rd TOTAL TAXES DUE 03/31/2014 54.64 2,731.96 2,786.60 \$2,731.96

Hackett Joseph D Hackett Joyce M 1511 Edmunds Rd Freedom, NY 14065



* For Fiscal Year 01/01/2014 to 12/31/2014

* Warrant Date 12/11/2013

Bill No. Sequence No.

000478 428

Page No. 1 of 1

MAKE CHECKS PAYABLE TO:

Freedom Tax Collector 1188 Eagle Street POB 89 Sandusky, NY 14133

716-492-0961 ext 1

TO PAY IN PERSON

1188 Eagle St Mon 9:00AM-1PM Wed 1-4PM (Jan only)

Thurs 1-4PM (Jan only) & 6-9PM

Fri 9:00AM-1PM Sat 9:00AM - Noon

Haggerty Connee A 1491 Cross Rd Freedom, NY 14065

SWIS S/B/L ADDRESS & LEGAL DESCRIPTION & CK DIGIT

23.001-1-3.6 044200 Address: 1491 Cross Rd Town of: Freedom

School: Yorkshire/pioneer

NYS Tax & Finance School District Code:

77,200

100.00

210 - 1 Family Res Roll Sect. 1 Parcel Acreage: 2.30

Account No.

Bank Code

Estimated State Aid:

CNTY 19,991,024

TOWN 101,000

PROPERTY TAXPAYER'S BILL OF RIGHTS

The Total Assessed Value of this property is:

The Uniform Percentage of Value used to establish assessments in your municipality was: The assessor estimates the Full Market Value of this property as of July 1, 2012 was:

77,200 If you feel your assessment is too high, you have the right to seek a reduction in the future. For further information, please talk to your assessor or go to www.cattco.org/real_property. Please note that the period for filing complaints

on the above assessment has passed.

Value Tax Purpose Full Value Estimate Value Exemption Exemption Tax Purpose Full Value Estimate

PROPERTY TAXES <u>Taxing Purpose</u>	Total Tax Levy	% Change From <u>Prior Year</u>	Taxable Assessed Value or Units	Rates per \$1000 or per Unit	Tax Amount	
County Tax - 2014	974,852	6.0	77,200.00	8.311893	641.68	
Medicaid	572,071	-1.1	77,200.00	4.877657	376.56	
Town Tax - 2014	470,669	0.5	77,200.00	4.008312	309.44	
Famersville Fire TOTAL	20,463	15.3	77,200.00	1.016363	78.46	
If 65 or over, and this is your primary residence, you may be						
eligible for a Sr. Citizen exemption. You must apply by 3/1.						

Property description(s): 34 06 03

For more information, call your assessor at 716/492-0961

PENALTY SCHEDULE Penalty/Interest Amount **Total Due** Due By: 01/31/2014 0.00 1,406.14 1,406.14 02/28/2014 14.06 1,406.14 1.420.20 03/31/2014 28.12 1,406.14 1,434.26

TOTAL TAXES DUE

28.12

\$1,406.14

000478

\$1,406.14

Apply For Third Party Notification By: 12/15/2014

1,434.26

CHECK BOX [] AND RETURN ENTIRE BILL FOR RECEIPT

Bill No. 2014 TOWN & COUNTY TAXES 044200 23.001-1-3.6 RECEIVER'S STUB Town of: Freedom Pay By: 01/31/2014 **Bank Code** 0.00 1,406.14 1,406.14 School: Yorkshire/pioneer 02/28/2014 14.06 1,406.14 1,420.20 Property Address: 1491 Cross Rd TOTAL TAXES DUE

03/31/2014

Ff 380.00

Haggerty Connee A 1491 Cross Rd Freedom, NY 14065



1,406.14

* For Fiscal Year 01/01/2014 to 12/31/2014

* Warrant Date 12/11/2013

Bill No. Sequence No.

000479 429

Page No.

1 of 1

MAKE CHECKS PAYABLE TO:

Freedom Tax Collector 1188 Eagle Street POB 89 Sandusky, NY 14133

716-492-0961 ext 1

TO PAY IN PERSON

1188 Eagle St Mon 9:00AM-1PM Wed 1-4PM (Jan only)

Thurs 1-4PM (Jan only) & 6-9PM

Fri 9:00AM-1PM Sat 9:00AM - Noon

Haggerty Darrell K Haggerty Anna G 1305 Cross Rds Freedom, NY 14065

SWIS S/B/L ADDRESS & LEGAL DESCRIPTION & CK DIGIT

23.001-1-3.1 044200 Address: 10448 Blue St Town of: Freedom

School: Yorkshire/pioneer

NYS Tax & Finance School District Code:

112 - Dairy farm Roll Sect. 1 82.20

Parcel Acreage: Account No.

Bank Code

CNTY 19,991,024 **Estimated State Aid:** 127,700

100.00

127,700

TOWN 101,000

PROPERTY TAXPAYER'S BILL OF RIGHTS

The Total Assessed Value of this property is:

The Uniform Percentage of Value used to establish assessments in your municipality was: The assessor estimates the Full Market Value of this property as of July 1, 2012 was:

If you feel your assessment is too high, you have the right to seek a reduction in the future. For further information, please talk to your assessor or go to www.cattco.org/real_property. Please note that the period for filing complaints

on the above assessment has passed.

Value Tax Purpose Full Value Estimate Value Exemption Exemption Tax Purpose Full Value Estimate Ag Dist 30,450 CO/TOWN/SCH 30,450

PROPERTY TAXES Taxing Purpose	<u>]</u>	Γotal Tax Levy	% Change From <u>Prior Year</u>	Taxable Assessed Value or Units	Rates per \$1000 or per Unit	Tax Amount
County Tax - 2014	_	974.852	6.0	97.250.00	8.311893	808.33
County 1 ax - 2014		974,832	0.0	97,230.00	6.311693	808.55
Medicaid		572,071	-1.1	97,250.00	4.877657	474.35
Town Tax - 2014		470,669	0.5	97,250.00	4.008312	389.81
Famersville Fire T	OTAL	20,463	15.3	127,700.00	1.016363	129.79
If 65 or over, and this is your primary residence, you may be						
eligible for a Sr. Citizen exemption. You must apply by 3/1.						

MAY BE SUBJECT TO PAYMENT UNDER AG DIST LAW UNTIL 2017

For more information, call your assessor at 716/492-0961

Property description(s): 34 06 03 Ff 1878.10

PENALTY	SCHEDULE	Penalty/Interest	<u>Amount</u>	Total Due
Due By: 0	1/31/2014	0.00	1,802.28	1,802.28
0:	2/28/2014	18.02	1,802.28	1,820.30
0:	3/31/2014	36.05	1,802.28	1,838.33

TOTAL TAXES DUE

\$1,802.28

Apply For Third Party Notification By: 12/15/2014

Freedom

Yorkshire/pioneer

10448 Blue St

CHECK BOX [] AND RETURN ENTIRE BILL FOR RECEIPT

2014 TOWN & COUNTY TAXES RECEIVER'S STUB

Pay By: 01/31/2014 0.00 1.802.28

1.802.28 02/28/2014 18.02 1,802.28 1,820.30 03/31/2014 1,802.28 1,838.33 36.05

TOTAL TAXES DUE

044200 23.001-1-3.1

Bill No.

Bank Code

\$1,802.28

000479

Haggerty Darrell K Haggerty Anna G 1305 Cross Rds Freedom, NY 14065

Town of:

School:



* For Fiscal Year 01/01/2014 to 12/31/2014

* Warrant Date 12/11/2013

Bill No. Sequence No.

000480

430

Page No. 1 of 1

MAKE CHECKS PAYABLE TO:

Freedom Tax Collector 1188 Eagle Street POB 89 Sandusky, NY 14133

716-492-0961 ext 1

TO PAY IN PERSON

1188 Eagle St Mon 9:00AM-1PM Wed 1-4PM (Jan only)

Thurs 1-4PM (Jan only) & 6-9PM

Fri 9:00AM-1PM Sat 9:00AM - Noon

Haggerty Darrell K Haggerty Anna 1305 Cross Rd Freedom, NY 14065

SWIS S/B/L ADDRESS & LEGAL DESCRIPTION & CK DIGIT

23.001-1-4.1 044200 Address: 1305 Cross Rd Town of: Freedom

School: Yorkshire/pioneer

NYS Tax & Finance School District Code:

240 - Rural res 31.75 Roll Sect. 1

Parcel Acreage:

Account No. 0090

Bank Code

Estimated State Aid:

CNTY 19,991,024

TOWN 101,000 129,100

100.00

129,100

PROPERTY TAXPAYER'S BILL OF RIGHTS The Total Assessed Value of this property is:

The Uniform Percentage of Value used to establish assessments in your municipality was:

The assessor estimates the Full Market Value of this property as of July 1, 2012 was:

If you feel your assessment is too high, you have the right to seek a reduction in the future. For further information, please talk to your assessor or go to www.cattco.org/real_property. Please note that the period for filing complaints on the above assessment has passed.

Value Tax Purpose Full Value Estimate Exemption

Value Exemption Tax Purpose Full Value Estimate Ag Dist 19,530 CO/TOWN/SCH 19,530

PROPERTY TAXE Taxing Purpose	<u>S</u>	Total Tax Levy	% Change From <u>Prior Year</u>	Taxable Assessed Value or Units	Rates per \$1000 or per Unit	Tax Amount
County Tax - 2014		974,852	6.0	109,570.00	8.311893	910.73
Medicaid		572,071	-1.1	109,570.00	4.877657	534.44
Town Tax - 2014		470,669	0.5	109,570.00	4.008312	439.19
Famersville Fire	TOTAL	20,463	15.3	129,100.00	1.016363	131.21
If 65 or over, and this	s is your prima	ry residence, you may be				

eligible for a Sr. Citizen exemption. You must apply by 3/1. For more information, call your assessor at 716/492-0961

MAY BE SUBJECT TO PAYMENT UNDER AG DIST LAW UNTIL 2017

Property description(s): 34 06 03

PENALTY SCHEDULE	Penaity/Interest	<u>Amount</u>	Total Due
Due By: 01/31/2014	0.00	2,015.57	2,015.57
02/28/2014	20.16	2,015.57	2,035.73
03/31/2014	40.31	2,015.57	2,055.88

TOTAL TAXES DUE

\$2,015.57

Apply For Third Party Notification By: 12/15/2014

Freedom

Yorkshire/pioneer

1305 Cross Rd

CHECK BOX [] AND RETURN ENTIRE BILL FOR RECEIPT

2014 TOWN & COUNTY TAXES RECEIVER'S STUB

03/31/2014

000480 044200 23.001-1-4.1

Bank Code 2.015.57

Bill No.

Pay By: 01/31/2014 0.00 2.015.57 02/28/2014 20.16 2,015.57 2,035.73

2,015.57

40.31

2,055.88

TOTAL TAXES DUE

\$2,015.57

Haggerty Darrell K Haggerty Anna 1305 Cross Rd Freedom, NY 14065

Town of:

School:



* For Fiscal Year 01/01/2014 to 12/31/2014

* Warrant Date 12/11/2013

Bill No. Sequence No.

000481

431

Page No. 1 of 1

MAKE CHECKS PAYABLE TO:

Freedom Tax Collector 1188 Eagle Street POB 89 Sandusky, NY 14133

716-492-0961 ext 1

TO PAY IN PERSON

1188 Eagle St Mon 9:00AM-1PM Wed 1-4PM (Jan only)

Thurs 1-4PM (Jan only) & 6-9PM

Fri 9:00AM-1PM Sat 9:00AM - Noon

Haggerty Darrell K Haggerty Anna G 1305 Cross Rd Freedom, NY 14065

SWIS S/B/L ADDRESS & LEGAL DESCRIPTION & CK DIGIT

23.001-1-17.1 044200

Address: Blue St Town of: Freedom

School: Yorkshire/pioneer

NYS Tax & Finance School District Code:

71.800

100.00

71.800

105 - Vac farmland Roll Sect. 1

Parcel Acreage:

66.95

Account No.

Bank Code

Estimated State Aid:

CNTY 19,991,024

TOWN 101,000

PROPERTY TAXPAYER'S BILL OF RIGHTS

The Total Assessed Value of this property is:

The Uniform Percentage of Value used to establish assessments in your municipality was: The assessor estimates the Full Market Value of this property as of July 1, 2012 was:

If you feel your assessment is too high, you have the right to seek a reduction in the future. For further information, please talk to your assessor or go to www.cattco.org/real_property. Please note that the period for filing complaints on the above assessment has passed.

Value Tax Purpose Full Value Estimate Value Exemption Exemption Tax Purpose

Full Value Estimate Ag Dist 18,930 CO/TOWN/SCH 18,930

PROPERTY TAXES <u>Taxing Purpose</u>	Total Tax Levy	% Change From <u>Prior Year</u>	Taxable Assessed Value or Units	Rates per \$1000 or per Unit	Tax Amount
County Tax - 2014	974,852	6.0	52,870.00	8.311893	439.45
Medicaid	572,071	-1.1	52,870.00	4.877657	257.88
Town Tax - 2014	470,669	0.5	52,870.00	4.008312	211.92
Famersville Fire TOTAL	20,463	15.3	71,800.00	1.016363	72.97
If 65 or over, and this is your primary residence, you may be					

eligible for a Sr. Citizen exemption. You must apply by 3/1. For more information, call your assessor at 716/492-0961

MAY BE SUBJECT TO PAYMENT UNDER AG DIST LAW UNTIL 2017

Property description(s): 33 06 02

PENALTY SCHEDULE	Penaity/Interest	<u>Amount</u>	Total Due
Due By: 01/31/2014	0.00	982.22	982.22
02/28/2014	9.82	982.22	992.04
03/31/2014	19.64	982.22	1,001.86

TOTAL TAXES DUE

\$982.22

Apply For Third Party Notification By: 12/15/2014

Freedom

Blue St

Yorkshire/pioneer

CHECK BOX [] AND RETURN ENTIRE BILL FOR RECEIPT

2014 TOWN & COUNTY TAXES RECEIVER'S STUB

Pay By: 01/31/2014 0.00 982.22 982.22 02/28/2014 9.82 982.22 992.04 03/31/2014 19.64 982.22 1,001.86

044200 23.001-1-17.1 Bank Code

Bill No.

TOTAL TAXES DUE

\$982.22

000481

Haggerty Darrell K Haggerty Anna G 1305 Cross Rd Freedom, NY 14065

Town of:

School:



* For Fiscal Year 01/01/2014 to 12/31/2014

* Warrant Date 12/11/2013

Bill No. Sequence No.

000482

432 1 of 1

Page No.

MAKE CHECKS PAYABLE TO:

Freedom Tax Collector 1188 Eagle Street POB 89 Sandusky, NY 14133

716-492-0961 ext 1

TO PAY IN PERSON

1188 Eagle St Mon 9:00AM-1PM

Wed 1-4PM (Jan only)

Thurs 1-4PM (Jan only) & 6-9PM

Fri 9:00AM-1PM Sat 9:00AM - Noon

Haggerty James B Haggerty Tina M 1359 Cross Rd Freedom, NY 14065

SWIS S/B/L ADDRESS & LEGAL DESCRIPTION & CK DIGIT

23.001-1-4.4 044200 Address: 1359 Cross Rd Town of: Freedom

Yorkshire/pioneer School:

NYS Tax & Finance School District Code:

240 - Rural res Roll Sect. 1 Parcel Acreage: 54.35

Account No. 1224

Bank Code

CNTY 19,991,024 **Estimated State Aid:** 230,900

100.00

230,900

TOWN 101,000

PROPERTY TAXPAYER'S BILL OF RIGHTS

The Total Assessed Value of this property is:

The Uniform Percentage of Value used to establish assessments in your municipality was:

The assessor estimates the Full Market Value of this property as of July 1, 2012 was:

If you feel your assessment is too high, you have the right to seek a reduction in the future. For further information, please talk to your assessor or go to www.cattco.org/real_property. Please note that the period for filing complaints on the above assessment has passed.

Value Tax Purpose Full Value Estimate Value Exemption Exemption Tax Purpose Full Value Estimate 46,100 CO/TOWN/SCH Ag Bldg 46,100

PROPERTY TAXE Taxing Purpose	<u>SS</u>	<u>Total Tax Levy</u>	% Change From <u>Prior Year</u>	Taxable Assessed Value or Units	Rates per \$1000 or per Unit	Tax Amount
County Tax - 2014		974,852	6.0	184,800.00	8.311893	1,536.04
Medicaid		572,071	-1.1	184,800.00	4.877657	901.39
Town Tax - 2014		470,669	0.5	184,800.00	4.008312	740.74
Famersville Fire	TOTAL	20,463	15.3	230,900.00	1.016363	234.68
If 65 or over, and this is your primary residence, you may be						

eligible for a Sr. Citizen exemption. You must apply by 3/1. For more information, call your assessor at 716/492-0961

MAY BE SUBJECT TO PAYMENT UNDER AG DIST LAW UNTIL 2015

Property description(s): 34 06 03

PENALTY SCHEDULE	Penalty/Interest	Amount	Total Due
Due By: 01/31/2014	0.00	3,412.85	3,412.85
02/28/2014	34.13	3,412.85	3,446.98
03/31/2014	68.26	3,412.85	3,481.11

TOTAL TAXES DUE

\$3,412.85

Apply For Third Party Notification By: 12/15/2014

Yorkshire/pioneer

1359 Cross Rd

CHECK BOX [] AND RETURN ENTIRE BILL FOR RECEIPT

2014 TOWN & COUNTY TAXES RECEIVER'S STUB Town of: Freedom

Pay By: 01/31/2014 02/28/2014

03/31/2014

0.00 3,412.85 34.13 3,412.85 68.26 3,412.85 3,412.85 3,446.98

3,481.11

Bill No. 000482 044200 23.001-1-4.4

Bank Code

TOTAL TAXES DUE

\$3,412.85

Haggerty James B Haggerty Tina M 1359 Cross Rd Freedom, NY 14065

School:



* For Fiscal Year 01/01/2014 to 12/31/2014

* Warrant Date 12/11/2013

Bill No. Sequence No.

000483 433

Page No.

1 of 1

MAKE CHECKS PAYABLE TO:

Freedom Tax Collector 1188 Eagle Street POB 89 Sandusky, NY 14133

716-492-0961 ext 1

TO PAY IN PERSON

1188 Eagle St Mon 9:00AM-1PM Wed 1-4PM (Jan only)

Thurs 1-4PM (Jan only) & 6-9PM

Fri 9:00AM-1PM Sat 9:00AM - Noon

Hagner William F Hagner Mary A 11696 Rte 98 Freedom, NY 14065

SWIS S/B/L ADDRESS & LEGAL DESCRIPTION & CK DIGIT

6.003-2-23 044200 Address: 11696 Rte 98 Town of: Freedom

Yorkshire/pioneer School:

NYS Tax & Finance School District Code:

41,000

100.00

270 - Mfg housing Roll Sect. 1 Parcel Acreage: 1.50

Account No.

Bank Code

Estimated State Aid:

CNTY 19,991,024

TOWN 101,000

PROPERTY TAXPAYER'S BILL OF RIGHTS

The Total Assessed Value of this property is:

The Uniform Percentage of Value used to establish assessments in your municipality was:

The assessor estimates the Full Market Value of this property as of July 1, 2012 was:

41.000 If you feel your assessment is too high, you have the right to seek a reduction in the future. For further information, please talk to your assessor or go to www.cattco.org/real_property. Please note that the period for filing complaints

on the above assessment has passed.

Value Tax Purpose Full Value Estimate Value Exemption Exemption Tax Purpose Full Value Estimate

PROPERTY TAX	<u>ES</u>		% Change From	Taxable Assessed Value or Units	Rates per \$1000	
Taxing Purpose		Total Tax Levy	Prior Year		or per Unit	Tax Amount
County Tax - 2014		974,852	6.0	41,000.00	8.311893	340.79
Medicaid		572,071	-1.1	41,000.00	4.877657	199.98
Town Tax - 2014		470,669	0.5	41,000.00	4.008312	164.34
Arcade Fire	TOTAL	51,819	8.6	41,000.00	.610259	25.02
If 65 or over, and this is your primary residence, you may be						
eligible for a Sr. Citizen exemption. You must apply by 3/1.						

Property description(s): 07 06 04 Lot 19

For more information, call your assessor at 716/492-0961

PENALTY SCHEDULE	Penalty/Interest	<u>Amount</u>	Total Due
Due By: 01/31/2014	0.00	730.13	730.13
02/28/2014	7.30	730.13	737.43
03/31/2014	14.60	730.13	744.73

TOTAL TAXES DUE

\$730.13

Apply For Third Party Notification By: 12/15/2014

CHECK BOX [] AND RETURN ENTIRE BILL FOR RECEIPT

Bill No. 000483 2014 TOWN & COUNTY TAXES 044200 RECEIVER'S STUB 6.003-2-23 Town of: Freedom Pay By: 01/31/2014 **Bank Code** 0.00 730.13 730.13 School: Yorkshire/pioneer 02/28/2014 7.30 730.13 737.43 Property Address: 11696 Rte 98 TOTAL TAXES DUE 03/31/2014 14.60 730.13 744.73 \$730.13

Hagner William F Hagner Mary A 11696 Rte 98 Freedom, NY 14065



* For Fiscal Year 01/01/2014 to 12/31/2014

* Warrant Date 12/11/2013

Bill No. Sequence No.

000484

Page No. 1 of 1

434

MAKE CHECKS PAYABLE TO:

Freedom Tax Collector 1188 Eagle Street POB 89 Sandusky, NY 14133

716-492-0961 ext 1

TO PAY IN PERSON

1188 Eagle St Mon 9:00AM-1PM Wed 1-4PM (Jan only)

Thurs 1-4PM (Jan only) & 6-9PM

Fri 9:00AM-1PM Sat 9:00AM - Noon

Haley Dianne M 1803 Cheney Rd Freedom, NY 14065

SWIS S/B/L ADDRESS & LEGAL DESCRIPTION & CK DIGIT

13.002-1-17.1 044200 Address: 1803 Cheney Rd Town of: Freedom

School: Yorkshire/pioneer

NYS Tax & Finance School District Code:

33,900

100.00

33,900

270 - Mfg housing Roll Sect. 1

4.83

Parcel Acreage: Account No.

Bank Code

Estimated State Aid:

CNTY 19,991,024

TOWN 101,000

PROPERTY TAXPAYER'S BILL OF RIGHTS

The Total Assessed Value of this property is:

The Uniform Percentage of Value used to establish assessments in your municipality was: The assessor estimates the Full Market Value of this property as of July 1, 2012 was:

If you feel your assessment is too high, you have the right to seek a reduction in the future. For further information, please talk to your assessor or go to www.cattco.org/real_property. Please note that the period for filing complaints

on the above assessment has passed.

Exemption	<u>Value</u> <u>Tax Purpose</u>	Full Value Estimate	<u>Exemption</u>	<u>Value</u> <u>Tax Purpose</u>	Full Value Estimate
Aged C/t/s	16,950 COUNTY	16,950	Aged C/t/s	16,950 TOWN	16,950

PROPERTY TAXES Taxing Purpose		Total Tax Levy	% Change From <u>Prior Year</u>	Taxable Assessed Value or Units	Rates per \$1000 or per Unit	Tax Amount
County Tax - 2014		974,852	6.0	16,950.00	8.311893	140.89
Medicaid		572,071	-1.1	16,950.00	4.877657	82.68
Town Tax - 2014		470,669	0.5	16,950.00	4.008312	67.94
Arcade Fire	TOTAL	51,819	8.6	33,900.00	.610259	20.69
If 65 or over, and this is your primary residence, you may be						
eligible for a Sr. Citizen exemption. You must apply by 3/1.						
For more information, call your assessor at 716/492-0961						

Property description(s): 14 06 04

PENALTY SCHEDULE	renaity/interest	Amount	Total Due
Due By: 01/31/2014	0.00	312.20	312.20
02/28/2014	3.12	312.20	315.32
03/31/2014	6.24	312.20	318.44

TOTAL TAXES DUE

\$312.20

Apply For Third Party Notification By: 12/15/2014

CHECK BOX [] AND RETURN ENTIRE BILL FOR RECEIPT

Bill No. 000484 2014 TOWN & COUNTY TAXES 044200 13.002-1-17.1 RECEIVER'S STUB Freedom Town of: 312.20 Bank Code Pay By: 01/31/2014 0.00 312.20 School: Yorkshire/pioneer 02/28/2014 3.12 312.20 315.32 Property Address: 1803 Cheney Rd TOTAL TAXES DUE 03/31/2014 318.44 6.24 312.20 \$312.20

Haley Dianne M 1803 Cheney Rd Freedom, NY 14065



* For Fiscal Year 01/01/2014 to 12/31/2014

* Warrant Date 12/11/2013

Bill No. Sequence No.

000485

Page No.

435 1 of 1

MAKE CHECKS PAYABLE TO:

Freedom Tax Collector 1188 Eagle Street POB 89 Sandusky, NY 14133

716-492-0961 ext 1

1188 Eagle St Mon 9:00AM-1PM Wed 1-4PM (Jan only) Thurs 1-4PM (Jan only) & 6-9PM

Fri 9:00AM-1PM Sat 9:00AM - Noon

TO PAY IN PERSON

Halev Lawrence E 10413 Delevan Elton Rd Delevan, NY 14042

SWIS S/B/L ADDRESS & LEGAL DESCRIPTION & CK DIGIT

14.005-2-49 044200

Address: Rte 98 Town of: Freedom

School: Yorkshire/pioneer

NYS Tax & Finance School District Code:

3,800

3,800

100.00

314 - Rural vac<10 Roll Sect. 1 **Parcel Dimensions:** 269.50 X 94.20

Account No.

1296

Bank Code

Estimated State Aid:

TOWN 101,000

CNTY 19,991,024

PROPERTY TAXPAYER'S BILL OF RIGHTS

The Total Assessed Value of this property is:

For more information, call your assessor at 716/492-0961

The Uniform Percentage of Value used to establish assessments in your municipality was:

The assessor estimates the Full Market Value of this property as of July 1, 2012 was:

If you feel your assessment is too high, you have the right to seek a reduction in the future. For further information, please talk to your assessor or go to www.cattco.org/real_property. Please note that the period for filing complaints on the above assessment has passed.

Value Tax Purpose Full Value Estimate Value Exemption Exemption Tax Purpose Full Value Estimate

PROPERTY TAX	KES		% Change From	Taxable Assessed Value or Units	Rates per \$1000	
Taxing Purpose		Total Tax Levy	Prior Year		or per Unit	Tax Amount
County Tax - 2014	ļ	974,852	6.0	3,800.00	8.311893	31.59
Medicaid		572,071	-1.1	3,800.00	4.877657	18.54
Town Tax - 2014		470,669	0.5	3,800.00	4.008312	15.23
Arcade Fire	TOTAL	51,819	8.6	3,800.00	.610259	2.32
Light	TOTAL	2,500	0.0	3,800.00	.245637	0.93
If 65 or over, and this is your primary residence, you may be						
eligible for a Sr. C	itizen exemption.	You must apply by 3/1.				

Property description(s): 38 06 03

PENALTY SCHEDULE	renaity/interest	Amount	1 otal Due
Due By: 01/31/2014	0.00	68.61	68.61
02/28/2014	0.69	68.61	69.30
03/31/2014	1.37	68.61	69.98

TOTAL TAXES DUE

\$68.61

\$68.61

Apply For Third Party Notification By: 12/15/2014

CHECK BOX [] AND RETURN ENTIRE BILL FOR RECEIPT

Bill No. 000485 2014 TOWN & COUNTY TAXES 044200 RECEIVER'S STUB 14.005-2-49 Town of: Freedom Pay By: 01/31/2014 **Bank Code** 0.00 68.61 68.61 School: Yorkshire/pioneer 02/28/2014 0.69 68.61 69.30 Property Address: TOTAL TAXES DUE Rte 98 1.37 03/31/2014 68.61 69.98

Haley Lawrence E 10413 Delevan Elton Rd Delevan, NY 14042



* For Fiscal Year 01/01/2014 to 12/31/2014

* Warrant Date 12/11/2013

Bill No. Sequence No.

SWIS S/B/L ADDRESS & LEGAL DESCRIPTION & CK DIGIT

14.005-2-26

Freedom

11426 Rte 98

144,000

100.00

144,000

000486

Page No.

436 1 of 1

MAKE CHECKS PAYABLE TO:

Freedom Tax Collector 1188 Eagle Street POB 89 Sandusky, NY 14133

716-492-0961 ext 1

TO PAY IN PERSON

1188 Eagle St Mon 9:00AM-1PM

Wed 1-4PM (Jan only)

Thurs 1-4PM (Jan only) & 6-9PM

Fri 9:00AM-1PM Sat 9:00AM - Noon Town of: School:

044200

Address:

Yorkshire/pioneer NYS Tax & Finance School District Code:

Roll Sect. 1

449 - Other Storag

Parcel Acreage:

1.17

Account No.

Bank Code

CNTY 19,991,024 **Estimated State Aid:**

TOWN 101,000

PROPERTY TAXPAYER'S BILL OF RIGHTS

Haley Susan

Haley Lawrence E II

Delevan, NY 14042

10413 Delevan-Elton Rd

The Total Assessed Value of this property is:

The Uniform Percentage of Value used to establish assessments in your municipality was:

The assessor estimates the Full Market Value of this property as of July 1, 2012 was:

If you feel your assessment is too high, you have the right to seek a reduction in the future. For further information, please talk to your assessor or go to www.cattco.org/real_property. Please note that the period for filing complaints

on the above assessment has passed.

eligible for a Sr. Citizen exemption. You must apply by 3/1. For more information, call your assessor at 716/492-0961

Value Tax Purpose Full Value Estimate Value Exemption Exemption Tax Purpose Full Value Estimate

PROPERTY TAX	<u>ES</u>	m . 1 m . T	% Change From	Taxable Assessed Value or Units	Rates per \$1000	TD
Taxing Purpose		Total Tax Levy	Prior Year		<u>or per Unit</u>	Tax Amount
County Tax - 2014		974,852	6.0	144,000.00	8.311893	1,196.91
Medicaid		572,071	-1.1	144,000.00	4.877657	702.38
Town Tax - 2014		470,669	0.5	144,000.00	4.008312	577.20
Arcade Fire	TOTAL	51,819	8.6	144,000.00	.610259	87.88
Light	TOTAL	2,500	0.0	144,000.00	.245637	35.37
If 65 or over, and this is your primary residence, you may be						

Property description(s): 38 06 03

Penalty/Interest	<u>Amount</u>	Total Due
0.00	2,599.74	2,599.74
26.00	2,599.74	2,625.74
51.99	2,599.74	2,651.73
	0.00 26.00	0.00 2,599.74 26.00 2,599.74

TOTAL TAXES DUE

\$2,599.74

000486

\$2,599.74

14.005-2-26

TOTAL TAXES DUE

Bill No.

044200

Bank Code

Apply For Third Party Notification By: 12/15/2014

Yorkshire/pioneer

11426 Rte 98

CHECK BOX [] AND RETURN ENTIRE BILL FOR RECEIPT

2014 TOWN & COUNTY TAXES RECEIVER'S STUB Freedom

Pay By: 01/31/2014 0.00 2,599,74 2,599,74 02/28/2014 26.00 2,599.74 2,625.74 03/31/2014 51.99 2.599.74 2,651.73

Haley Lawrence E II Haley Susan 10413 Delevan-Elton Rd Delevan, NY 14042

Town of:

School:



* For Fiscal Year 01/01/2014 to 12/31/2014

* Warrant Date 12/11/2013

Bill No. Sequence No.

000487 437

Page No. 1 of 1

MAKE CHECKS PAYABLE TO:

Freedom Tax Collector 1188 Eagle Street POB 89 Sandusky, NY 14133

716-492-0961 ext 1

TO PAY IN PERSON

1188 Eagle St Mon 9:00AM-1PM

Wed 1-4PM (Jan only)

Thurs 1-4PM (Jan only) & 6-9PM

Fri 9:00AM-1PM

Sat 9:00AM - Noon

Halev Lawrence E II 10413 Delevan-Elton Rd Delevan, NY 14042

SWIS S/B/L ADDRESS & LEGAL DESCRIPTION & CK DIGIT

22.002-1-29.5 044200

Address: Delevan-Elton Rd

Town of: Freedom

Yorkshire/pioneer School:

NYS Tax & Finance School District Code:

314 - Rural vac<10 Roll Sect. 1

1.90

Account No.

Bank Code

Parcel Acreage:

CNTY 19,991,024 **Estimated State Aid:**

9,500

9,500

100.00

TOWN 101,000

PROPERTY TAXPAYER'S BILL OF RIGHTS

The Total Assessed Value of this property is:

The Uniform Percentage of Value used to establish assessments in your municipality was:

The assessor estimates the Full Market Value of this property as of July 1, 2012 was:

If you feel your assessment is too high, you have the right to seek a reduction in the future. For further information, please talk to your assessor or go to www.cattco.org/real_property. Please note that the period for filing complaints

on the above assessment has passed.

Exemption	Value	Tax Purpose	Full Value Estimate	Exemption	Value	Tax Purpose	Full Value Estimate
Exchiption	V arac	Tax Turpose	I dil Valde Estillate	Excliption	v aruc	Tax Turpose	Tull value Estillate

PROPERTY TAXI	E <u>S</u>		% Change From	Taxable Assessed Value or Units	Rates per \$1000	
Taxing Purpose		Total Tax Levy	Prior Year		or per Unit	Tax Amount
County Tax - 2014		974,852	6.0	9,500.00	8.311893	78.96
Medicaid		572,071	-1.1	9,500.00	4.877657	46.34
Town Tax - 2014		470,669	0.5	9,500.00	4.008312	38.08
Delevan Fire	TOTAL	9,000	0.0	9,500.00	.386094	3.67
If 65 or over, and this is your primary residence, you may be						
eligible for a Sr. Citizen exemption. You must apply by 3/1.						
For more information, call your assessor at 716/492-0961						

Property description(s): 26 06 04

Penalty/Interest	<u>Amount</u>	Total Due
0.00	167.05	167.05
1.67	167.05	168.72
3.34	167.05	170.39
	0.00 1.67	0.00 167.05 1.67 167.05

TOTAL TAXES DUE

\$167.05

Apply For Third Party Notification By: 12/15/2014



CHECK BOX [] AND RETURN ENTIRE BILL FOR RECEIPT

Bill No. 2014 TOWN & COUNTY TAXES 000487 044200 22.002-1-29.5 RECEIVER'S STUB Freedom Town of: 167.05 Bank Code Pay By: 01/31/2014 0.00 167.05 School: Yorkshire/pioneer 02/28/2014 1.67 167.05 168.72 Property Address: Delevan-Elton Rd TOTAL TAXES DUE 03/31/2014 3.34 167.05 170.39 \$167.05

Haley Lawrence E II 10413 Delevan-Elton Rd Delevan, NY 14042



* For Fiscal Year 01/01/2014 to 12/31/2014

* Warrant Date 12/11/2013

Bill No. Sequence No.

000488 438

Page No. 1 of 1

MAKE CHECKS PAYABLE TO:

Freedom Tax Collector 1188 Eagle Street POB 89 Sandusky, NY 14133

716-492-0961 ext 1

TO PAY IN PERSON

1188 Eagle St Mon 9:00AM-1PM Wed 1-4PM (Jan only)

Thurs 1-4PM (Jan only) & 6-9PM

Fri 9:00AM-1PM Sat 9:00AM - Noon

Halev Lawrence E Ii 10413 Delevan Elton Rd Delevan, NY 14042

SWIS S/B/L ADDRESS & LEGAL DESCRIPTION & CK DIGIT

22.002-1-31.2 044200

Address: 10413 Delevan-Elton Rd

Town of: Freedom

School: Yorkshire/pioneer

NYS Tax & Finance School District Code:

109,300

100.00

109,300

710 - Manufacture Roll Sect. 1 Parcel Acreage: 1.65

Account No.

Bank Code

Estimated State Aid:

CNTY 19,991,024

TOWN 101,000

PROPERTY TAXPAYER'S BILL OF RIGHTS

The Total Assessed Value of this property is:

The Uniform Percentage of Value used to establish assessments in your municipality was: The assessor estimates the Full Market Value of this property as of July 1, 2012 was:

If you feel your assessment is too high, you have the right to seek a reduction in the future. For further information, please talk to your assessor or go to www.cattco.org/real_property. Please note that the period for filing complaints

on the above assessment has passed.

For more information, call your assessor at 716/492-0961

Value Tax Purpose Full Value Estimate Value Exemption Exemption Tax Purpose Full Value Estimate

PROPERTY TAXE	<u>ES</u>		% Change From	Taxable Assessed Value or Units	Rates per \$1000	
Taxing Purpose		Total Tax Levy	Prior Year	Tunuse Tablessed Value of Chills	or per Unit	Tax Amount
County Tax - 2014		974,852	6.0	109,300.00	8.311893	908.49
Medicaid		572,071	-1.1	109,300.00	4.877657	533.13
Town Tax - 2014		470,669	0.5	109,300.00	4.008312	438.11
Delevan Fire	TOTAL	9,000	0.0	109,300.00	.386094	42.20
If 65 or over, and this is your primary residence, you may be						
eligible for a Sr. Citi	zen exemption.	You must apply by 3/1.				

Property description(s): 26 06 04

Ff 460.00

PENALTY SCHEDULE	Penalty/Interest	Amount	Total Due	
Due By: 01/31/2014	0.00	1,921.93	1,921.93	
02/28/2014	19.22	1,921.93	1,941.15	
03/31/2014	38.44	1,921.93	1,960.37	

TOTAL TAXES DUE

\$1,921.93

Apply For Third Party Notification By: 12/15/2014

CHECK BOX [] AND RETURN ENTIRE BILL FOR RECEIPT

2014 TOWN & COUNTY TAXES RECEIVER'S STUB

38.44

1.921.93 1,941.15

000488 044200 22.002-1-31.2

Bank Code

Bill No.

Pay By: 01/31/2014 0.00 1.921.93 School: Yorkshire/pioneer 02/28/2014 19.22 1,921.93 Property Address: 10413 Delevan-Elton Rd

03/31/2014

1,960.37

TOTAL TAXES DUE

\$1,921.93

Haley Lawrence E Ii 10413 Delevan Elton Rd Delevan, NY 14042

Town of:

Freedom



1,921.93

* For Fiscal Year 01/01/2014 to 12/31/2014

* Warrant Date 12/11/2013

Bill No. Sequence No.

5.10

000489

Page No.

439 1 of 1

MAKE CHECKS PAYABLE TO:

Freedom Tax Collector 1188 Eagle Street POB 89 Sandusky, NY 14133

716-492-0961 ext 1

TO PAY IN PERSON

1188 Eagle St Mon 9:00AM-1PM Wed 1-4PM (Jan only)

Thurs 1-4PM (Jan only) & 6-9PM

Fri 9:00AM-1PM Sat 9:00AM - Noon

Haley Lawrence E III Haley Monica L 31 East Main St Arcade, NY 14009

SWIS S/B/L ADDRESS & LEGAL DESCRIPTION & CK DIGIT

22.002-3-4.34 044200

Address: Cheeseman Hill Rd

Town of: Freedom

Yorkshire/pioneer School:

NYS Tax & Finance School District Code:

314 - Rural vac<10 Roll Sect. 1

Parcel Acreage: Account No.

Bank Code

Estimated State Aid:

19,000

100.00

19,000

CNTY 19,991,024

TOWN 101,000

PROPERTY TAXPAYER'S BILL OF RIGHTS

The Total Assessed Value of this property is:

For more information, call your assessor at 716/492-0961

The Uniform Percentage of Value used to establish assessments in your municipality was: The assessor estimates the Full Market Value of this property as of July 1, 2012 was:

If you feel your assessment is too high, you have the right to seek a reduction in the future. For further information,

please talk to your assessor or go to www.cattco.org/real_property. Please note that the period for filing complaints on the above assessment has passed.

Value Tax Purpose Full Value Estimate Value Exemption Exemption Tax Purpose Full Value Estimate

PROPERTY TAXE Taxing Purpose	E <u>S</u>	Total Tax Levy	% Change From <u>Prior Year</u>	Taxable Assessed Value or Units	Rates per \$1000 or per Unit	Tax Amount
County Tax - 2014		974,852	6.0	19,000.00	8.311893	157.93
Medicaid		572,071	-1.1	19,000.00	4.877657	92.68
Town Tax - 2014		470,669	0.5	19,000.00	4.008312	76.16
Delevan Fire	TOTAL	9,000	0.0	19,000.00	.386094	7.34
If 65 or over, and thi	is is your prima	ry residence, you may be				
eligible for a Sr. Citi	zen exemption.	You must apply by 3/1.				

Property description(s): 10 06 04

renaity/interest	Amount	Total Due
0.00	334.11	334.11
3.34	334.11	337.45
6.68	334.11	340.79
	0.00 3.34	0.00 334.11 3.34 334.11

TOTAL TAXES DUE

\$334.11

Apply For Third Party Notification By: 12/15/2014

CHECK BOX [] AND RETURN ENTIRE BILL FOR RECEIPT

Bill No. 2014 TOWN & COUNTY TAXES 000489 044200 22.002-3-4.34 RECEIVER'S STUB Town of: Freedom Pay By: 01/31/2014 **Bank Code** 0.00 334.11 334.11 School: Yorkshire/pioneer 02/28/2014 3.34 334.11 337.45 Property Address: TOTAL TAXES DUE Cheeseman Hill Rd 340.79 03/31/2014 334.11 6.68 \$334.11

Haley Lawrence E III Haley Monica L 31 East Main St Arcade, NY 14009



* For Fiscal Year 01/01/2014 to 12/31/2014

* Warrant Date 12/11/2013

Bill No. Sequence No. Page No.

16.35

000492 440

1 of 1

Roll Sect. 1

MAKE CHECKS PAYABLE TO:

Freedom Tax Collector 1188 Eagle Street POB 89 Sandusky, NY 14133

716-492-0961 ext 1

TO PAY IN PERSON

1188 Eagle St Mon 9:00AM-1PM Wed 1-4PM (Jan only)

Thurs 1-4PM (Jan only) & 6-9PM

Fri 9:00AM-1PM Sat 9:00AM - Noon

Hammer Joanne Venture John P 12100 Allen Rd Chaffee, NY 14030

SWIS S/B/L ADDRESS & LEGAL DESCRIPTION & CK DIGIT

5.004-1-11.1 044200

Address: 11714 Bixby Hill Rd

Town of: Freedom

School: Yorkshire/pioneer

NYS Tax & Finance School District Code:

270 - Mfg housing

43,300

100.00

Parcel Acreage:

Account No.

Estimated State Aid:

Bank Code

CNTY 19,991,024

TOWN 101,000

PROPERTY TAXPAYER'S BILL OF RIGHTS

The Total Assessed Value of this property is:

For more information, call your assessor at 716/492-0961

The Uniform Percentage of Value used to establish assessments in your municipality was:

The assessor estimates the Full Market Value of this property as of July 1, 2012 was:

43,300 If you feel your assessment is too high, you have the right to seek a reduction in the future. For further information, please talk to your assessor or go to www.cattco.org/real_property. Please note that the period for filing complaints

on the above assessment has passed.

Value Tax Purpose Full Value Estimate Value Exemption Exemption Tax Purpose Full Value Estimate

PROPERTY TAXI Taxing Purpose	<u>ES</u>	Total Tax Levy	% Change From <u>Prior Year</u>	Taxable Assessed Value or Units	Rates per \$1000 or per Unit	Tax Amount
County Tax - 2014		974,852	6.0	43,300.00	8.311893	359.90
Medicaid		572,071	-1.1	43,300.00	4.877657	211.20
Town Tax - 2014		470,669	0.5	43,300.00	4.008312	173.56
Arcade Fire	TOTAL	51,819	8.6	43,300.00	.610259	26.42
If 65 or over, and th	is is your prima	ry residence, you may be				
eligible for a Sr. Cit	izen exemption.	You must apply by 3/1.				

Property description(s): 23 06 04

Amount	10tai Due	r
771.08	771.08	
771.08	778.79	
771.08	786.50	
	771.08 771.08	771.08 778.79

TOTAL TAXES DUE

15.42

\$771.08

000492

\$771.08

Apply For Third Party Notification By: 12/15/2014

786.50

CHECK BOX [] AND RETURN ENTIRE BILL FOR RECEIPT

Bill No. 2014 TOWN & COUNTY TAXES 044200 5.004-1-11.1 RECEIVER'S STUB Town of: Freedom Pay By: 01/31/2014 **Bank Code** 0.00 771.08 771.08 School: Yorkshire/pioneer 02/28/2014 7.71 771.08 778.79 Property Address: 11714 Bixby Hill Rd TOTAL TAXES DUE

03/31/2014

Hammer Joanne Venture John P 12100 Allen Rd Chaffee, NY 14030



771.08

* For Fiscal Year 01/01/2014 to 12/31/2014

* Warrant Date 12/11/2013

Bill No. Sequence No.

000493

Page No.

441 1 of 1

MAKE CHECKS PAYABLE TO:

Freedom Tax Collector 1188 Eagle Street POB 89 Sandusky, NY 14133

716-492-0961 ext 1

TO PAY IN PERSON

Wed 1-4PM (Jan only)

Fri 9:00AM-1PM

Sat 9:00AM - Noon

1188 Eagle St Mon 9:00AM-1PM

Thurs 1-4PM (Jan only) & 6-9PM

22.002-2-23 044200

Address: 10354 Marble Springs Rd

Town of: Freedom

School: Yorkshire/pioneer

NYS Tax & Finance School District Code:

SWIS S/B/L ADDRESS & LEGAL DESCRIPTION & CK DIGIT

210 - 1 Family Res Roll Sect. 1 **Parcel Dimensions:** 94.00 X 105.00

Account No.

Bank Code

CNTY 19,991,024 **Estimated State Aid:**

91,600

100.00

91,600

TOWN 101,000

PROPERTY TAXPAYER'S BILL OF RIGHTS

Hanson Beverly

10354 Marble Springs Rd Delevan, NY 14042

The Total Assessed Value of this property is:

The Uniform Percentage of Value used to establish assessments in your municipality was: The assessor estimates the Full Market Value of this property as of July 1, 2012 was:

If you feel your assessment is too high, you have the right to seek a reduction in the future. For further information, please talk to your assessor or go to www.cattco.org/real_property. Please note that the period for filing complaints

on the above assessment has passed.

Exemption	<u>Value</u>	Tax Purpose	Full Value Estimate	Exemption	Value	Tax Purpose	Full Value Estimate

PROPERTY TAXES Taxing Purpose		Total Tax Levy	% Change From <u>Prior Year</u>	Taxable Assessed Value or Units	Rates per \$1000 or per Unit	Tax Amount	
County Tax - 2014		974,852	6.0	91,600.00	8.311893	761.37	
Medicaid		572,071	-1.1	91,600.00	4.877657	446.79	
Town Tax - 2014		470,669	0.5	91,600.00	4.008312	367.16	
Delevan Fire	TOTAL	9,000	0.0	91,600.00	.386094	35.37	
If 65 or over, and this is your primary residence, you may be							
eligible for a Sr. Citizen exemption. You must apply by 3/1.							
For more information, call your assessor at 716/492-0961							

Property description(s): 18 06 04

PENALTY SCHEDULE	Penalty/Interest	Amount	Total Due	TOTAL TAVES DUE
Due By: 01/31/2014	0.00	1,610.69	1,610.69	TOTAL TAXES DUE
02/28/2014	16.11	1,610.69	1,626.80	
03/31/2014	32.21	1.610.69	1.642.90	

\$1,610.69

Apply For Third Party Notification By: 12/15/2014

CHECK BOX [] AND RETURN ENTIRE BILL FOR RECEIPT

Bill No. 000493 2014 TOWN & COUNTY TAXES 044200 RECEIVER'S STUB 22.002-2-23 Freedom Town of: Pay By: 01/31/2014 **Bank Code** 0.00 1,610.69 1.610.69 School: Yorkshire/pioneer 02/28/2014 16.11 1,610.69 1,626.80 Property Address: TOTAL TAXES DUE 10354 Marble Springs Rd 03/31/2014 32.21 1,610.69 1,642.90 \$1,610.69

Hanson Beverly 10354 Marble Springs Rd Delevan, NY 14042



* For Fiscal Year 01/01/2014 to 12/31/2014

* Warrant Date 12/11/2013

Bill No. Sequence No.

000495

442

Page No. 1 of 1

MAKE CHECKS PAYABLE TO:

Freedom Tax Collector 1188 Eagle Street POB 89 Sandusky, NY 14133

716-492-0961 ext 1

TO PAY IN PERSON

1188 Eagle St Mon 9:00AM-1PM

Wed 1-4PM (Jan only)

Thurs 1-4PM (Jan only) & 6-9PM

Fri 9:00AM-1PM Sat 9:00AM - Noon

Harrington Laura B Wright Teri L 11619 Rte 98 Freedom, NY 14065 SWIS S/B/L ADDRESS & LEGAL DESCRIPTION & CK DIGIT

6.003-2-38 044200 Address: 11619 Rte 98 Town of: Freedom

School: Yorkshire/pioneer

NYS Tax & Finance School District Code:

210 - 1 Family Res Roll Sect. 1 Parcel Acreage: 1.16

Account No.

92,800

Bank Code

Estimated State Aid:

CNTY 19,991,024

TOWN 101,000

PROPERTY TAXPAYER'S BILL OF RIGHTS

The Total Assessed Value of this property is:

eligible for a Sr. Citizen exemption. You must apply by 3/1. For more information, call your assessor at 716/492-0961

The Uniform Percentage of Value used to establish assessments in your municipality was:

The assessor estimates the Full Market Value of this property as of July 1, 2012 was:

100.00 92,800

If you feel your assessment is too high, you have the right to seek a reduction in the future. For further information, please talk to your assessor or go to www.cattco.org/real_property. Please note that the period for filing complaints on the above assessment has passed.

Value Tax Purpose Full Value Estimate Value Tax Purpose Exemption Exemption Full Value Estimate Aged C/t 41,760 COUNTY 41,760 Aged C/t 41.760 TOWN 41,760

PROPERTY TAX	<u>ES</u>		% Change From	Taxable Assessed Value or Units	Rates per \$1000		
Taxing Purpose		Total Tax Levy	Prior Year		or per Unit	Tax Amount	
County Tax - 2014		974,852	6.0	51,040.00	8.311893	424.24	
Medicaid		572,071	-1.1	51,040.00	4.877657	248.96	
Town Tax - 2014		470,669	0.5	51,040.00	4.008312	204.58	
Arcade Fire	TOTAL	51,819	8.6	92,800.00	.610259	56.63	
Light	TOTAL	2,500	0.0	92,800.00	.245637	22.80	
If 65 or over, and this is your primary residence, you may be							

Property description(s): 07 06 04

Penaity/Interest	Amount	<u> 1 otal Due</u>
0.00	957.21	957.21
9.57	957.21	966.78
19.14	957.21	976.35
	0.00 9.57	0.00 957.21 9.57 957.21

TOTAL TAXES DUE

\$957.21

Apply For Third Party Notification By: 12/15/2014

CHECK BOX [] AND RETURN ENTIRE BILL FOR RECEIPT

Bill No. 000495 2014 TOWN & COUNTY TAXES 044200 RECEIVER'S STUB 6.003-2-38 Town of: Freedom Pay By: 01/31/2014 **Bank Code** 0.00 957.21 957.21 School: Yorkshire/pioneer 02/28/2014 9.57 957.21 966.78 Property Address: 11619 Rte 98 TOTAL TAXES DUE 19.14 03/31/2014 957.21 976.35 \$957.21

Harrington Laura B Wright Teri L 11619 Rte 98 Freedom, NY 14065



* For Fiscal Year 01/01/2014 to 12/31/2014

* Warrant Date 12/11/2013

Bill No. Sequence No.

000496 443

Page No. 1 of 1

MAKE CHECKS PAYABLE TO:

Freedom Tax Collector 1188 Eagle Street POB 89 Sandusky, NY 14133

716-492-0961 ext 1

TO PAY IN PERSON

1188 Eagle St Mon 9:00AM-1PM Wed 1-4PM (Jan only)

Thurs 1-4PM (Jan only) & 6-9PM

Fri 9:00AM-1PM Sat 9:00AM - Noon

Harrington Robert Harrington Mary 11326 Scotch Rd Freedom, NY 14065

SWIS S/B/L ADDRESS & LEGAL DESCRIPTION & CK DIGIT

14.002-2-3.3 044200

Address: 11326 Scotch Rd

Town of: Freedom

School: Yorkshire/pioneer

NYS Tax & Finance School District Code:

105,000

100.00

210 - 1 Family Res Roll Sect. 1 5.00

Parcel Acreage: Account No.

Bank Code

Estimated State Aid:

CNTY 19,991,024

TOWN 101,000

PROPERTY TAXPAYER'S BILL OF RIGHTS

The Total Assessed Value of this property is:

The Uniform Percentage of Value used to establish assessments in your municipality was: The assessor estimates the Full Market Value of this property as of July 1, 2012 was:

105,000 If you feel your assessment is too high, you have the right to seek a reduction in the future. For further information, please talk to your assessor or go to www.cattco.org/real_property. Please note that the period for filing complaints

on the above assessment has passed.

Value Tax Purpose Full Value Estimate Value Exemption Exemption Tax Purpose Full Value Estimate

PROPERTY TAXE <u>Taxing Purpose</u>	E <u>S</u>	Total Tax Levy	% Change From <u>Prior Year</u>	Taxable Assessed Value or Units	Rates per \$1000 or per Unit	Tax Amount
County Tax - 2014		974,852	6.0	105,000.00	8.311893	872.75
Medicaid		572,071	-1.1	105,000.00	4.877657	512.15
Town Tax - 2014		470,669	0.5	105,000.00	4.008312	420.87
School Relevy						1,144.62
Arcade Fire	TOTAL	51,819	8.6	105,000.00	.610259	64.08
If 65 or over, and thi	is is vour prima	arv residence, you may be				

eligible for a Sr. Citizen exemption. You must apply by 3/1. For more information, call your assessor at 716/492-0961

Taxes from one or more prior levies remain due and owing as of

12/10/12. For payment information contact the County Treasurers

Office at 716/701-3296 or 716/938-2290.

CONTINUED FAILURE TO PAY ALL OF THE TAXES LEVIED AGAINST THE

PROPERTY WILL RESULT IN THE LOSS OF YOUR PROPERTY.

Property description(s): 06 06 03

Ff 188.60

PENALTY SCHEDULE	Penalty/Interest	<u>Amount</u>	Total Due
Due By: 01/31/2014	0.00	3,014.47	3,014.47
02/28/2014	30.14	3,014.47	3,044.61
03/31/2014	60.29	3,014.47	3,074.76

TOTAL TAXES DUE

\$3,014.47

000496

Apply For Third Party Notification By: 12/15/2014

Freedom

Yorkshire/pioneer

11326 Scotch Rd

CHECK BOX [] AND RETURN ENTIRE BILL FOR RECEIPT

2014 TOWN & COUNTY TAXES RECEIVER'S STUB

Pay By: 01/31/2014 0.00 3.014.47 3.014.47 02/28/2014 30.14 3,014.47 3,044.61 03/31/2014 60.29 3,014.47 3,074.76

TOTAL TAXES DUE \$3,014,47

044200 14.002-2-3.3

** Prior Taxes Due **

Bill No.

Bank Code

Harrington Robert Harrington Mary 11326 Scotch Rd Freedom, NY 14065

Town of:

School:



* For Fiscal Year 01/01/2014 to 12/31/2014

* Warrant Date 12/11/2013

Bill No. Sequence No.

8.20

000497 444

Page No.

444 1 of 1

MAKE CHECKS PAYABLE TO:

Freedom Tax Collector 1188 Eagle Street POB 89 Sandusky, NY 14133

716-492-0961 ext 1

TO PAY IN PERSON

1188 Eagle St Mon 9:00AM-1PM

Wed 1-4PM (Jan only)

Thurs 1-4PM (Jan only) & 6-9PM

Fri 9:00AM-1PM Sat 9:00AM - Noon

Hartel Patti Takacs Kathryn F 1711 Green Rd Freedom, NY 14065 SWIS S/B/L ADDRESS & LEGAL DESCRIPTION & CK DIGIT

044200 13.002-1-27.16 Address: 1711 Green Rd

Town of: Freedom

School: Yorkshire/pioneer

NYS Tax & Finance School District Code:

131.000

100.00

131.000

210 - 1 Family Res Roll Sect. 1

Parcel Acreage: Account No. 1533

Bank Code

Estimated State Aid:

CNTY 19,991,024

TOWN 101,000

PROPERTY TAXPAYER'S BILL OF RIGHTS

The Total Assessed Value of this property is:

The **Uniform Percentage of Value** used to establish assessments in your municipality was: The assessor estimates the **Full Market Value** of this property **as of July 1, 2012 was:**

If you feel your assessment is too high, you have the right to seek a reduction in the future. For further information, please talk to your assessor or go to www.cattco.org/real_property. Please note that the period for filing complaints

on the above assessment has passed.

For more information, call your assessor at 716/492-0961

Exemption Value Tax Purpose Full Value Estimate Exemption Value Tax Purpose Full Value Estimate

PROPERTY TAX	<u>ES</u>		% Change From	Taxable Assessed Value or Units	Rates per \$1000	
Taxing Purpose		Total Tax Levy	Prior Year		or per Unit	Tax Amount
County Tax - 2014		974,852	6.0	131,000.00	8.311893	1,088.86
Medicaid		572,071	-1.1	131,000.00	4.877657	638.97
Town Tax - 2014		470,669	0.5	131,000.00	4.008312	525.09
School Relevy						1,538.99
Arcade Fire	TOTAL	51,819	8.6	131,000.00	.610259	79.94
If 65 or over, and the	nis is your prima	ry residence, you may be				
eligible for a Sr. Cit	tizen exemption.	You must apply by 3/1.				

Property description(s): 14 06 04

Ff 480.00

PENALTY SCHEDULE	Penalty/Interest	Amount	Total Due	
Due By: 01/31/2014	0.00	3,871.85	3,871.85	
02/28/2014	38.72	3,871.85	3,910.57	
03/31/2014	77.44	3,871.85	3,949.29	

TOTAL TAXES DUE

\$3,871.85

Apply For Third Party Notification By: 12/15/2014

Freedom

Yorkshire/pioneer

1711 Green Rd

Taxes paid by _____CA CF

CHECK BOX [] AND RETURN ENTIRE BILL FOR RECEIPT

2014 TOWN & COUNTY TAXES RECEIVER'S STUB

03/31/2014

Pay By: 01/31/2014 0.00 3,871.85 3,871.85 02/28/2014 38.72 3,871.85 3,910.57

 38.72
 3,871.85
 3,910.57

 77.44
 3,871.85
 3,949.29

Bill No. 000497 044200 13.002-1-27.16

Bank Code

TOTAL TAXES DUE \$3,871.85

Hartel Patti Takacs Kathryn F 1711 Green Rd Freedom, NY 14065

Property Address:

Town of:

School:



* For Fiscal Year 01/01/2014 to 12/31/2014

* Warrant Date 12/11/2013

Bill No. Sequence No.

000498 445

Page No.

1 of 1

MAKE CHECKS PAYABLE TO:

Freedom Tax Collector 1188 Eagle Street POB 89 Sandusky, NY 14133

716-492-0961 ext 1

TO PAY IN PERSON

1188 Eagle St Mon 9:00AM-1PM Wed 1-4PM (Jan only)

Thurs 1-4PM (Jan only) & 6-9PM

Fri 9:00AM-1PM Sat 9:00AM - Noon

Hartman Richard J 1417 Cross Rd Freedom, NY 14065

SWIS S/B/L ADDRESS & LEGAL DESCRIPTION & CK DIGIT

23.001-1-3.3 044200 Address: 1417 Cross Rd Town of: Freedom

Yorkshire/pioneer School:

NYS Tax & Finance School District Code:

88,600

100.00

88,600

210 - 1 Family Res Roll Sect. 1

1.85

Parcel Acreage: Account No.

Bank Code

Estimated State Aid:

CNTY 19,991,024

TOWN 101,000

PROPERTY TAXPAYER'S BILL OF RIGHTS

The Total Assessed Value of this property is:

The Uniform Percentage of Value used to establish assessments in your municipality was:

The assessor estimates the Full Market Value of this property as of July 1, 2012 was:

If you feel your assessment is too high, you have the right to seek a reduction in the future. For further information, please talk to your assessor or go to www.cattco.org/real_property. Please note that the period for filing complaints on the above assessment has passed.

Exemption	Value	Tax Purpose	Full Value Estimate	Exemption	Value	Tax Purpose	Full Value Estimate
Exchiption	v aruc	Tux Turpose	I dii value Estillate	Excliption	v aruc	Tax Turpose	Tull value Estillate

PROPERTY TAXES Taxing Purpose	Total Tax Levy	% Change From <u>Prior Year</u>	Taxable Assessed Value or Units	Rates per \$1000 or per Unit	Tax Amount
County Tax - 2014	974,852	6.0	88,600.00	8.311893	736.43
Medicaid	572,071	-1.1	88,600.00	4.877657	432.16
Town Tax - 2014	470,669	0.5	88,600.00	4.008312	355.14
Famersville Fire TOTAL	20,463	15.3	88,600.00	1.016363	90.05
If 65 or over, and this is your primary residence, you may be					
eligible for a Sr. Citizen exemption. You must apply by 3/1.					
For more information, call your asses	ssor at 716/492-0961				

Property description(s): 34 06 03

PENALTY SCHEDULE	Penalty/Interest	<u>Amount</u>	Total Due
Due By: 01/31/2014	0.00	1,613.78	1,613.78
02/28/2014	16.14	1,613.78	1,629.92
03/31/2014	32.28	1,613.78	1,646.06

TOTAL TAXES DUE

\$1,613.78

Apply For Third Party Notification By: 12/15/2014

Yorkshire/pioneer

1417 Cross Rd

CHECK BOX [] AND RETURN ENTIRE BILL FOR RECEIPT

2014 TOWN & COUNTY TAXES RECEIVER'S STUB Freedom Town of:

Pay By: 01/31/2014 0.00 1.613.78 02/28/2014 16.14

03/31/2014

1.613.78 1,613.78 1,629.92 32.28 1,613.78 1,646.06

Bill No. 000498 044200 23.001-1-3.3

Bank Code

TOTAL TAXES DUE \$1,613.78

Hartman Richard J 1417 Cross Rd Freedom, NY 14065

Property Address:

School:



* For Fiscal Year 01/01/2014 to 12/31/2014

* Warrant Date 12/11/2013

Bill No. Sequence No.

000500 446

Page No.

1 of 1

MAKE CHECKS PAYABLE TO:

Freedom Tax Collector 1188 Eagle Street POB 89 Sandusky, NY 14133

716-492-0961 ext 1

TO PAY IN PERSON

1188 Eagle St Mon 9:00AM-1PM

Wed 1-4PM (Jan only)

Thurs 1-4PM (Jan only) & 6-9PM

Fri 9:00AM-1PM Sat 9:00AM - Noon

Haug Jessie M 356 Athens Blvd Buffalo, NY 14223

SWIS S/B/L ADDRESS & LEGAL DESCRIPTION & CK DIGIT

23.001-1-4.11 044200

Address: 10447 Sandbank Rd

Town of: Freedom

School: Yorkshire/pioneer

NYS Tax & Finance School District Code:

312 - Vac w/imprv Roll Sect. 1

20.85

Parcel Acreage: Account No.

Bank Code

CNTY 19,991,024 **Estimated State Aid:** 34,600

100.00

34,600

TOWN 101,000

PROPERTY TAXPAYER'S BILL OF RIGHTS

The Total Assessed Value of this property is:

The Uniform Percentage of Value used to establish assessments in your municipality was: The assessor estimates the Full Market Value of this property as of July 1, 2012 was:

If you feel your assessment is too high, you have the right to seek a reduction in the future. For further information, please talk to your assessor or go to www.cattco.org/real_property. Please note that the period for filing complaints on the above assessment has passed.

Value Tax Purpose Full Value Estimate Value Exemption Exemption Tax Purpose Full Value Estimate

PROPERTY TAXES Taxing Purpose	Total Tax Levy	% Change From Prior Year	Taxable Assessed Value or Units	Rates per \$1000 or per Unit	Tax Amount		
<u></u>				<u></u>			
County Tax - 2014	974,852	6.0	34,600.00	8.311893	287.59		
Medicaid	572,071	-1.1	34,600.00	4.877657	168.77		
Town Tax - 2014	470,669	0.5	34,600.00	4.008312	138.69		
Famersville Fire TOT.	AL 20,463	15.3	34,600.00	1.016363	35.17		
If 65 or over, and this is your primary residence, you may be							
eligible for a Sr. Citizen exemption. You must apply by 3/1.							
For more information, call yo	For more information, call your assessor at 716/492-0961						

Property description(s): 34 06 03

Penaity/Interest	Amount	1 otal Due
0.00	630.22	630.22
6.30	630.22	636.52
12.60	630.22	642.82
	0.00 6.30	0.00 630.22 6.30 630.22

TOTAL TAXES DUE

\$630.22

Apply For Third Party Notification By: 12/15/2014

CHECK BOX [] AND RETURN ENTIRE BILL FOR RECEIPT

Bill No. 000500 2014 TOWN & COUNTY TAXES 044200 23.001-1-4.11 RECEIVER'S STUB Town of: Freedom Pay By: 01/31/2014 Bank Code 0.00 630.22 630.22 School: Yorkshire/pioneer 02/28/2014 6.30 630.22 636.52 Property Address: 10447 Sandbank Rd TOTAL TAXES DUE 03/31/2014 630.22 642.82 12.60 \$630.22

Haug Jessie M 356 Athens Blvd Buffalo, NY 14223



* For Fiscal Year 01/01/2014 to 12/31/2014

* Warrant Date 12/11/2013

Bill No. Sequence No.

000501 447

Page No.

447 1 of 1

MAKE CHECKS PAYABLE TO:

Freedom Tax Collector 1188 Eagle Street POB 89 Sandusky, NY 14133

716-492-0961 ext 1

TO PAY IN PERSON

1188 Eagle St Mon 9:00AM-1PM Wed 1-4PM (Jan only)

Thurs 1-4PM (Jan only) & 6-9PM

Fri 9:00AM-1PM Sat 9:00AM - Noon

Heckathorn James Heckathorn Brenda S 1511 Pratt Rd Freedom, NY 14065

SWIS S/B/L ADDRESS & LEGAL DESCRIPTION & CK DIGIT

044200 14.005-2-47 Address: 1511 Pratt Rd **Town of:** Freedom

School: Yorkshire/pioneer

NYS Tax & Finance School District Code: 210 - 1 Family Res Roll Sect. 1

99,600

100.00

99,600

Parcel Acreage: 1.40

Account No. 0747

Bank Code

Estimated State Aid:

CNTY 19,991,024

TOWN 101,000

PROPERTY TAXPAYER'S BILL OF RIGHTS

The Total Assessed Value of this property is:

The **Uniform Percentage of Value** used to establish assessments in your municipality was:

The assessor estimates the **Full Market Value** of this property **as of July 1, 2012 was:**

If you feel your assessment is too high, you have the right to seek a reduction in the future. For further information, please talk to your assessor or go to www.cattco.org/real_property. Please note that the period for filing complaints

on the above assessment has passed.

For more information, call your assessor at 716/492-0961

<u>Exemption</u> <u>Value Tax Purpose</u> <u>Full Value Estimate</u> <u>Exemption</u> <u>Value Tax Purpose</u> <u>Full Value Estimate</u>

PROPERTY TAX Taxing Purpose	<u>ES</u>	Total Tax Levy	% Change From <u>Prior Year</u>	Taxable Assessed Value or Units	Rates per \$1000 or per Unit	Tax Amount
County Tax - 2014		974,852	6.0	99,600.00	8.311893	827.86
Medicaid		572,071	-1.1	99,600.00	4.877657	485.81
Town Tax - 2014		470,669	0.5	99,600.00	4.008312	399.23
Arcade Fire	TOTAL	51,819	8.6	99,600.00	.610259	60.78
If 65 or over, and the	nis is your prima	ry residence, you may be				
eligible for a Sr. Ci	tizen exemption.	You must apply by 3/1.				

Property description(s): 38 06 03

PENALTY SCHE	EDULE <u>Penalty/Intere</u>	est Amount	Total Due
Due By: 01/31/20	14 0.00	1,773.68	1,773.68
02/28/20	14 17.74	1,773.68	1,791.42
03/31/20	14 35.47	1,773.68	1,809.15

TOTAL TAXES DUE

\$1,773.68

Apply For Third Party Notification By: 12/15/2014

Taxes paid by _____CA CH

CHECK BOX [] AND RETURN ENTIRE BILL FOR RECEIPT

Bill No. 000501 2014 TOWN & COUNTY TAXES 044200 RECEIVER'S STUB 14.005-2-47 Town of: Freedom Pay By: 01/31/2014 **Bank Code** 0.00 1.773.68 1,773.68 School: Yorkshire/pioneer 02/28/2014 17.74 1,773.68 1,791.42 Property Address: TOTAL TAXES DUE 1511 Pratt Rd 03/31/2014 35.47 1,773.68 1,809.15 \$1,773.68

Heckathorn James Heckathorn Brenda S 1511 Pratt Rd Freedom, NY 14065



* For Fiscal Year 01/01/2014 to 12/31/2014

* Warrant Date 12/11/2013

Bill No. Sequence No.

000502

Page No.

448 1 of 1

MAKE CHECKS PAYABLE TO:

Freedom Tax Collector 1188 Eagle Street POB 89 Sandusky, NY 14133

716-492-0961 ext 1

Exemption

TO PAY IN PERSON

1188 Eagle St Mon 9:00AM-1PM Wed 1-4PM (Jan only)

Thurs 1-4PM (Jan only) & 6-9PM

Fri 9:00AM-1PM Sat 9:00AM - Noon

Full Value Estimate

Heidenburg Donald C Heidenburg Charles P 3922 N Hampton Brook Rd Hamburg, NŶ 14075

SWIS S/B/L ADDRESS & LEGAL DESCRIPTION & CK DIGIT

14.019-1-8 044200

Address: 10636 Crystal Lake Rd

Town of: Freedom

School: Yorkshire/pioneer

NYS Tax & Finance School District Code:

74,300

260 - Seasonal res Roll Sect. 1 **Parcel Dimensions:**

Account No. 0256

23.00 X 150.00

Bank Code

PROPERTY TAXPAYER'S BILL OF RIGHTS

The Total Assessed Value of this property is:

The Uniform Percentage of Value used to establish assessments in your municipality was:

The assessor estimates the Full Market Value of this property as of July 1, 2012 was: If you feel your assessment is too high, you have the right to seek a reduction in the future. For further information,

on the above assessment has passed.

Value

Tax Purpose

CNTY 19,991,024 **Estimated State Aid:**

Value

TOWN 101,000

Full Value Estimate

74,300 100.00

please talk to your assessor or go to www.cattco.org/real_property. Please note that the period for filing complaints

Tax Purpose

PROPERTY TAXE Taxing Purpose	<u>S</u>	Total Tax Levy	% Change From <u>Prior Year</u>	Taxable Assessed Value or Units	Rates per \$1000 or per Unit	Tax Amount
County Tax - 2014		974,852	6.0	74,300.00	8.311893	617.57
Medicaid		572,071	-1.1	74,300.00	4.877657	362.41
Town Tax - 2014		470,669	0.5	74,300.00	4.008312	297.82
Arcade Fire	TOTAL	51,819	8.6	74,300.00	.610259	45.34
If 65 or over, and this is your primary residence, you may be						

Property description(s): 19 06 03

eligible for a Sr. Citizen exemption. You must apply by 3/1. For more information, call your assessor at 716/492-0961

PENALTY SCHEDULE	Penalty/Interest	<u>Amount</u>	Total Due
Due By: 01/31/2014	0.00	1,323.14	1,323.14
02/28/2014	13.23	1,323.14	1,336.37
03/31/2014	26.46	1,323.14	1,349.60

TOTAL TAXES DUE

Exemption

\$1,323.14

Apply For Third Party Notification By: 12/15/2014

CHECK BOX [] AND RETURN ENTIRE BILL FOR RECEIPT

Bill No. 000502 2014 TOWN & COUNTY TAXES RECEIVER'S STUB 044200 14.019-1-8 Town of: Freedom Pay By: 01/31/2014 **Bank Code** 0.00 1.323.14 1,323,14 School: Yorkshire/pioneer 02/28/2014 13.23 1,323.14 1,336.37 Property Address: TOTAL TAXES DUE 10636 Crystal Lake Rd 03/31/2014 26.46 1,323.14 1,349.60 \$1,323.14

Heidenburg Donald C Heidenburg Charles P 3922 N Hampton Brook Rd Hamburg, NY 14075



* For Fiscal Year 01/01/2014 to 12/31/2014

* Warrant Date 12/11/2013

Bill No. Sequence No.

5.01

000503

Page No.

449 1 of 1

MAKE CHECKS PAYABLE TO:

Freedom Tax Collector 1188 Eagle Street POB 89 Sandusky, NY 14133

716-492-0961 ext 1

TO PAY IN PERSON

1188 Eagle St Mon 9:00AM-1PM

Wed 1-4PM (Jan only)

Thurs 1-4PM (Jan only) & 6-9PM

Fri 9:00AM-1PM Sat 9:00AM - Noon

Heineman Harlan T Cornwall Melissa D 1861 Clear Meadow Dr Freedom, NY 14065

SWIS S/B/L ADDRESS & LEGAL DESCRIPTION & CK DIGIT

5.004-1-15.27 044200

Address: 1861 Clear Meadow Dr

Town of: Freedom

Yorkshire/pioneer School:

NYS Tax & Finance School District Code:

182,300

100.00

182,300

210 - 1 Family Res Roll Sect. 1

Parcel Acreage: Account No.

Bank Code

Estimated State Aid:

CNTY 19,991,024

TOWN 101,000

PROPERTY TAXPAYER'S BILL OF RIGHTS The Total Assessed Value of this property is:

The Uniform Percentage of Value used to establish assessments in your municipality was: The assessor estimates the Full Market Value of this property as of July 1, 2012 was:

If you feel your assessment is too high, you have the right to seek a reduction in the future. For further information, please talk to your assessor or go to www.cattco.org/real_property. Please note that the period for filing complaints

on the above assessment has passed.

Value Tax Purpose Full Value Estimate Value Exemption Exemption Tax Purpose Full Value Estimate

PROPERTY TAXES <u>Taxing Purpose</u>	Total Tax Levy	% Change From <u>Prior Year</u>	Taxable Assessed Value or Units	Rates per \$1000 or per Unit	Tax Amount
County Tax - 2014	974,852	6.0	182,300.00	8.311893	1,515.26
Medicaid	572,071	-1.1	182,300.00	4.877657	889.20
Town Tax - 2014	470,669	0.5	182,300.00	4.008312	730.72
Arcade Fire TOTAL	51,819	8.6	182,300.00	.610259	111.25
If 65 or over, and this is your prima	ary residence, you may be				

eligible for a Sr. Citizen exemption. You must apply by 3/1. For more information, call your assessor at 716/492-0961

Property description(s): 05 06 04

PENALTY SCHEDULE	Penalty/Interest	Amount	Total Due	
Due By: 01/31/2014	0.00	3,246.43	3,246.43	
02/28/2014	32.46	3,246.43	3,278.89	
03/31/2014	64.93	3,246.43	3,311.36	

TOTAL TAXES DUE

\$3,246.43

000503

\$3,246.43

Apply For Third Party Notification By: 12/15/2014

CHECK BOX [] AND RETURN ENTIRE BILL FOR RECEIPT

2014 TOWN & COUNTY TAXES RECEIVER'S STUB

Pay By: 01/31/2014 0.00 3,246,43 3,246,43 02/28/2014 32.46 3,246.43 3,278.89 03/31/2014 64.93 3,246.43 3,311.36

Bank Code TOTAL TAXES DUE

044200 5.004-1-15.27

Bill No.

Yorkshire/pioneer

1861 Clear Meadow Dr

Freedom

Heineman Harlan T Cornwall Melissa D 1861 Clear Meadow Dr Freedom, NY 14065

Town of:

School:



* For Fiscal Year 01/01/2014 to 12/31/2014

* Warrant Date 12/11/2013

Bill No. Sequence No.

3.86

000504 450

ience No. Page No.

450 1 of 1

MAKE CHECKS PAYABLE TO:

Freedom Tax Collector 1188 Eagle Street POB 89 Sandusky, NY 14133

716-492-0961 ext 1

TO PAY IN PERSON

1188 Eagle St Mon 9:00AM-1PM Wed 1-4PM (Jan only)

Thurs 1-4PM (Jan only) & 6-9PM

Fri 9:00AM-1PM Sat 9:00AM - Noon

Heineman Hayden 47 Hardwood Rd Glenwood, NY 14069

SWIS S/B/L ADDRESS & LEGAL DESCRIPTION & CK DIGIT

044200 13.004-1-4.2

Address: Brown School House Rd

Town of: Freedom

School: Yorkshire/pioneer

NYS Tax & Finance School District Code:

12,000

100.00

12,000

314 - Rural vac<10 **Roll Sect.** 1

Parcel Acreage: Account No. 0745

Bank Code

Estimated State Aid:

CNTY 19,991,024

TOWN 101,000

PROPERTY TAXPAYER'S BILL OF RIGHTS

The Total Assessed Value of this property is:

The Uniform Percentage of Value used to establish assessments in your municipality was:

For more information, call your assessor at 716/492-0961

The assessor estimates the $\,$ Full Market Value of this property as of July 1, 2012 was:

If you feel your assessment is too high, you have the right to seek a reduction in the future. For further information, please talk to your assessor or go to www.cattco.org/real_property. Please note that the period for filing complaints on the above assessment has passed.

Exemption Value Tax Purpose Full Value Estimate Exemption Value Tax Purpose Full Value Estimate

PROPERTY TAXE	<u>ES</u>		% Change From	Taxable Assessed Value or Units	Rates per \$1000	
Taxing Purpose		Total Tax Levy	Prior Year	Tunus Tabbesseu Vunue of Chins	or per Unit	Tax Amount
County Tax - 2014		974,852	6.0	12,000.00	8.311893	99.74
Medicaid		572,071	-1.1	12,000.00	4.877657	58.53
Town Tax - 2014		470,669	0.5	12,000.00	4.008312	48.10
Arcade Fire	TOTAL	51,819	8.6	12,000.00	.610259	7.32
If 65 or over, and this is your primary residence, you may be						
eligible for a Sr. Citizen exemption. You must apply by 3/1.						

Property description(s): 12 06 04

PENALTY SCHEDULE	Penaity/Interest	<u>Amount</u>	<u> 1 otai Due</u>	,
Due By: 01/31/2014	0.00	213.69	213.69	
02/28/2014	2.14	213.69	215.83	
03/31/2014	4.27	213.69	217.96	

TOTAL TAXES DUE

\$213.69

Apply For Third Party Notification By: 12/15/2014

Taxes paid by _____CA CH

CHECK BOX [] AND RETURN ENTIRE BILL FOR RECEIPT

Bill No. 000504 2014 TOWN & COUNTY TAXES 044200 13.004-1-4.2 RECEIVER'S STUB Town of: Freedom Pay By: 01/31/2014 **Bank Code** 0.00 213.69 213.69 School: Yorkshire/pioneer 02/28/2014 2.14 213.69 215.83 Property Address: Brown School House Rd TOTAL TAXES DUE 03/31/2014 4.27 213.69 217.96 \$213.69

Heineman Hayden 47 Hardwood Rd Glenwood, NY 14069



* For Fiscal Year 01/01/2014 to 12/31/2014

* Warrant Date 12/11/2013

Bill No. Sequence No.

000505

451

Page No. 1 of 1

MAKE CHECKS PAYABLE TO:

Freedom Tax Collector 1188 Eagle Street POB 89 Sandusky, NY 14133

716-492-0961 ext 1

TO PAY IN PERSON

1188 Eagle St Mon 9:00AM-1PM

Wed 1-4PM (Jan only)

Thurs 1-4PM (Jan only) & 6-9PM

Fri 9:00AM-1PM Sat 9:00AM - Noon

Heineman Havden 47 Hardwood Rd Glenwood, NY 14069 SWIS S/B/L ADDRESS & LEGAL DESCRIPTION & CK DIGIT

044200 13.004-1-4.3

Address: Brown School House Rd

Town of: Freedom

Yorkshire/pioneer School:

NYS Tax & Finance School District Code:

312 - Vac w/imprv Roll Sect. 1 3.20

Parcel Acreage:

Account No.

Bank Code

CNTY 19,991,024 **Estimated State Aid:**

14.000

100.00

14.000

TOWN 101,000

PROPERTY TAXPAYER'S BILL OF RIGHTS

The Total Assessed Value of this property is:

The Uniform Percentage of Value used to establish assessments in your municipality was:

The assessor estimates the Full Market Value of this property as of July 1, 2012 was:

If you feel your assessment is too high, you have the right to seek a reduction in the future. For further information, please talk to your assessor or go to www.cattco.org/real_property. Please note that the period for filing complaints on the above assessment has passed.

Value Tax Purpose Full Value Estimate Value Tax Purpose Full Value Estimate Exemption Exemption

PROPERTY TAXE	PROPERTY TAXES		% Change From	Taxable Assessed Value or Units	Rates per \$1000	
Taxing Purpose		Total Tax Levy	Prior Year	Tulium 12 125505500 Vulue 02 Claus	or per Unit	Tax Amount
County Tax - 2014		974,852	6.0	14,000.00	8.311893	116.37
Medicaid		572,071	-1.1	14,000.00	4.877657	68.29
Town Tax - 2014		470,669	0.5	14,000.00	4.008312	56.12
Arcade Fire	TOTAL	51,819	8.6	14,000.00	.610259	8.54
If 65 or over, and this is your primary residence, you may be						
eligible for a Sr. Citizen exemption. You must apply by 3/1.						

Property description(s): 12 06 04 Ff 220.00

For more information, call your assessor at 716/492-0961

PENALTY SCHEDULE	Penalty/Interest	Amount	Total Due	
Due By: 01/31/2014	0.00	249.32	249.32	
02/28/2014	2.49	249.32	251.81	
03/31/2014	4.99	249.32	254.31	

TOTAL TAXES DUE

\$249.32

Apply For Third Party Notification By: 12/15/2014

CHECK BOX [] AND RETURN ENTIRE BILL FOR RECEIPT

		2014 TOWN & 0	COUNTY TA	XES		Bill No.	000505
Town of:	Freedom	RECEIVER'S	S STUB			044200	13.004-1-4.3
School:	Yorkshire/pioneer	Pay By: 01/31/2014	0.00	249.32	249.32	Bank Code	e
Property Address:	Brown School House Rd	02/28/2014	2.49	249.32	251.81	TOTAL	TAXES DUE
Troperty radiess.	Drown Sensor House Ru	03/31/2014	4.99	249.32	254.31	101112	\$249.32

Heineman Hayden 47 Hardwood Rd Glenwood, NY 14069



* For Fiscal Year 01/01/2014 to 12/31/2014

* Warrant Date 12/11/2013

Bill No. Sequence No.

000506

Page No.

452 1 of 1

MAKE CHECKS PAYABLE TO:

Freedom Tax Collector 1188 Eagle Street POB 89 Sandusky, NY 14133

716-492-0961 ext 1

TO PAY IN PERSON

1188 Eagle St Mon 9:00AM-1PM

Wed 1-4PM (Jan only)

Thurs 1-4PM (Jan only) & 6-9PM

Fri 9:00AM-1PM Sat 9:00AM - Noon

Heist John P Heist Patricia D 257 Lake Ave Lancaster, NY 14086

SWIS S/B/L ADDRESS & LEGAL DESCRIPTION & CK DIGIT

22.002-1-30 044200

Address: Lime Lake-Elton Rd

Town of: Freedom

School: Yorkshire/pioneer

NYS Tax & Finance School District Code:

240 - Rural res Roll Sect. 1

Parcel Acreage: 27.71

Account No. 0512

Bank Code

CNTY 19,991,024 **Estimated State Aid:**

79,000

100.00

79,000

TOWN 101,000

PROPERTY TAXPAYER'S BILL OF RIGHTS

The Total Assessed Value of this property is:

The Uniform Percentage of Value used to establish assessments in your municipality was:

The assessor estimates the Full Market Value of this property as of July 1, 2012 was:

If you feel your assessment is too high, you have the right to seek a reduction in the future. For further information, please talk to your assessor or go to www.cattco.org/real_property. Please note that the period for filing complaints

on the above assessment has passed.

For more information, call your assessor at 716/492-0961

Value Tax Purpose Full Value Estimate Value Exemption Exemption Tax Purpose Full Value Estimate

PROPERTY TAXES		% Change From	Taxable Assessed Value or Units	Rates per \$1000			
Taxing Purpose		Total Tax Levy	Prior Year		or per Unit	Tax Amount	
County Tax - 2014		974,852	6.0	79,000.00	8.311893	656.64	
Medicaid		572,071	-1.1	79,000.00	4.877657	385.33	
Town Tax - 2014		470,669	0.5	79,000.00	4.008312	316.66	
Delevan Fire	TOTAL	9,000	0.0	79,000.00	.386094	30.50	
If 65 or over, and this is your primary residence, you may be							
eligible for a Sr. Citizen exemption. You must apply by 3/1.							

Property description(s): 26 06 04

PENALTY SCHEDULE	renaity/interest	Amount	10tai Due
Due By: 01/31/2014	0.00	1,389.13	1,389.13
02/28/2014	13.89	1,389.13	1,403.02
03/31/2014	27.78	1,389.13	1,416.91

TOTAL TAXES DUE

27.78

\$1,389.13

000506

\$1,389.13

Apply For Third Party Notification By: 12/15/2014

1,416.91

CHECK BOX [] AND RETURN ENTIRE BILL FOR RECEIPT

Bill No. 2014 TOWN & COUNTY TAXES 044200 RECEIVER'S STUB 22.002-1-30 Town of: Freedom Pay By: 01/31/2014 **Bank Code** 0.00 1.389.13 1,389.13 School: Yorkshire/pioneer 02/28/2014 13.89 1,389.13 1,403.02 Property Address: TOTAL TAXES DUE Lime Lake-Elton Rd

03/31/2014

Heist John P Heist Patricia D 257 Lake Ave Lancaster, NY 14086



1,389.13

* For Fiscal Year 01/01/2014 to 12/31/2014

* Warrant Date 12/11/2013

Bill No. Sequence No.

5.70

000507

Page No.

MAKE CHECKS PAYABLE TO:

Freedom Tax Collector 1188 Eagle Street POB 89 Sandusky, NY 14133

716-492-0961 ext 1

TO PAY IN PERSON

1188 Eagle St Mon 9:00AM-1PM Wed 1-4PM (Jan only)

Thurs 1-4PM (Jan only) & 6-9PM

Fri 9:00AM-1PM Sat 9:00AM - Noon

Helmich David Helmich Nancy L 11253 North Rd Freedom, NY 14065

SWIS S/B/L ADDRESS & LEGAL DESCRIPTION & CK DIGIT

14.002-1-4.1 044200 Address: 11253 North Rd Town of: Freedom

School: Yorkshire/pioneer

NYS Tax & Finance School District Code:

91.800

100.00

91,800

210 - 1 Family Res Roll Sect. 1

Parcel Acreage:

Account No.

Bank Code

Estimated State Aid:

CNTY 19,991,024

TOWN 101,000

PROPERTY TAXPAYER'S BILL OF RIGHTS

The Total Assessed Value of this property is:

The Uniform Percentage of Value used to establish assessments in your municipality was: The assessor estimates the Full Market Value of this property as of July 1, 2012 was:

If you feel your assessment is too high, you have the right to seek a reduction in the future. For further information, please talk to your assessor or go to www.cattco.org/real_property. Please note that the period for filing complaints on the above assessment has passed.

For more information, call your assessor at 716/492-0961

Value Tax Purpose Full Value Estimate Value Exemption Exemption Tax Purpose Full Value Estimate

PROPERTY TAXE	<u>ES</u>		% Change From	Taxable Assessed Value or Units	Rates per \$1000		
Taxing Purpose		Total Tax Levy	Prior Year		or per Unit	Tax Amount	
County Tax - 2014		974,852	6.0	91,800.00	8.311893	763.03	
Medicaid		572,071	-1.1	91,800.00	4.877657	447.77	
Town Tax - 2014		470,669	0.5	91,800.00	4.008312	367.96	
Arcade Fire	TOTAL	51,819	8.6	91,800.00	.610259	56.02	
If 65 or over, and this is your primary residence, you may be							
eligible for a Sr. Citizen exemption. You must apply by 3/1.							

Property description(s): 14 06 03

PENALTY SCHEDULE	Penalty/Interest	<u>Amount</u>	Total Due
Due By: 01/31/2014	0.00	1,634.78	1,634.78
02/28/2014	16.35	1,634.78	1,651.13
03/31/2014	32.70	1,634.78	1,667.48

TOTAL TAXES DUE

\$1,634.78

Apply For Third Party Notification By: 12/15/2014

CHECK BOX [] AND RETURN ENTIRE BILL FOR RECEIPT

Bill No. 000507 2014 TOWN & COUNTY TAXES 044200 14.002-1-4.1 RECEIVER'S STUB Town of: Freedom Pay By: 01/31/2014 **Bank Code** 0.00 1.634.78 1,634.78 School: Yorkshire/pioneer 02/28/2014 16.35 1,634.78 1,651.13 Property Address: 11253 North Rd TOTAL TAXES DUE 03/31/2014 32.70 1,634.78 1,667.48 \$1,634.78

Helmich David Helmich Nancy L 11253 North Rd Freedom, NY 14065



* For Fiscal Year 01/01/2014 to 12/31/2014

* Warrant Date 12/11/2013

Bill No. Sequence No.

000508

454

Page No. 1 of 1

MAKE CHECKS PAYABLE TO:

Freedom Tax Collector 1188 Eagle Street POB 89 Sandusky, NY 14133

716-492-0961 ext 1

TO PAY IN PERSON

1188 Eagle St Mon 9:00AM-1PM Wed 1-4PM (Jan only)

Thurs 1-4PM (Jan only) & 6-9PM

Fri 9:00AM-1PM Sat 9:00AM - Noon

Henry, Palmer Grace PO Box 111 Freedom, NY 14065

SWIS S/B/L ADDRESS & LEGAL DESCRIPTION & CK DIGIT

14.002-2-23 044200 Address: 343 Freedom Rd

Town of: Freedom

School: Yorkshire/pioneer

NYS Tax & Finance School District Code:

75,400

100.00

75,400

210 - 1 Family Res Roll Sect. 1 Parcel Acreage: 1.67

Account No.

Bank Code

Estimated State Aid:

CNTY 19,991,024

TOWN 101,000

Full Value Estimate

PROPERTY TAXPAYER'S BILL OF RIGHTS

The Total Assessed Value of this property is:

The Uniform Percentage of Value used to establish assessments in your municipality was:

The assessor estimates the Full Market Value of this property as of July 1, 2012 was:

If you feel your assessment is too high, you have the right to seek a reduction in the future. For further information, please talk to your assessor or go to www.cattco.org/real_property. Please note that the period for filing complaints on the above assessment has passed.

Value Tax Purpose Full Value Estimate Value Exemption Exemption Tax Purpose

PROPERTY TAXES Taxing Purpose	Total Tax Levy	% Change From <u>Prior Year</u>	Taxable Assessed Value or Units	Rates per \$1000 or per Unit	Tax Amount
County Tax - 2014	974,852	6.0	75,400.00	8.311893	626.72
Medicaid	572,071	-1.1	75,400.00	4.877657	367.78
Town Tax - 2014	470,669	0.5	75,400.00	4.008312	302.23
School Relevy					695.66
Arcade Fire TOTAL	51,819	8.6	75,400.00	.610259	46.01
If 65 or over, and this is your primary	residence, you may be				

eligible for a Sr. Citizen exemption. You must apply by 3/1. For more information, call your assessor at 716/492-0961 Taxes from one or more prior levies remain due and owing as of 12/10/12. For payment information contact the County Treasurers

Office at 716/701-3296 or 716/938-2290.

CONTINUED FAILURE TO PAY ALL OF THE TAXES LEVIED AGAINST THE

PROPERTY WILL RESULT IN THE LOSS OF YOUR PROPERTY.

Property description(s): 13 06 03

Penaity/Interest	Amount	<u> 1 otai Due</u>
0.00	2,038.40	2,038.40
20.38	2,038.40	2,058.78
40.77	2,038.40	2,079.17
	0.00 20.38	0.00 2,038.40 20.38 2,038.40

TOTAL TAXES DUE

\$2,038.40

Apply For Third Party Notification By: 12/15/2014

Freedom

Yorkshire/pioneer

343 Freedom Rd

CHECK BOX [] AND RETURN ENTIRE BILL FOR RECEIPT

2014 TOWN & COUNTY TAXES RECEIVER'S STUB

Pay By: 01/31/2014 0.00 2.038.40 2,038,40 02/28/2014 20.38 2,038.40 2,058.78 03/31/2014 40.77 2,038.40 2,079.17

Bank Code

Bill No.

TOTAL TAXES DUE \$2,038.40

044200 14.002-2-23

000508

** Prior Taxes Due **

Henry, Palmer Grace PO Box 111 Freedom, NY 14065

Town of:

School:



* For Fiscal Year 01/01/2014 to 12/31/2014

* Warrant Date 12/11/2013

Bill No. Sequence No.

000509 455

Page No.

1 of 1

MAKE CHECKS PAYABLE TO:

Freedom Tax Collector 1188 Eagle Street POB 89 Sandusky, NY 14133

716-492-0961 ext 1

TO PAY IN PERSON

1188 Eagle St Mon 9:00AM-1PM

Wed 1-4PM (Jan only)

Thurs 1-4PM (Jan only) & 6-9PM

Fri 9:00AM-1PM Sat 9:00AM - Noon

Hens-Zuppa Katherine Mahaney William 174 Margaret Dr Buffalo, NY 14226

SWIS S/B/L ADDRESS & LEGAL DESCRIPTION & CK DIGIT

044200 14.019-1-12

Address: 10598 Crystal Lake Rd

Town of: Freedom

School: Yorkshire/pioneer

NYS Tax & Finance School District Code:

260 - Seasonal res Roll Sect. 1

Parcel Dimensions: Account No.

46.30 X 190.00

Bank Code

Estimated State Aid:

CNTY 19,991,024 TOWN 101,000

76,300

100.00

76,300

PROPERTY TAXPAYER'S BILL OF RIGHTS

The Total Assessed Value of this property is:

The Uniform Percentage of Value used to establish assessments in your municipality was:

The assessor estimates the Full Market Value of this property as of July 1, 2012 was:

If you feel your assessment is too high, you have the right to seek a reduction in the future. For further information, please talk to your assessor or go to www.cattco.org/real_property. Please note that the period for filing complaints

on the above assessment has passed.

For more information, call your assessor at 716/492-0961

Value Tax Purpose Full Value Estimate Value Exemption Exemption Tax Purpose Full Value Estimate

PROPERTY TAXES		% Change From	Taxable Assessed Value or Units	Rates per \$1000		
Taxing Purpose	Total Tax Levy	Prior Year		or per Unit	Tax Amount	
County Tax - 2014	974,852	6.0	76,300.00	8.311893	634.20	
Medicaid	572,071	-1.1	76,300.00	4.877657	372.17	
Town Tax - 2014	470,669	0.5	76,300.00	4.008312	305.83	
Famersville Fire TOTAL	20,463	15.3	76,300.00	1.016363	77.55	
If 65 or over, and this is your primary residence, you may be						
eligible for a Sr. Citizen exemption. You must apply by 3/1.						

Property description(s): 19 06 03

PENALTY SCHEDULE	Penalty/Interest	Amount	Total Due	
Due By: 01/31/2014	0.00	1,389.75	1,389.75	
02/28/2014	13.90	1,389.75	1,403.65	
03/31/2014	27.80	1,389.75	1,417.55	

TOTAL TAXES DUE

\$1,389.75

\$1,389.75

Apply For Third Party Notification By: 12/15/2014

CHECK BOX [] AND RETURN ENTIRE BILL FOR RECEIPT

Bill No. 000509 2014 TOWN & COUNTY TAXES 044200 RECEIVER'S STUB 14.019-1-12 Town of: Freedom Pay By: 01/31/2014 **Bank Code** 0.00 1.389.75 1.389.75 School: Yorkshire/pioneer 02/28/2014 13.90 1,389.75 1,403.65 Property Address: 10598 Crystal Lake Rd TOTAL TAXES DUE 03/31/2014 27.80 1,389.75 1,417.55

Hens-Zuppa Katherine Mahaney William 174 Margaret Dr Buffalo, NY 14226



* For Fiscal Year 01/01/2014 to 12/31/2014

* Warrant Date 12/11/2013

Bill No. Sequence No.

000510

Roll Sect. 1

Page No.

456 1 of 1

MAKE CHECKS PAYABLE TO:

Freedom Tax Collector 1188 Eagle Street POB 89 Sandusky, NY 14133

716-492-0961 ext 1

TO PAY IN PERSON

1188 Eagle St Mon 9:00AM-1PM Wed 1-4PM (Jan only)

Thurs 1-4PM (Jan only) & 6-9PM

Fri 9:00AM-1PM Sat 9:00AM - Noon

Heppner Joseph J Heppner Kathleen 257 Pioneer Ln Delevan, NY 14042

SWIS S/B/L ADDRESS & LEGAL DESCRIPTION & CK DIGIT

044200 22.002-3-9.2 Address: 10007 Blue St Town of: Freedom

Yorkshire/pioneer School:

NYS Tax & Finance School District Code:

210 - 1 Family Res Parcel Acreage: 2.70

103,200

100.00

103,200

Account No.

Bank Code

Estimated State Aid:

CNTY 19,991,024

TOWN 101,000

PROPERTY TAXPAYER'S BILL OF RIGHTS

The Total Assessed Value of this property is:

The Uniform Percentage of Value used to establish assessments in your municipality was: The assessor estimates the Full Market Value of this property as of July 1, 2012 was:

If you feel your assessment is too high, you have the right to seek a reduction in the future. For further information, please talk to your assessor or go to www.cattco.org/real_property. Please note that the period for filing complaints

on the above assessment has passed.

Exemption	Value	Tax Purpose	Full Value Estimate	Exemption	Value	Tax Purpose	Full Value Estimate
Exchiption	v aruc	Tux Turpose	I dii value Estillate	Excliption	v aruc	Tax Turpose	Tull value Estillate

PROPERTY TAXES Taxing Purpose	Tot	al Tax Levv	% Change From Prior Year	Taxable Assessed Value or Units	Rates per \$1000 or per Unit	Tax Amount
Tuning Turpose	100	ur rux Berj	TITOT TCUT		or per our	Tux Hinount
County Tax - 2014		974,852	6.0	103,200.00	8.311893	857.79
Medicaid		572,071	-1.1	103,200.00	4.877657	503.37
Town Tax - 2014		470,669	0.5	103,200.00	4.008312	413.66
School Relevy						1,117.32
Famersville Fire T	TOTAL	20,463	15.3	103,200.00	1.016363	104.89
If 65 or over, and this is your primary residence, you may be						
eligible for a Sr. Citizen exemption. You must apply by 3/1.						
For more information, ca	all your assessor at	716/492-0961				

Property description(s): 01 06 04 Ff 186.70

PENALTY SCHEDULE	Penalty/Interest	Amount	Total Due	
Due By: 01/31/2014	0.00	2,997.03	2,997.03	
02/28/2014	29.97	2,997.03	3,027.00	
03/31/2014	59.94	2,997.03	3,056.97	

TOTAL TAXES DUE

\$2,997.03

000510

\$2,997.03

044200 22.002-3-9.2

TOTAL TAXES DUE

Bill No.

Bank Code

Apply For Third Party Notification By: 12/15/2014

Yorkshire/pioneer

10007 Blue St

3,056.97

CHECK BOX [] AND RETURN ENTIRE BILL FOR RECEIPT

2014 TOWN & COUNTY TAXES RECEIVER'S STUB Town of: Freedom

Pay By: 01/31/2014 0.00 2,997.03 2,997.03 02/28/2014 29.97 2,997.03 3,027.00 59.94

03/31/2014

Heppner Joseph J Heppner Kathleen 257 Pioneer Ln Delevan, NY 14042

School:

Property Address:



2,997.03

* For Fiscal Year 01/01/2014 to 12/31/2014

* Warrant Date 12/11/2013

Bill No. Sequence No.

000511 457

Page No. 1 of 1

MAKE CHECKS PAYABLE TO:

Freedom Tax Collector 1188 Eagle Street POB 89 Sandusky, NY 14133

716-492-0961 ext 1

TO PAY IN PERSON

1188 Eagle St Mon 9:00AM-1PM

Wed 1-4PM (Jan only)

Thurs 1-4PM (Jan only) & 6-9PM

Fri 9:00AM-1PM Sat 9:00AM - Noon

Hermann John M Hermann Linda L 414 B & S Rd

Farmersville Station.NY 14060

SWIS S/B/L ADDRESS & LEGAL DESCRIPTION & CK DIGIT

23.002-2-7.1 044200 Address: 414 B & S Rd Town of: Freedom Cuba-Rush Cent School:

NYS Tax & Finance School District Code:

172,900

100.00

172,900

240 - Rural res Roll Sect. 1

Parcel Acreage: 67.20 Account No. 1048

Bank Code

CNTY 19,991,024 **Estimated State Aid:**

TOWN 101,000

PROPERTY TAXPAYER'S BILL OF RIGHTS

The Total Assessed Value of this property is:

The Uniform Percentage of Value used to establish assessments in your municipality was: The assessor estimates the Full Market Value of this property as of July 1, 2012 was:

If you feel your assessment is too high, you have the right to seek a reduction in the future. For further information, please talk to your assessor or go to www.cattco.org/real_property. Please note that the period for filing complaints

on the above assessment has passed.

Exemption	<u>Value</u>	Tax Purpose	Full Value Estimate	Exemption	Value	Tax Purpose	Full Value Estimate
------------------	--------------	-------------	---------------------	------------------	-------	-------------	---------------------

PROPERTY TAXE	<u>S</u>		% Change From	Taxable Assessed Value or Units	Rates per \$1000	
Taxing Purpose		Total Tax Levy	Prior Year	Tunus Tabbesseu Vunue of Chins	or per Unit	Tax Amount
County Tax - 2014		974,852	6.0	172,900.00	8.311893	1,437.13
Medicaid		572,071	-1.1	172,900.00	4.877657	843.35
Town Tax - 2014		470,669	0.5	172,900.00	4.008312	693.04
Famersville Fire	TOTAL	20,463	15.3	172,900.00	1.016363	175.73
If 65 or over, and this is your primary residence, you may be						
eligible for a Sr. Citiz	zen exemption.	You must apply by 3/1.				
For more information	n, call your ass	essor at 716/492-0961				

Property description(s): 09 06 03

PENALTY SCHEDULE	Penalty/Interest	Amount	Total Due	ТОТ
Due By: 01/31/2014	0.00	3,149.25	3,149.25	TOT
02/28/2014	31.49	3,149.25	3,180.74	
03/31/2014	62.99	3,149.25	3,212.24	

TAL TAXES DUE

\$3,149.25

Apply For Third Party Notification By: 12/15/2014

CHECK BOX [] AND RETURN ENTIRE BILL FOR RECEIPT

2014 TOWN & COUNTY TAXES RECEIVER'S STUB Freedom Town of: Pay By: 01/31/2014 0.00 3.149.25 School: Cuba-Rush Cent

3.149.25 02/28/2014 31.49 3,149.25 03/31/2014 62.99 3,149.25

3,180.74 3,212.24

044200 23.002-2-7.1 **Bank Code**

Bill No.

TOTAL TAXES DUE \$3,149.25

000511

Hermann John M Hermann Linda L 414 B & S Rd Farmersville Station, NY 14060

414 B & S Rd



* For Fiscal Year 01/01/2014 to 12/31/2014

* Warrant Date 12/11/2013

Bill No. Sequence No.

000512 458

Page No. 1 of 1

MAKE CHECKS PAYABLE TO:

Freedom Tax Collector 1188 Eagle Street POB 89

716-492-0961 ext 1

Sandusky, NY 14133

TO PAY IN PERSON

1188 Eagle St Mon 9:00AM-1PM

Wed 1-4PM (Jan only)

Thurs 1-4PM (Jan only) & 6-9PM

Fri 9:00AM-1PM Sat 9:00AM - Noon

Heron Katherine 174 Margaret Rd Amherst, NY 14226 SWIS S/B/L ADDRESS & LEGAL DESCRIPTION & CK DIGIT

14.019-1-14 044200

Address: 10582 Crystal Lake Rd

Town of: Freedom

School: Yorkshire/pioneer

NYS Tax & Finance School District Code:

260 - Seasonal res Roll Sect. 1 **Parcel Dimensions:** 72.50 X 185.00

Account No.

Bank Code

Estimated State Aid:

CNTY 19,991,024

TOWN 101,000

PROPERTY TAXPAYER'S BILL OF RIGHTS

The Total Assessed Value of this property is:

The Uniform Percentage of Value used to establish assessments in your municipality was: The assessor estimates the Full Market Value of this property as of July 1, 2012 was:

100.00 79,700

79,700

If you feel your assessment is too high, you have the right to seek a reduction in the future. For further information, please talk to your assessor or go to www.cattco.org/real_property. Please note that the period for filing complaints

on the above assessment has passed.

For more information, call your assessor at 716/492-0961

Value Tax Purpose Full Value Estimate Value Exemption Exemption Tax Purpose Full Value Estimate

PROPERTY TAXES		% Change From	Taxable Assessed Value or Units	Rates per \$1000	
Taxing Purpose	Total Tax Levy	Prior Year		or per Unit	Tax Amount
County Tax - 2014	974,852	6.0	79,700.00	8.311893	662.46
Medicaid	572,071	-1.1	79,700.00	4.877657	388.75
Town Tax - 2014	470,669	0.5	79,700.00	4.008312	319.46
Famersville Fire TOT	AL 20,463	15.3	79,700.00	1.016363	81.00
If 65 or over, and this is your primary residence, you may be					
eligible for a Sr. Citizen exe	mption. You must apply by 3/1.				

Property description(s): 19 06 03

PENALTY SCHEDULE	Penalty/Interest	Amount	Total Due
Due By: 01/31/2014	0.00	1,451.67	1,451.67
02/28/2014	14.52	1,451.67	1,466.19
03/31/2014	29.03	1,451.67	1,480.70

TOTAL TAXES DUE

\$1,451.67

Apply For Third Party Notification By: 12/15/2014

CHECK BOX [] AND RETURN ENTIRE BILL FOR RECEIPT

Bill No. 000512 2014 TOWN & COUNTY TAXES 044200 RECEIVER'S STUB 14.019-1-14 Town of: Freedom Pay By: 01/31/2014 **Bank Code** 0.00 1,451.67 1,451.67 School: Yorkshire/pioneer 02/28/2014 14.52 1,451.67 1,466.19 Property Address: 10582 Crystal Lake Rd TOTAL TAXES DUE 03/31/2014 29.03 1,451.67 1,480.70 \$1,451.67

Heron Katherine 174 Margaret Rd Amherst, NY 14226



* For Fiscal Year 01/01/2014 to 12/31/2014

* Warrant Date 12/11/2013

Bill No. Sequence No.

4.86

000513 459

Page No. 1 of 1

MAKE CHECKS PAYABLE TO:

Freedom Tax Collector 1188 Eagle Street POB 89 Sandusky, NY 14133

716-492-0961 ext 1

TO PAY IN PERSON

1188 Eagle St Mon 9:00AM-1PM Wed 1-4PM (Jan only)

Thurs 1-4PM (Jan only) & 6-9PM

Fri 9:00AM-1PM Sat 9:00AM - Noon

Hess Michael Hess Elsie M 11849 Sparks Rd Freedom, NY 14065

SWIS S/B/L ADDRESS & LEGAL DESCRIPTION & CK DIGIT

6.003-1-6 044200

Address: 11849 Sparks Rd

Town of: Freedom

School: Yorkshire/pioneer

NYS Tax & Finance School District Code:

128,100

100.00

128,100

Tax Purpose

210 - 1 Family Res Roll Sect. 1

Parcel Acreage: 0260

Account No.

Bank Code

Estimated State Aid:

Value

CNTY 19,991,024

Full Value Estimate

TOWN 101,000

PROPERTY TAXPAYER'S BILL OF RIGHTS

The Total Assessed Value of this property is:

The Uniform Percentage of Value used to establish assessments in your municipality was:

The assessor estimates the Full Market Value of this property as of July 1, 2012 was:

If you feel your assessment is too high, you have the right to seek a reduction in the future. For further information, please talk to your assessor or go to www.cattco.org/real_property. Please note that the period for filing complaints

Exemption

on the above assessment has passed.

Value Tax Purpose Full Value Estimate Exemption 12,000 COUNTY/TOWN Wvet C/t 12,000

PROPERTY TAX	ES		% Change From	Taxable Assessed Value or Units	Rates per \$1000	
Taxing Purpose		Total Tax Levy	Prior Year		or per Unit	Tax Amount
County Tax - 2014		974,852	6.0	116,100.00	8.311893	965.01
Medicaid		572,071	-1.1	116,100.00	4.877657	566.30
Town Tax - 2014		470,669	0.5	116,100.00	4.008312	465.37
Arcade Fire	TOTAL	51,819	8.6	128,100.00	.610259	78.17
If 65 or over, and this is your primary residence, you may be						

eligible for a Sr. Citizen exemption. You must apply by 3/1. For more information, call your assessor at 716/492-0961

Property description(s): 08 06 04

Penalty/Interest	<u>Amount</u>	Total Due
0.00	2,074.85	2,074.85
20.75	2,074.85	2,095.60
41.50	2,074.85	2,116.35
	0.00 20.75	20.75 2,074.85

TOTAL TAXES DUE

\$2,074.85

Apply For Third Party Notification By: 12/15/2014

Freedom

Yorkshire/pioneer

11849 Sparks Rd

CHECK BOX [] AND RETURN ENTIRE BILL FOR RECEIPT

2014 TOWN & COUNTY TAXES RECEIVER'S STUB

Pay By: 01/31/2014 0.00

2,074.85

Bill No. 044200

000513 6.003-1-6

\$2,074.85

Bank Code 2.074.85 2.074.85

02/28/2014 20.75 2,095.60 TOTAL TAXES DUE 03/31/2014 41.50 2,074.85 2,116.35

Hess Michael Hess Elsie M 11849 Sparks Rd Freedom, NY 14065

Town of:

School:



* For Fiscal Year 01/01/2014 to 12/31/2014

* Warrant Date 12/11/2013

Bill No. Sequence No.

000514 460

Page No. 1 of 1

MAKE CHECKS PAYABLE TO:

Freedom Tax Collector 1188 Eagle Street POB 89 Sandusky, NY 14133

716-492-0961 ext 1

TO PAY IN PERSON

1188 Eagle St Mon 9:00AM-1PM Wed 1-4PM (Jan only)

Thurs 1-4PM (Jan only) & 6-9PM

Fri 9:00AM-1PM Sat 9:00AM - Noon

Hewitt Mary Lvn Hewitt Philip W PO Box 145 Delevan, NY 14042

SWIS S/B/L ADDRESS & LEGAL DESCRIPTION & CK DIGIT

22.002-1-23 044200

Address: 10209 Pigeon Hill Rd

Town of: Freedom

School: Yorkshire/pioneer

NYS Tax & Finance School District Code:

70,500

100.00

70,500

210 - 1 Family Res Roll Sect. 1 1.85

Parcel Acreage: Account No.

Bank Code

Estimated State Aid:

CNTY 19,991,024

TOWN 101,000

PROPERTY TAXPAYER'S BILL OF RIGHTS

The Total Assessed Value of this property is:

The Uniform Percentage of Value used to establish assessments in your municipality was: The assessor estimates the Full Market Value of this property as of July 1, 2012 was:

If you feel your assessment is too high, you have the right to seek a reduction in the future. For further information, please talk to your assessor or go to www.cattco.org/real_property. Please note that the period for filing complaints on the above assessment has passed.

For more information, call your assessor at 716/492-0961

Value Tax Purpose Full Value Estimate Value Exemption Exemption Tax Purpose Full Value Estimate

PROPERTY TAXES Taxing Purpose	<u>S</u>	Total Tax Levy	% Change From <u>Prior Year</u>	Taxable Assessed Value or Units	Rates per \$1000 or per Unit	Tax Amount	
County Tax - 2014		974,852	6.0	70,500.00	8.311893	585.99	
Medicaid		572,071	-1.1	70,500.00	4.877657	343.87	
Town Tax - 2014		470,669	0.5	70,500.00	4.008312	282.59	
School Relevy						621.33	
Delevan Fire	TOTAL	9,000	0.0	70,500.00	.386094	27.22	
If 65 or over, and this is your primary residence, you may be							
eligible for a Sr. Citizen exemption. You must apply by 3/1.							

Property description(s): 17 06 04

Penaity/Interest	Amount	<u> 1 otal Due</u>
0.00	1,861.00	1,861.00
18.61	1,861.00	1,879.61
37.22	1,861.00	1,898.22
	18.61	0.00 1,861.00 18.61 1,861.00

TOTAL TAXES DUE

\$1,861.00

Apply For Third Party Notification By: 12/15/2014

CHECK BOX [] AND RETURN ENTIRE BILL FOR RECEIPT

Bill No. 000514 2014 TOWN & COUNTY TAXES 044200 RECEIVER'S STUB 22.002-1-23 Town of: Freedom Pay By: 01/31/2014 **Bank Code** 0.00 1.861.00 1.861.00 School: Yorkshire/pioneer 02/28/2014 18.61 1,861.00 1,879.61 Property Address: 10209 Pigeon Hill Rd TOTAL TAXES DUE 03/31/2014 37.22 1,861.00 1,898.22 \$1,861.00

Hewitt Mary Lyn Hewitt Philip W PO Box 145 Delevan, NY 14042



* For Fiscal Year 01/01/2014 to 12/31/2014

* Warrant Date 12/11/2013

Bill No. Sequence No.

000515 461 1 of 1

Page No.

MAKE CHECKS PAYABLE TO:

Freedom Tax Collector 1188 Eagle Street POB 89 Sandusky, NY 14133

716-492-0961 ext 1

TO PAY IN PERSON

1188 Eagle St Mon 9:00AM-1PM

Wed 1-4PM (Jan only)

Thurs 1-4PM (Jan only) & 6-9PM

Fri 9:00AM-1PM Sat 9:00AM - Noon

Higgins Cory R Higgins Jennifer 91 Hagerdon Rd Freedom, NY 14065

SWIS S/B/L ADDRESS & LEGAL DESCRIPTION & CK DIGIT

6.004-1-37.5 044200

Address: 91 Hagerdon Rd

Town of: Freedom School:

Yorkshire/pioneer NYS Tax & Finance School District Code:

240 - Rural res Roll Sect. 1

Parcel Acreage: 23.80

193,200

100.00

193,200

Account No. 1303

Bank Code

Estimated State Aid:

CNTY 19,991,024

TOWN 101,000

PROPERTY TAXPAYER'S BILL OF RIGHTS

The Total Assessed Value of this property is:

The Uniform Percentage of Value used to establish assessments in your municipality was: The assessor estimates the Full Market Value of this property as of July 1, 2012 was:

If you feel your assessment is too high, you have the right to seek a reduction in the future. For further information, please talk to your assessor or go to www.cattco.org/real_property. Please note that the period for filing complaints

on the above assessment has passed.

For more information, call your assessor at 716/492-0961

Value Tax Purpose Full Value Estimate Value Exemption Exemption Tax Purpose Full Value Estimate

PROPERTY TAX Taxing Purpose		Total Tax Levy	% Change From <u>Prior Year</u>	Taxable Assessed Value or Units	Rates per \$1000 or per Unit	Tax Amount
County Tax - 2014	1	974,852	6.0	193,200.00	8.311893	1,605.86
Medicaid		572,071	-1.1	193,200.00	4.877657	942.36
Town Tax - 2014		470,669	0.5	193,200.00	4.008312	774.41
Arcade Fire	TOTAL	51,819	8.6	193,200.00	.610259	117.90
If 65 or over, and t	this is your prima	ary residence, you may be				
eligible for a Sr. C	itizen exemption	. You must apply by 3/1.				

Property description(s): 06/07 06 03

Ff 626.00

PENALTY SCHEDULE		Penalty/Interest	<u>Amount</u>	Total Due	
Due By:	01/31/2014	0.00	3,440.53	3,440.53	
	02/28/2014	34.41	3,440.53	3,474.94	
	03/31/2014	68.81	3,440.53	3,509.34	

TOTAL TAXES DUE

\$3,440.53

Apply For Third Party Notification By: 12/15/2014

Freedom

Yorkshire/pioneer

91 Hagerdon Rd

CHECK BOX [] AND RETURN ENTIRE BILL FOR RECEIPT

2014 TOWN & COUNTY TAXES RECEIVER'S STUB

Pay By: 01/31/2014 0.00 3,440.53 3,440.53 02/28/2014 34.41 3,440.53 3,474.94 3,440.53 03/31/2014 68.81 3,509.34

Bank Code TOTAL TAXES DUE

044200 6.004-1-37.5

Bill No.

\$3,440.53

000515

Higgins Cory R Higgins Jennifer 91 Hagerdon Rd Freedom, NY 14065

Town of:

School:



* For Fiscal Year 01/01/2014 to 12/31/2014

* Warrant Date 12/11/2013

Bill No. Sequence No.

3.60

000516

Page No. 1 of 1

462

MAKE CHECKS PAYABLE TO:

Freedom Tax Collector 1188 Eagle Street POB 89 Sandusky, NY 14133

716-492-0961 ext 1

TO PAY IN PERSON

1188 Eagle St Mon 9:00AM-1PM

Wed 1-4PM (Jan only)

Thurs 1-4PM (Jan only) & 6-9PM

Fri 9:00AM-1PM Sat 9:00AM - Noon

Higgins James P **Higgins Rosemary** 770 Higgins Rd Freedom, NY 14065 SWIS S/B/L ADDRESS & LEGAL DESCRIPTION & CK DIGIT

044200 14.004-1-5 Address: 770 Higgins Rd Town of: Freedom

School: Yorkshire/pioneer

NYS Tax & Finance School District Code:

210 - 1 Family Res Roll Sect. 1

Parcel Acreage: Account No.

Bank Code

Estimated State Aid:

166,300

100.00

CNTY 19,991,024

TOWN 101,000

PROPERTY TAXPAYER'S BILL OF RIGHTS

The Total Assessed Value of this property is:

The Uniform Percentage of Value used to establish assessments in your municipality was: The assessor estimates the Full Market Value of this property as of July 1, 2012 was:

166,300 If you feel your assessment is too high, you have the right to seek a reduction in the future. For further information, please talk to your assessor or go to www.cattco.org/real_property. Please note that the period for filing complaints

on the above assessment has passed.

For more information, call your assessor at 716/492-0961

Value Tax Purpose Full Value Estimate Value Exemption Exemption Tax Purpose Full Value Estimate

PROPERTY TAXES Taxing Purpose		Total Tax Levy	% Change From Prior Year	Taxable Assessed Value or Units	Rates per \$1000 or per Unit	Tax Amount
County Tax - 2014		974,852	6.0	166,300.00	8.311893	1,382.27
Medicaid		572,071	-1.1	166,300.00	4.877657	811.15
Town Tax - 2014		470,669	0.5	166,300.00	4.008312	666.58
Famersville Fire T	TOTAL	20,463	15.3	166,300.00	1.016363	169.02
If 65 or over, and this is your primary residence, you may be						
eligible for a Sr. Citizen exemption. You must apply by 3/1.						

Property description(s): 20 06 03

renaity/interest	Amount	<u> 10tai Due</u>		
0.00	3,029.02	3,029.02		
30.29	3,029.02	3,059.31		
60.58	3,029.02	3,089.60		
	0.00 30.29	30.29 3,029.02	0.00 3,029.02 3,029.02 30.29 3,029.02 3,059.31	

TOTAL TAXES DUE

\$3,029.02

Apply For Third Party Notification By: 12/15/2014

CHECK BOX [] AND RETURN ENTIRE BILL FOR RECEIPT

Bill No. 2014 TOWN & COUNTY TAXES 000516 044200 RECEIVER'S STUB 14.004-1-5 Town of: Freedom Pay By: 01/31/2014 **Bank Code** 0.00 3.029.02 3.029.02 School: Yorkshire/pioneer 02/28/2014 30.29 3,029.02 3,059.31 Property Address: 770 Higgins Rd TOTAL TAXES DUE 03/31/2014 60.58 3,029.02 3,089.60 \$3,029.02

Higgins James P **Higgins Rosemary** 770 Higgins Rd Freedom, NY 14065



* For Fiscal Year 01/01/2014 to 12/31/2014

* Warrant Date 12/11/2013

Bill No. Sequence No.

000517 463

Page No.

1 of 1

MAKE CHECKS PAYABLE TO:

Freedom Tax Collector 1188 Eagle Street POB 89 Sandusky, NY 14133

716-492-0961 ext 1

TO PAY IN PERSON

1188 Eagle St Mon 9:00AM-1PM

Wed 1-4PM (Jan only) Thurs 1-4PM (Jan only) & 6-9PM

Fri 9:00AM-1PM

Sat 9:00AM - Noon

SWIS S/B/L ADDRESS & LEGAL DESCRIPTION & CK DIGIT

14.002-3-3 044200 Address: 445 Freedom Rd

Town of: Freedom

School: Yorkshire/pioneer

NYS Tax & Finance School District Code:

54,200

100.00

210 - 1 Family Res Roll Sect. 1 **Parcel Dimensions:** 60.00 X 140.00

Account No.

Estimated State Aid:

Bank Code

CNTY 19,991,024

TOWN 101,000

PROPERTY TAXPAYER'S BILL OF RIGHTS

Higgins Rosemary E

770 Higgins Rd Freedom, NY 14065

The Total Assessed Value of this property is:

The Uniform Percentage of Value used to establish assessments in your municipality was:

The assessor estimates the Full Market Value of this property as of July 1, 2012 was:

54,200 If you feel your assessment is too high, you have the right to seek a reduction in the future. For further information, please talk to your assessor or go to www.cattco.org/real_property. Please note that the period for filing complaints

on the above assessment has passed.

For more information, call your assessor at 716/492-0961

Value Tax Purpose Full Value Estimate Value Exemption Exemption Tax Purpose Full Value Estimate

PROPERTY TAX Taxing Purpose	ŒS_	Total Tax Levy	% Change From <u>Prior Year</u>	Taxable Assessed Value or Units	Rates per \$1000 or per Unit	Tax Amount
County Tax - 2014		974,852	6.0	54,200.00	8.311893	450.50
Medicaid		572,071	-1.1	54,200.00	4.877657	264.37
Town Tax - 2014		470,669	0.5	54,200.00	4.008312	217.25
Arcade Fire	TOTAL	51,819	8.6	54,200.00	.610259	33.08
If 65 or over, and this is your primary residence, you may be						
eligible for a Sr. Ci	tizen exemption.	You must apply by 3/1.				

Property description(s): 13 06 03

Penalty/Interest	<u>Amount</u>	<u> 1 otai Due</u>
0.00	965.20	965.20
9.65	965.20	974.85
19.30	965.20	984.50
	0.00 9.65	0.00 965.20 9.65 965.20

TOTAL TAXES DUE

\$965.20

Apply For Third Party Notification By: 12/15/2014

CHECK BOX [] AND RETURN ENTIRE BILL FOR RECEIPT

Bill No. 2014 TOWN & COUNTY TAXES 000517 044200 RECEIVER'S STUB 14.002-3-3 Town of: Freedom Pay By: 01/31/2014 **Bank Code** 0.00 965.20 965.20 School: Yorkshire/pioneer 02/28/2014 9.65 965.20 974.85 Property Address: 445 Freedom Rd TOTAL TAXES DUE 03/31/2014 19.30 965.20 984.50 \$965.20

Higgins Rosemary E 770 Higgins Rd Freedom, NY 14065



* For Fiscal Year 01/01/2014 to 12/31/2014

* Warrant Date 12/11/2013

Bill No. Sequence No.

000518 464

Page No.

1 of 1

MAKE CHECKS PAYABLE TO:

Freedom Tax Collector 1188 Eagle Street POB 89 Sandusky, NY 14133

716-492-0961 ext 1

TO PAY IN PERSON

1188 Eagle St Mon 9:00AM-1PM

Wed 1-4PM (Jan only)

Thurs 1-4PM (Jan only) & 6-9PM

Fri 9:00AM-1PM Sat 9:00AM - Noon

Hill John A Hill Jean L 11582 North Rd Freedom, NY 14065 SWIS S/B/L ADDRESS & LEGAL DESCRIPTION & CK DIGIT

6.004-1-39 044200

Address: 11582 North Rd

Town of: Freedom

School: Yorkshire/pioneer

NYS Tax & Finance School District Code:

129,000

100.00

129,000

240 - Rural res Roll Sect. 1 Parcel Acreage: 12.16

Account No.

Bank Code

Estimated State Aid:

CNTY 19,991,024

TOWN 101,000

PROPERTY TAXPAYER'S BILL OF RIGHTS

The Total Assessed Value of this property is:

The Uniform Percentage of Value used to establish assessments in your municipality was:

The assessor estimates the Full Market Value of this property as of July 1, 2012 was:

If you feel your assessment is too high, you have the right to seek a reduction in the future. For further information, please talk to your assessor or go to www.cattco.org/real_property. Please note that the period for filing complaints

on the above assessment has passed.

For more information, call your assessor at 716/492-0961

Value Tax Purpose Full Value Estimate Value Exemption Exemption Tax Purpose Full Value Estimate

PROPERTY TAX	<u>ES</u>		% Change From	Taxable Assessed Value or Units	Rates per \$1000	
Taxing Purpose		Total Tax Levy	Prior Year	Tunuse Tablessed Value of Chills	or per Unit	Tax Amount
County Tax - 2014		974,852	6.0	129,000.00	8.311893	1,072.23
Medicaid		572,071	-1.1	129,000.00	4.877657	629.22
Town Tax - 2014		470,669	0.5	129,000.00	4.008312	517.07
Arcade Fire	TOTAL	51,819	8.6	129,000.00	.610259	78.72
If 65 or over, and this is your primary residence, you may be						
eligible for a Sr. Citizen exemption. You must apply by 3/1.						

Property description(s): 15 06 03

Penalty/Interest	<u>Amount</u>	Total Due
0.00	2,297.24	2,297.24
22.97	2,297.24	2,320.21
45.94	2,297.24	2,343.18
	0.00 22.97	0.00 2,297.24 22.97 2,297.24

TOTAL TAXES DUE

\$2,297.24

Apply For Third Party Notification By: 12/15/2014

11582 North Rd

CHECK BOX [] AND RETURN ENTIRE BILL FOR RECEIPT

2014 TOWN & COUNTY TAXES RECEIVER'S STUB Town of: Freedom School: Yorkshire/pioneer

Pay By: 01/31/2014 02/28/2014 03/31/2014

0.00 2,297,24 22.97 2,297.24 45.94 2.297.24

2,297,24 2,320.21 2,343.18

Bill No. 000518 044200 6.004-1-39

Bank Code

TOTAL TAXES DUE \$2,297.24



Hill John A Hill Jean L. 11582 North Rd Freedom, NY 14065

* For Fiscal Year 01/01/2014 to 12/31/2014

* Warrant Date 12/11/2013

Bill No. Sequence No.

000519 465 1 of 1

Page No.

MAKE CHECKS PAYABLE TO:

Freedom Tax Collector 1188 Eagle Street POB 89 Sandusky, NY 14133

716-492-0961 ext 1

TO PAY IN PERSON

1188 Eagle St Mon 9:00AM-1PM Wed 1-4PM (Jan only)

Thurs 1-4PM (Jan only) & 6-9PM

Fri 9:00AM-1PM Sat 9:00AM - Noon

Hill John A Sr 11582 North Rd Freedom, NY 14065

SWIS S/B/L ADDRESS & LEGAL DESCRIPTION & CK DIGIT

6.004-1-44.7 044200 Address: North Rd Town of: Freedom

Yorkshire/pioneer School:

NYS Tax & Finance School District Code:

314 - Rural vac<10 Roll Sect. 1 1.65

Parcel Acreage: Account No.

Bank Code

CNTY 19,991,024 **Estimated State Aid:**

2,800

2,800

100.00

TOWN 101,000

PROPERTY TAXPAYER'S BILL OF RIGHTS

The Total Assessed Value of this property is:

The Uniform Percentage of Value used to establish assessments in your municipality was: The assessor estimates the Full Market Value of this property as of July 1, 2012 was:

If you feel your assessment is too high, you have the right to seek a reduction in the future. For further information, please talk to your assessor or go to www.cattco.org/real_property. Please note that the period for filing complaints on the above assessment has passed.

For more information, call your assessor at 716/492-0961

Value Tax Purpose Full Value Estimate Value Exemption Exemption Tax Purpose Full Value Estimate

PROPERTY TAX Taxing Purpose	<u>ES</u>	Total Tax Levy	% Change From <u>Prior Year</u>	Taxable Assessed Value or Units	Rates per \$1000 or per Unit	Tax Amount
County Tax - 2014		974,852	6.0	2,800.00	8.311893	23.27
Medicaid		572,071	-1.1	2,800.00	4.877657	13.66
Town Tax - 2014		470,669	0.5	2,800.00	4.008312	11.22
Arcade Fire	TOTAL	51,819	8.6	2,800.00	.610259	1.71
If 65 or over, and this is your primary residence, you may be						
eligible for a Sr. Cit	tizen exemption.	You must apply by 3/1.				

Property description(s): 15 06 03

PENALTY SCHEDULE	Penaity/Interest	<u>Amount</u>	Total Due
Due By: 01/31/2014	0.00	49.86	49.86
02/28/2014	0.50	49.86	50.36
03/31/2014	1.00	49.86	50.86

TOTAL TAXES DUE

\$49.86

Apply For Third Party Notification By: 12/15/2014

CHECK BOX [] AND RETURN ENTIRE BILL FOR RECEIPT

Bill No. 000519 2014 TOWN & COUNTY TAXES 044200 6.004-1-44.7 RECEIVER'S STUB Town of: Freedom Pay By: 01/31/2014 **Bank Code** 0.00 49.86 49.86 School: Yorkshire/pioneer 02/28/2014 0.50 49.86 50.36 Property Address: TOTAL TAXES DUE North Rd 03/31/2014 1.00 49.86 50.86 \$49.86

Hill John A Sr 11582 North Rd Freedom, NY 14065



* For Fiscal Year 01/01/2014 to 12/31/2014

* Warrant Date 12/11/2013

Bill No. Sequence No.

000520 466

Page No. 1 of 1

MAKE CHECKS PAYABLE TO:

Freedom Tax Collector 1188 Eagle Street POB 89 Sandusky, NY 14133

716-492-0961 ext 1

TO PAY IN PERSON

1188 Eagle St Mon 9:00AM-1PM

Wed 1-4PM (Jan only)

Thurs 1-4PM (Jan only) & 6-9PM

Fri 9:00AM-1PM Sat 9:00AM - Noon

Hill John S Hill Bonnie L 11511 Hughes Rd Arcade, NY 14009 SWIS S/B/L ADDRESS & LEGAL DESCRIPTION & CK DIGIT

6.004-1-46.4 044200

Address: 11511 Hughes Rd

Town of: Freedom

School: Yorkshire/pioneer

NYS Tax & Finance School District Code:

109,300

100.00

109,300

210 - 1 Family Res Roll Sect. 1 2.60

Parcel Acreage: Account No.

Estimated State Aid:

Bank Code

CNTY 19,991,024

TOWN 101,000

PROPERTY TAXPAYER'S BILL OF RIGHTS

The Total Assessed Value of this property is:

The Uniform Percentage of Value used to establish assessments in your municipality was:

The assessor estimates the Full Market Value of this property as of July 1, 2012 was:

If you feel your assessment is too high, you have the right to seek a reduction in the future. For further information, please talk to your assessor or go to www.cattco.org/real_property. Please note that the period for filing complaints

on the above assessment has passed.

For more information, call your assessor at 716/492-0961

Value Tax Purpose Full Value Estimate Value Exemption Exemption Tax Purpose Full Value Estimate

PROPERTY TAX Taxing Purpose	ES	Total Tax Levy	% Change From <u>Prior Year</u>	Taxable Assessed Value or Units	Rates per \$1000 or per Unit	Tax Amount
County Tax - 2014		974,852	6.0	109,300.00	8.311893	908.49
Medicaid		572,071	-1.1	109,300.00	4.877657	533.13
Town Tax - 2014		470,669	0.5	109,300.00	4.008312	438.11
Arcade Fire	TOTAL	51,819	8.6	109,300.00	.610259	66.70
If 65 or over, and this is your primary residence, you may be						
eligible for a Sr. Citizen exemption. You must apply by 3/1.						

Property description(s): 22 06 03

PENALTY SCHEDULE	Penalty/Interest	Amount	Total Due	
Due By: 01/31/2014	0.00	1,946.43	1,946.43	
02/28/2014	19.46	1,946.43	1,965.89	
03/31/2014	38.93	1,946.43	1,985.36	

TOTAL TAXES DUE

\$1,946.43

Apply For Third Party Notification By: 12/15/2014

Freedom

Yorkshire/pioneer

11511 Hughes Rd

CHECK BOX [] AND RETURN ENTIRE BILL FOR RECEIPT

2014 TOWN & COUNTY TAXES RECEIVER'S STUB

03/31/2014

Pay By: 01/31/2014 0.00 1.946.43 1.946.43 02/28/2014 19.46 1,946.43 38.93

1,965.89 1,985.36

Bill No.

Bank Code

TOTAL TAXES DUE

044200 6.004-1-46.4

\$1,946.43

000520

Hill John S Hill Bonnie L. 11511 Hughes Rd Arcade, NY 14009

Property Address:

Town of:

School:



1,946.43

* For Fiscal Year 01/01/2014 to 12/31/2014

* Warrant Date 12/11/2013

Bill No. Sequence No.

Page No.

000522

467 1 of 1

MAKE CHECKS PAYABLE TO:

Freedom Tax Collector 1188 Eagle Street POB 89 Sandusky, NY 14133

716-492-0961 ext 1

TO PAY IN PERSON

1188 Eagle St Mon 9:00AM-1PM Wed 1-4PM (Jan only)

Thurs 1-4PM (Jan only) & 6-9PM

Fri 9:00AM-1PM Sat 9:00AM - Noon

Hill View Vista Inc. PO Box 633

Cheektowaga, NY 14225

SWIS S/B/L ADDRESS & LEGAL DESCRIPTION & CK DIGIT

5.004-1-6.1 044200

Address: 11841 Bixby Hill Rd

Town of: Freedom

School: Yorkshire/pioneer

NYS Tax & Finance School District Code:

120 - Field crops Roll Sect. 1 Parcel Acreage: 9.40

Account No.

Bank Code

CNTY 19,991,024 **Estimated State Aid:**

18,100

100.00

18,100

TOWN 101,000

PROPERTY TAXPAYER'S BILL OF RIGHTS

The Total Assessed Value of this property is:

The Uniform Percentage of Value used to establish assessments in your municipality was: The assessor estimates the Full Market Value of this property as of July 1, 2012 was:

If you feel your assessment is too high, you have the right to seek a reduction in the future. For further information, please talk to your assessor or go to www.cattco.org/real_property. Please note that the period for filing complaints

on the above assessment has passed.

<u>Exemption</u>	Value	Tax Purpose	Full Value Estimate	<u>Exemption</u>	Value	Tax Purpose	Full Value Estimate

PROPERTY TAX Taxing Purpose		Total Tax Levy	% Change From <u>Prior Year</u>	Taxable Assessed Value or Units	Rates per \$1000 or per Unit	Tax Amount
County Tax - 2014	4	974,852	6.0	18,100.00	8.311893	150.45
Medicaid		572,071	-1.1	18,100.00	4.877657	88.29
Town Tax - 2014		470,669	0.5	18,100.00	4.008312	72.55
School Relevy						274.53
Arcade Fire	TOTAL	51,819	8.6	18,100.00	.610259	11.05
If 65 or over, and	this is your prima	ary residence, you may be				
		** 1 1 0 4				

eligible for a Sr. Citizen exemption. You must apply by 3/1. For more information, call your assessor at 716/492-0961 Taxes from one or more prior levies remain due and owing as of

12/10/12. For payment information contact the County Treasurers

Office at 716/701-3296 or 716/938-2290.

CONTINUED FAILURE TO PAY ALL OF THE TAXES LEVIED AGAINST THE

PROPERTY WILL RESULT IN THE LOSS OF YOUR PROPERTY.

Property description(s): 32 06 04

PENALTY SCHEDULE	Penalty/Interest	Amount	Total Due	TOTAL TAVES DUE
Due By: 01/31/2014	0.00	596.87	596.87	TOTAL TAXES DUE
02/28/2014	5.97	596.87	602.84	
03/31/2014	11.94	596.87	608.81	

\$596.87

000522

\$596.87

5.004-1-6.1

TOTAL TAXES DUE

** Prior Taxes Due **

Apply For Third Party Notification By: 12/15/2014

608.81

CHECK BOX [] AND RETURN ENTIRE BILL FOR RECEIPT

2014 TOWN & COUNTY TAXES RECEIVER'S STUB Freedom Town of: Pay By: 01/31/2014 0.00 596.87 596.87 School: Yorkshire/pioneer 02/28/2014 5.97 596.87 602.84 Property Address: 11841 Bixby Hill Rd

03/31/2014

Hill View Vista Inc.

PO Box 633

Cheektowaga, NY 14225

596.87

11.94

044200

Bank Code

Bill No.

* For Fiscal Year 01/01/2014 to 12/31/2014

* Warrant Date 12/11/2013

Bill No. Sequence No.

000523 468

Page No.

1 of 1

MAKE CHECKS PAYABLE TO:

Freedom Tax Collector 1188 Eagle Street POB 89 Sandusky, NY 14133

716-492-0961 ext 1

TO PAY IN PERSON 1188 Eagle St Mon 9:00AM-1PM Wed 1-4PM (Jan only)

Thurs 1-4PM (Jan only) & 6-9PM

Fri 9:00AM-1PM Sat 9:00AM - Noon

Hill View Vista, Inc.

PO Box 633

Cheektowaga, NY 14225

SWIS S/B/L ADDRESS & LEGAL DESCRIPTION & CK DIGIT

5.004-1-2.1 044200

Address: Bixby Hill Rd (Off)

Town of: Freedom

School: Yorkshire/pioneer

NYS Tax & Finance School District Code:

322 - Rural vac>10 Roll Sect. 1

58.20

Parcel Acreage:

Account No.

Bank Code

CNTY 19,991,024 **Estimated State Aid:**

69,800

100.00

69,800

TOWN 101,000

PROPERTY TAXPAYER'S BILL OF RIGHTS

The Total Assessed Value of this property is:

The Uniform Percentage of Value used to establish assessments in your municipality was: The assessor estimates the Full Market Value of this property as of July 1, 2012 was:

If you feel your assessment is too high, you have the right to seek a reduction in the future. For further information, please talk to your assessor or go to www.cattco.org/real property. Please note that the period for filing complaints

on the above assessment has passed.

Exemption	Value	Tax Purpose	Full Value Estimate	Exemption	Value	Tax Purpose	Full Value Estimate
Exchiption	v aruc	Tux Turpose	I dii value Estillate	Excliption	v aruc	Tax Turpose	Tull value Estillate

PROPERTY TAXE <u>Taxing Purpose</u>	<u> </u>	Total Tax Levy	% Change From <u>Prior Year</u>	Taxable Assessed Value or Units	Rates per \$1000 or per Unit	Tax Amount
County Tax - 2014		974,852	6.0	69,800.00	8.311893	580.17
Medicaid		572,071	-1.1	69,800.00	4.877657	340.46
Town Tax - 2014		470,669	0.5	69,800.00	4.008312	279.78
School Relevy						1,058.71
Arcade Fire	TOTAL	51,819	8.6	69,800.00	.610259	42.60
If 65 or over, and thi	s is your prima	ry residence, you may be				

eligible for a Sr. Citizen exemption. You must apply by 3/1. For more information, call your assessor at 716/492-0961 Taxes from one or more prior levies remain due and owing as of 12/10/12. For payment information contact the County Treasurers

Office at 716/701-3296 or 716/938-2290.

CONTINUED FAILURE TO PAY ALL OF THE TAXES LEVIED AGAINST THE

PROPERTY WILL RESULT IN THE LOSS OF YOUR PROPERTY.

Property description(s): 32 06 04

PENALTY SCHEDULE	Penalty/Interest	Amount	Total Due	TOTAL TAVECDUE
Due By: 01/31/2014	0.00	2,301.72	2,301.72	TOTAL TAXES DUE
02/28/2014	23.02	2,301.72	2,324.74	
03/31/2014	46.03	2,301.72	2,347.75	

\$2,301.72

** Prior Taxes Due **

Apply For Third Party Notification By: 12/15/2014

CHECK BOX [] AND RETURN ENTIRE BILL FOR RECEIPT

Bill No. 000523 2014 TOWN & COUNTY TAXES 044200 5.004-1-2.1 RECEIVER'S STUB Freedom Town of: Pay By: 01/31/2014 Bank Code 0.00 2.301.72 2,301.72 School: Yorkshire/pioneer 02/28/2014 23.02 2,301.72 2,324.74 Property Address: Bixby Hill Rd (Off) TOTAL TAXES DUE 03/31/2014 46.03 2,301.72 2,347.75 \$2,301.72

Hill View Vista, Inc.

PO Box 633

Cheektowaga, NY 14225



* For Fiscal Year 01/01/2014 to 12/31/2014

* Warrant Date 12/11/2013

Bill No. Sequence No.

10.40

000524

469

Page No. 1 of 1

MAKE CHECKS PAYABLE TO:

Freedom Tax Collector 1188 Eagle Street POB 89 Sandusky, NY 14133

716-492-0961 ext 1

TO PAY IN PERSON 1188 Eagle St Mon 9:00AM-1PM Wed 1-4PM (Jan only) Thurs 1-4PM (Jan only) & 6-9PM

Fri 9:00AM-1PM Sat 9:00AM - Noon

Hill View Vista, Inc.

PO Box 633 Cheektowaga, NY 14225 SWIS S/B/L ADDRESS & LEGAL DESCRIPTION & CK DIGIT

5.004-1-2.3 044200

Address: Bixby Hill Rd (Off)

Town of: Freedom

School: Yorkshire/pioneer

NYS Tax & Finance School District Code:

15.000

100.00

15.000

322 - Rural vac>10 Roll Sect. 1

Parcel Acreage:

Account No.

Estimated State Aid:

Bank Code

CNTY 19,991,024

TOWN 101,000

PROPERTY TAXPAYER'S BILL OF RIGHTS

The Total Assessed Value of this property is:

The Uniform Percentage of Value used to establish assessments in your municipality was: The assessor estimates the Full Market Value of this property as of July 1, 2012 was:

If you feel your assessment is too high, you have the right to seek a reduction in the future. For further information, please talk to your assessor or go to www.cattco.org/real_property. Please note that the period for filing complaints on the above assessment has passed.

Value Tax Purpose Full Value Estimate Value Exemption Exemption Tax Purpose Full Value Estimate

PROPERTY TAX Taxing Purpose		Total Tax Levy	% Change From <u>Prior Year</u>	Taxable Assessed Value or Units	Rates per \$1000 or per Unit	Tax Amount
County Tax - 2014	4	974,852	6.0	15,000.00	8.311893	124.68
Medicaid		572,071	-1.1	15,000.00	4.877657	73.16
Town Tax - 2014		470,669	0.5	15,000.00	4.008312	60.12
School Relevy						227.51
Arcade Fire	TOTAL	51,819	8.6	15,000.00	.610259	9.15
If 65 or over, and	this is your prima	ry residence, you may be				
eligible for a Sr. C	Citizen exemption	. You must apply by 3/1.				

For more information, call your assessor at 716/492-0961 Taxes from one or more prior levies remain due and owing as of 12/10/12. For payment information contact the County Treasurers

Office at 716/701-3296 or 716/938-2290.

CONTINUED FAILURE TO PAY ALL OF THE TAXES LEVIED AGAINST THE

PROPERTY WILL RESULT IN THE LOSS OF YOUR PROPERTY.

Property description(s): 32 06 04

PENALTY SCHEDULE	Penalty/Interest	Amount	Total Due	TOTAL TAXES DIE	
Due By: 01/31/2014	0.00	494.62	494.62	TOTAL TAXES DUE	
02/28/2014	4.95	494.62	499.57		
03/31/2014	9.89	494.62	504.51		

\$494.62

** Prior Taxes Due **

Apply For Third Party Notification By: 12/15/2014

CHECK BOX [] AND RETURN ENTIRE BILL FOR RECEIPT

Bill No. 000524 2014 TOWN & COUNTY TAXES 044200 5.004-1-2.3 RECEIVER'S STUB Freedom Town of: Pay By: 01/31/2014 **Bank Code** 0.00 494.62 494.62 School: Yorkshire/pioneer 02/28/2014 4.95 494.62 499.57 Property Address: Bixby Hill Rd (Off) TOTAL TAXES DUE 494.62 03/31/2014 9.89 504.51 \$494.62

Hill View Vista, Inc.

PO Box 633

Cheektowaga, NY 14225



* For Fiscal Year 01/01/2014 to 12/31/2014

* Warrant Date 12/11/2013

Bill No. Sequence No.

1.65

000527 470

Page No.

1 of 1

MAKE CHECKS PAYABLE TO:

Freedom Tax Collector 1188 Eagle Street POB 89 Sandusky, NY 14133

716-492-0961 ext 1

TO PAY IN PERSON

1188 Eagle St Mon 9:00AM-1PM

Wed 1-4PM (Jan only)

Thurs 1-4PM (Jan only) & 6-9PM

Fri 9:00AM-1PM Sat 9:00AM - Noon

Hint Jason A 11993 Bixby Hill Rd Arcade, NY 14009

SWIS S/B/L ADDRESS & LEGAL DESCRIPTION & CK DIGIT

5.004-1-33.2 044200

Address: 11993 Bixby Hill Rd

Town of: Freedom

School: Yorkshire/pioneer

NYS Tax & Finance School District Code:

100,700

100.00

100,700

210 - 1 Family Res Roll Sect. 1

Parcel Acreage: Account No.

Bank Code

Estimated State Aid:

CNTY 19,991,024

TOWN 101,000

PROPERTY TAXPAYER'S BILL OF RIGHTS

The Total Assessed Value of this property is:

For more information, call your assessor at 716/492-0961

The Uniform Percentage of Value used to establish assessments in your municipality was:

The assessor estimates the Full Market Value of this property as of July 1, 2012 was:

If you feel your assessment is too high, you have the right to seek a reduction in the future. For further information, please talk to your assessor or go to www.cattco.org/real_property. Please note that the period for filing complaints on the above assessment has passed.

Value Tax Purpose Full Value Estimate Value Exemption Exemption Tax Purpose Full Value Estimate

PROPERTY TAXE	<u>S</u>		% Change From	Taxable Assessed Value or Units	Rates per \$1000	
Taxing Purpose		Total Tax Levy	Prior Year		or per Unit	Tax Amount
County Tax - 2014		974,852	6.0	100,700.00	8.311893	837.01
Medicaid		572,071	-1.1	100,700.00	4.877657	491.18
Town Tax - 2014		470,669	0.5	100,700.00	4.008312	403.64
Delevan Fire	TOTAL	9,000	0.0	100,700.00	.386094	38.88
If 65 or over, and thi	s is your prima	ry residence, you may be				
eligible for a Sr. Citi	zen exemption.	You must apply by 3/1.				

Property description(s): 31 06 04

PENALTY	SCHEDULE	Penalty/Interest	Amount	Total Due
Due By:	01/31/2014	0.00	1,770.71	1,770.71
	02/28/2014	17.71	1,770.71	1,788.42
	03/31/2014	35.41	1,770.71	1,806.12

TOTAL TAXES DUE

\$1,770.71

Apply For Third Party Notification By: 12/15/2014

Freedom

Yorkshire/pioneer

11993 Bixby Hill Rd

CHECK BOX [] AND RETURN ENTIRE BILL FOR RECEIPT

2014 TOWN & COUNTY TAXES RECEIVER'S STUB

Pay By: 01/31/2014 0.00 1,770,71 02/28/2014 17.71 1,770.71 03/31/2014 35.41 1,770.71

1,770,71 1,788.42 1,806.12

Bill No. 000527 044200 5.004-1-33.2

Bank Code

TOTAL TAXES DUE

\$1,770.71

Hint Jason A 11993 Bixby Hill Rd Arcade, NY 14009

Town of:

School:



* For Fiscal Year 01/01/2014 to 12/31/2014

* Warrant Date 12/11/2013

Bill No. Sequence No.

1.65

000528

Page No.

471 1 of 1

MAKE CHECKS PAYABLE TO:

Freedom Tax Collector 1188 Eagle Street POB 89 Sandusky, NY 14133

716-492-0961 ext 1

TO PAY IN PERSON

1188 Eagle St Mon 9:00AM-1PM

Wed 1-4PM (Jan only)

Thurs 1-4PM (Jan only) & 6-9PM

Fri 9:00AM-1PM Sat 9:00AM - Noon

Hitchcock Bruce Jr Hitchcock Michelle 11687 Sparks Rd Freedom, NY 10465 SWIS S/B/L ADDRESS & LEGAL DESCRIPTION & CK DIGIT

6.003-2-29.3 044200

Address: 11687 Sparks Rd

Town of: Freedom

School: Yorkshire/pioneer

NYS Tax & Finance School District Code:

270 - Mfg housing Roll Sect. 1

15.800

100.00

15.800

Parcel Acreage: Account No.

Bank Code

Estimated State Aid:

CNTY 19,991,024

TOWN 101,000

PROPERTY TAXPAYER'S BILL OF RIGHTS

The Total Assessed Value of this property is:

The Uniform Percentage of Value used to establish assessments in your municipality was:

The assessor estimates the Full Market Value of this property as of July 1, 2012 was:

If you feel your assessment is too high, you have the right to seek a reduction in the future. For further information,

please talk to your assessor or go to www.cattco.org/real_property. Please note that the period for filing complaints on the above assessment has passed.

For more information, call your assessor at 716/492-0961

Value Tax Purpose Full Value Estimate Value Exemption Exemption Tax Purpose Full Value Estimate

PROPERTY TAX	<u>ES</u>		% Change From	Taxable Assessed Value or Units	Rates per \$1000	
Taxing Purpose		Total Tax Levy	Prior Year	Tunuse Tablessed Value of Chills	or per Unit	Tax Amount
County Tax - 2014		974,852	6.0	15,800.00	8.311893	131.33
Medicaid		572,071	-1.1	15,800.00	4.877657	77.07
Town Tax - 2014		470,669	0.5	15,800.00	4.008312	63.33
Arcade Fire	TOTAL	51,819	8.6	15,800.00	.610259	9.64
If 65 or over, and the	his is your prima	ry residence, you may be				
eligible for a Sr. Ci	tizen exemption.	You must apply by 3/1.				

Property description(s): 07 06 04

PENALTY SCHEDULE	Penalty/Interest	<u>Amount</u>	Total Due
Due By: 01/31/2014	0.00	281.37	281.37
02/28/2014	2.81	281.37	284.18
03/31/2014	5.63	281.37	287.00

TOTAL TAXES DUE

\$281.37

Apply For Third Party Notification By: 12/15/2014

CHECK BOX [] AND RETURN ENTIRE BILL FOR RECEIPT

Bill No. 2014 TOWN & COUNTY TAXES 000528 044200 6.003-2-29.3 RECEIVER'S STUB Freedom Town of: Pay By: 01/31/2014 **Bank Code** 0.00 281.37 281.37 School: Yorkshire/pioneer 02/28/2014 2.81 281.37 284.18 Property Address: TOTAL TAXES DUE 11687 Sparks Rd 287.00 03/31/2014 281.37 5.63 \$281.37

Hitchcock Bruce Jr Hitchcock Michelle 11687 Sparks Rd Freedom, NY 10465



* For Fiscal Year 01/01/2014 to 12/31/2014

* Warrant Date 12/11/2013

Bill No. Sequence No. Page No.

000529 472 1 of 1

MAKE CHECKS PAYABLE TO:

Freedom Tax Collector 1188 Eagle Street POB 89 Sandusky, NY 14133

716-492-0961 ext 1

TO PAY IN PERSON

1188 Eagle St Mon 9:00AM-1PM

Wed 1-4PM (Jan only)

Thurs 1-4PM (Jan only) & 6-9PM

Fri 9:00AM-1PM Sat 9:00AM - Noon

Hitchcock Jeffery Hitchcock Alvina 1630 Siloam Rd Delevan, NY 14042

SWIS S/B/L ADDRESS & LEGAL DESCRIPTION & CK DIGIT

22.002-3-7.1 044200 Address: 1630 Siloam Rd

Town of: Freedom

Yorkshire/pioneer School:

NYS Tax & Finance School District Code:

136,800

100.00

136,800

210 - 1 Family Res Roll Sect. 1

Parcel Acreage: Account No.

Estimated State Aid:

Bank Code

CNTY 19,991,024

7.85

TOWN 101,000

PROPERTY TAXPAYER'S BILL OF RIGHTS

The Total Assessed Value of this property is:

The Uniform Percentage of Value used to establish assessments in your municipality was:

The assessor estimates the Full Market Value of this property as of July 1, 2012 was:

If you feel your assessment is too high, you have the right to seek a reduction in the future. For further information, please talk to your assessor or go to www.cattco.org/real_property. Please note that the period for filing complaints on the above assessment has passed.

Value Tax Purpose Full Value Estimate Value Exemption Exemption Tax Purpose Full Value Estimate Ag Dist 3,192 CO/TOWN/SCH 3,192

PROPERTY TAXES	<u>S</u>	Takal Tau I ama	% Change From	Taxable Assessed Value or Units	Rates per \$1000	T A
Taxing Purpose		Total Tax Levy	<u>Prior Year</u>		<u>or per Unit</u>	Tax Amount
County Tax - 2014		974,852	6.0	133,608.00	8.311893	1,110.54
Medicaid		572,071	-1.1	133,608.00	4.877657	651.69
Town Tax - 2014		470,669	0.5	133,608.00	4.008312	535.54
Famersville Fire	TOTAL	20,463	15.3	136,800.00	1.016363	139.04
If 65 or over, and this	is your primar	ry residence, you may be				
eligible for a Sr. Citiz	en exemption.	You must apply by 3/1.				

MAY BE SUBJECT TO PAYMENT UNDER AG DIST LAW UNTIL 2017

For more information, call your assessor at 716/492-0961

Property description(s): 01 06 04

PENALTY SCHEDULE	Penalty/Interest	Amount	Total Due	
Due By: 01/31/2014	0.00	2,436.81	2,436.81	
02/28/2014	24.37	2,436.81	2,461.18	
03/31/2014	48.74	2,436.81	2,485.55	

TOTAL TAXES DUE

\$2,436.81

Apply For Third Party Notification By: 12/15/2014

Freedom

Yorkshire/pioneer

1630 Siloam Rd

CHECK BOX [] AND RETURN ENTIRE BILL FOR RECEIPT

2014 TOWN & COUNTY TAXES RECEIVER'S STUB

Pay By: 01/31/2014 0.00

02/28/2014 24.37 03/31/2014 48.74 2,436.81 2,436.81 2,436.81 2,436.81 2,461.18 2,485.55

Bill No. 000529 044200 22.002-3-7.1

Bank Code

TOTAL TAXES DUE

\$2,436.81

Hitchcock Jeffery Hitchcock Alvina 1630 Siloam Rd Delevan, NY 14042

Town of:

School:



* For Fiscal Year 01/01/2014 to 12/31/2014

* Warrant Date 12/11/2013

Bill No. Sequence No.

13.20

000530

Page No.

473 1 of 1

MAKE CHECKS PAYABLE TO:

Freedom Tax Collector 1188 Eagle Street POB 89 Sandusky, NY 14133

716-492-0961 ext 1

TO PAY IN PERSON

1188 Eagle St Mon 9:00AM-1PM Wed 1-4PM (Jan only)

Thurs 1-4PM (Jan only) & 6-9PM

Fri 9:00AM-1PM Sat 9:00AM - Noon

Hitchcock Jefferv L Hitchcock Alvina A 1630 Siloam Rd Delevan, NY 14042

SWIS S/B/L ADDRESS & LEGAL DESCRIPTION & CK DIGIT

14.003-1-3.10 044200

Address: 10935 Maple Grove Rd

Town of: Freedom

School: Yorkshire/pioneer

NYS Tax & Finance School District Code:

72,700

100.00

72,700

240 - Rural res Roll Sect. 1

Parcel Acreage: Account No. 1318

Bank Code

Estimated State Aid:

CNTY 19,991,024

TOWN 101,000

PROPERTY TAXPAYER'S BILL OF RIGHTS

The Total Assessed Value of this property is:

The Uniform Percentage of Value used to establish assessments in your municipality was: The assessor estimates the Full Market Value of this property as of July 1, 2012 was:

If you feel your assessment is too high, you have the right to seek a reduction in the future. For further information, please talk to your assessor or go to www.cattco.org/real_property. Please note that the period for filing complaints

on the above assessment has passed.

Exemption	<u>Value</u> <u>Tax Purpose</u> <u>F</u>	Full Value Estimate	<u>Exemption</u>	Value	Tax Purpose	Full Value Estimate
Ag Dist	11,067 CO/TOWN/SCH	11,067				

PROPERTY TAX Taxing Purpose	<u>ES</u>	Total Tax Levy	% Change From <u>Prior Year</u>	Taxable Assessed Value or Units	Rates per \$1000 or per Unit	Tax Amount
County Tax - 2014		974,852	6.0	61,633.00	8.311893	512.29
Medicaid		572,071	-1.1	61,633.00	4.877657	300.62
Town Tax - 2014		470,669	0.5	61,633.00	4.008312	247.04
Arcade Fire	TOTAL	51,819	8.6	72,700.00	.610259	44.37
If 65 or over, and the	his is your prima	ry residence, you may be				
eligible for a Sr. Ci	tizen exemption.	You must apply by 3/1.				

MAY BE SUBJECT TO PAYMENT UNDER AG DIST LAW UNTIL 2017

For more information, call your assessor at 716/492-0961

Ff 803.10 Property description(s): 04/36 06 03/04

PENALTY SCHEDULE	Penalty/Interest	Amount	Total Due	
Due By: 01/31/2014	0.00	1,104.32	1,104.32	
02/28/2014	11.04	1,104.32	1,115.36	
03/31/2014	22.09	1,104.32	1,126.41	

TOTAL TAXES DUE

\$1,104.32

Apply For Third Party Notification By: 12/15/2014

CHECK BOX [] AND RETURN ENTIRE BILL FOR RECEIPT

Bill No. 000530 2014 TOWN & COUNTY TAXES 044200 14.003-1-3.10 RECEIVER'S STUB Town of: Freedom 1,104.32 Bank Code Pay By: 01/31/2014 0.00 1.104.32 School: Yorkshire/pioneer 02/28/2014 11.04 1,104.32 1,115.36 Property Address: 10935 Maple Grove Rd TOTAL TAXES DUE 03/31/2014 22.09 1,104.32 1,126.41 \$1,104.32

Hitchcock Jeffery L Hitchcock Alvina A 1630 Siloam Rd Delevan, NY 14042



* For Fiscal Year 01/01/2014 to 12/31/2014

* Warrant Date 12/11/2013

Bill No. Sequence No.

Page No.

000531 474

1 of 1

MAKE CHECKS PAYABLE TO:

Freedom Tax Collector 1188 Eagle Street POB 89 Sandusky, NY 14133

716-492-0961 ext 1

TO PAY IN PERSON

1188 Eagle St Mon 9:00AM-1PM Wed 1-4PM (Jan only)

Thurs 1-4PM (Jan only) & 6-9PM

Fri 9:00AM-1PM Sat 9:00AM - Noon

Hitchcock Jefferv L 1630 Siloam Rd Delevan, NY 14042

SWIS S/B/L ADDRESS & LEGAL DESCRIPTION & CK DIGIT

14.004-1-21.6 044200 Address: 10736 Osmun Rd

Town of: Freedom

School: Yorkshire/pioneer

NYS Tax & Finance School District Code:

48,300

100.00

48,300

210 - 1 Family Res Roll Sect. 1 **Parcel Dimensions:**

Account No.

108.90 X 175.00

Bank Code

Estimated State Aid:

CNTY 19,991,024

TOWN 101,000

PROPERTY TAXPAYER'S BILL OF RIGHTS

The Total Assessed Value of this property is:

The Uniform Percentage of Value used to establish assessments in your municipality was:

The assessor estimates the Full Market Value of this property as of July 1, 2012 was:

If you feel your assessment is too high, you have the right to seek a reduction in the future. For further information, please talk to your assessor or go to www.cattco.org/real_property. Please note that the period for filing complaints

on the above assessment has passed.

Exemption	Value	Tax Purpose	Full Value Estimate	Exemption	Value	Tax Purpose	Full Value Estimate
Exchiption	V arac	Tax Turpose	I dil Valde Estillate	Excliption	v aruc	Tax Turpose	Tull value Estillate

PROPERTY TAXES Taxing Purpose	<u> </u>	<u>Total Tax Levy</u>	% Change From <u>Prior Year</u>	Taxable Assessed Value or Units	Rates per \$1000 or per Unit	Tax Amount	
County Tax - 2014		974,852	6.0	48,300.00	8.311893	401.46	
Medicaid		572,071	-1.1	48,300.00	4.877657	235.59	
Town Tax - 2014		470,669	0.5	48,300.00	4.008312	193.60	
Famersville Fire	TOTAL	20,463	15.3	48,300.00	1.016363	49.09	
If 65 or over, and this is your primary residence, you may be							
eligible for a Sr. Citizen exemption. You must apply by 3/1.							
For more information, call your assessor at 716/492-0961							

Property description(s): 11 06 03 Land Contract PENALTY SCHEDULE Penalty/Interest Amount Due By: 01/31/2014 0.00

Freedom

Yorkshire/pioneer

10736 Osmun Rd

879.74 02/28/2014 879.74 8.80 03/31/2014 17.59 879.74 **Total Due** 879.74 888.54 897.33

TOTAL TAXES DUE

\$879.74

Apply For Third Party Notification By: 12/15/2014

CHECK BOX [] AND RETURN ENTIRE BILL FOR RECEIPT

2014 TOWN & COUNTY TAXES RECEIVER'S STUB

Pay By: 01/31/2014

02/28/2014

03/31/2014

8.80 879.74 17.59 879.74

888.54

897.33

Bill No.

000531 044200 14.004-1-21.6

Bank Code 0.00 879.74 879.74

> TOTAL TAXES DUE \$879.74

Hitchcock Jeffery L 1630 Siloam Rd Delevan, NY 14042

Town of:

School:



* For Fiscal Year 01/01/2014 to 12/31/2014

* Warrant Date 12/11/2013

Bill No. Sequence No. Page No.

3.60

000532

475 1 of 1

SWIS S/B/L ADDRESS & LEGAL DESCRIPTION & CK DIGIT

MAKE CHECKS PAYABLE TO:

Freedom Tax Collector 1188 Eagle Street POB 89 Sandusky, NY 14133

716-492-0961 ext 1

TO PAY IN PERSON

1188 Eagle St Mon 9:00AM-1PM

Wed 1-4PM (Jan only)

Thurs 1-4PM (Jan only) & 6-9PM

Fri 9:00AM-1PM Sat 9:00AM - Noon

Hitchcock Jeffrey Hitchcock Alvina 1630 Siloam Rd Delevan, NY 14042

14.003-1-3.7 044200

Address: 10991 Edmonds Rd & Co Rd 22

Town of: Freedom

School: Yorkshire/pioneer

NYS Tax & Finance School District Code:

82,600

100.00

82,600

210 - 1 Family Res Roll Sect. 1

Parcel Acreage:

Account No.

Estimated State Aid:

Bank Code

CNTY 19,991,024

TOWN 101,000

PROPERTY TAXPAYER'S BILL OF RIGHTS

The Total Assessed Value of this property is:

The Uniform Percentage of Value used to establish assessments in your municipality was:

The assessor estimates the Full Market Value of this property as of July 1, 2012 was:

If you feel your assessment is too high, you have the right to seek a reduction in the future. For further information,

please talk to your assessor or go to www.cattco.org/real_property. Please note that the period for filing complaints on the above assessment has passed.

For more information, call your assessor at 716/492-0961

Value Tax Purpose Full Value Estimate Value Exemption Exemption Tax Purpose Full Value Estimate

PROPERTY TAX	<u>ES</u>		% Change From	Taxable Assessed Value or Units	Rates per \$1000	
Taxing Purpose		Total Tax Levy	Prior Year		or per Unit	Tax Amount
County Tax - 2014		974,852	6.0	82,600.00	8.311893	686.56
Medicaid		572,071	-1.1	82,600.00	4.877657	402.89
Town Tax - 2014		470,669	0.5	82,600.00	4.008312	331.09
Arcade Fire	TOTAL	51,819	8.6	82,600.00	.610259	50.41
If 65 or over, and this is your primary residence, you may be						
eligible for a Sr. Ci	tizen exemption.	You must apply by 3/1.				

Property description(s): 36 06 04

PENALT	Y SCHEDULE	Penaity/Interest	<u>Amount</u>	Total Due
Due By:	01/31/2014	0.00	1,470.95	1,470.95
	02/28/2014	14.71	1,470.95	1,485.66
	03/31/2014	29.42	1,470.95	1,500.37

TOTAL TAXES DUE

29.42

\$1,470.95

000532

\$1,470.95

Apply For Third Party Notification By: 12/15/2014

1,500.37

CHECK BOX [] AND RETURN ENTIRE BILL FOR RECEIPT

Bill No. 2014 TOWN & COUNTY TAXES 044200 14.003-1-3.7 RECEIVER'S STUB Freedom Pay By: 01/31/2014 **Bank Code** 0.00 1,470.95 1,470.95 Yorkshire/pioneer 02/28/2014 14.71 1,470.95 1,485.66 Property Address: 10991 Edmonds Rd & Co Rd 22 TOTAL TAXES DUE

03/31/2014

Hitchcock Jeffrey Hitchcock Alvina 1630 Siloam Rd Delevan, NY 14042

Town of:

School:



1,470.95

* For Fiscal Year 01/01/2014 to 12/31/2014

MAKE CHECKS PAYABLE TO:

* Warrant Date 12/11/2013

Bill No. Sequence No. Page No.

000533 476

1 of 1

Freedom Tax Collector 1188 Eagle Street POB 89 Sandusky, NY 14133

716-492-0961 ext 1

TO PAY IN PERSON

1188 Eagle St Mon 9:00AM-1PM Wed 1-4PM (Jan only)

Thurs 1-4PM (Jan only) & 6-9PM

Fri 9:00AM-1PM Sat 9:00AM - Noon

Hitchcock Jeffrey Hitchcock Alvina 1630 Siloam Rd Delevan, NY 14042

SWIS S/B/L ADDRESS & LEGAL DESCRIPTION & CK DIGIT

044200 14.003-1-3.11

Address: Maple Grove Rd (Co Rd 22)

Town of: Freedom

School: Yorkshire/pioneer

NYS Tax & Finance School District Code:

19,600

100.00

19,600

120 - Field crops Roll Sect. 1

Parcel Acreage:

Account No.

Bank Code

CNTY 19,991,024 **Estimated State Aid:**

10.70

TOWN 101,000

PROPERTY TAXPAYER'S BILL OF RIGHTS

The Total Assessed Value of this property is:

The Uniform Percentage of Value used to establish assessments in your municipality was:

The assessor estimates the Full Market Value of this property as of July 1, 2012 was:

If you feel your assessment is too high, you have the right to seek a reduction in the future. For further information, please talk to your assessor or go to www.cattco.org/real_property. Please note that the period for filing complaints on the above assessment has passed.

Value Tax Purpose Full Value Estimate Value Exemption Exemption Tax Purpose Full Value Estimate Ag Dist 14,803 CO/TOWN/SCH 14,803

PROPERTY TAXES <u>Taxing Purpose</u>	Total Tax Levy	% Change From <u>Prior Year</u>	Taxable Assessed Value or Units	Rates per \$1000 or per Unit	Tax Amount		
County Tax - 2014	974,852	6.0	4,797.00	8.311893	39.87		
Medicaid	572,071	-1.1	4,797.00	4.877657	23.40		
Town Tax - 2014	470,669	0.5	4,797.00	4.008312	19.23		
Arcade Fire TOTAL	51,819	8.6	19,600.00	.610259	11.96		
If 65 or over, and this is your primary residence, you may be							
eligible for a Sr. Citizen exemption. You must apply by 3/1.							

MAY BE SUBJECT TO PAYMENT UNDER AG DIST LAW UNTIL 2017

For more information, call your assessor at 716/492-0961

Property description(s): 36 06 03

PENALTY SCHEDULE	Penalty/Interest	Amount	Total Due	TOTAL TAVES DUE
Due By: 01/31/2014	0.00	94.46	94.46	TOTAL TAXES DUE
02/28/2014	0.94	94.46	95.40	
03/31/2014	1.89	94.46	96.35	

\$94.46

Apply For Third Party Notification By: 12/15/2014

CHECK BOX [] AND RETURN ENTIRE BILL FOR RECEIPT

Bill No. 000533 2014 TOWN & COUNTY TAXES 044200 14.003-1-3.11 RECEIVER'S STUB Town of: Freedom Pay By: 01/31/2014 Bank Code 0.00 94.46 94.46 School: Yorkshire/pioneer 02/28/2014 0.94 94.46 95.40 Property Address: Maple Grove Rd (Co Rd 22) TOTAL TAXES DUE 94.46 96.35 03/31/2014 1.89 \$94.46



* For Fiscal Year 01/01/2014 to 12/31/2014

* Warrant Date 12/11/2013

Bill No. Sequence No.

000534 477

Page No.

1 of 1

MAKE CHECKS PAYABLE TO:

Freedom Tax Collector 1188 Eagle Street POB 89 Sandusky, NY 14133

716-492-0961 ext 1

TO PAY IN PERSON

1188 Eagle St Mon 9:00AM-1PM Wed 1-4PM (Jan only)

Thurs 1-4PM (Jan only) & 6-9PM

Fri 9:00AM-1PM Sat 9:00AM - Noon

Hitchcock Jeffrey Hitchcock Alvina 1630 Siloam Rd Delevan, NY 14042

SWIS S/B/L ADDRESS & LEGAL DESCRIPTION & CK DIGIT

14.003-1-3.12 044200

Address: Maple Grove Rd (Co Rd Rd)

Town of: Freedom

School: Yorkshire/pioneer

NYS Tax & Finance School District Code:

24,400

100.00

24,400

120 - Field crops Roll Sect. 1 14.70

Parcel Acreage: Account No.

Bank Code

Estimated State Aid:

CNTY 19,991,024 TOWN 101,000

PROPERTY TAXPAYER'S BILL OF RIGHTS

The Total Assessed Value of this property is:

The Uniform Percentage of Value used to establish assessments in your municipality was:

The assessor estimates the Full Market Value of this property as of July 1, 2012 was: If you feel your assessment is too high, you have the right to seek a reduction in the future. For further information,

please talk to your assessor or go to www.cattco.org/real_property. Please note that the period for filing complaints on the above assessment has passed.

Value Tax Purpose Full Value Estimate Value Exemption Exemption Tax Purpose Full Value Estimate Ag Dist 17,704 CO/TOWN/SCH 17,704

PROPERTY TAX Taxing Purpose	<u>ES</u>	Total Tax Levy	% Change From <u>Prior Year</u>	Taxable Assessed Value or Units	Rates per \$1000 or per Unit	Tax Amount
County Tax - 2014		974,852	6.0	6,696.00	8.311893	55.66
Medicaid		572,071	-1.1	6,696.00	4.877657	32.66
Town Tax - 2014		470,669	0.5	6,696.00	4.008312	26.84
Arcade Fire	TOTAL	51,819	8.6	24,400.00	.610259	14.89
If 65 or over, and this is your primary residence, you may be						
eligible for a Sr. Ci	tizen exemption.	You must apply by 3/1.				

MAY BE SUBJECT TO PAYMENT UNDER AG DIST LAW UNTIL 2017

For more information, call your assessor at 716/492-0961

Property description(s): 36 06 03

PENALTY SCHEDULE	Penaity/Interest	Amount	Total Due	T
Due By: 01/31/2014	0.00	130.05	130.05	TO
02/28/2014	1.30	130.05	131.35	
03/31/2014	2.60	130.05	132.65	

OTAL TAXES DUE

\$130.05

Apply For Third Party Notification By: 12/15/2014

CHECK BOX [] AND RETURN ENTIRE BILL FOR RECEIPT

Bill No. 000534 2014 TOWN & COUNTY TAXES 044200 14.003-1-3.12 RECEIVER'S STUB Town of: Freedom 130.05 Bank Code Pay By: 01/31/2014 0.00 130.05 School: Yorkshire/pioneer 02/28/2014 1.30 130.05 131.35 Property Address: Maple Grove Rd (Co Rd Rd) TOTAL TAXES DUE 03/31/2014 130.05 132.65 2.60 \$130.05



* For Fiscal Year 01/01/2014 to 12/31/2014

* Warrant Date 12/11/2013

Bill No. Sequence No.

Page No.

000535

478 1 of 1

MAKE CHECKS PAYABLE TO:

Freedom Tax Collector 1188 Eagle Street POB 89 Sandusky, NY 14133

716-492-0961 ext 1

TO PAY IN PERSON

1188 Eagle St Mon 9:00AM-1PM

Wed 1-4PM (Jan only)

Thurs 1-4PM (Jan only) & 6-9PM

Fri 9:00AM-1PM Sat 9:00AM - Noon

Hitchcock Jeffrey Hitchcock Alvina 1630 Siloam Rd Delevan, NY 14042

SWIS S/B/L ADDRESS & LEGAL DESCRIPTION & CK DIGIT

14.003-1-3.15 044200

Address: 10943 Maple Grove Rd

Town of: Freedom

School: Yorkshire/pioneer

NYS Tax & Finance School District Code:

270 - Mfg housing Roll Sect. 1

26.60

Parcel Acreage:

Account No.

Bank Code

CNTY 19,991,024 **Estimated State Aid:** 77,600

100.00

77,600

TOWN 101,000

PROPERTY TAXPAYER'S BILL OF RIGHTS

The Total Assessed Value of this property is:

The Uniform Percentage of Value used to establish assessments in your municipality was:

The assessor estimates the Full Market Value of this property as of July 1, 2012 was:

If you feel your assessment is too high, you have the right to seek a reduction in the future. For further information, please talk to your assessor or go to www.cattco.org/real_property. Please note that the period for filing complaints

on the above assessment has passed.

Value Tax Purpose Full Value Estimate Value Exemption Exemption Tax Purpose Full Value Estimate Ag Dist 19,944 CO/TOWN/SCH 19,944

PROPERTY TAXE	<u> S</u>		% Change From	Taxable Assessed Value or Units	Rates per \$1000			
Taxing Purpose		Total Tax Levy	Prior Year		or per Unit	Tax Amount		
County Tax - 2014		974,852	6.0	57,656.00	8.311893	479.23		
Medicaid		572,071	-1.1	57,656.00	4.877657	281.23		
Town Tax - 2014		470,669	0.5	57,656.00	4.008312	231.10		
Arcade Fire	TOTAL	51,819	8.6	77,600.00	.610259	47.36		
If 65 or over, and this is your primary residence, you may be								
eligible for a Sr. Citi	eligible for a Sr. Citizen exemption. You must apply by 3/1.							

MAY BE SUBJECT TO PAYMENT UNDER AG DIST LAW UNTIL 2017

For more information, call your assessor at 716/492-0961

Property description(s): 04/36 06 04

PENALTY SCHEDULE	Penalty/Interest	Amount	Total Due	TOTAL TAXECL
Due By: 01/31/2014	0.00	1,038.92	1,038.92	TOTAL TAXES I
02/28/2014	10.39	1,038.92	1,049.31	
03/31/2014	20.78	1,038.92	1,059.70	

DUE \$1,038.92

Apply For Third Party Notification By: 12/15/2014

CHECK BOX [] AND RETURN ENTIRE BILL FOR RECEIPT

Bill No. 000535 2014 TOWN & COUNTY TAXES 044200 14.003-1-3.15 RECEIVER'S STUB Town of: Freedom Pay By: 01/31/2014 Bank Code 0.00 1.038.92 1.038.92 School: Yorkshire/pioneer 02/28/2014 10.39 1,038.92 1,049.31 Property Address: 10943 Maple Grove Rd TOTAL TAXES DUE 03/31/2014 20.78 1,038.92 1,059.70 \$1,038.92



* For Fiscal Year 01/01/2014 to 12/31/2014

* Warrant Date 12/11/2013

Bill No. Sequence No.

13.50

000536 479

ience No.
Page No. 1 o

479 1 of 1

MAKE CHECKS PAYABLE TO:

Freedom Tax Collector 1188 Eagle Street POB 89 Sandusky, NY 14133

716-492-0961 ext 1

TO PAY IN PERSON

1188 Eagle St Mon 9:00AM-1PM Wed 1-4PM (Jan only)

Thurs 1-4PM (Jan only) & 6-9PM

Fri 9:00AM-1PM Sat 9:00AM - Noon

Hitchcock Jeffrey Hitchcock Alvina 1630 Siloam Rd Delevan, NY 14042

SWIS S/B/L ADDRESS & LEGAL DESCRIPTION & CK DIGIT

044200 22.002-3-9.3 Address: 1590 Siloam Rd Freedom

School: Yorkshire/pioneer

NYS Tax & Finance School District Code:

50,700

100.00

50,700

270 - Mfg housing Roll Sect. 1

Parcel Acreage: Account No. 1419

Bank Code

Estimated State Aid:

CNTY 19,991,024

TOWN 101,000

PROPERTY TAXPAYER'S BILL OF RIGHTS

The Total Assessed Value of this property is:

The **Uniform Percentage of Value** used to establish assessments in your municipality was: The assessor estimates the **Full Market Value** of this property **as of July 1, 2012 was:**

If you feel your assessment is too high, you have the right to seek a reduction in the future. For further information, please talk to your assessor or go to www.cattco.org/real_property. Please note that the period for filing complaints

on the above assessment has passed.

Exemption Value Tax Purpose Full Value Estimate

Ag Dist 5,113 CO/TOWN/SCH 5,113

PROPERTY TAXE	<u>S</u>		% Change From	Taxable Assessed Value or Units	Rates per \$1000		
Taxing Purpose		Total Tax Levy	Prior Year		or per Unit	Tax Amount	
County Tax - 2014		974,852	6.0	45,587.00	8.311893	378.91	
Medicaid		572,071	-1.1	45,587.00	4.877657	222.36	
Town Tax - 2014		470,669	0.5	45,587.00	4.008312	182.73	
Famersville Fire	TOTAL	20,463	15.3	50,700.00	1.016363	51.53	
If 65 or over, and this is your primary residence, you may be							
eligible for a Sr. Citizen exemption. You must apply by 3/1.							

MAY BE SUBJECT TO PAYMENT UNDER AG DIST LAW UNTIL 2017

For more information, call your assessor at 716/492-0961

Property description(s): 01 06 03

renaity/interest	Amount	Total Due
0.00	835.53	835.53
8.36	835.53	843.89
16.71	835.53	852.24
	0.00 8.36	0.00 835.53 8.36 835.53

TOTAL TAXES DUE

\$835.53

Apply For Third Party Notification By: 12/15/2014

Taxes paid by _____CA CI

CHECK BOX [] AND RETURN ENTIRE BILL FOR RECEIPT

Bill No. 2014 TOWN & COUNTY TAXES 000536 044200 22.002-3-9.3 RECEIVER'S STUB Town of: Freedom Pay By: 01/31/2014 **Bank Code** 0.00 835.53 835.53 School: Yorkshire/pioneer 02/28/2014 8.36 835.53 843.89 Property Address: 1590 Siloam Rd TOTAL TAXES DUE 03/31/2014 16.71 835.53 852.24 \$835.53



* For Fiscal Year 01/01/2014 to 12/31/2014

* Warrant Date 12/11/2013

Bill No. Sequence No.

000537

Page No.

480 1 of 1

MAKE CHECKS PAYABLE TO:

Freedom Tax Collector 1188 Eagle Street POB 89 Sandusky, NY 14133

716-492-0961 ext 1

TO PAY IN PERSON

1188 Eagle St Mon 9:00AM-1PM Wed 1-4PM (Jan only)

Thurs 1-4PM (Jan only) & 6-9PM

Fri 9:00AM-1PM Sat 9:00AM - Noon

Hitchcock Jeffrey Hitchcock Alvina 1630 Siloam Rd Delevan, NY 14042

SWIS S/B/L ADDRESS & LEGAL DESCRIPTION & CK DIGIT

22.002-3-12.1 044200

Address: Delevan-Elton Rd

Town of: Freedom

Yorkshire/pioneer School:

NYS Tax & Finance School District Code:

312 - Vac w/imprv Roll Sect. 1

Parcel Acreage:

51.74

Account No.

Bank Code

CNTY 19,991,024 **Estimated State Aid:**

148,300

100.00

148,300

TOWN 101,000

PROPERTY TAXPAYER'S BILL OF RIGHTS

The Total Assessed Value of this property is:

The Uniform Percentage of Value used to establish assessments in your municipality was:

The assessor estimates the Full Market Value of this property as of July 1, 2012 was:

If you feel your assessment is too high, you have the right to seek a reduction in the future. For further information, please talk to your assessor or go to www.cattco.org/real_property. Please note that the period for filing complaints on the above assessment has passed.

Exemption	Value <u>Tax Purpose</u> <u>Full Value Estimate</u>	<u>Exemption</u>	<u>Value</u> <u>Tax Purpose</u> <u>I</u>	Full Value Estimate
Ag Bldg	48,000 CO/TOWN/SCH 48,000	Ag Bldg	12,300 CO/TOWN/SCH	12,300
Ag Bldg	8,000 CO/TOWN/SCH 8,000	Ag Dist	18,557 CO/TOWN/SCH	18,557

PROPERTY TAXES Taxing Purpose	Total Tax Levy	% Change From <u>Prior Year</u>	Taxable Assessed Value or Units	Rates per \$1000 or per Unit	Tax Amount
County Tax - 2014	974,852	6.0	61,443.00	8.311893	510.71
Medicaid	572,071	-1.1	61,443.00	4.877657	299.70
Town Tax - 2014	470,669	0.5	61,443.00	4.008312	246.28
Delevan Fire TOTAL	9,000	0.0	148,300.00	.386094	57.26
If 65 or over, and this is your prima	ry residence, you may be				

MAY BE SUBJECT TO PAYMENT UNDER RPTL 483 UNTIL 2017

eligible for a Sr. Citizen exemption. You must apply by 3/1. For more information, call your assessor at 716/492-0961

Property description(s): 09 06 04

Penalty/Interest	<u>Amount</u>	Total Due
0.00	1,113.95	1,113.95
11.14	1,113.95	1,125.09
22.28	1,113.95	1,136.23
	0.00 11.14	11.14 1,113.95

TOTAL TAXES DUE

\$1,113.95

Apply For Third Party Notification By: 12/15/2014

CHECK BOX [] AND RETURN ENTIRE BILL FOR RECEIPT

Bill No. 000537 2014 TOWN & COUNTY TAXES 044200 22.002-3-12.1 RECEIVER'S STUB Town of: Freedom 1,113.95 Bank Code Pay By: 01/31/2014 0.00 1.113.95 School: Yorkshire/pioneer 02/28/2014 11.14 1,113.95 1,125.09 Property Address: Delevan-Elton Rd TOTAL TAXES DUE 03/31/2014 22.28 1,113.95 1,136.23 \$1,113.95



* For Fiscal Year 01/01/2014 to 12/31/2014

* Warrant Date 12/11/2013

Bill No. Sequence No.

000538

Page No. 1 of 1

481

MAKE CHECKS PAYABLE TO:

Freedom Tax Collector 1188 Eagle Street POB 89 Sandusky, NY 14133

716-492-0961 ext 1

TO PAY IN PERSON

1188 Eagle St Mon 9:00AM-1PM

Wed 1-4PM (Jan only)

Thurs 1-4PM (Jan only) & 6-9PM

Fri 9:00AM-1PM Sat 9:00AM - Noon

Hitchcock Jeffrey Hitchcock Alvina 1630 Siloam Rd Delevan, NY 14042 SWIS S/B/L ADDRESS & LEGAL DESCRIPTION & CK DIGIT

22.002-3-12.2 044200

Address: 10067 Delevan Elton Rd

Town of: Freedom

Yorkshire/pioneer School:

NYS Tax & Finance School District Code:

75,600

100.00

210 - 1 Family Res Roll Sect. 1

Parcel Dimensions: 170.00 X 125.00

Account No.

Bank Code

Estimated State Aid:

CNTY 19,991,024

TOWN 101,000

PROPERTY TAXPAYER'S BILL OF RIGHTS

The Total Assessed Value of this property is:

The Uniform Percentage of Value used to establish assessments in your municipality was:

The assessor estimates the Full Market Value of this property as of July 1, 2012 was:

75,600 If you feel your assessment is too high, you have the right to seek a reduction in the future. For further information, please talk to your assessor or go to www.cattco.org/real_property. Please note that the period for filing complaints

on the above assessment has passed.

For more information, call your assessor at 716/492-0961

Value Tax Purpose Full Value Estimate Value Exemption Exemption Tax Purpose Full Value Estimate

PROPERTY TAX	<u>ES</u>	T-4-1 T I	% Change From	Taxable Assessed Value or Units	Rates per \$1000	Т А4	
Taxing Purpose		Total Tax Levy	<u>Prior Year</u>		<u>or per Unit</u>	Tax Amount	
County Tax - 2014		974,852	6.0	75,600.00	8.311893	628.38	
Medicaid		572,071	-1.1	75,600.00	4.877657	368.75	
Town Tax - 2014		470,669	0.5	75,600.00	4.008312	303.03	
Delevan Fire	TOTAL	9,000	0.0	75,600.00	.386094	29.19	
If 65 or over, and this is your primary residence, you may be							
eligible for a Sr. Citizen exemption. You must apply by 3/1.							

Property description(s): 09 06 04

PENALTY SCHEDULE	Penalty/Interest	<u>Amount</u>	Total Due
Due By: 01/31/2014	0.00	1,329.35	1,329.35
02/28/2014	13.29	1,329.35	1,342.64
03/31/2014	26.59	1,329.35	1,355.94

TOTAL TAXES DUE

\$1,329.35

Apply For Third Party Notification By: 12/15/2014

CHECK BOX [] AND RETURN ENTIRE BILL FOR RECEIPT

Bill No. 000538 2014 TOWN & COUNTY TAXES 044200 22.002-3-12.2 RECEIVER'S STUB Town of: Freedom Pay By: 01/31/2014 **Bank Code** 0.00 1.329.35 1,329,35 School: Yorkshire/pioneer 02/28/2014 13.29 1,329.35 1,342.64 Property Address: 10067 Delevan Elton Rd TOTAL TAXES DUE 03/31/2014 26.59 1,329.35 1,355.94 \$1,329.35



* For Fiscal Year 01/01/2014 to 12/31/2014

* Warrant Date 12/11/2013

Bill No. Sequence No.

000539 482

Page No. 1 of 1

MAKE CHECKS PAYABLE TO:

Freedom Tax Collector 1188 Eagle Street POB 89 Sandusky, NY 14133

716-492-0961 ext 1

TO PAY IN PERSON

1188 Eagle St Mon 9:00AM-1PM

Wed 1-4PM (Jan only)

Thurs 1-4PM (Jan only) & 6-9PM

Fri 9:00AM-1PM Sat 9:00AM - Noon

Hitchcock Jeffrev L 1630 Siloam Rd Delevan, NY 14042 SWIS S/B/L ADDRESS & LEGAL DESCRIPTION & CK DIGIT

22.002-3-10.2 044200 Address: 1524 Siloam Rd

Town of: Freedom

Yorkshire/pioneer School:

NYS Tax & Finance School District Code:

75,600

100.00

75,600

210 - 1 Family Res Roll Sect. 1 Parcel Acreage: 1.05

Account No.

Bank Code

CNTY 19,991,024 **Estimated State Aid:**

TOWN 101,000

PROPERTY TAXPAYER'S BILL OF RIGHTS

The Total Assessed Value of this property is:

The Uniform Percentage of Value used to establish assessments in your municipality was:

The assessor estimates the Full Market Value of this property as of July 1, 2012 was:

If you feel your assessment is too high, you have the right to seek a reduction in the future. For further information, please talk to your assessor or go to www.cattco.org/real_property. Please note that the period for filing complaints

on the above assessment has passed.

For more information, call your assessor at 716/492-0961

Value Tax Purpose Full Value Estimate Value Exemption Exemption Tax Purpose Full Value Estimate

PROPERTY TAXE	<u>S</u>		% Change From	Taxable Assessed Value or Units	Rates per \$1000	
Taxing Purpose		Total Tax Levy	Prior Year	Tunus Tabbesseu Vunue of Chins	or per Unit	Tax Amount
County Tax - 2014		974,852	6.0	75,600.00	8.311893	628.38
Medicaid		572,071	-1.1	75,600.00	4.877657	368.75
Town Tax - 2014		470,669	0.5	75,600.00	4.008312	303.03
Famersville Fire	TOTAL	20,463	15.3	75,600.00	1.016363	76.84
If 65 or over, and this is your primary residence, you may be						
eligible for a Sr. Citizen exemption. You must apply by 3/1.						

Property description(s): 01 06 04

Penalty/Interest	<u>Amount</u>	Total Due
0.00	1,377.00	1,377.00
13.77	1,377.00	1,390.77
27.54	1,377.00	1,404.54
	0.00 13.77	0.00 1,377.00 13.77 1,377.00

TOTAL TAXES DUE

\$1,377.00

000539

\$1,377.00

044200 22.002-3-10.2

TOTAL TAXES DUE

Bill No.

Bank Code

Apply For Third Party Notification By: 12/15/2014

CHECK BOX [] AND RETURN ENTIRE BILL FOR RECEIPT

2014 TOWN & COUNTY TAXES RECEIVER'S STUB Freedom Pay By: 01/31/2014 0.00 1.377.00 Yorkshire/pioneer 1524 Siloam Rd

1,377.00 02/28/2014 13.77 1,377.00 1,390.77 03/31/2014 27.54 1,377.00 1,404.54

Hitchcock Jeffrey L 1630 Siloam Rd Delevan, NY 14042

Town of:

School:

Property Address:



* For Fiscal Year 01/01/2014 to 12/31/2014

* Warrant Date 12/11/2013

Bill No. Sequence No.

Page No.

000540 483

1 of 1

Roll Sect. 1

MAKE CHECKS PAYABLE TO:

Freedom Tax Collector 1188 Eagle Street POB 89 Sandusky, NY 14133

716-492-0961 ext 1

TO PAY IN PERSON

1188 Eagle St Mon 9:00AM-1PM Wed 1-4PM (Jan only)

Thurs 1-4PM (Jan only) & 6-9PM

Fri 9:00AM-1PM Sat 9:00AM - Noon

Hitchcock Jeffrev L 1630 Siloam Rd Delevan, NY 14042

SWIS S/B/L ADDRESS & LEGAL DESCRIPTION & CK DIGIT

23.001-1-3.5 044200 Address: 1429 Cross Rd Town of: Freedom

Yorkshire/pioneer School:

NYS Tax & Finance School District Code:

28,700

100.00

28,700

270 - Mfg housing

Parcel Acreage: 1.75

Account No.

Bank Code

Estimated State Aid:

CNTY 19,991,024

TOWN 101,000

PROPERTY TAXPAYER'S BILL OF RIGHTS

The Total Assessed Value of this property is:

The Uniform Percentage of Value used to establish assessments in your municipality was: The assessor estimates the Full Market Value of this property as of July 1, 2012 was:

If you feel your assessment is too high, you have the right to seek a reduction in the future. For further information, please talk to your assessor or go to www.cattco.org/real_property. Please note that the period for filing complaints

on the above assessment has passed.

For more information, call your assessor at 716/492-0961

Value Tax Purpose Full Value Estimate Value Exemption Exemption Tax Purpose Full Value Estimate

PROPERTY TAXE	<u>S</u>		% Change From	Taxable Assessed Value or Units	Rates per \$1000	
Taxing Purpose		Total Tax Levy	Prior Year		or per Unit	Tax Amount
County Tax - 2014		974,852	6.0	28,700.00	8.311893	238.55
Medicaid		572,071	-1.1	28,700.00	4.877657	139.99
Town Tax - 2014		470,669	0.5	28,700.00	4.008312	115.04
Famersville Fire	TOTAL	20,463	15.3	28,700.00	1.016363	29.17
If 65 or over, and this is your primary residence, you may be						
eligible for a Sr. Citizen exemption. You must apply by 3/1.						

Property description(s): 34 06 03

PENALTY SCHEDULE	Penalty/Interest	Amount	Total Due
Due By: 01/31/2014	0.00	522.75	522.75
02/28/2014	5.23	522.75	527.98
03/31/2014	10.46	522.75	533.21

TOTAL TAXES DUE

\$522.75

Apply For Third Party Notification By: 12/15/2014

CHECK BOX [] AND RETURN ENTIRE BILL FOR RECEIPT

Bill No. 2014 TOWN & COUNTY TAXES 000540 044200 23.001-1-3.5 RECEIVER'S STUB Freedom Town of: Pay By: 01/31/2014 **Bank Code** 0.00 522.75 522.75 School: Yorkshire/pioneer 02/28/2014 5.23 522.75 527.98 Property Address: 1429 Cross Rd TOTAL TAXES DUE 03/31/2014 10.46 522.75 533.21 \$522.75

Hitchcock Jeffrey L 1630 Siloam Rd Delevan, NY 14042



* For Fiscal Year 01/01/2014 to 12/31/2014

* Warrant Date 12/11/2013

Bill No. Sequence No.

11.57

000542

Page No.

484 1 of 1

MAKE CHECKS PAYABLE TO:

Freedom Tax Collector 1188 Eagle Street POB 89 Sandusky, NY 14133

716-492-0961 ext 1

TO PAY IN PERSON

1188 Eagle St Mon 9:00AM-1PM Wed 1-4PM (Jan only)

Thurs 1-4PM (Jan only) & 6-9PM

Fri 9:00AM-1PM Sat 9:00AM - Noon

Hitchcock Ronald Hitchcock Pauline 10053 Blue St Rd Delevan, NY 14042

SWIS S/B/L ADDRESS & LEGAL DESCRIPTION & CK DIGIT

22.002-3-8 044200 Address: 10053 Blue St Town of: Freedom

School: Yorkshire/pioneer NYS Tax & Finance School District Code:

> 270 - Mfg housing Roll Sect. 1

> > 38,800

100.00

38,800

Parcel Acreage:

Account No.

Estimated State Aid:

Bank Code

CNTY 19,991,024

TOWN 101,000

PROPERTY TAXPAYER'S BILL OF RIGHTS

The Total Assessed Value of this property is:

The Uniform Percentage of Value used to establish assessments in your municipality was: The assessor estimates the Full Market Value of this property as of July 1, 2012 was:

If you feel your assessment is too high, you have the right to seek a reduction in the future. For further information, please talk to your assessor or go to www.cattco.org/real_property. Please note that the period for filing complaints

on the above assessment has passed.

Value Tax Purpose Full Value Estimate Value Exemption Exemption Tax Purpose Full Value Estimate

PROPERTY TAXES <u>Taxing Purpose</u>	Total Tax Levy	% Change From <u>Prior Year</u>	Taxable Assessed Value or Units	Rates per \$1000 or per Unit	Tax Amount	
County Tax - 2014	974,852	6.0	38,800.00	8.311893	322.50	
Medicaid	572,071	-1.1	38,800.00	4.877657	189.25	
Town Tax - 2014	470,669	0.5	38,800.00	4.008312	155.52	
Famersville Fire TOTAL	20,463	15.3	38,800.00	1.016363	39.43	
If 65 or over, and this is your primary residence, you may be						

eligible for a Sr. Citizen exemption. You must apply by 3/1. For more information, call your assessor at 716/492-0961 Taxes from one or more prior levies remain due and owing as of 12/10/12. For payment information contact the County Treasurers

Office at 716/701-3296 or 716/938-2290.

CONTINUED FAILURE TO PAY ALL OF THE TAXES LEVIED AGAINST THE

PROPERTY WILL RESULT IN THE LOSS OF YOUR PROPERTY.

Property description(s): 01 06 04

Penalty/Interest	<u>Amount</u>	Total Due
0.00	706.70	706.70
7.07	706.70	713.77
14.13	706.70	720.83
	0.00 7.07	0.00 706.70 7.07 706.70

TOTAL TAXES DUE

\$706.70

000542

22.002-3-8

Apply For Third Party Notification By: 12/15/2014

Freedom

Yorkshire/pioneer

10053 Blue St

CHECK BOX [] AND RETURN ENTIRE BILL FOR RECEIPT

2014 TOWN & COUNTY TAXES RECEIVER'S STUB

Pay By: 01/31/2014 0.00 706.70 706.70 02/28/2014 7.07 706.70 713.77 706.70 03/31/2014 14.13 720.83

TOTAL TAXES DUE \$706.70 ** Prior Taxes Due **

Bill No.

Bank Code

044200

Hitchcock Ronald Hitchcock Pauline 10053 Blue St Rd Delevan, NY 14042

Town of:

School:

Property Address:



* For Fiscal Year 01/01/2014 to 12/31/2014

* Warrant Date 12/11/2013

Bill No. Sequence No.

000543

Page No.

485 1 of 1

MAKE CHECKS PAYABLE TO:

Freedom Tax Collector 1188 Eagle Street POB 89 Sandusky, NY 14133

716-492-0961 ext 1

TO PAY IN PERSON

1188 Eagle St Mon 9:00AM-1PM Wed 1-4PM (Jan only)

Thurs 1-4PM (Jan only) & 6-9PM

Fri 9:00AM-1PM Sat 9:00AM - Noon

Hitchock Jeffrev L Hitchcock Alvina A 1630 Siloam Rd Delevan, NY 14042

SWIS S/B/L ADDRESS & LEGAL DESCRIPTION & CK DIGIT

044200 22.002-2-7.4 Address: Swanson Hill Rd

Town of: Freedom

School: Yorkshire/pioneer

NYS Tax & Finance School District Code:

45,200

100.00

105 - Vac farmland Roll Sect. 1

31.95

Parcel Acreage:

Account No. 1576

Bank Code

Estimated State Aid:

CNTY 19,991,024

TOWN 101,000

PROPERTY TAXPAYER'S BILL OF RIGHTS

The Total Assessed Value of this property is:

The Uniform Percentage of Value used to establish assessments in your municipality was:

The assessor estimates the Full Market Value of this property as of July 1, 2012 was: 45,200 If you feel your assessment is too high, you have the right to seek a reduction in the future. For further information,

please talk to your assessor or go to www.cattco.org/real_property. Please note that the period for filing complaints on the above assessment has passed. a Full Value Estimate Frameton Value Tay Durroca Full Value Estimate Value Tay Purnose

<u>Exemption</u>	<u>value Tax Purpose</u> <u>Full value Estimate</u>	<u>Exemption</u>	<u>value</u> <u>Tax Purpose</u>	Full value Estimate
Ag Dist	21,314 CO/TOWN/SCH 21,314			

PROPERTY TAXE Taxing Purpose	E <u>S</u>	Total Tax Levy	% Change From <u>Prior Year</u>	Taxable Assessed Value or Units	Rates per \$1000 or per Unit	Tax Amount
County Tax - 2014		974,852	6.0	23,886.00	8.311893	198.54
Medicaid		572,071	-1.1	23,886.00	4.877657	116.51
Town Tax - 2014		470,669	0.5	23,886.00	4.008312	95.74
Delevan Fire	TOTAL	9,000	0.0	45,200.00	.386094	17.45
If 65 or over, and this is your primary residence, you may be						
eligible for a Sr. Citizen exemption. You must apply by 3/1.						

MAY BE SUBJECT TO PAYMENT UNDER AG DIST LAW UNTIL 2017

For more information, call your assessor at 716/492-0961

Property description(s): 09 06 04 Ff 1740.00

PENALTY SCHEDULE	Penalty/Interest	<u>Amount</u>	Total Due
Due By: 01/31/2014	0.00	428.24	428.24
02/28/2014	4.28	428.24	432.52
03/31/2014	8.56	428.24	436.80

TOTAL TAXES DUE

\$428.24

Apply For Third Party Notification By: 12/15/2014

CHECK BOX [] AND RETURN ENTIRE BILL FOR RECEIPT

Bill No. 000543 2014 TOWN & COUNTY TAXES 044200 22.002-2-7.4 RECEIVER'S STUB Town of: Freedom 428.24 Bank Code Pay By: 01/31/2014 0.00 428.24 School: Yorkshire/pioneer 02/28/2014 4.28 428.24 432.52 Property Address: Swanson Hill Rd TOTAL TAXES DUE 03/31/2014 428.24 436.80 8.56 \$428.24



* For Fiscal Year 01/01/2014 to 12/31/2014

* Warrant Date 12/11/2013

Bill No. Sequence No.

3.57

000545

Page No.

486 1 of 1

MAKE CHECKS PAYABLE TO:

Freedom Tax Collector 1188 Eagle Street POB 89 Sandusky, NY 14133

716-492-0961 ext 1

TO PAY IN PERSON

1188 Eagle St Mon 9:00AM-1PM Wed 1-4PM (Jan only)

Thurs 1-4PM (Jan only) & 6-9PM

Fri 9:00AM-1PM Sat 9:00AM - Noon

Hobin Theodore R Sr Hobin Janet M Andrew Ackerman 1007 Brav Rd Arcade, NY 14009-9604 SWIS S/B/L ADDRESS & LEGAL DESCRIPTION & CK DIGIT

044200 6.003-4-2 Address: 1007 Bray Rd Town of: Freedom School: Yorkshire/pioneer

NYS Tax & Finance School District Code:

210 - 1 Family Res Roll Sect. 1

Parcel Acreage: Account No.

Bank Code

CNTY 19,991,024 **Estimated State Aid:**

58,800

TOWN 101,000

PROPERTY TAXPAYER'S BILL OF RIGHTS

The Total Assessed Value of this property is:

The Uniform Percentage of Value used to establish assessments in your municipality was: 100.00 The assessor estimates the Full Market Value of this property as of July 1, 2012 was: 58,800

If you feel your assessment is too high, you have the right to seek a reduction in the future. For further information, please talk to your assessor or go to www.cattco.org/real_property. Please note that the period for filing complaints

on the above assessment has passed.

Value Tax Purpose Full Value Estimate Value Exemption Exemption Tax Purpose Full Value Estimate

PROPERTY TAXES <u>Taxing Purpose</u>		Total Tax Levy	% Change From <u>Prior Year</u>	Taxable Assessed Value or Units	Rates per \$1000 or per Unit	Tax Amount
County Tax - 2014		974,852	6.0	58,800.00	8.311893	488.74
Medicaid		572,071	-1.1	58,800.00	4.877657	286.81
Town Tax - 2014		470,669	0.5	58,800.00	4.008312	235.69
Arcade Fire	TOTAL	51,819	8.6	58,800.00	.610259	35.88
If 65 or over, and this is your primary residence, you may be						
eligible for a Sr. Citizen exemption. You must apply by 3/1.						

Roger Abell Sub Div Property description(s): 31 06 03

For more information, call your assessor at 716/492-0961

PENALTY SCHEDULE	Penalty/Interest	<u>Amount</u>	Total Due	TOTAL TAYER DUE
Due By: 01/31/2014	0.00	1,047.12	1,047.12	TOTAL TAXES DUE
02/28/2014	10.47	1,047.12	1,057.59	
03/31/2014	20.94	1,047.12	1,068.06	

\$1,047.12

Apply For Third Party Notification By: 12/15/2014

CHECK BOX [] AND RETURN ENTIRE BILL FOR RECEIPT

Bill No. 2014 TOWN & COUNTY TAXES 000545 044200 RECEIVER'S STUB 6.003-4-2 Freedom Town of: Pay By: 01/31/2014 **Bank Code** 0.00 1.047.12 1.047.12 School: Yorkshire/pioneer 02/28/2014 10.47 1,047.12 1,057.59 Property Address: 1007 Bray Rd TOTAL TAXES DUE 1,047.12 03/31/2014 20.94 1,068.06 \$1,047.12

Hobin Theodore R Sr Hobin Janet M Andrew Ackerman 1007 Bray Rd Arcade, NY 14009-9604



* For Fiscal Year 01/01/2014 to 12/31/2014

* Warrant Date 12/11/2013

Bill No. Sequence No.

000546 487

Page No. 1 of 1

MAKE CHECKS PAYABLE TO:

Freedom Tax Collector 1188 Eagle Street POB 89 Sandusky, NY 14133

716-492-0961 ext 1

TO PAY IN PERSON

1188 Eagle St Mon 9:00AM-1PM Wed 1-4PM (Jan only)

Thurs 1-4PM (Jan only) & 6-9PM

Fri 9:00AM-1PM Sat 9:00AM - Noon

Hoffman Francis Hoffman Josephine 647 Bray Rd Arcade, NY 14009

SWIS S/B/L ADDRESS & LEGAL DESCRIPTION & CK DIGIT

6.004-1-2.1 044200 Address: 647 Bray Rd Town of: Freedom

School: Yorkshire/pioneer

NYS Tax & Finance School District Code:

156,300

100.00

112 - Dairy farm Roll Sect. 1

118.00

Parcel Acreage: Account No. 0268

Bank Code

Estimated State Aid:

CNTY 19,991,024

TOWN 101,000

PROPERTY TAXPAYER'S BILL OF RIGHTS

The Total Assessed Value of this property is:

The Uniform Percentage of Value used to establish assessments in your municipality was: The assessor estimates the Full Market Value of this property as of July 1, 2012 was:

156,300 If you feel your assessment is too high, you have the right to seek a reduction in the future. For further information, please talk to your assessor or go to www.cattco.org/real_property. Please note that the period for filing complaints

on the above assessment has passed.

Exemption	<u>Value</u> <u>Tax Purpose</u>	Full Value Estimate	Exemption	Value	Tax Purpose	Full Value Estimate
Ag Dist	46,883 CO/TOWN/SCH	46,883				

PROPERTY TAX Taxing Purpose	<u>ES</u>	Total Tax Levy	% Change From <u>Prior Year</u>	Taxable Assessed Value or Units	Rates per \$1000 or per Unit	Tax Amount
County Tax - 2014		974,852	6.0	109,417.00	8.311893	909.46
Medicaid		572,071	-1.1	109,417.00	4.877657	533.70
Town Tax - 2014		470,669	0.5	109,417.00	4.008312	438.58
Arcade Fire	TOTAL	51,819	8.6	156,300.00	.610259	95.38
If 65 or over, and th	nis is your prima	ry residence, you may be				
eligible for a Sr. Cit	tizen exemption.	You must apply by 3/1.				

MAY BE SUBJECT TO PAYMENT UNDER AG DIST LAW UNTIL 2017

For more information, call your assessor at 716/492-0961

Property description(s): 16/24 06 03

PENALTY SCHEDULE	Penalty/Interest	Amount	Total Due	TOTAL TAXES DIE
Due By: 01/31/2014	0.00	1,977.12	1,977.12	TOTAL TAXES DUE
02/28/2014	19.77	1,977.12	1,996.89	
03/31/2014	39.54	1,977.12	2,016.66	

\$1,977.12

Apply For Third Party Notification By: 12/15/2014

CHECK BOX [] AND RETURN ENTIRE BILL FOR RECEIPT

Bill No. 000546 2014 TOWN & COUNTY TAXES 044200 RECEIVER'S STUB 6.004-1-2.1 Freedom Town of: Pay By: 01/31/2014 **Bank Code** 0.00 1.977.12 1.977.12 School: Yorkshire/pioneer 02/28/2014 19.77 1,977.12 1,996.89 Property Address: 647 Bray Rd TOTAL TAXES DUE 03/31/2014 39.54 1,977.12 2,016.66 \$1,977.12

Hoffman Francis Hoffman Josephine 647 Bray Rd Arcade, NY 14009



* For Fiscal Year 01/01/2014 to 12/31/2014

* Warrant Date 12/11/2013

Bill No. Sequence No.

000547 488

Page No. 488

MAKE CHECKS PAYABLE TO:

Freedom Tax Collector 1188 Eagle Street POB 89 Sandusky, NY 14133

716-492-0961 ext 1

TO PAY IN PERSON
1188 Eagle St Mon 9:00AM-1PM

Wed 1-4PM (Jan only)

Thurs 1-4PM (Jan only) & 6-9PM

Fri 9:00AM-1PM Sat 9:00AM - Noon

Hoffman Kathleen A 3015 Stony Point Rd Grand Island, NY 14072

SWIS S/B/L ADDRESS & LEGAL DESCRIPTION & CK DIGIT

044200 14.002-2-13.2 Address: 229 Freedom Rd Freedom

School: Yorkshire/pioneer

NYS Tax & Finance School District Code:

210 - 1 Family Res Roll Sect. 1

74,700

100.00

74,700

Parcel Acreage: 1.18

Account No. 0739

Bank Code

Estimated State Aid:

CNTY 19,991,024

TOWN 101,000

PROPERTY TAXPAYER'S BILL OF RIGHTS

The Total Assessed Value of this property is:

The **Uniform Percentage of Value** used to establish assessments in your municipality was:

The assessor estimates the **Full Market Value** of this property **as of July 1, 2012 was:**

If you feel your assessment is too high, you have the right to seek a reduction in the future. For further information, please talk to your assessor or go to www.cattco.org/real_property. Please note that the period for filing complaints

on the above assessment has passed.

Exemption	<u>Value</u>	Tax Purpose	Full Value Estimate	Exemption	Value	Tax Purpose	Full Value Estimate
------------------	--------------	-------------	---------------------	------------------	-------	-------------	---------------------

PROPERTY TAXES Taxing Purpose		Total Tax Levy	% Change From <u>Prior Year</u>	Taxable Assessed Value or Units	Rates per \$1000 or per Unit	Tax Amount
County Tax - 2014		974,852	6.0	74,700.00	8.311893	620.90
Medicaid		572,071	-1.1	74,700.00	4.877657	364.36
Town Tax - 2014		470,669	0.5	74,700.00	4.008312	299.42
Arcade Fire	TOTAL	51,819	8.6	74,700.00	.610259	45.59
If 65 or over, and this	is your prima	ry residence, you may be				
eligible for a Sr. Citize	en exemption.	You must apply by 3/1.				
For more information,	call your asse	essor at 716/492-0961				

Property description(s): 05 06 03

PENALTY SCHEDULE	Penalty/Interest	Amount	Total Due	TOTAL TAXES DIE
Due By: 01/31/2014	0.00	1,330.27	1,330.27	TOTAL TAXES DUE
02/28/2014	13.30	1,330.27	1,343.57	
03/31/2014	26.61	1,330.27	1,356.88	

\$1,330.27

Apply For Third Party Notification By: 12/15/2014

Taxes paid by _____CA CH

CHECK BOX [] AND RETURN ENTIRE BILL FOR RECEIPT

Bill No. 2014 TOWN & COUNTY TAXES 000547 044200 14.002-2-13.2 RECEIVER'S STUB Freedom Town of: Pay By: 01/31/2014 **Bank Code** 0.00 1.330.27 1,330,27 School: Yorkshire/pioneer 02/28/2014 13.30 1,330.27 1,343.57 Property Address: 229 Freedom Rd TOTAL TAXES DUE 03/31/2014 26.61 1,330.27 1,356.88 \$1,330.27

Hoffman Kathleen A 3015 Stony Point Rd Grand Island, NY 14072



* For Fiscal Year 01/01/2014 to 12/31/2014

* Warrant Date 12/11/2013

Bill No. Sequence No.

000548 489

Page No. 1 of 1

MAKE CHECKS PAYABLE TO:

Freedom Tax Collector 1188 Eagle Street POB 89 Sandusky, NY 14133

716-492-0961 ext 1

TO PAY IN PERSON

1188 Eagle St Mon 9:00AM-1PM Wed 1-4PM (Jan only)

Thurs 1-4PM (Jan only) & 6-9PM

Fri 9:00AM-1PM Sat 9:00AM - Noon

Hoffmann Daniel P Hoffman Karen A 10488 Delevan-Elton Rd Delevan, NY 14042

SWIS S/B/L ADDRESS & LEGAL DESCRIPTION & CK DIGIT

22.002-1-1 044200

Address: 10488 Delevan-Elton Rd

Town of: Freedom

School: Yorkshire/pioneer

NYS Tax & Finance School District Code:

210 - 1 Family Res Roll Sect. 1

Parcel Dimensions: 200.00 X 180.00

Account No.

Bank Code

Estimated State Aid:

CNTY 19,991,024

TOWN 101,000

PROPERTY TAXPAYER'S BILL OF RIGHTS

The Total Assessed Value of this property is:

90,000 The Uniform Percentage of Value used to establish assessments in your municipality was: 100.00 The assessor estimates the Full Market Value of this property as of July 1, 2012 was: 90,000

If you feel your assessment is too high, you have the right to seek a reduction in the future. For further information, please talk to your assessor or go to www.cattco.org/real_property. Please note that the period for filing complaints

on the above assessment has passed.

For more information, call your assessor at 716/492-0961

Exemption	Value	Tax Purpose	Full Value Estimate	Exemption	Value	Tax Purpose	Full Value Estimate
Exchiption	v aruc	Tux Turpose	I dii value Estillate	Excliption	v aruc	Tax Turpose	Tull value Estillate

PROPERTY TAXE	<u>'S</u>		% Change From	Taxable Assessed Value or Units	Rates per \$1000	
Taxing Purpose		Total Tax Levy	Prior Year	Tunus Tabbesseu Vunue of Chins	or per Unit	Tax Amount
County Tax - 2014		974,852	6.0	90,000.00	8.311893	748.07
Medicaid		572,071	-1.1	90,000.00	4.877657	438.99
Town Tax - 2014		470,669	0.5	90,000.00	4.008312	360.75
Delevan Fire	TOTAL	9,000	0.0	90,000.00	.386094	34.75
If 65 or over, and thi	s is your prima	ry residence, you may be				
eligible for a Sr. Citi	zen exemption.	You must apply by 3/1.				

Property description(s): 26 06 04

PENALTY SCHEDULE	renaity/interest	Amount	Total Due
Due By: 01/31/2014	0.00	1,582.56	1,582.56
02/28/2014	15.83	1,582.56	1,598.39
03/31/2014	31.65	1,582.56	1,614.21

TOTAL TAXES DUE

\$1,582.56

Apply For Third Party Notification By: 12/15/2014

CHECK BOX [] AND RETURN ENTIRE BILL FOR RECEIPT

Bill No. 000548 2014 TOWN & COUNTY TAXES 044200 RECEIVER'S STUB 22.002-1-1 Town of: Freedom Pay By: 01/31/2014 **Bank Code** 0.00 1.582.56 1.582.56 School: Yorkshire/pioneer 02/28/2014 15.83 1,582.56 1,598.39 Property Address: 10488 Delevan-Elton Rd TOTAL TAXES DUE 03/31/2014 1,582.56 1,614.21 31.65 \$1,582.56

Hoffmann Daniel P Hoffman Karen A 10488 Delevan-Elton Rd Delevan, NY 14042



* For Fiscal Year 01/01/2014 to 12/31/2014

* Warrant Date 12/11/2013

Bill No. Sequence No.

000549 490

Page No.

1 of 1

MAKE CHECKS PAYABLE TO:

Freedom Tax Collector 1188 Eagle Street POB 89 Sandusky, NY 14133

716-492-0961 ext 1

TO PAY IN PERSON

1188 Eagle St Mon 9:00AM-1PM Wed 1-4PM (Jan only)

Thurs 1-4PM (Jan only) & 6-9PM

Fri 9:00AM-1PM

Sat 9:00AM - Noon

Hoffmann Daniel P Hoffmann Karen A 10448 Delevan-Elton Rd Delevan, NY 14042

SWIS S/B/L ADDRESS & LEGAL DESCRIPTION & CK DIGIT

22.002-1-3.2 044200

Address: 10480 Delevan-Elton Rd

Town of: Freedom

Yorkshire/pioneer School:

NYS Tax & Finance School District Code:

270 - Mfg housing Roll Sect. 1

Parcel Dimensions: 200.00 X 180.00

Account No.

Bank Code

Estimated State Aid:

CNTY 19,991,024

TOWN 101,000

PROPERTY TAXPAYER'S BILL OF RIGHTS

The Total Assessed Value of this property is:

For more information, call your assessor at 716/492-0961

20,400

The Uniform Percentage of Value used to establish assessments in your municipality was: 100.00 The assessor estimates the Full Market Value of this property as of July 1, 2012 was: 20,400

If you feel your assessment is too high, you have the right to seek a reduction in the future. For further information, please talk to your assessor or go to www.cattco.org/real_property. Please note that the period for filing complaints on the above assessment has passed.

Value Tax Purpose Full Value Estimate Value Exemption Exemption Tax Purpose Full Value Estimate

PROPERTY TAXE <u>Taxing Purpose</u>	E <u>S</u>	Total Tax Levy	% Change From <u>Prior Year</u>	Taxable Assessed Value or Units	Rates per \$1000 or per Unit	Tax Amount
County Tax - 2014		974,852	6.0	20,400.00	8.311893	169.56
Medicaid		572,071	-1.1	20,400.00	4.877657	99.50
Town Tax - 2014		470,669	0.5	20,400.00	4.008312	81.77
Delevan Fire	TOTAL	9,000	0.0	20,400.00	.386094	7.88
If 65 or over, and thi	is is your prima	ry residence, you may be				
eligible for a Sr. Citi	zen exemption.	You must apply by 3/1.				

Property description(s): 26 06 04

renaity/interest	Amount	1 otai Due
0.00	358.71	358.71
3.59	358.71	362.30
7.17	358.71	365.88
	3.59	0.00 358.71 3.59 358.71

TOTAL TAXES DUE

\$358.71

Apply For Third Party Notification By: 12/15/2014

CHECK BOX [] AND RETURN ENTIRE BILL FOR RECEIPT

Bill No. 2014 TOWN & COUNTY TAXES 000549 044200 22.002-1-3.2 RECEIVER'S STUB Town of: Freedom Pay By: 01/31/2014 **Bank Code** 0.00 358.71 358.71 School: Yorkshire/pioneer 02/28/2014 3.59 358.71 362.30 Property Address: 10480 Delevan-Elton Rd TOTAL TAXES DUE 03/31/2014 7.17 358.71 365.88 \$358.71

Hoffmann Daniel P Hoffmann Karen A 10448 Delevan-Elton Rd Delevan, NY 14042



* For Fiscal Year 01/01/2014 to 12/31/2014

* Warrant Date 12/11/2013

Bill No. Sequence No.

000550 491

Page No.

1 of 1

MAKE CHECKS PAYABLE TO:

Freedom Tax Collector 1188 Eagle Street POB 89 Sandusky, NY 14133

716-492-0961 ext 1

TO PAY IN PERSON

1188 Eagle St Mon 9:00AM-1PM Wed 1-4PM (Jan only)

Thurs 1-4PM (Jan only) & 6-9PM

Fri 9:00AM-1PM Sat 9:00AM - Noon

Holland Clarence G PO Box 333 Arcade, NY 14009

SWIS S/B/L ADDRESS & LEGAL DESCRIPTION & CK DIGIT

6.003-2-3 044200 Address: 11717 Rte 98 Town of: Freedom

Yorkshire/pioneer School:

NYS Tax & Finance School District Code: 210 - 1 Family Res Roll Sect. 1

126,400

100.00

126,400

Parcel Dimensions: 100.00 X 427.10

Account No.

Bank Code

Estimated State Aid:

CNTY 19,991,024

TOWN 101,000

PROPERTY TAXPAYER'S BILL OF RIGHTS

The Total Assessed Value of this property is:

The Uniform Percentage of Value used to establish assessments in your municipality was: The assessor estimates the Full Market Value of this property as of July 1, 2012 was:

If you feel your assessment is too high, you have the right to seek a reduction in the future. For further information, please talk to your assessor or go to www.cattco.org/real_property. Please note that the period for filing complaints

on the above assessment has passed.

For more information, call your assessor at 716/492-0961

Value Tax Purpose Full Value Estimate Value Exemption Exemption Tax Purpose Full Value Estimate

PROPERTY TAX Taxing Purpose	<u>ES</u>	Total Tax Levy	% Change From <u>Prior Year</u>	Taxable Assessed Value or Units	Rates per \$1000 or per Unit	Tax Amount
County Tax - 2014		974,852	6.0	126,400.00	8.311893	1,050.62
Medicaid		572,071	-1.1	126,400.00	4.877657	616.54
Town Tax - 2014		470,669	0.5	126,400.00	4.008312	506.65
Arcade Fire	TOTAL	51,819	8.6	126,400.00	.610259	77.14
If 65 or over, and the	his is your prima	ry residence, you may be				
eligible for a Sr. Ci	tizen exemption.	You must apply by 3/1.				

Property description(s): 07 06 04

renaity/interest	Amount	1 otal Due
0.00	2,250.95	2,250.95
22.51	2,250.95	2,273.46
45.02	2,250.95	2,295.97
	0.00 22.51	0.00 2,250.95 22.51 2,250.95

TOTAL TAXES DUE

\$2,250.95

Apply For Third Party Notification By: 12/15/2014

CHECK BOX [] AND RETURN ENTIRE BILL FOR RECEIPT

Bill No. 000550 2014 TOWN & COUNTY TAXES RECEIVER'S STUB 044200 6.003-2-3 Town of: Freedom Pay By: 01/31/2014 **Bank Code** 0.00 2,250,95 2,250,95 School: Yorkshire/pioneer 02/28/2014 22.51 2,250.95 2,273.46 Property Address: 11717 Rte 98 TOTAL TAXES DUE 03/31/2014 45.02 2,250.95 2,295.97 \$2,250.95

Holland Clarence G PO Box 333 Arcade, NY 14009



* For Fiscal Year 01/01/2014 to 12/31/2014

* Warrant Date 12/11/2013

Bill No. Sequence No.

000551

Page No.

492 1 of 1

MAKE CHECKS PAYABLE TO:

Freedom Tax Collector 1188 Eagle Street POB 89 Sandusky, NY 14133

716-492-0961 ext 1

TO PAY IN PERSON

1188 Eagle St Mon 9:00AM-1PM

Wed 1-4PM (Jan only)

Thurs 1-4PM (Jan only) & 6-9PM

Fri 9:00AM-1PM Sat 9:00AM - Noon

Holland Glenn D Holland Molly M PO Box 126 Arcade, NY 14009 SWIS S/B/L ADDRESS & LEGAL DESCRIPTION & CK DIGIT

6.003-2-19 044200 Address: 11678 Rte 98

Town of: Freedom

Yorkshire/pioneer School:

NYS Tax & Finance School District Code:

270 - Mfg housing Roll Sect. 1 **Parcel Dimensions:** 100.00 X 200.00

Account No.

Bank Code

CNTY 19,991,024 **Estimated State Aid:**

20,800

100.00

20,800

TOWN 101,000

PROPERTY TAXPAYER'S BILL OF RIGHTS

The Total Assessed Value of this property is:

The Uniform Percentage of Value used to establish assessments in your municipality was: The assessor estimates the Full Market Value of this property as of July 1, 2012 was:

If you feel your assessment is too high, you have the right to seek a reduction in the future. For further information, please talk to your assessor or go to www.cattco.org/real_property. Please note that the period for filing complaints

on the above assessment has passed.

Value Tax Purpose Full Value Estimate Value Exemption Exemption Tax Purpose Full Value Estimate

PROPERTY TAX Taxing Purpose		Total Tax Levy	% Change From <u>Prior Year</u>	Taxable Assessed Value or Units	Rates per \$1000 or per Unit	Tax Amount
County Tax - 2014	4	974,852	6.0	20,800.00	8.311893	172.89
Medicaid		572,071	-1.1	20,800.00	4.877657	101.46
Town Tax - 2014		470,669	0.5	20,800.00	4.008312	83.37
Arcade Fire	TOTAL	51,819	8.6	20,800.00	.610259	12.69
Light	TOTAL	2,500	0.0	20,800.00	.245637	5.11
If 65 or over, and	this is your prima	ry residence, you may be				

Property description(s): 07 06 04 Lot No 15

eligible for a Sr. Citizen exemption. You must apply by 3/1. For more information, call your assessor at 716/492-0961

PENALTY SCHEDULE	Penalty/Interest	Amount	Total Due	
Due By: 01/31/2014	0.00	375.52	375.52	
02/28/2014	3.76	375.52	379.28	
03/31/2014	7.51	375.52	383.03	

TOTAL TAXES DUE

\$375.52

Apply For Third Party Notification By: 12/15/2014

CHECK BOX [] AND RETURN ENTIRE BILL FOR RECEIPT

Bill No. 000551 2014 TOWN & COUNTY TAXES 044200 RECEIVER'S STUB 6.003-2-19 Town of: Freedom Pay By: 01/31/2014 **Bank Code** 0.00 375.52 375.52 School: Yorkshire/pioneer 02/28/2014 3.76 375.52 379.28 Property Address: 11678 Rte 98 TOTAL TAXES DUE 03/31/2014 7.51 375.52 383.03 \$375.52

Holland Glenn D Holland Molly M PO Box 126 Arcade, NY 14009



* For Fiscal Year 01/01/2014 to 12/31/2014

* Warrant Date 12/11/2013

Bill No. Sequence No.

000552

Page No.

493 1 of 1

MAKE CHECKS PAYABLE TO:

Freedom Tax Collector 1188 Eagle Street POB 89 Sandusky, NY 14133

716-492-0961 ext 1

TO PAY IN PERSON

1188 Eagle St Mon 9:00AM-1PM Wed 1-4PM (Jan only)

Thurs 1-4PM (Jan only) & 6-9PM

Fri 9:00AM-1PM Sat 9:00AM - Noon

Holland Glenn D Holland Molly M PO Box 126 Arcade, NY 14009

SWIS S/B/L ADDRESS & LEGAL DESCRIPTION & CK DIGIT

14.005-2-21 044200 Address: 11432 Rte 98 Town of: Freedom

School: Yorkshire/pioneer

NYS Tax & Finance School District Code:

90,800

100.00

90,800

210 - 1 Family Res Roll Sect. 1 **Parcel Dimensions:** 85.30 X 176.00

Account No.

Bank Code

Estimated State Aid:

CNTY 19,991,024

TOWN 101,000

PROPERTY TAXPAYER'S BILL OF RIGHTS

The Total Assessed Value of this property is:

The Uniform Percentage of Value used to establish assessments in your municipality was: The assessor estimates the Full Market Value of this property as of July 1, 2012 was:

If you feel your assessment is too high, you have the right to seek a reduction in the future. For further information, please talk to your assessor or go to www.cattco.org/real_property. Please note that the period for filing complaints on the above assessment has passed.

eligible for a Sr. Citizen exemption. You must apply by 3/1. For more information, call your assessor at 716/492-0961

Value Tax Purpose Full Value Estimate Value Exemption Exemption Tax Purpose Full Value Estimate

PROPERTY TAXES <u>Taxing Purpose</u>		Total Tax Levy	% Change From <u>Prior Year</u>	Taxable Assessed Value or Units	Rates per \$1000 or per Unit	Tax Amount
County Tax - 2014		974,852	6.0	90,800.00	8.311893	754.72
Medicaid		572,071	-1.1	90,800.00	4.877657	442.89
Town Tax - 2014		470,669	0.5	90,800.00	4.008312	363.95
Arcade Fire	ΓΟΤΑL	51,819	8.6	90,800.00	.610259	55.41
Light	ΓΟΤΑL	2,500	0.0	90,800.00	.245637	22.30
If 65 or over, and this is your primary residence, you may be						

Property description(s): 38 06 03

PENALTY SCHEDULE	Penalty/Interest	Amount	Total Due	
Due By: 01/31/2014	0.00	1,639.27	1,639.27	
02/28/2014	16.39	1,639.27	1,655.66	
03/31/2014	32.79	1,639.27	1,672.06	

TOTAL TAXES DUE

\$1,639.27

Apply For Third Party Notification By: 12/15/2014

CHECK BOX [] AND RETURN ENTIRE BILL FOR RECEIPT

Bill No. 000552 2014 TOWN & COUNTY TAXES 044200 RECEIVER'S STUB 14.005-2-21 Town of: Freedom Pay By: 01/31/2014 **Bank Code** 0.00 1,639,27 1,639,27 School: Yorkshire/pioneer 02/28/2014 16.39 1,639.27 1,655.66 Property Address: 11432 Rte 98 TOTAL TAXES DUE 03/31/2014 32.79 1,639.27 1,672.06 \$1,639.27

Holland Glenn D Holland Molly M PO Box 126 Arcade, NY 14009



* For Fiscal Year 01/01/2014 to 12/31/2014

* Warrant Date 12/11/2013

Bill No. Sequence No.

3.25

000553

494 1 of 1

Page No.

MAKE CHECKS PAYABLE TO:

Freedom Tax Collector 1188 Eagle Street POB 89

Sandusky, NY 14133 716-492-0961 ext 1

TO PAY IN PERSON

1188 Eagle St Mon 9:00AM-1PM

Wed 1-4PM (Jan only)

Thurs 1-4PM (Jan only) & 6-9PM

Fri 9:00AM-1PM Sat 9:00AM - Noon

Holland Robert Frost Mindy 1583 Green Rd Freedom, NY 14065 SWIS S/B/L ADDRESS & LEGAL DESCRIPTION & CK DIGIT

14.001-1-5.3 044200 Address: 1583 Green Rd Town of: Freedom

Yorkshire/pioneer School:

NYS Tax & Finance School District Code:

128,000

100.00

128,000

210 - 1 Family Res Roll Sect. 1

Parcel Acreage:

Account No.

Bank Code

Estimated State Aid:

CNTY 19,991,024

TOWN 101,000

PROPERTY TAXPAYER'S BILL OF RIGHTS

The Total Assessed Value of this property is:

The Uniform Percentage of Value used to establish assessments in your municipality was: The assessor estimates the Full Market Value of this property as of July 1, 2012 was:

If you feel your assessment is too high, you have the right to seek a reduction in the future. For further information, please talk to your assessor or go to www.cattco.org/real_property. Please note that the period for filing complaints

on the above assessment has passed.

For more information, call your assessor at 716/492-0961

Value Tax Purpose Full Value Estimate Value Exemption Exemption Tax Purpose Full Value Estimate

PROPERTY TAXE	E <u>S</u>		% Change From	Taxable Assessed Value or Units	Rates per \$1000	
Taxing Purpose		Total Tax Levy	Prior Year		or per Unit	Tax Amount
County Tax - 2014		974,852	6.0	128,000.00	8.311893	1,063.92
Medicaid		572,071	-1.1	128,000.00	4.877657	624.34
Town Tax - 2014		470,669	0.5	128,000.00	4.008312	513.06
Arcade Fire	TOTAL	51,819	8.6	128,000.00	.610259	78.11
If 65 or over, and this is your primary residence, you may be						
eligible for a Sr. Citizen exemption. You must apply by 3/1.						

Property description(s): 06 06 03

Penaity/Interest	<u>Amount</u>	<u> 1 otal Due</u>	n
0.00	2,279.43	2,279.43	_
22.79	2,279.43	2,302.22	
45.59	2,279.43	2,325.02	
	0.00 22.79	0.00 2,279.43 22.79 2,279.43	0.00 2,279.43 2,279.43 22.79 2,279.43 2,302.22

TOTAL TAXES DUE

\$2,279.43

Apply For Third Party Notification By: 12/15/2014

CHECK BOX [] AND RETURN ENTIRE BILL FOR RECEIPT

Bill No. 2014 TOWN & COUNTY TAXES 000553 044200 14.001-1-5.3 RECEIVER'S STUB Town of: Freedom Pay By: 01/31/2014 **Bank Code** 0.00 2,279,43 2,279,43 School: Yorkshire/pioneer 02/28/2014 22.79 2,279.43 2,302.22 Property Address: 1583 Green Rd TOTAL TAXES DUE 03/31/2014 45.59 2,279.43 2,325.02 \$2,279.43

Holland Robert Frost Mindy 1583 Green Rd Freedom, NY 14065



* For Fiscal Year 01/01/2014 to 12/31/2014

* Warrant Date 12/11/2013

Bill No. Sequence No.

000554

Page No.

495 1 of 1

MAKE CHECKS PAYABLE TO:

Freedom Tax Collector 1188 Eagle Street POB 89 Sandusky, NY 14133

716-492-0961 ext 1

TO PAY IN PERSON

1188 Eagle St Mon 9:00AM-1PM Wed 1-4PM (Jan only)

Thurs 1-4PM (Jan only) & 6-9PM

Fri 9:00AM-1PM Sat 9:00AM - Noon

Holmes Carl E

5 Freedom-Centerville Rd Freedom, NY 14065

SWIS S/B/L ADDRESS & LEGAL DESCRIPTION & CK DIGIT

14.004-1-12.1 044200

Address: 5 Freedom-Centerville Rd

Town of: Freedom

School: Yorkshire/pioneer

NYS Tax & Finance School District Code:

100,700

100.00

100,700

240 - Rural res Roll Sect. 1

51.17

Parcel Acreage:

Account No. 0271

Bank Code

CNTY 19,991,024 **Estimated State Aid:**

TOWN 101,000

PROPERTY TAXPAYER'S BILL OF RIGHTS

The Total Assessed Value of this property is:

The Uniform Percentage of Value used to establish assessments in your municipality was:

The assessor estimates the Full Market Value of this property as of July 1, 2012 was:

If you feel your assessment is too high, you have the right to seek a reduction in the future. For further information, please talk to your assessor or go to www.cattco.org/real_property. Please note that the period for filing complaints

on the above assessment has passed.

Exemption	<u>Value</u> <u>Tax Purpose</u>	Full Value Estimate	Exemption	<u>Value</u> <u>Tax Purpose</u>	Full Value Estimate
Aged C/t/s	38,770 COUNTY	38,770	Aged C/t/s	38,770 TOWN	38,770

PROPERTY TAXI	E <u>S</u>		% Change From	Taxable Assessed Value or Units	Rates per \$1000	
Taxing Purpose		Total Tax Levy	Prior Year		<u>or per Unit</u>	Tax Amount
County Tax - 2014		974,852	6.0	61,930.00	8.311893	514.76
Medicaid		572,071	-1.1	61,930.00	4.877657	302.07
Town Tax - 2014		470,669	0.5	61,930.00	4.008312	248.23
Arcade Fire	TOTAL	51,819	8.6	100,700.00	.610259	61.45
If 65 or over, and this is your primary residence, you may be						
eligible for a Sr. Citizen exemption. You must apply by 3/1.						
For more informatio	n, call your asso	essor at 716/492-0961				

Property description(s): 04 06 03

renaity/interest	Amount	10tai Due
0.00	1,126.51	1,126.51
11.27	1,126.51	1,137.78
22.53	1,126.51	1,149.04
	0.00 11.27	0.00 1,126.51 11.27 1,126.51

TOTAL TAXES DUE

\$1,126.51

000554

\$1,126.51

Apply For Third Party Notification By: 12/15/2014

CHECK BOX [] AND RETURN ENTIRE BILL FOR RECEIPT

Bill No. 2014 TOWN & COUNTY TAXES 044200 14.004-1-12.1 RECEIVER'S STUB Freedom Pay By: 01/31/2014 **Bank Code** 0.00 1.126.51 1.126.51 Yorkshire/pioneer 02/28/2014 11.27 1,126.51 1,137.78 TOTAL TAXES DUE

Property Address: 5 Freedom-Centerville Rd 03/31/2014 22.53 1,126.51 1,149.04 Holmes Carl E

5 Freedom-Centerville Rd Freedom, NY 14065

Town of:

School:



* For Fiscal Year 01/01/2014 to 12/31/2014

* Warrant Date 12/11/2013

Bill No. Sequence No.

000558

Page No.

496 1 of 1

MAKE CHECKS PAYABLE TO:

Freedom Tax Collector 1188 Eagle Street POB 89 Sandusky, NY 14133

716-492-0961 ext 1

TO PAY IN PERSON

1188 Eagle St Mon 9:00AM-1PM

Wed 1-4PM (Jan only)

Thurs 1-4PM (Jan only) & 6-9PM

Fri 9:00AM-1PM Sat 9:00AM - Noon

Hooker Glenda C 1547 War Moose Dr Delevan, NY 14042

SWIS S/B/L ADDRESS & LEGAL DESCRIPTION & CK DIGIT

22.002-3-4.13 044200

Address: Maple Grove Rd

Town of: Freedom

School: Yorkshire/pioneer

NYS Tax & Finance School District Code:

71.300

100.00

71.300

210 - 1 Family Res Roll Sect. 1 **Parcel Dimensions:**

Account No.

Estimated State Aid:

81.20 X 296.60

Bank Code

CNTY 19,991,024

TOWN 101,000

PROPERTY TAXPAYER'S BILL OF RIGHTS

The Total Assessed Value of this property is:

The Uniform Percentage of Value used to establish assessments in your municipality was:

The assessor estimates the Full Market Value of this property as of July 1, 2012 was:

If you feel your assessment is too high, you have the right to seek a reduction in the future. For further information, please talk to your assessor or go to www.cattco.org/real_property. Please note that the period for filing complaints on the above assessment has passed.

Value Tax Purpose Full Value Estimate Value Exemption Exemption Tax Purpose Full Value Estimate

PROPERTY TAXES Taxing Purpose	<u>S</u>	Total Tax Levy	% Change From <u>Prior Year</u>	Taxable Assessed Value or Units	Rates per \$1000 or per Unit	<u>Tax Amount</u>
County Tax - 2014		974,852	6.0	71,300.00	8.311893	592.64
Medicaid		572,071	-1.1	71,300.00	4.877657	347.78
Town Tax - 2014		470,669	0.5	71,300.00	4.008312	285.79
Famersville Fire	TOTAL	20,463	15.3	71,300.00	1.016363	72.47
If 65 or over, and this is your primary residence, you may be						

eligible for a Sr. Citizen exemption. You must apply by 3/1. For more information, call your assessor at 716/492-0961

Property description(s): 01/02 06 04

PENALTY SCHEDULE	Penalty/Interest	Amount	Total Due	тот
Due By: 01/31/2014	0.00	1,298.68	1,298.68	TOT
02/28/2014	12.99	1,298.68	1,311.67	
03/31/2014	25.97	1,298.68	1,324.65	

ΓAL TAXES DUE

\$1,298.68

Apply For Third Party Notification By: 12/15/2014

Freedom

Yorkshire/pioneer

Maple Grove Rd

CHECK BOX [] AND RETURN ENTIRE BILL FOR RECEIPT

2014 TOWN & COUNTY TAXES RECEIVER'S STUB

Pay By: 01/31/2014 0.00 1.298.68 1,298.68 02/28/2014 12.99 1,298.68 1,311.67 03/31/2014 25.97 1,298.68 1,324.65

TOTAL TAXES DUE

044200 22.002-3-4.13

Bill No.

Bank Code

\$1,298.68

000558

Hooker Glenda C 1547 War Moose Dr Delevan, NY 14042

Town of:

School:

Property Address:



* For Fiscal Year 01/01/2014 to 12/31/2014

* Warrant Date 12/11/2013

Bill No. Sequence No.

4.65

000559 497

ence No. 497 Page No. 1 of 1

MAKE CHECKS PAYABLE TO:

Freedom Tax Collector 1188 Eagle Street POB 89 Sandusky, NY 14133

716-492-0961 ext 1

TO PAY IN PERSON

1188 Eagle St Mon 9:00AM-1PM

Wed 1-4PM (Jan only)

Thurs 1-4PM (Jan only) & 6-9PM

Fri 9:00AM-1PM Sat 9:00AM - Noon

Hooper Linda 1757 Cheney Rd Freedom, NY 14065 SWIS S/B/L ADDRESS & LEGAL DESCRIPTION & CK DIGIT

044200 13.002-1-19

Address: 1757 Cheney Rd

Town of: Freedom

School: Yorkshire/pioneer

NYS Tax & Finance School District Code:

270 - Mfg housing **Roll Sect.** 1

45,600

100.00

45,600

Parcel Acreage: Account No. 0682

Bank Code

Estimated State Aid:

CNTY 19,991,024

TOWN 101,000

PROPERTY TAXPAYER'S BILL OF RIGHTS

The Total Assessed Value of this property is:

The Uniform Percentage of Value used to establish assessments in your municipality was:

The assessor estimates the Full Market Value of this property as of July 1, 2012 was:

If you feel your assessment is too high, you have the right to seek a reduction in the future. For further information, please talk to your assessor or go to www.cattco.org/real_property. Please note that the period for filing complaints

on the above assessment has passed.

Exemption	Value	Tax Purpose	Full Value Estimate	Exemption	Value	Tax Purpose	Full Value Estimate
Exchiption	v aruc	Tux Turpose	I dii value Estillate	Excliption	v aruc	Tax Turpose	Tull value Estillate

PROPERTY TAX Taxing Purpose	ES	Total Tax Levy	% Change From <u>Prior Year</u>	Taxable Assessed Value or Units	Rates per \$1000 or per Unit	Tax Amount	
County Tax - 2014		974,852	6.0	45,600.00	8.311893	379.02	
Medicaid		572,071	-1.1	45,600.00	4.877657	222.42	
Town Tax - 2014		470,669	0.5	45,600.00	4.008312	182.78	
Arcade Fire	TOTAL	51,819	8.6	45,600.00	.610259	27.83	
If 65 or over, and this is your primary residence, you may be							
eligible for a Sr. Citizen exemption. You must apply by 3/1.							
For more information	For more information, call your assessor at 716/492-0961						

Property description(s): 14 06 04

Penaity/Interest	Amount	<u> 1 otai Due</u>
0.00	812.05	812.05
8.12	812.05	820.17
16.24	812.05	828.29
	0.00 8.12	0.00 812.05 8.12 812.05

TOTAL TAXES DUE

\$812.05

Apply For Third Party Notification By: 12/15/2014

Taxes paid by _____CA CH

CHECK BOX [] AND RETURN ENTIRE BILL FOR RECEIPT

Bill No. 000559 2014 TOWN & COUNTY TAXES 044200 13.002-1-19 RECEIVER'S STUB Freedom Town of: Pay By: 01/31/2014 Bank Code 0.00 812.05 812.05 School: Yorkshire/pioneer 02/28/2014 8.12 812.05 820.17 Property Address: 1757 Cheney Rd TOTAL TAXES DUE 03/31/2014 828.29 16.24 812.05 \$812.05

Hooper Linda 1757 Cheney Rd Freedom, NY 14065



* For Fiscal Year 01/01/2014 to 12/31/2014

* Warrant Date 12/11/2013

Bill No. Sequence No.

9.93

Page No.

000560

1 of 1

498

MAKE CHECKS PAYABLE TO:

Freedom Tax Collector 1188 Eagle Street POB 89 Sandusky, NY 14133

716-492-0961 ext 1

TO PAY IN PERSON

1188 Eagle St Mon 9:00AM-1PM

Wed 1-4PM (Jan only)

Thurs 1-4PM (Jan only) & 6-9PM

Fri 9:00AM-1PM Sat 9:00AM - Noon

Hope Anna C Hope Damon

PROPERTY TAXPAYER'S BILL OF RIGHTS

The Total Assessed Value of this property is:

11475 Mutton Hollow Rd Arcade, NY 14009

SWIS S/B/L ADDRESS & LEGAL DESCRIPTION & CK DIGIT

14.005-1-57 044200

Address: 11475 Mutton Hollow Rd

Town of: Freedom

School: Yorkshire/pioneer

NYS Tax & Finance School District Code:

270 - Mfg housing Roll Sect. 1

Parcel Acreage: Account No.

Bank Code

Estimated State Aid:

CNTY 19,991,024 TOWN 101,000

37,700

The Uniform Percentage of Value used to establish assessments in your municipality was: 100.00 The assessor estimates the Full Market Value of this property as of July 1, 2012 was: 37,700

If you feel your assessment is too high, you have the right to seek a reduction in the future. For further information, please talk to your assessor or go to www.cattco.org/real_property. Please note that the period for filing complaints

on the above assessment has passed.

Exemption	<u>Value</u> <u>Tax Purpose</u>	Full Value Estimate	<u>Exemption</u>	<u>Value</u> <u>Tax Purpose</u>	Full Value Estimate
Aged C/t	18,850 COUNTY	18,850	Aged C/t	18,850 TOWN	18,850

PROPERTY TAXES	<u>S</u>		% Change From	Taxable Assessed Value or Units	Rates per \$1000	
Taxing Purpose		Total Tax Levy	Prior Year		or per Unit	Tax Amount
County Tax - 2014		974,852	6.0	18,850.00	8.311893	156.68
Medicaid		572,071	-1.1	18,850.00	4.877657	91.94
Town Tax - 2014		470,669	0.5	18,850.00	4.008312	75.56
Arcade Fire	TOTAL	51,819	8.6	37,700.00	.610259	23.01
If 65 or over, and this is your primary residence, you may be						
eligible for a Sr. Citizen exemption. You must apply by 3/1.						
For more information	, call your ass	essor at 716/492-0961				

Property description(s): 38 06 03

renaity/interest	Amount	Total Due
0.00	347.19	347.19
3.47	347.19	350.66
6.94	347.19	354.13
	0.00 3.47	0.00 347.19 3.47 347.19

TOTAL TAXES DUE

\$347.19

Apply For Third Party Notification By: 12/15/2014

CHECK BOX [] AND RETURN ENTIRE BILL FOR RECEIPT

Bill No. 000560 2014 TOWN & COUNTY TAXES 044200 14.005-1-57 RECEIVER'S STUB Town of: Freedom Pay By: 01/31/2014 **Bank Code** 0.00 347.19 347.19 School: Yorkshire/pioneer 02/28/2014 3.47 347.19 350.66 Property Address: 11475 Mutton Hollow Rd TOTAL TAXES DUE 03/31/2014 6.94 347.19 354.13 \$347.19

Hope Anna C Hope Damon 11475 Mutton Hollow Rd Arcade, NY 14009



* For Fiscal Year 01/01/2014 to 12/31/2014

* Warrant Date 12/11/2013

Bill No. Sequence No.

000562

Page No.

499 1 of 1

MAKE CHECKS PAYABLE TO:

Freedom Tax Collector 1188 Eagle Street POB 89 Sandusky, NY 14133

716-492-0961 ext 1

TO PAY IN PERSON

1188 Eagle St Mon 9:00AM-1PM Wed 1-4PM (Jan only)

Thurs 1-4PM (Jan only) & 6-9PM

Fri 9:00AM-1PM Sat 9:00AM - Noon

Horner Graham Hilary S 11929 Sunrise Ln Arcade, NY 14009

SWIS S/B/L ADDRESS & LEGAL DESCRIPTION & CK DIGIT

6.003-4-16.2 044200

11929 Sunrise Ln Address:

Town of: Freedom

Yorkshire/pioneer School:

NYS Tax & Finance School District Code:

108,000

100.00

210 - 1 Family Res Roll Sect. 1

Parcel Acreage: Account No.

1.75

Bank Code

Estimated State Aid:

CNTY 19,991,024

TOWN 101,000

PROPERTY TAXPAYER'S BILL OF RIGHTS

The Total Assessed Value of this property is:

The Uniform Percentage of Value used to establish assessments in your municipality was:

The assessor estimates the Full Market Value of this property as of July 1, 2012 was: 108,000 If you feel your assessment is too high, you have the right to seek a reduction in the future. For further information,

please talk to your assessor or go to www.cattco.org/real_property. Please note that the period for filing complaints on the above assessment has passed.

Value Tax Purpose Full Value Estimate Value Exemption Exemption Tax Purpose Full Value Estimate

PROPERTY TAX Taxing Purpose	<u>ES</u>	Total Tax Levy	% Change From <u>Prior Year</u>	Taxable Assessed Value or Units	Rates per \$1000 or per Unit	Tax Amount	
County Tax - 2014		974,852	6.0	108,000.00	8.311893	897.68	
Medicaid		572,071	-1.1	108,000.00	4.877657	526.79	
Town Tax - 2014		470,669	0.5	108,000.00	4.008312	432.90	
Arcade Fire	TOTAL	51,819	8.6	108,000.00	.610259	65.91	
If 65 or over, and this is your primary residence, you may be							
eligible for a Sr. Cit	eligible for a Sr. Citizen exemption. You must apply by 3/1.						

Property description(s): 32 06 03 Roger Abell Sd Lot 11

For more information, call your assessor at 716/492-0961

23.28
942.51
961.75

TOTAL TAXES DUE

\$1,923.28

Apply For Third Party Notification By: 12/15/2014

CHECK BOX [] AND RETURN ENTIRE BILL FOR RECEIPT

Bill No. 2014 TOWN & COUNTY TAXES 000562 044200 6.003-4-16.2 RECEIVER'S STUB Town of: Freedom Pay By: 01/31/2014 **Bank Code** 0.00 1.923.28 1.923.28 School: Yorkshire/pioneer 02/28/2014 19.23 1,923.28 1,942.51 Property Address: 11929 Sunrise Ln TOTAL TAXES DUE 03/31/2014 38.47 1,923.28 1,961.75 \$1,923.28

Horner Graham Hilary S 11929 Sunrise Ln Arcade, NY 14009



* For Fiscal Year 01/01/2014 to 12/31/2014

* Warrant Date 12/11/2013

Bill No. Sequence No.

1.45

000563 500

Page No.

1 of 1

MAKE CHECKS PAYABLE TO:

Freedom Tax Collector 1188 Eagle Street POB 89 Sandusky, NY 14133

716-492-0961 ext 1

TO PAY IN PERSON

1188 Eagle St Mon 9:00AM-1PM

Wed 1-4PM (Jan only)

Thurs 1-4PM (Jan only) & 6-9PM

Fri 9:00AM-1PM

Sat 9:00AM - Noon

SWIS S/B/L ADDRESS & LEGAL DESCRIPTION & CK DIGIT

22.002-3-7.2 044200 Address: 1648 Siloam Rd

Town of: Freedom

School: Yorkshire/pioneer

NYS Tax & Finance School District Code:

55,000

100.00

210 - 1 Family Res Roll Sect. 1

Parcel Acreage:

Account No.

Bank Code

Estimated State Aid:

CNTY 19,991,024

TOWN 101,000

PROPERTY TAXPAYER'S BILL OF RIGHTS

Horrigan David C

Horrigan Diane L Michael Card

Arcade, NY 14009

1765 Reed Rd

The Total Assessed Value of this property is:

For more information, call your assessor at 716/492-0961

The Uniform Percentage of Value used to establish assessments in your municipality was:

The assessor estimates the Full Market Value of this property as of July 1, 2012 was: 55,000 If you feel your assessment is too high, you have the right to seek a reduction in the future. For further information,

please talk to your assessor or go to www.cattco.org/real_property. Please note that the period for filing complaints on the above assessment has passed.

Value Tax Purpose Full Value Estimate Value Exemption Exemption Tax Purpose Full Value Estimate

PROPERTY TAXES Taxing Purpose	Total Tax Levy	% Change From <u>Prior Year</u>	Taxable Assessed Value or Units	Rates per \$1000 or per Unit	Tax Amount			
County Tax - 2014	974,852	6.0	55,000.00	8.311893	457.15			
Medicaid	572,071	-1.1	55,000.00	4.877657	268.27			
Town Tax - 2014	470,669	0.5	55,000.00	4.008312	220.46			
Famersville Fire TO	TAL 20,463	15.3	55,000.00	1.016363	55.90			
If 65 or over, and this is your primary residence, you may be								
eligible for a Sr. Citizen ex	eligible for a Sr. Citizen exemption. You must apply by 3/1.							

Property description(s): 01 06 04

renaity/interest	Amount	<u> 10tai Due</u>
0.00	1,001.78	1,001.78
10.02	1,001.78	1,011.80
20.04	1,001.78	1,021.82
	0.00 10.02	0.00 1,001.78 10.02 1,001.78

TOTAL TAXES DUE

\$1,001.78

Apply For Third Party Notification By: 12/15/2014

CHECK BOX [] AND RETURN ENTIRE BILL FOR RECEIPT

Bill No. 000563 2014 TOWN & COUNTY TAXES 044200 22.002-3-7.2 RECEIVER'S STUB Town of: Freedom Pay By: 01/31/2014 **Bank Code** 0.00 1.001.78 1.001.78 School: Yorkshire/pioneer 02/28/2014 10.02 1,001.78 1,011.80 Property Address: TOTAL TAXES DUE 1648 Siloam Rd 03/31/2014 20.04 1,001.78 1,021.82 \$1,001.78

Horrigan David C Horrigan Diane L Michael Card 1765 Reed Rd Arcade, NY 14009



* For Fiscal Year 01/01/2014 to 12/31/2014

* Warrant Date 12/11/2013

Bill No. Sequence No.

4.66

000565 502 1 of 1

Page No.

MAKE CHECKS PAYABLE TO:

Freedom Tax Collector 1188 Eagle Street POB 89 Sandusky, NY 14133

716-492-0961 ext 1

TO PAY IN PERSON

1188 Eagle St Mon 9:00AM-1PM

Wed 1-4PM (Jan only)

Thurs 1-4PM (Jan only) & 6-9PM

Fri 9:00AM-1PM Sat 9:00AM - Noon

Household Finance 636 Grand Regency Blvd Brandon, FL 33510

SWIS S/B/L ADDRESS & LEGAL DESCRIPTION & CK DIGIT

044200 22.002-3-13

Address: 2013 Delevan-Elton Rd

Town of: Freedom

School: Yorkshire/pioneer

NYS Tax & Finance School District Code:

210 - 1 Family Res Roll Sect. 1

Parcel Acreage:

Account No. 0027

Bank Code

CNTY 19,991,024

TOWN 101,000

PROPERTY TAXPAYER'S BILL OF RIGHTS

The Total Assessed Value of this property is:

133,000

Estimated State Aid:

The **Uniform Percentage of Value** used to establish assessments in your municipality was: 100.00

The assessor estimates the **Full Market Value** of this property **as of July 1, 2012 was:** 133,000

If you feel your assessment is too high, you have the right to seek a reduction in the future. For further information, please talk to your assessor or go to www.cattco.org/real_property. Please note that the period for filing complaints on the above assessment has passed.

 Exemption
 Value
 Tax Purpose
 Full Value Estimate
 Exemption
 Value
 Tax Purpose
 Full Value Estimate

 Wvet C/t
 12,000 COUNTY/TOWN
 12,000
 12,000
 12,000
 12,000
 12,000
 12,000
 12,000
 12,000
 12,000
 12,000
 12,000
 12,000
 12,000
 12,000
 12,000
 12,000
 12,000
 12,000
 12,000
 12,000
 12,000
 12,000
 12,000
 12,000
 12,000
 12,000
 12,000
 12,000
 12,000
 12,000
 12,000
 12,000
 12,000
 12,000
 12,000
 12,000
 12,000
 12,000
 12,000
 12,000
 12,000
 12,000
 12,000
 12,000
 12,000
 12,000
 12,000
 12,000
 12,000
 12,000
 12,000
 12,000
 12,000
 12,000
 12,000
 12,000
 12,000
 12,000
 12,000
 12,000
 12,000
 12,000
 12,000
 12,000
 12,000
 12,000
 12,000
 12,000
 12,000
 12,000
 12,000
 12,000

PROPERTY TAXES Taxing Purpose	Total Tax Levy	% Change From <u>Prior Year</u>	Taxable Assessed Value or Units	Rates per \$1000 or per Unit	Tax Amount	
County Tax - 2014	974,852	6.0	121,000.00	8.311893	1,005.74	
Medicaid	572,071	-1.1	121,000.00	4.877657	590.20	
Town Tax - 2014	470,669	0.5	121,000.00	4.008312	485.01	
School Relevy					1,569.33	
Delevan Fire TOTA	L 9,000	0.0	133,000.00	.386094	51.35	
If 65 or over, and this is your primary residence, you may be						

If 65 or over, and this is your primary residence, you may be eligible for a Sr. Citizen exemption. You must apply by 3/1. For more information, call your assessor at 716/492-0961 Taxes from one or more prior levies remain due and owing as of 12/10/12. For payment information contact the County Treasurers

Office at 716/701-3296 or 716/938-2290.

CONTINUED FAILURE TO PAY ALL OF THE TAXES LEVIED AGAINST THE

PROPERTY WILL RESULT IN THE LOSS OF YOUR PROPERTY.

Property description(s): 09 06 04

PENALTY SCHEDULE	Penaity/Interest	<u>Amount</u>	Total Due
Due By: 01/31/2014	0.00	3,701.63	3,701.63
02/28/2014	37.02	3,701.63	3,738.65
03/31/2014	74.03	3,701.63	3,775.66

TOTAL TAXES DUE

0.00

37.02

74.03

\$3,701.63

Apply For Third Party Notification By: 12/15/2014

Taxes paid by _____CA CH

CHECK BOX [] AND RETURN ENTIRE BILL FOR RECEIPT

2014 TOWN & COUNTY TAXES RECEIVER'S STUB

Pay By: 01/31/2014

02/28/2014

03/31/2014

3,701.63 3,701.63 3,738.65 3,701.63 3,775.66

Bill No. 000565 044200 22.002-3-13

Bank Code

TOTAL TAXES DUE \$3,701.63

** Prior Taxes Due **

2014 TOV

School: Yorkshire/pioneer
Property Address: 2013 Delevan-Elton Rd

Household Finance

Freedom

Household Finance 636 Grand Regency Blvd Brandon, FL 33510

Town of:



* For Fiscal Year 01/01/2014 to 12/31/2014

* Warrant Date 12/11/2013

Bill No. Sequence No.

000566

Page No.

503 1 of 1

MAKE CHECKS PAYABLE TO:

Freedom Tax Collector 1188 Eagle Street POB 89 Sandusky, NY 14133

716-492-0961 ext 1

TO PAY IN PERSON

1188 Eagle St Mon 9:00AM-1PM Wed 1-4PM (Jan only)

Thurs 1-4PM (Jan only) & 6-9PM

Fri 9:00AM-1PM Sat 9:00AM - Noon

Howard Danny **Howard Bonnie** 10022 Pigeon Hill Rd Delevan, NY 14042

SWIS S/B/L ADDRESS & LEGAL DESCRIPTION & CK DIGIT

22.002-2-10.2 044200

Address: 10022 Pigeon Hill Rd

Town of: Freedom

School: Yorkshire/pioneer

NYS Tax & Finance School District Code:

62,500

100.00

62,500

271 - Mfg housings Roll Sect. 1 **Parcel Dimensions:** 200.00 X 150.00

Account No.

Bank Code

Estimated State Aid:

CNTY 19,991,024

TOWN 101,000

PROPERTY TAXPAYER'S BILL OF RIGHTS

The Total Assessed Value of this property is:

For more information, call your assessor at 716/492-0961

The Uniform Percentage of Value used to establish assessments in your municipality was: The assessor estimates the Full Market Value of this property as of July 1, 2012 was:

If you feel your assessment is too high, you have the right to seek a reduction in the future. For further information,

please talk to your assessor or go to www.cattco.org/real_property. Please note that the period for filing complaints on the above assessment has passed.

Value Tax Purpose Full Value Estimate Value Exemption Exemption Tax Purpose Full Value Estimate

PROPERTY TAXE Taxing Purpose	<u> </u>	Total Tax Levy	% Change From Prior Year	Taxable Assessed Value or Units	Rates per \$1000 or per Unit	Tax Amount
1 ming 1 m pose		<u> </u>	11101 1011		or per came	- WII 121110 WIIV
County Tax - 2014		974,852	6.0	62,500.00	8.311893	519.49
Medicaid		572,071	-1.1	62,500.00	4.877657	304.85
Town Tax - 2014		470,669	0.5	62,500.00	4.008312	250.52
Delevan Fire	TOTAL	9,000	0.0	62,500.00	.386094	24.13
If 65 or over, and this is your primary residence, you may be						
eligible for a Sr. Citi	zen exemption.	You must apply by 3/1.				

Property description(s): 17 06 04

PENALTY SCHEDULE	Penaity/Interest	<u>Amount</u>	Total Due
Due By: 01/31/2014	0.00	1,098.99	1,098.99
02/28/2014	10.99	1,098.99	1,109.98
03/31/2014	21.98	1,098.99	1,120.97

TOTAL TAXES DUE

\$1,098.99

Apply For Third Party Notification By: 12/15/2014

Freedom

Yorkshire/pioneer

10022 Pigeon Hill Rd

CHECK BOX [] AND RETURN ENTIRE BILL FOR RECEIPT

2014 TOWN & COUNTY TAXES RECEIVER'S STUB

Pay By: 01/31/2014 0.00 1.098.99 02/28/2014 10.99 1,098.99 03/31/2014 21.98

1.098.99 1,109.98 1,098.99 1,120.97

Bill No. 000566 044200 22.002-2-10.2

Bank Code

TOTAL TAXES DUE

\$1,098.99

Howard Danny Howard Bonnie 10022 Pigeon Hill Rd Delevan, NY 14042

Town of:

School:

Property Address:



* For Fiscal Year 01/01/2014 to 12/31/2014

* Warrant Date 12/11/2013

Bill No. Sequence No.

000568

Page No.

504 1 of 1

MAKE CHECKS PAYABLE TO:

Freedom Tax Collector 1188 Eagle Street POB 89

716-492-0961 ext 1

Sandusky, NY 14133

TO PAY IN PERSON

1188 Eagle St Mon 9:00AM-1PM

Wed 1-4PM (Jan only)

Thurs 1-4PM (Jan only) & 6-9PM

Fri 9:00AM-1PM Sat 9:00AM - Noon

Howard Jenna Palmateer Nicholas 11640 Rte 98 Freedom, NY 14065 SWIS S/B/L ADDRESS & LEGAL DESCRIPTION & CK DIGIT

6.003-2-31.2 044200 Address: 11640 Rte 98 Town of: Freedom

Yorkshire/pioneer School:

NYS Tax & Finance School District Code:

70,900

100.00

210 - 1 Family Res Roll Sect. 1 **Parcel Dimensions:** 185.00 X 200.00

Account No. 1591

Bank Code

Estimated State Aid:

CNTY 19,991,024

TOWN 101,000

PROPERTY TAXPAYER'S BILL OF RIGHTS

The Total Assessed Value of this property is:

The Uniform Percentage of Value used to establish assessments in your municipality was:

The assessor estimates the Full Market Value of this property as of July 1, 2012 was: 70,900 If you feel your assessment is too high, you have the right to seek a reduction in the future. For further information, please talk to your assessor or go to www.cattco.org/real_property. Please note that the period for filing complaints

on the above assessment has passed.

For more information, call your assessor at 716/492-0961

Value Tax Purpose Full Value Estimate Value Exemption Exemption Tax Purpose Full Value Estimate

PROPERTY TAXI	ES		% Change From	Taxable Assessed Value or Units	Rates per \$1000	
Taxing Purpose		Total Tax Levy	Prior Year	Tunuse Tablessed Value of Chills	or per Unit	Tax Amount
County Tax - 2014		974,852	6.0	70,900.00	8.311893	589.31
Medicaid		572,071	-1.1	70,900.00	4.877657	345.83
Town Tax - 2014		470,669	0.5	70,900.00	4.008312	284.19
Arcade Fire	TOTAL	51,819	8.6	70,900.00	.610259	43.27
If 65 or over, and this is your primary residence, you may be						
eligible for a Sr. Cit	izen exemption.	You must apply by 3/1.				

Property description(s): 07 06 04

Penalty/Interest	Amount	Total Due
0.00	1,262.60	1,262.60
12.63	1,262.60	1,275.23
25.25	1,262.60	1,287.85
	0.00 12.63	0.00 1,262.60 12.63 1,262.60

TOTAL TAXES DUE

\$1,262.60

Apply For Third Party Notification By: 12/15/2014

CHECK BOX [] AND RETURN ENTIRE BILL FOR RECEIPT

Bill No. 000568 2014 TOWN & COUNTY TAXES 044200 6.003-2-31.2 RECEIVER'S STUB Town of: Freedom Pay By: 01/31/2014 **Bank Code** 0.00 1,262,60 1,262.60 School: Yorkshire/pioneer 02/28/2014 12.63 1,262.60 1,275.23 11640 Rte 98 Property Address: TOTAL TAXES DUE 03/31/2014 25.25 1,262.60 1,287.85 \$1,262.60

Howard Jenna Palmateer Nicholas 11640 Rte 98 Freedom, NY 14065



* For Fiscal Year 01/01/2014 to 12/31/2014

* Warrant Date 12/11/2013

Bill No. Sequence No.

000569 505

Page No.

1 of 1

MAKE CHECKS PAYABLE TO:

Freedom Tax Collector 1188 Eagle Street POB 89 Sandusky, NY 14133

716-492-0961 ext 1

TO PAY IN PERSON

1188 Eagle St Mon 9:00AM-1PM Wed 1-4PM (Jan only)

Thurs 1-4PM (Jan only) & 6-9PM

Fri 9:00AM-1PM Sat 9:00AM - Noon

Howbill Auto Parts PO Box 87 Elma, NY 14059

SWIS S/B/L ADDRESS & LEGAL DESCRIPTION & CK DIGIT

14.003-1-5.1 044200

Address: 11969 Sandbank Rd

Town of: Freedom

School: Yorkshire/pioneer

NYS Tax & Finance School District Code:

149,300

100.00

149,300

240 - Rural res Roll Sect. 1

53.95

Parcel Acreage: Account No. 0340

Estimated State Aid:

Bank Code

CNTY 19,991,024 TOWN 101,000

PROPERTY TAXPAYER'S BILL OF RIGHTS

The Total Assessed Value of this property is:

The Uniform Percentage of Value used to establish assessments in your municipality was:

The assessor estimates the Full Market Value of this property as of July 1, 2012 was:

If you feel your assessment is too high, you have the right to seek a reduction in the future. For further information, please talk to your assessor or go to www.cattco.org/real_property. Please note that the period for filing complaints on the above assessment has passed.

Value Tax Purpose Full Value Estimate Value Exemption Exemption Tax Purpose Full Value Estimate Ag Dist 12,020 CO/TOWN/SCH 12,020

PROPERTY TAXE	<u>S</u>		% Change From	Taxable Assessed Value or Units	Rates per \$1000	
Taxing Purpose		Total Tax Levy	Prior Year	1	or per Unit	Tax Amount
County Tax - 2014		974,852	6.0	137,280.00	8.311893	1,141.06
Medicaid		572,071	-1.1	137,280.00	4.877657	669.60
Town Tax - 2014		470,669	0.5	137,280.00	4.008312	550.26
Famersville Fire	TOTAL	20,463	15.3	149,300.00	1.016363	151.74
If 65 or over, and this is your primary residence, you may be						
eligible for a Sr. Citiz	zen exemption.	You must apply by 3/1.				

MAY BE SUBJECT TO PAYMENT UNDER AG DIST LAW UNTIL 2017

For more information, call your assessor at 716/492-0961

Property description(s): 36/37 06 03

e T(
79
91

OTAL TAXES DUE

\$2,512.66

Apply For Third Party Notification By: 12/15/2014

11969 Sandbank Rd

CHECK BOX [] AND RETURN ENTIRE BILL FOR RECEIPT

2014 TOWN & COUNTY TAXES RECEIVER'S STUB Town of: Freedom School: Yorkshire/pioneer

Pay By: 01/31/2014 02/28/2014 03/31/2014

0.00 2,512,66 25.13 2,512.66 50.25 2.512.66

2,512.66 2,537.79 2,562.91

Bill No. 000569 044200 14.003-1-5.1

Bank Code

TOTAL TAXES DUE

\$2,512.66

Howbill Auto Parts PO Box 87 Elma, NY 14059

Property Address:



* For Fiscal Year 01/01/2014 to 12/31/2014

* Warrant Date 12/11/2013

Bill No. Sequence No.

000570

Page No.

506 1 of 1

MAKE CHECKS PAYABLE TO:

Freedom Tax Collector 1188 Eagle Street POB 89 Sandusky, NY 14133

716-492-0961 ext 1

TO PAY IN PERSON

1188 Eagle St Mon 9:00AM-1PM

Wed 1-4PM (Jan only)

Thurs 1-4PM (Jan only) & 6-9PM

Fri 9:00AM-1PM Sat 9:00AM - Noon

Howbill Auto Parts 550 Pound Rd

PO Box 87 Elma, NY 14059 SWIS S/B/L ADDRESS & LEGAL DESCRIPTION & CK DIGIT

23.002-1-7 044200 Address: Osmun Rd Town of: Freedom

Yorkshire/pioneer School:

NYS Tax & Finance School District Code:

25,400

100.00

322 - Rural vac>10 Roll Sect. 1 Parcel Acreage: 15.12

Account No.

Bank Code

Estimated State Aid:

CNTY 19,991,024

TOWN 101,000

PROPERTY TAXPAYER'S BILL OF RIGHTS

The Total Assessed Value of this property is:

The Uniform Percentage of Value used to establish assessments in your municipality was:

The assessor estimates the Full Market Value of this property as of July 1, 2012 was:

25,400 If you feel your assessment is too high, you have the right to seek a reduction in the future. For further information, please talk to your assessor or go to www.cattco.org/real_property. Please note that the period for filing complaints

on the above assessment has passed.

For more information, call your assessor at 716/492-0961

Value Tax Purpose Full Value Estimate Value Exemption Exemption Tax Purpose Full Value Estimate

PROPERTY TAXES Taxing Purpose	<u>S</u>	Total Tax Levy	% Change From <u>Prior Year</u>	Taxable Assessed Value or Units	Rates per \$1000 or per Unit	Tax Amount
County Tax - 2014		974,852	6.0	25,400.00	8.311893	211.12
Medicaid		572,071	-1.1	25,400.00	4.877657	123.89
Town Tax - 2014		470,669	0.5	25,400.00	4.008312	101.81
Famersville Fire	TOTAL	20,463	15.3	25,400.00	1.016363	25.82
If 65 or over, and this is your primary residence, you may be						
eligible for a Sr. Citiz	en exemption.	You must apply by 3/1.				

Property description(s): 10 06 03

Penalty/Interest	<u>Amount</u>	<u> 1 otai Due</u>
0.00	462.64	462.64
4.63	462.64	467.27
9.25	462.64	471.89
	0.00 4.63	0.00 462.64 4.63 462.64

TOTAL TAXES DUE

\$462.64

Apply For Third Party Notification By: 12/15/2014

CHECK BOX [] AND RETURN ENTIRE BILL FOR RECEIPT

Bill No. 2014 TOWN & COUNTY TAXES 000570 044200 RECEIVER'S STUB 23.002-1-7 Town of: Freedom Pay By: 01/31/2014 **Bank Code** 0.00 462.64 462.64 School: Yorkshire/pioneer 02/28/2014 4.63 462.64 467.27 Property Address: TOTAL TAXES DUE Osmun Rd 03/31/2014 9.25 462.64 471.89 \$462.64

Howbill Auto Parts 550 Pound Rd PO Box 87 Elma, NY 14059



* For Fiscal Year 01/01/2014 to 12/31/2014

* Warrant Date 12/11/2013

Bill No. Sequence No. Page No.

000571 507

1 of 1

MAKE CHECKS PAYABLE TO:

Freedom Tax Collector 1188 Eagle Street POB 89 Sandusky, NY 14133

716-492-0961 ext 1

TO PAY IN PERSON

1188 Eagle St Mon 9:00AM-1PM Wed 1-4PM (Jan only)

Thurs 1-4PM (Jan only) & 6-9PM

Fri 9:00AM-1PM Sat 9:00AM - Noon

Howbill Auto Parts Inc 550 Pound Rd PO Box 87 Elma, NY 14059

SWIS S/B/L ADDRESS & LEGAL DESCRIPTION & CK DIGIT

23.002-1-8 044200

Address: 10268 Osmun Rd

Town of: Freedom

School: Yorkshire/pioneer

NYS Tax & Finance School District Code:

57,800

100.00

260 - Seasonal res Roll Sect. 1

Parcel Acreage: Account No.

Estimated State Aid:

17.10

Bank Code

CNTY 19,991,024

TOWN 101,000

PROPERTY TAXPAYER'S BILL OF RIGHTS

The Total Assessed Value of this property is:

The Uniform Percentage of Value used to establish assessments in your municipality was:

The assessor estimates the Full Market Value of this property as of July 1, 2012 was:

57,800 If you feel your assessment is too high, you have the right to seek a reduction in the future. For further information, please talk to your assessor or go to www.cattco.org/real_property. Please note that the period for filing complaints

on the above assessment has passed.

For more information, call your assessor at 716/492-0961

Value Tax Purpose Full Value Estimate Value Exemption Exemption Tax Purpose Full Value Estimate

PROPERTY TAXES Taxing Purpose	<u>S</u>	Total Tax Levy	% Change From <u>Prior Year</u>	Taxable Assessed Value or Units	Rates per \$1000 or per Unit	Tax Amount		
County Tax - 2014		974,852	6.0	57,800.00	8.311893	480.43		
Medicaid		572,071	-1.1	57,800.00	4.877657	281.93		
Town Tax - 2014		470,669	0.5	57,800.00	4.008312	231.68		
Famersville Fire	TOTAL	20,463	15.3	57,800.00	1.016363	58.75		
If 65 or over, and this is your primary residence, you may be								
eligible for a Sr. Citiz	eligible for a Sr. Citizen exemption. You must apply by 3/1.							

Property description(s): 10 06 03

Penaity/Interest	Amount	<u> 1 otal Due</u>
0.00	1,052.79	1,052.79
10.53	1,052.79	1,063.32
21.06	1,052.79	1,073.85
	0.00 10.53	0.00 1,052.79 10.53 1,052.79

TOTAL TAXES DUE

\$1,052.79

Apply For Third Party Notification By: 12/15/2014

CHECK BOX [] AND RETURN ENTIRE BILL FOR RECEIPT

Bill No. 2014 TOWN & COUNTY TAXES 000571 044200 RECEIVER'S STUB 23.002-1-8 Town of: Freedom Pay By: 01/31/2014 **Bank Code** 0.00 1.052.79 1.052.79 School: Yorkshire/pioneer 02/28/2014 10.53 1,052.79 1,063.32 Property Address: 10268 Osmun Rd TOTAL TAXES DUE 03/31/2014 21.06 1,052.79 1,073.85 \$1,052.79

Howbill Auto Parts Inc 550 Pound Rd PO Box 87 Elma, NY 14059



* For Fiscal Year 01/01/2014 to 12/31/2014

* Warrant Date 12/11/2013

Bill No. Sequence No.

000572 508

Page No.

1 of 1

MAKE CHECKS PAYABLE TO:

Freedom Tax Collector 1188 Eagle Street POB 89 Sandusky, NY 14133

716-492-0961 ext 1

TO PAY IN PERSON

1188 Eagle St Mon 9:00AM-1PM

Wed 1-4PM (Jan only)

Thurs 1-4PM (Jan only) & 6-9PM

Fri 9:00AM-1PM Sat 9:00AM - Noon

Howbill Auto Parts Inc 550 Pound Rd PO Box 87 Elma, NY 14059

SWIS S/B/L ADDRESS & LEGAL DESCRIPTION & CK DIGIT

044200 23.002-1-10 Address: Osmun Rd Town of: Freedom

Yorkshire/pioneer School:

NYS Tax & Finance School District Code:

27,000

100.00

27,000

322 - Rural vac>10 Roll Sect. 1 Parcel Acreage: 17.39

Account No.

Estimated State Aid:

Bank Code

CNTY 19,991,024

TOWN 101,000

PROPERTY TAXPAYER'S BILL OF RIGHTS

The Total Assessed Value of this property is:

The Uniform Percentage of Value used to establish assessments in your municipality was:

The assessor estimates the Full Market Value of this property as of July 1, 2012 was:

If you feel your assessment is too high, you have the right to seek a reduction in the future. For further information, please talk to your assessor or go to www.cattco.org/real_property. Please note that the period for filing complaints on the above assessment has passed.

Value Tax Purpose Full Value Estimate Value Exemption Exemption Tax Purpose Full Value Estimate

PROPERTY TAXES		% Change From	Taxable Assessed Value or Units	Rates per \$1000	
Taxing Purpose	Total Tax Levy	Prior Year	Tunus Tabbesseu Vunue of Chins	or per Unit	Tax Amount
County Tax - 2014	974,852	6.0	27,000.00	8.311893	224.42
Medicaid	572,071	-1.1	27,000.00	4.877657	131.70
Town Tax - 2014	470,669	0.5	27,000.00	4.008312	108.22
Famersville Fire TOTAL	20,463	15.3	27,000.00	1.016363	27.44
If 65 or over, and this is your primary residence, you may be					
eligible for a Sr. Citizen exemption. You must apply by 3/1.					
For more information, call your asse	essor at 716/492-0961				

Property description(s): 10 06 03

PENALTY SCHEDULE	Penaity/Interest	<u>Amount</u>	Total Due
Due By: 01/31/2014	0.00	491.78	491.78
02/28/2014	4.92	491.78	496.70
03/31/2014	9.84	491.78	501.62

TOTAL TAXES DUE

\$491.78

Apply For Third Party Notification By: 12/15/2014

CHECK BOX [] AND RETURN ENTIRE BILL FOR RECEIPT

Bill No. 2014 TOWN & COUNTY TAXES 000572 044200 RECEIVER'S STUB 23.002-1-10 Town of: Freedom Pay By: 01/31/2014 **Bank Code** 0.00 491.78 491.78 School: Yorkshire/pioneer 02/28/2014 4.92 491.78 496.70 Property Address: TOTAL TAXES DUE Osmun Rd 03/31/2014 9.84 491.78 501.62 \$491.78

Howbill Auto Parts Inc 550 Pound Rd PO Box 87 Elma, NY 14059



* For Fiscal Year 01/01/2014 to 12/31/2014

* Warrant Date 12/11/2013

Bill No. Sequence No.

000573

Page No.

509 1 of 1

MAKE CHECKS PAYABLE TO:

Freedom Tax Collector 1188 Eagle Street POB 89 Sandusky, NY 14133

716-492-0961 ext 1

TO PAY IN PERSON 1188 Eagle St Mon 9:00AM-1PM

Wed 1-4PM (Jan only)

Thurs 1-4PM (Jan only) & 6-9PM

Fri 9:00AM-1PM Sat 9:00AM - Noon

Howbill Auto Parts, Inc. 550 Pound Rd

Yorkshire/pioneer School:

044200

Address:

Town of:

NYS Tax & Finance School District Code:

SWIS S/B/L ADDRESS & LEGAL DESCRIPTION & CK DIGIT

322 - Rural vac>10

23.002-1-9

Freedom

Osmun Rd

Roll Sect. 1

Parcel Acreage:

Account No.

17.29

Bank Code

Estimated State Aid: TOWN 101,000

CNTY 19,991,024

PROPERTY TAXPAYER'S BILL OF RIGHTS

Elma, NY 14059

The Total Assessed Value of this property is:

26,900

The Uniform Percentage of Value used to establish assessments in your municipality was: 100.00 The assessor estimates the Full Market Value of this property as of July 1, 2012 was: 26,900

If you feel your assessment is too high, you have the right to seek a reduction in the future. For further information, please talk to your assessor or go to www.cattco.org/real_property. Please note that the period for filing complaints on the above assessment has passed.

For more information, call your assessor at 716/492-0961

Value Tax Purpose Full Value Estimate Value Exemption Exemption Tax Purpose Full Value Estimate

PROPERTY TAXES <u>Taxing Purpose</u>	Total Tax Levy	% Change From <u>Prior Year</u>	Taxable Assessed Value or Units	Rates per \$1000 or per Unit	Tax Amount
County Tax - 2014	974,852	6.0	26,900.00	8.311893	223.59
Medicaid	572,071	-1.1	26,900.00	4.877657	131.21
Town Tax - 2014	470,669	0.5	26,900.00	4.008312	107.82
Famersville Fire TOTAL	20,463	15.3	26,900.00	1.016363	27.34
If 65 or over, and this is your primar	y residence, you may be				
eligible for a Sr. Citizen exemption.	You must apply by 3/1.				

Property description(s): 10 06 03

PENALTY SCHEDULE	Penalty/Interest	Amount	Total Due	
Due By: 01/31/2014	0.00	489.96	489.96	
02/28/2014	4.90	489.96	494.86	
03/31/2014	9.80	489.96	499.76	

TOTAL TAXES DUE

\$489.96

Apply For Third Party Notification By: 12/15/2014

CHECK BOX [] AND RETURN ENTIRE BILL FOR RECEIPT

Bill No. 2014 TOWN & COUNTY TAXES 000573 044200 RECEIVER'S STUB 23.002-1-9 Town of: Freedom Pay By: 01/31/2014 **Bank Code** 0.00 489.96 489.96 School: Yorkshire/pioneer 02/28/2014 4.90 489.96 494.86 Property Address: TOTAL TAXES DUE Osmun Rd 489.96 499.76 03/31/2014 9.80 \$489.96

Howbill Auto Parts, Inc.

550 Pound Rd Elma, NY 14059



* For Fiscal Year 01/01/2014 to 12/31/2014

* Warrant Date 12/11/2013

Bill No. Sequence No.

000574 510

Page No.

1 of 1

MAKE CHECKS PAYABLE TO:

Freedom Tax Collector 1188 Eagle Street POB 89 Sandusky, NY 14133

716-492-0961 ext 1

TO PAY IN PERSON

1188 Eagle St Mon 9:00AM-1PM Wed 1-4PM (Jan only)

Thurs 1-4PM (Jan only) & 6-9PM

Fri 9:00AM-1PM Sat 9:00AM - Noon

Howe Donald G Sr Howe Sherry L

11201 Marble Springs Rd Delevan, NY 14042

SWIS S/B/L ADDRESS & LEGAL DESCRIPTION & CK DIGIT

13.002-1-24.6 044200

Address: 11201 Marble Springs Rd

Town of: Freedom

School: Yorkshire/pioneer

NYS Tax & Finance School District Code:

220 - 2 Family Res Roll Sect. 1

6.40

Parcel Acreage:

Account No.

Bank Code

CNTY 19,991,024 **Estimated State Aid:**

154,100

TOWN 101,000

PROPERTY TAXPAYER'S BILL OF RIGHTS

The Total Assessed Value of this property is:

For more information, call your assessor at 716/492-0961

The Uniform Percentage of Value used to establish assessments in your municipality was: 100.00 The assessor estimates the Full Market Value of this property as of July 1, 2012 was: 154,100

If you feel your assessment is too high, you have the right to seek a reduction in the future. For further information, please talk to your assessor or go to www.cattco.org/real_property. Please note that the period for filing complaints on the above assessment has passed.

Value Tax Purpose Full Value Estimate Value Exemption Exemption Tax Purpose Full Value Estimate

PROPERTY TAX Taxing Purpose	<u>ES</u>	Total Tax Levy	% Change From <u>Prior Year</u>	Taxable Assessed Value or Units	Rates per \$1000 or per Unit	Tax Amount
County Tax - 2014		974,852	6.0	154,100.00	8.311893	1,280.86
Medicaid		572,071	-1.1	154,100.00	4.877657	751.65
Town Tax - 2014		470,669	0.5	154,100.00	4.008312	617.68
Delevan Fire	TOTAL	9,000	0.0	154,100.00	.386094	59.50
If 65 or over, and th	is is your prima	ry residence, you may be				
eligible for a Sr. Cit	izen exemption.	You must apply by 3/1.				

Property description(s): 29 06 04

Penaity/Interest	Amount	<u> 1 otai Due</u>
0.00	2,709.69	2,709.69
27.10	2,709.69	2,736.79
54.19	2,709.69	2,763.88
	0.00 27.10	0.00 2,709.69 27.10 2,709.69

TOTAL TAXES DUE

\$2,709.69

Apply For Third Party Notification By: 12/15/2014

CHECK BOX [] AND RETURN ENTIRE BILL FOR RECEIPT

Bill No. 000574 2014 TOWN & COUNTY TAXES 044200 13.002-1-24.6 RECEIVER'S STUB Freedom Town of: Pay By: 01/31/2014 **Bank Code** 0.00 2,709.69 2,709.69 School: Yorkshire/pioneer 02/28/2014 27.10 2,709.69 2,736.79 Property Address: TOTAL TAXES DUE 11201 Marble Springs Rd 03/31/2014 54.19 2,709.69 2,763.88 \$2,709.69

Howe Donald G Sr Howe Sherry L 11201 Marble Springs Rd Delevan, NY 14042



* For Fiscal Year 01/01/2014 to 12/31/2014

* Warrant Date 12/11/2013

Bill No. Sequence No.

000575 511

Page No. 1 of 1

MAKE CHECKS PAYABLE TO:

Freedom Tax Collector 1188 Eagle Street POB 89 Sandusky, NY 14133

716-492-0961 ext 1

Cvet C/t

TO PAY IN PERSON

1188 Eagle St Mon 9:00AM-1PM Wed 1-4PM (Jan only)

Thurs 1-4PM (Jan only) & 6-9PM

Fri 9:00AM-1PM Sat 9:00AM - Noon

Howe Douglas 293 Bray Rd Arcade, NY 14009

SWIS S/B/L ADDRESS & LEGAL DESCRIPTION & CK DIGIT

6.004-1-4.6 044200 Address: 293 Bray Rd Town of: Freedom

School: Yorkshire/pioneer

NYS Tax & Finance School District Code:

48,600

100.00

48,600

270 - Mfg housing Roll Sect. 1 1.90

Parcel Acreage: Account No.

Bank Code

Estimated State Aid:

CNTY 19,991,024

TOWN 101,000

PROPERTY TAXPAYER'S BILL OF RIGHTS

The Total Assessed Value of this property is:

For more information, call your assessor at 716/492-0961

The Uniform Percentage of Value used to establish assessments in your municipality was: The assessor estimates the Full Market Value of this property as of July 1, 2012 was:

12,150 COUNTY/TOWN

If you feel your assessment is too high, you have the right to seek a reduction in the future. For further information, please talk to your assessor or go to www.cattco.org/real_property. Please note that the period for filing complaints

12,150

on the above assessment has passed. Value Tax Purpose Full Value Estimate Value Exemption Exemption Tax Purpose Full Value Estimate

PROPERTY TAXE Taxing Purpose	<u>ES</u>	<u>Total Tax Levy</u>	% Change From <u>Prior Year</u>	Taxable Assessed Value or Units	Rates per \$1000 or per Unit	Tax Amount
County Tax - 2014		974,852	6.0	36,450.00	8.311893	302.97
Medicaid		572,071	-1.1	36,450.00	4.877657	177.79
Town Tax - 2014		470,669	0.5	36,450.00	4.008312	146.10
Arcade Fire	TOTAL	51,819	8.6	48,600.00	.610259	29.66
If 65 or over, and this is your primary residence, you may be						
eligible for a Sr. Citi	zen exemption.	You must apply by 3/1.				

Property description(s): 16 06 03

renaity/interest	Amount	1 otal Due	,
0.00	656.52	656.52	
6.57	656.52	663.09	
13.13	656.52	669.65	
	0.00 6.57	0.00 656.52 6.57 656.52	6.57 656.52 663.09

TOTAL TAXES DUE

\$656.52

Apply For Third Party Notification By: 12/15/2014

CHECK BOX [] AND RETURN ENTIRE BILL FOR RECEIPT

Bill No. 000575 2014 TOWN & COUNTY TAXES 044200 RECEIVER'S STUB 6.004-1-4.6 Freedom Town of: Pay By: 01/31/2014 **Bank Code** 0.00 656.52 656.52 School: Yorkshire/pioneer 02/28/2014 6.57 656.52 663.09 Property Address: 293 Bray Rd TOTAL TAXES DUE 03/31/2014 656.52 669.65 13.13 \$656.52

Howe Douglas 293 Bray Rd Arcade, NY 14009



* For Fiscal Year 01/01/2014 to 12/31/2014

* Warrant Date 12/11/2013

Bill No. Sequence No.

000576

512 1 of 1

Page No.

MAKE CHECKS PAYABLE TO:

Freedom Tax Collector 1188 Eagle Street POB 89 Sandusky, NY 14133

716-492-0961 ext 1

TO PAY IN PERSON

1188 Eagle St Mon 9:00AM-1PM Wed 1-4PM (Jan only)

Thurs 1-4PM (Jan only) & 6-9PM

Fri 9:00AM-1PM

Sat 9:00AM - Noon

Howlett Fav Farrell Diane 383 W Main St Arcade, NY 14009

SWIS S/B/L ADDRESS & LEGAL DESCRIPTION & CK DIGIT

044200 14.019-1-1

Address: 10678 Crystal Lake Rd

Town of: Freedom

School: Yorkshire/pioneer

NYS Tax & Finance School District Code:

78,400

260 - Seasonal res Roll Sect. 1

Parcel Dimensions: 83.00 X 98.00

Account No.

Bank Code

Estimated State Aid:

CNTY 19,991,024

TOWN 101,000

PROPERTY TAXPAYER'S BILL OF RIGHTS

The Total Assessed Value of this property is:

For more information, call your assessor at 716/492-0961

The Uniform Percentage of Value used to establish assessments in your municipality was:

100.00 The assessor estimates the Full Market Value of this property as of July 1, 2012 was: 78,400

If you feel your assessment is too high, you have the right to seek a reduction in the future. For further information, please talk to your assessor or go to www.cattco.org/real_property. Please note that the period for filing complaints on the above assessment has passed.

Value Tax Purpose Full Value Estimate Value Exemption Exemption Tax Purpose Full Value Estimate

PROPERTY TAXES Taxing Purpose	Tot	al Tax Levy	% Change From <u>Prior Year</u>	Taxable Assessed Value or Units	Rates per \$1000 or per Unit	Tax Amount
County Tax - 2014		974,852	6.0	78,400.00	8.311893	651.65
Medicaid		572,071	-1.1	78,400.00	4.877657	382.41
Town Tax - 2014		470,669	0.5	78,400.00	4.008312	314.25
Famersville Fire TC	TAL	20,463	15.3	78,400.00	1.016363	79.68
If 65 or over, and this is your primary residence, you may be						
eligible for a Sr. Citizen exemption. You must apply by 3/1.						

Property description(s): 19 06 03

PENALTY SCHEDULE	Penaity/Interest	<u>Amount</u>	Total Due
Due By: 01/31/2014	0.00	1,427.99	1,427.99
02/28/2014	14.28	1,427.99	1,442.27
03/31/2014	28.56	1,427.99	1,456.55

TOTAL TAXES DUE

\$1,427.99

Apply For Third Party Notification By: 12/15/2014

CHECK BOX [] AND RETURN ENTIRE BILL FOR RECEIPT

Bill No. 2014 TOWN & COUNTY TAXES 000576 044200 RECEIVER'S STUB 14.019-1-1 Freedom Town of: Pay By: 01/31/2014 **Bank Code** 0.00 1,427,99 1,427.99 School: Yorkshire/pioneer 02/28/2014 14.28 1,427.99 1,442.27 Property Address: TOTAL TAXES DUE 10678 Crystal Lake Rd 03/31/2014 28.56 1,427.99 1,456.55 \$1,427.99

Howlett Fay Farrell Diane 383 W Main St Arcade, NY 14009



* For Fiscal Year 01/01/2014 to 12/31/2014

* Warrant Date 12/11/2013

Bill No. Sequence No.

000578

Page No.

513 1 of 1

MAKE CHECKS PAYABLE TO:

Freedom Tax Collector 1188 Eagle Street POB 89 Sandusky, NY 14133

716-492-0961 ext 1

TO PAY IN PERSON

1188 Eagle St Mon 9:00AM-1PM

Wed 1-4PM (Jan only)

Thurs 1-4PM (Jan only) & 6-9PM

Fri 9:00AM-1PM Sat 9:00AM - Noon

Yorkshire/pioneer School:

6.003-1-14

Freedom

11798 Rte 98

NYS Tax & Finance School District Code:

210 - 1 Family Res Roll Sect. 1

SWIS S/B/L ADDRESS & LEGAL DESCRIPTION & CK DIGIT

Parcel Dimensions: 132.00 X 285.00

Account No.

Bank Code

044200

Address:

Town of:

Estimated State Aid:

CNTY 19,991,024

TOWN 101,000

PROPERTY TAXPAYER'S BILL OF RIGHTS

Hubbard Robert W

Freedom, NY 14065-9788

Hubbard Lorane 11798 Rte 98

The Total Assessed Value of this property is:

The Uniform Percentage of Value used to establish assessments in your municipality was:

100.00 The assessor estimates the Full Market Value of this property as of July 1, 2012 was: 108,600

If you feel your assessment is too high, you have the right to seek a reduction in the future. For further information, please talk to your assessor or go to www.cattco.org/real_property. Please note that the period for filing complaints

on the above assessment has passed.

For more information, call your assessor at 716/492-0961

Value Tax Purpose Full Value Estimate Exemption 12,000 COUNTY/TOWN Wvet C/t 12,000

Value Exemption Tax Purpose Full Value Estimate

108,600

PROPERTY TAX Taxing Purpose	<u>XES</u>	Total Tax Levy	% Change From <u>Prior Year</u>	Taxable Assessed Value or Units	Rates per \$1000 or per Unit	Tax Amount
County Tax - 2014	1	974,852	6.0	96,600.00	8.311893	802.93
Medicaid		572,071	-1.1	96,600.00	4.877657	471.18
Town Tax - 2014		470,669	0.5	96,600.00	4.008312	387.20
Arcade Fire	TOTAL	51,819	8.6	108,600.00	.610259	66.27
If 65 or over, and	this is your prima	ry residence, you may be				
eligible for a Sr. C	itizen exemption.	You must apply by 3/1.				

Property description(s): 07 06 04

Penalty/Interest	<u>Amount</u>	Total Due
0.00	1,727.58	1,727.58
17.28	1,727.58	1,744.86
34.55	1,727.58	1,762.13
	0.00 17.28	0.00 1,727.58 17.28 1,727.58

TOTAL TAXES DUE

\$1,727.58

Apply For Third Party Notification By: 12/15/2014

CHECK BOX [] AND RETURN ENTIRE BILL FOR RECEIPT

Bill No. 2014 TOWN & COUNTY TAXES 000578 044200 RECEIVER'S STUB 6.003-1-14 Town of: Freedom Pay By: 01/31/2014 **Bank Code** 0.00 1,727.58 1.727.58 School: Yorkshire/pioneer 02/28/2014 17.28 1,727.58 1,744.86 11798 Rte 98 Property Address: TOTAL TAXES DUE 03/31/2014 34.55 1,727.58 1,762.13 \$1,727.58

Hubbard Robert W Hubbard Lorane 11798 Rte 98 Freedom, NY 14065-9788



* For Fiscal Year 01/01/2014 to 12/31/2014

* Warrant Date 12/11/2013

Bill No. Sequence No.

000579

Page No.

514 1 of 1

MAKE CHECKS PAYABLE TO:

Freedom Tax Collector 1188 Eagle Street POB 89 Sandusky, NY 14133

716-492-0961 ext 1

TO PAY IN PERSON

1188 Eagle St Mon 9:00AM-1PM

Wed 1-4PM (Jan only)

Thurs 1-4PM (Jan only) & 6-9PM

Fri 9:00AM-1PM Sat 9:00AM - Noon

Hudzinski Mark PO Box 371

Yorkshire, NY 14173

SWIS S/B/L ADDRESS & LEGAL DESCRIPTION & CK DIGIT

23.002-1-3.4 044200

Address: 10450 Osmun Rd

Town of: Freedom

Yorkshire/pioneer School:

NYS Tax & Finance School District Code:

26,000

100.00

270 - Mfg housing Roll Sect. 1

Parcel Acreage:

Account No.

Bank Code

CNTY 19,991,024 **Estimated State Aid:**

2.35

TOWN 101,000

PROPERTY TAXPAYER'S BILL OF RIGHTS

The Total Assessed Value of this property is:

The Uniform Percentage of Value used to establish assessments in your municipality was:

The assessor estimates the Full Market Value of this property as of July 1, 2012 was:

26,000 If you feel your assessment is too high, you have the right to seek a reduction in the future. For further information, please talk to your assessor or go to www.cattco.org/real_property. Please note that the period for filing complaints

on the above assessment has passed.

For more information, call your assessor at 716/492-0961

Value Tax Purpose Full Value Estimate Value Exemption Exemption Tax Purpose Full Value Estimate

PROPERTY TAXE Taxing Purpose	<u>S</u>	Total Tax Levy	% Change From Prior Year	Taxable Assessed Value or Units	Rates per \$1000 or per Unit	Tax Amount	
Tuning Tun pose		10001 1001 1101,	21101 1041		or per cine		
County Tax - 2014		974,852	6.0	26,000.00	8.311893	216.11	
Medicaid		572,071	-1.1	26,000.00	4.877657	126.82	
Town Tax - 2014		470,669	0.5	26,000.00	4.008312	104.22	
Famersville Fire	TOTAL	20,463	15.3	26,000.00	1.016363	26.43	
If 65 or over, and this is your primary residence, you may be							
eligible for a Sr. Citizen exemption. You must apply by 3/1.							

Property description(s): 10 06 03

Penalty/Interest	<u>Amount</u>	Total Due
0.00	473.58	473.58
4.74	473.58	478.32
9.47	473.58	483.05
	0.00 4.74	0.00 473.58 4.74 473.58

TOTAL TAXES DUE

\$473.58

Apply For Third Party Notification By: 12/15/2014

CHECK BOX [] AND RETURN ENTIRE BILL FOR RECEIPT

Bill No. 2014 TOWN & COUNTY TAXES 000579 044200 23.002-1-3.4 RECEIVER'S STUB Town of: Freedom Pay By: 01/31/2014 **Bank Code** 0.00 473.58 473.58 School: Yorkshire/pioneer 02/28/2014 4.74 473.58 478.32 Property Address: 10450 Osmun Rd TOTAL TAXES DUE 03/31/2014 9.47 473.58 483.05 \$473.58

Hudzinski Mark PO Box 371 Yorkshire, NY 14173



* For Fiscal Year 01/01/2014 to 12/31/2014

* Warrant Date 12/11/2013

Bill No. Sequence No.

000580

Page No.

515 1 of 1

MAKE CHECKS PAYABLE TO:

Freedom Tax Collector 1188 Eagle Street POB 89 Sandusky, NY 14133

716-492-0961 ext 1

TO PAY IN PERSON

1188 Eagle St Mon 9:00AM-1PM

Wed 1-4PM (Jan only)

Thurs 1-4PM (Jan only) & 6-9PM

Fri 9:00AM-1PM Sat 9:00AM - Noon

Hughes Gerald Hughes Joan 951 Hughes Rd Arcade, NY 14009 SWIS S/B/L ADDRESS & LEGAL DESCRIPTION & CK DIGIT

044200 14.001-2-12.7

Address: Hughes Rd Town of: Freedom

School: Yorkshire/pioneer

NYS Tax & Finance School District Code:

314 - Rural vac<10 Roll Sect. 1

5.75

Parcel Acreage:

Account No.

Bank Code

CNTY 19,991,024 **Estimated State Aid:**

16,100

100.00

16,100

TOWN 101,000

PROPERTY TAXPAYER'S BILL OF RIGHTS

The Total Assessed Value of this property is:

The Uniform Percentage of Value used to establish assessments in your municipality was: The assessor estimates the Full Market Value of this property as of July 1, 2012 was:

If you feel your assessment is too high, you have the right to seek a reduction in the future. For further information, please talk to your assessor or go to www.cattco.org/real_property. Please note that the period for filing complaints

on the above assessment has passed.

For more information, call your assessor at 716/492-0961

Value Tax Purpose Full Value Estimate Value Exemption Exemption Tax Purpose Full Value Estimate

PROPERTY TAX	ŒS.		% Change From	Taxable Assessed Value or Units	Rates per \$1000		
Taxing Purpose		Total Tax Levy	Prior Year		or per Unit	Tax Amount	
County Tax - 2014		974,852	6.0	16,100.00	8.311893	133.82	
Medicaid		572,071	-1.1	16,100.00	4.877657	78.53	
Town Tax - 2014		470,669	0.5	16,100.00	4.008312	64.53	
Arcade Fire	TOTAL	51,819	8.6	16,100.00	.610259	9.83	
If 65 or over, and this is your primary residence, you may be							
eligible for a Sr. Citizen exemption. You must apply by 3/1.							

PENALTY SCHEDULE	Penalty/Interest	Amount	Total Due	TOTAL TAXES DUE
Due By: 01/31/2014	0.00	286.71	286.71	TOTAL TAXES DUE
02/28/2014	2.87	286.71	289.58	
03/31/2014	5 73	286.71	292.44	

\$286.71

000580

Apply For Third Party Notification By: 12/15/2014

Yorkshire/pioneer

Hughes Rd

CHECK BOX [] AND RETURN ENTIRE BILL FOR RECEIPT

2014 TOWN & COUNTY TAXES RECEIVER'S STUB Freedom

Pay By: 01/31/2014 0.00 286.71 286.71 02/28/2014 2.87 286.71 289.58 03/31/2014 5.73 286.71 292.44

TOTAL TAXES DUE \$286.71

044200 14.001-2-12.7

Bill No.

Bank Code

Hughes Gerald Hughes Joan 951 Hughes Rd Arcade, NY 14009

Town of:

School:



* For Fiscal Year 01/01/2014 to 12/31/2014

* Warrant Date 12/11/2013

Bill No. Sequence No.

32.80

000581

Page No.

516 1 of 1

MAKE CHECKS PAYABLE TO:

Freedom Tax Collector 1188 Eagle Street POB 89 Sandusky, NY 14133

716-492-0961 ext 1

TO PAY IN PERSON

1188 Eagle St Mon 9:00AM-1PM Wed 1-4PM (Jan only)

Thurs 1-4PM (Jan only) & 6-9PM

Fri 9:00AM-1PM Sat 9:00AM - Noon

Hughes Gerald D Hughes Joan A 951 Hughes Rd Arcade, NY 14009 SWIS S/B/L ADDRESS & LEGAL DESCRIPTION & CK DIGIT

14.001-2-12.1 044200 Address: 951 Hughes Rd Town of: Freedom

School: Yorkshire/pioneer

NYS Tax & Finance School District Code:

113 - Cattle farm Roll Sect. 1

Parcel Acreage: 0284

Account No.

Bank Code

CNTY 19,991,024 **Estimated State Aid:** 146,200

TOWN 101,000

PROPERTY TAXPAYER'S BILL OF RIGHTS

The Total Assessed Value of this property is:

The Uniform Percentage of Value used to establish assessments in your municipality was: 100.00 The assessor estimates the Full Market Value of this property as of July 1, 2012 was: 146,200

If you feel your assessment is too high, you have the right to seek a reduction in the future. For further information, please talk to your assessor or go to www.cattco.org/real_property. Please note that the period for filing complaints on the above assessment has passed.

For more information, call your assessor at 716/492-0961

Value Tax Purpose Full Value Estimate Value Exemption Exemption Tax Purpose Full Value Estimate

PROPERTY TAXE Taxing Purpose	<u> </u>	Total Tax Levy	% Change From <u>Prior Year</u>	Taxable Assessed Value or Units	Rates per \$1000 or per Unit	Tax Amount	
County Tax - 2014		974,852	6.0	146,200.00	8.311893	1,215.20	
Medicaid		572,071	-1.1	146,200.00	4.877657	713.11	
Town Tax - 2014		470,669	0.5	146,200.00	4.008312	586.02	
Arcade Fire	TOTAL	51,819	8.6	146,200.00	.610259	89.22	
If 65 or over, and this is your primary residence, you may be							
eligible for a Sr. Citizen exemption. You must apply by 3/1.							

Property description(s): 30 06 03

Penaity/Interest	<u>Amount</u>	<u> 1 otai Due</u>
0.00	2,603.55	2,603.55
26.04	2,603.55	2,629.59
52.07	2,603.55	2,655.62
	0.00 26.04	0.00 2,603.55 26.04 2,603.55

TOTAL TAXES DUE

\$2,603.55

Apply For Third Party Notification By: 12/15/2014

CHECK BOX [] AND RETURN ENTIRE BILL FOR RECEIPT

Bill No. 2014 TOWN & COUNTY TAXES 000581 044200 14.001-2-12.1 RECEIVER'S STUB Town of: Freedom Pay By: 01/31/2014 **Bank Code** 0.00 2,603.55 2,603.55 School: Yorkshire/pioneer 02/28/2014 26.04 2,603.55 2,629.59 Property Address: 951 Hughes Rd TOTAL TAXES DUE 03/31/2014 52.07 2,603.55 2,655.62 \$2,603.55

Hughes Gerald D Hughes Joan A 951 Hughes Rd Arcade, NY 14009



* For Fiscal Year 01/01/2014 to 12/31/2014

* Warrant Date 12/11/2013

Bill No. Sequence No.

000582

517

Page No. 1 of 1

MAKE CHECKS PAYABLE TO:

Freedom Tax Collector 1188 Eagle Street POB 89 Sandusky, NY 14133

716-492-0961 ext 1

TO PAY IN PERSON

1188 Eagle St Mon 9:00AM-1PM

Wed 1-4PM (Jan only)

Thurs 1-4PM (Jan only) & 6-9PM

Fri 9:00AM-1PM Sat 9:00AM - Noon

Hughes Gerald D Hughes Joan A 951 Hughes Rd

Arcade, NY 14009

SWIS S/B/L ADDRESS & LEGAL DESCRIPTION & CK DIGIT

14.001-2-12.5 044200

Address: Eagle St (Off) Town of: Freedom

School: Yorkshire/pioneer

NYS Tax & Finance School District Code:

314 - Rural vac<10 Roll Sect. 1 **Parcel Dimensions:** 33.00 X 330.00

Account No.

Bank Code

CNTY 19,991,024 **Estimated State Aid:**

100

100

100.00

TOWN 101,000

PROPERTY TAXPAYER'S BILL OF RIGHTS

The Total Assessed Value of this property is:

The Uniform Percentage of Value used to establish assessments in your municipality was:

The assessor estimates the Full Market Value of this property as of July 1, 2012 was:

If you feel your assessment is too high, you have the right to seek a reduction in the future. For further information, please talk to your assessor or go to www.cattco.org/real_property. Please note that the period for filing complaints

on the above assessment has passed.

For more information, call your assessor at 716/492-0961

Value Tax Purpose Full Value Estimate Value Exemption Exemption Tax Purpose Full Value Estimate

PROPERTY TAXI	ES		% Change From	Taxable Assessed Value or Units	Rates per \$1000		
Taxing Purpose		Total Tax Levy	Prior Year	Tunuse Tablessed Value of Chills	or per Unit	Tax Amount	
County Tax - 2014		974,852	6.0	100.00	8.311893	0.83	
Medicaid		572,071	-1.1	100.00	4.877657	0.49	
Town Tax - 2014		470,669	0.5	100.00	4.008312	0.40	
Arcade Fire	TOTAL	51,819	8.6	100.00	.610259	0.06	
If 65 or over, and this is your primary residence, you may be							
eligible for a Sr. Citizen exemption. You must apply by 3/1.							

Property description(s): 30 06 03

PENALTY SCHEDULE	Penalty/Interest	<u>Amount</u>	Total Due
Due By: 01/31/2014	0.00	1.78	1.78
02/28/2014	0.02	1.78	1.80
03/31/2014	0.04	1.78	1.82

TOTAL TAXES DUE

\$1.78

Apply For Third Party Notification By: 12/15/2014

CHECK BOX [] AND RETURN ENTIRE BILL FOR RECEIPT

Bill No. 2014 TOWN & COUNTY TAXES 000582 044200 14.001-2-12.5 RECEIVER'S STUB Town of: Freedom Pay By: 01/31/2014 Bank Code 0.00 1.78 1.78 School: Yorkshire/pioneer 02/28/2014 0.02 1.78 1.80 Property Address: TOTAL TAXES DUE Eagle St (Off) 03/31/2014 0.04 1.78 1.82 \$1.78

Hughes Gerald D Hughes Joan A 951 Hughes Rd Arcade, NY 14009



* For Fiscal Year 01/01/2014 to 12/31/2014

* Warrant Date 12/11/2013

Bill No. Sequence No.

000583 518

Page No. 1 of 1

MAKE CHECKS PAYABLE TO:

Freedom Tax Collector 1188 Eagle Street POB 89 Sandusky, NY 14133

716-492-0961 ext 1

TO PAY IN PERSON

1188 Eagle St Mon 9:00AM-1PM Wed 1-4PM (Jan only)

Thurs 1-4PM (Jan only) & 6-9PM

Fri 9:00AM-1PM Sat 9:00AM - Noon

11553 Brown Schoolhouse Rd

Freedom, NY 14065

Hughes James E

SWIS S/B/L ADDRESS & LEGAL DESCRIPTION & CK DIGIT

13.002-1-13 044200

Address: 11553 Brown School House Rd

Town of: Freedom

School: Yorkshire/pioneer

NYS Tax & Finance School District Code:

82,500

100.00

82,500

210 - 1 Family Res Roll Sect. 1

Parcel Acreage: 1.65

Account No.

Estimated State Aid:

Bank Code

CNTY 19,991,024

TOWN 101,000

PROPERTY TAXPAYER'S BILL OF RIGHTS

The Total Assessed Value of this property is:

The Uniform Percentage of Value used to establish assessments in your municipality was:

The assessor estimates the Full Market Value of this property as of July 1, 2012 was:

If you feel your assessment is too high, you have the right to seek a reduction in the future. For further information, please talk to your assessor or go to www.cattco.org/real_property. Please note that the period for filing complaints on the above assessment has passed.

Exemption	<u>Value</u> <u>Tax Purpose</u>	Full Value Estimate	<u>Exemption</u>	Value Tax Purpose	Full Value Estimate
Aged C/t	41,250 COUNTY	41,250	Aged C/t	41,250 TOWN	41,250

PROPERTY TAX	<u>ES</u>		% Change From	Taxable Assessed Value or Units	Rates per \$1000	
Taxing Purpose		Total Tax Levy	Prior Year	Tunuse Tablessed Value of Chills	or per Unit	Tax Amount
County Tax - 2014		974,852	6.0	41,250.00	8.311893	342.87
Medicaid		572,071	-1.1	41,250.00	4.877657	201.20
Town Tax - 2014		470,669	0.5	41,250.00	4.008312	165.34
Arcade Fire	TOTAL	51,819	8.6	82,500.00	.610259	50.35
If 65 or over, and this is your primary residence, you may be						
eligible for a Sr. Cit	tizen exemption	You must apply by 3/1.				
For more information, call your assessor at 716/492-0961						

Property description(s): 14 06 04

renaity/interest	Amount	Total Due
0.00	759.76	759.76
7.60	759.76	767.36
15.20	759.76	774.96
	0.00 7.60	7.60 759.76

TOTAL TAXES DUE

\$759.76

Apply For Third Party Notification By: 12/15/2014

CHECK BOX [] AND RETURN ENTIRE BILL FOR RECEIPT

Bill No. 000583 2014 TOWN & COUNTY TAXES 044200 13.002-1-13 RECEIVER'S STUB Town of: Freedom 759.76 Bank Code Pay By: 01/31/2014 0.00 759.76 School: Yorkshire/pioneer 02/28/2014 7.60 759.76 767.36 Property Address: 11553 Brown School House Rd TOTAL TAXES DUE 03/31/2014 759.76 774.96 15.20 \$759.76

Hughes James E 11553 Brown Schoolhouse Rd Freedom, NY 14065



* For Fiscal Year 01/01/2014 to 12/31/2014

MAKE CHECKS PAYABLE TO:

* Warrant Date 12/11/2013

Bill No. Sequence No.

7.00

Page No.

000585 519

1 of 1

TO PAY IN PERSON

Freedom Tax Collector 1188 Eagle Street POB 89 Sandusky, NY 14133

716-492-0961 ext 1

1188 Eagle St Mon 9:00AM-1PM Wed 1-4PM (Jan only)

Thurs 1-4PM (Jan only) & 6-9PM

Fri 9:00AM-1PM Sat 9:00AM - Noon

Hummer Albert C Hummer Evelyn J 4750 N Bailey Ave Amherst, NY 14226 SWIS S/B/L ADDRESS & LEGAL DESCRIPTION & CK DIGIT

23.001-1-14.3 044200

Address: 10029 Sandbank Rd

Town of: Freedom

School: Yorkshire/pioneer

NYS Tax & Finance School District Code:

17,700

100.00

17,700

312 - Vac w/imprv Roll Sect. 1

Parcel Acreage:

Account No.

Bank Code

Estimated State Aid:

CNTY 19,991,024

TOWN 101,000

PROPERTY TAXPAYER'S BILL OF RIGHTS

The Total Assessed Value of this property is: The Uniform Percentage of Value used to establish assessments in your municipality was:

The assessor estimates the Full Market Value of this property as of July 1, 2012 was:

If you feel your assessment is too high, you have the right to seek a reduction in the future. For further information, please talk to your assessor or go to www.cattco.org/real_property. Please note that the period for filing complaints on the above assessment has passed.

Value Tax Purpose Full Value Estimate Value Exemption Exemption Tax Purpose Full Value Estimate

PROPERTY TAXES	<u>s</u>		% Change From	Taxable Assessed Value or Units	Rates per \$1000	
Taxing Purpose		Total Tax Levy	Prior Year		or per Unit	Tax Amount
County Tax - 2014		974,852	6.0	17,700.00	8.311893	147.12
Medicaid		572,071	-1.1	17,700.00	4.877657	86.33
Town Tax - 2014		470,669	0.5	17,700.00	4.008312	70.95
Famersville Fire	TOTAL	20,463	15.3	17,700.00	1.016363	17.99
If 65 or over, and this is your primary residence, you may be						
eligible for a Sr. Citizen exemption. You must apply by 3/1.						
For more information, call your assessor at 716/492-0961						

Property description(s): 33 06 03

PENALTY SCHEDULE	Penalty/Interest	<u>Amount</u>	Total Due	
Due By: 01/31/2014	0.00	322.39	322.39	
02/28/2014	3.22	322.39	325.61	
03/31/2014	6.45	322.39	328.84	

TOTAL TAXES DUE

\$322.39

Apply For Third Party Notification By: 12/15/2014



CHECK BOX [] AND RETURN ENTIRE BILL FOR RECEIPT

Bill No. 000585 2014 TOWN & COUNTY TAXES 044200 23.001-1-14.3 RECEIVER'S STUB Town of: Freedom Pay By: 01/31/2014 **Bank Code** 0.00 322.39 322.39 School: Yorkshire/pioneer 02/28/2014 3.22 322.39 325.61 Property Address: 10029 Sandbank Rd TOTAL TAXES DUE 03/31/2014 6.45 322.39 328.84 \$322.39

Hummer Albert C Hummer Evelyn J 4750 N Bailey Ave Amherst, NY 14226



* For Fiscal Year 01/01/2014 to 12/31/2014

* Warrant Date 12/11/2013

Bill No. Sequence No.

17.40

000586 520

Page No. 1 of 1

MAKE CHECKS PAYABLE TO:

Freedom Tax Collector 1188 Eagle Street POB 89 Sandusky, NY 14133

716-492-0961 ext 1

TO PAY IN PERSON

1188 Eagle St Mon 9:00AM-1PM Wed 1-4PM (Jan only)

Thurs 1-4PM (Jan only) & 6-9PM

Fri 9:00AM-1PM Sat 9:00AM - Noon

Hummer Albert C Hummer Evelyn J 4750 N Bailey Ave Amherst, NY 14226

SWIS S/B/L ADDRESS & LEGAL DESCRIPTION & CK DIGIT

23.001-1-14.4 044200

Address: 10029 Sandbank Rd

Town of: Freedom

School: Yorkshire/pioneer

NYS Tax & Finance School District Code:

46,900

100.00

46,900

312 - Vac w/imprv Roll Sect. 1

Parcel Acreage:

Account No.

Estimated State Aid:

Bank Code

CNTY 19,991,024

TOWN 101,000

PROPERTY TAXPAYER'S BILL OF RIGHTS

The Total Assessed Value of this property is:

The Uniform Percentage of Value used to establish assessments in your municipality was: The assessor estimates the Full Market Value of this property as of July 1, 2012 was:

If you feel your assessment is too high, you have the right to seek a reduction in the future. For further information, please talk to your assessor or go to www.cattco.org/real_property. Please note that the period for filing complaints

on the above assessment has passed.

For more information, call your assessor at 716/492-0961

Value Tax Purpose Full Value Estimate Value Exemption Exemption Tax Purpose Full Value Estimate

PROPERTY TAXES Taxing Purpose		Total Tax Levy	% Change From Prior Year	Taxable Assessed Value or Units	Rates per \$1000 or per Unit	Tax Amount
					<u></u>	
County Tax - 2014		974,852	6.0	46,900.00	8.311893	389.83
Medicaid		572,071	-1.1	46,900.00	4.877657	228.76
Town Tax - 2014		470,669	0.5	46,900.00	4.008312	187.99
Famersville Fire	TOTAL	20,463	15.3	46,900.00	1.016363	47.67
If 65 or over, and this is your primary residence, you may be						
eligible for a Sr. Citizen exemption. You must apply by 3/1.						

Property description(s): 33 06 03

PENALTY SCHEDULE	Penaity/Interest	<u>Amount</u>	Total Due
Due By: 01/31/2014	0.00	854.25	854.25
02/28/2014	8.54	854.25	862.79
03/31/2014	17.09	854.25	871.34

TOTAL TAXES DUE

\$854.25

\$854.25

Apply For Third Party Notification By: 12/15/2014

CHECK BOX [] AND RETURN ENTIRE BILL FOR RECEIPT

Bill No. 000586 2014 TOWN & COUNTY TAXES 044200 23.001-1-14.4 RECEIVER'S STUB Town of: Freedom Pay By: 01/31/2014 **Bank Code** 0.00 854.25 854.25 School: Yorkshire/pioneer 02/28/2014 8.54 854.25 862.79 Property Address: 10029 Sandbank Rd TOTAL TAXES DUE 03/31/2014 17.09 854.25 871.34

Hummer Albert C Hummer Evelyn J 4750 N Bailey Ave Amherst, NY 14226



* For Fiscal Year 01/01/2014 to 12/31/2014

* Warrant Date 12/11/2013

Bill No. Sequence No.

000588

Page No.

521 1 of 1

MAKE CHECKS PAYABLE TO:

Freedom Tax Collector 1188 Eagle Street POB 89 Sandusky, NY 14133

716-492-0961 ext 1

TO PAY IN PERSON

1188 Eagle St Mon 9:00AM-1PM Wed 1-4PM (Jan only)

Thurs 1-4PM (Jan only) & 6-9PM

Fri 9:00AM-1PM Sat 9:00AM - Noon

Huntz Joseph M Huntz Audrey L

11714 Brown School House

Freedom, NY 14065

SWIS S/B/L ADDRESS & LEGAL DESCRIPTION & CK DIGIT

5.004-1-22.1 044200

Address: 11714 Brown School House Rd

Town of: Freedom

School: Yorkshire/pioneer

NYS Tax & Finance School District Code:

240 - Rural res Roll Sect. 1

Parcel Acreage: 10.60

Account No. 0287

Bank Code

Estimated State Aid:

CNTY 19,991,024

TOWN 101,000

PROPERTY TAXPAYER'S BILL OF RIGHTS

The Total Assessed Value of this property is:

118,200

The Uniform Percentage of Value used to establish assessments in your municipality was: 100.00 The assessor estimates the Full Market Value of this property as of July 1, 2012 was: 118,200

If you feel your assessment is too high, you have the right to seek a reduction in the future. For further information, please talk to your assessor or go to www.cattco.org/real_property. Please note that the period for filing complaints on the above assessment has passed.

Exemption	<u>Value</u>	Tax Purpose	Full Value Estimate	Exemption	Value	Tax Purpose	Full Value Estimate
------------------	--------------	-------------	---------------------	------------------	-------	-------------	---------------------

PROPERTY TAX	<u>ES</u>		% Change From	Taxable Assessed Value or Units	Rates per \$1000		
Taxing Purpose		Total Tax Levy	<u>Prior Year</u>		<u>or per Unit</u>	Tax Amount	
County Tax - 2014		974,852	6.0	118,200.00	8.311893	982.47	
Medicaid		572,071	-1.1	118,200.00	4.877657	576.54	
Town Tax - 2014		470,669	0.5	118,200.00	4.008312	473.78	
Arcade Fire	TOTAL	51,819	8.6	118,200.00	.610259	72.13	
If 65 or over, and this is your primary residence, you may be							
eligible for a Sr. Citizen exemption. You must apply by 3/1.							
For more information	For more information, call your assessor at 716/492-0961						

Property description(s): 07/15 06 04

PENALTY SCHEDULE	Penalty/Interest	<u>Amount</u>	Total Due	•	
Due By: 01/31/2014	0.00	2,104.92	2,104.92		
02/28/2014	21.05	2,104.92	2,125.97		
03/31/2014	42.10	2,104.92	2,147.02		

TOTAL TAXES DUE

\$2,104.92

Apply For Third Party Notification By: 12/15/2014

CHECK BOX [] AND RETURN ENTIRE BILL FOR RECEIPT

Bill No. 000588 2014 TOWN & COUNTY TAXES 044200 5.004-1-22.1 RECEIVER'S STUB Town of: Freedom 2,104.92 Bank Code Pay By: 01/31/2014 0.00 2.104.92 School: Yorkshire/pioneer 02/28/2014 21.05 2,104.92 2,125.97 Property Address: 11714 Brown School House Rd TOTAL TAXES DUE 2,147.02 03/31/2014 42.10 2,104.92 \$2,104.92

Huntz Joseph M Huntz Audrey L 11714 Brown School House Freedom, NY 14065



* For Fiscal Year 01/01/2014 to 12/31/2014

* Warrant Date 12/11/2013

Bill No. Sequence No.

000590

Page No.

522 1 of 1

MAKE CHECKS PAYABLE TO:

Freedom Tax Collector 1188 Eagle Street POB 89 Sandusky, NY 14133

716-492-0961 ext 1

TO PAY IN PERSON

1188 Eagle St Mon 9:00AM-1PM

Wed 1-4PM (Jan only)

Thurs 1-4PM (Jan only) & 6-9PM

Fri 9:00AM-1PM Sat 9:00AM - Noon

Hurlburt Franklin E Hurlburt Helen PO Box 105 Freedom, NY 14065 SWIS S/B/L ADDRESS & LEGAL DESCRIPTION & CK DIGIT

14.002-2-2.3 044200

Address: 11370 Scotch Rd

Town of: Freedom

School: Yorkshire/pioneer

NYS Tax & Finance School District Code:

195,000

100.00

195,000

240 - Rural res Roll Sect. 1 Parcel Acreage: 25.00

Account No. 1023

Bank Code

Estimated State Aid:

CNTY 19,991,024

TOWN 101,000

PROPERTY TAXPAYER'S BILL OF RIGHTS

The Total Assessed Value of this property is:

The Uniform Percentage of Value used to establish assessments in your municipality was:

The assessor estimates the Full Market Value of this property as of July 1, 2012 was:

If you feel your assessment is too high, you have the right to seek a reduction in the future. For further information, please talk to your assessor or go to www.cattco.org/real_property. Please note that the period for filing complaints

on the above assessment has passed.

For more information, call your assessor at 716/492-0961

Value Tax Purpose Full Value Estimate Value Exemption Exemption Tax Purpose Full Value Estimate Wvet C/t 12,000 COUNTY/TOWN 12,000

PROPERTY TAX Taxing Purpose	<u>ES</u>	Total Tax Levy	% Change From Prior Year	Taxable Assessed Value or Units	Rates per \$1000 or per Unit	Tax Amount
County Tax - 2014		974,852	6.0	183,000.00	8.311893	1,521.08
Medicaid		572,071	-1.1	183,000.00	4.877657	892.61
Town Tax - 2014		470,669	0.5	183,000.00	4.008312	733.52
Arcade Fire	TOTAL	51,819	8.6	195,000.00	.610259	119.00
If 65 or over, and this is your primary residence, you may be						
eligible for a Sr. Ci	tizen exemption.	You must apply by 3/1.				

Ff 800.00 Property description(s): 06 06 03

Penalty/Interest	<u>Amount</u>	Total Due
0.00	3,266.21	3,266.21
32.66	3,266.21	3,298.87
65.32	3,266.21	3,331.53
	0.00 32.66	0.00 3,266.21 32.66 3,266.21

TOTAL TAXES DUE

\$3,266.21

Apply For Third Party Notification By: 12/15/2014

Freedom

Yorkshire/pioneer

11370 Scotch Rd

CHECK BOX [] AND RETURN ENTIRE BILL FOR RECEIPT

2014 TOWN & COUNTY TAXES RECEIVER'S STUB

Pay By: 01/31/2014 0.00 3.266.21 02/28/2014 32.66 3,266.21 03/31/2014 65.32 3,266.21

3.266.21 3,298.87 3,331.53

000590 044200 14.002-2-2.3

Bank Code

Bill No.

TOTAL TAXES DUE

\$3,266.21

Hurlburt Franklin E Hurlburt Helen PO Box 105 Freedom, NY 14065

Town of:

School:



* For Fiscal Year 01/01/2014 to 12/31/2014

* Warrant Date 12/11/2013

Bill No. Sequence No.

000591 523

Page No.

523 1 of 1

MAKE CHECKS PAYABLE TO:

Freedom Tax Collector 1188 Eagle Street POB 89 Sandusky, NY 14133

716-492-0961 ext 1

TO PAY IN PERSON

1188 Eagle St Mon 9:00AM-1PM

Wed 1-4PM (Jan only)

Thurs 1-4PM (Jan only) & 6-9PM

Fri 9:00AM-1PM Sat 9:00AM - Noon

Hurlburt Howard A Sr

Box 187

Sandusky, NY 14133

SWIS S/B/L ADDRESS & LEGAL DESCRIPTION & CK DIGIT

044200 14.005-2-34.2 Address: 1373 Eagle St

Address: 1373 Eagle **Town of:** Freedom

School: Yorkshire/pioneer

NYS Tax & Finance School District Code:

270 - Mfg housing Roll Sect. 1

Parcel Dimensions: 87.00 X 173.00

20,700

100.00

20,700

Account No. 0648

Bank Code

Estimated State Aid: C

CNTY 19,991,024

TOWN 101,000

PROPERTY TAXPAYER'S BILL OF RIGHTS

The Total Assessed Value of this property is:

The Uniform Percentage of Value used to establish assessments in your municipality was:

The assessor estimates the Full Market Value of this property as of July 1, 2012 was:

If you feel your assessment is too high, you have the right to seek a reduction in the future. For further information, please talk to your assessor or go to www.cattco.org/real_property. Please note that the period for filing complaints

on the above assessment has passed.

eligible for a Sr. Citizen exemption. You must apply by 3/1. For more information, call your assessor at 716/492-0961

Exemption Value Tax Purpose Full Value Estimate Exemption Value Tax Purpose Full Value Estimate

PROPERTY TAX Taxing Purpose		<u>Total Tax Levy</u>	% Change From <u>Prior Year</u>	Taxable Assessed Value or Units	Rates per \$1000 or per Unit	Tax Amount
County Tax - 2014	1	974,852	6.0	20,700.00	8.311893	172.06
Medicaid		572,071	-1.1	20,700.00	4.877657	100.97
Town Tax - 2014		470,669	0.5	20,700.00	4.008312	82.97
Arcade Fire	TOTAL	51,819	8.6	20,700.00	.610259	12.63
Light	TOTAL	2,500	0.0	20,700.00	.245637	5.08
If 65 or over, and t	this is your prima	ry residence, you may be				

Property description(s): 38 06 03

renaity/interest	Amount	1 otai Due
0.00	373.71	373.71
3.74	373.71	377.45
7.47	373.71	381.18
	3.74	0.00 373.71 3.74 373.71

TOTAL TAXES DUE

\$373.71

000591

Apply For Third Party Notification By: 12/15/2014

Yorkshire/pioneer

1373 Eagle St

Taxes paid by _____CA CI

CHECK BOX [] AND RETURN ENTIRE BILL FOR RECEIPT

Town of: Freedom 2014 TOWN & COUNTY TAXES RECEIVER'S STUB

 Pay By:
 01/31/2014
 0.00
 373.71
 373.71

 02/28/2014
 3.74
 373.71
 377.45

 03/31/2014
 7.47
 373.71
 381.18

TOTAL TAXES DUE \$373.71

044200 14.005-2-34.2

Bill No.

Bank Code

Hurlburt Howard A Sr Box 187 Sandusky, NY 14133

School:



* For Fiscal Year 01/01/2014 to 12/31/2014

* Warrant Date 12/11/2013

Bill No. Sequence No.

22.20

000592 524

Page No. 1 of 1

MAKE CHECKS PAYABLE TO:

Freedom Tax Collector 1188 Eagle Street POB 89 Sandusky, NY 14133

716-492-0961 ext 1

TO PAY IN PERSON 1188 Eagle St Mon 9:00AM-1PM

Wed 1-4PM (Jan only)

Thurs 1-4PM (Jan only) & 6-9PM

Fri 9:00AM-1PM Sat 9:00AM - Noon

Hurlburt Kenneth

Hurlburt Debra A PO Box 77

Farmersville Station.NY 14060

SWIS S/B/L ADDRESS & LEGAL DESCRIPTION & CK DIGIT

14.002-2-20.4 044200

Address: Witt Rd Town of: Freedom

School: Yorkshire/pioneer

NYS Tax & Finance School District Code:

30,300

100.00

30,300

322 - Rural vac>10 Roll Sect. 1

Parcel Acreage: 1229

Account No.

Estimated State Aid:

Bank Code

CNTY 19,991,024

TOWN 101,000

PROPERTY TAXPAYER'S BILL OF RIGHTS

The Total Assessed Value of this property is:

For more information, call your assessor at 716/492-0961

The Uniform Percentage of Value used to establish assessments in your municipality was:

The assessor estimates the Full Market Value of this property as of July 1, 2012 was:

If you feel your assessment is too high, you have the right to seek a reduction in the future. For further information, please talk to your assessor or go to www.cattco.org/real_property. Please note that the period for filing complaints on the above assessment has passed.

Value Tax Purpose Full Value Estimate Value Exemption Exemption Tax Purpose Full Value Estimate

PROPERTY TAX Taxing Purpose	ŒS	Total Tax Levy	% Change From <u>Prior Year</u>	Taxable Assessed Value or Units	Rates per \$1000 or per Unit	Tax Amount
County Tax - 2014		974,852	6.0	30,300.00	8.311893	251.85
Medicaid		572,071	-1.1	30,300.00	4.877657	147.79
Town Tax - 2014		470,669	0.5	30,300.00	4.008312	121.45
Arcade Fire	TOTAL	51,819	8.6	30,300.00	.610259	18.49
If 65 or over, and this is your primary residence, you may be						
eligible for a Sr. Ci	tizen exemption.	You must apply by 3/1.				

Property description(s): 13 06 03

Penalty/Interest	<u>Amount</u>	Total Due
0.00	539.58	539.58
5.40	539.58	544.98
10.79	539.58	550.37
	0.00 5.40	0.00 539.58 5.40 539.58

TOTAL TAXES DUE

\$539.58

Apply For Third Party Notification By: 12/15/2014

Yorkshire/pioneer

Witt Rd

CHECK BOX [] AND RETURN ENTIRE BILL FOR RECEIPT

2014 TOWN & COUNTY TAXES RECEIVER'S STUB Town of: Freedom

Pay By: 01/31/2014 0.00 539.58 02/28/2014 5.40 539.58 03/31/2014 10.79

539.58 544.98 539.58 550.37

Bill No. 000592 044200 14.002-2-20.4

Bank Code

TOTAL TAXES DUE

\$539.58

Hurlburt Kenneth Hurlburt Debra A PO Box 77

Property Address:

School:

Farmersville Station, NY 14060



* For Fiscal Year 01/01/2014 to 12/31/2014

* Warrant Date 12/11/2013

Bill No. Sequence No.

4.85

000593

Page No.

525 1 of 1

MAKE CHECKS PAYABLE TO:

Freedom Tax Collector 1188 Eagle Street POB 89 Sandusky, NY 14133

716-492-0961 ext 1

TO PAY IN PERSON

1188 Eagle St Mon 9:00AM-1PM Wed 1-4PM (Jan only)

Thurs 1-4PM (Jan only) & 6-9PM

Fri 9:00AM-1PM Sat 9:00AM - Noon

Hurlburt Randall L 7252 Rick Meyer Rd Rome, NY 13440

SWIS S/B/L ADDRESS & LEGAL DESCRIPTION & CK DIGIT

14.002-2-2.4 044200

Address: 11338 Scotch Rd

Town of: Freedom

Yorkshire/pioneer School:

NYS Tax & Finance School District Code:

270 - Mfg housing Roll Sect. 1

Parcel Acreage: Account No.

Bank Code

CNTY 19,991,024 **Estimated State Aid:**

43,500

100.00

43.500

TOWN 101,000

PROPERTY TAXPAYER'S BILL OF RIGHTS

The Total Assessed Value of this property is:

The Uniform Percentage of Value used to establish assessments in your municipality was: The assessor estimates the Full Market Value of this property as of July 1, 2012 was:

If you feel your assessment is too high, you have the right to seek a reduction in the future. For further information, please talk to your assessor or go to www.cattco.org/real_property. Please note that the period for filing complaints

on the above assessment has passed.

For more information, call your assessor at 716/492-0961

Value Tax Purpose Full Value Estimate Value Exemption Exemption Tax Purpose Full Value Estimate

PROPERTY TAX Taxing Purpose	ŒS.	Total Tax Levy	% Change From <u>Prior Year</u>	Taxable Assessed Value or Units	Rates per \$1000 or per Unit	Tax Amount	
County Tax - 2014		974,852	6.0	43,500.00	8.311893	361.57	
Medicaid		572,071	-1.1	43,500.00	4.877657	212.18	
Town Tax - 2014		470,669	0.5	43,500.00	4.008312	174.36	
Arcade Fire	TOTAL	51,819	8.6	43,500.00	.610259	26.55	
If 65 or over, and this is your primary residence, you may be							
eligible for a Sr. Citizen exemption. You must apply by 3/1.							

Property description(s): 06 06 03

Ff 235.00

PENALTY SCHEDULE	Penalty/Interest	Amount	Total Due
Due By: 01/31/2014	0.00	774.66	774.66
02/28/2014	7.75	774.66	782.41
03/31/2014	15.49	774.66	790.15

TOTAL TAXES DUE

15.49

\$774.66

000593

\$774.66

Apply For Third Party Notification By: 12/15/2014

790.15

Bill No.

CHECK BOX [] AND RETURN ENTIRE BILL FOR RECEIPT

2014 TOWN & COUNTY TAXES 044200 14.002-2-2.4 RECEIVER'S STUB Freedom Pay By: 01/31/2014 **Bank Code** 0.00 774.66 774.66 Yorkshire/pioneer 02/28/2014 7.75 774.66 782.41 Property Address: 11338 Scotch Rd TOTAL TAXES DUE

03/31/2014

Hurlburt Randall L 7252 Rick Meyer Rd Rome, NY 13440

Town of:

School:



774.66

* For Fiscal Year 01/01/2014 to 12/31/2014

* Warrant Date 12/11/2013

Bill No. Sequence No.

000594 526

Page No.

526 1 of 1

MAKE CHECKS PAYABLE TO:

Freedom Tax Collector 1188 Eagle Street POB 89 Sandusky, NY 14133

716-492-0961 ext 1

TO PAY IN PERSON

 $1188 \ Eagle \ St \ Mon \ 9:00AM-1PM$

Wed 1-4PM (Jan only)

Thurs 1-4PM (Jan only) & 6-9PM

Fri 9:00AM-1PM Sat 9:00AM - Noon

HURLBURT SHAWN W 11074 WITT ROAD Freedom, NY 14065 SWIS S/B/L ADDRESS & LEGAL DESCRIPTION & CK DIGIT

044200 14.002-2-20.5 Address: 11074 Witt Rd **Town of:** Freedom

School: Yorkshire/pioneer

NYS Tax & Finance School District Code:

210 - 1 Family Res **Roll Sect.** 1 **Parcel Dimensions:** 200.00 X 305.00

Account No. 1423

Bank Code

Estimated State Aid: CNT

91,100

100.00

91,100

CNTY 19,991,024

TOWN 101,000

PROPERTY TAXPAYER'S BILL OF RIGHTS

The Total Assessed Value of this property is:

The **Uniform Percentage of Value** used to establish assessments in your municipality was:

The assessor estimates the **Full Market Value** of this property **as of July 1, 2012 was:**

If you feel your assessment is too high, you have the right to seek a reduction in the future. For further information, please talk to your assessor or go to www.cattco.org/real_property. Please note that the period for filing complaints

on the above assessment has passed.

Exemption	Value	Tax Purpose	Full Value Estimate	Exemption	Value	Tax Purpose	Full Value Estimate
Exchiption	v aruc	Tux Turpose	I dii value Estillate	Excliption	v aruc	Tax Turpose	Tull value Estillate

PROPERTY TAX	<u>ES</u>		% Change From	Taxable Assessed Value or Units	Rates per \$1000		
Taxing Purpose		Total Tax Levy	<u>Prior Year</u>		<u>or per Unit</u>	Tax Amount	
County Tax - 2014		974,852	6.0	91,100.00	8.311893	757.21	
Medicaid		572,071	-1.1	91,100.00	4.877657	444.35	
Town Tax - 2014		470,669	0.5	91,100.00	4.008312	365.16	
Arcade Fire	TOTAL	51,819	8.6	91,100.00	.610259	55.59	
If 65 or over, and the	If 65 or over, and this is your primary residence, you may be						
eligible for a Sr. Citizen exemption. You must apply by 3/1.							
For more informati	For more information, call your assessor at 716/492-0961						

Property description(s): 13 6 3

PENALTY SCHEDULE	renaity/interest	Amount	1 otal Due
Due By: 01/31/2014	0.00	1,622.31	1,622.31
02/28/2014	16.22	1,622.31	1,638.53
03/31/2014	32.45	1,622.31	1,654.76

TOTAL TAXES DUE

\$1,622.31

Apply For Third Party Notification By: 12/15/2014

Taxes paid by _____CA CH

CHECK BOX [] AND RETURN ENTIRE BILL FOR RECEIPT

Bill No. 000594 2014 TOWN & COUNTY TAXES 044200 14.002-2-20.5 RECEIVER'S STUB Town of: Freedom Pay By: 01/31/2014 **Bank Code** 0.00 1.622.31 1,622,31 School: Yorkshire/pioneer 02/28/2014 16.22 1,622.31 1,638.53 Property Address: 11074 Witt Rd TOTAL TAXES DUE 03/31/2014 32.45 1,622.31 1,654.76 \$1,622.31

HURLBURT SHAWN W 11074 WITT ROAD Freedom, NY 14065



* For Fiscal Year 01/01/2014 to 12/31/2014

* Warrant Date 12/11/2013

Bill No. Sequence No.

4.95

000595 527

Page No.

1 of 1

MAKE CHECKS PAYABLE TO:

Freedom Tax Collector 1188 Eagle Street POB 89 Sandusky, NY 14133

716-492-0961 ext 1

TO PAY IN PERSON

1188 Eagle St Mon 9:00AM-1PM Wed 1-4PM (Jan only)

Thurs 1-4PM (Jan only) & 6-9PM

Fri 9:00AM-1PM Sat 9:00AM - Noon

Hyjek Thomas Hyjek Kathy PO Box 26 Freedom, NY 14065

SWIS S/B/L ADDRESS & LEGAL DESCRIPTION & CK DIGIT

13.004-1-4.15 044200

Address: 10906 Brown School House Rd

Town of: Freedom

School: Yorkshire/pioneer

NYS Tax & Finance School District Code:

155,000

100.00

155,000

210 - 1 Family Res Roll Sect. 1

Parcel Acreage: Account No.

Bank Code

Estimated State Aid:

CNTY 19,991,024

TOWN 101,000

PROPERTY TAXPAYER'S BILL OF RIGHTS

The Total Assessed Value of this property is:

The Uniform Percentage of Value used to establish assessments in your municipality was: The assessor estimates the Full Market Value of this property as of July 1, 2012 was:

If you feel your assessment is too high, you have the right to seek a reduction in the future. For further information, please talk to your assessor or go to www.cattco.org/real_property. Please note that the period for filing complaints on the above assessment has passed.

For more information, call your assessor at 716/492-0961

Value Tax Purpose Full Value Estimate Value Exemption Exemption Tax Purpose Full Value Estimate Cvet C/t 20,000 COUNTY/TOWN 20,000

PROPERTY TAX Taxing Purpose	<u>KES</u>	Total Tax Levy	% Change From <u>Prior Year</u>	Taxable Assessed Value or Units	Rates per \$1000 or per Unit	Tax Amount
County Tax - 2014	1	974,852	6.0	135,000.00	8.311893	1,122.11
Medicaid		572,071	-1.1	135,000.00	4.877657	658.48
Town Tax - 2014		470,669	0.5	135,000.00	4.008312	541.12
School Relevy						1,455.02
Arcade Fire	TOTAL	51,819	8.6	155,000.00	.610259	94.59
If 65 or over, and t	this is your prima	ry residence, you may be				
eligible for a Sr. C	itizen exemption	You must apply by 3/1.				

PENALTY SCHEDULE	Penalty/Interest	Amount	Total Due	TOTAL TAXES DUE	\$3,871.32
Due By: 01/31/2014	0.00	3,871.32	3,871.32	IOIAL IAXES DUE	\$3,871.32
02/28/2014	38.71	3,871.32	3,910.03		
03/31/2014	77.43	3 871 32	3 9/18 75		

Apply For Third Party Notification By: 12/15/2014

CHECK BOX [] AND RETURN ENTIRE BILL FOR RECEIPT

Bill No. 000595 2014 TOWN & COUNTY TAXES 044200 13.004-1-4.15 RECEIVER'S STUB Town of: Freedom Pay By: 01/31/2014 **Bank Code** 0.00 3.871.32 3.871.32 School: Yorkshire/pioneer 02/28/2014 38.71 3,871.32 3,910.03 Property Address: 10906 Brown School House Rd TOTAL TAXES DUE 03/31/2014 77.43 3,871.32 3,948.75 \$3,871.32

Hyjek Thomas Hyjek Kathy PO Box 26 Freedom, NY 14065



* For Fiscal Year 01/01/2014 to 12/31/2014

* Warrant Date 12/11/2013

Bill No. Sequence No.

000599 528

Page No. 1 of 1

MAKE CHECKS PAYABLE TO:

Freedom Tax Collector 1188 Eagle Street POB 89 Sandusky, NY 14133

716-492-0961 ext 1

TO PAY IN PERSON

1188 Eagle St Mon 9:00AM-1PM

Wed 1-4PM (Jan only)

Thurs 1-4PM (Jan only) & 6-9PM

Fri 9:00AM-1PM Sat 9:00AM - Noon

Jablonski Robert L Jablonski Donna 2177 Fisher Blake Rd Freedom, NY 14065

SWIS S/B/L ADDRESS & LEGAL DESCRIPTION & CK DIGIT

13.004-1-5.1 044200

Address: 2177 Fisher Blake Rd

Town of: Freedom

School: Yorkshire/pioneer

NYS Tax & Finance School District Code:

276,700

100.00

276,700

240 - Rural res Roll Sect. 1

Parcel Acreage: 119.50 Account No.

Bank Code

CNTY 19,991,024 **Estimated State Aid:**

TOWN 101,000

PROPERTY TAXPAYER'S BILL OF RIGHTS

The Total Assessed Value of this property is:

The Uniform Percentage of Value used to establish assessments in your municipality was:

The assessor estimates the Full Market Value of this property as of July 1, 2012 was:

If you feel your assessment is too high, you have the right to seek a reduction in the future. For further information, please talk to your assessor or go to www.cattco.org/real_property. Please note that the period for filing complaints

on the above assessment has passed.

For more information, call your assessor at 716/492-0961

Value Tax Purpose Full Value Estimate Value Exemption Exemption Tax Purpose Full Value Estimate

PROPERTY TAX Taxing Purpose	<u>ES</u>	Total Tax Levy	% Change From <u>Prior Year</u>	Taxable Assessed Value or Units	Rates per \$1000 or per Unit	Tax Amount			
County Tax - 2014		974,852	6.0	276,700.00	8.311893	2,299.90			
Medicaid		572,071	-1.1	276,700.00	4.877657	1,349.65			
Town Tax - 2014		470,669	0.5	276,700.00	4.008312	1,109.10			
Arcade Fire	TOTAL	51,819	8.6	276,700.00	.610259	168.86			
If 65 or over, and this is your primary residence, you may be									
eligible for a Sr. Cit	eligible for a Sr. Citizen exemption. You must apply by 3/1.								

Property description(s): 12/20/21 06 04

Penaity/Interest	Amount	<u> 1 otai Due</u>
0.00	4,927.51	4,927.51
49.28	4,927.51	4,976.79
98.55	4,927.51	5,026.06
	0.00 49.28	0.00 4,927.51 49.28 4,927.51

TOTAL TAXES DUE

98.55

\$4,927.51

Apply For Third Party Notification By: 12/15/2014

Yorkshire/pioneer

2177 Fisher Blake Rd

CHECK BOX [] AND RETURN ENTIRE BILL FOR RECEIPT

2014 TOWN & COUNTY TAXES RECEIVER'S STUB Town of: Freedom

Pay By: 01/31/2014 0.00 02/28/2014 49.28

03/31/2014

4,927.51 4,927.51 4,927.51

4.927.51 4,976.79

5,026.06

Bill No. 000599 044200 13.004-1-5.1

Bank Code

TOTAL TAXES DUE

\$4,927.51

Jablonski Robert L Jablonski Donna 2177 Fisher Blake Rd Freedom, NY 14065

School:



* For Fiscal Year 01/01/2014 to 12/31/2014

* Warrant Date 12/11/2013

Bill No. Sequence No.

7.20

000600 529

Page No. 1 of 1

MAKE CHECKS PAYABLE TO:

Freedom Tax Collector 1188 Eagle Street POB 89 Sandusky, NY 14133

716-492-0961 ext 1

TO PAY IN PERSON

1188 Eagle St Mon 9:00AM-1PM Wed 1-4PM (Jan only)

Thurs 1-4PM (Jan only) & 6-9PM

Fri 9:00AM-1PM Sat 9:00AM - Noon

Jackson Rose A Hitchcock Michelle M 1816 Edmunds Rd Freedom, NY 14065

SWIS S/B/L ADDRESS & LEGAL DESCRIPTION & CK DIGIT

044200 13.004-1-6.3

Address: 1816 Edmunds Rd

Town of: Freedom

Yorkshire/pioneer School:

NYS Tax & Finance School District Code:

25,800

100.00

25,800

Roll Sect. 1 270 - Mfg housing

Parcel Acreage:

Account No.

Bank Code

Estimated State Aid:

CNTY 19,991,024

TOWN 101,000

PROPERTY TAXPAYER'S BILL OF RIGHTS

The Total Assessed Value of this property is:

The Uniform Percentage of Value used to establish assessments in your municipality was: The assessor estimates the Full Market Value of this property as of July 1, 2012 was:

If you feel your assessment is too high, you have the right to seek a reduction in the future. For further information, please talk to your assessor or go to www.cattco.org/real_property. Please note that the period for filing complaints

on the above assessment has passed.

Exemption	Value Tax Purpose	Full Value Estimate	Exemption	Value	Tax Purpose	Full Value Estimate

PROPERTY TAX Taxing Purpose	<u>ES</u>	Total Tax Levy	% Change From <u>Prior Year</u>	Taxable Assessed Value or Units	Rates per \$1000 or per Unit	Tax Amount	
County Tax - 2014		974,852	6.0	25,800.00	8.311893	214.45	
Medicaid		572,071	-1.1	25,800.00	4.877657	125.84	
Town Tax - 2014		470,669	0.5	25,800.00	4.008312	103.41	
Arcade Fire	TOTAL	51,819	8.6	25,800.00	.610259	15.74	
If 65 or over, and th	If 65 or over, and this is your primary residence, you may be						
eligible for a Sr. Citizen exemption. You must apply by 3/1.							
For more information	on, call your asso	essor at 716/492-0961					

Property description(s): 12/13 06 04 L/p 963-112

PENALTY SCHEDULE	Penalty/Interest	<u>Amount</u>	Total Due	TOTAL TAYER DUE
Due By: 01/31/2014	0.00	459.44	459.44	TOTAL TAXES DUE
02/28/2014	4.59	459.44	464.03	
03/31/2014	9.19	459.44	468.63	

\$459.44

Apply For Third Party Notification By: 12/15/2014

CHECK BOX [] AND RETURN ENTIRE BILL FOR RECEIPT

		2014 TOWN & 0	COUNTY TA	XES		Bill No. 000600
Town of:	Freedom	RECEIVER'S	S STUB			044200 13.004-1-6.3
School:	Yorkshire/pioneer	Pay By: 01/31/2014	0.00	459.44	459.44	Bank Code
Property Address:	1816 Edmunds Rd	02/28/2014	4.59	459.44	464.03	TOTAL TAXES DUE
1	1010 Zamanas Ita	03/31/2014	9.19	459.44	468.63	\$450 44

Jackson Rose A Hitchcock Michelle M 1816 Edmunds Rd Freedom, NY 14065



* For Fiscal Year 01/01/2014 to 12/31/2014

* Warrant Date 12/11/2013

Bill No. Sequence No.

000601 530

Page No. 1 of 1

MAKE CHECKS PAYABLE TO:

Freedom Tax Collector 1188 Eagle Street POB 89 Sandusky, NY 14133

716-492-0961 ext 1

TO PAY IN PERSON

1188 Eagle St Mon 9:00AM-1PM

Wed 1-4PM (Jan only)

Thurs 1-4PM (Jan only) & 6-9PM

Fri 9:00AM-1PM Sat 9:00AM - Noon

Jakubowski Joseph S 1040 Hughes Rd Arcade, NY 14009

SWIS S/B/L ADDRESS & LEGAL DESCRIPTION & CK DIGIT

6.003-5-13.1 044200

Address: 1040 Hughes Rd

Town of: Freedom

School: Yorkshire/pioneer

NYS Tax & Finance School District Code:

93,000

210 - 1 Family Res Roll Sect. 1

Parcel Dimensions: Account No.

290.00 X 330.00

Bank Code

Estimated State Aid:

CNTY 19,991,024

TOWN 101,000

PROPERTY TAXPAYER'S BILL OF RIGHTS

The Total Assessed Value of this property is:

The Uniform Percentage of Value used to establish assessments in your municipality was:

The assessor estimates the Full Market Value of this property as of July 1, 2012 was:

100.00 93,000

If you feel your assessment is too high, you have the right to seek a reduction in the future. For further information, please talk to your assessor or go to www.cattco.org/real_property. Please note that the period for filing complaints on the above assessment has passed.

For more information, call your assessor at 716/492-0961

Value Tax Purpose Full Value Estimate Value Exemption Exemption Tax Purpose Full Value Estimate

PROPERTY TAX Taxing Purpose	<u>ES</u>	Total Tax Levy	% Change From Prior Year	Taxable Assessed Value or Units	Rates per \$1000 or per Unit	Tax Amount
Taxing Turposc		Total Tax Ecvy	11101 Ital		or per cint	1 ax Amount
County Tax - 2014		974,852	6.0	93,000.00	8.311893	773.01
Medicaid		572,071	-1.1	93,000.00	4.877657	453.62
Town Tax - 2014		470,669	0.5	93,000.00	4.008312	372.77
Arcade Fire	TOTAL	51,819	8.6	93,000.00	.610259	56.75
If 65 or over, and th	is is your prima	ry residence, you may be				
eligible for a Sr. Cit	izen exemption.	You must apply by 3/1.				

Property description(s): 31 06 03

PENALTY SCHEDULE	Penalty/Interest	<u>Amount</u>	Total Due
Due By: 01/31/2014	0.00	1,656.15	1,656.15
02/28/2014	16.56	1,656.15	1,672.71
03/31/2014	33.12	1,656.15	1,689.27

TOTAL TAXES DUE

\$1,656.15

000601

044200 6.003-5-13.1

Bill No.

Apply For Third Party Notification By: 12/15/2014

Freedom

Yorkshire/pioneer

1040 Hughes Rd

CHECK BOX [] AND RETURN ENTIRE BILL FOR RECEIPT

2014 TOWN & COUNTY TAXES RECEIVER'S STUB Pay By: 01/31/2014 0.00 1.656.15 1,656.15

Bank Code 02/28/2014 16.56 1,656.15 1,672.71 03/31/2014 1,656.15 1,689.27 33.12

TOTAL TAXES DUE \$1,656.15

Jakubowski Joseph S 1040 Hughes Rd Arcade, NY 14009

Town of:

School:



* For Fiscal Year 01/01/2014 to 12/31/2014

* Warrant Date 12/11/2013

Bill No. Sequence No.

6.80

000603

Page No.

531 1 of 1

MAKE CHECKS PAYABLE TO:

Freedom Tax Collector 1188 Eagle Street POB 89 Sandusky, NY 14133

716-492-0961 ext 1

TO PAY IN PERSON

1188 Eagle St Mon 9:00AM-1PM

Wed 1-4PM (Jan only)

Thurs 1-4PM (Jan only) & 6-9PM

Fri 9:00AM-1PM Sat 9:00AM - Noon

Jaremka Nicholas B 11031 Mcmurray Rd Freedom, NY 14065

SWIS S/B/L ADDRESS & LEGAL DESCRIPTION & CK DIGIT

14.002-2-10 044200

Address: 11031 McMurry Rd

Town of: Freedom

School: Yorkshire/pioneer

NYS Tax & Finance School District Code:

280 - Res Multiple Roll Sect. 1

Account No.

Bank Code

Parcel Acreage:

CNTY 19,991,024 **Estimated State Aid:**

70,600

100.00

70,600

TOWN 101,000

PROPERTY TAXPAYER'S BILL OF RIGHTS

The Total Assessed Value of this property is:

The Uniform Percentage of Value used to establish assessments in your municipality was:

The assessor estimates the Full Market Value of this property as of July 1, 2012 was:

If you feel your assessment is too high, you have the right to seek a reduction in the future. For further information, please talk to your assessor or go to www.cattco.org/real_property. Please note that the period for filing complaints

on the above assessment has passed.

Value Tax Purpose Full Value Estimate Value Exemption Exemption Tax Purpose Full Value Estimate

PROPERTY TAX Taxing Purpose	<u>ES</u>	Total Tax Levy	% Change From <u>Prior Year</u>	Taxable Assessed Value or Units	Rates per \$1000 or per Unit	Tax Amount		
County Tax - 2014		974,852	6.0	70,600.00	8.311893	586.82		
Medicaid		572,071	-1.1	70,600.00	4.877657	344.36		
Town Tax - 2014		470,669	0.5	70,600.00	4.008312	282.99		
Arcade Fire	TOTAL	51,819	8.6	70,600.00	.610259	43.08		
If 65 or over, and this is your primary residence, you may be								
eligible for a Sr. Cit	eligible for a Sr. Citizen exemption. You must apply by 3/1.							

Property description(s): 05 06 03

Freedom

Yorkshire/pioneer

11031 McMurry Rd

For more information, call your assessor at 716/492-0961

PENALTY SCHEDULE	Penaity/Interest	<u>Amount</u>	Total Due
Due By: 01/31/2014	0.00	1,257.25	1,257.25
02/28/2014	12.57	1,257.25	1,269.82
03/31/2014	25.15	1,257.25	1,282.40

TOTAL TAXES DUE

\$1,257.25

000603

14.002-2-10

Bill No.

044200

Apply For Third Party Notification By: 12/15/2014

CHECK BOX [] AND RETURN ENTIRE BILL FOR RECEIPT

2014 TOWN & COUNTY TAXES RECEIVER'S STUB Pay By: 01/31/2014 0.00 1.257.25

Bank Code 1.257.25 02/28/2014 12.57 1,257.25 1,269.82

TOTAL TAXES DUE 03/31/2014 25.15 1.257.25 1,282.40 \$1,257.25

Jaremka Nicholas B 11031 Mcmurray Rd Freedom, NY 14065

Town of:

School:



* For Fiscal Year 01/01/2014 to 12/31/2014

* Warrant Date 12/11/2013

Bill No. Sequence No.

000604 532

Page No.

1 of 1

MAKE CHECKS PAYABLE TO:

Freedom Tax Collector 1188 Eagle Street POB 89 Sandusky, NY 14133

716-492-0961 ext 1

TO PAY IN PERSON

1188 Eagle St Mon 9:00AM-1PM Wed 1-4PM (Jan only)

Thurs 1-4PM (Jan only) & 6-9PM

Fri 9:00AM-1PM Sat 9:00AM - Noon

Jaworski David A Jaworski Karen J 6 Lake Forest Pkwy Lancaster, NY 14086

SWIS S/B/L ADDRESS & LEGAL DESCRIPTION & CK DIGIT

22.002-3-4.12 044200 Address: Maple Grove Rd

Town of: Freedom

School: Yorkshire/pioneer

NYS Tax & Finance School District Code:

65,000

100.00

260 - Seasonal res Roll Sect. 1 **Parcel Dimensions:**

Account No.

87.90 X 288.80

Bank Code

Estimated State Aid:

CNTY 19,991,024

TOWN 101,000

PROPERTY TAXPAYER'S BILL OF RIGHTS

The Total Assessed Value of this property is:

The Uniform Percentage of Value used to establish assessments in your municipality was: The assessor estimates the Full Market Value of this property as of July 1, 2012 was:

65,000 If you feel your assessment is too high, you have the right to seek a reduction in the future. For further information, please talk to your assessor or go to www.cattco.org/real_property. Please note that the period for filing complaints

on the above assessment has passed.

For more information, call your assessor at 716/492-0961

Value Tax Purpose Full Value Estimate Value Exemption Exemption Tax Purpose Full Value Estimate

PROPERTY TAXES Taxing Purpose		Total Tax Levy	% Change From Prior Year	Taxable Assessed Value or Units	Rates per \$1000 or per Unit	Tax Amount		
County Tax - 2014		974.852	6.0	65,000,00	8.311893	540.27		
Medicaid		572,071	-1.1	65,000.00	4.877657	317.05		
Town Tax - 2014		470,669	0.5	65,000.00	4.008312	260.54		
Famersville Fire TO	OTAL	20,463	15.3	65,000.00	1.016363	66.06		
If 65 or over, and this is y	If 65 or over, and this is your primary residence, you may be							
eligible for a Sr. Citizen e	eligible for a Sr. Citizen exemption. You must apply by 3/1.							

Property description(s): 01/02 06 04

PENALTY SCHEDULE	Penaity/Interest	Amount	<u> 1 otal Due</u>	TOI
Due By: 01/31/2014	0.00	1,183.92	1,183.92	TOT
02/28/2014	11.84	1,183.92	1,195.76	
03/31/2014	23.68	1,183.92	1,207.60	

TAL TAXES DUE

\$1,183.92

Apply For Third Party Notification By: 12/15/2014

CHECK BOX [] AND RETURN ENTIRE BILL FOR RECEIPT

Bill No. 000604 2014 TOWN & COUNTY TAXES 044200 22.002-3-4.12 RECEIVER'S STUB Town of: Freedom Pay By: 01/31/2014 **Bank Code** 0.00 1.183.92 1.183.92 School: Yorkshire/pioneer 02/28/2014 11.84 1,183.92 1,195.76 Property Address: TOTAL TAXES DUE Maple Grove Rd 03/31/2014 1,183.92 1,207.60 23.68 \$1,183.92

Jaworski David A Jaworski Karen J 6 Lake Forest Pkwv Lancaster, NY 14086



* For Fiscal Year 01/01/2014 to 12/31/2014

* Warrant Date 12/11/2013

Bill No. Sequence No.

000605 533

Page No.

1 of 1

MAKE CHECKS PAYABLE TO:

Freedom Tax Collector

Sandusky, NY 14133

716-492-0961 ext 1

1188 Eagle Street POB 89

TO PAY IN PERSON 1188 Eagle St Mon 9:00AM-1PM

Wed 1-4PM (Jan only)

Thurs 1-4PM (Jan only) & 6-9PM

Fri 9:00AM-1PM

Sat 9:00AM - Noon

Jay Timberlands, LLC 245 North St Arcade, NY 14009

SWIS S/B/L ADDRESS & LEGAL DESCRIPTION & CK DIGIT

044200 14.004-1-6 Address: Moore Rd Town of: Freedom

Yorkshire/pioneer School:

NYS Tax & Finance School District Code:

176,200

100.00

176,200

312 - Vac w/imprv Roll Sect. 1 180.78

Parcel Acreage:

Account No. 0647

Bank Code

CNTY 19,991,024 **Estimated State Aid:**

TOWN 101,000

PROPERTY TAXPAYER'S BILL OF RIGHTS

The Total Assessed Value of this property is:

The Uniform Percentage of Value used to establish assessments in your municipality was: The assessor estimates the Full Market Value of this property as of July 1, 2012 was:

If you feel your assessment is too high, you have the right to seek a reduction in the future. For further information, please talk to your assessor or go to www.cattco.org/real_property. Please note that the period for filing complaints

on the above assessment has passed.

For more information, call your assessor at 716/492-0961

Value Tax Purpose Full Value Estimate Value Exemption Exemption Tax Purpose Full Value Estimate

PROPERTY TAXI	ES		% Change From	Taxable Assessed Value or Units	Rates per \$1000		
Taxing Purpose		Total Tax Levy	Prior Year	Tunuse Tablessed Value of Chills	or per Unit	Tax Amount	
County Tax - 2014		974,852	6.0	176,200.00	8.311893	1,464.56	
Medicaid		572,071	-1.1	176,200.00	4.877657	859.44	
Town Tax - 2014		470,669	0.5	176,200.00	4.008312	706.26	
Arcade Fire	TOTAL	51,819	8.6	176,200.00	.610259	107.53	
If 65 or over, and this is your primary residence, you may be							
eligible for a Sr. Cit	eligible for a Sr. Citizen exemption. You must apply by 3/1.						

Property description(s): 20 06 03

PENALTY SCHEDULE	Penaity/Interest	<u>Amount</u>	Total Due
Due By: 01/31/2014	0.00	3,137.79	3,137.79
02/28/2014	31.38	3,137.79	3,169.17
03/31/2014	62.76	3,137.79	3,200.55

TOTAL TAXES DUE

\$3,137.79

Apply For Third Party Notification By: 12/15/2014

CHECK BOX [] AND RETURN ENTIRE BILL FOR RECEIPT

Bill No. 2014 TOWN & COUNTY TAXES 000605 044200 RECEIVER'S STUB 14.004-1-6 Freedom Town of: Pay By: 01/31/2014 **Bank Code** 0.00 3.137.79 3.137.79 School: Yorkshire/pioneer 02/28/2014 31.38 3,137.79 3,169.17 Property Address: TOTAL TAXES DUE Moore Rd 3,137.79 03/31/2014 62.76 3,200.55 \$3,137.79

Jay Timberlands, LLC 245 North St Arcade, NY 14009



* For Fiscal Year 01/01/2014 to 12/31/2014

* Warrant Date 12/11/2013

Bill No. Sequence No. Page No.

000607

535 1 of 1

MAKE CHECKS PAYABLE TO:

Freedom Tax Collector 1188 Eagle Street POB 89 Sandusky, NY 14133

716-492-0961 ext 1

TO PAY IN PERSON

1188 Eagle St Mon 9:00AM-1PM Wed 1-4PM (Jan only)

Thurs 1-4PM (Jan only) & 6-9PM

Fri 9:00AM-1PM Sat 9:00AM - Noon

Edmunds Jeffrev R 2153 Edmunds Rd Freedom, NY 14065 SWIS S/B/L ADDRESS & LEGAL DESCRIPTION & CK DIGIT

13.004-1-4.1 044200

Address: 2075 Edmunds Rd

Town of: Freedom

School: Yorkshire/pioneer

NYS Tax & Finance School District Code:

113 - Cattle farm Roll Sect. 1

Parcel Acreage: 206.45

Account No. 0202

Bank Code

CNTY 19,991,024 **Estimated State Aid:** 292,200

100.00

292,200

TOWN 101,000

PROPERTY TAXPAYER'S BILL OF RIGHTS

The Total Assessed Value of this property is:

The Uniform Percentage of Value used to establish assessments in your municipality was: The assessor estimates the Full Market Value of this property as of July 1, 2012 was:

If you feel your assessment is too high, you have the right to seek a reduction in the future. For further information, please talk to your assessor or go to www.cattco.org/real_property. Please note that the period for filing complaints on the above assessment has passed.

Value Tax Purpose Full Value Estimate Value Exemption Exemption Tax Purpose Full Value Estimate 20,000 CO/TOWN/SCH Ag Bldg 20,000

PROPERTY TAXE Taxing Purpose	<u>ES</u>	Total Tax Levy	% Change From <u>Prior Year</u>	Taxable Assessed Value or Units	Rates per \$1000 or per Unit	Tax Amount	
County Tax - 2014		974,852	6.0	272,200.00	8.311893	2,262.50	
Medicaid		572,071	-1.1	272,200.00	4.877657	1,327.70	
Town Tax - 2014		470,669	0.5	272,200.00	4.008312	1,091.06	
Delevan Fire	TOTAL	9,000	0.0	292,200.00	.386094	112.82	
If 65 or over, and this is your primary residence, you may be							
eligible for a Sr. Citi	eligible for a Sr. Citizen exemption. You must apply by 3/1.						

MAY BE SUBJECT TO PAYMENT UNDER RPTL 483 UNTIL 2019

For more information, call your assessor at 716/492-0961

Property description(s): 11/12/19/20 06 04

Penalty/Interest	<u>Amount</u>	Total Due
0.00	4,794.08	4,794.08
47.94	4,794.08	4,842.02
95.88	4,794.08	4,889.96
	0.00 47.94	0.00 4,794.08 47.94 4,794.08

TOTAL TAXES DUE

\$4,794.08

Apply For Third Party Notification By: 12/15/2014

CHECK BOX [] AND RETURN ENTIRE BILL FOR RECEIPT

Bill No. 2014 TOWN & COUNTY TAXES 000607 044200 13.004-1-4.1 RECEIVER'S STUB Town of: Freedom Pay By: 01/31/2014 **Bank Code** 0.00 4,794.08 4.794.08 School: Yorkshire/pioneer 02/28/2014 47.94 4,794.08 4,842.02 Property Address: 2075 Edmunds Rd TOTAL TAXES DUE 03/31/2014 95.88 4,794.08 4,889.96 \$4,794.08

Edmunds Jeffrey R 2153 Edmunds Rd Freedom, NY 14065



* For Fiscal Year 01/01/2014 to 12/31/2014

* Warrant Date 12/11/2013

Bill No. Sequence No.

000608

Page No.

536 1 of 1

MAKE CHECKS PAYABLE TO:

Freedom Tax Collector 1188 Eagle Street POB 89 Sandusky, NY 14133

716-492-0961 ext 1

TO PAY IN PERSON

1188 Eagle St Mon 9:00AM-1PM Wed 1-4PM (Jan only)

Thurs 1-4PM (Jan only) & 6-9PM

Fri 9:00AM-1PM Sat 9:00AM - Noon

Johnson (L/U) Alice Johnson Duane A 11762 Route 98 Freedom, NY 14065

SWIS S/B/L ADDRESS & LEGAL DESCRIPTION & CK DIGIT

6.003-1-19 044200 Address: 11762 Rte 98 Town of: Freedom

School: Yorkshire/pioneer

NYS Tax & Finance School District Code:

76,300

100.00

76,300

210 - 1 Family Res Roll Sect. 1 **Parcel Dimensions:** 133.00 X 305.00

Account No.

Bank Code

Estimated State Aid:

CNTY 19,991,024

TOWN 101,000

PROPERTY TAXPAYER'S BILL OF RIGHTS

The Total Assessed Value of this property is:

For more information, call your assessor at 716/492-0961

The Uniform Percentage of Value used to establish assessments in your municipality was:

The assessor estimates the Full Market Value of this property as of July 1, 2012 was:

If you feel your assessment is too high, you have the right to seek a reduction in the future. For further information, please talk to your assessor or go to www.cattco.org/real_property. Please note that the period for filing complaints on the above assessment has passed.

Value Tax Purpose Full Value Estimate Value Exemption Exemption Tax Purpose Full Value Estimate

PROPERTY TAX	<u>ES</u>		% Change From	Taxable Assessed Value or Units	Rates per \$1000	
Taxing Purpose		Total Tax Levy	Prior Year	Tunus Tissessed (und of cinis	or per Unit	Tax Amount
County Tax - 2014		974,852	6.0	76,300.00	8.311893	634.20
Medicaid		572,071	-1.1	76,300.00	4.877657	372.17
Town Tax - 2014		470,669	0.5	76,300.00	4.008312	305.83
School Relevy						709.31
Arcade Fire	TOTAL	51,819	8.6	76,300.00	.610259	46.56
If 65 or over, and the	his is your prima	ry residence, you may be				
eligible for a Sr. Ci	tizen exemption.	You must apply by 3/1.				

Property description(s): 07 06 04

Penalty/Interest	<u>Amount</u>	Total Due
0.00	2,068.07	2,068.07
20.68	2,068.07	2,088.75
41.36	2,068.07	2,109.43
	0.00 20.68	0.00 2,068.07 20.68 2,068.07

TOTAL TAXES DUE

\$2,068.07

Apply For Third Party Notification By: 12/15/2014

CHECK BOX [] AND RETURN ENTIRE BILL FOR RECEIPT

Bill No. 000608 2014 TOWN & COUNTY TAXES RECEIVER'S STUB 044200 6.003-1-19 Town of: Freedom Pay By: 01/31/2014 **Bank Code** 0.00 2,068.07 2,068.07 School: Yorkshire/pioneer 02/28/2014 20.68 2,068.07 2,088.75 Property Address: TOTAL TAXES DUE 11762 Rte 98 03/31/2014 41.36 2,068.07 2,109.43 \$2,068.07

Johnson (L/U) Alice Johnson Duane A 11762 Route 98 Freedom, NY 14065



* For Fiscal Year 01/01/2014 to 12/31/2014

* Warrant Date 12/11/2013

Bill No. Sequence No.

000610

Page No.

537 1 of 1

MAKE CHECKS PAYABLE TO:

Freedom Tax Collector 1188 Eagle Street POB 89 Sandusky, NY 14133

716-492-0961 ext 1

TO PAY IN PERSON

1188 Eagle St Mon 9:00AM-1PM Wed 1-4PM (Jan only)

Thurs 1-4PM (Jan only) & 6-9PM

Fri 9:00AM-1PM Sat 9:00AM - Noon

Jones Catherine Grube Kellie 1608 Cheney Rd Freedom, NY 14065

SWIS S/B/L ADDRESS & LEGAL DESCRIPTION & CK DIGIT

14.001-1-6.1 044200 Address: 1608 Cheney Rd Town of: Freedom

School: Yorkshire/pioneer

NYS Tax & Finance School District Code:

210 - 1 Family Res Roll Sect. 1 4.46

85,700

100.00

85,700

Parcel Acreage: Account No.

Bank Code

CNTY 19,991,024 **Estimated State Aid:**

TOWN 101,000

PROPERTY TAXPAYER'S BILL OF RIGHTS

The Total Assessed Value of this property is:

The Uniform Percentage of Value used to establish assessments in your municipality was:

The assessor estimates the Full Market Value of this property as of July 1, 2012 was:

If you feel your assessment is too high, you have the right to seek a reduction in the future. For further information, please talk to your assessor or go to www.cattco.org/real_property. Please note that the period for filing complaints on the above assessment has passed.

For more information, call your assessor at 716/492-0961

Value Tax Purpose Full Value Estimate Value Exemption Exemption Tax Purpose Full Value Estimate

PROPERTY TAX Taxing Purpose	ŒS.	Total Tax Levy	% Change From <u>Prior Year</u>	Taxable Assessed Value or Units	Rates per \$1000 or per Unit	Tax Amount
County Tax - 2014	•	974,852	6.0	85,700.00	8.311893	712.33
Medicaid		572,071	-1.1	85,700.00	4.877657	418.02
Town Tax - 2014		470,669	0.5	85,700.00	4.008312	343.51
Arcade Fire	TOTAL	51,819	8.6	85,700.00	.610259	52.30
If 65 or over, and the	his is your prima	ry residence, you may be				
eligible for a Sr. Ci	itizen exemption.	You must apply by 3/1.				

Property description(s): 06 06 04

Penaity/Interest	<u>Amount</u>	<u> 1 otai Due</u>
0.00	1,526.16	1,526.16
15.26	1,526.16	1,541.42
30.52	1,526.16	1,556.68
	0.00 15.26	0.00 1,526.16 15.26 1,526.16

TOTAL TAXES DUE

\$1,526.16

Apply For Third Party Notification By: 12/15/2014

CHECK BOX [] AND RETURN ENTIRE BILL FOR RECEIPT

Bill No. 000610 2014 TOWN & COUNTY TAXES 044200 14.001-1-6.1 RECEIVER'S STUB Freedom Town of: Pay By: 01/31/2014 **Bank Code** 0.00 1.526.16 1,526.16 School: Yorkshire/pioneer 02/28/2014 15.26 1,526.16 1,541.42 Property Address: 1608 Cheney Rd TOTAL TAXES DUE 03/31/2014 30.52 1,526.16 1,556.68 \$1,526.16

Jones Catherine Grube Kellie 1608 Cheney Rd Freedom, NY 14065



* For Fiscal Year 01/01/2014 to 12/31/2014

* Warrant Date 12/11/2013

Bill No. Sequence No.

000611

Page No.

538 1 of 1

MAKE CHECKS PAYABLE TO:

Freedom Tax Collector 1188 Eagle Street POB 89 Sandusky, NY 14133

716-492-0961 ext 1

TO PAY IN PERSON

1188 Eagle St Mon 9:00AM-1PM Wed 1-4PM (Jan only)

Thurs 1-4PM (Jan only) & 6-9PM

Fri 9:00AM-1PM Sat 9:00AM - Noon

Jones Christopher Jones Sandra 3229 West Over Ave Yorkshire, NY 14173

SWIS S/B/L ADDRESS & LEGAL DESCRIPTION & CK DIGIT

5.004-1-28 044200

Address: 11537 Brown School House Rd

Town of: Freedom

School: Yorkshire/pioneer

NYS Tax & Finance School District Code:

322 - Rural vac>10 Roll Sect. 1

Parcel Acreage: 182.97

Account No. 0300

Bank Code

CNTY 19,991,024 **Estimated State Aid:** 120,500

100.00

120,500

TOWN 101,000

PROPERTY TAXPAYER'S BILL OF RIGHTS

The Total Assessed Value of this property is:

The Uniform Percentage of Value used to establish assessments in your municipality was:

The assessor estimates the Full Market Value of this property as of July 1, 2012 was:

If you feel your assessment is too high, you have the right to seek a reduction in the future. For further information, please talk to your assessor or go to www.cattco.org/real_property. Please note that the period for filing complaints on the above assessment has passed.

Value Tax Purpose Full Value Estimate Value Exemption Exemption Tax Purpose Full Value Estimate

PROPERTY TAXE <u>Taxing Purpose</u>	<u> </u>	Total Tax Levy	% Change From <u>Prior Year</u>	Taxable Assessed Value or Units	Rates per \$1000 or per Unit	Tax Amount	
County Tax - 2014		974,852	6.0	120,500.00	8.311893	1,001.58	
Medicaid		572,071	-1.1	120,500.00	4.877657	587.76	
Town Tax - 2014		470,669	0.5	120,500.00	4.008312	483.00	
School Relevy						1,827.73	
Arcade Fire	TOTAL	51,819	8.6	120,500.00	.610259	73.54	
If 65 or over, and this is your primary residence, you may be							
eligible for a Sr. Citizen exemption. You must apply by 3/1.							
For more information	n, call your asse	essor at 716/492-0961					

Property description(s): 15 06 03

PENALTY SCHEDULE	Penalty/Interest	Amount	Total Due
Due By: 01/31/2014	0.00	3,973.61	3,973.61
02/28/2014	39.74	3,973.61	4,013.35
03/31/2014	79.47	3,973.61	4,053.08

TOTAL TAXES DUE

\$3,973.61

Apply For Third Party Notification By: 12/15/2014

CHECK BOX [] AND RETURN ENTIRE BILL FOR RECEIPT

Bill No. 000611 2014 TOWN & COUNTY TAXES 044200 RECEIVER'S STUB 5.004-1-28 Town of: Freedom Pay By: 01/31/2014 **Bank Code** 0.00 3.973.61 3.973.61 School: Yorkshire/pioneer 02/28/2014 39.74 3,973.61 4,013.35 Property Address: 11537 Brown School House Rd TOTAL TAXES DUE 03/31/2014 79.47 3,973.61 4,053.08 \$3,973.61

Jones Christopher Jones Sandra 3229 West Over Ave Yorkshire, NY 14173



* For Fiscal Year 01/01/2014 to 12/31/2014

* Warrant Date 12/11/2013

Bill No. Sequence No. Page No.

000613

539 1 of 1

MAKE CHECKS PAYABLE TO: TO PAY IN PERSON

Freedom Tax Collector 1188 Eagle Street POB 89 Sandusky, NY 14133

716-492-0961 ext 1

1188 Eagle St Mon 9:00AM-1PM Wed 1-4PM (Jan only)

Thurs 1-4PM (Jan only) & 6-9PM

Fri 9:00AM-1PM Sat 9:00AM - Noon

Jones Lois S Mary Phillipson

11459 Brown School House Rd

Freedom, NY 14065

SWIS S/B/L ADDRESS & LEGAL DESCRIPTION & CK DIGIT

13.002-1-9.1 044200

Address: 11459 Brown School House Rd

Town of: Freedom

School: Yorkshire/pioneer

NYS Tax & Finance School District Code:

210 - 1 Family Res Roll Sect. 1

1.90

Parcel Acreage:

Account No.

Bank Code

CNTY 19,991,024 **Estimated State Aid:**

96,900

100.00

96,900

TOWN 101,000

PROPERTY TAXPAYER'S BILL OF RIGHTS

The Total Assessed Value of this property is:

The Uniform Percentage of Value used to establish assessments in your municipality was: The assessor estimates the Full Market Value of this property as of July 1, 2012 was:

If you feel your assessment is too high, you have the right to seek a reduction in the future. For further information, please talk to your assessor or go to www.cattco.org/real_property. Please note that the period for filing complaints

on the above assessment has passed. Value Tax Purpose Exemption

Exemption	Value	Tax Purpose	Full Value Estimate	Exemption	Value	Tax Purpose	Full Value Estimate

PROPERTY TAX	ES		% Change From	Taxable Assessed Value or Units	Rates per \$1000		
Taxing Purpose		Total Tax Levy	Prior Year	Tunuse Tablessed Value of Chills	or per Unit	Tax Amount	
County Tax - 2014		974,852	6.0	96,900.00	8.311893	805.42	
Medicaid		572,071	-1.1	96,900.00	4.877657	472.64	
Town Tax - 2014		470,669	0.5	96,900.00	4.008312	388.41	
Arcade Fire	TOTAL	51,819	8.6	96,900.00	.610259	59.13	
If 65 or over, and this is your primary residence, you may be							
eligible for a Sr. Citizen exemption. You must apply by 3/1.							
For more information, call your assessor at 716/492-0961							

Property description(s): 14 06 04

PENALTY SCHEDULE	Penalty/Interest	<u>Amount</u>	Total Due
Due By: 01/31/2014	0.00	1,725.60	1,725.60
02/28/2014	17.26	1,725.60	1,742.86
03/31/2014	34.51	1,725.60	1,760.11

TOTAL TAXES DUE

\$1,725.60

000613

\$1,725.60

044200 13.002-1-9.1

TOTAL TAXES DUE

Bill No.

Bank Code

Apply For Third Party Notification By: 12/15/2014

11459 Brown School House Rd

1,760.11

CHECK BOX [] AND RETURN ENTIRE BILL FOR RECEIPT

2014 TOWN & COUNTY TAXES RECEIVER'S STUB

03/31/2014

Pay By: 01/31/2014 0.00 1,725.60 1,725.60 02/28/2014 17.26 1,725.60 1,742.86

34.51

Mary Phillipson 11459 Brown School House Rd Freedom, NY 14065

Freedom

Yorkshire/pioneer

Town of:

School:

Property Address:

Jones Lois S



1,725.60

* For Fiscal Year 01/01/2014 to 12/31/2014

* Warrant Date 12/11/2013

Bill No. Sequence No.

000614 540

Page No.

1 of 1

MAKE CHECKS PAYABLE TO:

Freedom Tax Collector 1188 Eagle Street POB 89 Sandusky, NY 14133

716-492-0961 ext 1

TO PAY IN PERSON

1188 Eagle St Mon 9:00AM-1PM

Wed 1-4PM (Jan only)

Thurs 1-4PM (Jan only) & 6-9PM

Fri 9:00AM-1PM Sat 9:00AM - Noon

Jones Meldon B III

Box 12

Freedom, NY 14065

SWIS S/B/L ADDRESS & LEGAL DESCRIPTION & CK DIGIT

13.002-1-10 044200

Address: 11635 Brown School House Rd

Town of: Freedom

School: Yorkshire/pioneer

NYS Tax & Finance School District Code:

312 - Vac w/imprv Roll Sect. 1

2.18

Parcel Acreage:

Account No.

Bank Code

CNTY 19,991,024 **Estimated State Aid:** 14.000

100.00

14.000

TOWN 101,000

PROPERTY TAXPAYER'S BILL OF RIGHTS

The Total Assessed Value of this property is:

The Uniform Percentage of Value used to establish assessments in your municipality was: The assessor estimates the Full Market Value of this property as of July 1, 2012 was:

If you feel your assessment is too high, you have the right to seek a reduction in the future. For further information, please talk to your assessor or go to www.cattco.org/real_property. Please note that the period for filing complaints on the above assessment has passed.

Exemption	<u>Value</u>	Tax Purpose	Full Value Estimate	Exemption	Value	Tax Purpose	Full Value Estimate
------------------	--------------	-------------	---------------------	------------------	-------	-------------	---------------------

PROPERTY TAX Taxing Purpose	<u>ES</u>	Total Tax Levy	% Change From Prior Year	Taxable Assessed Value or Units	Rates per \$1000 or per Unit	Tax Amount	
Taxing rurpose		Total Tax Levy	rrior rear		or per Omi	1 ax Amount	
County Tax - 2014		974,852	6.0	14,000.00	8.311893	116.37	
Medicaid		572,071	-1.1	14,000.00	4.877657	68.29	
Town Tax - 2014		470,669	0.5	14,000.00	4.008312	56.12	
Arcade Fire	TOTAL	51,819	8.6	14,000.00	.610259	8.54	
If 65 or over, and this is your primary residence, you may be							
eligible for a Sr. Citizen exemption. You must apply by 3/1.							
For more information, call your assessor at 716/492-0961							

Property description(s): 14 06 04

7 1 1 2 1
₂ TO
1
1

DTAL TAXES DUE

\$249.32

Apply For Third Party Notification By: 12/15/2014

CHECK BOX [] AND RETURN ENTIRE BILL FOR RECEIPT

Bill No. 000614 2014 TOWN & COUNTY TAXES 044200 13.002-1-10 RECEIVER'S STUB Freedom Town of: 249.32 Bank Code Pay By: 01/31/2014 0.00 249.32 School: Yorkshire/pioneer 02/28/2014 2.49 249.32 251.81 Property Address: 11635 Brown School House Rd TOTAL TAXES DUE 249.32 03/31/2014 4.99 254.31 \$249.32

Jones Meldon B III Box 12

Freedom, NY 14065



* For Fiscal Year 01/01/2014 to 12/31/2014

* Warrant Date 12/11/2013

Bill No. Sequence No.

000615

Page No.

541 1 of 1

MAKE CHECKS PAYABLE TO:

Freedom Tax Collector 1188 Eagle Street POB 89 Sandusky, NY 14133

716-492-0961 ext 1

TO PAY IN PERSON

1188 Eagle St Mon 9:00AM-1PM Wed 1-4PM (Jan only)

Thurs 1-4PM (Jan only) & 6-9PM

Fri 9:00AM-1PM Sat 9:00AM - Noon

Jones Motocross, LLC Calvin Kowalski 74 Livingston St Lancaster, NY 14086

SWIS S/B/L ADDRESS & LEGAL DESCRIPTION & CK DIGIT

044200 6.003-3-4.1

Address: Sparks Rd (Off)

Town of: Freedom

School: Yorkshire/pioneer

NYS Tax & Finance School District Code:

34,900

100.00

322 - Rural vac>10 Roll Sect. 1

28.77

Parcel Acreage: Account No.

Bank Code

Estimated State Aid:

CNTY 19,991,024

TOWN 101,000

PROPERTY TAXPAYER'S BILL OF RIGHTS

The Total Assessed Value of this property is:

The Uniform Percentage of Value used to establish assessments in your municipality was: The assessor estimates the Full Market Value of this property as of July 1, 2012 was:

34,900 If you feel your assessment is too high, you have the right to seek a reduction in the future. For further information, please talk to your assessor or go to www.cattco.org/real_property. Please note that the period for filing complaints

on the above assessment has passed.

For more information, call your assessor at 716/492-0961

Value Tax Purpose Full Value Estimate Value Exemption Exemption Tax Purpose Full Value Estimate

PROPERTY TAX	<u>ES</u>		% Change From	Taxable Assessed Value or Units	Rates per \$1000	
Taxing Purpose		Total Tax Levy	Prior Year		or per Unit	Tax Amount
County Tax - 2014		974,852	6.0	34,900.00	8.311893	290.09
Medicaid		572,071	-1.1	34,900.00	4.877657	170.23
Town Tax - 2014		470,669	0.5	34,900.00	4.008312	139.89
Arcade Fire	TOTAL	51,819	8.6	34,900.00	.610259	21.30
If 65 or over, and the	nis is your prima	ry residence, you may be				
eligible for a Sr. Citizen exemption. You must apply by 3/1.						

Property description(s): 39 06 03

PENALTY SCHEDULE	renaity/interest	Amount	1 otai Due
Due By: 01/31/2014	0.00	621.51	621.51
02/28/2014	6.22	621.51	627.73
03/31/2014	12.43	621.51	633.94

TOTAL TAXES DUE

\$621.51

Apply For Third Party Notification By: 12/15/2014

CHECK BOX [] AND RETURN ENTIRE BILL FOR RECEIPT

Bill No. 2014 TOWN & COUNTY TAXES 000615 044200 RECEIVER'S STUB 6.003-3-4.1 Freedom Town of: Pay By: 01/31/2014 **Bank Code** 0.00 621.51 621.51 School: Yorkshire/pioneer 02/28/2014 6.22 621.51 627.73 Property Address: TOTAL TAXES DUE Sparks Rd (Off) 03/31/2014 12.43 633.94 621.51 \$621.51

Jones Motocross, LLC Calvin Kowalski 74 Livingston St Lancaster, NY 14086



* For Fiscal Year 01/01/2014 to 12/31/2014

* Warrant Date 12/11/2013

Bill No. Sequence No.

1.20

000616 542

Page No.

1 of 1

MAKE CHECKS PAYABLE TO:

Freedom Tax Collector 1188 Eagle Street POB 89 Sandusky, NY 14133

716-492-0961 ext 1

1188 Eagle St Mon 9:00AM-1PM Wed 1-4PM (Jan only)

TO PAY IN PERSON

Thurs 1-4PM (Jan only) & 6-9PM

Fri 9:00AM-1PM Sat 9:00AM - Noon

Jones Todd B

10943 Maple Grove Rd Freedom, NY 14065

SWIS S/B/L ADDRESS & LEGAL DESCRIPTION & CK DIGIT

14.003-1-3.6 044200

Address: 10943 Maple Grove Rd

Town of: Freedom

School: Yorkshire/pioneer

NYS Tax & Finance School District Code:

108,800

100.00

108,800

210 - 1 Family Res Roll Sect. 1

Parcel Acreage:

Account No.

Estimated State Aid:

Bank Code

CNTY 19,991,024

TOWN 101,000

PROPERTY TAXPAYER'S BILL OF RIGHTS

The Total Assessed Value of this property is:

The Uniform Percentage of Value used to establish assessments in your municipality was: The assessor estimates the Full Market Value of this property as of July 1, 2012 was:

If you feel your assessment is too high, you have the right to seek a reduction in the future. For further information, please talk to your assessor or go to www.cattco.org/real_property. Please note that the period for filing complaints

on the above assessment has passed.

Exemption	Value	Tax Purpose	Full Value Estimate	Exemption	<u>Value</u>	Tax Purpose	Full Value Estimate

PROPERTY TAX Taxing Purpose	ES	<u>Total Tax Levy</u>	% Change From <u>Prior Year</u>	Taxable Assessed Value or Units	Rates per \$1000 or per Unit	Tax Amount
County Tax - 2014		974,852	6.0	108,800.00	8.311893	904.33
Medicaid		572,071	-1.1	108,800.00	4.877657	530.69
Town Tax - 2014		470,669	0.5	108,800.00	4.008312	436.10
Arcade Fire	TOTAL	51,819	8.6	108,800.00	.610259	66.40
If 65 or over, and this is your primary residence, you may be						
eligible for a Sr. Citizen exemption. You must apply by 3/1.						
For more information, call your assessor at 716/492-0961						

Property description(s): 04/36 06 04

Penaity/Interest	<u>Amount</u>	<u> 1 otal Due</u>
0.00	1,937.52	1,937.52
19.38	1,937.52	1,956.90
38.75	1,937.52	1,976.27
	0.00 19.38	0.00 1,937.52 19.38 1,937.52

TOTAL TAXES DUE

\$1,937.52

000616

\$1,937.52

044200 14.003-1-3.6

TOTAL TAXES DUE

Bill No.

Apply For Third Party Notification By: 12/15/2014

CHECK BOX [] AND RETURN ENTIRE BILL FOR RECEIPT

2014 TOWN & COUNTY TAXES RECEIVER'S STUB

1,937.52 Bank Code Pay By: 01/31/2014 0.00 1.937.52 02/28/2014 19.38 1,937.52 1,956.90 03/31/2014 38.75 1,937.52 1,976.27

Jones Todd B 10943 Maple Grove Rd Freedom, NY 14065

Freedom

Yorkshire/pioneer

10943 Maple Grove Rd

Town of:

School:



* For Fiscal Year 01/01/2014 to 12/31/2014

* Warrant Date 12/11/2013

Bill No. Sequence No.

000617

Page No.

543 1 of 1

MAKE CHECKS PAYABLE TO:

Freedom Tax Collector 1188 Eagle Street POB 89 Sandusky, NY 14133

716-492-0961 ext 1

TO PAY IN PERSON

1188 Eagle St Mon 9:00AM-1PM

Wed 1-4PM (Jan only)

Thurs 1-4PM (Jan only) & 6-9PM

Fri 9:00AM-1PM Sat 9:00AM - Noon

Jorgensen Timothy Jorgensen Patricia

76 Remington Pl Buffalo, NY 14210 SWIS S/B/L ADDRESS & LEGAL DESCRIPTION & CK DIGIT

22.002-3-4.18 044200

Address: Maple Grove Rd

Town of: Freedom

School: Yorkshire/pioneer

NYS Tax & Finance School District Code:

50,900

100.00

50,900

260 - Seasonal res Roll Sect. 1 **Parcel Dimensions:** 64.70 X 406.90

Account No.

Bank Code

Estimated State Aid:

CNTY 19,991,024

TOWN 101,000

PROPERTY TAXPAYER'S BILL OF RIGHTS

The Total Assessed Value of this property is:

The Uniform Percentage of Value used to establish assessments in your municipality was:

The assessor estimates the Full Market Value of this property as of July 1, 2012 was:

If you feel your assessment is too high, you have the right to seek a reduction in the future. For further information, please talk to your assessor or go to www.cattco.org/real_property. Please note that the period for filing complaints

on the above assessment has passed.

For more information, call your assessor at 716/492-0961

Value Tax Purpose Full Value Estimate Value Exemption Exemption Tax Purpose Full Value Estimate

PROPERTY TAXE	<u>S</u>		% Change From	Taxable Assessed Value or Units	Rates per \$1000		
Taxing Purpose		Total Tax Levy	Prior Year	Tunus Tabbesseu Vunue of Chins	or per Unit	Tax Amount	
County Tax - 2014		974,852	6.0	50,900.00	8.311893	423.08	
Medicaid		572,071	-1.1	50,900.00	4.877657	248.27	
Town Tax - 2014		470,669	0.5	50,900.00	4.008312	204.02	
Famersville Fire	TOTAL	20,463	15.3	50,900.00	1.016363	51.73	
If 65 or over, and this is your primary residence, you may be							
eligible for a Sr. Citizen exemption. You must apply by 3/1.							

Property description(s): 01/02 06 04

Freedom

Yorkshire/pioneer

Maple Grove Rd

PENALTY SCHEDULE	renaity/interest	Amount	10tai Due
Due By: 01/31/2014	0.00	927.10	927.10
02/28/2014	9.27	927.10	936.37
03/31/2014	18.54	927.10	945.64

TOTAL TAXES DUE

\$927.10

CHECK BOX [] AND RETURN ENTIRE BILL FOR RECEIPT

2014 TOWN & COUNTY TAXES RECEIVER'S STUB

03/31/2014

Pay By: 01/31/2014 0.00 927.10 02/28/2014

927.10 9.27 927.10 936.37 18.54 927.10 945.64

Apply For Third Party Notification By: 12/15/2014

Bill No. 000617 044200 22.002-3-4.18

Bank Code

TOTAL TAXES DUE

\$927.10

Jorgensen Timothy Jorgensen Patricia 76 Remington Pl Buffalo, NY 14210

Town of:

School:



* For Fiscal Year 01/01/2014 to 12/31/2014

* Warrant Date 12/11/2013

Bill No. Sequence No.

Page No.

000618 544

544 1 of 1

MAKE CHECKS PAYABLE TO:

Freedom Tax Collector 1188 Eagle Street POB 89 Sandusky, NY 14133

716-492-0961 ext 1

TO PAY IN PERSON

1188 Eagle St Mon 9:00AM-1PM

Wed 1-4PM (Jan only)

Thurs 1-4PM (Jan only) & 6-9PM

Fri 9:00AM-1PM Sat 9:00AM - Noon

Jump Kenneth Jump Carolyn A 7999 Hayes Hollow Rd Colden, NY 14033

SWIS S/B/L ADDRESS & LEGAL DESCRIPTION & CK DIGIT

044200 22.002-3-4.7

Address: 1929 Cheeseman Hill Rd

Town of: Freedom

School: Yorkshire/pioneer

NYS Tax & Finance School District Code:

314 - Rural vac<10 **Roll Sect.** 1 **Parcel Dimensions:** 500.00 X 0.00

Account No. 1281

Account No. 1281

Bank Code

Estimated State Aid: CNTY 19,991,024

14.300

100.00

14.300

TOWN 101,000

PROPERTY TAXPAYER'S BILL OF RIGHTS

The Total Assessed Value of this property is:

For more information, call your assessor at 716/492-0961

The Uniform Percentage of Value used to establish assessments in your municipality was: The assessor estimates the Full Market Value of this property as of July 1, 2012 was:

If you feel your assessment is too high, you have the right to seek a reduction in the future. For further information,

please talk to your assessor or go to www.cattco.org/real_property. Please note that the period for filing complaints on the above assessment has passed.

Exemption Value Tax Purpose Full Value Estimate Exemption Value Tax Purpose Full Value Estimate

PROPERTY TAXES Taxing Purpose	<u>S</u>	Total Tax Levy	% Change From <u>Prior Year</u>	Taxable Assessed Value or Units	Rates per \$1000 or per Unit	Tax Amount
County Tax - 2014		974,852	6.0	14,300.00	8.311893	118.86
Medicaid		572,071	-1.1	14,300.00	4.877657	69.75
Town Tax - 2014		470,669	0.5	14,300.00	4.008312	57.32
Delevan Fire	TOTAL	9,000	0.0	14,300.00	.386094	5.52
If 65 or over, and this is your primary residence, you may be						
eligible for a Sr. Citizen exemption. You must apply by 3/1.						

Property description(s): 10 06 04

PENALTY SCHEDULE	Penaity/Interest	<u>Amount</u>	Total Due
Due By: 01/31/2014	0.00	251.45	251.45
02/28/2014	2.51	251.45	253.96
03/31/2014	5.03	251.45	256.48

TOTAL TAXES DUE

\$251.45

Apply For Third Party Notification By: 12/15/2014

Taxes paid by _____CA CH

CHECK BOX [] AND RETURN ENTIRE BILL FOR RECEIPT

Bill No. 2014 TOWN & COUNTY TAXES 000618 044200 22.002-3-4.7 RECEIVER'S STUB Town of: Freedom Pay By: 01/31/2014 **Bank Code** 0.00 251.45 251.45 School: Yorkshire/pioneer 02/28/2014 2.51 251.45 253.96 Property Address: 1929 Cheeseman Hill Rd TOTAL TAXES DUE 251.45 03/31/2014 5.03 256.48 \$251.45

Jump Kenneth Jump Carolyn A 7999 Hayes Hollow Rd Colden, NY 14033



* For Fiscal Year 01/01/2014 to 12/31/2014

* Warrant Date 12/11/2013

Bill No. Sequence No.

000619 545

1 of 1

Roll Sect. 1

Full Value Estimate

62.81

Page No.

SWIS S/B/L ADDRESS & LEGAL DESCRIPTION & CK DIGIT

10157 Sandbank Rd

Yorkshire/pioneer

NYS Tax & Finance School District Code:

23.001-1-14.2

Freedom

MAKE CHECKS PAYABLE TO:

Freedom Tax Collector 1188 Eagle Street POB 89 Sandusky, NY 14133

716-492-0961 ext 1

Juran John M PO Box 75 Java Village, NY 14083 TO PAY IN PERSON

1188 Eagle St Mon 9:00AM-1PM

Wed 1-4PM (Jan only)

Thurs 1-4PM (Jan only) & 6-9PM

Fri 9:00AM-1PM Sat 9:00AM - Noon

270 - Mfg housing

CNTY 19,991,024

Parcel Acreage: Account No.

Bank Code

044200

Address:

Town of:

School:

Estimated State Aid:

Value

Tax Purpose

1.016363

TOWN 101,000 61.800

16.60

The Total Assessed Value of this property is: The Uniform Percentage of Value used to establish assessments in your municipality was: 100.00 The assessor estimates the Full Market Value of this property as of July 1, 2012 was: 61.800

If you feel your assessment is too high, you have the right to seek a reduction in the future. For further information, please talk to your assessor or go to www.cattco.org/real_property. Please note that the period for filing complaints on the above assessment has passed.

15.3

Value Tax Purpose Full Value Estimate Exemption

PROPERTY TAXPAYER'S BILL OF RIGHTS

PROPERTY TAXES Taxing Purpose	Total Tax Levy	% Change From Prior Year	Taxable Assessed Value or Units	Rates per \$1000 or per Unit	Tax Amount
Taxing Turpose	Total Tax Levy	11101 I cai		or per cint	1 ax Amount
County Tax - 2014	974,852	6.0	61,800.00	8.311893	513.67
Medicaid	572,071	-1.1	61,800.00	4.877657	301.44
Town Tax - 2014	470.669	0.5	61.800.00	4.008312	247.71

Famersville Fire TOTAL 20.463 If 65 or over, and this is your primary residence, you may be eligible for a Sr. Citizen exemption. You must apply by 3/1. For more information, call your assessor at 716/492-0961

Property description(s): 33 06 03

PENALTY SCHEDULE	renaity/interest	Amount	1 otai Due
Due By: 01/31/2014	0.00	1,125.63	1,125.63
02/28/2014	11.26	1,125.63	1,136.89
03/31/2014	22.51	1,125.63	1,148.14

TOTAL TAXES DUE

Exemption

61,800.00

\$1,125.63

000619

\$1,125.63

044200 23.001-1-14.2

TOTAL TAXES DUE

Bill No.

Bank Code

Apply For Third Party Notification By: 12/15/2014

CHECK BOX [] AND RETURN ENTIRE BILL FOR RECEIPT

2014 TOWN & COUNTY TAXES RECEIVER'S STUB

Pay By: 01/31/2014 0.00 1.125.63 1.125.63 02/28/2014 11.26 1,125.63 1,136.89 03/31/2014 1,125.63 1,148.14 22.51

Juran John M PO Box 75 Java Village, NY 14083

Freedom

Yorkshire/pioneer

10157 Sandbank Rd

Town of:

School:



* For Fiscal Year 01/01/2014 to 12/31/2014

* Warrant Date 12/11/2013

Bill No. Sequence No.

2.35

000620 546

Page No. 1 of 1

MAKE CHECKS PAYABLE TO:

Freedom Tax Collector 1188 Eagle Street POB 89 Sandusky, NY 14133

716-492-0961 ext 1

TO PAY IN PERSON

1188 Eagle St Mon 9:00AM-1PM Wed 1-4PM (Jan only)

Thurs 1-4PM (Jan only) & 6-9PM

Fri 9:00AM-1PM Sat 9:00AM - Noon

Kaczmarowski Daniel J Kaczmarowski Bonnie A 1698 Cheney Rd Freedom, NY 14065

SWIS S/B/L ADDRESS & LEGAL DESCRIPTION & CK DIGIT

13.002-1-27.5 044200 Address: 1698 Cheney Rd

Town of: Freedom

School: Yorkshire/pioneer

NYS Tax & Finance School District Code:

281 - Multiple res Roll Sect. 1

129,500

100.00

129,500

Parcel Acreage: Account No.

Estimated State Aid:

Bank Code

CNTY 19,991,024

TOWN 101,000

PROPERTY TAXPAYER'S BILL OF RIGHTS

The Total Assessed Value of this property is:

The Uniform Percentage of Value used to establish assessments in your municipality was: The assessor estimates the Full Market Value of this property as of July 1, 2012 was:

If you feel your assessment is too high, you have the right to seek a reduction in the future. For further information, please talk to your assessor or go to www.cattco.org/real_property. Please note that the period for filing complaints

on the above assessment has passed. a Full Value Estimate Frameton Value Tay Durroca Full Value Estimate

<u>Exemption</u>	value	Tax Purpose	Full Value Estimate	<u>Exemption</u>	value	Tax Purpose	Full Value Estimate

PROPERTY TAXES <u>Taxing Purpose</u>		Total Tax Levy	% Change From <u>Prior Year</u>	Taxable Assessed Value or Units	Rates per \$1000 or per Unit	Tax Amount
County Tax - 2014		974,852	6.0	129,500.00	8.311893	1,076.39
Medicaid		572,071	-1.1	129,500.00	4.877657	631.66
Town Tax - 2014		470,669	0.5	129,500.00	4.008312	519.08
Arcade Fire	TOTAL	51,819	8.6	129,500.00	.610259	79.03
If 65 or over, and this is your primary residence, you may be						
eligible for a Sr. Citizen exemption. You must apply by 3/1.						
For more information, c	call your assess	or at 716/492-0961				

Property description(s): 14 06 04

Penaity/Interest	Amount	<u> 1 otai Due</u>
0.00	2,306.16	2,306.16
23.06	2,306.16	2,329.22
46.12	2,306.16	2,352.28
	0.00 23.06	0.00 2,306.16 23.06 2,306.16

TOTAL TAXES DUE

\$2,306.16

000620

Apply For Third Party Notification By: 12/15/2014

Yorkshire/pioneer

1698 Cheney Rd

CHECK BOX [] AND RETURN ENTIRE BILL FOR RECEIPT

2014 TOWN & COUNTY TAXES RECEIVER'S STUB Town of: Freedom

2,306.16 Bank Code Pay By: 01/31/2014 0.00 2,306.16 02/28/2014 23.06 2,306.16 2,329.22 03/31/2014 2,352.28 46.12 2,306.16

TOTAL TAXES DUE \$2,306.16

044200 13.002-1-27.5

Bill No.

Kaczmarowski Daniel J Kaczmarowski Bonnie A 1698 Cheney Rd Freedom, NY 14065

School:



* For Fiscal Year 01/01/2014 to 12/31/2014

* Warrant Date 12/11/2013

Bill No. Sequence No.

000621 547

Roll Sect. 1

Page No. 1 of 1

MAKE CHECKS PAYABLE TO:

Freedom Tax Collector 1188 Eagle Street POB 89 Sandusky, NY 14133

716-492-0961 ext 1

TO PAY IN PERSON

1188 Eagle St Mon 9:00AM-1PM

Wed 1-4PM (Jan only)

Thurs 1-4PM (Jan only) & 6-9PM

Fri 9:00AM-1PM Sat 9:00AM - Noon

Kaiser Robert C 11339 Scotch Rd Freedom, NY 14065

SWIS S/B/L ADDRESS & LEGAL DESCRIPTION & CK DIGIT

14.002-2-2.1 044200

Address: 11339 Scotch Rd

Town of: Freedom

School: Yorkshire/pioneer

NYS Tax & Finance School District Code:

270 - Mfg housing 2.25

Parcel Acreage: Account No.

Bank Code

CNTY 19,991,024 **Estimated State Aid:** 42,600

100.00

42,600

TOWN 101,000

PROPERTY TAXPAYER'S BILL OF RIGHTS

The Total Assessed Value of this property is:

The Uniform Percentage of Value used to establish assessments in your municipality was:

The assessor estimates the Full Market Value of this property as of July 1, 2012 was:

If you feel your assessment is too high, you have the right to seek a reduction in the future. For further information, please talk to your assessor or go to www.cattco.org/real_property. Please note that the period for filing complaints

on the above assessment has passed.

For more information, call your assessor at 716/492-0961

Value Tax Purpose Full Value Estimate Value Exemption Exemption Tax Purpose Full Value Estimate

PROPERTY TAX Taxing Purpose	<u>ŒS</u>	Total Tax Levy	% Change From <u>Prior Year</u>	Taxable Assessed Value or Units	Rates per \$1000 or per Unit	Tax Amount
County Tax - 2014		974,852	6.0	42,600.00	8.311893	354.09
Medicaid		572,071	-1.1	42,600.00	4.877657	207.79
Town Tax - 2014		470,669	0.5	42,600.00	4.008312	170.75
Arcade Fire	TOTAL	51,819	8.6	42,600.00	.610259	26.00
If 65 or over, and this is your primary residence, you may be						
eligible for a Sr. Ci	itizen exemption.	You must apply by 3/1.				

Property description(s): 06 06 03

Penalty/Interest	<u>Amount</u>	Total Due
0.00	758.63	758.63
7.59	758.63	766.22
15.17	758.63	773.80
	0.00 7.59	0.00 758.63 7.59 758.63

TOTAL TAXES DUE

15.17

\$758.63

000621

\$758.63

Apply For Third Party Notification By: 12/15/2014

773.80

CHECK BOX [] AND RETURN ENTIRE BILL FOR RECEIPT

Bill No. 2014 TOWN & COUNTY TAXES 044200 14.002-2-2.1 RECEIVER'S STUB Town of: Freedom Pay By: 01/31/2014 **Bank Code** 0.00 758.63 758.63 School: Yorkshire/pioneer 02/28/2014 7.59 758.63 766.22 Property Address: 11339 Scotch Rd TOTAL TAXES DUE

03/31/2014

Kaiser Robert C 11339 Scotch Rd Freedom, NY 14065



758.63

* For Fiscal Year 01/01/2014 to 12/31/2014

* Warrant Date 12/11/2013

Bill No. Sequence No.

Page No.

000622

548 1 of 1

MAKE CHECKS PAYABLE TO:

Freedom Tax Collector 1188 Eagle Street POB 89 Sandusky, NY 14133

716-492-0961 ext 1

TO PAY IN PERSON

1188 Eagle St Mon 9:00AM-1PM

Wed 1-4PM (Jan only)

Thurs 1-4PM (Jan only) & 6-9PM

Fri 9:00AM-1PM Sat 9:00AM - Noon

Kane Alan S 1656 Green Rd Freedom, NY 14065 SWIS S/B/L ADDRESS & LEGAL DESCRIPTION & CK DIGIT

6.003-2-42.4 044200 Address:

1656 Green Rd Town of: Freedom

Yorkshire/pioneer School:

NYS Tax & Finance School District Code:

210 - 1 Family Res Roll Sect. 1 2.30

Parcel Acreage: Account No.

Bank Code

CNTY 19,991,024 **Estimated State Aid:**

77,300

100.00

77,300

TOWN 101,000

PROPERTY TAXPAYER'S BILL OF RIGHTS

The Total Assessed Value of this property is:

The Uniform Percentage of Value used to establish assessments in your municipality was: The assessor estimates the Full Market Value of this property as of July 1, 2012 was:

If you feel your assessment is too high, you have the right to seek a reduction in the future. For further information, please talk to your assessor or go to www.cattco.org/real_property. Please note that the period for filing complaints

on the above assessment has passed.

For more information, call your assessor at 716/492-0961

Value Tax Purpose Full Value Estimate Value Exemption Exemption Tax Purpose Full Value Estimate

PROPERTY TAXE Taxing Purpose	E <u>S</u>	Total Tax Levy	% Change From <u>Prior Year</u>	Taxable Assessed Value or Units	Rates per \$1000 or per Unit	Tax Amount
County Tax - 2014		974,852	6.0	77,300.00	8.311893	642.51
Medicaid		572,071	-1.1	77,300.00	4.877657	377.04
Town Tax - 2014		470,669	0.5	77,300.00	4.008312	309.84
Arcade Fire	TOTAL	51,819	8.6	77,300.00	.610259	47.17
If 65 or over, and this is your primary residence, you may be						
eligible for a Sr. Citizen exemption. You must apply by 3/1.						

Property description(s): 07 06 04

PENALTY SCHEDULE	Penaity/Interest	<u>Amount</u>	Total Due
Due By: 01/31/2014	0.00	1,376.56	1,376.56
02/28/2014	13.77	1,376.56	1,390.33
03/31/2014	27.53	1,376.56	1,404.09

TOTAL TAXES DUE

\$1,376.56

Apply For Third Party Notification By: 12/15/2014

Freedom

Yorkshire/pioneer

1656 Green Rd

CHECK BOX [] AND RETURN ENTIRE BILL FOR RECEIPT

2014 TOWN & COUNTY TAXES RECEIVER'S STUB

Pay By: 01/31/2014 0.00 1.376.56 02/28/2014 13.77 1,376.56 03/31/2014 27.53 1,376.56

1.376.56 1,390.33 1,404.09

Bill No. 000622 044200 6.003-2-42.4

Bank Code

TOTAL TAXES DUE

\$1,376.56

Kane Alan S 1656 Green Rd Freedom, NY 14065

Town of:

School:



* For Fiscal Year 01/01/2014 to 12/31/2014

* Warrant Date 12/11/2013

Bill No. Sequence No.

3.10

000624 549

Page No.

1 of 1

MAKE CHECKS PAYABLE TO:

Freedom Tax Collector 1188 Eagle Street POB 89 Sandusky, NY 14133

716-492-0961 ext 1

TO PAY IN PERSON

1188 Eagle St Mon 9:00AM-1PM Wed 1-4PM (Jan only)

Thurs 1-4PM (Jan only) & 6-9PM

Fri 9:00AM-1PM Sat 9:00AM - Noon

Karpinski Kathleen Karpinski Stephen 740 Freedom Rd Freedom, NY 14065

SWIS S/B/L ADDRESS & LEGAL DESCRIPTION & CK DIGIT

14.002-1-11.1 044200

Address: 740 Freedom Rd

Town of: Freedom

Yorkshire/pioneer School:

NYS Tax & Finance School District Code:

129,000

100.00

129,000

210 - 1 Family Res Roll Sect. 1

Parcel Acreage:

Account No.

Bank Code

Estimated State Aid:

CNTY 19,991,024

TOWN 101,000

PROPERTY TAXPAYER'S BILL OF RIGHTS

The Total Assessed Value of this property is:

The Uniform Percentage of Value used to establish assessments in your municipality was: The assessor estimates the Full Market Value of this property as of July 1, 2012 was:

If you feel your assessment is too high, you have the right to seek a reduction in the future. For further information, please talk to your assessor or go to www.cattco.org/real_property. Please note that the period for filing complaints

on the above assessment has passed.

For more information, call your assessor at 716/492-0961

Value Tax Purpose Full Value Estimate Value Exemption Exemption Tax Purpose Full Value Estimate

PROPERTY TAXI	E <u>S</u>		% Change From	Taxable Assessed Value or Units	Rates per \$1000	
Taxing Purpose		Total Tax Levy	Prior Year	Tunuse Tablessed Value of Chills	or per Unit	Tax Amount
County Tax - 2014		974,852	6.0	129,000.00	8.311893	1,072.23
Medicaid		572,071	-1.1	129,000.00	4.877657	629.22
Town Tax - 2014		470,669	0.5	129,000.00	4.008312	517.07
Arcade Fire	TOTAL	51,819	8.6	129,000.00	.610259	78.72
If 65 or over, and this is your primary residence, you may be						
eligible for a Sr. Citizen exemption. You must apply by 3/1.						

Property description(s): 21 06 03

PENALTY SCHEDUL	E <u>Penaity/Interest</u>	<u>Amount</u>	Total Due
Due By: 01/31/2014	0.00	2,297.24	2,297.24
02/28/2014	22.97	2,297.24	2,320.21
03/31/2014	45.94	2,297.24	2,343.18

TOTAL TAXES DUE

\$2,297.24

Apply For Third Party Notification By: 12/15/2014

CHECK BOX [] AND RETURN ENTIRE BILL FOR RECEIPT

Bill No. 2014 TOWN & COUNTY TAXES 000624 044200 14.002-1-11.1 RECEIVER'S STUB Town of: Freedom Pay By: 01/31/2014 **Bank Code** 0.00 2,297,24 2,297,24 School: Yorkshire/pioneer 02/28/2014 22.97 2,297.24 2,320.21 Property Address: 740 Freedom Rd TOTAL TAXES DUE 03/31/2014 45.94 2.297.24 2,343.18 \$2,297.24

Karpinski Kathleen Karpinski Stephen 740 Freedom Rd Freedom, NY 14065



* For Fiscal Year 01/01/2014 to 12/31/2014

* Warrant Date 12/11/2013

Bill No. Sequence No. Page No.

000625

550 1 of 1

MAKE CHECKS PAYABLE TO:

Freedom Tax Collector 1188 Eagle Street POB 89

Sandusky, NY 14133

716-492-0961 ext 1

TO PAY IN PERSON

1188 Eagle St Mon 9:00AM-1PM

Wed 1-4PM (Jan only)

Thurs 1-4PM (Jan only) & 6-9PM

Fri 9:00AM-1PM Sat 9:00AM - Noon

Keesler Warren 11436 Route 98 Freedom, NY 14065 SWIS S/B/L ADDRESS & LEGAL DESCRIPTION & CK DIGIT

14.005-2-24 044200 Address: 11436 Rte 98 Town of: Freedom

School: Yorkshire/pioneer

NYS Tax & Finance School District Code:

86,500

100.00

86,500

210 - 1 Family Res Roll Sect. 1 **Parcel Dimensions:** 155.30 X 188.00

Account No.

Bank Code

Estimated State Aid:

CNTY 19,991,024

TOWN 101,000

PROPERTY TAXPAYER'S BILL OF RIGHTS

The Total Assessed Value of this property is:

The Uniform Percentage of Value used to establish assessments in your municipality was:

The assessor estimates the Full Market Value of this property as of July 1, 2012 was:

If you feel your assessment is too high, you have the right to seek a reduction in the future. For further information, please talk to your assessor or go to www.cattco.org/real_property. Please note that the period for filing complaints on the above assessment has passed.

eligible for a Sr. Citizen exemption. You must apply by 3/1. For more information, call your assessor at 716/492-0961

Value Tax Purpose Full Value Estimate Value Exemption Exemption Tax Purpose Full Value Estimate

PROPERTY TAX <u>Taxing Purpose</u>	<u>ES</u>	Total Tax Levy	% Change From <u>Prior Year</u>	Taxable Assessed Value or Units	Rates per \$1000 or per Unit	Tax Amount
County Tax - 2014		974,852	6.0	86,500.00	8.311893	718.98
Medicaid		572,071	-1.1	86,500.00	4.877657	421.92
Town Tax - 2014		470,669	0.5	86,500.00	4.008312	346.72
Arcade Fire	TOTAL	51,819	8.6	86,500.00	.610259	52.79
Light	TOTAL	2,500	0.0	86,500.00	.245637	21.25
If 65 or over, and this is your primary residence, you may be						

Property description(s): 38 06 03

Penalty/Interest	Amount	<u> 1 otal Due</u>
0.00	1,561.66	1,561.66
15.62	1,561.66	1,577.28
31.23	1,561.66	1,592.89
	0.00 15.62	0.00 1,561.66 15.62 1,561.66

TOTAL TAXES DUE

\$1,561.66

Apply For Third Party Notification By: 12/15/2014

CHECK BOX [] AND RETURN ENTIRE BILL FOR RECEIPT

Bill No. 000625 2014 TOWN & COUNTY TAXES 044200 RECEIVER'S STUB 14.005-2-24 Town of: Freedom Pay By: 01/31/2014 **Bank Code** 0.00 1.561.66 1,561.66 School: Yorkshire/pioneer 02/28/2014 15.62 1,561.66 1,577.28 Property Address: 11436 Rte 98 TOTAL TAXES DUE 03/31/2014 31.23 1,561.66 1,592.89 \$1,561.66

Keesler Warren 11436 Route 98 Freedom, NY 14065



* For Fiscal Year 01/01/2014 to 12/31/2014

* Warrant Date 12/11/2013

Bill No. Sequence No. Page No.

000626

1 of 1

551

MAKE CHECKS PAYABLE TO:

Freedom Tax Collector 1188 Eagle Street POB 89 Sandusky, NY 14133

716-492-0961 ext 1

TO PAY IN PERSON

1188 Eagle St Mon 9:00AM-1PM Wed 1-4PM (Jan only)

Thurs 1-4PM (Jan only) & 6-9PM

Fri 9:00AM-1PM Sat 9:00AM - Noon

Keller Katherine

PROPERTY TAXPAYER'S BILL OF RIGHTS

10459 Marble Springs Rd Delevan, NY 14042

SWIS S/B/L ADDRESS & LEGAL DESCRIPTION & CK DIGIT

22.002-1-6.2 044200

Address: 10459 Marble Springs Rd

Town of: Freedom

School: Yorkshire/pioneer

NYS Tax & Finance School District Code:

210 - 1 Family Res Roll Sect. 1

Parcel Acreage: Account No.

Bank Code

Estimated State Aid:

CNTY 19,991,024

TOWN 101,000 95,300

1.90

The Total Assessed Value of this property is: The Uniform Percentage of Value used to establish assessments in your municipality was: 100.00 The assessor estimates the Full Market Value of this property as of July 1, 2012 was: 95,300

If you feel your assessment is too high, you have the right to seek a reduction in the future. For further information, please talk to your assessor or go to www.cattco.org/real_property. Please note that the period for filing complaints on the above assessment has passed.

Value Tax Purpose Value Tax Purpose Exemption Full Value Estimate Exemption Full Value Estimate Cvet C/t 20,000 COUNTY/TOWN 20,000 Aged C/t 33.885 COUNTY 33,885 33,885 TOWN 33,885 Aged C/t

PROPERTY TAXES <u>Taxing Purpose</u>	Total Tax Levy	% Change From <u>Prior Year</u>	Taxable Assessed Value or Units	Rates per \$1000 or per Unit	Tax Amount
County Tax - 2014	974,852	6.0	41,415.00	8.311893	344.24
Medicaid	572,071	-1.1	41,415.00	4.877657	202.01
Town Tax - 2014	470,669	0.5	41,415.00	4.008312	166.00
School Relevy					332.67
Delevan Fire TOTAL	9,000	0.0	95,300.00	.386094	36.79
If 65 or over, and this is your prima	arv residence, you may be				

eligible for a Sr. Citizen exemption. You must apply by 3/1. For more information, call your assessor at 716/492-0961 Taxes from one or more prior levies remain due and owing as of 12/10/12. For payment information contact the County Treasurers Office at 716/701-3296 or 716/938-2290.

CONTINUED FAILURE TO PAY ALL OF THE TAXES LEVIED AGAINST THE

PROPERTY WILL RESULT IN THE LOSS OF YOUR PROPERTY.

Property description(s): 18 06 04

PENALTY SCHEDULE	Penaity/Interest	<u>Amount</u>	Total Due	,
Due By: 01/31/2014	0.00	1,081.71	1,081.71	
02/28/2014	10.82	1,081.71	1,092.53	
03/31/2014	21.63	1,081.71	1,103.34	

TOTAL TAXES DUE

\$1,081.71

000626

Apply For Third Party Notification By: 12/15/2014

RECEIVER'S STUB Freedom Town of: Pay By: 01/31/2014 0.00 1.081.71 1.081.71 School: Yorkshire/pioneer 02/28/2014 10.82 1,081.71 1,092.53 Property Address: 10459 Marble Springs Rd 03/31/2014 21.63 1.081.71 1,103.34

\$1.081.71 ** Prior Taxes Due **

044200 22.002-1-6.2

TOTAL TAXES DUE

Bill No.

Bank Code

Keller Katherine 10459 Marble Springs Rd Delevan, NY 14042

CHECK BOX [] AND RETURN ENTIRE BILL FOR RECEIPT 2014 TOWN & COUNTY TAXES

* For Fiscal Year 01/01/2014 to 12/31/2014

* Warrant Date 12/11/2013

Bill No. Sequence No.

000627 552

Page No. 1 of 1

MAKE CHECKS PAYABLE TO:

Freedom Tax Collector 1188 Eagle Street POB 89 Sandusky, NY 14133

716-492-0961 ext 1

TO PAY IN PERSON

1188 Eagle St Mon 9:00AM-1PM Wed 1-4PM (Jan only)

Thurs 1-4PM (Jan only) & 6-9PM

Fri 9:00AM-1PM Sat 9:00AM - Noon

Kelly Donald J 10491 Maple Grove Rd Delevan, NY 14042

SWIS S/B/L ADDRESS & LEGAL DESCRIPTION & CK DIGIT

14.003-1-29 044200

Address: 10491 Maple Grove Rd

Town of: Freedom

School: Yorkshire/pioneer

NYS Tax & Finance School District Code:

148,300

100.00

210 - 1 Family Res Roll Sect. 1 2.61

Parcel Acreage: Account No.

Bank Code

Estimated State Aid:

CNTY 19,991,024

TOWN 101,000

PROPERTY TAXPAYER'S BILL OF RIGHTS

The Total Assessed Value of this property is:

The Uniform Percentage of Value used to establish assessments in your municipality was:

The assessor estimates the Full Market Value of this property as of July 1, 2012 was:

148,300 If you feel your assessment is too high, you have the right to seek a reduction in the future. For further information, please talk to your assessor or go to www.cattco.org/real_property. Please note that the period for filing complaints

on the above assessment has passed.

Exemption	<u>Value</u> <u>Tax Purpose</u>	Full Value Estimate	<u>Exemption</u>	<u>Value</u> <u>Tax Purpose</u>	Full Value Estimate
Aged C/t/s	74,150 COUNTY	74,150	Aged C/t/s	74,150 TOWN	74,150

PROPERTY TAX Taxing Purpose	<u>ES</u>	Total Tax Levy	% Change From Prior Year	Taxable Assessed Value or Units	Rates per \$1000 or per Unit	Tax Amount
Tuxing Turpose		Total Tax Devy	THOI TCUI		or per eme	Tux Amount
County Tax - 2014		974,852	6.0	74,150.00	8.311893	616.33
Medicaid		572,071	-1.1	74,150.00	4.877657	361.68
Town Tax - 2014		470,669	0.5	74,150.00	4.008312	297.22
Arcade Fire	TOTAL	51,819	8.6	148,300.00	.610259	90.50
If 65 or over, and this is your primary residence, you may be						
eligible for a Sr. Citizen exemption. You must apply by 3/1.						
For more information, call your assessor at 716/492-0961						

Property description(s): 03 06 04

PENALTY SCHEDULE	Penalty/Interest	<u>Amount</u>	Total Due
Due By: 01/31/2014	0.00	1,365.73	1,365.73
02/28/2014	13.66	1,365.73	1,379.39
03/31/2014	27.31	1.365.73	1.393.04

TOTAL TAXES DUE

\$1,365.73

Apply For Third Party Notification By: 12/15/2014

CHECK BOX [] AND RETURN ENTIRE BILL FOR RECEIPT

2014 TOWN & COUNTY TAXES RECEIVER'S STUB

Pay By: 01/31/2014

02/28/2014

03/31/2014

0.00 1.365.73 13.66 1,365.73 27.31 1,365.73 1.365.73 1,379.39 1,393.04

Bill No. 000627 044200 14.003-1-29

Bank Code

TOTAL TAXES DUE

\$1,365.73

Kelly Donald J 10491 Maple Grove Rd Delevan, NY 14042

Town of:

School:

Property Address:

Freedom

Yorkshire/pioneer

10491 Maple Grove Rd



* For Fiscal Year 01/01/2014 to 12/31/2014

MAKE CHECKS PAYABLE TO:

* Warrant Date 12/11/2013

Bill No. Sequence No.

000629

Page No.

553 1 of 1

Freedom Tax Collector 1188 Eagle Street POB 89 Sandusky, NY 14133

TO PAY IN PERSON

1188 Eagle St Mon 9:00AM-1PM Wed 1-4PM (Jan only)

Thurs 1-4PM (Jan only) & 6-9PM

Fri 9:00AM-1PM Sat 9:00AM - Noon

716-492-0961 ext 1

Kennedy Melissa A. Nelligan Donald G. & Alisha

1621 Green Rd Freedom, NY 14009 SWIS S/B/L ADDRESS & LEGAL DESCRIPTION & CK DIGIT

14.001-1-4 044200 Address: 1621 Green Rd

Town of: Freedom

Yorkshire/pioneer School:

NYS Tax & Finance School District Code:

71.900

100.00

71.900

210 - 1 Family Res Roll Sect. 1

Parcel Acreage: 4.97

Account No.

Bank Code

Estimated State Aid:

CNTY 19,991,024

TOWN 101,000

PROPERTY TAXPAYER'S BILL OF RIGHTS

The Total Assessed Value of this property is:

The Uniform Percentage of Value used to establish assessments in your municipality was: The assessor estimates the Full Market Value of this property as of July 1, 2012 was:

If you feel your assessment is too high, you have the right to seek a reduction in the future. For further information, please talk to your assessor or go to www.cattco.org/real_property. Please note that the period for filing complaints

on the above assessment has passed.

For more information, call your assessor at 716/492-0961

Value Tax Purpose Full Value Estimate Value Exemption Exemption Tax Purpose Full Value Estimate

PROPERTY TAX Taxing Purpose	<u>ES</u>	Total Tax Levy	% Change From <u>Prior Year</u>	Taxable Assessed Value or Units	Rates per \$1000 or per Unit	Tax Amount
County Tax - 2014		974,852	6.0	71,900.00	8.311893	597.63
Medicaid		572,071	-1.1	71,900.00	4.877657	350.70
Town Tax - 2014		470,669	0.5	71,900.00	4.008312	288.20
Arcade Fire	TOTAL	51,819	8.6	71,900.00	.610259	43.88
If 65 or over, and this is your primary residence, you may be						
eligible for a Sr. Citizen exemption. You must apply by 3/1.						

Property description(s): 06 06 04

80.41
93.21
06.02

TOTAL TAXES DUE

\$1,280.41

Apply For Third Party Notification By: 12/15/2014

CHECK BOX [] AND RETURN ENTIRE BILL FOR RECEIPT

Bill No. 000629 2014 TOWN & COUNTY TAXES 044200 RECEIVER'S STUB 14.001-1-4 Town of: Freedom Pay By: 01/31/2014 **Bank Code** 0.00 1.280.41 1.280.41 School: Yorkshire/pioneer 02/28/2014 12.80 1,280.41 1,293.21 Property Address: 1621 Green Rd TOTAL TAXES DUE 03/31/2014 25.61 1,280.41 1,306.02 \$1,280.41

Kennedy Melissa A. Nelligan Donald G. & Alisha 1621 Green Rd Freedom, NY 14009



* For Fiscal Year 01/01/2014 to 12/31/2014

* Warrant Date 12/11/2013

Bill No. Sequence No. Page No.

000630

1 of 1

554

MAKE CHECKS PAYABLE TO:

Freedom Tax Collector 1188 Eagle Street POB 89 Sandusky, NY 14133

716-492-0961 ext 1

TO PAY IN PERSON

1188 Eagle St Mon 9:00AM-1PM

Wed 1-4PM (Jan only)

Thurs 1-4PM (Jan only) & 6-9PM

Fri 9:00AM-1PM Sat 9:00AM - Noon

Kensv Felicia 11870 North Rd Freedom, NY 14065

SWIS S/B/L ADDRESS & LEGAL DESCRIPTION & CK DIGIT

6.004-1-5.2 044200 Address: 11870 North Rd Town of: Freedom

School: Yorkshire/pioneer

NYS Tax & Finance School District Code:

123,700

100.00

240 - Rural res Roll Sect. 1

Parcel Acreage: 10.30

Account No. 0900

Estimated State Aid:

Bank Code

CNTY 19,991,024

TOWN 101,000

PROPERTY TAXPAYER'S BILL OF RIGHTS

The Total Assessed Value of this property is:

The Uniform Percentage of Value used to establish assessments in your municipality was:

The assessor estimates the Full Market Value of this property as of July 1, 2012 was:

123,700 If you feel your assessment is too high, you have the right to seek a reduction in the future. For further information, please talk to your assessor or go to www.cattco.org/real_property. Please note that the period for filing complaints

on the above assessment has passed.

Exemption	<u>Value</u> <u>Tax Purpose</u>	Full Value Estimate	Exemption	Value	Tax Purpose	Full Value Estimate
Aged C/t	61,850 COUNTY	61,850	Aged C/t	61,850) TOWN	61,850

PROPERTY TAX Taxing Purpose	<u>ES</u>	Total Tax Levy	% Change From <u>Prior Year</u>	Taxable Assessed Value or Units	Rates per \$1000 or per Unit	Tax Amount	
County Tax - 2014		974,852	6.0	61,850.00	8.311893	514.09	
Medicaid		572,071	-1.1	61,850.00	4.877657	301.68	
Town Tax - 2014		470,669	0.5	61,850.00	4.008312	247.91	
Arcade Fire	TOTAL	51,819	8.6	123,700.00	.610259	75.49	
If 65 or over, and this is your primary residence, you may be							
eligible for a Sr. Citizen exemption. You must apply by 3/1.							
For more information, call your assessor at 716/492-0961							

Property description(s): 08/16 06 03

PENALTY SCHEDULE	Penalty/Interest	Amount	Total Due	TOTAL TAXES DIE
Due By: 01/31/2014	0.00	1,139.17	1,139.17	TOTAL TAXES DUE
02/28/2014	11.39	1,139.17	1,150.56	
03/31/2014	22.78	1,139.17	1,161.95	

\$1,139.17

Apply For Third Party Notification By: 12/15/2014

CHECK BOX [] AND RETURN ENTIRE BILL FOR RECEIPT

Bill No. 000630 2014 TOWN & COUNTY TAXES 044200 RECEIVER'S STUB 6.004-1-5.2 Town of: Freedom Pay By: 01/31/2014 **Bank Code** 0.00 1.139.17 1.139.17 School: Yorkshire/pioneer 02/28/2014 11.39 1,139.17 1,150.56 Property Address: 11870 North Rd TOTAL TAXES DUE 03/31/2014 22.78 1,139.17 1,161.95 \$1,139.17

Kensy Felicia 11870 North Rd Freedom, NY 14065



* For Fiscal Year 01/01/2014 to 12/31/2014

* Warrant Date 12/11/2013

Bill No. Sequence No.

000631

Page No.

555 1 of 1

MAKE CHECKS PAYABLE TO:

Freedom Tax Collector 1188 Eagle Street POB 89 Sandusky, NY 14133

716-492-0961 ext 1

TO PAY IN PERSON

1188 Eagle St Mon 9:00AM-1PM Wed 1-4PM (Jan only)

Thurs 1-4PM (Jan only) & 6-9PM

Fri 9:00AM-1PM Sat 9:00AM - Noon

Kepp Gary A Kepp Jean H 6066 Curriers Rd Arcade, NY 14009

SWIS S/B/L ADDRESS & LEGAL DESCRIPTION & CK DIGIT

6.003-3-3.4 044200

Address: 11796 Sparks Rd

Town of: Freedom

School: Yorkshire/pioneer

NYS Tax & Finance School District Code:

580,600

100.00

580,600

416 - Mfg hsing pk Roll Sect. 1

20.30

Parcel Acreage:

Account No.

Bank Code

Estimated State Aid:

CNTY 19,991,024

TOWN 101,000

PROPERTY TAXPAYER'S BILL OF RIGHTS

The Total Assessed Value of this property is:

The Uniform Percentage of Value used to establish assessments in your municipality was: The assessor estimates the Full Market Value of this property as of July 1, 2012 was:

If you feel your assessment is too high, you have the right to seek a reduction in the future. For further information,

please talk to your assessor or go to www.cattco.org/real_property. Please note that the period for filing complaints on the above assessment has passed.

Exemption	Value <u>Tax Purpose</u>	Full Value Estimate	<u>Exemption</u>	Value	Tax Purpose	Full Value Estimate
Wvet C/t	12,000 COUNTY/TOW	N 12,000				

PROPERTY TAXE Taxing Purpose	<u>ES</u>	Total Tax Levy	% Change From Prior Year	Taxable Assessed Value or Units	Rates per \$1000 or per Unit	Tax Amount
County Tax - 2014		974.852	6.0	568,600.00	8.311893	4,726.14
Medicaid		572,071	-1.1	568,600.00	4.877657	2,773.44
Town Tax - 2014		470,669	0.5	568,600.00	4.008312	2,279.13
Arcade Fire	TOTAL	51,819	8.6	580,600.00	.610259	354.32
If 65 or over, and thi	s is your prima	ry residence, you may be				
eligible for a Sr. Citi	zen exemption.	You must apply by 3/1.				
For more information	n, call your ass	essor at 716/492-0961				

Property description(s): 39/40 06 03

Freedom

Yorkshire/pioneer

11796 Sparks Rd

Ff 369.50

PENALTY SCHEDULE	Penalty/Interest	Amount	Total Due
Due By: 01/31/2014	0.00	10,133.03	10,133.03
02/28/2014	101.33	10,133.03	10,234.36
03/31/2014	202.66	10,133.03	10,335.69

TOTAL TAXES DUE

\$10,133.03

Apply For Third Party Notification By: 12/15/2014

CHECK BOX [] AND RETURN ENTIRE BILL FOR RECEIPT

2014 TOWN & COUNTY TAXES RECEIVER'S STUB

Pay By: 01/31/2014 0.00

10.133.03 02/28/2014 101.33 10,133.03 03/31/2014 202.66 10,133.03 Bill No. 044200

10.133.03

10,234.36

10,335.69

000631 6.003-3-3.4

Bank Code

TOTAL TAXES DUE

\$10,133.03

Kepp Gary A Kepp Jean H 6066 Curriers Rd Arcade, NY 14009

Property Address:

Town of:

School:



* For Fiscal Year 01/01/2014 to 12/31/2014

* Warrant Date 12/11/2013

Bill No. Sequence No.

000632

Page No.

556 1 of 1

MAKE CHECKS PAYABLE TO:

Freedom Tax Collector 1188 Eagle Street POB 89 Sandusky, NY 14133

716-492-0961 ext 1

TO PAY IN PERSON

1188 Eagle St Mon 9:00AM-1PM Wed 1-4PM (Jan only)

Thurs 1-4PM (Jan only) & 6-9PM

Fri 9:00AM-1PM Sat 9:00AM - Noon

Kessler Jason Kessler Nicole 2292 Elton Rd Delevan, NY 14042

SWIS S/B/L ADDRESS & LEGAL DESCRIPTION & CK DIGIT

22.002-2-8.8 044200 Address: 2292 Elton Rd Town of: Freedom Yorkshire/pioneer School:

NYS Tax & Finance School District Code:

175,900

100.00

175,900

210 - 1 Family Res Roll Sect. 1

Parcel Acreage: 4.25

Account No.

Bank Code

Estimated State Aid:

CNTY 19,991,024

TOWN 101,000

PROPERTY TAXPAYER'S BILL OF RIGHTS

The Total Assessed Value of this property is:

The Uniform Percentage of Value used to establish assessments in your municipality was:

The assessor estimates the Full Market Value of this property as of July 1, 2012 was:

If you feel your assessment is too high, you have the right to seek a reduction in the future. For further information, please talk to your assessor or go to www.cattco.org/real_property. Please note that the period for filing complaints on the above assessment has passed.

Value Tax Purpose Full Value Estimate Value Exemption Exemption Tax Purpose Full Value Estimate

PROPERTY TAX	ES		% Change From	Taxable Assessed Value or Units	Rates per \$1000	
Taxing Purpose		Total Tax Levy	Prior Year	Tunusci i zisesseu Vuitue or einius	or per Unit	Tax Amount
County Tax - 2014		974,852	6.0	175,900.00	8.311893	1,462.06
Medicaid		572,071	-1.1	175,900.00	4.877657	857.98
Town Tax - 2014		470,669	0.5	175,900.00	4.008312	705.06
Delevan Fire	TOTAL	9,000	0.0	175,900.00	.386094	67.91
If 65 or over, and th	is is your prima	ry residence, you may be				
eligible for a Sr. Cit	izen exemption	You must apply by 3/1.				
For more information	on, call your ass	essor at 716/492-0961				

Property description(s): 09/17 06 04

PENALTY SCHEDULE	Penaity/Interest	<u>Amount</u>	Total Due
Due By: 01/31/2014	0.00	3,093.01	3,093.01
02/28/2014	30.93	3,093.01	3,123.94
03/31/2014	61.86	3,093.01	3,154.87

TOTAL TAXES DUE

\$3,093.01

Apply For Third Party Notification By: 12/15/2014

Freedom

Yorkshire/pioneer

2292 Elton Rd

CHECK BOX [] AND RETURN ENTIRE BILL FOR RECEIPT

2014 TOWN & COUNTY TAXES RECEIVER'S STUB

Pay By: 01/31/2014 0.00 3.093.01 3.093.01 02/28/2014 30.93 3,093.01 03/31/2014 61.86 3,093.01

3,123.94 3,154.87

044200 22.002-2-8.8 **Bank Code**

Bill No.

TOTAL TAXES DUE

\$3,093.01

000632

Kessler Jason Kessler Nicole 2292 Elton Rd Delevan, NY 14042

Town of:

School:



* For Fiscal Year 01/01/2014 to 12/31/2014

* Warrant Date 12/11/2013

Bill No. Sequence No.

000633

557

Page No. 1 of 1

MAKE CHECKS PAYABLE TO:

Freedom Tax Collector 1188 Eagle Street POB 89 Sandusky, NY 14133

716-492-0961 ext 1

TO PAY IN PERSON

1188 Eagle St Mon 9:00AM-1PM Wed 1-4PM (Jan only)

Thurs 1-4PM (Jan only) & 6-9PM

Fri 9:00AM-1PM Sat 9:00AM - Noon

Kessler Ruth 2175 Elton Rd Delevan, NY 14042

SWIS S/B/L ADDRESS & LEGAL DESCRIPTION & CK DIGIT

22.002-2-8.9 044200 Address: 2175 Elton Rd Town of: Freedom

Yorkshire/pioneer School:

NYS Tax & Finance School District Code:

55.300

100.00

55.300

270 - Mfg housing Roll Sect. 1

1.85

Parcel Acreage: Account No.

Bank Code

Estimated State Aid:

CNTY 19,991,024

TOWN 101,000

PROPERTY TAXPAYER'S BILL OF RIGHTS

The Total Assessed Value of this property is:

For more information, call your assessor at 716/492-0961

The Uniform Percentage of Value used to establish assessments in your municipality was: The assessor estimates the Full Market Value of this property as of July 1, 2012 was:

If you feel your assessment is too high, you have the right to seek a reduction in the future. For further information, please talk to your assessor or go to www.cattco.org/real_property. Please note that the period for filing complaints on the above assessment has passed.

Exemption	<u>Value</u> <u>Tax Purpose</u> <u>Ful</u>	l Value Estimate	Exemption	<u>Value</u> <u>Tax Purpose</u>	Full Value Estimate
Wvet C/t	8,295 COUNTY/TOWN	8,295	Aged C/t	23,503 COUNTY	23,503
Aged C/t	23,503 TOWN	23,503			

PROPERTY TAX Taxing Purpose	<u>ES</u>	Total Tax Levy	% Change From <u>Prior Year</u>	Taxable Assessed Value or Units	Rates per \$1000 or per Unit	Tax Amount
County Tax - 2014		974,852	6.0	23,502.00	8.311893	195.35
Medicaid		572,071	-1.1	23,502.00	4.877657	114.63
Town Tax - 2014		470,669	0.5	23,502.00	4.008312	94.20
Delevan Fire	TOTAL	9,000	0.0	55,300.00	.386094	21.35
If 65 or over, and th	nis is your prima	ry residence, you may be				
eligible for a Sr. Cit	tizen exemption.	You must apply by 3/1.				

PENALTY SCHEDULE	Penalty/Interest	Amount	Total Due	TOTAL TAXES DUE	¢125 52
Due By: 01/31/2014	0.00	425.53	425.53	TOTAL TAXES DUE	\$425.53
02/28/2014	4.26	425.53	429.79		
03/31/2014	8 51	425.53	434.04		

Apply For Third Party Notification By: 12/15/2014

CHECK BOX [] AND RETURN ENTIRE BILL FOR RECEIPT

Bill No. 000633 2014 TOWN & COUNTY TAXES 044200 22.002-2-8.9 RECEIVER'S STUB Town of: Freedom Pay By: 01/31/2014 **Bank Code** 0.00 425.53 425.53 School: Yorkshire/pioneer 02/28/2014 4.26 425.53 429.79 Property Address: 2175 Elton Rd TOTAL TAXES DUE 03/31/2014 425.53 434.04 8.51 \$425.53

Kessler Ruth 2175 Elton Rd Delevan, NY 14042



* For Fiscal Year 01/01/2014 to 12/31/2014

* Warrant Date 12/11/2013

Bill No. Sequence No.

000634 558

Page No. 1 of 1

MAKE CHECKS PAYABLE TO:

Freedom Tax Collector 1188 Eagle Street POB 89 Sandusky, NY 14133

716-492-0961 ext 1

TO PAY IN PERSON

1188 Eagle St Mon 9:00AM-1PM Wed 1-4PM (Jan only)

Thurs 1-4PM (Jan only) & 6-9PM

Fri 9:00AM-1PM Sat 9:00AM - Noon

King Donald Jr. 30 Pearl Ter Elma, NY 14059

SWIS S/B/L ADDRESS & LEGAL DESCRIPTION & CK DIGIT

14.004-1-18.14 044200

Address: East County Line Rd

Town of: Freedom School: Cuba-Rush Cent

NYS Tax & Finance School District Code:

37,200

100.00

37,200

322 - Rural vac>10 Roll Sect. 1

Parcel Acreage:

Account No.

Bank Code

CNTY 19,991,024 **Estimated State Aid:**

21.51

TOWN 101,000

** Prior Taxes Due **

PROPERTY TAXPAYER'S BILL OF RIGHTS

The Total Assessed Value of this property is:

The Uniform Percentage of Value used to establish assessments in your municipality was: The assessor estimates the Full Market Value of this property as of July 1, 2012 was:

If you feel your assessment is too high, you have the right to seek a reduction in the future. For further information, please talk to your assessor or go to www.cattco.org/real_property. Please note that the period for filing complaints

on the above assessment has passed. Value Tax Purpose Exemption

Exemption	<u>Value</u>	Tax Purpose	Full Value Estimate	<u>Exemption</u>	Value	Tax Purpose	Full Value Estimate

PROPERTY TAXES <u>Taxing Purpose</u>	Total Tax Levy	% Change From <u>Prior Year</u>	Taxable Assessed Value or Units	Rates per \$1000 or per Unit	Tax Amount
County Tax - 2014	974,852	6.0	37,200.00	8.311893	309.20
Medicaid	572,071	-1.1	37,200.00	4.877657	181.45
Town Tax - 2014	470,669	0.5	37,200.00	4.008312	149.11
School Relevy					639.81
Arcade Fire TOTAL	51,819	8.6	37,200.00	.610259	22.70
If 65 or over, and this is your pr	rimary residence, you may be				

eligible for a Sr. Citizen exemption. You must apply by 3/1. For more information, call your assessor at 716/492-0961 Taxes from one or more prior levies remain due and owing as of 12/10/12. For payment information contact the County Treasurers

Office at 716/701-3296 or 716/938-2290.

CONTINUED FAILURE TO PAY ALL OF THE TAXES LEVIED AGAINST THE

PROPERTY WILL RESULT IN THE LOSS OF YOUR PROPERTY.

PENALTY SCHEDULE	Penalty/Interest	Amount	Total Due	TOTAL TAVES DIE	¢1 202 27
Due By: 01/31/2014	0.00	1,302.27	1,302.27	TOTAL TAXES DUE	\$1,302.27
02/28/2014	13.02	1,302.27	1,315.29		
03/31/2014	26.05	1 302 27	1 328 32		

Apply For Third Party Notification By: 12/15/2014

CHECK BOX [] AND RETURN ENTIRE BILL FOR RECEIPT

Bill No. 000634 2014 TOWN & COUNTY TAXES 044200 14.004-1-18.14 RECEIVER'S STUB Freedom Town of: Pay By: 01/31/2014 **Bank Code** 0.00 1.302.27 1,302,27 School: Cuba-Rush Cent 02/28/2014 13.02 1,302.27 1,315.29 TOTAL TAXES DUE Property Address: East County Line Rd 03/31/2014 26.05 1,302.27 1,328.32 \$1,302,27

King Donald Jr. 30 Pearl Ter Elma, NY 14059



* For Fiscal Year 01/01/2014 to 12/31/2014

* Warrant Date 12/11/2013

Bill No. Sequence No.

000635 559

Page No. 1 of 1

MAKE CHECKS PAYABLE TO:

Freedom Tax Collector 1188 Eagle Street POB 89 Sandusky, NY 14133

716-492-0961 ext 1

TO PAY IN PERSON

1188 Eagle St Mon 9:00AM-1PM

Wed 1-4PM (Jan only)

Thurs 1-4PM (Jan only) & 6-9PM

Fri 9:00AM-1PM Sat 9:00AM - Noon

King Eldon III PO Box 28 Freedom, NY 14065

SWIS S/B/L ADDRESS & LEGAL DESCRIPTION & CK DIGIT

5.004-1-15.34 044200

Address: 1978 Clear Meadow Dr

Town of: Freedom

School: Yorkshire/pioneer

NYS Tax & Finance School District Code:

273,200

100.00

273,200

210 - 1 Family Res Roll Sect. 1

Parcel Acreage: 5.00

Account No.

Bank Code

Estimated State Aid:

CNTY 19,991,024

TOWN 101,000

PROPERTY TAXPAYER'S BILL OF RIGHTS

The Total Assessed Value of this property is:

The Uniform Percentage of Value used to establish assessments in your municipality was:

The assessor estimates the Full Market Value of this property as of July 1, 2012 was:

If you feel your assessment is too high, you have the right to seek a reduction in the future. For further information, please talk to your assessor or go to www.cattco.org/real_property. Please note that the period for filing complaints on the above assessment has passed.

For more information, call your assessor at 716/492-0961

Exemption	Value	Tax Purpose	Full Value Estimate	Exemption	Value	Tax Purpose	Full Value Estimate
Exchiption	v aruc	Tux Turpose	I dii value Estillate	Excliption	v aruc	Tax Turpose	Tull value Estillate

PROPERTY TAX Taxing Purpose	<u>ES</u>	Total Tax Levy	% Change From <u>Prior Year</u>	Taxable Assessed Value or Units	Rates per \$1000 or per Unit	Tax Amount
County Tax - 2014		974,852	6.0	273,200.00	8.311893	2,270.81
Medicaid		572,071	-1.1	273,200.00	4.877657	1,332.58
Town Tax - 2014		470,669	0.5	273,200.00	4.008312	1,095.07
Arcade Fire	TOTAL	51,819	8.6	273,200.00	.610259	166.72
If 65 or over, and the	his is your prima	ry residence, you may be				
eligible for a Sr. Ci	tizen exemption	You must apply by 3/1.				

MAY BE SUBJECT TO PAYMENT UNDER AG DIST LAW UNTIL 2015

Property description(s): 15/23 06 04

Penalty/Interest	<u>Amount</u>	Total Due
0.00	4,865.18	4,865.18
48.65	4,865.18	4,913.83
97.30	4,865.18	4,962.48
	0.00 48.65	0.00 4,865.18 48.65 4,865.18

TOTAL TAXES DUE

\$4,865.18

Apply For Third Party Notification By: 12/15/2014

Freedom

Yorkshire/pioneer

1978 Clear Meadow Dr

CHECK BOX [] AND RETURN ENTIRE BILL FOR RECEIPT

2014 TOWN & COUNTY TAXES RECEIVER'S STUB

03/31/2014

Pay By: 01/31/2014 0.00 4.865.18 02/28/2014

48.65 4,865.18 4,913.83 97.30 4,865.18 4,962.48 Bill No. 000635 044200 5.004-1-15.34

Bank Code 4.865.18

TOTAL TAXES DUE

\$4,865.18

King Eldon III PO Box 28 Freedom, NY 14065

Town of:

School:



* For Fiscal Year 01/01/2014 to 12/31/2014

* Warrant Date 12/11/2013

Bill No. Sequence No.

000636 560

Page No. 1 of 1

MAKE CHECKS PAYABLE TO:

Freedom Tax Collector 1188 Eagle Street POB 89 Sandusky, NY 14133

716-492-0961 ext 1

TO PAY IN PERSON

1188 Eagle St Mon 9:00AM-1PM Wed 1-4PM (Jan only)

Thurs 1-4PM (Jan only) & 6-9PM

Fri 9:00AM-1PM Sat 9:00AM - Noon

King Eldon Jr King Eldon III 11939 S Rte.98 Arcade, NY 14009 SWIS S/B/L ADDRESS & LEGAL DESCRIPTION & CK DIGIT

5.004-1-10.1 044200

Address: 11852 Bixby Hill Rd

Town of: Freedom

School: Yorkshire/pioneer

NYS Tax & Finance School District Code:

105 - Vac farmland Roll Sect. 1

15.47

Account No. 0291

Bank Code

Parcel Acreage:

CNTY 19,991,024 **Estimated State Aid:**

18,600

100.00

18,600

TOWN 101,000

PROPERTY TAXPAYER'S BILL OF RIGHTS

The Total Assessed Value of this property is:

The Uniform Percentage of Value used to establish assessments in your municipality was: The assessor estimates the Full Market Value of this property as of July 1, 2012 was:

If you feel your assessment is too high, you have the right to seek a reduction in the future. For further information, please talk to your assessor or go to www.cattco.org/real_property. Please note that the period for filing complaints

on the above assessment has passed.

Value Tax Purpose Full Value Estimate Value Exemption Exemption Tax Purpose Full Value Estimate Ag Dist 8,700 CO/TOWN/SCH 8,700

PROPERTY TAXI	ES		% Change From	Taxable Assessed Value or Units	Rates per \$1000			
Taxing Purpose		Total Tax Levy	Prior Year	Tunusci i zisesseu Vuitue or einius	or per Unit	Tax Amount		
County Tax - 2014		974,852	6.0	9,900.00	8.311893	82.29		
Medicaid		572,071	-1.1	9,900.00	4.877657	48.29		
Town Tax - 2014		470,669	0.5	9,900.00	4.008312	39.68		
Arcade Fire	TOTAL	51,819	8.6	18,600.00	.610259	11.35		
If 65 or over, and this is your primary residence, you may be								
eligible for a Sr. Cit	eligible for a Sr. Citizen exemption. You must apply by 3/1.							

MAY BE SUBJECT TO PAYMENT UNDER AG DIST LAW UNTIL 2017

For more information, call your assessor at 716/492-0961

Property description(s): 24 06 04

PENALTY SCHEDULE	Penalty/Interest	Amount	Total Due	TOT
Due By: 01/31/2014	0.00	181.61	181.61	TOT
02/28/2014	1.82	181.61	183.43	
03/31/2014	3.63	181.61	185.24	

TAL TAXES DUE

\$181.61

Apply For Third Party Notification By: 12/15/2014

CHECK BOX [] AND RETURN ENTIRE BILL FOR RECEIPT

Bill No. 000636 2014 TOWN & COUNTY TAXES 044200 5.004-1-10.1 RECEIVER'S STUB Freedom Town of: Pay By: 01/31/2014 **Bank Code** 0.00 181.61 181.61 School: Yorkshire/pioneer 02/28/2014 1.82 181.61 183.43 Property Address: 11852 Bixby Hill Rd TOTAL TAXES DUE 181.61 03/31/2014 185.24 3.63 \$181.61

King Eldon Jr King Eldon III 11939 S Rte.98 Arcade, NY 14009



* For Fiscal Year 01/01/2014 to 12/31/2014

* Warrant Date 12/11/2013

Bill No. Sequence No.

4.35

000637

Page No.

MAKE CHECKS PAYABLE TO:

Freedom Tax Collector 1188 Eagle Street POB 89 Sandusky, NY 14133

716-492-0961 ext 1

TO PAY IN PERSON

1188 Eagle St Mon 9:00AM-1PM

Wed 1-4PM (Jan only)

Thurs 1-4PM (Jan only) & 6-9PM

Fri 9:00AM-1PM Sat 9:00AM - Noon

King Eldon Jr King Eldon III 11939 Route 98 S Arcade, NY 14009 SWIS S/B/L ADDRESS & LEGAL DESCRIPTION & CK DIGIT

5.004-1-15.3 044200

Address: Rte 98 Town of: Freedom

School: Yorkshire/pioneer

NYS Tax & Finance School District Code:

37,900

100.00

37,900

270 - Mfg housing Roll Sect. 1

Parcel Acreage:

Account No.

Estimated State Aid:

Bank Code

CNTY 19,991,024

TOWN 101,000

PROPERTY TAXPAYER'S BILL OF RIGHTS

The Total Assessed Value of this property is:

The Uniform Percentage of Value used to establish assessments in your municipality was:

The assessor estimates the Full Market Value of this property as of July 1, 2012 was:

If you feel your assessment is too high, you have the right to seek a reduction in the future. For further information, please talk to your assessor or go to www.cattco.org/real_property. Please note that the period for filing complaints

on the above assessment has passed.

Value Tax Purpose Full Value Estimate Value Exemption Exemption Tax Purpose Full Value Estimate

PROPERTY TAXES Taxing Purpose		Total Tax Levy	% Change From <u>Prior Year</u>	Taxable Assessed Value or Units	Rates per \$1000 or per Unit	Tax Amount		
County Tax - 2014		974,852	6.0	37,900.00	8.311893	315.02		
Medicaid		572,071	-1.1	37,900.00	4.877657	184.86		
Town Tax - 2014		470,669	0.5	37,900.00	4.008312	151.92		
Arcade Fire	TOTAL	51,819	8.6	37,900.00	.610259	23.13		
If 65 or over, and this is your primary residence, you may be								
eligible for a Sr. Citize	eligible for a Sr. Citizen exemption. You must apply by 3/1.							

MAY BE SUBJECT TO PAYMENT UNDER AG DIST LAW UNTIL 2015

For more information, call your assessor at 716/492-0961

Property description(s): 16 06 04

PENALTY SCHEDULE	Penaity/Interest	<u>Amount</u>	Total Due
Due By: 01/31/2014	0.00	674.93	674.93
02/28/2014	6.75	674.93	681.68
03/31/2014	13.50	674.93	688.43

TOTAL TAXES DUE

13.50

\$674.93

\$674.93

Apply For Third Party Notification By: 12/15/2014

688.43

CHECK BOX [] AND RETURN ENTIRE BILL FOR RECEIPT

Bill No. 2014 TOWN & COUNTY TAXES 000637 044200 5.004-1-15.3 RECEIVER'S STUB Town of: Freedom Pay By: 01/31/2014 **Bank Code** 0.00 674.93 674.93 School: Yorkshire/pioneer 02/28/2014 6.75 674.93 681.68 Property Address: TOTAL TAXES DUE Rte 98

03/31/2014

King Eldon Jr King Eldon III 11939 Route 98 S Arcade, NY 14009



674.93

* For Fiscal Year 01/01/2014 to 12/31/2014

* Warrant Date 12/11/2013

Bill No. Sequence No.

000638 562 1 of 1

Page No.

MAKE CHECKS PAYABLE TO:

Freedom Tax Collector 1188 Eagle Street POB 89 Sandusky, NY 14133

716-492-0961 ext 1

TO PAY IN PERSON

1188 Eagle St Mon 9:00AM-1PM

Wed 1-4PM (Jan only)

Thurs 1-4PM (Jan only) & 6-9PM

Fri 9:00AM-1PM Sat 9:00AM - Noon

King Eldon Jr 2035 Clear Meadow Dr Freedom, NY 14065

SWIS S/B/L ADDRESS & LEGAL DESCRIPTION & CK DIGIT

5.004-1-15.21 044200

Address: 2029 Clear Meadow Dr

Town of: Freedom

Yorkshire/pioneer School:

NYS Tax & Finance School District Code:

159,400

100.00

159,400

210 - 1 Family Res Roll Sect. 1

Parcel Acreage: Account No.

Bank Code

CNTY 19,991,024 **Estimated State Aid:**

3.15

TOWN 101,000

PROPERTY TAXPAYER'S BILL OF RIGHTS

The Total Assessed Value of this property is:

The Uniform Percentage of Value used to establish assessments in your municipality was:

The assessor estimates the Full Market Value of this property as of July 1, 2012 was:

If you feel your assessment is too high, you have the right to seek a reduction in the future. For further information, please talk to your assessor or go to www.cattco.org/real_property. Please note that the period for filing complaints

on the above assessment has passed.

Exemption	<u>Value</u>	Tax Purpose	Full Value Estimate	<u>Exemption</u>	<u>Value</u>	Tax Purpose	Full Value Estimate

PROPERTY TAX	ES		% Change From	Taxable Assessed Value or Units	Rates per \$1000	
Taxing Purpose		Total Tax Levy	Prior Year	Tunusci i zisesseu Vuitue or einius	or per Unit	Tax Amount
County Tax - 2014		974,852	6.0	159,400.00	8.311893	1,324.92
Medicaid		572,071	-1.1	159,400.00	4.877657	777.50
Town Tax - 2014		470,669	0.5	159,400.00	4.008312	638.92
Arcade Fire	TOTAL	51,819	8.6	159,400.00	.610259	97.28
If 65 or over, and this is your primary residence, you may be						
eligible for a Sr. Cit	izen exemption	You must apply by 3/1.				
For more information	on, call your ass	essor at 716/492-0961				

Property description(s): 15/23 06 04

renaity/interest	Amount	1 otal Due
0.00	2,838.62	2,838.62
28.39	2,838.62	2,867.01
56.77	2,838.62	2,895.39
	0.00 28.39	0.00 2,838.62 28.39 2,838.62

TOTAL TAXES DUE

\$2,838.62

Apply For Third Party Notification By: 12/15/2014

CHECK BOX [] AND RETURN ENTIRE BILL FOR RECEIPT

2014 TOWN & COUNTY TAXES RECEIVER'S STUB

Pay By: 01/31/2014 0.00 2.838.62 2,838.62 02/28/2014 28.39 2,838.62 03/31/2014 56.77 2,838.62

2,867.01 2,895.39

Bank Code TOTAL TAXES DUE

044200 5.004-1-15.21

Bill No.

\$2,838.62

000638

King Eldon Jr 2035 Clear Meadow Dr Freedom, NY 14065

Town of:

School:

Property Address:

Freedom

Yorkshire/pioneer

2029 Clear Meadow Dr



* For Fiscal Year 01/01/2014 to 12/31/2014

* Warrant Date 12/11/2013

Bill No. Sequence No.

000639

Page No.

563 1 of 1

MAKE CHECKS PAYABLE TO:

Freedom Tax Collector 1188 Eagle Street POB 89 Sandusky, NY 14133

716-492-0961 ext 1

TO PAY IN PERSON

1188 Eagle St Mon 9:00AM-1PM Wed 1-4PM (Jan only)

Thurs 1-4PM (Jan only) & 6-9PM

Fri 9:00AM-1PM Sat 9:00AM - Noon

King Eldon Jr 2035 Clearmeadow Dr Freedom, NY 14065

SWIS S/B/L ADDRESS & LEGAL DESCRIPTION & CK DIGIT

5.004-1-15.25 044200

Address: 1949 Clear Meadow Dr

Town of: Freedom

Yorkshire/pioneer School:

NYS Tax & Finance School District Code:

210 - 1 Family Res Roll Sect. 1

Parcel Acreage: 5.01

Account No.

Bank Code

Estimated State Aid:

104,600

100.00

104,600

CNTY 19,991,024

TOWN 101,000

PROPERTY TAXPAYER'S BILL OF RIGHTS

The Total Assessed Value of this property is:

The Uniform Percentage of Value used to establish assessments in your municipality was: The assessor estimates the Full Market Value of this property as of July 1, 2012 was:

If you feel your assessment is too high, you have the right to seek a reduction in the future. For further information, please talk to your assessor or go to www.cattco.org/real_property. Please note that the period for filing complaints

on the above assessment has passed.

For more information, call your assessor at 716/492-0961

Value Tax Purpose Full Value Estimate Value Exemption Exemption Tax Purpose Full Value Estimate

PROPERTY TAX	<u>ES</u>		% Change From	Taxable Assessed Value or Units	Rates per \$1000			
Taxing Purpose		Total Tax Levy	Prior Year	Tunuse Tassessed Value of Chilis	or per Unit	Tax Amount		
County Tax - 2014		974,852	6.0	104,600.00	8.311893	869.42		
Medicaid		572,071	-1.1	104,600.00	4.877657	510.20		
Town Tax - 2014		470,669	0.5	104,600.00	4.008312	419.27		
Arcade Fire	TOTAL	51,819	8.6	104,600.00	.610259	63.83		
If 65 or over, and this is your primary residence, you may be								
eligible for a Sr. Cit	eligible for a Sr. Citizen exemption. You must apply by 3/1.							

Property description(s): 15 06 04

PENALTY SCHEDULE	Penaity/Interest	<u>Amount</u>	Total Due
Due By: 01/31/2014	0.00	1,862.72	1,862.72
02/28/2014	18.63	1,862.72	1,881.35
03/31/2014	37.25	1,862.72	1,899.97

TOTAL TAXES DUE

\$1,862.72

000639

\$1,862.72

044200 5.004-1-15.25

TOTAL TAXES DUE

Bill No.

Bank Code

Apply For Third Party Notification By: 12/15/2014

CHECK BOX [] AND RETURN ENTIRE BILL FOR RECEIPT

2014 TOWN & COUNTY TAXES RECEIVER'S STUB

Pay By: 01/31/2014 0.00 1.862.72 1.862.72 02/28/2014 18.63 1,862.72 1,881.35 03/31/2014 37.25 1,862.72 1,899.97

King Eldon Jr 2035 Clearmeadow Dr Freedom, NY 14065

Town of:

School:

Property Address:

Freedom

Yorkshire/pioneer

1949 Clear Meadow Dr



* For Fiscal Year 01/01/2014 to 12/31/2014

* Warrant Date 12/11/2013

Bill No. Sequence No.

000640 564

Page No.

1 of 1

MAKE CHECKS PAYABLE TO:

Freedom Tax Collector 1188 Eagle Street POB 89 Sandusky, NY 14133

716-492-0961 ext 1

Ag Dist

TO PAY IN PERSON

1188 Eagle St Mon 9:00AM-1PM Wed 1-4PM (Jan only)

Thurs 1-4PM (Jan only) & 6-9PM

Fri 9:00AM-1PM Sat 9:00AM - Noon

King Eldon Jr. King Eldon III 11939 Route 98 South Arcade, NY 14009

SWIS S/B/L ADDRESS & LEGAL DESCRIPTION & CK DIGIT

5.004-1-11.13 044200

Address: Bixby Hill Rd-Off Co Rd90

Town of: Freedom

School: Yorkshire/pioneer

NYS Tax & Finance School District Code:

105 - Vac farmland Roll Sect. 1

28.15

Parcel Acreage:

Account No.

Bank Code

CNTY 19,991,024 **Estimated State Aid:** 33.800

100.00

33.800

TOWN 101,000

PROPERTY TAXPAYER'S BILL OF RIGHTS

The Total Assessed Value of this property is:

The Uniform Percentage of Value used to establish assessments in your municipality was: The assessor estimates the Full Market Value of this property as of July 1, 2012 was:

17,822 CO/TOWN/SCH

If you feel your assessment is too high, you have the right to seek a reduction in the future. For further information,

17,822

please talk to your assessor or go to www.cattco.org/real_property. Please note that the period for filing complaints on the above assessment has passed. Value Tax Purpose Full Value Estimate Value Exemption Exemption Tax Purpose Full Value Estimate

PROPERTY TAX Taxing Purpose	ŒS	Total Tax Levy	% Change From <u>Prior Year</u>	Taxable Assessed Value or Units	Rates per \$1000 or per Unit	Tax Amount
County Tax - 2014		974,852	6.0	15,978.00	8.311893	132.81
Medicaid		572,071	-1.1	15,978.00	4.877657	77.94
Town Tax - 2014		470,669	0.5	15,978.00	4.008312	64.04
Arcade Fire	TOTAL	51,819	8.6	33,800.00	.610259	20.63
If 65 or over, and this is your primary residence, you may be						
eligible for a Sr. Ci	tizen exemption.	You must apply by 3/1.				

MAY BE SUBJECT TO PAYMENT UNDER AG DIST LAW UNTIL 2017

For more information, call your assessor at 716/492-0961

Property description(s): 23,24 6 4

PENALTY SCHEDULE	Penalty/Interest	<u>Amount</u>	Total Due
Due By: 01/31/2014	0.00	295.42	295.42
02/28/2014	2.95	295.42	298.37
03/31/2014	5.91	295.42	301.33

TOTAL TAXES DUE

\$295.42

Apply For Third Party Notification By: 12/15/2014

CHECK BOX [] AND RETURN ENTIRE BILL FOR RECEIPT

Bill No. 2014 TOWN & COUNTY TAXES 000640 044200 5.004-1-11.13 RECEIVER'S STUB Town of: Freedom 295.42 Bank Code Pay By: 01/31/2014 0.00 295.42 School: Yorkshire/pioneer 02/28/2014 2.95 295.42 298.37 Property Address: Bixby Hill Rd-Off Co Rd90 TOTAL TAXES DUE 03/31/2014 5.91 295.42 301.33 \$295.42

King Eldon Jr. King Eldon III 11939 Route 98 South Arcade, NY 14009



* For Fiscal Year 01/01/2014 to 12/31/2014

* Warrant Date 12/11/2013

Bill No. Sequence No.

000641

Page No. 1 of 1

565

MAKE CHECKS PAYABLE TO:

Freedom Tax Collector 1188 Eagle Street POB 89 Sandusky, NY 14133

716-492-0961 ext 1

TO PAY IN PERSON

1188 Eagle St Mon 9:00AM-1PM Wed 1-4PM (Jan only)

Thurs 1-4PM (Jan only) & 6-9PM

Fri 9:00AM-1PM Sat 9:00AM - Noon

King Eldon Jr. King Eldon III 11939 Rt 98 South Arcade, NY 14009

SWIS S/B/L ADDRESS & LEGAL DESCRIPTION & CK DIGIT

5.004-1-11.14 044200 Address: Bixby Hill Rd Town of: Freedom

School: Yorkshire/pioneer

NYS Tax & Finance School District Code:

34,100

100.00

34,100

105 - Vac farmland Roll Sect. 1

Parcel Acreage:

Account No.

Bank Code

CNTY 19,991,024 **Estimated State Aid:**

28.45

TOWN 101,000

PROPERTY TAXPAYER'S BILL OF RIGHTS

The Total Assessed Value of this property is:

The Uniform Percentage of Value used to establish assessments in your municipality was:

The assessor estimates the Full Market Value of this property as of July 1, 2012 was:

If you feel your assessment is too high, you have the right to seek a reduction in the future. For further information, please talk to your assessor or go to www.cattco.org/real_property. Please note that the period for filing complaints on the above assessment has passed.

Value Tax Purpose Full Value Estimate Value Exemption Exemption Tax Purpose Full Value Estimate Ag Dist 20,582 CO/TOWN/SCH 20,582

PROPERTY TAX Taxing Purpose	<u>ES</u>	Total Tax Levy	% Change From <u>Prior Year</u>	Taxable Assessed Value or Units	Rates per \$1000 or per Unit	Tax Amount
County Tax - 2014		974,852	6.0	13,518.00	8.311893	112.36
Medicaid		572,071	-1.1	13,518.00	4.877657	65.94
Town Tax - 2014		470,669	0.5	13,518.00	4.008312	54.18
Arcade Fire	TOTAL	51,819	8.6	34,100.00	.610259	20.81
If 65 or over, and this is your primary residence, you may be						
eligible for a Sr. Cit	tizen exemption.	You must apply by 3/1.				

MAY BE SUBJECT TO PAYMENT UNDER AG DIST LAW UNTIL 2017

For more information, call your assessor at 716/492-0961

PENALTY SCHEDULE	Penalty/Interest	Amount	Total Due	TOTAL TAVES DUE	\$253.29
Due By: 01/31/2014	0.00	253.29	253.29	TOTAL TAXES DUE	\$253.29
02/28/2014	2.53	253.29	255.82		
03/31/2014	5.07	253.20	258 36		

Apply For Third Party Notification By: 12/15/2014

CHECK BOX [] AND RETURN ENTIRE BILL FOR RECEIPT

Bill No. 000641 2014 TOWN & COUNTY TAXES 044200 5.004-1-11.14 RECEIVER'S STUB Freedom Town of: Pay By: 01/31/2014 **Bank Code** 0.00 253.29 253.29 School: Yorkshire/pioneer 02/28/2014 2.53 253.29 255.82 Property Address: Bixby Hill Rd TOTAL TAXES DUE 03/31/2014 5.07 253.29 258.36 \$253.29

King Eldon Jr. King Eldon III 11939 Rt 98 South Arcade, NY 14009



* For Fiscal Year 01/01/2014 to 12/31/2014

* Warrant Date 12/11/2013

Bill No. Sequence No.

000643 566

Page No.

566 1 of 1

MAKE CHECKS PAYABLE TO:

Freedom Tax Collector 1188 Eagle Street POB 89 Sandusky, NY 14133

716-492-0961 ext 1

TO PAY IN PERSON

1188 Eagle St Mon 9:00AM-1PM

Wed 1-4PM (Jan only)

Thurs 1-4PM (Jan only) & 6-9PM

Fri 9:00AM-1PM Sat 9:00AM - Noon

King Eldon M III PO Box 28 Freedom, NY 14065

SWIS S/B/L ADDRESS & LEGAL DESCRIPTION & CK DIGIT

044200 5.004-1-15.11

Address: 1818 Clear Meadow Dr

Town of: Freedom

School: Yorkshire/pioneer

NYS Tax & Finance School District Code:

210 - 1 Family Res Roll Sect. 1

5.10

Parcel Acreage:

Account No. 1202

Bank Code

Estimated State Aid: CNTY 19,991,024

127,400

100.00

127,400

TOWN 101,000

PROPERTY TAXPAYER'S BILL OF RIGHTS

The Total Assessed Value of this property is:

The Uniform Percentage of Value used to establish assessments in your municipality was:

The assessor estimates the Full Market Value of this property as of July 1, 2012 was:

If you feel your assessment is too high, you have the right to seek a reduction in the future. For further information, please talk to your assessor or go to www.cattco.org/real_property. Please note that the period for filing complaints

on the above assessment has passed.

Exemption	Value	Tax Purpose	Full Value Estimate	Exemption	<u>Value</u>	Tax Purpose	Full Value Estimate

PROPERTY TAXE	<u>S</u>		% Change From	Taxable Assessed Value or Units	Rates per \$1000		
Taxing Purpose		Total Tax Levy	<u>Prior Year</u>		<u>or per Unit</u>	Tax Amount	
County Tax - 2014		974,852	6.0	127,400.00	8.311893	1,058.94	
Medicaid		572,071	-1.1	127,400.00	4.877657	621.41	
Town Tax - 2014		470,669	0.5	127,400.00	4.008312	510.66	
Arcade Fire	TOTAL	51,819	8.6	127,400.00	.610259	77.75	
If 65 or over, and this	s is your prima	ry residence, you may be					
eligible for a Sr. Citiz	eligible for a Sr. Citizen exemption. You must apply by 3/1.						
For more information	, call your asse	essor at 716/492-0961					

Property description(s): 15 06 04

Penaity/Interest	Amount	<u> 1 otai Due</u>
0.00	2,268.76	2,268.76
22.69	2,268.76	2,291.45
45.38	2,268.76	2,314.14
	22.69	0.00 2,268.76 22.69 2,268.76

TOTAL TAXES DUE

\$2,268.76

Apply For Third Party Notification By: 12/15/2014

Freedom

Yorkshire/pioneer

1818 Clear Meadow Dr

Taxes paid by _____CA CI

CHECK BOX [] AND RETURN ENTIRE BILL FOR RECEIPT

2014 TOWN & COUNTY TAXES RECEIVER'S STUB

 Pay By:
 01/31/2014
 0.00
 2,268.76
 2,268.76

 02/28/2014
 22.69
 2,268.76
 2,291.45

 03/31/2014
 45.38
 2,268.76
 2,314.14

TOTAL TAXES DUE

044200 5.004-1-15.11

Bill No.

Bank Code

\$2,268.76

000643

King Eldon M III PO Box 28 Freedom, NY 14065

Property Address:

Town of:

School:



* For Fiscal Year 01/01/2014 to 12/31/2014

* Warrant Date 12/11/2013

Bill No. Sequence No. Page No.

000644 567

1 of 1

MAKE CHECKS PAYABLE TO:

Freedom Tax Collector 1188 Eagle Street POB 89 Sandusky, NY 14133

716-492-0961 ext 1

TO PAY IN PERSON

1188 Eagle St Mon 9:00AM-1PM Wed 1-4PM (Jan only)

Thurs 1-4PM (Jan only) & 6-9PM

Fri 9:00AM-1PM Sat 9:00AM - Noon

King Eldon M III 11939 Rte. 98 Arcade, NY 14009

SWIS S/B/L ADDRESS & LEGAL DESCRIPTION & CK DIGIT

5.004-1-15.31 044200

Address: Brown School House Rd

Town of: Freedom

Yorkshire/pioneer School:

NYS Tax & Finance School District Code:

10.300

100.00

10.300

314 - Rural vac<10 Roll Sect. 1

Parcel Acreage: 2.95

Account No. 1546

Bank Code

Estimated State Aid:

CNTY 19,991,024

TOWN 101,000

PROPERTY TAXPAYER'S BILL OF RIGHTS

The Total Assessed Value of this property is:

The Uniform Percentage of Value used to establish assessments in your municipality was: The assessor estimates the Full Market Value of this property as of July 1, 2012 was:

If you feel your assessment is too high, you have the right to seek a reduction in the future. For further information, please talk to your assessor or go to www.cattco.org/real_property. Please note that the period for filing complaints

on the above assessment has passed.

Exemption	Value	Tax Purpose	Full Value Estimate	Exemption	Value	Tax Purpose	Full Value Estimate
Exchiption	v aruc	Tux Turpose	I dii value Estillate	Excliption	v aruc	Tax Turpose	Tull value Estillate

PROPERTY TAX Taxing Purpose	<u>ES</u>	Total Tax Levy	% Change From Prior Year	Taxable Assessed Value or Units	Rates per \$1000 or per Unit	Tax Amount
County Toy 2014		974.852	6.0	10 200 00	8.311893	85.61
County Tax - 2014		974,832	0.0	10,300.00	6.311693	83.01
Medicaid		572,071	-1.1	10,300.00	4.877657	50.24
Town Tax - 2014		470,669	0.5	10,300.00	4.008312	41.29
Arcade Fire	TOTAL	51,819	8.6	10,300.00	.610259	6.29
If 65 or over, and the	his is your prima	ry residence, you may be				
eligible for a Sr. Citizen exemption. You must apply by 3/1.						
For more informati	on, call your ass	essor at 716/492-0961				

Property description(s): 7,8,15&16 06 04

Penaity/Interest	<u>Amount</u>	<u> 1 otai Due</u>
0.00	183.43	183.43
1.83	183.43	185.26
3.67	183.43	187.10
	0.00 1.83	0.00 183.43 1.83 183.43

TOTAL TAXES DUE

\$183.43

Apply For Third Party Notification By: 12/15/2014

CHECK BOX [] AND RETURN ENTIRE BILL FOR RECEIPT

Bill No. 000644 2014 TOWN & COUNTY TAXES 044200 5.004-1-15.31 RECEIVER'S STUB Town of: Freedom 183.43 Bank Code Pay By: 01/31/2014 0.00 183.43 School: Yorkshire/pioneer 02/28/2014 1.83 183.43 185.26 Property Address: Brown School House Rd TOTAL TAXES DUE 03/31/2014 183.43 187.10 3.67 \$183.43

King Eldon M III 11939 Rte. 98 Arcade, NY 14009



* For Fiscal Year 01/01/2014 to 12/31/2014

* Warrant Date 12/11/2013

Bill No. Sequence No.

Page No.

000645 568

1 of 1

MAKE CHECKS PAYABLE TO:

Freedom Tax Collector 1188 Eagle Street POB 89 Sandusky, NY 14133

716-492-0961 ext 1

TO PAY IN PERSON

1188 Eagle St Mon 9:00AM-1PM Wed 1-4PM (Jan only)

Thurs 1-4PM (Jan only) & 6-9PM

Fri 9:00AM-1PM Sat 9:00AM - Noon

King Eldon M Jr King Eldon M III 1939 Route 98 Arcade, NY 14009

SWIS S/B/L ADDRESS & LEGAL DESCRIPTION & CK DIGIT

5.004-1-11.7 044200 Address: Bixby Hill Rd Town of: Freedom

School: Yorkshire/pioneer

NYS Tax & Finance School District Code:

322 - Rural vac>10 Roll Sect. 1

30.00

Parcel Acreage:

Account No.

Bank Code

CNTY 19,991,024 **Estimated State Aid:** 35,800

100.00

35,800

TOWN 101,000

PROPERTY TAXPAYER'S BILL OF RIGHTS

The Total Assessed Value of this property is:

The Uniform Percentage of Value used to establish assessments in your municipality was:

The assessor estimates the Full Market Value of this property as of July 1, 2012 was:

If you feel your assessment is too high, you have the right to seek a reduction in the future. For further information, please talk to your assessor or go to www.cattco.org/real_property. Please note that the period for filing complaints on the above assessment has passed.

Value Tax Purpose Full Value Estimate Value Exemption Exemption Tax Purpose Full Value Estimate

PROPERTY TAXE	<u>S</u>		% Change From	Taxable Assessed Value or Units	Rates per \$1000	
Taxing Purpose		Total Tax Levy	Prior Year	Tunus Tabbesseu Vunue of Chins	or per Unit	Tax Amount
County Tax - 2014		974,852	6.0	35,800.00	8.311893	297.57
Medicaid		572,071	-1.1	35,800.00	4.877657	174.62
Town Tax - 2014		470,669	0.5	35,800.00	4.008312	143.50
Arcade Fire	TOTAL	51,819	8.6	35,800.00	.610259	21.85
If 65 or over, and thi	s is your prima	ry residence, you may be				
eligible for a Sr. Citi	zen exemption.	You must apply by 3/1.				

Property description(s): 23 06 04 Trailer

For more information, call your assessor at 716/492-0961

PENALTY SCHEDULE	Penalty/Interest	Amount	Total Due
Due By: 01/31/2014	0.00	637.54	637.54
02/28/2014	6.38	637.54	643.92
03/31/2014	12.75	637.54	650.29

TOTAL TAXES DUE \$637.54

Apply For Third Party Notification By: 12/15/2014

CHECK BOX [] AND RETURN ENTIRE BILL FOR RECEIPT

Bill No. 000645 2014 TOWN & COUNTY TAXES 044200 5.004-1-11.7 RECEIVER'S STUB Town of: Freedom Pay By: 01/31/2014 **Bank Code** 0.00 637.54 637.54 School: Yorkshire/pioneer 02/28/2014 6.38 637.54 643.92 Property Address: Bixby Hill Rd TOTAL TAXES DUE 650.29 03/31/2014 12.75 637.54 \$637.54

King Eldon M Jr King Eldon M III 1939 Route 98 Arcade, NY 14009



* For Fiscal Year 01/01/2014 to 12/31/2014

* Warrant Date 12/11/2013

Bill No. Sequence No.

000646 569

Page No. 1 of 1

MAKE CHECKS PAYABLE TO:

Freedom Tax Collector 1188 Eagle Street POB 89 Sandusky, NY 14133

716-492-0961 ext 1

TO PAY IN PERSON

1188 Eagle St Mon 9:00AM-1PM Wed 1-4PM (Jan only)

Thurs 1-4PM (Jan only) & 6-9PM

Fri 9:00AM-1PM Sat 9:00AM - Noon

King Eldon M Jr King Eldon M III 11939 Route 98 South Arcade, NY 14009

SWIS S/B/L ADDRESS & LEGAL DESCRIPTION & CK DIGIT

5.004-1-14.2 044200

Address: Brown School House (Off)

Town of: Freedom

School: Yorkshire/pioneer

NYS Tax & Finance School District Code:

322 - Rural vac>10 Roll Sect. 1

87.64

Parcel Acreage:

Account No.

Bank Code

CNTY 19,991,024 **Estimated State Aid:** 59,300

100.00

59,300

TOWN 101,000

PROPERTY TAXPAYER'S BILL OF RIGHTS

For more information, call your assessor at 716/492-0961

The Total Assessed Value of this property is: The Uniform Percentage of Value used to establish assessments in your municipality was:

The assessor estimates the Full Market Value of this property as of July 1, 2012 was: If you feel your assessment is too high, you have the right to seek a reduction in the future. For further information,

please talk to your assessor or go to www.cattco.org/real_property. Please note that the period for filing complaints on the above assessment has passed.

Value Tax Purpose Full Value Estimate Value Exemption Exemption Tax Purpose Full Value Estimate

PROPERTY TAXE	<u>ES</u>		% Change From	Taxable Assessed Value or Units	Rates per \$1000			
Taxing Purpose		Total Tax Levy	Prior Year	Tunus Tabbesseu Vunue of Chins	or per Unit	Tax Amount		
County Tax - 2014		974,852	6.0	59,300.00	8.311893	492.90		
Medicaid		572,071	-1.1	59,300.00	4.877657	289.25		
Town Tax - 2014		470,669	0.5	59,300.00	4.008312	237.69		
Arcade Fire	TOTAL	51,819	8.6	59,300.00	.610259	36.19		
If 65 or over, and thi	If 65 or over, and this is your primary residence, you may be							
eligible for a Sr. Citi	zen exemption.	You must apply by 3/1.						

Property description(s): 16 6 4

PENALTY SCHEDULE	Penalty/Interest	Amount	Total Due	TOTAL TAVECDIE
Due By: 01/31/2014	0.00	1,056.03	1,056.03	TOTAL TAXES DUE
02/28/2014	10.56	1,056.03	1,066.59	
03/31/2014	21.12	1,056.03	1,077.15	

\$1,056.03

Apply For Third Party Notification By: 12/15/2014

CHECK BOX [] AND RETURN ENTIRE BILL FOR RECEIPT

Bill No. 000646 2014 TOWN & COUNTY TAXES 044200 5.004-1-14.2 RECEIVER'S STUB Town of: Freedom Pay By: 01/31/2014 **Bank Code** 0.00 1.056.03 1.056.03 School: Yorkshire/pioneer 02/28/2014 10.56 1,056.03 1,066.59 Property Address: Brown School House (Off) TOTAL TAXES DUE 03/31/2014 21.12 1,056.03 1,077.15 \$1,056.03

King Eldon M Jr King Eldon M III 11939 Route 98 South Arcade, NY 14009



* For Fiscal Year 01/01/2014 to 12/31/2014

* Warrant Date 12/11/2013

Bill No. Sequence No.

000647 570

Page No. 1 of 1

MAKE CHECKS PAYABLE TO:

Freedom Tax Collector 1188 Eagle Street POB 89 Sandusky, NY 14133

716-492-0961 ext 1

TO PAY IN PERSON

1188 Eagle St Mon 9:00AM-1PM Wed 1-4PM (Jan only)

Thurs 1-4PM (Jan only) & 6-9PM

Fri 9:00AM-1PM Sat 9:00AM - Noon

King Eldon M Jr 11939 Rt 98 S Arcade, NY 14009

SWIS S/B/L ADDRESS & LEGAL DESCRIPTION & CK DIGIT

044200 5.004-1-15.1

Address: Clear Meadow Dr

Town of: Freedom

Yorkshire/pioneer School:

NYS Tax & Finance School District Code:

105 - Vac farmland Roll Sect. 1

11.23

Parcel Acreage:

Account No.

Bank Code

CNTY 19,991,024 **Estimated State Aid:**

TOWN 101,000

PROPERTY TAXPAYER'S BILL OF RIGHTS The Total Assessed Value of this property is:

20,300 The Uniform Percentage of Value used to establish assessments in your municipality was: 100.00 The assessor estimates the Full Market Value of this property as of July 1, 2012 was: 20,300

If you feel your assessment is too high, you have the right to seek a reduction in the future. For further information, please talk to your assessor or go to www.cattco.org/real_property. Please note that the period for filing complaints

on the above assessment has passed.

Exemption	<u>Value Tax Purpose</u> <u>Full Va</u>	alue Estimate	Exemption	Value	Tax Purpose	Full Value Estimate
Ag Dist	16,145 CO/TOWN/SCH	16,145				

PROPERTY TAXE	E <u>S</u>		% Change From	Taxable Assessed Value or Units	Rates per \$1000	
Taxing Purpose		Total Tax Levy	Prior Year	Tunusci i zisesseu Vuitue or einius	or per Unit	Tax Amount
County Tax - 2014		974,852	6.0	4,155.00	8.311893	34.54
Medicaid		572,071	-1.1	4,155.00	4.877657	20.27
Town Tax - 2014		470,669	0.5	4,155.00	4.008312	16.65
Arcade Fire	TOTAL	51,819	8.6	20,300.00	.610259	12.39
If 65 or over, and thi	s is your prima	ry residence, you may be				
eligible for a Sr. Citi	zen exemption.	You must apply by 3/1.				

MAY BE SUBJECT TO PAYMENT UNDER AG DIST LAW UNTIL 2017

For more information, call your assessor at 716/492-0961

Property description(s): 8/15/16 06 04

PENALTY SCHEDULE	Penalty/Interest	Amount	Total Due	TOTAL TAVECDIE
Due By: 01/31/2014	0.00	83.85	83.85	TOTAL TAXES DUE
02/28/2014	0.84	83.85	84.69	
03/31/2014	1.68	83.85	85.53	

\$83.85

Apply For Third Party Notification By: 12/15/2014

CHECK BOX [] AND RETURN ENTIRE BILL FOR RECEIPT

		2014 TOWN RECEIVE	& COUNTY TA	XES		Bill No. 000647 044200 5.004-1-15.1
Town of:	Freedom	RECEIVE	K S STUB			
School:	Yorkshire/pioneer	Pay By: 01/31/2014	0.00	83.85	83.85	Bank Code
Property Address:	Clear Meadow Dr	02/28/2014	0.84	83.85	84.69	TOTAL TAXES DUE
1. 7	Clear Mode W D1	03/31/2014	1.68	83.85	85.53	\$83.85

King Eldon M Jr 11939 Rt 98 S Arcade, NY 14009



* For Fiscal Year 01/01/2014 to 12/31/2014

* Warrant Date 12/11/2013

Bill No. Sequence No. Page No.

000648 571

1 of 1

MAKE CHECKS PAYABLE TO:

Freedom Tax Collector 1188 Eagle Street POB 89 Sandusky, NY 14133

716-492-0961 ext 1

TO PAY IN PERSON

1188 Eagle St Mon 9:00AM-1PM Wed 1-4PM (Jan only)

Thurs 1-4PM (Jan only) & 6-9PM

Fri 9:00AM-1PM Sat 9:00AM - Noon

King Eldon M Jr 11939 Route 98 S Arcade, NY 14009

SWIS S/B/L ADDRESS & LEGAL DESCRIPTION & CK DIGIT

044200 5.004-1-15.16 Address: Clear Meadow Dr

Town of: Freedom

Yorkshire/pioneer School:

NYS Tax & Finance School District Code:

20,000

100.00

20,000

105 - Vac farmland Roll Sect. 1

Parcel Acreage: Account No.

10.99

Bank Code

CNTY 19,991,024 **Estimated State Aid:**

TOWN 101,000

PROPERTY TAXPAYER'S BILL OF RIGHTS

The Total Assessed Value of this property is:

The Uniform Percentage of Value used to establish assessments in your municipality was:

The assessor estimates the Full Market Value of this property as of July 1, 2012 was:

If you feel your assessment is too high, you have the right to seek a reduction in the future. For further information, please talk to your assessor or go to www.cattco.org/real_property. Please note that the period for filing complaints on the above assessment has passed.

Value Tax Purpose Full Value Estimate Value Tax Purpose Exemption Exemption Full Value Estimate Ag Dist 8,040 CO/TOWN/SCH 8,040

PROPERTY TAX Taxing Purpose	<u>KES</u>	Total Tax Levy	% Change From <u>Prior Year</u>	Taxable Assessed Value or Units	Rates per \$1000 or per Unit	Tax Amount
County Tax - 2014	ļ	974,852	6.0	11,960.00	8.311893	99.41
Medicaid		572,071	-1.1	11,960.00	4.877657	58.34
Town Tax - 2014		470,669	0.5	11,960.00	4.008312	47.94
Arcade Fire	TOTAL	51,819	8.6	20,000.00	.610259	12.21
If 65 or over, and t	his is your prima	ry residence, you may be				
eligible for a Sr. Ci	itizen exemption.	You must apply by 3/1.				

MAY BE SUBJECT TO PAYMENT UNDER AG DIST LAW UNTIL 2017

For more information, call your assessor at 716/492-0961

Property description(s): 15/23 06 04

PENALTY SCHEDULE	Penalty/Interest	Amount	Total Due	TOTAL TAVES DIE
Due By: 01/31/2014	0.00	217.90	217.90	TOTAL TAXES DUE
02/28/2014	2.18	217.90	220.08	
03/31/2014	4.36	217.90	222.26	

\$217.90

Apply For Third Party Notification By: 12/15/2014

CHECK BOX [] AND RETURN ENTIRE BILL FOR RECEIPT

		20	014 TOWN & (COUNTY TAX	XES		Bill No.	000648
Town of:	Freedom		RECEIVER'S	S STUB			044200	5.004-1-15.16
School:	Yorkshire/pioneer	Pay By:	01/31/2014	0.00	217.90	217.90	Bank Cod	le
Property Address:	Clear Meadow Dr		02/28/2014	2.18	217.90	220.08	TOTAL	TAXES DUE
			03/31/2014	4.36	217.90	222.26		\$217.90

King Eldon M Jr 11939 Route 98 S Arcade, NY 14009



* For Fiscal Year 01/01/2014 to 12/31/2014

* Warrant Date 12/11/2013

Bill No. Sequence No.

000649 572

Page No.

1 of 1

MAKE CHECKS PAYABLE TO:

Freedom Tax Collector 1188 Eagle Street POB 89 Sandusky, NY 14133

716-492-0961 ext 1

TO PAY IN PERSON

1188 Eagle St Mon 9:00AM-1PM

Wed 1-4PM (Jan only)

Thurs 1-4PM (Jan only) & 6-9PM

Fri 9:00AM-1PM Sat 9:00AM - Noon

King Eldon M Jr 11939 Rt 98 S Arcade, NY 14009

SWIS S/B/L ADDRESS & LEGAL DESCRIPTION & CK DIGIT

5.004-1-15.17 044200

Address: 2035 Clear Meadow Dr

Town of: Freedom

School: Yorkshire/pioneer

NYS Tax & Finance School District Code:

240 - Rural res Roll Sect. 1

90.65

Parcel Acreage:

Account No. 1219

Bank Code

CNTY 19,991,024 **Estimated State Aid:**

275,300

100.00

275,300

TOWN 101,000

PROPERTY TAXPAYER'S BILL OF RIGHTS

The Total Assessed Value of this property is:

For more information, call your assessor at 716/492-0961

The Uniform Percentage of Value used to establish assessments in your municipality was: The assessor estimates the Full Market Value of this property as of July 1, 2012 was:

If you feel your assessment is too high, you have the right to seek a reduction in the future. For further information, please talk to your assessor or go to www.cattco.org/real_property. Please note that the period for filing complaints on the above assessment has passed.

Value Tax Purpose Full Value Estimate Value Exemption Exemption Tax Purpose Full Value Estimate

PROPERTY TAXES Taxing Purpose		Total Tax Levy	% Change From <u>Prior Year</u>	Taxable Assessed Value or Units	Rates per \$1000 or per Unit	Tax Amount
County Tax - 2014		974,852	6.0	275,300.00	8.311893	2,288.26
Medicaid		572,071	-1.1	275,300.00	4.877657	1,342.82
Town Tax - 2014		470,669	0.5	275,300.00	4.008312	1,103.49
Arcade Fire T	OTAL	51,819	8.6	275,300.00	.610259	168.00
If 65 or over, and this is	your primary r	esidence, you may be				
eligible for a Sr. Citizen of	exemption. Y	ou must apply by 3/1.				

Property description(s): 15/23 06 04

PENALTY SCHE	DULE <u>Penaity/Intere</u>	<u>Amount</u>	Total Due
Due By: 01/31/201	0.00	4,902.57	4,902.57
02/28/201	14 49.03	4,902.57	4,951.60
03/31/201	14 98.05	4,902.57	5,000.62

TOTAL TAXES DUE

98.05

\$4,902.57

000649

\$4,902.57

Bill No.

Apply For Third Party Notification By: 12/15/2014

5,000.62

CHECK BOX [] AND RETURN ENTIRE BILL FOR RECEIPT

2014 TOWN & COUNTY TAXES 044200 5.004-1-15.17 RECEIVER'S STUB Town of: Freedom Pay By: 01/31/2014 **Bank Code** 0.00 4,902.57 4.902.57 School: Yorkshire/pioneer 02/28/2014 49.03 4,902.57 4,951.60 Property Address: 2035 Clear Meadow Dr TOTAL TAXES DUE

03/31/2014

King Eldon M Jr 11939 Rt 98 S Arcade, NY 14009

4,902.57

* For Fiscal Year 01/01/2014 to 12/31/2014

* Warrant Date 12/11/2013

Bill No. Sequence No.

000650 573

Page No.

1 of 1

MAKE CHECKS PAYABLE TO:

Freedom Tax Collector 1188 Eagle Street POB 89 Sandusky, NY 14133

716-492-0961 ext 1

TO PAY IN PERSON

1188 Eagle St Mon 9:00AM-1PM Wed 1-4PM (Jan only)

Thurs 1-4PM (Jan only) & 6-9PM

Fri 9:00AM-1PM Sat 9:00AM - Noon

King Eldon M Jr King Eldon M 11939 Rte 98 S Arcade, NY 14009

SWIS S/B/L ADDRESS & LEGAL DESCRIPTION & CK DIGIT

5.004-1-15.28 044200 Address: 11939 Rte 98 Town of: Freedom Yorkshire/pioneer School:

NYS Tax & Finance School District Code:

246,800

100.00

246,800

447 - Truck termnl Roll Sect. 1

Parcel Acreage: 4.55

Account No.

Estimated State Aid:

Bank Code

CNTY 19,991,024

TOWN 101,000

PROPERTY TAXPAYER'S BILL OF RIGHTS

The Total Assessed Value of this property is:

The Uniform Percentage of Value used to establish assessments in your municipality was: The assessor estimates the Full Market Value of this property as of July 1, 2012 was:

If you feel your assessment is too high, you have the right to seek a reduction in the future. For further information, please talk to your assessor or go to www.cattco.org/real_property. Please note that the period for filing complaints

on the above assessment has passed.

Exemption	Value	Tax Purpose	Full Value Estimate	Exemption	Value	Tax Purpose	Full Value Estimate
Exchiption	v aruc	Tux Turpose	I dii value Estillate	Excliption	v aruc	Tax Turpose	Tull value Estillate

PROPERTY TAX Taxing Purpose	ES	<u>Total Tax Levy</u>	% Change From <u>Prior Year</u>	Taxable Assessed Value or Units	Rates per \$1000 or per Unit	Tax Amount	
County Tax - 2014		974,852	6.0	246,800.00	8.311893	2,051.38	
Medicaid		572,071	-1.1	246,800.00	4.877657	1,203.81	
Town Tax - 2014		470,669	0.5	246,800.00	4.008312	989.25	
Arcade Fire	TOTAL	51,819	8.6	246,800.00	.610259	150.61	
If 65 or over, and this is your primary residence, you may be							
eligible for a Sr. Cit	tizen exemption.	You must apply by 3/1.					
For more information	on, call your asso	essor at 716/492-0961					

Property description(s): 08/16 06 04

Ff 208.00

PENALTY SCHEDULE	Penalty/Interest	Amount	Total Due	
Due By: 01/31/2014	0.00	4,395.05	4,395.05	
02/28/2014	43.95	4,395.05	4,439.00	
03/31/2014	87.90	4,395.05	4,482.95	

TOTAL TAXES DUE

\$4,395.05

Apply For Third Party Notification By: 12/15/2014

Yorkshire/pioneer

11939 Rte 98

CHECK BOX [] AND RETURN ENTIRE BILL FOR RECEIPT

2014 TOWN & COUNTY TAXES RECEIVER'S STUB Town of: Freedom

Pay By: 01/31/2014 0.00 4,395.05 4.395.05 02/28/2014 43.95 4,395.05 03/31/2014 87.90

4,439.00 4,395.05 4,482.95

044200 5.004-1-15.28

Bank Code

Bill No.

TOTAL TAXES DUE

\$4,395.05

000650

King Eldon M Jr King Eldon M 11939 Rte 98 S Arcade, NY 14009

Property Address:

School:



* For Fiscal Year 01/01/2014 to 12/31/2014

* Warrant Date 12/11/2013

Bill No. Sequence No.

000651

Page No.

574 1 of 1

MAKE CHECKS PAYABLE TO:

Freedom Tax Collector 1188 Eagle Street POB 89 Sandusky, NY 14133

716-492-0961 ext 1

TO PAY IN PERSON

1188 Eagle St Mon 9:00AM-1PM Wed 1-4PM (Jan only)

Thurs 1-4PM (Jan only) & 6-9PM

Fri 9:00AM-1PM Sat 9:00AM - Noon

King Eldon M Jr 11939 Route 98 South Arcade, NY 14009

SWIS S/B/L ADDRESS & LEGAL DESCRIPTION & CK DIGIT

5.004-1-15.29 044200

Address: Brown School House Rd

Town of: Freedom

School: Yorkshire/pioneer

NYS Tax & Finance School District Code:

322 - Rural vac>10 Roll Sect. 1

72.20

Parcel Acreage:

Account No. 1396

Bank Code

CNTY 19,991,024 **Estimated State Aid:**

95,800

100.00

TOWN 101,000

PROPERTY TAXPAYER'S BILL OF RIGHTS

The Total Assessed Value of this property is:

The Uniform Percentage of Value used to establish assessments in your municipality was: The assessor estimates the Full Market Value of this property as of July 1, 2012 was:

95,800 If you feel your assessment is too high, you have the right to seek a reduction in the future. For further information, please talk to your assessor or go to www.cattco.org/real_property. Please note that the period for filing complaints

on the above assessment has passed.

Value Tax Purpose Full Value Estimate Value Exemption Exemption Tax Purpose Full Value Estimate Ag Dist 46,867 CO/TOWN/SCH 46,867

PROPERTY TAXI	ES		% Change From	Taxable Assessed Value or Units	Rates per \$1000	
Taxing Purpose		Total Tax Levy	Prior Year	Tunusci i zisesseu Vuitue or einius	or per Unit	Tax Amount
County Tax - 2014		974,852	6.0	48,933.00	8.311893	406.73
Medicaid		572,071	-1.1	48,933.00	4.877657	238.68
Town Tax - 2014		470,669	0.5	48,933.00	4.008312	196.14
Arcade Fire	TOTAL	51,819	8.6	95,800.00	.610259	58.46
If 65 or over, and this is your primary residence, you may be						
eligible for a Sr. Citizen exemption. You must apply by 3/1.						

MAY BE SUBJECT TO PAYMENT UNDER AG DIST LAW UNTIL 2017

For more information, call your assessor at 716/492-0961

Property description(s): 7,8,15&16 06 04

$\frac{1}{2}$ \mathbf{T}
)1
)1
(

OTAL TAXES DUE

\$900.01

Apply For Third Party Notification By: 12/15/2014

CHECK BOX [] AND RETURN ENTIRE BILL FOR RECEIPT

Bill No. 000651 2014 TOWN & COUNTY TAXES 044200 5.004-1-15.29 RECEIVER'S STUB Town of: Freedom Pay By: 01/31/2014 **Bank Code** 0.00 900.01 900.01 School: Yorkshire/pioneer 02/28/2014 9.00 900.01 909.01 Property Address: TOTAL TAXES DUE Brown School House Rd 03/31/2014 18.00 900.01 918.01 \$900.01

King Eldon M Jr 11939 Route 98 South Arcade, NY 14009



* For Fiscal Year 01/01/2014 to 12/31/2014

* Warrant Date 12/11/2013

Bill No. Sequence No.

000652

575

Page No. 1 of 1

MAKE CHECKS PAYABLE TO:

Freedom Tax Collector 1188 Eagle Street POB 89 Sandusky, NY 14133

716-492-0961 ext 1

TO PAY IN PERSON

1188 Eagle St Mon 9:00AM-1PM Wed 1-4PM (Jan only)

Thurs 1-4PM (Jan only) & 6-9PM

Fri 9:00AM-1PM Sat 9:00AM - Noon

King Eldon M Jr King Mary Jane 2035 Clear Meadow Dr Freedom, NY 14065

SWIS S/B/L ADDRESS & LEGAL DESCRIPTION & CK DIGIT

6.003-3-1.7 044200 Address: Bray Rd Town of: Freedom

School: Yorkshire/pioneer

NYS Tax & Finance School District Code:

35,900

100.00

35,900

322 - Rural vac>10 Roll Sect. 1

30.15

Parcel Acreage: Account No.

Bank Code

Estimated State Aid:

CNTY 19,991,024

TOWN 101,000

PROPERTY TAXPAYER'S BILL OF RIGHTS

The Total Assessed Value of this property is:

The Uniform Percentage of Value used to establish assessments in your municipality was: The assessor estimates the Full Market Value of this property as of July 1, 2012 was:

If you feel your assessment is too high, you have the right to seek a reduction in the future. For further information, please talk to your assessor or go to www.cattco.org/real_property. Please note that the period for filing complaints

on the above assessment has passed.

Exemption	Value	Tax Purpose	Full Value Estimate	Exemption	Value	Tax Purpose	Full Value Estimate
Exchiption	v aruc	Tux Turpose	I dii value Estillate	Excliption	v aruc	Tax Turpose	Tull value Estillate

PROPERTY TAX Taxing Purpose	<u>ES</u>	<u>Total Tax Levy</u>	% Change From <u>Prior Year</u>	Taxable Assessed Value or Units	Rates per \$1000 or per Unit	Tax Amount
County Tax - 2014		974,852	6.0	35,900.00	8.311893	298.40
Medicaid		572,071	-1.1	35,900.00	4.877657	175.11
Town Tax - 2014		470,669	0.5	35,900.00	4.008312	143.90
Arcade Fire	TOTAL	51,819	8.6	35,900.00	.610259	21.91
If 65 or over, and this is your primary residence, you may be						
eligible for a Sr. Citizen exemption. You must apply by 3/1.						
For more information, call your assessor at 716/492-0961						

Property description(s): 40 06 03

PENALTY SCHEDULE	renaity/interest	Amount	Total Due	$T \cap T$
Due By: 01/31/2014	0.00	639.32	639.32	TOTA
02/28/2014	6.39	639.32	645.71	
03/31/2014	12.79	639.32	652.11	

AL TAXES DUE

\$639.32

Apply For Third Party Notification By: 12/15/2014

CHECK BOX [] AND RETURN ENTIRE BILL FOR RECEIPT

Bill No. 000652 2014 TOWN & COUNTY TAXES 044200 RECEIVER'S STUB 6.003-3-1.7 Town of: Freedom 639,32 Bank Code Pay By: 01/31/2014 0.00 639.32 School: Yorkshire/pioneer 02/28/2014 6.39 639.32 645.71 Property Address: Bray Rd TOTAL TAXES DUE 03/31/2014 12.79 639.32 652.11 \$639.32

King Eldon M Jr King Mary Jane 2035 Clear Meadow Dr Freedom, NY 14065



* For Fiscal Year 01/01/2014 to 12/31/2014

* Warrant Date 12/11/2013

Bill No. Sequence No.

000653 576

Page No. 1 of 1

MAKE CHECKS PAYABLE TO:

Freedom Tax Collector 1188 Eagle Street POB 89 Sandusky, NY 14133

716-492-0961 ext 1

TO PAY IN PERSON

1188 Eagle St Mon 9:00AM-1PM Wed 1-4PM (Jan only)

Thurs 1-4PM (Jan only) & 6-9PM

Fri 9:00AM-1PM Sat 9:00AM - Noon

King Michelle R 3707 Roszyk Hill Rd Machias, NY 14101

SWIS S/B/L ADDRESS & LEGAL DESCRIPTION & CK DIGIT

14.005-1-56 044200

Address: 11471 Mutton Hollow Rd

Town of: Freedom

School: Yorkshire/pioneer

NYS Tax & Finance School District Code:

21.300

100.00

270 - Mfg housing Roll Sect. 1

Parcel Dimensions: 100.00 X 200.00

Account No.

Bank Code

Estimated State Aid:

CNTY 19,991,024

TOWN 101,000

PROPERTY TAXPAYER'S BILL OF RIGHTS

The Total Assessed Value of this property is:

The Uniform Percentage of Value used to establish assessments in your municipality was: The assessor estimates the Full Market Value of this property as of July 1, 2012 was:

21.300 If you feel your assessment is too high, you have the right to seek a reduction in the future. For further information, please talk to your assessor or go to www.cattco.org/real_property. Please note that the period for filing complaints

on the above assessment has passed.

Value Tax Purpose Full Value Estimate Value Exemption Exemption Tax Purpose Full Value Estimate

PROPERTY TAXES <u>Taxing Purpose</u>		Total Tax Levy	% Change From <u>Prior Year</u>	Taxable Assessed Value or Units	Rates per \$1000 or per Unit	Tax Amount
County Tax - 2014		974,852	6.0	21,300.00	8.311893	177.04
Medicaid		572,071	-1.1	21,300.00	4.877657	103.89
Town Tax - 2014		470,669	0.5	21,300.00	4.008312	85.38
School Relevy						323.07
Arcade Fire	TOTAL	51,819	8.6	21,300.00	.610259	13.00
If 65 or over, and this is your primary residence, you may be						

eligible for a Sr. Citizen exemption. You must apply by 3/1.

For more information, call your assessor at 716/492-0961

Taxes from one or more prior levies remain due and owing as of

12/10/12. For payment information contact the County Treasurers

Office at 716/701-3296 or 716/938-2290.

CONTINUED FAILURE TO PAY ALL OF THE TAXES LEVIED AGAINST THE

PROPERTY WILL RESULT IN THE LOSS OF YOUR PROPERTY.

Property description(s): 38 06 03

PENALTY SCHEDULE	Penalty/Interest	<u>Amount</u>	Total Due
Due By: 01/31/2014	0.00	702.38	702.38
02/28/2014	7.02	702.38	709.40
03/31/2014	14.05	702.38	716.43

TOTAL TAXES DUE

\$702.38

Apply For Third Party Notification By: 12/15/2014



Freedom

Yorkshire/pioneer

11471 Mutton Hollow Rd

CHECK BOX [] AND RETURN ENTIRE BILL FOR RECEIPT

2014 TOWN & COUNTY TAXES RECEIVER'S STUB

Pay By: 01/31/2014 0.00 702.38 702.38 02/28/2014 7.02 702.38 709.40 03/31/2014 14.05 702.38 716.43

000653 044200 14.005-1-56 Bank Code

TOTAL TAXES DUE

Bill No.

\$702.38 ** Prior Taxes Due **

King Michelle R 3707 Roszyk Hill Rd Machias, NY 14101

Town of:

School:



* For Fiscal Year 01/01/2014 to 12/31/2014

* Warrant Date 12/11/2013

Bill No. Sequence No.

000654 577

Page No. 1 of 1

MAKE CHECKS PAYABLE TO:

Freedom Tax Collector 1188 Eagle Street POB 89 Sandusky, NY 14133

716-492-0961 ext 1

TO PAY IN PERSON

1188 Eagle St Mon 9:00AM-1PM

Wed 1-4PM (Jan only)

Thurs 1-4PM (Jan only) & 6-9PM

Fri 9:00AM-1PM Sat 9:00AM - Noon

King Michelle R 3707 Roszyk Hill Rd Machias, NY 14101

SWIS S/B/L ADDRESS & LEGAL DESCRIPTION & CK DIGIT

044200 22.002-1-15

Address: 10311 Marble Springs Rd

Town of: Freedom

School: Yorkshire/pioneer

NYS Tax & Finance School District Code:

64,000

100.00

64,000

210 - 1 Family Res Roll Sect. 1 **Parcel Dimensions:** 72.60 X 203.00

Account No.

Bank Code

Estimated State Aid:

CNTY 19,991,024

TOWN 101,000

PROPERTY TAXPAYER'S BILL OF RIGHTS

The Total Assessed Value of this property is:

For more information, call your assessor at 716/492-0961

The Uniform Percentage of Value used to establish assessments in your municipality was:

The assessor estimates the Full Market Value of this property as of July 1, 2012 was:

If you feel your assessment is too high, you have the right to seek a reduction in the future. For further information, please talk to your assessor or go to www.cattco.org/real_property. Please note that the period for filing complaints on the above assessment has passed.

Value Tax Purpose Full Value Estimate Value Exemption Exemption Tax Purpose Full Value Estimate

PROPERTY TAXES	<u>S</u>		% Change From	Taxable Assessed Value or Units	Rates per \$1000	
Taxing Purpose		Total Tax Levy	Prior Year	Tunus Tabbesseu Vunue of Chins	or per Unit	Tax Amount
County Tax - 2014		974,852	6.0	64,000.00	8.311893	531.96
Medicaid		572,071	-1.1	64,000.00	4.877657	312.17
Town Tax - 2014		470,669	0.5	64,000.00	4.008312	256.53
School Relevy						970.75
Delevan Fire	TOTAL	9,000	0.0	64,000.00	.386094	24.71
If 65 or over, and this is your primary residence, you may be						
eligible for a Sr. Citiz	en exemption.	You must apply by 3/1.				

Property description(s): 18 06 04

NALTY SCHEDULE	Penalty/Interest	<u>Amount</u>	Total Due
e By: 01/31/2014	0.00	2,096.12	2,096.12
02/28/2014	20.96	2,096.12	2,117.08
03/31/2014	41.92	2,096.12	2,138.04
02/28/2014	20.96	2,096.12	2,117.0

TOTAL TAXES DUE

\$2,096.12

Apply For Third Party Notification By: 12/15/2014

10311 Marble Springs Rd

CHECK BOX [] AND RETURN ENTIRE BILL FOR RECEIPT

2014 TOWN & COUNTY TAXES RECEIVER'S STUB Town of: Freedom 2.096.12 School: Yorkshire/pioneer

Pay By: 01/31/2014 0.00 02/28/2014

03/31/2014

20.96 2,096.12 41.92 2,096.12 2.096.12 2,117.08 2,138.04

Bill No. 000654 044200 22.002-1-15

Bank Code

TOTAL TAXES DUE

\$2,096.12

King Michelle R 3707 Roszyk Hill Rd Machias, NY 14101



* For Fiscal Year 01/01/2014 to 12/31/2014

* Warrant Date 12/11/2013

Bill No. Sequence No.

000655 578

Page No.

578 1 of 1

MAKE CHECKS PAYABLE TO:

Freedom Tax Collector 1188 Eagle Street POB 89 Sandusky, NY 14133

716-492-0961 ext 1

TO PAY IN PERSON

1188 Eagle St Mon 9:00AM-1PM

Wed 1-4PM (Jan only)

Thurs 1-4PM (Jan only) & 6-9PM

Fri 9:00AM-1PM Sat 9:00AM - Noon

Kinney Linda PO Box 34 Sandusky, NY 14133

nney Linda

SWIS S/B/L ADDRESS & LEGAL DESCRIPTION & CK DIGIT

044200 14.001-2-1.1

Address: 11531 Mutton Hollow Rd

Town of: Freedom

School: Yorkshire/pioneer

NYS Tax & Finance School District Code:

145,000

100.00

145,000

210 - 1 Family Res Roll Sect. 1
Parcel Acreage: 9.20

Parcel Acreage: Account No. 0359

Bank Code

Estimated State Aid:

Jank Couc

CNTY 19,991,024

TOWN 101,000

PROPERTY TAXPAYER'S BILL OF RIGHTS

The Total Assessed Value of this property is:

The **Uniform Percentage of Value** used to establish assessments in your municipality was:

The assessor estimates the Full Market Value of this property as of July 1, 2012 was:

If you feel your assessment is too high, you have the right to seek a reduction in the future. For further information, please talk to your assessor or go to www.cattco.org/real_property. Please note that the period for filing complaints

on the above assessment has passed.

For more information, call your assessor at 716/492-0961

Exemption Value Tax Purpose Full Value Estimate Exemption Value Tax Purpose Full Value Estimate

PROPERTY TAX	<u>ES</u>		% Change From	Taxable Assessed Value or Units	Rates per \$1000	
Taxing Purpose		Total Tax Levy	Prior Year		or per Unit	Tax Amount
County Tax - 2014		974,852	6.0	145,000.00	8.311893	1,205.22
Medicaid		572,071	-1.1	145,000.00	4.877657	707.26
Town Tax - 2014		470,669	0.5	145,000.00	4.008312	581.21
Arcade Fire	TOTAL	51,819	8.6	145,000.00	.610259	88.49
If 65 or over, and this is your primary residence, you may be						
eligible for a Sr. Cit	tizen exemption.	You must apply by 3/1.				

Property description(s): 38 06 03

Penaity/Interest	Amount	<u> 1 otal Due</u>
0.00	2,582.18	2,582.18
25.82	2,582.18	2,608.00
51.64	2,582.18	2,633.82
	0.00 25.82	0.00 2,582.18 25.82 2,582.18

TOTAL TAXES DUE

\$2,582.18

000655

Apply For Third Party Notification By: 12/15/2014

Freedom

Yorkshire/pioneer

11531 Mutton Hollow Rd

Taxes paid by _____CA CH

CHECK BOX [] AND RETURN ENTIRE BILL FOR RECEIPT

2014 TOWN & COUNTY TAXES RECEIVER'S STUB

 Pay By:
 01/31/2014
 0.00
 2,582.18
 2,582.18

 02/28/2014
 25.82
 2,582.18
 2,608.00

 03/31/2014
 51.64
 2,582.18
 2,633.82

TOTAL TAXES DUE \$2,582.18

044200 14.001-2-1.1

Bill No.

Bank Code

Kinney Linda PO Box 34 Sandusky, NY 14133

Town of:

School:



* For Fiscal Year 01/01/2014 to 12/31/2014

* Warrant Date 12/11/2013

Bill No. Sequence No.

000656 579

579 1 of 1

Page No. 1

MAKE CHECKS PAYABLE TO:

Freedom Tax Collector 1188 Eagle Street POB 89 Sandusky, NY 14133

716-492-0961 ext 1

TO PAY IN PERSON

1188 Eagle St Mon 9:00AM-1PM Wed 1-4PM (Jan only)

Thurs 1-4PM (Jan only) & 6-9PM

Fri 9:00AM-1PM Sat 9:00AM - Noon

Kirkby Gerald 8122 Olean Rd Holland, NY 14080

SWIS S/B/L ADDRESS & LEGAL DESCRIPTION & CK DIGIT

044200 22.002-2-11

Address: 10064 Pigeon Hill Rd

Town of: Freedom

School: Yorkshire/pioneer

NYS Tax & Finance School District Code:

10.300

100.00

10.300

331 - Com vac w/im **Roll Sect.** 1

Parcel Dimensions: 145.00 X 195.00

Account No. 0319

Bank Code

Estimated State Aid:

CNTY 19,991,024

TOWN 101,000

PROPERTY TAXPAYER'S BILL OF RIGHTS

The Total Assessed Value of this property is:

The **Uniform Percentage of Value** used to establish assessments in your municipality was: The assessor estimates the **Full Market Value** of this property **as of July 1, 2012 was:**

If you feel your assessment is too high, you have the right to seek a reduction in the future. For further information, please talk to your assessor or go to www.cattco.org/real_property. Please note that the period for filing complaints

on the above assessment has passed.

For more information, call your assessor at 716/492-0961

Exemption Value Tax Purpose Full Value Estimate **Exemption** Value Tax Purpose Full Value Estimate

PROPERTY TAXE	<u>ES</u>		% Change From	Taxable Assessed Value or Units	Rates per \$1000		
Taxing Purpose		Total Tax Levy	Prior Year	Tunusci i zisesseu Vuitue or einius	or per Unit	Tax Amount	
County Tax - 2014		974,852	6.0	10,300.00	8.311893	85.61	
Medicaid		572,071	-1.1	10,300.00	4.877657	50.24	
Town Tax - 2014		470,669	0.5	10,300.00	4.008312	41.29	
Delevan Fire	TOTAL	9,000	0.0	10,300.00	.386094	3.98	
If 65 or over, and this is your primary residence, you may be							
eligible for a Sr. Citizen exemption. You must apply by 3/1.							

Property description(s): 17 06 04

PENALTY SCHEDULE	Penaity/Interest	<u>Amount</u>	Total Due
Due By: 01/31/2014	0.00	181.12	181.12
02/28/2014	1.81	181.12	182.93
03/31/2014	3.62	181.12	184.74

TOTAL TAXES DUE

\$181.12

Apply For Third Party Notification By: 12/15/2014

Taxes paid by _____CA CH

CHECK BOX [] AND RETURN ENTIRE BILL FOR RECEIPT

Bill No. 2014 TOWN & COUNTY TAXES 000656 044200 22.002-2-11 RECEIVER'S STUB Freedom Town of: 181.12 Bank Code Pay By: 01/31/2014 0.00 181.12 School: Yorkshire/pioneer 02/28/2014 1.81 181.12 182.93 Property Address: 10064 Pigeon Hill Rd TOTAL TAXES DUE 03/31/2014 181.12 184.74 3.62 \$181.12

Kirkby Gerald 8122 Olean Rd Holland, NY 14080



* For Fiscal Year 01/01/2014 to 12/31/2014

MAKE CHECKS PAYABLE TO:

* Warrant Date 12/11/2013

Bill No. Sequence No.

Page No.

000657

580 1 of 1

SWIS S/B/L ADDRESS & LEGAL DESCRIPTION & CK DIGIT TO PAY IN PERSON 044200 14.003-1-5.2

Freedom Tax Collector 1188 Eagle Street POB 89 Sandusky, NY 14133

716-492-0961 ext 1

1188 Eagle St Mon 9:00AM-1PM Wed 1-4PM (Jan only) Thurs 1-4PM (Jan only) & 6-9PM

Fri 9:00AM-1PM

Sat 9:00AM - Noon

Town of: Freedom

Address:

School:

Yorkshire/pioneer

11096 Sandbank Rd

102,500

100.00

102,500

NYS Tax & Finance School District Code:

210 - 1 Family Res Roll Sect. 1

4.90

Parcel Acreage: Account No.

Bank Code

CNTY 19,991,024 **Estimated State Aid:** TOWN 101,000

Kist Michael J 11096 Sandbank Rd Freedom, NY 14065

Kist Raymond H

PROPERTY TAXPAYER'S BILL OF RIGHTS

The Total Assessed Value of this property is:

For more information, call your assessor at 716/492-0961

The Uniform Percentage of Value used to establish assessments in your municipality was:

The assessor estimates the Full Market Value of this property as of July 1, 2012 was:

If you feel your assessment is too high, you have the right to seek a reduction in the future. For further information, please talk to your assessor or go to www.cattco.org/real_property. Please note that the period for filing complaints on the above assessment has passed.

Value Tax Purpose Full Value Estimate Value Exemption Exemption Tax Purpose Full Value Estimate 12,000 COUNTY/TOWN Wvet C/t 12,000

PROPERTY TAXES		% Change From	Taxable Assessed Value or Units	Rates per \$1000		
Taxing Purpose	Total Tax Levy	Prior Year	Tunuse Tablessed Value of Chills	or per Unit	Tax Amount	
County Tax - 2014	974,852	6.0	90,500.00	8.311893	752.23	
Medicaid	572,071	-1.1	90,500.00	4.877657	441.43	
Town Tax - 2014	470,669	0.5	90,500.00	4.008312	362.75	
Famersville Fire TOTAL	20,463	15.3	102,500.00	1.016363	104.18	
If 65 or over, and this is your primary residence, you may be						
eligible for a Sr. Citizen exempt	ion. You must apply by 3/1.					

Property description(s): 36 06 03

PENALTY SCHEDULE	Penalty/Interest	<u>Amount</u>	Total Due
Due By: 01/31/2014	0.00	1,660.59	1,660.59
02/28/2014	16.61	1,660.59	1,677.20
03/31/2014	33.21	1.660.59	1.693.80

TOTAL TAXES DUE

\$1,660.59

Apply For Third Party Notification By: 12/15/2014

CHECK BOX [] AND RETURN ENTIRE BILL FOR RECEIPT

Bill No. 2014 TOWN & COUNTY TAXES 000657 044200 14.003-1-5.2 RECEIVER'S STUB Town of: Freedom Pay By: 01/31/2014 **Bank Code** 0.00 1,660.59 1,660.59 School: Yorkshire/pioneer 02/28/2014 16.61 1,660.59 1,677.20 Property Address: 11096 Sandbank Rd TOTAL TAXES DUE 1,660.59 03/31/2014 1,693.80 33.21 \$1,660.59

Kist Raymond H Kist Michael J 11096 Sandbank Rd Freedom, NY 14065



* For Fiscal Year 01/01/2014 to 12/31/2014

* Warrant Date 12/11/2013

Bill No. Sequence No.

000658

Page No.

582 1 of 1

MAKE CHECKS PAYABLE TO:

Freedom Tax Collector 1188 Eagle Street POB 89 Sandusky, NY 14133

716-492-0961 ext 1

TO PAY IN PERSON

1188 Eagle St Mon 9:00AM-1PM Wed 1-4PM (Jan only)

Thurs 1-4PM (Jan only) & 6-9PM

Fri 9:00AM-1PM Sat 9:00AM - Noon

School: Yorkshire/pioneer

6.003-4-3.2

Freedom

991 Bray Rd

NYS Tax & Finance School District Code:

SWIS S/B/L ADDRESS & LEGAL DESCRIPTION & CK DIGIT

210 - 1 Family Res Roll Sect. 1

Parcel Dimensions: 95.00 X 435.25

Account No.

Bank Code

044200

Address:

Town of:

Estimated State Aid:

CNTY 19,991,024

TOWN 101,000

PROPERTY TAXPAYER'S BILL OF RIGHTS

Klaffka Linda Saari J

Arcade, NY 14009-9681

376 S View Dr

The Total Assessed Value of this property is:

12,000 The Uniform Percentage of Value used to establish assessments in your municipality was: 100.00 The assessor estimates the Full Market Value of this property as of July 1, 2012 was: 12,000

If you feel your assessment is too high, you have the right to seek a reduction in the future. For further information, please talk to your assessor or go to www.cattco.org/real_property. Please note that the period for filing complaints

on the above assessment has passed.

Value Tax Purpose Full Value Estimate Value Exemption Exemption Tax Purpose Full Value Estimate

PROPERTY TAXE <u>Taxing Purpose</u>	<u>ES</u>	Total Tax Levy	% Change From <u>Prior Year</u>	Taxable Assessed Value or Units	Rates per \$1000 or per Unit	Tax Amount
County Tax - 2014		974,852	6.0	12,000.00	8.311893	99.74
Medicaid		572,071	-1.1	12,000.00	4.877657	58.53
Town Tax - 2014		470,669	0.5	12,000.00	4.008312	48.10
Arcade Fire	TOTAL	51,819	8.6	12,000.00	.610259	7.32
If 65 or over, and this is your primary residence, you may be						
eligible for a Sr. Citi	zen exemption.	You must apply by 3/1.				

Roger Abell Sub Div Property description(s): 32 06 03

For more information, call your assessor at 716/492-0961

Penalty/Interest	<u>Amount</u>	Total Due
0.00	213.69	213.69
2.14	213.69	215.83
4.27	213.69	217.96
	0.00 2.14	0.00 213.69 2.14 213.69

TOTAL TAXES DUE

\$213.69

Apply For Third Party Notification By: 12/15/2014

CHECK BOX [] AND RETURN ENTIRE BILL FOR RECEIPT

Bill No. 2014 TOWN & COUNTY TAXES 000658 044200 RECEIVER'S STUB 6.003-4-3.2 Freedom Town of: Pay By: 01/31/2014 **Bank Code** 0.00 213.69 213.69 School: Yorkshire/pioneer 02/28/2014 2.14 213.69 215.83 Property Address: 991 Bray Rd TOTAL TAXES DUE 03/31/2014 4.27 213.69 217.96 \$213.69

Klaffka Linda Saari J 376 S View Dr Arcade, NY 14009-9681



* For Fiscal Year 01/01/2014 to 12/31/2014

* Warrant Date 12/11/2013

Bill No. Sequence No.

000659 583

Page No.

1 of 1

MAKE CHECKS PAYABLE TO:

Freedom Tax Collector 1188 Eagle Street POB 89 Sandusky, NY 14133

716-492-0961 ext 1

TO PAY IN PERSON

1188 Eagle St Mon 9:00AM-1PM Wed 1-4PM (Jan only)

Thurs 1-4PM (Jan only) & 6-9PM

Fri 9:00AM-1PM Sat 9:00AM - Noon

Klein David J Klein Susan L 11652 Bixby Hill Rd Arcade, NY 14009

PROPERTY TAXPAYER'S BILL OF RIGHTS

For more information, call your assessor at 716/492-0961

SWIS S/B/L ADDRESS & LEGAL DESCRIPTION & CK DIGIT

5.004-1-11.6 044200

Address: 11652 Bixby Hill Rd

Town of: Freedom

School: Yorkshire/pioneer

NYS Tax & Finance School District Code:

270 - Mfg housing Roll Sect. 1 4.90

Parcel Acreage: Account No.

Bank Code

Estimated State Aid:

CNTY 19,991,024

TOWN 101,000 31.600

The Total Assessed Value of this property is: The Uniform Percentage of Value used to establish assessments in your municipality was:

100.00 The assessor estimates the Full Market Value of this property as of July 1, 2012 was: 31.600

If you feel your assessment is too high, you have the right to seek a reduction in the future. For further information, please talk to your assessor or go to www.cattco.org/real_property. Please note that the period for filing complaints on the above assessment has passed.

Value Tax Purpose Full Value Estimate Value Exemption Exemption Tax Purpose Full Value Estimate

PROPERTY TAX Taxing Purpose	<u>ES</u>	Total Tax Levy	% Change From <u>Prior Year</u>	Taxable Assessed Value or Units	Rates per \$1000 or per Unit	Tax Amount	
County Tax - 2014		974,852	6.0	31,600.00	8.311893	262.66	
Medicaid		572,071	-1.1	31,600.00	4.877657	154.13	
Town Tax - 2014		470,669	0.5	31,600.00	4.008312	126.66	
Arcade Fire	TOTAL	51,819	8.6	31,600.00	.610259	19.28	
If 65 or over, and this is your primary residence, you may be							
eligible for a Sr. Citizen exemption. You must apply by 3/1.							

Property description(s): 23 06 04

PENALIT SCHEDULE	renaity/interest	Amount	Total Due	TOTA
Due By: 01/31/2014	0.00	562.73	562.73	TOTA
02/28/2014	5.63	562.73	568.36	
03/31/2014	11.25	562.73	573.98	

AL TAXES DUE

\$562.73

Apply For Third Party Notification By: 12/15/2014



CHECK BOX [] AND RETURN ENTIRE BILL FOR RECEIPT

Bill No. 000659 2014 TOWN & COUNTY TAXES 044200 5.004-1-11.6 RECEIVER'S STUB Freedom Town of: Pay By: 01/31/2014 **Bank Code** 0.00 562.73 562.73 School: Yorkshire/pioneer 02/28/2014 5.63 562.73 568.36 Property Address: 11652 Bixby Hill Rd TOTAL TAXES DUE 03/31/2014 11.25 562.73 573.98 \$562.73

Klein David J Klein Susan L 11652 Bixby Hill Rd Arcade, NY 14009



* For Fiscal Year 01/01/2014 to 12/31/2014

* Warrant Date 12/11/2013

Bill No. Sequence No.

000660

Page No.

584 1 of 1

MAKE CHECKS PAYABLE TO:

Freedom Tax Collector 1188 Eagle Street POB 89 Sandusky, NY 14133

716-492-0961 ext 1

TO PAY IN PERSON

1188 Eagle St Mon 9:00AM-1PM

Wed 1-4PM (Jan only)

Thurs 1-4PM (Jan only) & 6-9PM

Fri 9:00AM-1PM Sat 9:00AM - Noon

Klein Patricia K 11171 Maple Grove Rd Freedom, NY 14065

SWIS S/B/L ADDRESS & LEGAL DESCRIPTION & CK DIGIT

14.001-1-20.2 044200

Address: 11171 Maple Grove Rd

Town of: Freedom

School: Yorkshire/pioneer

NYS Tax & Finance School District Code:

111,400

100.00

111,400

210 - 1 Family Res Roll Sect. 1 **Parcel Dimensions:** 190.00 X 175.25

Account No.

Estimated State Aid:

Bank Code

CNTY 19,991,024

TOWN 101,000

PROPERTY TAXPAYER'S BILL OF RIGHTS

The Total Assessed Value of this property is:

The Uniform Percentage of Value used to establish assessments in your municipality was:

The assessor estimates the Full Market Value of this property as of July 1, 2012 was:

If you feel your assessment is too high, you have the right to seek a reduction in the future. For further information, please talk to your assessor or go to www.cattco.org/real_property. Please note that the period for filing complaints

on the above assessment has passed.

Exemption	Value	Tax Purpose	Full Value Estimate	Exemption	Value	Tax Purpose	Full Value Estimate
Exchiption	v aruc	Tux Turpose	I dii value Estillate	Excliption	v aruc	Tax Turpose	Tull value Estillate

PROPERTY TAX Taxing Purpose	<u>ŒS</u>	Total Tax Levy	% Change From <u>Prior Year</u>	Taxable Assessed Value or Units	Rates per \$1000 or per Unit	Tax Amount
County Tax - 2014		974,852	6.0	111,400.00	8.311893	925.94
Medicaid		572,071	-1.1	111,400.00	4.877657	543.37
Town Tax - 2014		470,669	0.5	111,400.00	4.008312	446.53
Arcade Fire	TOTAL	51,819	8.6	111,400.00	.610259	67.98
If 65 or over, and this is your primary residence, you may be						
eligible for a Sr. Citizen exemption. You must apply by 3/1.						
For more informati	on, call your ass	essor at 716/492-0961				

Property description(s): 37 06 03

renaity/interest	Amount	1 otal Due
0.00	1,983.82	1,983.82
19.84	1,983.82	2,003.66
39.68	1,983.82	2,023.50
	0.00 19.84	19.84 1,983.82

TOTAL TAXES DUE

\$1,983.82

Apply For Third Party Notification By: 12/15/2014

CHECK BOX [] AND RETURN ENTIRE BILL FOR RECEIPT

2014 TOWN & COUNTY TAXES RECEIVER'S STUB

Pay By: 01/31/2014 0.00

02/28/2014

03/31/2014

1.983.82 19.84 1,983.82 39.68 1,983.82

1.983.82

2,003.66

2,023.50

000660 044200 14.001-1-20.2

Bank Code

Bill No.

TOTAL TAXES DUE

\$1,983.82

Klein Patricia K 11171 Maple Grove Rd Freedom, NY 14065

Freedom

Yorkshire/pioneer

11171 Maple Grove Rd

Town of:

School:



* For Fiscal Year 01/01/2014 to 12/31/2014

* Warrant Date 12/11/2013

Bill No. Sequence No.

1.15

Page No.

000661 585

1 of 1

MAKE CHECKS PAYABLE TO:

Freedom Tax Collector 1188 Eagle Street POB 89 Sandusky, NY 14133

716-492-0961 ext 1

TO PAY IN PERSON

1188 Eagle St Mon 9:00AM-1PM Wed 1-4PM (Jan only)

Thurs 1-4PM (Jan only) & 6-9PM

Fri 9:00AM-1PM Sat 9:00AM - Noon

Kless Richard E Kless Donna M 331 Lakeview Blvd Delevan, NY 14042

SWIS S/B/L ADDRESS & LEGAL DESCRIPTION & CK DIGIT

6.003-5-17.3 044200

Address: 1000 Eagle St (Off)

Town of: Freedom

School: Yorkshire/pioneer

NYS Tax & Finance School District Code:

18,300

100.00

18,300

312 - Vac w/imprv Roll Sect. 1

Parcel Acreage: Account No.

Estimated State Aid:

Bank Code

CNTY 19,991,024

TOWN 101,000

PROPERTY TAXPAYER'S BILL OF RIGHTS

The Total Assessed Value of this property is:

For more information, call your assessor at 716/492-0961

The Uniform Percentage of Value used to establish assessments in your municipality was:

The assessor estimates the Full Market Value of this property as of July 1, 2012 was:

If you feel your assessment is too high, you have the right to seek a reduction in the future. For further information, please talk to your assessor or go to www.cattco.org/real_property. Please note that the period for filing complaints on the above assessment has passed.

Value Tax Purpose Full Value Estimate Value Exemption Exemption Tax Purpose Full Value Estimate

PROPERTY TAX Taxing Purpose	<u>ES</u>	Total Tax Levy	% Change From <u>Prior Year</u>	Taxable Assessed Value or Units	Rates per \$1000 or per Unit	Tax Amount	
County Tax - 2014		974,852	6.0	18,300.00	8.311893	152.11	
Medicaid		572,071	-1.1	18,300.00	4.877657	89.26	
Town Tax - 2014		470,669	0.5	18,300.00	4.008312	73.35	
Arcade Fire	TOTAL	51,819	8.6	18,300.00	.610259	11.17	
If 65 or over, and this is your primary residence, you may be							
eligible for a Sr. Citizen exemption. You must apply by 3/1.							

Property description(s): 31 06 03

PENALTY SCHEDULE	Penaity/Interest	<u>Amount</u>	Total Due	
Due By: 01/31/2014	0.00	325.89	325.89	
02/28/2014	3.26	325.89	329.15	
03/31/2014	6.52	325.89	332.41	

TOTAL TAXES DUE

\$325.89

Apply For Third Party Notification By: 12/15/2014

CHECK BOX [] AND RETURN ENTIRE BILL FOR RECEIPT

Bill No. 2014 TOWN & COUNTY TAXES 000661 044200 6.003-5-17.3 RECEIVER'S STUB Freedom Town of: Pay By: 01/31/2014 **Bank Code** 0.00 325.89 325.89 School: Yorkshire/pioneer 02/28/2014 3.26 325.89 329.15 Property Address: 1000 Eagle St (Off) TOTAL TAXES DUE 03/31/2014 325.89 332.41 6.52 \$325.89

Kless Richard E Kless Donna M 331 Lakeview Blvd Delevan, NY 14042



* For Fiscal Year 01/01/2014 to 12/31/2014

* Warrant Date 12/11/2013

Bill No. Sequence No.

000662 586

No. 586 No. 1 of 1

Page No.

MAKE CHECKS PAYABLE TO:

Freedom Tax Collector 1188 Eagle Street POB 89 Sandusky, NY 14133

716-492-0961 ext 1

TO PAY IN PERSON

1188 Eagle St Mon 9:00AM-1PM

Wed 1-4PM (Jan only)

Thurs 1-4PM (Jan only) & 6-9PM

Fri 9:00AM-1PM Sat 9:00AM - Noon

Klever Frederick Klever Geraldean 11045 Marble Springs Rd

Delevan, NY 14042

SWIS S/B/L ADDRESS & LEGAL DESCRIPTION & CK DIGIT

044200 13.002-1-24.7

Address: 11045 Marble Springs Rd

Town of: Freedom

School: Yorkshire/pioneer

NYS Tax & Finance School District Code:

23,500

100.00

23,500

270 - Mfg housing Roll Sect. 1
Parcel Acreage: 1.85

Account No. 0808

Estimated State Aid:

Bank Code

CNTY 19,991,024

TOWN 101,000

PROPERTY TAXPAYER'S BILL OF RIGHTS

The Total Assessed Value of this property is:

The **Uniform Percentage of Value** used to establish assessments in your municipality was:

The assessor estimates the Full Market Value of this property as of July 1, 2012 was:

If you feel your assessment is too high, you have the right to seek a reduction in the future. For further information, please talk to your assessor or go to www.cattco.org/real_property. Please note that the period for filing complaints on the above assessment has passed.

·					
Exemption	<u>Value</u> <u>Tax Purpose</u>	Full Value Estimate	Exemption	<u>Value</u> <u>Tax Purpose</u>	Full Value Estimate
Aged C/t	11.750 COUNTY	11.750	Aged C/t	11.750 TOWN	11.750

PROPERTY TAXES	<u>S</u>		% Change From	Taxable Assessed Value or Units	Rates per \$1000	
Taxing Purpose		Total Tax Levy	Prior Year		or per Unit	Tax Amount
County Tax - 2014		974,852	6.0	11,750.00	8.311893	97.66
Medicaid		572,071	-1.1	11,750.00	4.877657	57.31
Town Tax - 2014		470,669	0.5	11,750.00	4.008312	47.10
Delevan Fire	TOTAL	9,000	0.0	23,500.00	.386094	9.07
If 65 or over, and this is your primary residence, you may be						
eligible for a Sr. Citizen exemption. You must apply by 3/1.						
For more information, call your assessor at 716/492-0961						

Property description(s): 29 06 04

PENALTY SCHEDULE	Penalty/Interest	<u>Amount</u>	Total Due	TOTAL TAXES
Due By: 01/31/2014	0.00	211.14	211.14	TOTAL TAXES
02/28/2014	2.11	211.14	213.25	
03/31/2014	4.22	211.14	215.36	

\$211.14

Apply For Third Party Notification By: 12/15/2014

DUE

Taxes paid by _____CA CH

CHECK BOX [] AND RETURN ENTIRE BILL FOR RECEIPT

Bill No. 000662 2014 TOWN & COUNTY TAXES 044200 13.002-1-24.7 RECEIVER'S STUB Town of: Freedom Pay By: 01/31/2014 **Bank Code** 0.00 211.14 211.14 School: Yorkshire/pioneer 02/28/2014 2.11 211.14 213.25 Property Address: TOTAL TAXES DUE 11045 Marble Springs Rd 03/31/2014 211.14 215.36 4.22 \$211.14

Klever Frederick Klever Geraldean 11045 Marble Springs Rd Delevan, NY 14042



* For Fiscal Year 01/01/2014 to 12/31/2014

* Warrant Date 12/11/2013

Bill No. Sequence No.

000663 587

Page No.

1 of 1

MAKE CHECKS PAYABLE TO:

Freedom Tax Collector 1188 Eagle Street POB 89 Sandusky, NY 14133

716-492-0961 ext 1

TO PAY IN PERSON

1188 Eagle St Mon 9:00AM-1PM Wed 1-4PM (Jan only)

Thurs 1-4PM (Jan only) & 6-9PM

Fri 9:00AM-1PM

Sat 9:00AM - Noon

Klice Melanie M 11727 Route 98 Freedom, NY 14065

SWIS S/B/L ADDRESS & LEGAL DESCRIPTION & CK DIGIT

6.003-2-2 044200 Address: 11727 Rte 98 Town of: Freedom

Yorkshire/pioneer School:

NYS Tax & Finance School District Code:

210 - 1 Family Res Roll Sect. 1

3.40

Parcel Acreage:

Account No.

Bank Code

CNTY 19,991,024 **Estimated State Aid:**

95,200

100.00

95,200

TOWN 101,000

PROPERTY TAXPAYER'S BILL OF RIGHTS

The Total Assessed Value of this property is:

The Uniform Percentage of Value used to establish assessments in your municipality was:

For more information, call your assessor at 716/492-0961

The assessor estimates the Full Market Value of this property as of July 1, 2012 was:

If you feel your assessment is too high, you have the right to seek a reduction in the future. For further information, please talk to your assessor or go to www.cattco.org/real_property. Please note that the period for filing complaints on the above assessment has passed.

Value Tax Purpose Full Value Estimate Value Exemption Exemption Tax Purpose Full Value Estimate

PROPERTY TAX Taxing Purpose	<u>ES</u>	Total Tax Levy	% Change From <u>Prior Year</u>	Taxable Assessed Value or Units	Rates per \$1000 or per Unit	Tax Amount
County Tax - 2014		974,852	6.0	95,200.00	8.311893	791.29
Medicaid		572,071	-1.1	95,200.00	4.877657	464.35
Town Tax - 2014		470,669	0.5	95,200.00	4.008312	381.59
Arcade Fire	TOTAL	51,819	8.6	95,200.00	.610259	58.10
If 65 or over, and this is your primary residence, you may be						
eligible for a Sr. Ci	tizen exemption.	You must apply by 3/1.				

Property description(s): 07 06 04

PENALTY SCHEDULE	Penalty/Interest	<u>Amount</u>	Total Due
Due By: 01/31/2014	0.00	1,695.33	1,695.33
02/28/2014	16.95	1,695.33	1,712.28
03/31/2014	33.91	1,695.33	1,729.24

TOTAL TAXES DUE

\$1,695.33

Apply For Third Party Notification By: 12/15/2014

CHECK BOX [] AND RETURN ENTIRE BILL FOR RECEIPT

Bill No. 2014 TOWN & COUNTY TAXES 000663 RECEIVER'S STUB 044200 6.003-2-2 Town of: Freedom Pay By: 01/31/2014 **Bank Code** 0.00 1.695.33 1.695.33 School: Yorkshire/pioneer 02/28/2014 16.95 1,695.33 1,712.28 Property Address: 11727 Rte 98 TOTAL TAXES DUE 33.91 03/31/2014 1,695.33 1,729.24 \$1,695.33

Klice Melanie M 11727 Route 98 Freedom, NY 14065



* For Fiscal Year 01/01/2014 to 12/31/2014

* Warrant Date 12/11/2013

Bill No. Sequence No.

000664

Page No.

588 1 of 1

MAKE CHECKS PAYABLE TO:

Freedom Tax Collector 1188 Eagle Street POB 89 Sandusky, NY 14133

716-492-0961 ext 1

TO PAY IN PERSON

1188 Eagle St Mon 9:00AM-1PM

Wed 1-4PM (Jan only)

Thurs 1-4PM (Jan only) & 6-9PM

Fri 9:00AM-1PM Sat 9:00AM - Noon

Klimeck Barney S Klimeck Janet K 379 Baird Rd

Farmersville Sta. NY 14060

SWIS S/B/L ADDRESS & LEGAL DESCRIPTION & CK DIGIT

14.004-1-20.1 044200 Address: 379 Baird Rd Town of: Freedom

Yorkshire/pioneer School:

NYS Tax & Finance School District Code:

65,000

100.00

210 - 1 Family Res Roll Sect. 1

Parcel Acreage:

Account No.

Bank Code

CNTY 19,991,024 **Estimated State Aid:**

1.15

TOWN 101,000

PROPERTY TAXPAYER'S BILL OF RIGHTS

The Total Assessed Value of this property is:

The Uniform Percentage of Value used to establish assessments in your municipality was: The assessor estimates the Full Market Value of this property as of July 1, 2012 was:

65,000 If you feel your assessment is too high, you have the right to seek a reduction in the future. For further information, please talk to your assessor or go to www.cattco.org/real_property. Please note that the period for filing complaints

on the above assessment has passed.

Value Tax Purpose Full Value Estimate Value Exemption Exemption Tax Purpose Full Value Estimate

PROPERTY TAXES <u>Taxing Purpose</u>	Total Tax Levy	% Change From <u>Prior Year</u>	Taxable Assessed Value or Units	Rates per \$1000 or per Unit	Tax Amount
County Tax - 2014	974,852	6.0	65,000.00	8.311893	540.27
Medicaid	572,071	-1.1	65,000.00	4.877657	317.05
Town Tax - 2014	470,669	0.5	65,000.00	4.008312	260.54
School Relevy					537.91
Arcade Fire TOTAL	51,819	8.6	65,000.00	.610259	39.67
If 65 or over, and this is your prim	ary residence, you may be				

eligible for a Sr. Citizen exemption. You must apply by 3/1. For more information, call your assessor at 716/492-0961 Taxes from one or more prior levies remain due and owing as of 12/10/12. For payment information contact the County Treasurers

Office at 716/701-3296 or 716/938-2290.

CONTINUED FAILURE TO PAY ALL OF THE TAXES LEVIED AGAINST THE

PROPERTY WILL RESULT IN THE LOSS OF YOUR PROPERTY.

Property description(s): 11 06 03

PENALTY SCHEDULE	Penalty/Interest	Amount	Total Due
Due By: 01/31/2014	0.00	1,695.44	1,695.44
02/28/2014	16.95	1,695.44	1,712.39
03/31/2014	33.91	1,695.44	1,729.35

TOTAL TAXES DUE

\$1,695.44

Apply For Third Party Notification By: 12/15/2014

CHECK BOX [] AND RETURN ENTIRE BILL FOR RECEIPT

RECEIVER'S STUB Freedom Pay By: 01/31/2014 0.00 1.695.44 1,695,44 Yorkshire/pioneer 02/28/2014 16.95 1,695.44 1,712.39 Property Address: 379 Baird Rd

Klimeck Barney S Klimeck Janet K 379 Baird Rd Farmersville Sta, NY 14060

Town of:

School:

1,695.44 1,729.35 03/31/2014 33.91

2014 TOWN & COUNTY TAXES

044200 14.004-1-20.1 **Bank Code**

000664

Bill No.

TOTAL TAXES DUE \$1,695.44

** Prior Taxes Due **



* For Fiscal Year 01/01/2014 to 12/31/2014

* Warrant Date 12/11/2013

Bill No. Sequence No.

000665 589

Page No.

589 1 of 1

MAKE CHECKS PAYABLE TO:

Freedom Tax Collector 1188 Eagle Street POB 89 Sandusky, NY 14133

716-492-0961 ext 1

TO PAY IN PERSON

1188 Eagle St Mon 9:00AM-1PM

Wed 1-4PM (Jan only)

Thurs 1-4PM (Jan only) & 6-9PM

Fri 9:00AM-1PM Sat 9:00AM - Noon

Klink Dale Klink Kimberly 10833 Tower Rd Freedom, NY 14065 SWIS S/B/L ADDRESS & LEGAL DESCRIPTION & CK DIGIT

044200 14.004-1-14.3

Address: 10833 East Co. Line/ Tower Rd

Town of: Freedom

School: Yorkshire/pioneer

NYS Tax & Finance School District Code:

93,100

100.00

93,100

210 - 1 Family Res Roll Sect. 1

14.85

Parcel Acreage:

Account No. 1338

Estimated State Aid:

Bank Code

CNTY 19,991,024

TOWN 101,000

PROPERTY TAXPAYER'S BILL OF RIGHTS

The Total Assessed Value of this property is:

The **Uniform Percentage of Value** used to establish assessments in your municipality was:

The assessor estimates the Full Market Value of this property as of July 1, 2012 was:

If you feel your assessment is too high, you have the right to seek a reduction in the future. For further information, please talk to your assessor or go to www.cattco.org/real_property. Please note that the period for filing complaints on the above assessment has passed.

Exemption Value Tax Purpose Full Value Estimate Exemption Value Tax Purpose Full Value Estimate

PROPERTY TAX Taxing Purpose	ŒS	Total Tax Levy	% Change From <u>Prior Year</u>	Taxable Assessed Value or Units	Rates per \$1000 or per Unit	Tax Amount
County Tax - 2014		974,852	6.0	93,100.00	8.311893	773.84
Medicaid		572,071	-1.1	93,100.00	4.877657	454.11
Town Tax - 2014		470,669	0.5	93,100.00	4.008312	373.17
School Relevy						964.12
Arcade Fire	TOTAL	51,819	8.6	93,100.00	.610259	56.82
If 65 or over, and t	his is your prima	ary residence, you may be				
1: 11 6 6 6		37 . 1 1 0/1				

eligible for a Sr. Citizen exemption. You must apply by 3/1. For more information, call your assessor at 716/492-0961 Taxes from one or more prior levies remain due and owing as of

12/10/12. For payment information contact the County Treasurers

Office at 716/701-3296 or 716/938-2290.

CONTINUED FAILURE TO PAY ALL OF THE TAXES LEVIED AGAINST THE

PROPERTY WILL RESULT IN THE LOSS OF YOUR PROPERTY.

Property description(s): 04 06 03 Ff 240.00

enalty/Interest	<u>Amount</u>	Total Due
0.00	2,622.06	2,622.06
26.22	2,622.06	2,648.28
52.44	2,622.06	2,674.50
	0.00 26.22	26.22 2,622.06

TOTAL TAXES DUE

\$2,622.06

000665

Apply For Third Party Notification By: 12/15/2014



Taxes paid by _____CA CF

CHECK BOX [] AND RETURN ENTIRE BILL FOR RECEIPT

Freedom 2014 TOWN & COUNTY TAXES RECEIVER'S STUB

School: Yorkshire/pioneer
Property Address: 10833 East Co. Line/ Tower Rd

Pay By: 01/31/2014 0.00 2,622.06 2,622.06 02/28/2014 26.22 2,622.06 2,648.28 03/31/2014 52.44 2.622.06 2.674.50

\$2,622.06 ** Prior Taxes Due **

044200 14.004-1-14.3

TOTAL TAXES DUE

Bill No.

Bank Code

Klink Dale Klink Kimberly 10833 Tower Rd Freedom, NY 14065

Town of:



* For Fiscal Year 01/01/2014 to 12/31/2014

* Warrant Date 12/11/2013

Bill No. Sequence No.

000666

Page No.

590 1 of 1

MAKE CHECKS PAYABLE TO:

Freedom Tax Collector 1188 Eagle Street POB 89 Sandusky, NY 14133

716-492-0961 ext 1

TO PAY IN PERSON

1188 Eagle St Mon 9:00AM-1PM Wed 1-4PM (Jan only)

Thurs 1-4PM (Jan only) & 6-9PM

Fri 9:00AM-1PM Sat 9:00AM - Noon

Klink David Klink Laura 2179 Elton Rd Delevan, NY 14042

SWIS S/B/L ADDRESS & LEGAL DESCRIPTION & CK DIGIT

22.002-1-36 044200 Address: 2179 Elton Rd Town of: Freedom

Yorkshire/pioneer School:

NYS Tax & Finance School District Code:

88,900

100.00

88,900

210 - 1 Family Res Roll Sect. 1 **Parcel Dimensions:** 91.50 X 94.00

Account No.

Bank Code

Estimated State Aid:

CNTY 19,991,024

TOWN 101,000

PROPERTY TAXPAYER'S BILL OF RIGHTS

The Total Assessed Value of this property is:

The Uniform Percentage of Value used to establish assessments in your municipality was: The assessor estimates the Full Market Value of this property as of July 1, 2012 was:

If you feel your assessment is too high, you have the right to seek a reduction in the future. For further information, please talk to your assessor or go to www.cattco.org/real_property. Please note that the period for filing complaints

on the above assessment has passed.

For more information, call your assessor at 716/492-0961

Value Tax Purpose Full Value Estimate Value Exemption Exemption Tax Purpose Full Value Estimate

PROPERTY TAXE Taxing Purpose	E <u>S</u>	Total Tax Levy	% Change From <u>Prior Year</u>	Taxable Assessed Value or Units	Rates per \$1000 or per Unit	Tax Amount
County Tax - 2014		974,852	6.0	88,900.00	8.311893	738.93
Medicaid		572,071	-1.1	88,900.00	4.877657	433.62
Town Tax - 2014		470,669	0.5	88,900.00	4.008312	356.34
Delevan Fire	TOTAL	9,000	0.0	88,900.00	.386094	34.32
If 65 or over, and this is your primary residence, you may be						
eligible for a Sr. Citizen exemption. You must apply by 3/1.						

Property description(s): 26 06 04 Mortgage Deed 921-741

PENALTY SCHEDULE	renaity/interest	Amount	Total Due
Due By: 01/31/2014	0.00	1,563.21	1,563.21
02/28/2014	15.63	1,563.21	1,578.84
03/31/2014	31.26	1,563.21	1,594.47

TOTAL TAXES DUE

\$1,563.21

Apply For Third Party Notification By: 12/15/2014

CHECK BOX [] AND RETURN ENTIRE BILL FOR RECEIPT

Bill No. 000666 2014 TOWN & COUNTY TAXES 044200 RECEIVER'S STUB 22.002-1-36 Town of: Freedom Pay By: 01/31/2014 **Bank Code** 0.00 1.563.21 1,563.21 School: Yorkshire/pioneer 02/28/2014 15.63 1,563.21 1,578.84 2179 Elton Rd Property Address: TOTAL TAXES DUE 03/31/2014 1,563.21 1,594.47 31.26 \$1,563.21

Klink David Klink Laura 2179 Elton Rd Delevan, NY 14042



* For Fiscal Year 01/01/2014 to 12/31/2014

* Warrant Date 12/11/2013

Bill No. Sequence No.

Page No.

000667 591

1 of 1

MAKE CHECKS PAYABLE TO:

Freedom Tax Collector 1188 Eagle Street POB 89 Sandusky, NY 14133

716-492-0961 ext 1

TO PAY IN PERSON 1188 Eagle St Mon 9:00AM-1PM Wed 1-4PM (Jan only)

Thurs 1-4PM (Jan only) & 6-9PM

Fri 9:00AM-1PM Sat 9:00AM - Noon

Klink William H Klink Nancy L

10479 Elton-Delevan Rd Delevan, NY 14042

SWIS S/B/L ADDRESS & LEGAL DESCRIPTION & CK DIGIT

22.002-1-29.3 044200

Address: Elton-Delevan Rd

Town of: Freedom

School: Yorkshire/pioneer

NYS Tax & Finance School District Code:

9,500

9,500

100.00

314 - Rural vac<10 Roll Sect. 1

Parcel Acreage:

Account No.

Bank Code

CNTY 19,991,024 **Estimated State Aid:**

1.90

TOWN 101,000

PROPERTY TAXPAYER'S BILL OF RIGHTS

The Total Assessed Value of this property is:

The Uniform Percentage of Value used to establish assessments in your municipality was: The assessor estimates the Full Market Value of this property as of July 1, 2012 was:

If you feel your assessment is too high, you have the right to seek a reduction in the future. For further information, please talk to your assessor or go to www.cattco.org/real_property. Please note that the period for filing complaints

on the above assessment has passed.

For more information, call your assessor at 716/492-0961

Exemption	Value	Tax Purpose	Full Value Estimate	Exemption	Value	Tax Purpose	Full Value Estimate

PROPERTY TAXES		% Change From	Taxable Assessed Value or Units	Rates per \$1000		
Taxing Purpose	Total Tax Levy	Prior Year		or per Unit	Tax Amount	
County Tax - 2014	974,852	6.0	9,500.00	8.311893	78.96	
Medicaid	572,071	-1.1	9,500.00	4.877657	46.34	
Town Tax - 2014	470,669	0.5	9,500.00	4.008312	38.08	
School Relevy					144.09	
Delevan Fire TOTAL	9,000	0.0	9,500.00	.386094	3.67	
If 65 or over, and this is your primary residence, you may be						
eligible for a Sr. Citizen exemption. You must apply by 3/1.						

Property description(s): 26/27 06 04

renaity/interest	Amount	1 otal Due
0.00	311.14	311.14
3.11	311.14	314.25
6.22	311.14	317.36
	0.00 3.11	0.00 311.14 3.11 311.14

TOTAL TAXES DUE

\$311.14

Apply For Third Party Notification By: 12/15/2014

CHECK BOX [] AND RETURN ENTIRE BILL FOR RECEIPT

Bill No. 000667 2014 TOWN & COUNTY TAXES 044200 22.002-1-29.3 RECEIVER'S STUB Town of: Freedom 311.14 Bank Code Pay By: 01/31/2014 0.00 311.14 School: Yorkshire/pioneer 02/28/2014 3.11 311.14 314.25 Property Address: Elton-Delevan Rd TOTAL TAXES DUE 03/31/2014 311.14 317.36 6.22 \$311.14

Klink William H Klink Nancy L 10479 Elton-Delevan Rd Delevan, NY 14042



* For Fiscal Year 01/01/2014 to 12/31/2014

* Warrant Date 12/11/2013

Bill No. Sequence No.

000668

Page No.

592 1 of 1

MAKE CHECKS PAYABLE TO:

Freedom Tax Collector 1188 Eagle Street POB 89 Sandusky, NY 14133

716-492-0961 ext 1

1188 Eagle St Mon 9:00AM-1PM Wed 1-4PM (Jan only) Thurs 1-4PM (Jan only) & 6-9PM

Town of:

044200

Address:

Freedom

22.002-1-34

Fri 9:00AM-1PM Sat 9:00AM - Noon

TO PAY IN PERSON

School: Yorkshire/pioneer

NYS Tax & Finance School District Code: 210 - 1 Family Res Roll Sect. 1

SWIS S/B/L ADDRESS & LEGAL DESCRIPTION & CK DIGIT

10479 Elton-Delevan Rd

Parcel Dimensions: 134.00 X 327.00

Account No.

Bank Code

Klink William H Klink Nancy 10479 Elton-Delevan Rd Delevan, NY 14042

Estimated State Aid:

CNTY 19,991,024

TOWN 101,000

PROPERTY TAXPAYER'S BILL OF RIGHTS

The Total Assessed Value of this property is:

68,000

The Uniform Percentage of Value used to establish assessments in your municipality was: 100.00 The assessor estimates the Full Market Value of this property as of July 1, 2012 was: 68,000

If you feel your assessment is too high, you have the right to seek a reduction in the future. For further information, please talk to your assessor or go to www.cattco.org/real_property. Please note that the period for filing complaints on the above assessment has passed.

For more information, call your assessor at 716/492-0961

Value Tax Purpose Full Value Estimate Value Exemption Exemption Tax Purpose Full Value Estimate 17,000 COUNTY/TOWN Cvet C/t 17,000

PROPERTY TAXES <u>Taxing Purpose</u>	Total Tax Levy	% Change From <u>Prior Year</u>	Taxable Assessed Value or Units	Rates per \$1000 or per Unit	Tax Amount
County Tax - 2014	974,852	6.0	51,000.00	8.311893	423.91
Medicaid	572,071	-1.1	51,000.00	4.877657	248.76
Town Tax - 2014	470,669	0.5	51,000.00	4.008312	204.42
School Relevy					583.42
Delevan Fire TOTAL	9,000	0.0	68,000.00	.386094	26.25
If 65 or over, and this is your prim	ary residence, you may be				
eligible for a Sr. Citizen exemption	n. You must apply by 3/1.				

Property description(s): 26 06 04

PENALTY SCHEDULE	Penaity/Interest	<u>Amount</u>	<u> 1 otai Due</u>
Due By: 01/31/2014	0.00	1,486.76	1,486.76
02/28/2014	14.87	1,486.76	1,501.63
03/31/2014	29.74	1,486.76	1,516.50

TOTAL TAXES DUE

\$1,486.76

Apply For Third Party Notification By: 12/15/2014

CHECK BOX [] AND RETURN ENTIRE BILL FOR RECEIPT

Bill No. 000668 2014 TOWN & COUNTY TAXES 044200 RECEIVER'S STUB 22.002-1-34 Town of: Freedom Pay By: 01/31/2014 **Bank Code** 0.00 1.486.76 1,486.76 School: Yorkshire/pioneer 02/28/2014 14.87 1,486.76 1,501.63 Property Address: 10479 Elton-Delevan Rd TOTAL TAXES DUE 03/31/2014 29.74 1,486.76 1,516.50 \$1,486.76

Klink William H Klink Nancy 10479 Elton-Delevan Rd Delevan, NY 14042



* For Fiscal Year 01/01/2014 to 12/31/2014

* Warrant Date 12/11/2013

Bill No. Sequence No.

000669

Page No.

594 1 of 1

MAKE CHECKS PAYABLE TO:

Freedom Tax Collector 1188 Eagle Street POB 89 Sandusky, NY 14133

716-492-0961 ext 1

TO PAY IN PERSON 1188 Eagle St Mon 9:00AM-1PM

Wed 1-4PM (Jan only)

Thurs 1-4PM (Jan only) & 6-9PM

Fri 9:00AM-1PM Sat 9:00AM - Noon

Knight Daniel & Barbara 10903 Marble Springs Rd Delevan, NY 14042

SWIS S/B/L ADDRESS & LEGAL DESCRIPTION & CK DIGIT

13.004-1-1.4 044200

Address: 10903 Co Rd 73

Town of: Freedom

School: Yorkshire/pioneer

NYS Tax & Finance School District Code:

91,100

100.00

240 - Rural res Roll Sect. 1

Parcel Acreage: 5043

20.00

Account No.

Bank Code

Estimated State Aid:

CNTY 19,991,024

TOWN 101,000

PROPERTY TAXPAYER'S BILL OF RIGHTS

The Total Assessed Value of this property is:

The Uniform Percentage of Value used to establish assessments in your municipality was:

The assessor estimates the Full Market Value of this property as of July 1, 2012 was: 91.100 If you feel your assessment is too high, you have the right to seek a reduction in the future. For further information, please talk to your assessor or go to www.cattco.org/real_property. Please note that the period for filing complaints

on the above assessment has passed.

For more information, call your assessor at 716/492-0961

Value Tax Purpose Full Value Estimate Value Exemption Exemption Tax Purpose Full Value Estimate

PROPERTY TAXE Taxing Purpose	<u> </u>	Total Tax Levy	% Change From Prior Year	Taxable Assessed Value or Units	Rates per \$1000 or per Unit	Tax Amount
			<u> </u>		<u> </u>	
County Tax - 2014		974,852	6.0	91,100.00	8.311893	757.21
Medicaid		572,071	-1.1	91,100.00	4.877657	444.35
Town Tax - 2014		470,669	0.5	91,100.00	4.008312	365.16
Delevan Fire	TOTAL	9,000	0.0	91,100.00	.386094	35.17
If 65 or over, and this is your primary residence, you may be						
eligible for a Sr. Citizen exemption. You must apply by 3/1.						

Property description(s): 28/29 06 04

PENALTY SCHEDULE	Penalty/Interest	<u>Amount</u>	Total Due
Due By: 01/31/2014	0.00	1,601.89	1,601.89
02/28/2014	16.02	1,601.89	1,617.91
03/31/2014	32.04	1,601.89	1,633.93

TOTAL TAXES DUE

\$1,601.89

Apply For Third Party Notification By: 12/15/2014

10903 Co Rd 73

CHECK BOX [] AND RETURN ENTIRE BILL FOR RECEIPT

2014 TOWN & COUNTY TAXES RECEIVER'S STUB Town of: Freedom School: Yorkshire/pioneer

Pay By: 01/31/2014 0.00 1,601.89 1,601.89 02/28/2014 16.02 1,601.89 03/31/2014 32.04 1,601.89

1,617.91 1,633.93

Bill No.

Bank Code

TOTAL TAXES DUE

044200 13.004-1-1.4

\$1,601.89

000669

Knight Daniel & Barbara 10903 Marble Springs Rd Delevan, NY 14042

Property Address:



* For Fiscal Year 01/01/2014 to 12/31/2014

* Warrant Date 12/11/2013

Bill No. Sequence No.

Page No.

000670 595

1 of 1

MAKE CHECKS PAYABLE TO:

Freedom Tax Collector 1188 Eagle Street POB 89 Sandusky, NY 14133

716-492-0961 ext 1

TO PAY IN PERSON

1188 Eagle St Mon 9:00AM-1PM Wed 1-4PM (Jan only)

Thurs 1-4PM (Jan only) & 6-9PM

Fri 9:00AM-1PM Sat 9:00AM - Noon

Knight Ethel 51 Grove St Delevan, NY 14042 SWIS S/B/L ADDRESS & LEGAL DESCRIPTION & CK DIGIT

13.004-1-1.1 044200 Address: Co Rd 73 Town of: Freedom

School: Yorkshire/pioneer

NYS Tax & Finance School District Code:

322 - Rural vac>10 Roll Sect. 1 Parcel Acreage: 180.75

Account No.

Bank Code

Estimated State Aid:

170,700

100.00

170,700

CNTY 19,991,024

TOWN 101,000

PROPERTY TAXPAYER'S BILL OF RIGHTS

The Total Assessed Value of this property is:

The Uniform Percentage of Value used to establish assessments in your municipality was: The assessor estimates the Full Market Value of this property as of July 1, 2012 was:

If you feel your assessment is too high, you have the right to seek a reduction in the future. For further information, please talk to your assessor or go to www.cattco.org/real_property. Please note that the period for filing complaints

on the above assessment has passed.

For more information, call your assessor at 716/492-0961

Value Tax Purpose Full Value Estimate Value Exemption Exemption Tax Purpose Full Value Estimate

PROPERTY TAX Taxing Purpose	<u>ES</u>	Total Tax Levy	% Change From <u>Prior Year</u>	Taxable Assessed Value or Units	Rates per \$1000 or per Unit	Tax Amount
County Tax - 2014		974,852	6.0	170,700.00	8.311893	1,418.84
Medicaid		572,071	-1.1	170,700.00	4.877657	832.62
Town Tax - 2014		470,669	0.5	170,700.00	4.008312	684.22
Delevan Fire	TOTAL	9,000	0.0	170,700.00	.386094	65.91
If 65 or over, and th	nis is your prima	ry residence, you may be				
eligible for a Sr. Citizen exemption. You must apply by 3/1.						

Property description(s): 28/29 06 04

Penalty/Interest	<u>Amount</u>	Total Due
0.00	3,001.59	3,001.59
30.02	3,001.59	3,031.61
60.03	3,001.59	3,061.62
	0.00 30.02	30.02 3,001.59

TOTAL TAXES DUE

\$3,001.59

000670

\$3,001.59

Apply For Third Party Notification By: 12/15/2014

CHECK BOX [] AND RETURN ENTIRE BILL FOR RECEIPT

Bill No. 2014 TOWN & COUNTY TAXES 044200 13.004-1-1.1 RECEIVER'S STUB Town of: Freedom Pay By: 01/31/2014 **Bank Code** 0.00 3.001.59 3.001.59 School: Yorkshire/pioneer Property Address: Co Rd 73

02/28/2014 30.02 3,001.59 3,031.61 TOTAL TAXES DUE 03/31/2014 60.03 3,001.59 3,061.62

Knight Ethel 51 Grove St Delevan, NY 14042



* For Fiscal Year 01/01/2014 to 12/31/2014

* Warrant Date 12/11/2013

Bill No. Sequence No.

000671

Page No.

596 1 of 1

MAKE CHECKS PAYABLE TO:

Freedom Tax Collector 1188 Eagle Street POB 89 Sandusky, NY 14133

716-492-0961 ext 1

TO PAY IN PERSON 1188 Eagle St Mon 9:00AM-1PM

Wed 1-4PM (Jan only)

Thurs 1-4PM (Jan only) & 6-9PM

Fri 9:00AM-1PM Sat 9:00AM - Noon

School: Yorkshire/pioneer NYS Tax & Finance School District Code:

14.002-2-7.1

Freedom

6 Freedom Rd

260 - Seasonal res Roll Sect. 1

SWIS S/B/L ADDRESS & LEGAL DESCRIPTION & CK DIGIT

Parcel Acreage: 31.55

Account No.

Bank Code

044200

Address:

Town of:

CNTY 19,991,024 **Estimated State Aid:**

TOWN 101,000

PROPERTY TAXPAYER'S BILL OF RIGHTS The Total Assessed Value of this property is:

Knople Jeffrey

Knople Phyllis

59 Pierpont Ave

Williamsville, NY 14221

109,700 The Uniform Percentage of Value used to establish assessments in your municipality was: 100.00 The assessor estimates the Full Market Value of this property as of July 1, 2012 was: 109,700

If you feel your assessment is too high, you have the right to seek a reduction in the future. For further information, please talk to your assessor or go to www.cattco.org/real_property. Please note that the period for filing complaints

on the above assessment has passed.

For more information, call your assessor at 716/492-0961

Value Tax Purpose Full Value Estimate Value Exemption Exemption Tax Purpose Full Value Estimate

PROPERTY TAX Taxing Purpose	<u>ES</u>	Total Tax Levy	% Change From <u>Prior Year</u>	Taxable Assessed Value or Units	Rates per \$1000 or per Unit	Tax Amount
County Tax - 2014		974,852	6.0	109,700.00	8.311893	911.81
Medicaid		572,071	-1.1	109,700.00	4.877657	535.08
Town Tax - 2014		470,669	0.5	109,700.00	4.008312	439.71
Arcade Fire	TOTAL	51,819	8.6	109,700.00	.610259	66.95
If 65 or over, and th	nis is your prima	ry residence, you may be				
eligible for a Sr. Cit	tizen exemption.	You must apply by 3/1.				

Property description(s): 05 06 03

PENALIY	SCHEDULE	Penaity/Interest	Amount	<u> 1 otai Due</u>	TOTAL TAVECDIE
Due By: 0	01/31/2014	0.00	1,953.55	1,953.55	TOTAL TAXES DUE
0	02/28/2014	19.54	1,953.55	1,973.09	
0	03/31/2014	39.07	1,953.55	1,992.62	

\$1,953.55

Apply For Third Party Notification By: 12/15/2014

CHECK BOX [] AND RETURN ENTIRE BILL FOR RECEIPT

Bill No. 000671 2014 TOWN & COUNTY TAXES 044200 14.002-2-7.1 RECEIVER'S STUB Town of: Freedom Pay By: 01/31/2014 **Bank Code** 0.00 1.953.55 1.953.55 School: Yorkshire/pioneer 02/28/2014 19.54 1,953.55 1,973.09 Property Address: 6 Freedom Rd TOTAL TAXES DUE 03/31/2014 39.07 1,953.55 1,992.62 \$1,953.55

Knople Jeffrey Knople Phyllis 59 Pierpont Ave Williamsville, NY 14221



* For Fiscal Year 01/01/2014 to 12/31/2014

* Warrant Date 12/11/2013

Bill No. Sequence No.

000672 597

Page No. 1 of 1

MAKE CHECKS PAYABLE TO:

Freedom Tax Collector 1188 Eagle Street POB 89 Sandusky, NY 14133

716-492-0961 ext 1

TO PAY IN PERSON

1188 Eagle St Mon 9:00AM-1PM Wed 1-4PM (Jan only)

Thurs 1-4PM (Jan only) & 6-9PM

Fri 9:00AM-1PM Sat 9:00AM - Noon

Koch Christian D Koch Beth M 11281 Nys Rte 98 Freedom, NY 14065

SWIS S/B/L ADDRESS & LEGAL DESCRIPTION & CK DIGIT

14.001-3-28 044200 Address: 11281 Rte 98 Town of: Freedom

School: Yorkshire/pioneer

NYS Tax & Finance School District Code: 210 - 1 Family Res Roll Sect. 1

77,500

100.00

77,500

Parcel Dimensions: 287.00 X 155.72

Account No.

Bank Code

Estimated State Aid:

CNTY 19,991,024

TOWN 101,000

PROPERTY TAXPAYER'S BILL OF RIGHTS

The Total Assessed Value of this property is:

The Uniform Percentage of Value used to establish assessments in your municipality was: The assessor estimates the Full Market Value of this property as of July 1, 2012 was:

If you feel your assessment is too high, you have the right to seek a reduction in the future. For further information, please talk to your assessor or go to www.cattco.org/real_property. Please note that the period for filing complaints

on the above assessment has passed.

For more information, call your assessor at 716/492-0961

Value Tax Purpose Full Value Estimate Value Exemption Exemption Tax Purpose Full Value Estimate

PROPERTY TAXE	E <u>S</u>		% Change From	Taxable Assessed Value or Units	Rates per \$1000	
Taxing Purpose		Total Tax Levy	Prior Year	Tunuse Tablessed Value of Chills	or per Unit	Tax Amount
County Tax - 2014		974,852	6.0	77,500.00	8.311893	644.17
Medicaid		572,071	-1.1	77,500.00	4.877657	378.02
Town Tax - 2014		470,669	0.5	77,500.00	4.008312	310.64
Arcade Fire	TOTAL	51,819	8.6	77,500.00	.610259	47.30
If 65 or over, and this is your primary residence, you may be						
eligible for a Sr. Citizen exemption. You must apply by 3/1.						

Property description(s): 37 06 03

PENALTY SCHEDULE	Penalty/Interest	<u>Amount</u>	Total Due
Due By: 01/31/2014	0.00	1,380.13	1,380.13
02/28/2014	13.80	1,380.13	1,393.93
03/31/2014	27.60	1,380.13	1,407.73

TOTAL TAXES DUE

\$1,380.13

Apply For Third Party Notification By: 12/15/2014

CHECK BOX [] AND RETURN ENTIRE BILL FOR RECEIPT

Bill No. 000672 2014 TOWN & COUNTY TAXES 044200 RECEIVER'S STUB 14.001-3-28 Town of: Freedom Pay By: 01/31/2014 **Bank Code** 0.00 1.380.13 1.380.13 School: Yorkshire/pioneer 02/28/2014 13.80 1,380.13 1,393.93 Property Address: 11281 Rte 98 TOTAL TAXES DUE 03/31/2014 27.60 1,380.13 1,407.73 \$1,380.13

Koch Christian D Koch Beth M 11281 Nys Rte 98 Freedom, NY 14065



* For Fiscal Year 01/01/2014 to 12/31/2014

* Warrant Date 12/11/2013

Bill No. Sequence No.

000673 598

Page No.

1 of 1

MAKE CHECKS PAYABLE TO:

Freedom Tax Collector 1188 Eagle Street POB 89 Sandusky, NY 14133

716-492-0961 ext 1

TO PAY IN PERSON

1188 Eagle St Mon 9:00AM-1PM

Wed 1-4PM (Jan only)

Thurs 1-4PM (Jan only) & 6-9PM

Fri 9:00AM-1PM Sat 9:00AM - Noon

Komoroski Frank Komoroski Karen R 1314 98th St

Niagara Falls, NY 14304

SWIS S/B/L ADDRESS & LEGAL DESCRIPTION & CK DIGIT

13.002-1-20.3 044200

Address: Brown School House Rd

Town of: Freedom

School: Yorkshire/pioneer

NYS Tax & Finance School District Code:

322 - Rural vac>10 Roll Sect. 1

21.95

Parcel Acreage:

Account No.

Bank Code

CNTY 19,991,024 **Estimated State Aid:** 30,200

100.00

30,200

TOWN 101,000

PROPERTY TAXPAYER'S BILL OF RIGHTS

The Total Assessed Value of this property is:

The Uniform Percentage of Value used to establish assessments in your municipality was: The assessor estimates the Full Market Value of this property as of July 1, 2012 was:

Ff 20.00

If you feel your assessment is too high, you have the right to seek a reduction in the future. For further information, please talk to your assessor or go to www.cattco.org/real_property. Please note that the period for filing complaints on the above assessment has passed.

Value Tax Purpose Full Value Estimate Value Exemption Exemption Tax Purpose Full Value Estimate

PROPERTY TAXES		% Change From	Taxable Assessed Value or Units	Rates per \$1000		
Taxing Purpose	Total Tax Levy	Prior Year		or per Unit	Tax Amount	
County Tax - 2014	974,852	6.0	30,200.00	8.311893	251.02	
Medicaid	572,071	-1.1	30,200.00	4.877657	147.31	
Town Tax - 2014	470,669	0.5	30,200.00	4.008312	121.05	
School Relevy					458.08	
Arcade Fire TOTAL	51,819	8.6	30,200.00	.610259	18.43	
If 65 or over, and this is your primary residence, you may be						
eligible for a Sr. Citizen exemption. You must apply by 3/1.						

Property description(s): 13 06 04

For more information, call your assessor at 716/492-0961

PENALTY SCHEDULE Penalty/Interest Amount **Total Due** Due By: 01/31/2014 0.00 995.89 995.89 02/28/2014 9.96 995.89 1,005.85 03/31/2014 19.92 995.89 1,015.81

TOTAL TAXES DUE

\$995.89

Apply For Third Party Notification By: 12/15/2014

CHECK BOX [] AND RETURN ENTIRE BILL FOR RECEIPT

Bill No. 000673 2014 TOWN & COUNTY TAXES 044200 13.002-1-20.3 RECEIVER'S STUB Town of: Freedom Pay By: 01/31/2014 **Bank Code** 0.00 995.89 995.89 School: Yorkshire/pioneer 02/28/2014 9.96 995.89 1,005.85 Property Address: TOTAL TAXES DUE Brown School House Rd 03/31/2014 19.92 995.89 1,015.81 \$995.89

Komoroski Frank Komoroski Karen R 1314 98th St Niagara Falls, NY 14304



* For Fiscal Year 01/01/2014 to 12/31/2014

* Warrant Date 12/11/2013

Bill No. Sequence No.

000674 599

Page No.

599 1 of 1

MAKE CHECKS PAYABLE TO:

Freedom Tax Collector 1188 Eagle Street POB 89 Sandusky, NY 14133

716-492-0961 ext 1

TO PAY IN PERSON

1188 Eagle St Mon 9:00AM-1PM Wed 1-4PM (Jan only)

Thurs 1-4PM (Jan only) & 6-9PM

Fri 9:00AM-1PM

Sat 9:00AM - Noon

Korczak Larel J PO Box 2131 Buffalo, NY 14219 SWIS S/B/L ADDRESS & LEGAL DESCRIPTION & CK DIGIT

044200 6.003-4-11

Address: 11985 Sunrise Ln

Town of: Freedom

School: Yorkshire/pioneer

NYS Tax & Finance School District Code:

312 - Vac w/imprv Roll Sect. 1

Parcel Dimensions: 150.00 X 200.00

6,300

6,300

100.00

Account No. 0811

Bank Code

Estimated State Aid:

CNTY 19,991,024

TOWN 101,000

PROPERTY TAXPAYER'S BILL OF RIGHTS

The Total Assessed Value of this property is:

The Uniform Percentage of Value used to establish assessments in your municipality was:

The assessor estimates the Full Market Value of this property as of July 1, 2012 was:

The assessor estimates the Full Market Value of this property as of July 1, 2012 was:

If you feel your assessment is too high, you have the right to seek a reduction in the future. For further information, please talk to your assessor or go to www.cattco.org/real_property. Please note that the period for filing complaints

on the above assessment has passed.

For more information, call your assessor at 716/492-0961

<u>Exemption</u> <u>Value Tax Purpose</u> <u>Full Value Estimate</u> <u>Exemption</u> <u>Value Tax Purpose</u> <u>Full Value Estimate</u>

PROPERTY TAX Taxing Purpose		Total Tax Levy	% Change From <u>Prior Year</u>	Taxable Assessed Value or Units	Rates per \$1000 or per Unit	Tax Amount
County Tax - 201	4	974,852	6.0	6,300.00	8.311893	52.36
Medicaid		572,071	-1.1	6,300.00	4.877657	30.73
Town Tax - 2014		470,669	0.5	6,300.00	4.008312	25.25
School Relevy						95.55
Arcade Fire	TOTAL	51,819	8.6	6,300.00	.610259	3.84
If 65 or over, and	this is your prima	ary residence, you may be				
eligible for a Sr. C	Citizen exemption	. You must apply by 3/1.				

Property description(s): 32 06 03 Wading Pond Roger Abell Sub Div

PENALTY SCHEDULE	Penalty/Interest	<u>Amount</u>	Total Due	TOTAL TAVECDUE
Due By: 01/31/2014	0.00	207.73	207.73	TOTAL TAXES DUE
02/28/2014	2.08	207.73	209.81	
03/31/2014	4.15	207.73	211.88	

\$207.73

Apply For Third Party Notification By: 12/15/2014

Taxes paid by _____CA CH

CHECK BOX [] AND RETURN ENTIRE BILL FOR RECEIPT

Bill No. 2014 TOWN & COUNTY TAXES 000674 044200 RECEIVER'S STUB 6.003-4-11 Town of: Freedom Pay By: 01/31/2014 **Bank Code** 0.00 207.73 207.73 School: Yorkshire/pioneer 02/28/2014 2.08 207.73 209.81 Property Address: TOTAL TAXES DUE 11985 Sunrise Ln 03/31/2014 4.15 207.73 211.88 \$207.73

Korczak Larel J PO Box 2131 Buffalo, NY 14219



* For Fiscal Year 01/01/2014 to 12/31/2014

* Warrant Date 12/11/2013

Bill No. Sequence No.

000675 600 1 of 1

Page No.

MAKE CHECKS PAYABLE TO:

Freedom Tax Collector 1188 Eagle Street POB 89 Sandusky, NY 14133

716-492-0961 ext 1

TO PAY IN PERSON

1188 Eagle St Mon 9:00AM-1PM Wed 1-4PM (Jan only)

Thurs 1-4PM (Jan only) & 6-9PM

Fri 9:00AM-1PM Sat 9:00AM - Noon

Kotrys Joseph M Kotrys Gladys M 11896 North Rd Freedom, NY 14065

SWIS S/B/L ADDRESS & LEGAL DESCRIPTION & CK DIGIT

6.004-1-4.15 044200 Address: 11896 North Rd Town of: Freedom

Yorkshire/pioneer School:

NYS Tax & Finance School District Code:

135,400

100.00

135,400

210 - 1 Family Res Roll Sect. 1 4.90

Parcel Acreage: Account No.

Bank Code

Estimated State Aid:

CNTY 19,991,024

TOWN 101,000

PROPERTY TAXPAYER'S BILL OF RIGHTS

The Total Assessed Value of this property is:

The Uniform Percentage of Value used to establish assessments in your municipality was: The assessor estimates the Full Market Value of this property as of July 1, 2012 was:

If you feel your assessment is too high, you have the right to seek a reduction in the future. For further information, please talk to your assessor or go to www.cattco.org/real_property. Please note that the period for filing complaints on the above assessment has passed.

For more information, call your assessor at 716/492-0961

Value Tax Purpose Full Value Estimate Value Exemption Exemption Tax Purpose Full Value Estimate

PROPERTY TAX Taxing Purpose	ŒS.	Total Tax Levy	% Change From <u>Prior Year</u>	Taxable Assessed Value or Units	Rates per \$1000 or per Unit	Tax Amount
County Tax - 2014		974,852	6.0	135,400.00	8.311893	1,125.43
Medicaid		572,071	-1.1	135,400.00	4.877657	660.43
Town Tax - 2014		470,669	0.5	135,400.00	4.008312	542.73
Arcade Fire	TOTAL	51,819	8.6	135,400.00	.610259	82.63
If 65 or over, and this is your primary residence, you may be						
eligible for a Sr. Citizen exemption. You must apply by 3/1.						

Property description(s): 16 06 03

renaity/interest	Amount	Total Due
0.00	2,411.22	2,411.22
24.11	2,411.22	2,435.33
48.22	2,411.22	2,459.44
	0.00 24.11	0.00 2,411.22 24.11 2,411.22

TOTAL TAXES DUE

\$2,411.22

Apply For Third Party Notification By: 12/15/2014

CHECK BOX [] AND RETURN ENTIRE BILL FOR RECEIPT

Bill No. 2014 TOWN & COUNTY TAXES 000675 044200 6.004-1-4.15 RECEIVER'S STUB Town of: Freedom Pay By: 01/31/2014 **Bank Code** 0.00 2,411.22 2,411.22 School: Yorkshire/pioneer 02/28/2014 24.11 2,411.22 2,435.33 Property Address: 11896 North Rd TOTAL TAXES DUE 03/31/2014 48.22 2,411.22 2,459.44 \$2,411.22

Kotrys Joseph M Kotrys Gladys M 11896 North Rd Freedom, NY 14065



* For Fiscal Year 01/01/2014 to 12/31/2014

* Warrant Date 12/11/2013

Bill No. Sequence No.

2.75

000676

Page No.

MAKE CHECKS PAYABLE TO:

Freedom Tax Collector 1188 Eagle Street POB 89 Sandusky, NY 14133

716-492-0961 ext 1

TO PAY IN PERSON

1188 Eagle St Mon 9:00AM-1PM

Wed 1-4PM (Jan only)

Thurs 1-4PM (Jan only) & 6-9PM

Fri 9:00AM-1PM Sat 9:00AM - Noon

Kozak John III Kozak Lisa K 11826 Bixby Hill Rd Arcade, NY 14009

SWIS S/B/L ADDRESS & LEGAL DESCRIPTION & CK DIGIT

5.004-1-11.12 044200

Address: 11826 Bixby Hill Rd

Town of: Freedom

School: Yorkshire/pioneer

NYS Tax & Finance School District Code:

210 - 1 Family Res Roll Sect. 1

200,000

100.00

200,000

Parcel Acreage:

Account No.

Estimated State Aid:

Bank Code

CNTY 19,991,024

TOWN 101,000

PROPERTY TAXPAYER'S BILL OF RIGHTS

The Total Assessed Value of this property is:

The Uniform Percentage of Value used to establish assessments in your municipality was:

The assessor estimates the Full Market Value of this property as of July 1, 2012 was:

If you feel your assessment is too high, you have the right to seek a reduction in the future. For further information, please talk to your assessor or go to www.cattco.org/real_property. Please note that the period for filing complaints

on the above assessment has passed.

For more information, call your assessor at 716/492-0961

Value Tax Purpose Full Value Estimate Value Exemption Exemption Tax Purpose Full Value Estimate

PROPERTY TAX	<u>ES</u>		% Change From	Taxable Assessed Value or Units	Rates per \$1000	
Taxing Purpose		Total Tax Levy	Prior Year		or per Unit	Tax Amount
County Tax - 2014		974,852	6.0	200,000.00	8.311893	1,662.38
Medicaid		572,071	-1.1	200,000.00	4.877657	975.53
Town Tax - 2014		470,669	0.5	200,000.00	4.008312	801.66
Arcade Fire	TOTAL	51,819	8.6	200,000.00	.610259	122.05
If 65 or over, and this is your primary residence, you may be						
eligible for a Sr. Citizen exemption. You must apply by 3/1.						

Property description(s): 24 06 04

Penaity/Interest	<u>Amount</u>	<u> 1 otai Due</u>
0.00	3,561.62	3,561.62
35.62	3,561.62	3,597.24
71.23	3,561.62	3,632.85
	0.00 35.62	0.00 3,561.62 35.62 3,561.62

TOTAL TAXES DUE

\$3,561.62

Apply For Third Party Notification By: 12/15/2014

CHECK BOX [] AND RETURN ENTIRE BILL FOR RECEIPT

Bill No. 000676 2014 TOWN & COUNTY TAXES 044200 5.004-1-11.12 RECEIVER'S STUB Town of: Freedom Pay By: 01/31/2014 **Bank Code** 0.00 3,561.62 3,561.62 School: Yorkshire/pioneer 02/28/2014 35.62 3,561.62 3,597.24 Property Address: 11826 Bixby Hill Rd TOTAL TAXES DUE 03/31/2014 71.23 3,561.62 3,632.85 \$3,561.62

Kozak John III Kozak Lisa K 11826 Bixby Hill Rd Arcade, NY 14009



* For Fiscal Year 01/01/2014 to 12/31/2014

* Warrant Date 12/11/2013

Bill No. Sequence No.

000677

Page No.

602 1 of 1

MAKE CHECKS PAYABLE TO:

Freedom Tax Collector 1188 Eagle Street POB 89 Sandusky, NY 14133

716-492-0961 ext 1

TO PAY IN PERSON

1188 Eagle St Mon 9:00AM-1PM Wed 1-4PM (Jan only)

Thurs 1-4PM (Jan only) & 6-9PM

Fri 9:00AM-1PM Sat 9:00AM - Noon

Kraft Brenda 11648 Rte 98 Freedom, NY 14065

SWIS S/B/L ADDRESS & LEGAL DESCRIPTION & CK DIGIT

6.003-2-15 044200 Address: 11648 Rte 98 Town of: Freedom

School: Yorkshire/pioneer **NYS Tax & Finance School District Code:**

210 - 1 Family Res Roll Sect. 1

Parcel Dimensions: 149.50 X 200.00

112,800

100.00

112,800

Account No.

Bank Code

Estimated State Aid:

CNTY 19,991,024

TOWN 101,000

PROPERTY TAXPAYER'S BILL OF RIGHTS

The Total Assessed Value of this property is:

The Uniform Percentage of Value used to establish assessments in your municipality was: The assessor estimates the Full Market Value of this property as of July 1, 2012 was:

If you feel your assessment is too high, you have the right to seek a reduction in the future. For further information, please talk to your assessor or go to www.cattco.org/real_property. Please note that the period for filing complaints

on the above assessment has passed.

For more information, call your assessor at 716/492-0961

Exemption	Value	Tax Purpose	Full Value Estimate	Exemption	Value	Tax Purpose	Full Value Estimate
Exchiption	v aruc	Tux Turpose	I dii value Estillate	Excliption	v aruc	Tax Turpose	Tull value Estillate

PROPERTY TAX	KES		% Change From	Taxable Assessed Value or Units	Rates per \$1000	
Taxing Purpose		Total Tax Levy	Prior Year		or per Unit	Tax Amount
County Tax - 2014	ļ	974,852	6.0	112,800.00	8.311893	937.58
Medicaid		572,071	-1.1	112,800.00	4.877657	550.20
Town Tax - 2014		470,669	0.5	112,800.00	4.008312	452.14
Arcade Fire	TOTAL	51,819	8.6	112,800.00	.610259	68.84
Light	TOTAL	2,500	0.0	112,800.00	.245637	27.71
If 65 or over, and this is your primary residence, you may be						
eligible for a Sr. Citizen exemption. You must apply by 3/1.						

Property description(s): 07 06 04

PENALTY SCHEDULE	Penaity/Interest	<u>Amount</u>	Total Due
Due By: 01/31/2014	0.00	2,036.47	2,036.47
02/28/2014	20.36	2,036.47	2,056.83
03/31/2014	40.73	2,036.47	2,077.20

TOTAL TAXES DUE

\$2,036.47

Apply For Third Party Notification By: 12/15/2014

CHECK BOX [] AND RETURN ENTIRE BILL FOR RECEIPT

Bill No. 000677 2014 TOWN & COUNTY TAXES RECEIVER'S STUB 044200 6.003-2-15 Town of: Freedom Pay By: 01/31/2014 **Bank Code** 0.00 2.036.47 2,036,47 School: Yorkshire/pioneer 02/28/2014 20.36 2,036.47 2,056.83 Property Address: 11648 Rte 98 TOTAL TAXES DUE 03/31/2014 40.73 2,036.47 2,077.20 \$2,036.47

Kraft Brenda 11648 Rte 98 Freedom, NY 14065



* For Fiscal Year 01/01/2014 to 12/31/2014

* Warrant Date 12/11/2013

Bill No. Sequence No.

000678 603 1 of 1

Page No.

MAKE CHECKS PAYABLE TO:

Freedom Tax Collector 1188 Eagle Street POB 89 Sandusky, NY 14133

716-492-0961 ext 1

TO PAY IN PERSON

1188 Eagle St Mon 9:00AM-1PM

Wed 1-4PM (Jan only)

Thurs 1-4PM (Jan only) & 6-9PM

Fri 9:00AM-1PM Sat 9:00AM - Noon

Kraft Robert W Kraft Mary V

11231 Maple Grove Rd Freedom, NY 14065

SWIS S/B/L ADDRESS & LEGAL DESCRIPTION & CK DIGIT

044200 14.001-1-19.1

Address: 11231 Maple Grove Rd

Town of: Freedom

School: Yorkshire/pioneer

NYS Tax & Finance School District Code:

210 - 1 Family Res Roll Sect. 1 Parcel Acreage: 3.95

Account No.

Bank Code

CNTY 19,991,024 **Estimated State Aid:**

68,500

100.00

68,500

TOWN 101,000

PROPERTY TAXPAYER'S BILL OF RIGHTS

The Total Assessed Value of this property is:

The Uniform Percentage of Value used to establish assessments in your municipality was:

The assessor estimates the Full Market Value of this property as of July 1, 2012 was:

If you feel your assessment is too high, you have the right to seek a reduction in the future. For further information, please talk to your assessor or go to www.cattco.org/real_property. Please note that the period for filing complaints

on the above assessment has passed.

For more information, call your assessor at 716/492-0961

on the above ass	essilient has passed.			
Exemption	Value <u>Tax Purpose</u> <u>Full Value Estimate</u>	<u>Exemption</u>	<u>Value</u> <u>Tax Purpose</u>	Full Value Estimate
Wvet C/t	10,275 COUNTY/TOWN 10,275	Aged C/t	29,113 COUNTY	29,113
Aged C/t	29.113 TOWN 29.113			

PROPERTY TAX Taxing Purpose	ŒS	Total Tax Levy	% Change From <u>Prior Year</u>	Taxable Assessed Value or Units	Rates per \$1000 or per Unit	Tax Amount
County Tax - 2014		974,852	6.0	29,112.00	8.311893	241.98
Medicaid		572,071	-1.1	29,112.00	4.877657	142.00
Town Tax - 2014		470,669	0.5	29,112.00	4.008312	116.69
Arcade Fire	TOTAL	51,819	8.6	68,500.00	.610259	41.80
If 65 or over, and this is your primary residence, you may be						
eligible for a Sr. Citizen exemption. You must apply by 3/1.						

Property description(s): 37 06 03

PENALTY SCHEDULE	Penalty/Interest	Amount	Total Due	
Due By: 01/31/2014	0.00	542.47	542.47	
02/28/2014	5.42	542.47	547.89	
03/31/2014	10.85	542.47	553.32	

TOTAL TAXES DUE

\$542.47

Apply For Third Party Notification By: 12/15/2014

CHECK BOX [] AND RETURN ENTIRE BILL FOR RECEIPT

Bill No. 000678 2014 TOWN & COUNTY TAXES 044200 14.001-1-19.1 RECEIVER'S STUB Town of: Freedom Pay By: 01/31/2014 **Bank Code** 0.00 542.47 542.47 School: Yorkshire/pioneer 02/28/2014 5.42 542.47 547.89 Property Address: 11231 Maple Grove Rd TOTAL TAXES DUE 03/31/2014 10.85 542.47 553.32 \$542.47

Kraft Robert W Kraft Mary V 11231 Maple Grove Rd Freedom, NY 14065



* For Fiscal Year 01/01/2014 to 12/31/2014

* Warrant Date 12/11/2013

Bill No. Sequence No.

000679

604 1 of 1

Page No.

MAKE CHECKS PAYABLE TO:

Freedom Tax Collector 1188 Eagle Street POB 89 Sandusky, NY 14133

716-492-0961 ext 1

TO PAY IN PERSON

1188 Eagle St Mon 9:00AM-1PM Wed 1-4PM (Jan only)

Thurs 1-4PM (Jan only) & 6-9PM

Fri 9:00AM-1PM Sat 9:00AM - Noon

Kraft Roger 1418 Eagle St Arcade, NY 14009 SWIS S/B/L ADDRESS & LEGAL DESCRIPTION & CK DIGIT

044200 14.005-1-37 Address: 1418 Eagle St Town of: Freedom

School: Yorkshire/pioneer NYS Tax & Finance School District Code:

210 - 1 Family Res Roll Sect. 1

Parcel Dimensions: 80.20 X 265.00

79,200

100.00

Account No.

Bank Code

Estimated State Aid:

CNTY 19,991,024

TOWN 101,000

PROPERTY TAXPAYER'S BILL OF RIGHTS

The Total Assessed Value of this property is:

The Uniform Percentage of Value used to establish assessments in your municipality was:

The assessor estimates the Full Market Value of this property as of July 1, 2012 was:

79,200 If you feel your assessment is too high, you have the right to seek a reduction in the future. For further information, please talk to your assessor or go to www.cattco.org/real_property. Please note that the period for filing complaints

on the above assessment has passed.

For more information, call your assessor at 716/492-0961

Value Tax Purpose Full Value Estimate Value Exemption Exemption Tax Purpose Full Value Estimate

PROPERTY TAX	<u>ES</u>	m.4.1m. I	% Change From	Taxable Assessed Value or Units	Rates per \$1000	T
Taxing Purpose		Total Tax Levy	Prior Year		<u>or per Unit</u>	Tax Amount
County Tax - 2014		974,852	6.0	79,200.00	8.311893	658.30
Medicaid		572,071	-1.1	79,200.00	4.877657	386.31
Town Tax - 2014		470,669	0.5	79,200.00	4.008312	317.46
Arcade Fire	TOTAL	51,819	8.6	79,200.00	.610259	48.33
Light	TOTAL	2,500	0.0	79,200.00	.245637	19.45
If 65 or over, and this is your primary residence, you may be						
eligible for a Sr. Citizen exemption. You must apply by 3/1.						

Property description(s): 38 06 03

PENALTY SCHEDULE	Penalty/Interest	<u>Amount</u>	Total Due	
Due By: 01/31/2014	0.00	1,429.85	1,429.85	
02/28/2014	14.30	1,429.85	1,444.15	
03/31/2014	28.60	1.429.85	1,458,45	

TOTAL TAXES DUE

\$1,429.85

Apply For Third Party Notification By: 12/15/2014

CHECK BOX [] AND RETURN ENTIRE BILL FOR RECEIPT

Bill No. 2014 TOWN & COUNTY TAXES 000679 044200 RECEIVER'S STUB 14.005-1-37 Freedom Town of: Pay By: 01/31/2014 **Bank Code** 0.00 1,429.85 1,429.85 School: Yorkshire/pioneer 02/28/2014 14.30 1,429.85 1,444.15 Property Address: 1418 Eagle St TOTAL TAXES DUE 1,429.85 03/31/2014 28.60 1,458.45 \$1,429.85

Kraft Roger 1418 Eagle St Arcade, NY 14009



* For Fiscal Year 01/01/2014 to 12/31/2014

* Warrant Date 12/11/2013

Bill No. Sequence No.

000680 605

Page No.

1 of 1

MAKE CHECKS PAYABLE TO:

Freedom Tax Collector 1188 Eagle Street POB 89 Sandusky, NY 14133

716-492-0961 ext 1

TO PAY IN PERSON

1188 Eagle St Mon 9:00AM-1PM Wed 1-4PM (Jan only)

Thurs 1-4PM (Jan only) & 6-9PM

Fri 9:00AM-1PM Sat 9:00AM - Noon

Kriger Timothy P Kriger Kari L 11785 Sparks Rd Freedom, NY 14065 SWIS S/B/L ADDRESS & LEGAL DESCRIPTION & CK DIGIT

6.003-1-9.2 044200 Address: Sparks Rd Town of: Freedom

School: Yorkshire/pioneer

NYS Tax & Finance School District Code:

16,300

100.00

16,300

314 - Rural vac<10 Roll Sect. 1 Parcel Acreage: 5.88

Account No.

Estimated State Aid:

Bank Code

CNTY 19,991,024

TOWN 101,000

PROPERTY TAXPAYER'S BILL OF RIGHTS

The Total Assessed Value of this property is:

The Uniform Percentage of Value used to establish assessments in your municipality was:

The assessor estimates the Full Market Value of this property as of July 1, 2012 was:

If you feel your assessment is too high, you have the right to seek a reduction in the future. For further information, please talk to your assessor or go to www.cattco.org/real_property. Please note that the period for filing complaints

on the above assessment has passed.

Exemption	Value	Tax Purpose	Full Value Estimate	Exemption	<u>Value</u>	Tax Purpose	Full Value Estimate

PROPERTY TAXE Taxing Purpose	<u>s</u>	Total Tax Levy	% Change From <u>Prior Year</u>	Taxable Assessed Value or Units	Rates per \$1000 or per Unit	Tax Amount
County Tax - 2014		974,852	6.0	16,300.00	8.311893	135.48
Medicaid		572,071	-1.1	16,300.00	4.877657	79.51
Town Tax - 2014		470,669	0.5	16,300.00	4.008312	65.34
Arcade Fire	TOTAL	51,819	8.6	16,300.00	.610259	9.95
If 65 or over, and this is your primary residence, you may be						
eligible for a Sr. Citiz	zen exemption.	You must apply by 3/1.				
For more information	call your ass	essor at 716/492-0961				

Property description(s): 07 06 04

PENALTY SCHEDULE	Penalty/Interest	<u>Amount</u>	Total Due
Due By: 01/31/2014	0.00	290.28	290.28
02/28/2014	2.90	290.28	293.18
03/31/2014	5.81	290.28	296.09

TOTAL TAXES DUE

\$290.28

Apply For Third Party Notification By: 12/15/2014

CHECK BOX [] AND RETURN ENTIRE BILL FOR RECEIPT

Bill No. 000680 2014 TOWN & COUNTY TAXES 044200 RECEIVER'S STUB 6.003-1-9.2 Town of: Freedom Pay By: 01/31/2014 **Bank Code** 0.00 290.28 290.28 School: Yorkshire/pioneer 02/28/2014 2.90 290.28 293.18 Property Address: TOTAL TAXES DUE Sparks Rd 03/31/2014 290.28 296.09 5.81 \$290.28

Kriger Timothy P Kriger Kari L 11785 Sparks Rd Freedom, NY 14065



* For Fiscal Year 01/01/2014 to 12/31/2014

* Warrant Date 12/11/2013

Bill No. Sequence No.

Page No.

606

MAKE CHECKS PAYABLE TO:

Freedom Tax Collector 1188 Eagle Street POB 89 Sandusky, NY 14133

716-492-0961 ext 1

TO PAY IN PERSON

1188 Eagle St Mon 9:00AM-1PM

Wed 1-4PM (Jan only)

Thurs 1-4PM (Jan only) & 6-9PM

Fri 9:00AM-1PM Sat 9:00AM - Noon

Kriger Timothy P Kriger Kari L 11785 Sparks Rd Freedom, NY 14065 SWIS S/B/L ADDRESS & LEGAL DESCRIPTION & CK DIGIT

6.003-1-9.3 044200

Address: 11785 Sparks Rd

Town of: Freedom

School: Yorkshire/pioneer

NYS Tax & Finance School District Code:

113,400

100.00

113,400

210 - 1 Family Res Roll Sect. 1

5.86

Parcel Acreage: Account No.

Bank Code

Estimated State Aid:

CNTY 19,991,024

TOWN 101,000

PROPERTY TAXPAYER'S BILL OF RIGHTS

The Total Assessed Value of this property is:

The Uniform Percentage of Value used to establish assessments in your municipality was: The assessor estimates the Full Market Value of this property as of July 1, 2012 was:

If you feel your assessment is too high, you have the right to seek a reduction in the future. For further information,

please talk to your assessor or go to www.cattco.org/real_property. Please note that the period for filing complaints on the above assessment has passed.

For more information, call your assessor at 716/492-0961

Value Tax Purpose Full Value Estimate Value Exemption Exemption Tax Purpose Full Value Estimate

PROPERTY TAX Taxing Purpose	<u>ES</u>	Total Tax Levy	% Change From <u>Prior Year</u>	Taxable Assessed Value or Units	Rates per \$1000 or per Unit	Tax Amount
County Tax - 2014		974,852	6.0	113,400.00	8.311893	942.57
Medicaid		572,071	-1.1	113,400.00	4.877657	553.13
Town Tax - 2014		470,669	0.5	113,400.00	4.008312	454.54
Arcade Fire	TOTAL	51,819	8.6	113,400.00	.610259	69.20
If 65 or over, and this is your primary residence, you may be						
eligible for a Sr. Ci	tizen exemption.	You must apply by 3/1.				

Property description(s): 07 06 04

renaity/interest	Amount	Total Due
0.00	2,019.44	2,019.44
20.19	2,019.44	2,039.63
40.39	2,019.44	2,059.83
	0.00 20.19	20.19 2,019.44

TOTAL TAXES DUE

\$2,019.44

Apply For Third Party Notification By: 12/15/2014

CHECK BOX [] AND RETURN ENTIRE BILL FOR RECEIPT

Bill No. 000681 2014 TOWN & COUNTY TAXES 044200 RECEIVER'S STUB 6.003-1-9.3 Town of: Freedom Pay By: 01/31/2014 **Bank Code** 0.00 2.019.44 2.019.44 School: Yorkshire/pioneer 02/28/2014 20.19 2,019.44 2,039.63 Property Address: TOTAL TAXES DUE 11785 Sparks Rd 03/31/2014 40.39 2,019.44 2,059.83 \$2,019.44

Kriger Timothy P Kriger Kari L 11785 Sparks Rd Freedom, NY 14065



* For Fiscal Year 01/01/2014 to 12/31/2014

* Warrant Date 12/11/2013

Bill No. Sequence No.

Page No.

000683 607

1 of 1

SWIS S/B/L ADDRESS & LEGAL DESCRIPTION & CK DIGIT

MAKE CHECKS PAYABLE TO: Freedom Tax Collector 1188 Eagle Street POB 89

Sandusky, NY 14133

716-492-0961 ext 1

Wed 1-4PM (Jan only) Thurs 1-4PM (Jan only) & 6-9PM Fri 9:00AM-1PM Sat 9:00AM - Noon

TO PAY IN PERSON

1188 Eagle St Mon 9:00AM-1PM

Krotie John 1456 Cross Rd Freedom, NY 14065

23.001-1-3.4 044200 Address: 1456 Cross Rd Town of: Freedom Yorkshire/pioneer School:

NYS Tax & Finance School District Code:

210 - 1 Family Res Roll Sect. 1 Parcel Acreage: 3.65

Account No.

Bank Code

CNTY 19,991,024 **Estimated State Aid:**

TOWN 101,000

PROPERTY TAXPAYER'S BILL OF RIGHTS The Total Assessed Value of this property is:

For more information, call your assessor at 716/492-0961

93,100 The Uniform Percentage of Value used to establish assessments in your municipality was: 100.00 The assessor estimates the Full Market Value of this property as of July 1, 2012 was: 93,100

If you feel your assessment is too high, you have the right to seek a reduction in the future. For further information, please talk to your assessor or go to www.cattco.org/real_property. Please note that the period for filing complaints on the above assessment has passed.

Value Tax Purpose Full Value Estimate Value Exemption Exemption Tax Purpose Full Value Estimate

PROPERTY TAXES Taxing Purpose	Total Tax Levy	% Change From <u>Prior Year</u>	Taxable Assessed Value or Units	Rates per \$1000 or per Unit	Tax Amount	
County Tax - 2014	974,852	6.0	93,100.00	8.311893	773.84	
Medicaid	572,071	-1.1	93,100.00	4.877657	454.11	
Town Tax - 2014	470,669	0.5	93,100.00	4.008312	373.17	
Famersville Fire TOTAL	20,463	15.3	93,100.00	1.016363	94.62	
If 65 or over, and this is your primary residence, you may be						
eligible for a Sr. Citizen exemption.	You must apply by 3/1.					

Property description(s): 34 06 03

PENALTY SCHEDULE	Penaity/Interest	<u>Amount</u>	<u> 1 otal Due</u>
Due By: 01/31/2014	0.00	1,695.74	1,695.74
02/28/2014	16.96	1,695.74	1,712.70
03/31/2014	33.91	1,695.74	1,729.65

TOTAL TAXES DUE

\$1,695.74

Apply For Third Party Notification By: 12/15/2014

CHECK BOX [] AND RETURN ENTIRE BILL FOR RECEIPT

Bill No. 000683 2014 TOWN & COUNTY TAXES 044200 23.001-1-3.4 RECEIVER'S STUB Town of: Freedom Pay By: 01/31/2014 **Bank Code** 0.00 1.695.74 1,695,74 School: Yorkshire/pioneer 02/28/2014 16.96 1,695.74 1,712.70 Property Address: 1456 Cross Rd TOTAL TAXES DUE 03/31/2014 1,695.74 1,729.65 33.91 \$1,695.74

Krotje John 1456 Cross Rd Freedom, NY 14065



* For Fiscal Year 01/01/2014 to 12/31/2014

* Warrant Date 12/11/2013

Bill No. Sequence No.

Page No.

000686

608 1 of 1

MAKE CHECKS PAYABLE TO:

Freedom Tax Collector 1188 Eagle Street POB 89 Sandusky, NY 14133

716-492-0961 ext 1

TO PAY IN PERSON

1188 Eagle St Mon 9:00AM-1PM Wed 1-4PM (Jan only)

Thurs 1-4PM (Jan only) & 6-9PM

Fri 9:00AM-1PM Sat 9:00AM - Noon

Kursten Angela V Attn: Connery 7214 Erica Ln

North Tonawanda, NY 14120

SWIS S/B/L ADDRESS & LEGAL DESCRIPTION & CK DIGIT

6.004-1-37.8 044200 Address: Hagerdon Rd Town of: Freedom

School: Yorkshire/pioneer

NYS Tax & Finance School District Code:

322 - Rural vac>10 Roll Sect. 1 15.25

Parcel Acreage:

Account No.

Bank Code

CNTY 19,991,024 **Estimated State Aid:** 25,500

100.00

25,500

TOWN 101,000

PROPERTY TAXPAYER'S BILL OF RIGHTS

The Total Assessed Value of this property is:

The Uniform Percentage of Value used to establish assessments in your municipality was: The assessor estimates the Full Market Value of this property as of July 1, 2012 was:

If you feel your assessment is too high, you have the right to seek a reduction in the future. For further information, please talk to your assessor or go to www.cattco.org/real_property. Please note that the period for filing complaints

on the above assessment has passed.

Exemption	Value	Tax Purpose	Full Value Estimate	Exemption	<u>Value</u>	Tax Purpose	Full Value Estimate

PROPERTY TAXI	E <u>S</u>		% Change From	Taxable Assessed Value or Units	Rates per \$1000		
Taxing Purpose		Total Tax Levy	Prior Year		<u>or per Unit</u>	Tax Amount	
County Tax - 2014		974,852	6.0	25,500.00	8.311893	211.95	
Medicaid		572,071	-1.1	25,500.00	4.877657	124.38	
Town Tax - 2014		470,669	0.5	25,500.00	4.008312	102.21	
School Relevy						386.78	
Arcade Fire	TOTAL	51,819	8.6	25,500.00	.610259	15.56	
If 65 or over, and the	If 65 or over, and this is your primary residence, you may be						
eligible for a Sr. Cit	izen exemption.	You must apply by 3/1.					

Property description(s): 07 06 03

For more information, call your assessor at 716/492-0961

Ff 390.00

PENALTY SCHEDULE	Penalty/Interest	<u>Amount</u>	Total Due
Due By: 01/31/2014	0.00	840.88	840.88
02/28/2014	8.41	840.88	849.29
03/31/2014	16.82	840.88	857.70

TOTAL TAXES DUE

\$840.88

Apply For Third Party Notification By: 12/15/2014

Hagerdon Rd

CHECK BOX [] AND RETURN ENTIRE BILL FOR RECEIPT

2014 TOWN & COUNTY TAXES RECEIVER'S STUB Town of: Freedom School: Yorkshire/pioneer

Pay By: 01/31/2014 0.00 02/28/2014

03/31/2014

840.88 8.41 840.88 840.88 16.82

Bill No. 000686 044200 6.004-1-37.8

Bank Code

840.88

849.29

857.70

TOTAL TAXES DUE

\$840.88

Kursten Angela V Attn: Connery 7214 Erica Ln North Tonawanda, NY 14120

Property Address:



* For Fiscal Year 01/01/2014 to 12/31/2014

* Warrant Date 12/11/2013

Bill No. Sequence No.

Page No.

MAKE CHECKS PAYABLE TO:

Freedom Tax Collector 1188 Eagle Street POB 89 Sandusky, NY 14133

716-492-0961 ext 1

TO PAY IN PERSON

1188 Eagle St Mon 9:00AM-1PM Wed 1-4PM (Jan only)

Thurs 1-4PM (Jan only) & 6-9PM

Fri 9:00AM-1PM Sat 9:00AM - Noon

Kutzuba Robert H Kutzuba Deborah 11275 Nys Rte 98 Freedom, NY 14065

SWIS S/B/L ADDRESS & LEGAL DESCRIPTION & CK DIGIT

044200 14.001-3-27 Address: 11275 Rte 98 Freedom

School: Yorkshire/pioneer

NYS Tax & Finance School District Code:

121,600

100.00

121,600

210 - 1 Family Res Roll Sect. 1
Parcel Acreage: 8.05

Parcel Acreage: Account No. 0470

Bank Code

Estimated State Aid:

CNTY 19,991,024

TOWN 101,000

PROPERTY TAXPAYER'S BILL OF RIGHTS

The Total Assessed Value of this property is:

The **Uniform Percentage of Value** used to establish assessments in your municipality was: The assessor estimates the **Full Market Value** of this property **as of July 1, 2012 was:**

If you feel your assessment is too high, you have the right to seek a reduction in the future. For further information, please talk to your assessor or go to www.cattco.org/real_property. Please note that the period for filing complaints

on the above assessment has passed.

For more information, call your assessor at 716/492-0961

<u>Exemption</u> <u>Value Tax Purpose</u> <u>Full Value Estimate</u> <u>Exemption</u> <u>Value Tax Purpose</u> <u>Full Value Estimate</u>

PROPERTY TAX	<u>ES</u>		% Change From	Taxable Assessed Value or Units	Rates per \$1000	
Taxing Purpose		Total Tax Levy	Prior Year		or per Unit	Tax Amount
County Tax - 2014		974,852	6.0	121,600.00	8.311893	1,010.73
Medicaid		572,071	-1.1	121,600.00	4.877657	593.12
Town Tax - 2014		470,669	0.5	121,600.00	4.008312	487.41
Arcade Fire	TOTAL	51,819	8.6	121,600.00	.610259	74.21
If 65 or over, and the	nis is your prima	ry residence, you may be				
eligible for a Sr. Ci	tizen exemption.	You must apply by 3/1.				

Property description(s): 37 06 03

PENALTY	SCHEDULE	Penaity/Interest	<u>Amount</u>	Total Due
Due By: 0	1/31/2014	0.00	2,165.47	2,165.47
0	2/28/2014	21.65	2,165.47	2,187.12
0	3/31/2014	43.31	2,165.47	2,208.78

TOTAL TAXES DUE

\$2,165.47

Apply For Third Party Notification By: 12/15/2014

Taxes paid by _____CA CI

CHECK BOX [] AND RETURN ENTIRE BILL FOR RECEIPT

Bill No. 000687 2014 TOWN & COUNTY TAXES 044200 RECEIVER'S STUB 14.001-3-27 Town of: Freedom Pay By: 01/31/2014 **Bank Code** 0.00 2.165.47 2.165.47 School: Yorkshire/pioneer 02/28/2014 21.65 2,165.47 2,187.12 Property Address: 11275 Rte 98 TOTAL TAXES DUE 03/31/2014 2,165.47 2,208.78 43.31 \$2,165.47

Kutzuba Robert H Kutzuba Deborah 11275 Nys Rte 98 Freedom, NY 14065



* For Fiscal Year 01/01/2014 to 12/31/2014

* Warrant Date 12/11/2013

Bill No. Sequence No.

000688 610

Page No.

1 of 1

MAKE CHECKS PAYABLE TO:

Freedom Tax Collector 1188 Eagle Street POB 89 Sandusky, NY 14133

716-492-0961 ext 1

TO PAY IN PERSON

1188 Eagle St Mon 9:00AM-1PM

Wed 1-4PM (Jan only)

Thurs 1-4PM (Jan only) & 6-9PM

Fri 9:00AM-1PM

Sat 9:00AM - Noon

La Farge North America Land Department 12735 Morris Rd Ste 400 Alpharetta, GA 30004

SWIS S/B/L ADDRESS & LEGAL DESCRIPTION & CK DIGIT

22.002-1-29.4 044200

Address: 11652 Lime Lake-Elton Rd

Town of: Freedom

School: Yorkshire/pioneer

NYS Tax & Finance School District Code:

240 - Rural res Roll Sect. 1

Parcel Acreage: 140.70

Account No. 1045

Bank Code

CNTY 19,991,024 **Estimated State Aid:** 191,200

100.00

191,200

TOWN 101,000

PROPERTY TAXPAYER'S BILL OF RIGHTS

The Total Assessed Value of this property is:

The Uniform Percentage of Value used to establish assessments in your municipality was:

The assessor estimates the Full Market Value of this property as of July 1, 2012 was:

If you feel your assessment is too high, you have the right to seek a reduction in the future. For further information, please talk to your assessor or go to www.cattco.org/real_property. Please note that the period for filing complaints on the above assessment has passed.

For more information, call your assessor at 716/492-0961

Value Tax Purpose Full Value Estimate Value Exemption Exemption Tax Purpose Full Value Estimate

PROPERTY TAXE	<u>ES</u>		% Change From	Taxable Assessed Value or Units	Rates per \$1000		
Taxing Purpose		Total Tax Levy	Prior Year	Tunuse Tablessed Value of Chills	or per Unit	Tax Amount	
County Tax - 2014		974,852	6.0	191,200.00	8.311893	1,589.23	
Medicaid		572,071	-1.1	191,200.00	4.877657	932.61	
Town Tax - 2014		470,669	0.5	191,200.00	4.008312	766.39	
Delevan Fire	TOTAL	9,000	0.0	191,200.00	.386094	73.82	
If 65 or over, and this is your primary residence, you may be							
eligible for a Sr. Citizen exemption. You must apply by 3/1.							

Property description(s): 25/26 06 04

Ff 1985.00

Penalty/Interest	<u>Amount</u>	Total Due	
0.00	3,362.05	3,362.05	
33.62	3,362.05	3,395.67	
67.24	3,362.05	3,429.29	
	0.00 33.62	0.00 3,362.05 33.62 3,362.05	

TOTAL TAXES DUE

\$3,362.05

Apply For Third Party Notification By: 12/15/2014

11652 Lime Lake-Elton Rd

CHECK BOX [] AND RETURN ENTIRE BILL FOR RECEIPT

2014 TOWN & COUNTY TAXES RECEIVER'S STUB

3.362.05 3,362.05 3.362.05

Bill No. 044200 22.002-1-29.4

000688

Town of: Freedom Pay By: 01/31/2014 Bank Code 0.00 3.362.05 School: Yorkshire/pioneer

02/28/2014 03/31/2014

33.62 67.24

3,395.67 3,429.29

TOTAL TAXES DUE

\$3,362.05

La Farge North America Land Department 12735 Morris Rd Ste 400 Alpharetta, GA 30004

Property Address:



* For Fiscal Year 01/01/2014 to 12/31/2014

* Warrant Date 12/11/2013

Bill No. Sequence No.

000689 611

Page No.

1 of 1

MAKE CHECKS PAYABLE TO:

Freedom Tax Collector 1188 Eagle Street POB 89 Sandusky, NY 14133

716-492-0961 ext 1

TO PAY IN PERSON

1188 Eagle St Mon 9:00AM-1PM

Wed 1-4PM (Jan only)

Thurs 1-4PM (Jan only) & 6-9PM

Fri 9:00AM-1PM

Sat 9:00AM - Noon

SWIS S/B/L ADDRESS & LEGAL DESCRIPTION & CK DIGIT

13.004-1-18.1 044200

Address: Co Rd 73 Town of: Freedom

Yorkshire/pioneer School:

NYS Tax & Finance School District Code:

40,800

100.00

40,800

322 - Rural vac>10 Roll Sect. 1

Parcel Acreage:

16.94

Account No.

Bank Code

Estimated State Aid:

CNTY 19,991,024 TOWN 101,000

12735 Morris Rd Ste 400 Alpharetta, GA 30004

Land Department

Lafarge North America

PROPERTY TAXPAYER'S BILL OF RIGHTS

The Total Assessed Value of this property is:

The Uniform Percentage of Value used to establish assessments in your municipality was:

The assessor estimates the Full Market Value of this property as of July 1, 2012 was:

If you feel your assessment is too high, you have the right to seek a reduction in the future. For further information, please talk to your assessor or go to www.cattco.org/real_property. Please note that the period for filing complaints on the above assessment has passed.

Value Tax Purpose Full Value Estimate Value Exemption Exemption Tax Purpose Full Value Estimate

PROPERTY TAXE Taxing Purpose	<u>S</u>	Total Tax Levy	% Change From <u>Prior Year</u>	Taxable Assessed Value or Units	Rates per \$1000 or per Unit	Tax Amount	
County Tax - 2014		974,852	6.0	40,800.00	8.311893	339.13	
Medicaid		572,071	-1.1	40,800.00	4.877657	199.01	
Town Tax - 2014		470,669	0.5	40,800.00	4.008312	163.54	
Delevan Fire	TOTAL	9,000	0.0	40,800.00	.386094	15.75	
If 65 or over, and this is your primary residence, you may be							

eligible for a Sr. Citizen exemption. You must apply by 3/1. For more information, call your assessor at 716/492-0961

Property description(s): 27 06 04

PENALTY SCHEDULE	Penalty/Interest	<u>Amount</u>	Total Due
Due By: 01/31/2014	0.00	717.43	717.43
02/28/2014	7.17	717.43	724.60
03/31/2014	14.35	717.43	731.78

TOTAL TAXES DUE

14.35

\$717.43

000689

\$717.43

Apply For Third Party Notification By: 12/15/2014

731.78

CHECK BOX [] AND RETURN ENTIRE BILL FOR RECEIPT

Bill No. 2014 TOWN & COUNTY TAXES 044200 13.004-1-18.1 RECEIVER'S STUB Town of: Freedom 717.43 Bank Code Pay By: 01/31/2014 0.00 717.43 School: Yorkshire/pioneer 02/28/2014 7.17 717.43 724.60 Property Address: Co Rd 73 TOTAL TAXES DUE

03/31/2014

Lafarge North America Land Department 12735 Morris Rd Ste 400 Alpharetta, GA 30004



717.43

* For Fiscal Year 01/01/2014 to 12/31/2014

* Warrant Date 12/11/2013

Bill No. Sequence No.

000690

Page No.

612

1 of 1

MAKE CHECKS PAYABLE TO:

Freedom Tax Collector 1188 Eagle Street POB 89 Sandusky, NY 14133

716-492-0961 ext 1

TO PAY IN PERSON

1188 Eagle St Mon 9:00AM-1PM

Wed 1-4PM (Jan only)

Thurs 1-4PM (Jan only) & 6-9PM

Fri 9:00AM-1PM Sat 9:00AM - Noon

Lafarge North America Land Department 12735 Morris Rd Ste 400 Alpharetta, GA 30004

SWIS S/B/L ADDRESS & LEGAL DESCRIPTION & CK DIGIT

13.004-1-18.3 044200

Address: Co Rd 73 Town of: Freedom

Yorkshire/pioneer School:

NYS Tax & Finance School District Code:

720 - Mine/quarry Roll Sect. 1

Parcel Acreage: 30.00

Account No. 0856

Bank Code

Estimated State Aid:

CNTY 19,991,024

TOWN 101,000

PROPERTY TAXPAYER'S BILL OF RIGHTS

The Total Assessed Value of this property is:

For more information, call your assessor at 716/492-0961

71,600

The Uniform Percentage of Value used to establish assessments in your municipality was: 100.00 The assessor estimates the Full Market Value of this property as of July 1, 2012 was: 71,600

If you feel your assessment is too high, you have the right to seek a reduction in the future. For further information, please talk to your assessor or go to www.cattco.org/real_property. Please note that the period for filing complaints on the above assessment has passed.

Value Tax Purpose Full Value Estimate Value Exemption Exemption Tax Purpose Full Value Estimate

PROPERTY TAXES <u>Taxing Purpose</u>	Total Tax Levy	% Change From <u>Prior Year</u>	Taxable Assessed Value or Units	Rates per \$1000 or per Unit	Tax Amount			
County Tax - 2014	974,852	6.0	71,600.00	8.311893	595.13			
Medicaid	572,071	-1.1	71,600.00	4.877657	349.24			
Town Tax - 2014	470,669	0.5	71,600.00	4.008312	287.00			
Delevan Fire TOTAL	9,000	0.0	71,600.00	.386094	27.64			
If 65 or over, and this is your primary residence, you may be								
eligible for a Sr. Citizen exemption. You must apply by 3/1.								

Property description(s): 27 06 04

PENALTY SCHEDULE	renaity/interest	Amount	1 otal Due
Due By: 01/31/2014	0.00	1,259.01	1,259.01
02/28/2014	12.59	1,259.01	1,271.60
03/31/2014	25.18	1,259.01	1,284.19

TOTAL TAXES DUE

\$1,259.01

Apply For Third Party Notification By: 12/15/2014

CHECK BOX [] AND RETURN ENTIRE BILL FOR RECEIPT

Bill No. 000690 2014 TOWN & COUNTY TAXES 044200 13.004-1-18.3 RECEIVER'S STUB Town of: Freedom Pay By: 01/31/2014 **Bank Code** 0.00 1.259.01 1,259.01 School: Yorkshire/pioneer 02/28/2014 12.59 1,259.01 1,271.60 Property Address: TOTAL TAXES DUE Co Rd 73 03/31/2014 25.18 1,259.01 1,284.19 \$1,259.01



* For Fiscal Year 01/01/2014 to 12/31/2014

* Warrant Date 12/11/2013

Bill No. Sequence No.

57.60

000691 613 1 of 1

Page No.

MAKE CHECKS PAYABLE TO:

Freedom Tax Collector 1188 Eagle Street POB 89 Sandusky, NY 14133

716-492-0961 ext 1

TO PAY IN PERSON

1188 Eagle St Mon 9:00AM-1PM Wed 1-4PM (Jan only)

Thurs 1-4PM (Jan only) & 6-9PM

Fri 9:00AM-1PM Sat 9:00AM - Noon

Lafarge North America Land Department 12735 Morris Rd Ste 400

Alpharetta, GA 30004

SWIS S/B/L ADDRESS & LEGAL DESCRIPTION & CK DIGIT

22.002-1-4 044200

Address: Delevan-Elton Rd

Town of: Freedom

Yorkshire/pioneer School:

NYS Tax & Finance School District Code:

184,900

100.00

184,900

720 - Mine/quarry Roll Sect. 1

Parcel Acreage:

Account No.

Estimated State Aid:

Bank Code

CNTY 19,991,024

TOWN 101,000

PROPERTY TAXPAYER'S BILL OF RIGHTS

The Total Assessed Value of this property is:

For more information, call your assessor at 716/492-0961

The Uniform Percentage of Value used to establish assessments in your municipality was:

The assessor estimates the Full Market Value of this property as of July 1, 2012 was:

If you feel your assessment is too high, you have the right to seek a reduction in the future. For further information, please talk to your assessor or go to www.cattco.org/real_property. Please note that the period for filing complaints on the above assessment has passed.

Value Tax Purpose Full Value Estimate Value Exemption Exemption Tax Purpose Full Value Estimate

PROPERTY TAXI Taxing Purpose	<u>ES</u>	Total Tax Levy	% Change From <u>Prior Year</u>	Taxable Assessed Value or Units	Rates per \$1000 or per Unit	Tax Amount		
County Tax - 2014		974,852	6.0	184,900.00	8.311893	1,536.87		
Medicaid		572,071	-1.1	184,900.00	4.877657	901.88		
Town Tax - 2014		470,669	0.5	184,900.00	4.008312	741.14		
Delevan Fire	TOTAL	9,000	0.0	184,900.00	.386094	71.39		
If 65 or over, and this is your primary residence, you may be								
eligible for a Sr. Citizen exemption. You must apply by 3/1.								

Property description(s): 26 06 04

renaity/interest	Amount	1 otal Due
0.00	3,251.28	3,251.28
32.51	3,251.28	3,283.79
65.03	3,251.28	3,316.31
	0.00 32.51	0.00 3,251.28 32.51 3,251.28

TOTAL TAXES DUE

\$3,251.28

Apply For Third Party Notification By: 12/15/2014

CHECK BOX [] AND RETURN ENTIRE BILL FOR RECEIPT

Bill No. 000691 2014 TOWN & COUNTY TAXES 044200 RECEIVER'S STUB 22.002-1-4 Town of: Freedom Pay By: 01/31/2014 **Bank Code** 0.00 3.251.28 3.251.28 School: Yorkshire/pioneer 02/28/2014 32.51 3,251.28 3,283.79 Property Address: Delevan-Elton Rd TOTAL TAXES DUE 03/31/2014 65.03 3,251.28 3,316.31 \$3,251.28



* For Fiscal Year 01/01/2014 to 12/31/2014

* Warrant Date 12/11/2013

Bill No. Sequence No.

000692

Page No.

614 1 of 1

MAKE CHECKS PAYABLE TO:

Freedom Tax Collector 1188 Eagle Street POB 89 Sandusky, NY 14133

716-492-0961 ext 1

TO PAY IN PERSON 1188 Eagle St Mon 9:00AM-1PM Wed 1-4PM (Jan only) Thurs 1-4PM (Jan only) & 6-9PM

> Fri 9:00AM-1PM Sat 9:00AM - Noon

Lafarge North America Land Department 12735 Morris Rd Ste 400 Alpharetta, GA 30004

SWIS S/B/L ADDRESS & LEGAL DESCRIPTION & CK DIGIT

22.002-1-7 044200 Address: Co Rd 73 Town of: Freedom

Yorkshire/pioneer School:

NYS Tax & Finance School District Code:

91,400

720 - Mine/quarry Roll Sect. 1 Parcel Acreage: 46.25

Account No.

Estimated State Aid:

Bank Code

CNTY 19,991,024

TOWN 101,000

PROPERTY TAXPAYER'S BILL OF RIGHTS

The Total Assessed Value of this property is:

The Uniform Percentage of Value used to establish assessments in your municipality was: 100.00 The assessor estimates the Full Market Value of this property as of July 1, 2012 was: 91,400

If you feel your assessment is too high, you have the right to seek a reduction in the future. For further information, please talk to your assessor or go to www.cattco.org/real_property. Please note that the period for filing complaints

on the above assessment has passed.

For more information, call your assessor at 716/492-0961

Value Tax Purpose Full Value Estimate Value Exemption Exemption Tax Purpose Full Value Estimate

PROPERTY TAXE Taxing Purpose	ES	Total Tax Levy	% Change From <u>Prior Year</u>	Taxable Assessed Value or Units	Rates per \$1000 or per Unit	Tax Amount	
County Tax - 2014		974,852	6.0	91,400.00	8.311893	759.71	
Medicaid		572,071	-1.1	91,400.00	4.877657	445.82	
Town Tax - 2014		470,669	0.5	91,400.00	4.008312	366.36	
Delevan Fire	TOTAL	9,000	0.0	91,400.00	.386094	35.29	
If 65 or over, and this is your primary residence, you may be							
eligible for a Sr. Citizen exemption. You must apply by 3/1.							

Property description(s): 18/26 06 04

PENALTY SCHEDULI	<u>Penaity/Interest</u>	<u>Amount</u>	Total Due
Due By: 01/31/2014	0.00	1,607.18	1,607.18
02/28/2014	16.07	1,607.18	1,623.25
03/31/2014	32.14	1,607.18	1,639.32

TOTAL TAXES DUE

\$1,607.18

Apply For Third Party Notification By: 12/15/2014

CHECK BOX [] AND RETURN ENTIRE BILL FOR RECEIPT

Bill No. 000692 2014 TOWN & COUNTY TAXES 044200 RECEIVER'S STUB 22.002-1-7 Town of: Freedom Pay By: 01/31/2014 **Bank Code** 0.00 1.607.18 1,607.18 School: Yorkshire/pioneer 02/28/2014 16.07 1,607.18 1,623.25 Property Address: TOTAL TAXES DUE Co Rd 73 03/31/2014 32.14 1,607.18 1,639.32 \$1,607.18



* For Fiscal Year 01/01/2014 to 12/31/2014

* Warrant Date 12/11/2013

Bill No. Sequence No.

000693

Page No.

615 1 of 1

MAKE CHECKS PAYABLE TO:

Freedom Tax Collector 1188 Eagle Street POB 89 Sandusky, NY 14133

716-492-0961 ext 1

TO PAY IN PERSON

1188 Eagle St Mon 9:00AM-1PM Wed 1-4PM (Jan only)

Thurs 1-4PM (Jan only) & 6-9PM

Fri 9:00AM-1PM Sat 9:00AM - Noon

Lafarge North America Land Department 12735 Morris Rd Ste 400 Alpharetta, GA 30004

SWIS S/B/L ADDRESS & LEGAL DESCRIPTION & CK DIGIT

22.002-1-13.1 044200

Address: Lime Lake-Elton Rd

Town of: Freedom

School: Yorkshire/pioneer

NYS Tax & Finance School District Code:

312 - Vac w/imprv Roll Sect. 1

Parcel Acreage: Account No.

1.85

Bank Code

Estimated State Aid:

CNTY 19,991,024

TOWN 101,000

PROPERTY TAXPAYER'S BILL OF RIGHTS

The Total Assessed Value of this property is:

20,300 The Uniform Percentage of Value used to establish assessments in your municipality was: 100.00 The assessor estimates the Full Market Value of this property as of July 1, 2012 was: 20,300

If you feel your assessment is too high, you have the right to seek a reduction in the future. For further information, please talk to your assessor or go to www.cattco.org/real_property. Please note that the period for filing complaints

on the above assessment has passed.

Exemption	<u>Value</u>	Tax Purpose	Full Value Estimate	Exemption	Value	Tax Purpose	Full Value Estimate
------------------	--------------	-------------	---------------------	------------------	-------	-------------	---------------------

PROPERTY TAX	ES		% Change From	Taxable Assessed Value or Units	Rates per \$1000		
Taxing Purpose		Total Tax Levy	Prior Year	Tunuse Tablessed Value of Chills	or per Unit	Tax Amount	
County Tax - 2014		974,852	6.0	20,300.00	8.311893	168.73	
Medicaid		572,071	-1.1	20,300.00	4.877657	99.02	
Town Tax - 2014		470,669	0.5	20,300.00	4.008312	81.37	
Delevan Fire	TOTAL	9,000	0.0	20,300.00	.386094	7.84	
If 65 or over, and this is your primary residence, you may be							
eligible for a Sr. Citizen exemption. You must apply by 3/1.							
For more information, call your assessor at 716/492-0961							

Property description(s): 18 06 04

Penaity/Interest	Amount	<u> 1 otai Due</u>
0.00	356.96	356.96
3.57	356.96	360.53
7.14	356.96	364.10
	0.00 3.57	0.00 356.96 3.57 356.96

TOTAL TAXES DUE

\$356.96

Apply For Third Party Notification By: 12/15/2014

CHECK BOX [] AND RETURN ENTIRE BILL FOR RECEIPT

Bill No. 2014 TOWN & COUNTY TAXES 000693 044200 22.002-1-13.1 RECEIVER'S STUB Town of: Freedom Pay By: 01/31/2014 **Bank Code** 0.00 356.96 356.96 School: Yorkshire/pioneer 02/28/2014 3.57 356.96 360.53 Property Address: Lime Lake-Elton Rd TOTAL TAXES DUE 03/31/2014 7.14 356.96 364.10 \$356.96



* For Fiscal Year 01/01/2014 to 12/31/2014

* Warrant Date 12/11/2013

Bill No. Sequence No.

000694 616

1 of 1

Page No.

103.40

MAKE CHECKS PAYABLE TO:

Freedom Tax Collector 1188 Eagle Street POB 89 Sandusky, NY 14133

716-492-0961 ext 1

TO PAY IN PERSON

1188 Eagle St Mon 9:00AM-1PM

Wed 1-4PM (Jan only)

Thurs 1-4PM (Jan only) & 6-9PM

Fri 9:00AM-1PM Sat 9:00AM - Noon

Lafarge North America Land Department 12735 Morris Rd Ste 400 Alpharetta, GA 30004

SWIS S/B/L ADDRESS & LEGAL DESCRIPTION & CK DIGIT

22.002-1-29.1 044200

Address: Lime Lake-Elton Rd

Town of: Freedom

School: Yorkshire/pioneer

NYS Tax & Finance School District Code:

218,000

100.00

218,000

720 - Mine/quarry Roll Sect. 1

Parcel Acreage:

Account No.

Estimated State Aid:

Bank Code

CNTY 19,991,024

TOWN 101,000

PROPERTY TAXPAYER'S BILL OF RIGHTS

The Total Assessed Value of this property is:

For more information, call your assessor at 716/492-0961

The Uniform Percentage of Value used to establish assessments in your municipality was:

The assessor estimates the Full Market Value of this property as of July 1, 2012 was:

If you feel your assessment is too high, you have the right to seek a reduction in the future. For further information,

please talk to your assessor or go to www.cattco.org/real_property. Please note that the period for filing complaints on the above assessment has passed.

Value Tax Purpose Full Value Estimate Value Exemption Exemption Tax Purpose Full Value Estimate

PROPERTY TAXE Taxing Purpose	E <u>S</u>	Total Tax Levy	% Change From <u>Prior Year</u>	Taxable Assessed Value or Units	Rates per \$1000 or per Unit	Tax Amount	
County Tax - 2014		974,852	6.0	218,000.00	8.311893	1,811.99	
Medicaid		572,071	-1.1	218,000.00	4.877657	1,063.33	
Town Tax - 2014		470,669	0.5	218,000.00	4.008312	873.81	
Delevan Fire	TOTAL	9,000	0.0	218,000.00	.386094	84.17	
If 65 or over, and this is your primary residence, you may be							
eligible for a Sr. Citizen exemption. You must apply by 3/1.							

Property description(s): 26/27 06 04

PENALTY SCHEDULE	Penalty/Interest	Amount	Total Due	TOTAL
Due By: 01/31/2014	0.00	3,833.30	3,833.30	TOTAL
02/28/2014	38.33	3,833.30	3,871.63	
03/31/2014	76.67	3,833.30	3,909.97	

L TAXES DUE

76.67

\$3,833.30

Apply For Third Party Notification By: 12/15/2014

Yorkshire/pioneer

Lime Lake-Elton Rd

CHECK BOX [] AND RETURN ENTIRE BILL FOR RECEIPT

2014 TOWN & COUNTY TAXES RECEIVER'S STUB Town of: Freedom

Pay By: 01/31/2014 0.00 02/28/2014 38.33

03/31/2014

3.833.30 3,833.30 3.833.30 3.833.30 3,871.63

3,909.97

Bill No. 000694 044200 22.002-1-29.1

Bank Code

TOTAL TAXES DUE

\$3,833.30

Lafarge North America Land Department 12735 Morris Rd Ste 400 Alpharetta, GA 30004

School:

Property Address:



* For Fiscal Year 01/01/2014 to 12/31/2014

* Warrant Date 12/11/2013

Bill No. Sequence No.

12.35

000695

Page No.

617 1 of 1

MAKE CHECKS PAYABLE TO:

Freedom Tax Collector 1188 Eagle Street POB 89 Sandusky, NY 14133

716-492-0961 ext 1

TO PAY IN PERSON

1188 Eagle St Mon 9:00AM-1PM

Wed 1-4PM (Jan only)

Thurs 1-4PM (Jan only) & 6-9PM

Fri 9:00AM-1PM Sat 9:00AM - Noon

Lafarge North America Land Department 12735 Morris Rd Ste 400 Alpharetta, GA 30004

SWIS S/B/L ADDRESS & LEGAL DESCRIPTION & CK DIGIT

22.002-1-31.1 044200

Address: Delevan-Elton Rd

Town of: Freedom

Yorkshire/pioneer School:

NYS Tax & Finance School District Code:

720 - Mine/quarry Roll Sect. 1

Parcel Acreage:

Account No.

Estimated State Aid:

Bank Code

CNTY 19,991,024

TOWN 101,000

PROPERTY TAXPAYER'S BILL OF RIGHTS

The Total Assessed Value of this property is:

For more information, call your assessor at 716/492-0961

46,800

The Uniform Percentage of Value used to establish assessments in your municipality was: 100.00 The assessor estimates the Full Market Value of this property as of July 1, 2012 was: 46,800

If you feel your assessment is too high, you have the right to seek a reduction in the future. For further information, please talk to your assessor or go to www.cattco.org/real_property. Please note that the period for filing complaints on the above assessment has passed.

Value Tax Purpose Full Value Estimate Value Exemption Exemption Tax Purpose Full Value Estimate

PROPERTY TAX	<u>ES</u>	Total Tax Levy	% Change From Prior Year	Taxable Assessed Value or Units	Rates per \$1000	Tax Amount	
Taxing Furpose		Total Tax Levy	rrior rear		<u>or per Unit</u>	<u>1 ax Amount</u>	
County Tax - 2014		974,852	6.0	46,800.00	8.311893	389.00	
Medicaid		572,071	-1.1	46,800.00	4.877657	228.27	
Town Tax - 2014		470,669	0.5	46,800.00	4.008312	187.59	
Delevan Fire	TOTAL	9,000	0.0	46,800.00	.386094	18.07	
If 65 or over, and this is your primary residence, you may be							
eligible for a Sr. Citizen exemption. You must apply by 3/1.							

Property description(s): 26 06 04

PENALTY SCHEDULE	renaity/interest	Amount	Total Due
Due By: 01/31/2014	0.00	822.93	822.93
02/28/2014	8.23	822.93	831.16
03/31/2014	16.46	822.93	839.39

TOTAL TAXES DUE

\$822.93

Apply For Third Party Notification By: 12/15/2014

CHECK BOX [] AND RETURN ENTIRE BILL FOR RECEIPT

Bill No. 2014 TOWN & COUNTY TAXES 000695 044200 22.002-1-31.1 RECEIVER'S STUB Town of: Freedom Pay By: 01/31/2014 **Bank Code** 0.00 822.93 822.93 School: Yorkshire/pioneer 02/28/2014 8.23 822.93 831.16 Property Address: Delevan-Elton Rd TOTAL TAXES DUE 03/31/2014 822.93 839.39 16.46 \$822.93



* For Fiscal Year 01/01/2014 to 12/31/2014

MAKE CHECKS PAYABLE TO:

* Warrant Date 12/11/2013

Bill No. Sequence No.

000696 618

Page No. 1 of 1

TO PAY IN PERSON

Freedom Tax Collector 1188 Eagle Street POB 89 Sandusky, NY 14133

716-492-0961 ext 1

1188 Eagle St Mon 9:00AM-1PM Wed 1-4PM (Jan only)

Thurs 1-4PM (Jan only) & 6-9PM

Town of:

044200

Address:

Fri 9:00AM-1PM Sat 9:00AM - Noon

Lafarge North America Inc

Yorkshire/pioneer School: NYS Tax & Finance School District Code:

Delevan-Elton Rd

SWIS S/B/L ADDRESS & LEGAL DESCRIPTION & CK DIGIT

22.002-1-3.1

Freedom

720 - Mine/quarry Roll Sect. 1

28.00

Parcel Acreage:

Account No.

Bank Code

CNTY 19,991,024 **Estimated State Aid:**

TOWN 101,000

PROPERTY TAXPAYER'S BILL OF RIGHTS The Total Assessed Value of this property is:

Land Deparatment 12735 Morris Rd Ste 400

Alpharetta, GA 30004

68,800 The Uniform Percentage of Value used to establish assessments in your municipality was: 100.00 The assessor estimates the Full Market Value of this property as of July 1, 2012 was: 68,800

If you feel your assessment is too high, you have the right to seek a reduction in the future. For further information, please talk to your assessor or go to www.cattco.org/real_property. Please note that the period for filing complaints on the above assessment has passed.

For more information, call your assessor at 716/492-0961

Value Tax Purpose Full Value Estimate Value Exemption Exemption Tax Purpose Full Value Estimate

PROPERTY TAXES Taxing Purpose		Total Tax Levy	% Change From Prior Year	Taxable Assessed Value or Units	Rates per \$1000 or per Unit	Tax Amount	

County Tax - 2014		974,852	6.0	68,800.00	8.311893	571.86	
Medicaid		572,071	-1.1	68,800.00	4.877657	335.58	
Town Tax - 2014		470,669	0.5	68,800.00	4.008312	275.77	
Delevan Fire	TOTAL	9,000	0.0	68,800.00	.386094	26.56	
If 65 or over, and this is your primary residence, you may be							
eligible for a Sr. Citizen exemption. You must apply by 3/1.							

Property description(s): 26 06 04

PENALTY SCHEDULE	Penaity/Interest	<u>Amount</u>	<u> 1 otal Due</u>	r
Due By: 01/31/2014	0.00	1,209.77	1,209.77	_
02/28/2014	12.10	1,209.77	1,221.87	
03/31/2014	24.20	1,209.77	1,233.97	
		*	*	

TOTAL TAXES DUE

\$1,209.77

Apply For Third Party Notification By: 12/15/2014

CHECK BOX [] AND RETURN ENTIRE BILL FOR RECEIPT

Bill No. 2014 TOWN & COUNTY TAXES 000696 044200 22.002-1-3.1 RECEIVER'S STUB Town of: Freedom Pay By: 01/31/2014 **Bank Code** 0.00 1,209,77 1,209,77 School: Yorkshire/pioneer 02/28/2014 12.10 1,209.77 1,221.87 Property Address: Delevan-Elton Rd TOTAL TAXES DUE 1,233.97 03/31/2014 24.20 1,209.77 \$1,209.77



* For Fiscal Year 01/01/2014 to 12/31/2014

* Warrant Date 12/11/2013

Bill No. Sequence No.

000697 619

Page No. 1 of 1

MAKE CHECKS PAYABLE TO:

Freedom Tax Collector 1188 Eagle Street POB 89 Sandusky, NY 14133

716-492-0961 ext 1

TO PAY IN PERSON 1188 Eagle St Mon 9:00AM-1PM

Wed 1-4PM (Jan only)

Thurs 1-4PM (Jan only) & 6-9PM

Fri 9:00AM-1PM Sat 9:00AM - Noon

Laird Donald Laird Mary

2014 Cheeseman Hill Rd Delevan, NY 14042

SWIS S/B/L ADDRESS & LEGAL DESCRIPTION & CK DIGIT

22.002-2-8.6 044200

Address: 2014 Cheeseman Hill Rd

Town of: Freedom

School: Yorkshire/pioneer

NYS Tax & Finance School District Code:

325.500

100.00

325.500

240 - Rural res Roll Sect. 1

35.00

Parcel Acreage: Account No.

Bank Code

Estimated State Aid:

CNTY 19,991,024

TOWN 101,000

PROPERTY TAXPAYER'S BILL OF RIGHTS

The Total Assessed Value of this property is:

The Uniform Percentage of Value used to establish assessments in your municipality was: The assessor estimates the Full Market Value of this property as of July 1, 2012 was:

If you feel your assessment is too high, you have the right to seek a reduction in the future. For further information, please talk to your assessor or go to www.cattco.org/real_property. Please note that the period for filing complaints

on the above assessment has passed.

For more information, call your assessor at 716/492-0961

Value Tax Purpose Full Value Estimate Value Exemption Exemption Tax Purpose Full Value Estimate

PROPERTY TAXE	<u>s</u>	T	% Change From	Taxable Assessed Value or Units	Rates per \$1000	7 7	
Taxing Purpose		Total Tax Levy	<u>Prior Year</u>		<u>or per Unit</u>	Tax Amount	
County Tax - 2014		974,852	6.0	325,500.00	8.311893	2,705.52	
Medicaid		572,071	-1.1	325,500.00	4.877657	1,587.68	
Town Tax - 2014		470,669	0.5	325,500.00	4.008312	1,304.71	
Delevan Fire	TOTAL	9,000	0.0	325,500.00	.386094	125.67	
If 65 or over, and this is your primary residence, you may be							
eligible for a Sr. Citizen exemption. You must apply by 3/1.							

Property description(s): 10 6 4

Penalty/Interest	<u>Amount</u>	Total Due
0.00	5,723.58	5,723.58
57.24	5,723.58	5,780.82
114.47	5,723.58	5,838.05
	0.00 57.24	0.00 5,723.58 57.24 5,723.58

TOTAL TAXES DUE

114.47

\$5,723.58

000697

\$5,723.58

Apply For Third Party Notification By: 12/15/2014

5,838.05

CHECK BOX [] AND RETURN ENTIRE BILL FOR RECEIPT

Bill No. 2014 TOWN & COUNTY TAXES 044200 22.002-2-8.6 RECEIVER'S STUB Freedom Town of: Pay By: 01/31/2014 **Bank Code** 0.00 5,723,58 5,723.58 School: Yorkshire/pioneer 02/28/2014 57.24 5,723.58 5,780.82 Property Address: 2014 Cheeseman Hill Rd TOTAL TAXES DUE

03/31/2014

Laird Donald Laird Mary 2014 Cheeseman Hill Rd Delevan, NY 14042



5,723.58

* For Fiscal Year 01/01/2014 to 12/31/2014

* Warrant Date 12/11/2013

Bill No. Sequence No.

1.80

000698

Page No. 1 of 1

620

MAKE CHECKS PAYABLE TO:

Freedom Tax Collector 1188 Eagle Street POB 89 Sandusky, NY 14133

716-492-0961 ext 1

TO PAY IN PERSON

1188 Eagle St Mon 9:00AM-1PM Wed 1-4PM (Jan only)

Thurs 1-4PM (Jan only) & 6-9PM

Fri 9:00AM-1PM Sat 9:00AM - Noon

Lambert Brian PO Box 921 Arcade, NY 14009

SWIS S/B/L ADDRESS & LEGAL DESCRIPTION & CK DIGIT

5.004-1-15.2 044200 Address: 11983 Rte 98 Town of: Freedom

Yorkshire/pioneer School:

NYS Tax & Finance School District Code:

83,000

100.00

83,000

210 - 1 Family Res Roll Sect. 1

Parcel Acreage: Account No.

Bank Code

Estimated State Aid:

CNTY 19,991,024

TOWN 101,000

PROPERTY TAXPAYER'S BILL OF RIGHTS

The Total Assessed Value of this property is:

The Uniform Percentage of Value used to establish assessments in your municipality was: The assessor estimates the Full Market Value of this property as of July 1, 2012 was:

If you feel your assessment is too high, you have the right to seek a reduction in the future. For further information, please talk to your assessor or go to www.cattco.org/real_property. Please note that the period for filing complaints

on the above assessment has passed.

For more information, call your assessor at 716/492-0961

Value Tax Purpose Full Value Estimate Value Exemption Exemption Tax Purpose Full Value Estimate

PROPERTY TAX Taxing Purpose	<u>ES</u>	Total Tax Levy	% Change From <u>Prior Year</u>	Taxable Assessed Value or Units	Rates per \$1000 or per Unit	Tax Amount	
County Tax - 2014		974,852	6.0	83,000.00	8.311893	689.89	
Medicaid		572,071	-1.1	83,000.00	4.877657	404.85	
Town Tax - 2014		470,669	0.5	83,000.00	4.008312	332.69	
Arcade Fire	TOTAL	51,819	8.6	83,000.00	.610259	50.65	
If 65 or over, and this is your primary residence, you may be							
eligible for a Sr. Citizen exemption. You must apply by 3/1.							

Property description(s): 16 06 04

Penaity/Interest	<u>Amount</u>	<u> 1 otai Due</u>
0.00	1,478.08	1,478.08
14.78	1,478.08	1,492.86
29.56	1,478.08	1,507.64
	0.00 14.78	0.00 1,478.08 14.78 1,478.08

TOTAL TAXES DUE

\$1,478.08

000698

Apply For Third Party Notification By: 12/15/2014

Yorkshire/pioneer

11983 Rte 98

CHECK BOX [] AND RETURN ENTIRE BILL FOR RECEIPT

2014 TOWN & COUNTY TAXES RECEIVER'S STUB Town of: Freedom

Pay By: 01/31/2014 0.00 1,478.08 1,478.08 02/28/2014 14.78 1,478.08 1,492.86 03/31/2014 29.56 1,478.08 1,507.64

TOTAL TAXES DUE \$1,478.08

044200 5.004-1-15.2

Bill No.

Bank Code

Lambert Brian PO Box 921 Arcade, NY 14009

Property Address:

School:



* For Fiscal Year 01/01/2014 to 12/31/2014

* Warrant Date 12/11/2013

Bill No. Sequence No.

11.30

000699 621

Page No.

1 of 1

MAKE CHECKS PAYABLE TO:

Freedom Tax Collector 1188 Eagle Street POB 89 Sandusky, NY 14133

716-492-0961 ext 1

TO PAY IN PERSON

1188 Eagle St Mon 9:00AM-1PM

Wed 1-4PM (Jan only)

Thurs 1-4PM (Jan only) & 6-9PM

Fri 9:00AM-1PM Sat 9:00AM - Noon

Lamov Earl P 10054 Sandbank Rd PO Box 37

Freedom, NY 14065

SWIS S/B/L ADDRESS & LEGAL DESCRIPTION & CK DIGIT

23.001-1-14.1 044200

Address: 10054 Sandbank Rd

Town of: Freedom

School: Yorkshire/pioneer

NYS Tax & Finance School District Code:

87,400

100.00

87,400

210 - 1 Family Res Roll Sect. 1

Parcel Acreage:

Account No.

Bank Code

Estimated State Aid:

CNTY 19,991,024

TOWN 101,000

PROPERTY TAXPAYER'S BILL OF RIGHTS

The Total Assessed Value of this property is:

For more information, call your assessor at 716/492-0961

The Uniform Percentage of Value used to establish assessments in your municipality was: The assessor estimates the Full Market Value of this property as of July 1, 2012 was:

If you feel your assessment is too high, you have the right to seek a reduction in the future. For further information, please talk to your assessor or go to www.cattco.org/real_property. Please note that the period for filing complaints on the above assessment has passed.

Value Tax Purpose Full Value Estimate Value Exemption Exemption Tax Purpose Full Value Estimate

PROPERTY TAXES Taxing Purpose	Total Tax Levy	% Change From <u>Prior Year</u>	Taxable Assessed Value or Units	Rates per \$1000 or per Unit	Tax Amount				
County Tax - 2014	974,852	6.0	87,400.00	8.311893	726.46				
Medicaid	572,071	-1.1	87,400.00	4.877657	426.31				
Town Tax - 2014	470,669	0.5	87,400.00	4.008312	350.33				
Famersville Fire TOTAL	20,463	15.3	87,400.00	1.016363	88.83				
If 65 or over, and this is your primary residence, you may be									
eligible for a Sr. Citizen exemption.	eligible for a Sr. Citizen exemption. You must apply by 3/1.								

Property description(s): 33 06 03

renaity/interest	Amount	1 otal Due
0.00	1,591.93	1,591.93
15.92	1,591.93	1,607.85
31.84	1,591.93	1,623.77
	0.00 15.92	0.00 1,591.93 15.92 1,591.93

TOTAL TAXES DUE

\$1,591.93

Apply For Third Party Notification By: 12/15/2014

CHECK BOX [] AND RETURN ENTIRE BILL FOR RECEIPT

Bill No. 000699 2014 TOWN & COUNTY TAXES 044200 23.001-1-14.1 RECEIVER'S STUB Town of: Freedom Pay By: 01/31/2014 **Bank Code** 0.00 1.591.93 1,591.93 School: Yorkshire/pioneer 02/28/2014 15.92 1,591.93 1,607.85 Property Address: 10054 Sandbank Rd TOTAL TAXES DUE 03/31/2014 31.84 1,591.93 1,623.77 \$1,591.93

Lamoy Earl P 10054 Sandbank Rd PO Box 37 Freedom, NY 14065



* For Fiscal Year 01/01/2014 to 12/31/2014

* Warrant Date 12/11/2013

Bill No. Sequence No.

000700 622

Page No.

1 of 1

MAKE CHECKS PAYABLE TO:

Freedom Tax Collector 1188 Eagle Street POB 89 Sandusky, NY 14133

716-492-0961 ext 1

TO PAY IN PERSON

1188 Eagle St Mon 9:00AM-1PM Wed 1-4PM (Jan only)

Thurs 1-4PM (Jan only) & 6-9PM

Fri 9:00AM-1PM

Sat 9:00AM - Noon

Landahl James W Landahl Jana A 10617 Marble Springs Rd

Delevan, NY 14042

Yorkshire/pioneer NYS Tax & Finance School District Code:

78,000

210 - 1 Family Res Roll Sect. 1

SWIS S/B/L ADDRESS & LEGAL DESCRIPTION & CK DIGIT

10617 Marble Springs Rd

Parcel Acreage: 2.95

13.004-1-16

Freedom

Account No.

Bank Code

044200

Address:

Town of:

School:

Estimated State Aid:

CNTY 19,991,024

TOWN 101,000

PROPERTY TAXPAYER'S BILL OF RIGHTS

The Total Assessed Value of this property is:

The Uniform Percentage of Value used to establish assessments in your municipality was: 100.00 The assessor estimates the Full Market Value of this property as of July 1, 2012 was: 78,000

If you feel your assessment is too high, you have the right to seek a reduction in the future. For further information, please talk to your assessor or go to www.cattco.org/real_property. Please note that the period for filing complaints

on the above assessment has passed.

For more information, call your assessor at 716/492-0961

Value Tax Purpose Full Value Estimate Value Exemption Exemption Tax Purpose Full Value Estimate

PROPERTY TAXE Taxing Purpose	<u>S</u>	Total Tax Levy	% Change From <u>Prior Year</u>	Taxable Assessed Value or Units	Rates per \$1000 or per Unit	Tax Amount
County Tax - 2014		974,852	6.0	78,000.00	8.311893	648.33
Medicaid		572,071	-1.1	78,000.00	4.877657	380.46
Town Tax - 2014		470,669	0.5	78,000.00	4.008312	312.65
Delevan Fire	TOTAL	9,000	0.0	78,000.00	.386094	30.12
If 65 or over, and this is your primary residence, you may be						
eligible for a Sr. Citizen exemption. You must apply by 3/1.						

Property description(s): 19/27 06 04

Penaity/Interest	<u>Amount</u>	<u> 1 otai Due</u>
0.00	1,371.56	1,371.56
13.72	1,371.56	1,385.28
27.43	1,371.56	1,398.99
	0.00 13.72	0.00 1,371.56 13.72 1,371.56

TOTAL TAXES DUE

\$1,371.56

Apply For Third Party Notification By: 12/15/2014

CHECK BOX [] AND RETURN ENTIRE BILL FOR RECEIPT

Bill No. 000700 2014 TOWN & COUNTY TAXES 044200 RECEIVER'S STUB 13.004-1-16 Freedom Town of: Pay By: 01/31/2014 **Bank Code** 0.00 1.371.56 1.371.56 School: Yorkshire/pioneer 02/28/2014 13.72 1,371.56 1,385.28 Property Address: 10617 Marble Springs Rd TOTAL TAXES DUE 03/31/2014 27.43 1,371.56 1,398.99 \$1,371.56

Landahl James W Landahl Jana A 10617 Marble Springs Rd Delevan, NY 14042



* For Fiscal Year 01/01/2014 to 12/31/2014

* Warrant Date 12/11/2013

Bill No. Sequence No. Page No.

4.90

000701 623

1 of 1

MAKE CHECKS PAYABLE TO:

Freedom Tax Collector 1188 Eagle Street POB 89 Sandusky, NY 14133

716-492-0961 ext 1

TO PAY IN PERSON

1188 Eagle St Mon 9:00AM-1PM Wed 1-4PM (Jan only)

Thurs 1-4PM (Jan only) & 6-9PM

Fri 9:00AM-1PM Sat 9:00AM - Noon

Landis Scott A Fitzpatrick Tania 11680 Bixby Hill Rd Arcade, NY 14009

SWIS S/B/L ADDRESS & LEGAL DESCRIPTION & CK DIGIT

5.004-1-11.3 044200

Address: 11680 Bixby Hill Rd

Town of: Freedom

School: Yorkshire/pioneer

NYS Tax & Finance School District Code:

104.500

100.00

104,500

210 - 1 Family Res Roll Sect. 1

Parcel Acreage: Account No.

Bank Code

Estimated State Aid:

CNTY 19,991,024

TOWN 101,000

PROPERTY TAXPAYER'S BILL OF RIGHTS

The Total Assessed Value of this property is:

The Uniform Percentage of Value used to establish assessments in your municipality was: The assessor estimates the Full Market Value of this property as of July 1, 2012 was:

If you feel your assessment is too high, you have the right to seek a reduction in the future. For further information, please talk to your assessor or go to www.cattco.org/real_property. Please note that the period for filing complaints

on the above assessment has passed.

For more information, call your assessor at 716/492-0961

Value Tax Purpose Full Value Estimate Value Exemption Exemption Tax Purpose Full Value Estimate

PROPERTY TAX Taxing Purpose	<u>ES</u>	Total Tax Levy	% Change From <u>Prior Year</u>	Taxable Assessed Value or Units	Rates per \$1000 or per Unit	Tax Amount
County Tax - 2014		974,852	6.0	104,500.00	8.311893	868.59
Medicaid		572,071	-1.1	104,500.00	4.877657	509.72
Town Tax - 2014		470,669	0.5	104,500.00	4.008312	418.87
Arcade Fire	TOTAL	51,819	8.6	104,500.00	.610259	63.77
If 65 or over, and this is your primary residence, you may be						
eligible for a Sr. Citizen exemption. You must apply by 3/1.						

Property description(s): 23 06 04

PENALT	Y SCHEDULE	Penaity/Interest	<u>Amount</u>	Total Due
Due By:	01/31/2014	0.00	1,860.95	1,860.95
	02/28/2014	18.61	1,860.95	1,879.56
	03/31/2014	37.22	1,860.95	1,898.17

TOTAL TAXES DUE

\$1,860.95

000701

Apply For Third Party Notification By: 12/15/2014

Freedom

Yorkshire/pioneer

11680 Bixby Hill Rd

CHECK BOX [] AND RETURN ENTIRE BILL FOR RECEIPT

2014 TOWN & COUNTY TAXES RECEIVER'S STUB

Pay By: 01/31/2014 0.00 1.860.95 1.860.95 02/28/2014 18.61 1,860.95 1,879.56 03/31/2014 37.22 1,860.95 1,898.17

Bank Code

Bill No.

TOTAL TAXES DUE \$1,860.95

044200 5.004-1-11.3

Landis Scott A Fitzpatrick Tania 11680 Bixby Hill Rd Arcade, NY 14009

Town of:

School:

Property Address:



* For Fiscal Year 01/01/2014 to 12/31/2014

* Warrant Date 12/11/2013

Bill No. Sequence No.

4.90

000703

624

Page No. 1 of 1

MAKE CHECKS PAYABLE TO:

Freedom Tax Collector 1188 Eagle Street POB 89 Sandusky, NY 14133

716-492-0961 ext 1

TO PAY IN PERSON

1188 Eagle St Mon 9:00AM-1PM Wed 1-4PM (Jan only)

Thurs 1-4PM (Jan only) & 6-9PM

Fri 9:00AM-1PM Sat 9:00AM - Noon

Langley Thomas L Jr Langley William L 1379 Eagle St Arcade, NY 14009

SWIS S/B/L ADDRESS & LEGAL DESCRIPTION & CK DIGIT

14.003-1-5.4 044200

Address: 11060 Sandbank Rd

Town of: Freedom

School: Yorkshire/pioneer

NYS Tax & Finance School District Code:

271 - Mfg housings Roll Sect. 1

Parcel Acreage:

Account No.

Bank Code

CNTY 19,991,024 **Estimated State Aid:**

38,000

100.00

38,000

TOWN 101,000

PROPERTY TAXPAYER'S BILL OF RIGHTS

The Total Assessed Value of this property is:

For more information, call your assessor at 716/492-0961

The Uniform Percentage of Value used to establish assessments in your municipality was:

The assessor estimates the Full Market Value of this property as of July 1, 2012 was:

If you feel your assessment is too high, you have the right to seek a reduction in the future. For further information, please talk to your assessor or go to www.cattco.org/real_property. Please note that the period for filing complaints on the above assessment has passed.

Value Tax Purpose Full Value Estimate Value Exemption Exemption Tax Purpose Full Value Estimate

PROPERTY TAXES Taxing Purpose	Total Tax Levy	% Change From <u>Prior Year</u>	Taxable Assessed Value or Units	Rates per \$1000 or per Unit	Tax Amount		
County Tax - 2014	974,852	6.0	38,000.00	8.311893	315.85		
Medicaid	572,071	-1.1	38,000.00	4.877657	185.35		
Town Tax - 2014	470,669	0.5	38,000.00	4.008312	152.32		
Famersville Fire TOTAL	20,463	15.3	38,000.00	1.016363	38.62		
If 65 or over, and this is your primary residence, you may be							
eligible for a Sr. Citizen exemption. You must apply by 3/1.							

Property description(s): 37 06 03

renaity/interest	Amount	Total Due
0.00	692.14	692.14
6.92	692.14	699.06
13.84	692.14	705.98
	0.00 6.92	0.00 692.14 6.92 692.14

TOTAL TAXES DUE

\$692.14

Apply For Third Party Notification By: 12/15/2014

CHECK BOX [] AND RETURN ENTIRE BILL FOR RECEIPT

Bill No. 000703 2014 TOWN & COUNTY TAXES 044200 14.003-1-5.4 RECEIVER'S STUB Town of: Freedom Pay By: 01/31/2014 **Bank Code** 0.00 692.14 692.14 School: Yorkshire/pioneer 02/28/2014 6.92 692.14 699.06 Property Address: 11060 Sandbank Rd TOTAL TAXES DUE 692.14 03/31/2014 13.84 705.98 \$692.14

Langley Thomas L Jr Langley William L 1379 Eagle St Arcade, NY 14009



* For Fiscal Year 01/01/2014 to 12/31/2014

* Warrant Date 12/11/2013

Bill No. Sequence No.

000705

Page No.

626 1 of 1

MAKE CHECKS PAYABLE TO:

Freedom Tax Collector 1188 Eagle Street POB 89 Sandusky, NY 14133

716-492-0961 ext 1

TO PAY IN PERSON

1188 Eagle St Mon 9:00AM-1PM

Wed 1-4PM (Jan only)

Thurs 1-4PM (Jan only) & 6-9PM

Fri 9:00AM-1PM Sat 9:00AM - Noon

Laroche Germain J 11509 Rte 98 Freedom, NY 14065 SWIS S/B/L ADDRESS & LEGAL DESCRIPTION & CK DIGIT

044200 14.005-1-9.2

Address: Rte 98 Town of: Freedom

School: Yorkshire/pioneer

NYS Tax & Finance School District Code:

314 - Rural vac<10 Roll Sect. 1 **Parcel Dimensions:**

Account No.

12.00 X 190.00

Bank Code

CNTY 19,991,024 **Estimated State Aid:**

100.00

100

100

TOWN 101,000

PROPERTY TAXPAYER'S BILL OF RIGHTS

The Total Assessed Value of this property is:

The Uniform Percentage of Value used to establish assessments in your municipality was:

The assessor estimates the Full Market Value of this property as of July 1, 2012 was:

If you feel your assessment is too high, you have the right to seek a reduction in the future. For further information, please talk to your assessor or go to www.cattco.org/real_property. Please note that the period for filing complaints on the above assessment has passed.

Value Tax Purpose Full Value Estimate Value Exemption Exemption Tax Purpose Full Value Estimate

PROPERTY TAX Taxing Purpose	<u>ES</u>	Total Tax Levy	% Change From Prior Year	Taxable Assessed Value or Units	Rates per \$1000 or per Unit	Tax Amount
G + T 2014		074.050		100.00	0.211002	0.02
County Tax - 2014		974,852	6.0	100.00	8.311893	0.83
Medicaid		572,071	-1.1	100.00	4.877657	0.49
Town Tax - 2014		470,669	0.5	100.00	4.008312	0.40
Arcade Fire	TOTAL	51,819	8.6	100.00	.610259	0.06
Light	TOTAL	2,500	0.0	100.00	.245637	0.02
If 65 or over, and this is your primary residence, you may be						

eligible for a Sr. Citizen exemption. You must apply by 3/1. For more information, call your assessor at 716/492-0961

Property description(s): 38 06 03

PENALT	Y SCHEDULE	Penalty/Interest	Amount	Total Due	TO
Due By:	01/31/2014	0.00	1.80	1.80	TO
	02/28/2014	0.02	1.80	1.82	
	03/31/2014	0.04	1.80	1.84	

DTAL TAXES DUE

\$1.80

000705

Apply For Third Party Notification By: 12/15/2014

Freedom

Rte 98

Yorkshire/pioneer

CHECK BOX [] AND RETURN ENTIRE BILL FOR RECEIPT

2014 TOWN & COUNTY TAXES RECEIVER'S STUB

Pay By: 01/31/2014 0.00 1.80 1.80 02/28/2014 0.02 1.80 03/31/2014 0.04 1.80

Bank Code 1.82 1.84

Bill No.

TOTAL TAXES DUE \$1.80

044200 14.005-1-9.2

Laroche Germain J 11509 Rte 98 Freedom, NY 14065

Property Address:

Town of:

School:



* For Fiscal Year 01/01/2014 to 12/31/2014

* Warrant Date 12/11/2013

Bill No. Sequence No.

000706 627

Page No.

1 of 1

MAKE CHECKS PAYABLE TO:

Freedom Tax Collector 1188 Eagle Street POB 89 Sandusky, NY 14133

716-492-0961 ext 1

TO PAY IN PERSON 1188 Eagle St Mon 9:00AM-1PM

Wed 1-4PM (Jan only)

Thurs 1-4PM (Jan only) & 6-9PM

Fri 9:00AM-1PM Sat 9:00AM - Noon

Laroche Germain J Laroche Mary J

PO Box 65

Freedom, NY 14065-0065

SWIS S/B/L ADDRESS & LEGAL DESCRIPTION & CK DIGIT

14.005-1-10 044200 Address: 11509 Rte 98 Town of: Freedom

School: Yorkshire/pioneer

NYS Tax & Finance School District Code:

210 - 1 Family Res Roll Sect. 1 **Parcel Dimensions:** 56.60 X 190.00

Account No.

Bank Code

CNTY 19,991,024 **Estimated State Aid:**

81,400

100.00

TOWN 101,000

PROPERTY TAXPAYER'S BILL OF RIGHTS

The Total Assessed Value of this property is:

The Uniform Percentage of Value used to establish assessments in your municipality was: The assessor estimates the Full Market Value of this property as of July 1, 2012 was:

81,400 If you feel your assessment is too high, you have the right to seek a reduction in the future. For further information, please talk to your assessor or go to www.cattco.org/real_property. Please note that the period for filing complaints

on the above assessment has passed.

eligible for a Sr. Citizen exemption. You must apply by 3/1. For more information, call your assessor at 716/492-0961

Value Tax Purpose Full Value Estimate Value Exemption Exemption Tax Purpose Full Value Estimate

PROPERTY TAX Taxing Purpose		Total Tax Levy	% Change From <u>Prior Year</u>	Taxable Assessed Value or Units	Rates per \$1000 or per Unit	Tax Amount
County Tax - 2014	4	974,852	6.0	81,400.00	8.311893	676.59
Medicaid		572,071	-1.1	81,400.00	4.877657	397.04
Town Tax - 2014		470,669	0.5	81,400.00	4.008312	326.28
Arcade Fire	TOTAL	51,819	8.6	81,400.00	.610259	49.68
Light	TOTAL	2,500	0.0	81,400.00	.245637	19.99
If 65 or over, and	this is your prima	ry residence, you may be				

Property description(s): 38 06 03

PENALTY SCHEDULE	Penalty/Interest	<u>Amount</u>	<u> 1 otai Due</u>
Due By: 01/31/2014	0.00	1,469.58	1,469.58
02/28/2014	14.70	1,469.58	1,484.28
03/31/2014	29.39	1,469.58	1,498.97

TOTAL TAXES DUE

\$1,469.58

Apply For Third Party Notification By: 12/15/2014

CHECK BOX [] AND RETURN ENTIRE BILL FOR RECEIPT

Bill No. 000706 2014 TOWN & COUNTY TAXES 044200 RECEIVER'S STUB 14.005-1-10 Town of: Freedom Pay By: 01/31/2014 **Bank Code** 0.00 1,469.58 1,469.58 School: Yorkshire/pioneer 02/28/2014 14.70 1,469.58 1,484.28 11509 Rte 98 Property Address: TOTAL TAXES DUE 1,469.58 03/31/2014 29.39 1,498.97 \$1,469.58

Laroche Germain J Laroche Mary J PO Box 65 Freedom, NY 14065-0065



* For Fiscal Year 01/01/2014 to 12/31/2014

* Warrant Date 12/11/2013

Bill No. Sequence No.

000707

Page No. 1 of 1

628

MAKE CHECKS PAYABLE TO:

Freedom Tax Collector 1188 Eagle Street POB 89 Sandusky, NY 14133

716-492-0961 ext 1

TO PAY IN PERSON

1188 Eagle St Mon 9:00AM-1PM Wed 1-4PM (Jan only)

Thurs 1-4PM (Jan only) & 6-9PM

Fri 9:00AM-1PM Sat 9:00AM - Noon

Lauerman David Lauerman Kathleen 25 Woodward Ave Buffalo, NY 14214

SWIS S/B/L ADDRESS & LEGAL DESCRIPTION & CK DIGIT

6.004-1-34 044200

Address: Scotch/Blooming Hill Rd

Town of: Freedom

School: Yorkshire/pioneer

NYS Tax & Finance School District Code:

260 - Seasonal res Roll Sect. 1 Parcel Acreage: 1.07

Account No.

Bank Code

CNTY 19,991,024 **Estimated State Aid:** 59,000

100.00

TOWN 101,000

PROPERTY TAXPAYER'S BILL OF RIGHTS

The Total Assessed Value of this property is:

The Uniform Percentage of Value used to establish assessments in your municipality was: The assessor estimates the Full Market Value of this property as of July 1, 2012 was:

59,000 If you feel your assessment is too high, you have the right to seek a reduction in the future. For further information, please talk to your assessor or go to www.cattco.org/real_property. Please note that the period for filing complaints

on the above assessment has passed.

Value Tax Purpose Full Value Estimate Value Exemption Exemption Tax Purpose Full Value Estimate

PROPERTY TAXI	E <u>S</u>		% Change From	Taxable Assessed Value or Units	Rates per \$1000	
Taxing Purpose		Total Tax Levy	Prior Year		or per Unit	Tax Amount
County Tax - 2014		974,852	6.0	59,000.00	8.311893	490.40
Medicaid		572,071	-1.1	59,000.00	4.877657	287.78
Town Tax - 2014		470,669	0.5	59,000.00	4.008312	236.49
Arcade Fire	TOTAL	51,819	8.6	59,000.00	.610259	36.01
If 65 or over, and this is your primary residence, you may be						
eligible for a Sr. Citizen exemption. You must apply by 3/1.						

Property description(s): 07 06 03 Blooming Hill Sd Lot 3

For more information, call your assessor at 716/492-0961

PENALTY SCHEDULE	Penalty/Interest	Amount	Total Due
Due By: 01/31/2014	0.00	1,050.68	1,050.68
02/28/2014	10.51	1,050.68	1,061.19
03/31/2014	21.01	1,050.68	1,071.69

TOTAL TAXES DUE

\$1,050.68

Apply For Third Party Notification By: 12/15/2014

CHECK BOX [] AND RETURN ENTIRE BILL FOR RECEIPT

Bill No. 000707 2014 TOWN & COUNTY TAXES 044200 RECEIVER'S STUB 6.004-1-34 Town of: Freedom Pay By: 01/31/2014 **Bank Code** 0.00 1.050.68 1.050.68 School: Yorkshire/pioneer 02/28/2014 10.51 1,050.68 1,061.19 Property Address: Scotch/Blooming Hill Rd TOTAL TAXES DUE 03/31/2014 21.01 1,050.68 1,071.69 \$1,050.68

Lauerman David Lauerman Kathleen 25 Woodward Ave Buffalo, NY 14214



* For Fiscal Year 01/01/2014 to 12/31/2014

* Warrant Date 12/11/2013

Bill No. Sequence No.

000708 629

Page No.

1 of 1

MAKE CHECKS PAYABLE TO:

Freedom Tax Collector 1188 Eagle Street POB 89 Sandusky, NY 14133

716-492-0961 ext 1

TO PAY IN PERSON

1188 Eagle St Mon 9:00AM-1PM

Wed 1-4PM (Jan only)

Thurs 1-4PM (Jan only) & 6-9PM

Fri 9:00AM-1PM Sat 9:00AM - Noon

Lauerman Patrick D Staten Jane M 162 Depew Ave Buffalo, NY 14214

SWIS S/B/L ADDRESS & LEGAL DESCRIPTION & CK DIGIT

6.004-1-35 044200

Address: Scotch/Blooming Hill Rd

Town of: Freedom

School: Yorkshire/pioneer

NYS Tax & Finance School District Code:

314 - Rural vac<10 Roll Sect. 1 **Parcel Dimensions:** 150.00 X 300.00

Account No.

Estimated State Aid:

Bank Code

CNTY 19,991,024

TOWN 101,000

PROPERTY TAXPAYER'S BILL OF RIGHTS

The Total Assessed Value of this property is:

6,100 100.00

The Uniform Percentage of Value used to establish assessments in your municipality was:

The assessor estimates the Full Market Value of this property as of July 1, 2012 was:

6,100

If you feel your assessment is too high, you have the right to seek a reduction in the future. For further information, please talk to your assessor or go to www.cattco.org/real_property. Please note that the period for filing complaints

on the above assessment has passed.

For more information, call your assessor at 716/492-0961

Value Tax Purpose Full Value Estimate Value Exemption Exemption Tax Purpose Full Value Estimate

PROPERTY TAXI Taxing Purpose	<u>ES</u>	Total Tax Levy	% Change From <u>Prior Year</u>	Taxable Assessed Value or Units	Rates per \$1000 or per Unit	Tax Amount
County Tax - 2014		974,852	6.0	6,100.00	8.311893	50.70
Medicaid		572,071	-1.1	6,100.00	4.877657	29.75
Town Tax - 2014		470,669	0.5	6,100.00	4.008312	24.45
Arcade Fire	TOTAL	51,819	8.6	6,100.00	.610259	3.72
If 65 or over, and this is your primary residence, you may be						
eligible for a Sr. Citizen exemption. You must apply by 3/1.						

Property description(s): 07 06 03 Blooming Hill Sd Lot 2

PENALTY SCHEDULE	renaity/interest	Amount	Total Due
Due By: 01/31/2014	0.00	108.62	108.62
02/28/2014	1.09	108.62	109.71
03/31/2014	2.17	108.62	110.79

TOTAL TAXES DUE

\$108.62

\$108.62

Apply For Third Party Notification By: 12/15/2014

110.79

CHECK BOX [] AND RETURN ENTIRE BILL FOR RECEIPT

Bill No. 000708 2014 TOWN & COUNTY TAXES RECEIVER'S STUB 044200 6.004-1-35 Freedom Pay By: 01/31/2014 **Bank Code** 0.00 108.62 108.62 Yorkshire/pioneer 02/28/2014 1.09 108.62 109.71 Property Address: TOTAL TAXES DUE Scotch/Blooming Hill Rd 2.17

03/31/2014

Lauerman Patrick D Staten Jane M 162 Depew Ave Buffalo, NY 14214

Town of:

School:



108.62

* For Fiscal Year 01/01/2014 to 12/31/2014

* Warrant Date 12/11/2013

Bill No. Sequence No.

000710 630 1 of 1

Page No.

MAKE CHECKS PAYABLE TO:

Freedom Tax Collector 1188 Eagle Street POB 89 Sandusky, NY 14133

716-492-0961 ext 1

TO PAY IN PERSON

1188 Eagle St Mon 9:00AM-1PM

Wed 1-4PM (Jan only)

Thurs 1-4PM (Jan only) & 6-9PM

Fri 9:00AM-1PM Sat 9:00AM - Noon

Law Terry M Law Jaclyne L 1569 Green Rd Freedom, NY 14065 SWIS S/B/L ADDRESS & LEGAL DESCRIPTION & CK DIGIT

14.001-1-5.4 044200

Address: 1569 Green Rd Town of: Freedom

Yorkshire/pioneer School:

NYS Tax & Finance School District Code:

129,700

100.00

129,700

210 - 1 Family Res Roll Sect. 1 4.93

Parcel Acreage: Account No.

Bank Code

Estimated State Aid:

CNTY 19,991,024

TOWN 101,000

PROPERTY TAXPAYER'S BILL OF RIGHTS

The Total Assessed Value of this property is:

The Uniform Percentage of Value used to establish assessments in your municipality was:

The assessor estimates the Full Market Value of this property as of July 1, 2012 was:

If you feel your assessment is too high, you have the right to seek a reduction in the future. For further information, please talk to your assessor or go to www.cattco.org/real_property. Please note that the period for filing complaints

on the above assessment has passed.

For more information, call your assessor at 716/492-0961

Value Tax Purpose Full Value Estimate Value Exemption Exemption Tax Purpose Full Value Estimate

PROPERTY TAXI	ES		% Change From	Taxable Assessed Value or Units	Rates per \$1000	
Taxing Purpose		Total Tax Levy	Prior Year	Tunusci i zisesseu Vuitue or einius	or per Unit	Tax Amount
County Tax - 2014		974,852	6.0	129,700.00	8.311893	1,078.05
Medicaid		572,071	-1.1	129,700.00	4.877657	632.63
Town Tax - 2014		470,669	0.5	129,700.00	4.008312	519.88
Arcade Fire	TOTAL	51,819	8.6	129,700.00	.610259	79.15
If 65 or over, and this is your primary residence, you may be						
eligible for a Sr. Citizen exemption. You must apply by 3/1.						

Property description(s): 06 06 03

PENALTY SCHEDULE	Penalty/Interest	Amount	Total Due
Due By: 01/31/2014	0.00	2,309.71	2,309.71
02/28/2014	23.10	2,309.71	2,332.81
03/31/2014	46.19	2,309.71	2,355.90

TOTAL TAXES DUE

46.19

\$2,309.71

000710

\$2,309.71

Apply For Third Party Notification By: 12/15/2014

2,355.90

CHECK BOX [] AND RETURN ENTIRE BILL FOR RECEIPT

Bill No. 2014 TOWN & COUNTY TAXES 044200 14.001-1-5.4 RECEIVER'S STUB Town of: Freedom Pay By: 01/31/2014 **Bank Code** 0.00 2.309.71 2,309,71 School: Yorkshire/pioneer 02/28/2014 23.10 2,309.71 2,332.81 Property Address: 1569 Green Rd TOTAL TAXES DUE

03/31/2014

Law Terry M Law Jaclyne L 1569 Green Rd Freedom, NY 14065



2,309.71

* For Fiscal Year 01/01/2014 to 12/31/2014

* Warrant Date 12/11/2013

Bill No. Sequence No.

000711

Page No.

631 1 of 1

MAKE CHECKS PAYABLE TO:

Freedom Tax Collector 1188 Eagle Street POB 89 Sandusky, NY 14133

716-492-0961 ext 1

TO PAY IN PERSON

1188 Eagle St Mon 9:00AM-1PM Wed 1-4PM (Jan only)

Thurs 1-4PM (Jan only) & 6-9PM

Fri 9:00AM-1PM Sat 9:00AM - Noon

Law Terry M Law Jaclyne L 1569 Green Rd Freedom, NY 14065

SWIS S/B/L ADDRESS & LEGAL DESCRIPTION & CK DIGIT

14.001-1-5.6 044200 Address: Green Rd Town of: Freedom

Yorkshire/pioneer School:

NYS Tax & Finance School District Code:

314 - Rural vac<10 Roll Sect. 1

5.20

Parcel Acreage: 1000

Account No.

Bank Code

Estimated State Aid:

15,100

100.00

15,100

CNTY 19,991,024 TOWN 101,000

PROPERTY TAXPAYER'S BILL OF RIGHTS

The Total Assessed Value of this property is:

The Uniform Percentage of Value used to establish assessments in your municipality was:

The assessor estimates the Full Market Value of this property as of July 1, 2012 was:

If you feel your assessment is too high, you have the right to seek a reduction in the future. For further information, please talk to your assessor or go to www.cattco.org/real_property. Please note that the period for filing complaints

on the above assessment has passed.

Exemption	Value	Tax Purpose	Full Value Estimate	Exemption	<u>Value</u>	Tax Purpose	Full Value Estimate

PROPERTY TAX Taxing Purpose	<u>ES</u>	Total Tax Levy	% Change From <u>Prior Year</u>	Taxable Assessed Value or Units	Rates per \$1000 or per Unit	Tax Amount		
County Tax - 2014		974,852	6.0	15,100.00	8.311893	125.51		
Medicaid		572,071	-1.1	15,100.00	4.877657	73.65		
Town Tax - 2014		470,669	0.5	15,100.00	4.008312	60.53		
Arcade Fire	TOTAL	51,819	8.6	15,100.00	.610259	9.21		
If 65 or over, and th	If 65 or over, and this is your primary residence, you may be							
eligible for a Sr. Citizen exemption. You must apply by 3/1.								
For more information	on, call your ass	essor at 716/492-0961						

Property description(s): 06 06 03

PENALTY SCHEDULE	Penalty/Interest	Amount	Total Due
Due By: 01/31/2014	0.00	268.90	268.90
02/28/2014	2.69	268.90	271.59
03/31/2014	5.38	268.90	274.28

TOTAL TAXES DUE

\$268.90

Apply For Third Party Notification By: 12/15/2014

CHECK BOX [] AND RETURN ENTIRE BILL FOR RECEIPT

Bill No. 000711 2014 TOWN & COUNTY TAXES 044200 14.001-1-5.6 RECEIVER'S STUB Town of: Freedom Pay By: 01/31/2014 **Bank Code** 0.00 268.90 268.90 School: Yorkshire/pioneer 02/28/2014 2.69 268.90 271.59 Property Address: TOTAL TAXES DUE Green Rd 03/31/2014 268.90 274.28 5.38 \$268.90

Law Terry M Law Jaclyne L 1569 Green Rd Freedom, NY 14065



* For Fiscal Year 01/01/2014 to 12/31/2014

* Warrant Date 12/11/2013

Bill No. Sequence No.

000712 632 1 of 1

Page No.

MAKE CHECKS PAYABLE TO:

Freedom Tax Collector 1188 Eagle Street POB 89 Sandusky, NY 14133

716-492-0961 ext 1

TO PAY IN PERSON

Wed 1-4PM (Jan only)

Thurs 1-4PM (Jan only) & 6-9PM

1188 Eagle St Mon 9:00AM-1PM

Fri 9:00AM-1PM Sat 9:00AM - Noon

Lawrence Jack aka Donald Jac

Lawrence Lois P. PO Box 67

Yorkshire, NY 14173

SWIS S/B/L ADDRESS & LEGAL DESCRIPTION & CK DIGIT

14.001-2-14.1 044200

Address: 11405 Roberts Rd (Off Eagle St)

Town of: Freedom

School: Yorkshire/pioneer

NYS Tax & Finance School District Code:

240 - Rural res Roll Sect. 1

Parcel Acreage: 35.75

Account No. 0740

Bank Code

CNTY 19,991,024 **Estimated State Aid:**

145,300

100.00

TOWN 101,000

PROPERTY TAXPAYER'S BILL OF RIGHTS

The Total Assessed Value of this property is:

The Uniform Percentage of Value used to establish assessments in your municipality was:

The assessor estimates the Full Market Value of this property as of July 1, 2012 was:

145,300 If you feel your assessment is too high, you have the right to seek a reduction in the future. For further information, please talk to your assessor or go to www.cattco.org/real_property. Please note that the period for filing complaints

on the above assessment has passed.

For more information, call your assessor at 716/492-0961

Value Tax Purpose Full Value Estimate Value Exemption Exemption Tax Purpose Full Value Estimate Wvet C/t 12,000 COUNTY/TOWN 12,000

PROPERTY TAX Taxing Purpose	<u>ES</u>	Total Tax Levy	% Change From <u>Prior Year</u>	Taxable Assessed Value or Units	Rates per \$1000 or per Unit	Tax Amount		
County Tax - 2014		974,852	6.0	133,300.00	8.311893	1,107.98		
Medicaid		572,071	-1.1	133,300.00	4.877657	650.19		
Town Tax - 2014		470,669	0.5	133,300.00	4.008312	534.31		
Arcade Fire	TOTAL	51,819	8.6	145,300.00	.610259	88.67		
If 65 or over, and the	If 65 or over, and this is your primary residence, you may be							
eligible for a Sr. Ci	eligible for a Sr. Citizen exemption. You must apply by 3/1.							

Ff 1300.00 Property description(s): 38 06 03 PENALTY SCHEDULE Penalty/Interest Amount **Total Due** Due By: 01/31/2014 0.00 2.381.15 2.381.15 02/28/2014 2,381.15 2,404.96 23.81 03/31/2014 47.62 2,381.15 2,428.77

TOTAL TAXES DUE

\$2,381.15

Apply For Third Party Notification By: 12/15/2014

11405 Roberts Rd (Off Eagle St)

CHECK BOX [] AND RETURN ENTIRE BILL FOR RECEIPT

2014 TOWN & COUNTY TAXES

Pay By: 01/31/2014

02/28/2014

03/31/2014

RECEIVER'S STUB

0.00

23.81

47.62

2.381.15 2.381.15 2,381.15 2,404.96

2,428.77

Bill No. 000712 044200 14.001-2-14.1

Bank Code

TOTAL TAXES DUE

\$2,381.15

Lawrence Jack aka Donald Jac

Freedom

Yorkshire/pioneer

Lawrence Lois P. PO Box 67 Yorkshire, NY 14173

Property Address:

Town of:

School:



2,381.15

* For Fiscal Year 01/01/2014 to 12/31/2014

* Warrant Date 12/11/2013

Bill No. Sequence No.

000713 633

Page No. 1 of 1

MAKE CHECKS PAYABLE TO:

Freedom Tax Collector

Sandusky, NY 14133

716-492-0961 ext 1

1188 Eagle Street POB 89

TO PAY IN PERSON

1188 Eagle St Mon 9:00AM-1PM

Wed 1-4PM (Jan only)

Thurs 1-4PM (Jan only) & 6-9PM

Fri 9:00AM-1PM Sat 9:00AM - Noon

Lawrence Jack aka Donald Jac

Lawrence Lois P. PO Box 67

Yorkshire, NY 14173

SWIS S/B/L ADDRESS & LEGAL DESCRIPTION & CK DIGIT

044200 14.001-2-17 Address:

Eagle St Town of: Freedom

School: Yorkshire/pioneer

NYS Tax & Finance School District Code:

322 - Rural vac>10 Roll Sect. 1

Parcel Acreage:

57.07

Account No.

Bank Code

CNTY 19,991,024 **Estimated State Aid:** 51.500

100.00

51.500

TOWN 101,000

PROPERTY TAXPAYER'S BILL OF RIGHTS

The Total Assessed Value of this property is:

For more information, call your assessor at 716/492-0961

The Uniform Percentage of Value used to establish assessments in your municipality was: The assessor estimates the Full Market Value of this property as of July 1, 2012 was:

If you feel your assessment is too high, you have the right to seek a reduction in the future. For further information, please talk to your assessor or go to www.cattco.org/real_property. Please note that the period for filing complaints on the above assessment has passed.

Value Tax Purpose Full Value Estimate Value Exemption Exemption Tax Purpose Full Value Estimate

PROPERTY TAX	ES		% Change From	Taxable Assessed Value or Units	Rates per \$1000			
Taxing Purpose		Total Tax Levy	Prior Year	Tunusci i zisesseu Vuitue or einius	or per Unit	Tax Amount		
County Tax - 2014		974,852	6.0	51,500.00	8.311893	428.06		
Medicaid		572,071	-1.1	51,500.00	4.877657	251.20		
Town Tax - 2014		470,669	0.5	51,500.00	4.008312	206.43		
Arcade Fire	TOTAL	51,819	8.6	51,500.00	.610259	31.43		
If 65 or over, and th	If 65 or over, and this is your primary residence, you may be							
eligible for a Sr. Cit	izen exemption.	You must apply by 3/1.						

Property description(s): 38 06 03

renaity/interest	Amount	Total Due
0.00	917.12	917.12
9.17	917.12	926.29
18.34	917.12	935.46
	0.00 9.17	0.00 917.12 9.17 917.12

TOTAL TAXES DUE

\$917.12

Apply For Third Party Notification By: 12/15/2014

CHECK BOX [] AND RETURN ENTIRE BILL FOR RECEIPT

Bill No. 2014 TOWN & COUNTY TAXES 000713 044200 14.001-2-17 RECEIVER'S STUB Town of: Freedom 917.12 Bank Code Pay By: 01/31/2014 0.00 917.12 School: Yorkshire/pioneer 02/28/2014 9.17 917.12 926.29 Property Address: TOTAL TAXES DUE Eagle St 03/31/2014 18.34 917.12 935.46 \$917.12

Lawrence Jack aka Donald Jac Lawrence Lois P. PO Box 67 Yorkshire, NY 14173



* For Fiscal Year 01/01/2014 to 12/31/2014

* Warrant Date 12/11/2013

Bill No. Sequence No.

1.95

000716 634

Page No. 1 of 1

MAKE CHECKS PAYABLE TO:

Freedom Tax Collector 1188 Eagle Street POB 89 Sandusky, NY 14133

716-492-0961 ext 1

TO PAY IN PERSON

1188 Eagle St Mon 9:00AM-1PM

Wed 1-4PM (Jan only)

Thurs 1-4PM (Jan only) & 6-9PM

Fri 9:00AM-1PM Sat 9:00AM - Noon

Leandri Joan Woytak 441 Bray Rd Arcade, NY 14009

SWIS S/B/L ADDRESS & LEGAL DESCRIPTION & CK DIGIT

6.004-1-4.11 044200 Address: 441 Bray Rd Town of: Freedom

School: Yorkshire/pioneer

NYS Tax & Finance School District Code:

210 - 1 Family Res Roll Sect. 1

Parcel Acreage: Account No.

Bank Code

Estimated State Aid:

84,300

100.00

84,300

CNTY 19,991,024

TOWN 101,000

PROPERTY TAXPAYER'S BILL OF RIGHTS

The Total Assessed Value of this property is:

The Uniform Percentage of Value used to establish assessments in your municipality was: The assessor estimates the Full Market Value of this property as of July 1, 2012 was:

If you feel your assessment is too high, you have the right to seek a reduction in the future. For further information, please talk to your assessor or go to www.cattco.org/real_property. Please note that the period for filing complaints on the above assessment has passed.

Value Tax Purpose Full Value Estimate Value Exemption Exemption Tax Purpose Full Value Estimate

PROPERTY TAX Taxing Purpose	<u>ES</u>	Total Tax Levy	% Change From <u>Prior Year</u>	Taxable Assessed Value or Units	Rates per \$1000 or per Unit	Tax Amount		
County Tax - 2014		974,852	6.0	84,300.00	8.311893	700.69		
Medicaid		572,071	-1.1	84,300.00	4.877657	411.19		
Town Tax - 2014		470,669	0.5	84,300.00	4.008312	337.90		
Arcade Fire	TOTAL	51,819	8.6	84,300.00	.610259	51.44		
If 65 or over, and th	If 65 or over, and this is your primary residence, you may be							
eligible for a Sr. Citizen exemption. You must apply by 3/1.								
For more information	on, call your ass	essor at 716/492-0961						

Property description(s): 16 06 03

renaity/interest	Amount	Total Due
0.00	1,501.22	1,501.22
15.01	1,501.22	1,516.23
30.02	1,501.22	1,531.24
	0.00 15.01	0.00 1,501.22 15.01 1,501.22

TOTAL TAXES DUE

\$1,501.22

Apply For Third Party Notification By: 12/15/2014

CHECK BOX [] AND RETURN ENTIRE BILL FOR RECEIPT

Bill No. 000716 2014 TOWN & COUNTY TAXES 044200 6.004-1-4.11 RECEIVER'S STUB Freedom Town of: Pay By: 01/31/2014 **Bank Code** 0.00 1.501.22 1.501.22 School: Yorkshire/pioneer 02/28/2014 15.01 1,501.22 1,516.23 Property Address: TOTAL TAXES DUE 441 Bray Rd 03/31/2014 30.02 1,501.22 1,531.24 \$1,501.22

Leandri Joan Woytak 441 Bray Rd Arcade, NY 14009



* For Fiscal Year 01/01/2014 to 12/31/2014

* Warrant Date 12/11/2013

Bill No. Sequence No.

Page No.

000718

635 1 of 1

MAKE CHECKS PAYABLE TO: Freedom Tax Collector

716-492-0961 ext 1

Sandusky, NY 14133

1188 Eagle Street POB 89

TO PAY IN PERSON

1188 Eagle St Mon 9:00AM-1PM

Wed 1-4PM (Jan only)

Thurs 1-4PM (Jan only) & 6-9PM

Fri 9:00AM-1PM Sat 9:00AM - Noon

SWIS S/B/L ADDRESS & LEGAL DESCRIPTION & CK DIGIT 6.003-2-9.5 044200

Address: 11683 Rte 98 Town of: Freedom

School: Yorkshire/pioneer

NYS Tax & Finance School District Code:

25,500

100.00

25,500

270 - Mfg housing Roll Sect. 1 **Parcel Dimensions:** 100.00 X 200.00

Estimated State Aid:

Account No.

Bank Code

CNTY 19,991,024

TOWN 101,000

PROPERTY TAXPAYER'S BILL OF RIGHTS

Lefort Donald J

Lefort Deborah A 11776 Sparks Rd

Freedom, NY 14065

The Total Assessed Value of this property is:

The Uniform Percentage of Value used to establish assessments in your municipality was:

The assessor estimates the Full Market Value of this property as of July 1, 2012 was:

If you feel your assessment is too high, you have the right to seek a reduction in the future. For further information, please talk to your assessor or go to www.cattco.org/real_property. Please note that the period for filing complaints

on the above assessment has passed.

For more information, call your assessor at 716/492-0961

Exemption	<u>Value</u>	Tax Purpose	Full Value Estimate	Exemption	Value	Tax Purpose	Full Value Estimate
------------------	--------------	-------------	---------------------	------------------	-------	-------------	---------------------

PROPERTY TAX	ŒS		% Change From	Taxable Assessed Value or Units	Rates per \$1000			
Taxing Purpose		Total Tax Levy	Prior Year		or per Unit	Tax Amount		
County Tax - 2014	-	974,852	6.0	25,500.00	8.311893	211.95		
Medicaid		572,071	-1.1	25,500.00	4.877657	124.38		
Town Tax - 2014		470,669	0.5	25,500.00	4.008312	102.21		
Arcade Fire	TOTAL	51,819	8.6	25,500.00	.610259	15.56		
Light	TOTAL	2,500	0.0	25,500.00	.245637	6.26		
If 65 or over, and this is your primary residence, you may be								
eligible for a Sr. Ci	eligible for a Sr. Citizen exemption. You must apply by 3/1.							

Property description(s): 07 06 04

Penaity/Interest	Amount	<u> 1 otai Due</u>
0.00	460.36	460.36
4.60	460.36	464.96
9.21	460.36	469.57
	0.00 4.60	0.00 460.36 4.60 460.36

TOTAL TAXES DUE

\$460.36

Apply For Third Party Notification By: 12/15/2014

CHECK BOX [] AND RETURN ENTIRE BILL FOR RECEIPT

Bill No. 000718 2014 TOWN & COUNTY TAXES 044200 RECEIVER'S STUB 6.003-2-9.5 Town of: Freedom Pay By: 01/31/2014 **Bank Code** 0.00 460.36 460.36 School: Yorkshire/pioneer 02/28/2014 4.60 460.36 464.96 Property Address: 11683 Rte 98 TOTAL TAXES DUE 03/31/2014 9.21 460.36 469.57 \$460.36

Lefort Donald J Lefort Deborah A 11776 Sparks Rd Freedom, NY 14065



* For Fiscal Year 01/01/2014 to 12/31/2014

* Warrant Date 12/11/2013

Bill No. Sequence No.

000720 636

Page No.

1 of 1

MAKE CHECKS PAYABLE TO:

Freedom Tax Collector 1188 Eagle Street POB 89 Sandusky, NY 14133

716-492-0961 ext 1

TO PAY IN PERSON

1188 Eagle St Mon 9:00AM-1PM Wed 1-4PM (Jan only)

Thurs 1-4PM (Jan only) & 6-9PM

Fri 9:00AM-1PM Sat 9:00AM - Noon

Leidenfrost Gerald Leidenfrost Connie 1750 Clear Meadow Dr Freedom, NY 14065

PROPERTY TAXPAYER'S BILL OF RIGHTS

For more information, call your assessor at 716/492-0961

SWIS S/B/L ADDRESS & LEGAL DESCRIPTION & CK DIGIT

5.004-1-15.13 044200

Address: 1750 Clear Meadow Dr

Town of: Freedom

School: Yorkshire/pioneer

NYS Tax & Finance School District Code:

210 - 1 Family Res Roll Sect. 1

Parcel Acreage: 5.01

Account No.

Bank Code

Estimated State Aid:

CNTY 19,991,024 TOWN 101,000

The Total Assessed Value of this property is: 116,600 The Uniform Percentage of Value used to establish assessments in your municipality was: 100.00 The assessor estimates the Full Market Value of this property as of July 1, 2012 was: 116,600

If you feel your assessment is too high, you have the right to seek a reduction in the future. For further information, please talk to your assessor or go to www.cattco.org/real_property. Please note that the period for filing complaints on the above assessment has passed.

Value Tax Purpose Full Value Estimate Value Exemption Exemption Tax Purpose Full Value Estimate

PROPERTY TAX Taxing Purpose	<u>ES</u>	Total Tax Levy	% Change From <u>Prior Year</u>	Taxable Assessed Value or Units	Rates per \$1000 or per Unit	Tax Amount		
County Tax - 2014		974,852	6.0	116,600.00	8.311893	969.17		
Medicaid		572,071	-1.1	116,600.00	4.877657	568.73		
Town Tax - 2014		470,669	0.5	116,600.00	4.008312	467.37		
Arcade Fire	TOTAL	51,819	8.6	116,600.00	.610259	71.16		
If 65 or over, and th	If 65 or over, and this is your primary residence, you may be							
eligible for a Sr. Cit	eligible for a Sr. Citizen exemption. You must apply by 3/1.							

Property description(s): 15 06 04

LE <u>renaity/interest</u>	Amount	<u> 1 otai Due</u>
0.00	2,076.43	2,076.43
20.76	2,076.43	2,097.19
41.53	2,076.43	2,117.96
	0.00 20.76	20.76 2,076.43

TOTAL TAXES DUE

\$2,076.43

Apply For Third Party Notification By: 12/15/2014

CHECK BOX [] AND RETURN ENTIRE BILL FOR RECEIPT

Bill No. 2014 TOWN & COUNTY TAXES 000720 044200 5.004-1-15.13 RECEIVER'S STUB Town of: Freedom Pay By: 01/31/2014 **Bank Code** 0.00 2.076.43 2,076,43 School: Yorkshire/pioneer 02/28/2014 20.76 2,076.43 2,097.19 Property Address: TOTAL TAXES DUE 1750 Clear Meadow Dr 03/31/2014 41.53 2,076.43 2,117.96 \$2,076.43

Leidenfrost Gerald Leidenfrost Connie 1750 Clear Meadow Dr Freedom, NY 14065



* For Fiscal Year 01/01/2014 to 12/31/2014

* Warrant Date 12/11/2013

Bill No. Sequence No. Page No.

000721

1 of 1

637

MAKE CHECKS PAYABLE TO:

Freedom Tax Collector 1188 Eagle Street POB 89 Sandusky, NY 14133

716-492-0961 ext 1

TO PAY IN PERSON 1188 Eagle St Mon 9:00AM-1PM Wed 1-4PM (Jan only) Thurs 1-4PM (Jan only) & 6-9PM

Fri 9:00AM-1PM Sat 9:00AM - Noon

Leiffer Ronald C 164 Edison St

Lackawanna, NY 14218

SWIS S/B/L ADDRESS & LEGAL DESCRIPTION & CK DIGIT

14.004-1-18.13 044200

Address: East County Line Rd

Town of: Freedom Cuba-Rush Cent School:

NYS Tax & Finance School District Code:

20,500

100.00

20,500

322 - Rural vac>10 Roll Sect. 1

Parcel Acreage: 13.90 Account No. 1486

Bank Code

CNTY 19,991,024 **Estimated State Aid:**

TOWN 101,000

PROPERTY TAXPAYER'S BILL OF RIGHTS

The Total Assessed Value of this property is:

The Uniform Percentage of Value used to establish assessments in your municipality was: The assessor estimates the Full Market Value of this property as of July 1, 2012 was:

If you feel your assessment is too high, you have the right to seek a reduction in the future. For further information, please talk to your assessor or go to www.cattco.org/real_property. Please note that the period for filing complaints

on the above assessment has passed.

on the above assessment has passed.						
Exemption	Value Tax Purpo		Exemption	<u>Value</u>	Tax Purpose	Full Value Estimate

PROPERTY TAXES Taxing Purpose	Tota	ıl Tax Lev <u>y</u>	% Change From <u>Prior Year</u>	Taxable Assessed Value or Units	Rates per \$1000 or per Unit	Tax Amount
County Tax - 2014		974,852	6.0	20,500.00	8.311893	170.39
Medicaid		572,071	-1.1	20,500.00	4.877657	99.99
Town Tax - 2014		470,669	0.5	20,500.00	4.008312	82.17
Arcade Fire TO	OTAL	51,819	8.6	20,500.00	.610259	12.51
If 65 or over, and this is your primary residence, you may be						
eligible for a Sr. Citizen e	exemption. You m	ust apply by 3/1.				
For more information, call your assessor at 716/492-0961						

PENALTY SCHEDULE	Penalty/Interest	Amount	Total Due	TOTAL TAVECDUE
Due By: 01/31/2014	0.00	365.06	365.06	TOTAL TAXES DUE
02/28/2014	3.65	365.06	368.71	
03/31/2014	7.30	365.06	372.36	

\$365.06

Apply For Third Party Notification By: 12/15/2014

CHECK BOX [] AND RETURN ENTIRE BILL FOR RECEIPT

Bill No. 000721 2014 TOWN & COUNTY TAXES 044200 14.004-1-18.13 RECEIVER'S STUB Freedom Town of: Pay By: 01/31/2014 **Bank Code** 0.00 365.06 365.06 School: Cuba-Rush Cent 02/28/2014 3.65 365.06 368.71 Property Address: East County Line Rd TOTAL TAXES DUE 03/31/2014 7.30 365.06 372.36 \$365.06

Leiffer Ronald C 164 Edison St Lackawanna, NY 14218



* For Fiscal Year 01/01/2014 to 12/31/2014

* Warrant Date 12/11/2013

Bill No. Sequence No. Page No.

36.30

000722 638

1 of 1

MAKE CHECKS PAYABLE TO:

Freedom Tax Collector 1188 Eagle Street POB 89 Sandusky, NY 14133

716-492-0961 ext 1

TO PAY IN PERSON

1188 Eagle St Mon 9:00AM-1PM

Wed 1-4PM (Jan only)

Thurs 1-4PM (Jan only) & 6-9PM

Fri 9:00AM-1PM Sat 9:00AM - Noon

Leonard Dora A 3116 W Linco Rd Stevensville, MI 49127

SWIS S/B/L ADDRESS & LEGAL DESCRIPTION & CK DIGIT

23.001-1-4.2 044200

Address: Sandbank Rd & Cross Rd

Town of: Freedom

School: Yorkshire/pioneer

NYS Tax & Finance School District Code:

105 - Vac farmland Roll Sect. 1

Parcel Acreage:

Account No.

Bank Code

CNTY 19,991,024 **Estimated State Aid:** 37,000

100.00

37,000

TOWN 101,000

PROPERTY TAXPAYER'S BILL OF RIGHTS

The Total Assessed Value of this property is:

For more information, call your assessor at 716/492-0961

The Uniform Percentage of Value used to establish assessments in your municipality was:

The assessor estimates the Full Market Value of this property as of July 1, 2012 was:

If you feel your assessment is too high, you have the right to seek a reduction in the future. For further information, please talk to your assessor or go to www.cattco.org/real_property. Please note that the period for filing complaints on the above assessment has passed.

Value Tax Purpose Full Value Estimate Value Exemption Exemption Tax Purpose Full Value Estimate

PROPERTY TAXES Taxing Purpose	Total Tax Levy	% Change From <u>Prior Year</u>	Taxable Assessed Value or Units	Rates per \$1000 or per Unit	Tax Amount
County Tax - 2014	974,852	6.0	37,000.00	8.311893	307.54
Medicaid	572,071	-1.1	37,000.00	4.877657	180.47
Town Tax - 2014	470,669	0.5	37,000.00	4.008312	148.31
Famersville Fire TO	TAL 20,463	15.3	37,000.00	1.016363	37.61
If 65 or over, and this is yo	ur primary residence, you may be				
eligible for a Sr. Citizen ex	emption. You must apply by 3/1.				

Property description(s): 34 06 03

OLE renaity/interest	Amount	1 otai Due
0.00	673.93	673.93
6.74	673.93	680.67
13.48	673.93	687.41
	0.00 6.74	0.00 673.93 6.74 673.93

TOTAL TAXES DUE

\$673.93

Apply For Third Party Notification By: 12/15/2014

CHECK BOX [] AND RETURN ENTIRE BILL FOR RECEIPT

Bill No. 000722 2014 TOWN & COUNTY TAXES 044200 23.001-1-4.2 RECEIVER'S STUB Town of: Freedom **Bank Code** Pay By: 01/31/2014 0.00 673.93 673.93 School: Yorkshire/pioneer 02/28/2014 6.74 673.93 680.67 Property Address: Sandbank Rd & Cross Rd TOTAL TAXES DUE 03/31/2014 673.93 687.41 13.48 \$673.93

Leonard Dora A 3116 W Linco Rd Stevensville, MI 49127



* For Fiscal Year 01/01/2014 to 12/31/2014

* Warrant Date 12/11/2013

Bill No. Sequence No.

000724 639

Page No.

1 of 1

MAKE CHECKS PAYABLE TO:

Freedom Tax Collector 1188 Eagle Street POB 89 Sandusky, NY 14133

716-492-0961 ext 1

TO PAY IN PERSON 1188 Eagle St Mon 9:00AM-1PM

Wed 1-4PM (Jan only) Thurs 1-4PM (Jan only) & 6-9PM

Fri 9:00AM-1PM Sat 9:00AM - Noon

Lesinski Chester

Lesinski Joan 51 Janine Ct

Cheektowaga, NY 14227

SWIS S/B/L ADDRESS & LEGAL DESCRIPTION & CK DIGIT

6.003-4-4 044200 Address: 977 Bray Rd Town of: Freedom

School: Yorkshire/pioneer

NYS Tax & Finance School District Code:

25,100

100.00

25,100

270 - Mfg housing Roll Sect. 1

2.67

Parcel Acreage: Account No.

Bank Code

Estimated State Aid:

CNTY 19,991,024

TOWN 101,000

PROPERTY TAXPAYER'S BILL OF RIGHTS

The Total Assessed Value of this property is:

The Uniform Percentage of Value used to establish assessments in your municipality was: The assessor estimates the Full Market Value of this property as of July 1, 2012 was:

If you feel your assessment is too high, you have the right to seek a reduction in the future. For further information, please talk to your assessor or go to www.cattco.org/real_property. Please note that the period for filing complaints

on the above assessment has passed.

For more information, call your assessor at 716/492-0961

Value Tax Purpose Full Value Estimate Value Full Value Estimate Exemption Exemption Tax Purpose

PROPERTY TAX	ES		% Change From	Taxable Assessed Value or Units	Rates per \$1000	
Taxing Purpose		Total Tax Levy	Prior Year		or per Unit	Tax Amount
County Tax - 2014		974,852	6.0	25,100.00	8.311893	208.63
Medicaid		572,071	-1.1	25,100.00	4.877657	122.43
Town Tax - 2014		470,669	0.5	25,100.00	4.008312	100.61
Arcade Fire	TOTAL	51,819	8.6	25,100.00	.610259	15.32
If 65 or over, and th	is is your prima	ry residence, you may be				
eligible for a Sr. Citizen exemption. You must apply by 3/1.						

Property description(s): 32 06 03 Roger Abell Sub Div Lot 2

renaity/interest	Amount	Total Due
0.00	446.99	446.99
4.47	446.99	451.46
8.94	446.99	455.93
	0.00 4.47	0.00 446.99 4.47 446.99

TOTAL TAXES DUE

\$446,99

Apply For Third Party Notification By: 12/15/2014

CHECK BOX [] AND RETURN ENTIRE BILL FOR RECEIPT

Bill No. 2014 TOWN & COUNTY TAXES 000724 RECEIVER'S STUB 044200 6.003-4-4 Freedom Town of: Pay By: 01/31/2014 **Bank Code** 0.00 446.99 446.99 School: Yorkshire/pioneer 02/28/2014 4.47 446.99 451.46 TOTAL TAXES DUE Property Address: 977 Bray Rd 03/31/2014 8.94 446.99 455.93 \$446.99

Lesinski Chester Lesinski Joan 51 Janine Ct Cheektowaga, NY 14227



* For Fiscal Year 01/01/2014 to 12/31/2014

* Warrant Date 12/11/2013

Bill No. Sequence No.

000725 640

Page No. 1 of 1

MAKE CHECKS PAYABLE TO:

Freedom Tax Collector 1188 Eagle Street POB 89 Sandusky, NY 14133

716-492-0961 ext 1

TO PAY IN PERSON

1188 Eagle St Mon 9:00AM-1PM

Wed 1-4PM (Jan only)

Thurs 1-4PM (Jan only) & 6-9PM

Fri 9:00AM-1PM Sat 9:00AM - Noon

Lester Gerald R Lester Patricia 645 Freedom Rd Freedom, NY 14065 SWIS S/B/L ADDRESS & LEGAL DESCRIPTION & CK DIGIT

14.002-3-12.2 044200

Address: 645 Freedom Rd

Town of: Freedom

Yorkshire/pioneer School:

NYS Tax & Finance School District Code:

107,200

100.00

107,200

210 - 1 Family Res Roll Sect. 1 2.32

Parcel Acreage: Account No.

Bank Code

CNTY 19,991,024 **Estimated State Aid:**

TOWN 101,000

PROPERTY TAXPAYER'S BILL OF RIGHTS

The Total Assessed Value of this property is:

The Uniform Percentage of Value used to establish assessments in your municipality was: The assessor estimates the Full Market Value of this property as of July 1, 2012 was:

If you feel your assessment is too high, you have the right to seek a reduction in the future. For further information,

please talk to your assessor or go to www.cattco.org/real_property. Please note that the period for filing complaints on the above assessment has passed.

For more information, call your assessor at 716/492-0961

Value Tax Purpose Full Value Estimate Value Exemption Exemption Tax Purpose Full Value Estimate

PROPERTY TAX Taxing Purpose	<u>ES</u>	Total Tax Levy	% Change From <u>Prior Year</u>	Taxable Assessed Value or Units	Rates per \$1000 or per Unit	Tax Amount
County Tax - 2014		974,852	6.0	107,200.00	8.311893	891.03
Medicaid		572,071	-1.1	107,200.00	4.877657	522.88
Town Tax - 2014		470,669	0.5	107,200.00	4.008312	429.69
Arcade Fire	TOTAL	51,819	8.6	107,200.00	.610259	65.42
If 65 or over, and th	is is your prima	ry residence, you may be				
eligible for a Sr. Cit	izen exemption.	You must apply by 3/1.				

Property description(s): 21 06 03

PENALTY SCHEDULE	Penaity/Interest	Amount	<u> 1 otal Due</u>
Due By: 01/31/2014	0.00	1,909.02	1,909.02
02/28/2014	19.09	1,909.02	1,928.11
03/31/2014	38.18	1,909.02	1,947.20

TOTAL TAXES DUE

\$1,909.02

Apply For Third Party Notification By: 12/15/2014

CHECK BOX [] AND RETURN ENTIRE BILL FOR RECEIPT

Bill No. 2014 TOWN & COUNTY TAXES 000725 044200 14.002-3-12.2 RECEIVER'S STUB Town of: Freedom 1,909.02 Bank Code Pay By: 01/31/2014 0.00 1,909.02 School: Yorkshire/pioneer 02/28/2014 19.09 1,909.02 1,928.11 Property Address: TOTAL TAXES DUE 645 Freedom Rd 03/31/2014 38.18 1,909.02 1,947.20 \$1,909.02

Lester Gerald R Lester Patricia 645 Freedom Rd Freedom, NY 14065



* For Fiscal Year 01/01/2014 to 12/31/2014

* Warrant Date 12/11/2013

Bill No. Sequence No.

97.30

000726

Page No.

641

1 of 1

MAKE CHECKS PAYABLE TO:

Freedom Tax Collector 1188 Eagle Street POB 89 Sandusky, NY 14133

TO PAY IN PERSON

1188 Eagle St Mon 9:00AM-1PM Wed 1-4PM (Jan only)

Thurs 1-4PM (Jan only) & 6-9PM

Fri 9:00AM-1PM

716-492-0961 ext 1 Sat 9:00AM - Noon

Lewis Living Trust, Mary T

Sanio Paul H

10777 Maple Grove Rd Freedom, NY 14065

SWIS S/B/L ADDRESS & LEGAL DESCRIPTION & CK DIGIT

14.003-1-37.1 044200

Address: Maple Grove Rd

Town of: Freedom

School: Yorkshire/pioneer

NYS Tax & Finance School District Code:

322 - Rural vac>10 Roll Sect. 1

Parcel Acreage:

Account No. 0396

Bank Code

CNTY 19,991,024 **Estimated State Aid:**

71,700

100.00

71,700

TOWN 101,000

PROPERTY TAXPAYER'S BILL OF RIGHTS

The Total Assessed Value of this property is:

For more information, call your assessor at 716/492-0961

The Uniform Percentage of Value used to establish assessments in your municipality was:

The assessor estimates the Full Market Value of this property as of July 1, 2012 was:

If you feel your assessment is too high, you have the right to seek a reduction in the future. For further information, please talk to your assessor or go to www.cattco.org/real_property. Please note that the period for filing complaints on the above assessment has passed.

Value Tax Purpose Full Value Estimate Value Exemption Exemption Tax Purpose Full Value Estimate

PROPERTY TAX Taxing Purpose	ŒS.	Total Tax Levy	% Change From <u>Prior Year</u>	Taxable Assessed Value or Units	Rates per \$1000 or per Unit	Tax Amount
County Tax - 2014		974,852	6.0	71,700.00	8.311893	595.96
Medicaid		572,071	-1.1	71,700.00	4.877657	349.73
Town Tax - 2014		470,669	0.5	71,700.00	4.008312	287.40
Arcade Fire	TOTAL	51,819	8.6	71,700.00	.610259	43.76
If 65 or over, and the	his is your prima	ry residence, you may be				
eligible for a Sr. Ci	tizen exemption.	You must apply by 3/1.				

Property description(s): 04/36 06 04

Penaity/Interest	<u>Amount</u>	<u> 1 otai Due</u>
0.00	1,276.85	1,276.85
12.77	1,276.85	1,289.62
25.54	1,276.85	1,302.39
	0.00 12.77	0.00 1,276.85 12.77 1,276.85

TOTAL TAXES DUE

\$1,276.85

Apply For Third Party Notification By: 12/15/2014

CHECK BOX [] AND RETURN ENTIRE BILL FOR RECEIPT

Bill No. 2014 TOWN & COUNTY TAXES 000726 044200 14.003-1-37.1 RECEIVER'S STUB Town of: Freedom Pay By: 01/31/2014 **Bank Code** 0.00 1.276.85 1.276.85 School: Yorkshire/pioneer 02/28/2014 12.77 1,276.85 1,289.62 Property Address: Maple Grove Rd TOTAL TAXES DUE 03/31/2014 25.54 1,276.85 1,302.39 \$1,276.85

Lewis Living Trust, Mary T Sanio Paul H 10777 Maple Grove Rd Freedom, NY 14065



* For Fiscal Year 01/01/2014 to 12/31/2014

* Warrant Date 12/11/2013

Bill No. Sequence No.

000727

642

Page No. 1 of 1

MAKE CHECKS PAYABLE TO:

Freedom Tax Collector 1188 Eagle Street POB 89 Sandusky, NY 14133

716-492-0961 ext 1

TO PAY IN PERSON

1188 Eagle St Mon 9:00AM-1PM Wed 1-4PM (Jan only)

Thurs 1-4PM (Jan only) & 6-9PM

Fri 9:00AM-1PM Sat 9:00AM - Noon

Liddle John 492 Freedom Rd Freedom, NY 14065

SWIS S/B/L ADDRESS & LEGAL DESCRIPTION & CK DIGIT

14.002-1-7.2 044200

Address: 492 Freedom Rd

Town of: Freedom

School: Yorkshire/pioneer

NYS Tax & Finance School District Code:

210 - 1 Family Res Roll Sect. 1 **Parcel Dimensions:** 362.00 X 98.00

Account No.

Bank Code

Estimated State Aid:

CNTY 19,991,024

TOWN 101,000

PROPERTY TAXPAYER'S BILL OF RIGHTS

The Total Assessed Value of this property is:

The Uniform Percentage of Value used to establish assessments in your municipality was:

The assessor estimates the Full Market Value of this property as of July 1, 2012 was:

If you feel your assessment is too high, you have the right to seek a reduction in the future. For further information,

31,200

100.00

31,200

please talk to your assessor or go to www.cattco.org/real_property. Please note that the period for filing complaints on the above assessment has passed.

Value Tax Purpose Full Value Estimate Value Exemption Exemption Tax Purpose Full Value Estimate

PROPERTY TAX	<u>ES</u>		% Change From	Taxable Assessed Value or Units	Rates per \$1000	
Taxing Purpose		Total Tax Levy	Prior Year	Tunusci i zisesseu Vuitue or einius	or per Unit	Tax Amount
County Tax - 2014		974,852	6.0	31,200.00	8.311893	259.33
Medicaid		572,071	-1.1	31,200.00	4.877657	152.18
Town Tax - 2014		470,669	0.5	31,200.00	4.008312	125.06
Arcade Fire	TOTAL	51,819	8.6	31,200.00	.610259	19.04
If 65 or over, and th	is is your prima	ry residence, you may be				
eligible for a Sr. Cit	izen exemption	. You must apply by 3/1.				
For more information	on, call your ass	essor at 716/492-0961				

Property description(s): 13 06 03

renaity/interest	Amount	<u> 1 otai Due</u>
0.00	555.61	555.61
5.56	555.61	561.17
11.11	555.61	566.72
	0.00 5.56	0.00 555.61 5.56 555.61

TOTAL TAXES DUE

11.11

\$555.61

000727

\$555.61

044200 14.002-1-7.2

Apply For Third Party Notification By: 12/15/2014

566.72

CHECK BOX [] AND RETURN ENTIRE BILL FOR RECEIPT

Bill No. 2014 TOWN & COUNTY TAXES RECEIVER'S STUB Town of: Freedom Pay By: 01/31/2014 **Bank Code** 0.00 555.61 555.61 School: Yorkshire/pioneer 02/28/2014 5.56 555.61 561.17 Property Address: TOTAL TAXES DUE 492 Freedom Rd

03/31/2014

Liddle John 492 Freedom Rd Freedom, NY 14065

555.61

* For Fiscal Year 01/01/2014 to 12/31/2014

* Warrant Date 12/11/2013

Bill No. Sequence No.

000728 643

Page No. 1 of 1

MAKE CHECKS PAYABLE TO:

Freedom Tax Collector 1188 Eagle Street POB 89 Sandusky, NY 14133

716-492-0961 ext 1

TO PAY IN PERSON

1188 Eagle St Mon 9:00AM-1PM Wed 1-4PM (Jan only)

Thurs 1-4PM (Jan only) & 6-9PM

Fri 9:00AM-1PM Sat 9:00AM - Noon

Lillenstein Mark A Lillenstein Heinke P PO Box 399 Delevan, NY 14042

SWIS S/B/L ADDRESS & LEGAL DESCRIPTION & CK DIGIT

13.004-1-17.4 044200

Address: 10561 Marble Springs Rd

Town of: Freedom

School: Yorkshire/pioneer

NYS Tax & Finance School District Code:

98,900

100.00

98,900

210 - 1 Family Res Roll Sect. 1 6.60

Parcel Acreage:

Account No.

Bank Code

Estimated State Aid:

CNTY 19,991,024

TOWN 101,000

PROPERTY TAXPAYER'S BILL OF RIGHTS

The Total Assessed Value of this property is:

For more information, call your assessor at 716/492-0961

The Uniform Percentage of Value used to establish assessments in your municipality was: The assessor estimates the Full Market Value of this property as of July 1, 2012 was:

If you feel your assessment is too high, you have the right to seek a reduction in the future. For further information, please talk to your assessor or go to www.cattco.org/real_property. Please note that the period for filing complaints on the above assessment has passed.

Value Tax Purpose Full Value Estimate Value Exemption Exemption Tax Purpose Full Value Estimate

PROPERTY TAXE Taxing Purpose	E <u>S</u>	Total Tax Levy	% Change From <u>Prior Year</u>	Taxable Assessed Value or Units	Rates per \$1000 or per Unit	Tax Amount
County Tax - 2014		974,852	6.0	98,900.00	8.311893	822.05
Medicaid		572,071	-1.1	98,900.00	4.877657	482.40
Town Tax - 2014		470,669	0.5	98,900.00	4.008312	396.42
Delevan Fire	TOTAL	9,000	0.0	98,900.00	.386094	38.18
If 65 or over, and thi	is is your prima	ry residence, you may be				
eligible for a Sr. Citi	zen exemption.	You must apply by 3/1.				

Property description(s): 27 06 04

Penalty/Interest	<u>Amount</u>	Total Due
0.00	1,739.05	1,739.05
17.39	1,739.05	1,756.44
34.78	1,739.05	1,773.83
	0.00 17.39	0.00 1,739.05 17.39 1,739.05

TOTAL TAXES DUE

\$1,739.05

Apply For Third Party Notification By: 12/15/2014

CHECK BOX [] AND RETURN ENTIRE BILL FOR RECEIPT

Bill No. 2014 TOWN & COUNTY TAXES 000728 044200 13.004-1-17.4 RECEIVER'S STUB Freedom Town of: Pay By: 01/31/2014 **Bank Code** 0.00 1,739.05 1.739.05 School: Yorkshire/pioneer 02/28/2014 17.39 1,739.05 1,756.44 Property Address: TOTAL TAXES DUE 10561 Marble Springs Rd 03/31/2014 34.78 1.739.05 1,773.83 \$1,739.05

Lillenstein Mark A Lillenstein Heinke P PO Box 399 Delevan, NY 14042



* For Fiscal Year 01/01/2014 to 12/31/2014

* Warrant Date 12/11/2013

Bill No. Sequence No.

000729 644

Page No. 1 of 1

MAKE CHECKS PAYABLE TO:

Freedom Tax Collector 1188 Eagle Street POB 89 Sandusky, NY 14133

716-492-0961 ext 1

TO PAY IN PERSON

1188 Eagle St Mon 9:00AM-1PM Wed 1-4PM (Jan only)

Thurs 1-4PM (Jan only) & 6-9PM

Fri 9:00AM-1PM Sat 9:00AM - Noon

Limburg Scott L Limburg Sue A

43 Sadie Lane

PROPERTY TAXPAYER'S BILL OF RIGHTS

Hendersonville, NC 28792

SWIS S/B/L ADDRESS & LEGAL DESCRIPTION & CK DIGIT

044200 14.004-1-14.1

Address: 10843 East County Line Rd

Town of: Freedom

Yorkshire/pioneer School:

NYS Tax & Finance School District Code:

270 - Mfg housing Roll Sect. 1

Parcel Acreage: Account No.

Bank Code

CNTY 19,991,024 **Estimated State Aid:**

TOWN 101,000 24,500

5.30

The Total Assessed Value of this property is: The Uniform Percentage of Value used to establish assessments in your municipality was: 100.00 The assessor estimates the Full Market Value of this property as of July 1, 2012 was: 24,500

If you feel your assessment is too high, you have the right to seek a reduction in the future. For further information, please talk to your assessor or go to www.cattco.org/real_property. Please note that the period for filing complaints

on the above assessment has passed. Exemption Value Tax Purpose

For more information, call your assessor at 716/492-0961

Exemption	Value Tax Purpose Full Value Estimate		Full Value Estimate	<u>Exemption</u>		Tax Purpose	Full Value Estimate

PROPERTY TAX	<u>ES</u>		% Change From	Taxable Assessed Value or Units	Rates per \$1000	
Taxing Purpose		Total Tax Levy	Prior Year		or per Unit	Tax Amount
County Tax - 2014		974,852	6.0	24,500.00	8.311893	203.64
Medicaid		572,071	-1.1	24,500.00	4.877657	119.50
Town Tax - 2014		470,669	0.5	24,500.00	4.008312	98.20
Arcade Fire	TOTAL	51,819	8.6	24,500.00	.610259	14.95
If 65 or over, and th	nis is your prima	ry residence, you may be				
eligible for a Sr. Ci	tizen exemption.	You must apply by 3/1.				

Property description(s): 04 06 03

PENALTY SCHEDULE	Penalty/Interest	<u>Amount</u>	Total Due	TOTAL TAYED DIE
Due By: 01/31/2014	0.00	436.29	436.29	TOTAL TAXES DUE
02/28/2014	4.36	436.29	440.65	
03/31/2014	8.73	436.29	445.02	

\$436.29

Apply For Third Party Notification By: 12/15/2014

CHECK BOX [] AND RETURN ENTIRE BILL FOR RECEIPT

		2014 TOWN & (COUNTY TA	XES		Bill No. 0	00729
Town of:	Freedom	RECEIVER'S	STUB			044200 14.004	-1-14.1
School:	Yorkshire/pioneer	Pay By: 01/31/2014	0.00	436.29	436.29	Bank Code	
Property Address:	10843 East County Line Rd	02/28/2014	4.36	436.29	440.65	TOTAL TAXE	S DUE
	Ž	03/31/2014	8.73	436.29	445.02	\$	8436.29

Limburg Scott L Limburg Sue A 43 Sadie Lane Hendersonville, NC 28792



* For Fiscal Year 01/01/2014 to 12/31/2014

* Warrant Date 12/11/2013

Bill No. Sequence No.

000730

646

Page No. 1 of 1

MAKE CHECKS PAYABLE TO:

Freedom Tax Collector 1188 Eagle Street POB 89 Sandusky, NY 14133

716-492-0961 ext 1

TO PAY IN PERSON

1188 Eagle St Mon 9:00AM-1PM Wed 1-4PM (Jan only)

Thurs 1-4PM (Jan only) & 6-9PM

Fri 9:00AM-1PM Sat 9:00AM - Noon

Lindberg Patricia 11478 Rte 98 Sandusky, NY 14133

SWIS S/B/L ADDRESS & LEGAL DESCRIPTION & CK DIGIT

14.005-1-31.1 044200 Address: 11478 Rte 98 Town of: Freedom

School: Yorkshire/pioneer

NYS Tax & Finance School District Code: 210 - 1 Family Res Roll Sect. 1

Parcel Acreage: 3.64

137,300

Account No.

Bank Code

Estimated State Aid:

CNTY 19,991,024

TOWN 101,000

PROPERTY TAXPAYER'S BILL OF RIGHTS

The Total Assessed Value of this property is:

For more information, call your assessor at 716/492-0961

The Uniform Percentage of Value used to establish assessments in your municipality was:

100.00 The assessor estimates the Full Market Value of this property as of July 1, 2012 was: 137,300 If you feel your assessment is too high, you have the right to seek a reduction in the future. For further information,

please talk to your assessor or go to www.cattco.org/real_property. Please note that the period for filing complaints on the above assessment has passed.

Exemption	<u>Value</u> <u>Tax Purpose</u>	Full Value Estimate	<u>Exemption</u>	<u>Value</u>	Tax Purpose	Full Value Estimate
Cvet C/t	20,000 COUNTY/TOW	N 20,000				

PROPERTY TAX	KES		% Change From	Taxable Assessed Value or Units	Rates per \$1000	
Taxing Purpose		Total Tax Levy	Prior Year	Tunusci i zisesseu Vuitue or einius	or per Unit	Tax Amount
County Tax - 2014	ļ	974,852	6.0	117,300.00	8.311893	974.99
Medicaid		572,071	-1.1	117,300.00	4.877657	572.15
Town Tax - 2014		470,669	0.5	117,300.00	4.008312	470.18
Arcade Fire	TOTAL	51,819	8.6	137,300.00	.610259	83.79
Light	TOTAL	2,500	0.0	137,300.00	.245637	33.73
If 65 or over, and t	his is your prima	ry residence, you may be				
eligible for a Sr. C	itizen exemption.	You must apply by 3/1.				

Property description(s): 38 06 03

PENALTY SCHEDULE	Penalty/Interest	Amount	Total Due	TOTAL TAVECDIE
Due By: 01/31/2014	0.00	2,134.84	2,134.84	TOTAL TAXES DUE
02/28/2014	21.35	2,134.84	2,156.19	
03/31/2014	42.70	2,134.84	2,177.54	

\$2,134.84

Apply For Third Party Notification By: 12/15/2014

CHECK BOX [] AND RETURN ENTIRE BILL FOR RECEIPT

Bill No. 000730 2014 TOWN & COUNTY TAXES 044200 14.005-1-31.1 RECEIVER'S STUB Town of: Freedom Pay By: 01/31/2014 **Bank Code** 0.00 2.134.84 2.134.84 School: Yorkshire/pioneer 02/28/2014 21.35 2,134.84 2,156.19 Property Address: 11478 Rte 98 TOTAL TAXES DUE 03/31/2014 42.70 2,134.84 2,177.54 \$2,134.84

Lindberg Patricia 11478 Rte 98 Sandusky, NY 14133



* For Fiscal Year 01/01/2014 to 12/31/2014

* Warrant Date 12/11/2013

Bill No. Sequence No.

000732

Page No. 1 of 1

647

MAKE CHECKS PAYABLE TO:

Freedom Tax Collector 1188 Eagle Street POB 89 Sandusky, NY 14133

716-492-0961 ext 1

TO PAY IN PERSON

1188 Eagle St Mon 9:00AM-1PM Wed 1-4PM (Jan only)

Thurs 1-4PM (Jan only) & 6-9PM

Fri 9:00AM-1PM Sat 9:00AM - Noon

Lipzin Marvin 2434 Bloomfield Rd Sabastopol, CA 95472

SWIS S/B/L ADDRESS & LEGAL DESCRIPTION & CK DIGIT

6.004-1-17 044200

Address: Scotch/Blooming Hill Rd

Town of: Freedom

School: Yorkshire/pioneer

NYS Tax & Finance School District Code:

6,000

6,000

100.00

314 - Rural vac<10 Roll Sect. 1

Parcel Acreage: Account No.

1.00

Estimated State Aid:

Bank Code

CNTY 19,991,024

TOWN 101,000

PROPERTY TAXPAYER'S BILL OF RIGHTS

The Total Assessed Value of this property is:

The Uniform Percentage of Value used to establish assessments in your municipality was:

The assessor estimates the Full Market Value of this property as of July 1, 2012 was:

If you feel your assessment is too high, you have the right to seek a reduction in the future. For further information, please talk to your assessor or go to www.cattco.org/real_property. Please note that the period for filing complaints

on the above assessment has passed.

For more information, call your assessor at 716/492-0961

Value Tax Purpose Full Value Estimate Value Exemption Exemption Tax Purpose Full Value Estimate

PROPERTY TAX Taxing Purpose	<u>ES</u>	Total Tax Levy	% Change From <u>Prior Year</u>	Taxable Assessed Value or Units	Rates per \$1000 or per Unit	Tax Amount
County Tax - 2014		974,852	6.0	6,000.00	8.311893	49.87
Medicaid		572,071	-1.1	6,000.00	4.877657	29.27
Town Tax - 2014		470,669	0.5	6,000.00	4.008312	24.05
Arcade Fire	TOTAL	51,819	8.6	6,000.00	.610259	3.66
If 65 or over, and the	his is your prima	ry residence, you may be				
eligible for a Sr. Ci	tizen exemption.	You must apply by 3/1.				

Property description(s): 07 06 03 Blooming Hill Sd Lot-12

PENALTY SCHEDULE	Penalty/Interest	Amount	Total Due
Due By: 01/31/2014	0.00	106.85	106.85
02/28/2014	1.07	106.85	107.92
03/31/2014	2.14	106.85	108.99

TOTAL TAXES DUE

\$106.85

000732

6.004-1-17

Apply For Third Party Notification By: 12/15/2014

Scotch/Blooming Hill Rd

CHECK BOX [] AND RETURN ENTIRE BILL FOR RECEIPT

2014 TOWN & COUNTY TAXES RECEIVER'S STUB Freedom Town of: Pay By: 01/31/2014 0.00 106.85 School: Yorkshire/pioneer

Bank Code 106.85 02/28/2014 1.07 106.85 107.92 03/31/2014 106.85 108.99

2.14

TOTAL TAXES DUE \$106.85

Bill No.

044200

Lipzin Marvin 2434 Bloomfield Rd Sabastopol, CA 95472

Property Address:



* For Fiscal Year 01/01/2014 to 12/31/2014

* Warrant Date 12/11/2013

Bill No. Sequence No.

000733 648

Page No. 1 of 1

MAKE CHECKS PAYABLE TO:

TO PAY IN PERSON

Freedom Tax Collector 1188 Eagle Street POB 89 Sandusky, NY 14133

716-492-0961 ext 1

1188 Eagle St Mon 9:00AM-1PM Wed 1-4PM (Jan only)

Thurs 1-4PM (Jan only) & 6-9PM

Fri 9:00AM-1PM Sat 9:00AM - Noon

Little Jonathan S Little Barbara 37 Diller Dr

Orchard Park, NY 14127

SWIS S/B/L ADDRESS & LEGAL DESCRIPTION & CK DIGIT

14.002-1-3.2 044200 Address: North Rd Town of: Freedom

Yorkshire/pioneer School:

NYS Tax & Finance School District Code:

32,100

100.00

32,100

322 - Rural vac>10 Roll Sect. 1 24.75

Parcel Acreage: Account No.

Bank Code

Estimated State Aid:

CNTY 19,991,024

TOWN 101,000

PROPERTY TAXPAYER'S BILL OF RIGHTS

The Total Assessed Value of this property is:

The Uniform Percentage of Value used to establish assessments in your municipality was: The assessor estimates the Full Market Value of this property as of July 1, 2012 was:

If you feel your assessment is too high, you have the right to seek a reduction in the future. For further information, please talk to your assessor or go to www.cattco.org/real_property. Please note that the period for filing complaints

on the above assessment has passed.

For more information, call your assessor at 716/492-0961

Value Tax Purpose Full Value Estimate Value Exemption Exemption Tax Purpose Full Value Estimate

PROPERTY TAX Taxing Purpose	<u>ES</u>	Total Tax Levy	% Change From <u>Prior Year</u>	Taxable Assessed Value or Units	Rates per \$1000 or per Unit	Tax Amount
County Tax - 2014		974,852	6.0	32,100.00	8.311893	266.81
Medicaid		572,071	-1.1	32,100.00	4.877657	156.57
Town Tax - 2014		470,669	0.5	32,100.00	4.008312	128.67
Arcade Fire	TOTAL	51,819	8.6	32,100.00	.610259	19.59
If 65 or over, and this is your primary residence, you may be						
eligible for a Sr. Citizen exemption. You must apply by 3/1.						

Property description(s): 14 06 03

PENALTY SCHEDULE	renaity/interest	Amount	1 otal Due
Due By: 01/31/2014	0.00	571.64	571.64
02/28/2014	5.72	571.64	577.36
03/31/2014	11.43	571.64	583.07

TOTAL TAXES DUE

\$571.64

Apply For Third Party Notification By: 12/15/2014

CHECK BOX [] AND RETURN ENTIRE BILL FOR RECEIPT

Bill No. 2014 TOWN & COUNTY TAXES 000733 044200 14.002-1-3.2 RECEIVER'S STUB Town of: Freedom Pay By: 01/31/2014 **Bank Code** 0.00 571.64 571.64 School: Yorkshire/pioneer 02/28/2014 5.72 571.64 577.36 Property Address: TOTAL TAXES DUE North Rd 03/31/2014 11.43 571.64 583.07 \$571.64

Little Jonathan S Little Barbara 37 Diller Dr Orchard Park, NY 14127



* For Fiscal Year 01/01/2014 to 12/31/2014

* Warrant Date 12/11/2013

Bill No. Sequence No.

000734

Page No.

649 1 of 1

MAKE CHECKS PAYABLE TO:

Freedom Tax Collector 1188 Eagle Street POB 89 Sandusky, NY 14133

716-492-0961 ext 1

TO PAY IN PERSON

1188 Eagle St Mon 9:00AM-1PM Wed 1-4PM (Jan only)

Thurs 1-4PM (Jan only) & 6-9PM

Fri 9:00AM-1PM Sat 9:00AM - Noon

Loder William C 11629 North Rd Freedom, NY 14065

SWIS S/B/L ADDRESS & LEGAL DESCRIPTION & CK DIGIT

6.004-1-44.6 044200 Address: 11629 North Rd Town of: Freedom

School: Yorkshire/pioneer

NYS Tax & Finance School District Code:

209,000

100.00

240 - Rural res Roll Sect. 1

Parcel Acreage: 102.40

Account No. 1484

Bank Code

Estimated State Aid:

CNTY 19,991,024

TOWN 101,000

PROPERTY TAXPAYER'S BILL OF RIGHTS

The Total Assessed Value of this property is:

The Uniform Percentage of Value used to establish assessments in your municipality was:

The assessor estimates the Full Market Value of this property as of July 1, 2012 was: 209,000 If you feel your assessment is too high, you have the right to seek a reduction in the future. For further information, please talk to your assessor or go to www.cattco.org/real_property. Please note that the period for filing complaints

on the above assessment has passed.

For more information, call your assessor at 716/492-0961

Value Tax Purpose Full Value Estimate Value Exemption Exemption Tax Purpose Full Value Estimate

PROPERTY TAX Taxing Purpose	<u>ES</u>	Total Tax Levy	% Change From <u>Prior Year</u>	Taxable Assessed Value or Units	Rates per \$1000 or per Unit	Tax Amount
County Tax - 2014		974,852	6.0	209,000.00	8.311893	1,737.19
Medicaid		572,071	-1.1	209,000.00	4.877657	1,019.43
Town Tax - 2014		470,669	0.5	209,000.00	4.008312	837.74
Arcade Fire	TOTAL	51,819	8.6	209,000.00	.610259	127.54
If 65 or over, and this is your primary residence, you may be						
eligible for a Sr. Ci	tizen exemption.	You must apply by 3/1.				

PENALTY SCHEDULE	Penalty/Interest	Amount	Total Due	TOTAL TAVES DUE	¢2 721 00
Due By: 01/31/2014	0.00	3,721.90	3,721.90	TOTAL TAXES DUE	\$3,721.90
02/28/2014	37.22	3,721.90	3,759.12		
03/31/2014	74.44	3 721 00	3 706 34		

Apply For Third Party Notification By: 12/15/2014

CHECK BOX [] AND RETURN ENTIRE BILL FOR RECEIPT

Bill No. 000734 2014 TOWN & COUNTY TAXES 044200 6.004-1-44.6 RECEIVER'S STUB Town of: Freedom **Bank Code** Pay By: 01/31/2014 0.00 3,721.90 3,721.90 School: Yorkshire/pioneer 02/28/2014 37.22 3,721.90 3,759.12 Property Address: 11629 North Rd TOTAL TAXES DUE 03/31/2014 74.44 3,796.34 3,721.90 \$3,721.90

Loder William C 11629 North Rd Freedom, NY 14065



* For Fiscal Year 01/01/2014 to 12/31/2014

* Warrant Date 12/11/2013

Bill No. Sequence No.

000735

Page No.

650 1 of 1

MAKE CHECKS PAYABLE TO:

Freedom Tax Collector 1188 Eagle Street POB 89 Sandusky, NY 14133

716-492-0961 ext 1

Wed 1-4PM (Jan only) Thurs 1-4PM (Jan only) & 6-9PM Fri 9:00AM-1PM

Sat 9:00AM - Noon

Loncki John M 2180 Cheeseman Hill Rd Delevan, NY 14042

SWIS S/B/L ADDRESS & LEGAL DESCRIPTION & CK DIGIT

22.002-2-2.3 044200

Address: 2180 Cheeseman Hill Rd

Town of: Freedom

Yorkshire/pioneer School:

NYS Tax & Finance School District Code:

210 - 1 Family Res Roll Sect. 1 **Parcel Dimensions:**

260.89 X 183.96

Account No.

Estimated State Aid:

Bank Code

CNTY 19,991,024

TOWN 101,000

PROPERTY TAXPAYER'S BILL OF RIGHTS

The Total Assessed Value of this property is:

For more information, call your assessor at 716/492-0961

74,300 The Uniform Percentage of Value used to establish assessments in your municipality was: 100.00 The assessor estimates the Full Market Value of this property as of July 1, 2012 was: 74,300

TO PAY IN PERSON

1188 Eagle St Mon 9:00AM-1PM

If you feel your assessment is too high, you have the right to seek a reduction in the future. For further information, please talk to your assessor or go to www.cattco.org/real_property. Please note that the period for filing complaints on the above assessment has passed.

Value Tax Purpose Full Value Estimate Value Exemption Exemption Tax Purpose Full Value Estimate

PROPERTY TAXES		% Change From	Taxable Assessed Value or Units	Rates per \$1000		
Taxing Purpose	Total Tax Levy	Prior Year		or per Unit	Tax Amount	
County Tax - 2014	974,852	6.0	74,300.00	8.311893	617.57	
Medicaid	572,071	-1.1	74,300.00	4.877657	362.41	
Town Tax - 2014	470,669	0.5	74,300.00	4.008312	297.82	
Delevan Fire TOTAL	9,000	0.0	74,300.00	.386094	28.69	
If 65 or over, and this is your primary residence, you may be						
eligible for a Sr. Citizen exemption. You must apply by 3/1.						

Property description(s): 18 06 04

Penalty/Interest	<u>Amount</u>	Total Due
0.00	1,306.49	1,306.49
13.06	1,306.49	1,319.55
26.13	1,306.49	1,332.62
	0.00 13.06	0.00 1,306.49 13.06 1,306.49

TOTAL TAXES DUE

26.13

\$1,306.49

000735

\$1,306.49

Apply For Third Party Notification By: 12/15/2014

1,332.62

CHECK BOX [] AND RETURN ENTIRE BILL FOR RECEIPT

Bill No. 2014 TOWN & COUNTY TAXES 044200 22.002-2-2.3 RECEIVER'S STUB Freedom Town of: Pay By: 01/31/2014 **Bank Code** 0.00 1.306.49 1,306,49 School: Yorkshire/pioneer 02/28/2014 13.06 1,306.49 1,319.55 Property Address: 2180 Cheeseman Hill Rd TOTAL TAXES DUE

03/31/2014

Loncki John M 2180 Cheeseman Hill Rd Delevan, NY 14042



1,306.49

* For Fiscal Year 01/01/2014 to 12/31/2014

* Warrant Date 12/11/2013

Bill No. Sequence No. Page No.

000736 651 1 of 1

MAKE CHECKS PAYABLE TO:

Freedom Tax Collector 1188 Eagle Street POB 89 Sandusky, NY 14133

716-492-0961 ext 1

Long Joseph D 7 North Shore Dr Alden, NY 14004

TO PAY IN PERSON

1188 Eagle St Mon 9:00AM-1PM

Wed 1-4PM (Jan only)

Thurs 1-4PM (Jan only) & 6-9PM

Fri 9:00AM-1PM Sat 9:00AM - Noon

Yorkshire/pioneer School:

6.004-1-37.6

Scotch Rd

Freedom

NYS Tax & Finance School District Code:

312 - Vac w/imprv Roll Sect. 1

Parcel Dimensions: 530.90 X 0.00

34,200

SWIS S/B/L ADDRESS & LEGAL DESCRIPTION & CK DIGIT

Account No.

Bank Code

044200

Address:

Town of:

Estimated State Aid:

CNTY 19,991,024

TOWN 101,000

PROPERTY TAXPAYER'S BILL OF RIGHTS

The Total Assessed Value of this property is:

The Uniform Percentage of Value used to establish assessments in your municipality was: The assessor estimates the Full Market Value of this property as of July 1, 2012 was:

100.00 34,200

If you feel your assessment is too high, you have the right to seek a reduction in the future. For further information, please talk to your assessor or go to www.cattco.org/real_property. Please note that the period for filing complaints

on the above assessment has passed.

For more information, call your assessor at 716/492-0961

Value Tax Purpose Full Value Estimate Value Exemption Exemption Tax Purpose Full Value Estimate

PROPERTY TAX Taxing Purpose	<u>ES</u>	Total Tax Levy	% Change From <u>Prior Year</u>	Taxable Assessed Value or Units	Rates per \$1000 or per Unit	Tax Amount
County Tax - 2014		974,852	6.0	34,200.00	8.311893	284.27
Medicaid		572,071	-1.1	34,200.00	4.877657	166.82
Town Tax - 2014		470,669	0.5	34,200.00	4.008312	137.08
Arcade Fire	TOTAL	51,819	8.6	34,200.00	.610259	20.87
If 65 or over, and this is your primary residence, you may be						
eligible for a Sr. Ci	tizen exemption.	You must apply by 3/1.				

Property description(s): 06 06 03

Penalty/Interest	<u>Amount</u>	Total Due
0.00	609.04	609.04
6.09	609.04	615.13
12.18	609.04	621.22
	0.00 6.09	0.00 609.04 6.09 609.04

TOTAL TAXES DUE

\$609.04

Apply For Third Party Notification By: 12/15/2014

CHECK BOX [] AND RETURN ENTIRE BILL FOR RECEIPT

Bill No. 2014 TOWN & COUNTY TAXES 000736 044200 6.004-1-37.6 RECEIVER'S STUB Town of: Freedom Pay By: 01/31/2014 **Bank Code** 0.00 609.04 609.04 School: Yorkshire/pioneer 02/28/2014 6.09 609.04 615.13 Property Address: TOTAL TAXES DUE Scotch Rd 609.04 03/31/2014 621.22 12.18 \$609.04

Long Joseph D 7 North Shore Dr Alden, NY 14004



* For Fiscal Year 01/01/2014 to 12/31/2014

* Warrant Date 12/11/2013

Bill No. Sequence No.

49.66

000737

652

Page No. 1 of 1

MAKE CHECKS PAYABLE TO:

Freedom Tax Collector 1188 Eagle Street POB 89 Sandusky, NY 14133

716-492-0961 ext 1

TO PAY IN PERSON

1188 Eagle St Mon 9:00AM-1PM

Wed 1-4PM (Jan only)

Thurs 1-4PM (Jan only) & 6-9PM

Fri 9:00AM-1PM Sat 9:00AM - Noon

Long Thomas W Long Sandra A 11110 Sandbank Rd Freedom, NY 14065

SWIS S/B/L ADDRESS & LEGAL DESCRIPTION & CK DIGIT

044200 14.001-3-24

Address: 11110 Sandbank Rd

Town of: Freedom

School: Yorkshire/pioneer

NYS Tax & Finance School District Code:

240 - Rural res Roll Sect. 1

Parcel Acreage: Account No. 0114

Bank Code

CNTY 19,991,024 **Estimated State Aid:**

165,500

100.00

165,500

TOWN 101,000

PROPERTY TAXPAYER'S BILL OF RIGHTS

The Total Assessed Value of this property is:

The Uniform Percentage of Value used to establish assessments in your municipality was: The assessor estimates the Full Market Value of this property as of July 1, 2012 was:

If you feel your assessment is too high, you have the right to seek a reduction in the future. For further information, please talk to your assessor or go to www.cattco.org/real_property. Please note that the period for filing complaints

on the above assessment has passed.

Exemption	<u>Value</u>	Tax Purpose	Full Value Estimate	Exemption	Value	Tax Purpose	Full Value Estimate
------------------	--------------	-------------	---------------------	------------------	-------	-------------	---------------------

PROPERTY TAXES <u>Taxing Purpose</u>	Total Tax Levy	% Change From <u>Prior Year</u>	Taxable Assessed Value or Units	Rates per \$1000 or per Unit	Tax Amount
County Tax - 2014	974,852	6.0	165,500.00	8.311893	1,375.62
Medicaid	572,071	-1.1	165,500.00	4.877657	807.25
Town Tax - 2014	470,669	0.5	165,500.00	4.008312	663.38
Famersville Fire TOTAL	20,463	15.3	165,500.00	1.016363	168.21
If 65 or over, and this is your primary residence, you may be					
eligible for a Sr. Citizen exemption. You must apply by 3/1.					
For more information, call your	assessor at 716/492-0961				

Property description(s): 29/37 06 03

PENALTY SCHEDULE	Penalty/Interest	Amount	Total Due	TOTAL TAVECDIE
Due By: 01/31/2014	0.00	3,014.46	3,014.46	TOTAL TAXES DUE
02/28/2014	30.14	3,014.46	3,044.60	
03/31/2014	60.29	3,014.46	3,074.75	

\$3,014.46

Apply For Third Party Notification By: 12/15/2014

CHECK BOX [] AND RETURN ENTIRE BILL FOR RECEIPT

Bill No. 000737 2014 TOWN & COUNTY TAXES 044200 RECEIVER'S STUB 14.001-3-24 Town of: Freedom Pay By: 01/31/2014 **Bank Code** 0.00 3.014.46 3.014.46 School: Yorkshire/pioneer 02/28/2014 30.14 3,014.46 3,044.60 Property Address: 11110 Sandbank Rd TOTAL TAXES DUE 03/31/2014 60.29 3,014.46 3,074.75 \$3,014.46

Long Thomas W Long Sandra A 11110 Sandbank Rd Freedom, NY 14065



* For Fiscal Year 01/01/2014 to 12/31/2014

* Warrant Date 12/11/2013

Bill No. Sequence No.

000738

Page No. 1 of 1

653

MAKE CHECKS PAYABLE TO:

Freedom Tax Collector 1188 Eagle Street POB 89 Sandusky, NY 14133

716-492-0961 ext 1

TO PAY IN PERSON

1188 Eagle St Mon 9:00AM-1PM Wed 1-4PM (Jan only)

Thurs 1-4PM (Jan only) & 6-9PM

Fri 9:00AM-1PM Sat 9:00AM - Noon

Lons Martha 11516 Rte 98 Freedom, NY 14065

SWIS S/B/L ADDRESS & LEGAL DESCRIPTION & CK DIGIT

14.005-1-25 044200 Address: 11516 Rte 98 Town of: Freedom

School: Yorkshire/pioneer

NYS Tax & Finance School District Code:

84.500

100.00

84.500

210 - 1 Family Res Roll Sect. 1 **Parcel Dimensions:** 100.00 X 205.00

Account No.

Bank Code

Estimated State Aid:

CNTY 19,991,024

TOWN 101,000

PROPERTY TAXPAYER'S BILL OF RIGHTS The Total Assessed Value of this property is:

The Uniform Percentage of Value used to establish assessments in your municipality was:

For more information, call your assessor at 716/492-0961

The assessor estimates the Full Market Value of this property as of July 1, 2012 was:

If you feel your assessment is too high, you have the right to seek a reduction in the future. For further information,

please talk to your assessor or go to www.cattco.org/real_property. Please note that the period for filing complaints on the above assessment has passed.

Exemption	<u>Value</u> <u>Tax Purpose</u>	Full Value Estimate	<u>Exemption</u>	<u>Value</u> <u>Tax Purpose</u>	Full Value Estimate
Aged C/t/s	42,250 COUNTY	42,250	Aged C/t/s	42,250 TOWN	42,250

PROPERTY TAX	<u>ŒS</u>		% Change From	Taxable Assessed Value or Units	Rates per \$1000	
Taxing Purpose		Total Tax Levy	Prior Year		<u>or per Unit</u>	Tax Amount
County Tax - 2014	ļ	974,852	6.0	42,250.00	8.311893	351.18
Medicaid		572,071	-1.1	42,250.00	4.877657	206.08
Town Tax - 2014		470,669	0.5	42,250.00	4.008312	169.35
Arcade Fire	TOTAL	51,819	8.6	84,500.00	.610259	51.57
Light	TOTAL	2,500	0.0	84,500.00	.245637	20.76
If 65 or over, and this is your primary residence, you may be						
eligible for a Sr. C	itizen exemption.	You must apply by 3/1.				

Property description(s): 38 06 03

PENALTY SCHEDULE	Penaity/Interest	<u>Amount</u>	Total Due
Due By: 01/31/2014	0.00	798.94	798.94
02/28/2014	7.99	798.94	806.93
03/31/2014	15.98	798.94	814.92

TOTAL TAXES DUE

\$798.94

Apply For Third Party Notification By: 12/15/2014

CHECK BOX [] AND RETURN ENTIRE BILL FOR RECEIPT

Bill No. 000738 2014 TOWN & COUNTY TAXES 044200 14.005-1-25 RECEIVER'S STUB Town of: Freedom Pay By: 01/31/2014 **Bank Code** 0.00 798.94 798.94 School: Yorkshire/pioneer 02/28/2014 7.99 798.94 806.93 Property Address: 11516 Rte 98 TOTAL TAXES DUE 03/31/2014 15.98 798.94 814.92 \$798.94

Lons Martha 11516 Rte 98 Freedom, NY 14065



* For Fiscal Year 01/01/2014 to 12/31/2014

* Warrant Date 12/11/2013

Bill No. Sequence No.

000739 654 1 of 1

Page No.

MAKE CHECKS PAYABLE TO:

Freedom Tax Collector 1188 Eagle Street POB 89 Sandusky, NY 14133

716-492-0961 ext 1

TO PAY IN PERSON

1188 Eagle St Mon 9:00AM-1PM

Wed 1-4PM (Jan only)

Thurs 1-4PM (Jan only) & 6-9PM

Fri 9:00AM-1PM Sat 9:00AM - Noon

Lounsbury Jeanne V 11355 Rte 98 Freedom, NY 14065 SWIS S/B/L ADDRESS & LEGAL DESCRIPTION & CK DIGIT

14.001-1-17 044200 Address: 11355 Rte 98 Town of: Freedom

Yorkshire/pioneer School:

NYS Tax & Finance School District Code:

95,800

100.00

95,800

210 - 1 Family Res Roll Sect. 1

8.85

Parcel Acreage: Account No.

Bank Code

Estimated State Aid:

CNTY 19,991,024

TOWN 101,000

PROPERTY TAXPAYER'S BILL OF RIGHTS

The Total Assessed Value of this property is:

The Uniform Percentage of Value used to establish assessments in your municipality was:

The assessor estimates the Full Market Value of this property as of July 1, 2012 was:

If you feel your assessment is too high, you have the right to seek a reduction in the future. For further information, please talk to your assessor or go to www.cattco.org/real_property. Please note that the period for filing complaints

on the above assessment has passed.

For more information, call your assessor at 716/492-0961

Exemption	<u>Value</u> <u>Tax Purpose</u>	Full Value Estimate	<u>Exemption</u>	<u>Value</u> <u>Tax Purpose</u>	Full Value Estimate
Aged C/t	47,900 COUNTY	47,900	Aged C/t	47,900 TOWN	47,900

PROPERTY TAX Taxing Purpose	<u>KES</u>	Total Tax Levy	% Change From <u>Prior Year</u>	Taxable Assessed Value or Units	Rates per \$1000 or per Unit	Tax Amount
County Tax - 2014	1	974,852	6.0	47,900.00	8.311893	398.14
Medicaid		572,071	-1.1	47,900.00	4.877657	233.64
Town Tax - 2014		470,669	0.5	47,900.00	4.008312	192.00
Arcade Fire	TOTAL	51,819	8.6	95,800.00	.610259	58.46
Light	TOTAL	2,500	0.0	95,800.00	.245637	23.53
If 65 or over, and this is your primary residence, you may be						
eligible for a Sr. Citizen exemption. You must apply by 3/1.						

Property description(s): 37/38 06 03

PENALTY SCHEDULE	Penalty/Interest	<u>Amount</u>	Total Due
Due By: 01/31/2014	0.00	905.77	905.77
02/28/2014	9.06	905.77	914.83
03/31/2014	18.12	905.77	923.89

TOTAL TAXES DUE

\$905.77

Apply For Third Party Notification By: 12/15/2014

Freedom

Yorkshire/pioneer

11355 Rte 98

CHECK BOX [] AND RETURN ENTIRE BILL FOR RECEIPT

2014 TOWN & COUNTY TAXES RECEIVER'S STUB

Pay By: 01/31/2014 0.00

02/28/2014

03/31/2014

905.77 9.06 905.77 18.12 905.77 905.77

914.83

923.89

000739 044200 14.001-1-17

Bank Code

Bill No.

TOTAL TAXES DUE

\$905.77

Lounsbury Jeanne V 11355 Rte 98 Freedom, NY 14065

Town of:

School:

Property Address:



* For Fiscal Year 01/01/2014 to 12/31/2014

* Warrant Date 12/11/2013

Bill No. Sequence No.

000740 655

Page No. 1 of 1

MAKE CHECKS PAYABLE TO:

Freedom Tax Collector 1188 Eagle Street POB 89

716-492-0961 ext 1

Sandusky, NY 14133

TO PAY IN PERSON

1188 Eagle St Mon 9:00AM-1PM

Wed 1-4PM (Jan only)

Thurs 1-4PM (Jan only) & 6-9PM

Fri 9:00AM-1PM

Sat 9:00AM - Noon

SWIS S/B/L ADDRESS & LEGAL DESCRIPTION & CK DIGIT

14.005-2-15 044200

Address: Rte 98 Town of: Freedom

School: Yorkshire/pioneer

NYS Tax & Finance School District Code:

314 - Rural vac<10 Roll Sect. 1 **Parcel Dimensions:** 47.00 X 82.00

200

200

100.00

Account No.

Estimated State Aid:

Bank Code

CNTY 19,991,024

TOWN 101,000

PROPERTY TAXPAYER'S BILL OF RIGHTS

The Total Assessed Value of this property is:

The Uniform Percentage of Value used to establish assessments in your municipality was:

Lounsbury Jeanne V

Lounsbury James B 11355 Rte 98

Freedom, NY 14065

The assessor estimates the Full Market Value of this property as of July 1, 2012 was:

If you feel your assessment is too high, you have the right to seek a reduction in the future. For further information,

please talk to your assessor or go to www.cattco.org/real_property. Please note that the period for filing complaints on the above assessment has passed.

eligible for a Sr. Citizen exemption. You must apply by 3/1. For more information, call your assessor at 716/492-0961

Value Tax Purpose Full Value Estimate Value Exemption Exemption Tax Purpose Full Value Estimate

PROPERTY TAX Taxing Purpose	<u>ES</u>	Total Tax Levy	% Change From <u>Prior Year</u>	Taxable Assessed Value or Units	Rates per \$1000 or per Unit	Tax Amount
County Tax - 2014		974,852	6.0	200.00	8.311893	1.66
Medicaid		572,071	-1.1	200.00	4.877657	0.98
Town Tax - 2014		470,669	0.5	200.00	4.008312	0.80
Arcade Fire	TOTAL	51,819	8.6	200.00	.610259	0.12
Light	TOTAL	2,500	0.0	200.00	.245637	0.05
If 65 or over, and this is your primary residence, you may be						

Property description(s): 37 06 03

PENALTY SCHEDULE	Penalty/Interest	Amount	Total Due	TOTAL TAVECDIE
Due By: 01/31/2014	0.00	3.61	3.61	TOTAL TAXES DUE
02/28/2014	0.04	3.61	3.65	
03/31/2014	0.07	3.61	3.68	

\$3.61

Apply For Third Party Notification By: 12/15/2014

CHECK BOX [] AND RETURN ENTIRE BILL FOR RECEIPT

Bill No. 000740 2014 TOWN & COUNTY TAXES 044200 RECEIVER'S STUB 14.005-2-15 Town of: Freedom Pay By: 01/31/2014 **Bank Code** 0.00 3.61 3.61 School: Yorkshire/pioneer 02/28/2014 0.04 3.61 3.65 Property Address: TOTAL TAXES DUE Rte 98 03/31/2014 0.07 3.61 3.68 \$3.61

Lounsbury Jeanne V Lounsbury James B 11355 Rte 98 Freedom, NY 14065



* For Fiscal Year 01/01/2014 to 12/31/2014

* Warrant Date 12/11/2013

Bill No. Sequence No.

Page No.

000741

656 1 of 1

MAKE CHECKS PAYABLE TO:

Freedom Tax Collector 1188 Eagle Street POB 89 Sandusky, NY 14133

716-492-0961 ext 1

TO PAY IN PERSON

1188 Eagle St Mon 9:00AM-1PM

Wed 1-4PM (Jan only)

Thurs 1-4PM (Jan only) & 6-9PM

Fri 9:00AM-1PM Sat 9:00AM - Noon

Lounsbury Russell Lounsbury Lisa 1412 Eagle St Arcade, NY 14009 SWIS S/B/L ADDRESS & LEGAL DESCRIPTION & CK DIGIT

14.005-1-38 044200 Address: 1412 Eagle St Town of: Freedom

School: Yorkshire/pioneer

NYS Tax & Finance School District Code:

81.300

100.00

81.300

210 - 1 Family Res Roll Sect. 1 **Parcel Dimensions:** 52.00 X 260.00

Account No.

Bank Code

CNTY 19,991,024 **Estimated State Aid:**

TOWN 101,000

PROPERTY TAXPAYER'S BILL OF RIGHTS

The Total Assessed Value of this property is:

The Uniform Percentage of Value used to establish assessments in your municipality was: The assessor estimates the Full Market Value of this property as of July 1, 2012 was:

If you feel your assessment is too high, you have the right to seek a reduction in the future. For further information, please talk to your assessor or go to www.cattco.org/real_property. Please note that the period for filing complaints on the above assessment has passed.

For more information, call your assessor at 716/492-0961

Value Tax Purpose Full Value Estimate Value Exemption Exemption Tax Purpose Full Value Estimate

PROPERTY TAXE Taxing Purpose	E <u>S</u>	Total Tax Levy	% Change From <u>Prior Year</u>	Taxable Assessed Value or Units	Rates per \$1000 or per Unit	Tax Amount
County Tax - 2014		974,852	6.0	81,300.00	8.311893	675.76
Medicaid		572,071	-1.1	81,300.00	4.877657	396.55
Town Tax - 2014		470,669	0.5	81,300.00	4.008312	325.88
Arcade Fire	TOTAL	51,819	8.6	81,300.00	.610259	49.61
Light	TOTAL	2,500	0.0	81,300.00	.245637	19.97
If 65 or over, and this is your primary residence, you may be						
eligible for a Sr. Citizen exemption. You must apply by 3/1.						

Property description(s): 38 06 03

Amount	<u> 1 otai Due</u>
1,467.77	1,467.77
1,467.77	1,482.45
1,467.77	1,497.13
	1,467.77 1,467.77

TOTAL TAXES DUE

\$1,467.77

Apply For Third Party Notification By: 12/15/2014

CHECK BOX [] AND RETURN ENTIRE BILL FOR RECEIPT

Bill No. 000741 2014 TOWN & COUNTY TAXES 044200 RECEIVER'S STUB 14.005-1-38 Freedom Town of: Pay By: 01/31/2014 **Bank Code** 0.00 1,467,77 1,467.77 School: Yorkshire/pioneer 02/28/2014 14.68 1,467.77 1,482.45 Property Address: TOTAL TAXES DUE 1412 Eagle St 03/31/2014 29.36 1,467.77 1,497.13 \$1,467.77

Lounsbury Russell Lounsbury Lisa 1412 Eagle St Arcade, NY 14009



* For Fiscal Year 01/01/2014 to 12/31/2014

* Warrant Date 12/11/2013

Bill No. Sequence No.

000742

Page No. 1 of 1

657

MAKE CHECKS PAYABLE TO:

Freedom Tax Collector 1188 Eagle Street POB 89 Sandusky, NY 14133

716-492-0961 ext 1

TO PAY IN PERSON

1188 Eagle St Mon 9:00AM-1PM Wed 1-4PM (Jan only)

Thurs 1-4PM (Jan only) & 6-9PM

Fri 9:00AM-1PM Sat 9:00AM - Noon

Lubstorf Diana J 34 Bittersweet Ln Orchard Park, NY 14217

SWIS S/B/L ADDRESS & LEGAL DESCRIPTION & CK DIGIT

14.003-1-12.3 044200

Address: 10630 Galen Hill Rd

Town of: Freedom

School: Yorkshire/pioneer

NYS Tax & Finance School District Code:

25,400

100.00

25,400

312 - Vac w/imprv Roll Sect. 1

8.74

Parcel Acreage:

Account No.

Bank Code

Estimated State Aid:

CNTY 19,991,024

TOWN 101,000

PROPERTY TAXPAYER'S BILL OF RIGHTS

The Total Assessed Value of this property is:

For more information, call your assessor at 716/492-0961

The Uniform Percentage of Value used to establish assessments in your municipality was:

The assessor estimates the Full Market Value of this property as of July 1, 2012 was:

If you feel your assessment is too high, you have the right to seek a reduction in the future. For further information, please talk to your assessor or go to www.cattco.org/real_property. Please note that the period for filing complaints on the above assessment has passed.

Value Tax Purpose Full Value Estimate Value Exemption Exemption Tax Purpose Full Value Estimate

PROPERTY TAXES Taxing Purpose	Total Tax Levy	% Change From <u>Prior Year</u>	Taxable Assessed Value or Units	Rates per \$1000 or per Unit	Tax Amount	
County Tax - 2014	974,852	6.0	25,400.00	8.311893	211.12	
Medicaid	572,071	-1.1	25,400.00	4.877657	123.89	
Town Tax - 2014	470,669	0.5	25,400.00	4.008312	101.81	
Famersville Fire TOTAL	20,463	15.3	25,400.00	1.016363	25.82	
If 65 or over, and this is your primary residence, you may be						
eligible for a Sr. Citizen exemption. You must apply by 3/1.						

Property description(s): 27 06 03

PENALTY SCHEDULE	Penalty/Interest	<u>Amount</u>	Total Due
Due By: 01/31/2014	0.00	462.64	462.64
02/28/2014	4.63	462.64	467.27
03/31/2014	9.25	462.64	471.89

TOTAL TAXES DUE

\$462.64

Apply For Third Party Notification By: 12/15/2014

CHECK BOX [] AND RETURN ENTIRE BILL FOR RECEIPT

Bill No. 000742 2014 TOWN & COUNTY TAXES 044200 14.003-1-12.3 RECEIVER'S STUB Town of: Freedom Pay By: 01/31/2014 **Bank Code** 0.00 462.64 462.64 School: Yorkshire/pioneer 02/28/2014 4.63 462.64 467.27 Property Address: 10630 Galen Hill Rd TOTAL TAXES DUE 03/31/2014 9.25 462.64 471.89 \$462.64

Lubstorf Diana J 34 Bittersweet Ln Orchard Park, NY 14217



* For Fiscal Year 01/01/2014 to 12/31/2014

* Warrant Date 12/11/2013

Bill No. Sequence No.

000743 658

Page No.

1 of 1

MAKE CHECKS PAYABLE TO:

Freedom Tax Collector 1188 Eagle Street POB 89 Sandusky, NY 14133

716-492-0961 ext 1

TO PAY IN PERSON

1188 Eagle St Mon 9:00AM-1PM Wed 1-4PM (Jan only)

Thurs 1-4PM (Jan only) & 6-9PM

Fri 9:00AM-1PM Sat 9:00AM - Noon

Lubstorf Garv W Lubstorf Diana J 34 Bittersweet Ln

Orchard Park, NY 14127

SWIS S/B/L ADDRESS & LEGAL DESCRIPTION & CK DIGIT

14.003-1-12.4 044200 Address: Galen Hill Rd Town of: Freedom

Yorkshire/pioneer School:

NYS Tax & Finance School District Code:

314 - Rural vac<10 Roll Sect. 1 Parcel Acreage: 2.91

Account No.

Bank Code

CNTY 19,991,024 **Estimated State Aid:**

11,200

100.00

11,200

TOWN 101,000

PROPERTY TAXPAYER'S BILL OF RIGHTS

The Total Assessed Value of this property is:

For more information, call your assessor at 716/492-0961

The Uniform Percentage of Value used to establish assessments in your municipality was: The assessor estimates the Full Market Value of this property as of July 1, 2012 was:

If you feel your assessment is too high, you have the right to seek a reduction in the future. For further information, please talk to your assessor or go to www.cattco.org/real_property. Please note that the period for filing complaints on the above assessment has passed.

Value Tax Purpose Full Value Estimate Value Exemption Exemption Tax Purpose Full Value Estimate

PROPERTY TAXES <u>Taxing Purpose</u>	Total Tax Levy	% Change From <u>Prior Year</u>	Taxable Assessed Value or Units	Rates per \$1000 or per Unit	Tax Amount
County Tax - 2014	974,852	6.0	11,200.00	8.311893	93.09
Medicaid	572,071	-1.1	11,200.00	4.877657	54.63
Town Tax - 2014	470,669	0.5	11,200.00	4.008312	44.89
Famersville Fire TOTAL	20,463	15.3	11,200.00	1.016363	11.38
If 65 or over, and this is your pri	mary residence, you may be				
eligible for a Sr. Citizen exempti	on. You must apply by 3/1.				

Property description(s): 27 06 03

Penaity/Interest	<u>Amount</u>	<u> 1 otai Due</u>
0.00	203.99	203.99
2.04	203.99	206.03
4.08	203.99	208.07
	0.00 2.04	0.00 203.99 2.04 203.99

TOTAL TAXES DUE

\$203.99

Apply For Third Party Notification By: 12/15/2014

CHECK BOX [] AND RETURN ENTIRE BILL FOR RECEIPT

Bill No. 000743 2014 TOWN & COUNTY TAXES 044200 14.003-1-12.4 RECEIVER'S STUB Town of: Freedom Pay By: 01/31/2014 **Bank Code** 0.00 203.99 203.99 School: Yorkshire/pioneer 02/28/2014 2.04 203.99 206.03 Property Address: Galen Hill Rd TOTAL TAXES DUE 03/31/2014 4.08 203.99 208.07 \$203.99

Lubstorf Gary W Lubstorf Diana J 34 Bittersweet Ln Orchard Park, NY 14127



* For Fiscal Year 01/01/2014 to 12/31/2014

* Warrant Date 12/11/2013

Bill No. Sequence No.

000744 659

Page No. 1 of 1

MAKE CHECKS PAYABLE TO:

Freedom Tax Collector 1188 Eagle Street POB 89 Sandusky, NY 14133

716-492-0961 ext 1

TO PAY IN PERSON

1188 Eagle St Mon 9:00AM-1PM Wed 1-4PM (Jan only)

Thurs 1-4PM (Jan only) & 6-9PM

Fri 9:00AM-1PM Sat 9:00AM - Noon

Lucas William T Lucas Georgetta 2165 Moss Farm Rd Hickory, NC 28602

SWIS S/B/L ADDRESS & LEGAL DESCRIPTION & CK DIGIT

6.003-3-9.2 044200

Address: 11594 Sparks Rd

Town of: Freedom

School: Yorkshire/pioneer

NYS Tax & Finance School District Code:

210 - 1 Family Res Roll Sect. 1 **Parcel Dimensions:** 100.00 X 340.00

Account No.

Bank Code

Estimated State Aid:

81.000

100.00

81.000

CNTY 19,991,024

TOWN 101,000

PROPERTY TAXPAYER'S BILL OF RIGHTS

The Total Assessed Value of this property is:

The Uniform Percentage of Value used to establish assessments in your municipality was:

The assessor estimates the Full Market Value of this property as of July 1, 2012 was:

If you feel your assessment is too high, you have the right to seek a reduction in the future. For further information, please talk to your assessor or go to www.cattco.org/real_property. Please note that the period for filing complaints

on the above assessment has passed.

For more information, call your assessor at 716/492-0961

Exemption	<u>Value</u>	Tax Purpose	Full Value Estimate	<u>Exemption</u>	<u>Value</u>	Tax Purpose	Full Value Estimate

PROPERTY TAX Taxing Purpose	ŒS.	Total Tax Levy	% Change From <u>Prior Year</u>	Taxable Assessed Value or Units	Rates per \$1000 or per Unit	Tax Amount
County Tax - 2014		974,852	6.0	81,000.00	8.311893	673.26
Medicaid		572,071	-1.1	81,000.00	4.877657	395.09
Town Tax - 2014		470,669	0.5	81,000.00	4.008312	324.67
Arcade Fire	TOTAL	51,819	8.6	81,000.00	.610259	49.43
Light	TOTAL	2,500	0.0	81,000.00	.245637	19.90
If 65 or over, and t	his is your prima	ry residence, you may be				
eligible for a Sr. Ci	itizen exemption.	You must apply by 3/1.				

Property description(s): 39 06 03

PENALTY SCHEDULE	renaity/interest	Amount	Total Due
Due By: 01/31/2014	0.00	1,462.35	1,462.35
02/28/2014	14.62	1,462.35	1,476.97
03/31/2014	29.25	1,462.35	1,491.60

TOTAL TAXES DUE

\$1,462.35

Apply For Third Party Notification By: 12/15/2014

CHECK BOX [] AND RETURN ENTIRE BILL FOR RECEIPT

Bill No. 000744 2014 TOWN & COUNTY TAXES 044200 RECEIVER'S STUB 6.003-3-9.2 Town of: Freedom Pay By: 01/31/2014 **Bank Code** 0.00 1,462,35 1,462.35 School: Yorkshire/pioneer 02/28/2014 14.62 1,462.35 1,476.97 TOTAL TAXES DUE Property Address: 11594 Sparks Rd 03/31/2014 29.25 1,462.35 1,491.60 \$1,462.35

Lucas William T Lucas Georgetta 2165 Moss Farm Rd Hickory, NC 28602



* For Fiscal Year 01/01/2014 to 12/31/2014

* Warrant Date 12/11/2013

Bill No. Sequence No.

000746

Page No.

660 1 of 1

MAKE CHECKS PAYABLE TO:

Freedom Tax Collector 1188 Eagle Street POB 89 Sandusky, NY 14133

716-492-0961 ext 1

TO PAY IN PERSON

1188 Eagle St Mon 9:00AM-1PM Wed 1-4PM (Jan only)

Thurs 1-4PM (Jan only) & 6-9PM

Fri 9:00AM-1PM Sat 9:00AM - Noon

Lunz Jaqueline R 11247 Scotch Rd Freedom, NY 14065

SWIS S/B/L ADDRESS & LEGAL DESCRIPTION & CK DIGIT

14.002-2-37.2 044200 Address: 11247 Scotch Rd Town of: Freedom

Yorkshire/pioneer School:

NYS Tax & Finance School District Code:

92,000

100.00

92,000

210 - 1 Family Res Roll Sect. 1 3.20

Parcel Acreage: Account No.

Bank Code

Estimated State Aid:

CNTY 19,991,024

TOWN 101,000

PROPERTY TAXPAYER'S BILL OF RIGHTS

The Total Assessed Value of this property is:

The Uniform Percentage of Value used to establish assessments in your municipality was: The assessor estimates the Full Market Value of this property as of July 1, 2012 was:

If you feel your assessment is too high, you have the right to seek a reduction in the future. For further information, please talk to your assessor or go to www.cattco.org/real_property. Please note that the period for filing complaints

on the above assessment has passed. Value Tax Purpose Full Value Estimate Value Tax Purpose Exemption Exemption Full Value Estimate Aged C/t/s 46,000 COUNTY 46,000 Aged C/t/s 46.000 TOWN 46,000

PROPERTY TAX Taxing Purpose	<u>ŒS</u>	Total Tax Levy	% Change From <u>Prior Year</u>	Taxable Assessed Value or Units	Rates per \$1000 or per Unit	Tax Amount
County Tax - 2014		974,852	6.0	46,000.00	8.311893	382.35
Medicaid		572,071	-1.1	46,000.00	4.877657	224.37
Town Tax - 2014		470,669	0.5	46,000.00	4.008312	184.38
Arcade Fire	TOTAL	51,819	8.6	92,000.00	.610259	56.14
If 65 or over, and the	his is your prima	ry residence, you may be				
eligible for a Sr. Ci	itizen exemption.	You must apply by 3/1.				

Property description(s): 05 06 03

For more information, call your assessor at 716/492-0961

PENALTY SCHEDULE	Penalty/Interest	Amount	Total Due
Due By: 01/31/2014	0.00	847.24	847.24
02/28/2014	8.47	847.24	855.71
03/31/2014	16.94	847.24	864.18

TOTAL TAXES DUE

\$847.24

Apply For Third Party Notification By: 12/15/2014

CHECK BOX [] AND RETURN ENTIRE BILL FOR RECEIPT

Bill No. 000746 2014 TOWN & COUNTY TAXES 044200 14.002-2-37.2 RECEIVER'S STUB Town of: Freedom Pay By: 01/31/2014 **Bank Code** 0.00 847.24 847.24 School: Yorkshire/pioneer 02/28/2014 8.47 847.24 855.71 Property Address: 11247 Scotch Rd TOTAL TAXES DUE 03/31/2014 16.94 847.24 864.18 \$847.24

Lunz Jaqueline R 11247 Scotch Rd Freedom, NY 14065



* For Fiscal Year 01/01/2014 to 12/31/2014

* Warrant Date 12/11/2013

Bill No. Sequence No.

000747 661

Page No.

1 of 1

MAKE CHECKS PAYABLE TO:

Freedom Tax Collector 1188 Eagle Street POB 89 Sandusky, NY 14133

716-492-0961 ext 1

TO PAY IN PERSON

1188 Eagle St Mon 9:00AM-1PM Wed 1-4PM (Jan only)

Thurs 1-4PM (Jan only) & 6-9PM

Fri 9:00AM-1PM Sat 9:00AM - Noon

Lyday Flora Lyday John 11181 Scotch Rd Freedom, NY 14065

SWIS S/B/L ADDRESS & LEGAL DESCRIPTION & CK DIGIT

044200 14.002-2-34

Address: 11181 Scotch Rd

Town of: Freedom

School: Yorkshire/pioneer

NYS Tax & Finance School District Code:

283 - Res w/Comuse Roll Sect. 1

113,700

100.00

113,700

Parcel Acreage:

Account No.

Bank Code

CNTY 19,991,024 **Estimated State Aid:**

4.95

TOWN 101,000

PROPERTY TAXPAYER'S BILL OF RIGHTS

The Total Assessed Value of this property is:

The Uniform Percentage of Value used to establish assessments in your municipality was: The assessor estimates the Full Market Value of this property as of July 1, 2012 was:

If you feel your assessment is too high, you have the right to seek a reduction in the future. For further information, please talk to your assessor or go to www.cattco.org/real_property. Please note that the period for filing complaints

on the above assessment has passed.

For more information, call your assessor at 716/492-0961

Value Tax Purpose Full Value Estimate Value Exemption Exemption Tax Purpose Full Value Estimate

PROPERTY TAXE	E <u>S</u>		% Change From	Taxable Assessed Value or Units	Rates per \$1000	
Taxing Purpose		Total Tax Levy	Prior Year		or per Unit	Tax Amount
County Tax - 2014		974,852	6.0	113,700.00	8.311893	945.06
Medicaid		572,071	-1.1	113,700.00	4.877657	554.59
Town Tax - 2014		470,669	0.5	113,700.00	4.008312	455.75
Arcade Fire	TOTAL	51,819	8.6	113,700.00	.610259	69.39
If 65 or over, and thi	is is your prima	ry residence, you may be				
eligible for a Sr. Citi	zen exemption.	You must apply by 3/1.				

Property description(s): 05 06 03

Penaity/Interest	Amount	<u> 1 otai Due</u>
0.00	2,024.79	2,024.79
20.25	2,024.79	2,045.04
40.50	2,024.79	2,065.29
	0.00 20.25	0.00 2,024.79 20.25 2,024.79

TOTAL TAXES DUE

40.50

\$2,024.79

000747

\$2,024.79

14.002-2-34

Apply For Third Party Notification By: 12/15/2014

2,065.29

CHECK BOX [] AND RETURN ENTIRE BILL FOR RECEIPT

Bill No. 2014 TOWN & COUNTY TAXES 044200 RECEIVER'S STUB Town of: Freedom Pay By: 01/31/2014 **Bank Code** 0.00 2,024,79 2.024.79 School: Yorkshire/pioneer 02/28/2014 20.25 2,024.79 2,045.04 Property Address: 11181 Scotch Rd TOTAL TAXES DUE

03/31/2014

Lyday Flora Lyday John 11181 Scotch Rd Freedom, NY 14065



2,024.79

* For Fiscal Year 01/01/2014 to 12/31/2014

* Warrant Date 12/11/2013

Bill No. Sequence No.

000748 662

Page No.

1 of 1

MAKE CHECKS PAYABLE TO:

Freedom Tax Collector 1188 Eagle Street POB 89 Sandusky, NY 14133

716-492-0961 ext 1

TO PAY IN PERSON

1188 Eagle St Mon 9:00AM-1PM Wed 1-4PM (Jan only)

Thurs 1-4PM (Jan only) & 6-9PM

Fri 9:00AM-1PM Sat 9:00AM - Noon

Lvon Mark W Lyon Donna M 10662 Crystal Lake Rd Farmersville Sta, NY 14060

SWIS S/B/L ADDRESS & LEGAL DESCRIPTION & CK DIGIT

14.019-1-4 044200

Address: 10662 Crystal Lake Rd

Town of: Freedom

School: Yorkshire/pioneer

NYS Tax & Finance School District Code:

78,400

100.00

210 - 1 Family Res Roll Sect. 1 **Parcel Dimensions:** 33.00 X 220.00

Account No.

Bank Code

Estimated State Aid:

CNTY 19,991,024

TOWN 101,000

PROPERTY TAXPAYER'S BILL OF RIGHTS

The Total Assessed Value of this property is:

The Uniform Percentage of Value used to establish assessments in your municipality was: The assessor estimates the Full Market Value of this property as of July 1, 2012 was:

78,400 If you feel your assessment is too high, you have the right to seek a reduction in the future. For further information, please talk to your assessor or go to www.cattco.org/real_property. Please note that the period for filing complaints

on the above assessment has passed.

For more information, call your assessor at 716/492-0961

Value Tax Purpose Full Value Estimate Value Exemption Exemption Tax Purpose Full Value Estimate

PROPERTY TAXES <u>Taxing Purpose</u>	Total Tax Levy	% Change From <u>Prior Year</u>	Taxable Assessed Value or Units	Rates per \$1000 or per Unit	Tax Amount	
County Tax - 2014	974,852	6.0	78,400.00	8.311893	651.65	
Medicaid	572,071	-1.1	78,400.00	4.877657	382.41	
Town Tax - 2014	470,669	0.5	78,400.00	4.008312	314.25	
School Relevy					741.15	
Famersville Fire TOTAL	20,463	15.3	78,400.00	1.016363	79.68	
If 65 or over, and this is your primary residence, you may be						
eligible for a Sr. Citizen exemption.	You must apply by 3/1.					

Property description(s): 19 06 03

Penalty/Interest	Amount	Total Due
0.00	2,169.14	2,169.14
21.69	2,169.14	2,190.83
43.38	2,169.14	2,212.52
	0.00 21.69	0.00 2,169.14 21.69 2,169.14

TOTAL TAXES DUE

\$2,169.14

Apply For Third Party Notification By: 12/15/2014

CHECK BOX [] AND RETURN ENTIRE BILL FOR RECEIPT

Bill No. 000748 2014 TOWN & COUNTY TAXES 044200 RECEIVER'S STUB 14.019-1-4 Town of: Freedom Pay By: 01/31/2014 **Bank Code** 0.00 2.169.14 2.169.14 School: Yorkshire/pioneer 02/28/2014 21.69 2,169.14 2,190.83 Property Address: TOTAL TAXES DUE 10662 Crystal Lake Rd 03/31/2014 2,169.14 2,212.52 43.38 \$2,169.14

Lyon Mark W Lyon Donna M 10662 Crystal Lake Rd Farmersville Sta, NY 14060



* For Fiscal Year 01/01/2014 to 12/31/2014

* Warrant Date 12/11/2013

Bill No. Sequence No.

000749

Page No.

663 1 of 1

MAKE CHECKS PAYABLE TO:

Freedom Tax Collector 1188 Eagle Street POB 89 Sandusky, NY 14133

716-492-0961 ext 1

TO PAY IN PERSON

1188 Eagle St Mon 9:00AM-1PM

Wed 1-4PM (Jan only)

Thurs 1-4PM (Jan only) & 6-9PM

Fri 9:00AM-1PM Sat 9:00AM - Noon

Lvon Thomas R 28 Carla Ln

West Seneca, NY 14224

SWIS S/B/L ADDRESS & LEGAL DESCRIPTION & CK DIGIT

14.002-1-2.1 044200 Address: 11515 North Rd

Town of: Freedom

Yorkshire/pioneer School:

NYS Tax & Finance School District Code:

270 - Mfg housing Roll Sect. 1

36.15

Parcel Acreage:

Account No.

Bank Code

CNTY 19,991,024 **Estimated State Aid:**

40,000

100.00

40,000

TOWN 101,000

PROPERTY TAXPAYER'S BILL OF RIGHTS

The Total Assessed Value of this property is:

The Uniform Percentage of Value used to establish assessments in your municipality was: The assessor estimates the Full Market Value of this property as of July 1, 2012 was:

If you feel your assessment is too high, you have the right to seek a reduction in the future. For further information, please talk to your assessor or go to www.cattco.org/real_property. Please note that the period for filing complaints

on the above assessment has passed.

For more information, call your assessor at 716/492-0961

Value Tax Purpose Full Value Estimate Value Exemption Exemption Tax Purpose Full Value Estimate

PROPERTY TAXE	<u>ES</u>		% Change From	Taxable Assessed Value or Units	Rates per \$1000	
Taxing Purpose		Total Tax Levy	Prior Year		or per Unit	Tax Amount
County Tax - 2014		974,852	6.0	40,000.00	8.311893	332.48
Medicaid		572,071	-1.1	40,000.00	4.877657	195.11
Town Tax - 2014		470,669	0.5	40,000.00	4.008312	160.33
Arcade Fire	TOTAL	51,819	8.6	40,000.00	.610259	24.41
If 65 or over, and this is your primary residence, you may be						
eligible for a Sr. Citizen exemption. You must apply by 3/1.						

Property description(s): 14 06 03

Penalty/Interest	<u>Amount</u>	<u> 1 otai Due</u>
0.00	712.33	712.33
7.12	712.33	719.45
14.25	712.33	726.58
	0.00 7.12	0.00 712.33 7.12 712.33

TOTAL TAXES DUE

\$712.33

Apply For Third Party Notification By: 12/15/2014

CHECK BOX [] AND RETURN ENTIRE BILL FOR RECEIPT

Bill No. 2014 TOWN & COUNTY TAXES 000749 044200 14.002-1-2.1 RECEIVER'S STUB Town of: Freedom Pay By: 01/31/2014 Bank Code 0.00 712.33 712.33 School: Yorkshire/pioneer 02/28/2014 7.12 712.33 719.45 Property Address: 11515 North Rd TOTAL TAXES DUE 03/31/2014 14.25 726.58 712.33 \$712.33

Lyon Thomas R 28 Carla Ln

West Seneca, NY 14224



* For Fiscal Year 01/01/2014 to 12/31/2014

* Warrant Date 12/11/2013

Bill No. Sequence No.

2.30

000750

Page No.

664 1 of 1

MAKE CHECKS PAYABLE TO:

Freedom Tax Collector 1188 Eagle Street POB 89 Sandusky, NY 14133

716-492-0961 ext 1

TO PAY IN PERSON

1188 Eagle St Mon 9:00AM-1PM

Wed 1-4PM (Jan only)

Thurs 1-4PM (Jan only) & 6-9PM

Fri 9:00AM-1PM Sat 9:00AM - Noon

Macri Nicholas D Lawrence (L/U) Jack 5 Dallas Rd Buffalo, NY 14220

SWIS S/B/L ADDRESS & LEGAL DESCRIPTION & CK DIGIT

14.001-2-16 044200

Address: 1269 Eagle St (Off)

Town of: Freedom

School: Yorkshire/pioneer

NYS Tax & Finance School District Code:

69,800

100.00

69,800

260 - Seasonal res Roll Sect. 1

Parcel Acreage:

Estimated State Aid:

Account No.

Bank Code

CNTY 19,991,024

TOWN 101,000

PROPERTY TAXPAYER'S BILL OF RIGHTS

The Total Assessed Value of this property is:

The Uniform Percentage of Value used to establish assessments in your municipality was:

The assessor estimates the Full Market Value of this property as of July 1, 2012 was:

If you feel your assessment is too high, you have the right to seek a reduction in the future. For further information, please talk to your assessor or go to www.cattco.org/real_property. Please note that the period for filing complaints on the above assessment has passed.

For more information, call your assessor at 716/492-0961

Value Tax Purpose Full Value Estimate Value Exemption Exemption Tax Purpose Full Value Estimate

PROPERTY TAXES			% Change From Taxab	Taxable Assessed Value or Units	Rates per \$1000	
Taxing Purpose		Total Tax Levy	Prior Year	Tunuse Tablessed Value of Chills	or per Unit	Tax Amount
County Tax - 2014		974,852	6.0	69,800.00	8.311893	580.17
Medicaid		572,071	-1.1	69,800.00	4.877657	340.46
Town Tax - 2014		470,669	0.5	69,800.00	4.008312	279.78
Arcade Fire	TOTAL	51,819	8.6	69,800.00	.610259	42.60
If 65 or over, and this is your primary residence, you may be						
eligible for a Sr. Citizen exemption. You must apply by 3/1.						

Property description(s): 38 06 03

Penalty/Interest	<u>Amount</u>	Total Due
0.00	1,243.01	1,243.01
12.43	1,243.01	1,255.44
24.86	1,243.01	1,267.87
	0.00 12.43	0.00 1,243.01 12.43 1,243.01

TOTAL TAXES DUE

\$1,243.01

Apply For Third Party Notification By: 12/15/2014

CHECK BOX [] AND RETURN ENTIRE BILL FOR RECEIPT

Bill No. 000750 2014 TOWN & COUNTY TAXES 044200 RECEIVER'S STUB 14.001-2-16 Town of: Freedom Pay By: 01/31/2014 **Bank Code** 0.00 1,243.01 1,243.01 School: Yorkshire/pioneer 02/28/2014 12.43 1,243.01 1,255.44 Property Address: 1269 Eagle St (Off) TOTAL TAXES DUE 1,267.87 03/31/2014 24.86 1,243.01 \$1,243.01

Macri Nicholas D Lawrence (L/U) Jack 5 Dallas Rd Buffalo, NY 14220



* For Fiscal Year 01/01/2014 to 12/31/2014

* Warrant Date 12/11/2013

Bill No. Sequence No.

000751

Page No.

665 1 of 1

MAKE CHECKS PAYABLE TO:

Freedom Tax Collector 1188 Eagle Street POB 89 Sandusky, NY 14133

716-492-0961 ext 1

TO PAY IN PERSON

1188 Eagle St Mon 9:00AM-1PM

Wed 1-4PM (Jan only)

Thurs 1-4PM (Jan only) & 6-9PM

Fri 9:00AM-1PM Sat 9:00AM - Noon

Magdic Gordimir L 2056 Edmunds Rd Freedom, NY 14065

SWIS S/B/L ADDRESS & LEGAL DESCRIPTION & CK DIGIT

13.004-1-5.2 044200

Address: 2056 Edmunds Rd

Town of: Freedom

School: Yorkshire/pioneer

NYS Tax & Finance School District Code:

195,000

100.00

195,000

240 - Rural res Roll Sect. 1

Account No. 0047

Bank Code

Parcel Acreage:

CNTY 19,991,024 **Estimated State Aid:**

49.45

TOWN 101,000

PROPERTY TAXPAYER'S BILL OF RIGHTS

The Total Assessed Value of this property is:

The Uniform Percentage of Value used to establish assessments in your municipality was: The assessor estimates the Full Market Value of this property as of July 1, 2012 was:

If you feel your assessment is too high, you have the right to seek a reduction in the future. For further information, please talk to your assessor or go to www.cattco.org/real_property. Please note that the period for filing complaints

on the above assessment has passed.

Exemption	<u>Value</u>	Tax Purpose	Full Value Estimate	Exemption	Value	Tax Purpose	Full Value Estimate
------------------	--------------	-------------	---------------------	------------------	-------	-------------	---------------------

PROPERTY TAXE	<u>S</u>		% Change From	Taxable Assessed Value or Units	Rates per \$1000	
Taxing Purpose		Total Tax Levy	Prior Year		or per Unit	Tax Amount
County Tax - 2014		974,852	6.0	195,000.00	8.311893	1,620.82
Medicaid		572,071	-1.1	195,000.00	4.877657	951.14
Town Tax - 2014		470,669	0.5	195,000.00	4.008312	781.62
Arcade Fire	TOTAL	51,819	8.6	195,000.00	.610259	119.00
If 65 or over, and this is your primary residence, you may be						
eligible for a Sr. Citizen exemption. You must apply by 3/1.						
For more information, call your assessor at 716/492-0961						

Property description(s): 12 06 04

PENALTY SCHEDULE	renaity/interest	Amount	1 otal Due
Due By: 01/31/2014	0.00	3,472.58	3,472.58
02/28/2014	34.73	3,472.58	3,507.31
03/31/2014	69.45	3,472.58	3,542.03

TOTAL TAXES DUE

\$3,472.58

Apply For Third Party Notification By: 12/15/2014

CHECK BOX [] AND RETURN ENTIRE BILL FOR RECEIPT

Bill No. 000751 2014 TOWN & COUNTY TAXES 044200 13.004-1-5.2 RECEIVER'S STUB Town of: Freedom Pay By: 01/31/2014 **Bank Code** 0.00 3,472.58 3,472.58 School: Yorkshire/pioneer 02/28/2014 34.73 3,472.58 3,507.31 Property Address: 2056 Edmunds Rd TOTAL TAXES DUE 03/31/2014 69.45 3,472.58 3,542.03 \$3,472.58

Magdic Gordimir L 2056 Edmunds Rd Freedom, NY 14065



* For Fiscal Year 01/01/2014 to 12/31/2014

* Warrant Date 12/11/2013

Bill No. Sequence No.

000752

Page No.

666 1 of 1

MAKE CHECKS PAYABLE TO:

Freedom Tax Collector 1188 Eagle Street POB 89 Sandusky, NY 14133

716-492-0961 ext 1

TO PAY IN PERSON

1188 Eagle St Mon 9:00AM-1PM

Wed 1-4PM (Jan only)

Thurs 1-4PM (Jan only) & 6-9PM

Fri 9:00AM-1PM Sat 9:00AM - Noon

Mahiques Joseph Martin M Ellis PO Box 224 Sandusky, NY 14133 SWIS S/B/L ADDRESS & LEGAL DESCRIPTION & CK DIGIT

6.003-2-7 044200 Address: 11693 Rte 98 Town of: Freedom

School: Yorkshire/pioneer

NYS Tax & Finance School District Code:

19,000

100.00

19,000

270 - Mfg housing Roll Sect. 1 **Parcel Dimensions:** 100.00 X 431.70

Account No.

Estimated State Aid:

Bank Code

CNTY 19,991,024

TOWN 101,000

PROPERTY TAXPAYER'S BILL OF RIGHTS

The Total Assessed Value of this property is:

The Uniform Percentage of Value used to establish assessments in your municipality was:

The assessor estimates the Full Market Value of this property as of July 1, 2012 was:

If you feel your assessment is too high, you have the right to seek a reduction in the future. For further information, please talk to your assessor or go to www.cattco.org/real_property. Please note that the period for filing complaints

on the above assessment has passed.

Value Tax Purpose Full Value Estimate Value Exemption Exemption Tax Purpose Full Value Estimate

PROPERTY TAX Taxing Purpose		Total Tax Levy	% Change From <u>Prior Year</u>	Taxable Assessed Value or Units	Rates per \$1000 or per Unit	Tax Amount
County Tax - 2014	4	974,852	6.0	19,000.00	8.311893	157.93
Medicaid		572,071	-1.1	19,000.00	4.877657	92.68
Town Tax - 2014		470,669	0.5	19,000.00	4.008312	76.16
Arcade Fire	TOTAL	51,819	8.6	19,000.00	.610259	11.59
If 65 or over and	thic ic your prima	ry recidence, you may be				

If 65 or over, and this is your primary residence, you may be eligible for a Sr. Citizen exemption. You must apply by 3/1. For more information, call your assessor at 716/492-0961 Taxes from one or more prior levies remain due and owing as of

12/10/12. For payment information contact the County Treasurers

Office at 716/701-3296 or 716/938-2290.

CONTINUED FAILURE TO PAY ALL OF THE TAXES LEVIED AGAINST THE

PROPERTY WILL RESULT IN THE LOSS OF YOUR PROPERTY.

Property description(s): 07 06 04

Penalty/Interest	<u>Amount</u>	Total Due
0.00	338.36	338.36
3.38	338.36	341.74
6.77	338.36	345.13
	0.00 3.38	0.00 338.36 3.38 338.36

TOTAL TAXES DUE

\$338.36

** Prior Taxes Due **

Apply For Third Party Notification By: 12/15/2014

CHECK BOX [] AND RETURN ENTIRE BILL FOR RECEIPT

Bill No. 000752 2014 TOWN & COUNTY TAXES RECEIVER'S STUB 044200 6.003-2-7 Town of: Freedom Pay By: 01/31/2014 **Bank Code** 0.00 338.36 338.36 School: Yorkshire/pioneer 02/28/2014 3.38 338.36 341.74 Property Address: 11693 Rte 98 TOTAL TAXES DUE 03/31/2014 6.77 345.13 338.36 \$338.36

Mahiques Joseph Martin M Ellis PO Box 224 Sandusky, NY 14133



* For Fiscal Year 01/01/2014 to 12/31/2014

* Warrant Date 12/11/2013

Bill No. Sequence No.

000753

Page No.

667 1 of 1

MAKE CHECKS PAYABLE TO:

Freedom Tax Collector 1188 Eagle Street POB 89 Sandusky, NY 14133

716-492-0961 ext 1

TO PAY IN PERSON

1188 Eagle St Mon 9:00AM-1PM Wed 1-4PM (Jan only)

Thurs 1-4PM (Jan only) & 6-9PM

Fri 9:00AM-1PM Sat 9:00AM - Noon

Mahigues Robert 11676 Sparks Rd Freedom, NY 14065

SWIS S/B/L ADDRESS & LEGAL DESCRIPTION & CK DIGIT

044200 6.003-3-11.1 Address: Sparks Rd Town of: Freedom

School: Yorkshire/pioneer

NYS Tax & Finance School District Code:

314 - Rural vac<10 Roll Sect. 1 2.30

Parcel Acreage: Account No.

Bank Code

CNTY 19,991,024 **Estimated State Aid:** 10,200

TOWN 101,000

PROPERTY TAXPAYER'S BILL OF RIGHTS

The Total Assessed Value of this property is:

For more information, call your assessor at 716/492-0961

The Uniform Percentage of Value used to establish assessments in your municipality was: 100.00 The assessor estimates the Full Market Value of this property as of July 1, 2012 was: 10,200

If you feel your assessment is too high, you have the right to seek a reduction in the future. For further information, please talk to your assessor or go to www.cattco.org/real_property. Please note that the period for filing complaints on the above assessment has passed.

Value Tax Purpose Full Value Estimate Value Exemption Exemption Tax Purpose Full Value Estimate

PROPERTY TAX	E <u>S</u>		% Change From	Taxable Assessed Value or Units	Rates per \$1000		
Taxing Purpose		Total Tax Levy	Prior Year		or per Unit	Tax Amount	
County Tax - 2014		974,852	6.0	10,200.00	8.311893	84.78	
Medicaid		572,071	-1.1	10,200.00	4.877657	49.75	
Town Tax - 2014		470,669	0.5	10,200.00	4.008312	40.88	
Arcade Fire	TOTAL	51,819	8.6	10,200.00	.610259	6.22	
If 65 or over, and this is your primary residence, you may be							
eligible for a Sr. Citizen exemption. You must apply by 3/1.							

Property description(s): 39 06 03

PENALTY SCHEDULE	Penalty/Interest	<u>Amount</u>	Total Due
Due By: 01/31/2014	0.00	181.63	181.63
02/28/2014	1.82	181.63	183.45
03/31/2014	3.63	181.63	185.26

TOTAL TAXES DUE

\$181.63

Apply For Third Party Notification By: 12/15/2014

CHECK BOX [] AND RETURN ENTIRE BILL FOR RECEIPT

Bill No. 2014 TOWN & COUNTY TAXES 000753 044200 6.003-3-11.1 RECEIVER'S STUB Freedom Town of: Pay By: 01/31/2014 Bank Code 0.00 181.63 181.63 School: Yorkshire/pioneer 02/28/2014 1.82 181.63 183.45 Property Address: TOTAL TAXES DUE Sparks Rd 181.63 03/31/2014 185.26 3.63 \$181.63

Mahiques Robert 11676 Sparks Rd Freedom, NY 14065



* For Fiscal Year 01/01/2014 to 12/31/2014

* Warrant Date 12/11/2013

Bill No. Sequence No. Page No.

000754 668

1 of 1

MAKE CHECKS PAYABLE TO:

Freedom Tax Collector 1188 Eagle Street POB 89 Sandusky, NY 14133

716-492-0961 ext 1

Exemption

TO PAY IN PERSON

1188 Eagle St Mon 9:00AM-1PM Wed 1-4PM (Jan only)

Thurs 1-4PM (Jan only) & 6-9PM

Fri 9:00AM-1PM Sat 9:00AM - Noon

Mahiques Robert E Mahiques Diane M 11676 Sparks Rd Freedom, NY 14065

Value

SWIS S/B/L ADDRESS & LEGAL DESCRIPTION & CK DIGIT

6.003-3-11.7 044200

Address: 11676 Sparks Rd

Town of: Freedom

School: Yorkshire/pioneer

NYS Tax & Finance School District Code:

240 - Rural res Roll Sect. 1

Parcel Acreage: Account No. 1393

Bank Code

Estimated State Aid:

CNTY 19,991,024

TOWN 101,000

PROPERTY TAXPAYER'S BILL OF RIGHTS

The Total Assessed Value of this property is:

For more information, call your assessor at 716/492-0961

The Uniform Percentage of Value used to establish assessments in your municipality was: The assessor estimates the Full Market Value of this property as of July 1, 2012 was:

If you feel your assessment is too high, you have the right to seek a reduction in the future. For further information,

Full Value Estimate

please talk to your assessor or go to www.cattco.org/real_property. Please note that the period for filing complaints on the above assessment has passed.

Tax Purpose

140,600

100.00

18.75

Value Exemption Tax Purpose Full Value Estimate

140,600

PROPERTY TAX Taxing Purpose	<u>KES</u>	Total Tax Levy	% Change From <u>Prior Year</u>	Taxable Assessed Value or Units	Rates per \$1000 or per Unit	Tax Amount	
County Tax - 2014	1	974,852	6.0	140,600.00	8.311893	1,168.65	
Medicaid		572,071	-1.1	140,600.00	4.877657	685.80	
Town Tax - 2014		470,669	0.5	140,600.00	4.008312	563.57	
Arcade Fire	TOTAL	51,819	8.6	140,600.00	.610259	85.80	
If 65 or over, and this is your primary residence, you may be							
eligible for a Sr. C	itizen exemption.	You must apply by 3/1.					

Property description(s): 39 6 3

PENALTY SCHEDULE	renaity/interest	Amount	Total Due
Due By: 01/31/2014	0.00	2,503.82	2,503.82
02/28/2014	25.04	2,503.82	2,528.86
03/31/2014	50.08	2,503.82	2,553.90

TOTAL TAXES DUE

0.00

50.08

\$2,503.82

Apply For Third Party Notification By: 12/15/2014

Yorkshire/pioneer

11676 Sparks Rd

CHECK BOX [] AND RETURN ENTIRE BILL FOR RECEIPT

2014 TOWN & COUNTY TAXES RECEIVER'S STUB Town of: Freedom

Pay By: 01/31/2014 02/28/2014 25.04

03/31/2014

2,503.82 2,503.82 2,503.82

2,503.82 2,528.86 2,553.90

Bill No. 000754 044200 6.003-3-11.7

Bank Code

TOTAL TAXES DUE

\$2,503.82

Mahiques Robert E Mahiques Diane M 11676 Sparks Rd Freedom, NY 14065

School:

Property Address:



* For Fiscal Year 01/01/2014 to 12/31/2014

* Warrant Date 12/11/2013

Bill No. Sequence No.

000756 669 1 of 1

49

Page No.

MAKE CHECKS PAYABLE TO:

Freedom Tax Collector 1188 Eagle Street POB 89 Sandusky, NY 14133

716-492-0961 ext 1

TO PAY IN PERSON

1188 Eagle St Mon 9:00AM-1PM Wed 1-4PM (Jan only)

Thurs 1-4PM (Jan only) & 6-9PM

Fri 9:00AM-1PM Sat 9:00AM - Noon

26 West St

Arcade, NY 14009

Makowski Estate Chester

SWIS S/B/L ADDRESS & LEGAL DESCRIPTION & CK DIGIT

044200 14.001-2-1.4

Address: Rte 98 Town of: Freedom

Yorkshire/pioneer School:

NYS Tax & Finance School District Code:

7,600

7,600

100.00

314 - Rural vac<10 Roll Sect. 1 **Parcel Dimensions:** 45.00 X 470.00

Account No.

Bank Code

CNTY 19,991,024 **Estimated State Aid:**

TOWN 101,000

PROPERTY TAXPAYER'S BILL OF RIGHTS

The Total Assessed Value of this property is:

The Uniform Percentage of Value used to establish assessments in your municipality was:

The assessor estimates the Full Market Value of this property as of July 1, 2012 was:

If you feel your assessment is too high, you have the right to seek a reduction in the future. For further information, please talk to your assessor or go to www.cattco.org/real_property. Please note that the period for filing complaints on the above assessment has passed.

Value Tax Purpose Full Value Estimate Value Tax Purpose Full Value Estimate Exemption Exemption

PROPERTY TAX Taxing Purpose	<u>XES</u>	Total Tax Levy	% Change From <u>Prior Year</u>	Taxable Assessed Value or Units	Rates per \$1000 or per Unit	Tax Amount
County Tax - 2014	1	974,852	6.0	7,600.00	8.311893	63.17
Medicaid		572,071	-1.1	7,600.00	4.877657	37.07
Town Tax - 2014		470,669	0.5	7,600.00	4.008312	30.46
School Relevy						115.28
Arcade Fire	TOTAL	51,819	8.6	7,600.00	.610259	4.64
Light	TOTAL	2,500	0.0	7,600.00	.245637	1.87

If 65 or over, and this is your primary residence, you may be eligible for a Sr. Citizen exemption. You must apply by 3/1.

For more information, call your assessor at 716/492-0961

Taxes from one or more prior levies remain due and owing as of

12/10/12. For payment information contact the County Treasurers

Office at 716/701-3296 or 716/938-2290.

CONTINUED FAILURE TO PAY ALL OF THE TAXES LEVIED AGAINST THE

Property description(s): 38 06 03

26 West St Arcade, NY 14009

PENALTY SCHEDULE	Penalty/Interest	Amount	Total Due	TOTAL TAVES DUE	\$252.4
Due By: 01/31/2014	0.00	252.49	252.49	TOTAL TAXES DUE	\$252.4
02/28/2014	2.52	252.49	255.01		
03/31/2014	5.05	252.49	257.54		

Apply For Third Party Notification By: 12/15/2014

CHECK BOX [] AND RETURN ENTIRE BILL FOR RECEIPT

		2014 TOWN & (COUNTY TA	XES		Bill No. 000756
Town of:	Freedom	RECEIVER'S STUB			044200 14.001-2-1.4	
School:	Yorkshire/pioneer	Pay By: 01/31/2014	0.00	252.49	252.49	Bank Code
Property Address:	Rte 98	02/28/2014	2.52	252.49	255.01	TOTAL TAXES DUE
Troperty Address.		03/31/2014	5.05	252.49	257.54	\$252.49
Makowski Esta	ate Chester					** Prior Taxes Due **



* For Fiscal Year 01/01/2014 to 12/31/2014

* Warrant Date 12/11/2013

Bill No. Sequence No.

000757 670

Page No.

670 1 of 1

MAKE CHECKS PAYABLE TO:

Freedom Tax Collector 1188 Eagle Street POB 89 Sandusky, NY 14133

716-492-0961 ext 1

TO PAY IN PERSON

1188 Eagle St Mon 9:00AM-1PM Wed 1-4PM (Jan only)

Thurs 1-4PM (Jan only) & 6-9PM

Fri 9:00AM-1PM Sat 9:00AM - Noon

Manthey Robert W Manthey Loretta 11786 Rte 98 Freedom, NY 14065

SWIS S/B/L ADDRESS & LEGAL DESCRIPTION & CK DIGIT

044200 6.003-1-16 Address: 11786 Rte 98 **Town of:** Freedom

School: Yorkshire/pioneer

NYS Tax & Finance School District Code:

280 - Res Multiple Roll Sect. 1
Parcel Acreage: 1.14

107,300

100.00

107,300

Account No. 0426

Bank Code

Estimated State Aid: CNTY 19,991,024

TOWN 101,000

PROPERTY TAXPAYER'S BILL OF RIGHTS

The Total Assessed Value of this property is:

The **Uniform Percentage of Value** used to establish assessments in your municipality was:

The assessor estimates the **Full Market Value** of this property **as of July 1, 2012 was:**

If you feel your assessment is too high, you have the right to seek a reduction in the future. For further information, please talk to your assessor or go to www.cattco.org/real_property. Please note that the period for filing complaints

on the above assessment has passed.

Exemption	Value	Tax Purpose	Full Value Estimate	Exemption	Value	Tax Purpose	Full Value Estimate
Exchiption	v aruc	Tux Turpose	I dii value Estillate	Excliption	v aruc	Tax Turpose	Tull value Estillate

PROPERTY TAXE	<u>S</u>		% Change From	Taxable Assessed Value or Units	Rates per \$1000	
Taxing Purpose		Total Tax Levy	Prior Year		or per Unit	Tax Amount
County Tax - 2014		974,852	6.0	107,300.00	8.311893	891.87
Medicaid		572,071	-1.1	107,300.00	4.877657	523.37
Town Tax - 2014		470,669	0.5	107,300.00	4.008312	430.09
Arcade Fire	TOTAL	51,819	8.6	107,300.00	.610259	65.48
If 65 or over, and this	s is your prima	ry residence, you may be				
eligible for a Sr. Citiz	zen exemption.	You must apply by 3/1.				
For more information	n, call your asso	essor at 716/492-0961				

Property description(s): 07 06 04

renaity/interest	Amount	Total Due
0.00	1,910.81	1,910.81
19.11	1,910.81	1,929.92
38.22	1,910.81	1,949.03
	0.00 19.11	0.00 1,910.81 19.11 1,910.81

TOTAL TAXES DUE

\$1,910.81

Apply For Third Party Notification By: 12/15/2014

Taxes paid by _____CA CH

CHECK BOX [] AND RETURN ENTIRE BILL FOR RECEIPT

Bill No. 000757 2014 TOWN & COUNTY TAXES 044200 RECEIVER'S STUB 6.003-1-16 Town of: Freedom Pay By: 01/31/2014 **Bank Code** 0.00 1.910.81 1.910.81 School: Yorkshire/pioneer 02/28/2014 19.11 1,910.81 1,929.92 Property Address: 11786 Rte 98 TOTAL TAXES DUE 03/31/2014 38.22 1,910.81 1,949.03 \$1,910.81

Manthey Robert W Manthey Loretta 11786 Rte 98 Freedom, NY 14065



* For Fiscal Year 01/01/2014 to 12/31/2014

* Warrant Date 12/11/2013

Bill No. Sequence No.

1.25

000758

Page No.

MAKE CHECKS PAYABLE TO:

Freedom Tax Collector 1188 Eagle Street POB 89 Sandusky, NY 14133

716-492-0961 ext 1

TO PAY IN PERSON

1188 Eagle St Mon 9:00AM-1PM Wed 1-4PM (Jan only)

Thurs 1-4PM (Jan only) & 6-9PM

Fri 9:00AM-1PM Sat 9:00AM - Noon

Mapes Rex A Mapes Elaine L PO Box 226 Franklinville, NY 14737

SWIS S/B/L ADDRESS & LEGAL DESCRIPTION & CK DIGIT

14.003-1-14.2 044200

Address: Cross Rd Town of: Freedom

Yorkshire/pioneer School:

NYS Tax & Finance School District Code:

314 - Rural vac<10 Roll Sect. 1

Parcel Acreage:

Account No.

Bank Code

CNTY 19,991,024 **Estimated State Aid:**

8,400

8,400

100.00

TOWN 101,000

PROPERTY TAXPAYER'S BILL OF RIGHTS

The Total Assessed Value of this property is:

The Uniform Percentage of Value used to establish assessments in your municipality was:

The assessor estimates the Full Market Value of this property as of July 1, 2012 was:

If you feel your assessment is too high, you have the right to seek a reduction in the future. For further information, please talk to your assessor or go to www.cattco.org/real_property. Please note that the period for filing complaints on the above assessment has passed.

For more information, call your assessor at 716/492-0961

Value Tax Purpose Full Value Estimate Value Exemption Exemption Tax Purpose Full Value Estimate

PROPERTY TAXES			% Change From	Taxable Assessed Value or Units	Rates per \$1000		
Taxing Purpose		Total Tax Levy	Prior Year		or per Unit	Tax Amount	
County Tax - 2014		974,852	6.0	8,400.00	8.311893	69.82	
Medicaid		572,071	-1.1	8,400.00	4.877657	40.97	
Town Tax - 2014		470,669	0.5	8,400.00	4.008312	33.67	
Famersville Fire	TOTAL	20,463	15.3	8,400.00	1.016363	8.54	
If 65 or over, and this is your primary residence, you may be							
eligible for a Sr. Citizen	exemption.	You must apply by 3/1.					

Property description(s): 27 06 03

Penalty/Interest	<u>Amount</u>	Total Due
0.00	153.00	153.00
1.53	153.00	154.53
3.06	153.00	156.06
	0.00 1.53	0.00 153.00 1.53 153.00

TOTAL TAXES DUE

\$153.00

Apply For Third Party Notification By: 12/15/2014

CHECK BOX [] AND RETURN ENTIRE BILL FOR RECEIPT

Bill No. 2014 TOWN & COUNTY TAXES 000758 044200 14.003-1-14.2 RECEIVER'S STUB Town of: Freedom Pay By: 01/31/2014 **Bank Code** 0.00 153.00 153.00 School: Yorkshire/pioneer 02/28/2014 1.53 153.00 154.53 Property Address: TOTAL TAXES DUE Cross Rd 03/31/2014 3.06 153.00 156.06 \$153.00

Mapes Rex A Mapes Elaine L PO Box 226 Franklinville, NY 14737



* For Fiscal Year 01/01/2014 to 12/31/2014

* Warrant Date 12/11/2013

Bill No. Sequence No.

000759 672

Page No. 1 of 1

MAKE CHECKS PAYABLE TO:

Freedom Tax Collector 1188 Eagle Street POB 89 Sandusky, NY 14133

716-492-0961 ext 1

TO PAY IN PERSON

1188 Eagle St Mon 9:00AM-1PM

Wed 1-4PM (Jan only)

Thurs 1-4PM (Jan only) & 6-9PM

Fri 9:00AM-1PM Sat 9:00AM - Noon

Marble Darin L May Bonnie 2382 Strong Rd Delevan, NY 14042

SWIS S/B/L ADDRESS & LEGAL DESCRIPTION & CK DIGIT

22.002-1-35 044200 Address: 2382 Strong Rd

Town of: Freedom

School: Yorkshire/pioneer

NYS Tax & Finance School District Code:

84,100

100.00

84,100

210 - 1 Family Res Roll Sect. 1

1.85

Parcel Acreage: Account No.

Estimated State Aid:

Bank Code

CNTY 19,991,024

TOWN 101,000

PROPERTY TAXPAYER'S BILL OF RIGHTS

The Total Assessed Value of this property is:

For more information, call your assessor at 716/492-0961

The Uniform Percentage of Value used to establish assessments in your municipality was:

The assessor estimates the Full Market Value of this property as of July 1, 2012 was:

If you feel your assessment is too high, you have the right to seek a reduction in the future. For further information,

please talk to your assessor or go to www.cattco.org/real_property. Please note that the period for filing complaints on the above assessment has passed.

Value Tax Purpose Full Value Estimate Value Exemption Exemption Tax Purpose Full Value Estimate

PROPERTY TAXE	<u>ES</u>		% Change From	Taxable Assessed Value or Units	Rates per \$1000			
Taxing Purpose		Total Tax Levy	Prior Year	14.14.0 12.55.55.0 V 4.14.0 02 01.14.5	or per Unit	Tax Amount		
County Tax - 2014		974,852	6.0	84,100.00	8.311893	699.03		
Medicaid		572,071	-1.1	84,100.00	4.877657	410.21		
Town Tax - 2014		470,669	0.5	84,100.00	4.008312	337.10		
Delevan Fire	TOTAL	9,000	0.0	84,100.00	.386094	32.47		
If 65 or over, and thi	If 65 or over, and this is your primary residence, you may be							
eligible for a Sr. Citi	zen exemption.	You must apply by 3/1.						

Property description(s): 25 06 04

PENALTY SCHEDULE	Penalty/Interest	Amount	Total Due	
Due By: 01/31/2014	0.00	1,478.81	1,478.81	
02/28/2014	14.79	1,478.81	1,493.60	
03/31/2014	29.58	1.478.81	1,508.39	

TOTAL TAXES DUE

\$1,478.81

Apply For Third Party Notification By: 12/15/2014

2382 Strong Rd

CHECK BOX [] AND RETURN ENTIRE BILL FOR RECEIPT

2014 TOWN & COUNTY TAXES RECEIVER'S STUB Freedom Town of: School: Yorkshire/pioneer

Pay By: 01/31/2014 0.00 02/28/2014 14.79

29.58

03/31/2014

1,478.81 1,478.81 1,478.81

1,478.81 1,493.60 1,508.39

Bill No. 000759 044200 22.002-1-35

Bank Code

TOTAL TAXES DUE \$1,478.81

Marble Darin L May Bonnie 2382 Strong Rd Delevan, NY 14042

Property Address:



* For Fiscal Year 01/01/2014 to 12/31/2014

* Warrant Date 12/11/2013

Bill No. Sequence No.

000761 673

Page No.

1 of 1

MAKE CHECKS PAYABLE TO:

Freedom Tax Collector 1188 Eagle Street POB 89 Sandusky, NY 14133

716-492-0961 ext 1

TO PAY IN PERSON

1188 Eagle St Mon 9:00AM-1PM Wed 1-4PM (Jan only)

Thurs 1-4PM (Jan only) & 6-9PM

Fri 9:00AM-1PM Sat 9:00AM - Noon

Marble Martha 11331 Rte 98 Freedom, NY 14065

SWIS S/B/L ADDRESS & LEGAL DESCRIPTION & CK DIGIT

14.001-3-29.2 044200 Address: 11331 Rte 98 Town of: Freedom

School: Yorkshire/pioneer

NYS Tax & Finance School District Code:

23,200

100.00

23,200

270 - Mfg housing Roll Sect. 1 **Parcel Dimensions:** 210.00 X 169.00

Account No.

Bank Code

Estimated State Aid:

CNTY 19,991,024

TOWN 101,000

PROPERTY TAXPAYER'S BILL OF RIGHTS

The Total Assessed Value of this property is:

The Uniform Percentage of Value used to establish assessments in your municipality was:

The assessor estimates the Full Market Value of this property as of July 1, 2012 was:

If you feel your assessment is too high, you have the right to seek a reduction in the future. For further information, please talk to your assessor or go to www.cattco.org/real_property. Please note that the period for filing complaints

on the above assessment has passed.

For more information, call your assessor at 716/492-0961

on the above assessment has passed.								
Exemption	<u>Value</u> <u>Tax Purpose</u>	Full Value Estimate	<u>Exemption</u>	Value <u>Tax Purpose</u>	Full Value Estimate			
Aged C/t/s	11 600 COUNTY	11 600	Aged C/t/s	11 600 TOWN	11 600			

PROPERTY TAX	<u>ES</u>		% Change From	Taxable Assessed Value or Units	Rates per \$1000	
Taxing Purpose		Total Tax Levy	Prior Year	Tunuse Tablessed Value of Chills	or per Unit	Tax Amount
County Tax - 2014		974,852	6.0	11,600.00	8.311893	96.42
Medicaid		572,071	-1.1	11,600.00	4.877657	56.58
Town Tax - 2014		470,669	0.5	11,600.00	4.008312	46.50
Arcade Fire	TOTAL	51,819	8.6	23,200.00	.610259	14.16
If 65 or over, and th	nis is your prima	ry residence, you may be				
eligible for a Sr. Cit	tizen exemption.	You must apply by 3/1.				

Property description(s): 37 06 03

PENALTY SCHEDULE	Penalty/Interest	<u>Amount</u>	Total Due
Due By: 01/31/2014	0.00	213.66	213.66
02/28/2014	2.14	213.66	215.80
03/31/2014	4.27	213.66	217.93

TOTAL TAXES DUE

\$213.66

Apply For Third Party Notification By: 12/15/2014

CHECK BOX [] AND RETURN ENTIRE BILL FOR RECEIPT

Bill No. 000761 2014 TOWN & COUNTY TAXES 044200 14.001-3-29.2 RECEIVER'S STUB Town of: Freedom Pay By: 01/31/2014 **Bank Code** 0.00 213.66 213.66 School: Yorkshire/pioneer 02/28/2014 2.14 213.66 215.80 Property Address: 11331 Rte 98 TOTAL TAXES DUE 03/31/2014 217.93 4.27 213.66 \$213.66

Marble Martha 11331 Rte 98 Freedom, NY 14065



* For Fiscal Year 01/01/2014 to 12/31/2014

* Warrant Date 12/11/2013

Bill No. Sequence No.

53.40

000762 674

Page No.

1 of 1

MAKE CHECKS PAYABLE TO:

Freedom Tax Collector 1188 Eagle Street POB 89 Sandusky, NY 14133

716-492-0961 ext 1

TO PAY IN PERSON

1188 Eagle St Mon 9:00AM-1PM

Wed 1-4PM (Jan only)

Thurs 1-4PM (Jan only) & 6-9PM

Fri 9:00AM-1PM Sat 9:00AM - Noon

Marek Joseph S Jr PO Box 945 Arcade, NY 14009

SWIS S/B/L ADDRESS & LEGAL DESCRIPTION & CK DIGIT

13.002-1-2.3 044200

Address: 11412 Bixby Hill Rd

Town of: Freedom

School: Yorkshire/pioneer

NYS Tax & Finance School District Code:

146,400

100.00

146,400

240 - Rural res Roll Sect. 1

Parcel Acreage:

Account No. 1308

Bank Code

Estimated State Aid:

CNTY 19,991,024 TOWN 101,000

PROPERTY TAXPAYER'S BILL OF RIGHTS

The Total Assessed Value of this property is:

The Uniform Percentage of Value used to establish assessments in your municipality was:

The assessor estimates the Full Market Value of this property as of July 1, 2012 was:

If you feel your assessment is too high, you have the right to seek a reduction in the future. For further information, please talk to your assessor or go to www.cattco.org/real_property. Please note that the period for filing complaints

on the above assessment has passed.

eligible for a Sr. Citizen exemption. You must apply by 3/1. For more information, call your assessor at 716/492-0961

Value Tax Purpose Full Value Estimate Value Exemption Exemption Tax Purpose Full Value Estimate

PROPERTY TAXES Taxing Purpose		Total Tax Levy	% Change From <u>Prior Year</u>	Taxable Assessed Value or Units	Rates per \$1000 or per Unit	Tax Amount
County Tax - 2014		974,852	6.0	146,400.00	8.311893	1,216.86
Medicaid		572,071	-1.1	146,400.00	4.877657	714.09
Town Tax - 2014		470,669	0.5	146,400.00	4.008312	586.82
Delevan Fire	TOTAL	9,000	0.0	146,400.00	.386094	56.52
If 65 or over, and this is	your primary	residence, you may be				

Property description(s): 22 06 04

Penaity/Interest	<u>Amount</u>	<u> 1 otal Due</u>
0.00	2,574.29	2,574.29
25.74	2,574.29	2,600.03
51.49	2,574.29	2,625.78
	25.74	0.00 2,574,29 25.74 2,574.29

TOTAL TAXES DUE

\$2,574.29

Apply For Third Party Notification By: 12/15/2014

Freedom

Yorkshire/pioneer

11412 Bixby Hill Rd

CHECK BOX [] AND RETURN ENTIRE BILL FOR RECEIPT

2014 TOWN & COUNTY TAXES

RECEIVER'S STUB Pay By: 01/31/2014 0.00

2,574.29 2,574.29 02/28/2014 25.74 2,574.29 2,600.03 03/31/2014 51.49 2,574.29 2,625.78

Bill No. 000762 044200 13.002-1-2.3

Bank Code

TOTAL TAXES DUE

\$2,574.29

Marek Joseph S Jr PO Box 945 Arcade, NY 14009

Property Address:

Town of:

School:



* For Fiscal Year 01/01/2014 to 12/31/2014

* Warrant Date 12/11/2013

Bill No. Sequence No.

000763

Page No.

675 1 of 1

MAKE CHECKS PAYABLE TO:

Freedom Tax Collector 1188 Eagle Street POB 89 Sandusky, NY 14133

716-492-0961 ext 1

TO PAY IN PERSON 1188 Eagle St Mon 9:00AM-1PM

Wed 1-4PM (Jan only)

Thurs 1-4PM (Jan only) & 6-9PM

Fri 9:00AM-1PM Sat 9:00AM - Noon

Martin Gerald T Martin Carol A 15296 Mulberry Ct Stephens City, VA 22655 SWIS S/B/L ADDRESS & LEGAL DESCRIPTION & CK DIGIT

14.004-1-14.2 044200

Address: 10837 East Co Line/Tower Rd

Town of: Freedom

School: Yorkshire/pioneer

NYS Tax & Finance School District Code:

210 - 1 Family Res Roll Sect. 1 Parcel Acreage: 4.95

Account No.

Bank Code

CNTY 19,991,024 **Estimated State Aid:**

TOWN 101,000

PROPERTY TAXPAYER'S BILL OF RIGHTS

The Total Assessed Value of this property is:

95,800 The Uniform Percentage of Value used to establish assessments in your municipality was: 100.00 The assessor estimates the Full Market Value of this property as of July 1, 2012 was: 95,800

If you feel your assessment is too high, you have the right to seek a reduction in the future. For further information, please talk to your assessor or go to www.cattco.org/real_property. Please note that the period for filing complaints

on the above assessment has passed.

Exemption	<u>Value</u>	Tax Purpose	Full Value Estimate	Exemption	Value	Tax Purpose	Full Value Estimate
------------------	--------------	-------------	---------------------	------------------	-------	-------------	---------------------

PROPERTY TAXES <u>Taxing Purpose</u>	Total Tax Levy	% Change From <u>Prior Year</u>	Taxable Assessed Value or Units	Rates per \$1000 or per Unit	Tax Amount
County Tax - 2014	974,852	6.0	95,800.00	8.311893	796.28
Medicaid	572,071	-1.1	95,800.00	4.877657	467.28
Town Tax - 2014	470,669	0.5	95,800.00	4.008312	384.00
School Relevy					1,453.08
Arcade Fire TOTAL	51,819	8.6	95,800.00	.610259	58.46
If 65 or over, and this is your pr	imary residence, you may be				
11 11 1 0 0 011					

eligible for a Sr. Citizen exemption. You must apply by 3/1. For more information, call your assessor at 716/492-0961 Taxes from one or more prior levies remain due and owing as of 12/10/12. For payment information contact the County Treasurers

Office at 716/701-3296 or 716/938-2290.

CONTINUED FAILURE TO PAY ALL OF THE TAXES LEVIED AGAINST THE

PROPERTY WILL RESULT IN THE LOSS OF YOUR PROPERTY.

Property description(s): 04 06 03

Penalty/Interest	<u>Amount</u>	Total Due
0.00	3,159.10	3,159.10
31.59	3,159.10	3,190.69
63.18	3,159.10	3,222.28
	0.00 31.59	0.00 3,159.10 31.59 3,159.10

TOTAL TAXES DUE

\$3,159.10

000763

\$3,159.10

Bill No.

Apply For Third Party Notification By: 12/15/2014

CHECK BOX [] AND RETURN ENTIRE BILL FOR RECEIPT

2014 TOWN & COUNTY TAXES RECEIVER'S STUB Town of: Freedom Pay By: 01/31/2014 0.00 3.159.10 3.159.10 School: Yorkshire/pioneer 02/28/2014 31.59 3,159.10 3,190.69 Property Address: 10837 East Co Line/Tower Rd

Martin Gerald T Martin Carol A 15296 Mulberry Ct Stephens City, VA 22655

044200 14.004-1-14.2 **Bank Code** TOTAL TAXES DUE 3,222.28 03/31/2014 3,159.10 63.18 ** Prior Taxes Due **



* For Fiscal Year 01/01/2014 to 12/31/2014

* Warrant Date 12/11/2013

Bill No. Sequence No.

000766

Page No.

676 1 of 1

MAKE CHECKS PAYABLE TO:

Freedom Tax Collector

1188 Eagle Street POB 89 Sandusky, NY 14133

716-492-0961 ext 1

TO PAY IN PERSON

1188 Eagle St Mon 9:00AM-1PM

Wed 1-4PM (Jan only)

Thurs 1-4PM (Jan only) & 6-9PM

Fri 9:00AM-1PM Sat 9:00AM - Noon

Martin Roger A Martin Marie 408 Osmun Rd

Farmersville, NY 14060

SWIS S/B/L ADDRESS & LEGAL DESCRIPTION & CK DIGIT

23.002-2-5 044200 Address: 408 Osmun Rd

Town of: Freedom Yorkshire/pioneer School:

NYS Tax & Finance School District Code:

141.000

100.00

141,000

280 - Res Multiple Roll Sect. 1

2.16

Parcel Acreage:

Account No.

Bank Code

Estimated State Aid:

CNTY 19,991,024

TOWN 101,000

PROPERTY TAXPAYER'S BILL OF RIGHTS

The Total Assessed Value of this property is:

The Uniform Percentage of Value used to establish assessments in your municipality was:

The assessor estimates the Full Market Value of this property as of July 1, 2012 was:

If you feel your assessment is too high, you have the right to seek a reduction in the future. For further information, please talk to your assessor or go to www.cattco.org/real_property. Please note that the period for filing complaints

on the above assessment has passed.

For more information, call your assessor at 716/492-0961

Value Tax Purpose Full Value Estimate Value Exemption Exemption Tax Purpose Full Value Estimate

PROPERTY TAXES <u>Taxing Purpose</u>	Total Tax Levy	% Change From <u>Prior Year</u>	Taxable Assessed Value or Units	Rates per \$1000 or per Unit	Tax Amount
County Tax - 2014	974,852	6.0	141,000.00	8.311893	1,171.98
Medicaid	572,071	-1.1	141,000.00	4.877657	687.75
Town Tax - 2014	470,669	0.5	141,000.00	4.008312	565.17
Famersville Fire TOTAL	20,463	15.3	141,000.00	1.016363	143.31
If 65 or over, and this is your primar	y residence, you may be				
eligible for a Sr. Citizen exemption.	You must apply by 3/1.				

Property description(s): 09/17 06 03

PENALTY SCHEDULE	Penalty/Interest	Amount	Total Due	
Due By: 01/31/2014	0.00	2,568.21	2,568.21	
02/28/2014	25.68	2,568.21	2,593.89	
03/31/2014	51.36	2,568.21	2,619,57	

TOTAL TAXES DUE

\$2,568.21

000766

23.002-2-5

\$2,568.21

Bill No.

044200

TOTAL TAXES DUE

Bank Code

Apply For Third Party Notification By: 12/15/2014

CHECK BOX [] AND RETURN ENTIRE BILL FOR RECEIPT

2014 TOWN & COUNTY TAXES RECEIVER'S STUB

Pay By: 01/31/2014 0.00 2.568.21 2,568,21 02/28/2014 25.68 2,568.21 2,593.89 03/31/2014 51.36 2,568.21 2,619.57

Martin Roger A Martin Marie 408 Osmun Rd Farmersville, NY 14060

Freedom

Yorkshire/pioneer

408 Osmun Rd

Town of:

School:

Property Address:



* For Fiscal Year 01/01/2014 to 12/31/2014

* Warrant Date 12/11/2013

Bill No. Sequence No.

000767

Roll Sect. 1

Page No.

677 1 of 1

MAKE CHECKS PAYABLE TO:

Freedom Tax Collector 1188 Eagle Street POB 89 Sandusky, NY 14133

716-492-0961 ext 1

TO PAY IN PERSON

1188 Eagle St Mon 9:00AM-1PM Wed 1-4PM (Jan only)

Thurs 1-4PM (Jan only) & 6-9PM

Fri 9:00AM-1PM Sat 9:00AM - Noon

Martzolf Mark Martzolf Tracey 5305 William Št Lancaster, NY 14086

SWIS S/B/L ADDRESS & LEGAL DESCRIPTION & CK DIGIT

6.004-1-45 044200 Address: Hughes Rd Town of: Freedom

School: Yorkshire/pioneer

NYS Tax & Finance School District Code:

69,200

100.00

69,200

312 - Vac w/imprv Parcel Acreage: 91.43

Account No.

Bank Code

Estimated State Aid:

CNTY 19,991,024

TOWN 101,000

PROPERTY TAXPAYER'S BILL OF RIGHTS

The Total Assessed Value of this property is:

The Uniform Percentage of Value used to establish assessments in your municipality was: The assessor estimates the Full Market Value of this property as of July 1, 2012 was:

If you feel your assessment is too high, you have the right to seek a reduction in the future. For further information, please talk to your assessor or go to www.cattco.org/real_property. Please note that the period for filing complaints

on the above assessment has passed.

For more information, call your assessor at 716/492-0961

Exemption	<u>Value</u>	Tax Purpose	Full Value Estimate	Exemption	Value	Tax Purpose	Full Value Estimate
------------------	--------------	-------------	---------------------	------------------	-------	-------------	---------------------

PROPERTY TAX Taxing Purpose	<u>ES</u>	<u>Total Tax Levy</u>	% Change From <u>Prior Year</u>	Taxable Assessed Value or Units	Rates per \$1000 or per Unit	Tax Amount
County Tax - 2014		974,852	6.0	69,200.00	8.311893	575.18
Medicaid		572,071	-1.1	69,200.00	4.877657	337.53
Town Tax - 2014		470,669	0.5	69,200.00	4.008312	277.38
Arcade Fire	TOTAL	51,819	8.6	69,200.00	.610259	42.23
If 65 or over, and this is your primary residence, you may be						
eligible for a Sr. Citizen exemption. You must apply by 3/1.						

Property description(s): 22/23 06 03

renaity/interest	Amount	1 otal Due	r
0.00	1,232.32	1,232.32	
12.32	1,232.32	1,244.64	
24.65	1,232.32	1,256.97	
	0.00 12.32	0.00 1,232.32 12.32 1,232.32	0.00 1,232.32 1,232.32 12.32 1,232.32 1,244.64

TOTAL TAXES DUE

\$1,232.32

Apply For Third Party Notification By: 12/15/2014

CHECK BOX [] AND RETURN ENTIRE BILL FOR RECEIPT

Bill No. 2014 TOWN & COUNTY TAXES 000767 044200 RECEIVER'S STUB 6.004-1-45 Town of: Freedom Pay By: 01/31/2014 **Bank Code** 0.00 1,232,32 1,232,32 School: Yorkshire/pioneer 02/28/2014 12.32 1,232.32 1,244.64 TOTAL TAXES DUE Property Address: Hughes Rd 03/31/2014 24.65 1,232.32 1,256.97 \$1,232.32

Martzolf Mark Martzolf Tracey 5305 William St Lancaster, NY 14086



* For Fiscal Year 01/01/2014 to 12/31/2014

Bill No. Sequence No.

000769 679

Page No.

1 of 1

* Warrant Date 12/11/2013

MAKE CHECKS PAYABLE TO:

Freedom Tax Collector 1188 Eagle Street POB 89 Sandusky, NY 14133

716-492-0961 ext 1

TO PAY IN PERSON

Wed 1-4PM (Jan only)

Thurs 1-4PM (Jan only) & 6-9PM

1188 Eagle St Mon 9:00AM-1PM

Fri 9:00AM-1PM Sat 9:00AM - Noon

Mason Milton V & Audrey E

453 Bray Rd Arcade, NY 14009 SWIS S/B/L ADDRESS & LEGAL DESCRIPTION & CK DIGIT

6.004-1-4.23 044200 Address: 453 Bray Rd Town of: Freedom

School: Yorkshire/pioneer

NYS Tax & Finance School District Code:

119,500

210 - 1 Family Res Roll Sect. 1 Parcel Acreage: 1.95

Account No.

Bank Code

Estimated State Aid:

CNTY 19,991,024

TOWN 101,000

PROPERTY TAXPAYER'S BILL OF RIGHTS

The Total Assessed Value of this property is:

For more information, call your assessor at 716/492-0961

The Uniform Percentage of Value used to establish assessments in your municipality was:

100.00 The assessor estimates the Full Market Value of this property as of July 1, 2012 was: 119,500

If you feel your assessment is too high, you have the right to seek a reduction in the future. For further information, please talk to your assessor or go to www.cattco.org/real_property. Please note that the period for filing complaints on the above assessment has passed.

Exemption	<u>Value Tax Purpose</u> <u>Full Value Estimate</u>	<u>Exemption</u>	<u>Value</u> <u>Tax Purpose</u>	Full Value Estimate
Cvet C/t	20,000 COUNTY/TOWN 20,000	Aged C/t	24,875 COUNTY	24,875
Aged C/t	24,875 TOWN 24,875			

PROPERTY TAX	<u>ES</u>		% Change From	Taxable Assessed Value or Units	Rates per \$1000	
Taxing Purpose		Total Tax Levy	Prior Year		or per Unit	Tax Amount
County Tax - 2014		974,852	6.0	74,625.00	8.311893	620.28
Medicaid		572,071	-1.1	74,625.00	4.877657	364.00
Town Tax - 2014		470,669	0.5	74,625.00	4.008312	299.12
Arcade Fire	TOTAL	51,819	8.6	119,500.00	.610259	72.93
If 65 or over, and this is your primary residence, you may be						
eligible for a Sr. Citizen exemption. You must apply by 3/1.						

Property description(s): 16 06 03

PENALTY SCHEDULE	Penalty/Interest	Amount	Total Due
Due By: 01/31/2014	0.00	1,356.33	1,356.33
02/28/2014	13.56	1,356.33	1,369.89
03/31/2014	27.13	1.356.33	1.383.46

TOTAL TAXES DUE

\$1,356.33

Apply For Third Party Notification By: 12/15/2014

CHECK BOX [] AND RETURN ENTIRE BILL FOR RECEIPT

Bill No. 000769 2014 TOWN & COUNTY TAXES 044200 6.004-1-4.23 RECEIVER'S STUB Freedom Town of: Pay By: 01/31/2014 **Bank Code** 0.00 1.356.33 1.356.33 School: Yorkshire/pioneer 02/28/2014 13.56 1,356.33 1,369.89 Property Address: 453 Bray Rd TOTAL TAXES DUE 03/31/2014 27.13 1,356.33 1,383.46 \$1,356.33

Mason Milton V & Audrey E 453 Bray Rd

Arcade, NY 14009



* For Fiscal Year 01/01/2014 to 12/31/2014

* Warrant Date 12/11/2013

Bill No. Sequence No.

7.85

000770

Page No.

680 1 of 1

MAKE CHECKS PAYABLE TO:

Freedom Tax Collector 1188 Eagle Street POB 89 Sandusky, NY 14133

716-492-0961 ext 1

TO PAY IN PERSON

1188 Eagle St Mon 9:00AM-1PM Wed 1-4PM (Jan only)

Thurs 1-4PM (Jan only) & 6-9PM

Fri 9:00AM-1PM Sat 9:00AM - Noon

Mason Steven A 1832 Edmunds Rd Freedom, NY 14065

SWIS S/B/L ADDRESS & LEGAL DESCRIPTION & CK DIGIT

13.004-1-6.6 044200

Address: 1832 Edmunds Rd

Town of: Freedom

School: Yorkshire/pioneer

NYS Tax & Finance School District Code:

129,600

100.00

129,600

210 - 1 Family Res Roll Sect. 1

Parcel Acreage: Account No.

Bank Code

Estimated State Aid:

CNTY 19,991,024

TOWN 101,000

PROPERTY TAXPAYER'S BILL OF RIGHTS

The Total Assessed Value of this property is:

The Uniform Percentage of Value used to establish assessments in your municipality was:

The assessor estimates the Full Market Value of this property as of July 1, 2012 was:

If you feel your assessment is too high, you have the right to seek a reduction in the future. For further information, please talk to your assessor or go to www.cattco.org/real_property. Please note that the period for filing complaints

on the above assessment has passed.

For more information, call your assessor at 716/492-0961

Value Tax Purpose Full Value Estimate Value Exemption Exemption Tax Purpose Full Value Estimate

PROPERTY TAX Taxing Purpose	<u>ES</u>	Total Tax Levy	% Change From <u>Prior Year</u>	Taxable Assessed Value or Units	Rates per \$1000 or per Unit	Tax Amount
County Tax - 2014		974,852	6.0	129,600.00	8.311893	1,077.22
Medicaid		572,071	-1.1	129,600.00	4.877657	632.14
Town Tax - 2014		470,669	0.5	129,600.00	4.008312	519.48
Arcade Fire	TOTAL	51,819	8.6	129,600.00	.610259	79.09
If 65 or over, and this is your primary residence, you may be						
eligible for a Sr. Citizen exemption. You must apply by 3/1.						

Property description(s): 12/13 06 04

Penaity/Interest	Amount	<u> 1 otai Due</u>
0.00	2,307.93	2,307.93
23.08	2,307.93	2,331.01
46.16	2,307.93	2,354.09
	0.00 23.08	0.00 2,307.93 23.08 2,307.93

TOTAL TAXES DUE

46.16

\$2,307.93

000770

\$2,307.93

Apply For Third Party Notification By: 12/15/2014

2,354.09

CHECK BOX [] AND RETURN ENTIRE BILL FOR RECEIPT

Bill No. 2014 TOWN & COUNTY TAXES 044200 13.004-1-6.6 RECEIVER'S STUB Freedom Pay By: 01/31/2014 **Bank Code** 0.00 2,307,93 2,307.93 Yorkshire/pioneer 02/28/2014 23.08 2,307.93 2,331.01 Property Address: 1832 Edmunds Rd TOTAL TAXES DUE

03/31/2014

Mason Steven A 1832 Edmunds Rd Freedom, NY 14065

Town of:

School:



2,307.93

* For Fiscal Year 01/01/2014 to 12/31/2014

* Warrant Date 12/11/2013

Bill No. Sequence No.

000771 681

Roll Sect. 1

Page No. 1 of 1

MAKE CHECKS PAYABLE TO:

Freedom Tax Collector 1188 Eagle Street POB 89 Sandusky, NY 14133

716-492-0961 ext 1

TO PAY IN PERSON

1188 Eagle St Mon 9:00AM-1PM

Wed 1-4PM (Jan only)

Thurs 1-4PM (Jan only) & 6-9PM

Fri 9:00AM-1PM Sat 9:00AM - Noon

Mason Steven A 1832 Edmonds Rd Freedom, NY 14065

SWIS S/B/L ADDRESS & LEGAL DESCRIPTION & CK DIGIT

22.002-1-6.1 044200

Address: 10507 Marble Springs Rd

Town of: Freedom

School: Yorkshire/pioneer

NYS Tax & Finance School District Code:

270 - Mfg housing 5.60

Parcel Acreage:

Account No.

Bank Code

CNTY 19,991,024 **Estimated State Aid:** 19,800

100.00

19,800

TOWN 101,000

PROPERTY TAXPAYER'S BILL OF RIGHTS

The Total Assessed Value of this property is:

The Uniform Percentage of Value used to establish assessments in your municipality was:

The assessor estimates the Full Market Value of this property as of July 1, 2012 was:

If you feel your assessment is too high, you have the right to seek a reduction in the future. For further information, please talk to your assessor or go to www.cattco.org/real_property. Please note that the period for filing complaints

on the above assessment has passed.

For more information, call your assessor at 716/492-0961

Value Tax Purpose Full Value Estimate Value Exemption Exemption Tax Purpose Full Value Estimate

PROPERTY TAXE <u>Taxing Purpose</u>	<u>S</u>	Total Tax Levy	% Change From <u>Prior Year</u>	Taxable Assessed Value or Units	Rates per \$1000 or per Unit	Tax Amount
County Tax - 2014		974,852	6.0	19,800.00	8.311893	164.58
Medicaid		572,071	-1.1	19,800.00	4.877657	96.58
Town Tax - 2014		470,669	0.5	19,800.00	4.008312	79.36
Delevan Fire	TOTAL	9,000	0.0	19,800.00	.386094	7.64
If 65 or over, and this is your primary residence, you may be						
eligible for a Sr. Citiz	zen exemption.	You must apply by 3/1.				

Property description(s): 19 06 04

Penalty/Interest	<u>Amount</u>	Total Due
0.00	348.16	348.16
3.48	348.16	351.64
6.96	348.16	355.12
	0.00 3.48	0.00 348.16 3.48 348.16

TOTAL TAXES DUE

\$348.16

Apply For Third Party Notification By: 12/15/2014

CHECK BOX [] AND RETURN ENTIRE BILL FOR RECEIPT

Bill No. 000771 2014 TOWN & COUNTY TAXES 044200 22.002-1-6.1 RECEIVER'S STUB Freedom Town of: 348.16 Bank Code Pay By: 01/31/2014 0.00 348.16 School: Yorkshire/pioneer 02/28/2014 3.48 348.16 351.64 Property Address: 10507 Marble Springs Rd TOTAL TAXES DUE 03/31/2014 6.96 348.16 355.12 \$348.16

Mason Steven A 1832 Edmonds Rd Freedom, NY 14065



* For Fiscal Year 01/01/2014 to 12/31/2014

* Warrant Date 12/11/2013

Bill No. Sequence No.

000772 682

Page No. 1 of 1

MAKE CHECKS PAYABLE TO:

Freedom Tax Collector 1188 Eagle Street POB 89 Sandusky, NY 14133

716-492-0961 ext 1

TO PAY IN PERSON

1188 Eagle St Mon 9:00AM-1PM

Wed 1-4PM (Jan only)

Thurs 1-4PM (Jan only) & 6-9PM

Fri 9:00AM-1PM Sat 9:00AM - Noon

Mattox Connie 10302 Osmun Rd Farmersville, NY 14060

SWIS S/B/L ADDRESS & LEGAL DESCRIPTION & CK DIGIT

23.002-1-1.2 044200

Address: 10301 Osmun Rd

Town of: Freedom

Yorkshire/pioneer School:

NYS Tax & Finance School District Code:

14,400

100.00

270 - Mfg housing Roll Sect. 1

Parcel Dimensions: 82.00 X 107.00

Account No.

Bank Code

Estimated State Aid:

CNTY 19,991,024

TOWN 101,000

PROPERTY TAXPAYER'S BILL OF RIGHTS

The Total Assessed Value of this property is:

The Uniform Percentage of Value used to establish assessments in your municipality was:

The assessor estimates the Full Market Value of this property as of July 1, 2012 was: 14,400 If you feel your assessment is too high, you have the right to seek a reduction in the future. For further information, please talk to your assessor or go to www.cattco.org/real_property. Please note that the period for filing complaints

on the above assessment has passed.

For more information, call your assessor at 716/492-0961

Value Tax Purpose Full Value Estimate Value Exemption Exemption Tax Purpose Full Value Estimate

PROPERTY TAXES			% Change From	Taxable Assessed Value or Units	Rates per \$1000	
Taxing Purpose		Total Tax Levy	Prior Year		or per Unit	Tax Amount
County Tax - 2014		974,852	6.0	14,400.00	8.311893	119.69
Medicaid		572,071	-1.1	14,400.00	4.877657	70.24
Town Tax - 2014		470,669	0.5	14,400.00	4.008312	57.72
Famersville Fire	TOTAL	20,463	15.3	14,400.00	1.016363	14.64
If 65 or over, and this is your primary residence, you may be						
eligible for a Sr. Citizen exemption. You must apply by 3/1.						

Property description(s): 18 06 03

Penalty/Interest	<u>Amount</u>	<u> 1 otai Due</u>
0.00	262.29	262.29
2.62	262.29	264.91
5.25	262.29	267.54
	0.00 2.62	0.00 262.29 2.62 262.29

TOTAL TAXES DUE

\$262.29

Apply For Third Party Notification By: 12/15/2014

CHECK BOX [] AND RETURN ENTIRE BILL FOR RECEIPT

Bill No. 2014 TOWN & COUNTY TAXES 000772 044200 23.002-1-1.2 RECEIVER'S STUB Town of: Freedom Pay By: 01/31/2014 **Bank Code** 0.00 262.29 262.29 School: Yorkshire/pioneer 02/28/2014 2.62 262.29 264.91 Property Address: 10301 Osmun Rd TOTAL TAXES DUE 267.54 03/31/2014 262.29 5.25 \$262.29

Mattox Connie 10302 Osmun Rd Farmersville, NY 14060



* For Fiscal Year 01/01/2014 to 12/31/2014

* Warrant Date 12/11/2013

Bill No. Sequence No.

000773 683

Page No.

1 of 1

MAKE CHECKS PAYABLE TO:

Freedom Tax Collector 1188 Eagle Street POB 89 Sandusky, NY 14133

716-492-0961 ext 1

TO PAY IN PERSON

1188 Eagle St Mon 9:00AM-1PM Wed 1-4PM (Jan only)

Thurs 1-4PM (Jan only) & 6-9PM

Fri 9:00AM-1PM Sat 9:00AM - Noon

Matuszak Harold Jr

Matuszak Karen

11487 Brown School House

Freedom, NY 14065

SWIS S/B/L ADDRESS & LEGAL DESCRIPTION & CK DIGIT

13.002-1-9.2 044200

11487 Brown School House Rd Address:

Town of: Freedom

School: Yorkshire/pioneer

NYS Tax & Finance School District Code:

156,100

100.00

156,100

240 - Rural res Roll Sect. 1

14.30

Parcel Acreage: Account No. 0800

Estimated State Aid:

Bank Code

CNTY 19,991,024

TOWN 101,000

PROPERTY TAXPAYER'S BILL OF RIGHTS

The Total Assessed Value of this property is:

The Uniform Percentage of Value used to establish assessments in your municipality was:

The assessor estimates the Full Market Value of this property as of July 1, 2012 was:

If you feel your assessment is too high, you have the right to seek a reduction in the future. For further information, please talk to your assessor or go to www.cattco.org/real_property. Please note that the period for filing complaints

on the above assessment has passed.

For more information, call your assessor at 716/492-0961

Value Tax Purpose Full Value Estimate Value Exemption Exemption Tax Purpose Full Value Estimate

PROPERTY TAX Taxing Purpose	<u>ES</u>	Total Tax Levy	% Change From <u>Prior Year</u>	Taxable Assessed Value or Units	Rates per \$1000 or per Unit	Tax Amount
County Tax - 2014		974,852	6.0	156,100.00	8.311893	1,297.49
Medicaid		572,071	-1.1	156,100.00	4.877657	761.40
Town Tax - 2014		470,669	0.5	156,100.00	4.008312	625.70
Arcade Fire	TOTAL	51,819	8.6	156,100.00	.610259	95.26
If 65 or over, and this is your primary residence, you may be						
eligible for a Sr. Citizen exemption. You must apply by 3/1.						

06 04 L/p 9	930-1003	Ff 747.00
Penalty/Interest	Amount	Total Due
0.00	2,779.85	2,779.85
27.80	2,779.85	2,807.65
55.60	2,779.85	2,835.45
	Penalty/Interest 0.00 27.80	Penalty/Interest Amount 0.00 2,779.85 27.80 2,779.85

TOTAL TAXES DUE

\$2,779.85

Apply For Third Party Notification By: 12/15/2014

11487 Brown School House Rd

CHECK BOX [] AND RETURN ENTIRE BILL FOR RECEIPT

2014 TOWN & COUNTY TAXES RECEIVER'S STUB

Pay By: 01/31/2014

02/28/2014

03/31/2014

0.00 2,779.85 27.80 2,779.85 55.60 2,779.85

2,779.85 2,807.65 2,835.45

Bill No. 000773 044200 13.002-1-9.2

Bank Code

TOTAL TAXES DUE

\$2,779.85

Matuszak Harold Jr Matuszak Karen 11487 Brown School House Freedom, NY 14065

Town of:

School:

Property Address:

Freedom

Yorkshire/pioneer



* For Fiscal Year 01/01/2014 to 12/31/2014

* Warrant Date 12/11/2013

Bill No. Sequence No.

Page No.

000774

684 1 of 1

MAKE CHECKS PAYABLE TO:

Freedom Tax Collector 1188 Eagle Street POB 89 Sandusky, NY 14133

716-492-0961 ext 1

TO PAY IN PERSON

1188 Eagle St Mon 9:00AM-1PM Wed 1-4PM (Jan only)

Thurs 1-4PM (Jan only) & 6-9PM

Fri 9:00AM-1PM Sat 9:00AM - Noon

May Raymond F May Cynthia J 193 Freedom Rd Freedom, NY 14065

SWIS S/B/L ADDRESS & LEGAL DESCRIPTION & CK DIGIT

14.002-2-12.5 044200 Address: 193 Freedom Rd

Town of: Freedom

School: Yorkshire/pioneer

NYS Tax & Finance School District Code:

92,400

100.00

92,400

210 - 1 Family Res Roll Sect. 1 Parcel Acreage: 1.15

Account No.

Bank Code

Estimated State Aid:

CNTY 19,991,024

TOWN 101,000

PROPERTY TAXPAYER'S BILL OF RIGHTS

The Total Assessed Value of this property is:

The Uniform Percentage of Value used to establish assessments in your municipality was: The assessor estimates the Full Market Value of this property as of July 1, 2012 was:

If you feel your assessment is too high, you have the right to seek a reduction in the future. For further information, please talk to your assessor or go to www.cattco.org/real_property. Please note that the period for filing complaints

on the above assessment has passed.

Exemption	<u>Value</u>	Tax Purpose	Full Value Estimate	Exemption	Value	Tax Purpose	Full Value Estimate
------------------	--------------	-------------	---------------------	------------------	-------	-------------	---------------------

PROPERTY TAXE Taxing Purpose	E <u>S</u>	Total Tax Levy	% Change From <u>Prior Year</u>	Taxable Assessed Value or Units	Rates per \$1000 or per Unit	Tax Amount
County Tax - 2014		974,852	6.0	92,400.00	8.311893	768.02
Medicaid		572,071	-1.1	92,400.00	4.877657	450.70
Town Tax - 2014		470,669	0.5	92,400.00	4.008312	370.37
School Relevy						953.51
Arcade Fire	TOTAL	51,819	8.6	92,400.00	.610259	56.39
If 65 or over, and this is your primary residence, you may be						
eligible for a Sr. Citi	zen exemption.	You must apply by 3/1.				
For more informatio	n, call your asse	ssor at 716/492-0961				

Property description(s): 05 06 03

renaity/interest	Amount	<u> 1 otai Due</u>	
0.00	2,598.99	2,598.99	
25.99	2,598.99	2,624.98	
51.98	2,598.99	2,650.97	
	0.00 25.99	0.00 2,598.99 25.99 2,598.99	0.00 2,598.99 2,598.99 25.99 2,598.99 2,624.98

TOTAL TAXES DUE

\$2,598.99

Apply For Third Party Notification By: 12/15/2014

CHECK BOX [] AND RETURN ENTIRE BILL FOR RECEIPT

Bill No. 2014 TOWN & COUNTY TAXES 000774 044200 14.002-2-12.5 RECEIVER'S STUB Town of: Freedom Pay By: 01/31/2014 **Bank Code** 0.00 2,598,99 2,598,99 School: Yorkshire/pioneer 02/28/2014 25.99 2,598.99 2,624.98 Property Address: 193 Freedom Rd TOTAL TAXES DUE 03/31/2014 51.98 2,598.99 2,650.97 \$2,598.99

May Raymond F May Cynthia J 193 Freedom Rd Freedom, NY 14065



* For Fiscal Year 01/01/2014 to 12/31/2014

* Warrant Date 12/11/2013

Bill No. Sequence No.

1.75

000775 685

Page No.

1 of 1

MAKE CHECKS PAYABLE TO:

Freedom Tax Collector 1188 Eagle Street POB 89 Sandusky, NY 14133

716-492-0961 ext 1

TO PAY IN PERSON

1188 Eagle St Mon 9:00AM-1PM Wed 1-4PM (Jan only)

Thurs 1-4PM (Jan only) & 6-9PM

Fri 9:00AM-1PM Sat 9:00AM - Noon

Mazur David Jr Mazur Christina 1716 Cheney Rd Freedom, NY 14065

SWIS S/B/L ADDRESS & LEGAL DESCRIPTION & CK DIGIT

13.002-1-27.8 044200 Address: 1716 Cheney Rd Town of: Freedom

School: Yorkshire/pioneer

NYS Tax & Finance School District Code:

210 - 1 Family Res Roll Sect. 1

Parcel Acreage: Account No.

Bank Code

CNTY 19,991,024 **Estimated State Aid:**

95,300

100.00

95,300

TOWN 101,000

PROPERTY TAXPAYER'S BILL OF RIGHTS

The Total Assessed Value of this property is:

The Uniform Percentage of Value used to establish assessments in your municipality was:

The assessor estimates the Full Market Value of this property as of July 1, 2012 was:

If you feel your assessment is too high, you have the right to seek a reduction in the future. For further information, please talk to your assessor or go to www.cattco.org/real_property. Please note that the period for filing complaints

on the above assessment has passed.

For more information, call your assessor at 716/492-0961

Value Tax Purpose Full Value Estimate Value Exemption Exemption Tax Purpose Full Value Estimate

PROPERTY TAX Taxing Purpose	<u>ES</u>	Total Tax Levy	% Change From <u>Prior Year</u>	Taxable Assessed Value or Units	Rates per \$1000 or per Unit	Tax Amount
County Tax - 2014		974,852	6.0	95,300.00	8.311893	792.12
Medicaid		572,071	-1.1	95,300.00	4.877657	464.84
Town Tax - 2014		470,669	0.5	95,300.00	4.008312	381.99
Arcade Fire	TOTAL	51,819	8.6	95,300.00	.610259	58.16
If 65 or over, and th	nis is your prima	ry residence, you may be				
eligible for a Sr. Cit	tizen exemption.	You must apply by 3/1.				

Property description(s): 14 06 04

PENALTY SCHEDULE	renaity/interest	Amount	<u> 10tai Due</u>
Due By: 01/31/2014	0.00	1,697.11	1,697.11
02/28/2014	16.97	1,697.11	1,714.08
03/31/2014	33.94	1,697.11	1,731.05

TOTAL TAXES DUE

\$1,697.11

Apply For Third Party Notification By: 12/15/2014

CHECK BOX [] AND RETURN ENTIRE BILL FOR RECEIPT

2014 TOWN & COUNTY TAXES RECEIVER'S STUB Freedom Town of: Pay By: 01/31/2014 0.00 1.697.11 School: Yorkshire/pioneer Property Address: 1716 Cheney Rd

1.697.11 02/28/2014 16.97 1,697.11 1,714.08 1,697.11 03/31/2014 33.94 1,731.05

TOTAL TAXES DUE

044200 13.002-1-27.8

Bill No.

Bank Code

\$1,697.11

000775

Mazur David Jr Mazur Christina 1716 Cheney Rd Freedom, NY 14065



* For Fiscal Year 01/01/2014 to 12/31/2014

* Warrant Date 12/11/2013

Bill No. Sequence No.

000776 686

Page No.

1 of 1

MAKE CHECKS PAYABLE TO:

Freedom Tax Collector 1188 Eagle Street POB 89 Sandusky, NY 14133

716-492-0961 ext 1

TO PAY IN PERSON

1188 Eagle St Mon 9:00AM-1PM

Wed 1-4PM (Jan only)

Thurs 1-4PM (Jan only) & 6-9PM

Fri 9:00AM-1PM Sat 9:00AM - Noon

Mazurchuk-Borth Karen A 7553 Scotland Rd Akron, NY 14001

SWIS S/B/L ADDRESS & LEGAL DESCRIPTION & CK DIGIT

13.002-1-3.8 044200

Address: 11310 Bixby Hill Rd

Town of: Freedom

School: Yorkshire/pioneer

NYS Tax & Finance School District Code:

260 - Seasonal res Roll Sect. 1

Parcel Acreage: 27.75

Account No. 1103

Bank Code

CNTY 19,991,024 **Estimated State Aid:**

59,000

TOWN 101,000

PROPERTY TAXPAYER'S BILL OF RIGHTS

The Total Assessed Value of this property is:

For more information, call your assessor at 716/492-0961

The Uniform Percentage of Value used to establish assessments in your municipality was: 100.00 The assessor estimates the Full Market Value of this property as of July 1, 2012 was: 59,000

If you feel your assessment is too high, you have the right to seek a reduction in the future. For further information, please talk to your assessor or go to www.cattco.org/real_property. Please note that the period for filing complaints on the above assessment has passed.

Value Tax Purpose Full Value Estimate Value Exemption Exemption Tax Purpose Full Value Estimate

PROPERTY TAXI Taxing Purpose	<u>ES</u>	Total Tax Levy	% Change From <u>Prior Year</u>	Taxable Assessed Value or Units	Rates per \$1000 or per Unit	Tax Amount
County Tax - 2014		974,852	6.0	59,000.00	8.311893	490.40
Medicaid		572,071	-1.1	59,000.00	4.877657	287.78
Town Tax - 2014		470,669	0.5	59,000.00	4.008312	236.49
Delevan Fire	TOTAL	9,000	0.0	59,000.00	.386094	22.78
If 65 or over, and th	is is your prima	ry residence, you may be				
eligible for a Sr. Cit	izen exemption.	You must apply by 3/1.				

Property description(s): 22 06 04

Penaity/Interest	Amount	<u> 1 otai Due</u>
0.00	1,037.45	1,037.45
10.37	1,037.45	1,047.82
20.75	1,037.45	1,058.20
	0.00 10.37	0.00 1,037.45 10.37 1,037.45

TOTAL TAXES DUE

\$1,037.45

Apply For Third Party Notification By: 12/15/2014

CHECK BOX [] AND RETURN ENTIRE BILL FOR RECEIPT

Bill No. 000776 2014 TOWN & COUNTY TAXES 044200 13.002-1-3.8 RECEIVER'S STUB Freedom Town of: Pay By: 01/31/2014 **Bank Code** 0.00 1.037.45 1.037.45 School: Yorkshire/pioneer 02/28/2014 10.37 1,037.45 1,047.82 Property Address: TOTAL TAXES DUE 11310 Bixby Hill Rd 03/31/2014 20.75 1,037.45 1,058.20 \$1,037.45

Mazurchuk-Borth Karen A 7553 Scotland Rd Akron, NY 14001



* For Fiscal Year 01/01/2014 to 12/31/2014

* Warrant Date 12/11/2013

Bill No. Sequence No.

000777 687

Page No.

687 1 of 1

MAKE CHECKS PAYABLE TO:

Freedom Tax Collector 1188 Eagle Street POB 89 Sandusky, NY 14133

716-492-0961 ext 1

TO PAY IN PERSON

1188 Eagle St Mon 9:00AM-1PM Wed 1-4PM (Jan only)

Thurs 1-4PM (Jan only) & 6-9PM

Fri 9:00AM-1PM Sat 9:00AM - Noon

Mc Cue Terrence M 10326 Blue St Delevan, NY 14042

SWIS S/B/L ADDRESS & LEGAL DESCRIPTION & CK DIGIT

 044200
 23.001-1-20.5

 Address:
 10326 Blue St

 Town of:
 Freedom

School: Yorkshire/pioneer

NYS Tax & Finance School District Code:

210 - 1 Family Res Roll Sect. 1
Parcel Acreage: 4.85

Account No. 1464

Bank Code

Estimated State Aid: CNTY 19,991,024

133,200

100.00

133,200

TOWN 101,000

PROPERTY TAXPAYER'S BILL OF RIGHTS

The Total Assessed Value of this property is:

The **Uniform Percentage of Value** used to establish assessments in your municipality was:

The assessor estimates the **Full Market Value** of this property **as of July 1, 2012 was:**

If you feel your assessment is too high, you have the right to seek a reduction in the future. For further information, please talk to your assessor or go to www.cattco.org/real_property. Please note that the period for filing complaints

on the above assessment has passed.

Exemption Value Tax Purpose Full Value Estimate Exemption Value Tax Purpose Full Value Estimate

PROPERTY TAXES <u>Taxing Purpose</u>	Total Tax Levy	% Change From <u>Prior Year</u>	Taxable Assessed Value or Units	Rates per \$1000 or per Unit	Tax Amount
County Tax - 2014	974,852	6.0	133,200.00	8.311893	1,107.14
Medicaid	572,071	-1.1	133,200.00	4.877657	649.70
Town Tax - 2014	470,669	0.5	133,200.00	4.008312	533.91
School Relevy					1,572.35
Famersville Fire TOTAL	20,463	15.3	133,200.00	1.016363	135.38
If 65 or over, and this is your prima	ary residence, you may be				

eligible for a Sr. Citizen exemption. You must apply by 3/1. For more information, call your assessor at 716/492-0961 Taxes from one or more prior levies remain due and owing as of 12/10/12. For payment information contact the County Treasurers

Office at 716/701-3296 or 716/938-2290.

CONTINUED FAILURE TO PAY ALL OF THE TAXES LEVIED AGAINST THE

PROPERTY WILL RESULT IN THE LOSS OF YOUR PROPERTY.

Property description(s): 34 6 3

Penalty/Interest	<u>Amount</u>	Total Due
0.00	3,998.48	3,998.48
39.98	3,998.48	4,038.46
79.97	3,998.48	4,078.45
	0.00 39.98	0.00 3,998.48 39.98 3,998.48

TOTAL TAXES DUE

\$3,998.48

Apply For Third Party Notification By: 12/15/2014

Freedom

Yorkshire/pioneer

10326 Blue St

Taxes paid by _____CA CF

CHECK BOX [] AND RETURN ENTIRE BILL FOR RECEIPT

2014 TOWN & COUNTY TAXES RECEIVER'S STUB

 Pay By:
 01/31/2014
 0.00
 3,998.48
 3,998.48

 02/28/2014
 39.98
 3,998.48
 4,038.46

 03/31/2014
 79.97
 3,998.48
 4,078.45

Bill No. 000777 044200 23.001-1-20.5

Bank Code

TOTAL TAXES DUE \$3,998.48

** Prior Taxes Due **

Mc Cue Terrence M 10326 Blue St Delevan, NY 14042

Town of:

School:

Property Address:



* For Fiscal Year 01/01/2014 to 12/31/2014

* Warrant Date 12/11/2013

Bill No. Sequence No.

000778

Page No.

688 1 of 1

MAKE CHECKS PAYABLE TO:

Freedom Tax Collector 1188 Eagle Street POB 89 Sandusky, NY 14133

716-492-0961 ext 1

TO PAY IN PERSON

1188 Eagle St Mon 9:00AM-1PM Wed 1-4PM (Jan only)

Thurs 1-4PM (Jan only) & 6-9PM

Fri 9:00AM-1PM

Sat 9:00AM - Noon

Mc Kuhn Jack 10330 Osmun Rd Farmersville, NY 14060 SWIS S/B/L ADDRESS & LEGAL DESCRIPTION & CK DIGIT

23.002-1-6.3 044200 Address: Osmun Rd Town of: Freedom

Yorkshire/pioneer School:

NYS Tax & Finance School District Code:

7,700

7,700

100.00

314 - Rural vac<10 Roll Sect. 1 **Parcel Dimensions:** 100.00 X 250.00

Account No.

Bank Code

Estimated State Aid:

CNTY 19,991,024

TOWN 101,000

PROPERTY TAXPAYER'S BILL OF RIGHTS

The Total Assessed Value of this property is:

For more information, call your assessor at 716/492-0961

The Uniform Percentage of Value used to establish assessments in your municipality was:

The assessor estimates the Full Market Value of this property as of July 1, 2012 was:

If you feel your assessment is too high, you have the right to seek a reduction in the future. For further information, please talk to your assessor or go to www.cattco.org/real_property. Please note that the period for filing complaints on the above assessment has passed.

Value Tax Purpose Full Value Estimate Value Exemption Exemption Tax Purpose Full Value Estimate

PROPERTY TAXES	<u>S</u>		% Change From	Taxable Assessed Value or Units	Rates per \$1000		
Taxing Purpose		Total Tax Levy	Prior Year	Tunus Tabbesseu Vunue of Chins	or per Unit	Tax Amount	
County Tax - 2014		974,852	6.0	7,700.00	8.311893	64.00	
Medicaid		572,071	-1.1	7,700.00	4.877657	37.56	
Town Tax - 2014		470,669	0.5	7,700.00	4.008312	30.86	
Famersville Fire	TOTAL	20,463	15.3	7,700.00	1.016363	7.83	
If 65 or over, and this is your primary residence, you may be							
eligible for a Sr. Citiz	eligible for a Sr. Citizen exemption. You must apply by 3/1.						

Property description(s): 10 06 03

PENALTY SCHEDULE	Penalty/Interest	Amount	Total Due
Due By: 01/31/2014	0.00	140.25	140.25
02/28/2014	1.40	140.25	141.65
03/31/2014	2.81	140.25	143.06

TOTAL TAXES DUE

\$140.25

Apply For Third Party Notification By: 12/15/2014

CHECK BOX [] AND RETURN ENTIRE BILL FOR RECEIPT

Bill No. 2014 TOWN & COUNTY TAXES 000778 044200 23.002-1-6.3 RECEIVER'S STUB Town of: Freedom Pay By: 01/31/2014 **Bank Code** 0.00 140.25 140.25 School: Yorkshire/pioneer 02/28/2014 1.40 140.25 141.65 Property Address: TOTAL TAXES DUE Osmun Rd 140.25 03/31/2014 2.81 143.06 \$140.25

Mc Kuhn Jack 10330 Osmun Rd Farmersville, NY 14060



* For Fiscal Year 01/01/2014 to 12/31/2014

* Warrant Date 12/11/2013

Bill No. Sequence No.

000779 689

Page No.

1 of 1

MAKE CHECKS PAYABLE TO:

Freedom Tax Collector 1188 Eagle Street POB 89 Sandusky, NY 14133

716-492-0961 ext 1

TO PAY IN PERSON

1188 Eagle St Mon 9:00AM-1PM

Wed 1-4PM (Jan only) Thurs 1-4PM (Jan only) & 6-9PM

Fri 9:00AM-1PM

Sat 9:00AM - Noon

Mc Kuhn Jack M 10330 Osmun Rd Farmersville, NY 14060

SWIS S/B/L ADDRESS & LEGAL DESCRIPTION & CK DIGIT

23.002-1-6.2 044200

Address: 10318 Osmun Rd

Town of: Freedom

School: Yorkshire/pioneer

NYS Tax & Finance School District Code:

33.300

100.00

270 - Mfg housing Roll Sect. 1 **Parcel Dimensions:** 100.00 X 250.00

Account No.

Bank Code

Estimated State Aid:

CNTY 19,991,024

TOWN 101,000

PROPERTY TAXPAYER'S BILL OF RIGHTS

The Total Assessed Value of this property is:

For more information, call your assessor at 716/492-0961

The Uniform Percentage of Value used to establish assessments in your municipality was:

The assessor estimates the Full Market Value of this property as of July 1, 2012 was:

33.300 If you feel your assessment is too high, you have the right to seek a reduction in the future. For further information,

please talk to your assessor or go to www.cattco.org/real_property. Please note that the period for filing complaints on the above assessment has passed.

Value Tax Purpose Full Value Estimate Value Exemption Exemption Tax Purpose Full Value Estimate

PROPERTY TAXES Taxing Purpose	Total Tax Levy	% Change From <u>Prior Year</u>	Taxable Assessed Value or Units	Rates per \$1000 or per Unit	Tax Amount
County Tax - 2014	974,852	6.0	33,300.00	8.311893	276.79
Medicaid	572,071	-1.1	33,300.00	4.877657	162.43
Town Tax - 2014	470,669	0.5	33,300.00	4.008312	133.48
Famersville Fire TOTAL	20,463	15.3	33,300.00	1.016363	33.84
If 65 or over, and this is your prima	ry residence, you may be				
eligible for a Sr. Citizen exemption.	You must apply by 3/1.				

Property description(s): 10 06 03

PENALTY SCHEDULE	Penaity/Interest	<u>Amount</u>	Total Due
Due By: 01/31/2014	0.00	606.54	606.54
02/28/2014	6.07	606.54	612.61
03/31/2014	12.13	606.54	618.67

TOTAL TAXES DUE

12.13

\$606.54

000779

\$606.54

044200 23.002-1-6.2

TOTAL TAXES DUE

Apply For Third Party Notification By: 12/15/2014

618.67

CHECK BOX [] AND RETURN ENTIRE BILL FOR RECEIPT

Bill No. 2014 TOWN & COUNTY TAXES RECEIVER'S STUB Town of: Freedom Pay By: 01/31/2014 **Bank Code** 0.00 606.54 606.54 School: Yorkshire/pioneer 02/28/2014 6.07 606.54 612.61 Property Address: 10318 Osmun Rd

03/31/2014

Mc Kuhn Jack M 10330 Osmun Rd Farmersville, NY 14060

606.54

* For Fiscal Year 01/01/2014 to 12/31/2014

* Warrant Date 12/11/2013

Bill No. Sequence No.

2.12

Page No.

000780 690

1 of 1

MAKE CHECKS PAYABLE TO:

Freedom Tax Collector 1188 Eagle Street POB 89 Sandusky, NY 14133

716-492-0961 ext 1

TO PAY IN PERSON

1188 Eagle St Mon 9:00AM-1PM Wed 1-4PM (Jan only)

Thurs 1-4PM (Jan only) & 6-9PM

Fri 9:00AM-1PM Sat 9:00AM - Noon

Mc Millan Michael Mc Millan Polly 29 Melody Ln

Cheektowaga, NY 14225

SWIS S/B/L ADDRESS & LEGAL DESCRIPTION & CK DIGIT

6.003-4-39 044200

Address: 11836 Sunset Ln

Town of: Freedom

Yorkshire/pioneer School:

NYS Tax & Finance School District Code:

14.300

100.00

14.300

270 - Mfg housing Roll Sect. 1

Parcel Acreage:

Estimated State Aid:

Account No. 0110

Bank Code

CNTY 19,991,024

TOWN 101,000

PROPERTY TAXPAYER'S BILL OF RIGHTS

The Total Assessed Value of this property is:

The Uniform Percentage of Value used to establish assessments in your municipality was:

The assessor estimates the Full Market Value of this property as of July 1, 2012 was:

If you feel your assessment is too high, you have the right to seek a reduction in the future. For further information, please talk to your assessor or go to www.cattco.org/real_property. Please note that the period for filing complaints on the above assessment has passed.

Value Tax Purpose Full Value Estimate Value Exemption Exemption Tax Purpose Full Value Estimate

PROPERTY TAXE Taxing Purpose	E <u>S</u>	<u>Total Tax Levy</u>	% Change From <u>Prior Year</u>	Taxable Assessed Value or Units	Rates per \$1000 or per Unit	Tax Amount
County Tax - 2014		974,852	6.0	14,300.00	8.311893	118.86
Medicaid		572,071	-1.1	14,300.00	4.877657	69.75
Town Tax - 2014		470,669	0.5	14,300.00	4.008312	57.32
Arcade Fire	TOTAL	51,819	8.6	14,300.00	.610259	8.73
If 65 or over, and this is your primary residence, you may be						
eligible for a Sr. Citi	zen exemption.	You must apply by 3/1.				

Roger Abell Sub Div Property description(s): 32 06 03

For more information, call your assessor at 716/492-0961

PENALTY SCHEDULE	Penalty/Interest	<u>Amount</u>	Total Due
Due By: 01/31/2014	0.00	254.66	254.66
02/28/2014	2.55	254.66	257.21
03/31/2014	5.09	254.66	259.75

TOTAL TAXES DUE

\$254.66

Apply For Third Party Notification By: 12/15/2014

CHECK BOX [] AND RETURN ENTIRE BILL FOR RECEIPT

Bill No. 2014 TOWN & COUNTY TAXES 000780 044200 RECEIVER'S STUB 6.003-4-39 Town of: Freedom Pay By: 01/31/2014 **Bank Code** 0.00 254.66 254.66 School: Yorkshire/pioneer 02/28/2014 2.55 254.66 257.21 Property Address: TOTAL TAXES DUE 11836 Sunset Ln 03/31/2014 254.66 259.75 5.09 \$254.66

Mc Millan Michael Mc Millan Polly 29 Melody Ln Cheektowaga, NY 14225



* For Fiscal Year 01/01/2014 to 12/31/2014

* Warrant Date 12/11/2013

Bill No. Sequence No.

000781 691

Page No.

1 of 1

MAKE CHECKS PAYABLE TO:

Freedom Tax Collector 1188 Eagle Street POB 89 Sandusky, NY 14133

716-492-0961 ext 1

TO PAY IN PERSON

1188 Eagle St Mon 9:00AM-1PM

Wed 1-4PM (Jan only)

Thurs 1-4PM (Jan only) & 6-9PM

Fri 9:00AM-1PM Sat 9:00AM - Noon

Mc Millan Michael D Cheektowaga, NY 14225

29 Melody Ln

SWIS S/B/L ADDRESS & LEGAL DESCRIPTION & CK DIGIT

6.003-4-40 044200 Address: Sunset Ln Town of: Freedom

Yorkshire/pioneer School:

NYS Tax & Finance School District Code:

11.100

100.00

11.100

314 - Rural vac<10 Roll Sect. 1

4.02

Parcel Acreage:

Account No.

Estimated State Aid:

Bank Code

CNTY 19,991,024

TOWN 101,000

PROPERTY TAXPAYER'S BILL OF RIGHTS

The Total Assessed Value of this property is:

The Uniform Percentage of Value used to establish assessments in your municipality was:

The assessor estimates the Full Market Value of this property as of July 1, 2012 was:

If you feel your assessment is too high, you have the right to seek a reduction in the future. For further information, please talk to your assessor or go to www.cattco.org/real_property. Please note that the period for filing complaints

on the above assessment has passed.

Exemption	<u>Value</u>	Tax Purpose	Full Value Estimate	Exemption	Value	Tax Purpose	Full Value Estimate
------------------	--------------	-------------	---------------------	------------------	-------	-------------	---------------------

PROPERTY TAXES Taxing Purpose	<u>S</u>	Total Tax Levy	% Change From <u>Prior Year</u>	Taxable Assessed Value or Units	Rates per \$1000 or per Unit	Tax Amount
County Tax - 2014		974,852	6.0	11,100.00	8.311893	92.26
Medicaid		572,071	-1.1	11,100.00	4.877657	54.14
Town Tax - 2014		470,669	0.5	11,100.00	4.008312	44.49
Arcade Fire	TOTAL	51,819	8.6	11,100.00	.610259	6.77
If 65 or over, and this is your primary residence, you may be						
eligible for a Sr. Citizen exemption. You must apply by 3/1.						
For more information	, call your asso	essor at 716/492-0961				

Roger Abell Sub Div Property description(s): 32 06 03

Penalty/Interest	<u>Amount</u>	Total Due
0.00	197.66	197.66
1.98	197.66	199.64
3.95	197.66	201.61
	0.00 1.98	0.00 197.66 1.98 197.66

TOTAL TAXES DUE

\$197.66

000781

6.003-4-40

Apply For Third Party Notification By: 12/15/2014

CHECK BOX [] AND RETURN ENTIRE BILL FOR RECEIPT

2014 TOWN & COUNTY TAXES RECEIVER'S STUB Freedom Town of: School: Yorkshire/pioneer

Pay By: 01/31/2014 0.00 197.66 197.66 02/28/2014 1.98 197.66 199.64 03/31/2014 3.95 197.66 201.61

Bank Code TOTAL TAXES DUE \$197.66

Bill No.

044200

Mc Millan Michael D 29 Melody Ln Cheektowaga, NY 14225

Sunset Ln

Property Address:



* For Fiscal Year 01/01/2014 to 12/31/2014

* Warrant Date 12/11/2013

Bill No. Sequence No.

000782 692

Page No.

1 of 1

MAKE CHECKS PAYABLE TO:

Freedom Tax Collector 1188 Eagle Street POB 89 Sandusky, NY 14133

716-492-0961 ext 1

Wvet C/t

County Tax - 2014

Medicaid

TO PAY IN PERSON

1188 Eagle St Mon 9:00AM-1PM Wed 1-4PM (Jan only)

Thurs 1-4PM (Jan only) & 6-9PM

Fri 9:00AM-1PM Sat 9:00AM - Noon

McCarthy Edward M Sr McCarthy Beverly 2126 Cheeseman Hill Rd Delevan, NY 14042

SWIS S/B/L ADDRESS & LEGAL DESCRIPTION & CK DIGIT

22.002-2-8.3 044200

Address: 2126 Cheeseman Hill Rd

Town of: Freedom

School: Yorkshire/pioneer

NYS Tax & Finance School District Code:

153,200

100.00

8.311893

4.877657

4.008312

.386094

280 - Res Multiple Roll Sect. 1

Parcel Acreage: 7.35

Account No.

Estimated State Aid:

Bank Code

CNTY 19,991,024

TOWN 101,000

Full Value Estimate

1,173.64

688.73

565.97

59.15

PROPERTY TAXPAYER'S BILL OF RIGHTS

The Total Assessed Value of this property is:

The Uniform Percentage of Value used to establish assessments in your municipality was:

12,000 COUNTY/TOWN

974,852

572,071

The assessor estimates the Full Market Value of this property as of July 1, 2012 was: 153,200 If you feel your assessment is too high, you have the right to seek a reduction in the future. For further information,

12,000

please talk to your assessor or go to www.cattco.org/real_property. Please note that the period for filing complaints on the above assessment has passed. Exemption Value Tax Purpose Full Value Estimate Exemption Value Tax Purpose

6.0

-1.1

0.5

0.0

PROPERTY TAXES		% Change From	Taxable Assessed Value or Units	Rates per \$1000	
Taxing Purpose	Total Tax Levy	Prior Year		<u>or per Unit</u>	Tax Amount

Town Tax - 2014 470,669 TOTAL Delevan Fire 9.000 If 65 or over, and this is your primary residence, you may be eligible for a Sr. Citizen exemption. You must apply by 3/1. For more information, call your assessor at 716/492-0961

Property description(s): 10 06 04

<u>Due</u>
37.49
2.36
37.24
8

TOTAL TAXES DUE

141,200.00

141,200.00

141,200.00

153,200.00

\$2,487.49

Apply For Third Party Notification By: 12/15/2014

CHECK BOX [] AND RETURN ENTIRE BILL FOR RECEIPT

2014 TOWN & COUNTY TAXES RECEIVER'S STUB

03/31/2014

Pay By: 01/31/2014 0.00 02/28/2014

2,487,49 2,487,49 24.87 2,487.49 2,512.36 49.75 2,487.49 2,537.24

Bill No. 000782 044200 22.002-2-8.3

Bank Code

TOTAL TAXES DUE

\$2,487.49

McCarthy Edward M Sr McCarthy Beverly 2126 Cheeseman Hill Rd Delevan, NY 14042

Freedom

Yorkshire/pioneer

2126 Cheeseman Hill Rd

Town of:

School:

Property Address:



* For Fiscal Year 01/01/2014 to 12/31/2014

* Warrant Date 12/11/2013

Bill No. Sequence No.

000783 693

Page No.

1 of 1

MAKE CHECKS PAYABLE TO:

Freedom Tax Collector 1188 Eagle Street POB 89 Sandusky, NY 14133

716-492-0961 ext 1

TO PAY IN PERSON

1188 Eagle St Mon 9:00AM-1PM

Wed 1-4PM (Jan only)

Thurs 1-4PM (Jan only) & 6-9PM

Fri 9:00AM-1PM Sat 9:00AM - Noon

McCluer Corry McCluer Danielle 101 Park St Arcade, NY 14009 SWIS S/B/L ADDRESS & LEGAL DESCRIPTION & CK DIGIT

6.003-5-13.5 044200 Address: 1027 Eagle St Town of: Freedom

School: Yorkshire/pioneer

NYS Tax & Finance School District Code:

90,700

100.00

210 - 1 Family Res Roll Sect. 1 **Parcel Dimensions:** 200.00 X 0.00

Account No.

Bank Code

Estimated State Aid:

CNTY 19,991,024

TOWN 101,000

PROPERTY TAXPAYER'S BILL OF RIGHTS

The Total Assessed Value of this property is:

For more information, call your assessor at 716/492-0961

The Uniform Percentage of Value used to establish assessments in your municipality was:

The assessor estimates the Full Market Value of this property as of July 1, 2012 was:

90,700

If you feel your assessment is too high, you have the right to seek a reduction in the future. For further information, please talk to your assessor or go to www.cattco.org/real_property. Please note that the period for filing complaints on the above assessment has passed.

Value Tax Purpose Full Value Estimate Value Exemption Exemption Tax Purpose Full Value Estimate 20,000 COUNTY/TOWN Cvet C/t 20,000

PROPERTY TAXE Taxing Purpose	<u>ES</u>	Total Tax Levy	% Change From <u>Prior Year</u>	Taxable Assessed Value or Units	Rates per \$1000 or per Unit	Tax Amount
County Tax - 2014		974,852	6.0	70,700.00	8.311893	587.65
Medicaid		572,071	-1.1	70,700.00	4.877657	344.85
Town Tax - 2014		470,669	0.5	70,700.00	4.008312	283.39
Arcade Fire	TOTAL	51,819	8.6	90,700.00	.610259	55.35
If 65 or over, and thi	is is your prima	ry residence, you may be				
eligible for a Sr. Citi	izen exemption.	You must apply by 3/1.				

Property description(s): 31 06 03

Penalty/Interest	Amount	<u> 1 otal Due</u>
0.00	1,271.24	1,271.24
12.71	1,271.24	1,283.95
25.42	1,271.24	1,296.66
	0.00 12.71	12.71 1,271.24

TOTAL TAXES DUE

\$1,271.24

\$1,271.24

Apply For Third Party Notification By: 12/15/2014

CHECK BOX [] AND RETURN ENTIRE BILL FOR RECEIPT

Bill No. 2014 TOWN & COUNTY TAXES 000783 044200 6.003-5-13.5 RECEIVER'S STUB Freedom Town of: Pay By: 01/31/2014 **Bank Code** 0.00 1,271,24 1,271,24 School: Yorkshire/pioneer 02/28/2014 12.71 1,271.24 1,283.95 Property Address: TOTAL TAXES DUE 1027 Eagle St 1,271.24 03/31/2014 25.42 1,296.66

McCluer Corry McCluer Danielle 101 Park St Arcade, NY 14009



* For Fiscal Year 01/01/2014 to 12/31/2014

* Warrant Date 12/11/2013

Bill No. Sequence No.

000787 694

Page No.

1 of 1

MAKE CHECKS PAYABLE TO:

Freedom Tax Collector 1188 Eagle Street POB 89 Sandusky, NY 14133

716-492-0961 ext 1

TO PAY IN PERSON

1188 Eagle St Mon 9:00AM-1PM Wed 1-4PM (Jan only)

Thurs 1-4PM (Jan only) & 6-9PM

Fri 9:00AM-1PM Sat 9:00AM - Noon

McKay Susan E 2119 Elton Rd Delevan, NY 14042

PROPERTY TAXPAYER'S BILL OF RIGHTS

SWIS S/B/L ADDRESS & LEGAL DESCRIPTION & CK DIGIT

22.002-2-7.1 044200 Address: Elton Rd Town of: Freedom

School: Yorkshire/pioneer

NYS Tax & Finance School District Code:

170 - Nursery Roll Sect. 1

Parcel Acreage: Account No.

Bank Code

Estimated State Aid:

CNTY 19,991,024

TOWN 101,000

32.40

The Total Assessed Value of this property is: 252,600 The Uniform Percentage of Value used to establish assessments in your municipality was: 100.00 The assessor estimates the Full Market Value of this property as of July 1, 2012 was: 252,600

If you feel your assessment is too high, you have the right to seek a reduction in the future. For further information, please talk to your assessor or go to www.cattco.org/real_property. Please note that the period for filing complaints on the above assessment has passed.

Value Tax Purpose Full Value Estimate Exemption Exemption Value Tax Purpose Full Value Estimate Ag Dist 12,729 CO/TOWN/SCH 12,729 Tmp Ghouse 153.000 CO/TOWN/SCH 153,000

PROPERTY TAXES Taxing Purpose	Total Tax Levy	% Change From Prior Year	Taxable Assessed Value or Units	Rates per \$1000 or per Unit	Tax Amount
					
County Tax - 2014	974,852	6.0	86,871.00	8.311893	722.06
Medicaid	572,071	-1.1	86,871.00	4.877657	423.73
Town Tax - 2014	470,669	0.5	86,871.00	4.008312	348.21
School Relevy					1,317.66
Delevan Fire TOTAL	9,000	0.0	252,600.00	.386094	97.53
If 65 or over, and this is your p	rimary residence, you may be				
eligible for a Sr. Citizen exemp	otion. You must apply by 3/1.				

MAY BE SUBJECT TO PAYMENT UNDER AG DIST LAW UNTIL 2017

For more information, call your assessor at 716/492-0961

Property description(s): 09 06 04 Ff 1740.00

PENALTY SCHEDULE	Penalty/Interest	<u>Amount</u>	Total Due
Due By: 01/31/2014	0.00	2,909.19	2,909.19
02/28/2014	29.09	2,909.19	2,938.28
03/31/2014	58.18	2,909.19	2,967.37

TOTAL TAXES DUE

\$2,909.19

Apply For Third Party Notification By: 12/15/2014

CHECK BOX [] AND RETURN ENTIRE BILL FOR RECEIPT

Bill No. 000787 2014 TOWN & COUNTY TAXES 044200 22.002-2-7.1 RECEIVER'S STUB Town of: Freedom **Bank Code** Pay By: 01/31/2014 0.00 2,909.19 2,909.19 School: Yorkshire/pioneer 02/28/2014 29.09 2,909.19 2,938.28 Property Address: TOTAL TAXES DUE Elton Rd 03/31/2014 58.18 2,909.19 2,967.37 \$2,909.19

McKay Susan E 2119 Elton Rd Delevan, NY 14042



* For Fiscal Year 01/01/2014 to 12/31/2014

* Warrant Date 12/11/2013

Bill No. Sequence No.

Page No.

MAKE CHECKS PAYABLE TO:

Freedom Tax Collector 1188 Eagle Street POB 89 Sandusky, NY 14133

716-492-0961 ext 1

TO PAY IN PERSON

1188 Eagle St Mon 9:00AM-1PM

Wed 1-4PM (Jan only)

Thurs 1-4PM (Jan only) & 6-9PM

Fri 9:00AM-1PM Sat 9:00AM - Noon

McKay Susan E 2119 Elton Rd Delevan, NY 14042 SWIS S/B/L ADDRESS & LEGAL DESCRIPTION & CK DIGIT

22.002-2-7.3 044200 Address: 2119 Elton Rd Town of: Freedom

Yorkshire/pioneer School:

NYS Tax & Finance School District Code:

140,000

100.00

140,000

210 - 1 Family Res Roll Sect. 1 Parcel Acreage: 4.65

Account No.

Bank Code

Estimated State Aid:

CNTY 19,991,024

TOWN 101,000

PROPERTY TAXPAYER'S BILL OF RIGHTS

The Total Assessed Value of this property is:

The Uniform Percentage of Value used to establish assessments in your municipality was:

The assessor estimates the Full Market Value of this property as of July 1, 2012 was:

If you feel your assessment is too high, you have the right to seek a reduction in the future. For further information, please talk to your assessor or go to www.cattco.org/real_property. Please note that the period for filing complaints

on the above assessment has passed.

Value Tax Purpose Full Value Estimate Value Exemption Exemption Tax Purpose Full Value Estimate

PROPERTY TAXES Taxing Purpose	Total Tax Levy	% Change From <u>Prior Year</u>	Taxable Assessed Value or Units	Rates per \$1000 or per Unit	Tax Amount
County Tax - 2014	974,852	6.0	140,000.00	8.311893	1,163.67
Medicaid	572,071	-1.1	140,000.00	4.877657	682.87
Town Tax - 2014	470,669	0.5	140,000.00	4.008312	561.16
School Relevy					1,675.50
Delevan Fire TOTAL	9,000	0.0	140,000.00	.386094	54.05
If 65 or over, and this is your prima	ry residence, you may be				
eligible for a Sr. Citizen exemption	You must apply by 3/1.				

MAY BE SUBJECT TO PAYMENT UNDER AG DIST LAW UNTIL 2014

For more information, call your assessor at 716/492-0961

Ff 1740.00 Property description(s): 09 06 04

PENALTY SCHEDULE	Penalty/Interest	Amount	Total Due
Due By: 01/31/2014	0.00	4,137.25	4,137.25
02/28/2014	41.37	4,137.25	4,178.62
03/31/2014	82.75	4,137.25	4,220.00

TOTAL TAXES DUE

\$4,137.25

Apply For Third Party Notification By: 12/15/2014

Freedom

Yorkshire/pioneer

2119 Elton Rd

CHECK BOX [] AND RETURN ENTIRE BILL FOR RECEIPT

2014 TOWN & COUNTY TAXES RECEIVER'S STUB

Pay By: 01/31/2014 0.00 4.137.25 02/28/2014 41.37 4,137.25

4.137.25 4,178.62 4,137.25 03/31/2014 82.75 4,220.00

TOTAL TAXES DUE

044200 22.002-2-7.3

Bill No.

Bank Code

\$4,137.25

000788

McKay Susan E 2119 Elton Rd Delevan, NY 14042

Property Address:

Town of:

School:



* For Fiscal Year 01/01/2014 to 12/31/2014

* Warrant Date 12/11/2013

Bill No. Sequence No.

000789

Page No.

696 1 of 1

MAKE CHECKS PAYABLE TO:

Freedom Tax Collector

Sandusky, NY 14133

716-492-0961 ext 1

1188 Eagle Street POB 89

TO PAY IN PERSON 1188 Eagle St Mon 9:00AM-1PM

Wed 1-4PM (Jan only)

Thurs 1-4PM (Jan only) & 6-9PM

Fri 9:00AM-1PM Sat 9:00AM - Noon

McKee Michael R Sr. John M. McKee 758 Hughes Rd

Arcade, NY 33810

SWIS S/B/L ADDRESS & LEGAL DESCRIPTION & CK DIGIT

6.004-1-47 044200 Address: 758 Hughes Rd Town of: Freedom

School: Yorkshire/pioneer

NYS Tax & Finance School District Code:

65,200

100.00

65,200

210 - 1 Family Res Roll Sect. 1 4.87

Parcel Acreage: Account No.

Bank Code

Estimated State Aid:

CNTY 19,991,024

TOWN 101,000

PROPERTY TAXPAYER'S BILL OF RIGHTS

The Total Assessed Value of this property is:

The Uniform Percentage of Value used to establish assessments in your municipality was: The assessor estimates the Full Market Value of this property as of July 1, 2012 was:

If you feel your assessment is too high, you have the right to seek a reduction in the future. For further information, please talk to your assessor or go to www.cattco.org/real_property. Please note that the period for filing complaints

on the above assessment has passed.

For more information, call your assessor at 716/492-0961

Value Tax Purpose Full Value Estimate Value Exemption Exemption Tax Purpose Full Value Estimate

PROPERTY TAXES <u>Taxing Purpose</u>		Total Tax Levy	% Change From <u>Prior Year</u>	Taxable Assessed Value or Units	Rates per \$1000 or per Unit	Tax Amount
County Tax - 2014		974,852	6.0	65,200.00	8.311893	541.94
Medicaid		572,071	-1.1	65,200.00	4.877657	318.02
Town Tax - 2014		470,669	0.5	65,200.00	4.008312	261.34
Arcade Fire	ΓΟΤΑL	51,819	8.6	65,200.00	.610259	39.79
If 65 or over, and this is	your primary	residence, you may be				
eligible for a Sr. Citizen	exemption.	You must apply by 3/1.				

Property description(s): 23 06 03

PENALTY SCHEDULE	Penaity/Interest	<u>Amount</u>	Total Due
Due By: 01/31/2014	0.00	1,161.09	1,161.09
02/28/2014	11.61	1,161.09	1,172.70
03/31/2014	23.22	1,161.09	1,184.31

TOTAL TAXES DUE

\$1,161.09

Apply For Third Party Notification By: 12/15/2014

CHECK BOX [] AND RETURN ENTIRE BILL FOR RECEIPT

Bill No. 2014 TOWN & COUNTY TAXES 000789 044200 RECEIVER'S STUB 6.004-1-47 Freedom Town of: Pay By: 01/31/2014 **Bank Code** 0.00 1.161.09 1.161.09 School: Yorkshire/pioneer 02/28/2014 11.61 1,161.09 1,172.70 Property Address: 758 Hughes Rd TOTAL TAXES DUE 03/31/2014 1,161.09 1,184.31 23.22 \$1,161.09

McKee Michael R Sr. John M. McKee 758 Hughes Rd Arcade, NY 33810



* For Fiscal Year 01/01/2014 to 12/31/2014

* Warrant Date 12/11/2013

Bill No. Sequence No.

000790 697

Page No.

1 of 1

MAKE CHECKS PAYABLE TO:

Freedom Tax Collector 1188 Eagle Street POB 89 Sandusky, NY 14133

716-492-0961 ext 1

TO PAY IN PERSON

1188 Eagle St Mon 9:00AM-1PM Wed 1-4PM (Jan only)

Thurs 1-4PM (Jan only) & 6-9PM

Fri 9:00AM-1PM Sat 9:00AM - Noon

McKerrow Bob & Sons Inc

PO Box 125

Sandusky, NY 14133

SWIS S/B/L ADDRESS & LEGAL DESCRIPTION & CK DIGIT

14.005-2-19 044200 Address: 11450 Rte 98 Town of: Freedom

School: Yorkshire/pioneer

NYS Tax & Finance School District Code:

483 - Converted Re Roll Sect. 1 **Parcel Dimensions:** 51.80 X 177.00

Account No.

Bank Code

CNTY 19,991,024 **Estimated State Aid:**

50,900

100.00

50,900

TOWN 101,000

PROPERTY TAXPAYER'S BILL OF RIGHTS

The Total Assessed Value of this property is:

For more information, call your assessor at 716/492-0961

The Uniform Percentage of Value used to establish assessments in your municipality was:

The assessor estimates the Full Market Value of this property as of July 1, 2012 was:

If you feel your assessment is too high, you have the right to seek a reduction in the future. For further information, please talk to your assessor or go to www.cattco.org/real_property. Please note that the period for filing complaints on the above assessment has passed.

Value Tax Purpose Full Value Estimate Value Exemption Exemption Tax Purpose Full Value Estimate

PROPERTY TAX	<u>ES</u>		% Change From	Taxable Assessed Value or Units	Rates per \$1000	
Taxing Purpose		Total Tax Levy	Prior Year	Tunus Tabbesseu Vunue of China	or per Unit	Tax Amount
County Tax - 2014		974,852	6.0	50,900.00	8.311893	423.08
Medicaid		572,071	-1.1	50,900.00	4.877657	248.27
Town Tax - 2014		470,669	0.5	50,900.00	4.008312	204.02
Arcade Fire	TOTAL	51,819	8.6	50,900.00	.610259	31.06
Light	TOTAL	2,500	0.0	50,900.00	.245637	12.50
If 65 or over, and the	nis is your prima	ry residence, you may be				
eligible for a Sr. Ci	tizen exemption.	You must apply by 3/1.				

Property description(s): 38 06 03

Penalty/Interest	Amount	<u> 1 otal Due</u>
0.00	918.93	918.93
9.19	918.93	928.12
18.38	918.93	937.31
	0.00 9.19	0.00 918.93 9.19 918.93

TOTAL TAXES DUE

\$918.93

Apply For Third Party Notification By: 12/15/2014

CHECK BOX [] AND RETURN ENTIRE BILL FOR RECEIPT

Bill No. 000790 2014 TOWN & COUNTY TAXES 044200 14.005-2-19 RECEIVER'S STUB Town of: Freedom Pay By: 01/31/2014 Bank Code 0.00 918.93 918.93 School: Yorkshire/pioneer 02/28/2014 9.19 918.93 928.12 Property Address: 11450 Rte 98 TOTAL TAXES DUE 03/31/2014 18.38 918.93 937.31 \$918.93

McKerrow Bob & Sons Inc

PO Box 125

Sandusky, NY 14133



* For Fiscal Year 01/01/2014 to 12/31/2014

* Warrant Date 12/11/2013

Bill No. Sequence No.

000791 698 1 of 1

Page No.

MAKE CHECKS PAYABLE TO:

Freedom Tax Collector 1188 Eagle Street POB 89 Sandusky, NY 14133

716-492-0961 ext 1

TO PAY IN PERSON

1188 Eagle St Mon 9:00AM-1PM Wed 1-4PM (Jan only)

Thurs 1-4PM (Jan only) & 6-9PM

Fri 9:00AM-1PM Sat 9:00AM - Noon

McKerrow Dale R McKerrow Susan N 9956 Dow Rd Freedom, NY 14065

SWIS S/B/L ADDRESS & LEGAL DESCRIPTION & CK DIGIT

14.002-2-4 044200 Address: 9956 Dow Rd Town of: Freedom

School: Yorkshire/pioneer

NYS Tax & Finance School District Code:

240,600

100.00

312 - Vac w/imprv Roll Sect. 1 Parcel Acreage: 154.85

Account No.

Bank Code

Estimated State Aid:

CNTY 19,991,024

TOWN 101,000

PROPERTY TAXPAYER'S BILL OF RIGHTS

The Total Assessed Value of this property is:

The Uniform Percentage of Value used to establish assessments in your municipality was: The assessor estimates the Full Market Value of this property as of July 1, 2012 was:

240,600 If you feel your assessment is too high, you have the right to seek a reduction in the future. For further information, please talk to your assessor or go to www.cattco.org/real_property. Please note that the period for filing complaints

on the above assessment has passed.

Value Tax Purpose Full Value Estimate Value Exemption Exemption Tax Purpose Full Value Estimate Ag Dist 9,050 CO/TOWN/SCH 9,050

PROPERTY TAXE Taxing Purpose	<u>ES</u>	Total Tax Levy	% Change From <u>Prior Year</u>	Taxable Assessed Value or Units	Rates per \$1000 or per Unit	Tax Amount
County Tax - 2014		974,852	6.0	231,550.00	8.311893	1,924.62
Medicaid		572,071	-1.1	231,550.00	4.877657	1,129.42
Town Tax - 2014		470,669	0.5	231,550.00	4.008312	928.12
Arcade Fire	TOTAL	51,819	8.6	240,600.00	.610259	146.83
If 65 or over, and thi	is is your prima	ry residence, you may be				
eligible for a Sr. Citi	izen exemption.	You must apply by 3/1.				

MAY BE SUBJECT TO PAYMENT UNDER AG DIST LAW UNTIL 2017

For more information, call your assessor at 716/492-0961

Property description(s): 06 06 03

PENALTY SCHEDULE	Penalty/Interest	<u>Amount</u>	Total Due	r
Due By: 01/31/2014	0.00	4,128.99	4,128.99	_
02/28/2014	41.29	4,128.99	4,170.28	
03/31/2014	82.58	4,128.99	4,211.57	

TOTAL TAXES DUE

\$4,128.99

Apply For Third Party Notification By: 12/15/2014

CHECK BOX [] AND RETURN ENTIRE BILL FOR RECEIPT

Bill No. 000791 2014 TOWN & COUNTY TAXES 044200 RECEIVER'S STUB 14.002-2-4 Town of: Freedom Pay By: 01/31/2014 **Bank Code** 0.00 4.128.99 4.128.99 School: Yorkshire/pioneer 02/28/2014 41.29 4,128.99 4,170.28 Property Address: 9956 Dow Rd TOTAL TAXES DUE 03/31/2014 82.58 4,128.99 4,211.57 \$4,128.99

McKerrow Dale R McKerrow Susan N 9956 Dow Rd Freedom, NY 14065



* For Fiscal Year 01/01/2014 to 12/31/2014

* Warrant Date 12/11/2013

Bill No. Sequence No.

000792

Page No.

699 1 of 1

MAKE CHECKS PAYABLE TO:

Freedom Tax Collector 1188 Eagle Street POB 89 Sandusky, NY 14133

716-492-0961 ext 1

TO PAY IN PERSON

1188 Eagle St Mon 9:00AM-1PM

Wed 1-4PM (Jan only)

Thurs 1-4PM (Jan only) & 6-9PM

Fri 9:00AM-1PM Sat 9:00AM - Noon

McKerrow Jerry A McKerrow Cheryl 73 Dow Rd Freedom, NY 14065 SWIS S/B/L ADDRESS & LEGAL DESCRIPTION & CK DIGIT

14.002-2-6.3 044200 Address: 73 Dow Rd Town of: Freedom

Yorkshire/pioneer School:

NYS Tax & Finance School District Code:

132,600

100.00

210 - 1 Family Res Roll Sect. 1 **Parcel Dimensions:** 207.43 X 185.00

Account No.

Bank Code

Estimated State Aid:

CNTY 19,991,024

TOWN 101,000

PROPERTY TAXPAYER'S BILL OF RIGHTS

The Total Assessed Value of this property is:

The Uniform Percentage of Value used to establish assessments in your municipality was: The assessor estimates the Full Market Value of this property as of July 1, 2012 was:

132,600 If you feel your assessment is too high, you have the right to seek a reduction in the future. For further information, please talk to your assessor or go to www.cattco.org/real_property. Please note that the period for filing complaints

on the above assessment has passed.

For more information, call your assessor at 716/492-0961

Value Tax Purpose Full Value Estimate Value Exemption Exemption Tax Purpose Full Value Estimate

PROPERTY TAXE	<u>S</u>		% Change From	Taxable Assessed Value or Units	Rates per \$1000	
Taxing Purpose		Total Tax Levy	Prior Year	Tunus Tabbesseu Vunue of Chins	or per Unit	Tax Amount
County Tax - 2014		974,852	6.0	132,600.00	8.311893	1,102.16
Medicaid		572,071	-1.1	132,600.00	4.877657	646.78
Town Tax - 2014		470,669	0.5	132,600.00	4.008312	531.50
Arcade Fire	TOTAL	51,819	8.6	132,600.00	.610259	80.92
If 65 or over, and this is your primary residence, you may be						
eligible for a Sr. Citizen exemption. You must apply by 3/1.						

Property description(s): 05 06 03

PENALTY SCHEDULE	renaity/interest	Amount	Total Due
Due By: 01/31/2014	0.00	2,361.36	2,361.36
02/28/2014	23.61	2,361.36	2,384.97
03/31/2014	47.23	2,361.36	2,408.59

TOTAL TAXES DUE

\$2,361.36

Apply For Third Party Notification By: 12/15/2014

Freedom

73 Dow Rd

Yorkshire/pioneer

CHECK BOX [] AND RETURN ENTIRE BILL FOR RECEIPT

2014 TOWN & COUNTY TAXES RECEIVER'S STUB

Pay By: 01/31/2014 0.00 2.361.36 2,361.36 02/28/2014 23.61 2,361.36 2,384.97 03/31/2014 47.23 2,361.36 2,408.59

Bill No. 000792 044200 14.002-2-6.3

Bank Code

TOTAL TAXES DUE

\$2,361.36

McKerrow Jerry A McKerrow Cheryl 73 Dow Rd Freedom, NY 14065

Town of:

School:



* For Fiscal Year 01/01/2014 to 12/31/2014

* Warrant Date 12/11/2013

Bill No. Sequence No.

000793

Page No.

700 1 of 1

MAKE CHECKS PAYABLE TO:

Freedom Tax Collector 1188 Eagle Street POB 89 Sandusky, NY 14133

716-492-0961 ext 1

TO PAY IN PERSON

1188 Eagle St Mon 9:00AM-1PM Wed 1-4PM (Jan only)

Thurs 1-4PM (Jan only) & 6-9PM

Fri 9:00AM-1PM Sat 9:00AM - Noon

McKerrow Jerry A McKerrow Cheryl 73 Dow Rd Freedom, NY 14065

SWIS S/B/L ADDRESS & LEGAL DESCRIPTION & CK DIGIT

044200 14.002-2-6.4 Address: 73 Dow Rd Town of: Freedom

Yorkshire/pioneer School:

NYS Tax & Finance School District Code: 322 - Rural vac>10 Roll Sect. 1

Parcel Acreage: 23.10

31.000

100.00

31.000

Account No.

Bank Code

Estimated State Aid:

CNTY 19,991,024

TOWN 101,000

PROPERTY TAXPAYER'S BILL OF RIGHTS

The Total Assessed Value of this property is:

The Uniform Percentage of Value used to establish assessments in your municipality was: The assessor estimates the Full Market Value of this property as of July 1, 2012 was:

If you feel your assessment is too high, you have the right to seek a reduction in the future. For further information, please talk to your assessor or go to www.cattco.org/real_property. Please note that the period for filing complaints

on the above assessment has passed.

Exemption	<u>Value</u>	Tax Purpose	Full Value Estimate	<u>Exemption</u>	<u>Value</u>	Tax Purpose	Full Value Estimate

PROPERTY TAX Taxing Purpose	<u>KES</u>	Total Tax Levy	% Change From <u>Prior Year</u>	Taxable Assessed Value or Units	Rates per \$1000 or per Unit	Tax Amount
County Tax - 2014	1	974,852	6.0	31,000.00	8.311893	257.67
Medicaid		572,071	-1.1	31,000.00	4.877657	151.21
Town Tax - 2014		470,669	0.5	31,000.00	4.008312	124.26
Arcade Fire	TOTAL	51,819	8.6	31,000.00	.610259	18.92
If 65 or over, and this is your primary residence, you may be						
eligible for a Sr. Citizen exemption. You must apply by 3/1.						
For more informat	ion, call your ass	essor at 716/492-0961				

Property description(s): 05 06 03

PENALTY SCHEDULE	Penalty/Interest	Amount	Total Due
Due By: 01/31/2014	0.00	552.06	552.06
02/28/2014	5.52	552.06	557.58
03/31/2014	11.04	552.06	563.10

TOTAL TAXES DUE

\$552.06

Apply For Third Party Notification By: 12/15/2014

CHECK BOX [] AND RETURN ENTIRE BILL FOR RECEIPT

Bill No. 000793 2014 TOWN & COUNTY TAXES 044200 14.002-2-6.4 RECEIVER'S STUB Town of: Freedom 552.06 Bank Code Pay By: 01/31/2014 0.00 552.06 School: Yorkshire/pioneer 02/28/2014 5.52 552.06 557.58 Property Address: 73 Dow Rd TOTAL TAXES DUE 03/31/2014 11.04 552.06 563.10 \$552.06

McKerrow Jerry A McKerrow Cheryl 73 Dow Rd Freedom, NY 14065



* For Fiscal Year 01/01/2014 to 12/31/2014

* Warrant Date 12/11/2013

Bill No. Sequence No.

000794 701

Page No.

1 of 1

MAKE CHECKS PAYABLE TO:

Freedom Tax Collector 1188 Eagle Street POB 89 Sandusky, NY 14133

716-492-0961 ext 1

TO PAY IN PERSON

1188 Eagle St Mon 9:00AM-1PM Wed 1-4PM (Jan only)

Thurs 1-4PM (Jan only) & 6-9PM

Fri 9:00AM-1PM Sat 9:00AM - Noon

McKerrow Leon McKerrow Sally 339 Freedom Rd

Freedom, NY 14065-9730

SWIS S/B/L ADDRESS & LEGAL DESCRIPTION & CK DIGIT

14.002-2-22 044200 Address: 339 Freedom Rd

Town of: Freedom

Yorkshire/pioneer School:

NYS Tax & Finance School District Code:

105,700

100.00

105,700

210 - 1 Family Res Roll Sect. 1

1.17

Parcel Acreage: Account No.

Bank Code

Estimated State Aid:

CNTY 19,991,024

TOWN 101,000

PROPERTY TAXPAYER'S BILL OF RIGHTS

The Total Assessed Value of this property is:

For more information, call your assessor at 716/492-0961

The Uniform Percentage of Value used to establish assessments in your municipality was: The assessor estimates the Full Market Value of this property as of July 1, 2012 was:

If you feel your assessment is too high, you have the right to seek a reduction in the future. For further information, please talk to your assessor or go to www.cattco.org/real_property. Please note that the period for filing complaints on the above assessment has passed.

Value Tax Purpose Full Value Estimate Value Exemption Exemption Tax Purpose Full Value Estimate

PROPERTY TAXES Taxing Purpose	<u>Total Tax Levy</u>	% Change From <u>Prior Year</u>	Taxable Assessed Value or Units	Rates per \$1000 or per Unit	Tax Amount	
County Tax - 2014	974,852	6.0	105,700.00	8.311893	878.57	
Medicaid	572,071	-1.1	105,700.00	4.877657	515.57	
Town Tax - 2014	470,669	0.5	105,700.00	4.008312	423.68	
Arcade Fire TOTAL	51,819	8.6	105,700.00	.610259	64.50	
If 65 or over, and this is your primary residence, you may be						
eligible for a Sr. Citizen exemption. You must apply by 3/1.						

Property description(s): 13 06 03

EDULE <u>renany/ini</u>	erest Amount	1 otal Due
0.0	1,882.32	2 1,882.32
014 18.8	1,882.32	2 1,901.14
014 37.6	1,882.32	2 1,919.97
(0.0 0.0 0.14 0.14 18.8	0.00 1,882.32 014 18.82 1,882.32

TOTAL TAXES DUE

\$1,882.32

Apply For Third Party Notification By: 12/15/2014

339 Freedom Rd

CHECK BOX [] AND RETURN ENTIRE BILL FOR RECEIPT

2014 TOWN & COUNTY TAXES RECEIVER'S STUB Town of: Freedom School: Yorkshire/pioneer

Pay By: 01/31/2014 0.00 02/28/2014 18.82

1.882.32 1.882.32 1,882.32 1,901.14 03/31/2014 37.65 1,882.32 1,919.97

Bill No. 000794 044200 14.002-2-22

Bank Code

TOTAL TAXES DUE \$1,882.32

McKerrow Leon McKerrow Sally 339 Freedom Rd Freedom, NY 14065-9730



* For Fiscal Year 01/01/2014 to 12/31/2014

* Warrant Date 12/11/2013

Bill No. Sequence No.

1.55

000795 702

Page No. 1 of 1 SWIS S/B/L ADDRESS & LEGAL DESCRIPTION & CK DIGIT

MAKE CHECKS PAYABLE TO:

Freedom Tax Collector 1188 Eagle Street POB 89 Sandusky, NY 14133

716-492-0961 ext 1

TO PAY IN PERSON

1188 Eagle St Mon 9:00AM-1PM

Wed 1-4PM (Jan only)

Thurs 1-4PM (Jan only) & 6-9PM

Fri 9:00AM-1PM Sat 9:00AM - Noon Town of: School:

044200

Address:

Yorkshire/pioneer

NYS Tax & Finance School District Code:

330 - Vacant comm Roll Sect. 1

16,900

100.00

16,900

Parcel Acreage:

Estimated State Aid:

Account No.

6.003-1-35

Rte 98

Freedom

Bank Code

CNTY 19,991,024

TOWN 101,000

PROPERTY TAXPAYER'S BILL OF RIGHTS

PO Box 125

McKerrow Robert D

Sandusky, NY 14133

The Total Assessed Value of this property is:

The Uniform Percentage of Value used to establish assessments in your municipality was:

The assessor estimates the Full Market Value of this property as of July 1, 2012 was:

If you feel your assessment is too high, you have the right to seek a reduction in the future. For further information, please talk to your assessor or go to www.cattco.org/real_property. Please note that the period for filing complaints

on the above assessment has passed.

For more information, call your assessor at 716/492-0961

Value Tax Purpose Full Value Estimate Value Exemption Exemption Tax Purpose Full Value Estimate

PROPERTY TAXI Taxing Purpose	<u>ES</u>	Total Tax Levy	% Change From <u>Prior Year</u>	Taxable Assessed Value or Units	Rates per \$1000 or per Unit	Tax Amount
County Tax - 2014		974,852	6.0	16,900.00	8.311893	140.47
Medicaid		572,071	-1.1	16,900.00	4.877657	82.43
Town Tax - 2014		470,669	0.5	16,900.00	4.008312	67.74
Arcade Fire	TOTAL	51,819	8.6	16,900.00	.610259	10.31
If 65 or over, and this is your primary residence, you may be eligible for a Sr. Citizen exemption. You must apply by 3/1.						

Property description(s): 08 06 04

LE <u>renaity/interest</u>	Amount	1 otai Due
0.00	300.95	300.95
3.01	300.95	303.96
6.02	300.95	306.97
	0.00 3.01	0.00 300.95 3.01 300.95

TOTAL TAXES DUE

\$300.95

Apply For Third Party Notification By: 12/15/2014

CHECK BOX [] AND RETURN ENTIRE BILL FOR RECEIPT

Bill No. 000795 2014 TOWN & COUNTY TAXES RECEIVER'S STUB 044200 6.003-1-35 Town of: Freedom Pay By: 01/31/2014 **Bank Code** 0.00 300.95 300.95 School: Yorkshire/pioneer 02/28/2014 3.01 300.95 303.96 Property Address: TOTAL TAXES DUE Rte 98 03/31/2014 300.95 306.97 6.02 \$300.95

McKerrow Robert D PO Box 125 Sandusky, NY 14133

* For Fiscal Year 01/01/2014 to 12/31/2014

* Warrant Date 12/11/2013

Bill No. Sequence No.

000796 703

Page No.

1 of 1

MAKE CHECKS PAYABLE TO:

Freedom Tax Collector 1188 Eagle Street POB 89 Sandusky, NY 14133

716-492-0961 ext 1

TO PAY IN PERSON

1188 Eagle St Mon 9:00AM-1PM Wed 1-4PM (Jan only)

Thurs 1-4PM (Jan only) & 6-9PM

Fri 9:00AM-1PM Sat 9:00AM - Noon

McKerrow Robert D McKerrow Margaret 7 Dow Rd

Freedom, NY 14065

SWIS S/B/L ADDRESS & LEGAL DESCRIPTION & CK DIGIT

044200 14.002-2-3.1 Address: Scotch Rd Town of: Freedom

Yorkshire/pioneer School:

NYS Tax & Finance School District Code:

20,800

100.00

20,800

322 - Rural vac>10 Roll Sect. 1 Parcel Acreage: 9.60

Account No.

Bank Code

Estimated State Aid:

CNTY 19,991,024

TOWN 101,000

PROPERTY TAXPAYER'S BILL OF RIGHTS

The Total Assessed Value of this property is:

The Uniform Percentage of Value used to establish assessments in your municipality was: The assessor estimates the Full Market Value of this property as of July 1, 2012 was:

If you feel your assessment is too high, you have the right to seek a reduction in the future. For further information, please talk to your assessor or go to www.cattco.org/real_property. Please note that the period for filing complaints

on the above assessment has passed.

For more information, call your assessor at 716/492-0961

Value Tax Purpose Full Value Estimate Value Exemption Exemption Tax Purpose Full Value Estimate

PROPERTY TAX Taxing Purpose	<u>ES</u>	Total Tax Levy	% Change From <u>Prior Year</u>	Taxable Assessed Value or Units	Rates per \$1000 or per Unit	Tax Amount
County Tax - 2014		974,852	6.0	20,800.00	8.311893	172.89
Medicaid		572,071	-1.1	20,800.00	4.877657	101.46
Town Tax - 2014		470,669	0.5	20,800.00	4.008312	83.37
Arcade Fire	TOTAL	51,819	8.6	20,800.00	.610259	12.69
If 65 or over, and this is your primary residence, you may be						
eligible for a Sr. Ci	tizen exemption.	You must apply by 3/1.				

Property description(s): 06 06 03

Ff 370.00

PENALTY SCHEDULE	Penalty/Interest	Amount	Total Due
Due By: 01/31/2014	0.00	370.41	370.41
02/28/2014	3.70	370.41	374.11
03/31/2014	7.41	370.41	377.82

TOTAL TAXES DUE

7.41

\$370.41

000796

\$370.41

Apply For Third Party Notification By: 12/15/2014

377.82

CHECK BOX [] AND RETURN ENTIRE BILL FOR RECEIPT

Bill No. 2014 TOWN & COUNTY TAXES 044200 14.002-2-3.1 RECEIVER'S STUB Freedom Town of: Pay By: 01/31/2014 Bank Code 0.00 370.41 370.41 School: Yorkshire/pioneer 02/28/2014 3.70 370.41 374.11 Property Address: TOTAL TAXES DUE Scotch Rd

03/31/2014

McKerrow Robert D McKerrow Margaret 7 Dow Rd Freedom, NY 14065



370.41

* For Fiscal Year 01/01/2014 to 12/31/2014

* Warrant Date 12/11/2013

Bill No. Sequence No.

000797 704

Page No. 1 of 1

MAKE CHECKS PAYABLE TO:

Freedom Tax Collector 1188 Eagle Street POB 89 Sandusky, NY 14133

716-492-0961 ext 1

Exemption

TO PAY IN PERSON

1188 Eagle St Mon 9:00AM-1PM

Wed 1-4PM (Jan only)

Full Value Estimate

Thurs 1-4PM (Jan only) & 6-9PM

Fri 9:00AM-1PM Sat 9:00AM - Noon

McKerrow Robert D 7 Dow Rd Freedom, NY 14065

SWIS S/B/L ADDRESS & LEGAL DESCRIPTION & CK DIGIT

14.002-2-3.4 044200 Address: Scotch Rd Town of: Freedom

Yorkshire/pioneer School:

NYS Tax & Finance School District Code:

314 - Rural vac<10 Roll Sect. 1

5.00

Parcel Acreage:

Account No.

Bank Code

CNTY 19,991,024 **Estimated State Aid:**

14.800

100.00

14.800

TOWN 101,000

PROPERTY TAXPAYER'S BILL OF RIGHTS

The Total Assessed Value of this property is:

The Uniform Percentage of Value used to establish assessments in your municipality was:

Tax Purpose

The assessor estimates the Full Market Value of this property as of July 1, 2012 was: If you feel your assessment is too high, you have the right to seek a reduction in the future. For further information,

on the above assessment has passed.

For more information, call your assessor at 716/492-0961

Value

please talk to your assessor or go to www.cattco.org/real_property. Please note that the period for filing complaints Value Exemption Tax Purpose Full Value Estimate

PROPERTY TAX Taxing Purpose	ŒS	Total Tax Levy	% Change From <u>Prior Year</u>	Taxable Assessed Value or Units	Rates per \$1000 or per Unit	Tax Amount		
County Tax - 2014		974,852	6.0	14,800.00	8.311893	123.02		
Medicaid		572,071	-1.1	14,800.00	4.877657	72.19		
Town Tax - 2014		470,669	0.5	14,800.00	4.008312	59.32		
Arcade Fire	TOTAL	51,819	8.6	14,800.00	.610259	9.03		
If 65 or over, and this is your primary residence, you may be								
eligible for a Sr. Ci	eligible for a Sr. Citizen exemption. You must apply by 3/1.							

Property description(s): 06 06 03

Ff 195.00

PENALTY SCHEDULE	Penalty/Interest	<u>Amount</u>	Total Due
Due By: 01/31/2014	0.00	263.56	263.56
02/28/2014	2.64	263.56	266.20
03/31/2014	5.27	263.56	268.83

TOTAL TAXES DUE

2.64

5.27

\$263.56

Apply For Third Party Notification By: 12/15/2014

Freedom

Scotch Rd

Yorkshire/pioneer

CHECK BOX [] AND RETURN ENTIRE BILL FOR RECEIPT

2014 TOWN & COUNTY TAXES RECEIVER'S STUB

02/28/2014

03/31/2014

Pay By: 01/31/2014 0.00

263.56 263.56 263.56 Bill No. 044200 14.002-2-3.4

000797

Bank Code 263.56

266.20

268.83

TOTAL TAXES DUE

\$263.56

McKerrow Robert D 7 Dow Rd Freedom, NY 14065

Town of:

School:



* For Fiscal Year 01/01/2014 to 12/31/2014

* Warrant Date 12/11/2013

Bill No. Sequence No.

000798 705

Page No.

1 of 1

MAKE CHECKS PAYABLE TO:

Freedom Tax Collector 1188 Eagle Street POB 89 Sandusky, NY 14133

716-492-0961 ext 1

TO PAY IN PERSON

1188 Eagle St Mon 9:00AM-1PM

Wed 1-4PM (Jan only)

Thurs 1-4PM (Jan only) & 6-9PM

Fri 9:00AM-1PM Sat 9:00AM - Noon

McKerrow Robert D 7 Dow Rd Freedom, NY 14065

School:

044200

Address:

Town of:

Yorkshire/pioneer NYS Tax & Finance School District Code:

30,900

100.00

30,900

322 - Rural vac>10 Roll Sect. 1

SWIS S/B/L ADDRESS & LEGAL DESCRIPTION & CK DIGIT

Parcel Acreage: 23.00

14.002-2-6.1

Dow Rd

Freedom

Account No. 0369

Bank Code

CNTY 19,991,024 **Estimated State Aid:**

TOWN 101,000

PROPERTY TAXPAYER'S BILL OF RIGHTS

The Total Assessed Value of this property is:

The Uniform Percentage of Value used to establish assessments in your municipality was:

The assessor estimates the Full Market Value of this property as of July 1, 2012 was:

If you feel your assessment is too high, you have the right to seek a reduction in the future. For further information, please talk to your assessor or go to www.cattco.org/real_property. Please note that the period for filing complaints

on the above assessment has passed.

For more information, call your assessor at 716/492-0961

Value Tax Purpose Full Value Estimate Value Exemption Exemption Tax Purpose Full Value Estimate

PROPERTY TAXE	<u>S</u>		% Change From	Taxable Assessed Value or Units	Rates per \$1000	
Taxing Purpose		Total Tax Levy	Prior Year	Tunuse Tablessed Value of Chills	or per Unit	Tax Amount
County Tax - 2014		974,852	6.0	30,900.00	8.311893	256.84
Medicaid		572,071	-1.1	30,900.00	4.877657	150.72
Town Tax - 2014		470,669	0.5	30,900.00	4.008312	123.86
Arcade Fire	TOTAL	51,819	8.6	30,900.00	.610259	18.86
If 65 or over, and this is your primary residence, you may be						
eligible for a Sr. Citizen exemption. You must apply by 3/1.						

Property description(s): 05 06 03 Ff 524.47

Penalty/Interest	<u>Amount</u>	Total Due
0.00	550.28	550.28
5.50	550.28	555.78
11.01	550.28	561.29
	0.00 5.50	0.00 550.28 5.50 550.28

TOTAL TAXES DUE

\$550.28

Apply For Third Party Notification By: 12/15/2014

CHECK BOX [] AND RETURN ENTIRE BILL FOR RECEIPT

Bill No. 000798 2014 TOWN & COUNTY TAXES 044200 14.002-2-6.1 RECEIVER'S STUB Town of: Freedom Pay By: 01/31/2014 **Bank Code** 0.00 550.28 550.28 School: Yorkshire/pioneer 02/28/2014 5.50 550.28 555.78 Property Address: TOTAL TAXES DUE Dow Rd 03/31/2014 11.01 550.28 561.29 \$550.28

McKerrow Robert D 7 Dow Rd Freedom, NY 14065



* For Fiscal Year 01/01/2014 to 12/31/2014

* Warrant Date 12/11/2013

Bill No. Sequence No.

000799

Page No.

706 1 of 1

MAKE CHECKS PAYABLE TO:

Freedom Tax Collector 1188 Eagle Street POB 89 Sandusky, NY 14133

716-492-0961 ext 1

TO PAY IN PERSON

1188 Eagle St Mon 9:00AM-1PM

Wed 1-4PM (Jan only)

Thurs 1-4PM (Jan only) & 6-9PM

Fri 9:00AM-1PM Sat 9:00AM - Noon

McKerrow Robert D McKerrow Margaret

7 Dow Rd

Freedom, NY 14065

SWIS S/B/L ADDRESS & LEGAL DESCRIPTION & CK DIGIT

14.002-2-6.2 044200 Address: 7 Dow Rd Town of: Freedom

Yorkshire/pioneer School:

NYS Tax & Finance School District Code:

140,000

100.00

140,000

210 - 1 Family Res Roll Sect. 1 **Parcel Dimensions:** 208.73 X 183.98

Account No.

Bank Code

Estimated State Aid:

CNTY 19,991,024

TOWN 101,000

PROPERTY TAXPAYER'S BILL OF RIGHTS

The Total Assessed Value of this property is:

The Uniform Percentage of Value used to establish assessments in your municipality was: The assessor estimates the Full Market Value of this property as of July 1, 2012 was:

If you feel your assessment is too high, you have the right to seek a reduction in the future. For further information, please talk to your assessor or go to www.cattco.org/real_property. Please note that the period for filing complaints

on the above assessment has passed.

For more information, call your assessor at 716/492-0961

Value Tax Purpose Full Value Estimate Value Exemption Exemption Tax Purpose Full Value Estimate

PROPERTY TAX Taxing Purpose	<u>ES</u>	Total Tax Levy	% Change From <u>Prior Year</u>	Taxable Assessed Value or Units	Rates per \$1000 or per Unit	Tax Amount
County Tax - 2014		974,852	6.0	140,000.00	8.311893	1,163.67
Medicaid		572,071	-1.1	140,000.00	4.877657	682.87
Town Tax - 2014		470,669	0.5	140,000.00	4.008312	561.16
Arcade Fire	TOTAL	51,819	8.6	140,000.00	.610259	85.44
If 65 or over, and this is your primary residence, you may be						
eligible for a Sr. Ci	tizen exemption.	You must apply by 3/1.				

Property description(s): 05 06 03

renaity/interest	Amount	10tal Due
0.00	2,493.14	2,493.14
24.93	2,493.14	2,518.07
49.86	2,493.14	2,543.00
	0.00 24.93	0.00 2,493.14 24.93 2,493.14

TOTAL TAXES DUE

\$2,493.14

Apply For Third Party Notification By: 12/15/2014

CHECK BOX [] AND RETURN ENTIRE BILL FOR RECEIPT

Bill No. 000799 2014 TOWN & COUNTY TAXES 044200 14.002-2-6.2 RECEIVER'S STUB Town of: Freedom Pay By: 01/31/2014 **Bank Code** 0.00 2,493,14 2,493.14 School: Yorkshire/pioneer 02/28/2014 24.93 2,493.14 2,518.07 Property Address: 7 Dow Rd TOTAL TAXES DUE 03/31/2014 49.86 2,493.14 2,543.00 \$2,493.14

McKerrow Robert D McKerrow Margaret 7 Dow Rd Freedom, NY 14065



* For Fiscal Year 01/01/2014 to 12/31/2014

* Warrant Date 12/11/2013

Bill No. Sequence No.

000800 707

Page No.

1 of 1

MAKE CHECKS PAYABLE TO:

Freedom Tax Collector 1188 Eagle Street POB 89 Sandusky, NY 14133

716-492-0961 ext 1

TO PAY IN PERSON

1188 Eagle St Mon 9:00AM-1PM Wed 1-4PM (Jan only)

Thurs 1-4PM (Jan only) & 6-9PM

Fri 9:00AM-1PM Sat 9:00AM - Noon

McKerrow Robert D McKerrow Margaret

7 Dow St

Freedom, NY 14065

SWIS S/B/L ADDRESS & LEGAL DESCRIPTION & CK DIGIT

14.005-1-35 044200

Address: Rte 98 Town of: Freedom

School: Yorkshire/pioneer

NYS Tax & Finance School District Code:

68,800

100.00

68,800

411 - Apartment Roll Sect. 1 **Parcel Dimensions:** 125.00 X 140.00

Account No.

Bank Code

Estimated State Aid:

CNTY 19,991,024

TOWN 101,000

PROPERTY TAXPAYER'S BILL OF RIGHTS

The Total Assessed Value of this property is:

The Uniform Percentage of Value used to establish assessments in your municipality was: The assessor estimates the Full Market Value of this property as of July 1, 2012 was:

If you feel your assessment is too high, you have the right to seek a reduction in the future. For further information, please talk to your assessor or go to www.cattco.org/real_property. Please note that the period for filing complaints

on the above assessment has passed.

For more information, call your assessor at 716/492-0961

Exemption	Value	Tax Purpose	Full Value Estimate	Exemption	Value	Tax Purpose	Full Value Estimate
Exchiption	v aruc	Tux Turpose	I dii value Estillate	Excliption	v aruc	Tax Turpose	Tull value Estillate

PROPERTY TAX Taxing Purpose	<u>KES</u>	Total Tax Levy	% Change From <u>Prior Year</u>	Taxable Assessed Value or Units	Rates per \$1000 or per Unit	Tax Amount
County Tax - 2014	1	974,852	6.0	68,800.00	8.311893	571.86
Medicaid		572,071	-1.1	68,800.00	4.877657	335.58
Town Tax - 2014		470,669	0.5	68,800.00	4.008312	275.77
Arcade Fire	TOTAL	51,819	8.6	68,800.00	.610259	41.99
Light	TOTAL	2,500	0.0	68,800.00	.245637	16.90
If 65 or over, and this is your primary residence, you may be						
eligible for a Sr. Citizen exemption. You must apply by 3/1.						

Property description(s): 38 06 03

PENALTY SCHEDULE	renaity/interest	Amount	1 otal Due
Due By: 01/31/2014	0.00	1,242.10	1,242.10
02/28/2014	12.42	1,242.10	1,254.52
03/31/2014	24.84	1,242.10	1,266.94

TOTAL TAXES DUE

\$1,242.10

Apply For Third Party Notification By: 12/15/2014

CHECK BOX [] AND RETURN ENTIRE BILL FOR RECEIPT

Bill No. 000800 2014 TOWN & COUNTY TAXES 044200 RECEIVER'S STUB 14.005-1-35 Town of: Freedom Pay By: 01/31/2014 **Bank Code** 0.00 1,242,10 1,242.10 School: Yorkshire/pioneer 02/28/2014 12.42 1,242.10 1,254.52 Property Address: TOTAL TAXES DUE Rte 98 03/31/2014 24.84 1,242.10 1,266.94 \$1,242.10

McKerrow Robert D McKerrow Margaret 7 Dow St Freedom, NY 14065



* For Fiscal Year 01/01/2014 to 12/31/2014

* Warrant Date 12/11/2013

Bill No. Sequence No.

000801

Page No.

MAKE CHECKS PAYABLE TO:

Freedom Tax Collector 1188 Eagle Street POB 89

716-492-0961 ext 1

Exemption

Sandusky, NY 14133

TO PAY IN PERSON

1188 Eagle St Mon 9:00AM-1PM

Wed 1-4PM (Jan only)

Full Value Estimate

Thurs 1-4PM (Jan only) & 6-9PM

Fri 9:00AM-1PM Sat 9:00AM - Noon

McKerrow Robert D PO Box 125

Sandusky, NY 14133

SWIS S/B/L ADDRESS & LEGAL DESCRIPTION & CK DIGIT

14.005-2-16 044200

Address: Eagle St Town of: Freedom

School: Yorkshire/pioneer

NYS Tax & Finance School District Code:

431 - Auto dealer Roll Sect. 1

Parcel Dimensions: 227.30 X 188.00

Account No.

Bank Code

Estimated State Aid:

Value

CNTY 19,991,024

TOWN 101,000

Full Value Estimate

PROPERTY TAXPAYER'S BILL OF RIGHTS

The Total Assessed Value of this property is:

The Uniform Percentage of Value used to establish assessments in your municipality was:

Tax Purpose

The assessor estimates the Full Market Value of this property as of July 1, 2012 was:

If you feel your assessment is too high, you have the right to seek a reduction in the future. For further information,

please talk to your assessor or go to www.cattco.org/real_property. Please note that the period for filing complaints on the above assessment has passed.

Value

217,300 100.00

217,300

Tax Purpose

PROPERTY TAX	 <u>XES</u>	Total Tax Levy	% Change From <u>Prior Year</u>	Taxable Assessed Value or Units	Rates per \$1000 or per Unit	Tax Amount
County Tax - 2014	1	974,852	6.0	217,300.00	8.311893	1,806.17
Medicaid		572,071	-1.1	217,300.00	4.877657	1,059.91
Town Tax - 2014		470,669	0.5	217,300.00	4.008312	871.01
Arcade Fire	TOTAL	51,819	8.6	217,300.00	.610259	132.61
Light	TOTAL	2,500	0.0	217.300.00	245637	53.38

If 65 or over, and this is your primary residence, you may be eligible for a Sr. Citizen exemption. You must apply by 3/1. For more information, call your assessor at 716/492-0961

Property description(s): 38 06 03 L/p 768-588, 793-554

PENALTY SCHEDULE	Penalty/Interest	Amount	Total Due
Due By: 01/31/2014	0.00	3,923.08	3,923.08
02/28/2014	39.23	3,923.08	3,962.31
03/31/2014	78.46	3,923.08	4,001.54

TOTAL TAXES DUE

Exemption

\$3,923.08

Apply For Third Party Notification By: 12/15/2014

Freedom

Eagle St

Yorkshire/pioneer

CHECK BOX [] AND RETURN ENTIRE BILL FOR RECEIPT

2014 TOWN & COUNTY TAXES RECEIVER'S STUB

0.00

Pay By: 01/31/2014 02/28/2014 39.23 03/31/2014 78.46 3,923.08 3,923.08 3,923.08 3.923.08 3,962.31

4,001.54

Bill No. 000801 044200 14.005-2-16

Bank Code

TOTAL TAXES DUE

\$3,923.08

McKerrow Robert D PO Box 125 Sandusky, NY 14133

Town of:

School:



* For Fiscal Year 01/01/2014 to 12/31/2014

* Warrant Date 12/11/2013

Bill No. Sequence No.

000802

Page No.

710 1 of 1

MAKE CHECKS PAYABLE TO:

Freedom Tax Collector 1188 Eagle Street POB 89 Sandusky, NY 14133

716-492-0961 ext 1

TO PAY IN PERSON

1188 Eagle St Mon 9:00AM-1PM Wed 1-4PM (Jan only)

Thurs 1-4PM (Jan only) & 6-9PM

Fri 9:00AM-1PM Sat 9:00AM - Noon

McKuhn Jack 10330 Osmun Road

Farmersville Station, NY 14060

SWIS S/B/L ADDRESS & LEGAL DESCRIPTION & CK DIGIT

23.002-1-6.1 044200 Address: 10330 Osmun Rd

Town of: Freedom

School:

Yorkshire/pioneer **NYS Tax & Finance School District Code:**

Roll Sect. 1

280 - Res Multiple Parcel Acreage: 129.00

Account No.

Bank Code

CNTY 19,991,024 **Estimated State Aid:**

195,500

100.00

195,500

TOWN 101,000

PROPERTY TAXPAYER'S BILL OF RIGHTS

The Total Assessed Value of this property is: The Uniform Percentage of Value used to establish assessments in your municipality was:

The assessor estimates the Full Market Value of this property as of July 1, 2012 was:

If you feel your assessment is too high, you have the right to seek a reduction in the future. For further information, please talk to your assessor or go to www.cattco.org/real_property. Please note that the period for filing complaints on the above assessment has passed.

Exemption	<u>Value Tax Purpose</u> <u>Full Value E</u>	stimate Exemption	<u>Value</u> <u>Tax Purpose</u>	Full Value Estimate
Ag Dist	21,963 CO/TOWN/SCH 21,96	3 Aged C/t	78,092 COUNTY	78,092
Aged C/t	78,092 TOWN 78,09	2		

PROPERTY TAXES Taxing Purpose	Total Tax Levy	% Change From Prior Year	Taxable Assessed Value or Units	Rates per \$1000 or per Unit	Tax Amount		
County Town 2014	074.952		05 445 00	0.211002	702.22		
County Tax - 2014	974,852	6.0	95,445.00	8.311893	793.33		
Medicaid	572,071	-1.1	95,445.00	4.877657	465.55		
Town Tax - 2014	470,669	0.5	95,445.00	4.008312	382.57		
Famersville Fire TOTAL	20,463	15.3	195,500.00	1.016363	198.70		
If 65 or over, and this is your primary residence, you may be							
eligible for a Sr. Citizen exemption. You must apply by 3/1.							

MAY BE SUBJECT TO PAYMENT UNDER AG DIST LAW UNTIL 2017

For more information, call your assessor at 716/492-0961

Property description(s): 10 06 03

PENALTY SCHI	EDULE <u>Penaity/Inter</u>	est Amount	Total Due
Due By: 01/31/20	0.00	1,840.15	1,840.15
02/28/20	18.40	1,840.15	1,858.55
03/31/20	36.80	1,840.15	1,876.95

TOTAL TAXES DUE

\$1,840.15

Apply For Third Party Notification By: 12/15/2014

CHECK BOX [] AND RETURN ENTIRE BILL FOR RECEIPT

Bill No. 000802 2014 TOWN & COUNTY TAXES 044200 23.002-1-6.1 RECEIVER'S STUB Town of: Freedom Pay By: 01/31/2014 **Bank Code** 0.00 1.840.15 1.840.15 School: Yorkshire/pioneer 02/28/2014 18.40 1,840.15 1,858.55 Property Address: 10330 Osmun Rd TOTAL TAXES DUE 1,840.15 03/31/2014 1,876.95 36.80 \$1,840.15

McKuhn Jack 10330 Osmun Road Farmersville Station.NY 14060



* For Fiscal Year 01/01/2014 to 12/31/2014

* Warrant Date 12/11/2013

Bill No. Sequence No.

000803 711

nence No. 711
Page No. 1 of 1

MAKE CHECKS PAYABLE TO:

Freedom Tax Collector 1188 Eagle Street POB 89 Sandusky, NY 14133

716-492-0961 ext 1

TO PAY IN PERSON

1188 Eagle St Mon 9:00AM-1PM
Wed 1-4PM (Jan only)

Thurs 1-4PM (Jan only) & 6-9PM

Fri 9:00AM-1PM Sat 9:00AM - Noon

McKune William G McKune Linda S 10307 Marble Spring Rd

Delevan, NY 14042

SWIS S/B/L ADDRESS & LEGAL DESCRIPTION & CK DIGIT

044200 22.002-1-16

Address: 10307 Marble Springs Rd

Town of: Freedom

School: Yorkshire/pioneer

NYS Tax & Finance School District Code:

60,800

100.00

60,800

210 - 1 Family Res **Roll Sect.** 1 **Parcel Dimensions:** 275.00 X 55.00

Account No. 0033

Bank Code

Estimated State Aid:

CNTY 19,991,024

TOWN 101,000

PROPERTY TAXPAYER'S BILL OF RIGHTS

The Uniform Percentage of Volume used to get

For more information, call your assessor at 716/492-0961

The **Uniform Percentage of Value** used to establish assessments in your municipality was:

The assessor estimates the **Full Market Value** of this property **as of July 1, 2012 was:**

If you feel your assessment is too high, you have the right to seek a reduction in the future. For further information, please talk to your assessor or go to www.cattco.org/real_property. Please note that the period for filing complaints on the above assessment has passed.

<u>Exemption</u> <u>Value</u> <u>Tax Purpose</u> <u>Full Value Estimate</u> <u>Exemption</u> <u>Value</u> <u>Tax Purpose</u> <u>Full Value Estimate</u>

PROPERTY TAXI Taxing Purpose	E <u>S</u>	Total Tax Levy	% Change From <u>Prior Year</u>	Taxable Assessed Value or Units	Rates per \$1000 or per Unit	Tax Amount
County Tax - 2014		974,852	6.0	60,800.00	8.311893	505.36
Medicaid		572,071	-1.1	60,800.00	4.877657	296.56
Town Tax - 2014		470,669	0.5	60,800.00	4.008312	243.71
Delevan Fire	TOTAL	9,000	0.0	60,800.00	.386094	23.47
If 65 or over, and this is your primary residence, you may be						
eligible for a Sr. Citizen exemption. You must apply by 3/1.						

Property description(s): 18 06 03

Penalty/Interest	<u>Amount</u>	<u> 1 otai Due</u>
0.00	1,069.10	1,069.10
10.69	1,069.10	1,079.79
21.38	1,069.10	1,090.48
	0.00 10.69	0.00 1,069.10 10.69 1,069.10

TOTAL TAXES DUE

\$1,069.10

Apply For Third Party Notification By: 12/15/2014

Taxes paid by _____CA CH

CHECK BOX [] AND RETURN ENTIRE BILL FOR RECEIPT

Bill No. 000803 2014 TOWN & COUNTY TAXES 044200 RECEIVER'S STUB 22.002-1-16 Freedom Town of: Pay By: 01/31/2014 **Bank Code** 0.00 1.069.10 1.069.10 School: Yorkshire/pioneer 02/28/2014 10.69 1,069.10 1,079.79 Property Address: 10307 Marble Springs Rd TOTAL TAXES DUE 03/31/2014 1,069.10 1,090.48 21.38 \$1,069.10

McKune William G McKune Linda S 10307 Marble Spring Rd Delevan, NY 14042



* For Fiscal Year 01/01/2014 to 12/31/2014

* Warrant Date 12/11/2013

Bill No. Sequence No.

000804 712

Page No.

1 of 1

MAKE CHECKS PAYABLE TO:

Freedom Tax Collector 1188 Eagle Street POB 89 Sandusky, NY 14133

716-492-0961 ext 1

TO PAY IN PERSON

1188 Eagle St Mon 9:00AM-1PM Wed 1-4PM (Jan only)

Thurs 1-4PM (Jan only) & 6-9PM

Fri 9:00AM-1PM Sat 9:00AM - Noon

McKune William G

McKune Linda 10307 Marble Springs Rd Delevan, NY 14042

SWIS S/B/L ADDRESS & LEGAL DESCRIPTION & CK DIGIT

044200 22.002-1-18

Address: 10307 Marble Springs Rd

Town of: Freedom

School: Yorkshire/pioneer

NYS Tax & Finance School District Code:

7,500

7,500

100.00

312 - Vac w/imprv Roll Sect. 1 **Parcel Dimensions:** 124.00 X 138.00

Account No.

Estimated State Aid:

Bank Code

CNTY 19,991,024

TOWN 101,000

PROPERTY TAXPAYER'S BILL OF RIGHTS

The Total Assessed Value of this property is:

The Uniform Percentage of Value used to establish assessments in your municipality was:

The assessor estimates the Full Market Value of this property as of July 1, 2012 was:

If you feel your assessment is too high, you have the right to seek a reduction in the future. For further information, please talk to your assessor or go to www.cattco.org/real_property. Please note that the period for filing complaints on the above assessment has passed.

Value Tax Purpose Full Value Estimate Value Exemption Exemption Tax Purpose Full Value Estimate

PROPERTY TAXI Taxing Purpose	<u>ES</u>	Total Tax Levy	% Change From <u>Prior Year</u>	Taxable Assessed Value or Units	Rates per \$1000 or per Unit	Tax Amount
County Tax - 2014		974,852	6.0	7,500.00	8.311893	62.34
Medicaid		572,071	-1.1	7,500.00	4.877657	36.58
Town Tax - 2014		470,669	0.5	7,500.00	4.008312	30.06
Delevan Fire	TOTAL	9,000	0.0	7,500.00	.386094	2.90
If 65 or over, and the	is is your prima	ry residence, you may be				

eligible for a Sr. Citizen exemption. You must apply by 3/1. For more information, call your assessor at 716/492-0961

Property description(s): 18 06 04

PENALTY SCHEDULE	Penalty/Interest	Amount	Total Due	TOTAL TAVES DIE
Due By: 01/31/2014	0.00	131.88	131.88	TOTAL TAXES DUE
02/28/2014	1.32	131.88	133.20	
03/31/2014	2.64	131.88	134.52	

\$131.88

\$131.88

Apply For Third Party Notification By: 12/15/2014

CHECK BOX [] AND RETURN ENTIRE BILL FOR RECEIPT

Bill No. 000804 2014 TOWN & COUNTY TAXES 044200 RECEIVER'S STUB 22.002-1-18 Freedom Town of: Pay By: 01/31/2014 **Bank Code** 0.00 131.88 131.88 School: Yorkshire/pioneer 02/28/2014 1.32 131.88 133.20 Property Address: TOTAL TAXES DUE 10307 Marble Springs Rd 03/31/2014 134.52 2.64 131.88

McKune William G McKune Linda 10307 Marble Springs Rd Delevan, NY 14042



* For Fiscal Year 01/01/2014 to 12/31/2014

* Warrant Date 12/11/2013

Bill No. Sequence No.

1.67

000805 713

Page No. 1 of 1

MAKE CHECKS PAYABLE TO:

Freedom Tax Collector 1188 Eagle Street POB 89 Sandusky, NY 14133

716-492-0961 ext 1

TO PAY IN PERSON

1188 Eagle St Mon 9:00AM-1PM Wed 1-4PM (Jan only)

Thurs 1-4PM (Jan only) & 6-9PM

Fri 9:00AM-1PM Sat 9:00AM - Noon

Mcvav Edward T Mcvay Beverly R 10998 Osmun Rd Freedom, NY 14065

SWIS S/B/L ADDRESS & LEGAL DESCRIPTION & CK DIGIT

044200 14.002-3-8

Address: 10998 Osmun Rd

Town of: Freedom

Yorkshire/pioneer School:

NYS Tax & Finance School District Code:

98,300

100.00

98,300

210 - 1 Family Res Roll Sect. 1

Parcel Acreage: Account No.

Bank Code

Estimated State Aid:

CNTY 19,991,024

TOWN 101,000

PROPERTY TAXPAYER'S BILL OF RIGHTS

The Total Assessed Value of this property is:

The Uniform Percentage of Value used to establish assessments in your municipality was:

The assessor estimates the Full Market Value of this property as of July 1, 2012 was:

If you feel your assessment is too high, you have the right to seek a reduction in the future. For further information, please talk to your assessor or go to www.cattco.org/real_property. Please note that the period for filing complaints

on the above assessment has passed.

For more information, call your assessor at 716/492-0961

Value Tax Purpose Full Value Estimate Value Exemption Exemption Tax Purpose Full Value Estimate

PROPERTY TAXES		% Change From	Taxable Assessed Value or Units	Rates per \$1000	
Taxing Purpose	Total Tax Levy	Prior Year		or per Unit	Tax Amount
County Tax - 2014	974,852	6.0	98,300.00	8.311893	817.06
Medicaid	572,071	-1.1	98,300.00	4.877657	479.47
Town Tax - 2014	470,669	0.5	98,300.00	4.008312	394.02
Arcade Fire TOTAL	51,819	8.6	98,300.00	.610259	59.99
If 65 or over, and this is your primary residence, you may be					
eligible for a Sr. Citizen exemption. You must apply by 3/1.					

Property description(s): 13 06 03

Penalty/Interest	Amount	<u> 1 otal Due</u>
0.00	1,750.54	1,750.54
17.51	1,750.54	1,768.05
35.01	1,750.54	1,785.55
	0.00 17.51	0.00 1,750.54 17.51 1,750.54

TOTAL TAXES DUE

\$1,750.54

Apply For Third Party Notification By: 12/15/2014

CHECK BOX [] AND RETURN ENTIRE BILL FOR RECEIPT

Bill No. 2014 TOWN & COUNTY TAXES 000805 044200 RECEIVER'S STUB 14.002-3-8 Town of: Freedom Pay By: 01/31/2014 **Bank Code** 0.00 1.750.54 1.750.54 School: Yorkshire/pioneer 02/28/2014 17.51 1,750.54 1,768.05 Property Address: 10998 Osmun Rd TOTAL TAXES DUE 1,750.54 03/31/2014 35.01 1,785.55 \$1,750.54

Mcvay Edward T Mcvay Beverly R 10998 Osmun Rd Freedom, NY 14065



* For Fiscal Year 01/01/2014 to 12/31/2014

* Warrant Date 12/11/2013

Bill No. Sequence No.

000806

Page No.

714 1 of 1

MAKE CHECKS PAYABLE TO:

Freedom Tax Collector 1188 Eagle Street POB 89 Sandusky, NY 14133

716-492-0961 ext 1

TO PAY IN PERSON

1188 Eagle St Mon 9:00AM-1PM Wed 1-4PM (Jan only)

Thurs 1-4PM (Jan only) & 6-9PM

Fri 9:00AM-1PM Sat 9:00AM - Noon

Melrose Brian P Melrose Tonya 25 County Creek Lane Hilton, NY 14468

SWIS S/B/L ADDRESS & LEGAL DESCRIPTION & CK DIGIT

6.004-1-22 044200

Address: Scotch/Blooming Hill Rd

Town of: Freedom

School: Yorkshire/pioneer

NYS Tax & Finance School District Code:

260 - Seasonal res Roll Sect. 1 1.02

31.900

100.00

31.900

Parcel Acreage: Account No.

Bank Code

Estimated State Aid:

CNTY 19,991,024

TOWN 101,000

PROPERTY TAXPAYER'S BILL OF RIGHTS

The Total Assessed Value of this property is:

The Uniform Percentage of Value used to establish assessments in your municipality was:

The assessor estimates the Full Market Value of this property as of July 1, 2012 was:

If you feel your assessment is too high, you have the right to seek a reduction in the future. For further information, please talk to your assessor or go to www.cattco.org/real_property. Please note that the period for filing complaints on the above assessment has passed.

Value Tax Purpose Full Value Estimate Value Exemption Exemption Tax Purpose Full Value Estimate

PROPERTY TAX	<u>ES</u>		% Change From	Taxable Assessed Value or Units	Rates per \$1000	
Taxing Purpose		Total Tax Levy	Prior Year		or per Unit	Tax Amount
County Tax - 2014		974,852	6.0	31,900.00	8.311893	265.15
Medicaid		572,071	-1.1	31,900.00	4.877657	155.60
Town Tax - 2014		470,669	0.5	31,900.00	4.008312	127.87
Arcade Fire	TOTAL	51,819	8.6	31,900.00	.610259	19.47
If 65 or over, and this is your primary residence, you may be						
eligible for a Sr. Citizen exemption. You must apply by 3/1.						

Property description(s): 07 06 03 Blooming Hill Sd Lot 16

For more information, call your assessor at 716/492-0961

PENALTY SCHEDULE	Penaity/Interest	<u>Amount</u>	Total Due
Due By: 01/31/2014	0.00	568.09	568.09
02/28/2014	5.68	568.09	573.77
03/31/2014	11.36	568.09	579.45

TOTAL TAXES DUE

\$568.09

Apply For Third Party Notification By: 12/15/2014

CHECK BOX [] AND RETURN ENTIRE BILL FOR RECEIPT

Bill No. 000806 2014 TOWN & COUNTY TAXES RECEIVER'S STUB 044200 6.004-1-22 Town of: Freedom Pay By: 01/31/2014 **Bank Code** 0.00 568.09 568.09 School: Yorkshire/pioneer 02/28/2014 5.68 568.09 573.77 Property Address: Scotch/Blooming Hill Rd TOTAL TAXES DUE 03/31/2014 568.09 579.45 11.36 \$568.09

Melrose Brian P Melrose Tonva 25 County Creek Lane Hilton, NY 14468



* For Fiscal Year 01/01/2014 to 12/31/2014

* Warrant Date 12/11/2013

Bill No. Sequence No.

000807 715

1 of 1

Page No.

MAKE CHECKS PAYABLE TO:

Freedom Tax Collector 1188 Eagle Street POB 89 Sandusky, NY 14133

716-492-0961 ext 1

TO PAY IN PERSON 1188 Eagle St Mon 9:00AM-1PM

Wed 1-4PM (Jan only)

Thurs 1-4PM (Jan only) & 6-9PM

Fri 9:00AM-1PM Sat 9:00AM - Noon

Menter Joel Carlin-Menter Shannon 230 Carolina St

Buffalo, NY 14201

SWIS S/B/L ADDRESS & LEGAL DESCRIPTION & CK DIGIT

044200 6.003-4-27 Address: Sunrise Ln Town of: Freedom

Yorkshire/pioneer School:

NYS Tax & Finance School District Code:

312 - Vac w/imprv Roll Sect. 1 Parcel Acreage: 2.47

Account No.

Bank Code

CNTY 19,991,024 **Estimated State Aid:**

8,700

8,700

100.00

TOWN 101,000

PROPERTY TAXPAYER'S BILL OF RIGHTS

The Total Assessed Value of this property is:

The Uniform Percentage of Value used to establish assessments in your municipality was:

The assessor estimates the Full Market Value of this property as of July 1, 2012 was:

If you feel your assessment is too high, you have the right to seek a reduction in the future. For further information, please talk to your assessor or go to www.cattco.org/real_property. Please note that the period for filing complaints

on the above assessment has passed.

Value Tax Purpose Full Value Estimate Value Exemption Exemption Tax Purpose Full Value Estimate

PROPERTY TAX Taxing Purpose	<u>KES</u>	Total Tax Levy	% Change From <u>Prior Year</u>	Taxable Assessed Value or Units	Rates per \$1000 or per Unit	Tax Amount
County Tax - 2014	1	974,852	6.0	8,700.00	8.311893	72.31
Medicaid		572,071	-1.1	8,700.00	4.877657	42.44
Town Tax - 2014		470,669	0.5	8,700.00	4.008312	34.87
School Relevy						131.95
Arcade Fire	TOTAL	51,819	8.6	8,700.00	.610259	5.31
If 65 or over, and t	this is your prima	ry residence, you may be				

eligible for a Sr. Citizen exemption. You must apply by 3/1. For more information, call your assessor at 716/492-0961 Taxes from one or more prior levies remain due and owing as of

12/10/12. For payment information contact the County Treasurers

Office at 716/701-3296 or 716/938-2290.

CONTINUED FAILURE TO PAY ALL OF THE TAXES LEVIED AGAINST THE

PROPERTY WILL RESULT IN THE LOSS OF YOUR PROPERTY.

Roger Abell Sd Lot 24 Property description(s): 32 06 03

PENALTY SCHEDUL	E <u>Penalty/Interest</u>	<u>Amount</u>	Total Due	
Due By: 01/31/2014	0.00	286.88	286.88	
02/28/2014	2.87	286.88	289.75	
03/31/2014	5.74	286.88	292.62	

TOTAL TAXES DUE

\$286.88

000807

6.003-4-27

Apply For Third Party Notification By: 12/15/2014

Yorkshire/pioneer

Sunrise Ln

CHECK BOX [] AND RETURN ENTIRE BILL FOR RECEIPT

2014 TOWN & COUNTY TAXES RECEIVER'S STUB Town of: Freedom

Pay By: 01/31/2014 0.00 286.88 286.88 02/28/2014 2.87 286.88 289.75 03/31/2014 5.74 292.62 286.88

\$286.88 ** Prior Taxes Due **

TOTAL TAXES DUE

Bill No.

Bank Code

044200

Menter Joel Carlin-Menter Shannon 230 Carolina St Buffalo, NY 14201

School:



* For Fiscal Year 01/01/2014 to 12/31/2014

* Warrant Date 12/11/2013

Bill No. Sequence No.

000808

Page No.

716 1 of 1

MAKE CHECKS PAYABLE TO:

Freedom Tax Collector 1188 Eagle Street POB 89 Sandusky, NY 14133

716-492-0961 ext 1

TO PAY IN PERSON

1188 Eagle St Mon 9:00AM-1PM Wed 1-4PM (Jan only)

Thurs 1-4PM (Jan only) & 6-9PM

Fri 9:00AM-1PM Sat 9:00AM - Noon

Mesiah Frank Mesiah Ulrica A 78 Crescent Ave Buffalo, NY 14214

SWIS S/B/L ADDRESS & LEGAL DESCRIPTION & CK DIGIT

6.004-1-18 044200 Address: Scotch Rd Town of: Freedom

Yorkshire/pioneer School:

NYS Tax & Finance School District Code:

13,400

100.00

13,400

270 - Mfg housing Roll Sect. 1 Parcel Acreage: 1.02

Account No.

Bank Code

Estimated State Aid:

CNTY 19,991,024

TOWN 101,000

PROPERTY TAXPAYER'S BILL OF RIGHTS

The Total Assessed Value of this property is:

The Uniform Percentage of Value used to establish assessments in your municipality was:

The assessor estimates the Full Market Value of this property as of July 1, 2012 was: If you feel your assessment is too high, you have the right to seek a reduction in the future. For further information, please talk to your assessor or go to www.cattco.org/real_property. Please note that the period for filing complaints

on the above assessment has passed.

For more information, call your assessor at 716/492-0961

Value Tax Purpose Full Value Estimate Value Exemption Exemption Tax Purpose Full Value Estimate

PROPERTY TAXE <u>Taxing Purpose</u>	<u>S</u>	Total Tax Levy	% Change From <u>Prior Year</u>	Taxable Assessed Value or Units	Rates per \$1000 or per Unit	Tax Amount
County Tax - 2014		974,852	6.0	13,400.00	8.311893	111.38
Medicaid		572,071	-1.1	13,400.00	4.877657	65.36
Town Tax - 2014		470,669	0.5	13,400.00	4.008312	53.71
Arcade Fire	TOTAL	51,819	8.6	13,400.00	.610259	8.18
If 65 or over, and this	s is your prima	ry residence, you may be				
eligible for a Sr. Citiz	zen exemption.	You must apply by 3/1.				

Property description(s): 07 06 03 Blooming Hill Sd Lot 13

PENALTY SCHEDULE	Penalty/Interest	Amount	Total Due
Due By: 01/31/2014	0.00	238.63	238.63
02/28/2014	2.39	238.63	241.02
03/31/2014	4.77	238.63	243.40

TOTAL TAXES DUE

\$238.63

Apply For Third Party Notification By: 12/15/2014

CHECK BOX [] AND RETURN ENTIRE BILL FOR RECEIPT

Bill No. 000808 2014 TOWN & COUNTY TAXES 044200 RECEIVER'S STUB 6.004-1-18 Town of: Freedom Pay By: 01/31/2014 **Bank Code** 0.00 238.63 238.63 School: Yorkshire/pioneer 02/28/2014 2.39 238.63 241.02 Property Address: TOTAL TAXES DUE Scotch Rd 03/31/2014 4.77 243.40 238.63 \$238.63

Mesiah Frank Mesiah Ulrica A 78 Crescent Ave Buffalo, NY 14214



* For Fiscal Year 01/01/2014 to 12/31/2014

* Warrant Date 12/11/2013

Bill No. Sequence No.

000810 717

Page No.

1 of 1

MAKE CHECKS PAYABLE TO:

Freedom Tax Collector 1188 Eagle Street POB 89 Sandusky, NY 14133

716-492-0961 ext 1

TO PAY IN PERSON

1188 Eagle St Mon 9:00AM-1PM Wed 1-4PM (Jan only)

Thurs 1-4PM (Jan only) & 6-9PM

Fri 9:00AM-1PM Sat 9:00AM - Noon

Meyer Richard R Meyer Robin C 1035 Bray Rd Arcade, NY 14009

SWIS S/B/L ADDRESS & LEGAL DESCRIPTION & CK DIGIT

6.003-5-1.2 044200 Address: 1035 Bray Rd Town of: Freedom

School: Yorkshire/pioneer

NYS Tax & Finance School District Code:

140,000

100.00

140,000

210 - 1 Family Res Roll Sect. 1

4.05

Parcel Acreage: Account No.

Bank Code

Estimated State Aid:

CNTY 19,991,024

TOWN 101,000

PROPERTY TAXPAYER'S BILL OF RIGHTS

The Total Assessed Value of this property is:

The Uniform Percentage of Value used to establish assessments in your municipality was: The assessor estimates the Full Market Value of this property as of July 1, 2012 was:

If you feel your assessment is too high, you have the right to seek a reduction in the future. For further information, please talk to your assessor or go to www.cattco.org/real_property. Please note that the period for filing complaints

on the above assessment has passed.

For more information, call your assessor at 716/492-0961

Value Tax Purpose Full Value Estimate Value Exemption Exemption Tax Purpose Full Value Estimate

PROPERTY TAX Taxing Purpose	ŒS	Total Tax Levy	% Change From <u>Prior Year</u>	Taxable Assessed Value or Units	Rates per \$1000 or per Unit	Tax Amount
County Tax - 2014		974,852	6.0	140,000.00	8.311893	1,163.67
Medicaid		572,071	-1.1	140,000.00	4.877657	682.87
Town Tax - 2014		470,669	0.5	140,000.00	4.008312	561.16
Arcade Fire	TOTAL	51,819	8.6	140,000.00	.610259	85.44
If 65 or over, and this is your primary residence, you may be						
eligible for a Sr. Citizen exemption. You must apply by 3/1.						

Property description(s): 32 06 03

Penalty/Interest	Amount	<u> 1 otal Due</u>
0.00	2,493.14	2,493.14
24.93	2,493.14	2,518.07
49.86	2,493.14	2,543.00
	0.00 24.93	0.00 2,493.14 24.93 2,493.14

TOTAL TAXES DUE

\$2,493.14

Apply For Third Party Notification By: 12/15/2014

CHECK BOX [] AND RETURN ENTIRE BILL FOR RECEIPT

Bill No. 2014 TOWN & COUNTY TAXES 000810 044200 RECEIVER'S STUB 6.003-5-1.2 Freedom Town of: Pay By: 01/31/2014 **Bank Code** 0.00 2,493,14 2,493,14 School: Yorkshire/pioneer 02/28/2014 24.93 2,493.14 2,518.07 Property Address: 1035 Bray Rd TOTAL TAXES DUE 03/31/2014 49.86 2,493.14 2,543.00 \$2,493.14

Meyer Richard R Meyer Robin C 1035 Brav Rd Arcade, NY 14009



* For Fiscal Year 01/01/2014 to 12/31/2014

* Warrant Date 12/11/2013

Bill No. Sequence No.

000812

Page No.

718 1 of 1

MAKE CHECKS PAYABLE TO:

Freedom Tax Collector 1188 Eagle Street POB 89 Sandusky, NY 14133

716-492-0961 ext 1

TO PAY IN PERSON

1188 Eagle St Mon 9:00AM-1PM Wed 1-4PM (Jan only)

Thurs 1-4PM (Jan only) & 6-9PM

Fri 9:00AM-1PM Sat 9:00AM - Noon

Mevers Daniel J Fisher Blake Rd Freedom, NY 14065 SWIS S/B/L ADDRESS & LEGAL DESCRIPTION & CK DIGIT

13.004-1-29 044200

Address: Fisher Blake Rd

Town of: Freedom

Yorkshire/pioneer School:

NYS Tax & Finance School District Code:

314 - Rural vac<10 Roll Sect. 1 **Parcel Dimensions:** 125.00 X 0.00

Account No.

Bank Code

CNTY 19,991,024 **Estimated State Aid:** 14.800

100.00

14,800

TOWN 101,000

PROPERTY TAXPAYER'S BILL OF RIGHTS

The Total Assessed Value of this property is:

The Uniform Percentage of Value used to establish assessments in your municipality was: The assessor estimates the Full Market Value of this property as of July 1, 2012 was:

If you feel your assessment is too high, you have the right to seek a reduction in the future. For further information, please talk to your assessor or go to www.cattco.org/real_property. Please note that the period for filing complaints on the above assessment has passed.

For more information, call your assessor at 716/492-0961

Value Tax Purpose Full Value Estimate Value Exemption Exemption Tax Purpose Full Value Estimate

PROPERTY TAXE	<u>ES</u>		% Change From	Taxable Assessed Value or Units	Rates per \$1000	
Taxing Purpose		Total Tax Levy	Prior Year		or per Unit	Tax Amount
County Tax - 2014		974,852	6.0	14,800.00	8.311893	123.02
Medicaid		572,071	-1.1	14,800.00	4.877657	72.19
Town Tax - 2014		470,669	0.5	14,800.00	4.008312	59.32
Delevan Fire	TOTAL	9,000	0.0	14,800.00	.386094	5.71
If 65 or over, and this is your primary residence, you may be						
eligible for a Sr. Citizen exemption. You must apply by 3/1.						

Property description(s): 20 06 04

PENALTY SCHEDULE	Penalty/Interest	Amount	Total Due	
Due By: 01/31/2014	0.00	260.24	260.24	
02/28/2014	2.60	260.24	262.84	
03/31/2014	5.20	260.24	265.44	

TOTAL TAXES DUE

\$260.24

Apply For Third Party Notification By: 12/15/2014

CHECK BOX [] AND RETURN ENTIRE BILL FOR RECEIPT

Bill No. 000812 2014 TOWN & COUNTY TAXES 044200 RECEIVER'S STUB 13.004-1-29 Town of: Freedom Pay By: 01/31/2014 **Bank Code** 0.00 260.24 260.24 School: Yorkshire/pioneer 02/28/2014 2.60 260.24 262.84 Property Address: Fisher Blake Rd TOTAL TAXES DUE 03/31/2014 5.20 260.24 265.44 \$260.24

Meyers Daniel J Fisher Blake Rd Freedom, NY 14065



* For Fiscal Year 01/01/2014 to 12/31/2014

* Warrant Date 12/11/2013

Bill No. Sequence No.

000813 720

Page No.

720 1 of 1

MAKE CHECKS PAYABLE TO:

Freedom Tax Collector 1188 Eagle Street POB 89 Sandusky, NY 14133

716-492-0961 ext 1

TO PAY IN PERSON

1188 Eagle St Mon 9:00AM-1PM Wed 1-4PM (Jan only)

Thurs 1-4PM (Jan only) & 6-9PM

Fri 9:00AM-1PM Sat 9:00AM - Noon

Meyers Donald W 11515 Rte 98 Freedom, NY 14065

SWIS S/B/L ADDRESS & LEGAL DESCRIPTION & CK DIGIT

044200 14.005-1-9.1 Address: 11515 Rte 98 **Town of:** Freedom

School: Yorkshire/pioneer

NYS Tax & Finance School District Code: 210 - 1 Family Res Roll Sect. 1

93,900

100.00

93,900

210 - 1 Family Res Roll Sect Parcel Dimensions: 133.80 X 195.00

Account No. 0120

Bank Code

Estimated State Aid:

CNTY 19,991,024

TOWN 101,000

PROPERTY TAXPAYER'S BILL OF RIGHTS

The Total Assessed Value of this property is:

The **Uniform Percentage of Value** used to establish assessments in your municipality was:

The assessor estimates the **Full Market Value** of this property **as of July 1, 2012 was:**

If you feel your assessment is too high, you have the right to seek a reduction in the future. For further information, please talk to your assessor or go to www.cattco.org/real_property. Please note that the period for filing complaints

on the above assessment has passed.

For more information, call your assessor at 716/492-0961

Exemption	Value	Tax Purpose	Full Value Estimate	Exemption	Value	Tax Purpose	Full Value Estimate
Exchiption	v aruc	Tux Turpose	I dii value Estillate	Excliption	v aruc	Tax Turpose	Tull value Estillate

PROPERTY TAX	KES		% Change From	Taxable Assessed Value or Units	Rates per \$1000	
Taxing Purpose		Total Tax Levy	Prior Year		or per Unit	Tax Amount
County Tax - 2014	ļ	974,852	6.0	93,900.00	8.311893	780.49
Medicaid		572,071	-1.1	93,900.00	4.877657	458.01
Town Tax - 2014		470,669	0.5	93,900.00	4.008312	376.38
Arcade Fire	TOTAL	51,819	8.6	93,900.00	.610259	57.30
Light	TOTAL	2,500	0.0	93,900.00	.245637	23.07
If 65 or over, and this is your primary residence, you may be						
eligible for a Sr. Citizen exemption. You must apply by 3/1.						

Property description(s): 38 06 03

PENALTY SCHEDULE	renaity/interest	Amount	Total Due
Due By: 01/31/2014	0.00	1,695.25	1,695.25
02/28/2014	16.95	1,695.25	1,712.20
03/31/2014	33.91	1,695.25	1,729.16

TOTAL TAXES DUE

\$1,695.25

Apply For Third Party Notification By: 12/15/2014

Taxes paid by _____CA CI

CHECK BOX [] AND RETURN ENTIRE BILL FOR RECEIPT

Bill No. 000813 2014 TOWN & COUNTY TAXES 044200 14.005-1-9.1 RECEIVER'S STUB Town of: Freedom Pay By: 01/31/2014 **Bank Code** 0.00 1.695.25 1.695.25 School: Yorkshire/pioneer 02/28/2014 16.95 1,695.25 1,712.20 Property Address: 11515 Rte 98 TOTAL TAXES DUE 03/31/2014 1,695.25 1,729.16 33.91 \$1,695.25

Meyers Donald W 11515 Rte 98 Freedom, NY 14065



* For Fiscal Year 01/01/2014 to 12/31/2014

* Warrant Date 12/11/2013

Bill No. Sequence No.

000815 721

Page No.

1 of 1

MAKE CHECKS PAYABLE TO:

Freedom Tax Collector 1188 Eagle Street POB 89 Sandusky, NY 14133

716-492-0961 ext 1

TO PAY IN PERSON

1188 Eagle St Mon 9:00AM-1PM Wed 1-4PM (Jan only)

Thurs 1-4PM (Jan only) & 6-9PM

Fri 9:00AM-1PM

Sat 9:00AM - Noon

Milks Bryan PO Box 249 Delevan, NY 14042 SWIS S/B/L ADDRESS & LEGAL DESCRIPTION & CK DIGIT

22.002-1-19 044200

Address: Lime Lake-Elton Rd

Town of: Freedom

School: Yorkshire/pioneer

NYS Tax & Finance School District Code:

7,100

7,100

100.00

314 - Rural vac<10 Roll Sect. 1 **Parcel Dimensions:** 106.00 X 126.25

Account No.

Bank Code

Estimated State Aid:

CNTY 19,991,024

TOWN 101,000

PROPERTY TAXPAYER'S BILL OF RIGHTS

The Total Assessed Value of this property is:

For more information, call your assessor at 716/492-0961

The Uniform Percentage of Value used to establish assessments in your municipality was:

The assessor estimates the Full Market Value of this property as of July 1, 2012 was:

If you feel your assessment is too high, you have the right to seek a reduction in the future. For further information, please talk to your assessor or go to www.cattco.org/real_property. Please note that the period for filing complaints on the above assessment has passed.

Value Tax Purpose Full Value Estimate Value Exemption Exemption Tax Purpose Full Value Estimate

PROPERTY TAXES Taxing Purpose	Total Tax Lev	% Change From Prior Year	Taxable Assessed Value or Units	Rates per \$1000 or per Unit	Tax Amount		
County Tax - 2014	974,85	2 6.0	7,100.00	8.311893	59.01		
Medicaid	572,07	1 -1.1	7,100.00	4.877657	34.63		
Town Tax - 2014	470,66	9 0.5	7,100.00	4.008312	28.46		
School Relevy					107.68		
Delevan Fire TO	TAL 9,00	0.0	7,100.00	.386094	2.74		
If 65 or over, and this is your primary residence, you may be							
eligible for a Sr. Citizen exemption. You must apply by 3/1.							

Property description(s): 18 06 04

PENALTY SCHEDULE	Penaity/Interest	<u>Amount</u>	<u> 1 otai Due</u>
Due By: 01/31/2014	0.00	232.52	232.52
02/28/2014	2.33	232.52	234.85
03/31/2014	4.65	232.52	237.17

TOTAL TAXES DUE

\$232.52

Apply For Third Party Notification By: 12/15/2014

CHECK BOX [] AND RETURN ENTIRE BILL FOR RECEIPT

Bill No. 000815 2014 TOWN & COUNTY TAXES 044200 RECEIVER'S STUB 22.002-1-19 Town of: Freedom Pay By: 01/31/2014 Bank Code 0.00 232.52 232.52 School: Yorkshire/pioneer 02/28/2014 2.33 232.52 234.85 Property Address: Lime Lake-Elton Rd TOTAL TAXES DUE 03/31/2014 232.52 237.17 4.65 \$232.52

Milks Bryan PO Box 249 Delevan, NY 14042



* For Fiscal Year 01/01/2014 to 12/31/2014

* Warrant Date 12/11/2013

Bill No. Sequence No.

000816

722

Page No. 1 of 1

MAKE CHECKS PAYABLE TO:

Freedom Tax Collector 1188 Eagle Street POB 89 Sandusky, NY 14133

716-492-0961 ext 1

TO PAY IN PERSON

1188 Eagle St Mon 9:00AM-1PM Wed 1-4PM (Jan only)

Thurs 1-4PM (Jan only) & 6-9PM

Fri 9:00AM-1PM Sat 9:00AM - Noon

Milks Brvan R 36 N Main St Delevan, NY 14042

SWIS S/B/L ADDRESS & LEGAL DESCRIPTION & CK DIGIT

14.002-1-7.1 044200 Address: 468 Freedom Rd

Town of: Freedom

School: Yorkshire/pioneer

NYS Tax & Finance School District Code:

72,200

100.00

72,200

210 - 1 Family Res Roll Sect. 1 **Parcel Dimensions:** 300.00 X 166.00

Account No.

Bank Code

Estimated State Aid:

CNTY 19,991,024

TOWN 101,000

PROPERTY TAXPAYER'S BILL OF RIGHTS

The Total Assessed Value of this property is:

The Uniform Percentage of Value used to establish assessments in your municipality was:

The assessor estimates the Full Market Value of this property as of July 1, 2012 was:

If you feel your assessment is too high, you have the right to seek a reduction in the future. For further information, please talk to your assessor or go to www.cattco.org/real_property. Please note that the period for filing complaints on the above assessment has passed.

Value Tax Purpose Full Value Estimate Value Exemption Exemption Tax Purpose Full Value Estimate

PROPERTY TAXE	E <u>S</u>		% Change From	Taxable Assessed Value or Units	Rates per \$1000	
Taxing Purpose		Total Tax Levy	Prior Year		or per Unit	Tax Amount
County Tax - 2014		974,852	6.0	72,200.00	8.311893	600.12
Medicaid		572,071	-1.1	72,200.00	4.877657	352.17
Town Tax - 2014		470,669	0.5	72,200.00	4.008312	289.40
School Relevy						1,095.11
Arcade Fire	TOTAL	51,819	8.6	72,200.00	.610259	44.06
If 65 or over, and this is your primary residence, you may be						
eligible for a Sr. Citizen exemption. You must apply by 3/1.						
For more information	n, call your asse	essor at 716/492-0961				

Property description(s): 13 06 03

PENALTY SCHEDULE	Penaity/Interest	<u>Amount</u>	Total Due
Due By: 01/31/2014	0.00	2,380.86	2,380.86
02/28/2014	23.81	2,380.86	2,404.67
03/31/2014	47.62	2,380.86	2,428.48

TOTAL TAXES DUE

\$2,380.86

Apply For Third Party Notification By: 12/15/2014

468 Freedom Rd

CHECK BOX [] AND RETURN ENTIRE BILL FOR RECEIPT

2014 TOWN & COUNTY TAXES RECEIVER'S STUB Town of: Freedom School: Yorkshire/pioneer

Pay By: 01/31/2014 0.00 2,380,86 02/28/2014 23.81 2,380.86 03/31/2014 47.62 2,380.86

2,380.86 2,404.67 2,428.48

Bill No. 000816 044200 14.002-1-7.1

Bank Code

TOTAL TAXES DUE

\$2,380.86

Milks Bryan R 36 N Main St Delevan, NY 14042



* For Fiscal Year 01/01/2014 to 12/31/2014

* Warrant Date 12/11/2013

Bill No. Sequence No.

000817 723

Page No.

1 of 1

MAKE CHECKS PAYABLE TO:

Freedom Tax Collector 1188 Eagle Street POB 89 Sandusky, NY 14133

716-492-0961 ext 1

TO PAY IN PERSON

1188 Eagle St Mon 9:00AM-1PM Wed 1-4PM (Jan only)

Thurs 1-4PM (Jan only) & 6-9PM

Fri 9:00AM-1PM Sat 9:00AM - Noon

Milks Brvan R 36 N Main St Delevan, NY 14042

SWIS S/B/L ADDRESS & LEGAL DESCRIPTION & CK DIGIT

22.002-1-17 044200

Address: 10265 Marble Springs Rd

Town of: Freedom

School: Yorkshire/pioneer

NYS Tax & Finance School District Code:

103,400

100.00

103,400

220 - 2 Family Res Roll Sect. 1 **Parcel Dimensions:** 124.80 X 129.37

Account No.

Bank Code

CNTY 19,991,024 **Estimated State Aid:**

TOWN 101,000

PROPERTY TAXPAYER'S BILL OF RIGHTS

The Total Assessed Value of this property is:

The Uniform Percentage of Value used to establish assessments in your municipality was:

The assessor estimates the Full Market Value of this property as of July 1, 2012 was:

If you feel your assessment is too high, you have the right to seek a reduction in the future. For further information, please talk to your assessor or go to www.cattco.org/real_property. Please note that the period for filing complaints on the above assessment has passed.

Value Tax Purpose Full Value Estimate Value Exemption Exemption Tax Purpose Full Value Estimate

PROPERTY TAX Taxing Purpose	<u>IES</u>	Total Tax Levy	% Change From <u>Prior Year</u>	Taxable Assessed Value or Units	Rates per \$1000 or per Unit	Tax Amount
County Tax - 2014		974,852	6.0	103,400.00	8.311893	859.45
Medicaid		572,071	-1.1	103,400.00	4.877657	504.35
Town Tax - 2014		470,669	0.5	103,400.00	4.008312	414.46
School Relevy						1,568.35
Delevan Fire	TOTAL	9,000	0.0	103,400.00	.386094	39.92
If 65 or over, and t	his is your prima	ry residence, you may be				
eligible for a Sr. Ci	tizen evemption	You must apply by 3/1				

eligible for a Sr. Citizen exemption. You must apply by 3/1. For more information, call your assessor at 716/492-0961 Taxes from one or more prior levies remain due and owing as of 12/10/12. For payment information contact the County Treasurers

Office at 716/701-3296 or 716/938-2290.

CONTINUED FAILURE TO PAY ALL OF THE TAXES LEVIED AGAINST THE

PROPERTY WILL RESULT IN THE LOSS OF YOUR PROPERTY.

Property description(s): 18 06 04

Penaity/Interest	Amount	<u> 1 otal Due</u>
0.00	3,386.53	3,386.53
33.87	3,386.53	3,420.40
67.73	3,386.53	3,454.26
	0.00 33.87	0.00 3,386.53 33.87 3,386.53

TOTAL TAXES DUE

\$3,386.53

000817

\$3,386.53

22.002-1-17

Apply For Third Party Notification By: 12/15/2014

Freedom

Yorkshire/pioneer

10265 Marble Springs Rd

CHECK BOX [] AND RETURN ENTIRE BILL FOR RECEIPT

2014 TOWN & COUNTY TAXES RECEIVER'S STUB

Pay By: 01/31/2014 0.00 3.386.53 3.386.53 02/28/2014 33.87 3,386.53 3,420.40 03/31/2014 67.73 3,386.53 3,454.26

** Prior Taxes Due **

TOTAL TAXES DUE

Bill No.

044200

Bank Code

Milks Bryan R 36 N Main St Delevan, NY 14042

Town of:

School:



* For Fiscal Year 01/01/2014 to 12/31/2014

* Warrant Date 12/11/2013

Bill No. Sequence No.

000819 724

Page No.

1 of 1

MAKE CHECKS PAYABLE TO:

Freedom Tax Collector 1188 Eagle Street POB 89 Sandusky, NY 14133

716-492-0961 ext 1

TO PAY IN PERSON

1188 Eagle St Mon 9:00AM-1PM Wed 1-4PM (Jan only)

Thurs 1-4PM (Jan only) & 6-9PM

Fri 9:00AM-1PM Sat 9:00AM - Noon

Miller Alice A Miller Frank A Sr PO Box 174 Delevan, NY 14042 SWIS S/B/L ADDRESS & LEGAL DESCRIPTION & CK DIGIT

22.002-2-2.2 044200

Address: 10348 Ashcraft Rd

Town of: Freedom

Yorkshire/pioneer School:

NYS Tax & Finance School District Code:

210 - 1 Family Res Roll Sect. 1

Parcel Acreage: Account No.

1.00

80,100

100.00

80,100

Bank Code

Estimated State Aid:

CNTY 19,991,024

TOWN 101,000

PROPERTY TAXPAYER'S BILL OF RIGHTS

The Total Assessed Value of this property is:

The Uniform Percentage of Value used to establish assessments in your municipality was:

The assessor estimates the Full Market Value of this property as of July 1, 2012 was:

If you feel your assessment is too high, you have the right to seek a reduction in the future. For further information, please talk to your assessor or go to www.cattco.org/real_property. Please note that the period for filing complaints

on the above assessment has passed.

For more information, call your assessor at 716/492-0961

Value Tax Purpose Full Value Estimate Value Exemption Exemption Tax Purpose Full Value Estimate

PROPERTY TAXES			% Change From	Taxable Assessed Value or Units	Rates per \$1000		
Taxing Purpose		Total Tax Levy	Prior Year		or per Unit	Tax Amount	
County Tax - 2014		974,852	6.0	80,100.00	8.311893	665.78	
Medicaid		572,071	-1.1	80,100.00	4.877657	390.70	
Town Tax - 2014		470,669	0.5	80,100.00	4.008312	321.07	
Delevan Fire TO	OTAL	9,000	0.0	80,100.00	.386094	30.93	
If 65 or over, and this is your primary residence, you may be							
eligible for a Sr. Citizen exemption. You must apply by 3/1.							

Property description(s): 10 06 04

Penalty/Interest	Amount	<u> 1 otal Due</u>
0.00	1,408.48	1,408.48
14.08	1,408.48	1,422.56
28.17	1,408.48	1,436.65
	0.00 14.08	0.00 1,408.48 14.08 1,408.48

TOTAL TAXES DUE

\$1,408.48

Apply For Third Party Notification By: 12/15/2014

CHECK BOX [] AND RETURN ENTIRE BILL FOR RECEIPT

Bill No. 000819 2014 TOWN & COUNTY TAXES 044200 22.002-2-2.2 RECEIVER'S STUB Town of: Freedom Pay By: 01/31/2014 **Bank Code** 0.00 1,408,48 1,408.48 School: Yorkshire/pioneer 02/28/2014 14.08 1,408.48 1,422.56 Property Address: 10348 Ashcraft Rd TOTAL TAXES DUE 03/31/2014 28.17 1,408.48 1,436.65 \$1,408.48

Miller Alice A Miller Frank A Sr PO Box 174 Delevan, NY 14042



* For Fiscal Year 01/01/2014 to 12/31/2014

* Warrant Date 12/11/2013

Bill No. Sequence No.

000820 725

Page No.

1 of 1

MAKE CHECKS PAYABLE TO:

Freedom Tax Collector 1188 Eagle Street POB 89 Sandusky, NY 14133

716-492-0961 ext 1

TO PAY IN PERSON

1188 Eagle St Mon 9:00AM-1PM

Wed 1-4PM (Jan only)

Thurs 1-4PM (Jan only) & 6-9PM

Fri 9:00AM-1PM Sat 9:00AM - Noon

Miller Alice A Miller Frank A Sr PO Box 174 Delevan, NY 14042 SWIS S/B/L ADDRESS & LEGAL DESCRIPTION & CK DIGIT

22.002-2-2.2/1 044200

Address: 10348 Ashcraft Rd

Town of: Freedom

Yorkshire/pioneer School:

NYS Tax & Finance School District Code:

270 - Mfg housing Roll Sect. 1

51.12

Parcel Acreage: Account No. 5036

Bank Code

CNTY 19,991,024 **Estimated State Aid:**

60,700

100.00

60,700

TOWN 101,000

PROPERTY TAXPAYER'S BILL OF RIGHTS

The Total Assessed Value of this property is:

The Uniform Percentage of Value used to establish assessments in your municipality was:

The assessor estimates the Full Market Value of this property as of July 1, 2012 was:

If you feel your assessment is too high, you have the right to seek a reduction in the future. For further information, please talk to your assessor or go to www.cattco.org/real_property. Please note that the period for filing complaints

on the above assessment has passed.

Exemption	<u>Value</u> <u>Tax Purpose</u>	Full Value Estimate	<u>Exemption</u>	Value Tax Purpose	Full Value Estimate
Aged C/t/s	30,350 COUNTY	30,350	Aged C/t/s	30,350 TOWN	30,350

PROPERTY TAXE Taxing Purpose	E <u>S</u>	Total Tax Levy	% Change From <u>Prior Year</u>	Taxable Assessed Value or Units	Rates per \$1000 or per Unit	Tax Amount
County Tax - 2014		974,852	6.0	30,350.00	8.311893	252.27
Medicaid		572,071	-1.1	30,350.00	4.877657	148.04
Town Tax - 2014		470,669	0.5	30,350.00	4.008312	121.65
Delevan Fire	TOTAL	9,000	0.0	60,700.00	.386094	23.44
If 65 or over, and this is your primary residence, you may be						
eligible for a Sr. Citizen exemption. You must apply by 3/1.						
For more information, call your assessor at 716/492-0961						

Property description(s): 10 06 04

PENALTY SCHEDULE	Penalty/Interest	Amount	Total Due	TOTAL TA
Due By: 01/31/2014	0.00	545.40	545.40	TOTAL TA
02/28/2014	5.45	545.40	550.85	
03/31/2014	10.91	545.40	556.31	

AXES DUE \$545.40

Apply For Third Party Notification By: 12/15/2014

CHECK BOX [] AND RETURN ENTIRE BILL FOR RECEIPT

Bill No. 000820 2014 TOWN & COUNTY TAXES 044200 22.002-2-2.2/1 RECEIVER'S STUB Town of: Freedom Pay By: 01/31/2014 **Bank Code** 0.00 545.40 545.40 School: Yorkshire/pioneer 02/28/2014 5.45 545.40 550.85 Property Address: 10348 Ashcraft Rd TOTAL TAXES DUE 03/31/2014 10.91 545.40 556.31 \$545.40

Miller Alice A Miller Frank A Sr PO Box 174 Delevan, NY 14042



* For Fiscal Year 01/01/2014 to 12/31/2014

* Warrant Date 12/11/2013

Bill No. Sequence No.

000821

Page No.

726 1 of 1

MAKE CHECKS PAYABLE TO:

Freedom Tax Collector

Sandusky, NY 14133

716-492-0961 ext 1

1188 Eagle Street POB 89

TO PAY IN PERSON

1188 Eagle St Mon 9:00AM-1PM

Wed 1-4PM (Jan only)

Thurs 1-4PM (Jan only) & 6-9PM

Fri 9:00AM-1PM

Sat 9:00AM - Noon

Miller Azalia Miller Roger 11053 Depot St

Freedom, NY 14065-9797

SWIS S/B/L ADDRESS & LEGAL DESCRIPTION & CK DIGIT

14.002-2-28 044200

Address: 11053 Depot St

Town of: Freedom

School: Yorkshire/pioneer

NYS Tax & Finance School District Code:

86,700

100.00

86,700

210 - 1 Family Res Roll Sect. 1 **Parcel Dimensions:**

Account No.

82.50 X 296.42

Bank Code

Estimated State Aid:

CNTY 19,991,024

TOWN 101,000

PROPERTY TAXPAYER'S BILL OF RIGHTS

The Total Assessed Value of this property is:

The Uniform Percentage of Value used to establish assessments in your municipality was: The assessor estimates the Full Market Value of this property as of July 1, 2012 was:

If you feel your assessment is too high, you have the right to seek a reduction in the future. For further information, please talk to your assessor or go to www.cattco.org/real_property. Please note that the period for filing complaints

on the above assessment has passed.

For more information, call your assessor at 716/492-0961

Value Tax Purpose Full Value Estimate Value Exemption Exemption Tax Purpose Full Value Estimate

PROPERTY TAXI	ES		% Change From	Taxable Assessed Value or Units	Rates per \$1000	
Taxing Purpose		Total Tax Levy	Prior Year	Tunuse Tablessed Value of Chills	or per Unit	Tax Amount
County Tax - 2014		974,852	6.0	86,700.00	8.311893	720.64
Medicaid		572,071	-1.1	86,700.00	4.877657	422.89
Town Tax - 2014		470,669	0.5	86,700.00	4.008312	347.52
Arcade Fire	TOTAL	51,819	8.6	86,700.00	.610259	52.91
If 65 or over, and this is your primary residence, you may be						
eligible for a Sr. Citizen exemption. You must apply by 3/1.						

Property description(s): 13 06 03

PENALTY SC	HEDULE	Penaity/Interest	<u>Amount</u>	Total Due
Due By: 01/31	/2014	0.00	1,543.96	1,543.96
02/28	/2014	15.44	1,543.96	1,559.40
03/31	/2014	30.88	1,543.96	1,574.84

TOTAL TAXES DUE

30.88

\$1,543.96

000821

\$1,543.96

Apply For Third Party Notification By: 12/15/2014

1,574.84

CHECK BOX [] AND RETURN ENTIRE BILL FOR RECEIPT

Bill No. 2014 TOWN & COUNTY TAXES 044200 RECEIVER'S STUB 14.002-2-28 Freedom Town of: Pay By: 01/31/2014 **Bank Code** 0.00 1.543.96 1,543.96 School: Yorkshire/pioneer 02/28/2014 15.44 1,543.96 1,559.40 Property Address: TOTAL TAXES DUE 11053 Depot St

03/31/2014

Miller Azalia Miller Roger 11053 Depot St Freedom, NY 14065-9797



1,543.96

* For Fiscal Year 01/01/2014 to 12/31/2014

* Warrant Date 12/11/2013

Bill No. Sequence No.

000822 727

Page No. 1 of 1

MAKE CHECKS PAYABLE TO:

Freedom Tax Collector 1188 Eagle Street POB 89 Sandusky, NY 14133

716-492-0961 ext 1

TO PAY IN PERSON

1188 Eagle St Mon 9:00AM-1PM Wed 1-4PM (Jan only)

Thurs 1-4PM (Jan only) & 6-9PM

Fri 9:00AM-1PM Sat 9:00AM - Noon

Miller Edward Miller Sandra L PO Box 42 Sandusky, NY 14133

SWIS S/B/L ADDRESS & LEGAL DESCRIPTION & CK DIGIT

5.004-1-15.4 044200 Address: 11931 Rte 98 Town of: Freedom

School: Yorkshire/pioneer

NYS Tax & Finance School District Code: Roll Sect. 1

210 - 1 Family Res Parcel Acreage: 5.00

295,500

Account No.

Bank Code

Estimated State Aid:

CNTY 19,991,024

TOWN 101,000

PROPERTY TAXPAYER'S BILL OF RIGHTS

The Total Assessed Value of this property is:

The Uniform Percentage of Value used to establish assessments in your municipality was: 100.00 The assessor estimates the Full Market Value of this property as of July 1, 2012 was: 295,500

If you feel your assessment is too high, you have the right to seek a reduction in the future. For further information, please talk to your assessor or go to www.cattco.org/real_property. Please note that the period for filing complaints

on the above assessment has passed.

For more information, call your assessor at 716/492-0961

Value Tax Purpose Full Value Estimate Value Exemption Exemption Tax Purpose Full Value Estimate Cvet C/t 20,000 COUNTY/TOWN 20,000

PROPERTY TAXE	<u>S</u>		% Change From	Taxable Assessed Value or Units	Rates per \$1000		
Taxing Purpose		Total Tax Levy	Prior Year		or per Unit	Tax Amount	
County Tax - 2014		974,852	6.0	275,500.00	8.311893	2,289.93	
Medicaid		572,071	-1.1	275,500.00	4.877657	1,343.79	
Town Tax - 2014		470,669	0.5	275,500.00	4.008312	1,104.29	
Arcade Fire	TOTAL	51,819	8.6	295,500.00	.610259	180.33	
If 65 or over, and this is your primary residence, you may be							
eligible for a Sr. Citizen exemption. You must apply by 3/1.							

Property description(s): 08 06 04

Penalty/Interest	<u>Amount</u>	Total Due
0.00	4,918.34	4,918.34
49.18	4,918.34	4,967.52
98.37	4,918.34	5,016.71
	0.00 49.18	0.00 4,918.34 49.18 4,918.34

TOTAL TAXES DUE

\$4,918.34

Apply For Third Party Notification By: 12/15/2014

CHECK BOX [] AND RETURN ENTIRE BILL FOR RECEIPT

Bill No. 000822 2014 TOWN & COUNTY TAXES 044200 5.004-1-15.4 RECEIVER'S STUB Town of: Freedom Pay By: 01/31/2014 **Bank Code** 0.00 4.918.34 4.918.34 School: Yorkshire/pioneer 02/28/2014 49.18 4,918.34 4,967.52 11931 Rte 98 Property Address: TOTAL TAXES DUE 03/31/2014 98.37 4,918.34 5,016.71 \$4,918.34

Miller Edward Miller Sandra L PO Box 42 Sandusky, NY 14133



* For Fiscal Year 01/01/2014 to 12/31/2014

* Warrant Date 12/11/2013

Bill No. Sequence No.

000823 728

Page No.

1 of 1

MAKE CHECKS PAYABLE TO:

Freedom Tax Collector 1188 Eagle Street POB 89 Sandusky, NY 14133

716-492-0961 ext 1

TO PAY IN PERSON

1188 Eagle St Mon 9:00AM-1PM Wed 1-4PM (Jan only)

Thurs 1-4PM (Jan only) & 6-9PM

Fri 9:00AM-1PM Sat 9:00AM - Noon

Miller Edward H Miller Sandra L PO Box 42

Sandusky, NY 14133-0042

SWIS S/B/L ADDRESS & LEGAL DESCRIPTION & CK DIGIT

5.004-1-16 044200

11929 Brown School House Rd Address:

Town of: Freedom

School: Yorkshire/pioneer

NYS Tax & Finance School District Code:

314 - Rural vac<10 Roll Sect. 1 80.00 X 405.00

Account No.

Parcel Dimensions:

Bank Code

Estimated State Aid:

CNTY 19,991,024

TOWN 101,000

PROPERTY TAXPAYER'S BILL OF RIGHTS

The Total Assessed Value of this property is:

7,900 The Uniform Percentage of Value used to establish assessments in your municipality was: 100.00

The assessor estimates the Full Market Value of this property as of July 1, 2012 was: 7,900 If you feel your assessment is too high, you have the right to seek a reduction in the future. For further information, please talk to your assessor or go to www.cattco.org/real_property. Please note that the period for filing complaints

on the above assessment has passed.

For more information, call your assessor at 716/492-0961

Value Tax Purpose Full Value Estimate Value Exemption Exemption Tax Purpose Full Value Estimate

PROPERTY TAXE	E <u>S</u>		% Change From	Taxable Assessed Value or Units	Rates per \$1000	
Taxing Purpose		Total Tax Levy	Prior Year		or per Unit	Tax Amount
County Tax - 2014		974,852	6.0	7,900.00	8.311893	65.66
Medicaid		572,071	-1.1	7,900.00	4.877657	38.53
Town Tax - 2014		470,669	0.5	7,900.00	4.008312	31.67
Arcade Fire	TOTAL	51,819	8.6	7,900.00	.610259	4.82
If 65 or over, and this is your primary residence, you may be						
eligible for a Sr. Citizen exemption. You must apply by 3/1.						

Property description(s): 08 06 04

PENALTY SCHEDULE	Penalty/Interest	Amount	Total Due	
Due By: 01/31/2014	0.00	140.68	140.68	
02/28/2014	1.41	140.68	142.09	
03/31/2014	2.81	140.68	143.49	

TOTAL TAXES DUE

\$140.68

Apply For Third Party Notification By: 12/15/2014

140.68

140.68

140.68

11929 Brown School House Rd

CHECK BOX [] AND RETURN ENTIRE BILL FOR RECEIPT

2014 TOWN & COUNTY TAXES RECEIVER'S STUB

1.41

2.81

Bill No. 044200

000823 5.004-1-16

Town of: Freedom School: Yorkshire/pioneer Pay By: 01/31/2014 0.00

02/28/2014

03/31/2014

Bank Code 140.68 142.09 TOTAL TAXES DUE

143.49

\$140.68

Miller Edward H Miller Sandra L PO Box 42

Property Address:

Sandusky, NY 14133-0042



* For Fiscal Year 01/01/2014 to 12/31/2014

* Warrant Date 12/11/2013

Bill No. Sequence No.

000824 729

Page No. 1 of 1

MAKE CHECKS PAYABLE TO:

Freedom Tax Collector 1188 Eagle Street POB 89 Sandusky, NY 14133

716-492-0961 ext 1

TO PAY IN PERSON

1188 Eagle St Mon 9:00AM-1PM

Wed 1-4PM (Jan only)

Thurs 1-4PM (Jan only) & 6-9PM

Fri 9:00AM-1PM Sat 9:00AM - Noon

Miller Robert J Nye Lindsey M 10784 Maple Grove Rd

Freedom, NY 14065

SWIS S/B/L ADDRESS & LEGAL DESCRIPTION & CK DIGIT

14.003-1-20.4 044200

Address: 10784 Maple Grove Rd

Town of: Freedom

School: Yorkshire/pioneer

NYS Tax & Finance School District Code:

210 - 1 Family Res Roll Sect. 1

6.35

Parcel Acreage: Account No.

Bank Code

CNTY 19,991,024 **Estimated State Aid:** 120,000

100.00

TOWN 101,000

PROPERTY TAXPAYER'S BILL OF RIGHTS

The Total Assessed Value of this property is:

The Uniform Percentage of Value used to establish assessments in your municipality was: The assessor estimates the Full Market Value of this property as of July 1, 2012 was:

120,000 If you feel your assessment is too high, you have the right to seek a reduction in the future. For further information, please talk to your assessor or go to www.cattco.org/real_property. Please note that the period for filing complaints

on the above assessment has passed.

For more information, call your assessor at 716/492-0961

Value Tax Purpose Full Value Estimate Value Exemption Exemption Tax Purpose Full Value Estimate

PROPERTY TAXES <u>Taxing Purpose</u>	<u>Total Tax Levy</u>	% Change From <u>Prior Year</u>	Taxable Assessed Value or Units	Rates per \$1000 or per Unit	Tax Amount
County Tax - 2014	974,852	6.0	120,000.00	8.311893	997.43
Medicaid	572,071	-1.1	120,000.00	4.877657	585.32
Town Tax - 2014	470,669	0.5	120,000.00	4.008312	481.00
Arcade Fire TOTA	L 51,819	8.6	120,000.00	.610259	73.23
If 65 or over, and this is your primary residence, you may be					
eligible for a Sr. Citizen exemption. You must apply by 3/1.					

Property description(s): 36 06 03

Ff 1080.00

PENALTY SCHEDULE	Penalty/Interest	Amount	Total Due
Due By: 01/31/2014	0.00	2,136.98	2,136.98
02/28/2014	21.37	2,136.98	2,158.35
03/31/2014	42.74	2,136.98	2,179.72

TOTAL TAXES DUE

\$2,136.98

000824

\$2,136.98

044200 14.003-1-20.4

TOTAL TAXES DUE

Bill No.

Bank Code

Apply For Third Party Notification By: 12/15/2014

CHECK BOX [] AND RETURN ENTIRE BILL FOR RECEIPT

2014 TOWN & COUNTY TAXES RECEIVER'S STUB

Pay By: 01/31/2014 0.00 2.136.98 2.136.98 02/28/2014 21.37 2,136.98 2,158.35 2,179.72 03/31/2014 42.74 2,136.98

Miller Robert J Nye Lindsey M 10784 Maple Grove Rd Freedom, NY 14065

Town of:

School:

Property Address:

Freedom

Yorkshire/pioneer

10784 Maple Grove Rd



* For Fiscal Year 01/01/2014 to 12/31/2014

* Warrant Date 12/11/2013

Bill No. Sequence No.

000826

730

Page No. 1 of 1

MAKE CHECKS PAYABLE TO:

Freedom Tax Collector 1188 Eagle Street POB 89 Sandusky, NY 14133

716-492-0961 ext 1

TO PAY IN PERSON

1188 Eagle St Mon 9:00AM-1PM Wed 1-4PM (Jan only)

Thurs 1-4PM (Jan only) & 6-9PM

Fri 9:00AM-1PM Sat 9:00AM - Noon

Miller Timothy J Miller Debra L

11071 Marble Springs Rd Delevan, NY 14042

SWIS S/B/L ADDRESS & LEGAL DESCRIPTION & CK DIGIT

044200 13.002-1-24.16

Address: 11071 Marble Springs Rd

Town of: Freedom

School: Yorkshire/pioneer

NYS Tax & Finance School District Code:

34.800

100.00

34.800

270 - Mfg housing Roll Sect. 1

1.10

Parcel Acreage:

Account No.

Bank Code

Estimated State Aid:

CNTY 19,991,024

TOWN 101,000

PROPERTY TAXPAYER'S BILL OF RIGHTS

The Total Assessed Value of this property is:

The Uniform Percentage of Value used to establish assessments in your municipality was: The assessor estimates the Full Market Value of this property as of July 1, 2012 was:

If you feel your assessment is too high, you have the right to seek a reduction in the future. For further information, please talk to your assessor or go to www.cattco.org/real_property. Please note that the period for filing complaints on the above assessment has passed.

Value Tax Purpose Full Value Estimate Value Tax Purpose Full Value Estimate Exemption Exemption

PROPERTY TAXI	<u>ES</u>		% Change From	Taxable Assessed Value or Units	Rates per \$1000	
Taxing Purpose		Total Tax Levy	<u>Prior Year</u>		<u>or per Unit</u>	Tax Amount
County Tax - 2014		974,852	6.0	34,800.00	8.311893	289.25
Medicaid		572,071	-1.1	34,800.00	4.877657	169.74
Town Tax - 2014		470,669	0.5	34,800.00	4.008312	139.49
Delevan Fire	TOTAL	9,000	0.0	34,800.00	.386094	13.44
If 65 or over, and this is your primary residence, you may be						
eligible for a Sr. Citizen exemption. You must apply by 3/1.						
For more information	on, call your ass	essor at 716/492-0961				

Property description(s): 29 6 4

PENALTY SCHEDULE	Penalty/Interest	Amount	Total Due	тот
Due By: 01/31/2014	0.00	611.92	611.92	TOT
02/28/2014	6.12	611.92	618.04	
03/31/2014	12.24	611.92	624.16	

TAL TAXES DUE \$611.92

Apply For Third Party Notification By: 12/15/2014

CHECK BOX [] AND RETURN ENTIRE BILL FOR RECEIPT

		2014 TOWN & (COUNTY TA	XES		Bill No. 000826
Town of:	Freedom	RECEIVER'	S STUB			044200 13.002-1-24.16
School:	Yorkshire/pioneer	Pay By: 01/31/2014	0.00	611.92	611.92	Bank Code
Property Address:	11071 Marble Springs Rd	02/28/2014	6.12	611.92	618.04	TOTAL TAXES DUE
1	110/1 marete springs red	03/31/2014	12.24	611.92	624.16	\$611.02

Miller Timothy J Miller Debra L 11071 Marble Springs Rd Delevan, NY 14042



* For Fiscal Year 01/01/2014 to 12/31/2014

* Warrant Date 12/11/2013

Bill No. Sequence No.

000827 731

Page No.

1 of 1

MAKE CHECKS PAYABLE TO:

Freedom Tax Collector 1188 Eagle Street POB 89 Sandusky, NY 14133

716-492-0961 ext 1

TO PAY IN PERSON

1188 Eagle St Mon 9:00AM-1PM Wed 1-4PM (Jan only)

Thurs 1-4PM (Jan only) & 6-9PM

Fri 9:00AM-1PM Sat 9:00AM - Noon

Miller Troy E 11757 Sparks Rd Freedom, NY 14065

SWIS S/B/L ADDRESS & LEGAL DESCRIPTION & CK DIGIT

6.003-1-9.1 044200

Address: 11757 Sparks Rd

Town of: Freedom

School: Yorkshire/pioneer

NYS Tax & Finance School District Code:

108,300

100.00

108,300

240 - Rural res Roll Sect. 1

Parcel Acreage: 0068

Account No.

Bank Code

CNTY 19,991,024 **Estimated State Aid:**

10.15

TOWN 101,000

PROPERTY TAXPAYER'S BILL OF RIGHTS

The Total Assessed Value of this property is:

The Uniform Percentage of Value used to establish assessments in your municipality was: The assessor estimates the Full Market Value of this property as of July 1, 2012 was:

If you feel your assessment is too high, you have the right to seek a reduction in the future. For further information, please talk to your assessor or go to www.cattco.org/real_property. Please note that the period for filing complaints

on the above assessment has passed.

For more information, call your assessor at 716/492-0961

Value Tax Purpose Full Value Estimate Value Exemption Exemption Tax Purpose Full Value Estimate

PROPERTY TAXE	<u>ES</u>		% Change From	Taxable Assessed Value or Units	Rates per \$1000	
Taxing Purpose		Total Tax Levy	Prior Year	Tunus Tabbesseu Vuide 62 Cinus	or per Unit	Tax Amount
County Tax - 2014		974,852	6.0	108,300.00	8.311893	900.18
Medicaid		572,071	-1.1	108,300.00	4.877657	528.25
Town Tax - 2014		470,669	0.5	108,300.00	4.008312	434.10
Arcade Fire	TOTAL	51,819	8.6	108,300.00	.610259	66.09
If 65 or over, and this is your primary residence, you may be						
eligible for a Sr. Citizen exemption. You must apply by 3/1.						

Property description(s): 07 06 04

Town of:

School:

Property Address:

PENALTY SCHEDULE	renaity/interest	Amount	Total Due
Due By: 01/31/2014	0.00	1,928.62	1,928.62
02/28/2014	19.29	1,928.62	1,947.91
03/31/2014	38.57	1,928.62	1,967.19

TOTAL TAXES DUE

\$1,928.62

000827

\$1,928.62

6.003-1-9.1

TOTAL TAXES DUE

Bill No.

044200

Bank Code

Apply For Third Party Notification By: 12/15/2014

CHECK BOX [] AND RETURN ENTIRE BILL FOR RECEIPT

2014 TOWN & COUNTY TAXES RECEIVER'S STUB

Pay By: 01/31/2014 0.00 1.928.62 1.928.62 02/28/2014 19.29 1,928.62 1,947.91 03/31/2014 38.57 1,928.62 1,967.19

Miller Troy E 11757 Sparks Rd Freedom, NY 14065

Yorkshire/pioneer

11757 Sparks Rd

Freedom



* For Fiscal Year 01/01/2014 to 12/31/2014

* Warrant Date 12/11/2013

Bill No. Sequence No.

000828 732

Page No.

1 of 1

MAKE CHECKS PAYABLE TO:

Freedom Tax Collector 1188 Eagle Street POB 89 Sandusky, NY 14133

716-492-0961 ext 1

TO PAY IN PERSON

1188 Eagle St Mon 9:00AM-1PM

Wed 1-4PM (Jan only)

Thurs 1-4PM (Jan only) & 6-9PM Fri 9:00AM-1PM

Sat 9:00AM - Noon

Mingle Leah E 11191 Scotch Rd Freedom, NY 14065

SWIS S/B/L ADDRESS & LEGAL DESCRIPTION & CK DIGIT

14.002-2-35 044200

Address: 11191 Scotch Rd

Town of: Freedom

School: Yorkshire/pioneer

NYS Tax & Finance School District Code:

112,400

100.00

112,400

210 - 1 Family Res Roll Sect. 1 4.85

Parcel Acreage: Account No.

Bank Code

Estimated State Aid:

CNTY 19,991,024

TOWN 101,000

PROPERTY TAXPAYER'S BILL OF RIGHTS

The Total Assessed Value of this property is:

The Uniform Percentage of Value used to establish assessments in your municipality was:

The assessor estimates the Full Market Value of this property as of July 1, 2012 was:

If you feel your assessment is too high, you have the right to seek a reduction in the future. For further information, please talk to your assessor or go to www.cattco.org/real_property. Please note that the period for filing complaints on the above assessment has passed.

Exemption	<u>Value</u> <u>Tax Purpose</u>	Full Value Estimate	<u>Exemption</u>	<u>Value</u> <u>Tax Purpose</u>	Full Value Estimate
Aged C/t	39,340 COUNTY	39,340	Aged C/t	39,340 TOWN	39,340

PROPERTY TAX Taxing Purpose	<u>ES</u>	Total Tax Levy	% Change From Prior Year	Taxable Assessed Value or Units	Rates per \$1000 or per Unit	Tax Amount
					<u></u>	
County Tax - 2014		974,852	6.0	73,060.00	8.311893	607.27
Medicaid		572,071	-1.1	73,060.00	4.877657	356.36
Town Tax - 2014		470,669	0.5	73,060.00	4.008312	292.85
Arcade Fire	TOTAL	51,819	8.6	112,400.00	.610259	68.59
If 65 or over, and this is your primary residence, you may be						
eligible for a Sr. Citizen exemption. You must apply by 3/1.						
For more information, call your assessor at 716/492-0961						

Property description(s): 05 06 03 Lot 4-Czesak Sub Div

Penalty/Interest	<u>Amount</u>	Total Due
0.00	1,325.07	1,325.07
13.25	1,325.07	1,338.32
26.50	1,325.07	1,351.57
	0.00 13.25	0.00 1,325.07 13.25 1,325.07

TOTAL TAXES DUE

\$1,325.07

000828

044200 14.002-2-35

TOTAL TAXES DUE

Bill No.

Bank Code

Apply For Third Party Notification By: 12/15/2014

Freedom

Yorkshire/pioneer

11191 Scotch Rd

CHECK BOX [] AND RETURN ENTIRE BILL FOR RECEIPT

2014 TOWN & COUNTY TAXES RECEIVER'S STUB

Pay By: 01/31/2014 0.00 1.325.07 1,325.07 02/28/2014 13.25 1,325.07 1,338.32 03/31/2014 26.50 1,325.07 1,351.57

\$1,325.07

Mingle Leah E 11191 Scotch Rd Freedom, NY 14065

Town of:

School:



* For Fiscal Year 01/01/2014 to 12/31/2014

* Warrant Date 12/11/2013

Bill No. Sequence No.

000829 733

Roll Sect. 1

Tax Amount 339.75 199.37 163.84 378.65 33.26

Page No.

1 of 1

MAKE CHECKS PAYABLE TO:

Freedom Tax Collector 1188 Eagle Street POB 89 Sandusky, NY 14133

716-492-0961 ext 1

TO PAY IN PERSON

1188 Eagle St Mon 9:00AM-1PM Wed 1-4PM (Jan only)

Thurs 1-4PM (Jan only) & 6-9PM

Fri 9:00AM-1PM Sat 9:00AM - Noon

Mitchell Codie 11662 Sparks Rd Freedom, NY 14065

SWIS S/B/L ADDRESS & LEGAL DESCRIPTION & CK DIGIT

044200 6.003-3-11.4

Address: 11662 Sparks Rd

Town of: Freedom

School: Yorkshire/pioneer

NYS Tax & Finance School District Code:

270 - Mfg housing

Parcel Acreage: Account No.

54.500

100.00

54.500

2.75

Bank Code

Estimated State Aid:

CNTY 19,991,024

TOWN 101,000

PROPERTY TAXPAYER'S BILL OF RIGHTS

The Total Assessed Value of this property is:

The Uniform Percentage of Value used to establish assessments in your municipality was:

The assessor estimates the Full Market Value of this property as of July 1, 2012 was:

If you feel your assessment is too high, you have the right to seek a reduction in the future. For further information, please talk to your assessor or go to www.cattco.org/real_property. Please note that the period for filing complaints on the above assessment has passed.

Exemption	<u>Value Tax Purpose</u> <u>Full Value Estimate</u>	<u>Exemption</u> <u>Value</u>	<u>Tax Purpose</u> <u>Full Value Estimate</u>
Cvet C/t	13,625 COUNTY/TOWN 13,625		

PROPERTY TAX <u>Taxing Purpose</u>	<u>ŒS</u>	Total Tax Levy	% Change From <u>Prior Year</u>	Taxable Assessed Value or Units	Rates per \$1000 or per Unit		
County Tax - 2014		974,852	6.0	40,875.00	8.311893		
Medicaid		572,071	-1.1	40,875.00	4.877657		
Town Tax - 2014		470,669	0.5	40,875.00	4.008312		
School Relevy							
Arcade Fire	TOTAL	51,819	8.6	54,500.00	.610259		
If 65 or over, and the	his is your prima	ry residence, you may be					
eligible for a Sr. Ci	eligible for a Sr. Citizen exemption. You must apply by 3/1.						
For more information, call your assessor at 716/492-0961							
Taxes from one or more prior levies remain due and owing as of							
12/10/12. For payment information contact the County Treasurers							

Property description(s): 30 06 03 Ef 173.40

PROPERTY WILL RESULT IN THE LOSS OF YOUR PROPERTY.

Office at 716/701-3296 or 716/938-2290.

11662 Sparks Rd Freedom, NY 14065

rioperty description(s). 37	00 03	11175	. 10
PENALTY SCHEDULE	Penalty/Interest	Amount	Total Due
Due By: 01/31/2014	0.00	1,114.87	1,114.87
02/28/2014	11.15	1,114.87	1,126.02
03/31/2014	22.30	1,114.87	1,137.17

CONTINUED FAILURE TO PAY ALL OF THE TAXES LEVIED AGAINST THE

TOTAL TAXES DUE

\$1,114.87

Apply For Third Party Notification By: 12/15/2014

CHECK BOX [] AND RETURN ENTIRE BILL FOR RECEIPT

Bill No. 000829 2014 TOWN & COUNTY TAXES 044200 6.003-3-11.4 RECEIVER'S STUB Town of: Freedom Pay By: 01/31/2014 **Bank Code** 0.00 1.114.87 1.114.87 School: Yorkshire/pioneer 02/28/2014 11.15 1,114.87 1,126.02 Property Address: TOTAL TAXES DUE 11662 Sparks Rd 1,137.17 03/31/2014 22.30 1,114.87 \$1.114.87 Mitchell Codie ** Prior Taxes Due **



* For Fiscal Year 01/01/2014 to 12/31/2014

* Warrant Date 12/11/2013

Bill No. Sequence No.

000830

734

Page No. 1 of 1

MAKE CHECKS PAYABLE TO:

Freedom Tax Collector 1188 Eagle Street POB 89 Sandusky, NY 14133

716-492-0961 ext 1

TO PAY IN PERSON

1188 Eagle St Mon 9:00AM-1PM Wed 1-4PM (Jan only)

Thurs 1-4PM (Jan only) & 6-9PM

Fri 9:00AM-1PM Sat 9:00AM - Noon

Mitchell James 237 Freedom Rd Freedom, NY 14065

SWIS S/B/L ADDRESS & LEGAL DESCRIPTION & CK DIGIT

14.002-2-13.3 044200

Address: 237 Freedom Rd

Town of: Freedom

Yorkshire/pioneer School:

NYS Tax & Finance School District Code:

270 - Mfg housing Roll Sect. 1 150.00 X 250.00

Parcel Dimensions:

31.000

100.00

31.000

Account No.

Bank Code

Estimated State Aid:

CNTY 19,991,024

TOWN 101,000

PROPERTY TAXPAYER'S BILL OF RIGHTS

The Total Assessed Value of this property is:

The Uniform Percentage of Value used to establish assessments in your municipality was:

The assessor estimates the Full Market Value of this property as of July 1, 2012 was:

If you feel your assessment is too high, you have the right to seek a reduction in the future. For further information,

please talk to your assessor or go to www.cattco.org/real_property. Please note that the period for filing complaints on the above assessment has passed.

For more information, call your assessor at 716/492-0961

Value Tax Purpose Full Value Estimate Value Exemption Exemption Tax Purpose Full Value Estimate

PROPERTY TAX	ES		% Change From	Taxable Assessed Value or Units	Rates per \$1000	
Taxing Purpose		Total Tax Levy	Prior Year		or per Unit	Tax Amount
County Tax - 2014		974,852	6.0	31,000.00	8.311893	257.67
Medicaid		572,071	-1.1	31,000.00	4.877657	151.21
Town Tax - 2014		470,669	0.5	31,000.00	4.008312	124.26
Arcade Fire	TOTAL	51,819	8.6	31,000.00	.610259	18.92
If 65 or over, and this is your primary residence, you may be						
eligible for a Sr. Citizen exemption. You must apply by 3/1.						

Property description(s): 05 06 03

PENALTY SCHEDULE	Penaity/Interest	<u>Amount</u>	Total Due
Due By: 01/31/2014	0.00	552.06	552.06
02/28/2014	5.52	552.06	557.58
03/31/2014	11.04	552.06	563.10

TOTAL TAXES DUE

\$552.06

Apply For Third Party Notification By: 12/15/2014

CHECK BOX [] AND RETURN ENTIRE BILL FOR RECEIPT

Bill No. 2014 TOWN & COUNTY TAXES 000830 044200 14.002-2-13.3 RECEIVER'S STUB Town of: Freedom Pay By: 01/31/2014 **Bank Code** 0.00 552.06 552.06 School: Yorkshire/pioneer 02/28/2014 5.52 552.06 557.58 Property Address: 237 Freedom Rd TOTAL TAXES DUE 03/31/2014 11.04 552.06 563.10 \$552.06

Mitchell James 237 Freedom Rd Freedom, NY 14065



* For Fiscal Year 01/01/2014 to 12/31/2014

* Warrant Date 12/11/2013

Bill No. Sequence No.

000831 735

Page No. 1 of 1

MAKE CHECKS PAYABLE TO:

Freedom Tax Collector 1188 Eagle Street POB 89 Sandusky, NY 14133

716-492-0961 ext 1

TO PAY IN PERSON

1188 Eagle St Mon 9:00AM-1PM

Wed 1-4PM (Jan only)

Thurs 1-4PM (Jan only) & 6-9PM

Fri 9:00AM-1PM Sat 9:00AM - Noon

Mitchell Vanessa PO Box 94

Sandusky, NY 14133

SWIS S/B/L ADDRESS & LEGAL DESCRIPTION & CK DIGIT

14.005-1-60 044200

Address: 11458 Mutton Hollow Rd

Town of: Freedom

School: Yorkshire/pioneer

NYS Tax & Finance School District Code:

85,000

100.00

85,000

210 - 1 Family Res Roll Sect. 1

Account No.

Parcel Dimensions: 200.00 X 170.00

Bank Code

Estimated State Aid:

CNTY 19,991,024

TOWN 101,000

PROPERTY TAXPAYER'S BILL OF RIGHTS

The Total Assessed Value of this property is:

The Uniform Percentage of Value used to establish assessments in your municipality was: The assessor estimates the Full Market Value of this property as of July 1, 2012 was:

If you feel your assessment is too high, you have the right to seek a reduction in the future. For further information, please talk to your assessor or go to www.cattco.org/real_property. Please note that the period for filing complaints

on the above assessment has passed.

For more information, call your assessor at 716/492-0961

Value Tax Purpose Full Value Estimate Value Exemption Exemption Tax Purpose Full Value Estimate

PROPERTY TAXI	E <u>S</u>		% Change From	Taxable Assessed Value or Units	Rates per \$1000	
Taxing Purpose		Total Tax Levy	Prior Year		or per Unit	Tax Amount
County Tax - 2014		974,852	6.0	85,000.00	8.311893	706.51
Medicaid		572,071	-1.1	85,000.00	4.877657	414.60
Town Tax - 2014		470,669	0.5	85,000.00	4.008312	340.71
School Relevy						841.27
Arcade Fire	TOTAL	51,819	8.6	85,000.00	.610259	51.87
If 65 or over, and this is your primary residence, you may be						
eligible for a Sr. Citizen exemption. You must apply by 3/1.						

Property description(s): 38 06 03

renaity/interest	Amount	Total Due
0.00	2,354.96	2,354.96
23.55	2,354.96	2,378.51
47.10	2,354.96	2,402.06
	0.00 23.55	23.55 2,354.96

TOTAL TAXES DUE

\$2,354.96

000831

\$2,354.96

14.005-1-60

Apply For Third Party Notification By: 12/15/2014

CHECK BOX [] AND RETURN ENTIRE BILL FOR RECEIPT

Bill No. 2014 TOWN & COUNTY TAXES 044200 RECEIVER'S STUB Town of: Freedom Pay By: 01/31/2014 **Bank Code** 0.00 2,354,96 2,354,96 School: Yorkshire/pioneer

02/28/2014 23.55 2,354.96 2,378.51 Property Address: 11458 Mutton Hollow Rd TOTAL TAXES DUE 03/31/2014 47.10 2,354.96 2,402.06

Mitchell Vanessa PO Box 94 Sandusky, NY 14133



* For Fiscal Year 01/01/2014 to 12/31/2014

* Warrant Date 12/11/2013

Bill No. Sequence No.

000832 736

Page No.

1 of 1

MAKE CHECKS PAYABLE TO:

Freedom Tax Collector 1188 Eagle Street POB 89 Sandusky, NY 14133

716-492-0961 ext 1

TO PAY IN PERSON

1188 Eagle St Mon 9:00AM-1PM Wed 1-4PM (Jan only)

Thurs 1-4PM (Jan only) & 6-9PM

Fri 9:00AM-1PM Sat 9:00AM - Noon

Monette John M 83 Grove St Buffalo, NY 14207

SWIS S/B/L ADDRESS & LEGAL DESCRIPTION & CK DIGIT

13.002-1-24.11 044200

Address: Marble Springs Rd

Town of: Freedom

School: Yorkshire/pioneer

NYS Tax & Finance School District Code:

41,900

100.00

312 - Vac w/imprv Roll Sect. 1

Parcel Acreage: Account No.

30.70

Bank Code

Estimated State Aid:

CNTY 19,991,024

TOWN 101,000

PROPERTY TAXPAYER'S BILL OF RIGHTS

The Total Assessed Value of this property is:

The Uniform Percentage of Value used to establish assessments in your municipality was: The assessor estimates the Full Market Value of this property as of July 1, 2012 was:

41.900 If you feel your assessment is too high, you have the right to seek a reduction in the future. For further information, please talk to your assessor or go to www.cattco.org/real_property. Please note that the period for filing complaints

on the above assessment has passed.

For more information, call your assessor at 716/492-0961

Value Tax Purpose Full Value Estimate Value Exemption Exemption Tax Purpose Full Value Estimate

PROPERTY TAXE	E <u>S</u>		% Change From	Taxable Assessed Value or Units	Rates per \$1000	
Taxing Purpose		Total Tax Levy	Prior Year		or per Unit	Tax Amount
County Tax - 2014		974,852	6.0	41,900.00	8.311893	348.27
Medicaid		572,071	-1.1	41,900.00	4.877657	204.37
Town Tax - 2014		470,669	0.5	41,900.00	4.008312	167.95
Delevan Fire	TOTAL	9,000	0.0	41,900.00	.386094	16.18
If 65 or over, and this is your primary residence, you may be						
eligible for a Sr. Citizen exemption. You must apply by 3/1.						

Property description(s): 29 06 04

PENALTY SCHEDULE	Penaity/Interest	<u>Amount</u>	Total Due
Due By: 01/31/2014	0.00	736.77	736.77
02/28/2014	7.37	736.77	744.14
03/31/2014	14.74	736.77	751.51

TOTAL TAXES DUE

\$736.77

\$736.77

Apply For Third Party Notification By: 12/15/2014

CHECK BOX [] AND RETURN ENTIRE BILL FOR RECEIPT

Bill No. 000832 2014 TOWN & COUNTY TAXES 044200 13.002-1-24.11 RECEIVER'S STUB Freedom Pay By: 01/31/2014 **Bank Code** 0.00 736.77 736.77 Yorkshire/pioneer 02/28/2014 7.37 736.77 744.14 Property Address: TOTAL TAXES DUE Marble Springs Rd 03/31/2014 14.74 751.51 736.77

Monette John M 83 Grove St Buffalo, NY 14207

Town of:

School:



* For Fiscal Year 01/01/2014 to 12/31/2014

* Warrant Date 12/11/2013

Bill No. Sequence No.

000833 737

Page No.

1 of 1

MAKE CHECKS PAYABLE TO:

Freedom Tax Collector 1188 Eagle Street POB 89 Sandusky, NY 14133

716-492-0961 ext 1

TO PAY IN PERSON

1188 Eagle St Mon 9:00AM-1PM Wed 1-4PM (Jan only)

Thurs 1-4PM (Jan only) & 6-9PM

Fri 9:00AM-1PM Sat 9:00AM - Noon

Moore Bradley J Smith Lynn 1010 Genesee Rd Arcade, NY 14009 SWIS S/B/L ADDRESS & LEGAL DESCRIPTION & CK DIGIT

5.004-1-15.20 044200

Address: Rte 98 Town of: Freedom

School: Yorkshire/pioneer

NYS Tax & Finance School District Code:

314 - Rural vac<10 Roll Sect. 1

2.80

Parcel Acreage: Account No. 1254

Bank Code

CNTY 19,991,024 **Estimated State Aid:**

11.100

100.00

11.100

TOWN 101,000

PROPERTY TAXPAYER'S BILL OF RIGHTS

The Total Assessed Value of this property is:

The Uniform Percentage of Value used to establish assessments in your municipality was: The assessor estimates the Full Market Value of this property as of July 1, 2012 was:

If you feel your assessment is too high, you have the right to seek a reduction in the future. For further information, please talk to your assessor or go to www.cattco.org/real_property. Please note that the period for filing complaints

on the above assessment has passed.

For more information, call your assessor at 716/492-0961

Value Tax Purpose Full Value Estimate Value Exemption Exemption Tax Purpose Full Value Estimate

PROPERTY TAXES <u>Taxing Purpose</u>	<u> </u>	Total Tax Levy	% Change From <u>Prior Year</u>	Taxable Assessed Value or Units	Rates per \$1000 or per Unit	Tax Amount
County Tax - 2014		974,852	6.0	11,100.00	8.311893	92.26
Medicaid		572,071	-1.1	11,100.00	4.877657	54.14
Town Tax - 2014		470,669	0.5	11,100.00	4.008312	44.49
Arcade Fire	TOTAL	51,819	8.6	11,100.00	.610259	6.77
If 65 or over, and this	is your prima	ry residence, you may be				
eligible for a Sr. Citize	en exemption.	You must apply by 3/1.				

Property description(s): 08/16 06 04

Penaity/Interest	Amount	<u> 1 otal Due</u>	7
0.00	197.66	197.66	I
1.98	197.66	199.64	
3.95	197.66	201.61	
	0.00 1.98	0.00 197.66 1.98 197.66	0.00 197.66 197.66 1.98 197.66 199.64

TOTAL TAXES DUE

\$197.66

Apply For Third Party Notification By: 12/15/2014

CHECK BOX [] AND RETURN ENTIRE BILL FOR RECEIPT

Bill No. 2014 TOWN & COUNTY TAXES 000833 044200 5.004-1-15.20 RECEIVER'S STUB Town of: Freedom 197.66 Bank Code Pay By: 01/31/2014 0.00 197.66 School: Yorkshire/pioneer 02/28/2014 1.98 197.66 199.64 Property Address: TOTAL TAXES DUE Rte 98 03/31/2014 3.95 197.66 201.61 \$197.66

Moore Bradley J Smith Lynn 1010 Genesee Rd Arcade, NY 14009



* For Fiscal Year 01/01/2014 to 12/31/2014

* Warrant Date 12/11/2013

Bill No. Sequence No.

1.64

000834 739

Page No.

1 of 1

MAKE CHECKS PAYABLE TO:

Freedom Tax Collector 1188 Eagle Street POB 89 Sandusky, NY 14133

716-492-0961 ext 1

TO PAY IN PERSON

1188 Eagle St Mon 9:00AM-1PM

Wed 1-4PM (Jan only)

Thurs 1-4PM (Jan only) & 6-9PM

Fri 9:00AM-1PM Sat 9:00AM - Noon

Moore Timothy L Moore, Linda and Thomas 9373 Burlingham

Holland, NY 14080

SWIS S/B/L ADDRESS & LEGAL DESCRIPTION & CK DIGIT

23.002-1-13 044200 Address: 10339 Rte 98 Town of: Freedom

Yorkshire/pioneer School:

NYS Tax & Finance School District Code:

79,600

100.00

210 - 1 Family Res Roll Sect. 1

Parcel Acreage: Account No.

Bank Code

Estimated State Aid:

CNTY 19,991,024

TOWN 101,000

PROPERTY TAXPAYER'S BILL OF RIGHTS

The Total Assessed Value of this property is:

The Uniform Percentage of Value used to establish assessments in your municipality was: The assessor estimates the Full Market Value of this property as of July 1, 2012 was:

79,600 If you feel your assessment is too high, you have the right to seek a reduction in the future. For further information, please talk to your assessor or go to www.cattco.org/real_property. Please note that the period for filing complaints

on the above assessment has passed.

Value Tax Purpose Full Value Estimate Value Exemption Exemption Tax Purpose Full Value Estimate

PROPERTY TAXES Taxing Purpose		Total Tax Levy	% Change From <u>Prior Year</u>	Taxable Assessed Value or Units	Rates per \$1000 or per Unit	Tax Amount
County Tax - 2014		974,852	6.0	79,600.00	8.311893	661.63
Medicaid		572,071	-1.1	79,600.00	4.877657	388.26
Town Tax - 2014		470,669	0.5	79,600.00	4.008312	319.06
School Relevy						759.36
Famersville Fire T	OTAL	20,463	15.3	79,600.00	1.016363	80.90
If 65 or over, and this is	your primar	y residence, you may be				
eligible for a Sr. Citizen o	exemption	You must apply by 3/1.				

For more information, call your assessor at 716/492-0961

Taxes from one or more prior levies remain due and owing as of

12/10/12. For payment information contact the County Treasurers

Office at 716/701-3296 or 716/938-2290.

CONTINUED FAILURE TO PAY ALL OF THE TAXES LEVIED AGAINST THE

PROPERTY WILL RESULT IN THE LOSS OF YOUR PROPERTY.

Property description(s): 18 06 03 Life Use - Ruby Golley

PENALTY SCHEDULE	Penalty/Interest	Amount	Total Due
Due By: 01/31/2014	0.00	2,209.21	2,209.21
02/28/2014	22.09	2,209.21	2,231.30
03/31/2014	44.18	2,209.21	2,253.39

TOTAL TAXES DUE

\$2,209.21

000834

\$2,209.21

23.002-1-13

Apply For Third Party Notification By: 12/15/2014

CHECK BOX [] AND RETURN ENTIRE BILL FOR RECEIPT

2014 TOWN & COUNTY TAXES RECEIVER'S STUB

Pay By: 01/31/2014 0.00 2,209,21 2,209,21 02/28/2014 22.09 2,209.21 2,231.30 03/31/2014 44.18 2,209.21 2.253.39

Bank Code TOTAL TAXES DUE

044200

Bill No.

** Prior Taxes Due **

Moore Timothy L Moore, Linda and Thomas 9373 Burlingham Holland, NY 14080

Freedom

Yorkshire/pioneer

10339 Rte 98

Town of:

School:

Property Address:



* For Fiscal Year 01/01/2014 to 12/31/2014

* Warrant Date 12/11/2013

Bill No. Sequence No.

000835 740

Page No.

1 of 1

MAKE CHECKS PAYABLE TO:

Freedom Tax Collector 1188 Eagle Street POB 89 Sandusky, NY 14133

716-492-0961 ext 1

TO PAY IN PERSON

1188 Eagle St Mon 9:00AM-1PM

Wed 1-4PM (Jan only)

Thurs 1-4PM (Jan only) & 6-9PM

Fri 9:00AM-1PM Sat 9:00AM - Noon

Moore William B 10550 Galen Hill Rd Freedom, NY 14065

SWIS S/B/L ADDRESS & LEGAL DESCRIPTION & CK DIGIT

14.003-1-12.1 044200 Address: Galen Hill Rd Town of: Freedom

Yorkshire/pioneer School:

NYS Tax & Finance School District Code:

322 - Rural vac>10 Roll Sect. 1

Parcel Acreage: Account No.

58.55

52,300

100.00

Estimated State Aid:

Bank Code

CNTY 19,991,024

TOWN 101,000

PROPERTY TAXPAYER'S BILL OF RIGHTS

The Total Assessed Value of this property is:

The Uniform Percentage of Value used to establish assessments in your municipality was:

The assessor estimates the Full Market Value of this property as of July 1, 2012 was:

52,300 If you feel your assessment is too high, you have the right to seek a reduction in the future. For further information, please talk to your assessor or go to www.cattco.org/real_property. Please note that the period for filing complaints

on the above assessment has passed.

For more information, call your assessor at 716/492-0961

Value Tax Purpose Full Value Estimate Value Exemption Exemption Tax Purpose Full Value Estimate

PROPERTY TAXES Taxing Purpose	<u>i</u>	Total Tax Levy	% Change From <u>Prior Year</u>	Taxable Assessed Value or Units	Rates per \$1000 or per Unit	Tax Amount
County Tax - 2014		974,852	6.0	52,300.00	8.311893	434.71
Medicaid		572,071	-1.1	52,300.00	4.877657	255.10
Town Tax - 2014		470,669	0.5	52,300.00	4.008312	209.63
Famersville Fire	TOTAL	20,463	15.3	52,300.00	1.016363	53.16
If 65 or over, and this	is your primai	ry residence, you may be				
eligible for a Sr. Citize	en exemption.	You must apply by 3/1.				

Property description(s): 27 06 03

PENALTY SCHEDULE	Penaity/Interest	<u>Amount</u>	Total Due
Due By: 01/31/2014	0.00	952.60	952.60
02/28/2014	9.53	952.60	962.13
03/31/2014	19.05	952.60	971.65

TOTAL TAXES DUE

\$952.60

000835

Apply For Third Party Notification By: 12/15/2014

CHECK BOX [] AND RETURN ENTIRE BILL FOR RECEIPT

Bill No. 2014 TOWN & COUNTY TAXES 044200 14.003-1-12.1 RECEIVER'S STUB Freedom Town of: Pay By: 01/31/2014 Bank Code 0.00 952.60 952.60 School: Yorkshire/pioneer Property Address: Galen Hill Rd

02/28/2014 9.53 952.60 962.13 03/31/2014

TOTAL TAXES DUE 971.65 19.05 952.60 \$952.60

Moore William B 10550 Galen Hill Rd Freedom, NY 14065



* For Fiscal Year 01/01/2014 to 12/31/2014

* Warrant Date 12/11/2013

Bill No. Sequence No.

000836 741

Page No.

1 of 1

MAKE CHECKS PAYABLE TO:

Freedom Tax Collector 1188 Eagle Street POB 89 Sandusky, NY 14133

716-492-0961 ext 1

TO PAY IN PERSON

1188 Eagle St Mon 9:00AM-1PM

Wed 1-4PM (Jan only)

Thurs 1-4PM (Jan only) & 6-9PM

Fri 9:00AM-1PM Sat 9:00AM - Noon

Moore William B 10550 Galen Hill Rd Freedom, NY 14065

SWIS S/B/L ADDRESS & LEGAL DESCRIPTION & CK DIGIT

23.001-1-7.1 044200

Address: 10444 Galen Hill Rd

Town of: Freedom

School: Yorkshire/pioneer

NYS Tax & Finance School District Code:

422 - Diner/lunch Roll Sect. 1

92.20

Parcel Acreage:

Account No.

Estimated State Aid:

Bank Code

CNTY 19,991,024

TOWN 101,000

PROPERTY TAXPAYER'S BILL OF RIGHTS

The Total Assessed Value of this property is:

The Uniform Percentage of Value used to establish assessments in your municipality was:

The assessor estimates the Full Market Value of this property as of July 1, 2012 was:

If you feel your assessment is too high, you have the right to seek a reduction in the future. For further information,

please talk to your assessor or go to www.cattco.org/real_property. Please note that the period for filing complaints on the above assessment has passed.

Full Value Estimate

Value Tax Purpose Exemption

For more information, call your assessor at 716/492-0961

Value Exemption Tax Purpose Full Value Estimate

169,700

100.00

169,700

PROPERTY TAXES		% Change From	Taxable Assessed Value or Units	Rates per \$1000	
Taxing Purpose	Total Tax Levy			or per Unit	Tax Amount
County Tax - 2014	974,852	6.0	169,700.00	8.311893	1,410.53
Medicaid	572,071	-1.1	169,700.00	4.877657	827.74
Town Tax - 2014	470,669	0.5	169,700.00	4.008312	680.21
Famersville Fire TO	ΓAL 20,463	15.3	169,700.00	1.016363	172.48
If 65 or over, and this is your primary residence, you may be					
eligible for a Sr. Citizen exc	emption. You must apply by	3/1.			

Property description(s): 26 06 03

PENALTY SCHEDULE	Penaity/Interest	<u>Amount</u>	Total Due
Due By: 01/31/2014	0.00	3,090.96	3,090.96
02/28/2014	30.91	3,090.96	3,121.87
03/31/2014	61.82	3,090.96	3,152.78

TOTAL TAXES DUE

\$3,090.96

Apply For Third Party Notification By: 12/15/2014

Freedom

Yorkshire/pioneer

10444 Galen Hill Rd

CHECK BOX [] AND RETURN ENTIRE BILL FOR RECEIPT

2014 TOWN & COUNTY TAXES RECEIVER'S STUB

Pay By: 01/31/2014

02/28/2014

03/31/2014

0.00 3.090.96 30.91 3,090.96 61.82 3,090.96 3.090.96 3,121.87 3,152.78

Bill No. 000836 044200 23.001-1-7.1

Bank Code

TOTAL TAXES DUE

\$3,090.96

Moore William B 10550 Galen Hill Rd Freedom, NY 14065

Town of:

School:

Property Address:



* For Fiscal Year 01/01/2014 to 12/31/2014

* Warrant Date 12/11/2013

Bill No. Sequence No.

000837 742

Page No. 1 of 1

MAKE CHECKS PAYABLE TO:

Freedom Tax Collector 1188 Eagle Street POB 89 Sandusky, NY 14133

716-492-0961 ext 1

TO PAY IN PERSON

1188 Eagle St Mon 9:00AM-1PM

Wed 1-4PM (Jan only)

Thurs 1-4PM (Jan only) & 6-9PM

Fri 9:00AM-1PM Sat 9:00AM - Noon

Moore William B 10550 Galen Hill Rd Freedom, NY 14065

SWIS S/B/L ADDRESS & LEGAL DESCRIPTION & CK DIGIT

23.001-1-7.2 044200

Address: 10550 Galen Hill Rd

Town of: Freedom

School: Yorkshire/pioneer

NYS Tax & Finance School District Code:

116,800

100.00

116,800

210 - 1 Family Res Roll Sect. 1 **Parcel Dimensions:** 150.00 X 265.00

Account No.

Bank Code

Estimated State Aid:

CNTY 19,991,024

TOWN 101,000

PROPERTY TAXPAYER'S BILL OF RIGHTS

The Total Assessed Value of this property is:

For more information, call your assessor at 716/492-0961

The Uniform Percentage of Value used to establish assessments in your municipality was:

The assessor estimates the Full Market Value of this property as of July 1, 2012 was:

If you feel your assessment is too high, you have the right to seek a reduction in the future. For further information, please talk to your assessor or go to www.cattco.org/real_property. Please note that the period for filing complaints on the above assessment has passed.

Value Tax Purpose Full Value Estimate Value Exemption Exemption Tax Purpose Full Value Estimate

PROPERTY TAXES <u>Taxing Purpose</u>	Total Tax Levy	% Change From <u>Prior Year</u>	Taxable Assessed Value or Units	Rates per \$1000 or per Unit	Tax Amount
County Tax - 2014	974,852	6.0	116,800.00	8.311893	970.83
Medicaid	572,071	-1.1	116,800.00	4.877657	569.71
Town Tax - 2014	470,669	0.5	116,800.00	4.008312	468.17
Famersville Fire TOTAL	20,463	15.3	116,800.00	1.016363	118.71
If 65 or over, and this is your prin	mary residence, you may be				
eligible for a Sr. Citizen exempti	on. You must apply by 3/1.				

Property description(s): 26 06 03

renaity/interest	Amount	1 otal Due
0.00	2,127.42	2,127.42
21.27	2,127.42	2,148.69
42.55	2,127.42	2,169.97
	0.00 21.27	0.00 2,127.42 21.27 2,127.42

TOTAL TAXES DUE

\$2,127.42

000837

\$2,127.42

044200 23.001-1-7.2

TOTAL TAXES DUE

Bill No.

Bank Code

Apply For Third Party Notification By: 12/15/2014

Freedom

Yorkshire/pioneer

10550 Galen Hill Rd

CHECK BOX [] AND RETURN ENTIRE BILL FOR RECEIPT

2014 TOWN & COUNTY TAXES RECEIVER'S STUB

Pay By: 01/31/2014 0.00 2.127.42 2,127,42 02/28/2014 21.27 2,127.42 2,148.69 03/31/2014 42.55 2,127.42 2,169.97

Moore William B 10550 Galen Hill Rd Freedom, NY 14065

Town of:

School:

Property Address:



* For Fiscal Year 01/01/2014 to 12/31/2014

* Warrant Date 12/11/2013

Bill No. Sequence No.

000838 743

Page No.

1 of 1

MAKE CHECKS PAYABLE TO:

Freedom Tax Collector 1188 Eagle Street POB 89 Sandusky, NY 14133

716-492-0961 ext 1

TO PAY IN PERSON

1188 Eagle St Mon 9:00AM-1PM Wed 1-4PM (Jan only)

Thurs 1-4PM (Jan only) & 6-9PM

Fri 9:00AM-1PM Sat 9:00AM - Noon

Moore William B Moore Joan D 10550 Galen Hill Rd Freedom, NY 14065

SWIS S/B/L ADDRESS & LEGAL DESCRIPTION & CK DIGIT

23.001-1-8.4 044200 Address: Galen Hill Rd Town of: Freedom

School: Yorkshire/pioneer

NYS Tax & Finance School District Code:

35.800

100.00

35.800

322 - Rural vac>10 Roll Sect. 1 Parcel Acreage: 37.85

Account No. 1589

Bank Code

Estimated State Aid:

CNTY 19,991,024

TOWN 101,000

PROPERTY TAXPAYER'S BILL OF RIGHTS

The Total Assessed Value of this property is:

The Uniform Percentage of Value used to establish assessments in your municipality was: The assessor estimates the Full Market Value of this property as of July 1, 2012 was:

If you feel your assessment is too high, you have the right to seek a reduction in the future. For further information, please talk to your assessor or go to www.cattco.org/real_property. Please note that the period for filing complaints on the above assessment has passed.

Value Tax Purpose Full Value Estimate Value Exemption Exemption Tax Purpose Full Value Estimate

PROPERTY TAXES		% Change From	Taxable Assessed Value or Units	Rates per \$1000	
Taxing Purpose	Total Tax Levy	Prior Year		or per Unit	Tax Amount
County Tax - 2014	974,852	6.0	35,800.00	8.311893	297.57
Medicaid	572,071	-1.1	35,800.00	4.877657	174.62
Town Tax - 2014	470,669	0.5	35,800.00	4.008312	143.50
Famersville Fire TOTAL	20,463	15.3	35,800.00	1.016363	36.39
If 65 or over, and this is your p	rimary residence, you may be				
eligible for a Sr. Citizen exemption. You must apply by 3/1.					

MAY BE SUBJECT TO PAYMENT UNDER AG DIST LAW UNTIL 2015

For more information, call your assessor at 716/492-0961

Property description(s): 26 06 03

PENALTY SCHEDULE	Penaity/Interest	Amount	<u> 1 otai Due</u>	TO
Due By: 01/31/2014	0.00	652.08	652.08	TO
02/28/2014	6.52	652.08	658.60	
03/31/2014	13.04	652.08	665.12	

OTAL TAXES DUE

\$652.08

Apply For Third Party Notification By: 12/15/2014

CHECK BOX [] AND RETURN ENTIRE BILL FOR RECEIPT

Bill No. 000838 2014 TOWN & COUNTY TAXES 044200 23.001-1-8.4 RECEIVER'S STUB Town of: Freedom Pay By: 01/31/2014 **Bank Code** 0.00 652.08 652.08 School: Yorkshire/pioneer 02/28/2014 6.52 652.08 658.60 Property Address: Galen Hill Rd TOTAL TAXES DUE 03/31/2014 13.04 652.08 665.12 \$652.08

Moore William B Moore Joan D 10550 Galen Hill Rd Freedom, NY 14065



* For Fiscal Year 01/01/2014 to 12/31/2014

* Warrant Date 12/11/2013

Bill No. Sequence No.

000839 744

Page No.

744 1 of 1

MAKE CHECKS PAYABLE TO:

Freedom Tax Collector 1188 Eagle Street POB 89 Sandusky, NY 14133

716-492-0961 ext 1

TO PAY IN PERSON

1188 Eagle St Mon 9:00AM-1PM Wed 1-4PM (Jan only)

Thurs 1-4PM (Jan only) & 6-9PM

Fri 9:00AM-1PM Sat 9:00AM - Noon

Morales Kelly

2495 California Hill Rd Delevan, NY 14042

SWIS S/B/L ADDRESS & LEGAL DESCRIPTION & CK DIGIT

044200 13.002-1-24.4

Address: 2495 California Hill Rd

Town of: Freedom

School: Yorkshire/pioneer

NYS Tax & Finance School District Code:

17,200

100.00

314 - Rural vac<10 **Roll Sect.** 1

6.60

Parcel Acreage:

Account No. 0749

Estimated State Aid:

Bank Code

CNTY 19,991,024

TOWN 101,000

PROPERTY TAXPAYER'S BILL OF RIGHTS

The Total Assessed Value of this property is:

For more information, call your assessor at 716/492-0961

The Uniform Percentage of Value used to establish assessments in your municipality was:

The assessor estimates the **Full Market Value** of this property **as of July 1, 2012 was:** 17,200 If you feel your assessment is too high, you have the right to seek a reduction in the future. For further information,

please talk to your assessment is too high, you have the right to seek a reduction in the future. For further information, please talk to your assessor or go to www.cattco.org/real_property. Please note that the period for filing complaints on the above assessment has passed.

<u>Exemption</u> <u>Value Tax Purpose</u> <u>Full Value Estimate</u> <u>Exemption</u> <u>Value Tax Purpose</u> <u>Full Value Estimate</u>

PROPERTY TAX	ES		% Change From	Taxable Assessed Value or Units	Rates per \$1000	
Taxing Purpose		Total Tax Levy	Prior Year		or per Unit	Tax Amount
County Tax - 2014		974,852	6.0	17,200.00	8.311893	142.96
Medicaid		572,071	-1.1	17,200.00	4.877657	83.90
Town Tax - 2014		470,669	0.5	17,200.00	4.008312	68.94
Delevan Fire	TOTAL	9,000	0.0	17,200.00	.386094	6.64
If 65 or over, and this is your primary residence, you may be						
eligible for a Sr. Citizen exemption. You must apply by 3/1.						

Property description(s): 29 06 04

Penalty/Interest	Amount	<u> 1 otal Due</u>
0.00	302.44	302.44
3.02	302.44	305.46
6.05	302.44	308.49
	0.00 3.02	0.00 302.44 3.02 302.44

TOTAL TAXES DUE

\$302.44

Apply For Third Party Notification By: 12/15/2014

Taxes paid by _____CA CI

CHECK BOX [] AND RETURN ENTIRE BILL FOR RECEIPT

Bill No. 000839 2014 TOWN & COUNTY TAXES 044200 13.002-1-24.4 RECEIVER'S STUB Town of: Freedom Pay By: 01/31/2014 **Bank Code** 0.00 302.44 302.44 School: Yorkshire/pioneer 02/28/2014 3.02 302.44 305.46 Property Address: 2495 California Hill Rd TOTAL TAXES DUE 03/31/2014 302.44 308.49 6.05 \$302.44

Morales Kelly 2495 California Hill Rd Delevan, NY 14042



* For Fiscal Year 01/01/2014 to 12/31/2014

* Warrant Date 12/11/2013

Bill No. Sequence No.

000840 745

Page No.

1 of 1

MAKE CHECKS PAYABLE TO:

Freedom Tax Collector 1188 Eagle Street POB 89 Sandusky, NY 14133

716-492-0961 ext 1

TO PAY IN PERSON

1188 Eagle St Mon 9:00AM-1PM

Wed 1-4PM (Jan only)

Thurs 1-4PM (Jan only) & 6-9PM

Fri 9:00AM-1PM Sat 9:00AM - Noon

Moran Deborah M 11074 Depot St Freedom, NY 14065

SWIS S/B/L ADDRESS & LEGAL DESCRIPTION & CK DIGIT

14.002-2-26 044200 Address: 11074 Depot St Town of: Freedom

School: Yorkshire/pioneer

NYS Tax & Finance School District Code:

41,000

100.00

210 - 1 Family Res Roll Sect. 1 **Parcel Dimensions:**

132.00 X 115.00

Account No.

Bank Code

Estimated State Aid:

CNTY 19,991,024

TOWN 101,000

PROPERTY TAXPAYER'S BILL OF RIGHTS

The Total Assessed Value of this property is:

The Uniform Percentage of Value used to establish assessments in your municipality was: The assessor estimates the Full Market Value of this property as of July 1, 2012 was:

41.000 If you feel your assessment is too high, you have the right to seek a reduction in the future. For further information, please talk to your assessor or go to www.cattco.org/real_property. Please note that the period for filing complaints

on the above assessment has passed.

For more information, call your assessor at 716/492-0961

Value Tax Purpose Full Value Estimate Value Exemption Exemption Tax Purpose Full Value Estimate

PROPERTY TAXES Taxing Purpose	Total Tax Levy	% Change From <u>Prior Year</u>	Taxable Assessed Value or Units	Rates per \$1000 or per Unit	Tax Amount	
County Tax - 2014	974,852	6.0	41,000.00	8.311893	340.79	
Medicaid	572,071	-1.1	41,000.00	4.877657	199.98	
Town Tax - 2014	470,669	0.5	41,000.00	4.008312	164.34	
Arcade Fire TOTAL	51,819	8.6	41,000.00	.610259	25.02	
If 65 or over, and this is your primary residence, you may be						
eligible for a Sr. Citizen exemption. You must apply by 3/1.						

Property description(s): 13 06 03

PENALTY SCHEDULE	Penalty/Interest	<u>Amount</u>	Total Due
Due By: 01/31/2014	0.00	730.13	730.13
02/28/2014	7.30	730.13	737.43
03/31/2014	14.60	730.13	744.73

TOTAL TAXES DUE

\$730.13

Apply For Third Party Notification By: 12/15/2014

CHECK BOX [] AND RETURN ENTIRE BILL FOR RECEIPT

Bill No. 000840 2014 TOWN & COUNTY TAXES 044200 RECEIVER'S STUB 14.002-2-26 Freedom Town of: Pay By: 01/31/2014 Bank Code 0.00 730.13 730.13 School: Yorkshire/pioneer 02/28/2014 7.30 730.13 737.43 Property Address: 11074 Depot St TOTAL TAXES DUE 03/31/2014 14.60 730.13 744.73 \$730.13

Moran Deborah M 11074 Depot St Freedom, NY 14065



* For Fiscal Year 01/01/2014 to 12/31/2014

* Warrant Date 12/11/2013

Bill No. Sequence No.

000841 747

Page No. 1 of 1

MAKE CHECKS PAYABLE TO:

Freedom Tax Collector 1188 Eagle Street POB 89 Sandusky, NY 14133

716-492-0961 ext 1

TO PAY IN PERSON

1188 Eagle St Mon 9:00AM-1PM

Wed 1-4PM (Jan only)

Thurs 1-4PM (Jan only) & 6-9PM

Fri 9:00AM-1PM Sat 9:00AM - Noon

Moran Michael 14 Regan St Delevan, NY 14042 SWIS S/B/L ADDRESS & LEGAL DESCRIPTION & CK DIGIT

5.004-1-2.2 044200

Address: Bixby Hill Rd (Off)

Town of: Freedom

School: Yorkshire/pioneer

NYS Tax & Finance School District Code:

322 - Rural vac>10 Roll Sect. 1

20.85

Parcel Acreage:

Account No. 1054

Bank Code

CNTY 19,991,024 **Estimated State Aid:** 22,600

100.00

22,600

TOWN 101,000

PROPERTY TAXPAYER'S BILL OF RIGHTS

The Total Assessed Value of this property is:

The Uniform Percentage of Value used to establish assessments in your municipality was:

The assessor estimates the Full Market Value of this property as of July 1, 2012 was:

If you feel your assessment is too high, you have the right to seek a reduction in the future. For further information, please talk to your assessor or go to www.cattco.org/real_property. Please note that the period for filing complaints

on the above assessment has passed.

For more information, call your assessor at 716/492-0961

Value Tax Purpose Full Value Estimate Value Exemption Exemption Tax Purpose Full Value Estimate

PROPERTY TAX	ES		% Change From	Taxable Assessed Value or Units	Rates per \$1000	
Taxing Purpose		Total Tax Levy	Prior Year		or per Unit	Tax Amount
County Tax - 2014		974,852	6.0	22,600.00	8.311893	187.85
Medicaid		572,071	-1.1	22,600.00	4.877657	110.24
Town Tax - 2014		470,669	0.5	22,600.00	4.008312	90.59
Arcade Fire	TOTAL	51,819	8.6	22,600.00	.610259	13.79
If 65 or over, and this is your primary residence, you may be						
eligible for a Sr. Citizen exemption. You must apply by 3/1.						

Property description(s): 32 06 04

PENALTY SCHEDULE	Penalty/Interest	<u>Amount</u>	Total Due	
Due By: 01/31/2014	0.00	402.47	402.47	T
02/28/2014	4.02	402.47	406.49	
03/31/2014	8.05	402.47	410.52	

FOTAL TAXES DUE

\$402,47

Apply For Third Party Notification By: 12/15/2014

CHECK BOX [] AND RETURN ENTIRE BILL FOR RECEIPT

Bill No. 000841 2014 TOWN & COUNTY TAXES 044200 5.004-1-2.2 RECEIVER'S STUB Freedom Town of: Pay By: 01/31/2014 **Bank Code** 0.00 402.47 402.47 School: Yorkshire/pioneer 02/28/2014 4.02 402.47 406.49 Property Address: Bixby Hill Rd (Off) TOTAL TAXES DUE 03/31/2014 8.05 402.47 410.52 \$402.47

Moran Michael 14 Regan St Delevan, NY 14042



* For Fiscal Year 01/01/2014 to 12/31/2014

* Warrant Date 12/11/2013

Bill No. Sequence No. Page No.

000842 748

1 of 1

MAKE CHECKS PAYABLE TO:

Freedom Tax Collector

Sandusky, NY 14133

1188 Eagle Street POB 89

TO PAY IN PERSON 1188 Eagle St Mon 9:00AM-1PM

Wed 1-4PM (Jan only)

Thurs 1-4PM (Jan only) & 6-9PM

Fri 9:00AM-1PM Sat 9:00AM - Noon

716-492-0961 ext 1

Morev Larry H.

10471 Delevan-Elton Road Delevan, NY 14042

SWIS S/B/L ADDRESS & LEGAL DESCRIPTION & CK DIGIT

22.002-1-33 044200

Address: 10471 Delevan-Elton Rd

Town of: Freedom

School: Yorkshire/pioneer

NYS Tax & Finance School District Code:

210 - 1 Family Res Roll Sect. 1

1.82

Parcel Acreage:

Account No.

Bank Code

CNTY 19,991,024 **Estimated State Aid:**

67,400

100.00

67,400

TOWN 101,000

PROPERTY TAXPAYER'S BILL OF RIGHTS

The Total Assessed Value of this property is:

The Uniform Percentage of Value used to establish assessments in your municipality was:

The assessor estimates the Full Market Value of this property as of July 1, 2012 was:

If you feel your assessment is too high, you have the right to seek a reduction in the future. For further information, please talk to your assessor or go to www.cattco.org/real_property. Please note that the period for filing complaints

on the above assessment has passed.

For more information, call your assessor at 716/492-0961

Value Tax Purpose Full Value Estimate Value Exemption Exemption Tax Purpose Full Value Estimate

PROPERTY TAXE Taxing Purpose	<u> 28</u>	Total Tax Levy	% Change From Prior Year	Taxable Assessed Value or Units	Rates per \$1000 or per Unit	Tax Amount
County Tax - 2014		974.852	6.0	67,400.00	8.311893	560.22
•		,		•		
Medicaid		572,071	-1.1	67,400.00	4.877657	328.75
Town Tax - 2014		470,669	0.5	67,400.00	4.008312	270.16
Delevan Fire	TOTAL	9,000	0.0	67,400.00	.386094	26.02
If 65 or over, and this is your primary residence, you may be						
eligible for a Sr. Citizen exemption. You must apply by 3/1.						

Property description(s): 26 06 04

PENALTY SCHEDULE	Penaity/Interest	<u>Amount</u>	Total Due
Due By: 01/31/2014	0.00	1,185.15	1,185.15
02/28/2014	11.85	1,185.15	1,197.00
03/31/2014	23.70	1,185.15	1,208.85

TOTAL TAXES DUE

23.70

\$1,185.15

000842

\$1,185.15

Apply For Third Party Notification By: 12/15/2014

1,208.85

CHECK BOX [] AND RETURN ENTIRE BILL FOR RECEIPT

Bill No. 2014 TOWN & COUNTY TAXES 044200 RECEIVER'S STUB 22.002-1-33 Freedom Town of: Pay By: 01/31/2014 **Bank Code** 0.00 1.185.15 1.185.15 School: Yorkshire/pioneer 02/28/2014 11.85 1,185.15 1,197.00 Property Address: 10471 Delevan-Elton Rd TOTAL TAXES DUE

03/31/2014

Morey Larry H. 10471 Delevan-Elton Road Delevan, NY 14042



1,185.15

* For Fiscal Year 01/01/2014 to 12/31/2014

* Warrant Date 12/11/2013

Bill No. Sequence No.

4.63

000843 749

Page No. 1 of 1

MAKE CHECKS PAYABLE TO:

Freedom Tax Collector 1188 Eagle Street POB 89

716-492-0961 ext 1

Sandusky, NY 14133

TO PAY IN PERSON

1188 Eagle St Mon 9:00AM-1PM

Wed 1-4PM (Jan only)

Thurs 1-4PM (Jan only) & 6-9PM

Fri 9:00AM-1PM Sat 9:00AM - Noon

Morgan Chris L Morgan Patricia 1785 Cheney Rd Freedom, NY 14065 SWIS S/B/L ADDRESS & LEGAL DESCRIPTION & CK DIGIT

13.002-1-18.2 044200

Address: 1785 Cheney Rd

Town of: Freedom

School: Yorkshire/pioneer

NYS Tax & Finance School District Code:

270 - Mfg housing Roll Sect. 1

31.300

100.00

31.300

Parcel Acreage: Account No.

Estimated State Aid:

Bank Code

CNTY 19,991,024

TOWN 101,000

PROPERTY TAXPAYER'S BILL OF RIGHTS

The Total Assessed Value of this property is:

The Uniform Percentage of Value used to establish assessments in your municipality was:

The assessor estimates the Full Market Value of this property as of July 1, 2012 was:

If you feel your assessment is too high, you have the right to seek a reduction in the future. For further information, please talk to your assessor or go to www.cattco.org/real_property. Please note that the period for filing complaints on the above assessment has passed.

Value Tax Purpose Full Value Estimate Value Exemption Exemption Tax Purpose Full Value Estimate

PROPERTY TAX	<u>ES</u>	m . 1 m . r	% Change From	Taxable Assessed Value or Units	Rates per \$1000	TD
Taxing Purpose		Total Tax Levy	Prior Year		or per Unit	Tax Amount
County Tax - 2014		974,852	6.0	31,300.00	8.311893	260.16
Medicaid		572,071	-1.1	31,300.00	4.877657	152.67
Town Tax - 2014		470,669	0.5	31,300.00	4.008312	125.46
Arcade Fire	TOTAL	51,819	8.6	31,300.00	.610259	19.10
If 65 or over, and this is your primary residence, you may be						
eligible for a Sr. Citizen exemption. You must apply by 3/1.						
For more information, call your assessor at 716/492-0961						

Property description(s): 14 06 04

PENALTY SCHEDULE	Penaity/Interest	<u>Amount</u>	Total Due
Due By: 01/31/2014	0.00	557.39	557.39
02/28/2014	5.57	557.39	562.96
03/31/2014	11.15	557.39	568.54

TOTAL TAXES DUE

\$557.39

Apply For Third Party Notification By: 12/15/2014

CHECK BOX [] AND RETURN ENTIRE BILL FOR RECEIPT

Bill No. 000843 2014 TOWN & COUNTY TAXES 044200 13.002-1-18.2 RECEIVER'S STUB Freedom Town of: Pay By: 01/31/2014 **Bank Code** 0.00 557.39 557.39 School: Yorkshire/pioneer 02/28/2014 5.57 557.39 562.96 Property Address: 1785 Cheney Rd TOTAL TAXES DUE 03/31/2014 11.15 557.39 568.54 \$557.39

Morgan Chris L Morgan Patricia 1785 Cheney Rd Freedom, NY 14065



* For Fiscal Year 01/01/2014 to 12/31/2014

* Warrant Date 12/11/2013

Bill No. Sequence No.

2.90

000844 750

Page No. 1 of 1

MAKE CHECKS PAYABLE TO:

Freedom Tax Collector 1188 Eagle Street POB 89 Sandusky, NY 14133

716-492-0961 ext 1

TO PAY IN PERSON

1188 Eagle St Mon 9:00AM-1PM

Wed 1-4PM (Jan only)

Thurs 1-4PM (Jan only) & 6-9PM

Fri 9:00AM-1PM Sat 9:00AM - Noon

Morgan Donald Morgan Dalinda 1402 Cross Rd Freedom, NY 14065 SWIS S/B/L ADDRESS & LEGAL DESCRIPTION & CK DIGIT

14.003-1-27.3 044200 Address: 1402 Cross Rd Town of: Freedom

Yorkshire/pioneer School:

NYS Tax & Finance School District Code:

40,900

100.00

40,900

270 - Mfg housing Roll Sect. 1

Parcel Acreage: Account No.

Bank Code

Estimated State Aid:

CNTY 19,991,024

TOWN 101,000

PROPERTY TAXPAYER'S BILL OF RIGHTS

The Total Assessed Value of this property is:

The Uniform Percentage of Value used to establish assessments in your municipality was:

The assessor estimates the Full Market Value of this property as of July 1, 2012 was:

If you feel your assessment is too high, you have the right to seek a reduction in the future. For further information, please talk to your assessor or go to www.cattco.org/real_property. Please note that the period for filing complaints

on the above assessment has passed.

For more information, call your assessor at 716/492-0961

Value Tax Purpose Full Value Estimate Value Exemption Exemption Tax Purpose Full Value Estimate

PROPERTY TAXES Taxing Purpose	<u>S</u>	Total Tax Levy	% Change From Prior Year	Taxable Assessed Value or Units	Rates per \$1000 or per Unit	Tax Amount
					<u> </u>	
County Tax - 2014		974,852	6.0	40,900.00	8.311893	339.96
Medicaid		572,071	-1.1	40,900.00	4.877657	199.50
Town Tax - 2014		470,669	0.5	40,900.00	4.008312	163.94
Famersville Fire	TOTAL	20,463	15.3	40,900.00	1.016363	41.57
If 65 or over, and this is your primary residence, you may be						
eligible for a Sr. Citizen exemption. You must apply by 3/1.						

Property description(s): 35 06 03

Penaity/Interest	<u>Amount</u>	<u> 1 otai Due</u>
0.00	744.97	744.97
7.45	744.97	752.42
14.90	744.97	759.87
	0.00 7.45	0.00 744.97 7.45 744.97

TOTAL TAXES DUE

\$744.97

Apply For Third Party Notification By: 12/15/2014

CHECK BOX [] AND RETURN ENTIRE BILL FOR RECEIPT

Bill No. 000844 2014 TOWN & COUNTY TAXES 044200 14.003-1-27.3 RECEIVER'S STUB Freedom Town of: Pay By: 01/31/2014 **Bank Code** 0.00 744.97 744.97 School: Yorkshire/pioneer 02/28/2014 7.45 744.97 752.42 Property Address: 1402 Cross Rd TOTAL TAXES DUE 03/31/2014 14.90 744.97 759.87 \$744.97

Morgan Donald Morgan Dalinda 1402 Cross Rd Freedom, NY 14065



* For Fiscal Year 01/01/2014 to 12/31/2014

* Warrant Date 12/11/2013

Bill No. Sequence No.

Page No.

MAKE CHECKS PAYABLE TO:

Freedom Tax Collector

Sandusky, NY 14133

716-492-0961 ext 1

1188 Eagle Street POB 89

TO PAY IN PERSON 1188 Eagle St Mon 9:00AM-1PM

Wed 1-4PM (Jan only)

Thurs 1-4PM (Jan only) & 6-9PM Fri 9:00AM-1PM

Sat 9:00AM - Noon

Morgan Donald T Bown Bobbie Sue 1774 Green Rd Freedom, NY 14065 SWIS S/B/L ADDRESS & LEGAL DESCRIPTION & CK DIGIT

5.004-1-26.1 044200 Address: 1774 Green Rd Town of: Freedom

School: Yorkshire/pioneer

NYS Tax & Finance School District Code:

87.500

100.00

87.500

240 - Rural res Roll Sect. 1

12.85

Parcel Acreage: Account No.

Bank Code

Estimated State Aid:

CNTY 19,991,024

TOWN 101,000

PROPERTY TAXPAYER'S BILL OF RIGHTS

The Total Assessed Value of this property is:

The Uniform Percentage of Value used to establish assessments in your municipality was: The assessor estimates the Full Market Value of this property as of July 1, 2012 was:

If you feel your assessment is too high, you have the right to seek a reduction in the future. For further information, please talk to your assessor or go to www.cattco.org/real_property. Please note that the period for filing complaints on the above assessment has passed.

For more information, call your assessor at 716/492-0961

Value Tax Purpose Full Value Estimate Value Exemption Exemption Tax Purpose Full Value Estimate

PROPERTY TAX Taxing Purpose	<u>ES</u>	Total Tax Levy	% Change From <u>Prior Year</u>	Taxable Assessed Value or Units	Rates per \$1000 or per Unit	Tax Amount
County Tax - 2014		974,852	6.0	87,500.00	8.311893	727.29
Medicaid		572,071	-1.1	87,500.00	4.877657	426.79
Town Tax - 2014		470,669	0.5	87,500.00	4.008312	350.73
Arcade Fire	TOTAL	51,819	8.6	87,500.00	.610259	53.40
If 65 or over, and th	nis is your prima	ry residence, you may be				
eligible for a Sr. Cit	tizen exemption.	You must apply by 3/1.				

Property description(s): 15 06 04

PENALTY SCHEDULE	renaity/interest	Amount	10tai Due
Due By: 01/31/2014	0.00	1,558.21	1,558.21
02/28/2014	15.58	1,558.21	1,573.79
03/31/2014	31.16	1,558.21	1,589.37

TOTAL TAXES DUE

\$1,558.21

Apply For Third Party Notification By: 12/15/2014

CHECK BOX [] AND RETURN ENTIRE BILL FOR RECEIPT

Bill No. 000845 2014 TOWN & COUNTY TAXES 044200 5.004-1-26.1 RECEIVER'S STUB Town of: Freedom Pay By: 01/31/2014 **Bank Code** 0.00 1.558.21 1,558.21 School: Yorkshire/pioneer 02/28/2014 15.58 1,558.21 1,573.79 Property Address: 1774 Green Rd TOTAL TAXES DUE 03/31/2014 31.16 1,558.21 1,589.37 \$1,558.21

Morgan Donald T Bown Bobbie Sue 1774 Green Rd Freedom, NY 14065



* For Fiscal Year 01/01/2014 to 12/31/2014

* Warrant Date 12/11/2013

Bill No. Sequence No.

000846

752

Page No. 1 of 1

MAKE CHECKS PAYABLE TO:

Freedom Tax Collector 1188 Eagle Street POB 89 Sandusky, NY 14133

716-492-0961 ext 1

TO PAY IN PERSON

1188 Eagle St Mon 9:00AM-1PM Wed 1-4PM (Jan only)

Thurs 1-4PM (Jan only) & 6-9PM

Fri 9:00AM-1PM Sat 9:00AM - Noon

Morgan Gary L 1409 Eagle St PO Box 145 Sandusky, NY 14133

SWIS S/B/L ADDRESS & LEGAL DESCRIPTION & CK DIGIT

14.005-2-28 044200 Address: 1409 Eagle St Town of: Freedom

School: Yorkshire/pioneer

NYS Tax & Finance School District Code:

63,900

100.00

63,900

210 - 1 Family Res Roll Sect. 1 **Parcel Dimensions:** 100.00 X 142.00

Account No.

Bank Code

Estimated State Aid:

CNTY 19,991,024

TOWN 101,000

PROPERTY TAXPAYER'S BILL OF RIGHTS

The Total Assessed Value of this property is:

The Uniform Percentage of Value used to establish assessments in your municipality was: The assessor estimates the Full Market Value of this property as of July 1, 2012 was:

If you feel your assessment is too high, you have the right to seek a reduction in the future. For further information, please talk to your assessor or go to www.cattco.org/real_property. Please note that the period for filing complaints

on the above assessment has passed.

eligible for a Sr. Citizen exemption. You must apply by 3/1. For more information, call your assessor at 716/492-0961

Value Tax Purpose Full Value Estimate Value Exemption Exemption Tax Purpose Full Value Estimate 9,585 COUNTY/TOWN Wvet C/t 9,585

PROPERTY TAX Taxing Purpose	<u>KES</u>	Total Tax Levy	% Change From <u>Prior Year</u>	Taxable Assessed Value or Units	Rates per \$1000 or per Unit	Tax Amount
County Tax - 2014		974,852	6.0	54,315.00	8.311893	451.46
Medicaid		572,071	-1.1	54,315.00	4.877657	264.93
Town Tax - 2014		470,669	0.5	54,315.00	4.008312	217.71
Arcade Fire	TOTAL	51,819	8.6	63,900.00	.610259	39.00
Light	TOTAL	2,500	0.0	63,900.00	.245637	15.70
If 65 or over, and t	his is your prima	ry residence, you may be				

Property description(s): 38 06 03

PENALTY SCHEDULE	Penalty/Interest	Amount	Total Due
Due By: 01/31/2014	0.00	988.80	988.80
02/28/2014	9.89	988.80	998.69
03/31/2014	19.78	988.80	1,008.58

TOTAL TAXES DUE

\$988.80

Apply For Third Party Notification By: 12/15/2014

CHECK BOX [] AND RETURN ENTIRE BILL FOR RECEIPT

Bill No. 000846 2014 TOWN & COUNTY TAXES 044200 RECEIVER'S STUB 14.005-2-28 Freedom Town of: Pay By: 01/31/2014 **Bank Code** 0.00 988.80 988.80 School: Yorkshire/pioneer 02/28/2014 9.89 988.80 998.69 Property Address: TOTAL TAXES DUE 1409 Eagle St 03/31/2014 19.78 988.80 1,008.58 \$988.80

Morgan Gary L 1409 Eagle Št PO Box 145 Sandusky, NY 14133



* For Fiscal Year 01/01/2014 to 12/31/2014

* Warrant Date 12/11/2013

Bill No. Sequence No.

000847

1 of 1

753

Page No.

MAKE CHECKS PAYABLE TO:

Freedom Tax Collector 1188 Eagle Street POB 89 Sandusky, NY 14133

716-492-0961 ext 1

TO PAY IN PERSON

1188 Eagle St Mon 9:00AM-1PM

Wed 1-4PM (Jan only)

Thurs 1-4PM (Jan only) & 6-9PM

Fri 9:00AM-1PM Sat 9:00AM - Noon

Morgan Helen M 11530 Mutton Hollow Rd Arcade, NY 14009

SWIS S/B/L ADDRESS & LEGAL DESCRIPTION & CK DIGIT

14.001-2-3 044200

Address: 11530 Mutton Hollow Rd

Town of: Freedom

School: Yorkshire/pioneer

NYS Tax & Finance School District Code:

210 - 1 Family Res Roll Sect. 1

Parcel Acreage: Account No.

1.60

Bank Code

Estimated State Aid:

CNTY 19,991,024

TOWN 101,000

PROPERTY TAXPAYER'S BILL OF RIGHTS

The Total Assessed Value of this property is:

117,600

The Uniform Percentage of Value used to establish assessments in your municipality was: 100.00 The assessor estimates the Full Market Value of this property as of July 1, 2012 was: 117,600

If you feel your assessment is too high, you have the right to seek a reduction in the future. For further information, please talk to your assessor or go to www.cattco.org/real_property. Please note that the period for filing complaints on the above assessment has passed.

For more information, call your assessor at 716/492-0961

Value Tax Purpose Full Value Estimate Value Exemption Exemption Tax Purpose Full Value Estimate

PROPERTY TAX Taxing Purpose	<u>ES</u>	Total Tax Levy	% Change From <u>Prior Year</u>	Taxable Assessed Value or Units	Rates per \$1000 or per Unit	Tax Amount
County Tax - 2014		974,852	6.0	117,600.00	8.311893	977.48
Medicaid		572,071	-1.1	117,600.00	4.877657	573.61
Town Tax - 2014		470,669	0.5	117,600.00	4.008312	471.38
Arcade Fire	TOTAL	51,819	8.6	117,600.00	.610259	71.77
If 65 or over, and th	is is your prima	ry residence, you may be				
eligible for a Sr. Cit	izen exemption.	You must apply by 3/1.				

Property description(s): 38 06 03

Penalty/Interest	<u>Amount</u>	Total Due
0.00	2,094.24	2,094.24
20.94	2,094.24	2,115.18
41.88	2,094.24	2,136.12
	0.00 20.94	0.00 2,094.24 20.94 2,094.24

TOTAL TAXES DUE

\$2,094.24

Apply For Third Party Notification By: 12/15/2014

CHECK BOX [] AND RETURN ENTIRE BILL FOR RECEIPT

Bill No. 2014 TOWN & COUNTY TAXES 000847 044200 RECEIVER'S STUB 14.001-2-3 Freedom Town of: Pay By: 01/31/2014 **Bank Code** 0.00 2,094,24 2,094,24 School: Yorkshire/pioneer 02/28/2014 20.94 2,094.24 2,115.18 Property Address: TOTAL TAXES DUE 11530 Mutton Hollow Rd 03/31/2014 41.88 2,094.24 2,136.12 \$2,094.24

Morgan Helen M 11530 Mutton Hollow Rd Arcade, NY 14009



* For Fiscal Year 01/01/2014 to 12/31/2014

* Warrant Date 12/11/2013

Bill No. Sequence No.

000848 754

Page No.

1 of 1

MAKE CHECKS PAYABLE TO:

Freedom Tax Collector 1188 Eagle Street POB 89 Sandusky, NY 14133

716-492-0961 ext 1

TO PAY IN PERSON

1188 Eagle St Mon 9:00AM-1PM

Wed 1-4PM (Jan only) Thurs 1-4PM (Jan only) & 6-9PM

Fri 9:00AM-1PM Sat 9:00AM - Noon

Morgan Howard Morgan Ruth PO Box 92 Sandusky, NY 14133

SWIS S/B/L ADDRESS & LEGAL DESCRIPTION & CK DIGIT

044200 14.001-2-1.3 Address: Jones Rd Town of: Freedom

School: Yorkshire/pioneer

NYS Tax & Finance School District Code:

322 - Rural vac>10 Roll Sect. 1 Parcel Acreage: 12.25

Account No.

Bank Code

CNTY 19,991,024 **Estimated State Aid:** 15,700

100.00

15,700

TOWN 101,000

PROPERTY TAXPAYER'S BILL OF RIGHTS

The Total Assessed Value of this property is:

The Uniform Percentage of Value used to establish assessments in your municipality was: The assessor estimates the Full Market Value of this property as of July 1, 2012 was:

If you feel your assessment is too high, you have the right to seek a reduction in the future. For further information, please talk to your assessor or go to www.cattco.org/real_property. Please note that the period for filing complaints

on the above assessment has passed.

Value Tax Purpose Full Value Estimate Value Exemption Exemption Tax Purpose Full Value Estimate Ag Distout 3,369 CO/TOWN/SCH 3,369

PROPERTY TAX Taxing Purpose	<u>ES</u>	Total Tax Levy	% Change From <u>Prior Year</u>	Taxable Assessed Value or Units	Rates per \$1000 or per Unit	Tax Amount
County Tax - 2014		974,852	6.0	12,331.00	8.311893	102.49
Medicaid		572,071	-1.1	12,331.00	4.877657	60.15
Town Tax - 2014		470,669	0.5	12,331.00	4.008312	49.43
Arcade Fire	TOTAL	51,819	8.6	15,700.00	.610259	9.58
If 65 or over, and this is your primary residence, you may be						
eligible for a Sr. Cit	izen exemption.	You must apply by 3/1.				

MAY BE SUBJECT TO PAYMENT UNDER AG DIST LAW UNTIL 2020

For more information, call your assessor at 716/492-0961

Property description(s): 38 06 03

PENALTY SCHEDULE	Penalty/Interest	Amount	Total Due	TOTAL TAVECDUE
Due By: 01/31/2014	0.00	221.65	221.65	TOTAL TAXES DUE
02/28/2014	2.22	221.65	223.87	
03/31/2014	4.43	221.65	226.08	

\$221.65

Apply For Third Party Notification By: 12/15/2014

CHECK BOX [] AND RETURN ENTIRE BILL FOR RECEIPT

Bill No. 000848 2014 TOWN & COUNTY TAXES 044200 14.001-2-1.3 RECEIVER'S STUB Town of: Freedom Pay By: 01/31/2014 **Bank Code** 0.00 221.65 221.65 School: Yorkshire/pioneer 02/28/2014 2.22 221.65 223.87 Property Address: TOTAL TAXES DUE Jones Rd 221.65 03/31/2014 4.43 226.08 \$221.65

Morgan Howard Morgan Ruth PO Box 92 Sandusky, NY 14133



* For Fiscal Year 01/01/2014 to 12/31/2014

* Warrant Date 12/11/2013

Bill No. Sequence No. Page No.

000849

755 1 of 1

MAKE CHECKS PAYABLE TO:

Freedom Tax Collector 1188 Eagle Street POB 89 Sandusky, NY 14133

716-492-0961 ext 1

TO PAY IN PERSON

1188 Eagle St Mon 9:00AM-1PM

Wed 1-4PM (Jan only)

Thurs 1-4PM (Jan only) & 6-9PM

Fri 9:00AM-1PM Sat 9:00AM - Noon

Morgan Howard Morgan Ruth PO Box 92 Sandusky, NY 14133

SWIS S/B/L ADDRESS & LEGAL DESCRIPTION & CK DIGIT

044200 14.001-2-4

Address: Mutton Hollow Rd

Town of: Freedom

Yorkshire/pioneer School:

NYS Tax & Finance School District Code:

31,200

100.00

31.200

322 - Rural vac>10 Roll Sect. 1

20.53

Parcel Acreage:

Account No.

Estimated State Aid:

Bank Code

CNTY 19,991,024

TOWN 101,000

PROPERTY TAXPAYER'S BILL OF RIGHTS

The Total Assessed Value of this property is:

The Uniform Percentage of Value used to establish assessments in your municipality was:

The assessor estimates the Full Market Value of this property as of July 1, 2012 was:

If you feel your assessment is too high, you have the right to seek a reduction in the future. For further information, please talk to your assessor or go to www.cattco.org/real_property. Please note that the period for filing complaints on the above assessment has passed.

Value Tax Purpose Full Value Estimate Value Tax Purpose Full Value Estimate Exemption Exemption 19,763 CO/TOWN/SCH Ag Dist 19,763

PROPERTY TAX Taxing Purpose	<u>ES</u>	Total Tax Levy	% Change From <u>Prior Year</u>	Taxable Assessed Value or Units	Rates per \$1000 or per Unit	Tax Amount
County Tax - 2014		974,852	6.0	11,437.00	8.311893	95.06
Medicaid		572,071	-1.1	11,437.00	4.877657	55.79
Town Tax - 2014		470,669	0.5	11,437.00	4.008312	45.84
Arcade Fire	TOTAL	51,819	8.6	31,200.00	.610259	19.04
If 65 or over, and the	nis is your prima	ry residence, you may be				
eligible for a Sr. Ci	tizen exemption.	You must apply by 3/1.				

MAY BE SUBJECT TO PAYMENT UNDER AG DIST LAW UNTIL 2017

For more information, call your assessor at 716/492-0961

Property description(s): 38 06 03

PENALTY SCHEDULE	renaity/interest	Amount	10tai Due	TOTAL
Due By: 01/31/2014	0.00	215.73	215.73	TOTAI
02/28/2014	2.16	215.73	217.89	
03/31/2014	4.31	215.73	220.04	

L TAXES DUE

\$215.73

Apply For Third Party Notification By: 12/15/2014

CHECK BOX [] AND RETURN ENTIRE BILL FOR RECEIPT

		201	14 TOWN & (COUNTY TAX	XES		Bill No.	000849
Town of:	Freedom		RECEIVER'S	S STUB			044200	14.001-2-4
School:	Yorkshire/pioneer	Pay By: (01/31/2014	0.00	215.73	215.73	Bank Code	
Property Address:	Mutton Hollow Rd	(02/28/2014	2.16	215.73	217.89	TOTAL T	AXES DUE
· I · · · J · · · · · · · · · · · · · ·	namon riono w rta	(03/31/2014	4.31	215.73	220.04		\$215.73

Morgan Howard Morgan Ruth PO Box 92 Sandusky, NY 14133



* For Fiscal Year 01/01/2014 to 12/31/2014

* Warrant Date 12/11/2013

Bill No. Sequence No.

000850 756

Page No.

1 of 1

MAKE CHECKS PAYABLE TO:

Freedom Tax Collector 1188 Eagle Street POB 89 Sandusky, NY 14133

716-492-0961 ext 1

TO PAY IN PERSON

1188 Eagle St Mon 9:00AM-1PM Wed 1-4PM (Jan only)

Thurs 1-4PM (Jan only) & 6-9PM

Fri 9:00AM-1PM Sat 9:00AM - Noon

Morgan Howard Morgan Ruth PO Box 92 Sandusky, NY 14133

SWIS S/B/L ADDRESS & LEGAL DESCRIPTION & CK DIGIT

14.001-2-18 044200 Address: 1325 Eagle St Town of: Freedom

School: Yorkshire/pioneer

NYS Tax & Finance School District Code:

149,800

100.00

149,800

112 - Dairy farm Roll Sect. 1

Parcel Acreage: 77.20

Account No.

Bank Code

Estimated State Aid:

CNTY 19,991,024

TOWN 101,000

PROPERTY TAXPAYER'S BILL OF RIGHTS

The Total Assessed Value of this property is:

The Uniform Percentage of Value used to establish assessments in your municipality was: The assessor estimates the Full Market Value of this property as of July 1, 2012 was:

If you feel your assessment is too high, you have the right to seek a reduction in the future. For further information, please talk to your assessor or go to www.cattco.org/real_property. Please note that the period for filing complaints on the above assessment has passed.

Value Tax Purpose Full Value Estimate Value Exemption Exemption Tax Purpose Full Value Estimate Ag Dist 10,079 CO/TOWN/SCH 10,079

PROPERTY TAXE <u>Taxing Purpose</u>	<u>S</u>	Total Tax Levy	% Change From <u>Prior Year</u>	Taxable Assessed Value or Units	Rates per \$1000 or per Unit	Tax Amount
County Tax - 2014		974,852	6.0	139,721.00	8.311893	1,161.35
Medicaid		572,071	-1.1	139,721.00	4.877657	681.51
Town Tax - 2014		470,669	0.5	139,721.00	4.008312	560.05
Arcade Fire	TOTAL	51,819	8.6	149,800.00	.610259	91.42
Light	TOTAL	2,500	0.0	149,800.00	.245637	36.80
If 65 or over, and this is your primary residence, you may be						

MAY BE SUBJECT TO PAYMENT UNDER AG DIST LAW UNTIL 2017

eligible for a Sr. Citizen exemption. You must apply by 3/1. For more information, call your assessor at 716/492-0961

Property description(s): 38 06 03

PENALTY SCHEDULE	Penalty/Interest	<u>Amount</u>	Total Due
Due By: 01/31/2014	0.00	2,531.13	2,531.13
02/28/2014	25.31	2,531.13	2,556.44
03/31/2014	50.62	2,531.13	2,581.75

TOTAL TAXES DUE

\$2,531.13

Apply For Third Party Notification By: 12/15/2014

1325 Eagle St

CHECK BOX [] AND RETURN ENTIRE BILL FOR RECEIPT

2014 TOWN & COUNTY TAXES RECEIVER'S STUB Freedom Town of: Pay By: 01/31/2014 School: Yorkshire/pioneer

02/28/2014

03/31/2014

0.00

25.31

50.62

2.531.13 2,531.13 2,531.13

2,531.13 2,556.44 2,581.75

Bill No. 000850 044200 14.001-2-18

Bank Code

TOTAL TAXES DUE

\$2,531.13

Morgan Howard Morgan Ruth PO Box 92 Sandusky, NY 14133

Property Address:



* For Fiscal Year 01/01/2014 to 12/31/2014

* Warrant Date 12/11/2013

Bill No. Sequence No.

000851 757

Page No.

1 of 1

MAKE CHECKS PAYABLE TO:

Freedom Tax Collector 1188 Eagle Street POB 89 Sandusky, NY 14133

716-492-0961 ext 1

TO PAY IN PERSON

1188 Eagle St Mon 9:00AM-1PM Wed 1-4PM (Jan only)

Thurs 1-4PM (Jan only) & 6-9PM

Fri 9:00AM-1PM Sat 9:00AM - Noon

Morgan Howard Morgan Ruth PO Box 92 Sandusky, NY 14133

SWIS S/B/L ADDRESS & LEGAL DESCRIPTION & CK DIGIT

14.002-1-15 044200 Address: 11053 Rte 98 Town of: Freedom

School: Yorkshire/pioneer

NYS Tax & Finance School District Code:

74,200

100.00

74,200

210 - 1 Family Res Roll Sect. 1 **Parcel Dimensions:** 140.00 X 425.00

Account No.

Bank Code

Estimated State Aid:

CNTY 19,991,024

TOWN 101,000

PROPERTY TAXPAYER'S BILL OF RIGHTS

The Total Assessed Value of this property is:

For more information, call your assessor at 716/492-0961

The Uniform Percentage of Value used to establish assessments in your municipality was: The assessor estimates the Full Market Value of this property as of July 1, 2012 was:

If you feel your assessment is too high, you have the right to seek a reduction in the future. For further information,

please talk to your assessor or go to www.cattco.org/real_property. Please note that the period for filing complaints on the above assessment has passed.

Value Tax Purpose Full Value Estimate Value Exemption Exemption Tax Purpose Full Value Estimate

PROPERTY TAXES <u>Taxing Purpose</u>		Total Tax Levy	% Change From <u>Prior Year</u>	Taxable Assessed Value or Units	Rates per \$1000 or per Unit	Tax Amount
County Tax - 2014		974,852	6.0	74,200.00	8.311893	616.74
Medicaid		572,071	-1.1	74,200.00	4.877657	361.92
Town Tax - 2014		470,669	0.5	74,200.00	4.008312	297.42
Arcade Fire	TOTAL	51,819	8.6	74,200.00	.610259	45.28
If 65 or over, and this	is your primar	y residence, you may be				
eligible for a Sr. Citize	n exemption.	You must apply by 3/1.				

Property description(s): 21 06 03

Penaity/Interest	<u>Amount</u>	<u> 1 otai Due</u>
0.00	1,321.36	1,321.36
13.21	1,321.36	1,334.57
26.43	1,321.36	1,347.79
	0.00 13.21	0.00 1,321.36 13.21 1,321.36

TOTAL TAXES DUE

\$1,321.36

Apply For Third Party Notification By: 12/15/2014

CHECK BOX [] AND RETURN ENTIRE BILL FOR RECEIPT

Bill No. 000851 2014 TOWN & COUNTY TAXES 044200 RECEIVER'S STUB 14.002-1-15 Town of: Freedom Pay By: 01/31/2014 **Bank Code** 0.00 1.321.36 1.321.36 School: Yorkshire/pioneer 02/28/2014 13.21 1,321.36 1,334.57 Property Address: 11053 Rte 98 TOTAL TAXES DUE 03/31/2014 26.43 1,321.36 1,347.79 \$1,321.36

Morgan Howard Morgan Ruth PO Box 92 Sandusky, NY 14133



* For Fiscal Year 01/01/2014 to 12/31/2014

* Warrant Date 12/11/2013

Bill No. Sequence No.

000852

Page No.

758 1 of 1

MAKE CHECKS PAYABLE TO:

Freedom Tax Collector 1188 Eagle Street POB 89 Sandusky, NY 14133

716-492-0961 ext 1

TO PAY IN PERSON

1188 Eagle St Mon 9:00AM-1PM Wed 1-4PM (Jan only)

Thurs 1-4PM (Jan only) & 6-9PM

Fri 9:00AM-1PM Sat 9:00AM - Noon

Morgan Howard PO Box 92 Sandusky, NY 14133

SWIS S/B/L ADDRESS & LEGAL DESCRIPTION & CK DIGIT

14.005-1-26 044200 Address: 11512 Rte 98 Town of: Freedom

Yorkshire/pioneer School:

NYS Tax & Finance School District Code:

73,000

100.00

73,000

210 - 1 Family Res Roll Sect. 1 **Parcel Dimensions:** 171.00 X 205.00

Account No.

Bank Code

Estimated State Aid:

CNTY 19,991,024

TOWN 101,000

PROPERTY TAXPAYER'S BILL OF RIGHTS

The Total Assessed Value of this property is:

The Uniform Percentage of Value used to establish assessments in your municipality was:

The assessor estimates the Full Market Value of this property as of July 1, 2012 was:

If you feel your assessment is too high, you have the right to seek a reduction in the future. For further information, please talk to your assessor or go to www.cattco.org/real_property. Please note that the period for filing complaints on the above assessment has passed.

For more information, call your assessor at 716/492-0961

Exemption	<u>Value</u>	Tax Purpose	Full Value Estimate	Exemption	Value	Tax Purpose	Full Value Estimate
------------------	--------------	-------------	---------------------	------------------	-------	-------------	---------------------

PROPERTY TA Taxing Purpose		Total Tax Levy	% Change From <u>Prior Year</u>	Taxable Assessed Value or Units	Rates per \$1000 or per Unit	Tax Amount
County Tax - 201	4	974,852	6.0	73,000.00	8.311893	606.77
Medicaid		572,071	-1.1	73,000.00	4.877657	356.07
Town Tax - 2014		470,669	0.5	73,000.00	4.008312	292.61
Arcade Fire	TOTAL	51,819	8.6	73,000.00	.610259	44.55
Light	TOTAL	2,500	0.0	73,000.00	.245637	17.93
If 65 or over, and	this is your prima	ry residence, you may be				
eligible for a Sr. C	itizen exemption	You must apply by 3/1.				

Property description(s): 38 06 03

PENALTY SCHEDULE	renaity/interest	Amount	Total Due
Due By: 01/31/2014	0.00	1,317.93	1,317.93
02/28/2014	13.18	1,317.93	1,331.11
03/31/2014	26.36	1,317.93	1,344.29

TOTAL TAXES DUE

\$1,317.93

Apply For Third Party Notification By: 12/15/2014

CHECK BOX [] AND RETURN ENTIRE BILL FOR RECEIPT

Bill No. 000852 2014 TOWN & COUNTY TAXES 044200 RECEIVER'S STUB 14.005-1-26 Town of: Freedom Pay By: 01/31/2014 **Bank Code** 0.00 1.317.93 1.317.93 School: Yorkshire/pioneer 02/28/2014 13.18 1,317.93 1,331.11 Property Address: 11512 Rte 98 TOTAL TAXES DUE 03/31/2014 26.36 1,317.93 1,344.29 \$1,317.93

Morgan Howard PO Box 92 Sandusky, NY 14133



* For Fiscal Year 01/01/2014 to 12/31/2014

* Warrant Date 12/11/2013

Bill No. Sequence No.

000853 759

Page No.

1 of 1

MAKE CHECKS PAYABLE TO:

Freedom Tax Collector 1188 Eagle Street POB 89 Sandusky, NY 14133

716-492-0961 ext 1

TO PAY IN PERSON

1188 Eagle St Mon 9:00AM-1PM

Wed 1-4PM (Jan only)

Thurs 1-4PM (Jan only) & 6-9PM

Fri 9:00AM-1PM Sat 9:00AM - Noon

Morgan Howard Morgan Ruth PO Box 92 Sandusky, NY 14133 SWIS S/B/L ADDRESS & LEGAL DESCRIPTION & CK DIGIT

044200 14.005-1-48 Address: 1332 Eagle St Town of: Freedom

School: Yorkshire/pioneer

NYS Tax & Finance School District Code:

210 - 1 Family Res Roll Sect. 1 2.60

61.600

100.00

61.600

Parcel Acreage: Account No.

Bank Code

CNTY 19,991,024 **Estimated State Aid:**

TOWN 101,000

PROPERTY TAXPAYER'S BILL OF RIGHTS

The Total Assessed Value of this property is:

The Uniform Percentage of Value used to establish assessments in your municipality was:

The assessor estimates the Full Market Value of this property as of July 1, 2012 was:

If you feel your assessment is too high, you have the right to seek a reduction in the future. For further information, please talk to your assessor or go to www.cattco.org/real_property. Please note that the period for filing complaints

on the above assessment has passed.

Value Tax Purpose Full Value Estimate Value Tax Purpose Exemption Exemption Full Value Estimate Aged C/t 18,480 COUNTY 18,480 Aged C/t 18.480 TOWN 18,480

PROPERTY TAX Taxing Purpose	<u>ES</u>	Total Tax Levy	% Change From <u>Prior Year</u>	Taxable Assessed Value or Units	Rates per \$1000 or per Unit	Tax Amount	
County Tax - 2014		974,852	6.0	43,120.00	8.311893	358.41	
Medicaid		572,071	-1.1	43,120.00	4.877657	210.32	
Town Tax - 2014		470,669	0.5	43,120.00	4.008312	172.84	
Arcade Fire	TOTAL	51,819	8.6	61,600.00	.610259	37.59	
Light	TOTAL	2,500	0.0	61,600.00	.245637	15.13	
If 65 or over, and this is your primary residence, you may be							

Property description(s): 38 06 03

eligible for a Sr. Citizen exemption. You must apply by 3/1. For more information, call your assessor at 716/492-0961

Penalty/Interest	<u>Amount</u>	Total Due
0.00	794.29	794.29
7.94	794.29	802.23
15.89	794.29	810.18
	0.00 7.94	7.94 794.29

TOTAL TAXES DUE

\$794.29

Apply For Third Party Notification By: 12/15/2014

Yorkshire/pioneer

1332 Eagle St

CHECK BOX [] AND RETURN ENTIRE BILL FOR RECEIPT

2014 TOWN & COUNTY TAXES RECEIVER'S STUB Freedom Town of:

Pay By: 01/31/2014 0.00 794.29 02/28/2014 7.94 794.29

794.29 03/31/2014 15.89 794.29

Bank Code 802.23 TOTAL TAXES DUE 810.18

Bill No.

044200

\$794.29

000853

14.005-1-48

Morgan Howard Morgan Ruth PO Box 92 Sandusky, NY 14133

School:

Property Address:



* For Fiscal Year 01/01/2014 to 12/31/2014

* Warrant Date 12/11/2013

Bill No. Sequence No.

000854 760

1 of 1

Page No.

MAKE CHECKS PAYABLE TO:

Freedom Tax Collector 1188 Eagle Street POB 89 Sandusky, NY 14133

716-492-0961 ext 1

TO PAY IN PERSON

1188 Eagle St Mon 9:00AM-1PM Wed 1-4PM (Jan only)

Thurs 1-4PM (Jan only) & 6-9PM

Fri 9:00AM-1PM

Sat 9:00AM - Noon

Morgan Howard Morgan Ruth PO Box 92

Sandusky, NY 14133

SWIS S/B/L ADDRESS & LEGAL DESCRIPTION & CK DIGIT

14.005-2-37 044200 Address: 1341 Eagle St Town of: Freedom

School: Yorkshire/pioneer

NYS Tax & Finance School District Code: 312 - Vac w/imprv Roll Sect. 1

30,900

100.00

30,900

Parcel Dimensions: 141.50 X 192.00

Account No.

Bank Code

Estimated State Aid:

CNTY 19,991,024

TOWN 101,000

PROPERTY TAXPAYER'S BILL OF RIGHTS

The Total Assessed Value of this property is:

The Uniform Percentage of Value used to establish assessments in your municipality was: The assessor estimates the Full Market Value of this property as of July 1, 2012 was:

If you feel your assessment is too high, you have the right to seek a reduction in the future. For further information, please talk to your assessor or go to www.cattco.org/real_property. Please note that the period for filing complaints on the above assessment has passed.

eligible for a Sr. Citizen exemption. You must apply by 3/1. For more information, call your assessor at 716/492-0961

Value Tax Purpose Full Value Estimate Value Exemption Exemption Tax Purpose Full Value Estimate

PROPERTY TAX Taxing Purpose	<u>KES</u>	Total Tax Levy	% Change From <u>Prior Year</u>	Taxable Assessed Value or Units	Rates per \$1000 or per Unit	Tax Amount
County Tax - 2014	1	974,852	6.0	30,900.00	8.311893	256.84
Medicaid		572,071	-1.1	30,900.00	4.877657	150.72
Town Tax - 2014		470,669	0.5	30,900.00	4.008312	123.86
Arcade Fire	TOTAL	51,819	8.6	30,900.00	.610259	18.86
Light	TOTAL	2,500	0.0	30,900.00	.245637	7.59
If 65 or over, and t	this is your prima	ry residence, you may be				

Property description(s): 38 06 03

Penalty/Interest	Amount	<u> 1 otai Due</u>
0.00	557.87	557.87
5.58	557.87	563.45
11.16	557.87	569.03
	0.00 5.58	0.00 557.87 5.58 557.87

TOTAL TAXES DUE

\$557.87

Apply For Third Party Notification By: 12/15/2014

CHECK BOX [] AND RETURN ENTIRE BILL FOR RECEIPT

Bill No. 2014 TOWN & COUNTY TAXES 000854 044200 14.005-2-37 RECEIVER'S STUB Freedom Town of: Pay By: 01/31/2014 **Bank Code** 0.00 557.87 557.87 School: Yorkshire/pioneer 02/28/2014 5.58 557.87 563.45 Property Address: TOTAL TAXES DUE 1341 Eagle St 03/31/2014 11.16 569.03 557.87 \$557.87

Morgan Howard Morgan Ruth PO Box 92 Sandusky, NY 14133



* For Fiscal Year 01/01/2014 to 12/31/2014

* Warrant Date 12/11/2013

Bill No. Sequence No.

1.75

000855

761

Page No. 1 of 1

MAKE CHECKS PAYABLE TO:

Freedom Tax Collector 1188 Eagle Street POB 89

716-492-0961 ext 1

Sandusky, NY 14133

TO PAY IN PERSON

1188 Eagle St Mon 9:00AM-1PM

Wed 1-4PM (Jan only)

Thurs 1-4PM (Jan only) & 6-9PM

Fri 9:00AM-1PM Sat 9:00AM - Noon

Morgan Howard T Morgan Ruth PO Box 92

Sandusky, NY 14133

SWIS S/B/L ADDRESS & LEGAL DESCRIPTION & CK DIGIT

14.001-2-8 044200 Address: 1152 Eagle St Town of: Freedom

School: Yorkshire/pioneer

NYS Tax & Finance School District Code:

92,800

100.00

92,800

210 - 1 Family Res Roll Sect. 1

Parcel Acreage: Account No.

Bank Code

Estimated State Aid:

CNTY 19,991,024

TOWN 101,000

PROPERTY TAXPAYER'S BILL OF RIGHTS

The Total Assessed Value of this property is:

The Uniform Percentage of Value used to establish assessments in your municipality was: The assessor estimates the Full Market Value of this property as of July 1, 2012 was:

If you feel your assessment is too high, you have the right to seek a reduction in the future. For further information, please talk to your assessor or go to www.cattco.org/real_property. Please note that the period for filing complaints on the above assessment has passed.

Exemption	<u>Value</u>	Tax Purpose	Full Value Estimate	Exemption	Value	Tax Purpose	Full Value Estimate
------------------	--------------	-------------	---------------------	------------------	-------	-------------	---------------------

PROPERTY TAX	<u>ES</u>	Total Tax Levy	% Change From Prior Year	Taxable Assessed Value or Units	Rates per \$1000 or per Unit	Tax Amount
Taxing Turpose		Total Tax Devy	THOI TCUI		or per cine	1 dx 11mount
County Tax - 2014		974,852	6.0	92,800.00	8.311893	771.34
Medicaid		572,071	-1.1	92,800.00	4.877657	452.65
Town Tax - 2014		470,669	0.5	92,800.00	4.008312	371.97
Arcade Fire	TOTAL	51,819	8.6	92,800.00	.610259	56.63
If 65 or over, and this is your primary residence, you may be						
eligible for a Sr. Cit	izen exemption.	You must apply by 3/1.				
For more information, call your assessor at 716/492-0961						

Property description(s): 38 06 03

PENALTY SCHEDULE	Penaity/Interest	Amount	<u> 1 otal Due</u>	TOT
Due By: 01/31/2014	0.00	1,652.59	1,652.59	TOT
02/28/2014	16.53	1,652.59	1,669.12	
03/31/2014	33.05	1,652.59	1,685.64	

TAL TAXES DUE

\$1,652.59

Apply For Third Party Notification By: 12/15/2014

CHECK BOX [] AND RETURN ENTIRE BILL FOR RECEIPT

Bill No. 000855 2014 TOWN & COUNTY TAXES 044200 RECEIVER'S STUB 14.001-2-8 Freedom Town of: Pay By: 01/31/2014 **Bank Code** 0.00 1.652.59 1.652.59 School: Yorkshire/pioneer 02/28/2014 16.53 1,652.59 1,669.12 Property Address: TOTAL TAXES DUE 1152 Eagle St 03/31/2014 1,652.59 1,685.64 33.05 \$1,652.59

Morgan Howard T Morgan Ruth PO Box 92 Sandusky, NY 14133



* For Fiscal Year 01/01/2014 to 12/31/2014

* Warrant Date 12/11/2013

Bill No. Sequence No.

000856

Page No.

762 1 of 1

MAKE CHECKS PAYABLE TO:

Freedom Tax Collector 1188 Eagle Street POB 89 Sandusky, NY 14133

716-492-0961 ext 1

TO PAY IN PERSON

1188 Eagle St Mon 9:00AM-1PM Wed 1-4PM (Jan only)

Thurs 1-4PM (Jan only) & 6-9PM

Fri 9:00AM-1PM Sat 9:00AM - Noon

Morgan James H Morgan Sharon C 1288 Eagle St Sandusky, NY 14133

SWIS S/B/L ADDRESS & LEGAL DESCRIPTION & CK DIGIT

14.005-1-53 044200 Address: 1288 Eagle St Town of: Freedom

School: Yorkshire/pioneer

NYS Tax & Finance School District Code:

210 - 1 Family Res Roll Sect. 1 Parcel Acreage: 1.00

Account No.

Bank Code

CNTY 19,991,024 **Estimated State Aid:**

72,200

100.00

72,200

TOWN 101,000

PROPERTY TAXPAYER'S BILL OF RIGHTS

The Total Assessed Value of this property is:

The Uniform Percentage of Value used to establish assessments in your municipality was: The assessor estimates the Full Market Value of this property as of July 1, 2012 was:

If you feel your assessment is too high, you have the right to seek a reduction in the future. For further information, please talk to your assessor or go to www.cattco.org/real_property. Please note that the period for filing complaints

on the above assessment has passed.

For more information, call your assessor at 716/492-0961

Exemption	Value	Tax Purpose	Full Value Estimate	Exemption	Value	Tax Purpose	Full Value Estimate
Exchiption	v aruc	Tux Turpose	I dii value Estillate	Excliption	v aruc	Tax Turpose	Tull value Estillate

PROPERTY TAX	ŒS.		% Change From	Taxable Assessed Value or Units	Rates per \$1000	
Taxing Purpose		Total Tax Levy	Prior Year	Tunusci ingessed value of Cinus	or per Unit	Tax Amount
County Tax - 2014		974,852	6.0	72,200.00	8.311893	600.12
Medicaid		572,071	-1.1	72,200.00	4.877657	352.17
Town Tax - 2014		470,669	0.5	72,200.00	4.008312	289.40
Arcade Fire	TOTAL	51,819	8.6	72,200.00	.610259	44.06
Light	TOTAL	2,500	0.0	72,200.00	.245637	17.73
If 65 or over, and this is your primary residence, you may be						
eligible for a Sr. C	itizen exemption.	You must apply by 3/1.				

Property description(s): 38 06 03

PENALTY SCHEDULE	Penaity/Interest	Amount	<u> 1 otal Due</u>
Due By: 01/31/2014	0.00	1,303.48	1,303.48
02/28/2014	13.03	1,303.48	1,316.51
03/31/2014	26.07	1,303.48	1,329.55

TOTAL TAXES DUE

\$1,303.48

Apply For Third Party Notification By: 12/15/2014

CHECK BOX [] AND RETURN ENTIRE BILL FOR RECEIPT

Bill No. 000856 2014 TOWN & COUNTY TAXES 044200 RECEIVER'S STUB 14.005-1-53 Town of: Freedom Pay By: 01/31/2014 **Bank Code** 0.00 1.303.48 1,303,48 School: Yorkshire/pioneer 02/28/2014 13.03 1,303.48 1,316.51 Property Address: TOTAL TAXES DUE 1288 Eagle St 03/31/2014 26.07 1,303.48 1,329.55 \$1,303.48

Morgan James H Morgan Sharon C 1288 Eagle St Sandusky, NY 14133



* For Fiscal Year 01/01/2014 to 12/31/2014

* Warrant Date 12/11/2013

Bill No. Sequence No.

000857

763

Page No. 1 of 1

MAKE CHECKS PAYABLE TO:

Freedom Tax Collector 1188 Eagle Street POB 89 Sandusky, NY 14133

716-492-0961 ext 1

TO PAY IN PERSON

1188 Eagle St Mon 9:00AM-1PM Wed 1-4PM (Jan only)

Thurs 1-4PM (Jan only) & 6-9PM

Fri 9:00AM-1PM Sat 9:00AM - Noon

Morgan James H Morgan Sharon 1288 Eagle St PO Box 174 Sandusky, NY 14133

SWIS S/B/L ADDRESS & LEGAL DESCRIPTION & CK DIGIT

044200 14.005-2-36 Address: 1351 Eagle St Town of: Freedom

School: Yorkshire/pioneer

NYS Tax & Finance School District Code:

210 - 1 Family Res Roll Sect. 1 Parcel Acreage: 4.30

85,000

85,000

Account No.

Bank Code

Estimated State Aid:

CNTY 19,991,024

TOWN 101,000

PROPERTY TAXPAYER'S BILL OF RIGHTS

The Total Assessed Value of this property is:

The Uniform Percentage of Value used to establish assessments in your municipality was: 100.00 The assessor estimates the Full Market Value of this property as of July 1, 2012 was:

If you feel your assessment is too high, you have the right to seek a reduction in the future. For further information, please talk to your assessor or go to www.cattco.org/real_property. Please note that the period for filing complaints

on the above assessment has passed. Value Tax Purnose Exemption

For more information, call your assessor at 716/492-0961

on the above t							
Exemption	<u>Value</u>	Tax Purpose	Full Value Estimate	<u>Exemption</u>	<u>Value</u>	Tax Purpose	Full Value Estimate

PROPERTY TA Taxing Purpose		Total Tax Levy	% Change From <u>Prior Year</u>	Taxable Assessed Value or Units	Rates per \$1000 or per Unit	Tax Amount
County Tax - 201	4	974,852	6.0	85,000.00	8.311893	706.51
Medicaid		572,071	-1.1	85,000.00	4.877657	414.60
Town Tax - 2014		470,669	0.5	85,000.00	4.008312	340.71
Arcade Fire	TOTAL	51,819	8.6	85,000.00	.610259	51.87
Light	TOTAL	2,500	0.0	85,000.00	.245637	20.88
If 65 or over, and this is your primary residence, you may be						
eligible for a Sr. C	Citizen exemption	You must apply by 3/1.				

Property description(s): 38 06 03

PENALTY SCHEDULE	renaity/interest	Amount	1 otai Due		
Due By: 01/31/2014	0.00	1,534.57	1,534.57		
02/28/2014	15.35	1,534.57	1,549.92		
03/31/2014	30.69	1,534.57	1,565.26		

TOTAL TAXES DUE

\$1,534.57

Apply For Third Party Notification By: 12/15/2014

CHECK BOX [] AND RETURN ENTIRE BILL FOR RECEIPT

Bill No. 2014 TOWN & COUNTY TAXES 000857 044200 RECEIVER'S STUB 14.005-2-36 Freedom Town of: Pay By: 01/31/2014 **Bank Code** 0.00 1.534.57 1,534.57 School: Yorkshire/pioneer 02/28/2014 15.35 1,534.57 1,549.92 TOTAL TAXES DUE Property Address: 1351 Eagle St 03/31/2014 30.69 1,534.57 1,565.26 \$1,534.57

Morgan James H Morgan Sharon 1288 Eagle St PO Box 174 Sandusky, NY 14133



* For Fiscal Year 01/01/2014 to 12/31/2014

* Warrant Date 12/11/2013

Bill No. Sequence No.

000858

Page No. 1 of 1

764

MAKE CHECKS PAYABLE TO:

Freedom Tax Collector 1188 Eagle Street POB 89 Sandusky, NY 14133

716-492-0961 ext 1

TO PAY IN PERSON

1188 Eagle St Mon 9:00AM-1PM

Wed 1-4PM (Jan only)

Thurs 1-4PM (Jan only) & 6-9PM

Fri 9:00AM-1PM Sat 9:00AM - Noon

Morgan Lyle P Morgan Donnis I 11542 Mutton Hollow Rd

Arcade, NY 14009

SWIS S/B/L ADDRESS & LEGAL DESCRIPTION & CK DIGIT

14.001-2-2 044200

Address: 11542 Mutton Hollow Rd

Town of: Freedom

School: Yorkshire/pioneer

NYS Tax & Finance School District Code:

121,200

210 - 1 Family Res Roll Sect. 1 **Parcel Dimensions:** 184.00 X 215.00

Account No.

Bank Code

Estimated State Aid:

CNTY 19,991,024

TOWN 101,000

PROPERTY TAXPAYER'S BILL OF RIGHTS

The Total Assessed Value of this property is:

The Uniform Percentage of Value used to establish assessments in your municipality was: 100.00 The assessor estimates the Full Market Value of this property as of July 1, 2012 was: 121,200

If you feel your assessment is too high, you have the right to seek a reduction in the future. For further information, please talk to your assessor or go to www.cattco.org/real_property. Please note that the period for filing complaints

on the above assessment has passed.

For more information, call your assessor at 716/492-0961

Value Tax Purpose Full Value Estimate Value Exemption Exemption Tax Purpose Full Value Estimate

PROPERTY TAXES Taxing Purpose	Total Tax Levy	% Change From <u>Prior Year</u>	Taxable Assessed Value or Units	Rates per \$1000 or per Unit	Tax Amount	
County Tax - 2014	974,852	6.0	121,200.00	8.311893	1,007.40	
Medicaid	572,071	-1.1	121,200.00	4.877657	591.17	
Town Tax - 2014	470,669	0.5	121,200.00	4.008312	485.81	
Arcade Fire TOTAL	51,819	8.6	121,200.00	.610259	73.96	
If 65 or over, and this is your primary residence, you may be						
eligible for a Sr. Citizen exemption	n. You must apply by 3/1.					

Property description(s): 38 06 03

Penalty/Interest	Amount	<u> 1 otal Due</u>
0.00	2,158.34	2,158.34
21.58	2,158.34	2,179.92
43.17	2,158.34	2,201.51
	0.00 21.58	0.00 2,158.34 21.58 2,158.34

TOTAL TAXES DUE

\$2,158.34

Apply For Third Party Notification By: 12/15/2014

CHECK BOX [] AND RETURN ENTIRE BILL FOR RECEIPT

Bill No. 2014 TOWN & COUNTY TAXES 000858 044200 RECEIVER'S STUB 14.001-2-2 Town of: Freedom Pay By: 01/31/2014 **Bank Code** 0.00 2.158.34 2.158.34 School: Yorkshire/pioneer 02/28/2014 21.58 2,158.34 2,179.92 Property Address: 11542 Mutton Hollow Rd TOTAL TAXES DUE 03/31/2014 2,158.34 2,201.51 43.17 \$2,158.34

Morgan Lyle P Morgan Donnis I 11542 Mutton Hollow Rd Arcade, NY 14009



* For Fiscal Year 01/01/2014 to 12/31/2014

* Warrant Date 12/11/2013

Bill No. Sequence No.

000859

Page No.

765 1 of 1

MAKE CHECKS PAYABLE TO:

Freedom Tax Collector 1188 Eagle Street POB 89 Sandusky, NY 14133

716-492-0961 ext 1

TO PAY IN PERSON

1188 Eagle St Mon 9:00AM-1PM Wed 1-4PM (Jan only)

Thurs 1-4PM (Jan only) & 6-9PM

Fri 9:00AM-1PM Sat 9:00AM - Noon

Morgan Mark L Morgan Dawn M 11041 Witt Rd Freedom, NY 14065

SWIS S/B/L ADDRESS & LEGAL DESCRIPTION & CK DIGIT

14.002-2-20.2 044200 Address: 11041 Witt Rd Town of: Freedom

Yorkshire/pioneer School:

NYS Tax & Finance School District Code:

93,100

100.00

210 - 1 Family Res Roll Sect. 1

1.88

Parcel Acreage: Account No.

Bank Code

Estimated State Aid:

CNTY 19,991,024

TOWN 101,000

PROPERTY TAXPAYER'S BILL OF RIGHTS

The Total Assessed Value of this property is:

The Uniform Percentage of Value used to establish assessments in your municipality was: The assessor estimates the Full Market Value of this property as of July 1, 2012 was:

93,100 If you feel your assessment is too high, you have the right to seek a reduction in the future. For further information, please talk to your assessor or go to www.cattco.org/real_property. Please note that the period for filing complaints

on the above assessment has passed.

For more information, call your assessor at 716/492-0961

Value Tax Purpose Full Value Estimate Value Exemption Exemption Tax Purpose Full Value Estimate

PROPERTY TAXE Taxing Purpose	<u>S</u>	Total Tax Levy	% Change From <u>Prior Year</u>	Taxable Assessed Value or Units	Rates per \$1000 or per Unit	Tax Amount		
County Tax - 2014		974,852	6.0	93,100.00	8.311893	773.84		
Medicaid		572,071	-1.1	93,100.00	4.877657	454.11		
Town Tax - 2014		470,669	0.5	93,100.00	4.008312	373.17		
School Relevy						964.12		
Arcade Fire	TOTAL	51,819	8.6	93,100.00	.610259	56.82		
If 65 or over, and this	If 65 or over, and this is your primary residence, you may be							
eligible for a Sr. Citiz	eligible for a Sr. Citizen exemption. You must apply by 3/1.							

Property description(s): 13 06 03

Penaity/Interest	Amount	<u> 1 otai Due</u>
0.00	2,622.06	2,622.06
26.22	2,622.06	2,648.28
52.44	2,622.06	2,674.50
	0.00 26.22	0.00 2,622.06 26.22 2,622.06

TOTAL TAXES DUE

\$2,622.06

000859

Apply For Third Party Notification By: 12/15/2014

11041 Witt Rd

CHECK BOX [] AND RETURN ENTIRE BILL FOR RECEIPT

2014 TOWN & COUNTY TAXES RECEIVER'S STUB Town of: Freedom School: Yorkshire/pioneer

Pay By: 01/31/2014 0.00 2,622.06 2,622.06 02/28/2014 26.22 2,622.06 2,648.28 03/31/2014 52.44 2,622.06 2,674.50

TOTAL TAXES DUE \$2,622.06

044200 14.002-2-20.2

Bill No.

Bank Code

Morgan Mark L Morgan Dawn M 11041 Witt Rd Freedom, NY 14065

Property Address:



* For Fiscal Year 01/01/2014 to 12/31/2014

* Warrant Date 12/11/2013

Bill No. Sequence No.

000861 766

Page No.

1 of 1

MAKE CHECKS PAYABLE TO:

Freedom Tax Collector 1188 Eagle Street POB 89

716-492-0961 ext 1

Sandusky, NY 14133

TO PAY IN PERSON

1188 Eagle St Mon 9:00AM-1PM

Wed 1-4PM (Jan only)

Thurs 1-4PM (Jan only) & 6-9PM

Fri 9:00AM-1PM Sat 9:00AM - Noon

Morgan Richard T Morgan Beatrice 14023 Sandbank Rd Freedom, NY 14065 SWIS S/B/L ADDRESS & LEGAL DESCRIPTION & CK DIGIT

044200 23.001-1-4.9 Address: Sandbank Rd Town of: Freedom

Yorkshire/pioneer School:

NYS Tax & Finance School District Code:

312 - Vac w/imprv Roll Sect. 1 Parcel Acreage: 5.45

8,400

8,400

100.00

Account No.

Bank Code

Estimated State Aid:

CNTY 19,991,024

TOWN 101,000

PROPERTY TAXPAYER'S BILL OF RIGHTS

The Total Assessed Value of this property is:

The Uniform Percentage of Value used to establish assessments in your municipality was:

The assessor estimates the Full Market Value of this property as of July 1, 2012 was:

If you feel your assessment is too high, you have the right to seek a reduction in the future. For further information, please talk to your assessor or go to www.cattco.org/real_property. Please note that the period for filing complaints

on the above assessment has passed.

For more information, call your assessor at 716/492-0961

Value Tax Purpose Full Value Estimate Value Exemption Exemption Tax Purpose Full Value Estimate

PROPERTY TAXE	<u>S</u>		% Change From	Taxable Assessed Value or Units	Rates per \$1000			
Taxing Purpose		Total Tax Levy	Prior Year		or per Unit	Tax Amount		
County Tax - 2014		974,852	6.0	8,400.00	8.311893	69.82		
Medicaid		572,071	-1.1	8,400.00	4.877657	40.97		
Town Tax - 2014		470,669	0.5	8,400.00	4.008312	33.67		
Famersville Fire	TOTAL	20,463	15.3	8,400.00	1.016363	8.54		
If 65 or over, and this	If 65 or over, and this is your primary residence, you may be							
eligible for a Sr. Citiz	eligible for a Sr. Citizen exemption. You must apply by 3/1.							

Property description(s): 34 06 03

Penalty/Interest	<u>Amount</u>	Total Due
0.00	153.00	153.00
1.53	153.00	154.53
3.06	153.00	156.06
	0.00 1.53	0.00 153.00 1.53 153.00

TOTAL TAXES DUE

\$153.00

Apply For Third Party Notification By: 12/15/2014

CHECK BOX [] AND RETURN ENTIRE BILL FOR RECEIPT

Bill No. 000861 2014 TOWN & COUNTY TAXES 044200 23.001-1-4.9 RECEIVER'S STUB Town of: Freedom Pay By: 01/31/2014 Bank Code 0.00 153.00 153.00 School: Yorkshire/pioneer 02/28/2014 1.53 153.00 154.53 Property Address: Sandbank Rd TOTAL TAXES DUE 03/31/2014 3.06 153.00 156.06 \$153.00

Morgan Richard T Morgan Beatrice 14023 Sandbank Rd Freedom, NY 14065



* For Fiscal Year 01/01/2014 to 12/31/2014

* Warrant Date 12/11/2013

Bill No. Sequence No.

1.00

000862 767

Page No. 1 of 1

MAKE CHECKS PAYABLE TO:

Freedom Tax Collector 1188 Eagle Street POB 89 Sandusky, NY 14133

716-492-0961 ext 1

TO PAY IN PERSON

1188 Eagle St Mon 9:00AM-1PM

Wed 1-4PM (Jan only)

Thurs 1-4PM (Jan only) & 6-9PM

Fri 9:00AM-1PM Sat 9:00AM - Noon

Morgan Richard T Jr 10441 Sandbank Rd Freedom, NY 14065

SWIS S/B/L ADDRESS & LEGAL DESCRIPTION & CK DIGIT

23.001-1-4.10 044200

Address: 10441 Sandbank Rd

Town of: Freedom

School: Yorkshire/pioneer

NYS Tax & Finance School District Code:

210 - 1 Family Res Roll Sect. 1

Parcel Acreage: Account No.

Bank Code

CNTY 19,991,024 **Estimated State Aid:**

82,500

100.00

82,500

TOWN 101,000

PROPERTY TAXPAYER'S BILL OF RIGHTS

The Total Assessed Value of this property is:

The Uniform Percentage of Value used to establish assessments in your municipality was:

The assessor estimates the Full Market Value of this property as of July 1, 2012 was:

If you feel your assessment is too high, you have the right to seek a reduction in the future. For further information, please talk to your assessor or go to www.cattco.org/real_property. Please note that the period for filing complaints on the above assessment has passed.

Exemption	Value	Tax Purpose	Full Value Estimate	Exemption	Value	Tax Purpose	Full Value Estimate
Exchiption	v aruc	Tux Turpose	I dii value Estillate	Excliption	v aruc	Tax Turpose	Tull value Estillate

PROPERTY TAXES Taxing Purpose	Total Tax Levy	% Change From Prior Year	Taxable Assessed Value or Units	Rates per \$1000 or per Unit	Tax Amount	
				<u> </u>		
County Tax - 2014	974,852	6.0	82,500.00	8.311893	685.73	
Medicaid	572,071	-1.1	82,500.00	4.877657	402.41	
Town Tax - 2014	470,669	0.5	82,500.00	4.008312	330.69	
Famersville Fire TOTA	L 20,463	15.3	82,500.00	1.016363	83.85	
If 65 or over, and this is your primary residence, you may be						
eligible for a Sr. Citizen exemption. You must apply by 3/1.						
For more information, call your assessor at 716/492-0961						

Property description(s): 34 06 03

Penalty/Interest	<u>Amount</u>	Total Due
0.00	1,502.68	1,502.68
15.03	1,502.68	1,517.71
30.05	1,502.68	1,532.73
	0.00 15.03	0.00 1,502.68 15.03 1,502.68

TOTAL TAXES DUE

\$1,502.68

Apply For Third Party Notification By: 12/15/2014

Freedom

Yorkshire/pioneer

10441 Sandbank Rd

CHECK BOX [] AND RETURN ENTIRE BILL FOR RECEIPT

2014 TOWN & COUNTY TAXES RECEIVER'S STUB

Pay By: 01/31/2014 0.00 1.502.68 1,502.68 02/28/2014 15.03 1,502.68 1,517.71 03/31/2014 30.05 1,502.68 1,532.73

TOTAL TAXES DUE

044200 23.001-1-4.10

Bill No.

Bank Code

\$1,502.68

000862

Morgan Richard T Jr 10441 Sandbank Rd Freedom, NY 14065

Town of:

School:

Property Address:



* For Fiscal Year 01/01/2014 to 12/31/2014

* Warrant Date 12/11/2013

Bill No. Sequence No.

000864 768

Page No.

1 of 1

MAKE CHECKS PAYABLE TO:

Freedom Tax Collector 1188 Eagle Street POB 89 Sandusky, NY 14133

716-492-0961 ext 1

TO PAY IN PERSON

1188 Eagle St Mon 9:00AM-1PM Wed 1-4PM (Jan only)

Thurs 1-4PM (Jan only) & 6-9PM

Fri 9:00AM-1PM Sat 9:00AM - Noon

Morgan Roy Morgan Donna PO Box 94 Freedom, NY 14065

SWIS S/B/L ADDRESS & LEGAL DESCRIPTION & CK DIGIT

14.004-1-16.3 044200

Address: Baird Rd Town of: Freedom

Yorkshire/pioneer School:

NYS Tax & Finance School District Code:

314 - Rural vac<10 Roll Sect. 1

7.70

Parcel Acreage:

Account No.

Bank Code

CNTY 19,991,024 **Estimated State Aid:**

18.500

100.00

18.500

TOWN 101,000

PROPERTY TAXPAYER'S BILL OF RIGHTS

The Total Assessed Value of this property is:

For more information, call your assessor at 716/492-0961

The Uniform Percentage of Value used to establish assessments in your municipality was:

The assessor estimates the Full Market Value of this property as of July 1, 2012 was:

If you feel your assessment is too high, you have the right to seek a reduction in the future. For further information, please talk to your assessor or go to www.cattco.org/real_property. Please note that the period for filing complaints on the above assessment has passed.

Value Tax Purpose Full Value Estimate Value Exemption Exemption Tax Purpose Full Value Estimate

PROPERTY TAX Taxing Purpose	ŒS	Total Tax Levy	% Change From <u>Prior Year</u>	Taxable Assessed Value or Units	Rates per \$1000 or per Unit	Tax Amount
County Tax - 2014	•	974,852	6.0	18,500.00	8.311893	153.77
Medicaid		572,071	-1.1	18,500.00	4.877657	90.24
Town Tax - 2014		470,669	0.5	18,500.00	4.008312	74.15
Arcade Fire	TOTAL	51,819	8.6	18,500.00	.610259	11.29
If 65 or over, and the	his is your prima	ry residence, you may be				
eligible for a Sr. Ci	itizen exemption	You must apply by 3/1.				

Property description(s): 4 6 3

PENALTY SCHEDULE	Penalty/Interest	Amount	Total Due	TOTAL T
Due By: 01/31/2014	0.00	329.45	329.45	TOTAL T
02/28/2014	3.29	329.45	332.74	
03/31/2014	6.59	329.45	336.04	

TAXES DUE \$329.45

Apply For Third Party Notification By: 12/15/2014

CHECK BOX [] AND RETURN ENTIRE BILL FOR RECEIPT

Bill No. 000864 2014 TOWN & COUNTY TAXES 044200 14.004-1-16.3 RECEIVER'S STUB Town of: Freedom Pay By: 01/31/2014 **Bank Code** 0.00 329.45 329.45 School: Yorkshire/pioneer 02/28/2014 3.29 329.45 332.74 Property Address: Baird Rd TOTAL TAXES DUE 03/31/2014 6.59 329.45 336.04 \$329.45

Morgan Roy Morgan Donna PO Box 94 Freedom, NY 14065



* For Fiscal Year 01/01/2014 to 12/31/2014

* Warrant Date 12/11/2013

Bill No. Sequence No.

15.00

000865 769

Page No.

769 1 of 1

MAKE CHECKS PAYABLE TO:

Freedom Tax Collector 1188 Eagle Street POB 89 Sandusky, NY 14133

716-492-0961 ext 1

TO PAY IN PERSON

1188 Eagle St Mon 9:00AM-1PM

Wed 1-4PM (Jan only)

Thurs 1-4PM (Jan only) & 6-9PM

Fri 9:00AM-1PM Sat 9:00AM - Noon

Morgan Roy A Morgan Donna L PO Box 94 Freedom, NY 14065

SWIS S/B/L ADDRESS & LEGAL DESCRIPTION & CK DIGIT

044200 14.004-1-15.3

Address: 10797 Tower Rd

Town of: Freedom

School: Yorkshire/pioneer

NYS Tax & Finance School District Code:

18,000

100.00

322 - Rural vac>10 **Roll Sect.** 1

Parcel Acreage:

Account No. 1452

Bank Code

Estimated State Aid:

CNTY 19,991,024

TOWN 101,000

PROPERTY TAXPAYER'S BILL OF RIGHTS

The Total Assessed Value of this property is:

The **Uniform Percentage of Value** used to establish assessments in your municipality was: The assessor estimates the **Full Market Value** of this property **as of July 1, 2012 was:**

The assessor estimates the **Full Market Value** of this property **as of July 1, 2012 was:** 18,000

If you feel your assessment is too high, you have the right to seek a reduction in the future. For further information, please talk to your assessor or go to www.cattco.org/real_property. Please note that the period for filing complaints

on the above assessment has passed.

<u>Exemption</u> <u>Value Tax Purpose</u> <u>Full Value Estimate</u> <u>Exemption</u> <u>Value Tax Purpose</u> <u>Full Value Estimate</u>

PROPERTY TAX Taxing Purpose	<u>XES</u>	Total Tax Levy	% Change From <u>Prior Year</u>	Taxable Assessed Value or Units	Rates per \$1000 or per Unit	Tax Amount
County Tax - 2014	1	974.852	6.0	18,000.00	8.311893	149.61
Medicaid		572,071	-1.1	18,000.00	4.877657	87.80
Town Tax - 2014		470,669	0.5	18,000.00	4.008312	72.15
Arcade Fire	TOTAL	51,819	8.6	18,000.00	.610259	10.98
If 65 or over, and this is your primary residence, you may be						
eligible for a Sr. Citizen exemption. You must apply by 3/1.						
For more information, call your assessor at 716/492-0961						

PENALTY SCHEDULE	Penalty/Interest	Amount	Total Due	TOTAL TAXES DUE	\$320.54
Due By: 01/31/2014	0.00	320.54	320.54	IUIAL IAXES DUE	\$320.54
02/28/2014	3.21	320.54	323.75		
03/31/2014	6.41	320.54	326.95		

Apply For Third Party Notification By: 12/15/2014

Taxes paid by_____CA_CH

CHECK BOX [] AND RETURN ENTIRE BILL FOR RECEIPT

Bill No. 000865 2014 TOWN & COUNTY TAXES 044200 14.004-1-15.3 RECEIVER'S STUB Town of: Freedom Pay By: 01/31/2014 **Bank Code** 0.00 320.54 320.54 School: Yorkshire/pioneer 02/28/2014 3.21 320.54 323.75 Property Address: 10797 Tower Rd TOTAL TAXES DUE 03/31/2014 6.41 320.54 326.95 \$320.54

Morgan Roy A Morgan Donna L PO Box 94 Freedom, NY 14065



* For Fiscal Year 01/01/2014 to 12/31/2014

* Warrant Date 12/11/2013

Bill No. Sequence No.

000866 770

Page No.

1 of 1

MAKE CHECKS PAYABLE TO:

Freedom Tax Collector 1188 Eagle Street POB 89 Sandusky, NY 14133

716-492-0961 ext 1

TO PAY IN PERSON

1188 Eagle St Mon 9:00AM-1PM Wed 1-4PM (Jan only)

Thurs 1-4PM (Jan only) & 6-9PM

Fri 9:00AM-1PM Sat 9:00AM - Noon

Morgan Roy A Morgan Donna L PO Box 94 Freedom, NY 14065 SWIS S/B/L ADDRESS & LEGAL DESCRIPTION & CK DIGIT

14.004-1-16.2 044200

10775 Baird Rd & Town Line Rd Address:

Town of: Freedom

School: Yorkshire/pioneer

NYS Tax & Finance School District Code:

163.800

100.00

163,800

210 - 1 Family Res Roll Sect. 1

Parcel Acreage:

Account No.

Bank Code

CNTY 19,991,024 **Estimated State Aid:**

5.45

TOWN 101,000

PROPERTY TAXPAYER'S BILL OF RIGHTS

The Total Assessed Value of this property is:

The Uniform Percentage of Value used to establish assessments in your municipality was: The assessor estimates the Full Market Value of this property as of July 1, 2012 was:

If you feel your assessment is too high, you have the right to seek a reduction in the future. For further information, please talk to your assessor or go to www.cattco.org/real_property. Please note that the period for filing complaints

on the above assessment has passed.

For more information, call your assessor at 716/492-0961

Value Tax Purpose Full Value Estimate Value Exemption Exemption Tax Purpose Full Value Estimate

PROPERTY TAXES Taxing Purpose	Total Tax Levy	% Change From <u>Prior Year</u>	Taxable Assessed Value or Units	Rates per \$1000 or per Unit	Tax Amount	
County Tax - 2014	974,852	6.0	163,800.00	8.311893	1,361.49	
Medicaid	572,071	-1.1	163,800.00	4.877657	798.96	
Town Tax - 2014	470,669	0.5	163,800.00	4.008312	656.56	
Arcade Fire TOTAL	L 51,819	8.6	163,800.00	.610259	99.96	
If 65 or over, and this is your primary residence, you may be						
eligible for a Sr. Citizen exemption. You must apply by 3/1.						

Property description(s): 04 06 03

PENALTY SCHEDULE	renaity/interest	Amount	Total Due
Due By: 01/31/2014	0.00	2,916.97	2,916.97
02/28/2014	29.17	2,916.97	2,946.14
03/31/2014	58.34	2,916.97	2,975.31

TOTAL TAXES DUE

\$2,916.97

Apply For Third Party Notification By: 12/15/2014

CHECK BOX [] AND RETURN ENTIRE BILL FOR RECEIPT

Bill No. 000866 2014 TOWN & COUNTY TAXES 044200 14.004-1-16.2 RECEIVER'S STUB Town of: Freedom Pay By: 01/31/2014 **Bank Code** 0.00 2,916,97 2,916,97 School: Yorkshire/pioneer 02/28/2014 29.17 2,916.97 2,946.14 Property Address: 10775 Baird Rd & Town Line Rd TOTAL TAXES DUE 03/31/2014 58.34 2,916.97 2,975.31 \$2,916.97

Morgan Roy A Morgan Donna L PO Box 94 Freedom, NY 14065



* For Fiscal Year 01/01/2014 to 12/31/2014

Bill No. Sequence No.

000867 771

Page No.

1 of 1

* Warrant Date 12/11/2013

MAKE CHECKS PAYABLE TO:

Freedom Tax Collector 1188 Eagle Street POB 89 Sandusky, NY 14133

716-492-0961 ext 1

TO PAY IN PERSON

1188 Eagle St Mon 9:00AM-1PM Wed 1-4PM (Jan only)

Thurs 1-4PM (Jan only) & 6-9PM

Fri 9:00AM-1PM Sat 9:00AM - Noon

Morgan Roy A Morgan Donna L PO Box 94 Freedom, NY 14065

SWIS S/B/L ADDRESS & LEGAL DESCRIPTION & CK DIGIT

14.005-2-14.1 044200 Address: 11371 Rte 98 Town of: Freedom

School: Yorkshire/pioneer

NYS Tax & Finance School District Code:

61.100

100.00

210 - 1 Family Res Roll Sect. 1 **Parcel Dimensions:** 151.05 X 175.00

Account No.

Bank Code

Estimated State Aid:

CNTY 19,991,024

TOWN 101,000

PROPERTY TAXPAYER'S BILL OF RIGHTS

The Total Assessed Value of this property is:

The Uniform Percentage of Value used to establish assessments in your municipality was: The assessor estimates the Full Market Value of this property as of July 1, 2012 was:

61.100 If you feel your assessment is too high, you have the right to seek a reduction in the future. For further information, please talk to your assessor or go to www.cattco.org/real_property. Please note that the period for filing complaints

on the above assessment has passed.

For more information, call your assessor at 716/492-0961

Value Tax Purpose Full Value Estimate Value Exemption Exemption Tax Purpose Full Value Estimate

PROPERTY TAXES <u>Taxing Purpose</u>	<u>S</u>	Total Tax Levy	% Change From <u>Prior Year</u>	Taxable Assessed Value or Units	Rates per \$1000 or per Unit	Tax Amount
County Tax - 2014		974,852	6.0	61,100.00	8.311893	507.86
Medicaid		572,071	-1.1	61,100.00	4.877657	298.02
Town Tax - 2014		470,669	0.5	61,100.00	4.008312	244.91
Arcade Fire	TOTAL	51,819	8.6	61,100.00	.610259	37.29
Light	TOTAL	2,500	0.0	61,100.00	.245637	15.01
If 65 or over, and this is your primary residence, you may be						
eligible for a Sr. Citizen exemption. You must apply by 3/1.						

Property description(s): 37/38 06 03

Penalty/Interest	<u>Amount</u>	Total Due
0.00	1,103.09	1,103.09
11.03	1,103.09	1,114.12
22.06	1,103.09	1,125.15
	0.00 11.03	0.00 1,103.09 11.03 1,103.09

TOTAL TAXES DUE

\$1,103.09

Apply For Third Party Notification By: 12/15/2014

CHECK BOX [] AND RETURN ENTIRE BILL FOR RECEIPT

Bill No. 000867 2014 TOWN & COUNTY TAXES 044200 14.005-2-14.1 RECEIVER'S STUB Town of: Freedom Pay By: 01/31/2014 **Bank Code** 0.00 1.103.09 1.103.09 School: Yorkshire/pioneer 02/28/2014 11.03 1,103.09 1,114.12 Property Address: 11371 Rte 98 TOTAL TAXES DUE 03/31/2014 22.06 1,103.09 1,125.15 \$1,103.09

Morgan Roy A Morgan Donna L PO Box 94 Freedom, NY 14065



* For Fiscal Year 01/01/2014 to 12/31/2014

* Warrant Date 12/11/2013

Bill No. Sequence No.

5.80

000868

772

Page No. 1 of 1

MAKE CHECKS PAYABLE TO:

Freedom Tax Collector 1188 Eagle Street POB 89 Sandusky, NY 14133

716-492-0961 ext 1

TO PAY IN PERSON

1188 Eagle St Mon 9:00AM-1PM

Wed 1-4PM (Jan only)

Thurs 1-4PM (Jan only) & 6-9PM

Fri 9:00AM-1PM Sat 9:00AM - Noon

Moritz Larry Moritz Kathleen M 688 Moore Rd Freedom, NY 14065

SWIS S/B/L ADDRESS & LEGAL DESCRIPTION & CK DIGIT

14.002-3-18.5 044200 Address: 688 Moore Rd Town of: Freedom

Yorkshire/pioneer School:

NYS Tax & Finance School District Code:

125,600

100.00

125,600

280 - Res Multiple Roll Sect. 1

Parcel Acreage: Account No.

Bank Code

Estimated State Aid:

CNTY 19,991,024

TOWN 101,000

PROPERTY TAXPAYER'S BILL OF RIGHTS

The Total Assessed Value of this property is:

The Uniform Percentage of Value used to establish assessments in your municipality was: The assessor estimates the Full Market Value of this property as of July 1, 2012 was:

If you feel your assessment is too high, you have the right to seek a reduction in the future. For further information, please talk to your assessor or go to www.cattco.org/real_property. Please note that the period for filing complaints

Ff 468.47

on the above assessment has passed.

Value Tax Purpose Full Value Estimate Value Exemption Exemption Tax Purpose Full Value Estimate

PROPERTY TAX	ES		% Change From	Taxable Assessed Value or Units	Rates per \$1000	
Taxing Purpose		Total Tax Levy	Prior Year	Tunus Tissessed (und of cinis	or per Unit	Tax Amount
County Tax - 2014		974,852	6.0	125,600.00	8.311893	1,043.97
Medicaid		572,071	-1.1	125,600.00	4.877657	612.63
Town Tax - 2014		470,669	0.5	125,600.00	4.008312	503.44
Arcade Fire	TOTAL	51,819	8.6	125,600.00	.610259	76.65
If 65 or over, and th	is is your prima	ry residence, you may be				
eligible for a Sr. Cit	izen exemption.	You must apply by 3/1.				

Property description(s): 21 06 03

Freedom

Yorkshire/pioneer

688 Moore Rd

For more information, call your assessor at 716/492-0961

PENALTY SCHEDULE	Penalty/Interest	Amount	Total Due	
Due By: 01/31/2014	0.00	2,236.69	2,236.69	
02/28/2014	22.37	2,236.69	2,259.06	
03/31/2014	44.73	2,236.69	2,281.42	

TOTAL TAXES DUE

\$2,236.69

Apply For Third Party Notification By: 12/15/2014

CHECK BOX [] AND RETURN ENTIRE BILL FOR RECEIPT

2014 TOWN & COUNTY TAXES RECEIVER'S STUB

03/31/2014

Pay By: 01/31/2014 0.00 2,236,69 02/28/2014 22.37 2,236.69

44.73

2,236.69 2,259.06 2,281.42

Bill No. 000868 044200 14.002-3-18.5

Bank Code

TOTAL TAXES DUE

\$2,236.69

Moritz Larry Moritz Kathleen M 688 Moore Rd Freedom, NY 14065

Town of:

School:

Property Address:



2.236.69

* For Fiscal Year 01/01/2014 to 12/31/2014

* Warrant Date 12/11/2013

Bill No. Sequence No.

000869 773

Page No.

1 of 1

MAKE CHECKS PAYABLE TO:

Freedom Tax Collector 1188 Eagle Street POB 89 Sandusky, NY 14133

716-492-0961 ext 1

TO PAY IN PERSON

1188 Eagle St Mon 9:00AM-1PM

Wed 1-4PM (Jan only) Thurs 1-4PM (Jan only) & 6-9PM

Fri 9:00AM-1PM Sat 9:00AM - Noon

Morlock Charles W Morlock Kara L 2441 California Hill Rd Delevan, NY 14042

SWIS S/B/L ADDRESS & LEGAL DESCRIPTION & CK DIGIT

13.002-1-24.19 044200

Address: 2441 California Hill Rd

Town of: Freedom

School: Yorkshire/pioneer

NYS Tax & Finance School District Code:

270 - Mfg housing Roll Sect. 1

Account No.

Value

Bank Code

Parcel Acreage:

CNTY 19,991,024

TOWN 101,000

Full Value Estimate

PROPERTY TAXPAYER'S BILL OF RIGHTS

The Total Assessed Value of this property is:

The Uniform Percentage of Value used to establish assessments in your municipality was:

The assessor estimates the Full Market Value of this property as of July 1, 2012 was:

If you feel your assessment is too high, you have the right to seek a reduction in the future. For further information, please talk to your assessor or go to www.cattco.org/real_property. Please note that the period for filing complaints

Full Value Estimate

on the above assessment has passed. Value Tax Purpose Exemption

For more information, call your assessor at 716/492-0961

Estimated State Aid:

Tax Purpose

100.00

53,600

53,600

1.50

PROPERTY TAXE	<u>ES</u>		% Change From	Taxable Assessed Value or Units	Rates per \$1000	
Taxing Purpose		Total Tax Levy	Prior Year	Tunuse Tablessed Value of Chills	or per Unit	Tax Amount
County Tax - 2014		974,852	6.0	53,600.00	8.311893	445.52
Medicaid		572,071	-1.1	53,600.00	4.877657	261.44
Town Tax - 2014		470,669	0.5	53,600.00	4.008312	214.85
Delevan Fire	TOTAL	9,000	0.0	53,600.00	.386094	20.69
If 65 or over, and thi	s is your prima	ry residence, you may be				
eligible for a Sr. Citi	zen exemption.	You must apply by 3/1.				

Property description(s): 29 06 04

Penalty/Interest	<u>Amount</u>	Total Due
0.00	942.50	942.50
9.43	942.50	951.93
18.85	942.50	961.35
	0.00 9.43	0.00 942.50 9.43 942.50

TOTAL TAXES DUE

Exemption

\$942.50

Apply For Third Party Notification By: 12/15/2014

CHECK BOX [] AND RETURN ENTIRE BILL FOR RECEIPT

Bill No. 000869 2014 TOWN & COUNTY TAXES 044200 13.002-1-24.19 RECEIVER'S STUB Freedom Town of: Pay By: 01/31/2014 **Bank Code** 0.00 942.50 942.50 School: Yorkshire/pioneer 02/28/2014 9.43 942.50 951.93 Property Address: 2441 California Hill Rd TOTAL TAXES DUE 03/31/2014 18.85 942.50 961.35 \$942.50

Morlock Charles W Morlock Kara L 2441 California Hill Rd Delevan, NY 14042



* For Fiscal Year 01/01/2014 to 12/31/2014

* Warrant Date 12/11/2013

Bill No. Sequence No.

14.50

000870 774 1 of 1

Page No.

MAKE CHECKS PAYABLE TO:

Freedom Tax Collector 1188 Eagle Street POB 89 Sandusky, NY 14133

716-492-0961 ext 1

TO PAY IN PERSON

1188 Eagle St Mon 9:00AM-1PM

Wed 1-4PM (Jan only)

Thurs 1-4PM (Jan only) & 6-9PM

Fri 9:00AM-1PM Sat 9:00AM - Noon

Morse Donald E Peggy Jean PO Box 143 Freedom, NY 14065 SWIS S/B/L ADDRESS & LEGAL DESCRIPTION & CK DIGIT

6.004-1-37.13 044200

Address: Hagerdon Rd Town of: Freedom

School: Yorkshire/pioneer

NYS Tax & Finance School District Code:

25,000

100.00

25,000

322 - Rural vac>10 Roll Sect. 1

Parcel Acreage:

Account No.

Bank Code

Estimated State Aid:

CNTY 19,991,024

TOWN 101,000

PROPERTY TAXPAYER'S BILL OF RIGHTS

The Total Assessed Value of this property is:

The Uniform Percentage of Value used to establish assessments in your municipality was:

The assessor estimates the Full Market Value of this property as of July 1, 2012 was:

If you feel your assessment is too high, you have the right to seek a reduction in the future. For further information, please talk to your assessor or go to www.cattco.org/real property. Please note that the period for filing complaints

on the above assessment has passed.

Exemption	Value	Tax Purpose	Full Value Estimate	Exemption	Value	Tax Purpose	Full Value Estimate
Exchiption	v arac	Tax Turpose	I dil Valde Estillate	Excliption	v aruc	Tax Turpose	Tull value Estillate

PROPERTY TAXE Taxing Purpose	<u>S</u>	Total Tax Levy	% Change From <u>Prior Year</u>	Taxable Assessed Value or Units	Rates per \$1000 or per Unit	Tax Amount
County Tax - 2014		974,852	6.0	25,000.00	8.311893	207.80
Medicaid		572,071	-1.1	25,000.00	4.877657	121.94
Town Tax - 2014		470,669	0.5	25,000.00	4.008312	100.21
School Relevy						379.20
Arcade Fire	TOTAL	51,819	8.6	25,000.00	.610259	15.26
If 65 or over, and this	s is your prima	ry residence, you may be				
eligible for a Sr. Citiz	zen exemption.	You must apply by 3/1.				

For more information, call your assessor at 716/492-0961 Taxes from one or more prior levies remain due and owing as of

12/10/12. For payment information contact the County Treasurers

Office at 716/701-3296 or 716/938-2290.

CONTINUED FAILURE TO PAY ALL OF THE TAXES LEVIED AGAINST THE

PROPERTY WILL RESULT IN THE LOSS OF YOUR PROPERTY.

Property description(s): 07	06	03	Ff 374.00

PENALTY SCHEDULE	Penalty/Interest	Amount	Total Due	
Due By: 01/31/2014	0.00	824.41	824.41	
02/28/2014	8.24	824.41	832.65	
03/31/2014	16.49	824.41	840.90	

TOTAL TAXES DUE

\$824.41

000870

Apply For Third Party Notification By: 12/15/2014

CHECK BOX [] AND RETURN ENTIRE BILL FOR RECEIPT

2014 TOWN & COUNTY TAXES RECEIVER'S STUB Freedom Town of: Pay By: 01/31/2014 0.00 824.41 School: Yorkshire/pioneer Property Address: Hagerdon Rd

824.41 02/28/2014 8.24 824.41 832.65 03/31/2014 16.49 824.41 840.90

044200 6.004-1-37.13 **Bank Code**

Bill No.

TOTAL TAXES DUE \$824.41

** Prior Taxes Due **

Morse Donald E Peggy Jean PO Box 143 Freedom, NY 14065



* For Fiscal Year 01/01/2014 to 12/31/2014

MAKE CHECKS PAYABLE TO:

* Warrant Date 12/11/2013

Bill No. Sequence No. Page No.

000872

775

1 of 1

SWIS S/B/L ADDRESS & LEGAL DESCRIPTION & CK DIGIT TO PAY IN PERSON

Freedom Tax Collector 1188 Eagle Street POB 89 Sandusky, NY 14133

716-492-0961 ext 1

1188 Eagle St Mon 9:00AM-1PM Wed 1-4PM (Jan only) Thurs 1-4PM (Jan only) & 6-9PM

Fri 9:00AM-1PM Sat 9:00AM - Noon

Mosher Doris Mosher Robert

PO Box 116 Yorkshire, NY 14173

6.003-1-20 044200 Address: 11756 Rte 98

Town of: Freedom

School: Yorkshire/pioneer

NYS Tax & Finance School District Code:

210 - 1 Family Res Roll Sect. 1 **Parcel Dimensions:** 110.00 X 317.00

Account No.

Bank Code

CNTY 19,991,024 **Estimated State Aid:**

78,000

TOWN 101,000

PROPERTY TAXPAYER'S BILL OF RIGHTS The Total Assessed Value of this property is:

The Uniform Percentage of Value used to establish assessments in your municipality was: 100.00 The assessor estimates the Full Market Value of this property as of July 1, 2012 was: 78,000

If you feel your assessment is too high, you have the right to seek a reduction in the future. For further information, please talk to your assessor or go to www.cattco.org/real_property. Please note that the period for filing complaints on the above assessment has passed.

For more information, call your assessor at 716/492-0961

Value Tax Purpose Full Value Estimate Value Exemption Exemption Tax Purpose Full Value Estimate

PROPERTY TAX Taxing Purpose	<u>ES</u>	Total Tax Levy	% Change From <u>Prior Year</u>	Taxable Assessed Value or Units	Rates per \$1000 or per Unit	Tax Amount
County Tax - 2014		974,852	6.0	78,000.00	8.311893	648.33
Medicaid		572,071	-1.1	78,000.00	4.877657	380.46
Town Tax - 2014		470,669	0.5	78,000.00	4.008312	312.65
Arcade Fire	TOTAL	51,819	8.6	78,000.00	.610259	47.60
If 65 or over, and th	is is your prima	ry residence, you may be				
eligible for a Sr. Cit	izen exemption.	You must apply by 3/1.				

Property description(s): 07 06 04

PENALTY SCHEDULE	Penalty/Interest	Amount	Total Due	TOTAL TAXES DIE
Due By: 01/31/2014	0.00	1,389.04	1,389.04	TOTAL TAXES DUE
02/28/2014	13.89	1,389.04	1,402.93	
03/31/2014	27.78	1,389.04	1,416.82	

\$1,389.04

Apply For Third Party Notification By: 12/15/2014

CHECK BOX [] AND RETURN ENTIRE BILL FOR RECEIPT

Bill No. 000872 2014 TOWN & COUNTY TAXES RECEIVER'S STUB 044200 6.003-1-20 Town of: Freedom Pay By: 01/31/2014 **Bank Code** 0.00 1,389.04 1,389.04 School: Yorkshire/pioneer 02/28/2014 13.89 1,389.04 1,402.93 Property Address: TOTAL TAXES DUE 11756 Rte 98 1,389.04 03/31/2014 27.78 1,416.82 \$1,389.04

Mosher Doris Mosher Robert PO Box 116 Yorkshire, NY 14173



* For Fiscal Year 01/01/2014 to 12/31/2014

* Warrant Date 12/11/2013

Bill No. Sequence No.

000873 776

Page No. 1 of 1

MAKE CHECKS PAYABLE TO:

Freedom Tax Collector 1188 Eagle Street POB 89 Sandusky, NY 14133

716-492-0961 ext 1

TO PAY IN PERSON

1188 Eagle St Mon 9:00AM-1PM Wed 1-4PM (Jan only)

Thurs 1-4PM (Jan only) & 6-9PM

Fri 9:00AM-1PM Sat 9:00AM - Noon

Mosher Kevin L 10533 Galen Hill Rd Freedom, NY 14065

SWIS S/B/L ADDRESS & LEGAL DESCRIPTION & CK DIGIT

14.003-1-14.3 044200

Address: 10533 Galen Hill Rd

Town of: Freedom

School: Yorkshire/pioneer

NYS Tax & Finance School District Code:

85,200

100.00

85,200

210 - 1 Family Res Roll Sect. 1

Parcel Acreage:

2.30 Account No.

Bank Code

CNTY 19,991,024 **Estimated State Aid:**

TOWN 101,000

PROPERTY TAXPAYER'S BILL OF RIGHTS

The Total Assessed Value of this property is:

The Uniform Percentage of Value used to establish assessments in your municipality was: The assessor estimates the Full Market Value of this property as of July 1, 2012 was:

If you feel your assessment is too high, you have the right to seek a reduction in the future. For further information, please talk to your assessor or go to www.cattco.org/real_property. Please note that the period for filing complaints on the above assessment has passed.

For more information, call your assessor at 716/492-0961

Value Tax Purpose Full Value Estimate Value Exemption Exemption Tax Purpose Full Value Estimate

PROPERTY TAXES Taxing Purpose		Total Tax Levy	% Change From <u>Prior Year</u>	Taxable Assessed Value or Units	Rates per \$1000 or per Unit	Tax Amount
County Tax - 2014		974,852	6.0	85,200.00	8.311893	708.17
Medicaid		572,071	-1.1	85,200.00	4.877657	415.58
Town Tax - 2014		470,669	0.5	85,200.00	4.008312	341.51
Famersville Fire	TOTAL	20,463	15.3	85,200.00	1.016363	86.59
If 65 or over, and this i	is your primar	y residence, you may be				
eligible for a Sr. Citize	n exemption.	You must apply by 3/1.				

Property description(s): 27 06 03

PENALTY SCHEDULE	Penaity/Interest	<u>Amount</u>	Total Due
Due By: 01/31/2014	0.00	1,551.85	1,551.85
02/28/2014	15.52	1,551.85	1,567.37
03/31/2014	31.04	1,551.85	1,582.89

TOTAL TAXES DUE

\$1,551.85

Apply For Third Party Notification By: 12/15/2014

CHECK BOX [] AND RETURN ENTIRE BILL FOR RECEIPT

Bill No. 2014 TOWN & COUNTY TAXES 000873 044200 14.003-1-14.3 RECEIVER'S STUB Freedom Town of: Pay By: 01/31/2014 **Bank Code** 0.00 1.551.85 1.551.85 School: Yorkshire/pioneer 02/28/2014 15.52 1,551.85 1,567.37 Property Address: 10533 Galen Hill Rd TOTAL TAXES DUE 03/31/2014 31.04 1,551.85 1,582.89 \$1,551.85

Mosher Kevin L 10533 Galen Hill Rd Freedom, NY 14065



* For Fiscal Year 01/01/2014 to 12/31/2014

* Warrant Date 12/11/2013

Bill No. Sequence No.

000874 777

Page No.

1 of 1

MAKE CHECKS PAYABLE TO:

Freedom Tax Collector

Sandusky, NY 14133

716-492-0961 ext 1

1188 Eagle Street POB 89

SWIS S/B/L ADDRESS & LEGAL DESCRIPTION & CK DIGIT

044200 14.003-1-14.1

Address: 10527 Galen Hill Rd

Town of: Freedom

Yorkshire/pioneer School:

NYS Tax & Finance School District Code:

93,000

100.00

210 - 1 Family Res Roll Sect. 1 Parcel Acreage: 2.30

Account No.

Estimated State Aid:

Bank Code

CNTY 19,991,024

TOWN 101,000

10527 Galen Hill Rd Freedom, NY 14065

Mosher Vivian A

PROPERTY TAXPAYER'S BILL OF RIGHTS

The Total Assessed Value of this property is:

The Uniform Percentage of Value used to establish assessments in your municipality was:

For more information, call your assessor at 716/492-0961

The assessor estimates the Full Market Value of this property as of July 1, 2012 was:

93,000 If you feel your assessment is too high, you have the right to seek a reduction in the future. For further information,

TO PAY IN PERSON

Wed 1-4PM (Jan only)

Fri 9:00AM-1PM

Sat 9:00AM - Noon

1188 Eagle St Mon 9:00AM-1PM

Thurs 1-4PM (Jan only) & 6-9PM

please talk to your assessor or go to www.cattco.org/real_property. Please note that the period for filing complaints on the above assessment has passed.

Exemption	<u>Value Tax Purpose</u> <u>Full Value Estimate</u>	<u>Exemption</u>	<u>Value Tax Purpose</u>	Full Value Estimate
Cvet C/t	20,000 COUNTY/TOWN 20,000			

PROPERTY TAXES			% Change From	Taxable Assessed Value or Units	Rates per \$1000	
Taxing Purpose		Total Tax Levy	Prior Year	Tulium 12 125505500 Vulue 02 Claus	or per Unit	Tax Amount
County Tax - 2014		974,852	6.0	73,000.00	8.311893	606.77
Medicaid		572,071	-1.1	73,000.00	4.877657	356.07
Town Tax - 2014		470,669	0.5	73,000.00	4.008312	292.61
Famersville Fire	TOTAL	20,463	15.3	93,000.00	1.016363	94.52
If 65 or over, and this is your primary residence, you may be						
eligible for a Sr. Citizer	n exemption.	You must apply by 3/1.				

Property description(s): 27 06 03

PENALTY SCHEDULE	Penalty/Interest	Amount	Total Due	TOTAL TAVECDIE
Due By: 01/31/2014	0.00	1,349.97	1,349.97	TOTAL TAXES DUE
02/28/2014	13.50	1,349.97	1,363.47	
03/31/2014	27.00	1,349.97	1,376.97	

\$1,349.97

Apply For Third Party Notification By: 12/15/2014

CHECK BOX [] AND RETURN ENTIRE BILL FOR RECEIPT

		2014 TOWN	& COUNTY TA	AXES		DIII NO.	000874
Town of:	Freedom	RECEIVI	ER'S STUB			044200	14.003-1-14.1
School:	Yorkshire/pioneer	Pay By: 01/31/2014	0.00	1,349.97	1,349.97	Bank Coo	de
Property Address:	10527 Galen Hill Rd	02/28/2014	13.50	1,349.97	1,363.47	TOTAL	TAXES DUE
1 7		03/31/2014	27.00	1,349.97	1,376.97	101111	\$1,349,97

Mosher Vivian A 10527 Galen Hill Rd Freedom, NY 14065



* For Fiscal Year 01/01/2014 to 12/31/2014

* Warrant Date 12/11/2013

Bill No. Sequence No.

000876 778

Page No.

1 of 1

MAKE CHECKS PAYABLE TO:

Freedom Tax Collector 1188 Eagle Street POB 89 Sandusky, NY 14133

716-492-0961 ext 1

TO PAY IN PERSON

1188 Eagle St Mon 9:00AM-1PM

Wed 1-4PM (Jan only)

Thurs 1-4PM (Jan only) & 6-9PM

Fri 9:00AM-1PM Sat 9:00AM - Noon

Murawski Thomas W Murawski Robin J 625 Freedom Rd Freedom, NY 14065

SWIS S/B/L ADDRESS & LEGAL DESCRIPTION & CK DIGIT

14.002-3-12.1 044200

Address: 625 Freedom Rd

Town of: Freedom

Yorkshire/pioneer School:

NYS Tax & Finance School District Code:

101.100

100.00

101.100

210 - 1 Family Res Roll Sect. 1 Parcel Acreage: 1.74

Account No.

Bank Code

CNTY 19,991,024 **Estimated State Aid:**

TOWN 101,000

PROPERTY TAXPAYER'S BILL OF RIGHTS

The Total Assessed Value of this property is:

The Uniform Percentage of Value used to establish assessments in your municipality was:

The assessor estimates the Full Market Value of this property as of July 1, 2012 was:

If you feel your assessment is too high, you have the right to seek a reduction in the future. For further information, please talk to your assessor or go to www.cattco.org/real_property. Please note that the period for filing complaints

on the above assessment has passed.

For more information, call your assessor at 716/492-0961

Value Tax Purpose Full Value Estimate Value Tax Purpose Exemption Exemption Full Value Estimate

PROPERTY TAXI	ES		% Change From	Taxable Assessed Value or Units	Rates per \$1000	
Taxing Purpose		Total Tax Levy	Prior Year	Tunusci i zisesseu Vuitue or einius	or per Unit	Tax Amount
County Tax - 2014		974,852	6.0	101,100.00	8.311893	840.33
Medicaid		572,071	-1.1	101,100.00	4.877657	493.13
Town Tax - 2014		470,669	0.5	101,100.00	4.008312	405.24
Arcade Fire	TOTAL	51,819	8.6	101,100.00	.610259	61.70
If 65 or over, and th	is is your prima	ry residence, you may be				
eligible for a Sr. Cit	izen exemption.	You must apply by 3/1.				

Property description(s): 21 06 03

PENALTY SCHEDULE	Penalty/Interest	Amount	Total Due
Due By: 01/31/2014	0.00	1,800.40	1,800.40
02/28/2014	18.00	1,800.40	1,818.40
03/31/2014	36.01	1,800.40	1,836.41

TOTAL TAXES DUE

\$1,800.40

000876

\$1,800.40

Apply For Third Party Notification By: 12/15/2014

CHECK BOX [] AND RETURN ENTIRE BILL FOR RECEIPT

2014 TOWN & COUNTY TAXES RECEIVER'S STUB Freedom Town of: Pay By: 01/31/2014 School: Yorkshire/pioneer

0.00 1.800.40 1.800.40 02/28/2014 18.00 1,800.40 1,818.40 03/31/2014 1,800.40 1,836.41 36.01

Murawski Thomas W Murawski Robin J 625 Freedom Rd Freedom, NY 14065

625 Freedom Rd

Property Address:



044200 14.002-3-12.1

TOTAL TAXES DUE

Bill No.

Bank Code

* For Fiscal Year 01/01/2014 to 12/31/2014

* Warrant Date 12/11/2013

Bill No. Sequence No.

000877 779

Page No.

1 of 1

MAKE CHECKS PAYABLE TO:

Freedom Tax Collector 1188 Eagle Street POB 89

716-492-0961 ext 1

Sandusky, NY 14133

TO PAY IN PERSON

1188 Eagle St Mon 9:00AM-1PM

Wed 1-4PM (Jan only)

Thurs 1-4PM (Jan only) & 6-9PM

Fri 9:00AM-1PM Sat 9:00AM - Noon

Murphy Darrell Murphy Kelly 2228 Elton Rd Delevan, NY 14042

SWIS S/B/L ADDRESS & LEGAL DESCRIPTION & CK DIGIT

22.002-2-8.7 044200 Address: 2228 Elton Rd Town of: Freedom

Yorkshire/pioneer School:

NYS Tax & Finance School District Code:

109,700

100.00

109,700

210 - 1 Family Res Roll Sect. 1

1.05

Parcel Acreage: Account No.

Bank Code

Estimated State Aid:

CNTY 19,991,024

TOWN 101,000

PROPERTY TAXPAYER'S BILL OF RIGHTS

The Total Assessed Value of this property is:

The Uniform Percentage of Value used to establish assessments in your municipality was: The assessor estimates the Full Market Value of this property as of July 1, 2012 was:

If you feel your assessment is too high, you have the right to seek a reduction in the future. For further information, please talk to your assessor or go to www.cattco.org/real_property. Please note that the period for filing complaints

on the above assessment has passed.

Exemption	Value	Tax Purpose	Full Value Estimate	Exemption	Value	Tax Purpose	Full Value Estimate
Exchiption	v aruc	Tux Turpose	I dii value Estillate	Excliption	v aruc	Tax Turpose	Tull value Estillate

PROPERTY TAXES Taxing Purpose	<u>S</u>	Total Tax Levy	% Change From <u>Prior Year</u>	Taxable Assessed Value or Units	Rates per \$1000 or per Unit	Tax Amount
County Tax - 2014		974,852	6.0	109,700.00	8.311893	911.81
Medicaid		572,071	-1.1	109,700.00	4.877657	535.08
Town Tax - 2014		470,669	0.5	109,700.00	4.008312	439.71
Delevan Fire	TOTAL	9,000	0.0	109,700.00	.386094	42.35
If 65 or over, and this is your primary residence, you may be						
eligible for a Sr. Citizen exemption. You must apply by 3/1.						
For more information	, call your asso	essor at 716/492-0961				

Property description(s): 09/17 06 04

Penalty/Interest	<u>Amount</u>	Total Due
0.00	1,928.95	1,928.95
19.29	1,928.95	1,948.24
38.58	1,928.95	1,967.53
	0.00 19.29	0.00 1,928.95 19.29 1,928.95

TOTAL TAXES DUE

\$1,928.95

Apply For Third Party Notification By: 12/15/2014

CHECK BOX [] AND RETURN ENTIRE BILL FOR RECEIPT

Bill No. 2014 TOWN & COUNTY TAXES 000877 044200 22.002-2-8.7 RECEIVER'S STUB Town of: Freedom Pay By: 01/31/2014 **Bank Code** 0.00 1.928.95 1.928.95 School: Yorkshire/pioneer 02/28/2014 19.29 1,928.95 1,948.24 Property Address: 2228 Elton Rd TOTAL TAXES DUE 03/31/2014 38.58 1,928.95 1,967.53 \$1,928.95

Murphy Darrell Murphy Kelly 2228 Elton Rd Delevan, NY 14042



* For Fiscal Year 01/01/2014 to 12/31/2014

* Warrant Date 12/11/2013

Bill No. Sequence No.

000878 780

Page No.

1 of 1

MAKE CHECKS PAYABLE TO:

TO PAY IN PERSON

Fri 9:00AM-1PM

Sat 9:00AM - Noon

Freedom Tax Collector 1188 Eagle Street POB 89 Sandusky, NY 14133

716-492-0961 ext 1

1188 Eagle St Mon 9:00AM-1PM Wed 1-4PM (Jan only) Thurs 1-4PM (Jan only) & 6-9PM

Murray Kevin

521 Willardshire St Orchard Park, NY 14127 SWIS S/B/L ADDRESS & LEGAL DESCRIPTION & CK DIGIT

23.002-1-5.1 044200 Address: B & S Rd Town of: Freedom Cuba-Rush Cent School:

NYS Tax & Finance School District Code:

322 - Rural vac>10 Roll Sect. 1 116.09

Parcel Acreage: Account No.

Bank Code

CNTY 19,991,024 **Estimated State Aid:** 64,000

100.00

64,000

TOWN 101,000

PROPERTY TAXPAYER'S BILL OF RIGHTS

The Total Assessed Value of this property is:

The Uniform Percentage of Value used to establish assessments in your municipality was: The assessor estimates the Full Market Value of this property as of July 1, 2012 was:

If you feel your assessment is too high, you have the right to seek a reduction in the future. For further information,

please talk to your assessor or go to www.cattco.org/real_property. Please note that the period for filing complaints on the above assessment has passed.

For more information, call your assessor at 716/492-0961

Value Tax Purpose Full Value Estimate Value Exemption Exemption Tax Purpose Full Value Estimate

PROPERTY TAXES Taxing Purpose	<u>S</u>	Total Tax Levy	% Change From <u>Prior Year</u>	Taxable Assessed Value or Units	Rates per \$1000 or per Unit	Tax Amount		
County Tax - 2014		974,852	6.0	64,000.00	8.311893	531.96		
Medicaid		572,071	-1.1	64,000.00	4.877657	312.17		
Town Tax - 2014		470,669	0.5	64,000.00	4.008312	256.53		
Famersville Fire	TOTAL	20,463	15.3	64,000.00	1.016363	65.05		
If 65 or over, and this is your primary residence, you may be								
eligible for a Sr. Citizen exemption. You must apply by 3/1.								

Property description(s): 02 06 03

PENALTY SCHEDULE	Penaity/Interest	<u>Amount</u>	Total Due
Due By: 01/31/2014	0.00	1,165.71	1,165.71
02/28/2014	11.66	1,165.71	1,177.37
03/31/2014	23.31	1,165.71	1,189.02

TOTAL TAXES DUE

\$1,165.71

Apply For Third Party Notification By: 12/15/2014

CHECK BOX [] AND RETURN ENTIRE BILL FOR RECEIPT

Bill No. 000878 2014 TOWN & COUNTY TAXES 044200 23.002-1-5.1 RECEIVER'S STUB Freedom Town of: Pay By: 01/31/2014 **Bank Code** 0.00 1.165.71 1.165.71 School: Cuba-Rush Cent 02/28/2014 11.66 1,165.71 1,177.37 Property Address: B & S Rd TOTAL TAXES DUE 03/31/2014 1,165.71 1,189.02 23.31 \$1,165.71

Murray Kevin 521 Willardshire St Orchard Park, NY 14127



* For Fiscal Year 01/01/2014 to 12/31/2014

* Warrant Date 12/11/2013

Bill No. Sequence No.

1.53

000879 782

Page No. 1 of 1

MAKE CHECKS PAYABLE TO:

Freedom Tax Collector 1188 Eagle Street POB 89 Sandusky, NY 14133

716-492-0961 ext 1

TO PAY IN PERSON

1188 Eagle St Mon 9:00AM-1PM

Wed 1-4PM (Jan only)

Thurs 1-4PM (Jan only) & 6-9PM

Fri 9:00AM-1PM Sat 9:00AM - Noon

Muzzv Frank N 10587 Galen Hill Rd Freedom, NY 14065

SWIS S/B/L ADDRESS & LEGAL DESCRIPTION & CK DIGIT

14.003-1-12.2 044200

Address: 10565 Galen Hill Rd

Town of: Freedom

School: Yorkshire/pioneer

NYS Tax & Finance School District Code:

312 - Vac w/imprv Roll Sect. 1

Parcel Acreage: Account No.

Bank Code

CNTY 19,991,024 **Estimated State Aid:** 14.000

100.00

14.000

TOWN 101,000

PROPERTY TAXPAYER'S BILL OF RIGHTS

The Total Assessed Value of this property is:

The Uniform Percentage of Value used to establish assessments in your municipality was:

The assessor estimates the Full Market Value of this property as of July 1, 2012 was:

If you feel your assessment is too high, you have the right to seek a reduction in the future. For further information, please talk to your assessor or go to www.cattco.org/real_property. Please note that the period for filing complaints on the above assessment has passed.

For more information, call your assessor at 716/492-0961

Exemption	Value	Tax Purpose	Full Value Estimate	Exemption	Value	Tax Purpose	Full Value Estimate
Exchiption	v aruc	Tux Turpose	I dii value Estillate	Excliption	v aruc	Tax Turpose	Tull value Estillate

PROPERTY TAXES <u>Taxing Purpose</u>	<u>Total Tax Levy</u>	% Change From <u>Prior Year</u>	Taxable Assessed Value or Units	Rates per \$1000 or per Unit	Tax Amount			
County Tax - 2014	974,852	6.0	14,000.00	8.311893	116.37			
Medicaid	572,071	-1.1	14,000.00	4.877657	68.29			
Town Tax - 2014	470,669	0.5	14,000.00	4.008312	56.12			
Famersville Fire TOTAL	20,463	15.3	14,000.00	1.016363	14.23			
If 65 or over, and this is your primary residence, you may be								
eligible for a Sr. Citizen exemption. You must apply by 3/1.								

Property description(s): 27 06 03

PENALTY SCHEDULE	Penalty/Interest	<u>Amount</u>	Total Due	7
Due By: 01/31/2014	0.00	255.01	255.01	I
02/28/2014	2.55	255.01	257.56	
03/31/2014	5.10	255.01	260.11	

TOTAL TAXES DUE

\$255.01

Apply For Third Party Notification By: 12/15/2014

CHECK BOX [] AND RETURN ENTIRE BILL FOR RECEIPT

Bill No. 000879 2014 TOWN & COUNTY TAXES 044200 14.003-1-12.2 RECEIVER'S STUB Freedom Town of: Pay By: 01/31/2014 **Bank Code** 0.00 255.01 255.01 School: Yorkshire/pioneer 02/28/2014 2.55 255.01 257.56 Property Address: 10565 Galen Hill Rd TOTAL TAXES DUE 03/31/2014 5.10 255.01 260.11 \$255.01

Muzzy Frank N 10587 Galen Hill Rd Freedom, NY 14065



* For Fiscal Year 01/01/2014 to 12/31/2014

* Warrant Date 12/11/2013

Bill No. Sequence No.

000880 783

1 of 1

Page No.

MAKE CHECKS PAYABLE TO:

Freedom Tax Collector 1188 Eagle Street POB 89 Sandusky, NY 14133

716-492-0961 ext 1

TO PAY IN PERSON

1188 Eagle St Mon 9:00AM-1PM

Wed 1-4PM (Jan only)

Thurs 1-4PM (Jan only) & 6-9PM

Fri 9:00AM-1PM Sat 9:00AM - Noon

Muzzv Frank N 10587 Galen Hill Rd Freedom, NY 14065

SWIS S/B/L ADDRESS & LEGAL DESCRIPTION & CK DIGIT

14.003-1-13 044200

Address: 10587 Galen Hill Rd

Town of: Freedom

School: Yorkshire/pioneer

NYS Tax & Finance School District Code:

72,200

100.00

72,200

210 - 1 Family Res Roll Sect. 1

Parcel Acreage:

Account No.

Bank Code

CNTY 19,991,024 **Estimated State Aid:**

1.09

TOWN 101,000

PROPERTY TAXPAYER'S BILL OF RIGHTS

The Total Assessed Value of this property is:

For more information, call your assessor at 716/492-0961

The Uniform Percentage of Value used to establish assessments in your municipality was:

The assessor estimates the Full Market Value of this property as of July 1, 2012 was:

If you feel your assessment is too high, you have the right to seek a reduction in the future. For further information, please talk to your assessor or go to www.cattco.org/real_property. Please note that the period for filing complaints on the above assessment has passed.

Value Tax Purpose Full Value Estimate Value Exemption Exemption Tax Purpose Full Value Estimate

PROPERTY TAXES <u>Taxing Purpose</u>	Total Tax Levy	% Change From <u>Prior Year</u>	Taxable Assessed Value or Units	Rates per \$1000 or per Unit	Tax Amount			
County Tax - 2014	974,852	6.0	72,200.00	8.311893	600.12			
Medicaid	572,071	-1.1	72,200.00	4.877657	352.17			
Town Tax - 2014	470,669	0.5	72,200.00	4.008312	289.40			
Famersville Fire TOTAL	20,463	15.3	72,200.00	1.016363	73.38			
If 65 or over, and this is your p								
eligible for a Sr. Citizen exemption. You must apply by 3/1.								

Property description(s): 27 06 03

Penalty/Interest	<u>Amount</u>	Total Due
0.00	1,315.07	1,315.07
13.15	1,315.07	1,328.22
26.30	1,315.07	1,341.37
	0.00 13.15	0.00 1,315.07 13.15 1,315.07

TOTAL TAXES DUE

\$1,315.07

000880

\$1,315.07

14.003-1-13

TOTAL TAXES DUE

Bill No.

044200

Bank Code

Apply For Third Party Notification By: 12/15/2014

Yorkshire/pioneer

10587 Galen Hill Rd

CHECK BOX [] AND RETURN ENTIRE BILL FOR RECEIPT

2014 TOWN & COUNTY TAXES RECEIVER'S STUB Town of: Freedom

Pay By: 01/31/2014 0.00 1.315.07

1.315.07 02/28/2014 13.15 1,315.07 1,328.22 03/31/2014 26.30 1,315.07 1,341.37

Muzzy Frank N 10587 Galen Hill Rd Freedom, NY 14065

School:



* For Fiscal Year 01/01/2014 to 12/31/2014

* Warrant Date 12/11/2013

Bill No. Sequence No.

32.02

000882

Page No.

784 1 of 1

MAKE CHECKS PAYABLE TO:

Freedom Tax Collector 1188 Eagle Street POB 89 Sandusky, NY 14133

716-492-0961 ext 1

TO PAY IN PERSON

1188 Eagle St Mon 9:00AM-1PM

Wed 1-4PM (Jan only)

Thurs 1-4PM (Jan only) & 6-9PM

Fri 9:00AM-1PM Sat 9:00AM - Noon

Mvers-Bartz Tiffanv 365 Chaffee Rd Chaffee, NY 14060

SWIS S/B/L ADDRESS & LEGAL DESCRIPTION & CK DIGIT

6.003-3-4.6 044200

Address: Sparks Rd (Off)

Town of: Freedom

School: Yorkshire/pioneer

NYS Tax & Finance School District Code:

109,700

100.00

109,700

240 - Rural res Roll Sect. 1

Parcel Acreage:

Account No. 0886

Bank Code

CNTY 19,991,024 **Estimated State Aid:**

TOWN 101,000

PROPERTY TAXPAYER'S BILL OF RIGHTS

The Total Assessed Value of this property is:

The Uniform Percentage of Value used to establish assessments in your municipality was:

The assessor estimates the Full Market Value of this property as of July 1, 2012 was:

If you feel your assessment is too high, you have the right to seek a reduction in the future. For further information, please talk to your assessor or go to www.cattco.org/real_property. Please note that the period for filing complaints

on the above assessment has passed.

Value Tax Purpose Full Value Estimate Value Exemption Exemption Tax Purpose Full Value Estimate

PROPERTY TAXES Taxing Purpose	Total Tax Levy	% Change From <u>Prior Year</u>	Taxable Assessed Value or Units	Rates per \$1000 or per Unit	Tax Amount
County Tax - 2014	974,852	6.0	109,700.00	8.311893	911.81
Medicaid	572,071	-1.1	109,700.00	4.877657	535.08
Town Tax - 2014	470,669	0.5	109,700.00	4.008312	439.71
School Relevy					1,663.91
Arcade Fire TOTAL	51,819	8.6	109,700.00	.610259	66.95
If 65 or over, and this is your prim	nary residence, you may be				

eligible for a Sr. Citizen exemption. You must apply by 3/1. For more information, call your assessor at 716/492-0961

Taxes from one or more prior levies remain due and owing as of

12/10/12. For payment information contact the County Treasurers

Office at 716/701-3296 or 716/938-2290.

CONTINUED FAILURE TO PAY ALL OF THE TAXES LEVIED AGAINST THE

PROPERTY WILL RESULT IN THE LOSS OF YOUR PROPERTY.

Property description(s): 39/40 06 03

PENALTY SCHED	ULE <u>Penalty/Interest</u>	Amount	Total Due	TOTAL TAXES DUE
Due By: 01/31/2014	0.00	3,617.46	3,617.46	TOTAL TAXES DUE
02/28/2014	36.17	3,617.46	3,653.63	
03/31/2014	72.35	3,617.46	3,689.81	

\$3,617.46

Apply For Third Party Notification By: 12/15/2014

Freedom

Yorkshire/pioneer

Sparks Rd (Off)

CHECK BOX [] AND RETURN ENTIRE BILL FOR RECEIPT

2014 TOWN & COUNTY TAXES RECEIVER'S STUB Pay By: 01/31/2014 0.00 3.617.46

3,617,46 02/28/2014 36.17 3,617.46 3,653.63 03/31/2014 72.35 3,617.46 3,689.81

TOTAL TAXES DUE \$3,617,46 ** Prior Taxes Due **

000882

6.003-3-4.6

Bill No.

044200

Bank Code

Myers-Bartz Tiffany 365 Chaffee Rd Chaffee, NY 14060

Town of:

School:



* For Fiscal Year 01/01/2014 to 12/31/2014

* Warrant Date 12/11/2013

Bill No. Sequence No.

000883 785

Page No.

1 of 1

TO PAY IN PERSON

Wed 1-4PM (Jan only)

Fri 9:00AM-1PM

Sat 9:00AM - Noon

1188 Eagle St Mon 9:00AM-1PM

Thurs 1-4PM (Jan only) & 6-9PM

Freedom Tax Collector 1188 Eagle Street POB 89 Sandusky, NY 14133

MAKE CHECKS PAYABLE TO:

716-492-0961 ext 1 Nabywaniec Renee A

> 11245 Nys Rte 98 Freedom, NY 14065-9738

SWIS S/B/L ADDRESS & LEGAL DESCRIPTION & CK DIGIT

14.001-3-26 044200 Address: 11245 Rte 98 Town of: Freedom

Yorkshire/pioneer School:

NYS Tax & Finance School District Code: 210 - 1 Family Res Roll Sect. 1

Parcel Acreage: 5.27

Account No.

Bank Code

Estimated State Aid:

125,000

100.00

125,000

CNTY 19,991,024

TOWN 101,000

PROPERTY TAXPAYER'S BILL OF RIGHTS

The Total Assessed Value of this property is: The Uniform Percentage of Value used to establish assessments in your municipality was: The assessor estimates the Full Market Value of this property as of July 1, 2012 was:

If you feel your assessment is too high, you have the right to seek a reduction in the future. For further information, please talk to your assessor or go to www.cattco.org/real_property. Please note that the period for filing complaints

on the above assessment has passed. Value Tay Purnose

on the above assessment has passed.									
Exemption	<u>Value</u>	Tax Purpose	Full Value Estimate	Exemption	<u>Value</u>	Tax Purpose	Full Value Estimate		
Exemption		Tax Purpose	Full Value Estimate	Exemption	<u>Value</u>	Tax Purpose	Full Value Estim		

PROPERTY TAX	<u>ES</u>		% Change From	Taxable Assessed Value or Units	Rates per \$1000				
Taxing Purpose		Total Tax Levy	Prior Year	Tunus Tabbesseu Vunue of Chins	or per Unit	Tax Amount			
County Tax - 2014		974,852	6.0	125,000.00	8.311893	1,038.99			
Medicaid		572,071	-1.1	125,000.00	4.877657	609.71			
Town Tax - 2014		470,669	0.5	125,000.00	4.008312	501.04			
Arcade Fire	TOTAL	51,819	8.6	125,000.00	.610259	76.28			
If 65 or over, and this is your primary residence, you may be									
eligible for a Sr. Citizen exemption. You must apply by 3/1.									
For more information	For more information, call your assessor at 716/492-0961								

Property description(s): 37 06 03

PENALTY SCHEDULE	Penalty/Interest	Amount	Total Due	TOTAL
Due By: 01/31/2014	0.00	2,226.02	2,226.02	TOTAL
02/28/2014	22.26	2,226.02	2,248.28	
03/31/2014	44.52	2,226.02	2,270.54	

\$2,226.02

Apply For Third Party Notification By: 12/15/2014

TAXES DUE

CHECK BOX [] AND RETURN ENTIRE BILL FOR RECEIPT

Bill No. 000883 2014 TOWN & COUNTY TAXES 044200 14.001-3-26 RECEIVER'S STUB Freedom Town of: Pay By: 01/31/2014 **Bank Code** 0.00 2,226.02 2,226.02 School: Yorkshire/pioneer 02/28/2014 22.26 2,226.02 2,248.28 Property Address: 11245 Rte 98 TOTAL TAXES DUE 03/31/2014 44.52 2,226.02 2,270.54 \$2,226.02

Nabywaniec Renee A 11245 Nys Rte 98 Freedom, NY 14065-9738



* For Fiscal Year 01/01/2014 to 12/31/2014

* Warrant Date 12/11/2013

Bill No. Sequence No.

000884 786

Page No.

1 of 1

MAKE CHECKS PAYABLE TO:

Freedom Tax Collector 1188 Eagle Street POB 89 Sandusky, NY 14133

716-492-0961 ext 1

TO PAY IN PERSON

Wed 1-4PM (Jan only)

Thurs 1-4PM (Jan only) & 6-9PM

1188 Eagle St Mon 9:00AM-1PM

Fri 9:00AM-1PM Sat 9:00AM - Noon

Nadolny Norbert P

10926 Brown School House Rd

Freedom, NY 14065

SWIS S/B/L ADDRESS & LEGAL DESCRIPTION & CK DIGIT

13.004-1-4.9 044200

Address: 10926 Brown School House Rd

Town of: Freedom

School: Yorkshire/pioneer

NYS Tax & Finance School District Code:

210 - 1 Family Res Roll Sect. 1

Parcel Acreage: 4.90

Account No.

Bank Code

CNTY 19,991,024 **Estimated State Aid:** 94,200

100.00

94,200

TOWN 101,000

PROPERTY TAXPAYER'S BILL OF RIGHTS

The Total Assessed Value of this property is:

The Uniform Percentage of Value used to establish assessments in your municipality was: The assessor estimates the Full Market Value of this property as of July 1, 2012 was:

If you feel your assessment is too high, you have the right to seek a reduction in the future. For further information, please talk to your assessor or go to www.cattco.org/real_property. Please note that the period for filing complaints

on the above assessment has passed.

For more information, call your assessor at 716/492-0961

Value Tax Purpose Full Value Estimate Value Exemption Exemption Tax Purpose Full Value Estimate

PROPERTY TAXES Taxing Purpose		Total Tax Levy	% Change From <u>Prior Year</u>	Taxable Assessed Value or Units	Rates per \$1000 or per Unit	Tax Amount
County Tax - 2014		974,852	6.0	94,200.00	8.311893	782.98
Medicaid		572,071	-1.1	94,200.00	4.877657	459.48
Town Tax - 2014		470,669	0.5	94,200.00	4.008312	377.58
Arcade Fire	TOTAL	51,819	8.6	94,200.00	.610259	57.49
If 65 or over, and this is your primary residence, you may be						
eligible for a Sr. Citizen exemption. You must apply by 3/1.						

Ff 280.00 Property description(s): 12 06 04

PENALTY SCHEDULE	Penalty/Interest	Amount	Total Due
Due By: 01/31/2014	0.00	1,677.53	1,677.53
02/28/2014	16.78	1,677.53	1,694.31
03/31/2014	33.55	1,677.53	1,711.08

TOTAL TAXES DUE

\$1,677.53

\$1,677.53

Apply For Third Party Notification By: 12/15/2014

CHECK BOX [] AND RETURN ENTIRE BILL FOR RECEIPT

Bill No. 000884 2014 TOWN & COUNTY TAXES 044200 13.004-1-4.9 RECEIVER'S STUB Town of: Freedom Pay By: 01/31/2014 **Bank Code** 0.00 1.677.53 1.677.53 School: Yorkshire/pioneer 02/28/2014 16.78 1,677.53 1,694.31 Property Address: 10926 Brown School House Rd TOTAL TAXES DUE 1,677.53 03/31/2014 1,711.08 33.55

Nadolny Norbert P 10926 Brown School House Rd Freedom, NY 14065



* For Fiscal Year 01/01/2014 to 12/31/2014

* Warrant Date 12/11/2013

Bill No. Sequence No.

000885

Page No.

787

1 of 1

MAKE CHECKS PAYABLE TO:

Freedom Tax Collector 1188 Eagle Street POB 89 Sandusky, NY 14133

716-492-0961 ext 1

TO PAY IN PERSON

Wed 1-4PM (Jan only)

Fri 9:00AM-1PM

Sat 9:00AM - Noon

1188 Eagle St Mon 9:00AM-1PM

Thurs 1-4PM (Jan only) & 6-9PM

044200 14.001-3-4

Address: Rte 98 Town of: Freedom

School: Yorkshire/pioneer

NYS Tax & Finance School District Code:

314 - Rural vac<10 Roll Sect. 1

SWIS S/B/L ADDRESS & LEGAL DESCRIPTION & CK DIGIT

Parcel Acreage:

6.22

Account No.

Bank Code

CNTY 19,991,024 **Estimated State Aid:**

TOWN 101,000

PROPERTY TAXPAYER'S BILL OF RIGHTS

Nagel John

705 Jewett-Holmwood Rd East Aurora, NY 14052

The Total Assessed Value of this property is:

10,100 The Uniform Percentage of Value used to establish assessments in your municipality was: 100.00 The assessor estimates the Full Market Value of this property as of July 1, 2012 was: 10,100

If you feel your assessment is too high, you have the right to seek a reduction in the future. For further information, please talk to your assessor or go to www.cattco.org/real_property. Please note that the period for filing complaints

on the above assessment has passed.

Exemption	<u>Value</u>	Tax Purpose	Full Value Estimate	Exemption	Value	Tax Purpose	Full Value Estimate

PROPERTY TAXE Taxing Purpose	<u>S</u>	Total Tax Levy	% Change From <u>Prior Year</u>	Taxable Assessed Value or Units	Rates per \$1000 or per Unit	Tax Amount	
County Tax - 2014		974,852	6.0	10,100.00	8.311893	83.95	
Medicaid		572,071	-1.1	10,100.00	4.877657	49.26	
Town Tax - 2014		470,669	0.5	10,100.00	4.008312	40.48	
Arcade Fire	TOTAL	51,819	8.6	10,100.00	.610259	6.16	
If 65 or over, and this is your primary residence, you may be							
eligible for a Sr. Citizen exemption. You must apply by 3/1.							
For more information, call your assessor at 716/492-0961							

Property description(s): 37 06 03

PENALTY SCHEDULE	Penalty/Interest	<u>Amount</u>	Total Due
Due By: 01/31/2014	0.00	179.85	179.85
02/28/2014	1.80	179.85	181.65
03/31/2014	3.60	179.85	183.45

TOTAL TAXES DUE

\$179.85

Apply For Third Party Notification By: 12/15/2014

CHECK BOX [] AND RETURN ENTIRE BILL FOR RECEIPT

Bill No. 2014 TOWN & COUNTY TAXES 000885 044200 RECEIVER'S STUB 14.001-3-4 Town of: Freedom Pay By: 01/31/2014 Bank Code 0.00 179.85 179.85 School: Yorkshire/pioneer 02/28/2014 1.80 179.85 181.65 Property Address: TOTAL TAXES DUE Rte 98 03/31/2014 179.85 183.45 3.60 \$179.85

Nagel John

705 Jewett-Holmwood Rd East Aurora, NY 14052



* For Fiscal Year 01/01/2014 to 12/31/2014

* Warrant Date 12/11/2013

Bill No. Sequence No.

6.95

000886 788

Page No. 1 of 1

MAKE CHECKS PAYABLE TO: Freedom Tax Collector

716-492-0961 ext 1

Sandusky, NY 14133

1188 Eagle Street POB 89

TO PAY IN PERSON

1188 Eagle St Mon 9:00AM-1PM

Wed 1-4PM (Jan only)

Thurs 1-4PM (Jan only) & 6-9PM

Fri 9:00AM-1PM Sat 9:00AM - Noon

Nagle Frederick W 1622 Cheney Rd Freedom, NY 14065

SWIS S/B/L ADDRESS & LEGAL DESCRIPTION & CK DIGIT

14.001-1-6.2 044200

Address: 1622 Cheney Rd

Town of: Freedom

School: Yorkshire/pioneer

NYS Tax & Finance School District Code:

210 - 1 Family Res Roll Sect. 1

137,600

100.00

137,600

Parcel Acreage: Account No.

Estimated State Aid:

Bank Code

CNTY 19,991,024

TOWN 101,000

PROPERTY TAXPAYER'S BILL OF RIGHTS

The Total Assessed Value of this property is:

The Uniform Percentage of Value used to establish assessments in your municipality was:

The assessor estimates the Full Market Value of this property as of July 1, 2012 was:

If you feel your assessment is too high, you have the right to seek a reduction in the future. For further information, please talk to your assessor or go to www.cattco.org/real_property. Please note that the period for filing complaints on the above assessment has passed.

Value Tax Purpose Full Value Estimate Value Exemption Exemption Tax Purpose Full Value Estimate

PROPERTY TAX	<u>ES</u>		% Change From	Taxable Assessed Value or Units	Rates per \$1000	
Taxing Purpose		Total Tax Levy	Prior Year	Tunus Tissessed (und of chills	or per Unit	Tax Amount
County Tax - 2014		974,852	6.0	137,600.00	8.311893	1,143.72
Medicaid		572,071	-1.1	137,600.00	4.877657	671.17
Town Tax - 2014		470,669	0.5	137,600.00	4.008312	551.54
Arcade Fire	TOTAL	51,819	8.6	137,600.00	.610259	83.97
If 65 or over, and this is your primary residence, you may be						
eligible for a Sr. Ci	tizen exemption	You must apply by 3/1.				
For more informati	on, call your ass	essor at 716/492-0961				

Property description(s): 06 06 04

renaity/interest	Amount	Total Due
0.00	2,450.40	2,450.40
24.50	2,450.40	2,474.90
49.01	2,450.40	2,499.41
	0.00 24.50	0.00 2,450.40 24.50 2,450.40

TOTAL TAXES DUE

\$2,450.40

000886

Apply For Third Party Notification By: 12/15/2014

Freedom

Yorkshire/pioneer

1622 Cheney Rd

CHECK BOX [] AND RETURN ENTIRE BILL FOR RECEIPT

2014 TOWN & COUNTY TAXES RECEIVER'S STUB

Pay By: 01/31/2014 0.00 2,450,40 2,450.40 02/28/2014 24.50 2,450.40 2,474.90 03/31/2014 49.01 2,450.40 2,499.41

Bank Code TOTAL TAXES DUE

Bill No.

\$2,450.40

044200 14.001-1-6.2

Nagle Frederick W 1622 Cheney Rd Freedom, NY 14065

Town of:

School:



* For Fiscal Year 01/01/2014 to 12/31/2014

* Warrant Date 12/11/2013

Bill No. Sequence No.

000888

Page No.

789 1 of 1

MAKE CHECKS PAYABLE TO:

Freedom Tax Collector 1188 Eagle Street POB 89 Sandusky, NY 14133

716-492-0961 ext 1

TO PAY IN PERSON

1188 Eagle St Mon 9:00AM-1PM

Wed 1-4PM (Jan only)

Thurs 1-4PM (Jan only) & 6-9PM

Fri 9:00AM-1PM

Sat 9:00AM - Noon

SWIS S/B/L ADDRESS & LEGAL DESCRIPTION & CK DIGIT

6.003-1-29.2 044200 Address: 11803 Rte 98 Town of: Freedom

Yorkshire/pioneer School:

NYS Tax & Finance School District Code:

270 - Mfg housing Roll Sect. 1 **Parcel Dimensions:** 120.00 X 167.00

Account No.

Bank Code

Estimated State Aid: 35,900

100.00

35,900

CNTY 19,991,024

TOWN 101,000

PROPERTY TAXPAYER'S BILL OF RIGHTS

11803 Rte 98 Freedom, NY 14065

The Total Assessed Value of this property is:

The Uniform Percentage of Value used to establish assessments in your municipality was:

Neamon Beverley A

The assessor estimates the Full Market Value of this property as of July 1, 2012 was:

If you feel your assessment is too high, you have the right to seek a reduction in the future. For further information, please talk to your assessor or go to www.cattco.org/real_property. Please note that the period for filing complaints

on the above assessment has passed.

Exemption	Value Tax Purpose	Full Value Estimate	<u>Exemption</u>	Value Tax Purpose	Full Value Estimate
Aged C/t	17,950 COUNTY	17,950	Aged C/t	17,950 TOWN	17,950

PROPERTY TAXE Taxing Purpose	E <u>S</u>	Total Tax Levy	% Change From Prior Year	Taxable Assessed Value or Units	Rates per \$1000 or per Unit	Tax Amount
County Tax - 2014		974,852	6.0	17,950.00	8.311893	149.20
Medicaid		572,071	-1.1	17,950.00	4.877657	87.55
Town Tax - 2014		470,669	0.5	17,950.00	4.008312	71.95
Arcade Fire	TOTAL	51,819	8.6	35,900.00	.610259	21.91
If 65 or over, and this is your primary residence, you may be						
eligible for a Sr. Citizen exemption. You must apply by 3/1.						
For more information, call your assessor at 716/492-0961						

Property description(s): 07 06 04

PENALTY SCHEDULE	Penalty/Interest	Amount	Total Due
Due By: 01/31/2014	0.00	330.61	330.61
02/28/2014	3.31	330.61	333.92
03/31/2014	6.61	330.61	337.22

TOTAL TAXES DUE

\$330.61

Apply For Third Party Notification By: 12/15/2014

CHECK BOX [] AND RETURN ENTIRE BILL FOR RECEIPT

Bill No. 000888 2014 TOWN & COUNTY TAXES 044200 6.003-1-29.2 RECEIVER'S STUB Freedom Town of: Pay By: 01/31/2014 **Bank Code** 0.00 330.61 330.61 School: Yorkshire/pioneer 02/28/2014 3.31 330.61 333.92 Property Address: 11803 Rte 98 TOTAL TAXES DUE 03/31/2014 330.61 337.22 6.61 \$330.61

Neamon Beverley A 11803 Rte 98 Freedom, NY 14065



* For Fiscal Year 01/01/2014 to 12/31/2014

* Warrant Date 12/11/2013

Bill No. Sequence No.

000889

Page No.

790 1 of 1

MAKE CHECKS PAYABLE TO:

Freedom Tax Collector 1188 Eagle Street POB 89 Sandusky, NY 14133

716-492-0961 ext 1

TO PAY IN PERSON

1188 Eagle St Mon 9:00AM-1PM Wed 1-4PM (Jan only)

Thurs 1-4PM (Jan only) & 6-9PM

Fri 9:00AM-1PM Sat 9:00AM - Noon

Neamon Beverley D 11803 Rte 98 Freedom, NY 14065

SWIS S/B/L ADDRESS & LEGAL DESCRIPTION & CK DIGIT

6.003-1-29.1 044200

Address: Rte 98 Town of: Freedom

School: Yorkshire/pioneer

NYS Tax & Finance School District Code:

5,600

100.00

314 - Rural vac<10 Roll Sect. 1 **Parcel Dimensions:** 120.00 X 167.00

Account No.

Bank Code

Estimated State Aid:

CNTY 19,991,024

TOWN 101,000

PROPERTY TAXPAYER'S BILL OF RIGHTS

The Total Assessed Value of this property is:

For more information, call your assessor at 716/492-0961

The Uniform Percentage of Value used to establish assessments in your municipality was:

The assessor estimates the Full Market Value of this property as of July 1, 2012 was: 5,600 If you feel your assessment is too high, you have the right to seek a reduction in the future. For further information,

please talk to your assessor or go to www.cattco.org/real_property. Please note that the period for filing complaints on the above assessment has passed.

Value Tax Purpose Full Value Estimate Value Exemption Exemption Tax Purpose Full Value Estimate

PROPERTY TAX Taxing Purpose	<u>ES</u>	Total Tax Levy	% Change From <u>Prior Year</u>	Taxable Assessed Value or Units	Rates per \$1000 or per Unit	Tax Amount
County Tax - 2014		974,852	6.0	5,600.00	8.311893	46.55
Medicaid		572,071	-1.1	5,600.00	4.877657	27.31
Town Tax - 2014		470,669	0.5	5,600.00	4.008312	22.45
Arcade Fire	TOTAL	51,819	8.6	5,600.00	.610259	3.42
If 65 or over, and the	nis is your prima	ry residence, you may be				
eligible for a Sr. Cit	tizen exemption.	You must apply by 3/1.				

Property description(s): 07 06 04

Total Due
3 99.73
3 100.73
3 101.72
/

TOTAL TAXES DUE

\$99.73

Apply For Third Party Notification By: 12/15/2014

CHECK BOX [] AND RETURN ENTIRE BILL FOR RECEIPT

Bill No. 2014 TOWN & COUNTY TAXES 000889 044200 6.003-1-29.1 RECEIVER'S STUB Town of: Freedom 99.73 Bank Code Pay By: 01/31/2014 0.00 99.73 School: Yorkshire/pioneer 02/28/2014 1.00 99.73 100.73 Property Address: TOTAL TAXES DUE Rte 98 03/31/2014 1.99 99.73 101.72 \$99.73

Neamon Beverley D 11803 Rte 98 Freedom, NY 14065



* For Fiscal Year 01/01/2014 to 12/31/2014

* Warrant Date 12/11/2013

Bill No. Sequence No.

000891 791

Page No. 1 of 1

MAKE CHECKS PAYABLE TO:

Freedom Tax Collector 1188 Eagle Street POB 89

716-492-0961 ext 1

Sandusky, NY 14133

TO PAY IN PERSON

1188 Eagle St Mon 9:00AM-1PM Wed 1-4PM (Jan only)

Thurs 1-4PM (Jan only) & 6-9PM

Fri 9:00AM-1PM Sat 9:00AM - Noon

Nelson James M Jr 11322 Rte 98 Freedom, NY 14065 SWIS S/B/L ADDRESS & LEGAL DESCRIPTION & CK DIGIT

14.001-3-2.2 044200 Address: 11322 Rte 98 Town of: Freedom

Yorkshire/pioneer School:

NYS Tax & Finance School District Code:

210 - 1 Family Res Roll Sect. 1 1.40

Parcel Acreage: Account No.

Bank Code

CNTY 19,991,024 **Estimated State Aid:**

58,000

100.00

TOWN 101,000

PROPERTY TAXPAYER'S BILL OF RIGHTS

The Total Assessed Value of this property is:

The Uniform Percentage of Value used to establish assessments in your municipality was:

The assessor estimates the Full Market Value of this property as of July 1, 2012 was: 58,000 If you feel your assessment is too high, you have the right to seek a reduction in the future. For further information, please talk to your assessor or go to www.cattco.org/real_property. Please note that the period for filing complaints

on the above assessment has passed.

For more information, call your assessor at 716/492-0961

Value Tax Purpose Full Value Estimate Value Exemption Exemption Tax Purpose Full Value Estimate

PROPERTY TAX Taxing Purpose	ŒS	Total Tax Levy	% Change From Prior Year	Taxable Assessed Value or Units	Rates per \$1000 or per Unit	Tax Amount
Taxing Ful pose		Total Tax Levy	riioi ieai		or per Cint	1 ax Amount
County Tax - 2014		974,852	6.0	58,000.00	8.311893	482.09
Medicaid		572,071	-1.1	58,000.00	4.877657	282.90
Town Tax - 2014		470,669	0.5	58,000.00	4.008312	232.48
Arcade Fire	TOTAL	51,819	8.6	58,000.00	.610259	35.40
Light	TOTAL	2,500	0.0	58,000.00	.245637	14.25
If 65 or over, and this is your primary residence, you may be						
eligible for a Sr. Citizen exemption. You must apply by 3/1.						

Property description(s): 37 06 03

renaity/interest	Amount	Total Due
0.00	1,047.12	1,047.12
10.47	1,047.12	1,057.59
20.94	1,047.12	1,068.06
	0.00 10.47	10.47 1,047.12

TOTAL TAXES DUE

\$1,047.12

Apply For Third Party Notification By: 12/15/2014

CHECK BOX [] AND RETURN ENTIRE BILL FOR RECEIPT

Bill No. 000891 2014 TOWN & COUNTY TAXES 044200 14.001-3-2.2 RECEIVER'S STUB Town of: Freedom Pay By: 01/31/2014 Bank Code 0.00 1.047.12 1.047.12 School: Yorkshire/pioneer 02/28/2014 10.47 1,047.12 1,057.59 11322 Rte 98 Property Address: TOTAL TAXES DUE 1,047.12 03/31/2014 20.94 1,068.06 \$1,047.12

Nelson James M Jr 11322 Rte 98 Freedom, NY 14065



* For Fiscal Year 01/01/2014 to 12/31/2014

* Warrant Date 12/11/2013

Bill No. Sequence No.

000892

Page No.

792 1 of 1

MAKE CHECKS PAYABLE TO:

Freedom Tax Collector

Sandusky, NY 14133

716-492-0961 ext 1

1188 Eagle Street POB 89

TO PAY IN PERSON 1188 Eagle St Mon 9:00AM-1PM

> Wed 1-4PM (Jan only) Thurs 1-4PM (Jan only) & 6-9PM

Fri 9:00AM-1PM

Sat 9:00AM - Noon

Nelson James Sr 608 Flagler Ave Edgewater, FL 32132 SWIS S/B/L ADDRESS & LEGAL DESCRIPTION & CK DIGIT

044200 14.001-3-2.1 Address: 11346 Rte 98 Town of: Freedom

Yorkshire/pioneer School:

NYS Tax & Finance School District Code:

14,400

100.00

14,400

270 - Mfg housing Roll Sect. 1 Parcel Acreage: 1.00

Account No.

Bank Code

Estimated State Aid:

CNTY 19,991,024

TOWN 101,000

PROPERTY TAXPAYER'S BILL OF RIGHTS

The Total Assessed Value of this property is:

The Uniform Percentage of Value used to establish assessments in your municipality was: The assessor estimates the Full Market Value of this property as of July 1, 2012 was:

If you feel your assessment is too high, you have the right to seek a reduction in the future. For further information, please talk to your assessor or go to www.cattco.org/real_property. Please note that the period for filing complaints

on the above assessment has passed.

Exemption	Value	Tax Purpose	Full Value Estimate	Exemption	Value	Tax Purpose	Full Value Estimate
Exchiption	v aruc	Tux Turpose	I dii value Estillate	Excliption	v aruc	Tax Turpose	Tull value Estillate

PROPERTY TA Taxing Purpose		Total Tax Levy	% Change From <u>Prior Year</u>	Taxable Assessed Value or Units	Rates per \$1000 or per Unit	Tax Amount
County Tax - 201	4	974,852	6.0	14,400.00	8.311893	119.69
Medicaid		572,071	-1.1	14,400.00	4.877657	70.24
Town Tax - 2014		470,669	0.5	14,400.00	4.008312	57.72
School Relevy						218.42
Arcade Fire	TOTAL	51,819	8.6	14,400.00	.610259	8.79
Light	TOTAL	2,500	0.0	14,400.00	.245637	3.54
If 65 or over, and	this is your prima	ary residence, you may be				

eligible for a Sr. Citizen exemption. You must apply by 3/1. For more information, call your assessor at 716/492-0961

Taxes from one or more prior levies remain due and owing as of 12/10/12. For payment information contact the County Treasurers

Office at 716/701-3296 or 716/938-2290.

CONTINUED FAILURE TO PAY ALL OF THE TAXES LEVIED AGAINST THE

Property description(s): 37 06 03

PENALTY SCHEDULE	Penalty/Interest Amount		Total Due	ТОТА
Due By: 01/31/2014	0.00	478.40	478.40	TOTA
02/28/2014	4.78	478.40	483.18	
03/31/2014	9.57	478.40	487.97	

AL TAXES DUE

\$478.40

Apply For Third Party Notification By: 12/15/2014

CHECK BOX [] AND RETURN ENTIRE BILL FOR RECEIPT

Town of:	Freedom	2014 TOWN & C RECEIVER'S		XES		Bill No. 044200	000892 14.001-3-2.1
School: Property Address:	Yorkshire/pioneer 11346 Rte 98	Pay By: 01/31/2014 02/28/2014 03/31/2014	0.00 4.78 9.57	478.40 478.40 478.40	478.40 483.18 487.97	Bank Code TOTAL	e TAXES DUE \$478.40
Nelson James S	Sr					** Prior T	Taxes Due **

Nelson James Sr 608 Flagler Ave Edgewater, FL 32132



* For Fiscal Year 01/01/2014 to 12/31/2014

* Warrant Date 12/11/2013

Bill No. Sequence No.

Page No.

MAKE CHECKS PAYABLE TO:

Freedom Tax Collector 1188 Eagle Street POB 89 Sandusky, NY 14133

716-492-0961 ext 1

TO PAY IN PERSON

1188 Eagle St Mon 9:00AM-1PM Wed 1-4PM (Jan only)

Thurs 1-4PM (Jan only) & 6-9PM

Fri 9:00AM-1PM Sat 9:00AM - Noon

Nelson Michael C PO Box 69 Freedom, NY 14065 SWIS S/B/L ADDRESS & LEGAL DESCRIPTION & CK DIGIT

044200 14.019-1-10

Address: 10616 Crystal Lake Rd

Town of: Freedom

School: Yorkshire/pioneer

NYS Tax & Finance School District Code:

210 - 1 Family Res Roll Sect. 1 **Parcel Dimensions:** 63.00 X 82.00

Account No.

Bank Code

Estimated State Aid:

CNTY 19,991,024

55,600

100.00

55,600

TOWN 101,000

PROPERTY TAXPAYER'S BILL OF RIGHTS

The Total Assessed Value of this property is:

The Uniform Percentage of Value used to establish assessments in your municipality was:

The assessor estimates the Full Market Value of this property as of July 1, 2012 was:

If you feel your assessment is too high, you have the right to seek a reduction in the future. For further information, please talk to your assessor or go to www.cattco.org/real_property. Please note that the period for filing complaints on the above assessment has passed.

For more information, call your assessor at 716/492-0961

Value Tax Purpose Full Value Estimate Value Exemption Exemption Tax Purpose Full Value Estimate 13,900 COUNTY/TOWN Cvet C/t 13,900

PROPERTY TAXES Taxing Purpose		Total Tax Levy	% Change From <u>Prior Year</u>	Taxable Assessed Value or Units	Rates per \$1000 or per Unit	Tax Amount	
County Tax - 2014		974,852	6.0	41,700.00	8.311893	346.61	
Medicaid		572,071	-1.1	41,700.00	4.877657	203.40	
Town Tax - 2014		470,669	0.5	41,700.00	4.008312	167.15	
Famersville Fire T	OTAL	20,463	15.3	55,600.00	1.016363	56.51	
If 65 or over, and this is y	If 65 or over, and this is your primary residence, you may be						
eligible for a Sr. Citizen exemption. You must apply by 3/1.							

Property description(s): 19 06 03

Penaity/Interest	<u>Amount</u>	<u> 1 otal Due</u>
0.00	773.67	773.67
7.74	773.67	781.41
15.47	773.67	789.14
	0.00 7.74	0.00 773.67 7.74 773.67

TOTAL TAXES DUE

\$773.67

Apply For Third Party Notification By: 12/15/2014

CHECK BOX [] AND RETURN ENTIRE BILL FOR RECEIPT

Bill No. 2014 TOWN & COUNTY TAXES 000893 044200 RECEIVER'S STUB 14.019-1-10 Freedom Town of: Pay By: 01/31/2014 **Bank Code** 0.00 773.67 773.67 School: Yorkshire/pioneer 02/28/2014 7.74 773.67 781.41 Property Address: 10616 Crystal Lake Rd TOTAL TAXES DUE 03/31/2014 15.47 789.14 773.67 \$773.67

Nelson Michael C PO Box 69 Freedom, NY 14065



* For Fiscal Year 01/01/2014 to 12/31/2014

* Warrant Date 12/11/2013

Bill No. Sequence No.

000894

Page No.

794 1 of 1

MAKE CHECKS PAYABLE TO:

Freedom Tax Collector 1188 Eagle Street POB 89 Sandusky, NY 14133

716-492-0961 ext 1

TO PAY IN PERSON

1188 Eagle St Mon 9:00AM-1PM Wed 1-4PM (Jan only)

Thurs 1-4PM (Jan only) & 6-9PM

Fri 9:00AM-1PM Sat 9:00AM - Noon

School: Yorkshire/pioneer

14.019-1-11

Freedom

NYS Tax & Finance School District Code:

22,700

SWIS S/B/L ADDRESS & LEGAL DESCRIPTION & CK DIGIT

10600 Crystal Lake Rd

312 - Vac w/imprv Roll Sect. 1

Parcel Dimensions: 73.80 X 85.00

Account No.

Bank Code

044200

Address:

Town of:

Estimated State Aid:

CNTY 19,991,024

TOWN 101,000

PROPERTY TAXPAYER'S BILL OF RIGHTS

PO Box 69

Nelson Michael C

Freedom, NY 14065-0069

The Total Assessed Value of this property is:

The Uniform Percentage of Value used to establish assessments in your municipality was: 100.00 The assessor estimates the Full Market Value of this property as of July 1, 2012 was: 22,700

If you feel your assessment is too high, you have the right to seek a reduction in the future. For further information, please talk to your assessor or go to www.cattco.org/real_property. Please note that the period for filing complaints

on the above assessment has passed.

Exemption	Value	Tax Purpose	Full Value Estimate	Exemption	Value	Tax Purpose	Full Value Estimate

PROPERTY TAXES Taxing Purpose	Total Tax Levy	% Change From <u>Prior Year</u>	Taxable Assessed Value or Units	Rates per \$1000 or per Unit	Tax Amount
County Tax - 2014	974,852	6.0	22,700.00	8.311893	188.68
Medicaid	572,071	-1.1	22,700.00	4.877657	110.72
Town Tax - 2014	470,669	0.5	22,700.00	4.008312	90.99
Famersville Fire TOTAL	20,463	15.3	22,700.00	1.016363	23.07
If 65 or over, and this is your prin	mary residence, you may be				
eligible for a Sr. Citizen exemption	on. You must apply by 3/1.				
For more information, call your a	assessor at 716/492-0961				

Property description(s): 19 06 03

PENALTY SCHEDULE	Penalty/Interest	<u>Amount</u>	Total Due	,
Due By: 01/31/2014	0.00	413.46	413.46	
02/28/2014	4.13	413.46	417.59	
03/31/2014	8.27	413.46	421.73	

TOTAL TAXES DUE

\$413.46

Apply For Third Party Notification By: 12/15/2014

CHECK BOX [] AND RETURN ENTIRE BILL FOR RECEIPT

		2014 TOWN & (COUNTY TA	XES		Bill No.	000894
Town of:	Freedom	RECEIVER'S	STUB			044200	14.019-1-11
School:	Yorkshire/pioneer	Pay By: 01/31/2014	0.00	413.46	413.46	Bank Code	
Property Address:	10600 Crystal Lake Rd	02/28/2014	4.13	413.46	417.59	TOTAL T	TAXES DUE
• •		03/31/2014	8.27	413.46	421.73		\$413.46

Nelson Michael C PO Box 69

Freedom, NY 14065-0069



* For Fiscal Year 01/01/2014 to 12/31/2014

* Warrant Date 12/11/2013

Bill No. Sequence No.

000895

795

Page No. 1 of 1

MAKE CHECKS PAYABLE TO:

Freedom Tax Collector 1188 Eagle Street POB 89 Sandusky, NY 14133

716-492-0961 ext 1

TO PAY IN PERSON

1188 Eagle St Mon 9:00AM-1PM

Wed 1-4PM (Jan only)

Thurs 1-4PM (Jan only) & 6-9PM

Fri 9:00AM-1PM Sat 9:00AM - Noon

Nelson Michael C PO Box 69

Freedom, NY 14065

SWIS S/B/L ADDRESS & LEGAL DESCRIPTION & CK DIGIT

14.019-1-13 044200

Address: 10594 Crystal Lake Rd

Town of: Freedom

School: Yorkshire/pioneer

NYS Tax & Finance School District Code:

65,000

100.00

65,000

210 - 1 Family Res Roll Sect. 1 **Parcel Dimensions:** 49.50 X 185.00

Account No.

Bank Code

Estimated State Aid:

CNTY 19,991,024

TOWN 101,000

PROPERTY TAXPAYER'S BILL OF RIGHTS

The Total Assessed Value of this property is:

The Uniform Percentage of Value used to establish assessments in your municipality was:

For more information, call your assessor at 716/492-0961

The assessor estimates the Full Market Value of this property as of July 1, 2012 was:

If you feel your assessment is too high, you have the right to seek a reduction in the future. For further information, please talk to your assessor or go to www.cattco.org/real_property. Please note that the period for filing complaints on the above assessment has passed.

Value Tax Purpose Full Value Estimate Value Exemption Exemption Tax Purpose Full Value Estimate

PROPERTY TAXES			% Change From	Taxable Assessed Value or Units	Rates per \$1000			
Taxing Purpose		Total Tax Levy	Prior Year		or per Unit	Tax Amount		
County Tax - 2014		974,852	6.0	65,000.00	8.311893	540.27		
Medicaid		572,071	-1.1	65,000.00	4.877657	317.05		
Town Tax - 2014		470,669	0.5	65,000.00	4.008312	260.54		
Famersville Fire	TOTAL	20,463	15.3	65,000.00	1.016363	66.06		
If 65 or over, and this is your primary residence, you may be								
eligible for a Sr. Citizen exemption. You must apply by 3/1.								

Property description(s): 19 06 03

<u>ie</u> то
$\frac{16}{.92}$ TO'
.76
.60

TAL TAXES DUE

\$1,183.92

Apply For Third Party Notification By: 12/15/2014

CHECK BOX [] AND RETURN ENTIRE BILL FOR RECEIPT

Bill No. 000895 2014 TOWN & COUNTY TAXES 044200 RECEIVER'S STUB 14.019-1-13 Town of: Freedom Pay By: 01/31/2014 **Bank Code** 0.00 1.183.92 1.183.92 School: Yorkshire/pioneer 02/28/2014 11.84 1,183.92 1,195.76 Property Address: 10594 Crystal Lake Rd TOTAL TAXES DUE 03/31/2014 1,183.92 1,207.60 23.68 \$1,183.92

Nelson Michael C PO Box 69 Freedom, NY 14065



* For Fiscal Year 01/01/2014 to 12/31/2014

* Warrant Date 12/11/2013

Bill No. Sequence No.

000897

Page No.

796 1 of 1

MAKE CHECKS PAYABLE TO:

Freedom Tax Collector 1188 Eagle Street POB 89 Sandusky, NY 14133

716-492-0961 ext 1

TO PAY IN PERSON

1188 Eagle St Mon 9:00AM-1PM

Wed 1-4PM (Jan only)

Thurs 1-4PM (Jan only) & 6-9PM

Fri 9:00AM-1PM Sat 9:00AM - Noon

Newhand Michael B 416 Freedom Rd PO Box 101 Freedom, NY 14065 SWIS S/B/L ADDRESS & LEGAL DESCRIPTION & CK DIGIT

14.002-1-6 044200 Address:

416 Freedom Rd

Town of: Freedom

Yorkshire/pioneer School:

NYS Tax & Finance School District Code:

61.900

100.00

61.900

210 - 1 Family Res Roll Sect. 1

Parcel Dimensions: 315.00 X 85.00

Account No.

Bank Code

Estimated State Aid:

CNTY 19,991,024

TOWN 101,000

PROPERTY TAXPAYER'S BILL OF RIGHTS

The Total Assessed Value of this property is:

The Uniform Percentage of Value used to establish assessments in your municipality was:

The assessor estimates the Full Market Value of this property as of July 1, 2012 was:

If you feel your assessment is too high, you have the right to seek a reduction in the future. For further information, please talk to your assessor or go to www.cattco.org/real_property. Please note that the period for filing complaints

on the above assessment has passed.

For more information, call your assessor at 716/492-0961

Value Tax Purpose Full Value Estimate Value Exemption Exemption Tax Purpose Full Value Estimate

PROPERTY TAX Taxing Purpose	<u>XES</u>	Total Tax Levy	% Change From <u>Prior Year</u>	Taxable Assessed Value or Units	Rates per \$1000 or per Unit	Tax Amount
County Tax - 2014	1	974,852	6.0	61,900.00	8.311893	514.51
Medicaid		572,071	-1.1	61,900.00	4.877657	301.93
Town Tax - 2014		470,669	0.5	61,900.00	4.008312	248.11
Arcade Fire	TOTAL	51,819	8.6	61,900.00	.610259	37.78
If 65 or over, and	this is your prima	ry residence, you may be				
eligible for a Sr. C	itizen exemption	You must apply by 3/1.				

Property description(s): 13 06 03

Penaity/Interest	<u>Amount</u>	<u> 1 otai Due</u>
0.00	1,102.33	1,102.33
11.02	1,102.33	1,113.35
22.05	1,102.33	1,124.38
	0.00 11.02	0.00 1,102.33 11.02 1,102.33

TOTAL TAXES DUE

\$1,102.33

Apply For Third Party Notification By: 12/15/2014

CHECK BOX [] AND RETURN ENTIRE BILL FOR RECEIPT

Bill No. 2014 TOWN & COUNTY TAXES 000897 044200 RECEIVER'S STUB 14.002-1-6 Town of: Freedom Pay By: 01/31/2014 **Bank Code** 0.00 1.102.33 1.102.33 School: Yorkshire/pioneer 02/28/2014 11.02 1,102.33 1,113.35 Property Address: TOTAL TAXES DUE 416 Freedom Rd 03/31/2014 22.05 1,102.33 1,124.38 \$1,102.33

Newhand Michael B 416 Freedom Rd PO Box 101 Freedom, NY 14065



* For Fiscal Year 01/01/2014 to 12/31/2014

* Warrant Date 12/11/2013

Bill No. Sequence No.

000898

Page No.

797 1 of 1

MAKE CHECKS PAYABLE TO:

Freedom Tax Collector 1188 Eagle Street POB 89 Sandusky, NY 14133

716-492-0961 ext 1

TO PAY IN PERSON

1188 Eagle St Mon 9:00AM-1PM Wed 1-4PM (Jan only)

Thurs 1-4PM (Jan only) & 6-9PM

Fri 9:00AM-1PM

Sat 9:00AM - Noon

Newland Donald D Newland Jeffrey B 1564 Edmunds Rd Freedom, NY 14065 SWIS S/B/L ADDRESS & LEGAL DESCRIPTION & CK DIGIT

14.001-1-20.1 044200

Address: 11085 Maple Grove Rd

Town of: Freedom

School: Yorkshire/pioneer

NYS Tax & Finance School District Code:

122,500

100.00

122,500

112 - Dairy farm Roll Sect. 1

Parcel Acreage: 73.00

Account No.

Bank Code

Estimated State Aid:

CNTY 19,991,024

TOWN 101,000

PROPERTY TAXPAYER'S BILL OF RIGHTS

The Total Assessed Value of this property is:

For more information, call your assessor at 716/492-0961

The Uniform Percentage of Value used to establish assessments in your municipality was: The assessor estimates the Full Market Value of this property as of July 1, 2012 was:

If you feel your assessment is too high, you have the right to seek a reduction in the future. For further information, please talk to your assessor or go to www.cattco.org/real_property. Please note that the period for filing complaints on the above assessment has passed.

Value Tax Purpose Full Value Estimate Value Exemption Exemption Tax Purpose Full Value Estimate

PROPERTY TAX Taxing Purpose	<u>XES</u>	Total Tax Levy	% Change From <u>Prior Year</u>	Taxable Assessed Value or Units	Rates per \$1000 or per Unit	Tax Amount
County Tax - 2014	1	974,852	6.0	122,500.00	8.311893	1,018.21
Medicaid		572,071	-1.1	122,500.00	4.877657	597.51
Town Tax - 2014		470,669	0.5	122,500.00	4.008312	491.02
Arcade Fire	TOTAL	51,819	8.6	122,500.00	.610259	74.76
If 65 or over, and	this is your prima	ry residence, you may be				
eligible for a Sr. C	itizen exemption	You must apply by 3/1.				

Property description(s): 36 06 03

Penaity/Interest	Amount	<u> 1 otai Due</u>
0.00	2,181.50	2,181.50
21.82	2,181.50	2,203.32
43.63	2,181.50	2,225.13
	0.00 21.82	0.00 2,181.50 21.82 2,181.50

TOTAL TAXES DUE

43.63

\$2,181.50

000898

\$2,181.50

Apply For Third Party Notification By: 12/15/2014

2,225.13

CHECK BOX [] AND RETURN ENTIRE BILL FOR RECEIPT

Bill No. 2014 TOWN & COUNTY TAXES 044200 14.001-1-20.1 RECEIVER'S STUB Town of: Freedom Pay By: 01/31/2014 Bank Code 0.00 2.181.50 2.181.50 School: Yorkshire/pioneer 02/28/2014 21.82 2,181.50 2,203.32 Property Address: 11085 Maple Grove Rd TOTAL TAXES DUE

03/31/2014

Newland Donald D Newland Jeffrev B 1564 Edmunds Rd Freedom, NY 14065



2,181.50

* For Fiscal Year 01/01/2014 to 12/31/2014

* Warrant Date 12/11/2013

Bill No. Sequence No.

000899

Page No.

798 1 of 1

MAKE CHECKS PAYABLE TO:

Freedom Tax Collector

Sandusky, NY 14133 716-492-0961 ext 1

1188 Eagle Street POB 89

TO PAY IN PERSON

1188 Eagle St Mon 9:00AM-1PM

Wed 1-4PM (Jan only)

Thurs 1-4PM (Jan only) & 6-9PM

Fri 9:00AM-1PM Sat 9:00AM - Noon

Newland Donald D Newland Jeffrey B 1564 Edmunds Rd Freedom, NY 14065

SWIS S/B/L ADDRESS & LEGAL DESCRIPTION & CK DIGIT

14.003-1-2 044200

Address: 1564 Edmunds Rd

Town of: Freedom

School: Yorkshire/pioneer

NYS Tax & Finance School District Code:

288,800

100.00

Tax Purpose

112 - Dairy farm Roll Sect. 1

Parcel Acreage: 243.35

Account No.

Bank Code

Estimated State Aid:

Value

CNTY 19,991,024

TOWN 101,000

Full Value Estimate

PROPERTY TAXPAYER'S BILL OF RIGHTS

The Total Assessed Value of this property is:

The Uniform Percentage of Value used to establish assessments in your municipality was: The assessor estimates the Full Market Value of this property as of July 1, 2012 was:

288,800 If you feel your assessment is too high, you have the right to seek a reduction in the future. For further information, please talk to your assessor or go to www.cattco.org/real_property. Please note that the period for filing complaints

Exemption

on the above assessment has passed.

Value Tax Purpose Full Value Estimate Exemption Ag Dist 87,608 CO/TOWN/SCH 87,608

PROPERTY TAXI Taxing Purpose	E <u>S</u>	Total Tax Levy	% Change From <u>Prior Year</u>	Taxable Assessed Value or Units	Rates per \$1000 or per Unit	Tax Amount	
County Tax - 2014		974,852	6.0	201,192.00	8.311893	1,672.29	
Medicaid		572,071	-1.1	201,192.00	4.877657	981.35	
Town Tax - 2014		470,669	0.5	201,192.00	4.008312	806.44	
Arcade Fire	TOTAL	51,819	8.6	288,800.00	.610259	176.24	
If 65 or over, and this is your primary residence, you may be							

MAY BE SUBJECT TO PAYMENT UNDER AG DIST LAW UNTIL 2017

eligible for a Sr. Citizen exemption. You must apply by 3/1. For more information, call your assessor at 716/492-0961

Property description(s): 04/05 06 04

Penaity/Interest	<u>Amount</u>	<u> 1 otai Due</u>
0.00	3,636.32	3,636.32
36.36	3,636.32	3,672.68
72.73	3,636.32	3,709.05
	0.00 36.36	0.00 3,636.32 36.36 3,636.32

TOTAL TAXES DUE

\$3,636.32

Apply For Third Party Notification By: 12/15/2014

Freedom

Yorkshire/pioneer

1564 Edmunds Rd

CHECK BOX [] AND RETURN ENTIRE BILL FOR RECEIPT

2014 TOWN & COUNTY TAXES RECEIVER'S STUB

Pay By: 01/31/2014 0.00 3,636,32 3,636.32 02/28/2014 36.36 3,636.32 03/31/2014 72.73 3.636.32

3,672.68 3,709.05

Bank Code TOTAL TAXES DUE

Bill No.

044200

\$3,636.32

000899

14.003-1-2

Newland Donald D Newland Jeffrev B 1564 Edmunds Rd Freedom, NY 14065

Town of:

School:



* For Fiscal Year 01/01/2014 to 12/31/2014

* Warrant Date 12/11/2013

Bill No. Sequence No.

000900 799

Page No.

1 of 1

MAKE CHECKS PAYABLE TO:

Freedom Tax Collector 1188 Eagle Street POB 89 Sandusky, NY 14133

716-492-0961 ext 1

TO PAY IN PERSON

1188 Eagle St Mon 9:00AM-1PM

Wed 1-4PM (Jan only)

Thurs 1-4PM (Jan only) & 6-9PM

Fri 9:00AM-1PM Sat 9:00AM - Noon

Newland Douglas Newland Jennifer 10300 Sandbank Rd Freedom, NY 14065

SWIS S/B/L ADDRESS & LEGAL DESCRIPTION & CK DIGIT

23.001-1-19.5 044200

Address: 10300 Sandbank Rd

Town of: Freedom

School: Yorkshire/pioneer

NYS Tax & Finance School District Code:

210 - 1 Family Res Roll Sect. 1

62,600

100.00

62,600

Parcel Acreage:

Account No.

Bank Code

CNTY 19,991,024 **Estimated State Aid:**

4.25

TOWN 101,000

PROPERTY TAXPAYER'S BILL OF RIGHTS

The Total Assessed Value of this property is:

The Uniform Percentage of Value used to establish assessments in your municipality was:

The assessor estimates the Full Market Value of this property as of July 1, 2012 was:

If you feel your assessment is too high, you have the right to seek a reduction in the future. For further information, please talk to your assessor or go to www.cattco.org/real_property. Please note that the period for filing complaints

on the above assessment has passed.

Exemption	Value	Tax Purpose	Full Value Estimate	Exemption	Value	Tax Purpose	Full Value Estimate
Exchiption	v aruc	Tux Turpose	I dii value Estillate	Excliption	v aruc	Tax Turpose	Tull value Estillate

PROPERTY TAXES Taxing Purpose	<u>3</u>	Total Tax Levy	% Change From <u>Prior Year</u>	Taxable Assessed Value or Units	Rates per \$1000 or per Unit	Tax Amount	
County Tax - 2014		974,852	6.0	62,600.00	8.311893	520.32	
Medicaid		572,071	-1.1	62,600.00	4.877657	305.34	
Town Tax - 2014		470,669	0.5	62,600.00	4.008312	250.92	
School Relevy						501.51	
Famersville Fire	TOTAL	20,463	15.3	62,600.00	1.016363	63.62	
If 65 or over, and this is your primary residence, you may be							
eligible for a Sr. Citizen exemption. You must apply by 3/1.							
For more information	call your acce	ssor at 716/492-0961					

Property description(s): 34 06 03

OLE <u>renaity/interest</u>	Amount	1 otai Due
0.00	1,641.71	1,641.71
16.42	1,641.71	1,658.13
32.83	1,641.71	1,674.54
	0.00 16.42	0.00 1,641.71 16.42 1,641.71

TOTAL TAXES DUE

\$1,641.71

Apply For Third Party Notification By: 12/15/2014

CHECK BOX [] AND RETURN ENTIRE BILL FOR RECEIPT

Bill No. 000900 2014 TOWN & COUNTY TAXES 044200 23.001-1-19.5 RECEIVER'S STUB Town of: Freedom Pay By: 01/31/2014 **Bank Code** 0.00 1.641.71 1.641.71 School: Yorkshire/pioneer 02/28/2014 16.42 1,641.71 1,658.13 Property Address: 10300 Sandbank Rd TOTAL TAXES DUE 03/31/2014 32.83 1,641.71 1,674.54 \$1,641.71

Newland Douglas Newland Jennifer 10300 Sandbank Rd Freedom, NY 14065



* For Fiscal Year 01/01/2014 to 12/31/2014

* Warrant Date 12/11/2013

Bill No. Sequence No.

000901

Page No.

800 1 of 1

MAKE CHECKS PAYABLE TO:

Freedom Tax Collector

716-492-0961 ext 1

Sandusky, NY 14133

1188 Eagle Street POB 89

TO PAY IN PERSON

1188 Eagle St Mon 9:00AM-1PM Wed 1-4PM (Jan only)

Thurs 1-4PM (Jan only) & 6-9PM

Fri 9:00AM-1PM Sat 9:00AM - Noon

Newland Douglas T Newland Jennifer L 10300 Sandbank Rd Freedom, NY 14065

SWIS S/B/L ADDRESS & LEGAL DESCRIPTION & CK DIGIT

23.001-1-19.8 044200 Address: Sandbank Rd Town of: Freedom

Yorkshire/pioneer School:

NYS Tax & Finance School District Code:

314 - Rural vac<10 Roll Sect. 1

6.80

Parcel Acreage: Account No.

Bank Code

CNTY 19,991,024 **Estimated State Aid:**

9,100

9,100

100.00

TOWN 101,000

PROPERTY TAXPAYER'S BILL OF RIGHTS

The Total Assessed Value of this property is:

The Uniform Percentage of Value used to establish assessments in your municipality was:

The assessor estimates the Full Market Value of this property as of July 1, 2012 was:

If you feel your assessment is too high, you have the right to seek a reduction in the future. For further information, please talk to your assessor or go to www.cattco.org/real_property. Please note that the period for filing complaints on the above assessment has passed.

Value Tax Purpose Full Value Estimate Value Exemption Exemption Tax Purpose Full Value Estimate

PROPERTY TAXES		% Change From	Taxable Assessed Value or Units	Rates per \$1000		
Taxing Purpose	Total Tax Levy	Prior Year		or per Unit	Tax Amount	
County Tax - 2014	974,852	6.0	9,100.00	8.311893	75.64	
Medicaid	572,071	-1.1	9,100.00	4.877657	44.39	
Town Tax - 2014	470,669	0.5	9,100.00	4.008312	36.48	
School Relevy					138.03	
Famersville Fire TOTAL	20,463	15.3	9,100.00	1.016363	9.25	
If 65 or over, and this is your primary residence, you may be						
eligible for a Sr. Citizen exemption. You must apply by 3/1.						

Ff 440.30 Property description(s): 34 06 03

For more information, call your assessor at 716/492-0961

PENALTY SCHEDULE	Penalty/Interest	Amount	Total Due
Due By: 01/31/2014	0.00	303.79	303.79
02/28/2014	3.04	303.79	306.83
03/31/2014	6.08	303.79	309.87

TOTAL TAXES DUE

\$303.79

Apply For Third Party Notification By: 12/15/2014

CHECK BOX [] AND RETURN ENTIRE BILL FOR RECEIPT

Bill No. 000901 2014 TOWN & COUNTY TAXES 044200 23.001-1-19.8 RECEIVER'S STUB Town of: Freedom Pay By: 01/31/2014 **Bank Code** 0.00 303.79 303.79 School: Yorkshire/pioneer 02/28/2014 3.04 303.79 306.83 Property Address: Sandbank Rd TOTAL TAXES DUE 03/31/2014 6.08 303.79 309.87 \$303.79

Newland Douglas T Newland Jennifer L 10300 Sandbank Rd Freedom, NY 14065



* For Fiscal Year 01/01/2014 to 12/31/2014

* Warrant Date 12/11/2013

Bill No. Sequence No.

000902 801

Page No.

1 of 1

MAKE CHECKS PAYABLE TO:

Freedom Tax Collector 1188 Eagle Street POB 89 Sandusky, NY 14133

716-492-0961 ext 1

TO PAY IN PERSON

1188 Eagle St Mon 9:00AM-1PM Wed 1-4PM (Jan only)

Thurs 1-4PM (Jan only) & 6-9PM

Fri 9:00AM-1PM Sat 9:00AM - Noon

Newland Rick A 9877 Galen Hill Rd Freedom, NY 14065

SWIS S/B/L ADDRESS & LEGAL DESCRIPTION & CK DIGIT

6.003-4-28 044200 Address: Sunrise Ln Town of: Freedom

Yorkshire/pioneer School:

NYS Tax & Finance School District Code:

8,900

8,900

100.00

314 - Rural vac<10 Roll Sect. 1 Parcel Acreage: 2.68

Account No.

Bank Code

Estimated State Aid:

CNTY 19,991,024

TOWN 101,000

PROPERTY TAXPAYER'S BILL OF RIGHTS

The Total Assessed Value of this property is:

The Uniform Percentage of Value used to establish assessments in your municipality was:

The assessor estimates the Full Market Value of this property as of July 1, 2012 was:

If you feel your assessment is too high, you have the right to seek a reduction in the future. For further information, please talk to your assessor or go to www.cattco.org/real_property. Please note that the period for filing complaints

on the above assessment has passed.

Exemption	Value	Tax Purpose	Full Value Estimate	Exemption	Value	Tax Purpose	Full Value Estimate
Exchiption	v aruc	Tux Turpose	I dii value Estillate	Excliption	v aruc	Tax Turpose	Tull value Estillate

PROPERTY TAX	<u>ES</u>		% Change From	Taxable Assessed Value or Units	Rates per \$1000	
Taxing Purpose		Total Tax Levy	Prior Year	Tunus Tassessed Value of Chills	or per Unit	Tax Amount
County Tax - 2014		974,852	6.0	8,900.00	8.311893	73.98
Medicaid		572,071	-1.1	8,900.00	4.877657	43.41
Town Tax - 2014		470,669	0.5	8,900.00	4.008312	35.67
Arcade Fire	TOTAL	51,819	8.6	8,900.00	.610259	5.43
If 65 or over, and this is your primary residence, you may be						
eligible for a Sr. Citizen exemption. You must apply by 3/1.						
For more information, call your assessor at 716/492-0961						

Property description(s): 32 06 03 Roger Abell Sd Lot 25

Penaity/Interest	Amount	<u> 1 otal Due</u>
0.00	158.49	158.49
1.58	158.49	160.07
3.17	158.49	161.66
	0.00 1.58	0.00 158.49 1.58 158.49

TOTAL TAXES DUE

\$158.49

Apply For Third Party Notification By: 12/15/2014

CHECK BOX [] AND RETURN ENTIRE BILL FOR RECEIPT

Bill No. 000902 2014 TOWN & COUNTY TAXES RECEIVER'S STUB 044200 6.003-4-28 Town of: Freedom Pay By: 01/31/2014 **Bank Code** 0.00 158.49 158.49 School: Yorkshire/pioneer 02/28/2014 1.58 158.49 160.07 Property Address: TOTAL TAXES DUE Sunrise Ln 03/31/2014 158.49 161.66 3.17 \$158.49

Newland Rick A 9877 Galen Hill Rd Freedom, NY 14065



* For Fiscal Year 01/01/2014 to 12/31/2014

* Warrant Date 12/11/2013

Bill No. Sequence No.

000903 802

Page No. 1 of 1

MAKE CHECKS PAYABLE TO:

Freedom Tax Collector 1188 Eagle Street POB 89 Sandusky, NY 14133

716-492-0961 ext 1

TO PAY IN PERSON

1188 Eagle St Mon 9:00AM-1PM Wed 1-4PM (Jan only)

Thurs 1-4PM (Jan only) & 6-9PM

Fri 9:00AM-1PM Sat 9:00AM - Noon

Newland Russ A 11318 Rte 98 Freedom, NY 14065

SWIS S/B/L ADDRESS & LEGAL DESCRIPTION & CK DIGIT

14.001-3-1.1 044200 Address: 11318 Rte 98 Town of: Freedom

School: Yorkshire/pioneer

NYS Tax & Finance School District Code:

38,100

100.00

38,100

210 - 1 Family Res Roll Sect. 1 Parcel Acreage: 1.20

Account No.

Bank Code

Estimated State Aid:

CNTY 19,991,024

TOWN 101,000

PROPERTY TAXPAYER'S BILL OF RIGHTS

The Total Assessed Value of this property is:

The Uniform Percentage of Value used to establish assessments in your municipality was:

The assessor estimates the Full Market Value of this property as of July 1, 2012 was:

If you feel your assessment is too high, you have the right to seek a reduction in the future. For further information, please talk to your assessor or go to www.cattco.org/real_property. Please note that the period for filing complaints on the above assessment has passed.

Value Tax Purpose Full Value Estimate Value Exemption Exemption Tax Purpose Full Value Estimate

PROPERTY TAX Taxing Purpose	<u>ES</u>	Total Tax Levy	% Change From Prior Year	Taxable Assessed Value or Units	Rates per \$1000 or per Unit	Tax Amount
					<u> </u>	
County Tax - 2014		974,852	6.0	38,100.00	8.311893	316.68
Medicaid		572,071	-1.1	38,100.00	4.877657	185.84
Town Tax - 2014		470,669	0.5	38,100.00	4.008312	152.72
Arcade Fire	TOTAL	51,819	8.6	38,100.00	.610259	23.25
If 65 or over, and this is your primary residence, you may be						
eligible for a Sr. Citizen exemption. You must apply by 3/1.						
For more information, call your assessor at 716/492-0961						

Property description(s): 37 06 03

Penaity/Interest	<u>Amount</u>	<u> 1 otai Due</u>
0.00	678.49	678.49
6.78	678.49	685.27
13.57	678.49	692.06
	0.00 6.78	0.00 678.49 6.78 678.49

TOTAL TAXES DUE

\$678.49

Apply For Third Party Notification By: 12/15/2014

CHECK BOX [] AND RETURN ENTIRE BILL FOR RECEIPT

Bill No. 000903 2014 TOWN & COUNTY TAXES 044200 14.001-3-1.1 RECEIVER'S STUB Town of: Freedom Pay By: 01/31/2014 **Bank Code** 0.00 678.49 678.49 School: Yorkshire/pioneer 02/28/2014 6.78 678.49 685.27 Property Address: 11318 Rte 98 TOTAL TAXES DUE 03/31/2014 678.49 692.06 13.57 \$678.49

Newland Russ A 11318 Rte 98 Freedom, NY 14065



* For Fiscal Year 01/01/2014 to 12/31/2014

* Warrant Date 12/11/2013

Bill No. Sequence No.

Page No.

000904 803

1 of 1

MAKE CHECKS PAYABLE TO:

Freedom Tax Collector 1188 Eagle Street POB 89

716-492-0961 ext 1

Sandusky, NY 14133

TO PAY IN PERSON

1188 Eagle St Mon 9:00AM-1PM

Wed 1-4PM (Jan only)

Thurs 1-4PM (Jan only) & 6-9PM

Fri 9:00AM-1PM

Sat 9:00AM - Noon

SWIS S/B/L ADDRESS & LEGAL DESCRIPTION & CK DIGIT

14.001-3-1.2 044200 Address: 11314 Rte 98 Town of: Freedom

School: Yorkshire/pioneer

NYS Tax & Finance School District Code:

90,800

100.00

90,800

210 - 1 Family Res Roll Sect. 1

1.55

Parcel Acreage: Account No.

Bank Code

Estimated State Aid:

CNTY 19,991,024

TOWN 101,000

PROPERTY TAXPAYER'S BILL OF RIGHTS

The Total Assessed Value of this property is:

The Uniform Percentage of Value used to establish assessments in your municipality was:

Newland Wallace F

Freedom, NY 14065

Newland Elsie B 11314 Rte 98

The assessor estimates the Full Market Value of this property as of July 1, 2012 was:

If you feel your assessment is too high, you have the right to seek a reduction in the future. For further information, please talk to your assessor or go to www.cattco.org/real_property. Please note that the period for filing complaints

Total Due

on the above assessment has passed.

Value Tax Purpose Full Value Estimate Value Exemption Exemption Tax Purpose Full Value Estimate Cvet C/t 20,000 COUNTY/TOWN 20,000

PROPERTY TAXES		% Change From	Taxable Assessed Value or Units	Rates per \$1000	
Taxing Purpose	Total Tax Levy	Prior Year		or per Unit	Tax Amount
County Tax - 2014	974,852	6.0	70,800.00	8.311893	588.48
Medicaid	572,071	-1.1	70,800.00	4.877657	345.34
Town Tax - 2014	470,669	0.5	70,800.00	4.008312	283.79
Arcade Fire TOTAL	51,819	8.6	90,800.00	.610259	55.41
If 65 or over, and this is your primary residence, you may be					
eligible for a Sr. Citizen exemption. You must apply by 3/1.					

Property description(s): 37 06 03 Trailer-Garage PENALTY SCHEDULE Penalty/Interest Amount

Freedom

Yorkshire/pioneer

11314 Rte 98

For more information, call your assessor at 716/492-0961

Due By: 01/31/2014 0.00 1,273.02 1.273.02 02/28/2014 1,273.02 1,285.75 12.73 03/31/2014 25.46 1,273.02 1,298.48 TOTAL TAXES DUE

\$1,273.02

000904

Apply For Third Party Notification By: 12/15/2014

CHECK BOX [] AND RETURN ENTIRE BILL FOR RECEIPT

2014 TOWN & COUNTY TAXES RECEIVER'S STUB

Pay By: 01/31/2014 0.00 1.273.02 1,273.02 02/28/2014 12.73 1,273.02 1,285.75 03/31/2014 25.46 1,273.02 1,298.48

TOTAL TAXES DUE \$1,273.02

044200 14.001-3-1.2

Bill No.

Bank Code

Newland Wallace F Newland Elsie B 11314 Rte 98 Freedom, NY 14065

Town of:

School:



* For Fiscal Year 01/01/2014 to 12/31/2014

* Warrant Date 12/11/2013

Bill No. Sequence No.

Page No.

000905

1 of 1

804

MAKE CHECKS PAYABLE TO:

Freedom Tax Collector 1188 Eagle Street POB 89 Sandusky, NY 14133

716-492-0961 ext 1

TO PAY IN PERSON

1188 Eagle St Mon 9:00AM-1PM

Wed 1-4PM (Jan only)

Thurs 1-4PM (Jan only) & 6-9PM

Fri 9:00AM-1PM

Sat 9:00AM - Noon

Nichols Allen T 414 Rte 243

Farmersville Station, NY 14060

SWIS S/B/L ADDRESS & LEGAL DESCRIPTION & CK DIGIT

23.002-2-12.2 044200 Address: 414 Rte 243 Town of: Freedom Cuba-Rush Cent School:

NYS Tax & Finance School District Code:

73,100

100.00

73,100

210 - 1 Family Res Roll Sect. 1

Parcel Acreage:

Account No.

Bank Code

CNTY 19,991,024 **Estimated State Aid:**

1.35

TOWN 101,000

PROPERTY TAXPAYER'S BILL OF RIGHTS

The Total Assessed Value of this property is:

For more information, call your assessor at 716/492-0961

The Uniform Percentage of Value used to establish assessments in your municipality was:

The assessor estimates the Full Market Value of this property as of July 1, 2012 was: If you feel your assessment is too high, you have the right to seek a reduction in the future. For further information,

please talk to your assessor or go to www.cattco.org/real_property. Please note that the period for filing complaints on the above assessment has passed.

Value Tax Purpose Full Value Estimate Value Exemption Exemption Tax Purpose Full Value Estimate

PROPERTY TAXES Taxing Purpose	Total Tax Levy	% Change From <u>Prior Year</u>	Taxable Assessed Value or Units	Rates per \$1000 or per Unit	Tax Amount	
County Tax - 2014	974,852	6.0	73,100.00	8.311893	607.60	
Medicaid	572,071	-1.1	73,100.00	4.877657	356.56	
Town Tax - 2014	470,669	0.5	73,100.00	4.008312	293.01	
Famersville Fire TOT	AL 20,463	15.3	73,100.00	1.016363	74.30	
If 65 or over, and this is your primary residence, you may be						
eligible for a Sr. Citizen exemption. You must apply by 3/1.						

Property description(s): 09 06 03

PENALTY SCHEDULE	Penalty/Interest	<u>Amount</u>	Total Due
Due By: 01/31/2014	0.00	1,331.47	1,331.47
02/28/2014	13.31	1,331.47	1,344.78
03/31/2014	26.63	1,331.47	1,358.10

TOTAL TAXES DUE

\$1,331.47

000905

\$1,331.47

044200 23.002-2-12.2

Bill No.

Apply For Third Party Notification By: 12/15/2014

CHECK BOX [] AND RETURN ENTIRE BILL FOR RECEIPT

2014 TOWN & COUNTY TAXES RECEIVER'S STUB Freedom Town of: Pay By: 01/31/2014 0.00 1.331.47 School: Cuba-Rush Cent

Bank Code 1,331,47 02/28/2014 13.31 1,331.47 1,344.78 TOTAL TAXES DUE 03/31/2014 1,331.47 1,358.10 26.63

Nichols Allen T 414 Rte 243

Property Address:

Farmersville Station.NY 14060

414 Rte 243



* For Fiscal Year 01/01/2014 to 12/31/2014

* Warrant Date 12/11/2013

Bill No. Sequence No.

000906 805

Page No. 1 of 1

MAKE CHECKS PAYABLE TO:

Freedom Tax Collector 1188 Eagle Street POB 89 Sandusky, NY 14133

716-492-0961 ext 1

TO PAY IN PERSON

1188 Eagle St Mon 9:00AM-1PM Wed 1-4PM (Jan only)

Thurs 1-4PM (Jan only) & 6-9PM

Fri 9:00AM-1PM Sat 9:00AM - Noon

Nichols Douglas A Nichols Leland 144 Route 243

Farmersville Station.NY 14061

SWIS S/B/L ADDRESS & LEGAL DESCRIPTION & CK DIGIT

044200 23.002-2-9.1 Address: 220 Rte 243 Town of: Freedom Cuba-Rush Cent School:

NYS Tax & Finance School District Code:

112 - Dairy farm Roll Sect. 1

Parcel Acreage: 244.30

Account No. 0431

Bank Code

Estimated State Aid:

882,800

100.00

882,800

CNTY 19,991,024

TOWN 101,000

PROPERTY TAXPAYER'S BILL OF RIGHTS

The Total Assessed Value of this property is:

The Uniform Percentage of Value used to establish assessments in your municipality was:

The assessor estimates the Full Market Value of this property as of July 1, 2012 was:

If you feel your assessment is too high, you have the right to seek a reduction in the future. For further information, please talk to your assessor or go to www.cattco.org/real_property. Please note that the period for filing complaints

on the above assessment has passed.

Exemption	Value <u>Tax Purpose</u> <u>Full Value Estimate</u>	Exemption	<u>Value Tax Purpose Full Value Estimate</u>
Ag Bldg	42,100 CO/TOWN/SCH 42,100	Ag Bldg	50,700 CO/TOWN/SCH 50,700
Ag Bldg	190,300 CO/TOWN/SCH 190,300	Ag Dist	99,733 CO/TOWN/SCH 99,733
Silo T/c/s	43,700 CO/TOWN/SCH 43,700		

PROPERTY TAXES <u>Taxing Purpose</u>		Total Tax Levy	% Change From <u>Prior Year</u>	Taxable Assessed Value or Units	Rates per \$1000 or per Unit	Tax Amount
County Tax - 2014		974,852	6.0	456,267.00	8.311893	3,792.44
Medicaid		572,071	-1.1	456,267.00	4.877657	2,225.51
Town Tax - 2014		470,669	0.5	456,267.00	4.008312	1,828.86
Famersville Fire	TOTAL	20,463	15.3	882,800.00	1.016363	897.25
If 65 or over and this is	your primary	residence, you may be				

eligible for a Sr. Citizen exemption. You must apply by 3/1. For more information, call your assessor at 716/492-0961

MAY BE SUBJECT TO PAYMENT UNDER RPTL 483 UNTIL 2023

Property description(s): 01 06 03

PENALTY SCHEDULE	renaity/interest	Amount	1 otai Due
Due By: 01/31/2014	0.00	8,744.06	8,744.06
02/28/2014	87.44	8,744.06	8,831.50
03/31/2014	174.88	8,744.06	8,918.94

TOTAL TAXES DUE

\$8,744.06

Apply For Third Party Notification By: 12/15/2014

CHECK BOX [] AND RETURN ENTIRE BILL FOR RECEIPT

2014 TOWN & COUNTY TAXES RECEIVER'S STUB Freedom Town of: School: Cuba-Rush Cent

Pay By: 01/31/2014 02/28/2014

03/31/2014

0.00 8,744.06 87.44 8,744.06 174.88 8,744.06 8,744.06 Bank Code 8,831.50

8,918.94

Bill No. 000906 044200 23.002-2-9.1

TOTAL TAXES DUE

\$8,744.06

Nichols Douglas A Nichols Leland 144 Route 243 Farmersville Station, NY 14061

220 Rte 243



* For Fiscal Year 01/01/2014 to 12/31/2014

* Warrant Date 12/11/2013

Bill No. Sequence No.

000907 806

Page No.

1 of 1

MAKE CHECKS PAYABLE TO:

Freedom Tax Collector 1188 Eagle Street POB 89 Sandusky, NY 14133

716-492-0961 ext 1

TO PAY IN PERSON

1188 Eagle St Mon 9:00AM-1PM Wed 1-4PM (Jan only)

Thurs 1-4PM (Jan only) & 6-9PM

Fri 9:00AM-1PM

Sat 9:00AM - Noon

Cuba-Rush Cent NYS Tax & Finance School District Code:

144 NYS Rte. 243

210 - 1 Family Res Roll Sect. 1

SWIS S/B/L ADDRESS & LEGAL DESCRIPTION & CK DIGIT

Parcel Acreage: 2.55 Account No.

23.002-2-9.2

Freedom

Bank Code

Estimated State Aid:

044200

Address:

Town of:

School:

75,300

100.00

75,300

CNTY 19,991,024 TOWN 101,000

Nichols Douglas A Nichols Betty PO Box 3021

Farmersville, NY 14060

PROPERTY TAXPAYER'S BILL OF RIGHTS

The Total Assessed Value of this property is:

The Uniform Percentage of Value used to establish assessments in your municipality was: The assessor estimates the Full Market Value of this property as of July 1, 2012 was:

on the above assessment has passed.

For more information, call your assessor at 716/492-0961

If you feel your assessment is too high, you have the right to seek a reduction in the future. For further information, please talk to your assessor or go to www.cattco.org/real_property. Please note that the period for filing complaints

Value Tax Purpose Full Value Estimate Value Exemption Exemption Tax Purpose Full Value Estimate

PROPERTY TAXE	<u>S</u>		% Change From	Taxable Assessed Value or Units	Rates per \$1000	
Taxing Purpose		Total Tax Levy	Prior Year	Tunus Tabbesseu Vunue of Chins	or per Unit	Tax Amount
County Tax - 2014		974,852	6.0	75,300.00	8.311893	625.89
Medicaid		572,071	-1.1	75,300.00	4.877657	367.29
Town Tax - 2014		470,669	0.5	75,300.00	4.008312	301.83
Famersville Fire	TOTAL	20,463	15.3	75,300.00	1.016363	76.53
If 65 or over, and this is your primary residence, you may be						
eligible for a Sr. Citizen exemption. You must apply by 3/1.						

Property description(s): 01 06 03

Penaity/Interest	Amount	<u> 1 otai Due</u>
0.00	1,371.54	1,371.54
13.72	1,371.54	1,385.26
27.43	1,371.54	1,398.97
	0.00 13.72	0.00 1,371.54 13.72 1,371.54

TOTAL TAXES DUE

\$1,371.54

Apply For Third Party Notification By: 12/15/2014

CHECK BOX [] AND RETURN ENTIRE BILL FOR RECEIPT

Bill No. 000907 2014 TOWN & COUNTY TAXES 044200 23.002-2-9.2 RECEIVER'S STUB Freedom Town of: Pay By: 01/31/2014 **Bank Code** 0.00 1.371.54 1.371.54 School: Cuba-Rush Cent 02/28/2014 13.72 1,371.54 1,385.26 Property Address: 144 NYS Rte. 243 TOTAL TAXES DUE 03/31/2014 27.43 1,371.54 1,398.97 \$1,371.54

Nichols Douglas A Nichols Betty PO Box 3021 Farmersville, NY 14060



* For Fiscal Year 01/01/2014 to 12/31/2014

* Warrant Date 12/11/2013

Bill No. Sequence No.

000909 807

Page No. 1 of 1

MAKE CHECKS PAYABLE TO:

Freedom Tax Collector 1188 Eagle Street POB 89 Sandusky, NY 14133

716-492-0961 ext 1

TO PAY IN PERSON

1188 Eagle St Mon 9:00AM-1PM Wed 1-4PM (Jan only)

Thurs 1-4PM (Jan only) & 6-9PM

Fri 9:00AM-1PM Sat 9:00AM - Noon

Noel Ronald Noel Penny 495 Freedom Rd Freedom, NY 14065

SWIS S/B/L ADDRESS & LEGAL DESCRIPTION & CK DIGIT

14.002-3-6.3 044200 Address: 495 Freedom Rd

Town of: Freedom

School: Yorkshire/pioneer

NYS Tax & Finance School District Code:

105,600

100.00

210 - 1 Family Res Roll Sect. 1 **Parcel Dimensions:**

Account No.

125.00 X 286.00

Bank Code

Estimated State Aid:

CNTY 19,991,024

TOWN 101,000

PROPERTY TAXPAYER'S BILL OF RIGHTS

The Total Assessed Value of this property is:

The Uniform Percentage of Value used to establish assessments in your municipality was:

The assessor estimates the Full Market Value of this property as of July 1, 2012 was:

105,600 If you feel your assessment is too high, you have the right to seek a reduction in the future. For further information, please talk to your assessor or go to www.cattco.org/real_property. Please note that the period for filing complaints

on the above assessment has passed.

For more information, call your assessor at 716/492-0961

Value Tax Purpose Full Value Estimate Value Exemption Exemption Tax Purpose Full Value Estimate

PROPERTY TAX Taxing Purpose	<u>ES</u>	Total Tax Levy	% Change From <u>Prior Year</u>	Taxable Assessed Value or Units	Rates per \$1000 or per Unit	Tax Amount
County Tax - 2014		974,852	6.0	105,600.00	8.311893	877.74
Medicaid		572,071	-1.1	105,600.00	4.877657	515.08
Town Tax - 2014		470,669	0.5	105,600.00	4.008312	423.28
Arcade Fire	TOTAL	51,819	8.6	105,600.00	.610259	64.44
If 65 or over, and this is your primary residence, you may be						
eligible for a Sr. Ci	tizen exemption.	You must apply by 3/1.				

Property description(s): 13 06 03

Penalty/Interest	Amount	<u> 1 otal Due</u>
0.00	1,880.54	1,880.54
18.81	1,880.54	1,899.35
37.61	1,880.54	1,918.15
	0.00 18.81	0.00 1,880.54 18.81 1,880.54

TOTAL TAXES DUE

\$1,880.54

Apply For Third Party Notification By: 12/15/2014

Freedom

Yorkshire/pioneer

495 Freedom Rd

CHECK BOX [] AND RETURN ENTIRE BILL FOR RECEIPT

2014 TOWN & COUNTY TAXES RECEIVER'S STUB

Pay By: 01/31/2014 0.00 1.880.54 02/28/2014 18.81 1,880.54 03/31/2014 37.61 1,880.54

1.880.54 1,899.35 1,918.15

Bill No. 000909 044200 14.002-3-6.3

Bank Code

TOTAL TAXES DUE

\$1,880.54

Noel Ronald Noel Penny 495 Freedom Rd Freedom, NY 14065

Town of:

School:



* For Fiscal Year 01/01/2014 to 12/31/2014

* Warrant Date 12/11/2013

Bill No. Sequence No.

000911

Page No.

808 1 of 1

MAKE CHECKS PAYABLE TO:

Freedom Tax Collector 1188 Eagle Street POB 89 Sandusky, NY 14133

716-492-0961 ext 1

TO PAY IN PERSON

1188 Eagle St Mon 9:00AM-1PM

Wed 1-4PM (Jan only)

Thurs 1-4PM (Jan only) & 6-9PM

Fri 9:00AM-1PM Sat 9:00AM - Noon

North David R North Marsha A 1306 Cross Rd Freedom, NY 14065

SWIS S/B/L ADDRESS & LEGAL DESCRIPTION & CK DIGIT

044200 14.003-1-17.1 Address: 1306 Cross Rd Town of: Freedom

School: Yorkshire/pioneer

NYS Tax & Finance School District Code:

150,100

100.00

150,100

240 - Rural res Roll Sect. 1 13.35

Parcel Acreage: Account No.

Estimated State Aid:

Bank Code

CNTY 19,991,024

TOWN 101,000

PROPERTY TAXPAYER'S BILL OF RIGHTS

The Total Assessed Value of this property is:

The Uniform Percentage of Value used to establish assessments in your municipality was:

The assessor estimates the Full Market Value of this property as of July 1, 2012 was:

If you feel your assessment is too high, you have the right to seek a reduction in the future. For further information, please talk to your assessor or go to www.cattco.org/real_property. Please note that the period for filing complaints

on the above assessment has passed.

For more information, call your assessor at 716/492-0961

Value Tax Purpose Full Value Estimate Value Exemption Exemption Tax Purpose Full Value Estimate

PROPERTY TAXE	<u>S</u>		% Change From	Taxable Assessed Value or Units	Rates per \$1000	
Taxing Purpose		Total Tax Levy	Prior Year		or per Unit	Tax Amount
County Tax - 2014		974,852	6.0	150,100.00	8.311893	1,247.62
Medicaid		572,071	-1.1	150,100.00	4.877657	732.14
Town Tax - 2014		470,669	0.5	150,100.00	4.008312	601.65
Famersville Fire	TOTAL	20,463	15.3	150,100.00	1.016363	152.56
If 65 or over, and this is your primary residence, you may be						
eligible for a Sr. Citizen exemption. You must apply by 3/1.						

Ff 750.00 Property description(s): 35 06 03

PENALTY SCHEDULE	Penalty/Interest	Amount	Total Due
Due By: 01/31/2014	0.00	2,733.97	2,733.97
02/28/2014	27.34	2,733.97	2,761.31
03/31/2014	54.68	2,733.97	2,788.65

TOTAL TAXES DUE

\$2,733.97

Apply For Third Party Notification By: 12/15/2014

Freedom

Yorkshire/pioneer

1306 Cross Rd

CHECK BOX [] AND RETURN ENTIRE BILL FOR RECEIPT

2014 TOWN & COUNTY TAXES RECEIVER'S STUB

Pay By: 01/31/2014 02/28/2014 03/31/2014

0.00 2,733,97 27.34 2,733.97 54.68 2.733.97

2,733,97 2,761.31 2,788.65

Bill No. 000911 044200 14.003-1-17.1

Bank Code

TOTAL TAXES DUE

\$2,733.97

North David R North Marsha A 1306 Cross Rd Freedom, NY 14065

Town of:

School:



* For Fiscal Year 01/01/2014 to 12/31/2014

* Warrant Date 12/11/2013

Bill No. Sequence No.

000912 809

Page No.

1 of 1

MAKE CHECKS PAYABLE TO:

TO PAY IN PERSON

Freedom Tax Collector 1188 Eagle Street POB 89 Sandusky, NY 14133

716-492-0961 ext 1

1188 Eagle St Mon 9:00AM-1PM Wed 1-4PM (Jan only) Thurs 1-4PM (Jan only) & 6-9PM

Fri 9:00AM-1PM Sat 9:00AM - Noon

Northrup John Holmes Wayne A 11561 Rte 98 PO Box 64 Freedom, NY 14065 SWIS S/B/L ADDRESS & LEGAL DESCRIPTION & CK DIGIT

14.005-1-2 044200 Address: 11561 Rte 98 Town of: Freedom School: Yorkshire/pioneer

NYS Tax & Finance School District Code:

84,200

100.00

84,200

210 - 1 Family Res Roll Sect. 1 Parcel Acreage: 1.99

Account No.

Bank Code

Estimated State Aid:

CNTY 19,991,024

TOWN 101,000

PROPERTY TAXPAYER'S BILL OF RIGHTS The Total Assessed Value of this property is:

The Uniform Percentage of Value used to establish assessments in your municipality was: The assessor estimates the Full Market Value of this property as of July 1, 2012 was:

If you feel your assessment is too high, you have the right to seek a reduction in the future. For further information, please talk to your assessor or go to www.cattco.org/real_property. Please note that the period for filing complaints on the above assessment has passed.

eligible for a Sr. Citizen exemption. You must apply by 3/1. For more information, call your assessor at 716/492-0961

Value Tax Purpose Full Value Estimate Value Exemption Exemption Tax Purpose Full Value Estimate 12,000 COUNTY/TOWN Wvet C/t 12,000

PROPERTY TAX Taxing Purpose	<u>ES</u>	Total Tax Levy	% Change From <u>Prior Year</u>	Taxable Assessed Value or Units	Rates per \$1000 or per Unit	Tax Amount
County Tax - 2014		974.852	6.0	72.200.00	8.311893	600.12
Medicaid		572,071	-1.1	72,200.00	4.877657	352.17
Town Tax - 2014		470,669	0.5	72,200.00	4.008312	289.40
Arcade Fire	TOTAL	51,819	8.6	84,200.00	.610259	51.38
Light	TOTAL	2,500	0.0	84,200.00	.245637	20.68
If 65 or over, and this is your primary residence, you may be						

Property description(s): 06/38/39 06 03

PENALTY SCHEDULE	Penaity/Interest	<u>Amount</u>	Total Due
Due By: 01/31/2014	0.00	1,313.75	1,313.75
02/28/2014	13.14	1,313.75	1,326.89
03/31/2014	26.28	1,313.75	1,340.03

TOTAL TAXES DUE

\$1,313.75

Apply For Third Party Notification By: 12/15/2014

CHECK BOX [] AND RETURN ENTIRE BILL FOR RECEIPT

Bill No. 000912 2014 TOWN & COUNTY TAXES 044200 RECEIVER'S STUB 14.005-1-2 Town of: Freedom Pay By: 01/31/2014 **Bank Code** 0.00 1.313.75 1.313.75 School: Yorkshire/pioneer 02/28/2014 13.14 1,313.75 1,326.89 Property Address: 11561 Rte 98 TOTAL TAXES DUE 03/31/2014 26.28 1,313.75 1,340.03 \$1,313.75

Northrup John Holmes Wayne A 11561 Rte 98 PO Box 64 Freedom, NY 14065



* For Fiscal Year 01/01/2014 to 12/31/2014

* Warrant Date 12/11/2013

Bill No. Sequence No.

Page No.

000913 810

1 of 1

MAKE CHECKS PAYABLE TO:

Freedom Tax Collector 1188 Eagle Street POB 89 Sandusky, NY 14133

716-492-0961 ext 1

TO PAY IN PERSON

1188 Eagle St Mon 9:00AM-1PM

Wed 1-4PM (Jan only)

Thurs 1-4PM (Jan only) & 6-9PM

Fri 9:00AM-1PM Sat 9:00AM - Noon

Norton Donald 11553 NYS Rte 98 Freedom, NY 14065 SWIS S/B/L ADDRESS & LEGAL DESCRIPTION & CK DIGIT

14.005-1-3 044200 Address: 11553 Rte 98 Town of: Freedom

School: Yorkshire/pioneer

NYS Tax & Finance School District Code:

20,500

100.00

20,500

270 - Mfg housing Roll Sect. 1 Parcel Acreage: 1.03

Account No.

Bank Code

CNTY 19,991,024 **Estimated State Aid:**

TOWN 101,000

PROPERTY TAXPAYER'S BILL OF RIGHTS

The Total Assessed Value of this property is:

The Uniform Percentage of Value used to establish assessments in your municipality was: The assessor estimates the Full Market Value of this property as of July 1, 2012 was:

If you feel your assessment is too high, you have the right to seek a reduction in the future. For further information, please talk to your assessor or go to www.cattco.org/real_property. Please note that the period for filing complaints

on the above assessment has passed.

Value Tax Purpose Full Value Estimate Value Exemption Exemption Tax Purpose Full Value Estimate

PROPERTY TAXES <u>Taxing Purpose</u>	<u>S</u>	Total Tax Levy	% Change From <u>Prior Year</u>	Taxable Assessed Value or Units	Rates per \$1000 or per Unit	Tax Amount
County Tax - 2014		974,852	6.0	20,500.00	8.311893	170.39
Medicaid		572,071	-1.1	20,500.00	4.877657	99.99
Town Tax - 2014		470,669	0.5	20,500.00	4.008312	82.17
Arcade Fire	TOTAL	51,819	8.6	20,500.00	.610259	12.51
Light	TOTAL	2,500	0.0	20,500.00	.245637	5.04
If 65 or over, and this	is your prima	ry residence, you may be				

eligible for a Sr. Citizen exemption. You must apply by 3/1. For more information, call your assessor at 716/492-0961 Taxes from one or more prior levies remain due and owing as of

12/10/12. For payment information contact the County Treasurers

Office at 716/701-3296 or 716/938-2290.

CONTINUED FAILURE TO PAY ALL OF THE TAXES LEVIED AGAINST THE

PROPERTY WILL RESULT IN THE LOSS OF YOUR PROPERTY.

Property description(s): 06/38 06 03

PENALTY SCHEDULE	Penalty/Interest	Amount	Total Due	TOTAL TAVES DUE
Due By: 01/31/2014	0.00	370.10	370.10	TOTAL TAXES DUE
02/28/2014	3.70	370.10	373.80	
03/31/2014	7.40	370.10	377.50	

\$370.10

** Prior Taxes Due **

Apply For Third Party Notification By: 12/15/2014

CHECK BOX [] AND RETURN ENTIRE BILL FOR RECEIPT

Bill No. 000913 2014 TOWN & COUNTY TAXES 044200 RECEIVER'S STUB 14.005-1-3 Town of: Freedom Pay By: 01/31/2014 **Bank Code** 0.00 370.10 370.10 School: Yorkshire/pioneer 02/28/2014 3.70 370.10 373.80 11553 Rte 98 TOTAL TAXES DUE Property Address: 03/31/2014 7.40 370.10 377.50 \$370.10

Norton Donald 11553 NYS Rte 98 Freedom, NY 14065



* For Fiscal Year 01/01/2014 to 12/31/2014

* Warrant Date 12/11/2013

Bill No. Sequence No.

2.35

000914 811 1 of 1

Page No.

MAKE CHECKS PAYABLE TO:

Freedom Tax Collector 1188 Eagle Street POB 89 Sandusky, NY 14133

716-492-0961 ext 1

TO PAY IN PERSON

1188 Eagle St Mon 9:00AM-1PM

Wed 1-4PM (Jan only)

Thurs 1-4PM (Jan only) & 6-9PM

Fri 9:00AM-1PM Sat 9:00AM - Noon

Nourse Vinton Nourse Jean Ann PO Box 1

Sandusky, NY 14133

SWIS S/B/L ADDRESS & LEGAL DESCRIPTION & CK DIGIT

6.003-3-11.2 044200

Address: 11698 Sparks Rd

Town of: Freedom

School: Yorkshire/pioneer

NYS Tax & Finance School District Code:

210 - 1 Family Res Roll Sect. 1

Parcel Acreage: Account No.

Bank Code

CNTY 19,991,024 **Estimated State Aid:**

92,800

100.00

92,800

TOWN 101,000

PROPERTY TAXPAYER'S BILL OF RIGHTS

The Total Assessed Value of this property is:

The Uniform Percentage of Value used to establish assessments in your municipality was:

The assessor estimates the Full Market Value of this property as of July 1, 2012 was:

If you feel your assessment is too high, you have the right to seek a reduction in the future. For further information, please talk to your assessor or go to www.cattco.org/real_property. Please note that the period for filing complaints

on the above assessment has passed.

For more information, call your assessor at 716/492-0961

Value Tax Purpose Full Value Estimate Value Exemption Exemption Tax Purpose Full Value Estimate

20,000 COUNTY/TOWN Cvet C/t 20,000

PROPERTY TAX Taxing Purpose	<u>ES</u>	Total Tax Levy	% Change From <u>Prior Year</u>	Taxable Assessed Value or Units	Rates per \$1000 or per Unit	Tax Amount
County Tax - 2014		974,852	6.0	72,800.00	8.311893	605.11
Medicaid		572,071	-1.1	72,800.00	4.877657	355.09
Town Tax - 2014		470,669	0.5	72,800.00	4.008312	291.81
Arcade Fire	TOTAL	51,819	8.6	92,800.00	.610259	56.63
If 65 or over, and this is your primary residence, you may be						
eligible for a Sr. Citizen exemption. You must apply by 3/1.						

Property description(s): 39 06 03 L/u - Vinton & Jean Ann

Penalty/Interest	<u>Amount</u>	<u> 1 otai Due</u>
0.00	1,308.64	1,308.64
13.09	1,308.64	1,321.73
26.17	1,308.64	1,334.81
	0.00 13.09	0.00 1,308.64 13.09 1,308.64

TOTAL TAXES DUE

\$1,308.64

Apply For Third Party Notification By: 12/15/2014

Freedom

Yorkshire/pioneer

11698 Sparks Rd

CHECK BOX [] AND RETURN ENTIRE BILL FOR RECEIPT

2014 TOWN & COUNTY TAXES

RECEIVER'S STUB

Pay By: 01/31/2014 0.00 1.308.64 02/28/2014 13.09 1,308.64 03/31/2014 1,308.64 26.17

1,308.64 1,321.73 1,334.81

044200 6.003-3-11.2 **Bank Code**

Bill No.

TOTAL TAXES DUE \$1,308.64

000914

Nourse Vinton Nourse Jean Ann PO Box 1 Sandusky, NY 14133

Town of:

School:



* For Fiscal Year 01/01/2014 to 12/31/2014

* Warrant Date 12/11/2013

Bill No. Sequence No.

000915

Page No.

812 1 of 1

MAKE CHECKS PAYABLE TO:

Freedom Tax Collector 1188 Eagle Street POB 89 Sandusky, NY 14133

716-492-0961 ext 1

TO PAY IN PERSON

1188 Eagle St Mon 9:00AM-1PM

Wed 1-4PM (Jan only)

Thurs 1-4PM (Jan only) & 6-9PM

Fri 9:00AM-1PM Sat 9:00AM - Noon

O'Connell John

Rd

PO Box 161

Yorkshire, NY 14137

SWIS S/B/L ADDRESS & LEGAL DESCRIPTION & CK DIGIT

14.005-2-2 044200 Address: 11453 Rte 98 Town of: Freedom

School: Yorkshire/pioneer

NYS Tax & Finance School District Code:

210 - 1 Family Res Roll Sect. 1

Parcel Dimensions: 83.00 X 148.00 Account No.

Bank Code

Estimated State Aid:

50,000

100.00

50,000

CNTY 19,991,024 TOWN 101,000

PROPERTY TAXPAYER'S BILL OF RIGHTS

The Total Assessed Value of this property is:

For more information, call your assessor at 716/492-0961

The Uniform Percentage of Value used to establish assessments in your municipality was:

The assessor estimates the Full Market Value of this property as of July 1, 2012 was: If you feel your assessment is too high, you have the right to seek a reduction in the future. For further information,

please talk to your assessor or go to www.cattco.org/real_property. Please note that the period for filing complaints on the above assessment has passed.

Value Tax Purpose Full Value Estimate Value Exemption Exemption Tax Purpose Full Value Estimate

PROPERTY TAX	<u>ES</u>		% Change From	Taxable Assessed Value or Units	Rates per \$1000	
Taxing Purpose		Total Tax Levy	Prior Year	Tunus Tabbesseu Vunue 62 Cinus	or per Unit	Tax Amount
County Tax - 2014		974,852	6.0	50,000.00	8.311893	415.59
Medicaid		572,071	-1.1	50,000.00	4.877657	243.88
Town Tax - 2014		470,669	0.5	50,000.00	4.008312	200.42
Arcade Fire	TOTAL	51,819	8.6	50,000.00	.610259	30.51
Light	TOTAL	2,500	0.0	50,000.00	.245637	12.28
If 65 or over, and the	nis is your prima	ry residence, you may be				
eligible for a Sr. Citizen exemption. You must apply by 3/1.						

Property description(s): 38 06 03

PENALT	Y SCHEDULE	Penaity/Interest	<u>Amount</u>	Total Due
Due By:	01/31/2014	0.00	902.68	902.68
	02/28/2014	9.03	902.68	911.71
	03/31/2014	18.05	902.68	920.73

TOTAL TAXES DUE

\$902.68

Apply For Third Party Notification By: 12/15/2014

CHECK BOX [] AND RETURN ENTIRE BILL FOR RECEIPT

Bill No. 000915 2014 TOWN & COUNTY TAXES 044200 RECEIVER'S STUB 14.005-2-2 Town of: Freedom Pay By: 01/31/2014 **Bank Code** 0.00 902.68 902.68 School: Yorkshire/pioneer 02/28/2014 9.03 902.68 911.71 Property Address: 11453 Rte 98 TOTAL TAXES DUE 03/31/2014 18.05 902.68 920.73 \$902.68

O'Connell John Rd

PO Box 161

Yorkshire, NY 14137



* For Fiscal Year 01/01/2014 to 12/31/2014

* Warrant Date 12/11/2013

Bill No. Sequence No.

000916 813

Page No.

1 of 1

MAKE CHECKS PAYABLE TO:

Freedom Tax Collector 1188 Eagle Street POB 89 Sandusky, NY 14133

716-492-0961 ext 1

TO PAY IN PERSON

1188 Eagle St Mon 9:00AM-1PM

Wed 1-4PM (Jan only)

Thurs 1-4PM (Jan only) & 6-9PM

Fri 9:00AM-1PM

Sat 9:00AM - Noon

O'Connell Jonathan A. O'Connell Keri J.

PO Box 161 Yorkshire, NY 14173 SWIS S/B/L ADDRESS & LEGAL DESCRIPTION & CK DIGIT

6.003-1-10 044200

Address: 11739 Sparks Rd

Town of: Freedom

School: Yorkshire/pioneer

NYS Tax & Finance School District Code:

210 - 1 Family Res Roll Sect. 1

Parcel Acreage: 7.60 Account No.

Bank Code

CNTY 19,991,024 **Estimated State Aid:** 60,000

100.00

60,000

TOWN 101,000

The Total Assessed Value of this property is: The Uniform Percentage of Value used to establish assessments in your municipality was: The assessor estimates the Full Market Value of this property as of July 1, 2012 was:

If you feel your assessment is too high, you have the right to seek a reduction in the future. For further information, please talk to your assessor or go to www.cattco.org/real_property. Please note that the period for filing complaints

on the above assessment has passed.

PROPERTY TAXPAYER'S BILL OF RIGHTS

Value Tax Purpose Full Value Estimate Value Exemption Exemption Tax Purpose Full Value Estimate

PROPERTY TAXES <u>Taxing Purpose</u>	Total Tax Levy	% Change From <u>Prior Year</u>	Taxable Assessed Value or Units	Rates per \$1000 or per Unit	Tax Amount
County Tax - 2014	974,852	6.0	60,000.00	8.311893	498.71
Medicaid	572,071	-1.1	60,000.00	4.877657	292.66
Town Tax - 2014	470,669	0.5	60,000.00	4.008312	240.50
Arcade Fire TOTAL	51,819	8.6	60,000.00	.610259	36.62
If 65 or over, and this is your primary residence, you may be					

eligible for a Sr. Citizen exemption. You must apply by 3/1. For more information, call your assessor at 716/492-0961

Property description(s): 07 06 04

PENALTY SCHEDULE	Penalty/Interest	Amount	Total Due	TOTAL TAVECDIE
Due By: 01/31/2014	0.00	1,068.49	1,068.49	TOTAL TAXES DUE
02/28/2014	10.68	1,068.49	1,079.17	
03/31/2014	21.37	1,068.49	1,089.86	

\$1,068.49

Apply For Third Party Notification By: 12/15/2014

CHECK BOX [] AND RETURN ENTIRE BILL FOR RECEIPT

Bill No. 000916 2014 TOWN & COUNTY TAXES 044200 RECEIVER'S STUB 6.003-1-10 Freedom Town of: Pay By: 01/31/2014 **Bank Code** 0.00 1.068.49 1.068.49 School: Yorkshire/pioneer 02/28/2014 10.68 1,068.49 1,079.17 Property Address: TOTAL TAXES DUE 11739 Sparks Rd 03/31/2014 21.37 1,068.49 1,089.86 \$1,068.49

O'Connell Jonathan A. O'Connell Keri J. PO Box 161 Yorkshire, NY 14173



* For Fiscal Year 01/01/2014 to 12/31/2014

* Warrant Date 12/11/2013

Bill No. Sequence No.

000917 814

Page No.

1 of 1

MAKE CHECKS PAYABLE TO:

Freedom Tax Collector 1188 Eagle Street POB 89 Sandusky, NY 14133

716-492-0961 ext 1

TO PAY IN PERSON

1188 Eagle St Mon 9:00AM-1PM

Wed 1-4PM (Jan only)

Thurs 1-4PM (Jan only) & 6-9PM

Fri 9:00AM-1PM Sat 9:00AM - Noon

O'Connell Shane M

11884 Brown School House Rd

Freedom, NY 14065

SWIS S/B/L ADDRESS & LEGAL DESCRIPTION & CK DIGIT

6.003-1-34.1 044200

Address: 11884 Brown School House Rd

Town of: Freedom

Yorkshire/pioneer School:

NYS Tax & Finance School District Code:

210 - 1 Family Res Roll Sect. 1

Parcel Acreage: 4.05

Account No.

Bank Code

CNTY 19,991,024 **Estimated State Aid:**

95,200

100.00

95,200

TOWN 101,000

PROPERTY TAXPAYER'S BILL OF RIGHTS

The Total Assessed Value of this property is:

The Uniform Percentage of Value used to establish assessments in your municipality was:

The assessor estimates the Full Market Value of this property as of July 1, 2012 was:

If you feel your assessment is too high, you have the right to seek a reduction in the future. For further information, please talk to your assessor or go to www.cattco.org/real_property. Please note that the period for filing complaints

on the above assessment has passed.

Value Tax Purpose Full Value Estimate Value Exemption Exemption Tax Purpose Full Value Estimate

PROPERTY TAXE Taxing Purpose	<u>SS</u>	Total Tax Levy	% Change From <u>Prior Year</u>	Taxable Assessed Value or Units	Rates per \$1000 or per Unit	Tax Amount
County Tax - 2014		974,852	6.0	95,200.00	8.311893	791.29
Medicaid		572,071	-1.1	95,200.00	4.877657	464.35
Town Tax - 2014		470,669	0.5	95,200.00	4.008312	381.59
Arcade Fire	TOTAL	51,819	8.6	95,200.00	.610259	58.10
If 65 or over, and this is your primary residence, you may be						

eligible for a Sr. Citizen exemption. You must apply by 3/1. For more information, call your assessor at 716/492-0961

Property description(s): 08 06 04

PENALTY SCHEDULE	Penalty/Interest	Amount	Total Due	,	
Due By: 01/31/2014	0.00	1,695.33	1,695.33		
02/28/2014	16.95	1,695.33	1,712.28		
03/31/2014	33.91	1.695.33	1.729.24		

TOTAL TAXES DUE

\$1,695.33

Apply For Third Party Notification By: 12/15/2014

11884 Brown School House Rd

CHECK BOX [] AND RETURN ENTIRE BILL FOR RECEIPT

2014 TOWN & COUNTY TAXES RECEIVER'S STUB

Pay By: 01/31/2014

02/28/2014

03/31/2014

0.00 1.695.33 16.95 1,695.33 33.91 1,695.33 1.695.33 1,712.28

1,729.24

Bill No. 000917 044200 6.003-1-34.1

Bank Code

TOTAL TAXES DUE

\$1,695.33

O'Connell Shane M 11884 Brown School House Rd Freedom, NY 14065

Town of:

School:

Property Address:

Freedom

Yorkshire/pioneer



* For Fiscal Year 01/01/2014 to 12/31/2014

* Warrant Date 12/11/2013

Bill No. Sequence No.

20.83

000918 815

Page No.

1 of 1

MAKE CHECKS PAYABLE TO:

Freedom Tax Collector 1188 Eagle Street POB 89 Sandusky, NY 14133

716-492-0961 ext 1

TO PAY IN PERSON

1188 Eagle St Mon 9:00AM-1PM

Wed 1-4PM (Jan only)

Thurs 1-4PM (Jan only) & 6-9PM

Fri 9:00AM-1PM Sat 9:00AM - Noon

O'Connor Stephen J O'Connor Wendy 11218 Maple Grove Rd Freedom, NY 14065

SWIS S/B/L ADDRESS & LEGAL DESCRIPTION & CK DIGIT

14.001-3-32 044200

Address: 11218 Maple Grove Rd

Town of: Freedom

School: Yorkshire/pioneer

NYS Tax & Finance School District Code:

240 - Rural res Roll Sect. 1

Parcel Acreage:

Account No. 0282

Bank Code

CNTY 19,991,024 **Estimated State Aid:**

128,000

100.00

128,000

TOWN 101,000

PROPERTY TAXPAYER'S BILL OF RIGHTS

The Total Assessed Value of this property is:

The Uniform Percentage of Value used to establish assessments in your municipality was:

The assessor estimates the Full Market Value of this property as of July 1, 2012 was:

If you feel your assessment is too high, you have the right to seek a reduction in the future. For further information, please talk to your assessor or go to www.cattco.org/real_property. Please note that the period for filing complaints on the above assessment has passed.

Exemption	<u>Value</u> <u>Tax Purpose</u>	Full Value Estimate	<u>Exemption</u>	<u>Value Tax Purpose</u> <u>Full Value Estima</u>	<u>ite</u>
Cvet C/t	20,000 COUNTY/TOW	N 20,000	Dvet C/t	40,000 COUNTY/TOWN 40,000	

PROPERTY TAX Taxing Purpose	<u>ES</u>	Total Tax Levy	% Change From Prior Year	Taxable Assessed Value or Units	Rates per \$1000 or per Unit	Tax Amount
					<u></u>	
County Tax - 2014		974,852	6.0	68,000.00	8.311893	565.21
Medicaid		572,071	-1.1	68,000.00	4.877657	331.68
Town Tax - 2014		470,669	0.5	68,000.00	4.008312	272.57
Arcade Fire	TOTAL	51,819	8.6	128,000.00	.610259	78.11
If 65 or over, and the	nis is your prima	ry residence, you may be				
eligible for a Sr. Citizen exemption. You must apply by 3/1.						
For more information	on, call your ass	essor at 716/492-0961				

Property description(s): 37 06 03

renaity/interest	Amount	10tal Due
0.00	1,247.57	1,247.57
12.48	1,247.57	1,260.05
24.95	1,247.57	1,272.52
	0.00 12.48	0.00 1,247.57 12.48 1,247.57

TOTAL TAXES DUE

\$1,247.57

Apply For Third Party Notification By: 12/15/2014

CHECK BOX [] AND RETURN ENTIRE BILL FOR RECEIPT

Bill No. 000918 2014 TOWN & COUNTY TAXES 044200 14.001-3-32 RECEIVER'S STUB Town of: Freedom Pay By: 01/31/2014 **Bank Code** 0.00 1.247.57 1,247.57 School: Yorkshire/pioneer 02/28/2014 12.48 1,247.57 1,260.05 Property Address: 11218 Maple Grove Rd TOTAL TAXES DUE 03/31/2014 24.95 1,247.57 1,272.52 \$1,247.57

O'Connor Stephen J O'Connor Wendy 11218 Maple Grove Rd Freedom, NY 14065



* For Fiscal Year 01/01/2014 to 12/31/2014

* Warrant Date 12/11/2013

Bill No. Sequence No.

000919

Page No.

816 1 of 1

MAKE CHECKS PAYABLE TO:

Freedom Tax Collector 1188 Eagle Street POB 89 Sandusky, NY 14133

716-492-0961 ext 1

TO PAY IN PERSON

1188 Eagle St Mon 9:00AM-1PM

Wed 1-4PM (Jan only)

Thurs 1-4PM (Jan only) & 6-9PM

Fri 9:00AM-1PM Sat 9:00AM - Noon

O'Donnell P. Anne PO Box 136 Freedom, NY 14065 SWIS S/B/L ADDRESS & LEGAL DESCRIPTION & CK DIGIT

13.004-1-4.8 044200

Address: 10888 Brown School House Rd

Town of: Freedom

School: Yorkshire/pioneer

NYS Tax & Finance School District Code:

125,000

100.00

125,000

210 - 1 Family Res Roll Sect. 1 Parcel Acreage: 4.80

Account No.

Bank Code

Estimated State Aid:

CNTY 19,991,024

TOWN 101,000

PROPERTY TAXPAYER'S BILL OF RIGHTS

The Total Assessed Value of this property is:

The Uniform Percentage of Value used to establish assessments in your municipality was:

The assessor estimates the Full Market Value of this property as of July 1, 2012 was:

If you feel your assessment is too high, you have the right to seek a reduction in the future. For further information,

please talk to your assessor or go to www.cattco.org/real_property. Please note that the period for filing complaints on the above assessment has passed.

Value Tax Purpose Full Value Estimate Value Exemption Exemption Tax Purpose Full Value Estimate

PROPERTY TAX	<u>ES</u>		% Change From	Taxable Assessed Value or Units	Rates per \$1000		
Taxing Purpose		Total Tax Levy	Prior Year	Tunus Tissessed (und of cinis	or per Unit	Tax Amount	
County Tax - 2014		974,852	6.0	125,000.00	8.311893	1,038.99	
Medicaid		572,071	-1.1	125,000.00	4.877657	609.71	
Town Tax - 2014		470,669	0.5	125,000.00	4.008312	501.04	
Arcade Fire	TOTAL	51,819	8.6	125,000.00	.610259	76.28	
If 65 or over, and th	nis is your prima	ry residence, you may be					
eligible for a Sr. Citizen exemption. You must apply by 3/1.							
For more information	For more information, call your assessor at 716/492-0961						

Property description(s): 12 06 04

Ff 393.00

PENALTY SCHEDULE	Penalty/Interest	Amount	Total Due
Due By: 01/31/2014	0.00	2,226.02	2,226.02
02/28/2014	22.26	2,226.02	2,248.28
03/31/2014	44.52	2,226.02	2,270.54

TOTAL TAXES DUE

\$2,226.02

Apply For Third Party Notification By: 12/15/2014

10888 Brown School House Rd

CHECK BOX [] AND RETURN ENTIRE BILL FOR RECEIPT

2014 TOWN & COUNTY TAXES RECEIVER'S STUB

000919

School:

Town of:

Freedom

Pay By: 01/31/2014

03/31/2014

2,226.02

2,226.02

Bank Code 2,226,02

044200 13.004-1-4.8

Property Address:

Yorkshire/pioneer

02/28/2014

22.26 2,226.02

0.00

44.52

2,248.28 2,270.54 TOTAL TAXES DUE

Bill No.

\$2,226.02

O'Donnell P. Anne PO Box 136 Freedom, NY 14065



* For Fiscal Year 01/01/2014 to 12/31/2014

* Warrant Date 12/11/2013

Bill No. Sequence No.

000920

Page No.

817 1 of 1

MAKE CHECKS PAYABLE TO:

Freedom Tax Collector 1188 Eagle Street POB 89 Sandusky, NY 14133

716-492-0961 ext 1

TO PAY IN PERSON

1188 Eagle St Mon 9:00AM-1PM Wed 1-4PM (Jan only)

Thurs 1-4PM (Jan only) & 6-9PM

Fri 9:00AM-1PM Sat 9:00AM - Noon

Olszowka Larry 40 St. Marys Rd Buffalo, NY 14211

SWIS S/B/L ADDRESS & LEGAL DESCRIPTION & CK DIGIT

044200 6.003-5-7.3 Address: 915 Eagle St **Town of:** Freedom

School: Yorkshire/pioneer

NYS Tax & Finance School District Code:

21,100

100.00

21,100

314 - Rural vac<10 **Roll Sect.** 1 **Parcel Acreage:** 9.80

Account No. 1531

Estimated State Aid:

Bank Code

CNTY 19,991,024

TOWN 101,000

PROPERTY TAXPAYER'S BILL OF RIGHTS

The Total Assessed Value of this property is:

For more information, call your assessor at 716/492-0961

The **Uniform Percentage of Value** used to establish assessments in your municipality was:

The assessor estimates the **Full Market Value** of this property **as of July 1, 2012 was:**

If you feel your assessment is too high, you have the right to seek a reduction in the future. For further information, please talk to your assessor or go to www.cattco.org/real_property. Please note that the period for filing complaints on the above assessment has passed.

Exemption Value Tax Purpose Full Value Estimate Exemption Value Tax Purpose Full Value Estimate

PROPERTY TAXES Taxing Purpose	Total Tax Levy	% Change From <u>Prior Year</u>	Taxable Assessed Value or Units	Rates per \$1000 or per Unit	Tax Amount
County Tax - 2014	974,852	6.0	21,100.00	8.311893	175.38
Medicaid	572,071	-1.1	21,100.00	4.877657	102.92
Town Tax - 2014	470,669	0.5	21,100.00	4.008312	84.58
Arcade Fire TOTAL	51,819	8.6	21,100.00	.610259	12.88
If 65 or over, and this is your prima	ry residence, you may be				
eligible for a Sr. Citizen exemption. You must apply by 3/1.					

Property description(s): 31 06 03

PENALTY SCHEDULE	Penaity/Interest	<u>Amount</u>	Total Due
Due By: 01/31/2014	0.00	375.76	375.76
02/28/2014	3.76	375.76	379.52
03/31/2014	7.52	375.76	383.28

TOTAL TAXES DUE

\$375.76

Apply For Third Party Notification By: 12/15/2014

Taxes paid by _____CA CH

CHECK BOX [] AND RETURN ENTIRE BILL FOR RECEIPT

Bill No. 2014 TOWN & COUNTY TAXES 000920 044200 RECEIVER'S STUB 6.003-5-7.3 Freedom Town of: Pay By: 01/31/2014 **Bank Code** 0.00 375.76 375.76 School: Yorkshire/pioneer 02/28/2014 3.76 375.76 379.52 Property Address: 915 Eagle St TOTAL TAXES DUE 03/31/2014 7.52 375.76 383.28 \$375.76

Olszowka Larry 40 St. Marys Rd Buffalo, NY 14211



* For Fiscal Year 01/01/2014 to 12/31/2014

* Warrant Date 12/11/2013

Bill No. Sequence No.

000921

Page No.

818 1 of 1

MAKE CHECKS PAYABLE TO:

Freedom Tax Collector 1188 Eagle Street POB 89 Sandusky, NY 14133

716-492-0961 ext 1

TO PAY IN PERSON

1188 Eagle St Mon 9:00AM-1PM Wed 1-4PM (Jan only)

Thurs 1-4PM (Jan only) & 6-9PM

Fri 9:00AM-1PM Sat 9:00AM - Noon

Opper Ernest Opper Barbara A 6290 Crosswinds Ct E Amherst, NY 14705

SWIS S/B/L ADDRESS & LEGAL DESCRIPTION & CK DIGIT

044200 14.003-1-3.3 Address: Edmunds Rd Town of: Freedom

Yorkshire/pioneer School:

NYS Tax & Finance School District Code:

322 - Rural vac>10 Roll Sect. 1 Parcel Acreage: 30.45

Account No. 1100

Bank Code

CNTY 19,991,024 **Estimated State Aid:** 38,100

100.00

38,100

TOWN 101,000

PROPERTY TAXPAYER'S BILL OF RIGHTS

The Total Assessed Value of this property is:

The Uniform Percentage of Value used to establish assessments in your municipality was: The assessor estimates the Full Market Value of this property as of July 1, 2012 was:

If you feel your assessment is too high, you have the right to seek a reduction in the future. For further information, please talk to your assessor or go to www.cattco.org/real_property. Please note that the period for filing complaints

on the above assessment has passed.

Exemption	Value	Tax Purpose	Full Value Estimate	Exemption	Value	Tax Purpose	Full Value Estimate
Exchiption	v aruc	Tux Turpose	I dii value Estillate	Excliption	v aruc	Tax Turpose	Tull value Estillate

PROPERTY TAX Taxing Purpose	<u>ES</u>	Total Tax Levy	% Change From Prior Year	Taxable Assessed Value or Units	Rates per \$1000 or per Unit	Tax Amount	
					<u> </u>		
County Tax - 2014		974,852	6.0	38,100.00	8.311893	316.68	
Medicaid		572,071	-1.1	38,100.00	4.877657	185.84	
Town Tax - 2014		470,669	0.5	38,100.00	4.008312	152.72	
Arcade Fire	TOTAL	51,819	8.6	38,100.00	.610259	23.25	
If 65 or over, and this is your primary residence, you may be							
eligible for a Sr. Ci	tizen exemption.	You must apply by 3/1.					
For more information	on, call your ass	essor at 716/492-0961					

Property description(s): 04 06 04

PENALTY SCHEDULE	Penaity/Interest	<u>Amount</u>	<u> 1 otai Due</u>
Due By: 01/31/2014	0.00	678.49	678.49
02/28/2014	6.78	678.49	685.27
03/31/2014	13.57	678.49	692.06

\$678.49

Apply For Third Party Notification By: 12/15/2014

TOTAL TAXES DUE

CHECK BOX [] AND RETURN ENTIRE BILL FOR RECEIPT

Bill No. 000921 2014 TOWN & COUNTY TAXES 044200 14.003-1-3.3 RECEIVER'S STUB Town of: Freedom Pay By: 01/31/2014 **Bank Code** 0.00 678.49 678.49 School: Yorkshire/pioneer 02/28/2014 6.78 678.49 685.27 Property Address: Edmunds Rd TOTAL TAXES DUE 03/31/2014 678.49 692.06 13.57 \$678.49

Opper Ernest Opper Barbara A 6290 Crosswinds Ct E Amherst, NY 14705



* For Fiscal Year 01/01/2014 to 12/31/2014

* Warrant Date 12/11/2013

Bill No. Sequence No.

000922 819 1 of 1

Page No.

MAKE CHECKS PAYABLE TO:

Freedom Tax Collector 1188 Eagle Street POB 89 Sandusky, NY 14133

716-492-0961 ext 1

TO PAY IN PERSON

1188 Eagle St Mon 9:00AM-1PM Wed 1-4PM (Jan only)

Thurs 1-4PM (Jan only) & 6-9PM

Fri 9:00AM-1PM Sat 9:00AM - Noon

Osborne Ronald K Osborne Kathleen 2564 Stone Quarry Rd Delevan, NY 14042

SWIS S/B/L ADDRESS & LEGAL DESCRIPTION & CK DIGIT

044200 13.004-1-26.2

Address: 2564 Stone Quarry Rd

Town of: Freedom

School: Yorkshire/pioneer

NYS Tax & Finance School District Code:

210 - 1 Family Res Roll Sect. 1

1.06

Parcel Acreage: Account No. 0730

Bank Code

Estimated State Aid: CNTY 19,991,024

109,600

100.00

109,600

TOWN 101,000

PROPERTY TAXPAYER'S BILL OF RIGHTS

The Total Assessed Value of this property is:

For more information, call your assessor at 716/492-0961

The Uniform Percentage of Value used to establish assessments in your municipality was:

The assessor estimates the **Full Market Value** of this property **as of July 1, 2012 was:**If you feel your assessment is too high, you have the right to seek a reduction in the future.

If you feel your assessment is too high, you have the right to seek a reduction in the future. For further information, please talk to your assessor or go to www.cattco.org/real_property. Please note that the period for filing complaints on the above assessment has passed.

 Exemption
 Value
 Tax Purpose
 Full Value Estimate
 Exemption
 Value
 Tax Purpose
 Full Value Estimate

 Wvet C/t
 12,000 COUNTY/TOWN
 12,000
 12,000
 12,000
 12,000
 12,000
 12,000
 12,000
 12,000
 12,000
 12,000
 12,000
 12,000
 12,000
 12,000
 12,000
 12,000
 12,000
 12,000
 12,000
 12,000
 12,000
 12,000
 12,000
 12,000
 12,000
 12,000
 12,000
 12,000
 12,000
 12,000
 12,000
 12,000
 12,000
 12,000
 12,000
 12,000
 12,000
 12,000
 12,000
 12,000
 12,000
 12,000
 12,000
 12,000
 12,000
 12,000
 12,000
 12,000
 12,000
 12,000
 12,000
 12,000
 12,000
 12,000
 12,000
 12,000
 12,000
 12,000
 12,000
 12,000
 12,000
 12,000
 12,000
 12,000
 12,000
 12,000
 12,000
 12,000
 12,000
 12,000
 12,000
 12,000

PROPERTY TAX Taxing Purpose	<u>ES</u>	Total Tax Levy	% Change From <u>Prior Year</u>	Taxable Assessed Value or Units	Rates per \$1000 or per Unit	Tax Amount
County Tax - 2014		974,852	6.0	97,600.00	8.311893	811.24
Medicaid		572,071	-1.1	97,600.00	4.877657	476.06
Town Tax - 2014		470,669	0.5	97,600.00	4.008312	391.21
School Relevy						1,214.40
Delevan Fire	TOTAL	9,000	0.0	109,600.00	.386094	42.32
If 65 or over, and this is your primary residence, you may be						
eligible for a Sr. Cit	izen exemption	You must apply by 3/1.				

Property description(s): 27 06 04

renaity/interest	Amount	Total Due
0.00	2,935.23	2,935.23
29.35	2,935.23	2,964.58
58.70	2,935.23	2,993.93
	0.00 29.35	0.00 2,935.23 29.35 2,935.23

TOTAL TAXES DUE

\$2,935.23

Apply For Third Party Notification By: 12/15/2014

Taxes paid by _____CA C

CHECK BOX [] AND RETURN ENTIRE BILL FOR RECEIPT

Bill No. 000922 2014 TOWN & COUNTY TAXES 044200 13.004-1-26.2 RECEIVER'S STUB Freedom Town of: Pay By: 01/31/2014 **Bank Code** 0.00 2,935,23 2,935.23 School: Yorkshire/pioneer 02/28/2014 29.35 2,935.23 2,964.58 Property Address: 2564 Stone Quarry Rd TOTAL TAXES DUE 03/31/2014 58.70 2,935.23 2,993.93 \$2,935.23

Osborne Ronald K Osborne Kathleen 2564 Stone Quarry Rd Delevan, NY 14042



* For Fiscal Year 01/01/2014 to 12/31/2014

* Warrant Date 12/11/2013

Bill No. Sequence No.

000923 820

Page No.

1 of 1

MAKE CHECKS PAYABLE TO:

Freedom Tax Collector 1188 Eagle Street POB 89 Sandusky, NY 14133

716-492-0961 ext 1

TO PAY IN PERSON

1188 Eagle St Mon 9:00AM-1PM Wed 1-4PM (Jan only)

Thurs 1-4PM (Jan only) & 6-9PM

Fri 9:00AM-1PM Sat 9:00AM - Noon

Osborne Scott 10965 Maple Grove Rd Freedom, NY 14065

SWIS S/B/L ADDRESS & LEGAL DESCRIPTION & CK DIGIT

14.003-1-3.14 044200

Address: 10965 Maple Grove Rd

Town of: Freedom

School: Yorkshire/pioneer

NYS Tax & Finance School District Code:

210 - 1 Family Res Roll Sect. 1 130.00 X 232.00

Parcel Dimensions:

Account No.

Bank Code

CNTY 19,991,024 **Estimated State Aid:**

64,000

100.00

64,000

TOWN 101,000

PROPERTY TAXPAYER'S BILL OF RIGHTS

The Total Assessed Value of this property is:

The Uniform Percentage of Value used to establish assessments in your municipality was:

The assessor estimates the Full Market Value of this property as of July 1, 2012 was:

If you feel your assessment is too high, you have the right to seek a reduction in the future. For further information, please talk to your assessor or go to www.cattco.org/real_property. Please note that the period for filing complaints on the above assessment has passed.

For more information, call your assessor at 716/492-0961

Value Tax Purpose Full Value Estimate Value Exemption Exemption Tax Purpose Full Value Estimate

PROPERTY TAX	ES		% Change From	Taxable Assessed Value or Units	Rates per \$1000		
Taxing Purpose		Total Tax Levy	Prior Year		or per Unit	Tax Amount	
County Tax - 2014		974,852	6.0	64,000.00	8.311893	531.96	
Medicaid		572,071	-1.1	64,000.00	4.877657	312.17	
Town Tax - 2014		470,669	0.5	64,000.00	4.008312	256.53	
Arcade Fire	TOTAL	51,819	8.6	64,000.00	.610259	39.06	
If 65 or over, and this is your primary residence, you may be							
eligible for a Sr. Citizen exemption. You must apply by 3/1.							

Property description(s): 36 06 04

Ff 263.50

PENALTY SCHEDULE	Penalty/Interest	<u>Amount</u>	Total Due
Due By: 01/31/2014	0.00	1,139.72	1,139.72
02/28/2014	11.40	1,139.72	1,151.12
03/31/2014	22.79	1,139.72	1,162.51

TOTAL TAXES DUE

\$1,139.72

Apply For Third Party Notification By: 12/15/2014

CHECK BOX [] AND RETURN ENTIRE BILL FOR RECEIPT

2014 TOWN & COUNTY TAXES RECEIVER'S STUB

Pay By: 01/31/2014 0.00 1.139.72 1.139.72 02/28/2014 11.40 1,139.72 1,151.12 03/31/2014 22.79 1,139.72 1,162.51

044200 14.003-1-3.14

Bank Code

Bill No.

TOTAL TAXES DUE

\$1,139.72

000923

Osborne Scott 10965 Maple Grove Rd Freedom, NY 14065

Freedom

Yorkshire/pioneer

10965 Maple Grove Rd

Town of:

School:

Property Address:



* For Fiscal Year 01/01/2014 to 12/31/2014

* Warrant Date 12/11/2013

Bill No. Sequence No.

000924 821

Page No. 1 of 1

MAKE CHECKS PAYABLE TO:

Freedom Tax Collector 1188 Eagle Street POB 89 Sandusky, NY 14133

716-492-0961 ext 1

TO PAY IN PERSON

1188 Eagle St Mon 9:00AM-1PM Wed 1-4PM (Jan only)

Thurs 1-4PM (Jan only) & 6-9PM

Fri 9:00AM-1PM Sat 9:00AM - Noon

Owens Lenny M Owens Marcia A 11718 Rte 98 Freedom, NY 14065

SWIS S/B/L ADDRESS & LEGAL DESCRIPTION & CK DIGIT

6.003-2-27 044200 Address: 11718 Rte 98 Town of: Freedom School: Yorkshire/pioneer

NYS Tax & Finance School District Code:

106,000

100.00

210 - 1 Family Res Roll Sect. 1 **Parcel Dimensions:** 198.00 X 200.00

Account No.

Bank Code

Estimated State Aid:

CNTY 19,991,024

TOWN 101,000

PROPERTY TAXPAYER'S BILL OF RIGHTS

The Total Assessed Value of this property is:

The Uniform Percentage of Value used to establish assessments in your municipality was: The assessor estimates the Full Market Value of this property as of July 1, 2012 was:

106,000 If you feel your assessment is too high, you have the right to seek a reduction in the future. For further information, please talk to your assessor or go to www.cattco.org/real_property. Please note that the period for filing complaints

on the above assessment has passed.

For more information, call your assessor at 716/492-0961

Value Tax Purpose Full Value Estimate Value Exemption Exemption Tax Purpose Full Value Estimate

PROPERTY TAX	<u>ES</u>		% Change From	Taxable Assessed Value or Units	Rates per \$1000		
Taxing Purpose		Total Tax Levy	Prior Year		or per Unit	Tax Amount	
County Tax - 2014		974,852	6.0	106,000.00	8.311893	881.06	
Medicaid		572,071	-1.1	106,000.00	4.877657	517.03	
Town Tax - 2014		470,669	0.5	106,000.00	4.008312	424.88	
Arcade Fire	TOTAL	51,819	8.6	106,000.00	.610259	64.69	
If 65 or over, and this is your primary residence, you may be							
eligible for a Sr. Citizen exemption. You must apply by 3/1.							

Property description(s): 07 06 04

Penaity/Interest	Amount	<u> 1 otai Due</u>
0.00	1,887.66	1,887.66
18.88	1,887.66	1,906.54
37.75	1,887.66	1,925.41
	0.00 18.88	18.88 1,887.66

TOTAL TAXES DUE

\$1,887.66

Apply For Third Party Notification By: 12/15/2014

CHECK BOX [] AND RETURN ENTIRE BILL FOR RECEIPT

Bill No. 000924 2014 TOWN & COUNTY TAXES 044200 RECEIVER'S STUB 6.003-2-27 Town of: Freedom Pay By: 01/31/2014 **Bank Code** 0.00 1.887.66 1.887.66 School: Yorkshire/pioneer 02/28/2014 18.88 1,887.66 1,906.54 Property Address: 11718 Rte 98 TOTAL TAXES DUE 03/31/2014 37.75 1,887.66 1,925.41 \$1,887.66

Owens Lenny M Owens Marcia A 11718 Rte 98 Freedom, NY 14065



* For Fiscal Year 01/01/2014 to 12/31/2014

* Warrant Date 12/11/2013

Bill No. Sequence No.

000925 822

Roll Sect. 1

Page No. 1 of 1

MAKE CHECKS PAYABLE TO:

Freedom Tax Collector 1188 Eagle Street POB 89 Sandusky, NY 14133

716-492-0961 ext 1

TO PAY IN PERSON

1188 Eagle St Mon 9:00AM-1PM Wed 1-4PM (Jan only)

Thurs 1-4PM (Jan only) & 6-9PM

Fri 9:00AM-1PM Sat 9:00AM - Noon

Palmer John T Palmer Loretta Paula Dilloway 11662 Sparks Rd Freedom, NY 14065

SWIS S/B/L ADDRESS & LEGAL DESCRIPTION & CK DIGIT

6.003-1-26.1 044200 Address: 11735 Rte 98 Town of: Freedom

Yorkshire/pioneer School:

NYS Tax & Finance School District Code:

25,200

100.00

25,200

312 - Vac w/imprv **Parcel Dimensions:** 200.00 X 398.00

Account No.

Bank Code

Estimated State Aid:

CNTY 19,991,024

TOWN 101,000

PROPERTY TAXPAYER'S BILL OF RIGHTS The Total Assessed Value of this property is:

The Uniform Percentage of Value used to establish assessments in your municipality was: The assessor estimates the Full Market Value of this property as of July 1, 2012 was:

If you feel your assessment is too high, you have the right to seek a reduction in the future. For further information, please talk to your assessor or go to www.cattco.org/real_property. Please note that the period for filing complaints

on the above assessment has passed.

For more information, call your assessor at 716/492-0961

Exemption	Value	Tax Purpose	Full Value Estimate	Exemption	Value	Tax Purpose	Full Value Estimate
Exchiption	v aruc	Tux Turpose	I dii value Estillate	Excliption	v aruc	Tax Turpose	Tull value Estillate

PROPERTY TAX Taxing Purpose	<u>ES</u>	Total Tax Levy	% Change From <u>Prior Year</u>	Taxable Assessed Value or Units	Rates per \$1000 or per Unit	Tax Amount	
County Tax - 2014		974,852	6.0	25,200.00	8.311893	209.46	
Medicaid		572,071	-1.1	25,200.00	4.877657	122.92	
Town Tax - 2014		470,669	0.5	25,200.00	4.008312	101.01	
Arcade Fire	TOTAL	51,819	8.6	25,200.00	.610259	15.38	
If 65 or over, and this is your primary residence, you may be							
eligible for a Sr. Citizen exemption. You must apply by 3/1.							

Property description(s): 07 06 04

PENALTY SCHEDULE	Penaity/Interest	<u>Amount</u>	Total Due
Due By: 01/31/2014	0.00	448.77	448.77
02/28/2014	4.49	448.77	453.26
03/31/2014	8.98	448.77	457.75

TOTAL TAXES DUE

\$448.77

Apply For Third Party Notification By: 12/15/2014

CHECK BOX [] AND RETURN ENTIRE BILL FOR RECEIPT

Bill No. 000925 2014 TOWN & COUNTY TAXES 044200 6.003-1-26.1 RECEIVER'S STUB Town of: Freedom Pay By: 01/31/2014 **Bank Code** 0.00 448.77 448.77 School: Yorkshire/pioneer 02/28/2014 4.49 448.77 453.26 Property Address: 11735 Rte 98 TOTAL TAXES DUE 457.75 03/31/2014 8.98 448.77 \$448.77

Palmer John T Palmer Loretta Paula Dilloway 11662 Sparks Rd Freedom, NY 14065



* For Fiscal Year 01/01/2014 to 12/31/2014

* Warrant Date 12/11/2013

Bill No. Sequence No.

000926

824

Page No. 1 of 1

MAKE CHECKS PAYABLE TO:

Freedom Tax Collector 1188 Eagle Street POB 89 Sandusky, NY 14133

716-492-0961 ext 1

TO PAY IN PERSON 1188 Eagle St Mon 9:00AM-1PM

Wed 1-4PM (Jan only)

Thurs 1-4PM (Jan only) & 6-9PM

Fri 9:00AM-1PM Sat 9:00AM - Noon

Palmisano Gregory Palmisano Patricia 10321 Marble Springs Rd Delevan, NY 14042

SWIS S/B/L ADDRESS & LEGAL DESCRIPTION & CK DIGIT

22.002-1-12.2 044200

Address: 10321 Marble Springs Rd

Town of: Freedom

School: Yorkshire/pioneer

NYS Tax & Finance School District Code:

210 - 1 Family Res Roll Sect. 1 **Parcel Dimensions:** 94.20 X 163.20

Account No.

70,100

100.00

70,100

Bank Code

Estimated State Aid:

CNTY 19,991,024

TOWN 101,000

PROPERTY TAXPAYER'S BILL OF RIGHTS

The Total Assessed Value of this property is:

The Uniform Percentage of Value used to establish assessments in your municipality was: The assessor estimates the Full Market Value of this property as of July 1, 2012 was:

If you feel your assessment is too high, you have the right to seek a reduction in the future. For further information, please talk to your assessor or go to www.cattco.org/real_property. Please note that the period for filing complaints

on the above assessment has passed.

For more information, call your assessor at 716/492-0961

Exemption	Value	Tax Purpose	Full Value Estimate	Exemption	Value	Tax Purpose	Full Value Estimate
Exchiption	v aruc	Tux Turpose	I dii value Estillate	Excliption	v aruc	Tax Turpose	Tull value Estillate

PROPERTY TAXE	<u>'S</u>		% Change From	Taxable Assessed Value or Units	Rates per \$1000	
Taxing Purpose		Total Tax Levy	Prior Year	Tunus Tabbesseu Vunue of Chins	or per Unit	Tax Amount
County Tax - 2014		974,852	6.0	70,100.00	8.311893	582.66
Medicaid		572,071	-1.1	70,100.00	4.877657	341.92
Town Tax - 2014		470,669	0.5	70,100.00	4.008312	280.98
Delevan Fire	TOTAL	9,000	0.0	70,100.00	.386094	27.07
If 65 or over, and this is your primary residence, you may be						
eligible for a Sr. Citizen exemption. You must apply by 3/1.						

Property description(s): 18 06 04

PENALTY SCHEDULE	renaity/interest	Amount	1 otal Due
Due By: 01/31/2014	0.00	1,232.63	1,232.63
02/28/2014	12.33	1,232.63	1,244.96
03/31/2014	24.65	1,232.63	1,257.28

TOTAL TAXES DUE

\$1,232.63

Apply For Third Party Notification By: 12/15/2014

CHECK BOX [] AND RETURN ENTIRE BILL FOR RECEIPT

Bill No. 000926 2014 TOWN & COUNTY TAXES 044200 22.002-1-12.2 RECEIVER'S STUB Town of: Freedom Pay By: 01/31/2014 **Bank Code** 0.00 1,232,63 1,232.63 School: Yorkshire/pioneer 02/28/2014 12.33 1,232.63 1,244.96 Property Address: 10321 Marble Springs Rd TOTAL TAXES DUE 03/31/2014 24.65 1,232.63 1,257.28 \$1,232.63

Palmisano Gregory Palmisano Patricia 10321 Marble Springs Rd Delevan, NY 14042



* For Fiscal Year 01/01/2014 to 12/31/2014

* Warrant Date 12/11/2013

Bill No. Sequence No.

000927 825

Page No.

1 of 1

MAKE CHECKS PAYABLE TO:

Freedom Tax Collector 1188 Eagle Street POB 89 Sandusky, NY 14133

716-492-0961 ext 1

TO PAY IN PERSON 1188 Eagle St Mon 9:00AM-1PM

Wed 1-4PM (Jan only)

Thurs 1-4PM (Jan only) & 6-9PM

Fri 9:00AM-1PM Sat 9:00AM - Noon

Paluch Leonard 26 Milton Ave

West Seneca, NY 14224

SWIS S/B/L ADDRESS & LEGAL DESCRIPTION & CK DIGIT

6.004-1-49.4 044200 Address: 895 Eagle St Town of: Freedom

School: Yorkshire/pioneer

NYS Tax & Finance School District Code:

38,500

100.00

38,500

312 - Vac w/imprv Roll Sect. 1

28.15

Parcel Acreage:

Account No.

Estimated State Aid:

Bank Code

CNTY 19,991,024

TOWN 101,000

PROPERTY TAXPAYER'S BILL OF RIGHTS

The Total Assessed Value of this property is:

The Uniform Percentage of Value used to establish assessments in your municipality was: The assessor estimates the Full Market Value of this property as of July 1, 2012 was:

If you feel your assessment is too high, you have the right to seek a reduction in the future. For further information, please talk to your assessor or go to www.cattco.org/real_property. Please note that the period for filing complaints

on the above assessment has passed.

For more information, call your assessor at 716/492-0961

Value Tax Purpose Full Value Estimate Value Exemption Exemption Tax Purpose Full Value Estimate

PROPERTY TAXES <u>Taxing Purpose</u>		Total Tax Levy	% Change From <u>Prior Year</u>	Taxable Assessed Value or Units	Rates per \$1000 or per Unit	Tax Amount
County Tax - 2014		974,852	6.0	38,500.00	8.311893	320.01
Medicaid		572,071	-1.1	38,500.00	4.877657	187.79
Town Tax - 2014		470,669	0.5	38,500.00	4.008312	154.32
Arcade Fire	TOTAL	51,819	8.6	38,500.00	.610259	23.49
If 65 or over, and this is your primary residence, you may be						
eligible for a Sr. Citizer	n exemption.	You must apply by 3/1.				

Property description(s): 23 06 03

Penaity/Interest	Amount	<u> 1 otai Due</u>
0.00	685.61	685.61
6.86	685.61	692.47
13.71	685.61	699.32
	0.00 6.86	0.00 685.61 6.86 685.61

TOTAL TAXES DUE

\$685.61

Apply For Third Party Notification By: 12/15/2014

CHECK BOX [] AND RETURN ENTIRE BILL FOR RECEIPT

Bill No. 000927 2014 TOWN & COUNTY TAXES 044200 6.004-1-49.4 RECEIVER'S STUB Freedom Town of: Pay By: 01/31/2014 **Bank Code** 0.00 685.61 685.61 School: Yorkshire/pioneer 02/28/2014 6.86 685.61 692.47 Property Address: 895 Eagle St TOTAL TAXES DUE 03/31/2014 13.71 685.61 699.32 \$685.61

Paluch Leonard 26 Milton Ave West Seneca, NY 14224



* For Fiscal Year 01/01/2014 to 12/31/2014

* Warrant Date 12/11/2013

Bill No. Sequence No.

000928 826

Page No.

1 of 1

MAKE CHECKS PAYABLE TO:

Freedom Tax Collector 1188 Eagle Street POB 89 Sandusky, NY 14133

716-492-0961 ext 1

TO PAY IN PERSON

1188 Eagle St Mon 9:00AM-1PM Wed 1-4PM (Jan only)

Thurs 1-4PM (Jan only) & 6-9PM

Fri 9:00AM-1PM Sat 9:00AM - Noon

Paolucci Maureen E 241 Hartford Ave Kenmore, NY 14223

SWIS S/B/L ADDRESS & LEGAL DESCRIPTION & CK DIGIT

6.004-1-33 044200

Address: Scotch/Blooming Hill Rd

Town of: Freedom

School: Yorkshire/pioneer

NYS Tax & Finance School District Code:

61.900

100.00

260 - Seasonal res Roll Sect. 1

Parcel Dimensions: 150.00 X 300.00

Account No.

Bank Code

Estimated State Aid:

CNTY 19,991,024

TOWN 101,000

PROPERTY TAXPAYER'S BILL OF RIGHTS

The Total Assessed Value of this property is:

The Uniform Percentage of Value used to establish assessments in your municipality was:

The assessor estimates the Full Market Value of this property as of July 1, 2012 was:

61.900 If you feel your assessment is too high, you have the right to seek a reduction in the future. For further information, please talk to your assessor or go to www.cattco.org/real_property. Please note that the period for filing complaints

on the above assessment has passed.

Value Tax Purpose Full Value Estimate Value Exemption Exemption Tax Purpose Full Value Estimate

PROPERTY TAX Taxing Purpose	<u>ŒS</u>	Total Tax Levy	% Change From <u>Prior Year</u>	Taxable Assessed Value or Units	Rates per \$1000 or per Unit	Tax Amount
County Tax - 2014		974,852	6.0	61,900.00	8.311893	514.51
Medicaid		572,071	-1.1	61,900.00	4.877657	301.93
Town Tax - 2014		470,669	0.5	61,900.00	4.008312	248.11
School Relevy						938.89
Arcade Fire	TOTAL	51,819	8.6	61,900.00	.610259	37.78
If 65 or over, and t	his is your prima	ry residence, you may be				
eligible for a Sr. Ci	itizen exemption	You must apply by 3/1.				

Property description(s): 07 06 03 Blooming Hill Sd Lot-4

For more information, call your assessor at 716/492-0961

renaity/interest	Amount	1 otal Due
0.00	2,041.22	2,041.22
20.41	2,041.22	2,061.63
40.82	2,041.22	2,082.04
	0.00 20.41	0.00 2,041.22 20.41 2,041.22

TOTAL TAXES DUE

\$2,041.22

Apply For Third Party Notification By: 12/15/2014

Scotch/Blooming Hill Rd

CHECK BOX [] AND RETURN ENTIRE BILL FOR RECEIPT

2014 TOWN & COUNTY TAXES RECEIVER'S STUB Freedom Town of: School: Yorkshire/pioneer

Pay By: 01/31/2014 0.00 2.041.22 2.041.22 02/28/2014 20.41 2,041.22 2,061.63 03/31/2014 40.82 2.041.22 2,082.04

TOTAL TAXES DUE \$2,041.22

000928

6.004-1-33

Bill No.

Bank Code

044200

Paolucci Maureen E 241 Hartford Ave Kenmore, NY 14223

Property Address:



* For Fiscal Year 01/01/2014 to 12/31/2014

* Warrant Date 12/11/2013

Bill No. Sequence No.

000930

827

Page No. 1 of 1

MAKE CHECKS PAYABLE TO:

Freedom Tax Collector

Sandusky, NY 14133

716-492-0961 ext 1

1188 Eagle Street POB 89

TO PAY IN PERSON

1188 Eagle St Mon 9:00AM-1PM Wed 1-4PM (Jan only)

Thurs 1-4PM (Jan only) & 6-9PM

Fri 9:00AM-1PM

Sat 9:00AM - Noon

Parker Kevin H Parker Judith A 86 Baird Rd

Farmersville Station.NY 14060

SWIS S/B/L ADDRESS & LEGAL DESCRIPTION & CK DIGIT

14.004-1-16.1 044200 Address: 86 Baird Rd Town of: Freedom

School: Yorkshire/pioneer

NYS Tax & Finance School District Code:

182,200

100.00

182,200

240 - Rural res Roll Sect. 1

10.00

Parcel Acreage: Account No. 0532

Bank Code

Estimated State Aid:

CNTY 19,991,024

TOWN 101,000

PROPERTY TAXPAYER'S BILL OF RIGHTS

The Total Assessed Value of this property is:

The Uniform Percentage of Value used to establish assessments in your municipality was: The assessor estimates the Full Market Value of this property as of July 1, 2012 was:

If you feel your assessment is too high, you have the right to seek a reduction in the future. For further information, please talk to your assessor or go to www.cattco.org/real_property. Please note that the period for filing complaints on the above assessment has passed.

For more information, call your assessor at 716/492-0961

Value Tax Purpose Full Value Estimate Value Exemption Exemption Tax Purpose Full Value Estimate

PROPERTY TAX Taxing Purpose	<u>ES</u>	Total Tax Levy	% Change From <u>Prior Year</u>	Taxable Assessed Value or Units	Rates per \$1000 or per Unit	Tax Amount
County Tax - 2014		974,852	6.0	182,200.00	8.311893	1,514.43
Medicaid		572,071	-1.1	182,200.00	4.877657	888.71
Town Tax - 2014		470,669	0.5	182,200.00	4.008312	730.31
Arcade Fire	TOTAL	51,819	8.6	182,200.00	.610259	111.19
If 65 or over, and th	nis is your prima	ry residence, you may be				
eligible for a Sr. Citizen exemption. You must apply by 3/1.						

Property description(s): 04 06 03

renaity/interest	Amount	Total Due
0.00	3,244.64	3,244.64
32.45	3,244.64	3,277.09
64.89	3,244.64	3,309.53
	0.00 32.45	0.00 3,244.64 32.45 3,244.64

TOTAL TAXES DUE

\$3,244.64

Apply For Third Party Notification By: 12/15/2014

CHECK BOX [] AND RETURN ENTIRE BILL FOR RECEIPT

Bill No. 000930 2014 TOWN & COUNTY TAXES 044200 14.004-1-16.1 RECEIVER'S STUB Town of: Freedom Pay By: 01/31/2014 **Bank Code** 0.00 3,244.64 3,244,64 School: Yorkshire/pioneer 02/28/2014 32.45 3,244.64 3,277.09 Property Address: TOTAL TAXES DUE 86 Baird Rd 03/31/2014 64.89 3,244.64 3,309.53 \$3,244.64

Parker Kevin H Parker Judith A 86 Baird Rd Farmersville Station, NY 14060



* For Fiscal Year 01/01/2014 to 12/31/2014

* Warrant Date 12/11/2013

Bill No. Sequence No.

000931

Page No. 1 of 1

828

MAKE CHECKS PAYABLE TO:

Freedom Tax Collector 1188 Eagle Street POB 89 Sandusky, NY 14133

716-492-0961 ext 1

TO PAY IN PERSON

1188 Eagle St Mon 9:00AM-1PM Wed 1-4PM (Jan only)

Thurs 1-4PM (Jan only) & 6-9PM

Fri 9:00AM-1PM Sat 9:00AM - Noon

Parry Edward H Jr Parry Cynthia 1499 Roblee Rd Freedom, NY 14065

SWIS S/B/L ADDRESS & LEGAL DESCRIPTION & CK DIGIT

14.003-1-36 044200 Address: 1499 Roblee Rd Town of: Freedom

School: Yorkshire/pioneer

NYS Tax & Finance School District Code:

135,000

100.00

240 - Rural res Roll Sect. 1 Parcel Acreage: 55.50

Account No. 0320

Bank Code

Estimated State Aid:

CNTY 19,991,024

TOWN 101,000

PROPERTY TAXPAYER'S BILL OF RIGHTS

The Total Assessed Value of this property is:

The Uniform Percentage of Value used to establish assessments in your municipality was: The assessor estimates the Full Market Value of this property as of July 1, 2012 was:

135,000 If you feel your assessment is too high, you have the right to seek a reduction in the future. For further information, please talk to your assessor or go to www.cattco.org/real_property. Please note that the period for filing complaints on the above assessment has passed.

Value Tax Purpose Full Value Estimate Value Exemption Exemption Tax Purpose Full Value Estimate

PROPERTY TAX	ŒS.		% Change From	Taxable Assessed Value or Units	Rates per \$1000	
Taxing Purpose		Total Tax Levy	Prior Year	Tunus Tissessed (und of cinis	or per Unit	Tax Amount
County Tax - 2014		974,852	6.0	135,000.00	8.311893	1,122.11
Medicaid		572,071	-1.1	135,000.00	4.877657	658.48
Town Tax - 2014		470,669	0.5	135,000.00	4.008312	541.12
Arcade Fire	TOTAL	51,819	8.6	135,000.00	.610259	82.38
If 65 or over, and this is your primary residence, you may be						
eligible for a Sr. Ci	itizen exemption	You must apply by 3/1.				
For more informati	on, call your ass	essor at 716/492-0961				

Property description(s): 03/11 06 04

PENALI	Y SCHEDULE	Penaity/Interest	<u>Amount</u>	Total Due
Due By:	01/31/2014	0.00	2,404.09	2,404.09
	02/28/2014	24.04	2,404.09	2,428.13
	03/31/2014	48.08	2,404.09	2,452.17

TOTAL TAXES DUE

\$2,404.09

Apply For Third Party Notification By: 12/15/2014

1499 Roblee Rd

CHECK BOX [] AND RETURN ENTIRE BILL FOR RECEIPT

2014 TOWN & COUNTY TAXES RECEIVER'S STUB Town of: Freedom School: Yorkshire/pioneer

Pay By: 01/31/2014 0.00 2,404.09 2,404.09 02/28/2014 24.04 2,404.09

2,428.13 03/31/2014 48.08 2,404.09 2,452.17

Bank Code TOTAL TAXES DUE

Bill No.

044200

\$2,404.09

000931

14.003-1-36

Parry Edward H Jr Parry Cynthia 1499 Roblee Rd Freedom, NY 14065

Property Address:



* For Fiscal Year 01/01/2014 to 12/31/2014

* Warrant Date 12/11/2013

Bill No. Sequence No.

000932 829

1 of 1

Page No.

MAKE CHECKS PAYABLE TO:

Freedom Tax Collector 1188 Eagle Street POB 89 Sandusky, NY 14133

716-492-0961 ext 1

Exemption

TO PAY IN PERSON

1188 Eagle St Mon 9:00AM-1PM

Wed 1-4PM (Jan only)

Thurs 1-4PM (Jan only) & 6-9PM

Fri 9:00AM-1PM Sat 9:00AM - Noon

Pastorius Walter D Pastorius Nancy K 2302 Elton-Farmersville Delevan, NY 14042

SWIS S/B/L ADDRESS & LEGAL DESCRIPTION & CK DIGIT

22.002-2-15 044200

Address: 2302 Elton-Farmersville Rd

Town of: Freedom

School: Yorkshire/pioneer

NYS Tax & Finance School District Code:

100,700

100.00

100,700

210 - 1 Family Res Roll Sect. 1 **Parcel Dimensions:**

Account No.

92.50 X 256.00

Bank Code

Estimated State Aid:

CNTY 19,991,024

TOWN 101,000

PROPERTY TAXPAYER'S BILL OF RIGHTS

The Total Assessed Value of this property is:

The Uniform Percentage of Value used to establish assessments in your municipality was:

The assessor estimates the Full Market Value of this property as of July 1, 2012 was:

If you feel your assessment is too high, you have the right to seek a reduction in the future. For further information, please talk to your assessor or go to www.cattco.org/real_property. Please note that the period for filing complaints

on the above assessment has passed.

For more information, call your assessor at 716/492-0961

Value Tax Purpose Full Value Estimate Value Exemption Tax Purpose Full Value Estimate

PROPERTY TAXES			% Change From	Taxable Assessed Value or Units	Rates per \$1000	
Taxing Purpose		Total Tax Levy	Prior Year		or per Unit	Tax Amount
County Tax - 2014		974,852	6.0	100,700.00	8.311893	837.01
Medicaid		572,071	-1.1	100,700.00	4.877657	491.18
Town Tax - 2014		470,669	0.5	100,700.00	4.008312	403.64
Delevan Fire	TOTAL	9,000	0.0	100,700.00	.386094	38.88
If 65 or over, and this is your primary residence, you may be						
eligible for a Sr. Citi	zen exemption.	You must apply by 3/1.				

Property description(s): 17 06 04

PENALTY	SCHEDULE	Penaity/Interest	<u>Amount</u>	Total Due
Due By: 0	1/31/2014	0.00	1,770.71	1,770.71
0	2/28/2014	17.71	1,770.71	1,788.42
0	3/31/2014	35.41	1,770.71	1,806.12

TOTAL TAXES DUE

\$1,770.71

Apply For Third Party Notification By: 12/15/2014

CHECK BOX [] AND RETURN ENTIRE BILL FOR RECEIPT

2014 TOWN & COUNTY TAXES RECEIVER'S STUB

Pay By: 01/31/2014 0.00 1,770,71 1,770,71 02/28/2014 17.71 1,770.71 1,788.42 03/31/2014 35.41 1,770.71 1,806.12

TOTAL TAXES DUE

044200

Bank Code

Bill No.

\$1,770.71

000932

22.002-2-15

Pastorius Walter D Pastorius Nancy K 2302 Elton-Farmersville Delevan, NY 14042

Freedom

Yorkshire/pioneer

2302 Elton-Farmersville Rd

Town of:

School:

Property Address:



* For Fiscal Year 01/01/2014 to 12/31/2014

* Warrant Date 12/11/2013

Bill No. Sequence No.

000933

830

Page No. 1 of 1

MAKE CHECKS PAYABLE TO: Freedom Tax Collector

1188 Eagle Street POB 89 Sandusky, NY 14133

716-492-0961 ext 1

TO PAY IN PERSON

1188 Eagle St Mon 9:00AM-1PM

Wed 1-4PM (Jan only)

Thurs 1-4PM (Jan only) & 6-9PM

Fri 9:00AM-1PM Sat 9:00AM - Noon

Pastorius Walter D Pastorius Nancy K 2302 Elton-Farmersville Delevan, NY 14042

SWIS S/B/L ADDRESS & LEGAL DESCRIPTION & CK DIGIT

22.002-2-16 044200

Address: 2302 Delevan-Elton Rd

Town of: Freedom

School: Yorkshire/pioneer

NYS Tax & Finance School District Code:

312 - Vac w/imprv Roll Sect. 1 115.50 X 256.00

Parcel Dimensions:

7,800

100.00

Account No.

Bank Code

Estimated State Aid:

CNTY 19,991,024

TOWN 101,000

PROPERTY TAXPAYER'S BILL OF RIGHTS

The Total Assessed Value of this property is:

The Uniform Percentage of Value used to establish assessments in your municipality was:

The assessor estimates the Full Market Value of this property as of July 1, 2012 was:

7,800 If you feel your assessment is too high, you have the right to seek a reduction in the future. For further information,

please talk to your assessor or go to www.cattco.org/real_property. Please note that the period for filing complaints on the above assessment has passed.

For more information, call your assessor at 716/492-0961

Value Tax Purpose Full Value Estimate Value Exemption Exemption Tax Purpose Full Value Estimate

PROPERTY TAXE	OPERTY TAXES		% Change From	Taxable Assessed Value or Units	Rates per \$1000		
Taxing Purpose		Total Tax Levy	Prior Year		or per Unit	Tax Amount	
County Tax - 2014		974,852	6.0	7,800.00	8.311893	64.83	
Medicaid		572,071	-1.1	7,800.00	4.877657	38.05	
Town Tax - 2014		470,669	0.5	7,800.00	4.008312	31.26	
Delevan Fire	TOTAL	9,000	0.0	7,800.00	.386094	3.01	
If 65 or over, and this is your primary residence, you may be							
eligible for a Sr. Citizen exemption. You must apply by 3/1.							

Property description(s): 17 06 04

PENALTY SCHEDULE	Penalty/Interest	<u>Amount</u>	Total Due
Due By: 01/31/2014	0.00	137.15	137.15
02/28/2014	1.37	137.15	138.52
03/31/2014	2.74	137.15	139.89

TOTAL TAXES DUE

\$137.15

Apply For Third Party Notification By: 12/15/2014

CHECK BOX [] AND RETURN ENTIRE BILL FOR RECEIPT

Bill No. 000933 2014 TOWN & COUNTY TAXES 044200 RECEIVER'S STUB 22.002-2-16 Town of: Freedom Pay By: 01/31/2014 Bank Code 0.00 137.15 137.15 School: Yorkshire/pioneer 02/28/2014 1.37 137.15 138.52 Property Address: 2302 Delevan-Elton Rd TOTAL TAXES DUE 03/31/2014 2.74 137.15 139.89 \$137.15

Pastorius Walter D Pastorius Nancy K 2302 Elton-Farmersville Delevan, NY 14042



* For Fiscal Year 01/01/2014 to 12/31/2014

* Warrant Date 12/11/2013

Bill No. Sequence No.

000935 831

Page No. 1 of 1

MAKE CHECKS PAYABLE TO:

Freedom Tax Collector 1188 Eagle Street POB 89 Sandusky, NY 14133

716-492-0961 ext 1

TO PAY IN PERSON

1188 Eagle St Mon 9:00AM-1PM Wed 1-4PM (Jan only)

Thurs 1-4PM (Jan only) & 6-9PM

Fri 9:00AM-1PM Sat 9:00AM - Noon

Patterson Barbara Patterson James 11248 Scotch Rd Freedom, NY 14065

SWIS S/B/L ADDRESS & LEGAL DESCRIPTION & CK DIGIT

044200 14.002-2-38

Address: 11248 Scotch Rd

Town of: Freedom

Yorkshire/pioneer School:

NYS Tax & Finance School District Code:

35,900

100.00

35,900

270 - Mfg housing Roll Sect. 1

Parcel Acreage:

Account No.

Bank Code

CNTY 19,991,024 **Estimated State Aid:**

10.78

TOWN 101,000

PROPERTY TAXPAYER'S BILL OF RIGHTS

The Total Assessed Value of this property is:

The Uniform Percentage of Value used to establish assessments in your municipality was:

The assessor estimates the Full Market Value of this property as of July 1, 2012 was:

If you feel your assessment is too high, you have the right to seek a reduction in the future. For further information, please talk to your assessor or go to www.cattco.org/real_property. Please note that the period for filing complaints

on the above assessment has passed.

For more information, call your assessor at 716/492-0961

Value Tax Purpose Full Value Estimate Value Exemption Exemption Tax Purpose Full Value Estimate 8,975 COUNTY/TOWN Cvet C/t 8,975

PROPERTY TAXES <u>Taxing Purpose</u>	Total Tax Levy	% Change From <u>Prior Year</u>	Taxable Assessed Value or Units	Rates per \$1000 or per Unit	Tax Amount		
County Tax - 2014	974,852	6.0	26,925.00	8.311893	223.80		
Medicaid	572,071	-1.1	26,925.00	4.877657	131.33		
Town Tax - 2014	470,669	0.5	26,925.00	4.008312	107.92		
Arcade Fire TOTAL	51,819	8.6	35,900.00	.610259	21.91		
If 65 or over, and this is your primary residence, you may be							
eligible for a Sr. Citizen exemption. You must apply by 3/1.							

Property description(s): 05	06 03 Lot 2	2-Czesak Sub Div	Ff 990.00
PENALTY SCHEDULE	Penalty/Interest	Amount	Total Due
Due By: 01/31/2014	0.00	484.96	484.96
02/28/2014	4.85	484.96	489.81
03/31/2014	9.70	484.96	494.66

TOTAL TAXES DUE

\$484.96

\$484.96

Apply For Third Party Notification By: 12/15/2014

CHECK BOX [] AND RETURN ENTIRE BILL FOR RECEIPT

Bill No. 000935 2014 TOWN & COUNTY TAXES 044200 RECEIVER'S STUB 14.002-2-38 Town of: Freedom Pay By: 01/31/2014 **Bank Code** 0.00 484.96 484.96 School: Yorkshire/pioneer 02/28/2014 4.85 484.96 489.81 Property Address: 11248 Scotch Rd TOTAL TAXES DUE 484.96 03/31/2014 9.70 494.66

Patterson Barbara Patterson James 11248 Scotch Rd Freedom, NY 14065



* For Fiscal Year 01/01/2014 to 12/31/2014

* Warrant Date 12/11/2013

Bill No. Sequence No.

000936 832

Page No. 1 of 1

MAKE CHECKS PAYABLE TO:

Freedom Tax Collector 1188 Eagle Street POB 89

716-492-0961 ext 1

Sandusky, NY 14133

TO PAY IN PERSON

1188 Eagle St Mon 9:00AM-1PM

Wed 1-4PM (Jan only)

Thurs 1-4PM (Jan only) & 6-9PM

Fri 9:00AM-1PM Sat 9:00AM - Noon

Pawlowski Joseph M Pawlowski Barbara J 11147 Rte 98 Freedom, NY 14065

SWIS S/B/L ADDRESS & LEGAL DESCRIPTION & CK DIGIT

14.001-3-22.1 044200 Address: 11147 Rte. 98 Town of: Freedom

Yorkshire/pioneer School:

NYS Tax & Finance School District Code:

110,900

100.00

210 - 1 Family Res Roll Sect. 1 Parcel Acreage: 5.50

Account No.

Bank Code

Estimated State Aid:

CNTY 19,991,024

TOWN 101,000

PROPERTY TAXPAYER'S BILL OF RIGHTS

The Total Assessed Value of this property is:

The Uniform Percentage of Value used to establish assessments in your municipality was: The assessor estimates the Full Market Value of this property as of July 1, 2012 was:

110,900 If you feel your assessment is too high, you have the right to seek a reduction in the future. For further information, please talk to your assessor or go to www.cattco.org/real_property. Please note that the period for filing complaints

on the above assessment has passed.

For more information, call your assessor at 716/492-0961

Value Tax Purpose Full Value Estimate Value Exemption Exemption Tax Purpose Full Value Estimate

PROPERTY TAX Taxing Purpose	<u>ES</u>	Total Tax Levy	% Change From <u>Prior Year</u>	Taxable Assessed Value or Units	Rates per \$1000 or per Unit	Tax Amount
County Tax - 2014		974,852	6.0	110,900.00	8.311893	921.79
Medicaid		572,071	-1.1	110,900.00	4.877657	540.93
Town Tax - 2014		470,669	0.5	110,900.00	4.008312	444.52
Arcade Fire	TOTAL	51,819	8.6	110,900.00	.610259	67.68
If 65 or over, and th	nis is your prima	ry residence, you may be				
eligible for a Sr. Cit	tizen exemption.	You must apply by 3/1.				

Property description(s): 29 06 03

Penaity/Interest	Amount	1 otai Due
0.00	1,974.92	1,974.92
19.75	1,974.92	1,994.67
39.50	1,974.92	2,014.42
	0.00 19.75	0.00 1,974.92 19.75 1,974.92

TOTAL TAXES DUE \$1,974.92

Apply For Third Party Notification By: 12/15/2014

CHECK BOX [] AND RETURN ENTIRE BILL FOR RECEIPT

Bill No. 000936 2014 TOWN & COUNTY TAXES 044200 14.001-3-22.1 RECEIVER'S STUB Town of: Freedom 1,974.92 Bank Code Pay By: 01/31/2014 0.00 1.974.92 School: Yorkshire/pioneer 02/28/2014 19.75 1,974.92 1,994.67 Property Address: 11147 Rte. 98 TOTAL TAXES DUE 03/31/2014 39.50 1,974.92 2,014.42 \$1,974.92

Pawlowski Joseph M Pawlowski Barbara J 11147 Rte 98 Freedom, NY 14065



* For Fiscal Year 01/01/2014 to 12/31/2014

* Warrant Date 12/11/2013

Bill No. Sequence No.

000937 833

Page No.

1 of 1

MAKE CHECKS PAYABLE TO:

Freedom Tax Collector 1188 Eagle Street POB 89 Sandusky, NY 14133

716-492-0961 ext 1

TO PAY IN PERSON

1188 Eagle St Mon 9:00AM-1PM Wed 1-4PM (Jan only)

Thurs 1-4PM (Jan only) & 6-9PM

Fri 9:00AM-1PM Sat 9:00AM - Noon

Pawlowski Michael J Pawlowski Tami L 450 Freedom Rd Freedom, NY 14065

SWIS S/B/L ADDRESS & LEGAL DESCRIPTION & CK DIGIT

14.002-1-7.7 044200 Address: 450 Freedom Rd

Town of: Freedom

School: Yorkshire/pioneer

NYS Tax & Finance School District Code:

137,400

100.00

137,400

240 - Rural res Roll Sect. 1 Parcel Acreage: 16.70

Account No.

Bank Code

CNTY 19,991,024 **Estimated State Aid:**

TOWN 101,000

PROPERTY TAXPAYER'S BILL OF RIGHTS

The Total Assessed Value of this property is:

The Uniform Percentage of Value used to establish assessments in your municipality was: The assessor estimates the Full Market Value of this property as of July 1, 2012 was:

If you feel your assessment is too high, you have the right to seek a reduction in the future. For further information, please talk to your assessor or go to www.cattco.org/real_property. Please note that the period for filing complaints

on the above assessment has passed.

Exemption	<u>Value</u>	Tax Purpose	Full Value Estimate	Exemption	Value	Tax Purpose	Full Value Estimate
------------------	--------------	-------------	---------------------	------------------	-------	-------------	---------------------

PROPERTY TAX	ES		% Change From	Taxable Assessed Value or Units	Rates per \$1000			
Taxing Purpose		Total Tax Levy	Prior Year	Tunus Tabbesseu Vunue of Chins	or per Unit	Tax Amount		
County Tax - 2014		974,852	6.0	137,400.00	8.311893	1,142.05		
Medicaid		572,071	-1.1	137,400.00	4.877657	670.19		
Town Tax - 2014		470,669	0.5	137,400.00	4.008312	550.74		
Arcade Fire	TOTAL	51,819	8.6	137,400.00	.610259	83.85		
If 65 or over, and this is your primary residence, you may be								
eligible for a Sr. Cit	izen exemption	You must apply by 3/1.						
For more information	For more information, call your assessor at 716/492-0961							

Property description(s): 13 06 03

PENALTY SCHEDULE	renaity/interest	Amount	1 otal Due
Due By: 01/31/2014	0.00	2,446.83	2,446.83
02/28/2014	24.47	2,446.83	2,471.30
03/31/2014	48.94	2,446.83	2,495.77

TOTAL TAXES DUE

48.94

\$2,446.83

000937

\$2,446.83

Apply For Third Party Notification By: 12/15/2014

2,495.77

CHECK BOX [] AND RETURN ENTIRE BILL FOR RECEIPT

Bill No. 2014 TOWN & COUNTY TAXES 044200 14.002-1-7.7 RECEIVER'S STUB Town of: Freedom Pay By: 01/31/2014 **Bank Code** 0.00 2,446.83 2,446.83 School: Yorkshire/pioneer 02/28/2014 24.47 2,446.83 2,471.30 Property Address: 450 Freedom Rd TOTAL TAXES DUE

03/31/2014

Pawlowski Michael J Pawlowski Tami L 450 Freedom Rd Freedom, NY 14065



2,446.83

* For Fiscal Year 01/01/2014 to 12/31/2014

* Warrant Date 12/11/2013

Bill No. Sequence No.

000939

Page No.

834 1 of 1

MAKE CHECKS PAYABLE TO:

Freedom Tax Collector 1188 Eagle Street POB 89 Sandusky, NY 14133

716-492-0961 ext 1

TO PAY IN PERSON

1188 Eagle St Mon 9:00AM-1PM Wed 1-4PM (Jan only)

Thurs 1-4PM (Jan only) & 6-9PM

Fri 9:00AM-1PM Sat 9:00AM - Noon

Peiffer Rita M 600 Lebrun Rd Amherst, NY 14226

SWIS S/B/L ADDRESS & LEGAL DESCRIPTION & CK DIGIT

044200 6.004-1-8 Address: North Rd Town of: Freedom

Yorkshire/pioneer School:

NYS Tax & Finance School District Code:

24,000

100.00

24,000

Roll Sect. 1 312 - Vac w/imprv Parcel Acreage: 9.95

Account No.

Bank Code

Estimated State Aid:

CNTY 19,991,024

TOWN 101,000

PROPERTY TAXPAYER'S BILL OF RIGHTS

The Total Assessed Value of this property is:

The Uniform Percentage of Value used to establish assessments in your municipality was: The assessor estimates the Full Market Value of this property as of July 1, 2012 was:

If you feel your assessment is too high, you have the right to seek a reduction in the future. For further information, please talk to your assessor or go to www.cattco.org/real_property. Please note that the period for filing complaints

on the above assessment has passed.

Exemption	Value	Tax Purpose	Full Value Estimate	Exemption	Value	Tax Purpose	Full Value Estimate
Exchiption	v aruc	Tux Turpose	I dii value Estillate	Excliption	v aruc	Tax Turpose	Tull value Estillate

PROPERTY TAX Taxing Purpose	<u>ŒS</u>	Total Tax Levy	% Change From Prior Year	Taxable Assessed Value or Units	Rates per \$1000 or per Unit	Tax Amount
County Tax - 2014	L	974.852	6.0	24,000.00	8.311893	199.49
Medicaid		572.071	-1.1	24,000.00	4.877657	117.06
Town Tax - 2014		470,669	0.5	24,000.00	4.008312	96.20
Arcade Fire	TOTAL	51,819	8.6	24,000.00	.610259	14.65
If 65 or over, and t	his is your prima	ry residence, you may be				
eligible for a Sr. Citizen exemption. You must apply by 3/1.						
For more informati	ion, call your ass	essor at 716/492-0961				

Property description(s): 08/15/16 06 03

Penalty/Interest	<u>Amount</u>	Total Due	T
0.00	427.40	427.40	T
4.27	427.40	431.67	
8.55	427.40	435.95	
	0.00 4.27	0.00 427.40 4.27 427.40	0.00 427.40 427.40 4.27 427.40 431.67

OTAL TAXES DUE

\$427.40

Apply For Third Party Notification By: 12/15/2014

CHECK BOX [] AND RETURN ENTIRE BILL FOR RECEIPT

		2014 TOWN & 0		XES		Bill No.	000939
Town of:	Freedom	RECEIVER'S	S STUB			044200	6.004-1-8
School:	Yorkshire/pioneer	Pay By: 01/31/2014	0.00	427.40	427.40	Bank Code	
Property Address:	North Rd	02/28/2014	4.27	427.40	431.67	TOTAL TA	XES DUE
1. 7	1,01111 1111	03/31/2014	8.55	427.40	435.95	10111211	\$427.40

Peiffer Rita M 600 Lebrun Rd Amherst, NY 14226



* For Fiscal Year 01/01/2014 to 12/31/2014

* Warrant Date 12/11/2013

Bill No. Sequence No.

000941

Page No.

835 1 of 1

MAKE CHECKS PAYABLE TO:

Freedom Tax Collector 1188 Eagle Street POB 89 Sandusky, NY 14133

716-492-0961 ext 1

TO PAY IN PERSON

1188 Eagle St Mon 9:00AM-1PM

Wed 1-4PM (Jan only)

Thurs 1-4PM (Jan only) & 6-9PM

Fri 9:00AM-1PM Sat 9:00AM - Noon

Perez Lisa M

10290 Delavan Elton Rd Delevan, NY 14042-9643 SWIS S/B/L ADDRESS & LEGAL DESCRIPTION & CK DIGIT

22.002-1-14 044200

Address: 10290 Delevan - Elton Rd

Town of: Freedom

School: Yorkshire/pioneer

NYS Tax & Finance School District Code:

30,600

210 - 1 Family Res Roll Sect. 1

Parcel Dimensions: 185.70 X 170.00

Account No.

Bank Code

Estimated State Aid:

CNTY 19,991,024

TOWN 101,000

PROPERTY TAXPAYER'S BILL OF RIGHTS

The Total Assessed Value of this property is:

The Uniform Percentage of Value used to establish assessments in your municipality was: 100.00 The assessor estimates the Full Market Value of this property as of July 1, 2012 was: 30,600

If you feel your assessment is too high, you have the right to seek a reduction in the future. For further information, please talk to your assessor or go to www.cattco.org/real_property. Please note that the period for filing complaints

on the above assessment has passed.

Exemption	Value	Tax Purpose	Full Value Estimate	Exemption	Value	Tax Purpose	Full Value Estimate
Exchiption	v aruc	Tux Turpose	I dii value Estillate	Excliption	v aruc	Tax Turpose	Tull value Estillate

PROPERTY TAXES Taxing Purpose	<u>S</u>	Total Tax Levy	% Change From <u>Prior Year</u>	Taxable Assessed Value or Units	Rates per \$1000 or per Unit	Tax Amount
County Tax - 2014		974,852	6.0	30,600.00	8.311893	254.34
Medicaid		572,071	-1.1	30,600.00	4.877657	149.26
Town Tax - 2014		470,669	0.5	30,600.00	4.008312	122.65
School Relevy						16.14
Delevan Fire	TOTAL	9,000	0.0	30,600.00	.386094	11.81
If 65 or over, and this	is your primar	y residence, you may be				
eligible for a Sr. Citiz	en exemption.	You must apply by 3/1.				

For more information, call your assessor at 716/492-0961 Taxes from one or more prior levies remain due and owing as of 12/10/12. For payment information contact the County Treasurers

Office at 716/701-3296 or 716/938-2290.

CONTINUED FAILURE TO PAY ALL OF THE TAXES LEVIED AGAINST THE

PROPERTY WILL RESULT IN THE LOSS OF YOUR PROPERTY.

Property description(s): 18 06 04

PENALTY SCHEDULE	Penalty/Interest	Amount	Total Due	TO
Due By: 01/31/2014	0.00	554.20	554.20	TO
02/28/2014	5.54	554.20	559.74	
03/31/2014	11.08	554.20	565.28	

TAL TAXES DUE

\$554.20

** Prior Taxes Due **

Apply For Third Party Notification By: 12/15/2014

CHECK BOX [] AND RETURN ENTIRE BILL FOR RECEIPT

Bill No. 000941 2014 TOWN & COUNTY TAXES 044200 22.002-1-14 RECEIVER'S STUB Freedom Town of: Pay By: 01/31/2014 **Bank Code** 0.00 554.20 554.20 School: Yorkshire/pioneer 02/28/2014 5.54 554.20 559.74 Property Address: 10290 Delevan - Elton Rd TOTAL TAXES DUE 03/31/2014 11.08 554.20 565.28 \$554.20

Perez Lisa M 10290 Delavan Elton Rd Delevan, NY 14042-9643

* For Fiscal Year 01/01/2014 to 12/31/2014

* Warrant Date 12/11/2013

Bill No. Sequence No.

000942

Page No.

836 1 of 1

MAKE CHECKS PAYABLE TO:

Freedom Tax Collector 1188 Eagle Street POB 89 Sandusky, NY 14133

716-492-0961 ext 1

TO PAY IN PERSON

1188 Eagle St Mon 9:00AM-1PM

Wed 1-4PM (Jan only)

Thurs 1-4PM (Jan only) & 6-9PM

Fri 9:00AM-1PM Sat 9:00AM - Noon

Perfetto Douglas 1830 State St

Anchorage, AK 99504

SWIS S/B/L ADDRESS & LEGAL DESCRIPTION & CK DIGIT

14.002-1-7.5 044200 Address: 11315 North Rd

Town of: Freedom

School: Yorkshire/pioneer

NYS Tax & Finance School District Code:

103,600

100.00

103,600

270 - Mfg housing Roll Sect. 1

Parcel Acreage: 140.10

Account No.

Bank Code

Estimated State Aid:

CNTY 19,991,024

TOWN 101,000

PROPERTY TAXPAYER'S BILL OF RIGHTS

The Total Assessed Value of this property is:

The Uniform Percentage of Value used to establish assessments in your municipality was: The assessor estimates the Full Market Value of this property as of July 1, 2012 was:

If you feel your assessment is too high, you have the right to seek a reduction in the future. For further information, please talk to your assessor or go to www.cattco.org/real_property. Please note that the period for filing complaints

on the above assessment has passed.

For more information, call your assessor at 716/492-0961

Value Tax Purpose Full Value Estimate Value Exemption Exemption Tax Purpose Full Value Estimate

PROPERTY TAX	ES		% Change From	Taxable Assessed Value or Units	Rates per \$1000	
Taxing Purpose		Total Tax Levy	Prior Year		or per Unit	Tax Amount
County Tax - 2014		974,852	6.0	103,600.00	8.311893	861.11
Medicaid		572,071	-1.1	103,600.00	4.877657	505.33
Town Tax - 2014		470,669	0.5	103,600.00	4.008312	415.26
Arcade Fire	TOTAL	51,819	8.6	103,600.00	.610259	63.22
If 65 or over, and th	is is your prima	ry residence, you may be				
eligible for a Sr. Citizen exemption. You must apply by 3/1.						

Property description(s): 13/14/22 06 03

Penalty/Interest	<u>Amount</u>	Total Due
0.00	1,844.92	1,844.92
18.45	1,844.92	1,863.37
36.90	1,844.92	1,881.82
	0.00 18.45	0.00 1,844.92 18.45 1,844.92

TOTAL TAXES DUE

\$1,844.92

Apply For Third Party Notification By: 12/15/2014

CHECK BOX [] AND RETURN ENTIRE BILL FOR RECEIPT

Bill No. 000942 2014 TOWN & COUNTY TAXES 044200 14.002-1-7.5 RECEIVER'S STUB Town of: Freedom Pay By: 01/31/2014 **Bank Code** 0.00 1.844.92 1.844.92 School: Yorkshire/pioneer 02/28/2014 18.45 1,844.92 1,863.37 Property Address: 11315 North Rd TOTAL TAXES DUE 1,844.92 03/31/2014 1,881.82 36.90 \$1,844.92

Perfetto Douglas 1830 State St Anchorage, AK 99504



* For Fiscal Year 01/01/2014 to 12/31/2014

* Warrant Date 12/11/2013

Bill No. Sequence No.

000943 837

Page No. 1 of 1

MAKE CHECKS PAYABLE TO:

Freedom Tax Collector 1188 Eagle Street POB 89 Sandusky, NY 14133

716-492-0961 ext 1

TO PAY IN PERSON

1188 Eagle St Mon 9:00AM-1PM Wed 1-4PM (Jan only)

Thurs 1-4PM (Jan only) & 6-9PM

Fri 9:00AM-1PM Sat 9:00AM - Noon

Perkins Mark E Perkins Brooke M 866 Phillippi Rd Freedom, NY 14065

SWIS S/B/L ADDRESS & LEGAL DESCRIPTION & CK DIGIT

14.002-1-16.3 044200 Address: 866 Phillipi Rd Town of: Freedom

School: Yorkshire/pioneer

NYS Tax & Finance School District Code:

221,600

100.00

221,600

210 - 1 Family Res Roll Sect. 1

6.40

Parcel Acreage:

Account No.

Bank Code

Estimated State Aid:

CNTY 19,991,024

TOWN 101,000

PROPERTY TAXPAYER'S BILL OF RIGHTS

The Total Assessed Value of this property is:

The Uniform Percentage of Value used to establish assessments in your municipality was: The assessor estimates the Full Market Value of this property as of July 1, 2012 was:

If you feel your assessment is too high, you have the right to seek a reduction in the future. For further information, please talk to your assessor or go to www.cattco.org/real_property. Please note that the period for filing complaints

on the above assessment has passed.

For more information, call your assessor at 716/492-0961

Exemption	Value	Tax Purpose	Full Value Estimate	Exemption	Value	Tax Purpose	Full Value Estimate
Exchiption	v aruc	Tux Turpose	I dii value Estillate	Excliption	v aruc	Tax Turpose	Tull value Estillate

PROPERTY TAX Taxing Purpose	<u>ES</u>	Total Tax Levy	% Change From <u>Prior Year</u>	Taxable Assessed Value or Units	Rates per \$1000 or per Unit	Tax Amount
County Tax - 2014		974,852	6.0	221,600.00	8.311893	1,841.92
Medicaid		572,071	-1.1	221,600.00	4.877657	1,080.89
Town Tax - 2014		470,669	0.5	221,600.00	4.008312	888.24
Arcade Fire	TOTAL	51,819	8.6	221,600.00	.610259	135.23
If 65 or over, and th	nis is your prima	ry residence, you may be				
eligible for a Sr. Ci	tizen exemption.	You must apply by 3/1.				

MAY BE SUBJECT TO PAYMENT UNDER AG DIST LAW UNTIL 2016

Property description(s): 21 06 03

Penalty/Interest	<u>Amount</u>	Total Due
0.00	3,946.28	3,946.28
39.46	3,946.28	3,985.74
78.93	3,946.28	4,025.21
	0.00 39.46	0.00 3,946.28 39.46 3,946.28

TOTAL TAXES DUE

78.93

\$3,946.28

000943

\$3,946.28

Apply For Third Party Notification By: 12/15/2014

4,025.21

CHECK BOX [] AND RETURN ENTIRE BILL FOR RECEIPT

Bill No. 2014 TOWN & COUNTY TAXES 044200 14.002-1-16.3 RECEIVER'S STUB Town of: Freedom Pay By: 01/31/2014 **Bank Code** 0.00 3,946,28 3,946.28 School: Yorkshire/pioneer 02/28/2014 39.46 3,946.28 3,985.74 Property Address: 866 Phillipi Rd TOTAL TAXES DUE

03/31/2014

Perkins Mark E Perkins Brooke M 866 Phillippi Rd Freedom, ÑY 14065



3,946.28

* For Fiscal Year 01/01/2014 to 12/31/2014

* Warrant Date 12/11/2013

Bill No. Sequence No.

000944 838

Page No.

1 of 1

MAKE CHECKS PAYABLE TO:

Freedom Tax Collector 1188 Eagle Street POB 89 Sandusky, NY 14133

716-492-0961 ext 1

TO PAY IN PERSON

1188 Eagle St Mon 9:00AM-1PM

Wed 1-4PM (Jan only)

Thurs 1-4PM (Jan only) & 6-9PM

Fri 9:00AM-1PM Sat 9:00AM - Noon

Perry Harold J Perry Joan M 2515 California Hill Rd Delevan, NY 14042

SWIS S/B/L ADDRESS & LEGAL DESCRIPTION & CK DIGIT

13.002-1-24.8 044200

Address: 2515 California Hill Rd

Town of: Freedom

School: Yorkshire/pioneer

NYS Tax & Finance School District Code:

210 - 1 Family Res Roll Sect. 1

Parcel Acreage: 9.71

Account No.

Bank Code

CNTY 19,991,024 **Estimated State Aid:**

145,200

100.00

145,200

TOWN 101,000

PROPERTY TAXPAYER'S BILL OF RIGHTS

The Total Assessed Value of this property is:

The Uniform Percentage of Value used to establish assessments in your municipality was:

The assessor estimates the Full Market Value of this property as of July 1, 2012 was:

If you feel your assessment is too high, you have the right to seek a reduction in the future. For further information, please talk to your assessor or go to www.cattco.org/real_property. Please note that the period for filing complaints on the above assessment has passed.

For more information, call your assessor at 716/492-0961

Value Tax Purpose Full Value Estimate Value Exemption Exemption Tax Purpose Full Value Estimate

PROPERTY TAXE	<u>s</u>		% Change From	Taxable Assessed Value or Units	Rates per \$1000	
Taxing Purpose		Total Tax Levy	Prior Year		or per Unit	Tax Amount
County Tax - 2014		974,852	6.0	145,200.00	8.311893	1,206.89
Medicaid		572,071	-1.1	145,200.00	4.877657	708.24
Town Tax - 2014		470,669	0.5	145,200.00	4.008312	582.01
Delevan Fire	TOTAL	9,000	0.0	145,200.00	.386094	56.06
If 65 or over, and thi	s is your prima	ry residence, you may be				
eligible for a Sr. Citi	zen exemption.	You must apply by 3/1.				

Property description(s): 29 06 04

PENALTY SCHEDULE	Penaity/Interest	<u>Amount</u>	Total Due
Due By: 01/31/2014	0.00	2,553.20	2,553.20
02/28/2014	25.53	2,553.20	2,578.73
03/31/2014	51.06	2,553.20	2,604.26

TOTAL TAXES DUE

\$2,553.20

Apply For Third Party Notification By: 12/15/2014

CHECK BOX [] AND RETURN ENTIRE BILL FOR RECEIPT

2014 TOWN & COUNTY TAXES RECEIVER'S STUB

Pay By: 01/31/2014

02/28/2014

03/31/2014

0.00 2,553,20 25.53 2,553.20 51.06 2,553.20 Bill No.

000944 044200 13.002-1-24.8

Bank Code 2,553.20

2,578.73

2,604.26

TOTAL TAXES DUE

\$2,553.20

Perry Harold J Perry Joan M 2515 California Hill Rd Delevan, NY 14042

Freedom

Yorkshire/pioneer

2515 California Hill Rd

Town of:

School:

Property Address:



* For Fiscal Year 01/01/2014 to 12/31/2014

* Warrant Date 12/11/2013

Bill No. Sequence No.

5.38

000945

839

Page No. 1 of 1

MAKE CHECKS PAYABLE TO:

Freedom Tax Collector 1188 Eagle Street POB 89 Sandusky, NY 14133

716-492-0961 ext 1

TO PAY IN PERSON

1188 Eagle St Mon 9:00AM-1PM Wed 1-4PM (Jan only)

Thurs 1-4PM (Jan only) & 6-9PM

Fri 9:00AM-1PM Sat 9:00AM - Noon

Peters Evelvn E 11733 North Rd Freedom, NY 14065

SWIS S/B/L ADDRESS & LEGAL DESCRIPTION & CK DIGIT

6.004-1-42 044200 Address: 11733 North Rd Town of: Freedom

Yorkshire/pioneer School:

NYS Tax & Finance School District Code:

59,800

210 - 1 Family Res Roll Sect. 1

Parcel Acreage:

Account No.

Bank Code

Estimated State Aid:

CNTY 19,991,024

TOWN 101,000

PROPERTY TAXPAYER'S BILL OF RIGHTS

The Total Assessed Value of this property is:

The Uniform Percentage of Value used to establish assessments in your municipality was:

The assessor estimates the Full Market Value of this property as of July 1, 2012 was:

100.00

59,800

If you feel your assessment is too high, you have the right to seek a reduction in the future. For further information, please talk to your assessor or go to www.cattco.org/real_property. Please note that the period for filing complaints on the above assessment has passed.

Exemption	<u>Value</u> <u>Tax Purpose</u>	Full Value Estimate	Exemption	<u>Value</u> <u>Tax Purpose</u>	Full Value Estimate
Aged C/t/s	29,900 COUNTY	29,900	Aged C/t/s	29,900 TOWN	29,900

PROPERTY TAX	<u>ES</u>		% Change From	Taxable Assessed Value or Units	Rates per \$1000	
Taxing Purpose		Total Tax Levy	Prior Year		or per Unit	Tax Amount
County Tax - 2014		974,852	6.0	29,900.00	8.311893	248.53
Medicaid		572,071	-1.1	29,900.00	4.877657	145.84
Town Tax - 2014		470,669	0.5	29,900.00	4.008312	119.85
Arcade Fire	TOTAL	51,819	8.6	59,800.00	.610259	36.49
If 65 or over, and this is your primary residence, you may be						
eligible for a Sr. Citizen exemption. You must apply by 3/1.						
For more information, call your assessor at 716/492-0961						

Property description(s): 15 06 03

renaity/interest	Amount	Total Due
0.00	550.71	550.71
5.51	550.71	556.22
11.01	550.71	561.72
	0.00 5.51	0.00 550.71 5.51 550.71

TOTAL TAXES DUE


\$550.71

Apply For Third Party Notification By: 12/15/2014

CHECK BOX [] AND RETURN ENTIRE BILL FOR RECEIPT

Bill No. 000945 2014 TOWN & COUNTY TAXES 044200 RECEIVER'S STUB 6.004-1-42 Town of: Freedom Pay By: 01/31/2014 **Bank Code** 0.00 550.71 550.71 School: Yorkshire/pioneer 02/28/2014 5.51 550.71 556.22 Property Address: 11733 North Rd TOTAL TAXES DUE 03/31/2014 11.01 550.71 561.72 \$550.71

Peters Evelyn E 11733 North Rd Freedom, NY 14065



* For Fiscal Year 01/01/2014 to 12/31/2014

* Warrant Date 12/11/2013

Bill No. Sequence No.

Page No.

000947 840

1 of 1

MAKE CHECKS PAYABLE TO:

Freedom Tax Collector 1188 Eagle Street POB 89 Sandusky, NY 14133

716-492-0961 ext 1

TO PAY IN PERSON

1188 Eagle St Mon 9:00AM-1PM Wed 1-4PM (Jan only)

Thurs 1-4PM (Jan only) & 6-9PM

Fri 9:00AM-1PM Sat 9:00AM - Noon

Peterson Crystal L 11440 Rte 98 Freedom, NY 14065

SWIS S/B/L ADDRESS & LEGAL DESCRIPTION & CK DIGIT

14.005-2-23 044200 Address: 11440 Rte 98 Town of: Freedom

School: Yorkshire/pioneer

NYS Tax & Finance School District Code: 210 - 1 Family Res Roll Sect. 1

53,000

100.00

53,000

Parcel Dimensions: 95.50 X 167.00

Account No.

Bank Code

CNTY 19,991,024 **Estimated State Aid:**

TOWN 101,000

PROPERTY TAXPAYER'S BILL OF RIGHTS

The Total Assessed Value of this property is:

The Uniform Percentage of Value used to establish assessments in your municipality was: The assessor estimates the Full Market Value of this property as of July 1, 2012 was:

If you feel your assessment is too high, you have the right to seek a reduction in the future. For further information, please talk to your assessor or go to www.cattco.org/real_property. Please note that the period for filing complaints

on the above assessment has passed.

on the above asses	Sillellt 112	as passeu.					
Exemption	Value	Tax Purpose	Full Value Estimate	Exemption	Value	Tax Purpose	Full Value Estimate

PROPERTY TAX	E <u>S</u>		% Change From	Taxable Assessed Value or Units	Rates per \$1000	
Taxing Purpose		Total Tax Levy	Prior Year		or per Unit	Tax Amount
County Tax - 2014		974,852	6.0	53,000.00	8.311893	440.53
Medicaid		572,071	-1.1	53,000.00	4.877657	258.52
Town Tax - 2014		470,669	0.5	53,000.00	4.008312	212.44
School Relevy						355.90
Arcade Fire	TOTAL	51,819	8.6	53,000.00	.610259	32.34
Light	TOTAL	2,500	0.0	53,000.00	.245637	13.02
If 65 or over, and this is your primary residence, you may be						
eligible for a Sr. Cit	izen exemption.	You must apply by 3/1.				
For more information	on, call your ass	essor at 716/492-0961				

Property description(s): 38 06 03

PENALTY SCHEDULE	Penalty/Interest	Amount	Total Due
Due By: 01/31/2014	0.00	1,312.75	1,312.75
02/28/2014	13.13	1,312.75	1,325.88
03/31/2014	26.26	1,312.75	1,339.01

TOTAL TAXES DUE

\$1,312.75

Apply For Third Party Notification By: 12/15/2014

CHECK BOX [] AND RETURN ENTIRE BILL FOR RECEIPT

Bill No. 000947 2014 TOWN & COUNTY TAXES 044200 RECEIVER'S STUB 14.005-2-23 Town of: Freedom Pay By: 01/31/2014 **Bank Code** 0.00 1.312.75 1.312.75 School: Yorkshire/pioneer 02/28/2014 13.13 1,312.75 1,325.88 Property Address: 11440 Rte 98 TOTAL TAXES DUE 03/31/2014 1,312.75 1,339.01 26.26 \$1,312.75

Peterson Crystal L 11440 Rte 98 Freedom, NY 14065



* For Fiscal Year 01/01/2014 to 12/31/2014

* Warrant Date 12/11/2013

Bill No. Sequence No. Page No.

000948 841

1 of 1

MAKE CHECKS PAYABLE TO:

Freedom Tax Collector 1188 Eagle Street POB 89 Sandusky, NY 14133

716-492-0961 ext 1

TO PAY IN PERSON

1188 Eagle St Mon 9:00AM-1PM

Wed 1-4PM (Jan only)

Thurs 1-4PM (Jan only) & 6-9PM

Fri 9:00AM-1PM Sat 9:00AM - Noon

Petri Daniel L Petri Heather K PO Box 523 Delevan, NY 14042 SWIS S/B/L ADDRESS & LEGAL DESCRIPTION & CK DIGIT

13.004-1-27.3 044200

Address: 10873 Marble Springs (Co Rd 73)

Town of: Freedom

School: Yorkshire/pioneer

NYS Tax & Finance School District Code:

210 - 1 Family Res Roll Sect. 1

3.90

Account No.

Bank Code

Parcel Acreage:

CNTY 19,991,024 **Estimated State Aid:** 175,000

100.00

175,000

TOWN 101,000

PROPERTY TAXPAYER'S BILL OF RIGHTS

The Total Assessed Value of this property is:

The Uniform Percentage of Value used to establish assessments in your municipality was: The assessor estimates the Full Market Value of this property as of July 1, 2012 was:

If you feel your assessment is too high, you have the right to seek a reduction in the future. For further information, please talk to your assessor or go to www.cattco.org/real_property. Please note that the period for filing complaints

on the above assessment has passed.

For more information, call your assessor at 716/492-0961

Value Tax Purpose Full Value Estimate Value Exemption Exemption Tax Purpose Full Value Estimate

PROPERTY TAXE <u>Taxing Purpose</u>	E <u>S</u>	Total Tax Levy	% Change From <u>Prior Year</u>	Taxable Assessed Value or Units	Rates per \$1000 or per Unit	Tax Amount	
County Tax - 2014		974,852	6.0	175,000.00	8.311893	1,454.58	
Medicaid		572,071	-1.1	175,000.00	4.877657	853.59	
Town Tax - 2014		470,669	0.5	175,000.00	4.008312	701.45	
Delevan Fire	TOTAL	9,000	0.0	175,000.00	.386094	67.57	
If 65 or over, and this is your primary residence, you may be							
eligible for a Sr. Citizen exemption. You must apply by 3/1.							

Property description(s): 28 6 4

PENALTY SCHEDULE	Penalty/Interest	Amount	Total Due	TOTAL
Due By: 01/31/2014	0.00	3,077.19	3,077.19	TOTAL 7
02/28/2014	30.77	3,077.19	3,107.96	
03/31/2014	61.54	3,077.19	3,138.73	

TAXES DUE

\$3,077.19

Apply For Third Party Notification By: 12/15/2014

CHECK BOX [] AND RETURN ENTIRE BILL FOR RECEIPT

Bill No. 000948 2014 TOWN & COUNTY TAXES 044200 13.004-1-27.3 RECEIVER'S STUB Freedom Town of: Pay By: 01/31/2014 **Bank Code** 0.00 3.077.19 3.077.19 School: Yorkshire/pioneer 02/28/2014 30.77 3,077.19 3,107.96 Property Address: TOTAL TAXES DUE 10873 Marble Springs (Co Rd 73) 03/31/2014 61.54 3.077.19 3,138.73 \$3,077.19

Petri Daniel L Petri Heather K PO Box 523 Delevan, NY 14042



* For Fiscal Year 01/01/2014 to 12/31/2014

* Warrant Date 12/11/2013

Bill No. Sequence No.

8.13

000949 842

Page No.

842 1 of 1

MAKE CHECKS PAYABLE TO:

Freedom Tax Collector 1188 Eagle Street POB 89 Sandusky, NY 14133

716-492-0961 ext 1

TO PAY IN PERSON

1188 Eagle St Mon 9:00AM-1PM Wed 1-4PM (Jan only)

Thurs 1-4PM (Jan only) & 6-9PM

Fri 9:00AM-1PM Sat 9:00AM - Noon

Petrinec Michael Petrinec Cynthia 2060 Fawn Dr Marilla, NY 14102

SWIS S/B/L ADDRESS & LEGAL DESCRIPTION & CK DIGIT

044200 23.001-1-14.5

Address: Sandbank Rd (Off)

Town of: Freedom

School: Yorkshire/pioneer

NYS Tax & Finance School District Code:

91,000

100.00

91,000

260 - Seasonal res Roll Sect. 1

Parcel Acreage:

Account No. 1115

Estimated State Aid:

Bank Code

CNTY 19,991,024

TOWN 101,000

PROPERTY TAXPAYER'S BILL OF RIGHTS

The Total Assessed Value of this property is:

The **Uniform Percentage of Value** used to establish assessments in your municipality was: The assessor estimates the **Full Market Value** of this property **as of July 1, 2012 was:**

If you feel your assessment is too high, you have the right to seek a reduction in the future. For further information, please talk to your assessor or go to www.cattco.org/real_property. Please note that the period for filing complaints

on the above assessment has passed.

Exemption	Value	Tax Purpose	Full Value Estimate	Exemption	Value	Tax Purpose	Full Value Estimate
Exchiption	v aruc	Tux Turpose	I dii value Estillate	Excliption	v aruc	Tax Turpose	Tull value Estillate

PROPERTY TAXES		% Change From	Taxable Assessed Value or Units	Rates per \$1000			
Taxing Purpose	Total Tax L		24.140.10 125505504	or per Unit	Tax Amount		
County Tax - 2014	974	4,852 6.0	91,000.00	8.311893	756.38		
Medicaid	572	2,071 -1.1	91,000.00	4.877657	443.87		
Town Tax - 2014	470	0,669 0.5	91,000.00	4.008312	364.76		
Famersville Fire TO	TAL 20	0,463 15.3	91,000.00	1.016363	92.49		
If 65 or over, and this is your primary residence, you may be							
eligible for a Sr. Citizen exemption. You must apply by 3/1.							
For more information, call your assessor at 716/492-0961							

Property description(s): 33 06 03

PENALTY SCHEDULE	renaity/interest	Amount	Total Due
Due By: 01/31/2014	0.00	1,657.50	1,657.50
02/28/2014	16.58	1,657.50	1,674.08
03/31/2014	33.15	1,657.50	1,690.65

TOTAL TAXES DUE

\$1,657.50

Apply For Third Party Notification By: 12/15/2014

Taxes paid by _____CA CH

CHECK BOX [] AND RETURN ENTIRE BILL FOR RECEIPT

Bill No. 000949 2014 TOWN & COUNTY TAXES 044200 23.001-1-14.5 RECEIVER'S STUB Town of: Freedom Pay By: 01/31/2014 **Bank Code** 0.00 1.657.50 1.657.50 School: Yorkshire/pioneer 02/28/2014 16.58 1,657.50 1,674.08 Property Address: Sandbank Rd (Off) TOTAL TAXES DUE 03/31/2014 1,657.50 1,690.65 33.15 \$1,657.50

Petrinec Michael Petrinec Cynthia 2060 Fawn Dr Marilla, NY 14102



* For Fiscal Year 01/01/2014 to 12/31/2014

* Warrant Date 12/11/2013

Bill No. Sequence No.

8.14

000952 843

Page No.

1 of 1

MAKE CHECKS PAYABLE TO:

Freedom Tax Collector 1188 Eagle Street POB 89 Sandusky, NY 14133

716-492-0961 ext 1

TO PAY IN PERSON

1188 Eagle St Mon 9:00AM-1PM

Wed 1-4PM (Jan only)

Thurs 1-4PM (Jan only) & 6-9PM

Fri 9:00AM-1PM Sat 9:00AM - Noon

Phetteplace Ryan Morgan Toni 1032 Eagle St Arcade, NY 14009 SWIS S/B/L ADDRESS & LEGAL DESCRIPTION & CK DIGIT

6.003-5-14 044200 Address: 1032 Eagle St Town of: Freedom

School: Yorkshire/pioneer

NYS Tax & Finance School District Code:

108.500

100.00

108,500

210 - 1 Family Res Roll Sect. 1

Parcel Acreage:

Account No.

Estimated State Aid:

Bank Code

CNTY 19,991,024

TOWN 101,000

PROPERTY TAXPAYER'S BILL OF RIGHTS

The Total Assessed Value of this property is:

The Uniform Percentage of Value used to establish assessments in your municipality was:

The assessor estimates the Full Market Value of this property as of July 1, 2012 was:

If you feel your assessment is too high, you have the right to seek a reduction in the future. For further information, please talk to your assessor or go to www.cattco.org/real_property. Please note that the period for filing complaints on the above assessment has passed.

For more information, call your assessor at 716/492-0961

Value Tax Purpose Full Value Estimate Value Exemption Exemption Tax Purpose Full Value Estimate

PROPERTY TAX	<u>ES</u>		% Change From	Taxable Assessed Value or Units	Rates per \$1000	
Taxing Purpose		Total Tax Levy	Prior Year		or per Unit	Tax Amount
County Tax - 2014		974,852	6.0	108,500.00	8.311893	901.84
Medicaid		572,071	-1.1	108,500.00	4.877657	529.23
Town Tax - 2014		470,669	0.5	108,500.00	4.008312	434.90
Arcade Fire	TOTAL	51,819	8.6	108,500.00	.610259	66.21
If 65 or over, and this is your primary residence, you may be						
eligible for a Sr. Citizen exemption. You must apply by 3/1.						

Property description(s): 18 06 04

PENALTY SCHEDULE	renaity/interest	Amount	1 otal Due
Due By: 01/31/2014	0.00	1,932.18	1,932.18
02/28/2014	19.32	1,932.18	1,951.50
03/31/2014	38.64	1,932.18	1,970.82

TOTAL TAXES DUE

\$1,932.18

Apply For Third Party Notification By: 12/15/2014

Freedom

Yorkshire/pioneer

1032 Eagle St

CHECK BOX [] AND RETURN ENTIRE BILL FOR RECEIPT

2014 TOWN & COUNTY TAXES RECEIVER'S STUB

Pay By: 01/31/2014 0.00

1.932.18 1.932.18 02/28/2014 19.32 1,932.18 1,951.50 03/31/2014 38.64 1,932.18 1,970.82

Bill No. 000952 044200 6.003-5-14

Bank Code

TOTAL TAXES DUE

\$1,932.18

Phetteplace Ryan Morgan Toni 1032 Eagle St Arcade, NY 14009

Property Address:

Town of:

School:



* For Fiscal Year 01/01/2014 to 12/31/2014

* Warrant Date 12/11/2013

Bill No. Sequence No.

Page No.

000953

844 1 of 1

MAKE CHECKS PAYABLE TO:

Freedom Tax Collector 1188 Eagle Street POB 89 Sandusky, NY 14133

716-492-0961 ext 1

TO PAY IN PERSON

1188 Eagle St Mon 9:00AM-1PM

Wed 1-4PM (Jan only)

Thurs 1-4PM (Jan only) & 6-9PM

Fri 9:00AM-1PM Sat 9:00AM - Noon

Phillippi David 3105 Greenbrook Dr Arington, TX 76016

SWIS S/B/L ADDRESS & LEGAL DESCRIPTION & CK DIGIT

14.003-1-9.3 044200 Address: 873 Phillippi Rd

Town of: Freedom

School: Yorkshire/pioneer

NYS Tax & Finance School District Code:

10,000

100.00

10,000

314 - Rural vac<10 Roll Sect. 1

Parcel Acreage:

2.17

Account No. **Bank Code**

Estimated State Aid:

CNTY 19,991,024

TOWN 101,000

PROPERTY TAXPAYER'S BILL OF RIGHTS

The Total Assessed Value of this property is:

The Uniform Percentage of Value used to establish assessments in your municipality was:

The assessor estimates the Full Market Value of this property as of July 1, 2012 was:

If you feel your assessment is too high, you have the right to seek a reduction in the future. For further information, please talk to your assessor or go to www.cattco.org/real_property. Please note that the period for filing complaints on the above assessment has passed.

Value Tax Purpose Full Value Estimate Value Exemption Exemption Tax Purpose Full Value Estimate

PROPERTY TAXES Taxing Purpose		<u>Total Tax Levy</u>	% Change From <u>Prior Year</u>	Taxable Assessed Value or Units	Rates per \$1000 or per Unit	Tax Amount
County Tax - 2014		974,852	6.0	10,000.00	8.311893	83.12
Medicaid		572,071	-1.1	10,000.00	4.877657	48.78
Town Tax - 2014		470,669	0.5	10,000.00	4.008312	40.08
Famersville Fire	TOTAL	20,463	15.3	10,000.00	1.016363	10.16
If 65 or over, and this is your primary residence, you may be						
eligible for a Sr. Citizen exemption. You must apply by 3/1.						
For more information, call your assessor at 716/492-0961						

Property description(s): 28 06 03

Penalty/Interest	Amount	<u> 1 otai Due</u>
0.00	182.14	182.14
1.82	182.14	183.96
3.64	182.14	185.78
	0.00 1.82	0.00 182.14 1.82 182.14

TOTAL TAXES DUE

\$182.14

Apply For Third Party Notification By: 12/15/2014

CHECK BOX [] AND RETURN ENTIRE BILL FOR RECEIPT

Bill No. 000953 2014 TOWN & COUNTY TAXES 044200 14.003-1-9.3 RECEIVER'S STUB Town of: Freedom Pay By: 01/31/2014 **Bank Code** 0.00 182.14 182.14 School: Yorkshire/pioneer 02/28/2014 1.82 182.14 183.96 Property Address: 873 Phillippi Rd TOTAL TAXES DUE 03/31/2014 182.14 185.78 3.64 \$182.14

Phillippi David 3105 Greenbrook Dr Arington, TX 76016



* For Fiscal Year 01/01/2014 to 12/31/2014

* Warrant Date 12/11/2013

Bill No. Sequence No. Page No.

000954 845

1 of 1

MAKE CHECKS PAYABLE TO:

Freedom Tax Collector 1188 Eagle Street POB 89 Sandusky, NY 14133

716-492-0961 ext 1

TO PAY IN PERSON

1188 Eagle St Mon 9:00AM-1PM

Wed 1-4PM (Jan only)

Thurs 1-4PM (Jan only) & 6-9PM

Fri 9:00AM-1PM Sat 9:00AM - Noon

Phillippi Keith A PO Box 148 Freedom, NY 14065 SWIS S/B/L ADDRESS & LEGAL DESCRIPTION & CK DIGIT

14.003-1-8.1 044200

Address: 10972 Galen Hill Rd

Town of: Freedom

School: Yorkshire/pioneer

NYS Tax & Finance School District Code:

125,000

100.00

125,000

240 - Rural res Roll Sect. 1

18.00

Parcel Acreage:

Account No. 0463

Bank Code

Estimated State Aid:

CNTY 19,991,024

TOWN 101,000

PROPERTY TAXPAYER'S BILL OF RIGHTS

The Total Assessed Value of this property is:

The Uniform Percentage of Value used to establish assessments in your municipality was: The assessor estimates the Full Market Value of this property as of July 1, 2012 was:

If you feel your assessment is too high, you have the right to seek a reduction in the future. For further information, please talk to your assessor or go to www.cattco.org/real_property. Please note that the period for filing complaints

on the above assessment has passed.

Exemption	Value	Tax Purpose	Full Value Estimate	Exemption	Value	Tax Purpose	Full Value Estimate
Exchiption	v aruc	Tux Turpose	I dii value Estillate	Excliption	v aruc	Tax Turpose	Tull value Estillate

PROPERTY TAXES Taxing Purpose		Total Tax Levy	% Change From <u>Prior Year</u>	Taxable Assessed Value or Units	Rates per \$1000 or per Unit	Tax Amount
County Tax - 2014		974,852	6.0	125,000.00	8.311893	1,038.99
Medicaid		572,071	-1.1	125,000.00	4.877657	609.71
Town Tax - 2014		470,669	0.5	125,000.00	4.008312	501.04
Famersville Fire T	ΓΟΤΑL	20,463	15.3	125,000.00	1.016363	127.05
If 65 or over, and this is your primary residence, you may be						
eligible for a Sr. Citizen exemption. You must apply by 3/1.						
For more information, ca	all your assess	sor at 716/492-0961				

Property description(s): 28 06 03

PENALTY SCHEDULE	Penaity/Interest	Amount	<u> 1 otal Due</u>	$T \cap T$
Due By: 01/31/2014	0.00	2,276.79	2,276.79	TOT
02/28/2014	22.77	2,276.79	2,299.56	
03/31/2014	45.54	2,276.79	2,322.33	

TAL TAXES DUE

\$2,276.79

Freedom

Yorkshire/pioneer

10972 Galen Hill Rd

CHECK BOX [] AND RETURN ENTIRE BILL FOR RECEIPT

2014 TOWN & COUNTY TAXES RECEIVER'S STUB

Pay By: 01/31/2014 0.00 2,276,79 02/28/2014 22.77 2,276.79 03/31/2014 45.54 2.276.79

2,276,79 2,299.56 2,322.33

000954 044200 14.003-1-8.1

Bank Code

Bill No.

TOTAL TAXES DUE

\$2,276.79

Phillippi Keith A PO Box 148 Freedom, NY 14065

Town of:

School:

Property Address:



Apply For Third Party Notification By: 12/15/2014

* For Fiscal Year 01/01/2014 to 12/31/2014

* Warrant Date 12/11/2013

Bill No. Sequence No. Page No.

000955

846 1 of 1

MAKE CHECKS PAYABLE TO:

Freedom Tax Collector 1188 Eagle Street POB 89 Sandusky, NY 14133

716-492-0961 ext 1

TO PAY IN PERSON

1188 Eagle St Mon 9:00AM-1PM

Wed 1-4PM (Jan only)

Thurs 1-4PM (Jan only) & 6-9PM

Fri 9:00AM-1PM Sat 9:00AM - Noon

Phillippi Keith A 775 Phillipi Rd PO Box 148 Freedom, NY 14065 SWIS S/B/L ADDRESS & LEGAL DESCRIPTION & CK DIGIT

044200 14.004-1-1.1 Address: 775 Phillipi Rd Town of: Freedom

School: Yorkshire/pioneer

NYS Tax & Finance School District Code:

240 - Rural res Roll Sect. 1 Parcel Acreage: 42.70

Account No. 0464

Bank Code

CNTY 19,991,024 **Estimated State Aid:**

140,000

100.00

140,000

TOWN 101,000

PROPERTY TAXPAYER'S BILL OF RIGHTS

The Total Assessed Value of this property is:

The Uniform Percentage of Value used to establish assessments in your municipality was:

The assessor estimates the Full Market Value of this property as of July 1, 2012 was:

If you feel your assessment is too high, you have the right to seek a reduction in the future. For further information, please talk to your assessor or go to www.cattco.org/real_property. Please note that the period for filing complaints on the above assessment has passed.

For more information, call your assessor at 716/492-0961

Value Tax Purpose Full Value Estimate Value Exemption Exemption Tax Purpose Full Value Estimate

PROPERTY TAXES Taxing Purpose	Total Tax Levy	% Change From <u>Prior Year</u>	Taxable Assessed Value or Units	Rates per \$1000 or per Unit	Tax Amount
County Tax - 2014	974,852	6.0	140,000.00	8.311893	1,163.67
Medicaid	572,071	-1.1	140,000.00	4.877657	682.87
Town Tax - 2014	470,669	0.5	140,000.00	4.008312	561.16
Famersville Fire TOTAL	20,463	15.3	140,000.00	1.016363	142.29
If 65 or over, and this is your primary residence, you may be					
eligible for a Sr. Citizen exemption	on. You must apply by 3/1.				

Property description(s): 20 06 03

renaity/interest	Amount	Total Due
0.00	2,549.99	2,549.99
25.50	2,549.99	2,575.49
51.00	2,549.99	2,600.99
	0.00 25.50	0.00 2,549.99 25.50 2,549.99

TOTAL TAXES DUE

\$2,549.99

Apply For Third Party Notification By: 12/15/2014

CHECK BOX [] AND RETURN ENTIRE BILL FOR RECEIPT

Bill No. 000955 2014 TOWN & COUNTY TAXES 044200 14.004-1-1.1 RECEIVER'S STUB Town of: Freedom Pay By: 01/31/2014 **Bank Code** 0.00 2,549,99 2,549,99 School: Yorkshire/pioneer 02/28/2014 25.50 2,549.99 2,575.49 Property Address: 775 Phillipi Rd TOTAL TAXES DUE 03/31/2014 51.00 2,549.99 2,600.99 \$2,549.99

Phillippi Keith A 775 Phillipi Rd PO Box 148 Freedom, NY 14065



* For Fiscal Year 01/01/2014 to 12/31/2014

* Warrant Date 12/11/2013

Bill No. Sequence No.

17.20

000956 847

e No

847 1 of 1

Page No.

MAKE CHECKS PAYABLE TO:

Freedom Tax Collector 1188 Eagle Street POB 89 Sandusky, NY 14133

716-492-0961 ext 1

TO PAY IN PERSON

1188 Eagle St Mon 9:00AM-1PM Wed 1-4PM (Jan only)

Thurs 1-4PM (Jan only) & 6-9PM

Fri 9:00AM-1PM Sat 9:00AM - Noon

Phillippi Scott 879 Phillipi Rd Freedom, NY 14065

SWIS S/B/L ADDRESS & LEGAL DESCRIPTION & CK DIGIT

044200 14.003-1-9.2 Address: 879 Phillippi Rd Freedom

School: Yorkshire/pioneer

NYS Tax & Finance School District Code:

40,700

100.00

40,700

270 - Mfg housing Roll Sect. 1

Parcel Acreage: Account No. 1581

Account No. 138

Bank Code

Estimated State Aid:

CNTY 19,991,024

TOWN 101,000

PROPERTY TAXPAYER'S BILL OF RIGHTS

The Total Assessed Value of this property is:

For more information, call your assessor at 716/492-0961

The **Uniform Percentage of Value** used to establish assessments in your municipality was: The assessor estimates the **Full Market Value** of this property **as of July 1, 2012 was:**

If you feel your assessment is too high, you have the right to seek a reduction in the future. For further information, please talk to your assessor or go to www.cattco.org/real_property. Please note that the period for filing complaints on the above assessment has passed.

Exemption Value Tax Purpose Full Value Estimate Exemption Value Tax Purpose Full Value Estimate

PROPERTY TAXES <u>Taxing Purpose</u>	Total Tax Levy	% Change From <u>Prior Year</u>	Taxable Assessed Value or Units	Rates per \$1000 or per Unit	Tax Amount
County Tax - 2014	974,852	6.0	40,700.00	8.311893	338.29
Medicaid	572,071	-1.1	40,700.00	4.877657	198.52
Town Tax - 2014	470,669	0.5	40,700.00	4.008312	163.14
School Relevy					169.33
Famersville Fire TOTAL	20,463	15.3	40,700.00	1.016363	41.37
If 65 or over, and this is your primary residence, you may be					
eligible for a Sr. Citizen exemption	on. You must apply by 3/1.				

Property description(s): 28 06 03

PENALTY SCHEDULE	Penalty/Interest	<u>Amount</u>	Total Due
Due By: 01/31/2014	0.00	910.65	910.65
02/28/2014	9.11	910.65	919.76
03/31/2014	18.21	910.65	928.86

TOTAL TAXES DUE

\$910.65

Apply For Third Party Notification By: 12/15/2014

Taxes paid by _____CA CH

CHECK BOX [] AND RETURN ENTIRE BILL FOR RECEIPT

Bill No. 000956 2014 TOWN & COUNTY TAXES 044200 14.003-1-9.2 RECEIVER'S STUB Freedom Town of: Pay By: 01/31/2014 **Bank Code** 0.00 910.65 910.65 School: Yorkshire/pioneer 02/28/2014 9.11 910.65 919.76 Property Address: 879 Phillippi Rd TOTAL TAXES DUE 03/31/2014 18.21 910.65 928.86 \$910.65

Phillippi Scott 879 Phillipi Rd Freedom, NY 14065



* For Fiscal Year 01/01/2014 to 12/31/2014

* Warrant Date 12/11/2013

Bill No. Sequence No.

9.70

000957

Page No.

848 1 of 1

MAKE CHECKS PAYABLE TO:

Freedom Tax Collector 1188 Eagle Street POB 89 Sandusky, NY 14133

716-492-0961 ext 1

TO PAY IN PERSON

1188 Eagle St Mon 9:00AM-1PM

Wed 1-4PM (Jan only)

Thurs 1-4PM (Jan only) & 6-9PM

Fri 9:00AM-1PM Sat 9:00AM - Noon

Phillips Paul W Phillips Joyce L 2483 California Hill Rd Delevan, NY 14042

SWIS S/B/L ADDRESS & LEGAL DESCRIPTION & CK DIGIT

13.002-1-24.14 044200

Address: 2483 California Hill Rd

Town of: Freedom

School: Yorkshire/pioneer

NYS Tax & Finance School District Code:

155.500

100.00

155,500

210 - 1 Family Res Roll Sect. 1

Parcel Acreage: Account No.

Bank Code

Estimated State Aid:

CNTY 19,991,024

TOWN 101,000

PROPERTY TAXPAYER'S BILL OF RIGHTS

The Total Assessed Value of this property is:

The Uniform Percentage of Value used to establish assessments in your municipality was: The assessor estimates the Full Market Value of this property as of July 1, 2012 was:

If you feel your assessment is too high, you have the right to seek a reduction in the future. For further information, please talk to your assessor or go to www.cattco.org/real_property. Please note that the period for filing complaints on the above assessment has passed.

Exemption	Value Tax Purpose	Full Value Estimate	<u>Exemption</u>	<u>Value</u>	Tax Purpose	Full Value Estimate
Cvet C/t	20,000 COUNTY/TOW	/N 20,000	Clergy	1,500	O CO/TOWN/SCH	1,500

PROPERTY TAXES Taxing Purpose	Total Tax Levy	% Change From <u>Prior Year</u>	Taxable Assessed Value or Units	Rates per \$1000 or per Unit	Tax Amount		
County Tax - 2014	974,852	6.0	134,000.00	8.311893	1,113.79		
Medicaid	572,071	-1.1	134,000.00	4.877657	653.61		
Town Tax - 2014	470,669	0.5	134,000.00	4.008312	537.11		
Delevan Fire TOTAL	9,000	0.0	155,500.00	.386094	60.04		
If 65 or over, and this is your primary residence, you may be							
eligible for a Sr. Citizen exemption. You must apply by 3/1.							
For more information, call your assessor at 716/492-0961							

Property description(s): 29	06 04 L/p 9	991-327	Ff 527.00	
PENALTY SCHEDULE	Penalty/Interest	Amount	Total Due	
Due By: 01/31/2014	0.00	2,364.55	2,364.55	
02/28/2014	23.65	2,364.55	2,388.20	
03/31/2014	47.29	2,364.55	2,411.84	

TOTAL TAXES DUE

47.29

\$2,364.55

000957

\$2,364.55

Apply For Third Party Notification By: 12/15/2014

2,411.84

CHECK BOX [] AND RETURN ENTIRE BILL FOR RECEIPT

Bill No. 2014 TOWN & COUNTY TAXES 044200 13.002-1-24.14 RECEIVER'S STUB Town of: Freedom Pay By: 01/31/2014 **Bank Code** 0.00 2.364.55 2,364.55 School: Yorkshire/pioneer 02/28/2014 23.65 2,364.55 2,388.20 Property Address: 2483 California Hill Rd TOTAL TAXES DUE

03/31/2014

Phillips Paul W Phillips Joyce L 2483 California Hill Rd

Delevan, NY 14042



2,364.55

* For Fiscal Year 01/01/2014 to 12/31/2014

* Warrant Date 12/11/2013

Bill No. Sequence No.

000958 849

Page No.

1 of 1

MAKE CHECKS PAYABLE TO:

Freedom Tax Collector 1188 Eagle Street POB 89 Sandusky, NY 14133

716-492-0961 ext 1

TO PAY IN PERSON 1188 Eagle St Mon 9:00AM-1PM

Wed 1-4PM (Jan only)

Thurs 1-4PM (Jan only) & 6-9PM

Fri 9:00AM-1PM Sat 9:00AM - Noon

Phillips Percival Phillips Judith 1403 Northcrest Dr Silver Springs, MD 20902 SWIS S/B/L ADDRESS & LEGAL DESCRIPTION & CK DIGIT

044200 14.001-1-15 Address: Pratt Rd (Off) Town of: Freedom

School: Yorkshire/pioneer

NYS Tax & Finance School District Code:

322 - Rural vac>10 Roll Sect. 1

59.00

Parcel Acreage: Account No.

Bank Code

CNTY 19,991,024 **Estimated State Aid:**

45,000

100.00

45,000

TOWN 101,000

PROPERTY TAXPAYER'S BILL OF RIGHTS

The Total Assessed Value of this property is:

The Uniform Percentage of Value used to establish assessments in your municipality was: The assessor estimates the Full Market Value of this property as of July 1, 2012 was:

If you feel your assessment is too high, you have the right to seek a reduction in the future. For further information, please talk to your assessor or go to www.cattco.org/real_property. Please note that the period for filing complaints

on the above assessment has passed. Value Tay Purnose

on the above as	sessificit ma	s passeu.					
Exemption	<u>Value</u>	Tax Purpose	Full Value Estimate	<u>Exemption</u>	<u>Value</u>	Tax Purpose	Full Value Estimate

PROPERTY TAX	<u>ES</u>		% Change From	Taxable Assessed Value or Units	Rates per \$1000	
Taxing Purpose		Total Tax Levy	Prior Year		or per Unit	Tax Amount
County Tax - 2014		974,852	6.0	45,000.00	8.311893	374.04
Medicaid		572,071	-1.1	45,000.00	4.877657	219.49
Town Tax - 2014		470,669	0.5	45,000.00	4.008312	180.37
Arcade Fire	TOTAL	51,819	8.6	45,000.00	.610259	27.46
If 65 or over, and th	nis is your prima	ry residence, you may be				
eligible for a Sr. Cit	tizen exemption	You must apply by 3/1.				
For more information	on, call your ass	essor at 716/492-0961				

Property description(s): 06 06 04

PENALTY SCHEDULE	Penalty/Interest	<u>Amount</u>	Total Due
Due By: 01/31/2014	0.00	801.36	801.36
02/28/2014	8.01	801.36	809.37
03/31/2014	16.03	801.36	817.39

TOTAL TAXES DUE

\$801.36

Apply For Third Party Notification By: 12/15/2014

CHECK BOX [] AND RETURN ENTIRE BILL FOR RECEIPT

Bill No. 000958 2014 TOWN & COUNTY TAXES 044200 14.001-1-15 RECEIVER'S STUB Town of: Freedom 801.36 Bank Code Pay By: 01/31/2014 0.00 801.36 School: Yorkshire/pioneer 02/28/2014 8.01 801.36 809.37 Property Address: Pratt Rd (Off) TOTAL TAXES DUE 03/31/2014 801.36 817.39 16.03 \$801.36

Phillips Percival Phillips Judith 1403 Northcrest Dr Silver Springs, MD 20902



* For Fiscal Year 01/01/2014 to 12/31/2014

* Warrant Date 12/11/2013

Bill No. Sequence No.

000959

Page No.

850 1 of 1

MAKE CHECKS PAYABLE TO:

Freedom Tax Collector 1188 Eagle Street POB 89 Sandusky, NY 14133

716-492-0961 ext 1

TO PAY IN PERSON

1188 Eagle St Mon 9:00AM-1PM Wed 1-4PM (Jan only)

Thurs 1-4PM (Jan only) & 6-9PM

Fri 9:00AM-1PM Sat 9:00AM - Noon

Pieida Daniel H Piejda Florence 11701 Rte 98 Freedom, NY 14065

SWIS S/B/L ADDRESS & LEGAL DESCRIPTION & CK DIGIT

6.003-2-6 044200 Address: 11701 Rte 98 Town of: Freedom

Yorkshire/pioneer School:

NYS Tax & Finance School District Code:

72,800

100.00

72,800

210 - 1 Family Res Roll Sect. 1 **Parcel Dimensions:** 100.00 X 426.20

Account No.

Estimated State Aid:

Bank Code

CNTY 19,991,024

TOWN 101,000

PROPERTY TAXPAYER'S BILL OF RIGHTS

The Total Assessed Value of this property is:

The Uniform Percentage of Value used to establish assessments in your municipality was: The assessor estimates the Full Market Value of this property as of July 1, 2012 was:

If you feel your assessment is too high, you have the right to seek a reduction in the future. For further information, please talk to your assessor or go to www.cattco.org/real_property. Please note that the period for filing complaints

on the above assessment has passed.

For more information, call your assessor at 716/492-0961

Value Tax Purpose Full Value Estimate Value Exemption Exemption Tax Purpose Full Value Estimate Cvet C/t 18,200 COUNTY/TOWN 18,200

PROPERTY TAXE	<u>S</u>		% Change From	Taxable Assessed Value or Units	Rates per \$1000	
Taxing Purpose		Total Tax Levy	Prior Year		or per Unit	Tax Amount
County Tax - 2014		974,852	6.0	54,600.00	8.311893	453.83
Medicaid		572,071	-1.1	54,600.00	4.877657	266.32
Town Tax - 2014		470,669	0.5	54,600.00	4.008312	218.85
Arcade Fire	TOTAL	51,819	8.6	72,800.00	.610259	44.43
If 65 or over, and this	s is your prima	ry residence, you may be				
eligible for a Sr. Citiz	zen exemption.	You must apply by 3/1.				

Property description(s): 07 06 04

PENALTY SCHEDULE	Penaity/Interest	<u>Amount</u>	Total Due
Due By: 01/31/2014	0.00	983.43	983.43
02/28/2014	9.83	983.43	993.26
03/31/2014	19.67	983.43	1,003.10

TOTAL TAXES DUE

\$983.43

Apply For Third Party Notification By: 12/15/2014

CHECK BOX [] AND RETURN ENTIRE BILL FOR RECEIPT

Bill No. 000959 2014 TOWN & COUNTY TAXES RECEIVER'S STUB 044200 6.003-2-6 Town of: Freedom Pay By: 01/31/2014 **Bank Code** 0.00 983.43 983.43 School: Yorkshire/pioneer 02/28/2014 9.83 983.43 993.26 Property Address: 11701 Rte 98 TOTAL TAXES DUE 03/31/2014 19.67 983.43 1,003.10 \$983.43

Piejda Daniel H Piejda Florence 11701 Rte 98 Freedom, NY 14065



* For Fiscal Year 01/01/2014 to 12/31/2014

* Warrant Date 12/11/2013

Bill No. Sequence No.

000960 851

Page No.

1 of 1

MAKE CHECKS PAYABLE TO:

Freedom Tax Collector 1188 Eagle Street POB 89 Sandusky, NY 14133

716-492-0961 ext 1

TO PAY IN PERSON

1188 Eagle St Mon 9:00AM-1PM

Wed 1-4PM (Jan only)

Thurs 1-4PM (Jan only) & 6-9PM

Fri 9:00AM-1PM Sat 9:00AM - Noon

Pijanowski Michael P Pijanowski Elizabeth 1793 Grover Rd West Falls, NY 14170

SWIS S/B/L ADDRESS & LEGAL DESCRIPTION & CK DIGIT

044200 22.002-3-4.17

Address: Maple Grove Rd

Town of: Freedom

School: Yorkshire/pioneer

NYS Tax & Finance School District Code:

52,700

100.00

52,700

260 - Seasonal res Roll Sect. 1 **Parcel Dimensions:** 61.70 X 350.10

Account No.

Bank Code

Estimated State Aid:

CNTY 19,991,024

TOWN 101,000

PROPERTY TAXPAYER'S BILL OF RIGHTS

The Total Assessed Value of this property is:

The Uniform Percentage of Value used to establish assessments in your municipality was:

The assessor estimates the Full Market Value of this property as of July 1, 2012 was:

If you feel your assessment is too high, you have the right to seek a reduction in the future. For further information, please talk to your assessor or go to www.cattco.org/real_property. Please note that the period for filing complaints on the above assessment has passed.

For more information, call your assessor at 716/492-0961

Value Tax Purpose Full Value Estimate Value Tax Purpose Exemption Exemption Full Value Estimate

PROPERTY TAXE	<u>S</u>		% Change From	Taxable Assessed Value or Units	Rates per \$1000	
Taxing Purpose		Total Tax Levy	Prior Year	1	or per Unit	Tax Amount
County Tax - 2014		974,852	6.0	52,700.00	8.311893	438.04
Medicaid		572,071	-1.1	52,700.00	4.877657	257.05
Town Tax - 2014		470,669	0.5	52,700.00	4.008312	211.24
Famersville Fire	TOTAL	20,463	15.3	52,700.00	1.016363	53.56
If 65 or over, and this	s is your prima	ry residence, you may be				
eligible for a Sr. Citiz	zen exemption.	You must apply by 3/1.				

Property description(s): 01/02 06 04

PENALTY SCHEDULE	Penalty/Interest	Amount	Total Due
Due By: 01/31/2014	0.00	959.89	959.89
02/28/2014	9.60	959.89	969.49
03/31/2014	19.20	959.89	979.09

TOTAL TAXES DUE

\$959.89

\$959.89

Apply For Third Party Notification By: 12/15/2014

CHECK BOX [] AND RETURN ENTIRE BILL FOR RECEIPT

Bill No. 000960 2014 TOWN & COUNTY TAXES 044200 22.002-3-4.17 RECEIVER'S STUB Freedom Town of: Pay By: 01/31/2014 **Bank Code** 0.00 959.89 959.89 School: Yorkshire/pioneer 02/28/2014 9.60 959.89 969.49 Property Address: TOTAL TAXES DUE Maple Grove Rd 959.89 979.09 03/31/2014 19.20

Pijanowski Michael P Pijanowski Elizabeth 1793 Grover Rd West Falls, NY 14170



* For Fiscal Year 01/01/2014 to 12/31/2014

* Warrant Date 12/11/2013

Bill No. Sequence No.

000961 852

1 of 1

Page No.

MAKE CHECKS PAYABLE TO:

Freedom Tax Collector 1188 Eagle Street POB 89 Sandusky, NY 14133

716-492-0961 ext 1

TO PAY IN PERSON

1188 Eagle St Mon 9:00AM-1PM Wed 1-4PM (Jan only)

Thurs 1-4PM (Jan only) & 6-9PM

Fri 9:00AM-1PM Sat 9:00AM - Noon

Pirdy Warren L Pirdy Denise A 11583 Sparks Rd Freedom, NY 14065

SWIS S/B/L ADDRESS & LEGAL DESCRIPTION & CK DIGIT

6.003-2-34 044200 Address: 11583 Rte 98 Town of: Freedom

School: Yorkshire/pioneer

NYS Tax & Finance School District Code:

105,600

100.00

283 - Res w/Comuse Roll Sect. 1 **Parcel Dimensions:** 191.00 X 90.00

Account No. 0155

Bank Code

Estimated State Aid:

CNTY 19,991,024

TOWN 101,000

PROPERTY TAXPAYER'S BILL OF RIGHTS

The Total Assessed Value of this property is:

The Uniform Percentage of Value used to establish assessments in your municipality was: The assessor estimates the Full Market Value of this property as of July 1, 2012 was:

105,600 If you feel your assessment is too high, you have the right to seek a reduction in the future. For further information, please talk to your assessor or go to www.cattco.org/real_property. Please note that the period for filing complaints

on the above assessment has passed.

For more information, call your assessor at 716/492-0961

Value Tax Purpose Full Value Estimate Value Exemption Exemption Tax Purpose Full Value Estimate

PROPERTY TAX	<u>ES</u>		% Change From	Taxable Assessed Value or Units	Rates per \$1000	
Taxing Purpose		Total Tax Levy	Prior Year		or per Unit	Tax Amount
County Tax - 2014		974,852	6.0	105,600.00	8.311893	877.74
Medicaid		572,071	-1.1	105,600.00	4.877657	515.08
Town Tax - 2014		470,669	0.5	105,600.00	4.008312	423.28
Arcade Fire	TOTAL	51,819	8.6	105,600.00	.610259	64.44
Light	TOTAL	2,500	0.0	105,600.00	.245637	25.94
If 65 or over, and the	his is your prima	ry residence, you may be				
eligible for a Sr. Ci	tizen exemption.	You must apply by 3/1.				

Property description(s): 07 06 03

PENALTY SCHEDULE	Penaity/Interest	<u>Amount</u>	Total Due
Due By: 01/31/2014	0.00	1,906.48	1,906.48
02/28/2014	19.06	1,906.48	1,925.54
03/31/2014	38.13	1,906.48	1,944.61

TOTAL TAXES DUE

\$1,906.48

Apply For Third Party Notification By: 12/15/2014

11583 Rte 98

CHECK BOX [] AND RETURN ENTIRE BILL FOR RECEIPT

2014 TOWN & COUNTY TAXES RECEIVER'S STUB Town of: Freedom School: Yorkshire/pioneer

Pay By: 01/31/2014 0.00 1,906.48 02/28/2014 19.06 1,906.48 03/31/2014 38.13 1,906.48

1,906.48 1,925.54 1,944.61

Bill No. 000961 044200 6.003-2-34

Bank Code

TOTAL TAXES DUE

\$1,906.48

Pirdy Warren L Pirdy Denise A 11583 Sparks Rd Freedom, NY 14065



* For Fiscal Year 01/01/2014 to 12/31/2014

* Warrant Date 12/11/2013

Bill No. Sequence No.

000962

Page No.

853 1 of 1

MAKE CHECKS PAYABLE TO:

Freedom Tax Collector 1188 Eagle Street POB 89 Sandusky, NY 14133

716-492-0961 ext 1

TO PAY IN PERSON

1188 Eagle St Mon 9:00AM-1PM Wed 1-4PM (Jan only)

Thurs 1-4PM (Jan only) & 6-9PM

Fri 9:00AM-1PM Sat 9:00AM - Noon

Pirdy Warren L Pirdy Denise A 11583 Sparks Rd Freedom, NY 14065

SWIS S/B/L ADDRESS & LEGAL DESCRIPTION & CK DIGIT

044200 6.004-1-4.21 Address: 433 Bray Rd Town of: Freedom

School: Yorkshire/pioneer

NYS Tax & Finance School District Code:

270 - Mfg housing Roll Sect. 1 Parcel Acreage: 1.70

23,400

100.00

23,400

Account No.

Bank Code

Estimated State Aid:

CNTY 19,991,024

TOWN 101,000

PROPERTY TAXPAYER'S BILL OF RIGHTS

The Total Assessed Value of this property is:

The Uniform Percentage of Value used to establish assessments in your municipality was: The assessor estimates the Full Market Value of this property as of July 1, 2012 was:

If you feel your assessment is too high, you have the right to seek a reduction in the future. For further information, please talk to your assessor or go to www.cattco.org/real_property. Please note that the period for filing complaints

on the above assessment has passed.

	-						
Exemption	Value T	ax Purpose	Full Value Estimate	Exemption	Value	Tax Purpose	Full Value Estimate

PROPERTY TAXI Taxing Purpose	ES	Total Tax Levy	% Change From <u>Prior Year</u>	Taxable Assessed Value or Units	Rates per \$1000 or per Unit	Tax Amount
County Tax - 2014		974,852	6.0	23,400.00	8.311893	194.50
Medicaid		572,071	-1.1	23,400.00	4.877657	114.14
Town Tax - 2014		470,669	0.5	23,400.00	4.008312	93.79
Arcade Fire	TOTAL	51,819	8.6	23,400.00	.610259	14.28
If 65 or over, and th	is is your prima	ry residence, you may be				
eligible for a Sr. Cit	izen exemption.	You must apply by 3/1.				
For more information	on, call your ass	essor at 716/492-0961				

Property description(s): 16 06 03

renaity/interest	Amount	1 otal Due	T
0.00	416.71	416.71	T
4.17	416.71	420.88	
8.33	416.71	425.04	
	0.00 4.17	0.00 416.71 4.17 416.71	0.00 416.71 416.71 4.17 416.71 420.88

OTAL TAXES DUE

\$416.71

Apply For Third Party Notification By: 12/15/2014

CHECK BOX [] AND RETURN ENTIRE BILL FOR RECEIPT

Bill No. 000962 2014 TOWN & COUNTY TAXES 044200 6.004-1-4.21 RECEIVER'S STUB Town of: Freedom Pay By: 01/31/2014 **Bank Code** 0.00 416.71 416.71 School: Yorkshire/pioneer 02/28/2014 4.17 416.71 420.88 Property Address: 433 Bray Rd TOTAL TAXES DUE 03/31/2014 425.04 8.33 416.71 \$416.71

Pirdy Warren L Pirdy Denise A 11583 Sparks Rd Freedom, NY 14065



* For Fiscal Year 01/01/2014 to 12/31/2014

* Warrant Date 12/11/2013

Bill No. Sequence No.

4.75

000963 854

Page No.

1 of 1

MAKE CHECKS PAYABLE TO:

Freedom Tax Collector 1188 Eagle Street POB 89 Sandusky, NY 14133

716-492-0961 ext 1

TO PAY IN PERSON

1188 Eagle St Mon 9:00AM-1PM Wed 1-4PM (Jan only)

Thurs 1-4PM (Jan only) & 6-9PM

Fri 9:00AM-1PM Sat 9:00AM - Noon

Pleace John 11597 Sparks Rd Freedom, NY 14065

SWIS S/B/L ADDRESS & LEGAL DESCRIPTION & CK DIGIT

13.002-1-27.13 044200

Address: 11448 Brown School House Rd

Town of: Freedom

School: Yorkshire/pioneer

NYS Tax & Finance School District Code:

210 - 1 Family Res Roll Sect. 1

Parcel Acreage:

Account No.

Bank Code

CNTY 19,991,024 **Estimated State Aid:**

28,400

100.00

28,400

TOWN 101,000

PROPERTY TAXPAYER'S BILL OF RIGHTS

The Total Assessed Value of this property is: The Uniform Percentage of Value used to establish assessments in your municipality was:

The assessor estimates the Full Market Value of this property as of July 1, 2012 was:

If you feel your assessment is too high, you have the right to seek a reduction in the future. For further information, please talk to your assessor or go to www.cattco.org/real_property. Please note that the period for filing complaints on the above assessment has passed.

Exemption	Value	Tax Purpose	Full Value Estimate	Exemption	Value	Tax Purpose	Full Value Estimate

PROPERTY TAXES Taxing Purpose	Total Tax Levy	% Change From <u>Prior Year</u>	Taxable Assessed Value or Units	Rates per \$1000 or per Unit	Tax Amount
County Tax - 2014	974,852	6.0	28,400.00	8.311893	236.06
Medicaid	572,071	-1.1	28,400.00	4.877657	138.53
Town Tax - 2014	470,669	0.5	28,400.00	4.008312	113.84
School Relevy					430.77
Arcade Fire TOTA	L 51,819	8.6	28,400.00	.610259	17.33
If 65 or over, and this is your p	orimary residence, you may be				
eligible for a Sr. Citizen exemp	ption. You must apply by 3/1.				
For more information, call you	r assessor at 716/492-0961				

Ff 432.00 Property description(s): 14 06 04

PENALTY SCHEDULE	Penaity/Interest	<u>Amount</u>	Total Due
Due By: 01/31/2014	0.00	936.53	936.53
02/28/2014	9.37	936.53	945.90
03/31/2014	18.73	936.53	955.26

TOTAL TAXES DUE

\$936.53

Apply For Third Party Notification By: 12/15/2014

CHECK BOX [] AND RETURN ENTIRE BILL FOR RECEIPT

Bill No. 000963 2014 TOWN & COUNTY TAXES 044200 13.002-1-27.13 RECEIVER'S STUB Town of: Freedom Pay By: 01/31/2014 **Bank Code** 0.00 936.53 936.53 School: Yorkshire/pioneer 02/28/2014 9.37 936.53 945.90 Property Address: 11448 Brown School House Rd TOTAL TAXES DUE 03/31/2014 18.73 936.53 955.26 \$936.53

Pleace John 11597 Sparks Rd Freedom, NY 14065



* For Fiscal Year 01/01/2014 to 12/31/2014

* Warrant Date 12/11/2013

Bill No. Sequence No.

000965 855

Page No. 1 of 1

MAKE CHECKS PAYABLE TO:

Freedom Tax Collector 1188 Eagle Street POB 89 Sandusky, NY 14133

716-492-0961 ext 1

TO PAY IN PERSON

1188 Eagle St Mon 9:00AM-1PM Wed 1-4PM (Jan only)

Thurs 1-4PM (Jan only) & 6-9PM

Fri 9:00AM-1PM Sat 9:00AM - Noon

Polcz George M Polcz Susan 10921 Maple Grove Rd Freedom, NY 14065

SWIS S/B/L ADDRESS & LEGAL DESCRIPTION & CK DIGIT

14.003-1-3.1 044200

Address: 10921 Maple Grove Rd

Town of: Freedom

School: Yorkshire/pioneer

NYS Tax & Finance School District Code:

117,200

100.00

117,200

210 - 1 Family Res Roll Sect. 1 7.45

Parcel Acreage: Account No.

Bank Code

Estimated State Aid:

CNTY 19,991,024

TOWN 101,000

PROPERTY TAXPAYER'S BILL OF RIGHTS

The Total Assessed Value of this property is:

The Uniform Percentage of Value used to establish assessments in your municipality was:

The assessor estimates the Full Market Value of this property as of July 1, 2012 was:

If you feel your assessment is too high, you have the right to seek a reduction in the future. For further information, please talk to your assessor or go to www.cattco.org/real_property. Please note that the period for filing complaints

on the above assessment has passed.

Exemption	<u>Value</u> <u>Tax Purpose</u>	Full Value Estimate	<u>Exemption</u>	<u>Value</u> <u>Tax Purpose</u>	Full Value Estimate
Aged C/t	23,440 COUNTY	23,440	Aged C/t	23,440 TOWN	23,440

PROPERTY TAX Taxing Purpose	<u>ES</u>	Total Tax Levy	% Change From Prior Year	Taxable Assessed Value or Units	Rates per \$1000 or per Unit	Tax Amount
Turning Turpose		<u> </u>	<u> </u>		or per cine	<u> </u>
County Tax - 2014		974,852	6.0	93,760.00	8.311893	779.32
Medicaid		572,071	-1.1	93,760.00	4.877657	457.33
Town Tax - 2014		470,669	0.5	93,760.00	4.008312	375.82
Arcade Fire	TOTAL	51,819	8.6	117,200.00	.610259	71.52
If 65 or over, and this is your primary residence, you may be						
eligible for a Sr. Ci	tizen exemption.	You must apply by 3/1.				
For more informati	on, call your ass	essor at 716/492-0961				

Property description(s): 04/36 06 03/04

Ff 490.00

PENALTY SCHEDULE	Penalty/Interest	<u>Amount</u>	Total Due
Due By: 01/31/2014	0.00	1,683.99	1,683.99
02/28/2014	16.84	1,683.99	1,700.83
03/31/2014	33.68	1,683.99	1,717.67

TOTAL TAXES DUE

33.68

\$1,683.99

000965

\$1,683.99

Apply For Third Party Notification By: 12/15/2014

1,717.67

CHECK BOX [] AND RETURN ENTIRE BILL FOR RECEIPT

Bill No. 2014 TOWN & COUNTY TAXES 044200 14.003-1-3.1 RECEIVER'S STUB Town of: Freedom Pay By: 01/31/2014 **Bank Code** 0.00 1,683,99 1.683.99 School: Yorkshire/pioneer 02/28/2014 16.84 1,683.99 1,700.83 Property Address: 10921 Maple Grove Rd TOTAL TAXES DUE

03/31/2014

Polcz George M Polcz Susan 10921 Maple Grove Rd Freedom, NY 14065



1,683.99

* For Fiscal Year 01/01/2014 to 12/31/2014

* Warrant Date 12/11/2013

Bill No. Sequence No.

2.65

000966 856

Page No. 1 of 1

MAKE CHECKS PAYABLE TO:

Freedom Tax Collector 1188 Eagle Street POB 89 Sandusky, NY 14133

716-492-0961 ext 1

TO PAY IN PERSON 1188 Eagle St Mon 9:00AM-1PM Wed 1-4PM (Jan only)

Thurs 1-4PM (Jan only) & 6-9PM

Fri 9:00AM-1PM Sat 9:00AM - Noon

Polcz Nicholas D MD 10923 Maple Grove Rd Freedom, NY 14065

SWIS S/B/L ADDRESS & LEGAL DESCRIPTION & CK DIGIT

14.003-1-3.13 044200

Address: 10923 Maple Grove Rd

Town of: Freedom

School: Yorkshire/pioneer

NYS Tax & Finance School District Code:

115,100

100.00

115,100

210 - 1 Family Res Roll Sect. 1

Parcel Acreage:

Account No.

Estimated State Aid:

Bank Code

CNTY 19,991,024

TOWN 101,000

** Prior Taxes Due **

PROPERTY TAXPAYER'S BILL OF RIGHTS

The Total Assessed Value of this property is:

The Uniform Percentage of Value used to establish assessments in your municipality was: The assessor estimates the Full Market Value of this property as of July 1, 2012 was:

If you feel your assessment is too high, you have the right to seek a reduction in the future. For further information, please talk to your assessor or go to www.cattco.org/real_property. Please note that the period for filing complaints

on the above assessment has passed.

on the above asse	ssment nas passeu.					
Exemption	Value Tax Purpose	Full Value Estimate	<u>Exemption</u>	<u>Value</u>	Tax Purpose	Full Value Estimate

PROPERTY TAX Taxing Purpose	<u>XES</u>	Total Tax Levy	% Change From <u>Prior Year</u>	Taxable Assessed Value or Units	Rates per \$1000 or per Unit	Tax Amount
County Tax - 2014	1	974,852	6.0	115,100.00	8.311893	956.70
Medicaid		572,071	-1.1	115,100.00	4.877657	561.42
Town Tax - 2014		470,669	0.5	115,100.00	4.008312	461.36
School Relevy						1,297.82
Arcade Fire	TOTAL	51,819	8.6	115,100.00	.610259	70.24
If 65 or over, and	this is your prima	ary residence, you may be				
aligible for a Sr. C	itizan avamption	Vou must apply by 3/1				

eligible for a Sr. Citizen exemption. You must apply by 3/1. For more information, call your assessor at 716/492-0961 Taxes from one or more prior levies remain due and owing as of

12/10/12. For payment information contact the County Treasurers

Office at 716/701-3296 or 716/938-2290.

CONTINUED FAILURE TO PAY ALL OF THE TAXES LEVIED AGAINST THE

PROPERTY WILL RESULT IN THE LOSS OF YOUR PROPERTY.

PENALTY SCHEDULE	Penalty/Interest	Amount	Total Due	TOTAL TAYES DIE	\$2 24 7 54
Due By: 01/31/2014	0.00	3,347.54	3,347.54	TOTAL TAXES DUE	\$3,347.54
02/28/2014	33.48	3,347.54	3,381.02		
03/31/2014	66 95	3.347.54	3 414 49		

Apply For Third Party Notification By: 12/15/2014

CHECK BOX [] AND RETURN ENTIRE BILL FOR RECEIPT

Bill No. 000966 2014 TOWN & COUNTY TAXES 044200 14.003-1-3.13 RECEIVER'S STUB Freedom Town of: Pay By: 01/31/2014 **Bank Code** 0.00 3.347.54 3,347.54 School: Yorkshire/pioneer 02/28/2014 33.48 3,347.54 3,381.02 Property Address: TOTAL TAXES DUE 10923 Maple Grove Rd 03/31/2014 66.95 3.347.54 3,414.49 \$3,347.54

Polcz Nicholas D MD 10923 Maple Grove Rd Freedom, NY 14065



* For Fiscal Year 01/01/2014 to 12/31/2014

* Warrant Date 12/11/2013

Bill No. Sequence No.

000967 857

Page No.

1 of 1

MAKE CHECKS PAYABLE TO:

Freedom Tax Collector 1188 Eagle Street POB 89 Sandusky, NY 14133

716-492-0961 ext 1

TO PAY IN PERSON

1188 Eagle St Mon 9:00AM-1PM Wed 1-4PM (Jan only)

Thurs 1-4PM (Jan only) & 6-9PM

Fri 9:00AM-1PM Sat 9:00AM - Noon

Polek Thomas Polek Margaret 11431 Rte 98 Freedom, NY 14065

SWIS S/B/L ADDRESS & LEGAL DESCRIPTION & CK DIGIT

14.005-2-7 044200 Address: 11431 Rte 98 Town of: Freedom

School: Yorkshire/pioneer

NYS Tax & Finance School District Code: 210 - 1 Family Res Roll Sect. 1

Parcel Dimensions: 125.00 X 200.00

77,800

100.00

77,800

Account No.

Bank Code

Estimated State Aid:

CNTY 19,991,024

TOWN 101,000

PROPERTY TAXPAYER'S BILL OF RIGHTS

The Total Assessed Value of this property is:

The Uniform Percentage of Value used to establish assessments in your municipality was: The assessor estimates the Full Market Value of this property as of July 1, 2012 was:

If you feel your assessment is too high, you have the right to seek a reduction in the future. For further information, please talk to your assessor or go to www.cattco.org/real_property. Please note that the period for filing complaints

on the above assessment has passed.

eligible for a Sr. Citizen exemption. You must apply by 3/1. For more information, call your assessor at 716/492-0961

Value Tax Purpose Full Value Estimate Value Exemption Exemption Tax Purpose Full Value Estimate

PROPERTY TAXE Taxing Purpose	<u>S</u>	Total Tax Levy	% Change From <u>Prior Year</u>	Taxable Assessed Value or Units	Rates per \$1000 or per Unit	Tax Amount
County Tax - 2014		974,852	6.0	77,800.00	8.311893	646.67
Medicaid		572,071	-1.1	77,800.00	4.877657	379.48
Town Tax - 2014		470,669	0.5	77,800.00	4.008312	311.85
Arcade Fire	TOTAL	51,819	8.6	77,800.00	.610259	47.48
Light	TOTAL	2,500	0.0	77,800.00	.245637	19.11
If 65 or over, and this	s is your prima	ry residence, you may be				

Property description(s): 38 06 03

PENALTY SCH	IEDULE <u>Penait</u>	<u>y/Interest</u>	<u>Amount</u>	Total Due
Due By: 01/31/2	2014	0.00	1,404.59	1,404.59
02/28/2	2014	14.05	1,404.59	1,418.64
03/31/2	2014	28.09	1,404.59	1,432.68

TOTAL TAXES DUE

\$1,404.59

Apply For Third Party Notification By: 12/15/2014

CHECK BOX [] AND RETURN ENTIRE BILL FOR RECEIPT

Bill No. 000967 2014 TOWN & COUNTY TAXES 044200 RECEIVER'S STUB 14.005-2-7 Town of: Freedom Pay By: 01/31/2014 **Bank Code** 0.00 1,404.59 1,404.59 School: Yorkshire/pioneer 02/28/2014 14.05 1,404.59 1,418.64 Property Address: 11431 Rte 98 TOTAL TAXES DUE 03/31/2014 28.09 1,404.59 1,432.68 \$1,404.59

Polek Thomas Polek Margaret 11431 Rte 98 Freedom, NY 14065



* For Fiscal Year 01/01/2014 to 12/31/2014

* Warrant Date 12/11/2013

Bill No. Sequence No.

000968 858

Page No.

1 of 1

MAKE CHECKS PAYABLE TO:

Freedom Tax Collector 1188 Eagle Street POB 89 Sandusky, NY 14133

716-492-0961 ext 1

TO PAY IN PERSON

1188 Eagle St Mon 9:00AM-1PM Wed 1-4PM (Jan only)

Thurs 1-4PM (Jan only) & 6-9PM

Fri 9:00AM-1PM Sat 9:00AM - Noon

Poliniak Michael Poliniak Monica 342 W Hazeltine Ave Kenmore, NY 14217

SWIS S/B/L ADDRESS & LEGAL DESCRIPTION & CK DIGIT

6.003-4-33 044200

Address: 11713 Sunrise Ln

Town of: Freedom

School: Yorkshire/pioneer

NYS Tax & Finance School District Code:

37,100

100.00

37,100

260 - Seasonal res Roll Sect. 1 186.00 X 401.80

Parcel Dimensions:

Account No.

Bank Code

CNTY 19,991,024 **Estimated State Aid:**

TOWN 101,000

PROPERTY TAXPAYER'S BILL OF RIGHTS

The Total Assessed Value of this property is:

The Uniform Percentage of Value used to establish assessments in your municipality was: The assessor estimates the Full Market Value of this property as of July 1, 2012 was:

If you feel your assessment is too high, you have the right to seek a reduction in the future. For further information, please talk to your assessor or go to www.cattco.org/real_property. Please note that the period for filing complaints

on the above assessment has passed.

For more information, call your assessor at 716/492-0961

Value Tax Purpose Full Value Estimate Value Exemption Exemption Tax Purpose Full Value Estimate

PROPERTY TAXI Taxing Purpose	<u>ES</u>	Total Tax Levy	% Change From <u>Prior Year</u>	Taxable Assessed Value or Units	Rates per \$1000 or per Unit	Tax Amount
County Tax - 2014		974,852	6.0	37,100.00	8.311893	308.37
Medicaid		572,071	-1.1	37,100.00	4.877657	180.96
Town Tax - 2014		470,669	0.5	37,100.00	4.008312	148.71
Arcade Fire	TOTAL	51,819	8.6	37,100.00	.610259	22.64
If 65 or over, and this is your primary residence, you may be						
eligible for a Sr. Cit	izen exemption.	You must apply by 3/1.				

Property description(s): 31 06 03 Roger Abell Sd Lot 32

Penalty/Interest	Amount	<u> 1 otai Due</u>
0.00	660.68	660.68
6.61	660.68	667.29
13.21	660.68	673.89
	6.61	0.00 660.68 6.61 660.68

TOTAL TAXES DUE

\$660.68

Apply For Third Party Notification By: 12/15/2014

CHECK BOX [] AND RETURN ENTIRE BILL FOR RECEIPT

Bill No. 2014 TOWN & COUNTY TAXES 000968 RECEIVER'S STUB 044200 6.003-4-33 Town of: Freedom Pay By: 01/31/2014 **Bank Code** 0.00 660.68 660.68 School: Yorkshire/pioneer 02/28/2014 6.61 660.68 667.29 Property Address: TOTAL TAXES DUE 11713 Sunrise Ln 03/31/2014 660.68 673.89 13.21 \$660.68

Poliniak Michael Poliniak Monica 342 W Hazeltine Ave Kenmore, NY 14217



* For Fiscal Year 01/01/2014 to 12/31/2014

* Warrant Date 12/11/2013

Bill No. Sequence No.

000969

Page No.

859 1 of 1

MAKE CHECKS PAYABLE TO:

Freedom Tax Collector 1188 Eagle Street POB 89 Sandusky, NY 14133

716-492-0961 ext 1

TO PAY IN PERSON

1188 Eagle St Mon 9:00AM-1PM Wed 1-4PM (Jan only)

Thurs 1-4PM (Jan only) & 6-9PM

Fri 9:00AM-1PM Sat 9:00AM - Noon

Poliniak Michael Poliniak Monica 342 W Hazeltine Ave Kenmore, NY 14217

SWIS S/B/L ADDRESS & LEGAL DESCRIPTION & CK DIGIT

6.003-4-34 044200

Address: 31 Baker St (Off Bray)

Town of: Freedom

School: Yorkshire/pioneer

NYS Tax & Finance School District Code:

314 - Rural vac<10 Roll Sect. 1

Parcel Acreage: 1.94

Account No.

Bank Code

CNTY 19,991,024 **Estimated State Aid:**

7,600

7,600

100.00

TOWN 101,000

PROPERTY TAXPAYER'S BILL OF RIGHTS

The Total Assessed Value of this property is:

The Uniform Percentage of Value used to establish assessments in your municipality was: The assessor estimates the Full Market Value of this property as of July 1, 2012 was:

If you feel your assessment is too high, you have the right to seek a reduction in the future. For further information, please talk to your assessor or go to www.cattco.org/real_property. Please note that the period for filing complaints on the above assessment has passed.

Value Tax Purpose Full Value Estimate Value Exemption Exemption Tax Purpose Full Value Estimate

PROPERTY TAX Taxing Purpose	<u>ŒS</u>	Total Tax Levy	% Change From <u>Prior Year</u>	Taxable Assessed Value or Units	Rates per \$1000 or per Unit	Tax Amount
County Tax - 2014		974,852	6.0	7,600.00	8.311893	63.17
Medicaid		572,071	-1.1	7,600.00	4.877657	37.07
Town Tax - 2014		470,669	0.5	7,600.00	4.008312	30.46
Arcade Fire	TOTAL	51,819	8.6	7,600.00	.610259	4.64
If 65 or over, and this is your primary residence, you may be						
eligible for a Sr. Ci	itizen exemption.	You must apply by 3/1.				
For more informati	on, call your ass	essor at 716/492-0961				

Property description(s): 31 06 03 Roger Abell Sd Lot 31

PENALTY SCHEDULE	Penaity/Interest	<u>Amount</u>	Total Due
Due By: 01/31/2014	0.00	135.34	135.34
02/28/2014	1.35	135.34	136.69
03/31/2014	2.71	135.34	138.05

TOTAL TAXES DUE

\$135.34

Apply For Third Party Notification By: 12/15/2014

CHECK BOX [] AND RETURN ENTIRE BILL FOR RECEIPT

Bill No. 2014 TOWN & COUNTY TAXES 000969 044200 RECEIVER'S STUB 6.003-4-34 Town of: Freedom Pay By: 01/31/2014 **Bank Code** 0.00 135.34 135.34 School: Yorkshire/pioneer 02/28/2014 1.35 135.34 136.69 Property Address: 31 Baker St (Off Bray) TOTAL TAXES DUE 03/31/2014 2.71 135.34 138.05 \$135.34

Poliniak Michael Poliniak Monica 342 W Hazeltine Ave Kenmore, NY 14217



* For Fiscal Year 01/01/2014 to 12/31/2014

* Warrant Date 12/11/2013

Bill No. Sequence No.

000970

Page No.

860 1 of 1

MAKE CHECKS PAYABLE TO:

Freedom Tax Collector 1188 Eagle Street POB 89

716-492-0961 ext 1

Sandusky, NY 14133

TO PAY IN PERSON

1188 Eagle St Mon 9:00AM-1PM

Wed 1-4PM (Jan only)

Thurs 1-4PM (Jan only) & 6-9PM

Fri 9:00AM-1PM Sat 9:00AM - Noon

POLINIAK MICHAEL E POLINIAK CATHERINE E 1023 Bray Road Arcade, NY 14009

SWIS S/B/L ADDRESS & LEGAL DESCRIPTION & CK DIGIT

6.003-4-1 044200 Address: 1023 Bray Rd Town of: Freedom

School: Yorkshire/pioneer

NYS Tax & Finance School District Code:

210 - 1 Family Res Roll Sect. 1 Parcel Acreage: 1.88

132,100

100.00

132,100

Account No.

Bank Code

CNTY 19,991,024 **Estimated State Aid:**

TOWN 101,000

PROPERTY TAXPAYER'S BILL OF RIGHTS

The Total Assessed Value of this property is:

The Uniform Percentage of Value used to establish assessments in your municipality was:

The assessor estimates the Full Market Value of this property as of July 1, 2012 was:

If you feel your assessment is too high, you have the right to seek a reduction in the future. For further information, please talk to your assessor or go to www.cattco.org/real_property. Please note that the period for filing complaints on the above assessment has passed.

Value Tax Purpose Full Value Estimate Value Exemption Exemption Tax Purpose Full Value Estimate

PROPERTY TAX Taxing Purpose	<u>ES</u>	Total Tax Levy	% Change From Prior Year	Taxable Assessed Value or Units	Rates per \$1000 or per Unit	Tax Amount
1 axing r ui pose		Total Tax Levy	riidi ieai		or per Cint	1 ax Amount
County Tax - 2014		974,852	6.0	132,100.00	8.311893	1,098.00
Medicaid		572,071	-1.1	132,100.00	4.877657	644.34
Town Tax - 2014		470,669	0.5	132,100.00	4.008312	529.50
Arcade Fire	TOTAL	51,819	8.6	132,100.00	.610259	80.62
If 65 or over, and this is your primary residence, you may be						
eligible for a Sr. Citizen exemption. You must apply by 3/1.						
For more informati	on, call your ass	essor at 716/492-0961				

Roger Abell Sub Div Property description(s): 32 06 03

PENALTY SCHEDULE	Penalty/Interest	<u>Amount</u>	Total Due
Due By: 01/31/2014	0.00	2,352.46	2,352.46
02/28/2014	23.52	2,352.46	2,375.98
03/31/2014	47.05	2,352.46	2,399.51

TOTAL TAXES DUE

\$2,352.46

Apply For Third Party Notification By: 12/15/2014

CHECK BOX [] AND RETURN ENTIRE BILL FOR RECEIPT

Bill No. 000970 2014 TOWN & COUNTY TAXES RECEIVER'S STUB 044200 6.003-4-1 Freedom Town of: Pay By: 01/31/2014 **Bank Code** 0.00 2,352,46 2,352,46 School: Yorkshire/pioneer 02/28/2014 23.52 2,352.46 2,375.98 Property Address: TOTAL TAXES DUE 1023 Bray Rd 03/31/2014 47.05 2,352.46 2,399.51 \$2,352.46

POLINIAK MICHAEL E POLINIAK CATHERINE E 1023 Bray Road Arcade, NY 14009



* For Fiscal Year 01/01/2014 to 12/31/2014

* Warrant Date 12/11/2013

Bill No. Sequence No.

1.53

000971

Page No.

861 1 of 1

MAKE CHECKS PAYABLE TO:

Freedom Tax Collector

Sandusky, NY 14133

716-492-0961 ext 1

1188 Eagle Street POB 89

TO PAY IN PERSON 1188 Eagle St Mon 9:00AM-1PM

Thurs 1-4PM (Jan only) & 6-9PM

Wed 1-4PM (Jan only)

Fri 9:00AM-1PM

Sat 9:00AM - Noon

6.003-4-20.2 044200

Address: 1065 Sunset/Beaver Ln

Town of: Freedom

Yorkshire/pioneer School:

NYS Tax & Finance School District Code:

31.800

100.00

31.800

270 - Mfg housing Roll Sect. 1 Parcel Acreage:

SWIS S/B/L ADDRESS & LEGAL DESCRIPTION & CK DIGIT

Account No.

Bank Code

CNTY 19,991,024 **Estimated State Aid:**

TOWN 101,000

PROPERTY TAXPAYER'S BILL OF RIGHTS

Pollev Ernest B

7270 Shawnee Rd

North Tonawanda, NY 14120

The Total Assessed Value of this property is:

The Uniform Percentage of Value used to establish assessments in your municipality was: The assessor estimates the Full Market Value of this property as of July 1, 2012 was:

If you feel your assessment is too high, you have the right to seek a reduction in the future. For further information,

please talk to your assessor or go to www.cattco.org/real_property. Please note that the period for filing complaints on the above assessment has passed.

Value Tax Purpose Full Value Estimate Value Exemption Exemption Tax Purpose Full Value Estimate

PROPERTY TAXE Taxing Purpose	<u>ES</u>	Total Tax Levy	% Change From Prior Year	Taxable Assessed Value or Units	Rates per \$1000 or per Unit	Tax Amount
					<u> </u>	
County Tax - 2014		974,852	6.0	31,800.00	8.311893	264.32
Medicaid		572,071	-1.1	31,800.00	4.877657	155.11
Town Tax - 2014		470,669	0.5	31,800.00	4.008312	127.46
Arcade Fire	TOTAL	51,819	8.6	31,800.00	.610259	19.41
If 65 or over, and this is your primary residence, you may be						
eligible for a Sr. Citizen exemption. You must apply by 3/1.						
For more information	n, call your ass	essor at 716/492-0961				

Roger Abell Sub Div Property description(s): 32 06 03

566.30
571.96
577.63

TOTAL TAXES DUE

11.33

\$566.30

000971

\$566.30

Apply For Third Party Notification By: 12/15/2014

577.63

CHECK BOX [] AND RETURN ENTIRE BILL FOR RECEIPT

Bill No. 2014 TOWN & COUNTY TAXES 044200 6.003-4-20.2 RECEIVER'S STUB Town of: Freedom Pay By: 01/31/2014 **Bank Code** 0.00 566.30 566.30 School: Yorkshire/pioneer 02/28/2014 5.66 566.30 571.96 Property Address: 1065 Sunset/Beaver Ln TOTAL TAXES DUE

03/31/2014

Polley Ernest B 7270 Shawnee Rd North Tonawanda, NY 14120



566.30

* For Fiscal Year 01/01/2014 to 12/31/2014

* Warrant Date 12/11/2013

Bill No. Sequence No.

14.55

000972

Page No.

MAKE CHECKS PAYABLE TO:

Freedom Tax Collector 1188 Eagle Street POB 89 Sandusky, NY 14133

716-492-0961 ext 1

TO PAY IN PERSON

1188 Eagle St Mon 9:00AM-1PM

Wed 1-4PM (Jan only)

Thurs 1-4PM (Jan only) & 6-9PM

Fri 9:00AM-1PM Sat 9:00AM - Noon

Polmanteer David C 121 E Lemon St Lady Lake, FL 32159

SWIS S/B/L ADDRESS & LEGAL DESCRIPTION & CK DIGIT

14.002-2-7.3 044200 Address: 36 Freedom Rd

Town of: Freedom

Yorkshire/pioneer School:

NYS Tax & Finance School District Code:

210 - 1 Family Res Roll Sect. 1

Parcel Acreage:

Account No.

Bank Code

Estimated State Aid:

CNTY 19,991,024

TOWN 101,000 101,700

The Total Assessed Value of this property is: The Uniform Percentage of Value used to establish assessments in your municipality was: 100.00 The assessor estimates the Full Market Value of this property as of July 1, 2012 was: 101,700

If you feel your assessment is too high, you have the right to seek a reduction in the future. For further information, please talk to your assessor or go to www.cattco.org/real_property. Please note that the period for filing complaints

on the above assessment has passed.

For more information, call your assessor at 716/492-0961

PROPERTY TAXPAYER'S BILL OF RIGHTS

Value Tax Purpose Full Value Estimate Value Exemption Exemption Tax Purpose Full Value Estimate

PROPERTY TAXE Taxing Purpose	<u>S</u>	<u>Total Tax Levy</u>	% Change From <u>Prior Year</u>	Taxable Assessed Value or Units	Rates per \$1000 or per Unit	Tax Amount
County Tax - 2014		974,852	6.0	101,700.00	8.311893	845.32
Medicaid		572,071	-1.1	101,700.00	4.877657	496.06
Town Tax - 2014		470,669	0.5	101,700.00	4.008312	407.65
Arcade Fire	TOTAL	51,819	8.6	101,700.00	.610259	62.06
If 65 or over, and this is your primary residence, you may be						
eligible for a Sr. Citiz	zen exemption.	You must apply by 3/1.				

Property description(s): 05 06 03

PENALTY SCHEDULE	Penalty/Interest	Amount	Total Due	
Due By: 01/31/2014	0.00	1,811.09	1,811.09	
02/28/2014	18.11	1,811.09	1,829.20	
03/31/2014	36.22	1,811.09	1,847.31	

TOTAL TAXES DUE

\$1,811.09

Apply For Third Party Notification By: 12/15/2014

CHECK BOX [] AND RETURN ENTIRE BILL FOR RECEIPT

Bill No. 000972 2014 TOWN & COUNTY TAXES 044200 14.002-2-7.3 RECEIVER'S STUB Town of: Freedom Pay By: 01/31/2014 **Bank Code** 0.00 1.811.09 1.811.09 School: Yorkshire/pioneer 02/28/2014 18.11 1,811.09 1,829.20 Property Address: 36 Freedom Rd TOTAL TAXES DUE 03/31/2014 1,847.31 36.22 1.811.09 \$1,811.09

Polmanteer David C 121 E Lemon St Lady Lake, FL 32159



* For Fiscal Year 01/01/2014 to 12/31/2014

* Warrant Date 12/11/2013

Bill No. Sequence No.

000973 863 1 of 1

Page No.

MAKE CHECKS PAYABLE TO:

Freedom Tax Collector 1188 Eagle Street POB 89 Sandusky, NY 14133

716-492-0961 ext 1

TO PAY IN PERSON

1188 Eagle St Mon 9:00AM-1PM Wed 1-4PM (Jan only)

Thurs 1-4PM (Jan only) & 6-9PM

Fri 9:00AM-1PM Sat 9:00AM - Noon

Poorman Jerry K Poorman Rosita M 10410 Osmun Rd

Farmersville Station.NY 14060

SWIS S/B/L ADDRESS & LEGAL DESCRIPTION & CK DIGIT

23.002-1-3.2 044200 Address: 10410 Osmun Rd

Town of: Freedom

School: Yorkshire/pioneer

NYS Tax & Finance School District Code:

210 - 1 Family Res Roll Sect. 1

7.10

Parcel Acreage: Account No.

Bank Code

Estimated State Aid:

CNTY 19,991,024

TOWN 101,000

PROPERTY TAXPAYER'S BILL OF RIGHTS The Total Assessed Value of this property is:

75,000 The Uniform Percentage of Value used to establish assessments in your municipality was: 100.00 The assessor estimates the Full Market Value of this property as of July 1, 2012 was: 75,000

If you feel your assessment is too high, you have the right to seek a reduction in the future. For further information, please talk to your assessor or go to www.cattco.org/real property. Please note that the period for filing complaints

on the above assessment has passed.

Exemption	Value Tax Purpose	Full Value Estimate	Exemption	Value	Tax Purpose	Full Value Estimate
-----------	-------------------	---------------------	-----------	-------	-------------	---------------------

PROPERTY TAXES <u>Taxing Purpose</u>	Total Tax Levy	% Change From <u>Prior Year</u>	Taxable Assessed Value or Units	Rates per \$1000 or per Unit	Tax Amount
County Tax - 2014	974,852	6.0	75,000.00	8.311893	623.39
Medicaid	572,071	-1.1	75,000.00	4.877657	365.82
Town Tax - 2014	470,669	0.5	75,000.00	4.008312	300.62
Famersville Fire TOTAL	20,463	15.3	75,000.00	1.016363	76.23
If 65 or over, and this is your primar	y residence, you may be				

eligible for a Sr. Citizen exemption. You must apply by 3/1. For more information, call your assessor at 716/492-0961 Taxes from one or more prior levies remain due and owing as of 12/10/12. For payment information contact the County Treasurers

Office at 716/701-3296 or 716/938-2290.

CONTINUED FAILURE TO PAY ALL OF THE TAXES LEVIED AGAINST THE

PROPERTY WILL RESULT IN THE LOSS OF YOUR PROPERTY.

Property description(s): 10 06 03

PENALTY SCHEDULE	Penaity/Interest	<u>Amount</u>	Total Due	T
Due By: 01/31/2014	0.00	1,366.06	1,366.06	T
02/28/2014	13.66	1,366.06	1,379.72	
03/31/2014	27.32	1,366.06	1,393.38	

OTAL TAXES DUE

\$1,366.06

000973

Apply For Third Party Notification By: 12/15/2014

CHECK BOX [] AND RETURN ENTIRE BILL FOR RECEIPT

2014 TOWN & COUNTY TAXES RECEIVER'S STUB

Pay By: 01/31/2014 0.00 1.366.06 1,366.06 02/28/2014 13.66 1,366.06 1,379.72 03/31/2014 27.32 1,366.06 1,393.38

TOTAL TAXES DUE \$1,366.06

044200 23.002-1-3.2

** Prior Taxes Due **

Bill No.

Bank Code

Poorman Jerry K Poorman Rosita M 10410 Osmun Rd Farmersville Station, NY 14060

Freedom

Yorkshire/pioneer

10410 Osmun Rd

Town of:

School:



* For Fiscal Year 01/01/2014 to 12/31/2014

* Warrant Date 12/11/2013

Bill No. Sequence No.

Page No.

MAKE CHECKS PAYABLE TO:

Freedom Tax Collector 1188 Eagle Street POB 89 Sandusky, NY 14133

716-492-0961 ext 1

TO PAY IN PERSON

1188 Eagle St Mon 9:00AM-1PM

Wed 1-4PM (Jan only)

Thurs 1-4PM (Jan only) & 6-9PM

Fri 9:00AM-1PM Sat 9:00AM - Noon

Gilbert Doris D 892 Hughes Rd Arcade, NY 14009

SWIS S/B/L ADDRESS & LEGAL DESCRIPTION & CK DIGIT

044200 6.003-5-8

Address: 892 Hughes Rd Town of: Freedom

School: Yorkshire/pioneer

NYS Tax & Finance School District Code:

103,100

100.00

103,100

240 - Rural res Roll Sect. 1

Parcel Acreage:

Estimated State Aid:

Account No. 0232

Bank Code

CNTY 19,991,024

10.63

TOWN 101,000

PROPERTY TAXPAYER'S BILL OF RIGHTS

The Total Assessed Value of this property is:

The Uniform Percentage of Value used to establish assessments in your municipality was:

The assessor estimates the Full Market Value of this property as of July 1, 2012 was:

If you feel your assessment is too high, you have the right to seek a reduction in the future. For further information, please talk to your assessor or go to www.cattco.org/real_property. Please note that the period for filing complaints on the above assessment has passed.

For more information, call your assessor at 716/492-0961

Exemption	<u>Value Tax Purpose Full Value Estimate</u>	Exemption	<u>Value</u> <u>Tax Purpose</u>	Full Value Estimate
Wvet C/t	12,000 COUNTY/TOWN 12,000	Aged C/t	45,550 COUNTY	45,550
Aged C/t	45,550 TOWN 45,550			

PROPERTY TAX Taxing Purpose	<u>ES</u>	<u>Total Tax Levy</u>	% Change From <u>Prior Year</u>	Taxable Assessed Value or Units	Rates per \$1000 or per Unit	Tax Amount
County Tax - 2014		974,852	6.0	45,550.00	8.311893	378.61
Medicaid		572,071	-1.1	45,550.00	4.877657	222.18
Town Tax - 2014		470,669	0.5	45,550.00	4.008312	182.58
Arcade Fire	TOTAL	51,819	8.6	103,100.00	.610259	62.92
If 65 or over, and this is your primary residence, you may be						
eligible for a Sr. Citizen exemption. You must apply by 3/1.						

Property description(s): 31 06 03

PENALTY SCHEDULE	Penalty/Interest	<u>Amount</u>	Total Due
Due By: 01/31/2014	0.00	846.29	846.29
02/28/2014	8.46	846.29	854.75
03/31/2014	16.93	846.29	863.22
02/28/2014	8.46	846.29	854.7

TOTAL TAXES DUE

\$846.29

Apply For Third Party Notification By: 12/15/2014

CHECK BOX [] AND RETURN ENTIRE BILL FOR RECEIPT

Bill No. 000974 2014 TOWN & COUNTY TAXES RECEIVER'S STUB 044200 6.003-5-8 Town of: Freedom Pay By: 01/31/2014 **Bank Code** 0.00 846.29 846.29 School: Yorkshire/pioneer 02/28/2014 8.46 846.29 854.75 Property Address: 892 Hughes Rd TOTAL TAXES DUE 03/31/2014 846.29 863.22 16.93 \$846.29

Gilbert Doris D 892 Hughes Rd Arcade, NY 14009



* For Fiscal Year 01/01/2014 to 12/31/2014

* Warrant Date 12/11/2013

Bill No. Sequence No.

7.24

Page No.

000975

866 1 of 1

MAKE CHECKS PAYABLE TO:

Freedom Tax Collector 1188 Eagle Street POB 89 Sandusky, NY 14133

716-492-0961 ext 1

TO PAY IN PERSON

1188 Eagle St Mon 9:00AM-1PM

Wed 1-4PM (Jan only)

Thurs 1-4PM (Jan only) & 6-9PM

Fri 9:00AM-1PM Sat 9:00AM - Noon

Powell Carolyn 11857 Bixby Hill Rd Arcade, NY 14009

SWIS S/B/L ADDRESS & LEGAL DESCRIPTION & CK DIGIT

5.004-1-4 044200

Address: 11857 Bixby Hill Rd

Town of: Freedom

School: Yorkshire/pioneer

NYS Tax & Finance School District Code:

87.500

100.00

87.500

210 - 1 Family Res Roll Sect. 1

Parcel Acreage: Account No.

Estimated State Aid:

Bank Code

CNTY 19,991,024

TOWN 101,000

PROPERTY TAXPAYER'S BILL OF RIGHTS

The Total Assessed Value of this property is:

The Uniform Percentage of Value used to establish assessments in your municipality was:

The assessor estimates the Full Market Value of this property as of July 1, 2012 was:

If you feel your assessment is too high, you have the right to seek a reduction in the future. For further information, please talk to your assessor or go to www.cattco.org/real_property. Please note that the period for filing complaints on the above assessment has passed.

Value Tax Purpose Full Value Estimate Value Exemption Exemption Tax Purpose Full Value Estimate 20,000 COUNTY/TOWN Cvet C/t 20,000

PROPERTY TAX Taxing Purpose	<u>ES</u>	Total Tax Levy	% Change From Prior Year	Taxable Assessed Value or Units	Rates per \$1000 or per Unit	Tax Amount
					<u></u>	
County Tax - 2014		974,852	6.0	67,500.00	8.311893	561.05
Medicaid		572,071	-1.1	67,500.00	4.877657	329.24
Town Tax - 2014		470,669	0.5	67,500.00	4.008312	270.56
Arcade Fire	TOTAL	51,819	8.6	87,500.00	.610259	53.40
If 65 or over, and this is your primary residence, you may be						
eligible for a Sr. Citizen exemption. You must apply by 3/1.						
For more information, call your assessor at 716/492-0961						

Property description(s): 32 06 04

Penaity/Interest	<u>Amount</u>	<u> 1 otai Due</u>
0.00	1,214.25	1,214.25
12.14	1,214.25	1,226.39
24.29	1,214.25	1,238.54
	0.00 12.14	0.00 1,214.25 12.14 1,214.25

TOTAL TAXES DUE

\$1,214.25

Apply For Third Party Notification By: 12/15/2014

CHECK BOX [] AND RETURN ENTIRE BILL FOR RECEIPT

Bill No. 000975 2014 TOWN & COUNTY TAXES RECEIVER'S STUB 044200 5.004-1-4 Freedom Town of: Pay By: 01/31/2014 **Bank Code** 0.00 1.214.25 1.214.25 School: Yorkshire/pioneer 02/28/2014 12.14 1,214.25 1,226.39 Property Address: 11857 Bixby Hill Rd TOTAL TAXES DUE 03/31/2014 24.29 1,214.25 1,238.54 \$1,214.25

Powell Carolyn 11857 Bixby Hill Rd Arcade, NY 14009



* For Fiscal Year 01/01/2014 to 12/31/2014

* Warrant Date 12/11/2013

Bill No. Sequence No.

000976 867

Page No. 1 of 1

MAKE CHECKS PAYABLE TO:

Freedom Tax Collector 1188 Eagle Street POB 89 Sandusky, NY 14133

716-492-0961 ext 1

TO PAY IN PERSON

1188 Eagle St Mon 9:00AM-1PM Wed 1-4PM (Jan only)

Thurs 1-4PM (Jan only) & 6-9PM

Fri 9:00AM-1PM Sat 9:00AM - Noon

Powell Charles Powell Kevin **DBA Powell Farms** 11747 Bixby Hill Rd Arcade, NY 14009

SWIS S/B/L ADDRESS & LEGAL DESCRIPTION & CK DIGIT

5.004-1-34.2 044200

Address: 11769 Bixby Hill Rd

Town of: Freedom

School: Yorkshire/pioneer

NYS Tax & Finance School District Code:

80,200

100.00

80,200

312 - Vac w/imprv Roll Sect. 1 9.55

Parcel Acreage: Account No. 1084

Bank Code

CNTY 19,991,024 **Estimated State Aid:**

TOWN 101,000

PROPERTY TAXPAYER'S BILL OF RIGHTS

The Total Assessed Value of this property is:

The Uniform Percentage of Value used to establish assessments in your municipality was: The assessor estimates the Full Market Value of this property as of July 1, 2012 was:

If you feel your assessment is too high, you have the right to seek a reduction in the future. For further information, please talk to your assessor or go to www.cattco.org/real_property. Please note that the period for filing complaints

on the above assessment has passed.

Exemption	Value	Tax Purpose	Full Value Estimate	Exemption	Value	Tax Purpose	Full Value Estimate
Exchiption	v aruc	Tux Turpose	I dii value Estillate	Excliption	v aruc	Tax Turpose	Tull value Estillate

PROPERTY TAX Taxing Purpose	<u>ES</u>	Total Tax Levy	% Change From <u>Prior Year</u>	Taxable Assessed Value or Units	Rates per \$1000 or per Unit	Tax Amount
County Tax - 2014		974,852	6.0	80,200.00	8.311893	666.61
Medicaid		572,071	-1.1	80,200.00	4.877657	391.19
Town Tax - 2014		470,669	0.5	80,200.00	4.008312	321.47
Arcade Fire	TOTAL	51,819	8.6	80,200.00	.610259	48.94
If 65 or over, and this is your primary residence, you may be						
eligible for a Sr. Citizen exemption. You must apply by 3/1.						
For more information, call your assessor at 716/492-0961						

Property description(s): 31 06 04

PENALTY SCHEDULE	renaity/interest	Amount	<u> 1 otai Due</u>
Due By: 01/31/2014	0.00	1,428.21	1,428.21
02/28/2014	14.28	1,428.21	1,442.49
03/31/2014	28.56	1,428.21	1,456.77

TOTAL TAXES DUE

\$1,428.21

Apply For Third Party Notification By: 12/15/2014

CHECK BOX [] AND RETURN ENTIRE BILL FOR RECEIPT

Bill No. 000976 2014 TOWN & COUNTY TAXES 044200 5.004-1-34.2 RECEIVER'S STUB Freedom Town of: Pay By: 01/31/2014 **Bank Code** 0.00 1,428,21 1,428,21 School: Yorkshire/pioneer 02/28/2014 14.28 1,428.21 1,442.49 Property Address: 11769 Bixby Hill Rd TOTAL TAXES DUE 03/31/2014 28.56 1,428.21 1,456.77 \$1,428.21

Powell Charles Powell Kevin **DBA Powell Farms** 11747 Bixby Hill Rd Arcade, NY 14009



* For Fiscal Year 01/01/2014 to 12/31/2014

* Warrant Date 12/11/2013

Bill No. Sequence No.

000977

Page No.

868 1 of 1

MAKE CHECKS PAYABLE TO:

Freedom Tax Collector 1188 Eagle Street POB 89 Sandusky, NY 14133

716-492-0961 ext 1

TO PAY IN PERSON

1188 Eagle St Mon 9:00AM-1PM

Wed 1-4PM (Jan only)

Thurs 1-4PM (Jan only) & 6-9PM

Fri 9:00AM-1PM Sat 9:00AM - Noon

Powell Kevin 11747 Bixby Hill Rd Arcade, NY 14009

SWIS S/B/L ADDRESS & LEGAL DESCRIPTION & CK DIGIT

044200 5.004-1-29 Address: Bixby Hill Rd Town of: Freedom

School: Yorkshire/pioneer

NYS Tax & Finance School District Code:

322 - Rural vac>10 Roll Sect. 1

93.13

Parcel Acreage: Account No.

Bank Code

CNTY 19,991,024 **Estimated State Aid:**

105.800

100.00

105,800

TOWN 101,000

PROPERTY TAXPAYER'S BILL OF RIGHTS

The Total Assessed Value of this property is:

The Uniform Percentage of Value used to establish assessments in your municipality was: The assessor estimates the Full Market Value of this property as of July 1, 2012 was:

If you feel your assessment is too high, you have the right to seek a reduction in the future. For further information, please talk to your assessor or go to www.cattco.org/real_property. Please note that the period for filing complaints on the above assessment has passed.

Value Tax Purpose Full Value Estimate Value Exemption Exemption Tax Purpose Full Value Estimate

PROPERTY TAXI	E <u>S</u>		% Change From	Taxable Assessed Value or Units	Rates per \$1000	
Taxing Purpose		Total Tax Levy	<u>Prior Year</u>		<u>or per Unit</u>	Tax Amount
County Tax - 2014		974,852	6.0	105,800.00	8.311893	879.40
Medicaid		572,071	-1.1	105,800.00	4.877657	516.06
Town Tax - 2014		470,669	0.5	105,800.00	4.008312	424.08
Delevan Fire	TOTAL	9,000	0.0	105,800.00	.386094	40.85
If 65 or over, and this is your primary residence, you may be						
eligible for a Sr. Citizen exemption. You must apply by 3/1.						
For more information, call your assessor at 716/492-0961						

Property description(s): 23 06 04

PENALTY SCHEDULE	Penalty/Interest	<u>Amount</u>	Total Due	
Due By: 01/31/2014	0.00	1,860.39	1,860.39	
02/28/2014	18.60	1,860.39	1,878.99	
03/31/2014	37.21	1.860.39	1.897.60	

TOTAL TAXES DUE

\$1,860.39

Apply For Third Party Notification By: 12/15/2014

CHECK BOX [] AND RETURN ENTIRE BILL FOR RECEIPT

Bill No. 000977 2014 TOWN & COUNTY TAXES 044200 RECEIVER'S STUB 5.004-1-29 Freedom Town of: Pay By: 01/31/2014 **Bank Code** 0.00 1.860.39 1.860.39 School: Yorkshire/pioneer 02/28/2014 18.60 1,860.39 1,878.99 Property Address: Bixby Hill Rd TOTAL TAXES DUE 03/31/2014 37.21 1,860.39 1,897.60 \$1,860.39

Powell Kevin 11747 Bixby Hill Rd Arcade, NY 14009



* For Fiscal Year 01/01/2014 to 12/31/2014

* Warrant Date 12/11/2013

Bill No. Sequence No.

000978

869

Page No. 1 of 1

MAKE CHECKS PAYABLE TO:

Freedom Tax Collector 1188 Eagle Street POB 89 Sandusky, NY 14133

716-492-0961 ext 1

TO PAY IN PERSON

1188 Eagle St Mon 9:00AM-1PM Wed 1-4PM (Jan only)

Thurs 1-4PM (Jan only) & 6-9PM

Fri 9:00AM-1PM Sat 9:00AM - Noon

Powell Kevin Powell Charles K 11747 Bixby Hill Rd Arcade, NY 14009

SWIS S/B/L ADDRESS & LEGAL DESCRIPTION & CK DIGIT

5.004-1-34.1 044200

Address: 11747 Bixby Hill Rd

Town of: Freedom

School: Yorkshire/pioneer

NYS Tax & Finance School District Code:

341.500

100.00

341.500

112 - Dairy farm Roll Sect. 1

Parcel Acreage: 194.80

Account No.

Bank Code

Estimated State Aid:

CNTY 19,991,024

TOWN 101,000

PROPERTY TAXPAYER'S BILL OF RIGHTS

The Total Assessed Value of this property is:

The Uniform Percentage of Value used to establish assessments in your municipality was:

The assessor estimates the Full Market Value of this property as of July 1, 2012 was:

If you feel your assessment is too high, you have the right to seek a reduction in the future. For further information,

please talk to your assessor or go to www.cattco.org/real_property. Please note that the period for filing complaints on the above assessment has passed.

Value Tax Purpose Full Value Estimate Value Exemption Exemption Tax Purpose Full Value Estimate 12,000 COUNTY/TOWN Wvet C/t 12,000

PROPERTY TAX Taxing Purpose	<u>ES</u>	Total Tax Levy	% Change From Prior Year	Taxable Assessed Value or Units	Rates per \$1000 or per Unit	Toy Amount
Taxing Furpose		10tal Tax Levy	rrior rear		or per Unit	Tax Amount
County Tax - 2014		974,852	6.0	329,500.00	8.311893	2,738.77
Medicaid		572,071	-1.1	329,500.00	4.877657	1,607.19
Town Tax - 2014		470,669	0.5	329,500.00	4.008312	1,320.74
Arcade Fire	TOTAL	51,819	8.6	341,500.00	.610259	208.40
If 65 or over, and this is your primary residence, you may be						
eligible for a Sr. Citizen exemption. You must apply by 3/1.						
For more information, call your assessor at 716/492-0961						

Property description(s): 31 06 04

PENALTY SCHEDULE	renaity/interest	Amount	1 otai Due
Due By: 01/31/2014	0.00	5,875.10	5,875.10
02/28/2014	58.75	5,875.10	5,933.85
03/31/2014	117.50	5,875.10	5,992.60

TOTAL TAXES DUE

58.75

117.50

\$5,875.10

Apply For Third Party Notification By: 12/15/2014

Freedom

Yorkshire/pioneer

11747 Bixby Hill Rd

5.875.10

5,933.85

5,992.60

CHECK BOX [] AND RETURN ENTIRE BILL FOR RECEIPT

2014 TOWN & COUNTY TAXES RECEIVER'S STUB

Pay By: 01/31/2014 0.00

02/28/2014

03/31/2014

5.875.10 5,875.10 5,875.10 Bill No. 044200 5.004-1-34.1

Bank Code

TOTAL TAXES DUE

\$5,875.10

000978

Powell Kevin Powell Charles K 11747 Bixby Hill Rd Arcade, NY 14009

Town of:

School:



* For Fiscal Year 01/01/2014 to 12/31/2014

* Warrant Date 12/11/2013

Bill No. Sequence No.

000979 870

Page No. 1 of 1

MAKE CHECKS PAYABLE TO:

Freedom Tax Collector 1188 Eagle Street POB 89 Sandusky, NY 14133

716-492-0961 ext 1

TO PAY IN PERSON

1188 Eagle St Mon 9:00AM-1PM

Wed 1-4PM (Jan only)

Thurs 1-4PM (Jan only) & 6-9PM

Fri 9:00AM-1PM Sat 9:00AM - Noon

Powell Mark J 11857 Bixby Hill Rd Arcade, NY 14009

SWIS S/B/L ADDRESS & LEGAL DESCRIPTION & CK DIGIT

13.004-1-4.16 044200

Address: Brown School House Rd

Town of: Freedom

Yorkshire/pioneer School:

NYS Tax & Finance School District Code:

14.500

100.00

14,500

314 - Rural vac<10 Roll Sect. 1

Parcel Acreage: 4.85

Account No.

Bank Code

Estimated State Aid:

CNTY 19,991,024

TOWN 101,000

PROPERTY TAXPAYER'S BILL OF RIGHTS

The Total Assessed Value of this property is:

The Uniform Percentage of Value used to establish assessments in your municipality was:

The assessor estimates the Full Market Value of this property as of July 1, 2012 was: If you feel your assessment is too high, you have the right to seek a reduction in the future. For further information, please talk to your assessor or go to www.cattco.org/real_property. Please note that the period for filing complaints

on the above assessment has passed.

For more information, call your assessor at 716/492-0961

Value Tax Purpose Full Value Estimate Value Exemption Exemption Tax Purpose Full Value Estimate

PROPERTY TAXI	E <u>S</u>		% Change From	Taxable Assessed Value or Units	Rates per \$1000	
Taxing Purpose		Total Tax Levy	Prior Year	Tunuse Tablessed Value of Chills	or per Unit	Tax Amount
County Tax - 2014		974,852	6.0	14,500.00	8.311893	120.52
Medicaid		572,071	-1.1	14,500.00	4.877657	70.73
Town Tax - 2014		470,669	0.5	14,500.00	4.008312	58.12
Arcade Fire	TOTAL	51,819	8.6	14,500.00	.610259	8.85
If 65 or over, and the	is is your prima	ry residence, you may be				
eligible for a Sr. Citizen exemption. You must apply by 3/1.						

Property description(s): 12 06 04

Freedom

Yorkshire/pioneer

Brown School House Rd

Ff 1055.00

58.22
60.80
63.38
,

TOTAL TAXES DUE

5.16

\$258.22

Apply For Third Party Notification By: 12/15/2014

CHECK BOX [] AND RETURN ENTIRE BILL FOR RECEIPT

2014 TOWN & COUNTY TAXES RECEIVER'S STUB

03/31/2014

258.22 260.80 263.38

000979 044200 13.004-1-4.16

Bank Code

Bill No.

Pay By: 01/31/2014 0.00 258.22 02/28/2014 2.58 258.22 TOTAL TAXES DUE 258.22

\$258.22

Powell Mark J 11857 Bixby Hill Rd Arcade, NY 14009

Town of:

School:



* For Fiscal Year 01/01/2014 to 12/31/2014

* Warrant Date 12/11/2013

Bill No. Sequence No.

12.20

000980

Page No.

MAKE CHECKS PAYABLE TO:

Freedom Tax Collector 1188 Eagle Street POB 89 Sandusky, NY 14133

716-492-0961 ext 1

TO PAY IN PERSON

1188 Eagle St Mon 9:00AM-1PM

Wed 1-4PM (Jan only)

Thurs 1-4PM (Jan only) & 6-9PM

Fri 9:00AM-1PM Sat 9:00AM - Noon

Previty Auto Inc. 11075 Galen Hill Rd Freedom, NY 14065

SWIS S/B/L ADDRESS & LEGAL DESCRIPTION & CK DIGIT

14.001-3-21.3 044200

Address: 11075 Galen Hill Rd

Town of: Freedom

School: Yorkshire/pioneer

NYS Tax & Finance School District Code:

714 - Lite Ind Man Roll Sect. 1

Parcel Acreage: Account No. 1550

Bank Code

CNTY 19,991,024 **Estimated State Aid:** 300,000

100.00

300,000

TOWN 101,000

PROPERTY TAXPAYER'S BILL OF RIGHTS

The Total Assessed Value of this property is:

For more information, call your assessor at 716/492-0961

The Uniform Percentage of Value used to establish assessments in your municipality was:

The assessor estimates the Full Market Value of this property as of July 1, 2012 was:

If you feel your assessment is too high, you have the right to seek a reduction in the future. For further information, please talk to your assessor or go to www.cattco.org/real_property. Please note that the period for filing complaints

on the above assessment has passed. Value Tax Purpose Full Value Estimate Value Exemption Exemption Tax Purpose Full Value Estimate 112,560 CO/TOWN/SCH Bus C/t/s 112,560

PROPERTY TAXES		% Change From	Taxable Assessed Value or Units	Rates per \$1000			
Taxing Purpose	Total Tax Levy	Prior Year		or per Unit	Tax Amount		
County Tax - 2014	974,852	6.0	187,440.00	8.311893	1,557.98		
Medicaid	572,071	-1.1	187,440.00	4.877657	914.27		
Town Tax - 2014	470,669	0.5	187,440.00	4.008312	751.32		
Famersville Fire TOTAL	20,463	15.3	300,000.00	1.016363	304.91		
If 65 or over, and this is your primary residence, you may be							
eligible for a Sr. Citizen exemption. You must apply by 3/1.							

Property description(s): 29 06 03

PENALTY SCHEDULE	Penaity/Interest	<u>Amount</u>	Total Due
Due By: 01/31/2014	0.00	3,528.48	3,528.48
02/28/2014	35.28	3,528.48	3,563.76
03/31/2014	70.57	3,528.48	3,599.05

TOTAL TAXES DUE

70.57

\$3,528.48

000980

\$3,528.48

Apply For Third Party Notification By: 12/15/2014

3,599.05

CHECK BOX [] AND RETURN ENTIRE BILL FOR RECEIPT

Bill No. 2014 TOWN & COUNTY TAXES 044200 14.001-3-21.3 RECEIVER'S STUB Town of: Freedom Pay By: 01/31/2014 **Bank Code** 0.00 3,528,48 3,528,48 School: Yorkshire/pioneer 02/28/2014 35.28 3,528.48 3,563.76 Property Address: 11075 Galen Hill Rd TOTAL TAXES DUE

03/31/2014

Previty Auto Inc. 11075 Galen Hill Rd Freedom, NY 14065



3,528.48

* For Fiscal Year 01/01/2014 to 12/31/2014

* Warrant Date 12/11/2013

Bill No. Sequence No.

000981 872 1 of 1

Page No.

SWIS S/B/L ADDRESS & LEGAL DESCRIPTION & CK DIGIT

MAKE CHECKS PAYABLE TO:

Freedom Tax Collector 1188 Eagle Street POB 89 Sandusky, NY 14133

716-492-0961 ext 1

TO PAY IN PERSON 1188 Eagle St Mon 9:00AM-1PM

Wed 1-4PM (Jan only)

Thurs 1-4PM (Jan only) & 6-9PM

Fri 9:00AM-1PM Sat 9:00AM - Noon

Previty Auto Wrecking, Inc. 11075 Galen Hill Rd Freedom, NY 14065

14.001-3-10.3 044200

Address: 11122 Fox Rd Town of: Freedom

Yorkshire/pioneer School:

NYS Tax & Finance School District Code: Roll Sect. 1

270 - Mfg housing Parcel Acreage: 2.45

46,800

Account No.

Bank Code

Estimated State Aid:

CNTY 19,991,024

TOWN 101,000

PROPERTY TAXPAYER'S BILL OF RIGHTS

The Total Assessed Value of this property is:

For more information, call your assessor at 716/492-0961

The Uniform Percentage of Value used to establish assessments in your municipality was:

100.00 The assessor estimates the Full Market Value of this property as of July 1, 2012 was: 46,800

If you feel your assessment is too high, you have the right to seek a reduction in the future. For further information, please talk to your assessor or go to www.cattco.org/real_property. Please note that the period for filing complaints on the above assessment has passed.

Value Tax Purpose Full Value Estimate Value Exemption Exemption Tax Purpose Full Value Estimate

PROPERTY TAX Taxing Purpose	<u>ES</u>	Total Tax Levy	% Change From <u>Prior Year</u>	Taxable Assessed Value or Units	Rates per \$1000 or per Unit	Tax Amount
County Tax - 2014		974,852	6.0	46,800.00	8.311893	389.00
Medicaid		572,071	-1.1	46,800.00	4.877657	228.27
Town Tax - 2014		470,669	0.5	46,800.00	4.008312	187.59
Arcade Fire	TOTAL	51,819	8.6	46,800.00	.610259	28.56
If 65 or over, and the	his is your prima	ry residence, you may be				
eligible for a Sr. Citizen exemption. You must apply by 3/1.						

Property description(s): 29 6 3

PENALTY SCHEDULE	Penalty/Interest	Amount	Total Due	TOTAT
Due By: 01/31/2014	0.00	833.42	833.42	TOTAL
02/28/2014	8.33	833.42	841.75	
03/31/2014	16.67	833.42	850.09	

TAXES DUE \$833,42

Apply For Third Party Notification By: 12/15/2014

CHECK BOX [] AND RETURN ENTIRE BILL FOR RECEIPT

Bill No. 000981 2014 TOWN & COUNTY TAXES 044200 14.001-3-10.3 RECEIVER'S STUB Town of: Freedom 833.42 Bank Code Pay By: 01/31/2014 0.00 833.42 School: Yorkshire/pioneer 02/28/2014 8.33 833.42 841.75 Property Address: 11122 Fox Rd TOTAL TAXES DUE 850.09 03/31/2014 833.42 16.67 \$833.42

Previty Auto Wrecking, Inc. 11075 Galen Hill Rd Freedom, NY 14065



* For Fiscal Year 01/01/2014 to 12/31/2014

* Warrant Date 12/11/2013

Bill No. Sequence No.

000983 873 1 of 1

Page No.

MAKE CHECKS PAYABLE TO:

Freedom Tax Collector 1188 Eagle Street POB 89 Sandusky, NY 14133

716-492-0961 ext 1

TO PAY IN PERSON 1188 Eagle St Mon 9:00AM-1PM

Wed 1-4PM (Jan only)

Thurs 1-4PM (Jan only) & 6-9PM

Fri 9:00AM-1PM Sat 9:00AM - Noon

Previty John Sr Coons Kathy

Previty's Auto Wrecking 11075 Galen Hill Rd Freedom, NY 14065

SWIS S/B/L ADDRESS & LEGAL DESCRIPTION & CK DIGIT

14.005-2-22 044200 Address: 11428 Main St Town of: Freedom

Yorkshire/pioneer School:

NYS Tax & Finance School District Code:

66,000

100.00

66,000

210 - 1 Family Res Roll Sect. 1 **Parcel Dimensions:** 71.80 X 164.00

Account No.

Bank Code

Estimated State Aid:

CNTY 19,991,024

TOWN 101,000

PROPERTY TAXPAYER'S BILL OF RIGHTS

The Total Assessed Value of this property is:

The Uniform Percentage of Value used to establish assessments in your municipality was: The assessor estimates the Full Market Value of this property as of July 1, 2012 was:

If you feel your assessment is too high, you have the right to seek a reduction in the future. For further information, please talk to your assessor or go to www.cattco.org/real_property. Please note that the period for filing complaints

on the above assessment has passed.

eligible for a Sr. Citizen exemption. You must apply by 3/1. For more information, call your assessor at 716/492-0961

Value Tax Purpose Full Value Estimate Value Exemption Exemption Tax Purpose Full Value Estimate

PROPERTY TAX Taxing Purpose		Total Tax Levy	% Change From <u>Prior Year</u>	Taxable Assessed Value or Units	Rates per \$1000 or per Unit	Tax Amount
County Tax - 2014	4	974,852	6.0	66,000.00	8.311893	548.58
Medicaid		572,071	-1.1	66,000.00	4.877657	321.93
Town Tax - 2014		470,669	0.5	66,000.00	4.008312	264.55
Arcade Fire	TOTAL	51,819	8.6	66,000.00	.610259	40.28
Light	TOTAL	2,500	0.0	66,000.00	.245637	16.21
If 65 or over, and	this is your prima	ry residence, you may be				

Property description(s): 38 06 03

Penalty/Interest	<u>Amount</u>	Total Due
0.00	1,191.55	1,191.55
11.92	1,191.55	1,203.47
23.83	1,191.55	1,215.38
	0.00 11.92	0.00 1,191.55 11.92 1,191.55

TOTAL TAXES DUE

\$1,191.55

Apply For Third Party Notification By: 12/15/2014

CHECK BOX [] AND RETURN ENTIRE BILL FOR RECEIPT

Bill No. 000983 2014 TOWN & COUNTY TAXES 044200 RECEIVER'S STUB 14.005-2-22 Town of: Freedom Pay By: 01/31/2014 **Bank Code** 0.00 1.191.55 1.191.55 School: Yorkshire/pioneer 02/28/2014 11.92 1,191.55 1,203.47 Property Address: 11428 Main St TOTAL TAXES DUE 03/31/2014 1,191.55 1,215.38 23.83 \$1,191.55

Previty John Sr Coons Kathy Previty's Auto Wrecking 11075 Galen Hill Rd Freedom, NY 14065



* For Fiscal Year 01/01/2014 to 12/31/2014

* Warrant Date 12/11/2013

Bill No. Sequence No.

000984 874 1 of 1

Page No.

MAKE CHECKS PAYABLE TO:

Freedom Tax Collector 1188 Eagle Street POB 89 Sandusky, NY 14133

716-492-0961 ext 1

TO PAY IN PERSON

1188 Eagle St Mon 9:00AM-1PM Wed 1-4PM (Jan only)

Thurs 1-4PM (Jan only) & 6-9PM

Fri 9:00AM-1PM Sat 9:00AM - Noon

Previty Ronald A 11081 Galen Hill Rd Freedom, NY 14065-9761

SWIS S/B/L ADDRESS & LEGAL DESCRIPTION & CK DIGIT

14.001-3-21.2 044200

Address: 11081 Galen Hill Rd

Town of: Freedom

School: Yorkshire/pioneer

NYS Tax & Finance School District Code:

140,600

100.00

210 - 1 Family Res Roll Sect. 1 173.00 X 170.00

Parcel Dimensions: Account No.

Bank Code

Estimated State Aid:

CNTY 19,991,024

TOWN 101,000

PROPERTY TAXPAYER'S BILL OF RIGHTS

The Total Assessed Value of this property is:

For more information, call your assessor at 716/492-0961

The Uniform Percentage of Value used to establish assessments in your municipality was:

The assessor estimates the Full Market Value of this property as of July 1, 2012 was: 140,600 If you feel your assessment is too high, you have the right to seek a reduction in the future. For further information,

please talk to your assessor or go to www.cattco.org/real_property. Please note that the period for filing complaints on the above assessment has passed.

Value Tax Purpose Full Value Estimate Value Exemption Exemption Tax Purpose Full Value Estimate

PROPERTY TAXES <u>Taxing Purpose</u>	Total Tax Levy	% Change From <u>Prior Year</u>	Taxable Assessed Value or Units	Rates per \$1000 or per Unit	Tax Amount		
County Tax - 2014	974,852	6.0	140,600.00	8.311893	1,168.65		
Medicaid	572,071	-1.1	140,600.00	4.877657	685.80		
Town Tax - 2014	470,669	0.5	140,600.00	4.008312	563.57		
Famersville Fire TOTAL	20,463	15.3	140,600.00	1.016363	142.90		
If 65 or over, and this is your primary residence, you may be							
eligible for a Sr. Citizen exemption. You must apply by 3/1.							

Property description(s): 29 06 03

PENALTY SCHEDULE	Penalty/Interest	Amount	Total Due
Due By: 01/31/2014	0.00	2,560.92	2,560.92
02/28/2014	25.61	2,560.92	2,586.53
03/31/2014	51.22	2,560.92	2,612.14

TOTAL TAXES DUE

51.22

\$2,560.92

000984

\$2,560.92

Apply For Third Party Notification By: 12/15/2014

2,612.14

CHECK BOX [] AND RETURN ENTIRE BILL FOR RECEIPT

Bill No. 2014 TOWN & COUNTY TAXES 044200 14.001-3-21.2 RECEIVER'S STUB Town of: Freedom Pay By: 01/31/2014 **Bank Code** 0.00 2,560.92 2,560,92 School: Yorkshire/pioneer 02/28/2014 25.61 2,560.92 2,586.53 Property Address: 11081 Galen Hill Rd TOTAL TAXES DUE

03/31/2014

Previty Ronald A 11081 Galen Hill Rd Freedom, NY 14065-9761



2,560.92

* For Fiscal Year 01/01/2014 to 12/31/2014

* Warrant Date 12/11/2013

Bill No. Sequence No.

32.68

000985 875

Page No.

1 of 1

MAKE CHECKS PAYABLE TO:

Freedom Tax Collector 1188 Eagle Street POB 89 Sandusky, NY 14133

716-492-0961 ext 1

TO PAY IN PERSON

1188 Eagle St Mon 9:00AM-1PM Wed 1-4PM (Jan only)

Thurs 1-4PM (Jan only) & 6-9PM

Fri 9:00AM-1PM Sat 9:00AM - Noon

Previty Ronald A Sr. Previty Lori Lee 11081 Galen Hill Rd Freedom, NY 14065

SWIS S/B/L ADDRESS & LEGAL DESCRIPTION & CK DIGIT

14.001-3-23 044200

Address: Rte 98 Town of: Freedom

School: Yorkshire/pioneer

NYS Tax & Finance School District Code:

37.500

100.00

322 - Rural vac>10 Roll Sect. 1

Parcel Acreage:

Account No.

Estimated State Aid:

Bank Code

CNTY 19,991,024

TOWN 101,000

PROPERTY TAXPAYER'S BILL OF RIGHTS

The Total Assessed Value of this property is:

The Uniform Percentage of Value used to establish assessments in your municipality was:

The assessor estimates the Full Market Value of this property as of July 1, 2012 was:

37.500 If you feel your assessment is too high, you have the right to seek a reduction in the future. For further information, please talk to your assessor or go to www.cattco.org/real_property. Please note that the period for filing complaints on the above assessment has passed.

Value Tax Purpose Full Value Estimate Value Exemption Exemption Tax Purpose Full Value Estimate

PROPERTY TAX	<u>ES</u>		% Change From	Taxable Assessed Value or Units	Rates per \$1000	
Taxing Purpose		Total Tax Levy	Prior Year	Tunuse Tablessed Value of Chills	or per Unit	Tax Amount
County Tax - 2014		974,852	6.0	37,500.00	8.311893	311.70
Medicaid		572,071	-1.1	37,500.00	4.877657	182.91
Town Tax - 2014		470,669	0.5	37,500.00	4.008312	150.31
Arcade Fire	TOTAL	51,819	8.6	37,500.00	.610259	22.88
If 65 or over, and this is your primary residence, you may be						
eligible for a Sr. Citizen exemption. You must apply by 3/1.						
For more information, call your assessor at 716/492-0961						

Property description(s): 29 06 03

PENALTY SCHEDULE	Penalty/Interest	Amount	Total Due
Due By: 01/31/2014	0.00	667.80	667.80
02/28/2014	6.68	667.80	674.48
03/31/2014	13.36	667.80	681.16

TOTAL TAXES DUE

\$667.80

Apply For Third Party Notification By: 12/15/2014

Freedom

Rte 98

Yorkshire/pioneer

CHECK BOX [] AND RETURN ENTIRE BILL FOR RECEIPT

2014 TOWN & COUNTY TAXES RECEIVER'S STUB

03/31/2014

Pay By: 01/31/2014 0.00 02/28/2014 6.68

13.36

667.80 667.80 667.80 Bill No. 044200

667.80

674.48

681.16

000985 14.001-3-23

Bank Code

TOTAL TAXES DUE

\$667.80

Previty Ronald A Sr. Previty Lori Lee 11081 Galen Hill Rd Freedom, NY 14065

Town of:

School:



* For Fiscal Year 01/01/2014 to 12/31/2014

* Warrant Date 12/11/2013

Bill No. Sequence No.

000986 876

Roll Sect. 1

Page No.

1 of 1

MAKE CHECKS PAYABLE TO:

Freedom Tax Collector 1188 Eagle Street POB 89

716-492-0961 ext 1

Sandusky, NY 14133

TO PAY IN PERSON

1188 Eagle St Mon 9:00AM-1PM

Wed 1-4PM (Jan only)

Thurs 1-4PM (Jan only) & 6-9PM

Fri 9:00AM-1PM Sat 9:00AM - Noon

Previty Sr A Previty Lori Lee 11081 Galen Hill Rd Freedom, NY 14065

SWIS S/B/L ADDRESS & LEGAL DESCRIPTION & CK DIGIT

14.001-3-22.2 044200 Address: Galen Hill Rd Town of: Freedom

School: Yorkshire/pioneer

NYS Tax & Finance School District Code:

433 - Auto body Parcel Acreage: 16.63

214,600

100.00

214,600

Account No.

Estimated State Aid:

Bank Code

CNTY 19,991,024

TOWN 101,000

PROPERTY TAXPAYER'S BILL OF RIGHTS

The Total Assessed Value of this property is:

The Uniform Percentage of Value used to establish assessments in your municipality was:

The assessor estimates the Full Market Value of this property as of July 1, 2012 was:

If you feel your assessment is too high, you have the right to seek a reduction in the future. For further information, please talk to your assessor or go to www.cattco.org/real_property. Please note that the period for filing complaints on the above assessment has passed.

Value Tax Purpose Full Value Estimate Value Exemption Exemption Tax Purpose Full Value Estimate

PROPERTY TAXES Taxing Purpose		Total Tax Levy	% Change From Prior Year	Taxable Assessed Value or Units	Rates per \$1000 or per Unit	Tax Amount
Tuning Tun pose		<u> </u>	11101 1 041		or per came	<u> </u>
County Tax - 2014		974,852	6.0	214,600.00	8.311893	1,783.73
Medicaid		572,071	-1.1	214,600.00	4.877657	1,046.75
Town Tax - 2014		470,669	0.5	214,600.00	4.008312	860.18
Famersville Fire T	TOTAL	20,463	15.3	214,600.00	1.016363	218.11
If 65 or over, and this is	your primary i	residence, you may be				
eligible for a Sr. Citizen of	exemption. Y	ou must apply by 3/1.				
For more information, ca	all your assesso	or at 716/492-0961				

Property description(s): 29 06 03

Penaity/Interest	Amount	<u> 1 otal Due</u>
0.00	3,908.77	3,908.77
39.09	3,908.77	3,947.86
78.18	3,908.77	3,986.95
	0.00 39.09	0.00 3,908.77 39.09 3,908.77

TOTAL TAXES DUE

\$3,908.77

Apply For Third Party Notification By: 12/15/2014

Freedom

Yorkshire/pioneer

Galen Hill Rd

CHECK BOX [] AND RETURN ENTIRE BILL FOR RECEIPT

2014 TOWN & COUNTY TAXES RECEIVER'S STUB

Pay By: 01/31/2014 0.00 3,908.77 3,908,77 02/28/2014 39.09 3,908.77 03/31/2014 78.18 3,908.77

3,947.86 3,986.95

000986 044200 14.001-3-22.2

Bank Code

Bill No.

TOTAL TAXES DUE \$3,908.77

Previty Sr A Previty Lori Lee 11081 Galen Hill Rd Freedom, NY 14065

Town of:

School:



* For Fiscal Year 01/01/2014 to 12/31/2014

* Warrant Date 12/11/2013

Bill No. Sequence No.

000987

Page No. 1 of 1

877

MAKE CHECKS PAYABLE TO:

Freedom Tax Collector 1188 Eagle Street POB 89 Sandusky, NY 14133

716-492-0961 ext 1

TO PAY IN PERSON

1188 Eagle St Mon 9:00AM-1PM Wed 1-4PM (Jan only)

Thurs 1-4PM (Jan only) & 6-9PM

Fri 9:00AM-1PM Sat 9:00AM - Noon

Provencher Wilfred Provencher Claire 4360 N Indian Head Hernando, FL 34442

SWIS S/B/L ADDRESS & LEGAL DESCRIPTION & CK DIGIT

044200 6.003-4-7 Address: Sunset Ln Town of: Freedom

Yorkshire/pioneer School:

NYS Tax & Finance School District Code:

6,000

6,000

100.00

314 - Rural vac<10 Roll Sect. 1 **Parcel Dimensions:** 190.00 X 230.00

Account No.

Bank Code

Estimated State Aid:

CNTY 19,991,024

TOWN 101,000

PROPERTY TAXPAYER'S BILL OF RIGHTS

The Total Assessed Value of this property is:

The Uniform Percentage of Value used to establish assessments in your municipality was: The assessor estimates the Full Market Value of this property as of July 1, 2012 was:

If you feel your assessment is too high, you have the right to seek a reduction in the future. For further information, please talk to your assessor or go to www.cattco.org/real_property. Please note that the period for filing complaints

on the above assessment has passed.

Exemption	Value	Tax Purpose	Full Value Estimate	Exemption	Value	Tax Purpose	Full Value Estimate
Exchiption	v aruc	Tux Turpose	I dii value Estillate	Excliption	v aruc	Tax Turpose	Tull value Estillate

PROPERTY TAX Taxing Purpose	<u>ES</u>	Total Tax Levy	% Change From <u>Prior Year</u>	Taxable Assessed Value or Units	Rates per \$1000 or per Unit	Tax Amount
County Tax - 2014		974,852	6.0	6,000.00	8.311893	49.87
Medicaid		572,071	-1.1	6,000.00	4.877657	29.27
Town Tax - 2014		470,669	0.5	6,000.00	4.008312	24.05
Arcade Fire	TOTAL	51,819	8.6	6,000.00	.610259	3.66
If 65 or over, and th	is is your prima	ry residence, you may be				
eligible for a Sr. Cit	izen exemption.	You must apply by 3/1.				
For more information	on, call your ass	essor at 716/492-0961				

Property description(s): 32 06 03 Roger Abell Sub Div Lot 5

PENALTY SCHEDULE	Penalty/Interest	Amount	Total Due
Due By: 01/31/2014	0.00	106.85	106.85
02/28/2014	1.07	106.85	107.92
03/31/2014	2.14	106.85	108.99

TOTAL TAXES DUE

\$106.85

Apply For Third Party Notification By: 12/15/2014

CHECK BOX [] AND RETURN ENTIRE BILL FOR RECEIPT

Bill No. 000987 2014 TOWN & COUNTY TAXES RECEIVER'S STUB 044200 6.003-4-7 Town of: Freedom Pay By: 01/31/2014 **Bank Code** 0.00 106.85 106.85 School: Yorkshire/pioneer 02/28/2014 1.07 106.85 107.92 Property Address: TOTAL TAXES DUE Sunset Ln 03/31/2014 106.85 108.99 2.14 \$106.85

Provencher Wilfred Provencher Claire 4360 N Indian Head Hernando, FL 34442



* For Fiscal Year 01/01/2014 to 12/31/2014

* Warrant Date 12/11/2013

Bill No. Sequence No.

000988

Page No.

878 1 of 1

MAKE CHECKS PAYABLE TO:

Freedom Tax Collector 1188 Eagle Street POB 89 Sandusky, NY 14133

716-492-0961 ext 1

TO PAY IN PERSON

1188 Eagle St Mon 9:00AM-1PM

Wed 1-4PM (Jan only)

Thurs 1-4PM (Jan only) & 6-9PM

Fri 9:00AM-1PM Sat 9:00AM - Noon

Provencher Wilfred Provencher Claire 4360 N Indian Head

Hernando, FL 34440

SWIS S/B/L ADDRESS & LEGAL DESCRIPTION & CK DIGIT

044200 6.003-4-8 Address: Sunset Ln Town of: Freedom

Yorkshire/pioneer School:

NYS Tax & Finance School District Code: 260 - Seasonal res

62,700

100.00

62,700

Roll Sect. 1 **Parcel Dimensions:** 190.00 X 230.00

Account No.

Bank Code

Estimated State Aid:

CNTY 19,991,024

TOWN 101,000

PROPERTY TAXPAYER'S BILL OF RIGHTS

The Total Assessed Value of this property is:

For more information, call your assessor at 716/492-0961

The Uniform Percentage of Value used to establish assessments in your municipality was:

The assessor estimates the Full Market Value of this property as of July 1, 2012 was:

If you feel your assessment is too high, you have the right to seek a reduction in the future. For further information,

please talk to your assessor or go to www.cattco.org/real_property. Please note that the period for filing complaints on the above assessment has passed.

Value Tax Purpose Full Value Estimate Value Exemption Exemption Tax Purpose Full Value Estimate

PROPERTY TAX	ŒS.		% Change From	Taxable Assessed Value or Units	Rates per \$1000	
Taxing Purpose		Total Tax Levy	Prior Year		or per Unit	Tax Amount
County Tax - 2014		974,852	6.0	62,700.00	8.311893	521.16
Medicaid		572,071	-1.1	62,700.00	4.877657	305.83
Town Tax - 2014		470,669	0.5	62,700.00	4.008312	251.32
Arcade Fire	TOTAL	51,819	8.6	62,700.00	.610259	38.26
If 65 or over, and the	his is your prima	ry residence, you may be				
eligible for a Sr. Ci	tizen exemption.	You must apply by 3/1.				

Property description(s): 32 06 03 Roger Abell Sub Div Lot 6

PENALTY SCHEDULE	Penalty/Interest	Amount	Total Due
Due By: 01/31/2014	0.00	1,116.57	1,116.57
02/28/2014	11.17	1,116.57	1,127.74
03/31/2014	22.33	1.116.57	1.138.90

TOTAL TAXES DUE


\$1,116.57

Apply For Third Party Notification By: 12/15/2014

CHECK BOX [] AND RETURN ENTIRE BILL FOR RECEIPT

Bill No. 000988 2014 TOWN & COUNTY TAXES RECEIVER'S STUB 044200 6.003-4-8 Town of: Freedom Pay By: 01/31/2014 **Bank Code** 0.00 1.116.57 1.116.57 School: Yorkshire/pioneer 02/28/2014 11.17 1,116.57 1,127.74 Property Address: TOTAL TAXES DUE Sunset Ln 1,138.90 03/31/2014 22.33 1,116.57 \$1,116.57

Provencher Wilfred Provencher Claire 4360 N Indian Head Hernando, FL 34440



* For Fiscal Year 01/01/2014 to 12/31/2014

* Warrant Date 12/11/2013

Bill No. Sequence No.

000989

Page No.

879 1 of 1

MAKE CHECKS PAYABLE TO:

Freedom Tax Collector 1188 Eagle Street POB 89 Sandusky, NY 14133

716-492-0961 ext 1

TO PAY IN PERSON

1188 Eagle St Mon 9:00AM-1PM Wed 1-4PM (Jan only)

Thurs 1-4PM (Jan only) & 6-9PM

Fri 9:00AM-1PM Sat 9:00AM - Noon

Prutsman James Jr 5498 Java Lake Rd Arcade, NY 14009

SWIS S/B/L ADDRESS & LEGAL DESCRIPTION & CK DIGIT

044200 14.005-1-47 Address: 1342 Eagle St Town of: Freedom

School: Yorkshire/pioneer

NYS Tax & Finance School District Code:

53.500

100.00

210 - 1 Family Res Roll Sect. 1 **Parcel Dimensions:** 66.00 X 140.00

Account No.

Bank Code

Estimated State Aid:

CNTY 19,991,024

TOWN 101,000

PROPERTY TAXPAYER'S BILL OF RIGHTS

The Total Assessed Value of this property is:

The Uniform Percentage of Value used to establish assessments in your municipality was: The assessor estimates the Full Market Value of this property as of July 1, 2012 was:

53.500 If you feel your assessment is too high, you have the right to seek a reduction in the future. For further information, please talk to your assessor or go to www.cattco.org/real_property. Please note that the period for filing complaints

on the above assessment has passed.

For more information, call your assessor at 716/492-0961

Exemption	Value	Tax Purpose	Full Value Estimate	Exemption	Value	Tax Purpose	Full Value Estimate
Exchiption	v aruc	Tux Turpose	I dii value Estillate	Excliption	v aruc	Tax Turpose	Tull value Estillate

PROPERTY TAX Taxing Purpose	KES	Total Tax Levy	% Change From <u>Prior Year</u>	Taxable Assessed Value or Units	Rates per \$1000 or per Unit	Tax Amount
County Tax - 2014	1	974,852	6.0	53,500.00	8.311893	444.69
Medicaid		572,071	-1.1	53,500.00	4.877657	260.95
Town Tax - 2014		470,669	0.5	53,500.00	4.008312	214.44
Arcade Fire	TOTAL	51,819	8.6	53,500.00	.610259	32.65
Light	TOTAL	2,500	0.0	53,500.00	.245637	13.14
If 65 or over, and t	this is your prima	ry residence, you may be				
eligible for a Sr. C	itizen exemption.	You must apply by 3/1.				

Property description(s): 38 06 03

PENALTY SCHEDULE	renaity/interest	Amount	Total Due
Due By: 01/31/2014	0.00	965.87	965.87
02/28/2014	9.66	965.87	975.53
03/31/2014	19.32	965.87	985.19

TOTAL TAXES DUE

\$965.87

Apply For Third Party Notification By: 12/15/2014

CHECK BOX [] AND RETURN ENTIRE BILL FOR RECEIPT

Bill No. 000989 2014 TOWN & COUNTY TAXES 044200 14.005-1-47 RECEIVER'S STUB Freedom Town of: Pay By: 01/31/2014 **Bank Code** 0.00 965.87 965.87 School: Yorkshire/pioneer 02/28/2014 9.66 965.87 975.53 Property Address: TOTAL TAXES DUE 1342 Eagle St 03/31/2014 19.32 965.87 985.19 \$965.87

Prutsman James Jr 5498 Java Lake Rd Arcade, NY 14009



* For Fiscal Year 01/01/2014 to 12/31/2014

* Warrant Date 12/11/2013

Bill No. Sequence No.

Page No.

000990

1 of 1

880

MAKE CHECKS PAYABLE TO:

Freedom Tax Collector 1188 Eagle Street POB 89 Sandusky, NY 14133

716-492-0961 ext 1

TO PAY IN PERSON

1188 Eagle St Mon 9:00AM-1PM Wed 1-4PM (Jan only)

Thurs 1-4PM (Jan only) & 6-9PM

Fri 9:00AM-1PM Sat 9:00AM - Noon

Pryor George Martha Ann 10393 Galen Hill Rd Freedom, NY 14065

SWIS S/B/L ADDRESS & LEGAL DESCRIPTION & CK DIGIT

23.001-1-8.1 044200

Address: 10393 Galen Hill Rd

Town of: Freedom

School: Yorkshire/pioneer

NYS Tax & Finance School District Code:

119,500

100.00

119,500

210 - 1 Family Res Roll Sect. 1 Parcel Acreage: 4.60

Account No.

Estimated State Aid:

Bank Code

CNTY 19,991,024

TOWN 101,000

PROPERTY TAXPAYER'S BILL OF RIGHTS

The Total Assessed Value of this property is:

The Uniform Percentage of Value used to establish assessments in your municipality was:

The assessor estimates the Full Market Value of this property as of July 1, 2012 was:

If you feel your assessment is too high, you have the right to seek a reduction in the future. For further information, please talk to your assessor or go to www.cattco.org/real_property. Please note that the period for filing complaints on the above assessment has passed.

Exemption		Fax Purpose	Full Value Estimate	Exemption	<u>Value</u>	Tax Purpose	Full Value Estimate
------------------	--	-------------	---------------------	------------------	--------------	-------------	---------------------

PROPERTY TAXES <u>Taxing Purpose</u>	Total Tax Levy	% Change From <u>Prior Year</u>	Taxable Assessed Value or Units	Rates per \$1000 or per Unit	Tax Amount
County Tax - 2014	974,852	6.0	119,500.00	8.311893	993.27
Medicaid	572,071	-1.1	119,500.00	4.877657	582.88
Town Tax - 2014	470,669	0.5	119,500.00	4.008312	478.99
Famersville Fire TOTAL	20,463	15.3	119,500.00	1.016363	121.46
If 65 or over, and this is your prima	ry residence, you may be				
eligible for a Sr. Citizen exemption.	You must apply by 3/1.				
For more information, call your asse	essor at 716/492-0961				

Property description(s): 26 06 03

PENALTY SCHEDULE	Penalty/Interest	Amount	Total Due	TOTAL
Due By: 01/31/2014	0.00	2,176.60	2,176.60	TOTAL
02/28/2014	21.77	2,176.60	2,198.37	
03/31/2014	43.53	2,176.60	2,220.13	

TAXES DUE

\$2,176.60

Apply For Third Party Notification By: 12/15/2014

10393 Galen Hill Rd

CHECK BOX [] AND RETURN ENTIRE BILL FOR RECEIPT

2014 TOWN & COUNTY TAXES RECEIVER'S STUB Freedom Town of: School: Yorkshire/pioneer

Pay By: 01/31/2014 0.00 2.176.60 2,176,60 02/28/2014 21.77 2,176.60 03/31/2014 43.53 2,176.60

2,198.37 2,220.13

000990 044200 23.001-1-8.1

Bank Code

Bill No.

TOTAL TAXES DUE

\$2,176.60

Pryor George Martha Ann 10393 Galen Hill Rd Freedom, NY 14065



* For Fiscal Year 01/01/2014 to 12/31/2014

* Warrant Date 12/11/2013

Bill No. Sequence No.

000991 881

Page No.

1 of 1

MAKE CHECKS PAYABLE TO:

Freedom Tax Collector 1188 Eagle Street POB 89 Sandusky, NY 14133

716-492-0961 ext 1

TO PAY IN PERSON

1188 Eagle St Mon 9:00AM-1PM Wed 1-4PM (Jan only)

Thurs 1-4PM (Jan only) & 6-9PM

Fri 9:00AM-1PM Sat 9:00AM - Noon

Ptak Carl D 9513 East Main Road Ripley, NY 14775

SWIS S/B/L ADDRESS & LEGAL DESCRIPTION & CK DIGIT

13.002-1-24.1 044200

Address: Marble Springs Rd

Town of: Freedom

School: Yorkshire/pioneer

NYS Tax & Finance School District Code:

48,600

100.00

48,600

322 - Rural vac>10 Roll Sect. 1

51.20

Parcel Acreage: Account No.

0272

Bank Code

Estimated State Aid:

CNTY 19,991,024

TOWN 101,000

PROPERTY TAXPAYER'S BILL OF RIGHTS

The Total Assessed Value of this property is:

The Uniform Percentage of Value used to establish assessments in your municipality was:

The assessor estimates the Full Market Value of this property as of July 1, 2012 was:

If you feel your assessment is too high, you have the right to seek a reduction in the future. For further information,

please talk to your assessor or go to www.cattco.org/real_property. Please note that the period for filing complaints on the above assessment has passed.

Value Tax Purpose Full Value Estimate Value Exemption Exemption Tax Purpose Full Value Estimate

PROPERTY TAXES Taxing Purpose		Total Tax Levy	% Change From <u>Prior Year</u>	Taxable Assessed Value or Units	Rates per \$1000 or per Unit	Tax Amount
County Tax - 2014		974,852	6.0	48,600.00	8.311893	403.96
Medicaid		572,071	-1.1	48,600.00	4.877657	237.05
Town Tax - 2014		470,669	0.5	48,600.00	4.008312	194.80
Delevan Fire	TOTAL	9,000	0.0	48,600.00	.386094	18.76
If 65 or over, and this is your primary residence, you may be						
eligible for a Sr. Citizen exemption. You must apply by 3/1.						
For more information, call your assessor at 716/492-0961						

Property description(s): 29 06 04

PENALTY SCHEDULE	Penaity/Interest	<u>Amount</u>	Total Due
Due By: 01/31/2014	0.00	854.57	854.57
02/28/2014	8.55	854.57	863.12
03/31/2014	17.09	854.57	871.66

TOTAL TAXES DUE

\$854.57

Apply For Third Party Notification By: 12/15/2014

CHECK BOX [] AND RETURN ENTIRE BILL FOR RECEIPT

Bill No. 000991 2014 TOWN & COUNTY TAXES 044200 13.002-1-24.1 RECEIVER'S STUB Town of: Freedom Pay By: 01/31/2014 **Bank Code** 0.00 854.57 854.57 School: Yorkshire/pioneer 02/28/2014 8.55 854.57 863.12 Property Address: TOTAL TAXES DUE Marble Springs Rd 03/31/2014 17.09 854.57 871.66 \$854.57

Ptak Carl D 9513 East Main Road Ripley, NY 14775



* For Fiscal Year 01/01/2014 to 12/31/2014

* Warrant Date 12/11/2013

Bill No. Sequence No.

9.70

000992 882

Page No.

1 of 1

MAKE CHECKS PAYABLE TO:

Freedom Tax Collector 1188 Eagle Street POB 89 Sandusky, NY 14133

716-492-0961 ext 1

TO PAY IN PERSON

1188 Eagle St Mon 9:00AM-1PM

Wed 1-4PM (Jan only)

Thurs 1-4PM (Jan only) & 6-9PM

Fri 9:00AM-1PM Sat 9:00AM - Noon

Ptak Donald T

11133 Marble Springs Road Delevan, NY 14042

SWIS S/B/L ADDRESS & LEGAL DESCRIPTION & CK DIGIT

13.002-1-24.2 044200

Address: 11133 Marble Springs Rd

Town of: Freedom

School: Yorkshire/pioneer

NYS Tax & Finance School District Code:

210 - 1 Family Res Roll Sect. 1

Parcel Acreage:

Account No.

Bank Code

Estimated State Aid:

91,000

CNTY 19,991,024

TOWN 101,000

PROPERTY TAXPAYER'S BILL OF RIGHTS

The Total Assessed Value of this property is:

The Uniform Percentage of Value used to establish assessments in your municipality was: 100.00 The assessor estimates the Full Market Value of this property as of July 1, 2012 was: 91,000

If you feel your assessment is too high, you have the right to seek a reduction in the future. For further information, please talk to your assessor or go to www.cattco.org/real_property. Please note that the period for filing complaints

on the above assessment has passed.

Exemption	<u>Value</u>	Tax Purpose	Full Value Estimate	Exemption	Value	Tax Purpose	Full Value Estimate
------------------	--------------	-------------	---------------------	------------------	-------	-------------	---------------------

PROPERTY TAXES Taxing Purpose		Total Tax Levy	% Change From <u>Prior Year</u>	Taxable Assessed Value or Units	Rates per \$1000 or per Unit	Tax Amount
County Tax - 2014		974,852	6.0	91,000.00	8.311893	756.38
Medicaid		572,071	-1.1	91,000.00	4.877657	443.87
Town Tax - 2014		470,669	0.5	91,000.00	4.008312	364.76
Delevan Fire	TOTAL	9,000	0.0	91,000.00	.386094	35.13
If 65 or over, and this is your primary residence, you may be						
eligible for a Sr. Citizen exemption. You must apply by 3/1.						
For more information, call your assessor at 716/492-0961						

Property description(s): 29 06 04

Penaity/Interest	<u>Amount</u>	<u> 1 otai Due</u>
0.00	1,600.14	1,600.14
16.00	1,600.14	1,616.14
32.00	1,600.14	1,632.14
	0.00 16.00	0.00 1,600.14 16.00 1,600.14

TOTAL TAXES DUE

32.00

\$1,600.14

\$1,600.14

Apply For Third Party Notification By: 12/15/2014

CHECK BOX [] AND RETURN ENTIRE BILL FOR RECEIPT

Bill No. 000992 2014 TOWN & COUNTY TAXES 044200 13.002-1-24.2 RECEIVER'S STUB Freedom Town of: Pay By: 01/31/2014 **Bank Code** 0.00 1,600.14 1,600.14 School: Yorkshire/pioneer 02/28/2014 16.00 1,600.14 1,616.14 Property Address: TOTAL TAXES DUE 11133 Marble Springs Rd 03/31/2014 1,600.14 1,632.14

Ptak Donald T 11133 Marble Springs Road Delevan, NY 14042



* For Fiscal Year 01/01/2014 to 12/31/2014

* Warrant Date 12/11/2013

Bill No. Sequence No.

000993 883

Page No.

1 of 1

MAKE CHECKS PAYABLE TO:

Freedom Tax Collector 1188 Eagle Street POB 89 Sandusky, NY 14133

716-492-0961 ext 1

TO PAY IN PERSON

1188 Eagle St Mon 9:00AM-1PM

Wed 1-4PM (Jan only)

Thurs 1-4PM (Jan only) & 6-9PM

Fri 9:00AM-1PM Sat 9:00AM - Noon

Queensland Properties LLC

207 Court St

Little Valley, NY 14755

SWIS S/B/L ADDRESS & LEGAL DESCRIPTION & CK DIGIT

5.004-1-13 044200

Address: Bixby Hill Rd (Off)

Town of: Freedom

School: Yorkshire/pioneer

NYS Tax & Finance School District Code:

322 - Rural vac>10 Roll Sect. 1

Parcel Acreage:

97.68

Account No. 0081

Bank Code

CNTY 19,991,024

TOWN 101,000

PROPERTY TAXPAYER'S BILL OF RIGHTS

The Total Assessed Value of this property is:

For more information, call your assessor at 716/492-0961

Estimated State Aid: 64,300

The Uniform Percentage of Value used to establish assessments in your municipality was: 100.00 The assessor estimates the Full Market Value of this property as of July 1, 2012 was: 64,300

If you feel your assessment is too high, you have the right to seek a reduction in the future. For further information, please talk to your assessor or go to www.cattco.org/real_property. Please note that the period for filing complaints on the above assessment has passed.

Value Tax Purpose Full Value Estimate Value Exemption Exemption Tax Purpose Full Value Estimate

PROPERTY TAX Taxing Purpose	ŒS	Total Tax Levy	% Change From <u>Prior Year</u>	Taxable Assessed Value or Units	Rates per \$1000 or per Unit	Tax Amount
County Tax - 2014		974,852	6.0	64,300.00	8.311893	534.45
Medicaid		572,071	-1.1	64,300.00	4.877657	313.63
Town Tax - 2014		470,669	0.5	64,300.00	4.008312	257.73
Arcade Fire	TOTAL	51,819	8.6	64,300.00	.610259	39.24
If 65 or over, and this is your primary residence, you may be						
eligible for a Sr. Citizen exemption. You must apply by 3/1.						

Property description(s): 24 06 04

Penaity/Interest	<u>Amount</u>	<u> 1 otai Due</u>
0.00	1,145.05	1,145.05
11.45	1,145.05	1,156.50
22.90	1,145.05	1,167.95
	11.45	0.00 1,145.05 11.45 1,145.05

TOTAL TAXES DUE

\$1,145.05

Apply For Third Party Notification By: 12/15/2014

Bixby Hill Rd (Off)

CHECK BOX [] AND RETURN ENTIRE BILL FOR RECEIPT

2014 TOWN & COUNTY TAXES RECEIVER'S STUB Freedom Town of: Pay By: 01/31/2014 School: Yorkshire/pioneer

0.00 1.145.05 02/28/2014 11.45 1,145.05 03/31/2014 22.90 1,145.05

1.145.05 1,156.50 1,167.95 Bill No. 000993 044200 5.004-1-13

Bank Code

TOTAL TAXES DUE \$1,145.05

Queensland Properties LLC 207 Court St Little Valley, NY 14755



* For Fiscal Year 01/01/2014 to 12/31/2014

* Warrant Date 12/11/2013

Bill No. Sequence No.

14.30

000994

Page No.

884 1 of 1

MAKE CHECKS PAYABLE TO:

Freedom Tax Collector 1188 Eagle Street POB 89 Sandusky, NY 14133

716-492-0961 ext 1

TO PAY IN PERSON

1188 Eagle St Mon 9:00AM-1PM

Wed 1-4PM (Jan only)

Thurs 1-4PM (Jan only) & 6-9PM

Fri 9:00AM-1PM Sat 9:00AM - Noon

Radder Melanie 70 Freedom Rd Freedom, NY 14065

SWIS S/B/L ADDRESS & LEGAL DESCRIPTION & CK DIGIT

14.002-2-7.4 044200 Address: 70 Freedom Rd

Town of: Freedom

Yorkshire/pioneer School:

NYS Tax & Finance School District Code:

280 - Res Multiple Roll Sect. 1

Parcel Acreage:

Account No.

Bank Code

CNTY 19,991,024 **Estimated State Aid:** 123,100

100.00

123,100

TOWN 101,000

PROPERTY TAXPAYER'S BILL OF RIGHTS

The Total Assessed Value of this property is:

The Uniform Percentage of Value used to establish assessments in your municipality was:

The assessor estimates the Full Market Value of this property as of July 1, 2012 was:

If you feel your assessment is too high, you have the right to seek a reduction in the future. For further information, please talk to your assessor or go to www.cattco.org/real_property. Please note that the period for filing complaints

on the above assessment has passed.

For more information, call your assessor at 716/492-0961

Value Tax Purpose Full Value Estimate Value Exemption Exemption Tax Purpose Full Value Estimate

PROPERTY TAXI	E <u>S</u>		% Change From	Taxable Assessed Value or Units	Rates per \$1000	
Taxing Purpose		Total Tax Levy	<u>Prior Year</u>		or per Unit	Tax Amount
County Tax - 2014		974,852	6.0	123,100.00	8.311893	1,023.19
Medicaid		572,071	-1.1	123,100.00	4.877657	600.44
Town Tax - 2014		470,669	0.5	123,100.00	4.008312	493.42
School Relevy						1,867.18
Arcade Fire	TOTAL	51,819	8.6	123,100.00	.610259	75.12
If 65 or over, and this is your primary residence, you may be						
eligible for a Sr. Cit	izen exemption.	You must apply by 3/1.				

Property description(s): 05 06 03

Penalty/Interest	<u>Amount</u>	Total Due
0.00	4,059.35	4,059.35
40.59	4,059.35	4,099.94
81.19	4,059.35	4,140.54
	0.00 40.59	0.00 4,059.35 40.59 4,059.35

TOTAL TAXES DUE

\$4,059.35

\$4,059.35

Apply For Third Party Notification By: 12/15/2014

CHECK BOX [] AND RETURN ENTIRE BILL FOR RECEIPT

Bill No. 000994 2014 TOWN & COUNTY TAXES 044200 14.002-2-7.4 RECEIVER'S STUB Town of: Freedom Pay By: 01/31/2014 **Bank Code** 0.00 4.059.35 4.059.35 School: Yorkshire/pioneer 02/28/2014 40.59 4,059.35 4,099.94 Property Address: 70 Freedom Rd TOTAL TAXES DUE 03/31/2014 81.19 4,059.35 4,140.54

Radder Melanie 70 Freedom Rd Freedom, NY 14065



* For Fiscal Year 01/01/2014 to 12/31/2014

* Warrant Date 12/11/2013

Bill No. Sequence No.

000995

Page No.

885 1 of 1

MAKE CHECKS PAYABLE TO:

Freedom Tax Collector 1188 Eagle Street POB 89 Sandusky, NY 14133

716-492-0961 ext 1

TO PAY IN PERSON

1188 Eagle St Mon 9:00AM-1PM

Wed 1-4PM (Jan only)

Thurs 1-4PM (Jan only) & 6-9PM

Fri 9:00AM-1PM Sat 9:00AM - Noon

Raiders Mc Inc PO Box 61

Delevan, NY 14042

SWIS S/B/L ADDRESS & LEGAL DESCRIPTION & CK DIGIT

13.002-1-3.2 044200

Address: 11256 Bixby Hill Rd

Town of: Freedom

School: Yorkshire/pioneer

NYS Tax & Finance School District Code:

557 - Outdr sport Roll Sect. 1 4.90

Parcel Acreage: Account No. 1050

Bank Code

CNTY 19,991,024 **Estimated State Aid:**

TOWN 101,000

61.800

The Uniform Percentage of Value used to establish assessments in your municipality was: 100.00 The assessor estimates the Full Market Value of this property as of July 1, 2012 was: 61.800

If you feel your assessment is too high, you have the right to seek a reduction in the future. For further information, please talk to your assessor or go to www.cattco.org/real_property. Please note that the period for filing complaints

on the above assessment has passed.

For more information, call your assessor at 716/492-0961

PROPERTY TAXPAYER'S BILL OF RIGHTS

The Total Assessed Value of this property is:

Value Tax Purpose Full Value Estimate Value Exemption Exemption Tax Purpose Full Value Estimate

PROPERTY TAXES Taxing Purpose	<u>l</u>	Total Tax Levy	% Change From <u>Prior Year</u>	Taxable Assessed Value or Units	Rates per \$1000 or per Unit	Tax Amount
County Tax - 2014		974.852	6.0	61,800.00	8.311893	513.67
County Tax - 2014		974,832	0.0	01,800.00	8.311893	313.07
Medicaid		572,071	-1.1	61,800.00	4.877657	301.44
Town Tax - 2014		470,669	0.5	61,800.00	4.008312	247.71
Delevan Fire	TOTAL	9,000	0.0	61,800.00	.386094	23.86
If 65 or over, and this is your primary residence, you may be						
eligible for a Sr. Citizen exemption. You must apply by 3/1.						

Property description(s): 22 06 04

Penalty/Interest	<u>Amount</u>	<u> 1 otai Due</u>
0.00	1,086.68	1,086.68
10.87	1,086.68	1,097.55
21.73	1,086.68	1,108.41
	0.00 10.87	0.00 1,086.68 10.87 1,086.68

TOTAL TAXES DUE

\$1,086.68

Apply For Third Party Notification By: 12/15/2014

CHECK BOX [] AND RETURN ENTIRE BILL FOR RECEIPT

Bill No. 000995 2014 TOWN & COUNTY TAXES 044200 13.002-1-3.2 RECEIVER'S STUB Freedom Town of: Pay By: 01/31/2014 **Bank Code** 0.00 1.086.68 1.086.68 School: Yorkshire/pioneer 02/28/2014 10.87 1,086.68 1,097.55 Property Address: 11256 Bixby Hill Rd TOTAL TAXES DUE 03/31/2014 21.73 1,086.68 1,108.41 \$1,086.68

Raiders Mc Inc PO Box 61 Delevan, NY 14042



* For Fiscal Year 01/01/2014 to 12/31/2014

* Warrant Date 12/11/2013

Bill No. Sequence No.

000997 886

ience No.
Page No. 1

886 1 of 1

MAKE CHECKS PAYABLE TO:

Freedom Tax Collector 1188 Eagle Street POB 89 Sandusky, NY 14133

716-492-0961 ext 1

TO PAY IN PERSON

1188 Eagle St Mon 9:00AM-1PM Wed 1-4PM (Jan only)

Thurs 1-4PM (Jan only) & 6-9PM

Fri 9:00AM-1PM Sat 9:00AM - Noon

Rea Tammi R 10229 Pigeon Hill Rd Delevan, NY 14042

SWIS S/B/L ADDRESS & LEGAL DESCRIPTION & CK DIGIT

044200 22.002-1-22 Address: 10229 Co Rd 73

Town of: Freedom

School: Yorkshire/pioneer

NYS Tax & Finance School District Code:

85,000

100.00

85,000

210 - 1 Family Res **Roll Sect.** 1 **Parcel Dimensions:** 246.00 X 140.00

Account No. 0332

Bank Code

Estimated State Aid:

CNTY 19,991,024

TOWN 101,000

PROPERTY TAXPAYER'S BILL OF RIGHTS

The Total Assessed Value of this property is:

The **Uniform Percentage of Value** used to establish assessments in your municipality was:

The assessor estimates the **Full Market Value** of this property **as of July 1, 2012 was:**

If you feel your assessment is too high, you have the right to seek a reduction in the future. For further information, please talk to your assessor or go to www.cattco.org/real_property. Please note that the period for filing complaints

on the above assessment has passed.

Exemption	Value	Tax Purpose	Full Value Estimate	Exemption	Value	Tax Purpose	Full Value Estimate

PROPERTY TAXES <u>Taxing Purpose</u>	Total Tax Levy	% Change From <u>Prior Year</u>	Taxable Assessed Value or Units	Rates per \$1000 or per Unit	Tax Amount
County Tax - 2014	974,852	6.0	85,000.00	8.311893	706.51
Medicaid	572,071	-1.1	85,000.00	4.877657	414.60
Town Tax - 2014	470,669	0.5	85,000.00	4.008312	340.71
School Relevy					841.27
Delevan Fire TOT	AL 9,000	0.0	85,000.00	.386094	32.82
If 65 or over, and this is you	r primary residence, you may be				
eligible for a Sr. Citizen exe	mption. You must apply by 3/1.				

eligible for a Sr. Citizen exemption. You must apply by 3/1. For more information, call your assessor at 716/492-0961 Taxes from one or more prior levies remain due and owing as of 12/10/12. For payment information contact the County Treasurers

Office at 716/701-3296 or 716/938-2290.

CONTINUED FAILURE TO PAY ALL OF THE TAXES LEVIED AGAINST THE

PROPERTY WILL RESULT IN THE LOSS OF YOUR PROPERTY.

Property description(s): 18 06 04

PENALTY SCHEDULE	Penalty/Interest	Amount	Total Due	TOTAL TAXES DIE
Due By: 01/31/2014	0.00	2,335.91	2,335.91	TOTAL TAXES DUE
02/28/2014	23.36	2,335.91	2,359.27	
03/31/2014	46.72	2,335.91	2,382.63	

\$2,335.91

** Prior Taxes Due **

Apply For Third Party Notification By: 12/15/2014

Taxes paid by _____CA CH

CHECK BOX [] AND RETURN ENTIRE BILL FOR RECEIPT

Bill No. 000997 2014 TOWN & COUNTY TAXES 044200 RECEIVER'S STUB 22.002-1-22 Town of: Freedom Pay By: 01/31/2014 **Bank Code** 0.00 2.335.91 2,335,91 School: Yorkshire/pioneer 02/28/2014 23.36 2,335.91 2,359.27 Property Address: 10229 Co Rd 73 TOTAL TAXES DUE 03/31/2014 46.72 2,335.91 2,382.63 \$2,335.91

Rea Tammi R 10229 Pigeon Hill Rd Delevan, NY 14042

* For Fiscal Year 01/01/2014 to 12/31/2014

* Warrant Date 12/11/2013

Bill No. Sequence No.

000998 887

Page No. 1 of 1

MAKE CHECKS PAYABLE TO:

Freedom Tax Collector 1188 Eagle Street POB 89 Sandusky, NY 14133

716-492-0961 ext 1

TO PAY IN PERSON

1188 Eagle St Mon 9:00AM-1PM Wed 1-4PM (Jan only)

Thurs 1-4PM (Jan only) & 6-9PM

Fri 9:00AM-1PM Sat 9:00AM - Noon

Rebman Jeffrev T Rebman Kimberly C 10030 Blue St Delevan, NY 14042

SWIS S/B/L ADDRESS & LEGAL DESCRIPTION & CK DIGIT

23.001-1-14.6 044200

Address: Sandbank Rd (Off)

Town of: Freedom

School: Yorkshire/pioneer

NYS Tax & Finance School District Code:

19,900

100.00

19,900

322 - Rural vac>10 Roll Sect. 1

17.67

Parcel Acreage:

Account No. 1116

Bank Code

Estimated State Aid:

CNTY 19,991,024

TOWN 101,000

PROPERTY TAXPAYER'S BILL OF RIGHTS

The Total Assessed Value of this property is:

The Uniform Percentage of Value used to establish assessments in your municipality was: The assessor estimates the Full Market Value of this property as of July 1, 2012 was:

If you feel your assessment is too high, you have the right to seek a reduction in the future. For further information, please talk to your assessor or go to www.cattco.org/real_property. Please note that the period for filing complaints

on the above assessment has passed.

For more information, call your assessor at 716/492-0961

Exemption	Value	Tax Purpose	Full Value Estimate	Exemption	Value	Tax Purpose	Full Value Estimate
Exchiption	v aruc	Tux Turpose	I dii value Estillate	Excliption	v aruc	Tax Turpose	Tull value Estillate

PROPERTY TAXES		% Change From	Taxable Assessed Value or Units	Rates per \$1000					
Taxing Purpose	Total Tax Levy	Prior Year		or per Unit	Tax Amount				
County Tax - 2014	974,852	6.0	19,900.00	8.311893	165.41				
Medicaid	572,071	-1.1	19,900.00	4.877657	97.07				
Town Tax - 2014	470,669	0.5	19,900.00	4.008312	79.77				
School Relevy					301.84				
Famersville Fire TOTAL	20,463	15.3	19,900.00	1.016363	20.23				
If 65 or over, and this is your primary residence, you may be									
eligible for a Sr. Citizen exemption	eligible for a Sr. Citizen exemption. You must apply by 3/1.								

Property description(s): 33 06 03

PENALTY SCHEDULE	renaity/interest	Amount	Total Due
Due By: 01/31/2014	0.00	664.32	664.32
02/28/2014	6.64	664.32	670.96
03/31/2014	13.29	664.32	677.61

TOTAL TAXES DUE

13.29

\$664.32

000998

\$664.32

Apply For Third Party Notification By: 12/15/2014

677.61

CHECK BOX [] AND RETURN ENTIRE BILL FOR RECEIPT

Bill No. 2014 TOWN & COUNTY TAXES 044200 23.001-1-14.6 RECEIVER'S STUB Town of: Freedom 664.32 Bank Code Pay By: 01/31/2014 0.00 664.32 School: Yorkshire/pioneer 02/28/2014 6.64 664.32 670.96 Property Address: Sandbank Rd (Off) TOTAL TAXES DUE

03/31/2014

Rebman Jeffrey T Rebman Kimberly C 10030 Blue St Delevan, NY 14042

664.32

* For Fiscal Year 01/01/2014 to 12/31/2014

* Warrant Date 12/11/2013

Bill No. Sequence No.

5.70

001000 888

Page No.

1 of 1

MAKE CHECKS PAYABLE TO:

Freedom Tax Collector 1188 Eagle Street POB 89 Sandusky, NY 14133

716-492-0961 ext 1

TO PAY IN PERSON

1188 Eagle St Mon 9:00AM-1PM

Wed 1-4PM (Jan only)

Thurs 1-4PM (Jan only) & 6-9PM

Fri 9:00AM-1PM Sat 9:00AM - Noon

Redden Jennifer

10469 Marble Springs Rd Delevan, NY 14042

SWIS S/B/L ADDRESS & LEGAL DESCRIPTION & CK DIGIT

22.002-1-6.3 044200

Address: 10469 Marble Springs Rd

Town of: Freedom

School: Yorkshire/pioneer

NYS Tax & Finance School District Code:

74,600

100.00

74,600

210 - 1 Family Res Roll Sect. 1

Parcel Acreage: Account No.

Bank Code

Estimated State Aid:

CNTY 19,991,024

TOWN 101,000

PROPERTY TAXPAYER'S BILL OF RIGHTS

The Total Assessed Value of this property is:

The Uniform Percentage of Value used to establish assessments in your municipality was:

The assessor estimates the Full Market Value of this property as of July 1, 2012 was:

If you feel your assessment is too high, you have the right to seek a reduction in the future. For further information, please talk to your assessor or go to www.cattco.org/real_property. Please note that the period for filing complaints

on the above assessment has passed.

For more information, call your assessor at 716/492-0961

Value Tax Purpose Full Value Estimate Value Exemption Exemption Tax Purpose Full Value Estimate

PROPERTY TAXE Taxing Purpose	E <u>S</u>	Total Tax Levy	% Change From <u>Prior Year</u>	Taxable Assessed Value or Units	Rates per \$1000 or per Unit	Tax Amount		
County Tax - 2014		974,852	6.0	74,600.00	8.311893	620.07		
Medicaid		572,071	-1.1	74,600.00	4.877657	363.87		
Town Tax - 2014		470,669	0.5	74,600.00	4.008312	299.02		
Delevan Fire	TOTAL	9,000	0.0	74,600.00	.386094	28.80		
If 65 or over, and thi	If 65 or over, and this is your primary residence, you may be							
eligible for a Sr. Citi	zen exemption.	You must apply by 3/1.						

Property description(s): 19 06 04

Penalty/Interest	<u>Amount</u>	<u> 1 otai Due</u>
0.00	1,311.76	1,311.76
13.12	1,311.76	1,324.88
26.24	1,311.76	1,338.00
	0.00 13.12	0.00 1,311.76 13.12 1,311.76

TOTAL TAXES DUE

\$1,311.76

001000

Apply For Third Party Notification By: 12/15/2014

CHECK BOX [] AND RETURN ENTIRE BILL FOR RECEIPT

2014 TOWN & COUNTY TAXES RECEIVER'S STUB

Pay By: 01/31/2014 0.00 1.311.76 1.311.76 02/28/2014 13.12 1,311.76 1,324.88 03/31/2014 26.24 1,338.00 1,311.76

TOTAL TAXES DUE \$1,311.76

044200 22.002-1-6.3

Bill No.

Bank Code

Redden Jennifer 10469 Marble Springs Rd Delevan, NY 14042

Town of:

School:

Property Address:

Freedom

Yorkshire/pioneer

10469 Marble Springs Rd



* For Fiscal Year 01/01/2014 to 12/31/2014

* Warrant Date 12/11/2013

Bill No. Sequence No.

1.90

001003

Page No.

889 1 of 1

MAKE CHECKS PAYABLE TO:

Freedom Tax Collector 1188 Eagle Street POB 89 Sandusky, NY 14133

716-492-0961 ext 1

TO PAY IN PERSON

1188 Eagle St Mon 9:00AM-1PM Wed 1-4PM (Jan only)

Thurs 1-4PM (Jan only) & 6-9PM

Fri 9:00AM-1PM Sat 9:00AM - Noon

Regan Brian M 11588 Bixby Hill Rd Arcade, NY 14009

SWIS S/B/L ADDRESS & LEGAL DESCRIPTION & CK DIGIT

5.004-1-32 044200

Address: 11588 Bixby Hill Rd

Town of: Freedom

School: Yorkshire/pioneer

NYS Tax & Finance School District Code:

210 - 1 Family Res Roll Sect. 1

Parcel Acreage:

Account No.

Bank Code

CNTY 19,991,024 **Estimated State Aid:** 81.100

100.00

81.100

TOWN 101,000

PROPERTY TAXPAYER'S BILL OF RIGHTS

The Total Assessed Value of this property is:

For more information, call your assessor at 716/492-0961

The Uniform Percentage of Value used to establish assessments in your municipality was: The assessor estimates the Full Market Value of this property as of July 1, 2012 was:

If you feel your assessment is too high, you have the right to seek a reduction in the future. For further information, please talk to your assessor or go to www.cattco.org/real_property. Please note that the period for filing complaints on the above assessment has passed.

Value Tax Purpose Full Value Estimate Value Exemption Exemption Tax Purpose Full Value Estimate

PROPERTY TAXE	<u>ES</u>	m	% Change From	Taxable Assessed Value or Units	Rates per \$1000	
Taxing Purpose		Total Tax Levy	Prior Year		<u>or per Unit</u>	Tax Amount
County Tax - 2014		974,852	6.0	81,100.00	8.311893	674.09
Medicaid		572,071	-1.1	81,100.00	4.877657	395.58
Town Tax - 2014		470,669	0.5	81,100.00	4.008312	325.07
Delevan Fire	TOTAL	9,000	0.0	81,100.00	.386094	31.31
If 65 or over, and thi	s is your prima	ry residence, you may be				
eligible for a Sr. Citi	zen exemption.	You must apply by 3/1.				

Property description(s): 23 06 04

Penaity/Interest	Amount	<u> 1 otal Due</u>
0.00	1,426.05	1,426.05
14.26	1,426.05	1,440.31
28.52	1,426.05	1,454.57
	0.00 14.26	14.26 1,426.05

TOTAL TAXES DUE

28.52

\$1,426.05

001003

5.004-1-32

\$1,426.05

Apply For Third Party Notification By: 12/15/2014

1,454.57

CHECK BOX [] AND RETURN ENTIRE BILL FOR RECEIPT

Bill No. 2014 TOWN & COUNTY TAXES 044200 RECEIVER'S STUB Freedom Town of: Pay By: 01/31/2014 **Bank Code** 0.00 1,426.05 1,426.05 School: Yorkshire/pioneer 02/28/2014 14.26 1,426.05 1,440.31 Property Address: 11588 Bixby Hill Rd TOTAL TAXES DUE

03/31/2014

Regan Brian M 11588 Bixby Hill Rd Arcade, NY 14009



1,426.05

* For Fiscal Year 01/01/2014 to 12/31/2014

* Warrant Date 12/11/2013

Bill No. Sequence No.

001004

Page No.

890 1 of 1

MAKE CHECKS PAYABLE TO:

Freedom Tax Collector

Sandusky, NY 14133

716-492-0961 ext 1

1188 Eagle Street POB 89

TO PAY IN PERSON 1188 Eagle St Mon 9:00AM-1PM

Wed 1-4PM (Jan only)

Thurs 1-4PM (Jan only) & 6-9PM

Fri 9:00AM-1PM Sat 9:00AM - Noon

Yorkshire/pioneer School:

NYS Tax & Finance School District Code:

21,100

100.00

21,100

314 - Rural vac<10 Roll Sect. 1

SWIS S/B/L ADDRESS & LEGAL DESCRIPTION & CK DIGIT

Parcel Acreage: 9.80

22.002-2-2.4

Freedom

Ashcraft Rd

Account No.

Estimated State Aid:

Bank Code

044200

Address:

Town of:

CNTY 19,991,024

TOWN 101,000

PROPERTY TAXPAYER'S BILL OF RIGHTS

Reidel Sheryl

9416 Genesee Rd East Concord, NY 14055

The Total Assessed Value of this property is:

The Uniform Percentage of Value used to establish assessments in your municipality was: The assessor estimates the Full Market Value of this property as of July 1, 2012 was:

If you feel your assessment is too high, you have the right to seek a reduction in the future. For further information, please talk to your assessor or go to www.cattco.org/real_property. Please note that the period for filing complaints

on the above assessment has passed.

Exemption	Value	Tax Purpose	Full Value Estimate	Exemption	<u>Value</u>	Tax Purpose	Full Value Estimate

PROPERTY TAX	ES		% Change From	Taxable Assessed Value or Units	Rates per \$1000	
Taxing Purpose		Total Tax Levy	Prior Year	Tunusci i zisesseu Vuitue or einius	or per Unit	Tax Amount
County Tax - 2014		974,852	6.0	21,100.00	8.311893	175.38
Medicaid		572,071	-1.1	21,100.00	4.877657	102.92
Town Tax - 2014		470,669	0.5	21,100.00	4.008312	84.58
Delevan Fire	TOTAL	9,000	0.0	21,100.00	.386094	8.15
If 65 or over, and th	is is your prima	ry residence, you may be				
eligible for a Sr. Citizen exemption. You must apply by 3/1.						
For more information	on, call your ass	essor at 716/492-0961				

Property description(s): 18 06 04

renaity/interest	Amount	1 otal Due
0.00	371.03	371.03
3.71	371.03	374.74
7.42	371.03	378.45
	0.00 3.71	3.71 371.03

TOTAL TAXES DUE

\$371.03

Apply For Third Party Notification By: 12/15/2014

CHECK BOX [] AND RETURN ENTIRE BILL FOR RECEIPT

Bill No. 001004 2014 TOWN & COUNTY TAXES 044200 22.002-2-2.4 RECEIVER'S STUB Town of: Freedom 371.03 Bank Code Pay By: 01/31/2014 0.00 371.03 School: Yorkshire/pioneer 02/28/2014 3.71 371.03 374.74 Property Address: TOTAL TAXES DUE Ashcraft Rd 03/31/2014 7.42 371.03 378.45 \$371.03

Reidel Sheryl 9416 Genesee Rd East Concord, NY 14055



* For Fiscal Year 01/01/2014 to 12/31/2014

* Warrant Date 12/11/2013

Bill No. Sequence No.

24.65

001005

Page No. 1 of 1

891

MAKE CHECKS PAYABLE TO:

Freedom Tax Collector 1188 Eagle Street POB 89 Sandusky, NY 14133

716-492-0961 ext 1

TO PAY IN PERSON

1188 Eagle St Mon 9:00AM-1PM Wed 1-4PM (Jan only)

Thurs 1-4PM (Jan only) & 6-9PM

Fri 9:00AM-1PM Sat 9:00AM - Noon

Revnolds Kenneth Reynolds Gloria J 11574 Rte 98 Freedom, NY 14065

SWIS S/B/L ADDRESS & LEGAL DESCRIPTION & CK DIGIT

6.003-3-7.1 044200

Address: 11574 Sparks Rd

Town of: Freedom

School: Yorkshire/pioneer

NYS Tax & Finance School District Code:

240 - Rural res Roll Sect. 1

Parcel Acreage: Account No.

Bank Code

CNTY 19,991,024 **Estimated State Aid:** 110,600

100.00

110,600

TOWN 101,000

PROPERTY TAXPAYER'S BILL OF RIGHTS

The Total Assessed Value of this property is:

The Uniform Percentage of Value used to establish assessments in your municipality was: The assessor estimates the Full Market Value of this property as of July 1, 2012 was:

If you feel your assessment is too high, you have the right to seek a reduction in the future. For further information, please talk to your assessor or go to www.cattco.org/real_property. Please note that the period for filing complaints

on the above assessment has passed.

Value Tax Purpose Full Value Estimate Value Exemption Exemption Tax Purpose Full Value Estimate

PROPERTY TAXES <u>Taxing Purpose</u>	Total Tax Levy	% Change From <u>Prior Year</u>	Taxable Assessed Value or Units	Rates per \$1000 or per Unit	Tax Amount
County Tax - 2014	974,852	6.0	110,600.00	8.311893	919.30
Medicaid	572,071	-1.1	110,600.00	4.877657	539.47
Town Tax - 2014	470,669	0.5	110,600.00	4.008312	443.32
Arcade Fire TOTAL	51,819	8.6	110,600.00	.610259	67.49
Light TOTA	2,500	0.0	110,600.00	.245637	27.17
If 65 or over, and this is your primary residence, you may be					

Ff 630.00 Property description(s): 39 06 03

eligible for a Sr. Citizen exemption. You must apply by 3/1. For more information, call your assessor at 716/492-0961

PENALTY SCHEDULE	Penalty/Interest	Amount	Total Due	
Due By: 01/31/2014	0.00	1,996.75	1,996.75	
02/28/2014	19.97	1,996.75	2,016.72	
03/31/2014	39.94	1,996.75	2,036.69	

TOTAL TAXES DUE

\$1,996.75

Apply For Third Party Notification By: 12/15/2014

CHECK BOX [] AND RETURN ENTIRE BILL FOR RECEIPT

Bill No. 2014 TOWN & COUNTY TAXES 001005 044200 RECEIVER'S STUB 6.003-3-7.1 Town of: Freedom Pay By: 01/31/2014 **Bank Code** 0.00 1,996.75 1.996.75 School: Yorkshire/pioneer 02/28/2014 19.97 1,996.75 2,016.72 Property Address: TOTAL TAXES DUE 11574 Sparks Rd 03/31/2014 39.94 1,996.75 2,036.69 \$1,996.75

Reynolds Kenneth Reynolds Gloria J 11574 Rte 98 Freedom, NY 14065



* For Fiscal Year 01/01/2014 to 12/31/2014

* Warrant Date 12/11/2013

Bill No. Sequence No.

001006 892 1 of 1

Page No.

MAKE CHECKS PAYABLE TO:

Freedom Tax Collector 1188 Eagle Street POB 89 Sandusky, NY 14133

TO PAY IN PERSON

1188 Eagle St Mon 9:00AM-1PM Wed 1-4PM (Jan only)

Thurs 1-4PM (Jan only) & 6-9PM

Fri 9:00AM-1PM Sat 9:00AM - Noon

716-492-0961 ext 1

Revnolds Travis A Reynolds Lisa M 1470 Jones Rd

Freedom, NY 14065-9411

SWIS S/B/L ADDRESS & LEGAL DESCRIPTION & CK DIGIT

044200 6.003-3-7.2 Address: 1470 Jones Rd Town of: Freedom

Yorkshire/pioneer School:

NYS Tax & Finance School District Code:

210 - 1 Family Res Roll Sect. 1

Parcel Acreage: 1.10

Account No.

Bank Code

CNTY 19,991,024 **Estimated State Aid:**

95,000

100.00

95,000

TOWN 101,000

PROPERTY TAXPAYER'S BILL OF RIGHTS

The Total Assessed Value of this property is:

The Uniform Percentage of Value used to establish assessments in your municipality was:

The assessor estimates the Full Market Value of this property as of July 1, 2012 was:

If you feel your assessment is too high, you have the right to seek a reduction in the future. For further information, please talk to your assessor or go to www.cattco.org/real_property. Please note that the period for filing complaints on the above assessment has passed.

Value Tax Purpose Full Value Estimate Value Exemption Exemption Tax Purpose Full Value Estimate

PROPERTY TAX	<u>ES</u>		% Change From	Taxable Assessed Value or Units	Rates per \$1000	
Taxing Purpose		Total Tax Levy	Prior Year		or per Unit	Tax Amount
County Tax - 2014		974,852	6.0	95,000.00	8.311893	789.63
Medicaid		572,071	-1.1	95,000.00	4.877657	463.38
Town Tax - 2014		470,669	0.5	95,000.00	4.008312	380.79
Arcade Fire	TOTAL	51,819	8.6	95,000.00	.610259	57.97
Light	TOTAL	2,500	0.0	95,000.00	.245637	23.34
If 65 or over, and this is your primary residence, you may be						
eligible for a Sr. Citizen exemption. You must apply by 3/1.						

Property description(s): 39 06 03 Ff 270.00

For more information, call your assessor at 716/492-0961

PENALTY SCHEDULE	Penalty/Interest	Amount	Total Due
Due By: 01/31/2014	0.00	1,715.11	1,715.11
02/28/2014	17.15	1,715.11	1,732.26
03/31/2014	34.30	1.715.11	1.749.41

TOTAL TAXES DUE

\$1,715.11

Apply For Third Party Notification By: 12/15/2014

CHECK BOX [] AND RETURN ENTIRE BILL FOR RECEIPT

Bill No. 2014 TOWN & COUNTY TAXES 001006 044200 RECEIVER'S STUB 6.003-3-7.2 Freedom Town of: Pay By: 01/31/2014 **Bank Code** 0.00 1.715.11 1.715.11 School: Yorkshire/pioneer 02/28/2014 17.15 1,715.11 1,732.26 Property Address: 1470 Jones Rd TOTAL TAXES DUE 03/31/2014 34.30 1,715.11 1,749.41 \$1,715.11

Reynolds Travis A Reynolds Lisa M 1470 Jones Rd Freedom, NY 14065-9411



* For Fiscal Year 01/01/2014 to 12/31/2014

* Warrant Date 12/11/2013

Bill No. Sequence No.

001007 894

Page No. 1 of 1

MAKE CHECKS PAYABLE TO:

Freedom Tax Collector 1188 Eagle Street POB 89 Sandusky, NY 14133

716-492-0961 ext 1

TO PAY IN PERSON

1188 Eagle St Mon 9:00AM-1PM

Wed 1-4PM (Jan only)

Thurs 1-4PM (Jan only) & 6-9PM

Fri 9:00AM-1PM Sat 9:00AM - Noon

Rhoades Christopher & Sharo

1475 Center St

East Aurora, NY 14052

SWIS S/B/L ADDRESS & LEGAL DESCRIPTION & CK DIGIT

044200 6.003-1-30 Address: 11821 Rte 98 Town of: Freedom

Yorkshire/pioneer School:

NYS Tax & Finance School District Code:

68,000

100.00

68,000

280 - Res Multiple Roll Sect. 1 **Parcel Dimensions:** 185.00 X 167.00

Account No.

Bank Code

Estimated State Aid:

CNTY 19,991,024

TOWN 101,000

PROPERTY TAXPAYER'S BILL OF RIGHTS

The Total Assessed Value of this property is:

The Uniform Percentage of Value used to establish assessments in your municipality was: The assessor estimates the Full Market Value of this property as of July 1, 2012 was:

If you feel your assessment is too high, you have the right to seek a reduction in the future. For further information, please talk to your assessor or go to www.cattco.org/real_property. Please note that the period for filing complaints

on the above assessment has passed.

For more information, call your assessor at 716/492-0961

Value Tax Purpose Full Value Estimate Value Exemption Exemption Tax Purpose Full Value Estimate

PROPERTY TAXI Taxing Purpose	<u>ES</u>	Total Tax Levy	% Change From <u>Prior Year</u>	Taxable Assessed Value or Units	Rates per \$1000 or per Unit	Tax Amount
County Tax - 2014		974,852	6.0	68,000.00	8.311893	565.21
Medicaid		572,071	-1.1	68,000.00	4.877657	331.68
Town Tax - 2014		470,669	0.5	68,000.00	4.008312	272.57
Arcade Fire	TOTAL	51,819	8.6	68,000.00	.610259	41.50
If 65 or over, and this is your primary residence, you may be						
eligible for a Sr. Citizen exemption. You must apply by 3/1.						

Property description(s): 07 06 04

Trlr-Apt-Barn

PENALTY SCHEDULE	Penalty/Interest	<u>Amount</u>	Total Due
Due By: 01/31/2014	0.00	1,210.96	1,210.96
02/28/2014	12.11	1,210.96	1,223.07
03/31/2014	24.22	1,210.96	1,235.18

TOTAL TAXES DUE

\$1,210.96

Apply For Third Party Notification By: 12/15/2014

CHECK BOX [] AND RETURN ENTIRE BILL FOR RECEIPT

2014 TOWN & COUNTY TAXES RECEIVER'S STUB

Pay By: 01/31/2014

02/28/2014

03/31/2014

0.00 1.210.96 1.210.96 12.11 1,210.96 1,223.07 24.22 1,210.96 1,235.18

Bill No. 001007 044200 6.003-1-30

Bank Code

TOTAL TAXES DUE

\$1,210.96

Rhoades Christopher & Sharo

Freedom

Yorkshire/pioneer

11821 Rte 98

1475 Center St East Aurora, NY 14052

Town of:

School:



* For Fiscal Year 01/01/2014 to 12/31/2014

* Warrant Date 12/11/2013

Bill No. Sequence No.

5.60

001008

Page No.

SWIS S/B/L ADDRESS & LEGAL DESCRIPTION & CK DIGIT TO PAY IN PERSON

MAKE CHECKS PAYABLE TO:

Freedom Tax Collector 1188 Eagle Street POB 89 Sandusky, NY 14133

716-492-0961 ext 1

1188 Eagle St Mon 9:00AM-1PM

Wed 1-4PM (Jan only)

Thurs 1-4PM (Jan only) & 6-9PM

Fri 9:00AM-1PM Sat 9:00AM - Noon

Rhoads Russell 11925 North Rd Freedom, NY 14065

6.004-1-4.12 044200

Address: 11925 North Rd Town of: Freedom

Yorkshire/pioneer School:

NYS Tax & Finance School District Code:

67,800

100.00

67,800

270 - Mfg housing Roll Sect. 1

Parcel Acreage:

Account No.

Bank Code

Estimated State Aid:

CNTY 19,991,024

TOWN 101,000

PROPERTY TAXPAYER'S BILL OF RIGHTS

The Total Assessed Value of this property is:

For more information, call your assessor at 716/492-0961

The Uniform Percentage of Value used to establish assessments in your municipality was:

The assessor estimates the Full Market Value of this property as of July 1, 2012 was:

If you feel your assessment is too high, you have the right to seek a reduction in the future. For further information, please talk to your assessor or go to www.cattco.org/real_property. Please note that the period for filing complaints on the above assessment has passed.

Value Tax Purpose Full Value Estimate Value Exemption Exemption Tax Purpose Full Value Estimate

PROPERTY TAXI	ES		% Change From	Taxable Assessed Value or Units	Rates per \$1000	
Taxing Purpose		Total Tax Levy	Prior Year	Tunusci i zisesseu Vuitue or einius	or per Unit	Tax Amount
County Tax - 2014		974,852	6.0	67,800.00	8.311893	563.55
Medicaid		572,071	-1.1	67,800.00	4.877657	330.71
Town Tax - 2014		470,669	0.5	67,800.00	4.008312	271.76
Arcade Fire	TOTAL	51,819	8.6	67,800.00	.610259	41.38
If 65 or over, and this is your primary residence, you may be						
eligible for a Sr. Citizen exemption. You must apply by 3/1.						

Property description(s): 16 06 03

Freedom

Yorkshire/pioneer

11925 North Rd

Ff 170.60

PENALTY SCHEDULE	Penalty/Interest	Amount	Total Due	
Due By: 01/31/2014	0.00	1,207.40	1,207.40	
02/28/2014	12.07	1,207.40	1,219.47	
03/31/2014	24.15	1,207.40	1,231.55	

TOTAL TAXES DUE

\$1,207.40

Apply For Third Party Notification By: 12/15/2014

CHECK BOX [] AND RETURN ENTIRE BILL FOR RECEIPT

2014 TOWN & COUNTY TAXES RECEIVER'S STUB

Pay By: 01/31/2014 0.00 1,207,40 02/28/2014 12.07 1,207.40 03/31/2014 24.15 1,207.40

1,207,40 1,219.47 1,231.55

Bill No. 001008 044200 6.004-1-4.12

Bank Code

TOTAL TAXES DUE

\$1,207.40

Rhoads Russell 11925 North Rd Freedom, NY 14065

Town of:

School:



* For Fiscal Year 01/01/2014 to 12/31/2014

* Warrant Date 12/11/2013

Bill No. Sequence No.

001009

Page No.

896 1 of 1

MAKE CHECKS PAYABLE TO:

Freedom Tax Collector 1188 Eagle Street POB 89 Sandusky, NY 14133

716-492-0961 ext 1

TO PAY IN PERSON

1188 Eagle St Mon 9:00AM-1PM Wed 1-4PM (Jan only)

Thurs 1-4PM (Jan only) & 6-9PM

Fri 9:00AM-1PM Sat 9:00AM - Noon

Rice Richard J Rice Janet A 6304 Genesee St Lancaster, NY 14086

SWIS S/B/L ADDRESS & LEGAL DESCRIPTION & CK DIGIT

14.002-1-2.6 044200 Address: North Rd Town of: Freedom

Yorkshire/pioneer School:

NYS Tax & Finance School District Code:

38,900

100.00

322 - Rural vac>10 Roll Sect. 1 Parcel Acreage: 35.00

Account No. 1552

Bank Code

Estimated State Aid:

CNTY 19,991,024

TOWN 101,000

PROPERTY TAXPAYER'S BILL OF RIGHTS

The Total Assessed Value of this property is:

For more information, call your assessor at 716/492-0961

The Uniform Percentage of Value used to establish assessments in your municipality was:

The assessor estimates the Full Market Value of this property as of July 1, 2012 was: 38,900 If you feel your assessment is too high, you have the right to seek a reduction in the future. For further information,

please talk to your assessor or go to www.cattco.org/real_property. Please note that the period for filing complaints on the above assessment has passed.

Value Tax Purpose Full Value Estimate Value Exemption Exemption Tax Purpose Full Value Estimate

PROPERTY TAX Taxing Purpose	<u>ES</u>	Total Tax Levy	% Change From <u>Prior Year</u>	Taxable Assessed Value or Units	Rates per \$1000 or per Unit	Tax Amount
County Tax - 2014		974,852	6.0	38,900.00	8.311893	323.33
Medicaid		572,071	-1.1	38,900.00	4.877657	189.74
Town Tax - 2014		470,669	0.5	38,900.00	4.008312	155.92
Arcade Fire	TOTAL	51,819	8.6	38,900.00	.610259	23.74
If 65 or over, and th	nis is your prima	ry residence, you may be				
eligible for a Sr. Cit	tizen exemption.	You must apply by 3/1.				

Property description(s): 14/15 06 03

Penaity/Interest	Amount	<u> 1 otal Due</u>
0.00	692.73	692.73
6.93	692.73	699.66
13.85	692.73	706.58
	0.00 6.93	0.00 692.73 6.93 692.73

TOTAL TAXES DUE

\$692.73

Apply For Third Party Notification By: 12/15/2014

CHECK BOX [] AND RETURN ENTIRE BILL FOR RECEIPT

Bill No. 001009 2014 TOWN & COUNTY TAXES 044200 14.002-1-2.6 RECEIVER'S STUB Town of: Freedom **Bank Code** Pay By: 01/31/2014 0.00 692.73 692.73 School: Yorkshire/pioneer 02/28/2014 6.93 692.73 699.66 Property Address: TOTAL TAXES DUE North Rd 03/31/2014 692.73 706.58 13.85 \$692.73

Rice Richard J Rice Janet A 6304 Genesee St Lancaster, NY 14086



* For Fiscal Year 01/01/2014 to 12/31/2014

* Warrant Date 12/11/2013

Bill No. Sequence No.

001010 897

Page No.

1 of 1

MAKE CHECKS PAYABLE TO:

Freedom Tax Collector 1188 Eagle Street POB 89 Sandusky, NY 14133

716-492-0961 ext 1

TO PAY IN PERSON

1188 Eagle St Mon 9:00AM-1PM

Wed 1-4PM (Jan only)

Thurs 1-4PM (Jan only) & 6-9PM

Fri 9:00AM-1PM Sat 9:00AM - Noon

Richards Todd Richards Leanne

11269 Brown School House Rd

Freedom, NY 14065

SWIS S/B/L ADDRESS & LEGAL DESCRIPTION & CK DIGIT

13.002-1-20.6 044200

Address: 11269 Brown School house Rd

Town of: Freedom

School: Yorkshire/pioneer

NYS Tax & Finance School District Code:

210 - 1 Family Res Roll Sect. 1

3.25

Parcel Acreage:

Account No.

Bank Code

CNTY 19,991,024 **Estimated State Aid:**

125,000

100.00

TOWN 101,000

PROPERTY TAXPAYER'S BILL OF RIGHTS

The Total Assessed Value of this property is:

The Uniform Percentage of Value used to establish assessments in your municipality was:

The assessor estimates the Full Market Value of this property as of July 1, 2012 was: 125,000 If you feel your assessment is too high, you have the right to seek a reduction in the future. For further information, please talk to your assessor or go to www.cattco.org/real_property. Please note that the period for filing complaints

on the above assessment has passed.

For more information, call your assessor at 716/492-0961

Value Tax Purpose Full Value Estimate Value Exemption Exemption Tax Purpose Full Value Estimate

PROPERTY TAXES Taxing Purpose		Total Tax Levy	% Change From <u>Prior Year</u>	Taxable Assessed Value or Units	Rates per \$1000 or per Unit	Tax Amount
County Tax - 2014		974,852	6.0	125,000.00	8.311893	1,038.99
Medicaid		572,071	-1.1	125,000.00	4.877657	609.71
Town Tax - 2014		470,669	0.5	125,000.00	4.008312	501.04
Arcade Fire T	OTAL	51,819	8.6	125,000.00	.610259	76.28
If 65 or over, and this is your primary residence, you may be						
eligible for a Sr. Citizen exemption. You must apply by 3/1.						

PENALTY SCHEDULE	Penalty/Interest	Amount	Total Due	TOTAL TAVECDIE
Due By: 01/31/2014	0.00	2,226.02	2,226.02	TOTAL TAXES DUE
02/28/2014	22.26	2,226.02	2,248.28	
03/31/2014	44.52	2,226.02	2,270.54	

\$2,226.02

001010

Apply For Third Party Notification By: 12/15/2014

CHECK BOX [] AND RETURN ENTIRE BILL FOR RECEIPT

Bill No. 2014 TOWN & COUNTY TAXES 044200 13.002-1-20.6 RECEIVER'S STUB Freedom Pay By: 01/31/2014 **Bank Code** 0.00 2,226.02 2,226.02 Yorkshire/pioneer

02/28/2014 22.26 2,226.02 2,248.28 Property Address: 11269 Brown School house Rd TOTAL TAXES DUE 03/31/2014 44.52 2,226.02 2,270.54 \$2,226.02

Richards Todd Richards Leanne 11269 Brown School House Rd Freedom, NY 14065

Town of:

School:



* For Fiscal Year 01/01/2014 to 12/31/2014

* Warrant Date 12/11/2013

Bill No. Sequence No.

001011

Page No.

898 1 of 1

MAKE CHECKS PAYABLE TO:

Freedom Tax Collector 1188 Eagle Street POB 89 Sandusky, NY 14133

716-492-0961 ext 1

TO PAY IN PERSON

Wed 1-4PM (Jan only)

Thurs 1-4PM (Jan only) & 6-9PM

1188 Eagle St Mon 9:00AM-1PM

Fri 9:00AM-1PM Sat 9:00AM - Noon

Richards Todd Richards Leanne

11269 Brown School House Rd

Freedom, NY 14065

SWIS S/B/L ADDRESS & LEGAL DESCRIPTION & CK DIGIT

13.002-1-20.7 044200

Address: Brown School House Rd

Town of: Freedom

Yorkshire/pioneer School:

NYS Tax & Finance School District Code:

312 - Vac w/imprv Roll Sect. 1

8.60

Parcel Acreage:

Account No.

Bank Code

CNTY 19,991,024 **Estimated State Aid:** 36,600

100.00

36,600

TOWN 101,000

PROPERTY TAXPAYER'S BILL OF RIGHTS

The Total Assessed Value of this property is:

The Uniform Percentage of Value used to establish assessments in your municipality was: The assessor estimates the Full Market Value of this property as of July 1, 2012 was:

If you feel your assessment is too high, you have the right to seek a reduction in the future. For further information, please talk to your assessor or go to www.cattco.org/real_property. Please note that the period for filing complaints

on the above assessment has passed.

For more information, call your assessor at 716/492-0961

Value Tax Purpose Full Value Estimate Value Exemption Exemption Tax Purpose Full Value Estimate

PROPERTY TAXES		% Change From	Taxable Assessed Value or Units	Rates per \$1000		
Taxing Purpose	Total Tax Levy	Prior Year		or per Unit	Tax Amount	
County Tax - 2014	974,852	6.0	36,600.00	8.311893	304.22	
Medicaid	572,071	-1.1	36,600.00	4.877657	178.52	
Town Tax - 2014	470,669	0.5	36,600.00	4.008312	146.70	
Arcade Fire TOTAL	51,819	8.6	36,600.00	.610259	22.34	
If 65 or over, and this is your primary residence, you may be						
eligible for a Sr. Citizen exemption. You must apply by 3/1.						

PENALT	Y SCHEDULE	Penalty/Interest	Amount	Total Due
Due By:	01/31/2014	0.00	651.78	651.78
	02/28/2014	6.52	651.78	658.30
	03/31/2014	13.04	651.78	664.82

TOTAL TAXES DUE

\$651.78

Apply For Third Party Notification By: 12/15/2014

CHECK BOX [] AND RETURN ENTIRE BILL FOR RECEIPT

2014 TOWN & COUNTY TAXES RECEIVER'S STUB

Pay By: 01/31/2014 0.00 651.78 651.78 02/28/2014 6.52 651.78 03/31/2014 13.04 651.78

658.30 664.82

Bill No.

Bank Code

TOTAL TAXES DUE \$651.78

044200 13.002-1-20.7

001011

Richards Todd Richards Leanne 11269 Brown School House Rd Freedom, NY 14065

Town of:

School:

Property Address:

Freedom

Yorkshire/pioneer

Brown School House Rd



* For Fiscal Year 01/01/2014 to 12/31/2014

* Warrant Date 12/11/2013

Bill No. Sequence No.

001012

Page No.

899 1 of 1

MAKE CHECKS PAYABLE TO:

Freedom Tax Collector 1188 Eagle Street POB 89 Sandusky, NY 14133

716-492-0961 ext 1

TO PAY IN PERSON

1188 Eagle St Mon 9:00AM-1PM Wed 1-4PM (Jan only)

Thurs 1-4PM (Jan only) & 6-9PM

Fri 9:00AM-1PM Sat 9:00AM - Noon

Richart Robert Maggione Wendy 5021 Kraus Rd Clarence, NY 14031

SWIS S/B/L ADDRESS & LEGAL DESCRIPTION & CK DIGIT

23.002-1-4 044200 Address: Osmum Rd Town of: Freedom Cuba-Rush Cent School:

NYS Tax & Finance School District Code:

100.00

31.900

322 - Rural vac>10 Roll Sect. 1

Parcel Acreage: 24.45

Account No.

Bank Code

Estimated State Aid:

CNTY 19,991,024

TOWN 101,000 31.900

PROPERTY TAXPAYER'S BILL OF RIGHTS The Total Assessed Value of this property is:

The Uniform Percentage of Value used to establish assessments in your municipality was: The assessor estimates the Full Market Value of this property as of July 1, 2012 was:

If you feel your assessment is too high, you have the right to seek a reduction in the future. For further information, please talk to your assessor or go to www.cattco.org/real_property. Please note that the period for filing complaints

on the above assessment has passed.

For more information, call your assessor at 716/492-0961

Value Tax Purpose Full Value Estimate Value Exemption Exemption Tax Purpose Full Value Estimate

PROPERTY TAXES Taxing Purpose	Total Tax Levy	% Change From Prior Year	Taxable Assessed Value or Units	Rates per \$1000 or per Unit	Tax Amount	
	074.052	<u> </u>	21 000 00	·		
County Tax - 2014	974,852	6.0	31,900.00	8.311893	265.15	
Medicaid	572,071	-1.1	31,900.00	4.877657	155.60	
Town Tax - 2014	470,669	0.5	31,900.00	4.008312	127.87	
Famersville Fire TOTAL	20,463	15.3	31,900.00	1.016363	32.42	
If 65 or over, and this is your primary residence, you may be						
eligible for a Sr. Citizen exemption. You must apply by 3/1.						

Property description(s): 02 06 03

Penalty/Interest	Amount	<u> 1 otal Due</u>
0.00	581.04	581.04
5.81	581.04	586.85
11.62	581.04	592.66
	0.00 5.81	0.00 581.04 5.81 581.04

TOTAL TAXES DUE

\$581.04

Apply For Third Party Notification By: 12/15/2014

CHECK BOX [] AND RETURN ENTIRE BILL FOR RECEIPT

Bill No. 001012 2014 TOWN & COUNTY TAXES 044200 RECEIVER'S STUB 23.002-1-4 Freedom Town of: Pay By: 01/31/2014 **Bank Code** 0.00 581.04 581.04 School: Cuba-Rush Cent 02/28/2014 5.81 581.04 586.85 Property Address: Osmum Rd TOTAL TAXES DUE 03/31/2014 581.04 592.66 11.62 \$581.04

Richart Robert Maggione Wendy 5021 Kraus Rd Clarence, NY 14031



* For Fiscal Year 01/01/2014 to 12/31/2014

* Warrant Date 12/11/2013

Bill No. Sequence No.

001013

Page No.

900 1 of 1

MAKE CHECKS PAYABLE TO:

Freedom Tax Collector 1188 Eagle Street POB 89 Sandusky, NY 14133

716-492-0961 ext 1

TO PAY IN PERSON

1188 Eagle St Mon 9:00AM-1PM

Wed 1-4PM (Jan only)

Thurs 1-4PM (Jan only) & 6-9PM

Fri 9:00AM-1PM Sat 9:00AM - Noon

Ring Revocable Trust Donalene Ring 3208 Gulfview Rd Sebring, FL 33875

SWIS S/B/L ADDRESS & LEGAL DESCRIPTION & CK DIGIT

044200 14.003-1-4

Address: 11016 Maple Grove Rd

Town of: Freedom

School: Yorkshire/pioneer

NYS Tax & Finance School District Code:

240 - Rural res Roll Sect. 1

184.85

Parcel Acreage: 0307

Account No.

Bank Code

CNTY 19,991,024

TOWN 101,000

PROPERTY TAXPAYER'S BILL OF RIGHTS

The Total Assessed Value of this property is:

263,000

Estimated State Aid:

The Uniform Percentage of Value used to establish assessments in your municipality was: 100.00 The assessor estimates the Full Market Value of this property as of July 1, 2012 was: 263,000

If you feel your assessment is too high, you have the right to seek a reduction in the future. For further information, please talk to your assessor or go to www.cattco.org/real_property. Please note that the period for filing complaints

on the above assessment has passed.

Exemption	<u>Value</u>	Tax Purpose	Full Value Estimate	Exemption	Value	Tax Purpose	Full Value Estimate
------------------	--------------	-------------	---------------------	------------------	-------	-------------	---------------------

PROPERTY TAXES Taxing Purpose	<u>S</u>	Total Tax Levy	% Change From <u>Prior Year</u>	Taxable Assessed Value or Units	Rates per \$1000 or per Unit	Tax Amount
County Tax - 2014		974,852	6.0	263,000.00	8.311893	2,186.03
Medicaid		572,071	-1.1	263,000.00	4.877657	1,282.82
Town Tax - 2014		470,669	0.5	263,000.00	4.008312	1,054.19
Arcade Fire	TOTAL	51,819	8.6	263,000.00	.610259	160.50
If 65 or over, and this is your primary residence, you may be						
eligible for a Sr. Citizen exemption. You must apply by 3/1.						
For more information, call your assessor at 716/492-0961						

Property description(s): 36 06 03

Ff 3335.00

Total Due
4,683.54
4,730.38
4,777.21

TOTAL TAXES DUE

\$4,683.54

Apply For Third Party Notification By: 12/15/2014

CHECK BOX [] AND RETURN ENTIRE BILL FOR RECEIPT

2014 TOWN & COUNTY TAXES RECEIVER'S STUB

Bill No. 001013 044200 14.003-1-4

Bank Code

Freedom School: Yorkshire/pioneer Property Address: 11016 Maple Grove Rd

Pay By: 01/31/2014 0.00 4.683.54 4.683.54 02/28/2014 46.84 4,683.54 4,730.38 03/31/2014 93.67 4,683.54 4,777.21

TOTAL TAXES DUE

\$4,683.54

Ring Revocable Trust Donalene Ring 3208 Gulfview Rd Sebring, FL 33875

Town of:



* For Fiscal Year 01/01/2014 to 12/31/2014

* Warrant Date 12/11/2013

Bill No. Sequence No.

001014 901 1 of 1

Page No.

MAKE CHECKS PAYABLE TO:

Freedom Tax Collector 1188 Eagle Street POB 89 Sandusky, NY 14133

716-492-0961 ext 1

TO PAY IN PERSON

1188 Eagle St Mon 9:00AM-1PM Wed 1-4PM (Jan only)

Thurs 1-4PM (Jan only) & 6-9PM

Fri 9:00AM-1PM Sat 9:00AM - Noon

Ritter Larry A Ritter April K 11605 Ritter Ln Freedom, NY 14065

SWIS S/B/L ADDRESS & LEGAL DESCRIPTION & CK DIGIT

044200 6.003-2-40.10 Address: 11605 Ritter Ln Freedom

School: Yorkshire/pioneer

NYS Tax & Finance School District Code:

100,800

100.00

100,800

210 - 1 Family Res Roll Sect. 1
Parcel Acreage: 4.45

Parcel Acreage: Account No. 1178

Bank Code

Estimated State Aid:

CNTY 19,991,024

TOWN 101,000

PROPERTY TAXPAYER'S BILL OF RIGHTS

The Total Assessed Value of this property is:

The **Uniform Percentage of Value** used to establish assessments in your municipality was:

The assessor estimates the **Full Market Value** of this property **as of July 1, 2012 was:**

If you feel your assessment is too high, you have the right to seek a reduction in the future. For further information, please talk to your assessor or go to www.cattco.org/real_property. Please note that the period for filing complaints

on the above assessment has passed.

Exemption	Value	Tax Purpose	Full Value Estimate	Exemption	Value	Tax Purpose	Full Value Estimate
Exchiption	v aruc	Tux Turpose	I dii value Estillate	Excliption	v aruc	Tax Turpose	Tull value Estillate

PROPERTY TAX Taxing Purpose	<u>ES</u>	Total Tax Levy	% Change From <u>Prior Year</u>	Taxable Assessed Value or Units	Rates per \$1000 or per Unit	Tax Amount	
County Tax - 2014		974.852	6.0	100.800.00	8.311893	837.84	
Medicaid		572,071	-1.1	100,800.00	4.877657	491.67	
Town Tax - 2014		470,669	0.5	100,800.00	4.008312	404.04	
School Relevy						1,080.91	
Arcade Fire	TOTAL	51,819	8.6	100,800.00	.610259	61.51	
If 65 or over, and this is your primary residence, you may be							
eligible for a Sr. Citizen exemption. You must apply by 3/1.							
For more information	For more information, call your assessor at 716/492-0961						

Property description(s): 07 06 04

renaity/interest	Amount	Total Due
0.00	2,875.97	2,875.97
28.76	2,875.97	2,904.73
57.52	2,875.97	2,933.49
	0.00 28.76	0.00 2,875.97 28.76 2,875.97

TOTAL TAXES DUE

\$2,875.97

Apply For Third Party Notification By: 12/15/2014



Taxes paid by _____CA CH

CHECK BOX [] AND RETURN ENTIRE BILL FOR RECEIPT

Bill No. 001014 2014 TOWN & COUNTY TAXES 044200 6.003-2-40.10 RECEIVER'S STUB Town of: Freedom Pay By: 01/31/2014 **Bank Code** 0.00 2,875.97 2,875.97 School: Yorkshire/pioneer 02/28/2014 28.76 2,875.97 2,904.73 Property Address: 11605 Ritter Ln TOTAL TAXES DUE 03/31/2014 57.52 2,875.97 2,933.49 \$2,875.97

Ritter Larry A Ritter April K 11605 Ritter Ln Freedom, NY 14065



* For Fiscal Year 01/01/2014 to 12/31/2014

* Warrant Date 12/11/2013

Bill No. Sequence No.

1.35

001016

1 of 1

902

Page No.

MAKE CHECKS PAYABLE TO:

Freedom Tax Collector 1188 Eagle Street POB 89 Sandusky, NY 14133

716-492-0961 ext 1

TO PAY IN PERSON

1188 Eagle St Mon 9:00AM-1PM Wed 1-4PM (Jan only)

Thurs 1-4PM (Jan only) & 6-9PM

Fri 9:00AM-1PM Sat 9:00AM - Noon

Ritter Samuel Ritter Jessie Matthew Davidson 11621 Ritter Ln Freedom, NY 14065

SWIS S/B/L ADDRESS & LEGAL DESCRIPTION & CK DIGIT

6.003-2-40.4 044200 Address: 11621 Ritter Ln Town of: Freedom

Yorkshire/pioneer School:

NYS Tax & Finance School District Code:

82,900

100.00

82,900

210 - 1 Family Res Roll Sect. 1

Parcel Acreage:

Account No.

Bank Code

Estimated State Aid:

CNTY 19,991,024

TOWN 101,000

PROPERTY TAXPAYER'S BILL OF RIGHTS

The Total Assessed Value of this property is:

The Uniform Percentage of Value used to establish assessments in your municipality was: The assessor estimates the Full Market Value of this property as of July 1, 2012 was:

If you feel your assessment is too high, you have the right to seek a reduction in the future. For further information, please talk to your assessor or go to www.cattco.org/real_property. Please note that the period for filing complaints

on the above assessment has passed.

For more information, call your assessor at 716/492-0961

Value Tax Purpose Full Value Estimate Value Exemption Exemption Tax Purpose Full Value Estimate

PROPERTY TAXE	<u>ES</u>		% Change From	Taxable Assessed Value or Units	Rates per \$1000	
Taxing Purpose		Total Tax Levy	Prior Year		or per Unit	Tax Amount
County Tax - 2014		974,852	6.0	82,900.00	8.311893	689.06
Medicaid		572,071	-1.1	82,900.00	4.877657	404.36
Town Tax - 2014		470,669	0.5	82,900.00	4.008312	332.29
Arcade Fire	TOTAL	51,819	8.6	82,900.00	.610259	50.59
If 65 or over, and this is your primary residence, you may be						
eligible for a Sr. Citizen exemption. You must apply by 3/1.						

Property description(s): 07 06 04

Penaity/Interest	<u>Amount</u>	<u> 1 otai Due</u>
0.00	1,476.30	1,476.30
14.76	1,476.30	1,491.06
29.53	1,476.30	1,505.83
	0.00 14.76	0.00 1,476.30 14.76 1,476.30

TOTAL TAXES DUE

\$1,476.30

Apply For Third Party Notification By: 12/15/2014

CHECK BOX [] AND RETURN ENTIRE BILL FOR RECEIPT

Bill No. 2014 TOWN & COUNTY TAXES 001016 044200 6.003-2-40.4 RECEIVER'S STUB Town of: Freedom Pay By: 01/31/2014 **Bank Code** 0.00 1,476.30 1,476.30 School: Yorkshire/pioneer 02/28/2014 14.76 1,476.30 1,491.06 Property Address: 11621 Ritter Ln TOTAL TAXES DUE 03/31/2014 29.53 1,476.30 1,505.83 \$1,476.30

Ritter Samuel Ritter Jessie Matthew Davidson 11621 Ritter Ln Freedom, NY 14065



* For Fiscal Year 01/01/2014 to 12/31/2014

* Warrant Date 12/11/2013

Bill No. Sequence No.

Page No.

001017 904 1 of 1

MAKE CHECKS PAYABLE TO:

Freedom Tax Collector 1188 Eagle Street POB 89 Sandusky, NY 14133

716-492-0961 ext 1

TO PAY IN PERSON

1188 Eagle St Mon 9:00AM-1PM Wed 1-4PM (Jan only)

Thurs 1-4PM (Jan only) & 6-9PM

Fri 9:00AM-1PM Sat 9:00AM - Noon

Roberts Lori 465 74th St

Niagra Falls, NY 14304

SWIS S/B/L ADDRESS & LEGAL DESCRIPTION & CK DIGIT

14.004-1-18.11 044200

Address: East County Line /Tower R

Town of: Freedom Cuba-Rush Cent School:

NYS Tax & Finance School District Code:

15.500

100.00

15.500

314 - Rural vac<10 Roll Sect. 1

5.40

Parcel Acreage: Account No.

Bank Code

Estimated State Aid:

CNTY 19,991,024

TOWN 101,000

PROPERTY TAXPAYER'S BILL OF RIGHTS

The Total Assessed Value of this property is:

The Uniform Percentage of Value used to establish assessments in your municipality was:

The assessor estimates the Full Market Value of this property as of July 1, 2012 was:

If you feel your assessment is too high, you have the right to seek a reduction in the future. For further information, please talk to your assessor or go to www.cattco.org/real_property. Please note that the period for filing complaints on the above assessment has passed.

Value Tax Purpose Full Value Estimate Value Exemption Exemption Tax Purpose Full Value Estimate

PROPERTY TAX Taxing Purpose	<u>XES</u>	Total Tax Levy	% Change From Prior Year	Taxable Assessed Value or Units	Rates per \$1000 or per Unit	Tax Amount
County Tax - 2014	1	974.852	6.0	15,500.00	8.311893	128.83
Medicaid	•	572,071	-1.1	15,500.00	4.877657	75.60
Town Tax - 2014		470,669	0.5	15,500.00	4.008312	62.13
Arcade Fire	TOTAL	51,819	8.6	15,500.00	.610259	9.46
If 65 or over, and this is your primary residence, you may be						
eligible for a Sr. Citizen exemption. You must apply by 3/1.						
For more information, call your assessor at 716/492-0961						

Property description(s): 02/	03 06 03 L/p	704-557	Ff 660.00
PENALTY SCHEDULE	Penalty/Interest	Amount	Total Due
Due By: 01/31/2014	0.00	276.02	276.02
02/28/2014	2.76	276.02	278.78
03/31/2014	5.52	276.02	281.54

TOTAL TAXES DUE

\$276.02

Apply For Third Party Notification By: 12/15/2014

CHECK BOX [] AND RETURN ENTIRE BILL FOR RECEIPT

Bill No. 001017 2014 TOWN & COUNTY TAXES 044200 14.004-1-18.11 RECEIVER'S STUB Freedom Town of: Pay By: 01/31/2014 **Bank Code** 0.00 276.02 276.02 School: Cuba-Rush Cent 02/28/2014 2.76 276.02 278.78 Property Address: TOTAL TAXES DUE East County Line /Tower R 03/31/2014 5.52 276.02 281.54 \$276.02

Roberts Lori 465 74th St Niagra Falls, NY 14304



* For Fiscal Year 01/01/2014 to 12/31/2014

* Warrant Date 12/11/2013

Bill No. Sequence No.

001018 906

Page No.

1 of 1

MAKE CHECKS PAYABLE TO:

Freedom Tax Collector 1188 Eagle Street POB 89 Sandusky, NY 14133

716-492-0961 ext 1

TO PAY IN PERSON

1188 Eagle St Mon 9:00AM-1PM Wed 1-4PM (Jan only)

Thurs 1-4PM (Jan only) & 6-9PM

Fri 9:00AM-1PM Sat 9:00AM - Noon

Roblee Donald C 10455 Sandbank Rd Freedom, NY 14065

SWIS S/B/L ADDRESS & LEGAL DESCRIPTION & CK DIGIT

23.001-1-5.1 044200

Address: 10455 Sandbank Rd

Town of: Freedom

School: Yorkshire/pioneer

NYS Tax & Finance School District Code:

14,900

100.00

14,900

314 - Rural vac<10 Roll Sect. 1

5.05

Parcel Acreage:

Account No.

Estimated State Aid:

Bank Code

CNTY 19,991,024

TOWN 101,000

PROPERTY TAXPAYER'S BILL OF RIGHTS

The Total Assessed Value of this property is:

The Uniform Percentage of Value used to establish assessments in your municipality was:

The assessor estimates the Full Market Value of this property as of July 1, 2012 was:

If you feel your assessment is too high, you have the right to seek a reduction in the future. For further information, please talk to your assessor or go to www.cattco.org/real_property. Please note that the period for filing complaints on the above assessment has passed.

Value Tax Purpose Full Value Estimate Value Exemption Exemption Tax Purpose Full Value Estimate

PROPERTY TAXES	<u>S</u>		% Change From	Taxable Assessed Value or Units	Rates per \$1000	
Taxing Purpose		Total Tax Levy	Prior Year	1	or per Unit	Tax Amount
County Tax - 2014		974,852	6.0	14,900.00	8.311893	123.85
Medicaid		572,071	-1.1	14,900.00	4.877657	72.68
Town Tax - 2014		470,669	0.5	14,900.00	4.008312	59.72
Famersville Fire	TOTAL	20,463	15.3	14,900.00	1.016363	15.14
If 65 or over, and this is your primary residence, you may be						
eligible for a Sr. Citizen exemption. You must apply by 3/1.						
For more information, call your assessor at 716/492-0961						

Property description(s): 34 06 03

PENALTY SCHEDULE	renaity/interest	Amount	Total Due
Due By: 01/31/2014	0.00	271.39	271.39
02/28/2014	2.71	271.39	274.10
03/31/2014	5.43	271.39	276.82

TOTAL TAXES DUE

\$271.39

Apply For Third Party Notification By: 12/15/2014

Yorkshire/pioneer

10455 Sandbank Rd

274.10

276.82

CHECK BOX [] AND RETURN ENTIRE BILL FOR RECEIPT

2014 TOWN & COUNTY TAXES RECEIVER'S STUB Town of: Freedom

Pay By: 01/31/2014 02/28/2014 2.71

03/31/2014

271.39 271.39 271.39 Bill No.

001018 044200 23.001-1-5.1

Bank Code 0.00 271.39

5.43

TOTAL TAXES DUE \$271.39

Roblee Donald C 10455 Sandbank Rd Freedom, NY 14065

School:



* For Fiscal Year 01/01/2014 to 12/31/2014

* Warrant Date 12/11/2013

Bill No. Sequence No.

001020 907

Page No.

1 of 1

MAKE CHECKS PAYABLE TO:

Freedom Tax Collector 1188 Eagle Street POB 89 Sandusky, NY 14133

716-492-0961 ext 1

TO PAY IN PERSON

1188 Eagle St Mon 9:00AM-1PM Wed 1-4PM (Jan only)

Thurs 1-4PM (Jan only) & 6-9PM

Fri 9:00AM-1PM Sat 9:00AM - Noon

Roblee Jory M Roblee Kevin P 10019 Galen Hill Rd Freedom, NY 14065

SWIS S/B/L ADDRESS & LEGAL DESCRIPTION & CK DIGIT

14.003-1-11.2 044200 Address: Sandbank Rd Town of: Freedom

Yorkshire/pioneer School:

NYS Tax & Finance School District Code:

36,800

100.00

36,800

105 - Vac farmland Roll Sect. 1

Parcel Acreage: 25.00 Account No. 1586

Bank Code

CNTY 19,991,024 **Estimated State Aid:**

TOWN 101,000

PROPERTY TAXPAYER'S BILL OF RIGHTS

The Total Assessed Value of this property is:

The Uniform Percentage of Value used to establish assessments in your municipality was: The assessor estimates the Full Market Value of this property as of July 1, 2012 was:

If you feel your assessment is too high, you have the right to seek a reduction in the future. For further information, please talk to your assessor or go to www.cattco.org/real_property. Please note that the period for filing complaints on the above assessment has passed.

For more information, call your assessor at 716/492-0961

Value Tax Purpose Full Value Estimate Value Exemption Exemption Tax Purpose Full Value Estimate

PROPERTY TAXES <u>Taxing Purpose</u>	Total Tax Levy	% Change From <u>Prior Year</u>	Taxable Assessed Value or Units	Rates per \$1000 or per Unit	Tax Amount
County Tax - 2014	974,852	6.0	36,800.00	8.311893	305.88
Medicaid	572,071	-1.1	36,800.00	4.877657	179.50
Town Tax - 2014	470,669	0.5	36,800.00	4.008312	147.51
Famersville Fire TOTAL	20,463	15.3	36,800.00	1.016363	37.40
If 65 or over, and this is your primary residence, you may be					
eligible for a Sr. Citizen exemption	on. You must apply by 3/1.				

Property description(s): 27/35 06 03

PENALTY SCHEDULE	Penalty/Interest	Amount	Total Due
Due By: 01/31/2014	0.00	670.29	670.29
02/28/2014	6.70	670.29	676.99
03/31/2014	13.41	670.29	683.70

TOTAL TAXES DUE

\$670.29

Apply For Third Party Notification By: 12/15/2014

CHECK BOX [] AND RETURN ENTIRE BILL FOR RECEIPT

Bill No. 2014 TOWN & COUNTY TAXES 001020 044200 14.003-1-11.2 RECEIVER'S STUB Town of: Freedom Pay By: 01/31/2014 **Bank Code** 0.00 670.29 670.29 School: Yorkshire/pioneer 02/28/2014 6.70 670.29 676.99 Property Address: Sandbank Rd TOTAL TAXES DUE 13.41 03/31/2014 670.29 683.70 \$670.29

Roblee Jory M Roblee Kevin P 10019 Galen Hill Rd Freedom, NY 14065



* For Fiscal Year 01/01/2014 to 12/31/2014

* Warrant Date 12/11/2013

Bill No. Sequence No.

001021

Page No.

908 1 of 1

MAKE CHECKS PAYABLE TO:

Freedom Tax Collector 1188 Eagle Street POB 89 Sandusky, NY 14133

716-492-0961 ext 1

TO PAY IN PERSON

1188 Eagle St Mon 9:00AM-1PM Wed 1-4PM (Jan only)

Thurs 1-4PM (Jan only) & 6-9PM

Fri 9:00AM-1PM Sat 9:00AM - Noon

Roblee Kenneth J Roblee Gloria 10075 Galen Hill Rd Freedom, NY 14065

SWIS S/B/L ADDRESS & LEGAL DESCRIPTION & CK DIGIT

23.001-1-13 044200

Address: 10075 Galen Hill Rd

Town of: Freedom Cuba-Rush Cent School:

NYS Tax & Finance School District Code:

146,600

100.00

146,600

113 - Cattle farm Roll Sect. 1

Parcel Acreage: 93.76 Account No. 0231

Estimated State Aid:

Bank Code

CNTY 19,991,024

TOWN 101,000

PROPERTY TAXPAYER'S BILL OF RIGHTS

The Total Assessed Value of this property is:

The Uniform Percentage of Value used to establish assessments in your municipality was:

The assessor estimates the Full Market Value of this property as of July 1, 2012 was:

If you feel your assessment is too high, you have the right to seek a reduction in the future. For further information, please talk to your assessor or go to www.cattco.org/real_property. Please note that the period for filing complaints on the above assessment has passed.

Exemption	Value	Tax Purpose	Full Value Estimate	Exemption	Value	Tax Purpose	Full Value Estimate
Exchiption	v aruc	Tux Turpose	I dii value Estillate	Excliption	v aruc	Tax Turpose	Tull value Estillate

PROPERTY TAXES	<u>S</u>		% Change From	Taxable Assessed Value or Units	Rates per \$1000		
Taxing Purpose		Total Tax Levy	Prior Year	Tunus Tabbesseu Vunue of Chins	or per Unit	Tax Amount	
County Tax - 2014		974,852	6.0	146,600.00	8.311893	1,218.52	
Medicaid		572,071	-1.1	146,600.00	4.877657	715.06	
Town Tax - 2014		470,669	0.5	146,600.00	4.008312	587.62	
Famersville Fire	TOTAL	20,463	15.3	146,600.00	1.016363	149.00	
If 65 or over, and this is your primary residence, you may be							
eligible for a Sr. Citizen exemption. You must apply by 3/1.							
For more information, call your assessor at 716/492-0961							

Property description(s): 25 06 03

renaity/interest	Amount	Total Due
0.00	2,670.20	2,670.20
26.70	2,670.20	2,696.90
53.40	2,670.20	2,723.60
	26.70	0.00 2,670.20 26.70 2,670.20

TOTAL TAXES DUE

\$2,670.20

Apply For Third Party Notification By: 12/15/2014

10075 Galen Hill Rd

CHECK BOX [] AND RETURN ENTIRE BILL FOR RECEIPT

2014 TOWN & COUNTY TAXES RECEIVER'S STUB Freedom Town of: School: Cuba-Rush Cent

Pay By: 01/31/2014 0.00

2,670.20 02/28/2014 26.70 2,670.20 03/31/2014 2,670.20 53.40

2,670.20 2,696.90

2,723.60

Bill No. 001021 044200 23.001-1-13

Bank Code

TOTAL TAXES DUE

\$2,670.20

Roblee Kenneth J Roblee Gloria 10075 Galen Hill Rd Freedom, NY 14065



* For Fiscal Year 01/01/2014 to 12/31/2014

* Warrant Date 12/11/2013

Bill No. Sequence No.

001022 909 1 of 1

Page No.

MAKE CHECKS PAYABLE TO:

Freedom Tax Collector 1188 Eagle Street POB 89 Sandusky, NY 14133

716-492-0961 ext 1

TO PAY IN PERSON

1188 Eagle St Mon 9:00AM-1PM

Wed 1-4PM (Jan only)

Thurs 1-4PM (Jan only) & 6-9PM

Fri 9:00AM-1PM Sat 9:00AM - Noon

Roblee Kevin P Roblee Frances M 10019 Galen Hill Rd Freedom, NY 14065

SWIS S/B/L ADDRESS & LEGAL DESCRIPTION & CK DIGIT

23.001-1-10 044200 Address: Galen Hill Rd Town of: Freedom Cuba-Rush Cent School:

NYS Tax & Finance School District Code:

9,500

100.00

314 - Rural vac<10 Roll Sect. 1

Parcel Acreage: 1.87 Account No.

Bank Code

Estimated State Aid:

CNTY 19,991,024

TOWN 101,000

PROPERTY TAXPAYER'S BILL OF RIGHTS

The Total Assessed Value of this property is:

The Uniform Percentage of Value used to establish assessments in your municipality was:

The assessor estimates the Full Market Value of this property as of July 1, 2012 was:

9,500 If you feel your assessment is too high, you have the right to seek a reduction in the future. For further information, please talk to your assessor or go to www.cattco.org/real_property. Please note that the period for filing complaints

on the above assessment has passed.

For more information, call your assessor at 716/492-0961

Value Tax Purpose Full Value Estimate Value Exemption Exemption Tax Purpose Full Value Estimate

PROPERTY TAXE	<u>S</u>		% Change From	Taxable Assessed Value or Units	Rates per \$1000	
Taxing Purpose		Total Tax Levy	Prior Year		or per Unit	Tax Amount
County Tax - 2014		974,852	6.0	9,500.00	8.311893	78.96
Medicaid		572,071	-1.1	9,500.00	4.877657	46.34
Town Tax - 2014		470,669	0.5	9,500.00	4.008312	38.08
Famersville Fire	TOTAL	20,463	15.3	9,500.00	1.016363	9.66
If 65 or over, and this is your primary residence, you may be						
eligible for a Sr. Citizen exemption. You must apply by 3/1.						

Property description(s): 25 06 03

PENALTY SCHEDULE	Penaity/Interest	<u>Amount</u>	Total Due
Due By: 01/31/2014	0.00	173.04	173.04
02/28/2014	1.73	173.04	174.77
03/31/2014	3.46	173.04	176.50

TOTAL TAXES DUE

\$173.04

Apply For Third Party Notification By: 12/15/2014

CHECK BOX [] AND RETURN ENTIRE BILL FOR RECEIPT

Bill No. 2014 TOWN & COUNTY TAXES 001022 044200 23.001-1-10 RECEIVER'S STUB Freedom Town of: Pay By: 01/31/2014 **Bank Code** 0.00 173.04 173.04 School: Cuba-Rush Cent 02/28/2014 1.73 173.04 174.77 Property Address: Galen Hill Rd TOTAL TAXES DUE 03/31/2014 173.04 176.50 3.46 \$173.04

Roblee Kevin P Roblee Frances M 10019 Galen Hill Rd Freedom, NY 14065



* For Fiscal Year 01/01/2014 to 12/31/2014

* Warrant Date 12/11/2013

Bill No. Sequence No.

001023 910

Page No.

1 of 1

MAKE CHECKS PAYABLE TO:

Freedom Tax Collector 1188 Eagle Street POB 89 Sandusky, NY 14133

716-492-0961 ext 1

TO PAY IN PERSON

1188 Eagle St Mon 9:00AM-1PM

Wed 1-4PM (Jan only)

Thurs 1-4PM (Jan only) & 6-9PM

Fri 9:00AM-1PM Sat 9:00AM - Noon

Roblee Kevin P Roblee Frances M 10019 Galen Hill Rd Freedom, NY 14065

SWIS S/B/L ADDRESS & LEGAL DESCRIPTION & CK DIGIT

23.001-1-12 044200

Address: 10019 Galen Hill Rd

Town of: Freedom Cuba-Rush Cent School:

NYS Tax & Finance School District Code:

129,900

100.00

129,900

210 - 1 Family Res Roll Sect. 1

Parcel Acreage: Account No.

Bank Code

CNTY 19,991,024 **Estimated State Aid:**

1.02

TOWN 101,000

PROPERTY TAXPAYER'S BILL OF RIGHTS

The Total Assessed Value of this property is:

For more information, call your assessor at 716/492-0961

The Uniform Percentage of Value used to establish assessments in your municipality was:

The assessor estimates the Full Market Value of this property as of July 1, 2012 was:

If you feel your assessment is too high, you have the right to seek a reduction in the future. For further information,

please talk to your assessor or go to www.cattco.org/real_property. Please note that the period for filing complaints on the above assessment has passed. Value Tax Purpose Full Value Estimate Value Exemption Exemption Tax Purpose Full Value Estimate

PROPERTY TAXES Taxing Purpose		Total Tax Levy	% Change From Prior Year	Taxable Assessed Value or Units	Rates per \$1000 or per Unit	Tax Amount		
County Tax - 2014		974.852	6.0	129.900.00	8.311893	1.079.71		
•		,		,,,,,,,,,,,,,,,,,,,,,,,,,,,,,,,,,,,,,,,		,		
Medicaid		572,071	-1.1	129,900.00	4.877657	633.61		
Town Tax - 2014		470,669	0.5	129,900.00	4.008312	520.68		
Famersville Fire	TOTAL	20,463	15.3	129,900.00	1.016363	132.03		
If 65 or over, and this is your primary residence, you may be								
eligible for a Sr. Citizen	eligible for a Sr. Citizen exemption. You must apply by 3/1.							

Property description(s): 25 06 04

PENALTY SCHEDULE	Penalty/Interest	<u>Amount</u>	Total Due
Due By: 01/31/2014	0.00	2,366.03	2,366.03
02/28/2014	23.66	2,366.03	2,389.69
03/31/2014	47.32	2,366.03	2,413.35

TOTAL TAXES DUE

\$2,366.03

Apply For Third Party Notification By: 12/15/2014

Freedom

Cuba-Rush Cent

10019 Galen Hill Rd

CHECK BOX [] AND RETURN ENTIRE BILL FOR RECEIPT

2014 TOWN & COUNTY TAXES RECEIVER'S STUB

Pay By: 01/31/2014

02/28/2014

03/31/2014

0.00 2,366.03 23.66 2,366.03 47.32 2,366.03 2,366.03 2,389.69

2,413.35

Bill No. 001023 044200 23.001-1-12

Bank Code

TOTAL TAXES DUE

\$2,366.03

Roblee Kevin P Roblee Frances M 10019 Galen Hill Rd Freedom, NY 14065

Town of:

School:



* For Fiscal Year 01/01/2014 to 12/31/2014

* Warrant Date 12/11/2013

Bill No. Sequence No.

13.90

001025

Page No.

911 1 of 1

MAKE CHECKS PAYABLE TO:

Freedom Tax Collector 1188 Eagle Street POB 89 Sandusky, NY 14133

716-492-0961 ext 1

TO PAY IN PERSON

1188 Eagle St Mon 9:00AM-1PM

Wed 1-4PM (Jan only)

Thurs 1-4PM (Jan only) & 6-9PM

Fri 9:00AM-1PM Sat 9:00AM - Noon

Rogers John J Sr Rogers Linda L 3961 Monroe Ave Hamburg, NY 14075

SWIS S/B/L ADDRESS & LEGAL DESCRIPTION & CK DIGIT

044200 6.003-3-13 Address: Sparks Rd Town of: Freedom

School: Yorkshire/pioneer

NYS Tax & Finance School District Code:

270 - Mfg housing Roll Sect. 1

39,500

100.00

39,500

Parcel Acreage: Account No.

Bank Code

Estimated State Aid:

CNTY 19,991,024

TOWN 101,000

PROPERTY TAXPAYER'S BILL OF RIGHTS

The Total Assessed Value of this property is:

The Uniform Percentage of Value used to establish assessments in your municipality was:

The assessor estimates the Full Market Value of this property as of July 1, 2012 was:

If you feel your assessment is too high, you have the right to seek a reduction in the future. For further information, please talk to your assessor or go to www.cattco.org/real_property. Please note that the period for filing complaints

on the above assessment has passed.

For more information, call your assessor at 716/492-0961

Value Tax Purpose Full Value Estimate Value Exemption Exemption Tax Purpose Full Value Estimate

PROPERTY TAX Taxing Purpose	ŒS	Total Tax Levy	% Change From <u>Prior Year</u>	Taxable Assessed Value or Units	Rates per \$1000 or per Unit	Tax Amount		
County Tax - 2014		974,852	6.0	39,500.00	8.311893	328.32		
Medicaid		572,071	-1.1	39,500.00	4.877657	192.67		
Town Tax - 2014		470,669	0.5	39,500.00	4.008312	158.33		
Arcade Fire	TOTAL	51,819	8.6	39,500.00	.610259	24.11		
If 65 or over, and this is your primary residence, you may be								
eligible for a Sr. Ci	eligible for a Sr. Citizen exemption. You must apply by 3/1.							

Property description(s): 39 06 03

PENALTY SCHEDULE	Penalty/Interest	Amount	Total Due
Due By: 01/31/2014	0.00	703.43	703.43
02/28/2014	7.03	703.43	710.46
03/31/2014	14.07	703.43	717.50

TOTAL TAXES DUE

\$703.43

Apply For Third Party Notification By: 12/15/2014

CHECK BOX [] AND RETURN ENTIRE BILL FOR RECEIPT

Bill No. 2014 TOWN & COUNTY TAXES 001025 044200 RECEIVER'S STUB 6.003-3-13 Freedom Town of: Pay By: 01/31/2014 **Bank Code** 0.00 703.43 703.43 School: Yorkshire/pioneer 02/28/2014 7.03 703.43 710.46 Property Address: TOTAL TAXES DUE Sparks Rd 03/31/2014 14.07 703.43 717.50 \$703.43

Rogers John J Sr Rogers Linda L 3961 Monroe Ave Hamburg, NY 14075



* For Fiscal Year 01/01/2014 to 12/31/2014

* Warrant Date 12/11/2013

Bill No. Sequence No.

001026 912

Page No.

1 of 1

MAKE CHECKS PAYABLE TO:

Freedom Tax Collector 1188 Eagle Street POB 89 Sandusky, NY 14133

716-492-0961 ext 1

TO PAY IN PERSON

1188 Eagle St Mon 9:00AM-1PM Wed 1-4PM (Jan only)

Thurs 1-4PM (Jan only) & 6-9PM

Fri 9:00AM-1PM

Sat 9:00AM - Noon

Roll Harvey L. Roll Dona Rae 1271 Eagle St. Sandusky, NY 14133 SWIS S/B/L ADDRESS & LEGAL DESCRIPTION & CK DIGIT

14.005-2-40 044200 Address: 1271 Eagle St Town of: Freedom

School: Yorkshire/pioneer

NYS Tax & Finance School District Code:

51,900

100.00

210 - 1 Family Res Roll Sect. 1 **Parcel Dimensions:** 110.00 X 180.00

Account No.

Bank Code

Estimated State Aid:

CNTY 19,991,024

TOWN 101,000

PROPERTY TAXPAYER'S BILL OF RIGHTS

The Total Assessed Value of this property is:

The Uniform Percentage of Value used to establish assessments in your municipality was:

The assessor estimates the Full Market Value of this property as of July 1, 2012 was:

51.900 If you feel your assessment is too high, you have the right to seek a reduction in the future. For further information, please talk to your assessor or go to www.cattco.org/real_property. Please note that the period for filing complaints

on the above assessment has passed.

For more information, call your assessor at 716/492-0961

Exemption	<u>Value</u> <u>Tax Purpose</u>	Full Value Estimate	<u>Exemption</u>	<u>Value</u> <u>Tax Purpose</u>	Full Value Estimate
Aged C/t	12,975 COUNTY	12,975	Aged C/t	12,975 TOWN	12,975

PROPERTY TAX Taxing Purpose	<u>KES</u>	Total Tax Levy	% Change From <u>Prior Year</u>	Taxable Assessed Value or Units	Rates per \$1000 or per Unit	Tax Amount	
County Tax - 2014	1	974,852	6.0	38,925.00	8.311893	323.54	
Medicaid		572,071	-1.1	38,925.00	4.877657	189.86	
Town Tax - 2014		470,669	0.5	38,925.00	4.008312	156.02	
Arcade Fire	TOTAL	51,819	8.6	51,900.00	.610259	31.67	
Light	TOTAL	2,500	0.0	51,900.00	.245637	12.75	
If 65 or over, and t	this is your prima	ry residence, you may be					
eligible for a Sr. C	eligible for a Sr. Citizen exemption. You must apply by 3/1.						

Property description(s): 38 06 03

PENALTY SCHEDULE	Penalty/Interest	Amount	Total Due
Due By: 01/31/2014	0.00	713.84	713.84
02/28/2014	7.14	713.84	720.98
03/31/2014	14.28	713.84	728.12

TOTAL TAXES DUE

\$713.84

Apply For Third Party Notification By: 12/15/2014

CHECK BOX [] AND RETURN ENTIRE BILL FOR RECEIPT

Bill No. 001026 2014 TOWN & COUNTY TAXES 044200 14.005-2-40 RECEIVER'S STUB Freedom Town of: Pay By: 01/31/2014 **Bank Code** 0.00 713.84 713.84 School: Yorkshire/pioneer 02/28/2014 7.14 713.84 720.98 Property Address: TOTAL TAXES DUE 1271 Eagle St 03/31/2014 14.28 713.84 728.12 \$713.84

Roll Harvey L. Roll Dona Řae 1271 Eagle St. Sandusky, NY 14133



* For Fiscal Year 01/01/2014 to 12/31/2014

* Warrant Date 12/11/2013

Bill No. Sequence No.

001027

913

Page No. 1 of 1

MAKE CHECKS PAYABLE TO:

Freedom Tax Collector 1188 Eagle Street POB 89 Sandusky, NY 14133

716-492-0961 ext 1

TO PAY IN PERSON

1188 Eagle St Mon 9:00AM-1PM Wed 1-4PM (Jan only)

Thurs 1-4PM (Jan only) & 6-9PM

Fri 9:00AM-1PM Sat 9:00AM - Noon

Roll Lawrence R Roll Linda L 1680 Green Rd Freedom, NY 14065

SWIS S/B/L ADDRESS & LEGAL DESCRIPTION & CK DIGIT

6.003-2-43 044200 Address: 1680 Green Rd Town of: Freedom

Yorkshire/pioneer School:

NYS Tax & Finance School District Code:

123,000

100.00

123,000

210 - 1 Family Res Roll Sect. 1 1.73

Parcel Acreage: Account No.

Estimated State Aid:

Bank Code

CNTY 19,991,024

TOWN 101,000

PROPERTY TAXPAYER'S BILL OF RIGHTS

The Total Assessed Value of this property is:

For more information, call your assessor at 716/492-0961

The Uniform Percentage of Value used to establish assessments in your municipality was: The assessor estimates the Full Market Value of this property as of July 1, 2012 was:

If you feel your assessment is too high, you have the right to seek a reduction in the future. For further information, please talk to your assessor or go to www.cattco.org/real_property. Please note that the period for filing complaints on the above assessment has passed.

Value Tax Purpose Full Value Estimate Value Exemption Exemption Tax Purpose Full Value Estimate

PROPERTY TAX Taxing Purpose	<u>ES</u>	Total Tax Levy	% Change From <u>Prior Year</u>	Taxable Assessed Value or Units	Rates per \$1000 or per Unit	Tax Amount
County Tax - 2014		974,852	6.0	123,000.00	8.311893	1,022.36
Medicaid		572,071	-1.1	123,000.00	4.877657	599.95
Town Tax - 2014		470,669	0.5	123,000.00	4.008312	493.02
Arcade Fire	TOTAL	51,819	8.6	123,000.00	.610259	75.06
If 65 or over, and the	his is your prima	ry residence, you may be				
eligible for a Sr. Ci	tizen exemption.	You must apply by 3/1.				

Property description(s): 07 06 03

Penaity/Interest	Amount	<u> 1 otai Due</u>
0.00	2,190.39	2,190.39
21.90	2,190.39	2,212.29
43.81	2,190.39	2,234.20
	0.00 21.90	0.00 2,190.39 21.90 2,190.39

TOTAL TAXES DUE

\$2,190.39

Apply For Third Party Notification By: 12/15/2014

CHECK BOX [] AND RETURN ENTIRE BILL FOR RECEIPT

Bill No. 2014 TOWN & COUNTY TAXES 001027 RECEIVER'S STUB 044200 6.003-2-43 Town of: Freedom Pay By: 01/31/2014 **Bank Code** 0.00 2.190.39 2.190.39 School: Yorkshire/pioneer 02/28/2014 21.90 2,190.39 2,212.29 Property Address: 1680 Green Rd TOTAL TAXES DUE 03/31/2014 2,190.39 2,234.20 43.81 \$2,190.39

Roll Lawrence R Roll Linda L 1680 Green Rd Freedom, NY 14065



* For Fiscal Year 01/01/2014 to 12/31/2014

* Warrant Date 12/11/2013

Bill No. Sequence No.

001028

Page No.

914 1 of 1

MAKE CHECKS PAYABLE TO:

Freedom Tax Collector 1188 Eagle Street POB 89 Sandusky, NY 14133

716-492-0961 ext 1

Exemption

TO PAY IN PERSON

1188 Eagle St Mon 9:00AM-1PM Wed 1-4PM (Jan only)

Thurs 1-4PM (Jan only) & 6-9PM

Fri 9:00AM-1PM Sat 9:00AM - Noon

Roll Vanessa G PO Box 5

Freedom, NY 14065

SWIS S/B/L ADDRESS & LEGAL DESCRIPTION & CK DIGIT

13.002-1-2.8 044200

Address: 11442 Bixby Hill Rd

Town of: Freedom

School: Yorkshire/pioneer

NYS Tax & Finance School District Code:

270 - Mfg housing Roll Sect. 1

Parcel Acreage: Account No.

Bank Code

CNTY 19,991,024 **Estimated State Aid:**

PROPERTY TAXPAYER'S BILL OF RIGHTS The Total Assessed Value of this property is:

The Uniform Percentage of Value used to establish assessments in your municipality was:

Tax Purpose

The assessor estimates the Full Market Value of this property as of July 1, 2012 was: If you feel your assessment is too high, you have the right to seek a reduction in the future. For further information,

Full Value Estimate

please talk to your assessor or go to www.cattco.org/real_property. Please note that the period for filing complaints on the above assessment has passed.

For more information, call your assessor at 716/492-0961

Value

TOWN 101,000

69,500 100.00

49.70

Value Exemption Tax Purpose Full Value Estimate

69,500

PROPERTY TAXE Taxing Purpose	<u>s</u>	Total Tax Levy	% Change From <u>Prior Year</u>	Taxable Assessed Value or Units	Rates per \$1000 or per Unit	Tax Amount	
County Tax - 2014		974,852	6.0	69,500.00	8.311893	577.68	
Medicaid		572,071	-1.1	69,500.00	4.877657	339.00	
Town Tax - 2014		470,669	0.5	69,500.00	4.008312	278.58	
Delevan Fire	TOTAL	9,000	0.0	69,500.00	.386094	26.83	
If 65 or over, and this is your primary residence, you may be							
eligible for a Sr. Citizen exemption. You must apply by 3/1.							

PENALTY SCHEDULE		Penalty/Interest	Amount	Total Due
Due By:	01/31/2014	0.00	1,222.09	1,222.09
	02/28/2014	12.22	1,222.09	1,234.31
	03/31/2014	24.44	1,222.09	1,246.53

TOTAL TAXES DUE

\$1,222.09

Apply For Third Party Notification By: 12/15/2014

Freedom

Yorkshire/pioneer

11442 Bixby Hill Rd

CHECK BOX [] AND RETURN ENTIRE BILL FOR RECEIPT

2014 TOWN & COUNTY TAXES RECEIVER'S STUB

Pay By: 01/31/2014 0.00 1,222.09

1,222.09 02/28/2014 12.22 1,222.09 1,234.31 03/31/2014 24.44 1,222.09 1,246.53

TOTAL TAXES DUE

044200 13.002-1-2.8

Bill No.

Bank Code

\$1,222.09

001028

Roll Vanessa G PO Box 5 Freedom, NY 14065

Town of:

School:



* For Fiscal Year 01/01/2014 to 12/31/2014

* Warrant Date 12/11/2013

Bill No. Sequence No.

001029 916

Page No. 1 of 1

MAKE CHECKS PAYABLE TO:

Freedom Tax Collector 1188 Eagle Street POB 89 Sandusky, NY 14133

716-492-0961 ext 1

TO PAY IN PERSON

1188 Eagle St Mon 9:00AM-1PM

Wed 1-4PM (Jan only)

Thurs 1-4PM (Jan only) & 6-9PM

Fri 9:00AM-1PM Sat 9:00AM - Noon

Ronan Alice R 11664 Brown School House Freedom, NY 14065

SWIS S/B/L ADDRESS & LEGAL DESCRIPTION & CK DIGIT

5.004-1-24.2 044200

Address: 11664 Brown School House Rd

Town of: Freedom

School: Yorkshire/pioneer

NYS Tax & Finance School District Code:

210 - 1 Family Res Roll Sect. 1

Parcel Acreage: 7.60

Account No.

Bank Code

CNTY 19,991,024 **Estimated State Aid:**

201,400

100.00

201,400

TOWN 101,000

PROPERTY TAXPAYER'S BILL OF RIGHTS

The Total Assessed Value of this property is:

The Uniform Percentage of Value used to establish assessments in your municipality was: The assessor estimates the Full Market Value of this property as of July 1, 2012 was:

If you feel your assessment is too high, you have the right to seek a reduction in the future. For further information, please talk to your assessor or go to www.cattco.org/real_property. Please note that the period for filing complaints

on the above assessment has passed.

For more information, call your assessor at 716/492-0961

Value Tax Purpose Full Value Estimate Value Exemption Exemption Tax Purpose Full Value Estimate

PROPERTY TAX	<u>ES</u>		% Change From	Taxable Assessed Value or Units	Rates per \$1000			
Taxing Purpose		Total Tax Levy	Prior Year		or per Unit	Tax Amount		
County Tax - 2014		974,852	6.0	201,400.00	8.311893	1,674.02		
Medicaid		572,071	-1.1	201,400.00	4.877657	982.36		
Town Tax - 2014		470,669	0.5	201,400.00	4.008312	807.27		
Arcade Fire	TOTAL	51,819	8.6	201,400.00	.610259	122.91		
If 65 or over, and this is your primary residence, you may be								
eligible for a Sr. Cit	eligible for a Sr. Citizen exemption. You must apply by 3/1.							

Property description(s): 15 06 04

Penaity/Interest	Amount	<u> 1 otai Due</u>
0.00	3,586.56	3,586.56
35.87	3,586.56	3,622.43
71.73	3,586.56	3,658.29
	0.00 35.87	0.00 3,586.56 35.87 3,586.56

TOTAL TAXES DUE

\$3,586.56

Apply For Third Party Notification By: 12/15/2014

11664 Brown School House Rd

CHECK BOX [] AND RETURN ENTIRE BILL FOR RECEIPT

2014 TOWN & COUNTY TAXES RECEIVER'S STUB

0.00 3,586,56 Bill No. 001029 044200 5.004-1-24.2

Bank Code

Pay By: 01/31/2014 3,586.56 02/28/2014 35.87 3,586.56 3,622.43 TOTAL TAXES DUE 03/31/2014 71.73 3,586.56 3,658.29

\$3,586.56

Ronan Alice R 11664 Brown School House Freedom, NY 14065

Freedom

Yorkshire/pioneer

Town of:

School:



* For Fiscal Year 01/01/2014 to 12/31/2014

* Warrant Date 12/11/2013

Bill No. Sequence No.

001030 917

Page No. 1 of 1

MAKE CHECKS PAYABLE TO:

Freedom Tax Collector 1188 Eagle Street POB 89 Sandusky, NY 14133

716-492-0961 ext 1

TO PAY IN PERSON

1188 Eagle St Mon 9:00AM-1PM Wed 1-4PM (Jan only)

Thurs 1-4PM (Jan only) & 6-9PM

Fri 9:00AM-1PM Sat 9:00AM - Noon

Root William H Root Karen J 1107 Bray Rd Arcade, NY 14009

SWIS S/B/L ADDRESS & LEGAL DESCRIPTION & CK DIGIT

6.003-5-1.1 044200 Address: 1107 Bray Rd Town of: Freedom

School: Yorkshire/pioneer

NYS Tax & Finance School District Code:

221,700

100.00

240 - Rural res Roll Sect. 1

Parcel Acreage: 96.36 0509

Account No.

Bank Code

Estimated State Aid:

CNTY 19,991,024

TOWN 101,000

PROPERTY TAXPAYER'S BILL OF RIGHTS

The Total Assessed Value of this property is:

The Uniform Percentage of Value used to establish assessments in your municipality was: The assessor estimates the Full Market Value of this property as of July 1, 2012 was:

221,700 If you feel your assessment is too high, you have the right to seek a reduction in the future. For further information, please talk to your assessor or go to www.cattco.org/real_property. Please note that the period for filing complaints

on the above assessment has passed.

For more information, call your assessor at 716/492-0961

Value Tax Purpose Full Value Estimate Value Exemption Exemption Tax Purpose Full Value Estimate

PROPERTY TAX Taxing Purpose	<u>ES</u>	Total Tax Levy	% Change From <u>Prior Year</u>	Taxable Assessed Value or Units	Rates per \$1000 or per Unit	Tax Amount
County Tax - 2014		974,852	6.0	221,700.00	8.311893	1,842.75
Medicaid		572,071	-1.1	221,700.00	4.877657	1,081.38
Town Tax - 2014		470,669	0.5	221,700.00	4.008312	888.64
Arcade Fire	TOTAL	51,819	8.6	221,700.00	.610259	135.29
If 65 or over, and the	his is your prima	ry residence, you may be				
eligible for a Sr. Ci	tizen exemption.	You must apply by 3/1.				

Property description(s): 32 06 03

PENALTY SCHEDULE	Penaity/Interest	<u>Amount</u>	Total Due
Due By: 01/31/2014	0.00	3,948.06	3,948.06
02/28/2014	39.48	3,948.06	3,987.54
03/31/2014	78.96	3,948.06	4,027.02

TOTAL TAXES DUE

\$3,948.06

Apply For Third Party Notification By: 12/15/2014

CHECK BOX [] AND RETURN ENTIRE BILL FOR RECEIPT

Bill No. 001030 2014 TOWN & COUNTY TAXES 044200 RECEIVER'S STUB 6.003-5-1.1 Freedom Town of: Pay By: 01/31/2014 **Bank Code** 0.00 3,948.06 3.948.06 School: Yorkshire/pioneer 02/28/2014 39.48 3,948.06 3,987.54 Property Address: 1107 Bray Rd TOTAL TAXES DUE 03/31/2014 78.96 3,948.06 4,027.02 \$3,948.06

Root William H Root Karen J 1107 Bray Rd Arcade, NY 14009



* For Fiscal Year 01/01/2014 to 12/31/2014

* Warrant Date 12/11/2013

Bill No. Sequence No.

001031

Page No.

918 1 of 1

MAKE CHECKS PAYABLE TO:

Freedom Tax Collector 1188 Eagle Street POB 89 Sandusky, NY 14133

716-492-0961 ext 1

TO PAY IN PERSON

1188 Eagle St Mon 9:00AM-1PM Wed 1-4PM (Jan only)

Thurs 1-4PM (Jan only) & 6-9PM

Fri 9:00AM-1PM Sat 9:00AM - Noon

Rosier James 11882 North Rd Freedom, NY 14065

SWIS S/B/L ADDRESS & LEGAL DESCRIPTION & CK DIGIT

6.003-5-2.3 044200 Address: Bray Rd Town of: Freedom

School: Yorkshire/pioneer

NYS Tax & Finance School District Code:

322 - Rural vac>10 Roll Sect. 1

10.05

Parcel Acreage: Account No.

Bank Code

Estimated State Aid:

21,400

100.00

21,400

CNTY 19,991,024 TOWN 101,000

PROPERTY TAXPAYER'S BILL OF RIGHTS

The Total Assessed Value of this property is:

The Uniform Percentage of Value used to establish assessments in your municipality was:

The assessor estimates the Full Market Value of this property as of July 1, 2012 was:

If you feel your assessment is too high, you have the right to seek a reduction in the future. For further information, please talk to your assessor or go to www.cattco.org/real_property. Please note that the period for filing complaints on the above assessment has passed.

Value Tax Purpose Full Value Estimate Value Exemption Exemption Tax Purpose Full Value Estimate

PROPERTY TAX	KES		% Change From	Taxable Assessed Value or Units	Rates per \$1000	
Taxing Purpose		Total Tax Levy	Prior Year	Tunuse Tablessed Value of Chills	or per Unit	Tax Amount
County Tax - 2014	ı	974,852	6.0	21,400.00	8.311893	177.87
Medicaid		572,071	-1.1	21,400.00	4.877657	104.38
Town Tax - 2014		470,669	0.5	21,400.00	4.008312	85.78
Arcade Fire	TOTAL	51,819	8.6	21,400.00	.610259	13.06
If 65 or over, and t	his is your prima	ry residence, you may be				
eligible for a Sr. Ci	itizen exemption	You must apply by 3/1.				
For more informati	ion, call your ass	essor at 716/492-0961				

Property description(s): 31 06 03

PENALTY SCHEDULE	Penaity/Interest	<u>Amount</u>	Total Due
Due By: 01/31/2014	0.00	381.09	381.09
02/28/2014	3.81	381.09	384.90
03/31/2014	7.62	381.09	388.71

TOTAL TAXES DUE

\$381.09

Apply For Third Party Notification By: 12/15/2014

CHECK BOX [] AND RETURN ENTIRE BILL FOR RECEIPT

Bill No. 2014 TOWN & COUNTY TAXES 001031 044200 RECEIVER'S STUB 6.003-5-2.3 Freedom Town of: Pay By: 01/31/2014 **Bank Code** 0.00 381.09 381.09 School: Yorkshire/pioneer 02/28/2014 3.81 381.09 384.90 Property Address: TOTAL TAXES DUE Bray Rd 381.09 03/31/2014 7.62 388.71 \$381.09

Rosier James 11882 North Rd Freedom, NY 14065



* For Fiscal Year 01/01/2014 to 12/31/2014

* Warrant Date 12/11/2013

Bill No. Sequence No.

001032 919

Page No. 1 of 1

MAKE CHECKS PAYABLE TO:

Freedom Tax Collector 1188 Eagle Street POB 89 Sandusky, NY 14133

716-492-0961 ext 1

TO PAY IN PERSON

1188 Eagle St Mon 9:00AM-1PM Wed 1-4PM (Jan only)

Thurs 1-4PM (Jan only) & 6-9PM

Fri 9:00AM-1PM Sat 9:00AM - Noon

Rosier James Erhart Brandi 11882 North Rd Freedom, NY 14065

SWIS S/B/L ADDRESS & LEGAL DESCRIPTION & CK DIGIT

6.004-1-5.1 044200 Address: 11882 North Rd Town of: Freedom

Yorkshire/pioneer School:

NYS Tax & Finance School District Code: 210 - 1 Family Res Roll Sect. 1

Parcel Acreage: 9.50

113,000

100.00

113,000

Account No.

Bank Code

Estimated State Aid:

CNTY 19,991,024

TOWN 101,000

PROPERTY TAXPAYER'S BILL OF RIGHTS

The Total Assessed Value of this property is:

The Uniform Percentage of Value used to establish assessments in your municipality was: The assessor estimates the Full Market Value of this property as of July 1, 2012 was:

If you feel your assessment is too high, you have the right to seek a reduction in the future. For further information, please talk to your assessor or go to www.cattco.org/real_property. Please note that the period for filing complaints

on the above assessment has passed.

Exemption	Value	Tax Purpose	Full Value Estimate	Exemption	Value	Tax Purpose	Full Value Estimate
Exchiption	v aruc	Tux Turpose	I dii value Estillate	Excliption	v aruc	Tax Turpose	Tull value Estillate

PROPERTY TAX Taxing Purpose	<u>ES</u>	<u>Total Tax Levy</u>	% Change From <u>Prior Year</u>	Taxable Assessed Value or Units	Rates per \$1000 or per Unit	Tax Amount
County Tax - 2014		974,852	6.0	113,000.00	8.311893	939.24
Medicaid		572,071	-1.1	113,000.00	4.877657	551.18
Town Tax - 2014		470,669	0.5	113,000.00	4.008312	452.94
Arcade Fire	TOTAL	51,819	8.6	113,000.00	.610259	68.96
If 65 or over, and the	nis is your prima	ry residence, you may be				
eligible for a Sr. Ci	tizen exemption.	You must apply by 3/1.				
For more information	on, call your asse	essor at 716/492-0961				

Property description(s): 08/16 06 03

renaity/interest	Amount	10tal Due
0.00	2,012.32	2,012.32
20.12	2,012.32	2,032.44
40.25	2,012.32	2,052.57
	20.12	0.00 2,012.32 20.12 2,012.32

TOTAL TAXES DUE

\$2,012.32

Apply For Third Party Notification By: 12/15/2014

CHECK BOX [] AND RETURN ENTIRE BILL FOR RECEIPT

Bill No. 001032 2014 TOWN & COUNTY TAXES 044200 RECEIVER'S STUB 6.004-1-5.1 Town of: Freedom Pay By: 01/31/2014 **Bank Code** 0.00 2.012.32 2.012.32 School: Yorkshire/pioneer 02/28/2014 20.12 2,012.32 2,032.44 Property Address: 11882 North Rd TOTAL TAXES DUE 03/31/2014 40.25 2,012.32 2,052.57 \$2,012.32

Rosier James Erhart Brandi 11882 North Rd Freedom, NY 14065



* For Fiscal Year 01/01/2014 to 12/31/2014

* Warrant Date 12/11/2013

Bill No. Sequence No.

001035 920

ience No.
Page No.
1

920 1 of 1

MAKE CHECKS PAYABLE TO:

Freedom Tax Collector 1188 Eagle Street POB 89 Sandusky, NY 14133

716-492-0961 ext 1

dom Tax Collector 1188 Eagle St Mon 9:00AM-1PM

Wed 1-4PM (Jan only)

TO PAY IN PERSON

Thurs 1-4PM (Jan only) & 6-9PM

Fri 9:00AM-1PM Sat 9:00AM - Noon

Ross William Ross Jane 276 Mill Rd

West Seneca, NY 14224

SWIS S/B/L ADDRESS & LEGAL DESCRIPTION & CK DIGIT

044200 14.003-1-17.3 Address: 1296 Cross Rd **Town of:** Freedom

School: Yorkshire/pioneer

NYS Tax & Finance School District Code:

210 - 1 Family Res Roll Sect. 1

6.75

Parcel Acreage:

Account No. 1455

Bank Code

Estimated State Aid: CNTY 19,991,024

107,600

100.00

107,600

TOWN 101,000

PROPERTY TAXPAYER'S BILL OF RIGHTS

The Total Assessed Value of this property is:

The **Uniform Percentage of Value** used to establish assessments in your municipality was:

The assessor estimates the **Full Market Value** of this property **as of July 1, 2012 was:**

If you feel your assessment is too high, you have the right to seek a reduction in the future. For further information, please talk to your assessor or go to www.cattco.org/real_property. Please note that the period for filing complaints

on the above assessment has passed.

For more information, call your assessor at 716/492-0961

<u>Exemption</u> <u>Value Tax Purpose</u> <u>Full Value Estimate</u> <u>Exemption</u> <u>Value Tax Purpose</u> <u>Full Value Estimate</u>

PROPERTY TAXES <u>Taxing Purpose</u>	Total Tax Levy	% Change From <u>Prior Year</u>	Taxable Assessed Value or Units	Rates per \$1000 or per Unit	Tax Amount
County Tax - 2014	974,852	6.0	107,600.00	8.311893	894.36
Medicaid	572,071	-1.1	107,600.00	4.877657	524.84
Town Tax - 2014	470,669	0.5	107,600.00	4.008312	431.29
Famersville Fire TOTAL	20,463	15.3	107,600.00	1.016363	109.36
If 65 or over, and this is your prin	nary residence, you may be				
eligible for a Sr. Citizen exemption	on. You must apply by 3/1.				

PENALTY SCHEDULE	Penalty/Interest	Amount	Total Due	TOTAL TAXES DUE	\$1,959.85
Due By: 01/31/2014	0.00	1,959.85	1,959.85	IOIAL IAXES DUE	\$1,959.05
02/28/2014	19.60	1,959.85	1,979.45		
03/31/2014	39.20	1 050 85	1 000 05		

Apply For Third Party Notification By: 12/15/2014

Taxes paid by_____CA

CHECK BOX [] AND RETURN ENTIRE BILL FOR RECEIPT

Bill No. 001035 2014 TOWN & COUNTY TAXES 044200 14.003-1-17.3 RECEIVER'S STUB Town of: Freedom Pay By: 01/31/2014 **Bank Code** 0.00 1,959.85 1.959.85 School: Yorkshire/pioneer 02/28/2014 19.60 1,959.85 1,979.45 Property Address: 1296 Cross Rd TOTAL TAXES DUE 03/31/2014 39.20 1,959.85 1,999.05 \$1,959.85

Ross William Ross Jane 276 Mill Rd West Seneca, NY 14224



* For Fiscal Year 01/01/2014 to 12/31/2014

* Warrant Date 12/11/2013

Bill No. Sequence No.

001036 921

Page No.

1 of 1

MAKE CHECKS PAYABLE TO:

Freedom Tax Collector 1188 Eagle Street POB 89 Sandusky, NY 14133

716-492-0961 ext 1

TO PAY IN PERSON

1188 Eagle St Mon 9:00AM-1PM

Wed 1-4PM (Jan only)

Thurs 1-4PM (Jan only) & 6-9PM

Fri 9:00AM-1PM Sat 9:00AM - Noon

Roth David E Roth Susan R

2741 Old New York Rd Deland, FL 32720

SWIS S/B/L ADDRESS & LEGAL DESCRIPTION & CK DIGIT

23.001-1-19.9 044200 Address: Sandbank Rd Town of: Freedom

Yorkshire/pioneer School:

NYS Tax & Finance School District Code:

20,600

100.00

20,600

314 - Rural vac<10 Roll Sect. 1

Parcel Acreage:

Account No.

Estimated State Aid:

Bank Code

CNTY 19,991,024

9.45

TOWN 101,000

\$375.22

PROPERTY TAXPAYER'S BILL OF RIGHTS

The Total Assessed Value of this property is:

The Uniform Percentage of Value used to establish assessments in your municipality was:

The assessor estimates the Full Market Value of this property as of July 1, 2012 was:

If you feel your assessment is too high, you have the right to seek a reduction in the future. For further information, please talk to your assessor or go to www.cattco.org/real_property. Please note that the period for filing complaints on the above assessment has passed.

For more information, call your assessor at 716/492-0961

Value Tax Purpose Full Value Estimate Value Exemption Exemption Tax Purpose Full Value Estimate

PROPERTY TAXES Taxing Purpose	Total Tax Levy	% Change From <u>Prior Year</u>	Taxable Assessed Value or Units	Rates per \$1000 or per Unit	Tax Amount
County Tax - 2014	974,852	6.0	20,600.00	8.311893	171.23
Medicaid	572,071	-1.1	20,600.00	4.877657	100.48
Town Tax - 2014	470,669	0.5	20,600.00	4.008312	82.57
Famersville Fire TOTAL	20,463	15.3	20,600.00	1.016363	20.94
If 65 or over, and this is your prima	ary residence, you may be				
eligible for a Sr. Citizen exemption	. You must apply by 3/1.				

PENALTY SCHEDULE	Penalty/Interest	Amount	Total Due	TOTAL TAXES DUE
Due By: 01/31/2014	0.00	375.22	375.22	TOTAL TAXES DUE
02/28/2014	3.75	375.22	378.97	
03/31/2014	7.50	375 22	382 72	

Apply For Third Party Notification By: 12/15/2014

CHECK BOX [] AND RETURN ENTIRE BILL FOR RECEIPT

Bill No. 001036 2014 TOWN & COUNTY TAXES 044200 23.001-1-19.9 RECEIVER'S STUB Town of: Freedom Pay By: 01/31/2014 **Bank Code** 0.00 375.22 375.22 School: Yorkshire/pioneer 02/28/2014 3.75 375.22 378.97 Property Address: Sandbank Rd TOTAL TAXES DUE 03/31/2014 7.50 375.22 382.72 \$375.22

Roth David E Roth Susan R 2741 Old New York Rd Deland, FL 32720



* For Fiscal Year 01/01/2014 to 12/31/2014

* Warrant Date 12/11/2013

Bill No. Sequence No.

001037 922

Page No. 1 of 1

MAKE CHECKS PAYABLE TO:

Freedom Tax Collector 1188 Eagle Street POB 89

716-492-0961 ext 1

Sandusky, NY 14133

TO PAY IN PERSON

1188 Eagle St Mon 9:00AM-1PM

Wed 1-4PM (Jan only)

Thurs 1-4PM (Jan only) & 6-9PM

Fri 9:00AM-1PM Sat 9:00AM - Noon

Rozanski Frank A Rozanski Daniel 40 Treehaven Rd

West Senenca, NY 14224

SWIS S/B/L ADDRESS & LEGAL DESCRIPTION & CK DIGIT

6.004-1-6 044200

Address: 11842 North Rd

Town of: Freedom

Yorkshire/pioneer School:

NYS Tax & Finance School District Code:

36,000

100.00

36,000

270 - Mfg housing Roll Sect. 1

22.77

Parcel Acreage: Account No.

Estimated State Aid:

Bank Code

CNTY 19,991,024

TOWN 101,000

PROPERTY TAXPAYER'S BILL OF RIGHTS

The Total Assessed Value of this property is:

The Uniform Percentage of Value used to establish assessments in your municipality was:

For more information, call your assessor at 716/492-0961

The assessor estimates the Full Market Value of this property as of July 1, 2012 was:

If you feel your assessment is too high, you have the right to seek a reduction in the future. For further information, please talk to your assessor or go to www.cattco.org/real_property. Please note that the period for filing complaints on the above assessment has passed.

Value Tax Purpose Full Value Estimate Value Exemption Exemption Tax Purpose Full Value Estimate

PROPERTY TAX Taxing Purpose	<u>ES</u>	Total Tax Levy	% Change From <u>Prior Year</u>	Taxable Assessed Value or Units	Rates per \$1000 or per Unit	Tax Amount
County Tax - 2014		974,852	6.0	36,000.00	8.311893	299.23
Medicaid		572,071	-1.1	36,000.00	4.877657	175.60
Town Tax - 2014		470,669	0.5	36,000.00	4.008312	144.30
Arcade Fire	TOTAL	51,819	8.6	36,000.00	.610259	21.97
If 65 or over, and the	his is your prima	ry residence, you may be				
eligible for a Sr. Ci	tizen exemption.	You must apply by 3/1.				

Property description(s): 08/16 06 03

Penalty/Interest	<u>Amount</u>	<u> 1 otai Due</u>
0.00	641.10	641.10
6.41	641.10	647.51
12.82	641.10	653.92
	0.00 6.41	0.00 641.10 6.41 641.10

TOTAL TAXES DUE

\$641.10

Apply For Third Party Notification By: 12/15/2014

CHECK BOX [] AND RETURN ENTIRE BILL FOR RECEIPT

Bill No. 2014 TOWN & COUNTY TAXES 001037 RECEIVER'S STUB 044200 6.004-1-6 Town of: Freedom Pay By: 01/31/2014 **Bank Code** 0.00 641.10 641.10 School: Yorkshire/pioneer 02/28/2014 6.41 641.10 647.51 Property Address: 11842 North Rd TOTAL TAXES DUE 03/31/2014 12.82 641.10 653.92 \$641.10

Rozanski Frank A Rozanski Daniel 40 Treehaven Rd West Senenca, NY 14224



* For Fiscal Year 01/01/2014 to 12/31/2014

Bill No. Sequence No.

001038 923 1 of 1

Page No.

MAKE CHECKS PAYABLE TO:

* Warrant Date 12/11/2013

Freedom Tax Collector 1188 Eagle Street POB 89 Sandusky, NY 14133

716-492-0961 ext 1

1188 Eagle St Mon 9:00AM-1PM Wed 1-4PM (Jan only) Thurs 1-4PM (Jan only) & 6-9PM Fri 9:00AM-1PM

Rozeski Anthony Rozeski Marcia M

1597 Edmunds Rd Freedom, NY 14065

SWIS S/B/L ADDRESS & LEGAL DESCRIPTION & CK DIGIT TO PAY IN PERSON

> 14.003-1-3.2 044200

Address: 1597 Edmunds Rd

Town of: Freedom

School: Yorkshire/pioneer

NYS Tax & Finance School District Code:

240 - Rural res Roll Sect. 1

27.65

Parcel Acreage:

1099 Account No.

Bank Code

CNTY 19,991,024 **Estimated State Aid:**

193,500

TOWN 101,000

PROPERTY TAXPAYER'S BILL OF RIGHTS

The Total Assessed Value of this property is:

The Uniform Percentage of Value used to establish assessments in your municipality was: 100.00 The assessor estimates the Full Market Value of this property as of July 1, 2012 was: 193,500

Sat 9:00AM - Noon

If you feel your assessment is too high, you have the right to seek a reduction in the future. For further information, please talk to your assessor or go to www.cattco.org/real_property. Please note that the period for filing complaints

on the above assessment has passed.

For more information, call your assessor at 716/492-0961

Value Tax Purpose Full Value Estimate Value Exemption Exemption Tax Purpose Full Value Estimate

PROPERTY TAX	<u>ES</u>		% Change From	Taxable Assessed Value or Units	Rates per \$1000	
Taxing Purpose		Total Tax Levy	Prior Year		or per Unit	Tax Amount
County Tax - 2014		974,852	6.0	193,500.00	8.311893	1,608.35
Medicaid		572,071	-1.1	193,500.00	4.877657	943.83
Town Tax - 2014		470,669	0.5	193,500.00	4.008312	775.61
Arcade Fire	TOTAL	51,819	8.6	193,500.00	.610259	118.09
If 65 or over, and th	nis is your prima	ry residence, you may be				
eligible for a Sr. Citizen exemption. You must apply by 3/1.						

Property description(s): 04 06 04

Penaity/Interest	<u>Amount</u>	<u> 1 otai Due</u>
0.00	3,445.88	3,445.88
34.46	3,445.88	3,480.34
68.92	3,445.88	3,514.80
	0.00 34.46	0.00 3,445.88 34.46 3,445.88

TOTAL TAXES DUE

\$3,445.88

Apply For Third Party Notification By: 12/15/2014

CHECK BOX [] AND RETURN ENTIRE BILL FOR RECEIPT

Bill No. 2014 TOWN & COUNTY TAXES 001038 044200 14.003-1-3.2 RECEIVER'S STUB Town of: Freedom Pay By: 01/31/2014 **Bank Code** 0.00 3,445.88 3,445.88 School: Yorkshire/pioneer 02/28/2014 34.46 3,445.88 3,480.34 Property Address: 1597 Edmunds Rd TOTAL TAXES DUE 03/31/2014 68.92 3,445.88 3,514.80 \$3,445.88

Rozeski Anthony Rozeski Marcia M 1597 Edmunds Rd Freedom, NY 14065



* For Fiscal Year 01/01/2014 to 12/31/2014

* Warrant Date 12/11/2013

Bill No. Sequence No.

95.93

001039

924

.45

Page No. 1 of 1

MAKE CHECKS PAYABLE TO:

Freedom Tax Collector 1188 Eagle Street POB 89 Sandusky, NY 14133

716-492-0961 ext 1

TO PAY IN PERSON

1188 Eagle St Mon 9:00AM-1PM Wed 1-4PM (Jan only)

Thurs 1-4PM (Jan only) & 6-9PM

Fri 9:00AM-1PM Sat 9:00AM - Noon

Rule David E 444 W Main St Arcade, NY 14009

SWIS S/B/L ADDRESS & LEGAL DESCRIPTION & CK DIGIT

13.004-1-22.2 044200 Address: Stone Quarry Rd

Town of: Freedom

School: Yorkshire/pioneer

NYS Tax & Finance School District Code:

71,000

100.00

322 - Rural vac>10 Roll Sect. 1

Parcel Acreage: Account No.

1524

Bank Code

Estimated State Aid:

CNTY 19,991,024

TOWN 101,000

PROPERTY TAXPAYER'S BILL OF RIGHTS

The Total Assessed Value of this property is:

The Uniform Percentage of Value used to establish assessments in your municipality was:

The assessor estimates the Full Market Value of this property as of July 1, 2012 was:

71,000 If you feel your assessment is too high, you have the right to seek a reduction in the future. For further information, please talk to your assessor or go to www.cattco.org/real_property. Please note that the period for filing complaints

on the above assessment has passed.

For more information, call your assessor at 716/492-0961

Value Tax Purpose Full Value Estimate Value Exemption Exemption Tax Purpose Full Value Estimate

PROPERTY TAXI Taxing Purpose	<u>ES</u>	Total Tax Levy	% Change From <u>Prior Year</u>	Taxable Assessed Value or Units	Rates per \$1000 or per Unit	Tax Amount
County Tax - 2014		974,852	6.0	71,000.00	8.311893	590.14
Medicaid		572,071	-1.1	71,000.00	4.877657	346.31
Town Tax - 2014		470,669	0.5	71,000.00	4.008312	284.59
Delevan Fire	TOTAL	9,000	0.0	71,000.00	.386094	27.41
If 65 or over, and this is your primary residence, you may be						
eligible for a Sr. Cit	izen exemption.	You must apply by 3/1.				

PENALTY SCHEDULE	Penalty/Interest	Amount	Total Due	TOTAL TAXES DUE	¢1 240
Due By: 01/31/2014	0.00	1,248.45	1,248.45	IOIAL TAXES DUE	\$1,248.
02/28/2014	12.48	1,248.45	1,260.93		
03/31/2014	24 97	1 248 45	1 273 42		

Apply For Third Party Notification By: 12/15/2014

CHECK BOX [] AND RETURN ENTIRE BILL FOR RECEIPT

Bill No. 001039 2014 TOWN & COUNTY TAXES 044200 13.004-1-22.2 RECEIVER'S STUB Town of: Freedom Pay By: 01/31/2014 **Bank Code** 0.00 1.248.45 1,248,45 School: Yorkshire/pioneer 02/28/2014 12.48 1,248.45 1,260.93 Property Address: TOTAL TAXES DUE Stone Quarry Rd 03/31/2014 24.97 1,248.45 1,273.42 \$1,248.45

Rule David E 444 W Main St Arcade, NY 14009



* For Fiscal Year 01/01/2014 to 12/31/2014

* Warrant Date 12/11/2013

Bill No. Sequence No.

001040 925

Page No. 1 of 1

MAKE CHECKS PAYABLE TO:

Freedom Tax Collector 1188 Eagle Street POB 89 Sandusky, NY 14133

716-492-0961 ext 1

TO PAY IN PERSON

1188 Eagle St Mon 9:00AM-1PM

Wed 1-4PM (Jan only)

Thurs 1-4PM (Jan only) & 6-9PM

Fri 9:00AM-1PM Sat 9:00AM - Noon

Rule David-Donald 6 Bixby Hill Rd Arcade, NY 14009

SWIS S/B/L ADDRESS & LEGAL DESCRIPTION & CK DIGIT

13.004-1-19 044200

Address: Delevan-Elton Rd

Town of: Freedom

Yorkshire/pioneer School:

NYS Tax & Finance School District Code:

44,000

100.00

720 - Mine/quarry Roll Sect. 1

Parcel Acreage:

Account No.

Bank Code

CNTY 19,991,024 **Estimated State Aid:**

10.62

TOWN 101,000

PROPERTY TAXPAYER'S BILL OF RIGHTS

The Total Assessed Value of this property is:

The Uniform Percentage of Value used to establish assessments in your municipality was:

The assessor estimates the Full Market Value of this property as of July 1, 2012 was:

44,000 If you feel your assessment is too high, you have the right to seek a reduction in the future. For further information, please talk to your assessor or go to www.cattco.org/real_property. Please note that the period for filing complaints

on the above assessment has passed.

For more information, call your assessor at 716/492-0961

Value Tax Purpose Full Value Estimate Value Exemption Exemption Tax Purpose Full Value Estimate

PROPERTY TAXE	E <u>S</u>		% Change From	Taxable Assessed Value or Units	Rates per \$1000	
Taxing Purpose		Total Tax Levy	Prior Year		or per Unit	Tax Amount
County Tax - 2014		974,852	6.0	44,000.00	8.311893	365.72
Medicaid		572,071	-1.1	44,000.00	4.877657	214.62
Town Tax - 2014		470,669	0.5	44,000.00	4.008312	176.37
Delevan Fire	TOTAL	9,000	0.0	44,000.00	.386094	16.99
If 65 or over, and this is your primary residence, you may be						
eligible for a Sr. Citizen exemption. You must apply by 3/1.						

Property description(s): 27 06 04

PENALTY SCHEDULE		Penaity/Interest	<u>Amount</u>	Total Due
Due By:	01/31/2014	0.00	773.70	773.70
	02/28/2014	7.74	773.70	781.44
	03/31/2014	15.47	773.70	789.17

TOTAL TAXES DUE

\$773.70

Apply For Third Party Notification By: 12/15/2014

Freedom

Yorkshire/pioneer

Delevan-Elton Rd

CHECK BOX [] AND RETURN ENTIRE BILL FOR RECEIPT

2014 TOWN & COUNTY TAXES RECEIVER'S STUB

Pay By: 01/31/2014 0.00 773.70 773.70 02/28/2014 7.74 773.70 03/31/2014 15.47 773.70

781.44 789.17

Bill No. 001040 044200 13.004-1-19

Bank Code

TOTAL TAXES DUE

\$773.70

Rule David-Donald 6 Bixby Hill Rd Arcade, NY 14009

Town of:

School:



* For Fiscal Year 01/01/2014 to 12/31/2014

* Warrant Date 12/11/2013

Bill No. Sequence No.

2.50

001041

Page No.

926 1 of 1

MAKE CHECKS PAYABLE TO:

Freedom Tax Collector 1188 Eagle Street POB 89 Sandusky, NY 14133

716-492-0961 ext 1

TO PAY IN PERSON

1188 Eagle St Mon 9:00AM-1PM Wed 1-4PM (Jan only)

Thurs 1-4PM (Jan only) & 6-9PM

Fri 9:00AM-1PM Sat 9:00AM - Noon

Rule Dean L 82 Wardman Rd Kenmore, NY 14217

SWIS S/B/L ADDRESS & LEGAL DESCRIPTION & CK DIGIT

13.004-1-22.1 044200

Address: Stone Quarry Rd

Town of: Freedom

School: Yorkshire/pioneer

NYS Tax & Finance School District Code:

26,800

100.00

26,800

260 - Seasonal res Roll Sect. 1

Parcel Acreage:

Account No. 5041

Estimated State Aid:

Bank Code

CNTY 19,991,024

TOWN 101,000

PROPERTY TAXPAYER'S BILL OF RIGHTS

The Total Assessed Value of this property is:

The Uniform Percentage of Value used to establish assessments in your municipality was:

The assessor estimates the Full Market Value of this property as of July 1, 2012 was:

If you feel your assessment is too high, you have the right to seek a reduction in the future. For further information, please talk to your assessor or go to www.cattco.org/real_property. Please note that the period for filing complaints

on the above assessment has passed.

For more information, call your assessor at 716/492-0961

Value Tax Purpose Full Value Estimate Value Exemption Exemption Tax Purpose Full Value Estimate

PROPERTY TAXI Taxing Purpose	<u>ES</u>	Total Tax Levy	% Change From <u>Prior Year</u>	Taxable Assessed Value or Units	Rates per \$1000 or per Unit	Tax Amount
County Tax - 2014		974,852	6.0	26,800.00	8.311893	222.76
Medicaid		572,071	-1.1	26,800.00	4.877657	130.72
Town Tax - 2014		470,669	0.5	26,800.00	4.008312	107.42
Delevan Fire	TOTAL	9,000	0.0	26,800.00	.386094	10.35
If 65 or over, and this is your primary residence, you may be						
eligible for a Sr. Cit	izen exemption.	You must apply by 3/1.				

PENALTY SCHEDULE	Penalty/Interest	Amount	Total Due	TOTAL TAVES DIE	\$471.25
Due By: 01/31/2014	0.00	471.25	471.25	TOTAL TAXES DUE	\$4/1.25
02/28/2014	4.71	471.25	475.96		
03/31/2014	9.43	471.25	480.68		

Apply For Third Party Notification By: 12/15/2014

CHECK BOX [] AND RETURN ENTIRE BILL FOR RECEIPT

Bill No. 001041 2014 TOWN & COUNTY TAXES 044200 13.004-1-22.1 RECEIVER'S STUB Freedom Town of: Pay By: 01/31/2014 **Bank Code** 0.00 471.25 471.25 School: Yorkshire/pioneer 02/28/2014 4.71 471.25 475.96 Property Address: TOTAL TAXES DUE Stone Quarry Rd 03/31/2014 9.43 471.25 480.68 \$471.25

Rule Dean L 82 Wardman Rd Kenmore, NY 14217



* For Fiscal Year 01/01/2014 to 12/31/2014

* Warrant Date 12/11/2013

Bill No. Sequence No.

001042 927

Page No.

1 of 1

MAKE CHECKS PAYABLE TO:

Freedom Tax Collector 1188 Eagle Street POB 89 Sandusky, NY 14133

716-492-0961 ext 1

Ag Dist

TO PAY IN PERSON

1188 Eagle St Mon 9:00AM-1PM Wed 1-4PM (Jan only)

Thurs 1-4PM (Jan only) & 6-9PM

Fri 9:00AM-1PM Sat 9:00AM - Noon

Rule Donald L Rule Rebecca W 376 Freedom Rd Freedom, NY 14065

SWIS S/B/L ADDRESS & LEGAL DESCRIPTION & CK DIGIT

14.002-2-33.1 044200 Address: 376 Freedom Rd Town of: Freedom

School: Yorkshire/pioneer

NYS Tax & Finance School District Code:

112 - Dairy farm Roll Sect. 1

Parcel Acreage: 136.80

Account No.

Bank Code

CNTY 19,991,024 **Estimated State Aid:**

240,300

100.00

240,300

TOWN 101,000

PROPERTY TAXPAYER'S BILL OF RIGHTS

The Total Assessed Value of this property is:

The Uniform Percentage of Value used to establish assessments in your municipality was: The assessor estimates the Full Market Value of this property as of July 1, 2012 was:

If you feel your assessment is too high, you have the right to seek a reduction in the future. For further information, please talk to your assessor or go to www.cattco.org/real_property. Please note that the period for filing complaints on the above assessment has passed.

Full Value Estimate Exemption <u>Value</u> <u>Tax Purpose</u> Exemption Value Tax Purpose Full Value Estimate Ag Bldg 22,800 CO/TOWN/SCH Ag Bldg 11,300 CO/TOWN/SCH 11,300 22,800 53,799 CO/TOWN/SCH 53,799

PROPERTY TAXES Taxing Purpose	Total Tax Levy	% Change From <u>Prior Year</u>	Taxable Assessed Value or Units	Rates per \$1000 or per Unit	Tax Amount	
County Tax - 2014	974,852	6.0	152,401.00	8.311893	1,266.74	
Medicaid	572,071	-1.1	152,401.00	4.877657	743.36	
Town Tax - 2014	470,669	0.5	152,401.00	4.008312	610.87	
Arcade Fire TOTA	L 51,819	8.6	240,300.00	.610259	146.65	
If 65 or over, and this is your primary residence, you may be						

MAY BE SUBJECT TO PAYMENT UNDER RPTL 483 UNTIL 2023

eligible for a Sr. Citizen exemption. You must apply by 3/1. For more information, call your assessor at 716/492-0961

Property description(s): 06/13/14 06 03

PENALTY SCHEDULE	Penalty/Interest	<u>Amount</u>	Total Due	п
Due By: 01/31/2014	0.00	2,767.62	2,767.62	J
02/28/2014	27.68	2,767.62	2,795.30	
03/31/2014	55.35	2,767.62	2,822.97	

TOTAL TAXES DUE

\$2,767.62

Apply For Third Party Notification By: 12/15/2014

CHECK BOX [] AND RETURN ENTIRE BILL FOR RECEIPT

Bill No. 2014 TOWN & COUNTY TAXES 001042 044200 14.002-2-33.1 RECEIVER'S STUB Town of: Freedom Pay By: 01/31/2014 **Bank Code** 0.00 2,767.62 2,767.62 School: Yorkshire/pioneer 02/28/2014 27.68 2,767.62 2,795.30 Property Address: 376 Freedom Rd TOTAL TAXES DUE 03/31/2014 55.35 2,767.62 2,822.97 \$2,767.62

Rule Donald L Rule Rebecca W 376 Freedom Rd Freedom, NY 14065



* For Fiscal Year 01/01/2014 to 12/31/2014

* Warrant Date 12/11/2013

Bill No. Sequence No.

35.15

001043

928

Page No. 1 of 1

MAKE CHECKS PAYABLE TO:

Freedom Tax Collector 1188 Eagle Street POB 89 Sandusky, NY 14133

716-492-0961 ext 1

TO PAY IN PERSON

1188 Eagle St Mon 9:00AM-1PM

Wed 1-4PM (Jan only)

Thurs 1-4PM (Jan only) & 6-9PM

Fri 9:00AM-1PM Sat 9:00AM - Noon

Rule Donald L Rule Rebecca W 376 Freedom Rd Freedom, NY 14065

SWIS S/B/L ADDRESS & LEGAL DESCRIPTION & CK DIGIT

14.002-2-33.3 044200

Address: 376 Freedom Rd

Town of: Freedom

Yorkshire/pioneer School:

NYS Tax & Finance School District Code:

42,000

100.00

105 - Vac farmland Roll Sect. 1

Parcel Acreage:

Account No.

Estimated State Aid:

Bank Code

CNTY 19,991,024

TOWN 101,000

PROPERTY TAXPAYER'S BILL OF RIGHTS

The Total Assessed Value of this property is:

The Uniform Percentage of Value used to establish assessments in your municipality was:

The assessor estimates the Full Market Value of this property as of July 1, 2012 was:

42,000 If you feel your assessment is too high, you have the right to seek a reduction in the future. For further information, please talk to your assessor or go to www.cattco.org/real_property. Please note that the period for filing complaints

on the above assessment has passed.

Value Tax Purpose Full Value Estimate Value Exemption Exemption Tax Purpose Full Value Estimate Ag Dist 13,459 CO/TOWN/SCH 13,459

PROPERTY TAXES <u>Taxing Purpose</u>	Total Tax Levy	% Change From <u>Prior Year</u>	Taxable Assessed Value or Units	Rates per \$1000 or per Unit	Tax Amount
County Tax - 2014	974,852	6.0	28,541.00	8.311893	237.23
Medicaid	572,071	-1.1	28,541.00	4.877657	139.21
Town Tax - 2014	470,669	0.5	28,541.00	4.008312	114.40
Arcade Fire TOTAL	51,819	8.6	42,000.00	.610259	25.63
If 65 or over, and this is your prin	mary residence, you may be				

eligible for a Sr. Citizen exemption. You must apply by 3/1. For more information, call your assessor at 716/492-0961

MAY BE SUBJECT TO PAYMENT UNDER AG DIST LAW UNTIL 2017

Property description(s): 06/13/14 06 03

PENALTY SCHEDULE	Penalty/Interest	<u>Amount</u>	Total Due	TOTAL T
Due By: 01/31/2014	0.00	516.47	516.47	TOTAL T
02/28/2014	5.16	516.47	521.63	
03/31/2014	10.33	516.47	526.80	

TAXES DUE

\$516.47

\$516.47

Apply For Third Party Notification By: 12/15/2014

CHECK BOX [] AND RETURN ENTIRE BILL FOR RECEIPT

Bill No. 001043 2014 TOWN & COUNTY TAXES 044200 14.002-2-33.3 RECEIVER'S STUB Town of: Freedom Pay By: 01/31/2014 **Bank Code** 0.00 516.47 516.47 School: Yorkshire/pioneer 02/28/2014 5.16 516.47 521.63 Property Address: 376 Freedom Rd TOTAL TAXES DUE 03/31/2014 10.33 526.80 516.47

Rule Donald L Rule Rebecca W 376 Freedom Rd Freedom, NY 14065



* For Fiscal Year 01/01/2014 to 12/31/2014

* Warrant Date 12/11/2013

Bill No. Sequence No.

001046

929 1 of 1

Page No.

6.15

MAKE CHECKS PAYABLE TO:

Freedom Tax Collector 1188 Eagle Street POB 89 Sandusky, NY 14133

716-492-0961 ext 1

TO PAY IN PERSON

1188 Eagle St Mon 9:00AM-1PM Wed 1-4PM (Jan only)

Thurs 1-4PM (Jan only) & 6-9PM

Fri 9:00AM-1PM Sat 9:00AM - Noon

Ruth Veronica M 12140 Transit Line Rd

Springville, NY 14141-9217

SWIS S/B/L ADDRESS & LEGAL DESCRIPTION & CK DIGIT

13.004-1-13 044200

Address: 10744 Marble Springs Rd

Town of: Freedom

School: Yorkshire/pioneer

NYS Tax & Finance School District Code:

65,200

100.00

65,200

210 - 1 Family Res Roll Sect. 1

Parcel Acreage:

Account No.

Estimated State Aid:

Bank Code

CNTY 19,991,024

TOWN 101,000

PROPERTY TAXPAYER'S BILL OF RIGHTS

The Total Assessed Value of this property is:

The Uniform Percentage of Value used to establish assessments in your municipality was:

The assessor estimates the Full Market Value of this property as of July 1, 2012 was:

If you feel your assessment is too high, you have the right to seek a reduction in the future. For further information, please talk to your assessor or go to www.cattco.org/real_property. Please note that the period for filing complaints on the above assessment has passed.

Value Tax Purpose Full Value Estimate Value Exemption Exemption Tax Purpose Full Value Estimate

PROPERTY TAXE	<u>S</u>		% Change From	Taxable Assessed Value or Units	Rates per \$1000	
Taxing Purpose		Total Tax Levy	Prior Year		<u>or per Unit</u>	Tax Amount
County Tax - 2014		974,852	6.0	65,200.00	8.311893	541.94
Medicaid		572,071	-1.1	65,200.00	4.877657	318.02
Town Tax - 2014		470,669	0.5	65,200.00	4.008312	261.34
Delevan Fire	TOTAL	9,000	0.0	65,200.00	.386094	25.17
If 65 or over, and this is your primary residence, you may be						

eligible for a Sr. Citizen exemption. You must apply by 3/1. For more information, call your assessor at 716/492-0961

Property description(s): 19 06 03

PENALTY SCHEDULE	Penalty/Interest	Amount	Total Due	TOTAL TAVECDIE
Due By: 01/31/2014	0.00	1,146.47	1,146.47	TOTAL TAXES DUE
02/28/2014	11.46	1,146.47	1,157.93	
03/31/2014	22.93	1,146.47	1,169.40	

\$1,146.47

Apply For Third Party Notification By: 12/15/2014

CHECK BOX [] AND RETURN ENTIRE BILL FOR RECEIPT

Bill No. 001046 2014 TOWN & COUNTY TAXES 044200 RECEIVER'S STUB 13.004-1-13 Freedom Town of: Pay By: 01/31/2014 **Bank Code** 0.00 1.146.47 1.146.47 School: Yorkshire/pioneer 02/28/2014 11.46 1,146.47 1,157.93 Property Address: 10744 Marble Springs Rd TOTAL TAXES DUE 03/31/2014 22.93 1,146.47 1,169.40 \$1,146.47

Ruth Veronica M 12140 Transit Line Rd Springville, NY 14141-9217



* For Fiscal Year 01/01/2014 to 12/31/2014

* Warrant Date 12/11/2013

Bill No. Sequence No.

001047

Page No.

930 1 of 1

MAKE CHECKS PAYABLE TO:

Freedom Tax Collector 1188 Eagle Street POB 89 Sandusky, NY 14133

716-492-0961 ext 1

TO PAY IN PERSON

1188 Eagle St Mon 9:00AM-1PM Wed 1-4PM (Jan only)

Thurs 1-4PM (Jan only) & 6-9PM

Fri 9:00AM-1PM Sat 9:00AM - Noon

Rvdza Paul J Rydza Phyllis L 8410 SW 21st St Davie, FL 33324

SWIS S/B/L ADDRESS & LEGAL DESCRIPTION & CK DIGIT

6.004-1-4.8 044200 Address: North Rd Town of: Freedom

Yorkshire/pioneer School:

NYS Tax & Finance School District Code:

322 - Rural vac>10 Roll Sect. 1 2.00

9,700

9,700

100.00

Parcel Acreage: Account No.

Bank Code

Estimated State Aid:

CNTY 19,991,024

TOWN 101,000

PROPERTY TAXPAYER'S BILL OF RIGHTS

The Total Assessed Value of this property is:

The Uniform Percentage of Value used to establish assessments in your municipality was:

The assessor estimates the Full Market Value of this property as of July 1, 2012 was: If you feel your assessment is too high, you have the right to seek a reduction in the future. For further information,

please talk to your assessor or go to www.cattco.org/real_property. Please note that the period for filing complaints on the above assessment has passed.

Value Tax Purpose Full Value Estimate Value Exemption Exemption Tax Purpose Full Value Estimate

PROPERTY TAX Taxing Purpose	<u>ES</u>	Total Tax Levy	% Change From Prior Year	Taxable Assessed Value or Units	Rates per \$1000 or per Unit	Tax Amount
Taxing Turposc		Total Tax Levy	11101 Icai		or per cint	1 ax Amount
County Tax - 2014		974,852	6.0	9,700.00	8.311893	80.63
Medicaid		572,071	-1.1	9,700.00	4.877657	47.31
Town Tax - 2014		470,669	0.5	9,700.00	4.008312	38.88
Arcade Fire	TOTAL	51,819	8.6	9,700.00	.610259	5.92
If 65 or over, and this is your primary residence, you may be						
eligible for a Sr. Ci	tizen exemption.	You must apply by 3/1.				
For more information	on, call your ass	essor at 716/492-0961				

Property description(s): 16 06 03

renaity/interest	Amount	1 otal Due
0.00	172.74	172.74
1.73	172.74	174.47
3.45	172.74	176.19
	0.00 1.73	0.00 172.74 1.73 172.74

TOTAL TAXES DUE

\$172.74

Apply For Third Party Notification By: 12/15/2014

CHECK BOX [] AND RETURN ENTIRE BILL FOR RECEIPT

Bill No. 2014 TOWN & COUNTY TAXES 001047 044200 RECEIVER'S STUB 6.004-1-4.8 Town of: Freedom Pay By: 01/31/2014 **Bank Code** 0.00 172.74 172.74 School: Yorkshire/pioneer 02/28/2014 1.73 172.74 174.47 Property Address: TOTAL TAXES DUE North Rd 03/31/2014 172.74 176.19 3.45 \$172.74

Rydza Paul J Rydza Phyllis L 8410 SW 21st St Davie, FL 33324



* For Fiscal Year 01/01/2014 to 12/31/2014

* Warrant Date 12/11/2013

Bill No. Sequence No.

001048

Page No.

931 1 of 1

MAKE CHECKS PAYABLE TO:

Freedom Tax Collector 1188 Eagle Street POB 89 Sandusky, NY 14133

716-492-0961 ext 1

TO PAY IN PERSON

1188 Eagle St Mon 9:00AM-1PM Wed 1-4PM (Jan only)

Thurs 1-4PM (Jan only) & 6-9PM

Fri 9:00AM-1PM Sat 9:00AM - Noon

Saari Ernest O 9745 Clipnock Rd East Bethany, NY 14054

SWIS S/B/L ADDRESS & LEGAL DESCRIPTION & CK DIGIT

6.003-4-10 044200 Address: Sunrise Ln Town of: Freedom

Yorkshire/pioneer School:

NYS Tax & Finance School District Code:

12,900

100.00

314 - Rural vac<10 Roll Sect. 1

5.07

Parcel Acreage: Account No.

Bank Code

Estimated State Aid:

CNTY 19,991,024

TOWN 101,000

PROPERTY TAXPAYER'S BILL OF RIGHTS

The Total Assessed Value of this property is:

The Uniform Percentage of Value used to establish assessments in your municipality was: The assessor estimates the Full Market Value of this property as of July 1, 2012 was:

12,900 If you feel your assessment is too high, you have the right to seek a reduction in the future. For further information, please talk to your assessor or go to www.cattco.org/real_property. Please note that the period for filing complaints

on the above assessment has passed.

Value Tax Purpose Full Value Estimate Value Exemption Exemption Tax Purpose Full Value Estimate

PROPERTY TAX	<u>ES</u>		% Change From	Taxable Assessed Value or Units	Rates per \$1000			
Taxing Purpose		Total Tax Levy	Prior Year		or per Unit	Tax Amount		
County Tax - 2014		974,852	6.0	12,900.00	8.311893	107.22		
Medicaid		572,071	-1.1	12,900.00	4.877657	62.92		
Town Tax - 2014		470,669	0.5	12,900.00	4.008312	51.71		
Arcade Fire	TOTAL	51,819	8.6	12,900.00	.610259	7.87		
If 65 or over, and this is your primary residence, you may be								
eligible for a Sr. Cit	eligible for a Sr. Citizen exemption. You must apply by 3/1.							

Property description(s): 32 06 03 Hill Top Forest

For more information, call your assessor at 716/492-0961

PENALTY SCHEDULE	Penalty/Interest	Amount	Total Due
Due By: 01/31/2014	0.00	229.72	229.72
02/28/2014	2.30	229.72	232.02
03/31/2014	4.59	229.72	234.31

TOTAL TAXES DUE

\$229.72

Apply For Third Party Notification By: 12/15/2014

CHECK BOX [] AND RETURN ENTIRE BILL FOR RECEIPT

Bill No. 2014 TOWN & COUNTY TAXES 001048 RECEIVER'S STUB 044200 6.003-4-10 Town of: Freedom Pay By: 01/31/2014 **Bank Code** 0.00 229.72 229.72 School: Yorkshire/pioneer 02/28/2014 2.30 229.72 232.02 Property Address: TOTAL TAXES DUE Sunrise Ln 03/31/2014 4.59 229.72 234.31 \$229.72

Saari Ernest O 9745 Clipnock Rd East Bethany, NY 14054



* For Fiscal Year 01/01/2014 to 12/31/2014

* Warrant Date 12/11/2013

Bill No. Sequence No.

001049 932

Page No.

932 1 of 1

MAKE CHECKS PAYABLE TO:

Freedom Tax Collector 1188 Eagle Street POB 89 Sandusky, NY 14133

716-492-0961 ext 1

TO PAY IN PERSON

1188 Eagle St Mon 9:00AM-1PM

Wed 1-4PM (Jan only)

Thurs 1-4PM (Jan only) & 6-9PM

Fri 9:00AM-1PM Sat 9:00AM - Noon

Sack Steven W 11740 Rt 98 Freedom, NY 14065 SWIS S/B/L ADDRESS & LEGAL DESCRIPTION & CK DIGIT

044200 6.003-1-23 Address: 11740 Rte 98 **Town of:** Freedom

School: Yorkshire/pioneer

NYS Tax & Finance School District Code: 270 - Mfg housing Roll Sect. 1

38,100

100.00

38,100

270 - Mfg housing Roll Sector Parcel Dimensions: 100.00 X 317.00

Account No. 0436

Bank Code

Estimated State Aid:

CNTY 19,991,024

TOWN 101,000

PROPERTY TAXPAYER'S BILL OF RIGHTS

The Total Assessed Value of this property is:

The **Uniform Percentage of Value** used to establish assessments in your municipality was: The assessor estimates the **Full Market Value** of this property **as of July 1, 2012 was:**

If you feel your assessment is too high, you have the right to seek a reduction in the future. For further information, please talk to your assessor or go to www.cattco.org/real_property. Please note that the period for filing complaints

on the above assessment has passed.

For more information, call your assessor at 716/492-0961

<u>Exemption</u> <u>Value Tax Purpose</u> <u>Full Value Estimate</u> <u>Exemption</u> <u>Value Tax Purpose</u> <u>Full Value Estimate</u>

PROPERTY TAXE <u>Taxing Purpose</u>	<u>es</u>	Total Tax Levy	% Change From <u>Prior Year</u>	Taxable Assessed Value or Units	Rates per \$1000 or per Unit	Tax Amount		
County Tax - 2014		974,852	6.0	38,100.00	8.311893	316.68		
Medicaid		572,071	-1.1	38,100.00	4.877657	185.84		
Town Tax - 2014		470,669	0.5	38,100.00	4.008312	152.72		
Arcade Fire	TOTAL	51,819	8.6	38,100.00	.610259	23.25		
If 65 or over, and this is your primary residence, you may be								
eligible for a Sr. Citi	zen exemption	You must apply by 3/1.						

Property description(s): 07 06 04

PENALTY SCHEDULE	Penalty/Interest	<u>Amount</u>	Total Due
Due By: 01/31/2014	0.00	678.49	678.49
02/28/2014	6.78	678.49	685.27
03/31/2014	13.57	678.49	692.06

TOTAL TAXES DUE

\$678.49

Apply For Third Party Notification By: 12/15/2014

Taxes paid by _____CA CH

CHECK BOX [] AND RETURN ENTIRE BILL FOR RECEIPT

Bill No. 2014 TOWN & COUNTY TAXES 001049 RECEIVER'S STUB 044200 6.003-1-23 Town of: Freedom Pay By: 01/31/2014 **Bank Code** 0.00 678.49 678.49 School: Yorkshire/pioneer 02/28/2014 6.78 678.49 685.27 Property Address: 11740 Rte 98 TOTAL TAXES DUE 03/31/2014 678.49 692.06 13.57 \$678.49

Sack Steven W 11740 Rt 98 Freedom, NY 14065



* For Fiscal Year 01/01/2014 to 12/31/2014

* Warrant Date 12/11/2013

Bill No. Sequence No.

001050 933 1 of 1

Page No.

MAKE CHECKS PAYABLE TO:

Freedom Tax Collector 1188 Eagle Street POB 89 Sandusky, NY 14133

716-492-0961 ext 1

TO PAY IN PERSON 1188 Eagle St Mon 9:00AM-1PM

Wed 1-4PM (Jan only)

Thurs 1-4PM (Jan only) & 6-9PM

Fri 9:00AM-1PM Sat 9:00AM - Noon

Sampson Gary K Sampson Charlotte 11707 Rte 98

Freedom, NY 14065-9788

SWIS S/B/L ADDRESS & LEGAL DESCRIPTION & CK DIGIT

6.003-2-5 044200 Address: 11707 Rte 98 Town of: Freedom

Yorkshire/pioneer School:

NYS Tax & Finance School District Code:

24,200

100.00

24,200

270 - Mfg housing Roll Sect. 1 **Parcel Dimensions:** 100.00 X 420.70

Account No.

Bank Code

Estimated State Aid:

CNTY 19,991,024

TOWN 101,000

PROPERTY TAXPAYER'S BILL OF RIGHTS

The Total Assessed Value of this property is:

For more information, call your assessor at 716/492-0961

The Uniform Percentage of Value used to establish assessments in your municipality was:

The assessor estimates the Full Market Value of this property as of July 1, 2012 was:

If you feel your assessment is too high, you have the right to seek a reduction in the future. For further information, please talk to your assessor or go to www.cattco.org/real_property. Please note that the period for filing complaints on the above assessment has passed.

Value Tax Purpose Full Value Estimate Value Exemption Exemption Tax Purpose Full Value Estimate

PROPERTY TAXI Taxing Purpose	<u>ES</u>	Total Tax Levy	% Change From <u>Prior Year</u>	Taxable Assessed Value or Units	Rates per \$1000 or per Unit	Tax Amount			
County Tax - 2014		974,852	6.0	24,200.00	8.311893	201.15			
Medicaid		572,071	-1.1	24,200.00	4.877657	118.04			
Town Tax - 2014		470,669	0.5	24,200.00	4.008312	97.00			
Arcade Fire	TOTAL	51,819	8.6	24,200.00	.610259	14.77			
If 65 or over, and this is your primary residence, you may be									
eligible for a Sr. Cit	eligible for a Sr. Citizen exemption. You must apply by 3/1.								

Property description(s): 07 06 04

Penalty/Interest	<u>Amount</u>	Total Due
0.00	430.96	430.96
4.31	430.96	435.27
8.62	430.96	439.58
	0.00 4.31	0.00 430.96 4.31 430.96

TOTAL TAXES DUE

\$430.96

Apply For Third Party Notification By: 12/15/2014

CHECK BOX [] AND RETURN ENTIRE BILL FOR RECEIPT

Bill No. 2014 TOWN & COUNTY TAXES 001050 RECEIVER'S STUB 044200 6.003-2-5 Town of: Freedom Pay By: 01/31/2014 **Bank Code** 0.00 430.96 430.96 School: Yorkshire/pioneer 02/28/2014 4.31 430.96 435.27 Property Address: 11707 Rte 98 TOTAL TAXES DUE 03/31/2014 430.96 439.58 8.62 \$430.96

Sampson Gary K Sampson Charlotte 11707 Rte 98 Freedom, NY 14065-9788



* For Fiscal Year 01/01/2014 to 12/31/2014

* Warrant Date 12/11/2013

Bill No. Sequence No.

Page No.

001051

934 1 of 1

SWIS S/B/L ADDRESS & LEGAL DESCRIPTION & CK DIGIT

MAKE CHECKS PAYABLE TO:

Freedom Tax Collector 1188 Eagle Street POB 89 Sandusky, NY 14133

716-492-0961 ext 1

TO PAY IN PERSON 1188 Eagle St Mon 9:00AM-1PM Wed 1-4PM (Jan only) Thurs 1-4PM (Jan only) & 6-9PM

Fri 9:00AM-1PM Sat 9:00AM - Noon

Sampson Phillip Sampson Patricia 9864 Rte 98

Farmersville, NY 14060

23.002-2-14 044200 Address: Gilmor Rd (Off) Town of: Freedom

School: Yorkshire/pioneer

NYS Tax & Finance School District Code:

11.600

322 - Rural vac>10 Roll Sect. 1

28.94

Parcel Acreage: Account No.

Bank Code

Estimated State Aid:

CNTY 19,991,024

TOWN 101,000

PROPERTY TAXPAYER'S BILL OF RIGHTS

The Total Assessed Value of this property is:

The Uniform Percentage of Value used to establish assessments in your municipality was: 100.00 The assessor estimates the Full Market Value of this property as of July 1, 2012 was: 11.600

If you feel your assessment is too high, you have the right to seek a reduction in the future. For further information, please talk to your assessor or go to www.cattco.org/real_property. Please note that the period for filing complaints on the above assessment has passed.

on the above asses	ssinciit iia	s passeu.					
Exemption	Value	Tax Purpose	Full Value Estimate	Exemption	Value	Tax Purpose	Full Value Estimate

PROPERTY TAXES Taxing Purpose	Total Tax Levy	% Change From Prior Year	Taxable Assessed Value or Units	Rates per \$1000 or per Unit	Tax Amount			
Turing Turpose	Total Tax Bery	11101 1011		or per cine	1 un milioune			
County Tax - 2014	974,852	6.0	11,600.00	8.311893	96.42			
Medicaid	572,071	-1.1	11,600.00	4.877657	56.58			
Town Tax - 2014	470,669	0.5	11,600.00	4.008312	46.50			
Famersville Fire TOTAL	20,463	15.3	11,600.00	1.016363	11.79			
If 65 or over, and this is your primary residence, you may be								
eligible for a Sr. Citizen exemption. You must apply by 3/1.								
For more information, call your asso	essor at 716/492-0961							

Property description(s): 17 06 03

PENALTY SCHEDULE	Penaity/Interest	Amount	<u> 1 otal Due</u>	TOTAL
Due By: 01/31/2014	0.00	211.29	211.29	TOTAL
02/28/2014	2.11	211.29	213.40	
03/31/2014	4.23	211.29	215.52	

\$211.29

Apply For Third Party Notification By: 12/15/2014

TAXES DUE

CHECK BOX [] AND RETURN ENTIRE BILL FOR RECEIPT

Bill No. 001051 2014 TOWN & COUNTY TAXES 044200 23.002-2-14 RECEIVER'S STUB Town of: Freedom 211.29 Bank Code Pay By: 01/31/2014 0.00 211.29 School: Yorkshire/pioneer 02/28/2014 2.11 211.29 213.40 TOTAL TAXES DUE Property Address: Gilmor Rd (Off) 211.29 03/31/2014 215.52 4.23 \$211.29

Sampson Phillip Sampson Patricia 9864 Rte 98 Farmersville, NY 14060



* For Fiscal Year 01/01/2014 to 12/31/2014

* Warrant Date 12/11/2013

Bill No. Sequence No.

001052 935

Page No.

1 of 1

MAKE CHECKS PAYABLE TO:

Freedom Tax Collector 1188 Eagle Street POB 89 Sandusky, NY 14133

716-492-0961 ext 1

TO PAY IN PERSON

1188 Eagle St Mon 9:00AM-1PM Wed 1-4PM (Jan only)

Thurs 1-4PM (Jan only) & 6-9PM

Fri 9:00AM-1PM Sat 9:00AM - Noon

Sampson Wendall 271 Park St Arcade, NY 14009 SWIS S/B/L ADDRESS & LEGAL DESCRIPTION & CK DIGIT

5.004-1-8 044200

Address: 11994 Bixby Hill Rd

Town of: Freedom

School: Yorkshire/pioneer

NYS Tax & Finance School District Code:

9,200

100.00

314 - Rural vac<10 Roll Sect. 1

1.70

Parcel Acreage:

Account No.

Bank Code

Estimated State Aid:

CNTY 19,991,024

TOWN 101,000

PROPERTY TAXPAYER'S BILL OF RIGHTS

The Total Assessed Value of this property is:

The Uniform Percentage of Value used to establish assessments in your municipality was:

The assessor estimates the Full Market Value of this property as of July 1, 2012 was:

9,200 If you feel your assessment is too high, you have the right to seek a reduction in the future. For further information,

please talk to your assessor or go to www.cattco.org/real_property. Please note that the period for filing complaints on the above assessment has passed.

For more information, call your assessor at 716/492-0961

Value Tax Purpose Full Value Estimate Value Exemption Exemption Tax Purpose Full Value Estimate

PROPERTY TAXE	E <u>S</u>		% Change From	Taxable Assessed Value or Units	Rates per \$1000			
Taxing Purpose		Total Tax Levy	Prior Year		or per Unit	Tax Amount		
County Tax - 2014		974,852	6.0	9,200.00	8.311893	76.47		
Medicaid		572,071	-1.1	9,200.00	4.877657	44.87		
Town Tax - 2014		470,669	0.5	9,200.00	4.008312	36.88		
Arcade Fire	TOTAL	51,819	8.6	9,200.00	.610259	5.61		
If 65 or over, and thi	If 65 or over, and this is your primary residence, you may be							
eligible for a Sr. Citi	eligible for a Sr. Citizen exemption. You must apply by 3/1.							

Property description(s): 24 06 04

PENALTY SCHEDULE	Penalty/Interest	<u>Amount</u>	Total Due
Due By: 01/31/2014	0.00	163.83	163.83
02/28/2014	1.64	163.83	165.47
03/31/2014	3.28	163.83	167.11

TOTAL TAXES DUE

\$163.83

Apply For Third Party Notification By: 12/15/2014

CHECK BOX [] AND RETURN ENTIRE BILL FOR RECEIPT

Bill No. 2014 TOWN & COUNTY TAXES 001052 RECEIVER'S STUB 044200 5.004-1-8 Freedom Town of: Pay By: 01/31/2014 **Bank Code** 0.00 163.83 163.83 School: Yorkshire/pioneer 02/28/2014 1.64 163.83 165.47 Property Address: 11994 Bixby Hill Rd TOTAL TAXES DUE 167.11 03/31/2014 163.83 3.28 \$163.83

Sampson Wendall 271 Park St Arcade, NY 14009



* For Fiscal Year 01/01/2014 to 12/31/2014

* Warrant Date 12/11/2013

Bill No. Sequence No.

Page No.

001053

936 1 of 1

MAKE CHECKS PAYABLE TO:

Freedom Tax Collector 1188 Eagle Street POB 89 Sandusky, NY 14133

716-492-0961 ext 1

TO PAY IN PERSON

1188 Eagle St Mon 9:00AM-1PM Wed 1-4PM (Jan only)

Thurs 1-4PM (Jan only) & 6-9PM

Fri 9:00AM-1PM Sat 9:00AM - Noon

Sampson Wendall 271 Park St Arcade, NY 14009

SWIS S/B/L ADDRESS & LEGAL DESCRIPTION & CK DIGIT

044200 5.004-1-9.3 Address: Bixby Hill Rd Town of: Freedom

School: Yorkshire/pioneer

NYS Tax & Finance School District Code:

41,500

100.00

322 - Rural vac>10 Roll Sect. 1

39.35

Parcel Acreage:

Account No. 5045

Bank Code

Estimated State Aid:

CNTY 19,991,024

TOWN 101,000

PROPERTY TAXPAYER'S BILL OF RIGHTS

The Total Assessed Value of this property is:

The Uniform Percentage of Value used to establish assessments in your municipality was: The assessor estimates the Full Market Value of this property as of July 1, 2012 was:

41,500 If you feel your assessment is too high, you have the right to seek a reduction in the future. For further information,

please talk to your assessor or go to www.cattco.org/real_property. Please note that the period for filing complaints on the above assessment has passed.

Exemption	Value Tax Purpose	Full Value Estimate	Exemption	<u>Value</u> <u>Tax Purpose</u>	Full Value Estimate
-----------	-------------------	---------------------	------------------	---------------------------------	---------------------

PROPERTY TAXES <u>Taxing Purpose</u>	, -	Total Tax Levy	% Change From <u>Prior Year</u>	Taxable Assessed Value or Units	Rates per \$1000 or per Unit	Tax Amount	
County Tax - 2014		974,852	6.0	41,500.00	8.311893	344.94	
Medicaid		572,071	-1.1	41,500.00	4.877657	202.42	
Town Tax - 2014		470,669	0.5	41,500.00	4.008312	166.34	
Arcade Fire T	ΓΟΤΑL	51,819	8.6	41,500.00	.610259	25.33	
If 65 or over, and this is your primary residence, you may be							
eligible for a Sr. Citizen exemption. You must apply by 3/1.							
For more information, ca	all your assessor	at 716/492-0961					

PENALTY SCHEDULE	Penalty/Interest	Amount	Total Due	TOTAL TAXES DUE	\$720.02
Due By: 01/31/2014	0.00	739.03	739.03	IOIAL IAXES DUE	\$739.03
02/28/2014	7.39	739.03	746.42		
03/31/2014	14.78	739.03	753.81		

Apply For Third Party Notification By: 12/15/2014

CHECK BOX [] AND RETURN ENTIRE BILL FOR RECEIPT

Bill No. 001053 2014 TOWN & COUNTY TAXES 044200 5.004-1-9.3 RECEIVER'S STUB Freedom Town of: Pay By: 01/31/2014 **Bank Code** 0.00 739.03 739.03 School: Yorkshire/pioneer 02/28/2014 7.39 739.03 746.42 Property Address: Bixby Hill Rd TOTAL TAXES DUE 03/31/2014 14.78 739.03 753.81 \$739.03

Sampson Wendall 271 Park St Arcade, NY 14009



* For Fiscal Year 01/01/2014 to 12/31/2014

* Warrant Date 12/11/2013

Bill No. Sequence No.

001054 937

Page No.

937 1 of 1

MAKE CHECKS PAYABLE TO:

Freedom Tax Collector 1188 Eagle Street POB 89 Sandusky, NY 14133

716-492-0961 ext 1

TO PAY IN PERSON

1188 Eagle St Mon 9:00AM-1PM Wed 1-4PM (Jan only)

Thurs 1-4PM (Jan only) & 6-9PM

Fri 9:00AM-1PM Sat 9:00AM - Noon

Sampson Wendall H Sampson Cindy L 271 Park St Arcade, NY 14009

SWIS S/B/L ADDRESS & LEGAL DESCRIPTION & CK DIGIT

044200 5.004-1-9.2 Address: Bixby Hill Rd **Town of:** Freedom

School: Yorkshire/pioneer

NYS Tax & Finance School District Code:

103.800

100.00

103,800

331 - Com vac w/im Roll Sect. 1

14.24

Parcel Acreage: Account No. 1502

Deal Cal

Bank Code

Estimated State Aid:

CNTY 19,991,024

TOWN 101,000

PROPERTY TAXPAYER'S BILL OF RIGHTS

The Total Assessed Value of this property is:

The **Uniform Percentage of Value** used to establish assessments in your municipality was: The assessor estimates the **Full Market Value** of this property **as of July 1, 2012 was:**

If you feel your assessment is too high, you have the right to seek a reduction in the future. For further information, please talk to your assessor or go to www.cattco.org/real_property. Please note that the period for filing complaints

on the above assessment has passed.

For more information, call your assessor at 716/492-0961

<u>Exemption</u> <u>Value Tax Purpose</u> <u>Full Value Estimate</u> <u>Exemption</u> <u>Value Tax Purpose</u> <u>Full Value Estimate</u>

PROPERTY TAXI Taxing Purpose	<u>ES</u>	Total Tax Levy	% Change From <u>Prior Year</u>	Taxable Assessed Value or Units	Rates per \$1000 or per Unit	Tax Amount
County Tax - 2014		974,852	6.0	103,800.00	8.311893	862.77
Medicaid		572,071	-1.1	103,800.00	4.877657	506.30
Town Tax - 2014		470,669	0.5	103,800.00	4.008312	416.06
Arcade Fire	TOTAL	51,819	8.6	103,800.00	.610259	63.34
If 65 or over, and this is your primary residence, you may be eligible for a Sr. Citizen exemption. You must apply by 3/1.						

PENALTY SCHEDULE	Penalty/Interest	Amount	Total Due	TOTAL TAXES DUE
Due By: 01/31/2014	0.00	1,848.47	1,848.47	IUIAL IAXES DUE
02/28/2014	18.48	1,848.47	1,866.95	
03/31/2014	36.07	1 9/19 //7	1 885 44	

\$1,848.47

Apply For Third Party Notification By: 12/15/2014

Taxes paid by _____CA CH

CHECK BOX [] AND RETURN ENTIRE BILL FOR RECEIPT

Bill No. 001054 2014 TOWN & COUNTY TAXES 044200 RECEIVER'S STUB 5.004-1-9.2 Town of: Freedom Pay By: 01/31/2014 **Bank Code** 0.00 1.848.47 1.848.47 School: Yorkshire/pioneer 02/28/2014 18.48 1,848.47 1,866.95 Property Address: Bixby Hill Rd TOTAL TAXES DUE 03/31/2014 36.97 1,848.47 1,885.44 \$1,848.47

Sampson Wendall H Sampson Cindy L 271 Park St Arcade, NY 14009



* For Fiscal Year 01/01/2014 to 12/31/2014

* Warrant Date 12/11/2013

Bill No. Sequence No.

001055 938

Page No. 1 of 1

MAKE CHECKS PAYABLE TO:

Freedom Tax Collector 1188 Eagle Street POB 89 Sandusky, NY 14133

716-492-0961 ext 1

TO PAY IN PERSON

1188 Eagle St Mon 9:00AM-1PM

Wed 1-4PM (Jan only) Thurs 1-4PM (Jan only) & 6-9PM

Fri 9:00AM-1PM Sat 9:00AM - Noon

Sanders (Coss) Jeanette M Sanders James T Sr 1815 Cheney Rd

Freedom, NY 14065

SWIS S/B/L ADDRESS & LEGAL DESCRIPTION & CK DIGIT

13.002-1-17.3 044200 Address: 1815 Cheney Rd

Town of: Freedom

School: Yorkshire/pioneer

NYS Tax & Finance School District Code:

210 - 1 Family Res Roll Sect. 1 **Parcel Dimensions:** 100.00 X 412.00

Account No.

Bank Code

Estimated State Aid:

72,200

100.00

72,200

CNTY 19,991,024

TOWN 101,000

PROPERTY TAXPAYER'S BILL OF RIGHTS

The Total Assessed Value of this property is:

For more information, call your assessor at 716/492-0961

The Uniform Percentage of Value used to establish assessments in your municipality was:

The assessor estimates the Full Market Value of this property as of July 1, 2012 was:

If you feel your assessment is too high, you have the right to seek a reduction in the future. For further information, please talk to your assessor or go to www.cattco.org/real_property. Please note that the period for filing complaints on the above assessment has passed.

Value Tax Purpose Full Value Estimate Value Exemption Exemption Tax Purpose Full Value Estimate

PROPERTY TAX Taxing Purpose	<u>ES</u>	Total Tax Levy	% Change From <u>Prior Year</u>	Taxable Assessed Value or Units	Rates per \$1000 or per Unit	Tax Amount
County Tax - 2014		974,852	6.0	72,200.00	8.311893	600.12
Medicaid		572,071	-1.1	72,200.00	4.877657	352.17
Town Tax - 2014		470,669	0.5	72,200.00	4.008312	289.40
Arcade Fire	TOTAL	51,819	8.6	72,200.00	.610259	44.06
If 65 or over, and this is your primary residence, you may be						
eligible for a Sr. Citizen exemption. You must apply by 3/1.						

Property description(s): 14 06 04

Penalty/Interest	Amount	<u> 1 otal Due</u>
0.00	1,285.75	1,285.75
12.86	1,285.75	1,298.61
25.72	1,285.75	1,311.47
	0.00 12.86	0.00 1,285.75 12.86 1,285.75

TOTAL TAXES DUE

\$1,285.75

Apply For Third Party Notification By: 12/15/2014

CHECK BOX [] AND RETURN ENTIRE BILL FOR RECEIPT

Bill No. 2014 TOWN & COUNTY TAXES 001055 044200 13.002-1-17.3 RECEIVER'S STUB Town of: Freedom Pay By: 01/31/2014 **Bank Code** 0.00 1.285.75 1.285.75 School: Yorkshire/pioneer 02/28/2014 12.86 1,285.75 1,298.61 Property Address: TOTAL TAXES DUE 1815 Cheney Rd 03/31/2014 25.72 1,285.75 1,311.47 \$1,285.75

Sanders (Coss) Jeanette M Sanders James T Sr 1815 Chenev Rd Freedom, NY 14065



* For Fiscal Year 01/01/2014 to 12/31/2014

* Warrant Date 12/11/2013

Bill No. Sequence No.

001056

Page No.

939 1 of 1

MAKE CHECKS PAYABLE TO:

Freedom Tax Collector 1188 Eagle Street POB 89 Sandusky, NY 14133

716-492-0961 ext 1

TO PAY IN PERSON

1188 Eagle St Mon 9:00AM-1PM

Wed 1-4PM (Jan only)

Thurs 1-4PM (Jan only) & 6-9PM

Fri 9:00AM-1PM Sat 9:00AM - Noon

Sanio Paul H Sanio Thomas L 10777 Maple Grove Rd Freedom, NY 14065

SWIS S/B/L ADDRESS & LEGAL DESCRIPTION & CK DIGIT

14.003-1-37.2 044200

Address: 10777 Maple Grove Rd

Town of: Freedom

School: Yorkshire/pioneer

NYS Tax & Finance School District Code:

103,100

100.00

103,100

240 - Rural res Roll Sect. 1

26.85

Parcel Acreage: Account No. 0931

Bank Code

Estimated State Aid:

CNTY 19,991,024

TOWN 101,000

PROPERTY TAXPAYER'S BILL OF RIGHTS

The Total Assessed Value of this property is:

The Uniform Percentage of Value used to establish assessments in your municipality was: The assessor estimates the Full Market Value of this property as of July 1, 2012 was:

If you feel your assessment is too high, you have the right to seek a reduction in the future. For further information,

please talk to your assessor or go to www.cattco.org/real_property. Please note that the period for filing complaints on the above assessment has passed.

For more information, call your assessor at 716/492-0961

Value Tax Purpose Full Value Estimate Value Exemption Exemption Tax Purpose Full Value Estimate 900 COUNTY/TOWN Vet C/t 900

PROPERTY TAXI	ES		% Change From	Taxable Assessed Value or Units	Rates per \$1000	
Taxing Purpose		Total Tax Levy	Prior Year	Tunus Tabbesseu Vunue of China	or per Unit	Tax Amount
County Tax - 2014		974,852	6.0	102,200.00	8.311893	849.48
Medicaid		572,071	-1.1	102,200.00	4.877657	498.50
Town Tax - 2014		470,669	0.5	102,200.00	4.008312	409.65
Arcade Fire	TOTAL	51,819	8.6	103,100.00	.610259	62.92
If 65 or over, and this is your primary residence, you may be						
eligible for a Sr. Citizen exemption. You must apply by 3/1.						

Property description(s): 04/36 06 04

PENALTY SCHEDULE	Penalty/Interest	<u>Amount</u>	Total Due
Due By: 01/31/2014	0.00	1,820.55	1,820.55
02/28/2014	18.21	1,820.55	1,838.76
03/31/2014	36.41	1,820.55	1,856.96

TOTAL TAXES DUE

\$1,820.55

Apply For Third Party Notification By: 12/15/2014

10777 Maple Grove Rd

CHECK BOX [] AND RETURN ENTIRE BILL FOR RECEIPT

2014 TOWN & COUNTY TAXES RECEIVER'S STUB Freedom Yorkshire/pioneer

Pay By: 01/31/2014 0.00 1.820.55 1.820.55 02/28/2014 18.21 1,820.55 03/31/2014 1,820.55 36.41

1,838.76 1,856.96

Bill No.

Bank Code

TOTAL TAXES DUE \$1,820.55

044200 14.003-1-37.2

001056

Sanio Paul H Sanio Thomas L 10777 Maple Grove Rd Freedom, NY 14065

Town of:

School:

Property Address:



* For Fiscal Year 01/01/2014 to 12/31/2014

* Warrant Date 12/11/2013

Bill No. Sequence No.

001057 940

Page No.

1 of 1

MAKE CHECKS PAYABLE TO:

Freedom Tax Collector 1188 Eagle Street POB 89 Sandusky, NY 14133

716-492-0961 ext 1

TO PAY IN PERSON

1188 Eagle St Mon 9:00AM-1PM Wed 1-4PM (Jan only)

Thurs 1-4PM (Jan only) & 6-9PM

Fri 9:00AM-1PM Sat 9:00AM - Noon

Santoff Robert M 1060 Eagle St Arcade, NY 14009

SWIS S/B/L ADDRESS & LEGAL DESCRIPTION & CK DIGIT

6.003-5-16.2 044200 Address: 1060 Eagle St Town of: Freedom

School: Yorkshire/pioneer

NYS Tax & Finance School District Code:

70,700

100.00

70,700

210 - 1 Family Res Roll Sect. 1 **Parcel Dimensions:** 100.00 X 238.00

Account No.

Bank Code

Estimated State Aid:

CNTY 19,991,024

TOWN 101,000

PROPERTY TAXPAYER'S BILL OF RIGHTS

The Total Assessed Value of this property is:

The Uniform Percentage of Value used to establish assessments in your municipality was:

The assessor estimates the Full Market Value of this property as of July 1, 2012 was:

If you feel your assessment is too high, you have the right to seek a reduction in the future. For further information, please talk to your assessor or go to www.cattco.org/real_property. Please note that the period for filing complaints

on the above assessment has passed.

For more information, call your assessor at 716/492-0961

Value Tax Purpose Full Value Estimate Value Exemption Exemption Tax Purpose Full Value Estimate

PROPERTY TAXE Taxing Purpose	<u>ES</u>	Total Tax Levy	% Change From <u>Prior Year</u>	Taxable Assessed Value or Units	Rates per \$1000 or per Unit	Tax Amount
County Tax - 2014		974,852	6.0	70,700.00	8.311893	587.65
Medicaid		572,071	-1.1	70,700.00	4.877657	344.85
Town Tax - 2014		470,669	0.5	70,700.00	4.008312	283.39
Arcade Fire	TOTAL	51,819	8.6	70,700.00	.610259	43.15
If 65 or over, and this is your primary residence, you may be						
eligible for a Sr. Citizen exemption. You must apply by 3/1.						

Property description(s): 31 06 03

Penalty/Interest	<u>Amount</u>	Total Due
0.00	1,259.04	1,259.04
12.59	1,259.04	1,271.63
25.18	1,259.04	1,284.22
	0.00 12.59	0.00 1,259.04 12.59 1,259.04

TOTAL TAXES DUE

\$1,259.04

Apply For Third Party Notification By: 12/15/2014

CHECK BOX [] AND RETURN ENTIRE BILL FOR RECEIPT

Bill No. 2014 TOWN & COUNTY TAXES 001057 044200 6.003-5-16.2 RECEIVER'S STUB Freedom Town of: Pay By: 01/31/2014 **Bank Code** 0.00 1,259.04 1,259.04 School: Yorkshire/pioneer 02/28/2014 12.59 1,259.04 1,271.63 Property Address: TOTAL TAXES DUE 1060 Eagle St 1,259.04 03/31/2014 25.18 1,284.22 \$1,259.04

Santoff Robert M 1060 Eagle St Arcade, NY 14009



* For Fiscal Year 01/01/2014 to 12/31/2014

* Warrant Date 12/11/2013

Bill No. Sequence No.

1.90

001058 941

Page No.

1 of 1

MAKE CHECKS PAYABLE TO:

Freedom Tax Collector 1188 Eagle Street POB 89 Sandusky, NY 14133

716-492-0961 ext 1

TO PAY IN PERSON

1188 Eagle St Mon 9:00AM-1PM

Wed 1-4PM (Jan only)

Thurs 1-4PM (Jan only) & 6-9PM

Fri 9:00AM-1PM Sat 9:00AM - Noon

Sargent Joseph P Jr. Sargent Susan Merrill 540 Norton Ln Arnold, MD 21012

SWIS S/B/L ADDRESS & LEGAL DESCRIPTION & CK DIGIT

14.005-1-20 044200 Address: 11473 Rte 98 Town of: Freedom

School: Yorkshire/pioneer

NYS Tax & Finance School District Code:

180,400

100.00

180,400

280 - Res Multiple Roll Sect. 1

Parcel Acreage: Account No.

Bank Code

Estimated State Aid:

CNTY 19,991,024

TOWN 101,000

PROPERTY TAXPAYER'S BILL OF RIGHTS

The Total Assessed Value of this property is:

The Uniform Percentage of Value used to establish assessments in your municipality was: The assessor estimates the Full Market Value of this property as of July 1, 2012 was:

If you feel your assessment is too high, you have the right to seek a reduction in the future. For further information, please talk to your assessor or go to www.cattco.org/real_property. Please note that the period for filing complaints

on the above assessment has passed.

Value Tax Purpose Full Value Estimate Value Exemption Exemption Tax Purpose Full Value Estimate

PROPERTY TAX Taxing Purpose	<u>ES</u>	Total Tax Levy	% Change From Prior Year	Taxable Assessed Value or Units	Rates per \$1000 or per Unit	Tax Amount
County Tax - 2014		974.852	6.0	180.400.00	8.311893	1,499.47
County Tax - 2014		974,632	0.0	160,400.00	0.311093	1,499.47
Medicaid		572,071	-1.1	180,400.00	4.877657	879.93
Town Tax - 2014		470,669	0.5	180,400.00	4.008312	723.10
Arcade Fire	TOTAL	51,819	8.6	180,400.00	.610259	110.09
Light	TOTAL	2,500	0.0	180,400.00	.245637	44.31
If 65 or over, and this is your primary residence, you may be						

Ff 170.00 Property description(s): 38 06 03

eligible for a Sr. Citizen exemption. You must apply by 3/1. For more information, call your assessor at 716/492-0961

PENALTY SCHEDULE		Penalty/Interest	Amount	Total Due	
Due By:	01/31/2014	0.00	3,256.90	3,256.90	
	02/28/2014	32.57	3,256.90	3,289.47	
	03/31/2014	65.14	3,256.90	3,322.04	

TOTAL TAXES DUE

\$3,256.90

Apply For Third Party Notification By: 12/15/2014

CHECK BOX [] AND RETURN ENTIRE BILL FOR RECEIPT

Bill No. 001058 2014 TOWN & COUNTY TAXES 044200 RECEIVER'S STUB 14.005-1-20 Town of: Freedom Pay By: 01/31/2014 **Bank Code** 0.00 3.256.90 3.256.90 School: Yorkshire/pioneer 02/28/2014 32.57 3,256.90 3,289.47 Property Address: 11473 Rte 98 TOTAL TAXES DUE 03/31/2014 65.14 3,256.90 3,322.04 \$3,256.90

Sargent Joseph P Jr. Sargent Susan Merrill 540 Norton Ln Arnold, MD 21012



* For Fiscal Year 01/01/2014 to 12/31/2014

* Warrant Date 12/11/2013

Bill No. Sequence No.

001059 942 1 of 1

Page No.

MAKE CHECKS PAYABLE TO:

Freedom Tax Collector 1188 Eagle Street POB 89 Sandusky, NY 14133

716-492-0961 ext 1

TO PAY IN PERSON

1188 Eagle St Mon 9:00AM-1PM

Wed 1-4PM (Jan only)

Thurs 1-4PM (Jan only) & 6-9PM

Fri 9:00AM-1PM Sat 9:00AM - Noon

Saunders Jov S Saunders Carlton C 11828 Rte. 98 Freedom, NY 14065

SWIS S/B/L ADDRESS & LEGAL DESCRIPTION & CK DIGIT

6.003-1-5 044200 Address: 11828 Rte 98 Town of: Freedom

School: Yorkshire/pioneer

NYS Tax & Finance School District Code:

240 - Rural res Roll Sect. 1

20.92

Parcel Acreage: Account No. 0522

Bank Code

Estimated State Aid:

158,200

100.00

158,200

CNTY 19,991,024

TOWN 101,000

PROPERTY TAXPAYER'S BILL OF RIGHTS

The Total Assessed Value of this property is:

For more information, call your assessor at 716/492-0961

The Uniform Percentage of Value used to establish assessments in your municipality was:

The assessor estimates the Full Market Value of this property as of July 1, 2012 was:

If you feel your assessment is too high, you have the right to seek a reduction in the future. For further information, please talk to your assessor or go to www.cattco.org/real_property. Please note that the period for filing complaints on the above assessment has passed.

Value Tax Purpose Full Value Estimate Value Exemption Exemption Tax Purpose Full Value Estimate

PROPERTY TAX	<u>ES</u>		% Change From	Taxable Assessed Value or Units	Rates per \$1000	
Taxing Purpose		Total Tax Levy	Prior Year		or per Unit	Tax Amount
County Tax - 2014		974,852	6.0	158,200.00	8.311893	1,314.94
Medicaid		572,071	-1.1	158,200.00	4.877657	771.65
Town Tax - 2014		470,669	0.5	158,200.00	4.008312	634.11
Arcade Fire	TOTAL	51,819	8.6	158,200.00	.610259	96.54
If 65 or over, and this is your primary residence, you may be						
eligible for a Sr. Citizen exemption. You must apply by 3/1.						

Property description(s): 08 06 04

renaity/interest	Amount	Total Due
0.00	2,817.24	2,817.24
28.17	2,817.24	2,845.41
56.34	2,817.24	2,873.58
	0.00 28.17	0.00 2,817.24 28.17 2,817.24

TOTAL TAXES DUE

\$2,817.24

Apply For Third Party Notification By: 12/15/2014

CHECK BOX [] AND RETURN ENTIRE BILL FOR RECEIPT

Bill No. 001059 2014 TOWN & COUNTY TAXES RECEIVER'S STUB 044200 6.003-1-5 Town of: Freedom Pay By: 01/31/2014 **Bank Code** 0.00 2.817.24 2.817.24 School: Yorkshire/pioneer 02/28/2014 28.17 2,817.24 2,845.41 Property Address: 11828 Rte 98 TOTAL TAXES DUE 03/31/2014 2,817.24 2,873.58 56.34 \$2,817.24

Saunders Joy S Saunders Carlton C 11828 Rte. 98 Freedom, NY 14065



* For Fiscal Year 01/01/2014 to 12/31/2014

* Warrant Date 12/11/2013

Bill No. Sequence No.

001060 943

Page No. 1 of 1

MAKE CHECKS PAYABLE TO:

Freedom Tax Collector 1188 Eagle Street POB 89 Sandusky, NY 14133

716-492-0961 ext 1

Savage Paul Sr Savage Dolores PO Box 135

TO PAY IN PERSON

1188 Eagle St Mon 9:00AM-1PM

Wed 1-4PM (Jan only)

Thurs 1-4PM (Jan only) & 6-9PM

Fri 9:00AM-1PM Sat 9:00AM - Noon

Freedom, NY 14065

SWIS S/B/L ADDRESS & LEGAL DESCRIPTION & CK DIGIT

23.002-2-3.2 044200

Address: 10220 Osmun Rd

Town of: Freedom Cuba-Rush Cent School:

NYS Tax & Finance School District Code:

47,900

100.00

47,900

271 - Mfg housings Roll Sect. 1

Parcel Dimensions: 360.00 X 163.00

Account No. 1130

Bank Code

Estimated State Aid:

CNTY 19,991,024

TOWN 101,000

PROPERTY TAXPAYER'S BILL OF RIGHTS

The Total Assessed Value of this property is:

The Uniform Percentage of Value used to establish assessments in your municipality was: The assessor estimates the Full Market Value of this property as of July 1, 2012 was:

If you feel your assessment is too high, you have the right to seek a reduction in the future. For further information,

please talk to your assessor or go to www.cattco.org/real_property. Please note that the period for filing complaints on the above assessment has passed.

Value Tax Purpose Full Value Estimate Value Exemption Exemption Tax Purpose Full Value Estimate

PROPERTY TAXE	<u>S</u>		% Change From	Taxable Assessed Value or Units	Rates per \$1000		
Taxing Purpose		Total Tax Levy	<u>Prior Year</u>		<u>or per Unit</u>	Tax Amount	
County Tax - 2014		974,852	6.0	47,900.00	8.311893	398.14	
Medicaid		572,071	-1.1	47,900.00	4.877657	233.64	
Town Tax - 2014		470,669	0.5	47,900.00	4.008312	192.00	
Famersville Fire	TOTAL	20,463	15.3	47,900.00	1.016363	48.68	
If 65 or over, and this is your primary residence, you may be							
eligible for a Sr. Citizen exemption. You must apply by 3/1.							

Property description(s): 17 06 03 L/p 915-1197 PENALTY SCHEDULE Penalty/Interest Due By: 01/31/2014

Freedom

Cuba-Rush Cent

10220 Osmun Rd

For more information, call your assessor at 716/492-0961

Amount **Total Due** 0.00 872.46 872.46 872.46 881.18 8.72 17.45 872.46 889.91

TOTAL TAXES DUE

\$872,46

Apply For Third Party Notification By: 12/15/2014

CHECK BOX [] AND RETURN ENTIRE BILL FOR RECEIPT

2014 TOWN & COUNTY TAXES RECEIVER'S STUB

Pay By: 01/31/2014 0.00 872.46 02/28/2014 8.72 872.46 03/31/2014 17.45 872.46

872.46 881.18 889.91

Bill No. 001060 044200 23.002-2-3.2

Bank Code

TOTAL TAXES DUE \$872.46

Savage Paul Sr Savage Dolores PO Box 135 Freedom, NY 14065

Town of:

School:

Property Address:

02/28/2014

03/31/2014



* For Fiscal Year 01/01/2014 to 12/31/2014

* Warrant Date 12/11/2013

Bill No. Sequence No.

001061

Page No.

944 1 of 1

MAKE CHECKS PAYABLE TO:

Freedom Tax Collector 1188 Eagle Street POB 89 Sandusky, NY 14133

716-492-0961 ext 1

TO PAY IN PERSON

1188 Eagle St Mon 9:00AM-1PM Wed 1-4PM (Jan only)

Thurs 1-4PM (Jan only) & 6-9PM

Fri 9:00AM-1PM Sat 9:00AM - Noon

Savage Paul Sr Savage Dolores 10200 Osmun Rd PO Box 135 Freedom, NY 14065

SWIS S/B/L ADDRESS & LEGAL DESCRIPTION & CK DIGIT

23.002-2-3.3 044200 Address: 10200 Osmun Rd

Town of: Freedom

Yorkshire/pioneer School:

NYS Tax & Finance School District Code:

270 - Mfg housing Roll Sect. 1 Parcel Acreage: 1.25

39,100

100.00

39,100

Account No.

Bank Code

Estimated State Aid:

CNTY 19,991,024

TOWN 101,000

PROPERTY TAXPAYER'S BILL OF RIGHTS

The Total Assessed Value of this property is:

The Uniform Percentage of Value used to establish assessments in your municipality was: The assessor estimates the Full Market Value of this property as of July 1, 2012 was:

If you feel your assessment is too high, you have the right to seek a reduction in the future. For further information, please talk to your assessor or go to www.cattco.org/real_property. Please note that the period for filing complaints

on the above assessment has passed.

For more information, call your assessor at 716/492-0961

Value Tax Purpose Full Value Estimate Value Exemption Exemption Tax Purpose Full Value Estimate

PROPERTY TAXES Taxing Purpose	<u>Total Tax Levy</u>	% Change From <u>Prior Year</u>	Taxable Assessed Value or Units	Rates per \$1000 or per Unit	Tax Amount	
County Tax - 2014	974,852	6.0	39,100.00	8.311893	325.00	
Medicaid	572,071	-1.1	39,100.00	4.877657	190.72	
Town Tax - 2014	470,669	0.5	39,100.00	4.008312	156.73	
Famersville Fire TOTA	L 20,463	15.3	39,100.00	1.016363	39.74	
If 65 or over, and this is your primary residence, you may be						
eligible for a Sr. Citizen exemption. You must apply by 3/1.						

Property description(s): 09/17 06 03

PENALTY SCHEDULE	Penalty/Interest	<u>Amount</u>	Total Due
Due By: 01/31/2014	0.00	712.19	712.19
02/28/2014	7.12	712.19	719.31
03/31/2014	14.24	712.19	726.43

TOTAL TAXES DUE

\$712.19

Apply For Third Party Notification By: 12/15/2014

CHECK BOX [] AND RETURN ENTIRE BILL FOR RECEIPT

Bill No. 2014 TOWN & COUNTY TAXES 001061 044200 23.002-2-3.3 RECEIVER'S STUB Town of: Freedom Pay By: 01/31/2014 Bank Code 0.00 712.19 712.19 School: Yorkshire/pioneer 02/28/2014 7.12 712.19 719.31 Property Address: 10200 Osmun Rd TOTAL TAXES DUE 03/31/2014 14.24 712.19 726.43 \$712.19

Savage Paul Sr Savage Dolores 10200 Osmun Rd PO Box 135 Freedom, NY 14065



* For Fiscal Year 01/01/2014 to 12/31/2014

* Warrant Date 12/11/2013

Bill No. Sequence No.

001062

Page No.

945 1 of 1

MAKE CHECKS PAYABLE TO:

Freedom Tax Collector 1188 Eagle Street POB 89 Sandusky, NY 14133

716-492-0961 ext 1

TO PAY IN PERSON

1188 Eagle St Mon 9:00AM-1PM Wed 1-4PM (Jan only)

Thurs 1-4PM (Jan only) & 6-9PM

Fri 9:00AM-1PM Sat 9:00AM - Noon

Sawicki Jerry S Tornabene Ann 223 Canton St Tonawanda, NY 14150 SWIS S/B/L ADDRESS & LEGAL DESCRIPTION & CK DIGIT

6.004-1-23 044200 Address: Scotch Rd Town of: Freedom

Yorkshire/pioneer School:

NYS Tax & Finance School District Code:

312 - Vac w/imprv Roll Sect. 1 Parcel Acreage: 1.24

10,000

100.00

10,000

Account No.

Bank Code

Estimated State Aid:

CNTY 19,991,024

TOWN 101,000

PROPERTY TAXPAYER'S BILL OF RIGHTS

The Total Assessed Value of this property is:

The Uniform Percentage of Value used to establish assessments in your municipality was: The assessor estimates the Full Market Value of this property as of July 1, 2012 was:

If you feel your assessment is too high, you have the right to seek a reduction in the future. For further information, please talk to your assessor or go to www.cattco.org/real_property. Please note that the period for filing complaints

on the above assessment has passed.

For more information, call your assessor at 716/492-0961

Value Tax Purpose Full Value Estimate Value Exemption Exemption Tax Purpose Full Value Estimate

PROPERTY TAXES <u>Taxing Purpose</u>	Total Tax Levy	% Change From <u>Prior Year</u>	Taxable Assessed Value or Units	Rates per \$1000 or per Unit	Tax Amount	
County Tax - 2014	974,852	6.0	10,000.00	8.311893	83.12	
Medicaid	572,071	-1.1	10,000.00	4.877657	48.78	
Town Tax - 2014	470,669	0.5	10,000.00	4.008312	40.08	
Arcade Fire TOTAL	51,819	8.6	10,000.00	.610259	6.10	
If 65 or over, and this is your primary residence, you may be						
eligible for a Sr. Citizen exemption. You must apply by 3/1.						

Property description(s): 07 06 03 Blooming Hill Sd Lot 41

PENALTY SCHEDULE	renaity/interest	Amount	Total Due
Due By: 01/31/2014	0.00	178.08	178.08
02/28/2014	1.78	178.08	179.86
03/31/2014	3.56	178.08	181.64

TOTAL TAXES DUE

\$178.08

Apply For Third Party Notification By: 12/15/2014

CHECK BOX [] AND RETURN ENTIRE BILL FOR RECEIPT

Bill No. 2014 TOWN & COUNTY TAXES 001062 044200 RECEIVER'S STUB 6.004-1-23 Town of: Freedom Pay By: 01/31/2014 **Bank Code** 0.00 178.08 178.08 School: Yorkshire/pioneer 02/28/2014 1.78 178.08 179.86 Property Address: TOTAL TAXES DUE Scotch Rd 03/31/2014 3.56 178.08 181.64 \$178.08

Sawicki Jerry S Tornabene Ann 223 Canton St Tonawanda, NY 14150



* For Fiscal Year 01/01/2014 to 12/31/2014

* Warrant Date 12/11/2013

Bill No. Sequence No.

001064 946

Page No.

1 of 1

MAKE CHECKS PAYABLE TO:

Freedom Tax Collector 1188 Eagle Street POB 89 Sandusky, NY 14133

716-492-0961 ext 1

TO PAY IN PERSON

1188 Eagle St Mon 9:00AM-1PM

Wed 1-4PM (Jan only)

Thurs 1-4PM (Jan only) & 6-9PM

Fri 9:00AM-1PM Sat 9:00AM - Noon

Scarantino John J Scarantino Francis G PO Box 25 Freedom, NY 14065

SWIS S/B/L ADDRESS & LEGAL DESCRIPTION & CK DIGIT

14.004-1-18.8 044200 Address: 93 Baird Rd Town of: Freedom Cuba-Rush Cent School:

NYS Tax & Finance School District Code:

122,000

100.00

122,000

240 - Rural res Roll Sect. 1

16.05

Parcel Acreage: Account No.

Bank Code

Estimated State Aid:

CNTY 19,991,024

TOWN 101,000

PROPERTY TAXPAYER'S BILL OF RIGHTS

The Total Assessed Value of this property is:

The Uniform Percentage of Value used to establish assessments in your municipality was:

The assessor estimates the Full Market Value of this property as of July 1, 2012 was: If you feel your assessment is too high, you have the right to seek a reduction in the future. For further information,

For more information, call your assessor at 716/492-0961

please talk to your assessor or go to www.cattco.org/real_property. Please note that the period for filing complaints on the above assessment has passed.

Value Tax Purpose Full Value Estimate Value Exemption Exemption Tax Purpose Full Value Estimate

PROPERTY TAX Taxing Purpose	<u>ES</u>	Total Tax Levy	% Change From <u>Prior Year</u>	Taxable Assessed Value or Units	Rates per \$1000 or per Unit	Tax Amount
County Tax - 2014		974,852	6.0	122,000.00	8.311893	1,014.05
Medicaid		572,071	-1.1	122,000.00	4.877657	595.07
Town Tax - 2014		470,669	0.5	122,000.00	4.008312	489.01
Arcade Fire	TOTAL	51,819	8.6	122,000.00	.610259	74.45
If 65 or over, and this is your primary residence, you may be						
eligible for a Sr. Citizen exemption. You must apply by 3/1.						

Property description(s): 03 06 03

Penaity/Interest	Amount	<u> 1 otai Due</u>
0.00	2,172.58	2,172.58
21.73	2,172.58	2,194.31
43.45	2,172.58	2,216.03
	21.73	0.00 2,172.58 21.73 2,172.58

TOTAL TAXES DUE

\$2,172.58

Apply For Third Party Notification By: 12/15/2014

CHECK BOX [] AND RETURN ENTIRE BILL FOR RECEIPT

Bill No. 001064 2014 TOWN & COUNTY TAXES 044200 14.004-1-18.8 RECEIVER'S STUB Freedom Town of: Pay By: 01/31/2014 **Bank Code** 0.00 2.172.58 2.172.58 School: Cuba-Rush Cent 02/28/2014 21.73 2,172.58 2,194.31 Property Address: 93 Baird Rd TOTAL TAXES DUE 03/31/2014 2,216.03 43.45 2.172.58 \$2,172.58

Scarantino John J Scarantino Francis G PO Box 25 Freedom, NY 14065



* For Fiscal Year 01/01/2014 to 12/31/2014

* Warrant Date 12/11/2013

Bill No. Sequence No.

001065 947

Page No. 1 of 1

MAKE CHECKS PAYABLE TO:

Freedom Tax Collector 1188 Eagle Street POB 89 Sandusky, NY 14133

716-492-0961 ext 1

TO PAY IN PERSON

1188 Eagle St Mon 9:00AM-1PM Wed 1-4PM (Jan only)

Thurs 1-4PM (Jan only) & 6-9PM

Fri 9:00AM-1PM Sat 9:00AM - Noon

Schentag Jerome J

100 Crosby Blvd Eggertsville, NY 14226

SWIS S/B/L ADDRESS & LEGAL DESCRIPTION & CK DIGIT

6.004-1-19 044200 Address: Scotch Rd Town of: Freedom

Yorkshire/pioneer School:

NYS Tax & Finance School District Code:

6,200

6,200

100.00

314 - Rural vac<10 Roll Sect. 1

1.09

Parcel Acreage: Account No.

Bank Code

Estimated State Aid:

CNTY 19,991,024

TOWN 101,000

PROPERTY TAXPAYER'S BILL OF RIGHTS

The Total Assessed Value of this property is:

The Uniform Percentage of Value used to establish assessments in your municipality was:

The assessor estimates the Full Market Value of this property as of July 1, 2012 was:

If you feel your assessment is too high, you have the right to seek a reduction in the future. For further information, please talk to your assessor or go to www.cattco.org/real_property. Please note that the period for filing complaints

on the above assessment has passed.

For more information, call your assessor at 716/492-0961

Value Tax Purpose Full Value Estimate Value Exemption Exemption Tax Purpose Full Value Estimate

PROPERTY TAX Taxing Purpose	<u>ES</u>	Total Tax Levy	% Change From <u>Prior Year</u>	Taxable Assessed Value or Units	Rates per \$1000 or per Unit	Tax Amount
County Tax - 2014		974,852	6.0	6,200.00	8.311893	51.53
Medicaid		572,071	-1.1	6,200.00	4.877657	30.24
Town Tax - 2014		470,669	0.5	6,200.00	4.008312	24.85
Arcade Fire	TOTAL	51,819	8.6	6,200.00	.610259	3.78
If 65 or over, and this is your primary residence, you may be						
eligible for a Sr. Citizen exemption. You must apply by 3/1.						

Property description(s): 07 06 03 Blooming Hill Sd Lot 15

PENALTY SCHEDULE	Penalty/Interest	Amount	Total Due	
Due By: 01/31/2014	0.00	110.40	110.40	
02/28/2014	1.10	110.40	111.50	
03/31/2014	2.21	110.40	112.61	

TOTAL TAXES DUE

\$110.40

Apply For Third Party Notification By: 12/15/2014

CHECK BOX [] AND RETURN ENTIRE BILL FOR RECEIPT

Bill No. 2014 TOWN & COUNTY TAXES 001065 044200 RECEIVER'S STUB 6.004-1-19 Town of: Freedom Pay By: 01/31/2014 **Bank Code** 0.00 110.40 110.40 School: Yorkshire/pioneer 02/28/2014 1.10 110.40 111.50 Property Address: TOTAL TAXES DUE Scotch Rd 03/31/2014 2.21 110.40 112.61 \$110.40

Schentag Jerome J 100 Crosby Blvd Eggertsville, NY 14226



* For Fiscal Year 01/01/2014 to 12/31/2014

* Warrant Date 12/11/2013

Bill No. Sequence No.

30.00

Bill No.

001067

044200 23.002-2-10.2

001067

Page No.

948 1 of 1

MAKE CHECKS PAYABLE TO:

Freedom Tax Collector 1188 Eagle Street POB 89 Sandusky, NY 14133

716-492-0961 ext 1

TO PAY IN PERSON

1188 Eagle St Mon 9:00AM-1PM

Wed 1-4PM (Jan only)

Thurs 1-4PM (Jan only) & 6-9PM

Fri 9:00AM-1PM Sat 9:00AM - Noon

Schmidt Eric Schmidt Bruce 181 Clark St Kenmore, NY 14223

SWIS S/B/L ADDRESS & LEGAL DESCRIPTION & CK DIGIT

23.002-2-10.2 044200 Address: 88 NYS Rte. 243

Town of: Freedom

Cuba-Rush Cent **School:**

NYS Tax & Finance School District Code:

113,400

100.00

113,400

260 - Seasonal res Roll Sect. 1

Parcel Acreage: Account No.

Estimated State Aid:

Bank Code

CNTY 19,991,024

TOWN 101,000

PROPERTY TAXPAYER'S BILL OF RIGHTS

The Total Assessed Value of this property is:

For more information, call your assessor at 716/492-0961

88 NYS Rte. 243

The Uniform Percentage of Value used to establish assessments in your municipality was: The assessor estimates the Full Market Value of this property as of July 1, 2012 was:

If you feel your assessment is too high, you have the right to seek a reduction in the future. For further information, please talk to your assessor or go to www.cattco.org/real_property. Please note that the period for filing complaints on the above assessment has passed.

Value Tax Purpose Full Value Estimate Value Exemption Exemption Tax Purpose Full Value Estimate

PROPERTY TAXES Taxing Purpose	Total Tax Levy	% Change From <u>Prior Year</u>	Taxable Assessed Value or Units	Rates per \$1000 or per Unit	Tax Amount		
County Tax - 2014	974,852	6.0	113,400.00	8.311893	942.57		
Medicaid	572,071	-1.1	113,400.00	4.877657	553.13		
Town Tax - 2014	470,669	0.5	113,400.00	4.008312	454.54		
Famersville Fire TOTAL	20,463	15.3	113,400.00	1.016363	115.26		
If 65 or over, and this is your primary residence, you may be							
eligible for a Sr. Citizen exemption. You must apply by 3/1.							

PENALTY SCHEDULE	Penalty/Interest	Amount	Total Due	TOTAL TAVES DIE	\$2.0 <i>65.5</i> 0
Due By: 01/31/2014	0.00	2,065.50	2,065.50	TOTAL TAXES DUE	\$2,065.50
02/28/2014	20.66	2,065.50	2,086.16		
03/31/2014	41.31	2,065.50	2,106.81		

Apply For Third Party Notification By: 12/15/2014

CHECK BOX [] AND RETURN ENTIRE BILL FOR RECEIPT

2014 TOWN & COUNTY TAXES RECEIVER'S STUB Freedom Town of: Pay By: 01/31/2014 0.00 2,065.50 2.065.50 School: Cuba-Rush Cent

Bank Code 02/28/2014 20.66 2,065.50 2,086.16 TOTAL TAXES DUE 03/31/2014 41.31 2,065.50 2.106.81 \$2,065.50

Schmidt Eric Schmidt Bruce 181 Clark St Kenmore, NY 14223

Property Address:



* For Fiscal Year 01/01/2014 to 12/31/2014

* Warrant Date 12/11/2013

Bill No. Sequence No.

001068

Page No.

949 1 of 1

MAKE CHECKS PAYABLE TO:

Freedom Tax Collector 1188 Eagle Street POB 89 Sandusky, NY 14133

716-492-0961 ext 1

TO PAY IN PERSON

1188 Eagle St Mon 9:00AM-1PM

Wed 1-4PM (Jan only)

Thurs 1-4PM (Jan only) & 6-9PM

Fri 9:00AM-1PM Sat 9:00AM - Noon

Schmidt Eric Schmidt Bruce 181 Clark St Kenmore, NY 14223

SWIS S/B/L ADDRESS & LEGAL DESCRIPTION & CK DIGIT

23.002-2-10.3 044200

Address: NYS Rte. 243 Rd

Town of: Freedom Cuba-Rush Cent School:

NYS Tax & Finance School District Code:

29,000

100.00

322 - Rural vac>10 Roll Sect. 1

20.33

Parcel Acreage:

Account No.

Bank Code

Estimated State Aid:

CNTY 19,991,024

TOWN 101,000

PROPERTY TAXPAYER'S BILL OF RIGHTS

The Total Assessed Value of this property is:

For more information, call your assessor at 716/492-0961

The Uniform Percentage of Value used to establish assessments in your municipality was: The assessor estimates the Full Market Value of this property as of July 1, 2012 was:

29,000 If you feel your assessment is too high, you have the right to seek a reduction in the future. For further information,

please talk to your assessor or go to www.cattco.org/real_property. Please note that the period for filing complaints on the above assessment has passed.

Value Tax Purpose Full Value Estimate Value Exemption Exemption Tax Purpose Full Value Estimate

PROPERTY TAXES <u>Taxing Purpose</u>	Total Tax Levy	% Change From <u>Prior Year</u>	Taxable Assessed Value or Units	Rates per \$1000 or per Unit	Tax Amount	
County Tax - 2014	974,852	6.0	29,000.00	8.311893	241.04	
Medicaid	572,071	-1.1	29,000.00	4.877657	141.45	
Town Tax - 2014	470,669	0.5	29,000.00	4.008312	116.24	
Famersville Fire TOTAL	20,463	15.3	29,000.00	1.016363	29.47	
If 65 or over, and this is your primary residence, you may be						
eligible for a Sr. Citizen exemption	. You must apply by 3/1.					


PENALTY SCHEDULE	Penalty/Interest	Amount	Total Due	TOTAL TAYES DIE	¢520.20
Due By: 01/31/2014	0.00	528.20	528.20	TOTAL TAXES DUE	\$528.20
02/28/2014	5.28	528.20	533.48		
03/31/2014	10.56	528.20	538 76		

Apply For Third Party Notification By: 12/15/2014

CHECK BOX [] AND RETURN ENTIRE BILL FOR RECEIPT

Bill No. 001068 2014 TOWN & COUNTY TAXES 044200 23.002-2-10.3 RECEIVER'S STUB Freedom Town of: Pay By: 01/31/2014 Bank Code 0.00 528.20 528.20 School: Cuba-Rush Cent 02/28/2014 5.28 528.20 533.48 Property Address: NYS Rte. 243 Rd TOTAL TAXES DUE 03/31/2014 10.56 538.76 528.20 \$528.20

Schmidt Eric Schmidt Bruce 181 Clark St Kenmore, NY 14223



* For Fiscal Year 01/01/2014 to 12/31/2014

* Warrant Date 12/11/2013

Bill No. Sequence No.

950 1 of 1

Page No.

MAKE CHECKS PAYABLE TO:

Freedom Tax Collector 1188 Eagle Street POB 89 Sandusky, NY 14133

716-492-0961 ext 1

TO PAY IN PERSON

1188 Eagle St Mon 9:00AM-1PM Wed 1-4PM (Jan only)

Thurs 1-4PM (Jan only) & 6-9PM

Fri 9:00AM-1PM Sat 9:00AM - Noon

Schwab Dairy Farm Propert 10090 Pigeon Hill Rd Delevan, NY 14042

SWIS S/B/L ADDRESS & LEGAL DESCRIPTION & CK DIGIT

044200 22.002-2-4

Address: Delevan-Elton Rd

Town of: Freedom

School: Yorkshire/pioneer

NYS Tax & Finance School District Code:

105 - Vac farmland Roll Sect. 1

Parcel Acreage:

41.32

Bank Code

Account No. 0435

Estimated State Aid:

CNTY 19,991,024

TOWN 101,000

PROPERTY TAXPAYER'S BILL OF RIGHTS

The Total Assessed Value of this property is:

48,600

The **Uniform Percentage of Value** used to establish assessments in your municipality was: 100.00

The assessor estimates the **Full Market Value** of this property **as of July 1, 2012 was:** 48,600

If you feel your assessment is too high, you have the right to seek a reduction in the future. For further information, please talk to your assessor or go to www.cattco.org/real_property. Please note that the period for filing complaints on the above assessment has passed.

Exemption	<u>Value Tax Purpose</u> <u>Full Value Estimate</u>	<u>Exemption</u>	Value	Tax Purpose	Full Value Estimate
Ag Dist	17.944 CO/TOWN/SCH 17.944				

PROPERTY TAXI	<u>ES</u>	Total Tax Levy	% Change From <u>Prior Year</u>	Taxable Assessed Value or Units	Rates per \$1000 or per Unit	Tax Amount
County Tax - 2014		974,852	6.0	30,656.00	8.311893	254.81
Medicaid		572,071	-1.1	30,656.00	4.877657	149.53
Town Tax - 2014		470,669	0.5	30,656.00	4.008312	122.88
Delevan Fire	TOTAL	9,000	0.0	48,600.00	.386094	18.76
If 65 or over, and th	is is your prima	ry residence, you may be				
eligible for a Sr. Cit	izen exemption.	You must apply by 3/1.				

MAY BE SUBJECT TO PAYMENT UNDER AG DIST LAW UNTIL 2017

For more information, call your assessor at 716/492-0961

Property description(s): 09 06 04

PENALTY SCHEDULE	Penalty/Interest	Amount	Total Due	TOTAL TAVES DIE
Due By: 01/31/2014	0.00	545.98	545.98	TOTAL TAXES DUE
02/28/2014	5.46	545.98	551.44	
03/31/2014	10.92	545.98	556.90	

\$545.98

Apply For Third Party Notification By: 12/15/2014

Taxes paid by _____CA CH

CHECK BOX [] AND RETURN ENTIRE BILL FOR RECEIPT

		2014 TOWN & 0	COUNTY TA	XES		Bill No.	001072
Town of:	Freedom	RECEIVER'S	S STUB			044200	22.002-2-4
School:	Yorkshire/pioneer	Pay By: 01/31/2014	0.00	545.98	545.98	Bank Code	
Property Address:	Delevan-Elton Rd	02/28/2014	5.46	545.98	551.44	TOTAL T	AXES DUE
1. 7	Dete van Enon Hu	03/31/2014	10.92	545.98	556.90	1011121	\$545.98

Schwab Dairy Farm Propert 10090 Pigeon Hill Rd Delevan, NY 14042



* For Fiscal Year 01/01/2014 to 12/31/2014

* Warrant Date 12/11/2013

Bill No. Sequence No.

001073 951

Page No.

951 1 of 1

MAKE CHECKS PAYABLE TO:

Freedom Tax Collector 1188 Eagle Street POB 89 Sandusky, NY 14133

716-492-0961 ext 1

TO PAY IN PERSON

1188 Eagle St Mon 9:00AM-1PM

Wed 1-4PM (Jan only)

Thurs 1-4PM (Jan only) & 6-9PM

Fri 9:00AM-1PM Sat 9:00AM - Noon

Schwab Dairy Farm Propert 10090 Pigeon Hill Rd Delevan, NY 14042

SWIS S/B/L ADDRESS & LEGAL DESCRIPTION & CK DIGIT

 044200
 22.002-2-9.1

 Address:
 Pigeon Hill Rd

 Town of:
 Freedom

School: Yorkshire/pioneer

NYS Tax & Finance School District Code:

105 - Vac farmland Roll Sect. 1

Parcel Acreage: Account No. 0409

Estimated State Aid:

Bank Code

CNTY 19,991,024 TOWN 101,000

8.79

PROPERTY TAXPAYER'S BILL OF RIGHTS

The Total Assessed Value of this property is:

17,300

The **Uniform Percentage of Value** used to establish assessments in your municipality was: 100.00
The assessor estimates the **Full Market Value** of this property **as of July 1, 2012 was:** 17,300

If you feel your assessment is too high, you have the right to seek a reduction in the future. For further information, please talk to your assessor or go to www.cattco.org/real_property. Please note that the period for filing complaints on the above assessment has passed.

Exemption	<u>Value Tax Purpose</u> <u>Fu</u>	ıll Value Estimate	Exemption	Value	Tax Purpose	Full Value Estimate
Ag Dist	10.365 CO/TOWN/SCH	10.365				

PROPERTY TAXE	<u>S</u>		% Change From	Taxable Assessed Value or Units	Rates per \$1000	
Taxing Purpose		Total Tax Levy	Prior Year		or per Unit	Tax Amount
County Tax - 2014		974,852	6.0	6,935.00	8.311893	57.64
Medicaid		572,071	-1.1	6,935.00	4.877657	33.83
Town Tax - 2014		470,669	0.5	6,935.00	4.008312	27.80
Delevan Fire	TOTAL	9,000	0.0	17,300.00	.386094	6.68
If 65 or over, and thi	s is your prima	ry residence, you may be				
eligible for a Sr. Citi	zen exemption.	You must apply by 3/1.				

MAY BE SUBJECT TO PAYMENT UNDER AG DIST LAW UNTIL 2017

For more information, call your assessor at 716/492-0961

Property description(s): 17 06 04

PENALTY SCHEDULE	Penalty/Interest	Amount	Total Due	TOTAL TAVECDIE
Due By: 01/31/2014	0.00	125.95	125.95	TOTAL TAXES DUE
02/28/2014	1.26	125.95	127.21	
03/31/2014	2.52	125.95	128.47	

\$125.95

Apply For Third Party Notification By: 12/15/2014

Taxes paid by _____CA CH

CHECK BOX [] AND RETURN ENTIRE BILL FOR RECEIPT

T	F 1	2014 TOWN & C RECEIVER'S		XES		Bill No. 044200 2	001073 2.002-2-9.1
Town of: School:	Freedom Yorkshire/pioneer	Pay By: 01/31/2014	0.00	125.95	125.95	Bank Code	
Property Address:	Pigeon Hill Rd	02/28/2014 03/31/2014	1.26 2.52	125.95 125.95	127.21 128.47	TOTAL TA	XES DUE

Schwab Dairy Farm Propert 10090 Pigeon Hill Rd Delevan, NY 14042



* For Fiscal Year 01/01/2014 to 12/31/2014

* Warrant Date 12/11/2013

Bill No. Sequence No.

001074 952

1 of 2

Page No.

MAKE CHECKS PAYABLE TO:

Freedom Tax Collector 1188 Eagle Street POB 89 Sandusky, NY 14133

716-492-0961 ext 1

TO PAY IN PERSON

1188 Eagle St Mon 9:00AM-1PM

Wed 1-4PM (Jan only)

Thurs 1-4PM (Jan only) & 6-9PM

Fri 9:00AM-1PM Sat 9:00AM - Noon

Schwab Dairy Farm Propert 10090 Pigeon Hill Rd Delevan, NY 14042

SWIS S/B/L ADDRESS & LEGAL DESCRIPTION & CK DIGIT

22.002-2-10.1 044200

Address: 2226 Pigeon Hill Rd

Town of: Freedom

School: Yorkshire/pioneer

NYS Tax & Finance School District Code:

112 - Dairy farm Roll Sect. 1

Parcel Acreage: 240.80

Account No. 0526

Bank Code

CNTY 19,991,024 **Estimated State Aid:**

1.806,600

TOWN 101,000

PROPERTY TAXPAYER'S BILL OF RIGHTS The Total Assessed Value of this property is:

The Uniform Percentage of Value used to establish assessments in your municipality was: 100.00 The assessor estimates the Full Market Value of this property as of July 1, 2012 was: 1,806,600

If you feel your assessment is too high, you have the right to seek a reduction in the future. For further information, please talk to your assessor or go to www.cattco.org/real_property. Please note that the period for filing complaints on the above assessment has passed.

<u>Value</u> <u>Tax Purpose</u> <u>Full Value Estimate</u>	Exemption	<u>Value</u> <u>Tax Purpose</u> <u>Full</u>	Value Estimate
22,400 CO/TOWN/SCH 22,400	Ag Bldg	300,000 CO/TOWN/SCH	300,000
49,300 CO/TOWN/SCH 49,300	Ag Bldg	139,800 CO/TOWN/SCH	139,800
74,161 CO/TOWN/SCH 74,161	Silo T/c/s	35,500 CO/TOWN/SCH	35,500
	22,400 CO/TOWN/SCH 22,400 49,300 CO/TOWN/SCH 49,300	22,400 CO/TOWN/SCH 22,400 Ag Bldg 49,300 CO/TOWN/SCH 49,300 Ag Bldg	22,400 CO/TOWN/SCH 22,400 Ag Bldg 300,000 CO/TOWN/SCH 49,300 CO/TOWN/SCH 49,300 Ag Bldg 139,800 CO/TOWN/SCH

PROPERTY TAXES <u>Taxing Purpose</u>	Total Tax Levy	% Change From <u>Prior Year</u>	Taxable Assessed Value or Units	Rates per \$1000 or per Unit	Tax Amount
County Tax - 2014	974,852	6.0	585,439.00	8.311893	4,866.11
Medicaid	572,071	-1.1	585,439.00	4.877657	2,855.57
Town Tax - 2014	470,669	0.5	585,439.00	4.008312	2,346.62
Delevan Fire TO	OTAL 9,000	0.0	1806,600.00	.386094	697.52
TE CE		L.			

If 65 or over, and this is your primary residence, you may be eligible for a Sr. Citizen exemption. You must apply by 3/1. For more information, call your assessor at 716/492-0961

Property description(s): 17/18/25 06 04

PENALTY SCHEDULE Penalty/Interest Amount

Due By:

Town of:

Total Due

Apply For Third Party Notification By: 12/15/2014

CHECK BOX [] AND RETURN ENTIRE BILL FOR RECEIPT

2014 TOWN & COUNTY TAXES RECEIVER'S STUB

School: Yorkshire/pioneer

Property Address: 2226 Pigeon Hill Rd

Freedom

Pay By:

044200 22.002-2-10.1

Bank Code

Bill No.

TOTAL TAXES DUE

\$10,765.82

001074

Schwab Dairy Farm Propert 10090 Pigeon Hill Rd Delevan, NY 14042



* For Fiscal Year 01/01/2014 to 12/31/2014

* Warrant Date 12/11/2013

Bill No. Sequence No.

001074 953

Page No. 2 of 2

MAKE CHECKS PAYABLE TO:

Freedom Tax Collector 1188 Eagle Street POB 89 Sandusky, NY 14133

716-492-0961 ext 1

TO PAY IN PERSON

1188 Eagle St Mon 9:00AM-1PM Wed 1-4PM (Jan only)

Thurs 1-4PM (Jan only) & 6-9PM

Fri 9:00AM-1PM Sat 9:00AM - Noon

Schwab Dairy Farm Propert 10090 Pigeon Hill Rd Delevan, NY 14042

SWIS S/B/L ADDRESS & LEGAL DESCRIPTION & CK DIGIT

22.002-2-10.1 044200

Address: 2226 Pigeon Hill Rd

Town of: Freedom

School: Yorkshire/pioneer

NYS Tax & Finance School District Code:

112 - Dairy farm Roll Sect. 1

Parcel Acreage: 240.80

Account No. 0526

Bank Code

CNTY 19,991,024 **Estimated State Aid:**

TOWN 101,000

PROPERTY TAXPAYER'S BILL OF RIGHTS

The Total Assessed Value of this property is:

The Uniform Percentage of Value used to establish assessments in your municipality was:

The assessor estimates the Full Market Value of this property as of July 1, 2012 was:

If you feel your assessment is too high, you have the right to seek a reduction in the future. For further information, please talk to your assessor or go to www.cattco.org/real_property. Please note that the period for filing complaints on the above assessment has passed.

Exemption Silo T/c/s

Value Tax Purpose 600,000 CO/TOWN/SCH

Full Value Estimate 600,000

Exemption

Value Tax Purpose

1.806,600

1,806,600

100.00

Full Value Estimate

Taxing Purpose

PROPERTY TAXES

Total Tax Levy

% Change From **Prior Year**

Taxable Assessed Value or Units

Rates per \$1000 or per Unit

Tax Amount

MAY BE SUBJECT TO PAYMENT UNDER RPTL 483 UNTIL 2020

Property description(s): 17/18/25 06 04 PENALTY SCHEDULE Penalty/Interest

Amount

Due By: 01/31/2014 02/28/2014 03/31/2014

Town of:

School:

Property Address:

0.00 107.66 215.32

10,765.82 10,765.82 10,765.82 **Total Due** 10,765.82 10.873.48 10,981.14

Pay By: 01/31/2014

02/28/2014

03/31/2014

TOTAL TAXES DUE

\$10,765.82

Apply For Third Party Notification By: 12/15/2014

CHECK BOX [] AND RETURN ENTIRE BILL FOR RECEIPT

2014 TOWN & COUNTY TAXES RECEIVER'S STUB

0.00

107.66

215.32

10,765.82 10,765.82

10,765.82

10,765.82 10,873.48 10,981.14

Bill No. 001074 044200 22.002-2-10.1

Bank Code

TOTAL TAXES DUE

\$10,765.82

Schwab Dairy Farm Propert 10090 Pigeon Hill Rd Delevan, NY 14042

Freedom

Yorkshire/pioneer

2226 Pigeon Hill Rd



* For Fiscal Year 01/01/2014 to 12/31/2014

* Warrant Date 12/11/2013

Bill No. Sequence No.

001075

954 1 of 1

Page No.

MAKE CHECKS PAYABLE TO:

Freedom Tax Collector 1188 Eagle Street POB 89 Sandusky, NY 14133

716-492-0961 ext 1

TO PAY IN PERSON

1188 Eagle St Mon 9:00AM-1PM

Wed 1-4PM (Jan only) Thurs 1-4PM (Jan only) & 6-9PM

Fri 9:00AM-1PM Sat 9:00AM - Noon

Schwab Dairy Farm Property 10090 Pigeon Hill Rd Delevan, NY 14042

SWIS S/B/L ADDRESS & LEGAL DESCRIPTION & CK DIGIT

22.002-3-14.1 044200

Address: 11890 Delevan-Elton Rd

Town of: Freedom

School: Yorkshire/pioneer

NYS Tax & Finance School District Code:

157,700

100.00

157,700

112 - Dairy farm Roll Sect. 1

Parcel Acreage: 142.15

Account No.

Bank Code

CNTY 19,991,024 **Estimated State Aid:**

TOWN 101,000

PROPERTY TAXPAYER'S BILL OF RIGHTS

The Total Assessed Value of this property is:

The Uniform Percentage of Value used to establish assessments in your municipality was:

The assessor estimates the Full Market Value of this property as of July 1, 2012 was:

If you feel your assessment is too high, you have the right to seek a reduction in the future. For further information, please talk to your assessor or go to www.cattco.org/real_property. Please note that the period for filing complaints on the above assessment has passed.

Value Tax Purpose Full Value Estimate Value Exemption Exemption Tax Purpose Full Value Estimate Ag Dist 51,814 CO/TOWN/SCH 51,814

PROPERTY TAXES <u>Taxing Purpose</u>	Total Tax Levy	% Change From <u>Prior Year</u>	Taxable Assessed Value or Units	Rates per \$1000 or per Unit	Tax Amount
County Tax - 2014	974,852	6.0	105,886.00	8.311893	880.11
Medicaid	572,071	-1.1	105,886.00	4.877657	516.48
Town Tax - 2014	470,669	0.5	105,886.00	4.008312	424.42
Delevan Fire TOTA	AL 9,000	0.0	157,700.00	.386094	60.89
If 65 or over, and this is your	primary residence, you may be				
eligible for a Sr. Citizen exer	nption. You must apply by 3/1.				

MAY BE SUBJECT TO PAYMENT UNDER RPTL 483 UNTIL 2019

For more information, call your assessor at 716/492-0961

Property description(s): 09 06 03

PENALTY SCHEDULE	Penalty/Interest	<u>Amount</u>	Total Due	TOTAT
Due By: 01/31/2014	0.00	1,881.90	1,881.90	TOTAL
02/28/2014	18.82	1,881.90	1,900.72	
03/31/2014	37.64	1,881.90	1,919.54	

TAXES DUE

37.64

\$1,881.90

001075

\$1,881.90

Apply For Third Party Notification By: 12/15/2014

1,919.54

CHECK BOX [] AND RETURN ENTIRE BILL FOR RECEIPT

Bill No. 2014 TOWN & COUNTY TAXES 044200 22.002-3-14.1 RECEIVER'S STUB Town of: Freedom Pay By: 01/31/2014 **Bank Code** 0.00 1.881.90 1.881.90 School: Yorkshire/pioneer 02/28/2014 18.82 1,881.90 1,900.72 Property Address: 11890 Delevan-Elton Rd TOTAL TAXES DUE

03/31/2014

Schwab Dairy Farm Property 10090 Pigeon Hill Rd Delevan, NY 14042



1.881.90

* For Fiscal Year 01/01/2014 to 12/31/2014

* Warrant Date 12/11/2013

Bill No. Sequence No.

001076

Page No.

955 1 of 1

MAKE CHECKS PAYABLE TO:

Freedom Tax Collector 1188 Eagle Street POB 89 Sandusky, NY 14133

716-492-0961 ext 1

TO PAY IN PERSON

1188 Eagle St Mon 9:00AM-1PM

Wed 1-4PM (Jan only)

Thurs 1-4PM (Jan only) & 6-9PM

Fri 9:00AM-1PM Sat 9:00AM - Noon

Schwab Dairy Farm Property LLC

10090 Pigeon Hill Rd Delevan, NY 14042

SWIS S/B/L ADDRESS & LEGAL DESCRIPTION & CK DIGIT

22.002-2-10.3 044200

Address: 2308 Delevan-Elton Rd

Town of: Freedom

School: Yorkshire/pioneer

NYS Tax & Finance School District Code:

210 - 1 Family Res Roll Sect. 1

Parcel Dimensions: 140.00 X 205.00

86,600

Account No.

Bank Code

Estimated State Aid:

CNTY 19,991,024

TOWN 101,000

PROPERTY TAXPAYER'S BILL OF RIGHTS

The Total Assessed Value of this property is:

For more information, call your assessor at 716/492-0961

The Uniform Percentage of Value used to establish assessments in your municipality was:

100.00 The assessor estimates the Full Market Value of this property as of July 1, 2012 was: 86,600

If you feel your assessment is too high, you have the right to seek a reduction in the future. For further information, please talk to your assessor or go to www.cattco.org/real_property. Please note that the period for filing complaints on the above assessment has passed.

Value Tax Purpose Full Value Estimate Value Exemption Exemption Tax Purpose Full Value Estimate

PROPERTY TAXE Taxing Purpose	E <u>S</u>	Total Tax Levy	% Change From Prior Year	Taxable Assessed Value or Units	Rates per \$1000 or per Unit	Tax Amount		
County Tax - 2014		974.852	6.0	86,600.00	8.311893	719.81		
Medicaid		572,071	-1.1	86,600.00	4.877657	422.41		
Town Tax - 2014		470,669	0.5	86,600.00	4.008312	347.12		
Delevan Fire	TOTAL	9,000	0.0	86,600.00	.386094	33.44		
If 65 or over, and this is your primary residence, you may be								
eligible for a Sr. Citi	eligible for a Sr. Citizen exemption. You must apply by 3/1.							

Property description(s): 17 06 04

Penaity/Interest	Amount	<u> 1 otal Due</u>
0.00	1,522.78	1,522.78
15.23	1,522.78	1,538.01
30.46	1,522.78	1,553.24
	0.00 15.23	0.00 1,522.78 15.23 1,522.78

TOTAL TAXES DUE

\$1,522.78

001076

Apply For Third Party Notification By: 12/15/2014

2308 Delevan-Elton Rd

CHECK BOX [] AND RETURN ENTIRE BILL FOR RECEIPT

2014 TOWN & COUNTY TAXES RECEIVER'S STUB Town of: Freedom School: Yorkshire/pioneer

Pay By: 01/31/2014 0.00 1,522,78 1,522,78 02/28/2014 15.23 1,522.78 1,538.01 03/31/2014 30.46 1,522.78 1,553.24

TOTAL TAXES DUE \$1,522.78

044200 22.002-2-10.3

Bill No.

Bank Code

10090 Pigeon Hill Rd

Property Address:

Schwab Dairy Farm Property LLC Delevan, NY 14042

* For Fiscal Year 01/01/2014 to 12/31/2014

* Warrant Date 12/11/2013

Bill No. Sequence No.

001077

Page No.

956 1 of 1

SWIS S/B/L ADDRESS & LEGAL DESCRIPTION & CK DIGIT

MAKE CHECKS PAYABLE TO:

Freedom Tax Collector 1188 Eagle Street POB 89 Sandusky, NY 14133

TO PAY IN PERSON

Wed 1-4PM (Jan only)

Thurs 1-4PM (Jan only) & 6-9PM

1188 Eagle St Mon 9:00AM-1PM

Fri 9:00AM-1PM Sat 9:00AM - Noon

716-492-0961 ext 1

Schwab Dairy Farm Property, LL Dombrowski Bernard

10090 Pigeon Hill Rd Delevan, NY 14042

22.002-1-28 044200

Address: 2568 Lime Lake-Elton Rd

Town of: Freedom

School: Yorkshire/pioneer

NYS Tax & Finance School District Code:

178,000

240 - Rural res Roll Sect. 1

Parcel Acreage: 99.51

Account No. 0187

Bank Code

Estimated State Aid:

CNTY 19,991,024

TOWN 101,000

PROPERTY TAXPAYER'S BILL OF RIGHTS

The Total Assessed Value of this property is:

The Uniform Percentage of Value used to establish assessments in your municipality was:

The assessor estimates the Full Market Value of this property as of July 1, 2012 was:

100.00 178,000

If you feel your assessment is too high, you have the right to seek a reduction in the future. For further information, please talk to your assessor or go to www.cattco.org/real_property. Please note that the period for filing complaints

on the above assessment has passed.

Exemption	<u>Value Tax Purpose Full Value Estimate</u>	<u>Exemption</u>	<u>Value</u> <u>Tax Purpose</u>	Full Value Estimate
Wvet C/t	12,000 COUNTY/TOWN 12,000	Ag Dist	8,063 CO/TOWN/SCH	8,063
Aged C/t	13,976 COUNTY 13,976	Aged C/t	13,976 TOWN	13,976

PROPERTY TAXE Taxing Purpose	<u>S</u>	Total Tax Levy	% Change From <u>Prior Year</u>	Taxable Assessed Value or Units	Rates per \$1000 or per Unit	Tax Amount	
County Tax - 2014		974,852	6.0	143,961.00	8.311893	1,196.59	
Medicaid		572,071	-1.1	143,961.00	4.877657	702.19	
Town Tax - 2014		470,669	0.5	143,961.00	4.008312	577.04	
Delevan Fire	TOTAL	9,000	0.0	178,000.00	.386094	68.72	
If 65 or over, and this is your primary residence, you may be							

MAY BE SUBJECT TO PAYMENT UNDER AG DIST LAW UNTIL 2017

eligible for a Sr. Citizen exemption. You must apply by 3/1. For more information, call your assessor at 716/492-0961

Property description(s): 25/26 06 04

Penalty/Interest	Amount	<u> 1 otai Due</u>
0.00	2,544.54	2,544.54
25.45	2,544.54	2,569.99
50.89	2,544.54	2,595.43
	0.00 25.45	0.00 2,544.54 25.45 2,544.54

TOTAL TAXES DUE

\$2,544.54

Apply For Third Party Notification By: 12/15/2014

CHECK BOX [] AND RETURN ENTIRE BILL FOR RECEIPT

2014 TOWN & COUNTY TAXES RECEIVER'S STUB

03/31/2014

Pay By: 01/31/2014 0.00 2,544.54 02/28/2014 25.45

50.89

2,544.54 2,569.99 2,544.54 2,595.43 Bill No. 001077 044200 22.002-1-28

2,544.54 Bank Code

TOTAL TAXES DUE

\$2,544.54

Schwab Dairy Farm Property, LL Dombrowski Bernard

Freedom

Yorkshire/pioneer

2568 Lime Lake-Elton Rd

10090 Pigeon Hill Rd Delevan, NY 14042

Town of:

School:

Property Address:



* For Fiscal Year 01/01/2014 to 12/31/2014

* Warrant Date 12/11/2013

Bill No. Sequence No.

1.70

001078

Roll Sect. 1

Page No.

957 1 of 1

MAKE CHECKS PAYABLE TO:

Freedom Tax Collector 1188 Eagle Street POB 89 Sandusky, NY 14133

716-492-0961 ext 1

TO PAY IN PERSON

1188 Eagle St Mon 9:00AM-1PM

Wed 1-4PM (Jan only)

Thurs 1-4PM (Jan only) & 6-9PM

Fri 9:00AM-1PM Sat 9:00AM - Noon

Schwab Daniel 11655 Sparks Rd Freedom, NY 14065 SWIS S/B/L ADDRESS & LEGAL DESCRIPTION & CK DIGIT

6.003-2-30.1 044200

Address: 11655 Sparks Rd

Town of: Freedom

School: Yorkshire/pioneer

NYS Tax & Finance School District Code:

26,200

100.00

26,200

270 - Mfg housing

Parcel Acreage:

Account No.

Bank Code

Estimated State Aid:

CNTY 19,991,024

TOWN 101,000

PROPERTY TAXPAYER'S BILL OF RIGHTS

The Total Assessed Value of this property is:

The Uniform Percentage of Value used to establish assessments in your municipality was:

The assessor estimates the Full Market Value of this property as of July 1, 2012 was:

If you feel your assessment is too high, you have the right to seek a reduction in the future. For further information,

please talk to your assessor or go to www.cattco.org/real_property. Please note that the period for filing complaints on the above assessment has passed.

Exemption	Value <u>Tax Purpose</u>	Full Value Estimate	<u>Exemption</u>	Value	Tax Purpose	Full Value Estimate
Cvet C/t	6,550 COUNTY/TOV	VN 6,550	Dvet C/t	6,550) COUNTY/TOW	N 6,550

PROPERTY TAX Taxing Purpose	<u>ES</u>	Total Tax Levy	% Change From Prior Year	Taxable Assessed Value or Units	Rates per \$1000 or per Unit	Tax Amount
Tuning Turpose		Total Tax Devy	THUI TEUI		or per cine	Tux minount
County Tax - 2014		974,852	6.0	13,100.00	8.311893	108.89
Medicaid		572,071	-1.1	13,100.00	4.877657	63.90
Town Tax - 2014		470,669	0.5	13,100.00	4.008312	52.51
Arcade Fire	TOTAL	51,819	8.6	26,200.00	.610259	15.99
If 65 or over, and this is your primary residence, you may be						
eligible for a Sr. Cit	izen exemption	You must apply by 3/1.				
For more information	on, call your ass	essor at 716/492-0961				

Property description(s): 07 06 04

PENALTY SCHEDULE	Penalty/Interest	<u>Amount</u>	Total Due		
Due By: 01/31/2014	0.00	241.29	241.29		
02/28/2014	2.41	241.29	243.70		
03/31/2014	4.83	241.29	246.12		

TOTAL TAXES DUE

\$241.29

Apply For Third Party Notification By: 12/15/2014

CHECK BOX [] AND RETURN ENTIRE BILL FOR RECEIPT

Bill No. 2014 TOWN & COUNTY TAXES 001078 044200 6.003-2-30.1 RECEIVER'S STUB Freedom Town of: Pay By: 01/31/2014 **Bank Code** 0.00 241.29 241.29 School: Yorkshire/pioneer 02/28/2014 2.41 241.29 243.70 Property Address: 11655 Sparks Rd TOTAL TAXES DUE 03/31/2014 241.29 246.12 4.83 \$241.29

Schwab Daniel 11655 Sparks Rd Freedom, NY 14065



* For Fiscal Year 01/01/2014 to 12/31/2014

* Warrant Date 12/11/2013

Bill No. Sequence No.

1.65

001079 958

Page No.

1 of 1

MAKE CHECKS PAYABLE TO:

Freedom Tax Collector 1188 Eagle Street POB 89 Sandusky, NY 14133

716-492-0961 ext 1

TO PAY IN PERSON

1188 Eagle St Mon 9:00AM-1PM

Wed 1-4PM (Jan only)

Thurs 1-4PM (Jan only) & 6-9PM

Fri 9:00AM-1PM Sat 9:00AM - Noon

Schwab Garv E Schwab Darla J Schwab Dairy Farms 2226 Pigeon Hill Rd Delevan, NY 14042

SWIS S/B/L ADDRESS & LEGAL DESCRIPTION & CK DIGIT

22.002-2-13 044200

Address: 10089 Pigeon Hill Rd

Town of: Freedom

School: Yorkshire/pioneer

NYS Tax & Finance School District Code:

210 - 1 Family Res Roll Sect. 1

Parcel Acreage: Account No.

Bank Code

Estimated State Aid:

97,200

100.00

97,200

CNTY 19,991,024

TOWN 101,000

PROPERTY TAXPAYER'S BILL OF RIGHTS The Total Assessed Value of this property is:

The Uniform Percentage of Value used to establish assessments in your municipality was:

The assessor estimates the Full Market Value of this property as of July 1, 2012 was:

If you feel your assessment is too high, you have the right to seek a reduction in the future. For further information, please talk to your assessor or go to www.cattco.org/real_property. Please note that the period for filing complaints on the above assessment has passed.

Value Tax Purpose Full Value Estimate Value Exemption Exemption Tax Purpose Full Value Estimate

PROPERTY TAXI Taxing Purpose	<u>ES</u>	Total Tax Levy	% Change From <u>Prior Year</u>	Taxable Assessed Value or Units	Rates per \$1000 or per Unit	Tax Amount
County Tax - 2014		974,852	6.0	97,200.00	8.311893	807.92
Medicaid		572,071	-1.1	97,200.00	4.877657	474.11
Town Tax - 2014		470,669	0.5	97,200.00	4.008312	389.61
Delevan Fire	TOTAL	9,000	0.0	97,200.00	.386094	37.53
If 65 or over, and the	is is your prima	ry residence, you may be				

eligible for a Sr. Citizen exemption. You must apply by 3/1. For more information, call your assessor at 716/492-0961

Property description(s): 17 06 04

PENALT	Y SCHEDULE	Penaity/Interest	<u>Amount</u>	Total Due
Due By:	01/31/2014	0.00	1,709.17	1,709.17
	02/28/2014	17.09	1,709.17	1,726.26
	03/31/2014	34.18	1,709.17	1,743.35

TOTAL TAXES DUE

\$1,709.17

001079

22.002-2-13

Apply For Third Party Notification By: 12/15/2014

Freedom

Yorkshire/pioneer

10089 Pigeon Hill Rd

1,743.35

CHECK BOX [] AND RETURN ENTIRE BILL FOR RECEIPT

2014 TOWN & COUNTY TAXES RECEIVER'S STUB

03/31/2014

Pay By: 01/31/2014 0.00 1,709.17 1,709.17 02/28/2014 17.09 1,709.17 1,726.26

34.18

TOTAL TAXES DUE \$1,709.17

Bill No.

044200

Bank Code

Schwab Gary E Schwab Darla J Schwab Dairy Farms 2226 Pigeon Hill Rd Delevan, NY 14042

Town of:

School:

Property Address:



1,709.17

* For Fiscal Year 01/01/2014 to 12/31/2014

* Warrant Date 12/11/2013

Bill No. Sequence No.

001080 959

Page No. 1 of 1

MAKE CHECKS PAYABLE TO:

Freedom Tax Collector 1188 Eagle Street POB 89 Sandusky, NY 14133

716-492-0961 ext 1

Ag Dist

TO PAY IN PERSON

1188 Eagle St Mon 9:00AM-1PM

Wed 1-4PM (Jan only)

Thurs 1-4PM (Jan only) & 6-9PM

Fri 9:00AM-1PM Sat 9:00AM - Noon

Schwab Jason E 10089 Pidgeon Hill Rd Delevan, NY 14042

SWIS S/B/L ADDRESS & LEGAL DESCRIPTION & CK DIGIT

22.002-1-26 044200 Address: 2421 Strong Rd Town of: Freedom

School: Yorkshire/pioneer

NYS Tax & Finance School District Code:

246,100

100.00

240 - Rural res Roll Sect. 1

Parcel Acreage: 102.40 0295

Account No.

Bank Code

Estimated State Aid:

CNTY 19,991,024

TOWN 101,000

PROPERTY TAXPAYER'S BILL OF RIGHTS

The Total Assessed Value of this property is:

The Uniform Percentage of Value used to establish assessments in your municipality was: The assessor estimates the Full Market Value of this property as of July 1, 2012 was:

31,856 CO/TOWN/SCH

246,100 If you feel your assessment is too high, you have the right to seek a reduction in the future. For further information,

31,856

please talk to your assessor or go to www.cattco.org/real_property. Please note that the period for filing complaints on the above assessment has passed. Value Tax Purpose Full Value Estimate Value Exemption Exemption Tax Purpose Full Value Estimate

PROPERTY TAXI Taxing Purpose	ES	Total Tax Levy	% Change From <u>Prior Year</u>	Taxable Assessed Value or Units	Rates per \$1000 or per Unit	Tax Amount			
County Tax - 2014		974,852	6.0	214,244.00	8.311893	1,780.77			
Medicaid		572,071	-1.1	214,244.00	4.877657	1,045.01			
Town Tax - 2014		470,669	0.5	214,244.00	4.008312	858.76			
Delevan Fire	TOTAL	9,000	0.0	246,100.00	.386094	95.02			
If 65 or over, and this is your primary residence, you may be									
eligible for a Sr. Cit	izen exemption.	eligible for a Sr. Citizen exemption. You must apply by 3/1.							

MAY BE SUBJECT TO PAYMENT UNDER AG DIST LAW UNTIL 2017

For more information, call your assessor at 716/492-0961

Property description(s): 25 06 04

PENALTY SCHEDULE		Penaity/Interest	<u>Amount</u>	Total Due	
Due By:	01/31/2014	0.00	3,779.56	3,779.56	
	02/28/2014	37.80	3,779.56	3,817.36	
	03/31/2014	75.59	3,779.56	3,855.15	

TOTAL TAXES DUE

\$3,779.56

001080

\$3,779.56

22.002-1-26

TOTAL TAXES DUE

Bill No.

044200

Apply For Third Party Notification By: 12/15/2014

CHECK BOX [] AND RETURN ENTIRE BILL FOR RECEIPT

2014 TOWN & COUNTY TAXES RECEIVER'S STUB Town of: Freedom Pay By: 01/31/2014 **Bank Code** 0.00 3,779.56 3,779.56 School: Yorkshire/pioneer Property Address:

02/28/2014 37.80 3,779.56 3,817.36 2421 Strong Rd 03/31/2014 75.59 3,779.56 3,855.15

Schwab Jason E 10089 Pidgeon Hill Rd Delevan, NY 14042



* For Fiscal Year 01/01/2014 to 12/31/2014

* Warrant Date 12/11/2013

Bill No. Sequence No.

001081

Page No.

960 1 of 1

MAKE CHECKS PAYABLE TO:

Freedom Tax Collector 1188 Eagle Street POB 89 Sandusky, NY 14133

716-492-0961 ext 1

TO PAY IN PERSON

1188 Eagle St Mon 9:00AM-1PM

Wed 1-4PM (Jan only)

Thurs 1-4PM (Jan only) & 6-9PM

Fri 9:00AM-1PM Sat 9:00AM - Noon

Schwab Jason E 10089 Pidgeon Hill Rd Delevan, NY 14042

SWIS S/B/L ADDRESS & LEGAL DESCRIPTION & CK DIGIT

22.002-2-2.1 044200

Address: Cheeseman Hill Rd

Town of: Freedom

Yorkshire/pioneer School:

NYS Tax & Finance School District Code:

38,100

100.00

38,100

322 - Rural vac>10 Roll Sect. 1

Parcel Acreage:

26.10

Account No.

Estimated State Aid:

Bank Code

CNTY 19,991,024

TOWN 101,000

PROPERTY TAXPAYER'S BILL OF RIGHTS

The Total Assessed Value of this property is:

The Uniform Percentage of Value used to establish assessments in your municipality was:

The assessor estimates the Full Market Value of this property as of July 1, 2012 was:

If you feel your assessment is too high, you have the right to seek a reduction in the future. For further information, please talk to your assessor or go to www.cattco.org/real_property. Please note that the period for filing complaints on the above assessment has passed.

Value Tax Purpose Full Value Estimate Value Exemption Exemption Tax Purpose Full Value Estimate Ag Dist 23,727 CO/TOWN/SCH 23,727

PROPERTY TAXE Taxing Purpose	<u>ES</u>	Total Tax Levy	% Change From <u>Prior Year</u>	Taxable Assessed Value or Units	Rates per \$1000 or per Unit	<u>Tax Amount</u>
County Tax - 2014		974,852	6.0	14,373.00	8.311893	119.47
Medicaid		572,071	-1.1	14,373.00	4.877657	70.11
Town Tax - 2014		470,669	0.5	14,373.00	4.008312	57.61
Delevan Fire	TOTAL	9,000	0.0	38,100.00	.386094	14.71
If 65 or over, and this is your primary residence, you may be						
eligible for a Sr. Citizen exemption. You must apply by 3/1.						

MAY BE SUBJECT TO PAYMENT UNDER AG DIST LAW UNTIL 2017

For more information, call your assessor at 716/492-0961

Property description(s): 18 06 04

PENALTY SCHEDULE	Penaity/Interest	<u>Amount</u>	Total Due	,	
Due By: 01/31/2014	0.00	261.90	261.90		
02/28/2014	2.62	261.90	264.52		
03/31/2014	5.24	261.90	267.14		

TOTAL TAXES DUE

\$261.90

Apply For Third Party Notification By: 12/15/2014

CHECK BOX [] AND RETURN ENTIRE BILL FOR RECEIPT

Bill No. 001081 2014 TOWN & COUNTY TAXES 044200 22.002-2-2.1 RECEIVER'S STUB Town of: Freedom 261.90 Bank Code Pay By: 01/31/2014 0.00 261.90 School: Yorkshire/pioneer 02/28/2014 2.62 261.90 264.52 Property Address: TOTAL TAXES DUE Cheeseman Hill Rd 03/31/2014 261.90 267.14 5.24 \$261.90

Schwab Jason E 10089 Pidgeon Hill Rd Delevan, NY 14042



* For Fiscal Year 01/01/2014 to 12/31/2014

* Warrant Date 12/11/2013

Bill No. Sequence No.

001082 961

Page No.

1 of 1

MAKE CHECKS PAYABLE TO:

Freedom Tax Collector 1188 Eagle Street POB 89 Sandusky, NY 14133

716-492-0961 ext 1

TO PAY IN PERSON

1188 Eagle St Mon 9:00AM-1PM

Wed 1-4PM (Jan only)

Thurs 1-4PM (Jan only) & 6-9PM

Fri 9:00AM-1PM Sat 9:00AM - Noon

Schwab Joseph L Schwab Lori J 4582 Hunting Trl Lake Worth, FL 33467

SWIS S/B/L ADDRESS & LEGAL DESCRIPTION & CK DIGIT

5.004-1-15.14 044200

Address: 1971 Clear Meadow Ln

Town of: Freedom

School: Yorkshire/pioneer

NYS Tax & Finance School District Code:

210 - 1 Family Res Roll Sect. 1

Parcel Acreage: 5.01

Account No.

Bank Code

CNTY 19,991,024 **Estimated State Aid:** 160,900

100.00

160,900

TOWN 101,000

PROPERTY TAXPAYER'S BILL OF RIGHTS

The Total Assessed Value of this property is:

The Uniform Percentage of Value used to establish assessments in your municipality was: The assessor estimates the Full Market Value of this property as of July 1, 2012 was:

If you feel your assessment is too high, you have the right to seek a reduction in the future. For further information, please talk to your assessor or go to www.cattco.org/real_property. Please note that the period for filing complaints

on the above assessment has passed.

For more information, call your assessor at 716/492-0961

Value Tax Purpose Full Value Estimate Value Exemption Exemption Tax Purpose Full Value Estimate

PROPERTY TAXE <u>Taxing Purpose</u>	E <u>S</u>	Total Tax Levy	% Change From <u>Prior Year</u>	Taxable Assessed Value or Units	Rates per \$1000 or per Unit	Tax Amount
County Tax - 2014		974,852	6.0	160,900.00	8.311893	1,337.38
Medicaid		572,071	-1.1	160,900.00	4.877657	784.82
Town Tax - 2014		470,669	0.5	160,900.00	4.008312	644.94
Arcade Fire	TOTAL	51,819	8.6	160,900.00	.610259	98.19
If 65 or over, and this is your primary residence, you may be						
eligible for a Sr. Citizen exemption. You must apply by 3/1.						

Property description(s): 15 06 04

Penaity/Interest	<u>Amount</u>	<u> 1 otai Due</u>	
0.00	2,865.33	2,865.33	
28.65	2,865.33	2,893.98	
57.31	2,865.33	2,922.64	
	0.00 28.65	28.65 2,865.33	

TOTAL TAXES DUE

\$2,865.33

Apply For Third Party Notification By: 12/15/2014

Freedom

Yorkshire/pioneer

1971 Clear Meadow Ln

CHECK BOX [] AND RETURN ENTIRE BILL FOR RECEIPT

2014 TOWN & COUNTY TAXES RECEIVER'S STUB

Pay By: 01/31/2014 0.00 2.865.33 2.865.33 02/28/2014 28.65 2,865.33

2,893.98 03/31/2014 57.31 2,865.33 2,922.64

044200 5.004-1-15.14 **Bank Code**

Bill No.

TOTAL TAXES DUE

\$2,865.33

001082

Schwab Joseph L Schwab Lori J 4582 Hunting Trl Lake Worth, FL 33467

Town of:

School:

Property Address:



* For Fiscal Year 01/01/2014 to 12/31/2014

Seagrave Kimberly M

19 Bray Rd Arcade, NY 14009

PROPERTY TAXPAYER'S BILL OF RIGHTS

* Warrant Date 12/11/2013

Bill No. Sequence No.

001083

962

Page No. 1 of 1

MAKE CHECKS PAYABLE TO:

Freedom Tax Collector 1188 Eagle Street POB 89 Sandusky, NY 14133

716-492-0961 ext 1

TO PAY IN PERSON

1188 Eagle St Mon 9:00AM-1PM

Wed 1-4PM (Jan only)

Thurs 1-4PM (Jan only) & 6-9PM

Fri 9:00AM-1PM Sat 9:00AM - Noon

School: Yorkshire/pioneer

NYS Tax & Finance School District Code:

210 - 1 Family Res Roll Sect. 1

SWIS S/B/L ADDRESS & LEGAL DESCRIPTION & CK DIGIT

Parcel Acreage: 10.00

6.004-1-10.2

19 Bray Rd

Freedom

Account No.

Value

Bank Code

044200

Address:

Town of:

CNTY 19,991,024 **Estimated State Aid:**

Tax Purpose

TOWN 101,000

Full Value Estimate

The Total Assessed Value of this property is: 127,000 The Uniform Percentage of Value used to establish assessments in your municipality was: 100.00 The assessor estimates the Full Market Value of this property as of July 1, 2012 was: 127,000

Full Value Estimate

If you feel your assessment is too high, you have the right to seek a reduction in the future. For further information, please talk to your assessor or go to www.cattco.org/real_property. Please note that the period for filing complaints on the above assessment has passed.

Value Tax Purpose Exemption

Exemption

PROPERTY TAXE Taxing Purpose	<u>S</u>	Total Tax Levy	% Change From Prior Year	Taxable Assessed Value or Units	Rates per \$1000 or per Unit	Tax Amount		
			<u></u>		<u>-</u>			
County Tax - 2014		974,852	6.0	127,000.00	8.311893	1,055.61		
Medicaid		572,071	-1.1	127,000.00	4.877657	619.46		
Town Tax - 2014		470,669	0.5	127,000.00	4.008312	509.06		
Arcade Fire	TOTAL	51,819	8.6	127,000.00	.610259	77.50		
If 65 or over, and this	If 65 or over, and this is your primary residence, you may be							
eligible for a Sr. Citi:	zen exemption.	You must apply by 3/1.						
For more information	ı, call your asso	essor at 716/492-0961						

Property description(s): 08 06 03

PENALTY SCHEDULE	Penalty/Interest	Amount	Total Due	TOTAL TAYED DIE
Due By: 01/31/2014	0.00	2,261.63	2,261.63	TOTAL TAXES DUE
02/28/2014	22.62	2,261.63	2,284.25	
03/31/2014	45.23	2,261.63	2,306.86	

\$2,261.63

Apply For Third Party Notification By: 12/15/2014

CHECK BOX [] AND RETURN ENTIRE BILL FOR RECEIPT

Bill No. 001083 2014 TOWN & COUNTY TAXES 044200 6.004-1-10.2 RECEIVER'S STUB Freedom Town of: Pay By: 01/31/2014 **Bank Code** 0.00 2,261.63 2,261.63 School: Yorkshire/pioneer 02/28/2014 22.62 2,261.63 2,284.25 Property Address: TOTAL TAXES DUE 19 Bray Rd 03/31/2014 45.23 2,261.63 2,306.86 \$2,261.63

Seagrave Kimberly M 19 Bray Rd Arcade, NY 14009



* For Fiscal Year 01/01/2014 to 12/31/2014

* Warrant Date 12/11/2013

Bill No. Sequence No.

001086

Page No.

MAKE CHECKS PAYABLE TO:

Freedom Tax Collector 1188 Eagle Street POB 89 Sandusky, NY 14133

716-492-0961 ext 1

TO PAY IN PERSON

1188 Eagle St Mon 9:00AM-1PM Wed 1-4PM (Jan only)

Thurs 1-4PM (Jan only) & 6-9PM

Fri 9:00AM-1PM Sat 9:00AM - Noon

Shanley Coleen 11657 S 98 Rte Freedom, NY 14065

SWIS S/B/L ADDRESS & LEGAL DESCRIPTION & CK DIGIT

6.003-2-9.4 044200 Address: 11663 Rte 98 Town of: Freedom

School: Yorkshire/pioneer

NYS Tax & Finance School District Code:

11.600

100.00

11.600

312 - Vac w/imprv Roll Sect. 1 **Parcel Dimensions:** 114.10 X 204.40

Account No.

Bank Code

Estimated State Aid:

CNTY 19,991,024

TOWN 101,000

PROPERTY TAXPAYER'S BILL OF RIGHTS

The Total Assessed Value of this property is:

The Uniform Percentage of Value used to establish assessments in your municipality was:

The assessor estimates the Full Market Value of this property as of July 1, 2012 was:

If you feel your assessment is too high, you have the right to seek a reduction in the future. For further information, please talk to your assessor or go to www.cattco.org/real_property. Please note that the period for filing complaints on the above assessment has passed.

For more information, call your assessor at 716/492-0961

Exemption	Value	Tax Purpose	Full Value Estimate	Exemption	Value	Tax Purpose	Full Value Estimate
Exchiption	v aruc	Tux Turpose	I dii value Estillate	Excliption	v aruc	Tax Turpose	Tull value Estillate

PROPERTY TAX	KES	TO 4 - 1 TO - 1 -	% Change From	Taxable Assessed Value or Units	Rates per \$1000	T
Taxing Purpose		Total Tax Levy	<u>Prior Year</u>		<u>or per Unit</u>	Tax Amount
County Tax - 2014	1	974,852	6.0	11,600.00	8.311893	96.42
Medicaid		572,071	-1.1	11,600.00	4.877657	56.58
Town Tax - 2014		470,669	0.5	11,600.00	4.008312	46.50
Arcade Fire	TOTAL	51,819	8.6	11,600.00	.610259	7.08
Light	TOTAL	2,500	0.0	11,600.00	.245637	2.85
If 65 or over, and	his is your prima	ry residence, you may be				
eligible for a Sr. C	itizen exemption.	You must apply by 3/1.				

Property description(s): 07 06 04

PENALTY SCHEDULE	Penaity/Interest	<u>Amount</u>	Total Due
Due By: 01/31/2014	0.00	209.43	209.43
02/28/2014	2.09	209.43	211.52
03/31/2014	4.19	209.43	213.62

TOTAL TAXES DUE

\$209.43

Apply For Third Party Notification By: 12/15/2014

CHECK BOX [] AND RETURN ENTIRE BILL FOR RECEIPT

Bill No. 001086 2014 TOWN & COUNTY TAXES 044200 RECEIVER'S STUB 6.003-2-9.4 Town of: Freedom 209.43 Bank Code Pay By: 01/31/2014 0.00 209.43 School: Yorkshire/pioneer 02/28/2014 2.09 209.43 211.52 Property Address: 11663 Rte 98 TOTAL TAXES DUE 213.62 03/31/2014 4.19 209.43 \$209.43

Shanley Coleen 11657 S 98 Rte Freedom, NY 14065



* For Fiscal Year 01/01/2014 to 12/31/2014

* Warrant Date 12/11/2013

Bill No. Sequence No.

001087

Page No.

964

1 of 1

MAKE CHECKS PAYABLE TO:

Freedom Tax Collector 1188 Eagle Street POB 89 Sandusky, NY 14133

716-492-0961 ext 1

TO PAY IN PERSON

1188 Eagle St Mon 9:00AM-1PM

Wed 1-4PM (Jan only)

Thurs 1-4PM (Jan only) & 6-9PM

Fri 9:00AM-1PM Sat 9:00AM - Noon

Shanley Coleen V 11657 Rte 98 Freedom, NY 14065 SWIS S/B/L ADDRESS & LEGAL DESCRIPTION & CK DIGIT

6.003-2-9.3 044200

Address: 11669 Rte 98 Town of: Freedom

School: Yorkshire/pioneer

NYS Tax & Finance School District Code:

270 - Mfg housing Roll Sect. 1

Parcel Acreage:

24.35

Account No.

Estimated State Aid:

Bank Code

76,600

100.00

76,600

CNTY 19,991,024 TOWN 101,000

PROPERTY TAXPAYER'S BILL OF RIGHTS

The Total Assessed Value of this property is:

The Uniform Percentage of Value used to establish assessments in your municipality was:

For more information, call your assessor at 716/492-0961

The assessor estimates the Full Market Value of this property as of July 1, 2012 was:

If you feel your assessment is too high, you have the right to seek a reduction in the future. For further information, please talk to your assessor or go to www.cattco.org/real_property. Please note that the period for filing complaints on the above assessment has passed.

Value Tax Purpose Full Value Estimate Value Exemption Exemption Tax Purpose Full Value Estimate

PROPERTY TAX	ŒS		% Change From	Taxable Assessed Value or Units	Rates per \$1000	
Taxing Purpose		Total Tax Levy	Prior Year		or per Unit	Tax Amount
County Tax - 2014		974,852	6.0	76,600.00	8.311893	636.69
Medicaid		572,071	-1.1	76,600.00	4.877657	373.63
Town Tax - 2014		470,669	0.5	76,600.00	4.008312	307.04
Arcade Fire	TOTAL	51,819	8.6	76,600.00	.610259	46.75
Light	TOTAL	2,500	0.0	76,600.00	.245637	18.82
If 65 or over, and t	his is your prima	ry residence, you may be				
eligible for a Sr. Ci	itizen exemption.	You must apply by 3/1.				

Property description(s): 07 06 04

PENALTY SCHEDULE	Penalty/Interest	Amount	Total Due
Due By: 01/31/2014	0.00	1,382.93	1,382.93
02/28/2014	13.83	1,382.93	1,396.76
03/31/2014	27.66	1.382.93	1.410.59

TOTAL TAXES DUE

27.66

\$1,382.93

001087

\$1,382.93

6.003-2-9.3

Apply For Third Party Notification By: 12/15/2014

1,410.59

CHECK BOX [] AND RETURN ENTIRE BILL FOR RECEIPT

Bill No. 2014 TOWN & COUNTY TAXES 044200 RECEIVER'S STUB Town of: Freedom Pay By: 01/31/2014 **Bank Code** 0.00 1.382.93 1.382.93 School: Yorkshire/pioneer 02/28/2014 13.83 1,382.93 1,396.76 Property Address: 11669 Rte 98 TOTAL TAXES DUE

03/31/2014

Shanley Coleen V 11657 Rte 98 Freedom, NY 14065



1,382.93

* For Fiscal Year 01/01/2014 to 12/31/2014

* Warrant Date 12/11/2013

Bill No. Sequence No.

001090 965

Page No.

1 of 1

MAKE CHECKS PAYABLE TO:

Freedom Tax Collector 1188 Eagle Street POB 89 Sandusky, NY 14133

1188 Eagle St Mon 9:00AM-1PM Wed 1-4PM (Jan only)

TO PAY IN PERSON

Thurs 1-4PM (Jan only) & 6-9PM

716-492-0961 ext 1

Fri 9:00AM-1PM Sat 9:00AM - Noon

Shannon James V Shannon Mary M 10717 Marble Springs Rd Delevan, NY 14042

SWIS S/B/L ADDRESS & LEGAL DESCRIPTION & CK DIGIT

13.004-1-15.2 044200

Address: 10717 Marble Springs Rd

Town of: Freedom

School: Yorkshire/pioneer

NYS Tax & Finance School District Code:

240 - Rural res Roll Sect. 1

124.00

Parcel Acreage:

Account No. 1266

Bank Code

CNTY 19,991,024 **Estimated State Aid:**

TOWN 101,000

PROPERTY TAXPAYER'S BILL OF RIGHTS

The Total Assessed Value of this property is: 313,500 The Uniform Percentage of Value used to establish assessments in your municipality was: 100.00 The assessor estimates the Full Market Value of this property as of July 1, 2012 was: 313,500

If you feel your assessment is too high, you have the right to seek a reduction in the future. For further information, please talk to your assessor or go to www.cattco.org/real_property. Please note that the period for filing complaints

on the above assessment has passed.

For more information, call your assessor at 716/492-0961

Exemption	Value Tax Purpose Full Value Es	timate Exemption	<u>Value</u> <u>Tax Purpose</u>	Full Value Estimate
Cvet C/t	20,000 COUNTY/TOWN 20,000	Ag Dist	20,240 CO/TOWN/SCH	20,240

PROPERTY TAX Taxing Purpose	<u>ES</u>	Total Tax Levy	% Change From <u>Prior Year</u>	Taxable Assessed Value or Units	Rates per \$1000 or per Unit	Tax Amount	
County Tax - 2014		974,852	6.0	273,260.00	8.311893	2,271.31	
Medicaid		572,071	-1.1	273,260.00	4.877657	1,332.87	
Town Tax - 2014		470,669	0.5	273,260.00	4.008312	1,095.31	
Delevan Fire	TOTAL	9,000	0.0	313,500.00	.386094	121.04	
If 65 or over, and this is your primary residence, you may be							
eligible for a Sr. Cit	izen exemption.	You must apply by 3/1.					

MAY BE SUBJECT TO PAYMENT UNDER AG DIST LAW UNTIL 2017

Property description(s): 27 06 04

PENALTY SCHEDULE	Penalty/Interest	Amount	Total Due	TOTAL TAVECDIE
Due By: 01/31/2014	0.00	4,820.53	4,820.53	TOTAL TAXES DUE
02/28/2014	48.21	4,820.53	4,868.74	
03/31/2014	96.41	4,820.53	4,916.94	

\$4,820.53

Apply For Third Party Notification By: 12/15/2014

CHECK BOX [] AND RETURN ENTIRE BILL FOR RECEIPT

Bill No. 001090 2014 TOWN & COUNTY TAXES 044200 13.004-1-15.2 RECEIVER'S STUB Town of: Freedom Pay By: 01/31/2014 **Bank Code** 0.00 4.820.53 4.820.53 School: Yorkshire/pioneer 02/28/2014 48.21 4,820.53 4,868.74 Property Address: 10717 Marble Springs Rd TOTAL TAXES DUE 03/31/2014 4,820.53 4,916.94 96.41 \$4,820.53

Shannon James V Shannon Mary M 10717 Marble Springs Rd Delevan, NY 14042



* For Fiscal Year 01/01/2014 to 12/31/2014

* Warrant Date 12/11/2013

Bill No. Sequence No.

001091 966

Page No.

1 of 1 SWIS S/B/L ADDRESS & LEGAL DESCRIPTION & CK DIGIT

MAKE CHECKS PAYABLE TO:

Freedom Tax Collector 1188 Eagle Street POB 89 Sandusky, NY 14133

716-492-0961 ext 1

TO PAY IN PERSON 1188 Eagle St Mon 9:00AM-1PM Wed 1-4PM (Jan only) Thurs 1-4PM (Jan only) & 6-9PM

Fri 9:00AM-1PM

Sat 9:00AM - Noon

Town of: School:

044200

Address:

Marble Springs Rd Freedom

Yorkshire/pioneer

22.002-2-1.4

NYS Tax & Finance School District Code:

322 - Rural vac>10

Roll Sect. 1

Parcel Acreage:

Account No.

81.00

73,800

100.00

73,800

Bank Code

Estimated State Aid:

CNTY 19,991,024

TOWN 101,000

PROPERTY TAXPAYER'S BILL OF RIGHTS

Shannon James V

Shannon Mary M 10717 Marble Springs Rd

Delevan, NY 14042

The Total Assessed Value of this property is:

The Uniform Percentage of Value used to establish assessments in your municipality was: The assessor estimates the Full Market Value of this property as of July 1, 2012 was:

If you feel your assessment is too high, you have the right to seek a reduction in the future. For further information, please talk to your assessor or go to www.cattco.org/real_property. Please note that the period for filing complaints

on the above assessment has passed.

Value Tax Purpose Full Value Estimate Value Exemption Exemption Tax Purpose Full Value Estimate Ag Dist 7,589 CO/TOWN/SCH 7,589

PROPERTY TAXI Taxing Purpose	<u>ES</u>	Total Tax Levy	% Change From <u>Prior Year</u>	Taxable Assessed Value or Units	Rates per \$1000 or per Unit	Tax Amount
County Tax - 2014		974,852	6.0	66,211.00	8.311893	550.34
Medicaid		572,071	-1.1	66,211.00	4.877657	322.95
Town Tax - 2014		470,669	0.5	66,211.00	4.008312	265.39
Delevan Fire	TOTAL	9,000	0.0	73,800.00	.386094	28.49
If 65 or over, and th	is is your prima	ry residence, you may be				
aliaible for a Cr Cit		V 2/1				

eligible for a Sr. Citizen exemption. You must apply by 3/1. For more information, call your assessor at 716/492-0961

MAY BE SUBJECT TO PAYMENT UNDER AG DIST LAW UNTIL 2017

Property description(s): 18,19 6 4

PENALTY SCHEDULE	Penaity/Interest	Amount	<u> 1 otai Due</u>	TOTAL TAVEC DIE
Due By: 01/31/2014	0.00	1,167.17	1,167.17	TOTAL TAXES DUE
02/28/2014	11.67	1,167.17	1,178.84	
03/31/2014	23.34	1,167.17	1,190.51	

\$1,167.17

Apply For Third Party Notification By: 12/15/2014

CHECK BOX [] AND RETURN ENTIRE BILL FOR RECEIPT

Bill No. 001091 2014 TOWN & COUNTY TAXES 044200 22.002-2-1.4 RECEIVER'S STUB Town of: Freedom Pay By: 01/31/2014 **Bank Code** 0.00 1.167.17 1.167.17 School: Yorkshire/pioneer 02/28/2014 11.67 1,167.17 1,178.84 Property Address: TOTAL TAXES DUE Marble Springs Rd 03/31/2014 1,167.17 1,190.51 23.34 \$1,167.17

Shannon James V Shannon Mary M 10717 Marble Springs Rd Delevan, NY 14042



* For Fiscal Year 01/01/2014 to 12/31/2014

* Warrant Date 12/11/2013

Bill No. Sequence No.

001092 967

Page No.

967 1 of 1

MAKE CHECKS PAYABLE TO:

Freedom Tax Collector 1188 Eagle Street POB 89 Sandusky, NY 14133

716-492-0961 ext 1

TO PAY IN PERSON

1188 Eagle St Mon 9:00AM-1PM Wed 1-4PM (Jan only)

Thurs 1-4PM (Jan only) & 6-9PM

Fri 9:00AM-1PM Sat 9:00AM - Noon

Sharp Ronald D 11660 Bixby Hill Rd Arcade, NY 14009

SWIS S/B/L ADDRESS & LEGAL DESCRIPTION & CK DIGIT

044200 5.004-1-11.5

Address: 11660 Bixby Hill Rd

Town of: Freedom

School: Yorkshire/pioneer

NYS Tax & Finance School District Code:

270 - Mfg housing Roll Sect. 1
Parcel Acreage: 4.90

Account No. 0937

Account No. 0937

Bank Code

Estimated State Aid: CNTY 19,991,024

39,300

100.00

39,300

TOWN 101,000

PROPERTY TAXPAYER'S BILL OF RIGHTS

The Total Assessed Value of this property is:

The $Uniform\ Percentage\ of\ Value\$ used to establish assessments in your municipality was:

The assessor estimates the Full Market Value of this property as of July 1, 2012 was:

If you feel your assessment is too high, you have the right to seek a reduction in the future. For further information, please talk to your assessor or go to www.cattco.org/real_property. Please note that the period for filing complaints on the above assessment has passed.

Exemption Value Tax Purpose Full Value Estimate Exemption Value Tax Purpose Full Value Estimate

PROPERTY TAXI Taxing Purpose	E <u>S</u>	Total Tax Levy	% Change From <u>Prior Year</u>	Taxable Assessed Value or Units	Rates per \$1000 or per Unit
County Tax - 2014		974,852	6.0	39,300.00	8.311893
Medicaid		572,071	-1.1	39,300.00	4.877657
Town Tax - 2014		470,669	0.5	39,300.00	4.008312
School Relevy					
Arcade Fire	TOTAL	51,819	8.6	39,300.00	.610259
If 65 or over, and the	is is your prima	ry residence, you may be			
eligible for a Sr. Cit	izen exemption	You must apply by 3/1.			
For more information	n, call your ass	essor at 716/492-0961			
Taxes from one or more prior levies remain due and owing as of					
12/10/12. For payment information contact the County Treasurers					
Office at 716/701-3:	296 or 716/938	-2290.			

Property description(s): 23 06 04

PENALTY SCHEDULE	Penalty/Interest	Amount	Total Due	
Due By: 01/31/2014	0.00	847.95	847.95	
02/28/2014	8.48	847.95	856.43	
03/31/2014	16.96	847.95	864.91	

CONTINUED FAILURE TO PAY ALL OF THE TAXES LEVIED AGAINST THE

PROPERTY WILL RESULT IN THE LOSS OF YOUR PROPERTY.

TOTAL TAXES DUE

\$847.95

** Prior Taxes Due **

Tax Amount

326.66 191.69 157.53 148.09 23.98

Apply For Third Party Notification By: 12/15/2014

Taxes paid by _____CA CH

CHECK BOX [] AND RETURN ENTIRE BILL FOR RECEIPT

Bill No. 2014 TOWN & COUNTY TAXES 001092 044200 5.004-1-11.5 RECEIVER'S STUB Freedom Town of: Pay By: 01/31/2014 **Bank Code** 0.00 847.95 847.95 School: Yorkshire/pioneer 02/28/2014 8.48 847.95 856.43 Property Address: 11660 Bixby Hill Rd TOTAL TAXES DUE 03/31/2014 16.96 847.95 864.91 \$847.95

Sharp Ronald D 11660 Bixby Hill Rd Arcade, NY 14009

* For Fiscal Year 01/01/2014 to 12/31/2014

* Warrant Date 12/11/2013

Bill No. Sequence No.

3.00

001093

Page No.

968 1 of 1

MAKE CHECKS PAYABLE TO:

Freedom Tax Collector 1188 Eagle Street POB 89 Sandusky, NY 14133

716-492-0961 ext 1

TO PAY IN PERSON

1188 Eagle St Mon 9:00AM-1PM Wed 1-4PM (Jan only)

Thurs 1-4PM (Jan only) & 6-9PM

Fri 9:00AM-1PM Sat 9:00AM - Noon

Sheehee Joel 11041 McMurray Rd Freedom, NY 14065

PROPERTY TAXPAYER'S BILL OF RIGHTS

SWIS S/B/L ADDRESS & LEGAL DESCRIPTION & CK DIGIT

14.002-2-12.3 044200

Address: 11041 McMurry Rd

Town of: Freedom

School: Yorkshire/pioneer

NYS Tax & Finance School District Code:

210 - 1 Family Res Roll Sect. 1

Parcel Acreage:

Account No.

Bank Code

CNTY 19,991,024 **Estimated State Aid:** 92,000

TOWN 101,000

The Total Assessed Value of this property is: The Uniform Percentage of Value used to establish assessments in your municipality was:

100.00 The assessor estimates the Full Market Value of this property as of July 1, 2012 was: 92,000

If you feel your assessment is too high, you have the right to seek a reduction in the future. For further information, please talk to your assessor or go to www.cattco.org/real_property. Please note that the period for filing complaints on the above assessment has passed.

Exemption	<u>Value</u>	Tax Purpose	Full Value Estimate	Exemption	Value	Tax Purpose	Full Value Estimate
------------------	--------------	-------------	---------------------	------------------	-------	-------------	---------------------

PROPERTY TAXES Taxing Purpose	<u>S</u>	Total Tax Levy	% Change From <u>Prior Year</u>	Taxable Assessed Value or Units	Rates per \$1000 or per Unit	Tax Amount
County Tax - 2014		974,852	6.0	92,000.00	8.311893	764.69
Medicaid		572,071	-1.1	92,000.00	4.877657	448.74
Town Tax - 2014		470,669	0.5	92,000.00	4.008312	368.76
Arcade Fire	TOTAL	51,819	8.6	92,000.00	.610259	56.14
If 65 or over, and this is your primary residence, you may be						
eligible for a Sr. Citizen exemption. You must apply by 3/1.						
For more information, call your assessor at 716/492-0961						

Property description(s): 05 06 03

PENALTY SCHEDULE	renaity/interest	Amount	1 otai Due
Due By: 01/31/2014	0.00	1,638.33	1,638.33
02/28/2014	16.38	1,638.33	1,654.71
03/31/2014	32.77	1,638.33	1,671.10

TOTAL TAXES DUE

\$1,638.33

Apply For Third Party Notification By: 12/15/2014

CHECK BOX [] AND RETURN ENTIRE BILL FOR RECEIPT

Bill No. 001093 2014 TOWN & COUNTY TAXES 044200 14.002-2-12.3 RECEIVER'S STUB Freedom Town of: Pay By: 01/31/2014 Bank Code 0.00 1.638.33 1,638,33 School: Yorkshire/pioneer 02/28/2014 16.38 1,638.33 1,654.71 Property Address: TOTAL TAXES DUE 11041 McMurry Rd 03/31/2014 32.77 1,638.33 1,671.10 \$1,638.33

Sheehee Joel 11041 McMurray Rd Freedom, NY 14065



* For Fiscal Year 01/01/2014 to 12/31/2014

* Warrant Date 12/11/2013

Bill No. Sequence No. Page No.

001094

969 1 of 1

MAKE CHECKS PAYABLE TO:

Freedom Tax Collector 1188 Eagle Street POB 89 Sandusky, NY 14133

716-492-0961 ext 1

TO PAY IN PERSON

1188 Eagle St Mon 9:00AM-1PM Wed 1-4PM (Jan only)

Thurs 1-4PM (Jan only) & 6-9PM

Fri 9:00AM-1PM Sat 9:00AM - Noon

Sherwood Mark A Sherwood Wendy

SWIS S/B/L ADDRESS & LEGAL DESCRIPTION & CK DIGIT

14.005-2-11.1 044200

Address: Rte 98 Town of: Freedom

School: Yorkshire/pioneer

NYS Tax & Finance School District Code:

11,400

100.00

312 - Vac w/imprv Roll Sect. 1 **Parcel Dimensions:**

Account No.

27.00 X 185.00

Bank Code

Estimated State Aid:

CNTY 19,991,024

TOWN 101,000

PROPERTY TAXPAYER'S BILL OF RIGHTS

11385 Nys Rte 98

Freedom, NY 14065

The Total Assessed Value of this property is:

The Uniform Percentage of Value used to establish assessments in your municipality was:

The assessor estimates the Full Market Value of this property as of July 1, 2012 was:

11,400 If you feel your assessment is too high, you have the right to seek a reduction in the future. For further information, please talk to your assessor or go to www.cattco.org/real_property. Please note that the period for filing complaints

on the above assessment has passed.

Value Tax Purpose Full Value Estimate Value Exemption Exemption Tax Purpose Full Value Estimate

PROPERTY TAX Taxing Purpose		Total Tax Levy	% Change From <u>Prior Year</u>	Taxable Assessed Value or Units	Rates per \$1000 or per Unit	Tax Amount
County Tax - 201	4	974,852	6.0	11,400.00	8.311893	94.76
Medicaid		572,071	-1.1	11,400.00	4.877657	55.61
Town Tax - 2014		470,669	0.5	11,400.00	4.008312	45.69
Arcade Fire	TOTAL	51,819	8.6	11,400.00	.610259	6.96
Light	TOTAL	2,500	0.0	11,400.00	.245637	2.80
If 65 on aron and	this is resum mains	mi modidon oo vigii maari ba				

If 65 or over, and this is your primary residence, you may be eligible for a Sr. Citizen exemption. You must apply by 3/1. For more information, call your assessor at 716/492-0961

Property description(s): 38 06 03

PENALTY SCHEDULE	Penalty/Interest	<u>Amount</u>	Total Due	TOTAL TAXES DIE
Due By: 01/31/2014	0.00	205.82	205.82	TOTAL TAXES DUE
02/28/2014	2.06	205.82	207.88	
03/31/2014	4.12	205.82	209.94	

\$205.82

Apply For Third Party Notification By: 12/15/2014

CHECK BOX [] AND RETURN ENTIRE BILL FOR RECEIPT

2014 TOWN & COUNTY TAXES RECEIVER'S STUB Town of: Freedom School: Yorkshire/pioneer

Pay By: 01/31/2014 0.00 205.82 205.82 02/28/2014 2.06 205.82 207.88 03/31/2014 4.12 205.82 209.94

TOTAL TAXES DUE \$205.82

044200 14.005-2-11.1

001094

Bill No.

Bank Code

Sherwood Mark A Sherwood Wendy 11385 Nvs Rte 98 Freedom, NY 14065

Rte 98

Property Address:

* For Fiscal Year 01/01/2014 to 12/31/2014

* Warrant Date 12/11/2013

Bill No. Sequence No.

1.55

001096 970

Page No.

1 of 1

MAKE CHECKS PAYABLE TO:

Freedom Tax Collector 1188 Eagle Street POB 89 Sandusky, NY 14133

716-492-0961 ext 1

TO PAY IN PERSON

1188 Eagle St Mon 9:00AM-1PM

Wed 1-4PM (Jan only)

Thurs 1-4PM (Jan only) & 6-9PM

Fri 9:00AM-1PM Sat 9:00AM - Noon

Sherwood Michael H Sherwood Edna M 1630 Green Rd Freedom, NY 14065

SWIS S/B/L ADDRESS & LEGAL DESCRIPTION & CK DIGIT

6.003-2-41.1 044200 Address: 1630 Green Rd Town of: Freedom

Yorkshire/pioneer School:

NYS Tax & Finance School District Code:

210 - 1 Family Res Roll Sect. 1

97,300

100.00

97,300

Parcel Acreage:

Account No.

Bank Code

CNTY 19,991,024 **Estimated State Aid:**

TOWN 101,000

PROPERTY TAXPAYER'S BILL OF RIGHTS

The Total Assessed Value of this property is:

The Uniform Percentage of Value used to establish assessments in your municipality was: The assessor estimates the Full Market Value of this property as of July 1, 2012 was:

If you feel your assessment is too high, you have the right to seek a reduction in the future. For further information, please talk to your assessor or go to www.cattco.org/real_property. Please note that the period for filing complaints

on the above assessment has passed.

For more information, call your assessor at 716/492-0961

Value Tax Purpose Full Value Estimate Value Exemption Exemption Tax Purpose Full Value Estimate 12,000 COUNTY/TOWN Wvet C/t 12,000

PROPERTY TAXES <u>Taxing Purpose</u>	Total Tax Levy	% Change From <u>Prior Year</u>	Taxable Assessed Value or Units	Rates per \$1000 or per Unit	Tax Amount	
County Tax - 2014	974,852	6.0	85,300.00	8.311893	709.00	
Medicaid	572,071	-1.1	85,300.00	4.877657	416.06	
Town Tax - 2014	470,669	0.5	85,300.00	4.008312	341.91	
Arcade Fire TOTAL	51,819	8.6	97,300.00	.610259	59.38	
If 65 or over, and this is your primary residence, you may be						
eligible for a Sr. Citizen exemption. You must apply by 3/1.						

Property description(s): 07 06 04

PENALTY SCHEDULE	Penalty/Interest	Amount	Total Due	
Due By: 01/31/2014	0.00	1,526.35	1,526.35	
02/28/2014	15.26	1,526.35	1,541.61	
03/31/2014	30.53	1,526.35	1,556.88	

TOTAL TAXES DUE

\$1,526.35

Apply For Third Party Notification By: 12/15/2014

CHECK BOX [] AND RETURN ENTIRE BILL FOR RECEIPT

Bill No. 001096 2014 TOWN & COUNTY TAXES 044200 6.003-2-41.1 RECEIVER'S STUB Freedom Town of: Pay By: 01/31/2014 **Bank Code** 0.00 1.526.35 1,526.35 School: Yorkshire/pioneer 02/28/2014 15.26 1,526.35 1,541.61 Property Address: 1630 Green Rd TOTAL TAXES DUE 03/31/2014 30.53 1,526.35 1,556.88 \$1,526.35

Sherwood Michael H Sherwood Edna M 1630 Green Rd Freedom, NY 14065



* For Fiscal Year 01/01/2014 to 12/31/2014

* Warrant Date 12/11/2013

Bill No. Sequence No.

001097 971

Page No.

1 of 1

MAKE CHECKS PAYABLE TO:

Freedom Tax Collector 1188 Eagle Street POB 89 Sandusky, NY 14133

716-492-0961 ext 1

TO PAY IN PERSON

1188 Eagle St Mon 9:00AM-1PM

Wed 1-4PM (Jan only)

Thurs 1-4PM (Jan only) & 6-9PM

Fri 9:00AM-1PM Sat 9:00AM - Noon

Shingler Jean M Shingler Nancy J 709 Freedom Řd Freedom, NY 14065

SWIS S/B/L ADDRESS & LEGAL DESCRIPTION & CK DIGIT

14.002-3-16 044200

Address: 709 Freedom Rd

Town of: Freedom

Yorkshire/pioneer School:

NYS Tax & Finance School District Code:

94,100

100.00

210 - 1 Family Res Roll Sect. 1 **Parcel Dimensions:** 150.00 X 140.00

Account No.

Bank Code

Estimated State Aid:

CNTY 19,991,024

TOWN 101,000

PROPERTY TAXPAYER'S BILL OF RIGHTS

The Total Assessed Value of this property is:

For more information, call your assessor at 716/492-0961

The Uniform Percentage of Value used to establish assessments in your municipality was:

The assessor estimates the Full Market Value of this property as of July 1, 2012 was:

94,100 If you feel your assessment is too high, you have the right to seek a reduction in the future. For further information,

please talk to your assessor or go to www.cattco.org/real_property. Please note that the period for filing complaints on the above assessment has passed.

Value Tax Purpose Full Value Estimate Value Exemption Exemption Tax Purpose Full Value Estimate 12,000 COUNTY/TOWN Wvet C/t 12,000

PROPERTY TAX Taxing Purpose	ŒS.	Total Tax Levy	% Change From <u>Prior Year</u>	Taxable Assessed Value or Units	Rates per \$1000 or per Unit	Tax Amount
County Tax - 2014		974,852	6.0	82,100.00	8.311893	682.41
Medicaid		572,071	-1.1	82,100.00	4.877657	400.46
Town Tax - 2014		470,669	0.5	82,100.00	4.008312	329.08
Arcade Fire	TOTAL	51,819	8.6	94,100.00	.610259	57.43
If 65 or over, and the	his is your prima	ry residence, you may be				
eligible for a Sr. Ci	tizen exemption.	You must apply by 3/1.				

Property description(s): 21 06 03

PENALTY SCHEDULE	Penalty/Interest	Amount	Total Due
Due By: 01/31/2014	0.00	1,469.38	1,469.38
02/28/2014	14.69	1,469.38	1,484.07
03/31/2014	29.39	1,469.38	1,498.77

TOTAL TAXES DUE

\$1,469.38

Apply For Third Party Notification By: 12/15/2014

CHECK BOX [] AND RETURN ENTIRE BILL FOR RECEIPT

Bill No. 2014 TOWN & COUNTY TAXES 001097 044200 RECEIVER'S STUB 14.002-3-16 Town of: Freedom Pay By: 01/31/2014 **Bank Code** 0.00 1,469.38 1,469.38 School: Yorkshire/pioneer 02/28/2014 14.69 1,469.38 1,484.07 Property Address: 709 Freedom Rd TOTAL TAXES DUE 1,469.38 03/31/2014 29.39 1,498.77 \$1,469.38

Shingler Jean M Shingler Nancy J 709 Freedom Rd Freedom, NY 14065



* For Fiscal Year 01/01/2014 to 12/31/2014

* Warrant Date 12/11/2013

Bill No. Sequence No.

001098

Page No.

972 1 of 1

MAKE CHECKS PAYABLE TO:

Freedom Tax Collector 1188 Eagle Street POB 89 Sandusky, NY 14133

716-492-0961 ext 1

TO PAY IN PERSON

1188 Eagle St Mon 9:00AM-1PM

Wed 1-4PM (Jan only)

Thurs 1-4PM (Jan only) & 6-9PM

Fri 9:00AM-1PM Sat 9:00AM - Noon

Shuman Dan C 699 Freedom Rd Freedom, NY 14065

SWIS S/B/L ADDRESS & LEGAL DESCRIPTION & CK DIGIT

14.002-3-14 044200

Address: 699 Freedom Rd

Town of: Freedom

School: Yorkshire/pioneer

NYS Tax & Finance School District Code:

95,800

100.00

95,800

210 - 1 Family Res Roll Sect. 1 **Parcel Dimensions:** 200.00 X 140.00

Account No.

Bank Code

Estimated State Aid:

CNTY 19,991,024

TOWN 101,000

PROPERTY TAXPAYER'S BILL OF RIGHTS

The Total Assessed Value of this property is:

The Uniform Percentage of Value used to establish assessments in your municipality was:

The assessor estimates the Full Market Value of this property as of July 1, 2012 was:

If you feel your assessment is too high, you have the right to seek a reduction in the future. For further information, please talk to your assessor or go to www.cattco.org/real_property. Please note that the period for filing complaints

on the above assessment has passed.

For more information, call your assessor at 716/492-0961

Value Tax Purpose Full Value Estimate Value Exemption Exemption Tax Purpose Full Value Estimate

PROPERTY TAXE Taxing Purpose	E <u>S</u>	Total Tax Levy	% Change From <u>Prior Year</u>	Taxable Assessed Value or Units	Rates per \$1000 or per Unit	Tax Amount		
County Tax - 2014		974,852	6.0	95,800.00	8.311893	796.28		
Medicaid		572,071	-1.1	95,800.00	4.877657	467.28		
Town Tax - 2014		470,669	0.5	95,800.00	4.008312	384.00		
Arcade Fire	TOTAL	51,819	8.6	95,800.00	.610259	58.46		
If 65 or over, and this is your primary residence, you may be								
eligible for a Sr. Citi	eligible for a Sr. Citizen exemption. You must apply by 3/1.							

Property description(s): 21 06 03

Penalty/Interest	Amount	Total Due
0.00	1,706.02	1,706.02
17.06	1,706.02	1,723.08
34.12	1,706.02	1,740.14
	0.00 17.06	0.00 1,706.02 17.06 1,706.02

TOTAL TAXES DUE

\$1,706.02

Apply For Third Party Notification By: 12/15/2014

Freedom

Yorkshire/pioneer

699 Freedom Rd

CHECK BOX [] AND RETURN ENTIRE BILL FOR RECEIPT

2014 TOWN & COUNTY TAXES RECEIVER'S STUB

Pay By: 01/31/2014 0.00 1,706.02 1,706.02 02/28/2014 17.06 1,706.02 1,723.08 03/31/2014 34.12 1,706.02 1,740.14

TOTAL TAXES DUE

Bill No.

044200

Bank Code

\$1,706.02

001098

14.002-3-14

Shuman Dan C 699 Freedom Rd Freedom, NY 14065

Town of:

School:

Property Address:



* For Fiscal Year 01/01/2014 to 12/31/2014

* Warrant Date 12/11/2013

Bill No. Sequence No.

001099 973 1 of 1

Page No.

MAKE CHECKS PAYABLE TO:

Freedom Tax Collector 1188 Eagle Street POB 89 Sandusky, NY 14133

716-492-0961 ext 1

TO PAY IN PERSON

1188 Eagle St Mon 9:00AM-1PM

Wed 1-4PM (Jan only)

Thurs 1-4PM (Jan only) & 6-9PM

Fri 9:00AM-1PM Sat 9:00AM - Noon

Shutt Cynthia A 1363 Eagle St PO Box 21

Sandusky, NY 14133

SWIS S/B/L ADDRESS & LEGAL DESCRIPTION & CK DIGIT

14.005-2-34.1 044200 1363 Eagle St

Address: Town of: Freedom

School: Yorkshire/pioneer

NYS Tax & Finance School District Code:

59,200

100.00

59,200

210 - 1 Family Res Roll Sect. 1 **Parcel Dimensions:** 108.16 X 173.00

Account No.

Bank Code

Estimated State Aid:

CNTY 19,991,024

TOWN 101,000

PROPERTY TAXPAYER'S BILL OF RIGHTS

The Total Assessed Value of this property is:

The Uniform Percentage of Value used to establish assessments in your municipality was:

The assessor estimates the Full Market Value of this property as of July 1, 2012 was:

If you feel your assessment is too high, you have the right to seek a reduction in the future. For further information, please talk to your assessor or go to www.cattco.org/real_property. Please note that the period for filing complaints

on the above assessment has passed.

eligible for a Sr. Citizen exemption. You must apply by 3/1. For more information, call your assessor at 716/492-0961

Value Tax Purpose Full Value Estimate Value Exemption Exemption Tax Purpose Full Value Estimate

PROPERTY TAX Taxing Purpose	<u>XES</u>	Total Tax Levy	% Change From <u>Prior Year</u>	Taxable Assessed Value or Units	Rates per \$1000 or per Unit	Tax Amount	
County Tax - 2014	1	974,852	6.0	59,200.00	8.311893	492.06	
Medicaid		572,071	-1.1	59,200.00	4.877657	288.76	
Town Tax - 2014		470,669	0.5	59,200.00	4.008312	237.29	
Arcade Fire	TOTAL	51,819	8.6	59,200.00	.610259	36.13	
Light	TOTAL	2,500	0.0	59,200.00	.245637	14.54	
If 65 or over, and this is your primary residence, you may be							

Property description(s): 38 06 03

PENALTY SCHEDULE	Penalty/Interest	Amount	Total Due	
Due By: 01/31/2014	0.00	1,068.78	1,068.78	
02/28/2014	10.69	1,068.78	1,079.47	
03/31/2014	21.38	1,068.78	1,090.16	

TOTAL TAXES DUE

\$1,068.78

Apply For Third Party Notification By: 12/15/2014

CHECK BOX [] AND RETURN ENTIRE BILL FOR RECEIPT

Bill No. 001099 2014 TOWN & COUNTY TAXES 044200 14.005-2-34.1 RECEIVER'S STUB Freedom Town of: Pay By: 01/31/2014 **Bank Code** 0.00 1.068.78 1.068.78 School: Yorkshire/pioneer 02/28/2014 10.69 1,068.78 1,079.47 Property Address: TOTAL TAXES DUE 1363 Eagle St 03/31/2014 21.38 1,068.78 1,090.16 \$1,068.78

Shutt Cynthia A 1363 Eagle St PO Box 21 Sandusky, NY 14133



* For Fiscal Year 01/01/2014 to 12/31/2014

* Warrant Date 12/11/2013

Bill No. Sequence No.

1.03

001100

Page No.

974 1 of 1

MAKE CHECKS PAYABLE TO:

Freedom Tax Collector 1188 Eagle Street POB 89 Sandusky, NY 14133

716-492-0961 ext 1

TO PAY IN PERSON

1188 Eagle St Mon 9:00AM-1PM Wed 1-4PM (Jan only)

Thurs 1-4PM (Jan only) & 6-9PM

Fri 9:00AM-1PM Sat 9:00AM - Noon

Siddle Chet T Siddle Amy L 1677 Cheney Rd Freedom, NY 14065

SWIS S/B/L ADDRESS & LEGAL DESCRIPTION & CK DIGIT

6.003-4-6 044200

11979 Sunrise Ln Address:

Town of: Freedom

Yorkshire/pioneer School:

NYS Tax & Finance School District Code:

26,000

100.00

312 - Vac w/imprv Roll Sect. 1

Parcel Acreage:

Account No.

Estimated State Aid:

Bank Code

CNTY 19,991,024

TOWN 101,000

PROPERTY TAXPAYER'S BILL OF RIGHTS

The Total Assessed Value of this property is:

The Uniform Percentage of Value used to establish assessments in your municipality was:

The assessor estimates the Full Market Value of this property as of July 1, 2012 was:

26,000 If you feel your assessment is too high, you have the right to seek a reduction in the future. For further information,

please talk to your assessor or go to www.cattco.org/real_property. Please note that the period for filing complaints on the above assessment has passed.

Value Tax Purpose Full Value Estimate Value Exemption Exemption Tax Purpose Full Value Estimate

PROPERTY TAX Taxing Purpose	Œ <u>S</u>	Total Tax Levy	% Change From Prior Year	Taxable Assessed Value or Units	Rates per \$1000 or per Unit	Tax Amount	
County Tax - 2014		974,852	6.0	26,000.00	8.311893	216.11	
Medicaid		572,071	-1.1	26,000.00	4.877657	126.82	
Town Tax - 2014		470,669	0.5	26,000.00	4.008312	104.22	
Arcade Fire	TOTAL	51,819	8.6	26,000.00	.610259	15.87	
If 65 or over, and this is your primary residence, you may be							
eligible for a Sr. Citizen exemption. You must apply by 3/1.							

Roger Abell Sub Div Property description(s): 32 06 03

For more information, call your assessor at 716/492-0961

PENALTY SCHEDULE	Penalty/Interest	<u>Amount</u>	Total Due
Due By: 01/31/2014	0.00	463.02	463.02
02/28/2014	4.63	463.02	467.65
03/31/2014	9.26	463.02	472.28

TOTAL TAXES DUE

\$463.02

Apply For Third Party Notification By: 12/15/2014

CHECK BOX [] AND RETURN ENTIRE BILL FOR RECEIPT

Bill No. 2014 TOWN & COUNTY TAXES 001100 RECEIVER'S STUB 044200 6.003-4-6 Town of: Freedom Pay By: 01/31/2014 **Bank Code** 0.00 463.02 463.02 School: Yorkshire/pioneer 02/28/2014 4.63 463.02 467.65 Property Address: 11979 Sunrise Ln TOTAL TAXES DUE 03/31/2014 9.26 463.02 472.28 \$463.02

Siddle Chet T Siddle Amv L 1677 Cheney Rd Freedom, NY 14065



* For Fiscal Year 01/01/2014 to 12/31/2014

* Warrant Date 12/11/2013

Bill No. Sequence No.

32.60

001101 975

Page No.

1 of 1

MAKE CHECKS PAYABLE TO:

Freedom Tax Collector 1188 Eagle Street POB 89 Sandusky, NY 14133

716-492-0961 ext 1

TO PAY IN PERSON

1188 Eagle St Mon 9:00AM-1PM Wed 1-4PM (Jan only)

Thurs 1-4PM (Jan only) & 6-9PM

Fri 9:00AM-1PM Sat 9:00AM - Noon

Siddle Chet T Siddle Amy L 1677 Cheney Rd Freedom, NY 14065

SWIS S/B/L ADDRESS & LEGAL DESCRIPTION & CK DIGIT

044200 14.001-1-2 Address: 1677 Cheney Rd

Town of: Freedom

School: Yorkshire/pioneer

NYS Tax & Finance School District Code:

240 - Rural res Roll Sect. 1

Parcel Acreage: Account No. 0538

Bank Code

Estimated State Aid:

189,000

100.00

189,000

CNTY 19,991,024

TOWN 101,000

PROPERTY TAXPAYER'S BILL OF RIGHTS

The Total Assessed Value of this property is:

The Uniform Percentage of Value used to establish assessments in your municipality was:

The assessor estimates the Full Market Value of this property as of July 1, 2012 was:

If you feel your assessment is too high, you have the right to seek a reduction in the future. For further information, please talk to your assessor or go to www.cattco.org/real_property. Please note that the period for filing complaints on the above assessment has passed.

Exemption	Value	Tax Purpose	Full Value Estimate	Exemption	Value	Tax Purpose	Full Value Estimate
Exchiption	v aruc	Tux Turpose	I dii value Estillate	Excliption	v aruc	Tax Turpose	Tull value Estillate

PROPERTY TAXI	ES		% Change From	Taxable Assessed Value or Units	Rates per \$1000			
Taxing Purpose		Total Tax Levy	Prior Year	Tunusci i zisesseu Vuitue or einius	or per Unit	Tax Amount		
County Tax - 2014		974,852	6.0	189,000.00	8.311893	1,570.95		
Medicaid		572,071	-1.1	189,000.00	4.877657	921.88		
Town Tax - 2014		470,669	0.5	189,000.00	4.008312	757.57		
Arcade Fire	TOTAL	51,819	8.6	189,000.00	.610259	115.34		
If 65 or over, and this is your primary residence, you may be								
eligible for a Sr. Citizen exemption. You must apply by 3/1.								
For more information	For more information, call your assessor at 716/492-0961							

Property description(s): 06 06 04 38.50 A D

PENALTY SCHEDULE	Penaity/Interest	Amount	Total Due
Due By: 01/31/2014	0.00	3,365.74	3,365.74
02/28/2014	33.66	3,365.74	3,399.40
03/31/2014	67.31	3,365.74	3,433.05

TOTAL TAXES DUE

\$3,365.74

Apply For Third Party Notification By: 12/15/2014

Yorkshire/pioneer

1677 Cheney Rd

3,365,74

3,399.40

3,433.05

CHECK BOX [] AND RETURN ENTIRE BILL FOR RECEIPT

2014 TOWN & COUNTY TAXES RECEIVER'S STUB Freedom Town of:

Pay By: 01/31/2014 0.00 02/28/2014 33.66 03/31/2014 67.31

3.365.74 3,365.74 3,365.74

Bill No. 001101 044200 14.001-1-2

Bank Code

TOTAL TAXES DUE

\$3,365.74

Siddle Chet T Siddle Amv L 1677 Cheney Rd Freedom, NY 14065

School:

Property Address:



* For Fiscal Year 01/01/2014 to 12/31/2014

* Warrant Date 12/11/2013

Bill No. Sequence No.

001102

Page No.

976 1 of 1

MAKE CHECKS PAYABLE TO:

Freedom Tax Collector 1188 Eagle Street POB 89 Sandusky, NY 14133

716-492-0961 ext 1

TO PAY IN PERSON

1188 Eagle St Mon 9:00AM-1PM

Wed 1-4PM (Jan only)

Thurs 1-4PM (Jan only) & 6-9PM

Fri 9:00AM-1PM Sat 9:00AM - Noon

Siddle Justin L Siddle Tanya M 10569 Osmun Rd

Farmersville Sta., NY 14060

SWIS S/B/L ADDRESS & LEGAL DESCRIPTION & CK DIGIT

14.004-1-25.2 044200

Address: 10569 Osmun Rd

Town of: Freedom

School: Yorkshire/pioneer

NYS Tax & Finance School District Code:

206,600

100.00

206,600

210 - 1 Family Res Roll Sect. 1

Parcel Acreage: 8.85 Account No.

Bank Code

Estimated State Aid:

CNTY 19,991,024

TOWN 101,000

PROPERTY TAXPAYER'S BILL OF RIGHTS

The Total Assessed Value of this property is:

The Uniform Percentage of Value used to establish assessments in your municipality was: The assessor estimates the Full Market Value of this property as of July 1, 2012 was:

If you feel your assessment is too high, you have the right to seek a reduction in the future. For further information, please talk to your assessor or go to www.cattco.org/real_property. Please note that the period for filing complaints

on the above assessment has passed.

For more information, call your assessor at 716/492-0961

Value Tax Purpose Full Value Estimate Value Exemption Exemption Tax Purpose Full Value Estimate

PROPERTY TAXES		% Change From	Taxable Assessed Value or Units	Rates per \$1000			
Taxing Purpose	Total Tax Levy	Prior Year		or per Unit	Tax Amount		
County Tax - 2014	974,852	6.0	206,600.00	8.311893	1,717.24		
Medicaid	572,071	-1.1	206,600.00	4.877657	1,007.72		
Town Tax - 2014	470,669	0.5	206,600.00	4.008312	828.12		
Famersville Fire TOT	AL 20,463	15.3	206,600.00	1.016363	209.98		
If 65 or over, and this is your primary residence, you may be							
eligible for a Sr. Citizen exemption. You must apply by 3/1.							

Property description(s): 11 06 03

Penalty/Interest	<u>Amount</u>	Total Due
0.00	3,763.06	3,763.06
37.63	3,763.06	3,800.69
75.26	3,763.06	3,838.32
	37.63	0.00 3,763.06 37.63 3,763.06

TOTAL TAXES DUE

\$3,763.06

Apply For Third Party Notification By: 12/15/2014

CHECK BOX [] AND RETURN ENTIRE BILL FOR RECEIPT

2014 TOWN & COUNTY TAXES RECEIVER'S STUB

03/31/2014

Pay By: 01/31/2014 0.00 3,763.06 02/28/2014 37.63 3,763.06

75.26

3,763.06 3,800.69 3,763.06 3,838.32

Bill No. 001102 044200 14.004-1-25.2

Bank Code

TOTAL TAXES DUE

\$3,763.06

Siddle Justin L Siddle Tanva M 10569 Osmun Rd Farmersville Sta., NY 14060

Freedom

Yorkshire/pioneer

10569 Osmun Rd

Town of:

School:

Property Address:



* For Fiscal Year 01/01/2014 to 12/31/2014

* Warrant Date 12/11/2013

Bill No. Sequence No.

001106

Page No.

977 1 of 1

MAKE CHECKS PAYABLE TO:

Freedom Tax Collector

716-492-0961 ext 1

Sandusky, NY 14133

1188 Eagle Street POB 89

TO PAY IN PERSON

1188 Eagle St Mon 9:00AM-1PM

Wed 1-4PM (Jan only)

Thurs 1-4PM (Jan only) & 6-9PM

Fri 9:00AM-1PM Sat 9:00AM - Noon

Simons Matthew W Simons Jolene M 11750 Route 98 Freedom, NY 14065 SWIS S/B/L ADDRESS & LEGAL DESCRIPTION & CK DIGIT

6.003-1-21 044200 Address: 11750 Rte 98 Town of: Freedom

Yorkshire/pioneer School:

NYS Tax & Finance School District Code:

87,200

100.00

87,200

210 - 1 Family Res Roll Sect. 1 **Parcel Dimensions:** 110.00 X 317.00

Account No.

Estimated State Aid:

Bank Code

CNTY 19,991,024

TOWN 101,000

PROPERTY TAXPAYER'S BILL OF RIGHTS

The Total Assessed Value of this property is:

The Uniform Percentage of Value used to establish assessments in your municipality was:

The assessor estimates the Full Market Value of this property as of July 1, 2012 was:

If you feel your assessment is too high, you have the right to seek a reduction in the future. For further information, please talk to your assessor or go to www.cattco.org/real_property. Please note that the period for filing complaints

on the above assessment has passed.

For more information, call your assessor at 716/492-0961

Value Tax Purpose Full Value Estimate Value Exemption Exemption Tax Purpose Full Value Estimate

PROPERTY TAX	ES		% Change From	Taxable Assessed Value or Units	Rates per \$1000		
Taxing Purpose		Total Tax Levy	Prior Year		or per Unit	Tax Amount	
County Tax - 2014		974,852	6.0	87,200.00	8.311893	724.80	
Medicaid		572,071	-1.1	87,200.00	4.877657	425.33	
Town Tax - 2014		470,669	0.5	87,200.00	4.008312	349.52	
Arcade Fire	TOTAL	51,819	8.6	87,200.00	.610259	53.21	
If 65 or over, and this is your primary residence, you may be							
eligible for a Sr. Citizen exemption. You must apply by 3/1.							

Property description(s): 07 06 04

PENALTY SCHEDULE	Penalty/Interest	Amount	Total Due
Due By: 01/31/2014	0.00	1,552.86	1,552.86
02/28/2014	15.53	1,552.86	1,568.39
03/31/2014	31.06	1,552.86	1,583.92

TOTAL TAXES DUE

\$1,552.86

Apply For Third Party Notification By: 12/15/2014

CHECK BOX [] AND RETURN ENTIRE BILL FOR RECEIPT

Bill No. 2014 TOWN & COUNTY TAXES 001106 044200 RECEIVER'S STUB 6.003-1-21 Freedom Town of: Pay By: 01/31/2014 **Bank Code** 0.00 1.552.86 1,552.86 School: Yorkshire/pioneer 02/28/2014 15.53 1,552.86 1,568.39 Property Address: 11750 Rte 98 TOTAL TAXES DUE 03/31/2014 31.06 1,552.86 1,583.92 \$1,552.86

Simons Matthew W Simons Jolene M 11750 Route 98 Freedom, NY 14065



* For Fiscal Year 01/01/2014 to 12/31/2014

* Warrant Date 12/11/2013

Bill No. Sequence No.

001107 978

Page No.

1 of 1

MAKE CHECKS PAYABLE TO:

Freedom Tax Collector 1188 Eagle Street POB 89 Sandusky, NY 14133

716-492-0961 ext 1

TO PAY IN PERSON

1188 Eagle St Mon 9:00AM-1PM

Wed 1-4PM (Jan only)

Thurs 1-4PM (Jan only) & 6-9PM

Fri 9:00AM-1PM Sat 9:00AM - Noon

Sisson Guv D Sisson Ellen M 2582 California Hill Rd Delevan, NY 14042

SWIS S/B/L ADDRESS & LEGAL DESCRIPTION & CK DIGIT

044200 13.002-1-25.1

Address: Co Rd 73 (California Rd)

Town of: Freedom

Yorkshire/pioneer School:

NYS Tax & Finance School District Code:

36,200

100.00

36,200

322 - Rural vac>10 Roll Sect. 1

Parcel Acreage: Account No.

30.55

Bank Code

Estimated State Aid:

CNTY 19,991,024

TOWN 101,000

PROPERTY TAXPAYER'S BILL OF RIGHTS

The Total Assessed Value of this property is:

The Uniform Percentage of Value used to establish assessments in your municipality was:

The assessor estimates the Full Market Value of this property as of July 1, 2012 was:

If you feel your assessment is too high, you have the right to seek a reduction in the future. For further information, please talk to your assessor or go to www.cattco.org/real_property. Please note that the period for filing complaints on the above assessment has passed.

Value Tax Purpose Full Value Estimate Value Tax Purpose Full Value Estimate Exemption Exemption Ag Distout 17,611 CO/TOWN/SCH 17,611

PROPERTY TAXE	<u>ES</u>		% Change From	Taxable Assessed Value or Units	Rates per \$1000	
Taxing Purpose		Total Tax Levy	Prior Year	Tunusci i zisesseu Vuitue or einius	or per Unit	Tax Amount
County Tax - 2014		974,852	6.0	18,589.00	8.311893	154.51
Medicaid		572,071	-1.1	18,589.00	4.877657	90.67
Town Tax - 2014		470,669	0.5	18,589.00	4.008312	74.51
Delevan Fire	TOTAL	9,000	0.0	36,200.00	.386094	13.98
If 65 or over, and this is your primary residence, you may be						
eligible for a Sr. Citi	zen exemption.	You must apply by 3/1.				

MAY BE SUBJECT TO PAYMENT UNDER AG DIST LAW UNTIL 2020

For more information, call your assessor at 716/492-0961

Property description(s): 29 6 4

PENALTY SCHEDULE	Penalty/Interest	Amount	Total Due	TOTAL TAYED DIE
Due By: 01/31/2014	0.00	333.67	333.67	TOTAL TAXES DUE
02/28/2014	3.34	333.67	337.01	
03/31/2014	6.67	333.67	340.34	

\$333.67

Apply For Third Party Notification By: 12/15/2014

CHECK BOX [] AND RETURN ENTIRE BILL FOR RECEIPT

		2014 TOWN & COUNTY TAXES					001107
Town of:	Freedom	RECEIVER'S STUB					13.002-1-25.1
School:	Yorkshire/pioneer	Pay By: 01/31/2014	0.00	333.67	333.67	Bank Cod	le
Property Address:	Co Rd 73 (California Rd)	02/28/2014	3.34	333.67	337.01	TOTAL	TAXES DUE
	20 110 /2 (2011/01110 110)	03/31/2014	6.67	333.67	340.34	_	\$333.67

Sisson Guy D Sisson Ellen M 2582 California Hill Rd Delevan, NY 14042



* For Fiscal Year 01/01/2014 to 12/31/2014

* Warrant Date 12/11/2013

Bill No. Sequence No.

Page No.

001108 979

1 of 1

MAKE CHECKS PAYABLE TO:

Freedom Tax Collector 1188 Eagle Street POB 89 Sandusky, NY 14133

716-492-0961 ext 1

TO PAY IN PERSON

1188 Eagle St Mon 9:00AM-1PM

Wed 1-4PM (Jan only)

Thurs 1-4PM (Jan only) & 6-9PM

Fri 9:00AM-1PM Sat 9:00AM - Noon

Sisson Guv D Sisson Ellen 2592 California Rd Delevan, NY 14042 SWIS S/B/L ADDRESS & LEGAL DESCRIPTION & CK DIGIT

13.002-1-26.2 044200

Address: 2592 California Hill Rd

Town of: Freedom

School: Yorkshire/pioneer

NYS Tax & Finance School District Code:

283 - Res w/Comuse Roll Sect. 1

Parcel Acreage: Account No.

596,200

100.00

596,200

Bank Code

CNTY 19,991,024 **Estimated State Aid:**

2.65

TOWN 101,000

PROPERTY TAXPAYER'S BILL OF RIGHTS

The Total Assessed Value of this property is:

The Uniform Percentage of Value used to establish assessments in your municipality was:

The assessor estimates the Full Market Value of this property as of July 1, 2012 was:

If you feel your assessment is too high, you have the right to seek a reduction in the future. For further information, please talk to your assessor or go to www.cattco.org/real_property. Please note that the period for filing complaints on the above assessment has passed.

For more information, call your assessor at 716/492-0961

Value Tax Purpose Full Value Estimate Value Exemption Exemption Tax Purpose Full Value Estimate

PROPERTY TAXE	<u>S</u>		% Change From	Taxable Assessed Value or Units	Rates per \$1000			
Taxing Purpose		Total Tax Levy	Prior Year		or per Unit	Tax Amount		
County Tax - 2014		974,852	6.0	596,200.00	8.311893	4,955.55		
Medicaid		572,071	-1.1	596,200.00	4.877657	2,908.06		
Town Tax - 2014		470,669	0.5	596,200.00	4.008312	2,389.76		
Delevan Fire	TOTAL	9,000	0.0	596,200.00	.386094	230.19		
If 65 or over, and this	If 65 or over, and this is your primary residence, you may be							
eligible for a Sr. Citiz	zen exemption.	You must apply by 3/1.						

Property description(s): 30 06 04

Penalty/Interest	Amount	<u> 1 otal Due</u>
0.00	10,483.56	10,483.56
104.84	10,483.56	10,588.40
209.67	10,483.56	10,693.23
	0.00 104.84	0.00 10,483.56 104.84 10,483.56

TOTAL TAXES DUE

104.84

209.67

\$10,483.56

Apply For Third Party Notification By: 12/15/2014

Freedom

Yorkshire/pioneer

2592 California Hill Rd

CHECK BOX [] AND RETURN ENTIRE BILL FOR RECEIPT

2014 TOWN & COUNTY TAXES RECEIVER'S STUB

Pay By: 01/31/2014 0.00

02/28/2014

03/31/2014

10,483.56 10,483.56 10,483.56 10,483,56

10,588.40

10,693.23

001108 044200 13.002-1-26.2

Bank Code

Bill No.

TOTAL TAXES DUE

\$10,483.56

Sisson Guy D Sisson Ellen 2592 California Rd Delevan, NY 14042

Town of:

School:

Property Address:



* For Fiscal Year 01/01/2014 to 12/31/2014

* Warrant Date 12/11/2013

Bill No. Sequence No.

001109

Page No.

980 1 of 1

MAKE CHECKS PAYABLE TO:

Freedom Tax Collector 1188 Eagle Street POB 89 Sandusky, NY 14133

716-492-0961 ext 1

TO PAY IN PERSON

1188 Eagle St Mon 9:00AM-1PM Wed 1-4PM (Jan only)

Thurs 1-4PM (Jan only) & 6-9PM

Fri 9:00AM-1PM Sat 9:00AM - Noon

Sisson Guv D Sisson Ellen M 2592 California Rd Delevan, NY 14042

SWIS S/B/L ADDRESS & LEGAL DESCRIPTION & CK DIGIT

13.002-1-26.3 044200 Address: California Hill Rd

Town of: Freedom

Yorkshire/pioneer School:

NYS Tax & Finance School District Code:

314 - Rural vac<10 Roll Sect. 1

Parcel Acreage: 9.30

Account No.

Bank Code

CNTY 19,991,024 **Estimated State Aid:**

20,500

100.00

20,500

TOWN 101,000

PROPERTY TAXPAYER'S BILL OF RIGHTS

The Total Assessed Value of this property is:

The Uniform Percentage of Value used to establish assessments in your municipality was:

The assessor estimates the Full Market Value of this property as of July 1, 2012 was: If you feel your assessment is too high, you have the right to seek a reduction in the future. For further information,

please talk to your assessor or go to www.cattco.org/real_property. Please note that the period for filing complaints on the above assessment has passed.

Exemption	<u>Value</u>	Tax Purpose	Full Value Estimate	Exemption	Value	Tax Purpose	Full Value Estimate
------------------	--------------	-------------	---------------------	------------------	-------	-------------	---------------------

PROPERTY TAX Taxing Purpose	<u>ES</u>	Total Tax Levy	% Change From <u>Prior Year</u>	Taxable Assessed Value or Units	Rates per \$1000 or per Unit	Tax Amount	
County Tax - 2014		974.852	6.0	20.500.00	8.311893	170.39	
Medicaid		572,071	-1.1	20,500.00	4.877657	99.99	
Town Tax - 2014		470,669	0.5	20,500.00	4.008312	82.17	
Delevan Fire	TOTAL	9,000	0.0	20,500.00	.386094	7.91	
If 65 or over, and the	his is your prima	ry residence, you may be					
eligible for a Sr. Ci	eligible for a Sr. Citizen exemption. You must apply by 3/1.						
For more informati	on, call your ass	essor at 716/492-0961					

Property description(s): 30 04 06

renaity/interest	Amount	1 otai Due
0.00	360.46	360.46
3.60	360.46	364.06
7.21	360.46	367.67
	0.00 3.60	0.00 360.46 3.60 360.46

TOTAL TAXES DUE

\$360.46

Apply For Third Party Notification By: 12/15/2014

CHECK BOX [] AND RETURN ENTIRE BILL FOR RECEIPT

Bill No. 2014 TOWN & COUNTY TAXES 001109 044200 13.002-1-26.3 RECEIVER'S STUB Town of: Freedom Pay By: 01/31/2014 **Bank Code** 0.00 360.46 360.46 School: Yorkshire/pioneer 02/28/2014 3.60 360.46 364.06 Property Address: California Hill Rd TOTAL TAXES DUE 03/31/2014 7.21 360.46 367.67 \$360.46

Sisson Guy D Sisson Ellen M 2592 California Rd Delevan, NY 14042



* For Fiscal Year 01/01/2014 to 12/31/2014

* Warrant Date 12/11/2013

Bill No. Sequence No.

001110

Page No.

981 1 of 1

MAKE CHECKS PAYABLE TO:

Freedom Tax Collector 1188 Eagle Street POB 89 Sandusky, NY 14133

716-492-0961 ext 1

TO PAY IN PERSON

1188 Eagle St Mon 9:00AM-1PM

Wed 1-4PM (Jan only)

Thurs 1-4PM (Jan only) & 6-9PM

Fri 9:00AM-1PM Sat 9:00AM - Noon

Sisson Guv D Sisson Ellen

2582 California Hill Rd Deleva, NY 14042

SWIS S/B/L ADDRESS & LEGAL DESCRIPTION & CK DIGIT

13.002-1-26.4 044200

Address: Co Rd 73 (Off) Calif Hl

Town of: Freedom

School: Yorkshire/pioneer

NYS Tax & Finance School District Code:

438 - Parking lot Roll Sect. 1 Parcel Acreage: 1.85

9,400

9,400

100.00

Account No.

Bank Code

Estimated State Aid:

CNTY 19,991,024

TOWN 101,000

PROPERTY TAXPAYER'S BILL OF RIGHTS

The Total Assessed Value of this property is:

The Uniform Percentage of Value used to establish assessments in your municipality was:

The assessor estimates the Full Market Value of this property as of July 1, 2012 was:

If you feel your assessment is too high, you have the right to seek a reduction in the future. For further information, please talk to your assessor or go to www.cattco.org/real_property. Please note that the period for filing complaints

on the above assessment has passed.

For more information, call your assessor at 716/492-0961

Exemption	<u>Value</u>	Tax Purpose	Full Value Estimate	Exemption	Value	Tax Purpose	Full Value Estimate
------------------	--------------	-------------	---------------------	------------------	-------	-------------	---------------------

PROPERTY TAXE	<u>S</u>		% Change From	Taxable Assessed Value or Units	Rates per \$1000			
Taxing Purpose		Total Tax Levy	Prior Year		or per Unit	Tax Amount		
County Tax - 2014		974,852	6.0	9,400.00	8.311893	78.13		
Medicaid		572,071	-1.1	9,400.00	4.877657	45.85		
Town Tax - 2014		470,669	0.5	9,400.00	4.008312	37.68		
Delevan Fire	TOTAL	9,000	0.0	9,400.00	.386094	3.63		
If 65 or over, and this	If 65 or over, and this is your primary residence, you may be							
eligible for a Sr. Citiz	zen exemption.	You must apply by 3/1.						

Property description(s): 30 06 04

PENALTY SCHEDULE	renaity/interest Amount		1 otal Due	T	
Due By: 01/31/2014	0.00	165.29	165.29	T(
02/28/2014	1.65	165.29	166.94		
03/31/2014	3.31	165.29	168.60		

OTAL TAXES DUE

\$165.29

Apply For Third Party Notification By: 12/15/2014

CHECK BOX [] AND RETURN ENTIRE BILL FOR RECEIPT

Bill No. 001110 2014 TOWN & COUNTY TAXES 044200 13.002-1-26.4 RECEIVER'S STUB Town of: Freedom Pay By: 01/31/2014 **Bank Code** 0.00 165.29 165.29 School: Yorkshire/pioneer 02/28/2014 1.65 165.29 166.94 Property Address: Co Rd 73 (Off) Calif Hl TOTAL TAXES DUE 03/31/2014 165.29 168.60 3.31 \$165.29

Sisson Guy D Sisson Ellen 2582 California Hill Rd Deleva, NY 14042



* For Fiscal Year 01/01/2014 to 12/31/2014

* Warrant Date 12/11/2013

Bill No. Sequence No.

1.88

001111 982

Page No. 1 of 1

MAKE CHECKS PAYABLE TO:

Freedom Tax Collector 1188 Eagle Street POB 89 Sandusky, NY 14133

716-492-0961 ext 1

TO PAY IN PERSON

1188 Eagle St Mon 9:00AM-1PM

Wed 1-4PM (Jan only)

Thurs 1-4PM (Jan only) & 6-9PM

Fri 9:00AM-1PM Sat 9:00AM - Noon

Sisson Lawrence D

PO Box 1

Delevan, NY 14042

SWIS S/B/L ADDRESS & LEGAL DESCRIPTION & CK DIGIT

13.002-1-27.4 044200

Address: 1766 Cheney Rd

Town of: Freedom

School: Yorkshire/pioneer

NYS Tax & Finance School District Code:

59,600

100.00

270 - Mfg housing Roll Sect. 1

Parcel Acreage:

Account No.

Estimated State Aid:

Bank Code

CNTY 19,991,024

TOWN 101,000

PROPERTY TAXPAYER'S BILL OF RIGHTS

The Total Assessed Value of this property is:

The Uniform Percentage of Value used to establish assessments in your municipality was:

The assessor estimates the Full Market Value of this property as of July 1, 2012 was:

59,600 If you feel your assessment is too high, you have the right to seek a reduction in the future. For further information, please talk to your assessor or go to www.cattco.org/real_property. Please note that the period for filing complaints

on the above assessment has passed.

Value Tax Purpose Full Value Estimate Value Exemption Exemption Tax Purpose Full Value Estimate

PROPERTY TAX Taxing Purpose	ŒS	Total Tax Levy	% Change From <u>Prior Year</u>	Taxable Assessed Value or Units	Rates per \$1000 or per Unit	Tax Amount
County Tax - 2014		974,852	6.0	59,600.00	8.311893	495.39
Medicaid		572,071	-1.1	59,600.00	4.877657	290.71
Town Tax - 2014		470,669	0.5	59,600.00	4.008312	238.90
Arcade Fire	TOTAL	51,819	8.6	59,600.00	.610259	36.37
If 65 or over, and the	his is your prima	ry residence, you may be				

eligible for a Sr. Citizen exemption. You must apply by 3/1. For more information, call your assessor at 716/492-0961

Property description(s): 14 06 04

PENALTY SCHEDULE	Penalty/Interest	Amount	Total Due	TOTAL TAVECDIE
Due By: 01/31/2014	0.00	1,061.37	1,061.37	TOTAL TAXES DUE
02/28/2014	10.61	1,061.37	1,071.98	
03/31/2014	21.23	1,061.37	1,082.60	

\$1,061.37

Apply For Third Party Notification By: 12/15/2014

CHECK BOX [] AND RETURN ENTIRE BILL FOR RECEIPT

Bill No. 001111 2014 TOWN & COUNTY TAXES 044200 13.002-1-27.4 RECEIVER'S STUB Freedom Town of: Pay By: 01/31/2014 **Bank Code** 0.00 1.061.37 1.061.37 School: Yorkshire/pioneer 02/28/2014 10.61 1,061.37 1,071.98 Property Address: 1766 Cheney Rd TOTAL TAXES DUE 03/31/2014 21.23 1,061.37 1,082.60 \$1,061.37

Sisson Lawrence D PO Box 1 Delevan, NY 14042



* For Fiscal Year 01/01/2014 to 12/31/2014

Sisson Lawrence D

Delevan, NY 14042

PO Box 1

PROPERTY TAXPAYER'S BILL OF RIGHTS

* Warrant Date 12/11/2013

Bill No. Sequence No. Page No.

001112 983 1 of 1

SWIS S/B/L ADDRESS & LEGAL DESCRIPTION & CK DIGIT MAKE CHECKS PAYABLE TO: TO PAY IN PERSON

Freedom Tax Collector 1188 Eagle Street POB 89 Sandusky, NY 14133

716-492-0961 ext 1

1188 Eagle St Mon 9:00AM-1PM Wed 1-4PM (Jan only) Thurs 1-4PM (Jan only) & 6-9PM

Fri 9:00AM-1PM Sat 9:00AM - Noon

Freedom School: Yorkshire/pioneer

13.002-1-27.6

Cheney Rd

NYS Tax & Finance School District Code: 314 - Rural vac<10 Roll Sect. 1

Parcel Acreage: 1.88

Account No.

Bank Code

044200

Address:

Town of:

CNTY 19,991,024 **Estimated State Aid:**

100.00

TOWN 101,000 9,500

The Total Assessed Value of this property is: The Uniform Percentage of Value used to establish assessments in your municipality was: The assessor estimates the Full Market Value of this property as of July 1, 2012 was:

9,500 If you feel your assessment is too high, you have the right to seek a reduction in the future. For further information, please talk to your assessor or go to www.cattco.org/real_property. Please note that the period for filing complaints

on the above assessment has passed. Value Tax Purpose Full Value Estimate Value Exemption Exemption Tax Purpose Full Value Estimate

PROPERTY TAX Taxing Purpose	ES	Total Tax Levy	% Change From <u>Prior Year</u>	Taxable Assessed Value or Units	Rates per \$1000 or per Unit	Tax Amount	
County Tax - 2014		974,852	6.0	9,500.00	8.311893	78.96	
Medicaid		572,071	-1.1	9,500.00	4.877657	46.34	
Town Tax - 2014		470,669	0.5	9,500.00	4.008312	38.08	
Arcade Fire	TOTAL	51,819	8.6	9,500.00	.610259	5.80	
If 65 or over, and th	If 65 or over, and this is your primary residence, you may be						
eligible for a Sr. Citizen exemption. You must apply by 3/1.							
For more information	on, call your ass	essor at 716/492-0961					

Property description(s): 14 06 04

PENALTY SCHEDULE	renaity/interest	Amount	1 otal Due	T
Due By: 01/31/2014	0.00	169.18	169.18	T
02/28/2014	1.69	169.18	170.87	
03/31/2014	3.38	169.18	172.56	

OTAL TAXES DUE

\$169.18

Apply For Third Party Notification By: 12/15/2014

CHECK BOX [] AND RETURN ENTIRE BILL FOR RECEIPT

Bill No. 2014 TOWN & COUNTY TAXES 001112 044200 13.002-1-27.6 RECEIVER'S STUB Town of: Freedom Pay By: 01/31/2014 **Bank Code** 0.00 169.18 169.18 School: Yorkshire/pioneer 02/28/2014 1.69 169.18 170.87 Property Address: TOTAL TAXES DUE Cheney Rd 03/31/2014 169.18 172.56 3.38 \$169.18

Sisson Lawrence D PO Box 1 Delevan, NY 14042



* For Fiscal Year 01/01/2014 to 12/31/2014

* Warrant Date 12/11/2013

Bill No. Sequence No.

001114 984

Roll Sect. 1

Page No. 1 of 1

MAKE CHECKS PAYABLE TO:

Freedom Tax Collector 1188 Eagle Street POB 89 Sandusky, NY 14133

716-492-0961 ext 1

TO PAY IN PERSON

1188 Eagle St Mon 9:00AM-1PM Wed 1-4PM (Jan only)

Thurs 1-4PM (Jan only) & 6-9PM

Fri 9:00AM-1PM Sat 9:00AM - Noon

Skretny Elaine S 10261 Blue St Delevan, NY 14042

SWIS S/B/L ADDRESS & LEGAL DESCRIPTION & CK DIGIT

23.001-1-1.1 044200 Address: 10261 Blue St Town of: Freedom

270 - Mfg housing

School: Yorkshire/pioneer

NYS Tax & Finance School District Code:

Parcel Acreage: 34.05

Account No. 0063

Bank Code

CNTY 19,991,024 **Estimated State Aid:**

56,500

100.00

56,500

TOWN 101,000

PROPERTY TAXPAYER'S BILL OF RIGHTS

The Total Assessed Value of this property is:

The Uniform Percentage of Value used to establish assessments in your municipality was: The assessor estimates the Full Market Value of this property as of July 1, 2012 was:

If you feel your assessment is too high, you have the right to seek a reduction in the future. For further information, please talk to your assessor or go to www.cattco.org/real_property. Please note that the period for filing complaints

on the above assessment has passed.

Exemption	<u>Value</u> <u>Tax Purpose</u>	Full Value Estimate	Exemption	Value	Tax Purpose	Full Value Estimate
Ag Distout	8,532 CO/TOWN/SCH	8,532				

PROPERTY TAXE	<u>S</u>		% Change From	Taxable Assessed Value or Units	Rates per \$1000		
Taxing Purpose		Total Tax Levy	Prior Year		or per Unit	Tax Amount	
County Tax - 2014		974,852	6.0	47,968.00	8.311893	398.70	
Medicaid		572,071	-1.1	47,968.00	4.877657	233.97	
Town Tax - 2014		470,669	0.5	47,968.00	4.008312	192.27	
Famersville Fire	TOTAL	20,463	15.3	56,500.00	1.016363	57.42	
If 65 or over, and this is your primary residence, you may be							
eligible for a Sr. Citiz	eligible for a Sr. Citizen exemption. You must apply by 3/1.						

MAY BE SUBJECT TO PAYMENT UNDER AG DIST LAW UNTIL 2020

For more information, call your assessor at 716/492-0961

Property description(s): 01/02 06 04

PENALTY SCHEDULE	Penalty/Interest	Amount	Total Due	TOTAL
Due By: 01/31/2014	0.00	882.36	882.36	TOTAL 7
02/28/2014	8.82	882.36	891.18	
03/31/2014	17.65	882.36	900.01	

TAXES DUE \$882.36

Apply For Third Party Notification By: 12/15/2014

CHECK BOX [] AND RETURN ENTIRE BILL FOR RECEIPT

Bill No. 001114 2014 TOWN & COUNTY TAXES 044200 23.001-1-1.1 RECEIVER'S STUB Town of: Freedom Pay By: 01/31/2014 Bank Code 0.00 882.36 882.36 School: Yorkshire/pioneer 02/28/2014 8.82 882.36 891.18 Property Address: 10261 Blue St TOTAL TAXES DUE 03/31/2014 882.36 900.01 17.65 \$882.36

Skretny Elaine S 10261 Blue St Delevan, NY 14042



* For Fiscal Year 01/01/2014 to 12/31/2014

* Warrant Date 12/11/2013

Bill No. Sequence No.

001115 985

Page No.

1 of 1

MAKE CHECKS PAYABLE TO:

Freedom Tax Collector 1188 Eagle Street POB 89 Sandusky, NY 14133

716-492-0961 ext 1

TO PAY IN PERSON

1188 Eagle St Mon 9:00AM-1PM Wed 1-4PM (Jan only)

Thurs 1-4PM (Jan only) & 6-9PM

Fri 9:00AM-1PM Sat 9:00AM - Noon

Slocum David W PO Box 157

Farmersville Station, NY 14060

SWIS S/B/L ADDRESS & LEGAL DESCRIPTION & CK DIGIT

23.002-2-13.1 044200 Address: Gilmor Rd Town of: Freedom

Yorkshire/pioneer School:

NYS Tax & Finance School District Code:

160,000

100.00

160,000

105 - Vac farmland Roll Sect. 1

Parcel Acreage: 145.90 Account No. 0586

Bank Code

Estimated State Aid:

CNTY 19,991,024

TOWN 101,000

PROPERTY TAXPAYER'S BILL OF RIGHTS

The Total Assessed Value of this property is:

The Uniform Percentage of Value used to establish assessments in your municipality was: The assessor estimates the Full Market Value of this property as of July 1, 2012 was:

If you feel your assessment is too high, you have the right to seek a reduction in the future. For further information, please talk to your assessor or go to www.cattco.org/real_property. Please note that the period for filing complaints

on the above assessment has passed.

	<u>+</u>					
Exemption	<u>Value</u> <u>Tax Purpose</u>	Full Value Estimate	Exemption	Value	Tax Purpose	Full Value Estimate
Ag Dist	32,978 CO/TOWN/SCH	32,978				

PROPERTY TAXE	<u>S</u>		% Change From	Taxable Assessed Value or Units	Rates per \$1000		
Taxing Purpose		Total Tax Levy	Prior Year	Tunus Tabbesseu Vunue of Chins	or per Unit	Tax Amount	
County Tax - 2014		974,852	6.0	127,022.00	8.311893	1,055.79	
Medicaid		572,071	-1.1	127,022.00	4.877657	619.57	
Town Tax - 2014		470,669	0.5	127,022.00	4.008312	509.14	
Famersville Fire	TOTAL	20,463	15.3	160,000.00	1.016363	162.62	
If 65 or over, and this is your primary residence, you may be							
eligible for a Sr. Citiz	eligible for a Sr. Citizen exemption. You must apply by 3/1.						

MAY BE SUBJECT TO PAYMENT UNDER AG DIST LAW UNTIL 2017

For more information, call your assessor at 716/492-0961

Property description(s): 17 06 03

renaity/interest Amount		<u> 1 otai Due</u>	
0.00	2,347.12	2,347.12	
23.47	2,347.12	2,370.59	
46.94	2,347.12	2,394.06	
	23.47	0.00 2,347.12 23.47 2,347.12	0.00 2,347.12 2,347.12 23.47 2,347.12 2,370.59

TOTAL TAXES DUE

\$2,347.12

\$2,347.12

Apply For Third Party Notification By: 12/15/2014

CHECK BOX [] AND RETURN ENTIRE BILL FOR RECEIPT

Bill No. 001115 2014 TOWN & COUNTY TAXES 044200 23.002-2-13.1 RECEIVER'S STUB Town of: Freedom 2,347.12 Bank Code Pay By: 01/31/2014 0.00 2,347.12 School: Yorkshire/pioneer 02/28/2014 23.47 2,347.12 2,370.59 Property Address: TOTAL TAXES DUE Gilmor Rd 03/31/2014 46.94 2,347.12 2,394.06

Slocum David W PO Box 157

Farmersville Station.NY 14060



* For Fiscal Year 01/01/2014 to 12/31/2014

* Warrant Date 12/11/2013

Bill No. Sequence No.

001117

Page No.

986 1 of 1

MAKE CHECKS PAYABLE TO:

Freedom Tax Collector 1188 Eagle Street POB 89 Sandusky, NY 14133

716-492-0961 ext 1

TO PAY IN PERSON

1188 Eagle St Mon 9:00AM-1PM Wed 1-4PM (Jan only)

Thurs 1-4PM (Jan only) & 6-9PM

Fri 9:00AM-1PM Sat 9:00AM - Noon

Smith Corev S. Smith Brittany E. 706 Freedom Rd Freedom, NY 14065 SWIS S/B/L ADDRESS & LEGAL DESCRIPTION & CK DIGIT

14.002-1-12 044200

Address: 706 Freedom Rd

Town of: Freedom

Yorkshire/pioneer School:

NYS Tax & Finance School District Code:

78,400

100.00

210 - 1 Family Res Roll Sect. 1

Parcel Dimensions: 268.00 X 133.00

Account No.

Bank Code

Estimated State Aid:

CNTY 19,991,024

TOWN 101,000

PROPERTY TAXPAYER'S BILL OF RIGHTS

The Total Assessed Value of this property is:

The Uniform Percentage of Value used to establish assessments in your municipality was:

The assessor estimates the Full Market Value of this property as of July 1, 2012 was:

78,400 If you feel your assessment is too high, you have the right to seek a reduction in the future. For further information, please talk to your assessor or go to www.cattco.org/real_property. Please note that the period for filing complaints

on the above assessment has passed.

For more information, call your assessor at 716/492-0961

Value Tax Purpose Full Value Estimate Value Exemption Exemption Tax Purpose Full Value Estimate

PROPERTY TAX	<u>ES</u>		% Change From	Taxable Assessed Value or Units	Rates per \$1000		
Taxing Purpose		Total Tax Levy	Prior Year		or per Unit	Tax Amount	
County Tax - 2014		974,852	6.0	78,400.00	8.311893	651.65	
Medicaid		572,071	-1.1	78,400.00	4.877657	382.41	
Town Tax - 2014		470,669	0.5	78,400.00	4.008312	314.25	
Arcade Fire	TOTAL	51,819	8.6	78,400.00	.610259	47.84	
If 65 or over, and the	nis is your prima	ry residence, you may be					
eligible for a Sr. Ci	eligible for a Sr. Citizen exemption. You must apply by 3/1.						

Property description(s): 21 06 05

Penalty/Interest	Amount	<u> 1 otal Due</u>
0.00	1,396.15	1,396.15
13.96	1,396.15	1,410.11
27.92	1,396.15	1,424.07
	0.00 13.96	0.00 1,396.15 13.96 1,396.15

TOTAL TAXES DUE

\$1,396.15

Apply For Third Party Notification By: 12/15/2014

CHECK BOX [] AND RETURN ENTIRE BILL FOR RECEIPT

Bill No. 2014 TOWN & COUNTY TAXES 001117 044200 RECEIVER'S STUB 14.002-1-12 Town of: Freedom Pay By: 01/31/2014 Bank Code 0.00 1.396.15 1,396.15 School: Yorkshire/pioneer 02/28/2014 13.96 1,396.15 1,410.11 Property Address: 706 Freedom Rd TOTAL TAXES DUE 03/31/2014 27.92 1,396.15 1,424.07 \$1,396.15

Smith Corey S. Smith Brittany E. 706 Freedom Rd Freedom, NY 14065



* For Fiscal Year 01/01/2014 to 12/31/2014

* Warrant Date 12/11/2013

Bill No. Sequence No.

001118 987

Page No.

1 of 1

MAKE CHECKS PAYABLE TO:

Freedom Tax Collector 1188 Eagle Street POB 89 Sandusky, NY 14133

716-492-0961 ext 1

TO PAY IN PERSON

1188 Eagle St Mon 9:00AM-1PM

Wed 1-4PM (Jan only)

Thurs 1-4PM (Jan only) & 6-9PM

Fri 9:00AM-1PM Sat 9:00AM - Noon

Smith Francis J Smith Robin L PO Box 411 Delevan, NY 14042

SWIS S/B/L ADDRESS & LEGAL DESCRIPTION & CK DIGIT

13.002-1-2.2 044200

Address: 11415 Bixby Hill Rd

Town of: Freedom

School: Yorkshire/pioneer

NYS Tax & Finance School District Code:

210 - 1 Family Res Roll Sect. 1 7.70

Parcel Acreage: Account No.

Bank Code

CNTY 19,991,024 **Estimated State Aid:**

106,500

100.00

106,500

TOWN 101,000

PROPERTY TAXPAYER'S BILL OF RIGHTS

The Total Assessed Value of this property is:

The Uniform Percentage of Value used to establish assessments in your municipality was: The assessor estimates the Full Market Value of this property as of July 1, 2012 was:

If you feel your assessment is too high, you have the right to seek a reduction in the future. For further information, please talk to your assessor or go to www.cattco.org/real_property. Please note that the period for filing complaints on the above assessment has passed.

Value Tax Purpose Full Value Estimate Value Exemption Exemption Tax Purpose Full Value Estimate

PROPERTY TAX Taxing Purpose	<u>ES</u>	Total Tax Levy	% Change From <u>Prior Year</u>	Taxable Assessed Value or Units	Rates per \$1000 or per Unit	Tax Amount
County Tax - 2014		974,852	6.0	106,500.00	8.311893	885.22
Medicaid		572,071	-1.1	106,500.00	4.877657	519.47
Town Tax - 2014		470,669	0.5	106,500.00	4.008312	426.89
Delevan Fire	TOTAL	9,000	0.0	106,500.00	.386094	41.12
If 65 or over, and this is your primary residence, you may be						
eligible for a Sr. Cit	izen exemption.	You must apply by 3/1.				

Property description(s): 30 06 04 Ff 261.50

For more information, call your assessor at 716/492-0961

Penaity/Interest	Amount	<u> 1 otai Due</u>
0.00	1,872.70	1,872.70
18.73	1,872.70	1,891.43
37.45	1,872.70	1,910.15
	0.00 18.73	0.00 1,872.70 18.73 1,872.70

TOTAL TAXES DUE

\$1,872.70

Apply For Third Party Notification By: 12/15/2014

CHECK BOX [] AND RETURN ENTIRE BILL FOR RECEIPT

Bill No. 001118 2014 TOWN & COUNTY TAXES 044200 13.002-1-2.2 RECEIVER'S STUB Freedom Town of: Pay By: 01/31/2014 **Bank Code** 0.00 1.872.70 1.872.70 School: Yorkshire/pioneer 02/28/2014 18.73 1,872.70 1,891.43 Property Address: 11415 Bixby Hill Rd TOTAL TAXES DUE 03/31/2014 37.45 1,872.70 1,910.15 \$1,872.70

Smith Francis J Smith Robin L PO Box 411 Delevan, NY 14042



* For Fiscal Year 01/01/2014 to 12/31/2014

* Warrant Date 12/11/2013

Bill No. Sequence No.

001119 988

Page No.

988 1 of 1

MAKE CHECKS PAYABLE TO:

Freedom Tax Collector 1188 Eagle Street POB 89 Sandusky, NY 14133

716-492-0961 ext 1

TO PAY IN PERSON

1188 Eagle St Mon 9:00AM-1PM Wed 1-4PM (Jan only)

Thurs 1-4PM (Jan only) & 6-9PM

Fri 9:00AM-1PM Sat 9:00AM - Noon

Smith Gary A 383 Bray Rd Arcade, NY 14009

SWIS S/B/L ADDRESS & LEGAL DESCRIPTION & CK DIGIT

044200 6.004-1-4.2 Address: 383 Bray Rd Freedom

School: Yorkshire/pioneer

NYS Tax & Finance School District Code:

84,700

100.00

210 - 1 Family Res **Roll Sect.** 1 **Parcel Dimensions:** 145.00 X 225.00

Account No. 0927

Bank Code

Estimated State Aid:

CNTY 19,991,024

TOWN 101,000

PROPERTY TAXPAYER'S BILL OF RIGHTS

The Total Assessed Value of this property is:

For more information, call your assessor at 716/492-0961

The Uniform Percentage of Value used to establish assessments in your municipality was:

The assessor estimates the **Full Market Value** of this property **as of July 1, 2012 was:** 84,700

If you feel your assessment is too high, you have the right to seek a reduction in the future. For further information, please talk to your assessor or go to www.cattco.org/real_property. Please note that the period for filing complaints on the above assessment has passed.

Exemption Value Tax Purpose Full Value Estimate **Exemption** Value Tax Purpose Full Value Estimate

PROPERTY TAX Taxing Purpose	<u>ES</u>	Total Tax Levy	% Change From <u>Prior Year</u>	Taxable Assessed Value or Units	Rates per \$1000 or per Unit	Tax Amount
County Tax - 2014		974,852	6.0	84,700.00	8.311893	704.02
Medicaid		572,071	-1.1	84,700.00	4.877657	413.14
Town Tax - 2014		470,669	0.5	84,700.00	4.008312	339.50
Arcade Fire	TOTAL	51,819	8.6	84,700.00	.610259	51.69
If 65 or over, and this is your primary residence, you may be						
eligible for a Sr. Ci	tizen exemption.	You must apply by 3/1.				

Property description(s): 16 06 03

Penaity/Interest	Amount	<u> 1 otai Due</u>
0.00	1,508.35	1,508.35
15.08	1,508.35	1,523.43
30.17	1,508.35	1,538.52
	0.00 15.08	0.00 1,508.35 15.08 1,508.35

TOTAL TAXES DUE

\$1,508.35

Apply For Third Party Notification By: 12/15/2014

Taxes paid by _____CA CH

CHECK BOX [] AND RETURN ENTIRE BILL FOR RECEIPT

Bill No. 001119 2014 TOWN & COUNTY TAXES 044200 RECEIVER'S STUB 6.004-1-4.2 Freedom Town of: Pay By: 01/31/2014 **Bank Code** 0.00 1.508.35 1,508.35 School: Yorkshire/pioneer 02/28/2014 15.08 1,508.35 1,523.43 Property Address: 383 Bray Rd TOTAL TAXES DUE 03/31/2014 30.17 1,508.35 1,538.52 \$1,508.35

Smith Gary A 383 Bray Rd Arcade, NY 14009



* For Fiscal Year 01/01/2014 to 12/31/2014

* Warrant Date 12/11/2013

Bill No. Sequence No.

001120

Page No.

989 1 of 1

MAKE CHECKS PAYABLE TO:

Freedom Tax Collector 1188 Eagle Street POB 89 Sandusky, NY 14133

716-492-0961 ext 1

TO PAY IN PERSON

1188 Eagle St Mon 9:00AM-1PM

Wed 1-4PM (Jan only)

Thurs 1-4PM (Jan only) & 6-9PM

Fri 9:00AM-1PM Sat 9:00AM - Noon

Smith Gary L

1953 Cheesman Hill Rd Delevan, NY 14042

SWIS S/B/L ADDRESS & LEGAL DESCRIPTION & CK DIGIT

22.002-2-8.5 044200

Address: 1953 Cheeseman Hill Rd

Town of: Freedom

School: Yorkshire/pioneer

NYS Tax & Finance School District Code:

159,900

100.00

159,900

210 - 1 Family Res Roll Sect. 1

Parcel Acreage: Account No.

Estimated State Aid:

Bank Code

2.80

CNTY 19,991,024 TOWN 101,000

PROPERTY TAXPAYER'S BILL OF RIGHTS

The Total Assessed Value of this property is:

The Uniform Percentage of Value used to establish assessments in your municipality was:

The assessor estimates the Full Market Value of this property as of July 1, 2012 was:

If you feel your assessment is too high, you have the right to seek a reduction in the future. For further information, please talk to your assessor or go to www.cattco.org/real_property. Please note that the period for filing complaints on the above assessment has passed.

For more information, call your assessor at 716/492-0961

Value Tax Purpose Full Value Estimate Value Exemption Exemption Tax Purpose Full Value Estimate

PROPERTY TAXE	<u>S</u>		% Change From	Taxable Assessed Value or Units	Rates per \$1000		
Taxing Purpose		Total Tax Levy	Prior Year		or per Unit	Tax Amount	
County Tax - 2014		974,852	6.0	159,900.00	8.311893	1,329.07	
Medicaid		572,071	-1.1	159,900.00	4.877657	779.94	
Town Tax - 2014		470,669	0.5	159,900.00	4.008312	640.93	
Delevan Fire	TOTAL	9,000	0.0	159,900.00	.386094	61.74	
If 65 or over, and this is your primary residence, you may be							
eligible for a Sr. Citizen exemption. You must apply by 3/1.							

Property description(s): 10 06 04

<u>Total Due</u>
8 2,811.68
8 2,839.80
8 2,867.91

TOTAL TAXES DUE

\$2,811.68

Apply For Third Party Notification By: 12/15/2014

Freedom

Yorkshire/pioneer

1953 Cheeseman Hill Rd

CHECK BOX [] AND RETURN ENTIRE BILL FOR RECEIPT

2014 TOWN & COUNTY TAXES RECEIVER'S STUB

02/28/2014

03/31/2014

Pay By: 01/31/2014

0.00 2.811.68 28.12 2,811.68

56.23

2.811.68 2,839.80

2,867.91

Bill No. 001120 044200 22.002-2-8.5

Bank Code

TOTAL TAXES DUE

\$2,811.68

Smith Gary L 1953 Cheesman Hill Rd Delevan, NY 14042

Property Address:

Town of:

School:



2,811.68

* For Fiscal Year 01/01/2014 to 12/31/2014

* Warrant Date 12/11/2013

Bill No. Sequence No.

1.30

001121

Page No.

990 1 of 1

MAKE CHECKS PAYABLE TO:

Freedom Tax Collector 1188 Eagle Street POB 89 Sandusky, NY 14133

716-492-0961 ext 1

TO PAY IN PERSON

1188 Eagle St Mon 9:00AM-1PM

Wed 1-4PM (Jan only)

Thurs 1-4PM (Jan only) & 6-9PM

Fri 9:00AM-1PM Sat 9:00AM - Noon

Smith Jane E

8951 Boston State Rd Boston, NY 14025

SWIS S/B/L ADDRESS & LEGAL DESCRIPTION & CK DIGIT

6.003-2-31.1 044200

Address: Rte 98 Town of: Freedom

School: Yorkshire/pioneer

NYS Tax & Finance School District Code:

314 - Rural vac<10 Roll Sect. 1

Parcel Acreage:

Account No.

Bank Code

CNTY 19,991,024 **Estimated State Aid:**

8,500

100.00

TOWN 101,000

PROPERTY TAXPAYER'S BILL OF RIGHTS

The Total Assessed Value of this property is:

The Uniform Percentage of Value used to establish assessments in your municipality was:

The assessor estimates the Full Market Value of this property as of July 1, 2012 was:

8,500 If you feel your assessment is too high, you have the right to seek a reduction in the future. For further information, please talk to your assessor or go to www.cattco.org/real_property. Please note that the period for filing complaints

on the above assessment has passed.

For more information, call your assessor at 716/492-0961

Value Tax Purpose Full Value Estimate Value Exemption Exemption Tax Purpose Full Value Estimate

PROPERTY TAX Taxing Purpose	<u>ES</u>	Total Tax Levy	% Change From <u>Prior Year</u>	Taxable Assessed Value or Units	Rates per \$1000 or per Unit	Tax Amount
County Tax - 2014		974,852	6.0	8,500.00	8.311893	70.65
Medicaid		572,071	-1.1	8,500.00	4.877657	41.46
Town Tax - 2014		470,669	0.5	8,500.00	4.008312	34.07
Arcade Fire	TOTAL	51,819	8.6	8,500.00	.610259	5.19
If 65 or over, and th	nis is your prima	ry residence, you may be				
eligible for a Sr. Cit	tizen exemption.	You must apply by 3/1.				

Property description(s): 07 06 04

PENALTY SCHEDULE	Penaity/Interest	<u>Amount</u>	Total Due	•
Due By: 01/31/2014	0.00	151.37	151.37	
02/28/2014	1.51	151.37	152.88	
03/31/2014	3.03	151.37	154.40	

TOTAL TAXES DUE

\$151.37

Apply For Third Party Notification By: 12/15/2014

CHECK BOX [] AND RETURN ENTIRE BILL FOR RECEIPT

Bill No. 001121 2014 TOWN & COUNTY TAXES 044200 6.003-2-31.1 RECEIVER'S STUB Town of: Freedom Pay By: 01/31/2014 **Bank Code** 0.00 151.37 151.37 School: Yorkshire/pioneer 02/28/2014 1.51 151.37 152.88 Property Address: TOTAL TAXES DUE Rte 98 151.37 03/31/2014 3.03 154.40 \$151.37

Smith Jane E 8951 Boston State Rd Boston, NY 14025



* For Fiscal Year 01/01/2014 to 12/31/2014

* Warrant Date 12/11/2013

Bill No. Sequence No.

11297 Brown School House Rd

001122 991

Page No.

1 of 1

MAKE CHECKS PAYABLE TO:

Freedom Tax Collector 1188 Eagle Street POB 89 Sandusky, NY 14133

716-492-0961 ext 1

TO PAY IN PERSON

1188 Eagle St Mon 9:00AM-1PM Wed 1-4PM (Jan only)

Thurs 1-4PM (Jan only) & 6-9PM

Fri 9:00AM-1PM Sat 9:00AM - Noon

Smith Jerome Smith Helen

11297 Brown School House Freedom, NY 14065

Yorkshire/pioneer **NYS Tax & Finance School District Code:**

210 - 1 Family Res Roll Sect. 1

SWIS S/B/L ADDRESS & LEGAL DESCRIPTION & CK DIGIT

Parcel Acreage: 9.01

Account No.

13.002-1-4

Freedom

Bank Code

CNTY 19,991,024 **Estimated State Aid:** 87,400

100.00

87,400

TOWN 101,000

044200

Address:

Town of:

School:

PROPERTY TAXPAYER'S BILL OF RIGHTS

The Total Assessed Value of this property is:

The Uniform Percentage of Value used to establish assessments in your municipality was: The assessor estimates the Full Market Value of this property as of July 1, 2012 was:

If you feel your assessment is too high, you have the right to seek a reduction in the future. For further information, please talk to your assessor or go to www.cattco.org/real_property. Please note that the period for filing complaints

on the above assessment has passed. Value Tax Purpose Exemption

Exemption	<u>Value</u>	Tax Purpose	Full Value Estimate	<u>Exemption</u>	Value	Tax Purpose	Full Value Estimate

PROPERTY TAXES Taxing Purpose	Total Tax Levy	% Change From <u>Prior Year</u>	Taxable Assessed Value or Units	Rates per \$1000 or per Unit	Tax Amount		
County Tax - 2014	974,852	6.0	87,400.00	8.311893	726.46		
Medicaid	572,071	-1.1	87,400.00	4.877657	426.31		
Town Tax - 2014	470,669	0.5	87,400.00	4.008312	350.33		
School Relevy					1,325.68		
Arcade Fire TOT	AL 51,819	8.6	87,400.00	.610259	53.34		
If 65 or over, and this is your primary residence, you may be							
eligible for a Sr. Citizen exemption. You must apply by 3/1.							
For more information, call your assessor at 716/492-0961							

Property description(s): 14 06 04

PENALTY SCHEDULE	renaity/interest	Amount	Total Due
Due By: 01/31/2014	0.00	2,882.12	2,882.12
02/28/2014	28.82	2,882.12	2,910.94
03/31/2014	57.64	2,882.12	2,939.76

TOTAL TAXES DUE

\$2,882.12

Apply For Third Party Notification By: 12/15/2014

CHECK BOX [] AND RETURN ENTIRE BILL FOR RECEIPT

Bill No. 001122 2014 TOWN & COUNTY TAXES 044200 RECEIVER'S STUB 13.002-1-4 Freedom Town of: Pay By: 01/31/2014 **Bank Code** 0.00 2.882.12 2.882.12 School: Yorkshire/pioneer 02/28/2014 28.82 2,882.12 2,910.94 Property Address: 11297 Brown School House Rd TOTAL TAXES DUE 03/31/2014 57.64 2,882.12 2,939.76 \$2,882.12

Smith Jerome Smith Helen 11297 Brown School House Freedom, NY 14065



* For Fiscal Year 01/01/2014 to 12/31/2014

* Warrant Date 12/11/2013

Bill No. Sequence No.

24.80

001123 992

Page No.

1 of 1

MAKE CHECKS PAYABLE TO:

Freedom Tax Collector 1188 Eagle Street POB 89 Sandusky, NY 14133

716-492-0961 ext 1

TO PAY IN PERSON

1188 Eagle St Mon 9:00AM-1PM

Wed 1-4PM (Jan only)

Thurs 1-4PM (Jan only) & 6-9PM

Fri 9:00AM-1PM Sat 9:00AM - Noon

Smith Joshua Smith Melanie 966 Hughes Rd Arcade, NY 14009

SWIS S/B/L ADDRESS & LEGAL DESCRIPTION & CK DIGIT

044200 6.003-5-7.2 Address: 966 Hughes Rd Town of: Freedom

School: Yorkshire/pioneer

NYS Tax & Finance School District Code:

188,200

100.00

188,200

240 - Rural res Roll Sect. 1

Parcel Acreage: Account No. 1526

Bank Code

Estimated State Aid:

CNTY 19,991,024

TOWN 101,000

PROPERTY TAXPAYER'S BILL OF RIGHTS

The Total Assessed Value of this property is:

The Uniform Percentage of Value used to establish assessments in your municipality was:

The assessor estimates the Full Market Value of this property as of July 1, 2012 was:

If you feel your assessment is too high, you have the right to seek a reduction in the future. For further information,

please talk to your assessor or go to www.cattco.org/real_property. Please note that the period for filing complaints

on the above assessment has passed.

For more information, call your assessor at 716/492-0961

Value Tax Purpose Full Value Estimate Value Exemption Exemption Tax Purpose Full Value Estimate

PROPERTY TAX Taxing Purpose	<u>ES</u>	Total Tax Levy	% Change From <u>Prior Year</u>	Taxable Assessed Value or Units	Rates per \$1000 or per Unit	Tax Amount
County Tax - 2014		974,852	6.0	188,200.00	8.311893	1,564.30
Medicaid		572,071	-1.1	188,200.00	4.877657	917.98
Town Tax - 2014		470,669	0.5	188,200.00	4.008312	754.36
Arcade Fire	TOTAL	51,819	8.6	188,200.00	.610259	114.85
If 65 or over, and this is your primary residence, you may be						
eligible for a Sr. Citizen exemption. You must apply by 3/1.						

Property description(s): 31 06 03

PENALTY SCHEDULE	Penalty/Interest	Amount	Total Due
Due By: 01/31/2014	0.00	3,351.49	3,351.49
02/28/2014	33.51	3,351.49	3,385.00
03/31/2014	67.03	3,351.49	3,418.52

TOTAL TAXES DUE

\$3,351.49

Apply For Third Party Notification By: 12/15/2014

Freedom

Yorkshire/pioneer

966 Hughes Rd

CHECK BOX [] AND RETURN ENTIRE BILL FOR RECEIPT

2014 TOWN & COUNTY TAXES RECEIVER'S STUB

Pay By: 01/31/2014

02/28/2014

03/31/2014

0.00 3.351.49 33.51 3,351.49 67.03 3,351.49 3.351.49 3,385.00

3,418.52

Bill No. 001123 044200 6.003-5-7.2

Bank Code

TOTAL TAXES DUE

\$3,351.49

Smith Joshua Smith Melanie 966 Hughes Rd Arcade, NY 14009

Town of:

School:

Property Address:



* For Fiscal Year 01/01/2014 to 12/31/2014

* Warrant Date 12/11/2013

Bill No. Sequence No.

001124 993 1 of 1

Roll Sect. 1

Page No.

MAKE CHECKS PAYABLE TO:

Freedom Tax Collector 1188 Eagle Street POB 89 Sandusky, NY 14133

716-492-0961 ext 1

TO PAY IN PERSON

1188 Eagle St Mon 9:00AM-1PM Wed 1-4PM (Jan only)

Thurs 1-4PM (Jan only) & 6-9PM

Fri 9:00AM-1PM Sat 9:00AM - Noon

Smith Kenneth Smith Rhoda 11667 Sparks Rd Freedom, NY 14065

SWIS S/B/L ADDRESS & LEGAL DESCRIPTION & CK DIGIT

6.003-2-29.2 044200 Address: Sparks Rd Town of: Freedom

School: Yorkshire/pioneer

NYS Tax & Finance School District Code:

9,000

9,000

100.00

314 - Rural vac<10 Parcel Acreage: 1.60

Account No.

Estimated State Aid:

Bank Code

CNTY 19,991,024

TOWN 101,000

PROPERTY TAXPAYER'S BILL OF RIGHTS

The Total Assessed Value of this property is:

For more information, call your assessor at 716/492-0961

The Uniform Percentage of Value used to establish assessments in your municipality was:

The assessor estimates the Full Market Value of this property as of July 1, 2012 was:

If you feel your assessment is too high, you have the right to seek a reduction in the future. For further information, please talk to your assessor or go to www.cattco.org/real_property. Please note that the period for filing complaints on the above assessment has passed.

Value Tax Purpose Full Value Estimate Value Exemption Exemption Tax Purpose Full Value Estimate

PROPERTY TAXE	<u>S</u>		% Change From	Taxable Assessed Value or Units	Rates per \$1000	
Taxing Purpose		Total Tax Levy	Prior Year		or per Unit	Tax Amount
County Tax - 2014		974,852	6.0	9,000.00	8.311893	74.81
Medicaid		572,071	-1.1	9,000.00	4.877657	43.90
Town Tax - 2014		470,669	0.5	9,000.00	4.008312	36.07
Arcade Fire	TOTAL	51,819	8.6	9,000.00	.610259	5.49
If 65 or over, and thi	s is your prima	ry residence, you may be				
eligible for a Sr. Citi	zen exemption.	You must apply by 3/1.				

Property description(s): 07 06 04

Penalty/Interest	<u>Amount</u>	<u> 1 otai Due</u>
0.00	160.27	160.27
1.60	160.27	161.87
3.21	160.27	163.48
	0.00 1.60	0.00 160.27 1.60 160.27

TOTAL TAXES DUE

3.21

\$160.27

001124

\$160.27

Apply For Third Party Notification By: 12/15/2014

163.48

CHECK BOX [] AND RETURN ENTIRE BILL FOR RECEIPT

Bill No. 2014 TOWN & COUNTY TAXES 044200 6.003-2-29.2 RECEIVER'S STUB Freedom Town of: Pay By: 01/31/2014 **Bank Code** 0.00 160.27 160.27 School: Yorkshire/pioneer 02/28/2014 1.60 160.27 161.87 Property Address: TOTAL TAXES DUE Sparks Rd

03/31/2014

Smith Kenneth Smith Rhoda 11667 Sparks Rd Freedom, NY 14065



160.27

* For Fiscal Year 01/01/2014 to 12/31/2014

* Warrant Date 12/11/2013

Bill No. Sequence No.

1.40

001125

Page No.

994 1 of 1

MAKE CHECKS PAYABLE TO:

Freedom Tax Collector 1188 Eagle Street POB 89 Sandusky, NY 14133

716-492-0961 ext 1

TO PAY IN PERSON

1188 Eagle St Mon 9:00AM-1PM Wed 1-4PM (Jan only)

Thurs 1-4PM (Jan only) & 6-9PM

Fri 9:00AM-1PM Sat 9:00AM - Noon

Smith Kenneth Smith Rhonda 11667 Sparks Rd Freedom, NY 14065

SWIS S/B/L ADDRESS & LEGAL DESCRIPTION & CK DIGIT

6.003-2-30.2 044200

Address: 11667 Sparks Rd

Town of: Freedom

School: Yorkshire/pioneer

NYS Tax & Finance School District Code:

210 - 1 Family Res Roll Sect. 1

Parcel Acreage:

Account No.

Bank Code

CNTY 19,991,024 **Estimated State Aid:**

77,500

100.00

77,500

TOWN 101,000

PROPERTY TAXPAYER'S BILL OF RIGHTS

The Total Assessed Value of this property is:

The Uniform Percentage of Value used to establish assessments in your municipality was:

The assessor estimates the Full Market Value of this property as of July 1, 2012 was:

If you feel your assessment is too high, you have the right to seek a reduction in the future. For further information, please talk to your assessor or go to www.cattco.org/real_property. Please note that the period for filing complaints on the above assessment has passed.

For more information, call your assessor at 716/492-0961

Value Tax Purpose Full Value Estimate Value Exemption Exemption Tax Purpose Full Value Estimate

PROPERTY TAXES Taxing Purpose		Total Tax Levy	% Change From <u>Prior Year</u>	Taxable Assessed Value or Units	Rates per \$1000 or per Unit	Tax Amount
County Tax - 2014		974,852	6.0	77,500.00	8.311893	644.17
Medicaid		572,071	-1.1	77,500.00	4.877657	378.02
Town Tax - 2014		470,669	0.5	77,500.00	4.008312	310.64
Arcade Fire	TOTAL	51,819	8.6	77,500.00	.610259	47.30
If 65 or over, and this i	s your primar	y residence, you may be				
eligible for a Sr. Citizer	n exemption.	You must apply by 3/1.				

Property description(s): 07 06 04

PENALTY SCHEDULE	Penaity/Interest	<u>Amount</u>	Total Due
Due By: 01/31/2014	0.00	1,380.13	1,380.13
02/28/2014	13.80	1,380.13	1,393.93
03/31/2014	27.60	1,380.13	1,407.73

TOTAL TAXES DUE

\$1,380.13

Apply For Third Party Notification By: 12/15/2014

CHECK BOX [] AND RETURN ENTIRE BILL FOR RECEIPT

Bill No. 2014 TOWN & COUNTY TAXES 001125 044200 6.003-2-30.2 RECEIVER'S STUB Freedom Town of: Pay By: 01/31/2014 **Bank Code** 0.00 1.380.13 1,380.13 School: Yorkshire/pioneer 02/28/2014 13.80 1,380.13 1,393.93 Property Address: TOTAL TAXES DUE 11667 Sparks Rd 03/31/2014 27.60 1,380.13 1,407.73 \$1,380.13

Smith Kenneth Smith Rhonda 11667 Sparks Rd Freedom, NY 14065



* For Fiscal Year 01/01/2014 to 12/31/2014

* Warrant Date 12/11/2013

Bill No. Sequence No.

Page No.

001126

1 of 1

995

MAKE CHECKS PAYABLE TO:

Freedom Tax Collector 1188 Eagle Street POB 89 Sandusky, NY 14133

716-492-0961 ext 1

TO PAY IN PERSON

1188 Eagle St Mon 9:00AM-1PM

Wed 1-4PM (Jan only)

Thurs 1-4PM (Jan only) & 6-9PM

Fri 9:00AM-1PM Sat 9:00AM - Noon

Smith Kristie L 199 Freedom Rd Freedom, NY 14065

SWIS S/B/L ADDRESS & LEGAL DESCRIPTION & CK DIGIT

14.002-2-12.6 044200

Address: 199 Freedom Rd

Town of: Freedom

Yorkshire/pioneer School:

NYS Tax & Finance School District Code:

94,500

100.00

94,500

210 - 1 Family Res Roll Sect. 1

Account No.

Parcel Acreage:

Bank Code

CNTY 19,991,024 **Estimated State Aid:**

1.90

TOWN 101,000

PROPERTY TAXPAYER'S BILL OF RIGHTS

The Total Assessed Value of this property is:

The Uniform Percentage of Value used to establish assessments in your municipality was:

The assessor estimates the Full Market Value of this property as of July 1, 2012 was:

If you feel your assessment is too high, you have the right to seek a reduction in the future. For further information, please talk to your assessor or go to www.cattco.org/real_property. Please note that the period for filing complaints

on the above assessment has passed.

For more information, call your assessor at 716/492-0961

Value Tax Purpose Full Value Estimate Value Exemption Exemption Tax Purpose Full Value Estimate

PROPERTY TAX Taxing Purpose	ŒS	Total Tax Levy	% Change From <u>Prior Year</u>	Taxable Assessed Value or Units	Rates per \$1000 or per Unit	Tax Amount
County Tax - 2014		974,852	6.0	94,500.00	8.311893	785.47
Medicaid		572,071	-1.1	94,500.00	4.877657	460.94
Town Tax - 2014		470,669	0.5	94,500.00	4.008312	378.79
Arcade Fire	TOTAL	51,819	8.6	94,500.00	.610259	57.67
If 65 or over, and the	his is your prima	ry residence, you may be				
eligible for a Sr. Ci	itizen exemption.	You must apply by 3/1.				

Property description(s): 05 06 03

PENALTY SCHEDULE	Penaity/Interest	<u>Amount</u>	Total Due
Due By: 01/31/2014	0.00	1,682.87	1,682.87
02/28/2014	16.83	1,682.87	1,699.70
03/31/2014	33.66	1,682.87	1,716.53

TOTAL TAXES DUE

\$1,682.87

Apply For Third Party Notification By: 12/15/2014

Freedom

Yorkshire/pioneer

199 Freedom Rd

CHECK BOX [] AND RETURN ENTIRE BILL FOR RECEIPT

2014 TOWN & COUNTY TAXES RECEIVER'S STUB

Pay By: 01/31/2014 0.00 1.682.87

1.682.87 02/28/2014 16.83 1,682.87 1,699.70 03/31/2014 1,682.87 1,716.53 33.66

Bill No. 001126 044200 14.002-2-12.6 **Bank Code**

TOTAL TAXES DUE

\$1,682.87

Smith Kristie L 199 Freedom Rd Freedom, NY 14065

Town of:

School:

Property Address:



* For Fiscal Year 01/01/2014 to 12/31/2014

* Warrant Date 12/11/2013

Bill No. Sequence No.

001127

1 of 1

Page No.

996

MAKE CHECKS PAYABLE TO:

Freedom Tax Collector 1188 Eagle Street POB 89 Sandusky, NY 14133

716-492-0961 ext 1

TO PAY IN PERSON

1188 Eagle St Mon 9:00AM-1PM

Wed 1-4PM (Jan only)

Thurs 1-4PM (Jan only) & 6-9PM

Fri 9:00AM-1PM Sat 9:00AM - Noon

Smith Larry D Smith Frances M 56 Potter Rd Machias, NY 14101

SWIS S/B/L ADDRESS & LEGAL DESCRIPTION & CK DIGIT

14.002-2-8.1 044200 Address: Freedom Rd Town of: Freedom

Yorkshire/pioneer School:

NYS Tax & Finance School District Code:

57,600

100.00

57,600

322 - Rural vac>10 Roll Sect. 1 69.10

Parcel Acreage: Account No. 0546

Bank Code

Estimated State Aid:

CNTY 19,991,024

TOWN 101,000

PROPERTY TAXPAYER'S BILL OF RIGHTS

The Total Assessed Value of this property is:

For more information, call your assessor at 716/492-0961

The Uniform Percentage of Value used to establish assessments in your municipality was:

The assessor estimates the Full Market Value of this property as of July 1, 2012 was: If you feel your assessment is too high, you have the right to seek a reduction in the future. For further information,

please talk to your assessor or go to www.cattco.org/real_property. Please note that the period for filing complaints on the above assessment has passed.

Value Tax Purpose Full Value Estimate Value Exemption Exemption Tax Purpose Full Value Estimate

PROPERTY TAXE	<u>S</u>		% Change From	Taxable Assessed Value or Units	Rates per \$1000	
Taxing Purpose		Total Tax Levy	Prior Year		or per Unit	Tax Amount
County Tax - 2014		974,852	6.0	57,600.00	8.311893	478.77
Medicaid		572,071	-1.1	57,600.00	4.877657	280.95
Town Tax - 2014		470,669	0.5	57,600.00	4.008312	230.88
Arcade Fire	TOTAL	51,819	8.6	57,600.00	.610259	35.15
If 65 or over, and thi	s is your prima	ry residence, you may be				
eligible for a Sr. Citi	zen exemption.	You must apply by 3/1.				

Property description(s): 05 06 03

Penaity/Interest	Amount	<u> 1 otai Due</u>
0.00	1,025.75	1,025.75
10.26	1,025.75	1,036.01
20.52	1,025.75	1,046.27
	0.00 10.26	0.00 1,025.75 10.26 1,025.75

TOTAL TAXES DUE

\$1,025.75

Apply For Third Party Notification By: 12/15/2014

CHECK BOX [] AND RETURN ENTIRE BILL FOR RECEIPT

Bill No. 001127 2014 TOWN & COUNTY TAXES 044200 14.002-2-8.1 RECEIVER'S STUB Town of: Freedom Pay By: 01/31/2014 **Bank Code** 0.00 1.025.75 1.025.75 School: Yorkshire/pioneer 02/28/2014 10.26 1,025.75 1,036.01 Property Address: Freedom Rd TOTAL TAXES DUE 03/31/2014 20.52 1,025.75 1,046.27 \$1,025.75

Smith Larry D Smith Frances M 56 Potter Rd Machias, NY 14101



* For Fiscal Year 01/01/2014 to 12/31/2014

* Warrant Date 12/11/2013

Bill No. Sequence No.

001128

997

Page No. 1 of 1

MAKE CHECKS PAYABLE TO:

Freedom Tax Collector 1188 Eagle Street POB 89 Sandusky, NY 14133

716-492-0961 ext 1

TO PAY IN PERSON

1188 Eagle St Mon 9:00AM-1PM

Wed 1-4PM (Jan only)

Thurs 1-4PM (Jan only) & 6-9PM

Fri 9:00AM-1PM Sat 9:00AM - Noon

Smith Larry D 56 Potter Rd Machias, NY 14101

SWIS S/B/L ADDRESS & LEGAL DESCRIPTION & CK DIGIT

23.002-2-2 044200 Address: 10288 Rte 98 Town of: Freedom

Yorkshire/pioneer School:

NYS Tax & Finance School District Code:

95,100

100.00

95,100

210 - 1 Family Res Roll Sect. 1 Parcel Acreage: 5.37

Account No.

Bank Code

CNTY 19,991,024 **Estimated State Aid:**

TOWN 101,000

PROPERTY TAXPAYER'S BILL OF RIGHTS

The Total Assessed Value of this property is:

The Uniform Percentage of Value used to establish assessments in your municipality was: The assessor estimates the Full Market Value of this property as of July 1, 2012 was:

If you feel your assessment is too high, you have the right to seek a reduction in the future. For further information, please talk to your assessor or go to www.cattco.org/real_property. Please note that the period for filing complaints

on the above assessment has passed.

For more information, call your assessor at 716/492-0961

Value Tax Purpose Full Value Estimate Value Exemption Exemption Tax Purpose Full Value Estimate

PROPERTY TAXE Taxing Purpose	<u>s</u>	Total Tax Levy	% Change From <u>Prior Year</u>	Taxable Assessed Value or Units	Rates per \$1000 or per Unit	Tax Amount
County Tax - 2014		974,852	6.0	95,100.00	8.311893	790.46
Medicaid		572,071	-1.1	95,100.00	4.877657	463.87
Town Tax - 2014		470,669	0.5	95,100.00	4.008312	381.19
Famersville Fire	TOTAL	20,463	15.3	95,100.00	1.016363	96.66
If 65 or over, and this	s is your primai	ry residence, you may be				
eligible for a Sr. Citiz	zen exemption.	You must apply by 3/1.				

Property description(s): 17 06 03

Penaity/Interest	Amount	<u> 1 otal Due</u>
0.00	1,732.18	1,732.18
17.32	1,732.18	1,749.50
34.64	1,732.18	1,766.82
	17.32	0.00 1,732.18 17.32 1,732.18

TOTAL TAXES DUE

\$1,732.18

Apply For Third Party Notification By: 12/15/2014

Freedom

Yorkshire/pioneer

10288 Rte 98

CHECK BOX [] AND RETURN ENTIRE BILL FOR RECEIPT

2014 TOWN & COUNTY TAXES RECEIVER'S STUB

Pay By: 01/31/2014 0.00 1.732.18 1.732.18 02/28/2014 17.32 1,732.18 03/31/2014 1,732.18 34.64

1,749.50 1,766.82 Bill No. 001128 044200 23.002-2-2

Bank Code

TOTAL TAXES DUE

\$1,732.18

Smith Larry D 56 Potter Rd Machias, NY 14101

Property Address:

Town of:

School:



* For Fiscal Year 01/01/2014 to 12/31/2014

* Warrant Date 12/11/2013

Bill No. Sequence No.

18.30

001129

Page No.

998

1 of 1

MAKE CHECKS PAYABLE TO:

Freedom Tax Collector 1188 Eagle Street POB 89 Sandusky, NY 14133

716-492-0961 ext 1

TO PAY IN PERSON

1188 Eagle St Mon 9:00AM-1PM

Wed 1-4PM (Jan only)

Thurs 1-4PM (Jan only) & 6-9PM

Fri 9:00AM-1PM Sat 9:00AM - Noon

Smith Lincoln K Smith Jane M 11040 Mc Murray Rd Freedom, NY 14065

SWIS S/B/L ADDRESS & LEGAL DESCRIPTION & CK DIGIT

14.002-2-8.2 044200

Address: 11040 McMurry Rd

Town of: Freedom

School: Yorkshire/pioneer

NYS Tax & Finance School District Code:

125,600

100.00

125,600

240 - Rural res Roll Sect. 1

Parcel Acreage: Account No.

Bank Code

Estimated State Aid:

CNTY 19,991,024

TOWN 101,000

PROPERTY TAXPAYER'S BILL OF RIGHTS

The Total Assessed Value of this property is:

The Uniform Percentage of Value used to establish assessments in your municipality was: The assessor estimates the Full Market Value of this property as of July 1, 2012 was:

If you feel your assessment is too high, you have the right to seek a reduction in the future. For further information, please talk to your assessor or go to www.cattco.org/real_property. Please note that the period for filing complaints

on the above assessment has passed.

For more information, call your assessor at 716/492-0961

Value Tax Purpose Full Value Estimate Value Exemption Exemption Tax Purpose Full Value Estimate

PROPERTY TAXES Taxing Purpose	Total Tax Levy	% Change From <u>Prior Year</u>	Taxable Assessed Value or Units	Rates per \$1000 or per Unit	Tax Amount		
County Tax - 2014	974,852	6.0	125,600.00	8.311893	1,043.97		
Medicaid	572,071	-1.1	125,600.00	4.877657	612.63		
Town Tax - 2014	470,669	0.5	125,600.00	4.008312	503.44		
Arcade Fire TC	OTAL 51,819	8.6	125,600.00	.610259	76.65		
If 65 or over, and this is your primary residence, you may be							
eligible for a Sr. Citizen exemption. You must apply by 3/1.							

Property description(s): 05 06 03

PENALTY SCHEDULE	Penaity/Interest	<u>Amount</u>	Total Due
Due By: 01/31/2014	0.00	2,236.69	2,236.69
02/28/2014	22.37	2,236.69	2,259.06
03/31/2014	44.73	2,236.69	2,281.42

TOTAL TAXES DUE

\$2,236.69

Apply For Third Party Notification By: 12/15/2014

Freedom

Yorkshire/pioneer

11040 McMurry Rd

CHECK BOX [] AND RETURN ENTIRE BILL FOR RECEIPT

2014 TOWN & COUNTY TAXES RECEIVER'S STUB

03/31/2014

Pay By: 01/31/2014 0.00 2,236,69 02/28/2014 22.37

44.73

2,236.69 2,236.69 2,259.06 2,236.69 2,281.42

Bill No. 001129 044200 14.002-2-8.2

Bank Code

TOTAL TAXES DUE

\$2,236.69

Smith Lincoln K Smith Jane M 11040 Mc Murray Rd Freedom, NY 14065

Town of:

School:

Property Address:



* For Fiscal Year 01/01/2014 to 12/31/2014

* Warrant Date 12/11/2013

Bill No. Sequence No.

Page No.

001131 999

1 of 1

MAKE CHECKS PAYABLE TO:

Freedom Tax Collector 1188 Eagle Street POB 89 Sandusky, NY 14133

716-492-0961 ext 1

TO PAY IN PERSON 1188 Eagle St Mon 9:00AM-1PM

Wed 1-4PM (Jan only)

Thurs 1-4PM (Jan only) & 6-9PM

Fri 9:00AM-1PM

Sat 9:00AM - Noon

Yorkshire/pioneer **NYS Tax & Finance School District Code:**

66,000

SWIS S/B/L ADDRESS & LEGAL DESCRIPTION & CK DIGIT

14.005-1-28

Freedom

11492 Rte 98

210 - 1 Family Res Roll Sect. 1

Parcel Dimensions: 84.00 X 269.00

Account No.

Bank Code

044200

Address:

Town of:

School:

Estimated State Aid:

CNTY 19,991,024

TOWN 101,000

PROPERTY TAXPAYER'S BILL OF RIGHTS

Smith Richard E

Sandusky, NY 14133

PO Box 64

The Total Assessed Value of this property is:

The Uniform Percentage of Value used to establish assessments in your municipality was: 100.00 The assessor estimates the Full Market Value of this property as of July 1, 2012 was: 66,000

If you feel your assessment is too high, you have the right to seek a reduction in the future. For further information, please talk to your assessor or go to www.cattco.org/real_property. Please note that the period for filing complaints

on the above assessment has passed.

eligible for a Sr. Citizen exemption. You must apply by 3/1. For more information, call your assessor at 716/492-0961

Value Tax Purpose Full Value Estimate Value Exemption Exemption Tax Purpose Full Value Estimate

PROPERTY TAX Taxing Purpose	<u>ES</u>	Total Tax Levy	% Change From <u>Prior Year</u>	Taxable Assessed Value or Units	Rates per \$1000 or per Unit	Tax Amount	
County Tax - 2014		974,852	6.0	66,000.00	8.311893	548.58	
Medicaid		572,071	-1.1	66,000.00	4.877657	321.93	
Town Tax - 2014		470,669	0.5	66,000.00	4.008312	264.55	
Arcade Fire	TOTAL	51,819	8.6	66,000.00	.610259	40.28	
Light	TOTAL	2,500	0.0	66,000.00	.245637	16.21	
If 65 or over, and this is your primary residence, you may be							

Property description(s): 38 06 03

Penaity/Interest	<u>Amount</u>	<u> 1 otai Due</u>
0.00	1,191.55	1,191.55
11.92	1,191.55	1,203.47
23.83	1,191.55	1,215.38
	0.00 11.92	0.00 1,191.55 11.92 1,191.55

TOTAL TAXES DUE

\$1,191.55

Apply For Third Party Notification By: 12/15/2014

CHECK BOX [] AND RETURN ENTIRE BILL FOR RECEIPT

Bill No. 001131 2014 TOWN & COUNTY TAXES 044200 RECEIVER'S STUB 14.005-1-28 Town of: Freedom Pay By: 01/31/2014 **Bank Code** 0.00 1.191.55 1.191.55 School: Yorkshire/pioneer 02/28/2014 11.92 1,191.55 1,203.47 Property Address: 11492 Rte 98 TOTAL TAXES DUE 03/31/2014 1,191.55 1,215.38 23.83 \$1,191.55

Smith Richard E PO Box 64

Sandusky, NY 14133



* For Fiscal Year 01/01/2014 to 12/31/2014

* Warrant Date 12/11/2013

Bill No. Sequence No.

001132

Page No.

1000 1 of 1

MAKE CHECKS PAYABLE TO:

Freedom Tax Collector 1188 Eagle Street POB 89 Sandusky, NY 14133

716-492-0961 ext 1

TO PAY IN PERSON

1188 Eagle St Mon 9:00AM-1PM

Wed 1-4PM (Jan only)

Thurs 1-4PM (Jan only) & 6-9PM

Fri 9:00AM-1PM Sat 9:00AM - Noon

Smith Ronald L 2543 Stone Quarry Rd Delevan, NY 14042

SWIS S/B/L ADDRESS & LEGAL DESCRIPTION & CK DIGIT

13.004-1-24 044200

Address: 2543 Stone Quarry Rd

Town of: Freedom

School: Yorkshire/pioneer

NYS Tax & Finance School District Code:

210 - 1 Family Res Roll Sect. 1 **Parcel Dimensions:** 200.00 X 125.00

Account No.

Bank Code

Estimated State Aid:

114,000

100.00

CNTY 19,991,024

TOWN 101,000

PROPERTY TAXPAYER'S BILL OF RIGHTS

The Total Assessed Value of this property is:

The Uniform Percentage of Value used to establish assessments in your municipality was:

The assessor estimates the Full Market Value of this property as of July 1, 2012 was:

114,000 If you feel your assessment is too high, you have the right to seek a reduction in the future. For further information, please talk to your assessor or go to www.cattco.org/real_property. Please note that the period for filing complaints

on the above assessment has passed.

For more information, call your assessor at 716/492-0961

Value Tax Purpose Full Value Estimate Value Exemption Exemption Tax Purpose Full Value Estimate 12,000 COUNTY/TOWN Wvet C/t 12,000

PROPERTY TAXE Taxing Purpose	<u>S</u>	Total Tax Levy	% Change From Prior Year	Taxable Assessed Value or Units	Rates per \$1000 or per Unit	Tax Amount	
<u> </u>		074.050	<u> </u>	102 000 00	<u> </u>	0.47.01	
County Tax - 2014		974,852	6.0	102,000.00	8.311893	847.81	
Medicaid		572,071	-1.1	102,000.00	4.877657	497.52	
Town Tax - 2014		470,669	0.5	102,000.00	4.008312	408.85	
Delevan Fire	TOTAL	9,000	0.0	114,000.00	.386094	44.01	
If 65 or over, and this is your primary residence, you may be							
eligible for a Sr. Citizen exemption. You must apply by 3/1.							

Property description(s): 27 06 04

PENALTY SCHEDULE	Penalty/Interest	<u>Amount</u>	Total Due
Due By: 01/31/2014	0.00	1,798.19	1,798.19
02/28/2014	17.98	1,798.19	1,816.17
03/31/2014	35.96	1,798.19	1,834.15

TOTAL TAXES DUE

\$1,798.19

001132

13.004-1-24

Apply For Third Party Notification By: 12/15/2014

CHECK BOX [] AND RETURN ENTIRE BILL FOR RECEIPT

2014 TOWN & COUNTY TAXES RECEIVER'S STUB

Pay By: 01/31/2014 0.00 1,798,19 1,798.19 02/28/2014 17.98 1,798.19 1,816.17 03/31/2014 35.96 1,798.19 1,834.15

TOTAL TAXES DUE \$1,798.19

Bill No.

044200

Bank Code

Smith Ronald L 2543 Stone Quarry Rd

Delevan, NY 14042

Town of:

School:

Property Address:

Freedom

Yorkshire/pioneer

2543 Stone Quarry Rd

* For Fiscal Year 01/01/2014 to 12/31/2014

* Warrant Date 12/11/2013

Bill No. Sequence No.

Page No.

001133 1001

1 of 1

SWIS S/B/L ADDRESS & LEGAL DESCRIPTION & CK DIGIT

MAKE CHECKS PAYABLE TO:

Freedom Tax Collector 1188 Eagle Street POB 89 Sandusky, NY 14133

716-492-0961 ext 1

TO PAY IN PERSON 1188 Eagle St Mon 9:00AM-1PM

Wed 1-4PM (Jan only)

Thurs 1-4PM (Jan only) & 6-9PM

Fri 9:00AM-1PM Sat 9:00AM - Noon

Smith Rusty D 11020 Mc Murray Rd Freedom, NY 14065

14.002-2-8.3 044200

Address: 11020 Mc Murray Rd

Town of: Freedom

School: Yorkshire/pioneer

NYS Tax & Finance School District Code:

128,100

100.00

210 - 1 Family Res Roll Sect. 1

Parcel Acreage: Account No.

3.05

Bank Code

Estimated State Aid:

CNTY 19,991,024

TOWN 101,000

PROPERTY TAXPAYER'S BILL OF RIGHTS

The Total Assessed Value of this property is:

The Uniform Percentage of Value used to establish assessments in your municipality was:

The assessor estimates the Full Market Value of this property as of July 1, 2012 was: 128,100 If you feel your assessment is too high, you have the right to seek a reduction in the future. For further information, please talk to your assessor or go to www.cattco.org/real_property. Please note that the period for filing complaints

on the above assessment has passed.

For more information, call your assessor at 716/492-0961

Value Tax Purpose Full Value Estimate Value Exemption Exemption Tax Purpose Full Value Estimate Cw_15_vet/ 12,000 COUNTY 12,000

PROPERTY TAXES		% Change From	Taxable Assessed Value or Units	Rates per \$1000		
Taxing Purpose		Total Tax Levy	Prior Year		or per Unit	Tax Amount
County Tax - 2014		974,852	6.0	116,100.00	8.311893	965.01
Medicaid		572,071	-1.1	116,100.00	4.877657	566.30
Town Tax - 2014		470,669	0.5	128,100.00	4.008312	513.46
Arcade Fire	TOTAL	51,819	8.6	128,100.00	.610259	78.17
If 65 or over, and this is your primary residence, you may be						
eligible for a Sr. Cit	tizen exemption	You must apply by 3/1.				

PENALTY SCHEDULE Due By: 01/31/2014	Penalty/Interest 0.00	Amount 2.122.94	<u>Total Due</u> 2,122,94	TOTAL TAXES DUE
02/28/2014	21.23	2,122.94	2,144.17	
03/31/2014	42.46	2.122.94	2.165.40	

\$2,122.94

Apply For Third Party Notification By: 12/15/2014

CHECK BOX [] AND RETURN ENTIRE BILL FOR RECEIPT

Bill No. 001133 2014 TOWN & COUNTY TAXES 044200 14.002-2-8.3 RECEIVER'S STUB Freedom Town of: Pay By: 01/31/2014 **Bank Code** 0.00 2.122.94 2.122.94 School: Yorkshire/pioneer 02/28/2014 21.23 2,122.94 2,144.17 Property Address: TOTAL TAXES DUE 11020 Mc Murray Rd 03/31/2014 42.46 2,122.94 2,165.40 \$2,122.94

Smith Rusty D 11020 Mc Murray Rd Freedom, NY 14065



* For Fiscal Year 01/01/2014 to 12/31/2014

Bill No. Sequence No.

001134 1002

Page No.

1 of 1

MAKE CHECKS PAYABLE TO:

* Warrant Date 12/11/2013

Freedom Tax Collector 1188 Eagle Street POB 89 Sandusky, NY 14133

716-492-0961 ext 1

TO PAY IN PERSON

1188 Eagle St Mon 9:00AM-1PM Wed 1-4PM (Jan only)

Thurs 1-4PM (Jan only) & 6-9PM

Fri 9:00AM-1PM Sat 9:00AM - Noon

Smith Sharon 353 Freedom Rd Freedom, NY 14065

SWIS S/B/L ADDRESS & LEGAL DESCRIPTION & CK DIGIT

14.002-2-24 044200

Address: 353 Freedom Rd

Town of: Freedom

Yorkshire/pioneer School:

NYS Tax & Finance School District Code:

76,300

100.00

76,300

210 - 1 Family Res Roll Sect. 1 **Parcel Dimensions:**

Account No.

140.00 X 197.70

Bank Code

Estimated State Aid:

CNTY 19,991,024

TOWN 101,000

PROPERTY TAXPAYER'S BILL OF RIGHTS

The Total Assessed Value of this property is:

The Uniform Percentage of Value used to establish assessments in your municipality was:

The assessor estimates the Full Market Value of this property as of July 1, 2012 was:

If you feel your assessment is too high, you have the right to seek a reduction in the future. For further information, please talk to your assessor or go to www.cattco.org/real_property. Please note that the period for filing complaints

on the above assessment has passed.

	_					
Exemption	<u>Value</u> <u>Tax Purpose</u>	Full Value Estimate	<u>Exemption</u>	Value	Tax Purpose	Full Value Estimate
Aged C/t	15,260 COUNTY	15,260	Aged C/t	15,260) TOWN	15,260

PROPERTY TAX Taxing Purpose	<u>ES</u>	<u>Total Tax Levy</u>	% Change From <u>Prior Year</u>	Taxable Assessed Value or Units	Rates per \$1000 or per Unit	Tax Amount
County Tax - 2014		974,852	6.0	61,040.00	8.311893	507.36
Medicaid		572,071	-1.1	61,040.00	4.877657	297.73
Town Tax - 2014		470,669	0.5	61,040.00	4.008312	244.67
Arcade Fire	TOTAL	51,819	8.6	76,300.00	.610259	46.56
If 65 or over, and this is your primary residence, you may be						
eligible for a Sr. Citizen exemption. You must apply by 3/1.						
For more information	on, call your ass	essor at 716/492-0961				

Property description(s): 13 06 03

PENALTY SCHEDULE	Penaity/Interest	Amount	Total Due
Due By: 01/31/2014	0.00	1,096.32	1,096.32
02/28/2014	10.96	1,096.32	1,107.28
03/31/2014	21.93	1,096.32	1,118.25

TOTAL TAXES DUE

\$1,096.32

Apply For Third Party Notification By: 12/15/2014

CHECK BOX [] AND RETURN ENTIRE BILL FOR RECEIPT

Bill No. 001134 2014 TOWN & COUNTY TAXES 044200 14.002-2-24 RECEIVER'S STUB Town of: Freedom 1,096.32 Bank Code Pay By: 01/31/2014 0.00 1.096.32 School: Yorkshire/pioneer 02/28/2014 10.96 1,096.32 1,107.28 Property Address: 353 Freedom Rd TOTAL TAXES DUE 03/31/2014 21.93 1,096.32 1,118.25 \$1,096.32

Smith Sharon 353 Freedom Rd Freedom, NY 14065



* For Fiscal Year 01/01/2014 to 12/31/2014

* Warrant Date 12/11/2013

Bill No. Sequence No.

001135

Page No.

1003 1 of 1

MAKE CHECKS PAYABLE TO:

Freedom Tax Collector 1188 Eagle Street POB 89 Sandusky, NY 14133

716-492-0961 ext 1

TO PAY IN PERSON

1188 Eagle St Mon 9:00AM-1PM Wed 1-4PM (Jan only)

Thurs 1-4PM (Jan only) & 6-9PM

Fri 9:00AM-1PM Sat 9:00AM - Noon

Smith Terry C Smith Lori A 186 Freedom Rd Freedom, NY 14065

SWIS S/B/L ADDRESS & LEGAL DESCRIPTION & CK DIGIT

14.002-2-14 044200

Address: 186 Freedom Rd

Town of: Freedom

Yorkshire/pioneer School:

NYS Tax & Finance School District Code:

210 - 1 Family Res Roll Sect. 1 4.13

82,500

100.00

82,500

Parcel Acreage: Account No.

Bank Code

Estimated State Aid:

CNTY 19,991,024

TOWN 101,000

PROPERTY TAXPAYER'S BILL OF RIGHTS

The Total Assessed Value of this property is:

The Uniform Percentage of Value used to establish assessments in your municipality was:

The assessor estimates the Full Market Value of this property as of July 1, 2012 was:

If you feel your assessment is too high, you have the right to seek a reduction in the future. For further information, please talk to your assessor or go to www.cattco.org/real_property. Please note that the period for filing complaints on the above assessment has passed.

Value Tax Purpose Full Value Estimate Value Exemption Exemption Tax Purpose Full Value Estimate

PROPERTY TAX Taxing Purpose	ES	Total Tax Levy	% Change From <u>Prior Year</u>	Taxable Assessed Value or Units	Rates per \$1000 or per Unit	Tax Amount
County Tax - 2014		974,852	6.0	82,500.00	8.311893	685.73
Medicaid		572,071	-1.1	82,500.00	4.877657	402.41
Town Tax - 2014		470,669	0.5	82,500.00	4.008312	330.69
Arcade Fire	TOTAL	51,819	8.6	82,500.00	.610259	50.35
If 65 or over, and this is your primary residence, you may be						
eligible for a Sr. Citizen exemption. You must apply by 3/1.						
For more information	on, call your ass	essor at 716/492-0961				

Property description(s): 05 06 03

Penaity/Interest	Amount	<u> 1 otal Due</u>
0.00	1,469.18	1,469.18
14.69	1,469.18	1,483.87
29.38	1,469.18	1,498.56
	0.00 14.69	0.00 1,469.18 14.69 1,469.18

TOTAL TAXES DUE

29.38

\$1,469.18

001135

\$1,469.18

14.002-2-14

Apply For Third Party Notification By: 12/15/2014

1,498.56

CHECK BOX [] AND RETURN ENTIRE BILL FOR RECEIPT

Bill No. 2014 TOWN & COUNTY TAXES 044200 RECEIVER'S STUB Town of: Freedom Pay By: 01/31/2014 **Bank Code** 0.00 1,469.18 1,469.18 School: Yorkshire/pioneer 02/28/2014 14.69 1,469.18 1,483.87 Property Address: 186 Freedom Rd TOTAL TAXES DUE

03/31/2014

Smith Terry C Smith Lori A 186 Freedom Rd Freedom, NY 14065



1,469.18

* For Fiscal Year 01/01/2014 to 12/31/2014

* Warrant Date 12/11/2013

Bill No. Sequence No.

001136

Page No.

1004

1 of 1

MAKE CHECKS PAYABLE TO:

Freedom Tax Collector 1188 Eagle Street POB 89 Sandusky, NY 14133

716-492-0961 ext 1

TO PAY IN PERSON

1188 Eagle St Mon 9:00AM-1PM Wed 1-4PM (Jan only)

Thurs 1-4PM (Jan only) & 6-9PM

Fri 9:00AM-1PM Sat 9:00AM - Noon

Smith Thomas J Jr Smith Phyllis 11774 Bixby Hill Rd Arcade, NY 14009

SWIS S/B/L ADDRESS & LEGAL DESCRIPTION & CK DIGIT

5.004-1-11.2 044200

Address: 11774 Bixby Hill Rd

Town of: Freedom

School: Yorkshire/pioneer

NYS Tax & Finance School District Code:

110,000

100.00

110,000

210 - 1 Family Res Roll Sect. 1 9.75

Parcel Acreage: Account No.

Bank Code

CNTY 19,991,024 **Estimated State Aid:**

TOWN 101,000

PROPERTY TAXPAYER'S BILL OF RIGHTS

The Total Assessed Value of this property is:

The Uniform Percentage of Value used to establish assessments in your municipality was:

The assessor estimates the Full Market Value of this property as of July 1, 2012 was:

If you feel your assessment is too high, you have the right to seek a reduction in the future. For further information, please talk to your assessor or go to www.cattco.org/real_property. Please note that the period for filing complaints

on the above assessment has passed.

Exemption	Value	Tax Purpose	Full Value Estimate	Exemption	<u>Value</u>	Tax Purpose	Full Value Estimate

PROPERTY TAX Taxing Purpose	<u>ES</u>	Total Tax Levy	% Change From Prior Year	Taxable Assessed Value or Units	Rates per \$1000 or per Unit	Tax Amount
Taxing Turposc		Total Tax Ecvy	11101 I Cai		or per cint	1 ax Amount
County Tax - 2014		974,852	6.0	110,000.00	8.311893	914.31
Medicaid		572,071	-1.1	110,000.00	4.877657	536.54
Town Tax - 2014		470,669	0.5	110,000.00	4.008312	440.91
Arcade Fire	TOTAL	51,819	8.6	110,000.00	.610259	67.13
If 65 or over, and this is your primary residence, you may be						
eligible for a Sr. Citizen exemption. You must apply by 3/1.						
For more information, call your assessor at 716/492-0961						

Property description(s): 23 06 04

PENALTY SCHEDULE	Penalty/Interest	Amount	Total Due	TOTAL TAYED DIE
Due By: 01/31/2014	0.00	1,958.89	1,958.89	TOTAL TAXES DUE
02/28/2014	19.59	1,958.89	1,978.48	
03/31/2014	39.18	1.958.89	1,998.07	

\$1,958.89

Apply For Third Party Notification By: 12/15/2014

CHECK BOX [] AND RETURN ENTIRE BILL FOR RECEIPT

Bill No. 001136 2014 TOWN & COUNTY TAXES 044200 5.004-1-11.2 RECEIVER'S STUB Freedom Town of: Pay By: 01/31/2014 **Bank Code** 0.00 1,958.89 1.958.89 School: Yorkshire/pioneer 02/28/2014 19.59 1,958.89 1,978.48 Property Address: 11774 Bixby Hill Rd TOTAL TAXES DUE 03/31/2014 39.18 1,958.89 1,998.07 \$1,958.89

Smith Thomas J Jr Smith Phyllis 11774 Bixby Hill Rd Arcade, NY 14009



* For Fiscal Year 01/01/2014 to 12/31/2014

* Warrant Date 12/11/2013

Bill No. Sequence No.

Page No.

001137

1005 1 of 1

MAKE CHECKS PAYABLE TO:

Freedom Tax Collector

Sandusky, NY 14133

716-492-0961 ext 1

1188 Eagle Street POB 89

TO PAY IN PERSON

1188 Eagle St Mon 9:00AM-1PM

Wed 1-4PM (Jan only)

Thurs 1-4PM (Jan only) & 6-9PM

Fri 9:00AM-1PM

Sat 9:00AM - Noon

Smith Thomas J Jr Smith Phyllis 11774 Bixby Hill Rd Arcade, NY 14009

SWIS S/B/L ADDRESS & LEGAL DESCRIPTION & CK DIGIT

5.004-1-11.4 044200

Address: Bixby Hill Rd Town of: Freedom

School: Yorkshire/pioneer

NYS Tax & Finance School District Code:

322 - Rural vac>10 Roll Sect. 1

Parcel Acreage:

19.65

Account No.

Bank Code

Estimated State Aid:

CNTY 19,991,024

TOWN 101,000 28,600

100.00

The Uniform Percentage of Value used to establish assessments in your municipality was: The assessor estimates the Full Market Value of this property as of July 1, 2012 was:

28,600

If you feel your assessment is too high, you have the right to seek a reduction in the future. For further information, please talk to your assessor or go to www.cattco.org/real_property. Please note that the period for filing complaints

on the above assessment has passed.

For more information, call your assessor at 716/492-0961

PROPERTY TAXPAYER'S BILL OF RIGHTS

The Total Assessed Value of this property is:

Value Tax Purpose Full Value Estimate Value Exemption Exemption Tax Purpose Full Value Estimate

PROPERTY TAXE Taxing Purpose	E <u>S</u>	Total Tax Levy	% Change From Prior Year	Taxable Assessed Value or Units	Rates per \$1000 or per Unit	Tax Amount
					<u></u>	
County Tax - 2014		974,852	6.0	28,600.00	8.311893	237.72
Medicaid		572,071	-1.1	28,600.00	4.877657	139.50
Town Tax - 2014		470,669	0.5	28,600.00	4.008312	114.64
Arcade Fire	TOTAL	51,819	8.6	28,600.00	.610259	17.45
If 65 or over, and this is your primary residence, you may be						
eligible for a Sr. Citizen exemption. You must apply by 3/1.						

Property description(s): 23 06 04

PENALTY SCHEDULE	Penalty/Interest	Amount	Total Due
Due By: 01/31/2014	0.00	509.31	509.31
02/28/2014	5.09	509.31	514.40
03/31/2014	10.19	509.31	519.50

TOTAL TAXES DUE

\$509.31

\$509.31

Apply For Third Party Notification By: 12/15/2014

CHECK BOX [] AND RETURN ENTIRE BILL FOR RECEIPT

Bill No. 2014 TOWN & COUNTY TAXES 001137 044200 5.004-1-11.4 RECEIVER'S STUB Freedom Town of: Pay By: 01/31/2014 **Bank Code** 0.00 509.31 509.31 School: Yorkshire/pioneer 02/28/2014 5.09 509.31 514.40 Property Address: Bixby Hill Rd TOTAL TAXES DUE 03/31/2014 10.19 509.31 519.50

Smith Thomas J Jr Smith Phyllis 11774 Bixby Hill Rd Arcade, NY 14009



* For Fiscal Year 01/01/2014 to 12/31/2014

* Warrant Date 12/11/2013

Bill No. Sequence No.

001138 1006 1 of 1

Page No.

MAKE CHECKS PAYABLE TO:

Freedom Tax Collector 1188 Eagle Street POB 89 Sandusky, NY 14133

716-492-0961 ext 1

TO PAY IN PERSON

1188 Eagle St Mon 9:00AM-1PM Wed 1-4PM (Jan only)

Thurs 1-4PM (Jan only) & 6-9PM

Fri 9:00AM-1PM Sat 9:00AM - Noon

Smith Thomas J Jr Smith Phyllis D 11774 Bixby Hill Rd Arcade, NY 14009

SWIS S/B/L ADDRESS & LEGAL DESCRIPTION & CK DIGIT

5.004-1-11.15 044200 Address: Bixby Hill Rd Town of: Freedom

School: Yorkshire/pioneer

NYS Tax & Finance School District Code:

1.200

100.00

314 - Rural vac<10 Roll Sect. 1 **Parcel Dimensions:** 82.30 X 329.40

Account No. 1574

Bank Code

Estimated State Aid:

CNTY 19,991,024

TOWN 101,000

PROPERTY TAXPAYER'S BILL OF RIGHTS

The Total Assessed Value of this property is:

The Uniform Percentage of Value used to establish assessments in your municipality was: The assessor estimates the Full Market Value of this property as of July 1, 2012 was:

1.200 If you feel your assessment is too high, you have the right to seek a reduction in the future. For further information, please talk to your assessor or go to www.cattco.org/real_property. Please note that the period for filing complaints

on the above assessment has passed.

For more information, call your assessor at 716/492-0961

Value Tax Purpose Full Value Estimate Value Exemption Exemption Tax Purpose Full Value Estimate

PROPERTY TAX	<u>ES</u>		% Change From	Taxable Assessed Value or Units	Rates per \$1000	
Taxing Purpose		Total Tax Levy	Prior Year		or per Unit	Tax Amount
County Tax - 2014		974,852	6.0	1,200.00	8.311893	9.97
Medicaid		572,071	-1.1	1,200.00	4.877657	5.85
Town Tax - 2014		470,669	0.5	1,200.00	4.008312	4.81
Arcade Fire	TOTAL	51,819	8.6	1,200.00	.610259	0.73
If 65 or over, and this is your primary residence, you may be						
eligible for a Sr. Citizen exemption. You must apply by 3/1.						

Property description(s): 23/24 06 04

495.00

Penalty/Interest	<u>Amount</u>	Total Due
0.00	21.36	21.36
0.21	21.36	21.57
0.43	21.36	21.79
	0.00 0.21	0.00 21.36 0.21 21.36

TOTAL TAXES DUE

\$21.36

Apply For Third Party Notification By: 12/15/2014

CHECK BOX [] AND RETURN ENTIRE BILL FOR RECEIPT

Bill No. 001138 2014 TOWN & COUNTY TAXES 044200 5.004-1-11.15 RECEIVER'S STUB Town of: Freedom 21.36 Bank Code Pay By: 01/31/2014 0.00 21.36 School: Yorkshire/pioneer 02/28/2014 0.21 21.36 21.57 Property Address: Bixby Hill Rd TOTAL TAXES DUE 21.79 03/31/2014 21.36 0.43 \$21.36

Smith Thomas J Jr Smith Phyllis D 11774 Bixby Hill Rd Arcade, NY 14009



* For Fiscal Year 01/01/2014 to 12/31/2014

* Warrant Date 12/11/2013

Bill No. Sequence No.

001139 1007

Page No.

1 of 1

MAKE CHECKS PAYABLE TO:

Freedom Tax Collector 1188 Eagle Street POB 89 Sandusky, NY 14133

716-492-0961 ext 1

TO PAY IN PERSON

Wed 1-4PM (Jan only)

Thurs 1-4PM (Jan only) & 6-9PM

1188 Eagle St Mon 9:00AM-1PM

Fri 9:00AM-1PM Sat 9:00AM - Noon

Smith, Haier Jane Gauger E

8951 Boston State Rd Boston, NY 14025

SWIS S/B/L ADDRESS & LEGAL DESCRIPTION & CK DIGIT

6.003-2-32 044200

Address: Rte 98 Town of: Freedom

Yorkshire/pioneer School:

NYS Tax & Finance School District Code:

314 - Rural vac<10 Roll Sect. 1

9,600

100.00

Parcel Acreage:

1.95

Account No.

Estimated State Aid:

Bank Code

CNTY 19,991,024

TOWN 101,000

PROPERTY TAXPAYER'S BILL OF RIGHTS

The Total Assessed Value of this property is:

The Uniform Percentage of Value used to establish assessments in your municipality was:

The assessor estimates the Full Market Value of this property as of July 1, 2012 was:

9,600 If you feel your assessment is too high, you have the right to seek a reduction in the future. For further information, please talk to your assessor or go to www.cattco.org/real_property. Please note that the period for filing complaints

on the above assessment has passed.

eligible for a Sr. Citizen exemption. You must apply by 3/1. For more information, call your assessor at 716/492-0961

Value Tax Purpose Full Value Estimate Value Exemption Exemption Tax Purpose Full Value Estimate

PROPERTY TAXI	<u>ES</u>	m . 1 m . T	% Change From	Taxable Assessed Value or Units	Rates per \$1000	TD
Taxing Purpose		Total Tax Levy	Prior Year		<u>or per Unit</u>	Tax Amount
County Tax - 2014		974,852	6.0	9,600.00	8.311893	79.79
Medicaid		572,071	-1.1	9,600.00	4.877657	46.83
Town Tax - 2014		470,669	0.5	9,600.00	4.008312	38.48
Arcade Fire	TOTAL	51,819	8.6	9,600.00	.610259	5.86
Light	TOTAL	2,500	0.0	9,600.00	.245637	2.36
If 65 or over, and this is your primary residence, you may be						

Property description(s): 07 06 04

PENALTY SCHEDULE	renaity/interest	Amount	Total Due
Due By: 01/31/2014	0.00	173.32	173.32
02/28/2014	1.73	173.32	175.05
03/31/2014	3.47	173.32	176.79

TOTAL TAXES DUE

\$173.32

001139

6.003-2-32

Apply For Third Party Notification By: 12/15/2014

Bill No.

Bank Code

044200

CHECK BOX [] AND RETURN ENTIRE BILL FOR RECEIPT

2014 TOWN & COUNTY TAXES RECEIVER'S STUB

Pay By: 01/31/2014 0.00 173.32 173.32

02/28/2014 1.73 173.32 175.05 TOTAL TAXES DUE 03/31/2014 3.47 173.32 176.79 \$173.32

Smith, Haier Jane Gauger E 8951 Boston State Rd Boston, NY 14025

Freedom

Rte 98

Yorkshire/pioneer

Town of:

School:

Property Address:



* For Fiscal Year 01/01/2014 to 12/31/2014

* Warrant Date 12/11/2013

Bill No. Sequence No.

001140

Page No.

1008 1 of 1

MAKE CHECKS PAYABLE TO:

Freedom Tax Collector 1188 Eagle Street POB 89 Sandusky, NY 14133

716-492-0961 ext 1

TO PAY IN PERSON

1188 Eagle St Mon 9:00AM-1PM

Wed 1-4PM (Jan only)

Thurs 1-4PM (Jan only) & 6-9PM

Fri 9:00AM-1PM Sat 9:00AM - Noon Town of: School:

044200

Address:

Freedom

SWIS S/B/L ADDRESS & LEGAL DESCRIPTION & CK DIGIT

Yorkshire/pioneer

14.004-1-29

10617 Rte 98

NYS Tax & Finance School District Code:

210 - 1 Family Res

Roll Sect. 1

Parcel Acreage:

7.72

Account No.

Bank Code

Farmersville Sta, NY 14060

PROPERTY TAXPAYER'S BILL OF RIGHTS The Total Assessed Value of this property is:

Snyder John A

Snyder Joanne 10617 Rte 98

> **Estimated State Aid:** 160,000

CNTY 19,991,024 TOWN 101,000

For more information, call your assessor at 716/492-0961

100.00

The Uniform Percentage of Value used to establish assessments in your municipality was: The assessor estimates the Full Market Value of this property as of July 1, 2012 was: 160,000

If you feel your assessment is too high, you have the right to seek a reduction in the future. For further information, please talk to your assessor or go to www.cattco.org/real_property. Please note that the period for filing complaints on the above assessment has passed.

Value Tax Purpose Full Value Estimate Value Exemption Exemption Tax Purpose Full Value Estimate

PROPERTY TAXES Taxing Purpose	<u>To</u>	tal Tax Levy	% Change From <u>Prior Year</u>	Taxable Assessed Value or Units	Rates per \$1000 or per Unit	Tax Amount
County Tax - 2014		974,852	6.0	160,000.00	8.311893	1,329.90
Medicaid		572,071	-1.1	160,000.00	4.877657	780.43
Town Tax - 2014		470,669	0.5	160,000.00	4.008312	641.33
Famersville Fire TC	OTAL	20,463	15.3	160,000.00	1.016363	162.62
If 65 or over, and this is your primary residence, you may be						
eligible for a Sr. Citizen exemption. You must apply by 3/1.						

Property description(s): 19 06 03

Penalty/Interest	<u>Amount</u>	<u> 1 otai Due</u>
0.00	2,914.28	2,914.28
29.14	2,914.28	2,943.42
58.29	2,914.28	2,972.57
	0.00 29.14	0.00 2,914,28 29.14 2,914.28

TOTAL TAXES DUE

\$2,914.28

Apply For Third Party Notification By: 12/15/2014

CHECK BOX [] AND RETURN ENTIRE BILL FOR RECEIPT

Bill No. 2014 TOWN & COUNTY TAXES 001140 044200 RECEIVER'S STUB 14.004-1-29 Town of: Freedom Pay By: 01/31/2014 **Bank Code** 0.00 2,914.28 2.914.28 School: Yorkshire/pioneer 02/28/2014 29.14 2,914.28 2,943.42 Property Address: 10617 Rte 98 TOTAL TAXES DUE 03/31/2014 58.29 2,914.28 2,972.57 \$2,914.28

Snyder John A Snyder Joanne 10617 Rte 98 Farmersville Sta, NY 14060



* For Fiscal Year 01/01/2014 to 12/31/2014

* Warrant Date 12/11/2013

Bill No. Sequence No.

001141 1009

Page No.

1 of 1

MAKE CHECKS PAYABLE TO:

Freedom Tax Collector 1188 Eagle Street POB 89 Sandusky, NY 14133

716-492-0961 ext 1

TO PAY IN PERSON

Wed 1-4PM (Jan only)

Thurs 1-4PM (Jan only) & 6-9PM

1188 Eagle St Mon 9:00AM-1PM

Fri 9:00AM-1PM Sat 9:00AM - Noon

Snyder John A Snyder Joanne

10617 Rte 98 Crystal Lk Farmersville Sta. NY 14060 SWIS S/B/L ADDRESS & LEGAL DESCRIPTION & CK DIGIT

14.019-1-9 044200

Address: 10630 Crystal Lake Rd

Town of: Freedom

School: Yorkshire/pioneer

NYS Tax & Finance School District Code:

311 - Res vac land Roll Sect. 1 **Parcel Dimensions:** 31.00 X 60.00

Account No.

Bank Code

CNTY 19,991,024 **Estimated State Aid:**

4,000

4,000

100.00

TOWN 101,000

PROPERTY TAXPAYER'S BILL OF RIGHTS

The Total Assessed Value of this property is:

For more information, call your assessor at 716/492-0961

The Uniform Percentage of Value used to establish assessments in your municipality was: The assessor estimates the Full Market Value of this property as of July 1, 2012 was:

If you feel your assessment is too high, you have the right to seek a reduction in the future. For further information, please talk to your assessor or go to www.cattco.org/real_property. Please note that the period for filing complaints on the above assessment has passed.

Value Tax Purpose Full Value Estimate Value Exemption Exemption Tax Purpose Full Value Estimate

PROPERTY TAXES		% Change From	Taxable Assessed Value or Units	Rates per \$1000			
Taxing Purpose	Total Tax Levy	Prior Year		or per Unit	Tax Amount		
County Tax - 2014	974,852	6.0	4,000.00	8.311893	33.25		
Medicaid	572,071	-1.1	4,000.00	4.877657	19.51		
Town Tax - 2014	470,669	0.5	4,000.00	4.008312	16.03		
Famersville Fire TOTAL	20,463	15.3	4,000.00	1.016363	4.07		
If 65 or over, and this is your primary residence, you may be							
eligible for a Sr. Citizen exemption	n. You must apply by 3/1.						

Property description(s): 19 06 03

PENALTY SCHEDULE	Penaity/Interest	<u>Amount</u>	Total Due
Due By: 01/31/2014	0.00	72.86	72.86
02/28/2014	0.73	72.86	73.59
03/31/2014	1.46	72.86	74.32

TOTAL TAXES DUE

\$72.86

Apply For Third Party Notification By: 12/15/2014

CHECK BOX [] AND RETURN ENTIRE BILL FOR RECEIPT

Bill No. 001141 2014 TOWN & COUNTY TAXES 044200 RECEIVER'S STUB 14.019-1-9 Town of: Freedom Pay By: 01/31/2014 **Bank Code** 0.00 72.86 72.86 School: Yorkshire/pioneer 02/28/2014 0.73 72.86 73.59 Property Address: 10630 Crystal Lake Rd TOTAL TAXES DUE 03/31/2014 72.86 74.32 1.46 \$72.86

Snyder John A Snyder Joanne 10617 Rte 98 Crystal Lk Farmersville Sta, NY 14060



* For Fiscal Year 01/01/2014 to 12/31/2014

* Warrant Date 12/11/2013

Bill No. Sequence No.

001142

Page No.

1010 1 of 1

MAKE CHECKS PAYABLE TO:

Freedom Tax Collector 1188 Eagle Street POB 89 Sandusky, NY 14133

716-492-0961 ext 1

TO PAY IN PERSON

1188 Eagle St Mon 9:00AM-1PM Wed 1-4PM (Jan only)

Thurs 1-4PM (Jan only) & 6-9PM

Fri 9:00AM-1PM Sat 9:00AM - Noon

Snyder Rebecca Tov J 10534 Blue St Delevan, NY 14042

SWIS S/B/L ADDRESS & LEGAL DESCRIPTION & CK DIGIT

14.003-1-27.1 044200 Address: 10534 Blue St Town of: Freedom

School: Yorkshire/pioneer

NYS Tax & Finance School District Code:

314 - Rural vac<10 Roll Sect. 1 Parcel Acreage: 20.90

Account No. 0220

Bank Code

CNTY 19,991,024 **Estimated State Aid:**

TOWN 101,000

PROPERTY TAXPAYER'S BILL OF RIGHTS

The Total Assessed Value of this property is:

29,400 The Uniform Percentage of Value used to establish assessments in your municipality was: 100.00 The assessor estimates the Full Market Value of this property as of July 1, 2012 was: 29,400

If you feel your assessment is too high, you have the right to seek a reduction in the future. For further information, please talk to your assessor or go to www.cattco.org/real_property. Please note that the period for filing complaints

on the above assessment has passed.

on the above asses	Sillellt 112	as passeu.					
Exemption	Value	Tax Purpose	Full Value Estimate	Exemption	Value	Tax Purpose	Full Value Estimate

PROPERTY TAXES <u>Taxing Purpose</u>	<u>8</u>	Total Tax Levy	% Change From <u>Prior Year</u>	Taxable Assessed Value or Units	Rates per \$1000 or per Unit	Tax Amount	
County Tax - 2014		974,852	6.0	29,400.00	8.311893	244.37	
Medicaid		572,071	-1.1	29,400.00	4.877657	143.40	
Town Tax - 2014		470,669	0.5	29,400.00	4.008312	117.84	
School Relevy						445.94	
Famersville Fire	TOTAL	20,463	15.3	29,400.00	1.016363	29.88	
If 65 or over, and this is your primary residence, you may be							
eligible for a Sr. Citize	en exemption.	You must apply by 3/1.					

For more information, call your assessor at 716/492-0961

Taxes from one or more prior levies remain due and owing as of

12/10/12. For payment information contact the County Treasurers

Office at 716/701-3296 or 716/938-2290.

CONTINUED FAILURE TO PAY ALL OF THE TAXES LEVIED AGAINST THE

PROPERTY WILL RESULT IN THE LOSS OF YOUR PROPERTY.

Ff 1085.00 Property description(s): 35 06 03

PENALTY SCHEDULE		Penalty/Interest	Amount	Total Due	
Due By:	01/31/2014	0.00	981.43	981.43	
	02/28/2014	9.81	981.43	991.24	
	03/31/2014	19.63	981.43	1,001.06	

TOTAL TAXES DUE

\$981.43

Apply For Third Party Notification By: 12/15/2014

CHECK BOX [] AND RETURN ENTIRE BILL FOR RECEIPT

		2014 T	OWN & COUNTY	TAXES		Bill No.	001142
Town of:	Freedom	RE	CEIVER'S STUB			044200	14.003-1-27.1
School:	Yorkshire/pioneer	Pay By: 01/31	/2014 0.00	981.43	981.43	Bank Co	de
Property Address:	10534 Blue St	02/28	/2014 9.81	981.43	991.24	TOTAL	TAXES DUE
1 3		03/31	/2014 19.63	981.43	1,001.06		\$001 12

Snyder Rebecca Toy J 10534 Blue St Delevan, NY 14042

\$981.43 ** Prior Taxes Due **



* For Fiscal Year 01/01/2014 to 12/31/2014

* Warrant Date 12/11/2013

Bill No. Sequence No.

001143

\$50.07

001142

Bill No

Page No.

1011 1 of 1

MAKE CHECKS PAYABLE TO:

Freedom Tax Collector 1188 Eagle Street POB 89 Sandusky, NY 14133

716-492-0961 ext 1

TO PAY IN PERSON

1188 Eagle St Mon 9:00AM-1PM Wed 1-4PM (Jan only)

Thurs 1-4PM (Jan only) & 6-9PM

Fri 9:00AM-1PM Sat 9:00AM - Noon

Snyder Rebecca Tov J 10534 Blue St Delevan, NY 14042

SWIS S/B/L ADDRESS & LEGAL DESCRIPTION & CK DIGIT

044200 14.003-1-27.8 Address: Cross Rd (Off) Town of: Freedom

School: Yorkshire/pioneer

NYS Tax & Finance School District Code:

314 - Rural vac<10 Roll Sect. 1 **Parcel Dimensions:** 203.00 X 195.00

Account No.

Bank Code

CNTY 19,991,024 **Estimated State Aid:** 1.500

100.00

1.500

TOWN 101,000

PROPERTY TAXPAYER'S BILL OF RIGHTS

The Total Assessed Value of this property is:

The Uniform Percentage of Value used to establish assessments in your municipality was: The assessor estimates the Full Market Value of this property as of July 1, 2012 was:

If you feel your assessment is too high, you have the right to seek a reduction in the future. For further information, please talk to your assessor or go to www.cattco.org/real_property. Please note that the period for filing complaints

on the above assessment has passed.

Exemption	<u>Value</u>	Tax Purpose	Full Value Estimate	Exemption	Value	Tax Purpose	Full Value Estimate

PROPERTY TAXES <u>Taxing Purpose</u>	Total Tax Levy	% Change From <u>Prior Year</u>	Taxable Assessed Value or Units	Rates per \$1000 or per Unit	Tax Amount
County Tax - 2014	974,852	6.0	1,500.00	8.311893	12.47
Medicaid	572,071	-1.1	1,500.00	4.877657	7.32
Town Tax - 2014	470,669	0.5	1,500.00	4.008312	6.01
School Relevy					22.75
Famersville Fire TOTA	L 20,463	15.3	1,500.00	1.016363	1.52
If 65 or over, and this is your	primary residence, you may be				
eligible for a Sr. Citizen even	ention Vou must apply by 3/1				

eligible for a Sr. Citizen exemption. You must apply by 3/1. For more information, call your assessor at 716/492-0961 Taxes from one or more prior levies remain due and owing as of 12/10/12. For payment information contact the County Treasurers

Office at 716/701-3296 or 716/938-2290.

CONTINUED FAILURE TO PAY ALL OF THE TAXES LEVIED AGAINST THE

PROPERTY WILL RESULT IN THE LOSS OF YOUR PROPERTY.

Property description(s): 35 06 03

PENALTY SCHEDULE	Penalty/Interest	Amount	Total Due	TOTAL TAVECDIE	
Due By: 01/31/2014	0.00	50.07	50.07	TOTAL TAXES DUE	ì
02/28/2014	0.50	50.07	50.57		
03/31/2014	1.00	50.07	51.07		

Apply For Third Party Notification By: 12/15/2014

CHECK BOX [] AND RETURN ENTIRE BILL FOR RECEIPT

		2	014 TOWN & (RECEIVER'S		XES		044200	14.003-1-27.8	
Town of: School:	Freedom Yorkshire/pioneer	Pay By:	01/31/2014	0.00	50.07	50.07	Bank Cod		
Property Address:	Cross Rd (Off)		02/28/2014 03/31/2014	0.50 1.00	50.07 50.07	50.57 51.07	TOTAL	TAXES DUE \$50.07	
Snyder Rebecci 10534 Blue St	a Toy J						** Prior T	Taxes Due **	

Delevan, NY 14042

* For Fiscal Year 01/01/2014 to 12/31/2014

* Warrant Date 12/11/2013

Bill No. Sequence No.

Page No.

001144

1012 1 of 1

MAKE CHECKS PAYABLE TO:

Freedom Tax Collector 1188 Eagle Street POB 89 Sandusky, NY 14133

716-492-0961 ext 1

TO PAY IN PERSON

1188 Eagle St Mon 9:00AM-1PM Wed 1-4PM (Jan only)

Thurs 1-4PM (Jan only) & 6-9PM

Fri 9:00AM-1PM Sat 9:00AM - Noon

Snyder Robert J Snyder Rebecca J 10534 Blue St Delevan, NY 14042

SWIS S/B/L ADDRESS & LEGAL DESCRIPTION & CK DIGIT

14.003-1-27.6 044200 Address: 10534 Blue St Town of: Freedom

School: Yorkshire/pioneer

NYS Tax & Finance School District Code:

54,800

100.00

54,800

283 - Res w/Comuse Roll Sect. 1 **Parcel Dimensions:** 589.30 X 0.00

Account No. 1286

Bank Code

Estimated State Aid:

CNTY 19,991,024

TOWN 101,000

PROPERTY TAXPAYER'S BILL OF RIGHTS

The Total Assessed Value of this property is:

The Uniform Percentage of Value used to establish assessments in your municipality was: The assessor estimates the Full Market Value of this property as of July 1, 2012 was:

If you feel your assessment is too high, you have the right to seek a reduction in the future. For further information, please talk to your assessor or go to www.cattco.org/real property. Please note that the period for filing complaints

on the above assessment has passed.

Exemption	Value	Tax Purpose	Full Value Estimate	Exemption	Value	Tax Purpose	Full Value Estimate
Exchiption	v aruc	Tux Turpose	I dii value Estillate	Excliption	v aruc	Tax Turpose	Tull value Estillate

PROPERTY TAXES Taxing Purpose	Total Tax Levy	% Change From <u>Prior Year</u>	Taxable Assessed Value or Units	Rates per \$1000 or per Unit	Tax Amount		
County Tax - 2014	974,852	6.0	54,800.00	8.311893	455.49		
Medicaid	572,071	-1.1	54,800.00	4.877657	267.30		
Town Tax - 2014	470,669	0.5	54,800.00	4.008312	219.66		
School Relevy					383.20		
Famersville Fire TOTAL	20,463	15.3	54,800.00	1.016363	55.70		
If 65 or over, and this is your primary residence, you may be							
eligible for a Sr. Citizen exemption. You must apply by 3/1.							

For more information, call your assessor at 716/492-0961 Taxes from one or more prior levies remain due and owing as of 12/10/12. For payment information contact the County Treasurers

Office at 716/701-3296 or 716/938-2290.

CONTINUED FAILURE TO PAY ALL OF THE TAXES LEVIED AGAINST THE

PROPERTY WILL RESULT IN THE LOSS OF YOUR PROPERTY.

Property description(s): 35 06 03

renaity/interest	Amount	1 otal Due	T
0.00	1,381.35	1,381.35	T
13.81	1,381.35	1,395.16	
27.63	1,381.35	1,408.98	
	0.00 13.81	0.00 1,381.35 13.81 1,381.35	0.00 1,381.35 1,381.35 13.81 1,381.35 1,395.16

OTAL TAXES DUE

\$1,381.35

001144

Apply For Third Party Notification By: 12/15/2014

CHECK BOX [] AND RETURN ENTIRE BILL FOR RECEIPT

RECEIVER'S STUB Town of: Freedom Pay By: 01/31/2014 0.00 1.381.35 1.381.35 School: Yorkshire/pioneer 02/28/2014 13.81 1,381.35 1,395.16 Property Address: 10534 Blue St

Snyder Robert J Snyder Rebecca J 10534 Blue St Delevan, NY 14042 03/31/2014 27.63 1,381.35 1,408.98

2014 TOWN & COUNTY TAXES

TOTAL TAXES DUE \$1.381.35

044200 14.003-1-27.6

Bill No.

Bank Code

** Prior Taxes Due **



* For Fiscal Year 01/01/2014 to 12/31/2014

* Warrant Date 12/11/2013

Bill No. Sequence No.

1.20

001145 1013

Page No.

1 of 1

MAKE CHECKS PAYABLE TO:

Freedom Tax Collector 1188 Eagle Street POB 89 Sandusky, NY 14133

716-492-0961 ext 1

TO PAY IN PERSON

1188 Eagle St Mon 9:00AM-1PM Wed 1-4PM (Jan only)

Thurs 1-4PM (Jan only) & 6-9PM

Fri 9:00AM-1PM Sat 9:00AM - Noon

Sobczak Robert J Sobczak Amanda N 11645 Rte. 98 Freedom, NY 14065

SWIS S/B/L ADDRESS & LEGAL DESCRIPTION & CK DIGIT

6.003-2-13 044200 Address: 11645 Rte 98 Town of: Freedom

School: Yorkshire/pioneer

NYS Tax & Finance School District Code:

108,700

100.00

210 - 1 Family Res Roll Sect. 1

Parcel Acreage:

Account No.

Bank Code

Estimated State Aid:

CNTY 19,991,024

TOWN 101,000

PROPERTY TAXPAYER'S BILL OF RIGHTS

The Total Assessed Value of this property is:

The Uniform Percentage of Value used to establish assessments in your municipality was: The assessor estimates the Full Market Value of this property as of July 1, 2012 was:

108,700 If you feel your assessment is too high, you have the right to seek a reduction in the future. For further information, please talk to your assessor or go to www.cattco.org/real_property. Please note that the period for filing complaints

on the above assessment has passed.

For more information, call your assessor at 716/492-0961

Value Tax Purpose Full Value Estimate Value Exemption Exemption Tax Purpose Full Value Estimate

PROPERTY TAX	<u>ES</u>		% Change From	Taxable Assessed Value or Units	Rates per \$1000		
Taxing Purpose		Total Tax Levy	<u>Prior Year</u>		<u>or per Unit</u>	Tax Amount	
County Tax - 2014		974,852	6.0	108,700.00	8.311893	903.50	
Medicaid		572,071	-1.1	108,700.00	4.877657	530.20	
Town Tax - 2014		470,669	0.5	108,700.00	4.008312	435.70	
Arcade Fire	TOTAL	51,819	8.6	108,700.00	.610259	66.34	
Light	TOTAL	2,500	0.0	108,700.00	.245637	26.70	
If 65 or over, and this is your primary residence, you may be							
eligible for a Sr. Citizen exemption. You must apply by 3/1.							

Property description(s): 07 06 04

renaity/interest	Amount	Total Due
0.00	1,962.44	1,962.44
19.62	1,962.44	1,982.06
39.25	1,962.44	2,001.69
	0.00 19.62	0.00 1,962.44 19.62 1,962.44

TOTAL TAXES DUE

\$1,962.44

Apply For Third Party Notification By: 12/15/2014

CHECK BOX [] AND RETURN ENTIRE BILL FOR RECEIPT

Bill No. 001145 2014 TOWN & COUNTY TAXES 044200 RECEIVER'S STUB 6.003-2-13 Town of: Freedom Pay By: 01/31/2014 **Bank Code** 0.00 1,962,44 1.962.44 School: Yorkshire/pioneer 02/28/2014 19.62 1,962.44 1,982.06 Property Address: 11645 Rte 98 TOTAL TAXES DUE 03/31/2014 39.25 1,962.44 2,001.69 \$1,962.44

Sobczak Robert J Sobczak Amanda N 11645 Rte. 98 Freedom, NY 14065



* For Fiscal Year 01/01/2014 to 12/31/2014

* Warrant Date 12/11/2013

Bill No. Sequence No.

001147

Page No.

1014 1 of 1

MAKE CHECKS PAYABLE TO:

Freedom Tax Collector 1188 Eagle Street POB 89 Sandusky, NY 14133

716-492-0961 ext 1

TO PAY IN PERSON

1188 Eagle St Mon 9:00AM-1PM Wed 1-4PM (Jan only)

Thurs 1-4PM (Jan only) & 6-9PM

Fri 9:00AM-1PM Sat 9:00AM - Noon

Beike Wendy

Scott & Wendy Beicke 11493 Broadway Alden, NY 14004

SWIS S/B/L ADDRESS & LEGAL DESCRIPTION & CK DIGIT

22.002-3-4.26 044200

Address: Maple Grove Rd

Town of: Freedom

School: Yorkshire/pioneer

NYS Tax & Finance School District Code:

260 - Seasonal res Roll Sect. 1 Parcel Acreage: 1.41

77,900

100.00

Account No.

Bank Code

Estimated State Aid:

CNTY 19,991,024

TOWN 101,000

PROPERTY TAXPAYER'S BILL OF RIGHTS The Total Assessed Value of this property is:

The Uniform Percentage of Value used to establish assessments in your municipality was:

Southern Tier Property Mang.

The assessor estimates the Full Market Value of this property as of July 1, 2012 was:

77,900 If you feel your assessment is too high, you have the right to seek a reduction in the future. For further information, please talk to your assessor or go to www.cattco.org/real_property. Please note that the period for filing complaints

on the above assessment has passed.

For more information, call your assessor at 716/492-0961

Value Tax Purpose Full Value Estimate Value Exemption Exemption Tax Purpose Full Value Estimate

PROPERTY TAXES		% Change From	Taxable Assessed Value or Units	Rates per \$1000			
Taxing Purpose	Total Tax Levy	<u>Prior Year</u>		<u>or per Unit</u>	Tax Amount		
County Tax - 2014	974,852	6.0	77,900.00	8.311893	647.50		
Medicaid	572,071	-1.1	77,900.00	4.877657	379.97		
Town Tax - 2014	470,669	0.5	77,900.00	4.008312	312.25		
Famersville Fire TOTAL	20,463	15.3	77,900.00	1.016363	79.17		
If 65 or over, and this is your primary residence, you may be							
eligible for a Sr. Citizen exemption. You must apply by 3/1.							

Property description(s): 01/02 06 04

Penalty/Interest	Amount	<u> 1 otal Due</u>
0.00	1,418.89	1,418.89
14.19	1,418.89	1,433.08
28.38	1,418.89	1,447.27
	0.00 14.19	0.00 1,418.89 14.19 1,418.89

TOTAL TAXES DUE

\$1,418.89

Apply For Third Party Notification By: 12/15/2014

CHECK BOX [] AND RETURN ENTIRE BILL FOR RECEIPT

Bill No. 2014 TOWN & COUNTY TAXES 001147 044200 22.002-3-4.26 RECEIVER'S STUB Town of: Freedom Pay By: 01/31/2014 **Bank Code** 0.00 1,418.89 1,418.89 School: Yorkshire/pioneer 02/28/2014 14.19 1,418.89 1,433.08 Property Address: Maple Grove Rd TOTAL TAXES DUE 1,447.27 03/31/2014 28.38 1.418.89 \$1,418.89

Southern Tier Property Mang. Beike Wendy Scott & Wendy Beicke 11493 Broadway Alden, NY 14004



* For Fiscal Year 01/01/2014 to 12/31/2014

* Warrant Date 12/11/2013

Bill No. Sequence No.

1.24

001148

Page No.

1015 1 of 1

SWIS S/B/L ADDRESS & LEGAL DESCRIPTION & CK DIGIT TO PAY IN PERSON

MAKE CHECKS PAYABLE TO:

Freedom Tax Collector 1188 Eagle Street POB 89 Sandusky, NY 14133

1188 Eagle St Mon 9:00AM-1PM

Wed 1-4PM (Jan only)

Thurs 1-4PM (Jan only) & 6-9PM

Fri 9:00AM-1PM

716-492-0961 ext 1

Sat 9:00AM - Noon

Southern Tier Property Mang. Beicke Wendy S Scott & Wendy Beicke 11493 Broadway

044200 22.002-3-4.28

Address: Maple Grove Rd

Town of: Freedom

School: Yorkshire/pioneer

NYS Tax & Finance School District Code:

314 - Rural vac<10 Roll Sect. 1

8,400

8,400

100.00

Parcel Acreage:

Account No.

Bank Code

CNTY 19,991,024 **Estimated State Aid:**

TOWN 101,000

PROPERTY TAXPAYER'S BILL OF RIGHTS

Alden, NY 14004

The Total Assessed Value of this property is:

The Uniform Percentage of Value used to establish assessments in your municipality was: The assessor estimates the Full Market Value of this property as of July 1, 2012 was:

If you feel your assessment is too high, you have the right to seek a reduction in the future. For further information, please talk to your assessor or go to www.cattco.org/real_property. Please note that the period for filing complaints

on the above assessment has passed.

Exemption	Value	Tax Purpose	Full Value Estimate	Exemption	Value	Tax Purpose	Full Value Estimate

PROPERTY TAXES		% Change From	Taxable Assessed Value or Units	Rates per \$1000			
Taxing Purpose	Total Tax Levy	Prior Year	Tunus Tabbesseu Vuide 62 Cinus	or per Unit	Tax Amount		
County Tax - 2014	974,852	6.0	8,400.00	8.311893	69.82		
Medicaid	572,071	-1.1	8,400.00	4.877657	40.97		
Town Tax - 2014	470,669	0.5	8,400.00	4.008312	33.67		
Famersville Fire TOTA	L 20,463	15.3	8,400.00	1.016363	8.54		
If 65 or over, and this is your primary residence, you may be							
eligible for a Sr. Citizen exemption. You must apply by 3/1.							
For more information, call your assessor at 716/492-0961							

Property description(s): 01/02 06 04

PENALTY SCHEDULE	renaity/interest	Amount	Total Due
Due By: 01/31/2014	0.00	153.00	153.00
02/28/2014	1.53	153.00	154.53
03/31/2014	3.06	153.00	156.06

TOTAL TAXES DUE

\$153.00

Apply For Third Party Notification By: 12/15/2014

CHECK BOX [] AND RETURN ENTIRE BILL FOR RECEIPT

Bill No. 2014 TOWN & COUNTY TAXES 001148 044200 22.002-3-4.28 RECEIVER'S STUB Town of: Freedom 153.00 Bank Code Pay By: 01/31/2014 0.00 153.00 School: Yorkshire/pioneer 02/28/2014 1.53 153.00 154.53 Property Address: Maple Grove Rd TOTAL TAXES DUE 03/31/2014 3.06 153.00 156.06 \$153.00

Southern Tier Property Mang. Beicke Wendy S Scott & Wendy Beicke 11493 Broadway Alden, NY 14004



* For Fiscal Year 01/01/2014 to 12/31/2014

* Warrant Date 12/11/2013

Bill No. Sequence No.

001149 1016

1 of 1

Page No.

MAKE CHECKS PAYABLE TO:

Freedom Tax Collector 1188 Eagle Street POB 89 Sandusky, NY 14133

716-492-0961 ext 1

TO PAY IN PERSON

1188 Eagle St Mon 9:00AM-1PM Wed 1-4PM (Jan only)

Thurs 1-4PM (Jan only) & 6-9PM

Fri 9:00AM-1PM Sat 9:00AM - Noon

Sowyrda Gregory P Sowyrda Candace 153 East Ave West Seneca, NY 14224

SWIS S/B/L ADDRESS & LEGAL DESCRIPTION & CK DIGIT

22.002-3-4.11 044200

Address: Maple Grove Rd

Town of: Freedom

School: Yorkshire/pioneer

NYS Tax & Finance School District Code:

54,700

100.00

54,700

260 - Seasonal res Roll Sect. 1 **Parcel Dimensions:** 225.50 X 154.40

Account No.

Estimated State Aid:

1341

Bank Code

CNTY 19,991,024

TOWN 101,000

PROPERTY TAXPAYER'S BILL OF RIGHTS

The Total Assessed Value of this property is:

The Uniform Percentage of Value used to establish assessments in your municipality was:

The assessor estimates the Full Market Value of this property as of July 1, 2012 was:

If you feel your assessment is too high, you have the right to seek a reduction in the future. For further information, please talk to your assessor or go to www.cattco.org/real_property. Please note that the period for filing complaints on the above assessment has passed.

Exemption	Value	Tax Purpose	Full Value Estimate	Exemption	<u>Value</u>	Tax Purpose	Full Value Estimate

PROPERTY TAXE	<u>S</u>		% Change From	Taxable Assessed Value or Units	Rates per \$1000	
Taxing Purpose		Total Tax Levy	Prior Year	1	or per Unit	Tax Amount
County Tax - 2014		974,852	6.0	54,700.00	8.311893	454.66
Medicaid		572,071	-1.1	54,700.00	4.877657	266.81
Town Tax - 2014		470,669	0.5	54,700.00	4.008312	219.25
Famersville Fire	TOTAL	20,463	15.3	54,700.00	1.016363	55.60
If 65 or over, and this is your primary residence, you may be						
eligible for a Sr. Citizen exemption. You must apply by 3/1.						
For more information, call your assessor at 716/492-0961						

Property description(s): 01/02 06 04

PENALTY SCHEDULE	Penaity/Interest	<u>Amount</u>	Total Due
Due By: 01/31/2014	0.00	996.32	996.32
02/28/2014	9.96	996.32	1,006.28
03/31/2014	19.93	996.32	1,016.25

TOTAL TAXES DUE

\$996.32

Apply For Third Party Notification By: 12/15/2014

Yorkshire/pioneer

Maple Grove Rd

CHECK BOX [] AND RETURN ENTIRE BILL FOR RECEIPT

2014 TOWN & COUNTY TAXES RECEIVER'S STUB Town of: Freedom

Pay By: 01/31/2014 0.00 02/28/2014

03/31/2014

996.32 9.96 996.32 1,006.28 19.93 996.32 1,016.25 Bill No. 001149 044200 22.002-3-4.11

996,32 Bank Code

TOTAL TAXES DUE

\$996.32

Sowyrda Gregory P Sowyrda Candace 153 East Ave West Seneca, NY 14224

School:

Property Address:



* For Fiscal Year 01/01/2014 to 12/31/2014

* Warrant Date 12/11/2013

Bill No. Sequence No.

Page No.

001150

1 of 1

Roll Sect. 1

1017

MAKE CHECKS PAYABLE TO:

Freedom Tax Collector 1188 Eagle Street POB 89 Sandusky, NY 14133

716-492-0961 ext 1

TO PAY IN PERSON

1188 Eagle St Mon 9:00AM-1PM

Wed 1-4PM (Jan only)

Thurs 1-4PM (Jan only) & 6-9PM

Fri 9:00AM-1PM Sat 9:00AM - Noon

Sparks William J Sr Sparks Mary 120 Gettysburg Kenmore, NY 14223

SWIS S/B/L ADDRESS & LEGAL DESCRIPTION & CK DIGIT

6.004-1-41.2 044200 Address: 11782 North Rd

Town of: Freedom

Yorkshire/pioneer School:

NYS Tax & Finance School District Code:

312 - Vac w/imprv Parcel Acreage:

Account No.

2.25

11.000

100.00

Bank Code

Estimated State Aid:

CNTY 19,991,024

TOWN 101,000

PROPERTY TAXPAYER'S BILL OF RIGHTS

The Total Assessed Value of this property is:

The Uniform Percentage of Value used to establish assessments in your municipality was:

The assessor estimates the Full Market Value of this property as of July 1, 2012 was:

11.000 If you feel your assessment is too high, you have the right to seek a reduction in the future. For further information, please talk to your assessor or go to www.cattco.org/real_property. Please note that the period for filing complaints

on the above assessment has passed.

For more information, call your assessor at 716/492-0961

Value Tax Purpose Full Value Estimate Value Exemption Exemption Tax Purpose Full Value Estimate

PROPERTY TAX Taxing Purpose	<u>ES</u>	Total Tax Levy	% Change From <u>Prior Year</u>	Taxable Assessed Value or Units	Rates per \$1000 or per Unit	Tax Amount
County Tax - 2014		974,852	6.0	11,000.00	8.311893	91.43
Medicaid		572,071	-1.1	11,000.00	4.877657	53.65
Town Tax - 2014		470,669	0.5	11,000.00	4.008312	44.09
Arcade Fire	TOTAL	51,819	8.6	11,000.00	.610259	6.71
If 65 or over, and the	his is your prima	ry residence, you may be				
eligible for a Sr. Ci	tizen exemption.	You must apply by 3/1.				

Property description(s): 15 06 03

PENALTY SCHEDULE	renaity/interest	Amount	1 otal Due
Due By: 01/31/2014	0.00	195.88	195.88
02/28/2014	1.96	195.88	197.84
03/31/2014	3.92	195.88	199.80

TOTAL TAXES DUE

\$195.88

Apply For Third Party Notification By: 12/15/2014

CHECK BOX [] AND RETURN ENTIRE BILL FOR RECEIPT

Bill No. 2014 TOWN & COUNTY TAXES 001150 044200 6.004-1-41.2 RECEIVER'S STUB Town of: Freedom Pay By: 01/31/2014 **Bank Code** 0.00 195.88 195.88 School: Yorkshire/pioneer 02/28/2014 1.96 195.88 197.84 Property Address: TOTAL TAXES DUE 11782 North Rd 03/31/2014 3.92 195.88 199.80 \$195.88

Sparks William J Sr Sparks Mary 120 Gettysburg Kenmore, NY 14223



* For Fiscal Year 01/01/2014 to 12/31/2014

* Warrant Date 12/11/2013

Bill No. Sequence No.

Page No.

001151

1 of 1

1018

MAKE CHECKS PAYABLE TO:

Freedom Tax Collector 1188 Eagle Street POB 89 Sandusky, NY 14133

716-492-0961 ext 1

TO PAY IN PERSON

1188 Eagle St Mon 9:00AM-1PM Wed 1-4PM (Jan only)

Thurs 1-4PM (Jan only) & 6-9PM

Fri 9:00AM-1PM Sat 9:00AM - Noon

Spaulding Steven Spaulding Judy 20 Grove St Delevan, NY 14042

SWIS S/B/L ADDRESS & LEGAL DESCRIPTION & CK DIGIT

6.004-1-1.1 044200 Address: Eagle St Town of: Freedom

School: Yorkshire/pioneer

NYS Tax & Finance School District Code:

65,200

100.00

65,200

322 - Rural vac>10 Roll Sect. 1 Parcel Acreage: 84.40

Account No.

Estimated State Aid:

Bank Code

CNTY 19,991,024

TOWN 101,000

PROPERTY TAXPAYER'S BILL OF RIGHTS

The Total Assessed Value of this property is:

For more information, call your assessor at 716/492-0961

The Uniform Percentage of Value used to establish assessments in your municipality was:

The assessor estimates the Full Market Value of this property as of July 1, 2012 was:

If you feel your assessment is too high, you have the right to seek a reduction in the future. For further information,

please talk to your assessor or go to www.cattco.org/real_property. Please note that the period for filing complaints on the above assessment has passed.

Value Tax Purpose Full Value Estimate Value Exemption Exemption Tax Purpose Full Value Estimate

PROPERTY TAXE	<u>S</u>		% Change From	Taxable Assessed Value or Units	Rates per \$1000	
Taxing Purpose		Total Tax Levy	Prior Year	Tunus Tabbesseu Vunue of Chins	or per Unit	Tax Amount
County Tax - 2014		974,852	6.0	65,200.00	8.311893	541.94
Medicaid		572,071	-1.1	65,200.00	4.877657	318.02
Town Tax - 2014		470,669	0.5	65,200.00	4.008312	261.34
Arcade Fire	TOTAL	51,819	8.6	65,200.00	.610259	39.79
If 65 or over, and this is your primary residence, you may be						
eligible for a Sr. Citizen exemption. You must apply by 3/1.						

Property description(s): 24 06 03

PENALTY SCHEDULE	Penalty/Interest	Amount	Total Due	T
Due By: 01/31/2014	0.00	1,161.09	1,161.09	I
02/28/2014	11.61	1,161.09	1,172.70	
03/31/2014	23.22	1,161.09	1,184.31	

TOTAL TAXES DUE

\$1,161.09

Apply For Third Party Notification By: 12/15/2014

CHECK BOX [] AND RETURN ENTIRE BILL FOR RECEIPT

Bill No. 001151 2014 TOWN & COUNTY TAXES 044200 RECEIVER'S STUB 6.004-1-1.1 Town of: Freedom Pay By: 01/31/2014 **Bank Code** 0.00 1.161.09 1.161.09 School: Yorkshire/pioneer 02/28/2014 11.61 1,161.09 1,172.70 Property Address: TOTAL TAXES DUE Eagle St 03/31/2014 1,161.09 1,184.31 23.22 \$1,161.09

Spaulding Steven Spaulding Judy 20 Grove St Delevan, NY 14042



* For Fiscal Year 01/01/2014 to 12/31/2014

* Warrant Date 12/11/2013

Bill No. Sequence No.

001152 1019

Page No.

1 of 1

MAKE CHECKS PAYABLE TO:

Freedom Tax Collector 1188 Eagle Street POB 89 Sandusky, NY 14133

716-492-0961 ext 1

TO PAY IN PERSON 1188 Eagle St Mon 9:00AM-1PM

Wed 1-4PM (Jan only)

Thurs 1-4PM (Jan only) & 6-9PM

Fri 9:00AM-1PM Sat 9:00AM - Noon

Spencer Lorna J

1931 Cheeseman Hill Rd Delevan, NY 14042

SWIS S/B/L ADDRESS & LEGAL DESCRIPTION & CK DIGIT

22.002-3-4.2 044200

Address: 1931 Cheeseman Hill Rd

Town of: Freedom

Yorkshire/pioneer School:

NYS Tax & Finance School District Code:

210 - 1 Family Res Roll Sect. 1

245,100

100.00

245,100

Parcel Acreage: 5.74 Account No.

Estimated State Aid:

Bank Code

CNTY 19,991,024

TOWN 101,000

PROPERTY TAXPAYER'S BILL OF RIGHTS

The Total Assessed Value of this property is:

The Uniform Percentage of Value used to establish assessments in your municipality was:

The assessor estimates the Full Market Value of this property as of July 1, 2012 was:

If you feel your assessment is too high, you have the right to seek a reduction in the future. For further information, please talk to your assessor or go to www.cattco.org/real_property. Please note that the period for filing complaints

on the above assessment has passed.

For more information, call your assessor at 716/492-0961

Value Tax Purpose Full Value Estimate Value Exemption Exemption Tax Purpose Full Value Estimate

PROPERTY TAXE Taxing Purpose	E <u>S</u>	Total Tax Levy	% Change From <u>Prior Year</u>	Taxable Assessed Value or Units	Rates per \$1000 or per Unit	Tax Amount
County Tax - 2014		974,852	6.0	245,100.00	8.311893	2,037.24
Medicaid		572,071	-1.1	245,100.00	4.877657	1,195.51
Town Tax - 2014		470,669	0.5	245,100.00	4.008312	982.44
Delevan Fire	TOTAL	9,000	0.0	245,100.00	.386094	94.63
If 65 or over, and this is your primary residence, you may be						
eligible for a Sr. Citizen exemption. You must apply by 3/1.						

Property description(s): 10 06 04

Penalty/Interest	<u>Amount</u>	Total Due
0.00	4,309.82	4,309.82
43.10	4,309.82	4,352.92
86.20	4,309.82	4,396.02
	0.00 43.10	0.00 4,309.82 43.10 4,309.82

TOTAL TAXES DUE

\$4,309.82

Apply For Third Party Notification By: 12/15/2014

CHECK BOX [] AND RETURN ENTIRE BILL FOR RECEIPT

2014 TOWN & COUNTY TAXES RECEIVER'S STUB

02/28/2014

03/31/2014

Pay By: 01/31/2014 0.00

4,309.82 43.10 4,309.82 86.20 4,309.82 Bill No.

4,352.92

4,396.02

001152 044200 22.002-3-4.2

Bank Code 4,309.82

TOTAL TAXES DUE

\$4,309.82

Spencer Lorna J 1931 Cheeseman Hill Rd Delevan, NY 14042

Town of:

School:

Property Address:

Freedom

Yorkshire/pioneer

1931 Cheeseman Hill Rd



* For Fiscal Year 01/01/2014 to 12/31/2014

* Warrant Date 12/11/2013

Bill No. Sequence No.

001153

Page No.

1020 1 of 1

MAKE CHECKS PAYABLE TO:

Freedom Tax Collector 1188 Eagle Street POB 89 Sandusky, NY 14133

716-492-0961 ext 1

TO PAY IN PERSON

1188 Eagle St Mon 9:00AM-1PM Wed 1-4PM (Jan only)

Thurs 1-4PM (Jan only) & 6-9PM

Fri 9:00AM-1PM Sat 9:00AM - Noon

Sporysz Robert J Sporysz Patricia 279 Bray Rd Arcade, NY 14009

SWIS S/B/L ADDRESS & LEGAL DESCRIPTION & CK DIGIT

6.004-1-4.5 044200 Address: 279 Bray Rd Town of: Freedom

School: Yorkshire/pioneer

NYS Tax & Finance School District Code:

210 - 1 Family Res Roll Sect. 1 Parcel Acreage: 5.15

Account No.

Bank Code

CNTY 19,991,024 **Estimated State Aid:**

94,000

100.00

94,000

TOWN 101,000

PROPERTY TAXPAYER'S BILL OF RIGHTS

The Total Assessed Value of this property is:

For more information, call your assessor at 716/492-0961

The Uniform Percentage of Value used to establish assessments in your municipality was:

The assessor estimates the Full Market Value of this property as of July 1, 2012 was:

If you feel your assessment is too high, you have the right to seek a reduction in the future. For further information, please talk to your assessor or go to www.cattco.org/real_property. Please note that the period for filing complaints on the above assessment has passed.

Value Tax Purpose Full Value Estimate Value Exemption Exemption Tax Purpose Full Value Estimate

PROPERTY TAXES <u>Taxing Purpose</u>	Total Tax Levy	% Change From <u>Prior Year</u>	Taxable Assessed Value or Units	Rates per \$1000 or per Unit	Tax Amount	
County Tax - 2014	974,852	6.0	94,000.00	8.311893	781.32	
Medicaid	572,071	-1.1	94,000.00	4.877657	458.50	
Town Tax - 2014	470,669	0.5	94,000.00	4.008312	376.78	
Arcade Fire TOTAL	51,819	8.6	94,000.00	.610259	57.36	
If 65 or over, and this is your primary residence, you may be						
eligible for a Sr. Citizen exemption. You must apply by 3/1.						

Property description(s): 16 06 03

PENALTY SCHEDULE	Penaity/Interest	<u>Amount</u>	Total Due
Due By: 01/31/2014	0.00	1,673.96	1,673.96
02/28/2014	16.74	1,673.96	1,690.70
03/31/2014	33.48	1,673.96	1,707.44

TOTAL TAXES DUE

\$1,673.96

Apply For Third Party Notification By: 12/15/2014

279 Bray Rd

CHECK BOX [] AND RETURN ENTIRE BILL FOR RECEIPT

2014 TOWN & COUNTY TAXES RECEIVER'S STUB Freedom Town of: School: Yorkshire/pioneer

Pay By: 01/31/2014 0.00 1.673.96 1,673.96 02/28/2014 16.74 1,673.96 03/31/2014 1,673.96 33.48

1,690.70 1,707.44 044200 6.004-1-4.5

Bank Code

Bill No.

TOTAL TAXES DUE

\$1,673.96

001153

Sporysz Robert J Sporysz Patricia 279 Bray Rd Arcade, NY 14009

Property Address:



* For Fiscal Year 01/01/2014 to 12/31/2014

* Warrant Date 12/11/2013

Bill No. Sequence No.

2.45

001155

Page No.

1021 1 of 1

MAKE CHECKS PAYABLE TO:

Freedom Tax Collector 1188 Eagle Street POB 89 Sandusky, NY 14133

716-492-0961 ext 1

TO PAY IN PERSON

1188 Eagle St Mon 9:00AM-1PM Wed 1-4PM (Jan only)

Thurs 1-4PM (Jan only) & 6-9PM

Fri 9:00AM-1PM Sat 9:00AM - Noon

Sprague Ronald Sprague Brandie Yorkshire, NY 14173

PO Box 442

SWIS S/B/L ADDRESS & LEGAL DESCRIPTION & CK DIGIT

6.004-1-4.7 044200 Address: 11980 North Rd Town of: Freedom

Yorkshire/pioneer School:

NYS Tax & Finance School District Code:

270 - Mfg housing Roll Sect. 1

Parcel Acreage:

Account No.

Bank Code

CNTY 19,991,024 **Estimated State Aid:**

31,200

100.00

31,200

TOWN 101,000

PROPERTY TAXPAYER'S BILL OF RIGHTS

The Total Assessed Value of this property is:

The Uniform Percentage of Value used to establish assessments in your municipality was: The assessor estimates the Full Market Value of this property as of July 1, 2012 was:

If you feel your assessment is too high, you have the right to seek a reduction in the future. For further information, please talk to your assessor or go to www.cattco.org/real_property. Please note that the period for filing complaints on the above assessment has passed.

Value Tax Purpose Full Value Estimate Value Exemption Exemption Tax Purpose Full Value Estimate

PROPERTY TAX	ES		% Change From	Taxable Assessed Value or Units	Rates per \$1000			
Taxing Purpose		Total Tax Levy	Prior Year	Tunuse Tablessed Value of Chills	or per Unit	Tax Amount		
County Tax - 2014		974,852	6.0	31,200.00	8.311893	259.33		
Medicaid		572,071	-1.1	31,200.00	4.877657	152.18		
Town Tax - 2014		470,669	0.5	31,200.00	4.008312	125.06		
Arcade Fire	TOTAL	51,819	8.6	31,200.00	.610259	19.04		
If 65 or over, and this is your primary residence, you may be								
eligible for a Sr. Citizen exemption. You must apply by 3/1.								
For more information	For more information, call your assessor at 716/492-0961							

Property description(s): 16 06 03 Ff 472.00

PENALTY SCHEDULE	Penalty/Interest	<u>Amount</u>	Total Due
Due By: 01/31/2014	0.00	555.61	555.61
02/28/2014	5.56	555.61	561.17
03/31/2014	11.11	555.61	566.72

TOTAL TAXES DUE

\$555.61

Apply For Third Party Notification By: 12/15/2014

CHECK BOX [] AND RETURN ENTIRE BILL FOR RECEIPT

Bill No. 001155 2014 TOWN & COUNTY TAXES 044200 RECEIVER'S STUB 6.004-1-4.7 Town of: Freedom Pay By: 01/31/2014 **Bank Code** 0.00 555.61 555.61 School: Yorkshire/pioneer 02/28/2014 5.56 555.61 561.17 Property Address: 11980 North Rd TOTAL TAXES DUE 03/31/2014 11.11 555.61 566.72 \$555.61

Sprague Ronald Sprague Brandie PO Box 442 Yorkshire, NY 14173



* For Fiscal Year 01/01/2014 to 12/31/2014

* Warrant Date 12/11/2013

Bill No. Sequence No.

001156 1022

nence No. 1022 Page No. 1 of 1

MAKE CHECKS PAYABLE TO:

Freedom Tax Collector 1188 Eagle Street POB 89 Sandusky, NY 14133

716-492-0961 ext 1

TO PAY IN PERSON

1188 Eagle St Mon 9:00AM-1PM

Wed 1-4PM (Jan only)

Thurs 1-4PM (Jan only) & 6-9PM

Fri 9:00AM-1PM Sat 9:00AM - Noon

St John Gerald St John Gwendolyn 10700 Osmun Rd

Farmersville Sta., NY 14060

SWIS S/B/L ADDRESS & LEGAL DESCRIPTION & CK DIGIT

044200 14.004-1-25.1

Address: Osmun Rd **Town of:** Freedom

School: Yorkshire/pioneer

NYS Tax & Finance School District Code:

39,200

100.00

39,200

322 - Rural vac>10 **Roll Sect.** 1

35.45

Parcel Acreage:

Account No. 0193

Bank Code

Estimated State Aid:

CNTY 19,991,024

TOWN 101,000

PROPERTY TAXPAYER'S BILL OF RIGHTS

The Total Assessed Value of this property is:

The **Uniform Percentage of Value** used to establish assessments in your municipality was:

The assessor estimates the **Full Market Value** of this property **as of July 1, 2012 was:**

If you feel your assessment is too high, you have the right to seek a reduction in the future. For further information, please talk to your assessor or go to www.cattco.org/real_property. Please note that the period for filing complaints

on the above assessment has passed.

For more information, call your assessor at 716/492-0961

Exemption	Value	Tax Purpose	Full Value Estimate	Exemption	Value	Tax Purpose	Full Value Estimate
Exchiption	v aruc	Tux Turpose	I dii value Estillate	Excliption	v aruc	Tax Turpose	Tull value Estillate

PROPERTY TAXE	<u>S</u>		% Change From	Taxable Assessed Value or Units	Rates per \$1000		
Taxing Purpose		Total Tax Levy	Prior Year		or per Unit	Tax Amount	
County Tax - 2014		974,852	6.0	39,200.00	8.311893	325.83	
Medicaid		572,071	-1.1	39,200.00	4.877657	191.20	
Town Tax - 2014		470,669	0.5	39,200.00	4.008312	157.13	
Famersville Fire	TOTAL	20,463	15.3	39,200.00	1.016363	39.84	
If 65 or over, and this is your primary residence, you may be							
eligible for a Sr. Citizen exemption. You must apply by 3/1.							

Property description(s): 11 06 03

Penaity/Interest	Amount	<u> 1 otai Due</u>
0.00	714.00	714.00
7.14	714.00	721.14
14.28	714.00	728.28
	0.00 7.14	0.00 714.00 7.14 714.00

TOTAL TAXES DUE

\$714.00

Apply For Third Party Notification By: 12/15/2014

Taxes paid by _____CA CH

CHECK BOX [] AND RETURN ENTIRE BILL FOR RECEIPT

Bill No. 2014 TOWN & COUNTY TAXES 001156 044200 14.004-1-25.1 RECEIVER'S STUB Town of: Freedom 714.00 Bank Code Pay By: 01/31/2014 0.00 714.00 School: Yorkshire/pioneer 02/28/2014 7.14 714.00 721.14 Property Address: TOTAL TAXES DUE Osmun Rd 03/31/2014 14.28 714.00 728.28 \$714.00

St John Gerald St John Gwendolyn 10700 Osmun Rd Farmersville Sta., NY 14060



* For Fiscal Year 01/01/2014 to 12/31/2014

* Warrant Date 12/11/2013

Bill No. Sequence No.

001157

Page No.

1023 1 of 1

MAKE CHECKS PAYABLE TO:

Freedom Tax Collector 1188 Eagle Street POB 89 Sandusky, NY 14133

716-492-0961 ext 1

TO PAY IN PERSON

1188 Eagle St Mon 9:00AM-1PM

Wed 1-4PM (Jan only)

Thurs 1-4PM (Jan only) & 6-9PM

Fri 9:00AM-1PM Sat 9:00AM - Noon

St John Gerald E St John Gwendolyn 10700 Osmun Rď

Farmersville Sta. NY 14060

SWIS S/B/L ADDRESS & LEGAL DESCRIPTION & CK DIGIT

14.004-1-21.1 044200

Address: 10700 Osmun Rd

Town of: Freedom

Yorkshire/pioneer School:

NYS Tax & Finance School District Code:

210 - 1 Family Res Roll Sect. 1

Parcel Acreage: 2.00

Account No.

Bank Code

CNTY 19,991,024 **Estimated State Aid:**

108,000

100.00

108,000

TOWN 101,000

PROPERTY TAXPAYER'S BILL OF RIGHTS

The Total Assessed Value of this property is:

The Uniform Percentage of Value used to establish assessments in your municipality was:

The assessor estimates the Full Market Value of this property as of July 1, 2012 was:

If you feel your assessment is too high, you have the right to seek a reduction in the future. For further information, please talk to your assessor or go to www.cattco.org/real_property. Please note that the period for filing complaints

on the above assessment has passed.

Value Tax Purpose Full Value Estimate Value Exemption Exemption Tax Purpose Full Value Estimate 1,972 COUNTY/TOWN Vet C/t 1,972

PROPERTY TAXE	<u>S</u>		% Change From	Taxable Assessed Value or Units	Rates per \$1000	
Taxing Purpose		Total Tax Levy	Prior Year		or per Unit	Tax Amount
County Tax - 2014		974,852	6.0	106,028.00	8.311893	881.29
Medicaid		572,071	-1.1	106,028.00	4.877657	517.17
Town Tax - 2014		470,669	0.5	106,028.00	4.008312	424.99
Famersville Fire	TOTAL	20,463	15.3	108,000.00	1.016363	109.77
If 65 or over, and this is your primary residence, you may be						

eligible for a Sr. Citizen exemption. You must apply by 3/1. For more information, call your assessor at 716/492-0961

Property description(s): 11 06 03

PENALTY SCHEDULE	Penalty/Interest	Amount	Total Due	ТОТА
Due By: 01/31/2014	0.00	1,933.22	1,933.22	TOTA
02/28/2014	19.33	1,933.22	1,952.55	
03/31/2014	38.66	1.933.22	1.971.88	

AL TAXES DUE

\$1,933.22

001157

\$1,933.22

044200 14.004-1-21.1

TOTAL TAXES DUE

Bill No.

Bank Code

Apply For Third Party Notification By: 12/15/2014

Yorkshire/pioneer

10700 Osmun Rd

CHECK BOX [] AND RETURN ENTIRE BILL FOR RECEIPT

2014 TOWN & COUNTY TAXES RECEIVER'S STUB Town of: Freedom

Pay By: 01/31/2014 0.00 1.933.22 1.933.22 02/28/2014 19.33 1,933.22 1,952.55 03/31/2014 38.66 1,933.22 1,971.88

St John Gerald E St John Gwendolvn 10700 Osmun Rd Farmersville Sta, NY 14060

School:

Property Address:



* For Fiscal Year 01/01/2014 to 12/31/2014

* Warrant Date 12/11/2013

Bill No. Sequence No.

001158

Page No. 1 of 1

1024

MAKE CHECKS PAYABLE TO:

Freedom Tax Collector 1188 Eagle Street POB 89 Sandusky, NY 14133

716-492-0961 ext 1

TO PAY IN PERSON

1188 Eagle St Mon 9:00AM-1PM Wed 1-4PM (Jan only)

Thurs 1-4PM (Jan only) & 6-9PM

Fri 9:00AM-1PM Sat 9:00AM - Noon

St. John Kris E 437 Baird Rd

Farmersville Station, NY 14060

SWIS S/B/L ADDRESS & LEGAL DESCRIPTION & CK DIGIT

14.004-1-21.5 044200 Address: 437 Baird Rd Town of: Freedom

Yorkshire/pioneer School:

NYS Tax & Finance School District Code:

240 - Rural res Roll Sect. 1

49.30

Parcel Acreage:

Account No. 1026

Bank Code

CNTY 19,991,024 **Estimated State Aid:**

245,400

100.00

245,400

TOWN 101,000

PROPERTY TAXPAYER'S BILL OF RIGHTS

The Total Assessed Value of this property is:

The Uniform Percentage of Value used to establish assessments in your municipality was: The assessor estimates the Full Market Value of this property as of July 1, 2012 was:

If you feel your assessment is too high, you have the right to seek a reduction in the future. For further information, please talk to your assessor or go to www.cattco.org/real_property. Please note that the period for filing complaints

on the above assessment has passed.

For more information, call your assessor at 716/492-0961

Value Tax Purpose Full Value Estimate Value Exemption Exemption Tax Purpose Full Value Estimate

PROPERTY TAX Taxing Purpose	<u>ES</u>	Total Tax Levy	% Change From <u>Prior Year</u>	Taxable Assessed Value or Units	Rates per \$1000 or per Unit	Tax Amount
County Tax - 2014		974,852	6.0	245,400.00	8.311893	2,039.74
Medicaid		572,071	-1.1	245,400.00	4.877657	1,196.98
Town Tax - 2014		470,669	0.5	245,400.00	4.008312	983.64
Arcade Fire	TOTAL	51,819	8.6	245,400.00	.610259	149.76
If 65 or over, and this is your primary residence, you may be						
eligible for a Sr. Citizen exemption. You must apply by 3/1.						

Property description(s): 11 06 03

Penalty/Interest	<u>Amount</u>	Total Due
0.00	4,370.12	4,370.12
43.70	4,370.12	4,413.82
87.40	4,370.12	4,457.52
	0.00 43.70	0.00 4,370.12 43.70 4,370.12

TOTAL TAXES DUE

\$4,370.12

Apply For Third Party Notification By: 12/15/2014

CHECK BOX [] AND RETURN ENTIRE BILL FOR RECEIPT

Bill No. 2014 TOWN & COUNTY TAXES 001158 044200 14.004-1-21.5 RECEIVER'S STUB Freedom Town of: 4,370.12 Bank Code Pay By: 01/31/2014 0.00 4.370.12 School: Yorkshire/pioneer 02/28/2014 43.70 4,370.12 4,413.82 Property Address: 437 Baird Rd TOTAL TAXES DUE 4,370.12 03/31/2014 87.40 4,457.52 \$4,370.12

St. John Kris E 437 Baird Rd

Farmersville Station.NY 14060



* For Fiscal Year 01/01/2014 to 12/31/2014

* Warrant Date 12/11/2013

Bill No. Sequence No.

001159 1025

Page No. 1 of 1

MAKE CHECKS PAYABLE TO:

Freedom Tax Collector 1188 Eagle Street POB 89 Sandusky, NY 14133

716-492-0961 ext 1

TO PAY IN PERSON

1188 Eagle St Mon 9:00AM-1PM

Wed 1-4PM (Jan only)

Thurs 1-4PM (Jan only) & 6-9PM

Fri 9:00AM-1PM Sat 9:00AM - Noon

Stangl Robert J 10952 Route 98 Freedom, NY 14065

SWIS S/B/L ADDRESS & LEGAL DESCRIPTION & CK DIGIT

14.004-1-4.2 044200 Address: 10952 Rte 98 Town of: Freedom

Yorkshire/pioneer School:

NYS Tax & Finance School District Code:

92,500

100.00

92,500

210 - 1 Family Res Roll Sect. 1 **Parcel Dimensions:** 340.00 X 125.00

Account No.

Bank Code

Estimated State Aid:

CNTY 19,991,024

TOWN 101,000

PROPERTY TAXPAYER'S BILL OF RIGHTS

The Total Assessed Value of this property is:

The Uniform Percentage of Value used to establish assessments in your municipality was: The assessor estimates the Full Market Value of this property as of July 1, 2012 was:

If you feel your assessment is too high, you have the right to seek a reduction in the future. For further information, please talk to your assessor or go to www.cattco.org/real_property. Please note that the period for filing complaints on the above assessment has passed.

For more information, call your assessor at 716/492-0961

Value Tax Purpose Full Value Estimate Value Exemption Exemption Tax Purpose Full Value Estimate

PROPERTY TAXE	<u>S</u>		% Change From	Taxable Assessed Value or Units	Rates per \$1000	
Taxing Purpose		Total Tax Levy	Prior Year		<u>or per Unit</u>	Tax Amount
County Tax - 2014		974,852	6.0	92,500.00	8.311893	768.85
Medicaid		572,071	-1.1	92,500.00	4.877657	451.18
Town Tax - 2014		470,669	0.5	92,500.00	4.008312	370.77
Famersville Fire	TOTAL	20,463	15.3	92,500.00	1.016363	94.01
If 65 or over, and this is your primary residence, you may be						
eligible for a Sr. Citizen exemption. You must apply by 3/1.						

Property description(s): 20 06 03

renaity/interest	Amount	Total Due
0.00	1,684.81	1,684.81
16.85	1,684.81	1,701.66
33.70	1,684.81	1,718.51
	0.00 16.85	0.00 1,684.81 16.85 1,684.81

TOTAL TAXES DUE

33.70

\$1,684.81

001159

\$1,684.81

Apply For Third Party Notification By: 12/15/2014

1,718.51

CHECK BOX [] AND RETURN ENTIRE BILL FOR RECEIPT

Bill No. 2014 TOWN & COUNTY TAXES 044200 14.004-1-4.2 RECEIVER'S STUB Town of: Freedom Pay By: 01/31/2014 **Bank Code** 0.00 1.684.81 1.684.81 School: Yorkshire/pioneer 02/28/2014 16.85 1,684.81 1,701.66 Property Address: 10952 Rte 98 TOTAL TAXES DUE

03/31/2014

Stangl Robert J 10952 Route 98 Freedom, NY 14065



1,684.81

* For Fiscal Year 01/01/2014 to 12/31/2014

* Warrant Date 12/11/2013

Bill No. Sequence No.

001160

Page No.

1026 1 of 1

MAKE CHECKS PAYABLE TO:

Freedom Tax Collector 1188 Eagle Street POB 89 Sandusky, NY 14133

716-492-0961 ext 1

TO PAY IN PERSON

1188 Eagle St Mon 9:00AM-1PM Wed 1-4PM (Jan only)

Thurs 1-4PM (Jan only) & 6-9PM

Fri 9:00AM-1PM Sat 9:00AM - Noon

Starkev Peter Starkey Mary Ann 115 Kenton Pl Hamburg, NY 14075

SWIS S/B/L ADDRESS & LEGAL DESCRIPTION & CK DIGIT

22.002-3-4.14 044200

Address: Maple Grove Rd

Town of: Freedom

School: Yorkshire/pioneer

NYS Tax & Finance School District Code:

65,000

100.00

65,000

260 - Seasonal res Roll Sect. 1 **Parcel Dimensions:** 84.70 X 296.50

Account No.

Bank Code

Estimated State Aid:

CNTY 19,991,024

TOWN 101,000

PROPERTY TAXPAYER'S BILL OF RIGHTS

The Total Assessed Value of this property is:

For more information, call your assessor at 716/492-0961

The Uniform Percentage of Value used to establish assessments in your municipality was:

The assessor estimates the Full Market Value of this property as of July 1, 2012 was:

If you feel your assessment is too high, you have the right to seek a reduction in the future. For further information, please talk to your assessor or go to www.cattco.org/real_property. Please note that the period for filing complaints on the above assessment has passed.

Value Tax Purpose Full Value Estimate Value Exemption Exemption Tax Purpose Full Value Estimate

PROPERTY TAXES Taxing Purpose	Total Tax Levy	% Change From <u>Prior Year</u>	Taxable Assessed Value or Units	Rates per \$1000 or per Unit	Tax Amount
County Tax - 2014	974,852	6.0	65,000.00	8.311893	540.27
Medicaid	572,071	-1.1	65,000.00	4.877657	317.05
Town Tax - 2014	470,669	0.5	65,000.00	4.008312	260.54
Famersville Fire TOTAL	20,463	15.3	65,000.00	1.016363	66.06
If 65 or over, and this is your primar	y residence, you may be				
eligible for a Sr. Citizen exemption.	You must apply by 3/1.				

Property description(s): 01/02 06 04

PENALTY SCHEDULE	Penalty/Interest	Amount	Total Due	TC
Due By: 01/31/2014	0.00	1,183.92	1,183.92	TC
02/28/2014	11.84	1,183.92	1,195.76	
03/31/2014	23.68	1,183.92	1,207.60	

OTAL TAXES DUE

\$1,183.92

Apply For Third Party Notification By: 12/15/2014

CHECK BOX [] AND RETURN ENTIRE BILL FOR RECEIPT

Bill No. 001160 2014 TOWN & COUNTY TAXES 044200 22.002-3-4.14 RECEIVER'S STUB Town of: Freedom Pay By: 01/31/2014 **Bank Code** 0.00 1.183.92 1.183.92 School: Yorkshire/pioneer 02/28/2014 11.84 1,183.92 1,195.76 Property Address: TOTAL TAXES DUE Maple Grove Rd 03/31/2014 1,183.92 1,207.60 23.68 \$1,183.92

Starkey Peter Starkey Mary Ann 115 Kenton Pl Hamburg, NY 14075



* For Fiscal Year 01/01/2014 to 12/31/2014

* Warrant Date 12/11/2013

Bill No. Sequence No.

16.00

001162 1027

Page No. 1 of 1

MAKE CHECKS PAYABLE TO:

Freedom Tax Collector 1188 Eagle Street POB 89 Sandusky, NY 14133

716-492-0961 ext 1

TO PAY IN PERSON

1188 Eagle St Mon 9:00AM-1PM Wed 1-4PM (Jan only)

Thurs 1-4PM (Jan only) & 6-9PM

Fri 9:00AM-1PM Sat 9:00AM - Noon

Stewart Donald E Stewart Falyn E 356 Hudson St Buffalo, NY 14201 SWIS S/B/L ADDRESS & LEGAL DESCRIPTION & CK DIGIT

13.004-1-8.1 044200

Address: 2011 Edmunds Rd

Town of: Freedom

School: Yorkshire/pioneer

NYS Tax & Finance School District Code:

27,000

100.00

27,000

312 - Vac w/imprv Roll Sect. 1

Parcel Acreage:

Account No.

Bank Code

Estimated State Aid:

CNTY 19,991,024

TOWN 101,000

PROPERTY TAXPAYER'S BILL OF RIGHTS

The Total Assessed Value of this property is:

For more information, call your assessor at 716/492-0961

The Uniform Percentage of Value used to establish assessments in your municipality was: The assessor estimates the Full Market Value of this property as of July 1, 2012 was:

If you feel your assessment is too high, you have the right to seek a reduction in the future. For further information, please talk to your assessor or go to www.cattco.org/real_property. Please note that the period for filing complaints on the above assessment has passed.

Value Tax Purpose Full Value Estimate Value Exemption Exemption Tax Purpose Full Value Estimate

PROPERTY TAXE Taxing Purpose	<u>S</u>	<u>Total Tax Levy</u>	% Change From <u>Prior Year</u>	Taxable Assessed Value or Units	Rates per \$1000 or per Unit	Tax Amount
County Tax - 2014		974,852	6.0	27,000.00	8.311893	224.42
Medicaid		572,071	-1.1	27,000.00	4.877657	131.70
Town Tax - 2014		470,669	0.5	27,000.00	4.008312	108.22
Arcade Fire	TOTAL	51,819	8.6	27,000.00	.610259	16.48
If 65 or over, and this is your primary residence, you may be						
eligible for a Sr. Citizen exemption. You must apply by 3/1.						

Property description(s): 12 06 04

PENALTY SCHEDULE	Penaity/Interest	Amount	Total Due
Due By: 01/31/2014	0.00	480.82	480.82
02/28/2014	4.81	480.82	485.63
03/31/2014	9.62	480.82	490.44

TOTAL TAXES DUE

\$480.82

Apply For Third Party Notification By: 12/15/2014

CHECK BOX [] AND RETURN ENTIRE BILL FOR RECEIPT

Bill No. 001162 2014 TOWN & COUNTY TAXES 044200 13.004-1-8.1 RECEIVER'S STUB Town of: Freedom Pay By: 01/31/2014 **Bank Code** 0.00 480.82 480.82 School: Yorkshire/pioneer 02/28/2014 4.81 480.82 485.63 Property Address: 2011 Edmunds Rd TOTAL TAXES DUE 03/31/2014 480.82 490.44 9.62 \$480.82

Stewart Donald E Stewart Falyn E 356 Hudson St Buffalo, NY 14201



* For Fiscal Year 01/01/2014 to 12/31/2014

* Warrant Date 12/11/2013

Bill No. Sequence No.

3.38

001163

Page No.

1028 1 of 1

MAKE CHECKS PAYABLE TO:

Freedom Tax Collector 1188 Eagle Street POB 89 Sandusky, NY 14133

716-492-0961 ext 1

TO PAY IN PERSON

1188 Eagle St Mon 9:00AM-1PM Wed 1-4PM (Jan only)

Thurs 1-4PM (Jan only) & 6-9PM

Fri 9:00AM-1PM Sat 9:00AM - Noon

Stewart Donald E Stewart Falyn E 356 Hudson Buffalo, NY 14201

SWIS S/B/L ADDRESS & LEGAL DESCRIPTION & CK DIGIT

13.004-1-8.2 044200

Address: 1997 Edmunds Rd

Town of: Freedom

School: Yorkshire/pioneer

NYS Tax & Finance School District Code:

13.000

100.00

13.000

312 - Vac w/imprv Roll Sect. 1

Parcel Acreage:

Account No.

Bank Code

Estimated State Aid:

CNTY 19,991,024

TOWN 101,000

PROPERTY TAXPAYER'S BILL OF RIGHTS

The Total Assessed Value of this property is:

For more information, call your assessor at 716/492-0961

The Uniform Percentage of Value used to establish assessments in your municipality was: The assessor estimates the Full Market Value of this property as of July 1, 2012 was:

If you feel your assessment is too high, you have the right to seek a reduction in the future. For further information, please talk to your assessor or go to www.cattco.org/real_property. Please note that the period for filing complaints on the above assessment has passed.

Value Tax Purpose Full Value Estimate Value Exemption Exemption Tax Purpose Full Value Estimate

PROPERTY TAX Taxing Purpose	<u>ES</u>	<u>Total Tax Levy</u>	% Change From <u>Prior Year</u>	Taxable Assessed Value or Units	Rates per \$1000 or per Unit	Tax Amount
County Tax - 2014		974,852	6.0	13,000.00	8.311893	108.05
Medicaid		572,071	-1.1	13,000.00	4.877657	63.41
Town Tax - 2014		470,669	0.5	13,000.00	4.008312	52.11
Arcade Fire	TOTAL	51,819	8.6	13,000.00	.610259	7.93
If 65 or over, and this is your primary residence, you may be						
eligible for a Sr. Citizen exemption. You must apply by 3/1.						

Property description(s): 12 06 04

Penaity/Interest	<u>Amount</u>	<u> 1 otai Due</u>
0.00	231.50	231.50
2.32	231.50	233.82
4.63	231.50	236.13
	0.00 2.32	0.00 231.50 2.32 231.50

TOTAL TAXES DUE

\$231.50

Apply For Third Party Notification By: 12/15/2014

CHECK BOX [] AND RETURN ENTIRE BILL FOR RECEIPT

Bill No. 2014 TOWN & COUNTY TAXES 001163 044200 13.004-1-8.2 RECEIVER'S STUB Town of: Freedom 231.50 Bank Code Pay By: 01/31/2014 0.00 231.50 School: Yorkshire/pioneer 02/28/2014 2.32 231.50 233.82 Property Address: 1997 Edmunds Rd TOTAL TAXES DUE 03/31/2014 236.13 4.63 231.50 \$231.50

Stewart Donald E Stewart Falyn E 356 Hudson Buffalo, NY 14201



* For Fiscal Year 01/01/2014 to 12/31/2014

* Warrant Date 12/11/2013

Bill No. Sequence No.

19.90

001164

Page No.

1029 1 of 1

MAKE CHECKS PAYABLE TO:

Freedom Tax Collector 1188 Eagle Street POB 89 Sandusky, NY 14133

716-492-0961 ext 1

TO PAY IN PERSON

1188 Eagle St Mon 9:00AM-1PM

Wed 1-4PM (Jan only)

Thurs 1-4PM (Jan only) & 6-9PM

Fri 9:00AM-1PM Sat 9:00AM - Noon

Stewart Donald E Stewart Falyn E 356 Hudson St Buffalo, NY 14201 SWIS S/B/L ADDRESS & LEGAL DESCRIPTION & CK DIGIT

13.004-1-8.3 044200

Address: 2021 Edmunds Rd

Town of: Freedom

School: Yorkshire/pioneer

NYS Tax & Finance School District Code:

33,100

100.00

33,100

312 - Vac w/imprv Roll Sect. 1

Parcel Acreage:

Account No.

Bank Code

Estimated State Aid:

CNTY 19,991,024

TOWN 101,000

PROPERTY TAXPAYER'S BILL OF RIGHTS

The Total Assessed Value of this property is:

The Uniform Percentage of Value used to establish assessments in your municipality was:

The assessor estimates the Full Market Value of this property as of July 1, 2012 was:

If you feel your assessment is too high, you have the right to seek a reduction in the future. For further information, please talk to your assessor or go to www.cattco.org/real_property. Please note that the period for filing complaints on the above assessment has passed.

Value Tax Purpose Full Value Estimate Value Exemption Exemption Tax Purpose Full Value Estimate

PROPERTY TAX Taxing Purpose	<u>ES</u>	Total Tax Levy	% Change From Prior Year	Taxable Assessed Value or Units	Rates per \$1000 or per Unit	Tax Amount
					<u></u>	
County Tax - 2014		974,852	6.0	33,100.00	8.311893	275.12
Medicaid		572,071	-1.1	33,100.00	4.877657	161.45
Town Tax - 2014		470,669	0.5	33,100.00	4.008312	132.68
Arcade Fire	TOTAL	51,819	8.6	33,100.00	.610259	20.20
If 65 or over, and this is your primary residence, you may be						
eligible for a Sr. Citizen exemption. You must apply by 3/1.						
For more informati	on, call your ass	essor at 716/492-0961				

Property description(s): 12 06 04

PENALTY SCHEDULE	Penalty/Interest	Amount	Total Due
Due By: 01/31/2014	0.00	589.45	589.45
02/28/2014	5.89	589.45	595.34
03/31/2014	11.79	589.45	601.24

TOTAL TAXES DUE

\$589.45

Apply For Third Party Notification By: 12/15/2014

CHECK BOX [] AND RETURN ENTIRE BILL FOR RECEIPT

Bill No. 001164 2014 TOWN & COUNTY TAXES 044200 13.004-1-8.3 RECEIVER'S STUB Town of: Freedom Pay By: 01/31/2014 Bank Code 0.00 589.45 589.45 School: Yorkshire/pioneer 02/28/2014 5.89 589.45 595.34 Property Address: 2021 Edmunds Rd TOTAL TAXES DUE 03/31/2014 11.79 589.45 601.24 \$589.45

Stewart Donald E Stewart Falyn E 356 Hudson St Buffalo, NY 14201



* For Fiscal Year 01/01/2014 to 12/31/2014

* Warrant Date 12/11/2013

Bill No. Sequence No.

001166

Page No.

1031 1 of 1

MAKE CHECKS PAYABLE TO:

Freedom Tax Collector 1188 Eagle Street POB 89 Sandusky, NY 14133

716-492-0961 ext 1

TO PAY IN PERSON

1188 Eagle St Mon 9:00AM-1PM Wed 1-4PM (Jan only)

Thurs 1-4PM (Jan only) & 6-9PM

Fri 9:00AM-1PM Sat 9:00AM - Noon

Lukas Properties LP 1675 Siloam Rd Delevan, NY 14042

SWIS S/B/L ADDRESS & LEGAL DESCRIPTION & CK DIGIT

22.002-3-11.2 044200 Address: Maple Grove Rd

Town of: Freedom

School: Yorkshire/pioneer

NYS Tax & Finance School District Code: 270 - Mfg housing Roll Sect. 1

Parcel Dimensions: 100.00 X 145.00

Account No. 1210

Bank Code

Estimated State Aid:

CNTY 19,991,024

TOWN 101,000

PROPERTY TAXPAYER'S BILL OF RIGHTS

The Total Assessed Value of this property is:

For more information, call your assessor at 716/492-0961

The Uniform Percentage of Value used to establish assessments in your municipality was: The assessor estimates the Full Market Value of this property as of July 1, 2012 was:

If you feel your assessment is too high, you have the right to seek a reduction in the future. For further information, please talk to your assessor or go to www.cattco.org/real_property. Please note that the period for filing complaints on the above assessment has passed.

Value Tax Purpose Full Value Estimate Exemption

Value Exemption Tax Purpose Full Value Estimate

13,600

100.00

13,600

PROPERTY TAXE	<u>S</u>		% Change From	Taxable Assessed Value or Units	Rates per \$1000			
Taxing Purpose		Total Tax Levy	Prior Year		or per Unit	Tax Amount		
County Tax - 2014		974,852	6.0	13,600.00	8.311893	113.04		
Medicaid		572,071	-1.1	13,600.00	4.877657	66.34		
Town Tax - 2014		470,669	0.5	13,600.00	4.008312	54.51		
Famersville Fire	TOTAL	20,463	15.3	13,600.00	1.016363	13.82		
If 65 or over, and this	s is your prima	ry residence, you may be						
eligible for a Sr. Citiz	eligible for a Sr. Citizen exemption. You must apply by 3/1.							

Property description(s): 01 06 04

renaity/interest	Amount	Total Due
0.00	247.71	247.71
2.48	247.71	250.19
4.95	247.71	252.66
	2.48	0.00 247.71 2.48 247.71

TOTAL TAXES DUE

\$247.71

Apply For Third Party Notification By: 12/15/2014

CHECK BOX [] AND RETURN ENTIRE BILL FOR RECEIPT

Bill No. 2014 TOWN & COUNTY TAXES 001166 044200 22.002-3-11.2 RECEIVER'S STUB Freedom Town of: Pay By: 01/31/2014 **Bank Code** 0.00 247.71 247.71 School: Yorkshire/pioneer 02/28/2014 2.48 247.71 250.19 Property Address: Maple Grove Rd TOTAL TAXES DUE 03/31/2014 4.95 247.71 252.66 \$247.71

Lukas Properties LP 1675 Siloam Rd Delevan, NY 14042



* For Fiscal Year 01/01/2014 to 12/31/2014

* Warrant Date 12/11/2013

Bill No. Sequence No.

001167

Page No.

1033 1 of 1

MAKE CHECKS PAYABLE TO:

Freedom Tax Collector 1188 Eagle Street POB 89 Sandusky, NY 14133

716-492-0961 ext 1

TO PAY IN PERSON

1188 Eagle St Mon 9:00AM-1PM Wed 1-4PM (Jan only)

Thurs 1-4PM (Jan only) & 6-9PM

Fri 9:00AM-1PM Sat 9:00AM - Noon

Lucas Properties LP 1675 Siloam rd Delevan, NY 14042

SWIS S/B/L ADDRESS & LEGAL DESCRIPTION & CK DIGIT

22.002-3-11.3 044200 Address: Maple Grove Rd

Town of: Freedom

School: Yorkshire/pioneer

NYS Tax & Finance School District Code:

13,200

100.00

270 - Mfg housing Roll Sect. 1 **Parcel Dimensions:** 100.00 X 145.00

Account No. 1211

Bank Code

Estimated State Aid:

CNTY 19,991,024

TOWN 101,000

PROPERTY TAXPAYER'S BILL OF RIGHTS

The Total Assessed Value of this property is:

For more information, call your assessor at 716/492-0961

The Uniform Percentage of Value used to establish assessments in your municipality was:

The assessor estimates the Full Market Value of this property as of July 1, 2012 was:

13,200 If you feel your assessment is too high, you have the right to seek a reduction in the future. For further information, please talk to your assessor or go to www.cattco.org/real_property. Please note that the period for filing complaints

on the above assessment has passed. Value Tax Purpose Full Value Estimate Value Exemption Exemption Tax Purpose Full Value Estimate

PROPERTY TAXES Taxing Purpose	<u>Total Tax Levy</u>	% Change From <u>Prior Year</u>	Taxable Assessed Value or Units	Rates per \$1000 or per Unit	Tax Amount
County Tax - 2014	974,852	6.0	13,200.00	8.311893	109.72
Medicaid	572,071	-1.1	13,200.00	4.877657	64.39
Town Tax - 2014	470,669	0.5	13,200.00	4.008312	52.91
Famersville Fire TOTAL	20,463	15.3	13,200.00	1.016363	13.42
If 65 or over, and this is your prima	ary residence, you may be				
eligible for a Sr. Citizen exemption	. You must apply by 3/1.				

Property description(s): 01 06 04

PENALTY SCHEDULE	Penalty/Interest	<u>Amount</u>	Total Due
Due By: 01/31/2014	0.00	240.44	240.44
02/28/2014	2.40	240.44	242.84
03/31/2014	4.81	240.44	245.25

TOTAL TAXES DUE

\$240.44

Apply For Third Party Notification By: 12/15/2014

CHECK BOX [] AND RETURN ENTIRE BILL FOR RECEIPT

Bill No. 001167 2014 TOWN & COUNTY TAXES 044200 22.002-3-11.3 RECEIVER'S STUB Town of: Freedom Pay By: 01/31/2014 **Bank Code** 0.00 240.44 240.44 School: Yorkshire/pioneer 02/28/2014 2.40 240.44 242.84 Property Address: Maple Grove Rd TOTAL TAXES DUE 240.44 03/31/2014 4.81 245.25 \$240.44

Lucas Properties LP 1675 Siloam rd Delevan, NY 14042



* For Fiscal Year 01/01/2014 to 12/31/2014

* Warrant Date 12/11/2013

Bill No. Sequence No.

001168

Page No.

1035 1 of 1

MAKE CHECKS PAYABLE TO:

Freedom Tax Collector 1188 Eagle Street POB 89 Sandusky, NY 14133

716-492-0961 ext 1

TO PAY IN PERSON

1188 Eagle St Mon 9:00AM-1PM Wed 1-4PM (Jan only)

Thurs 1-4PM (Jan only) & 6-9PM

Fri 9:00AM-1PM Sat 9:00AM - Noon

Lukas Properties Lp 1675 Siloam Rd Delevan, NY 14042

SWIS S/B/L ADDRESS & LEGAL DESCRIPTION & CK DIGIT

22.002-3-11.4 044200

Address: 10032 Maple Grove Rd

Town of: Freedom

School: Yorkshire/pioneer

NYS Tax & Finance School District Code:

14.300

100.00

14.300

270 - Mfg housing Roll Sect. 1 **Parcel Dimensions:** 100.00 X 145.00

Account No. 1212

Bank Code

Estimated State Aid:

CNTY 19,991,024

TOWN 101,000

PROPERTY TAXPAYER'S BILL OF RIGHTS

The Total Assessed Value of this property is:

The Uniform Percentage of Value used to establish assessments in your municipality was:

The assessor estimates the Full Market Value of this property as of July 1, 2012 was:

If you feel your assessment is too high, you have the right to seek a reduction in the future. For further information, please talk to your assessor or go to www.cattco.org/real_property. Please note that the period for filing complaints

on the above assessment has passed.

Exemption	Value	Tax Purpose	Full Value Estimate	Exemption	Value	Tax Purpose	Full Value Estimate
Exchiption	V arac	Tax Turpose	I dil Valde Estillate	Excliption	v aruc	Tax Turpose	Tull value Estillate

PROPERTY TAXES Taxing Purpose	Total Tax Levy	% Change From Prior Year	Taxable Assessed Value or Units	Rates per \$1000 or per Unit	Tax Amount
Tuning Turpose	Total Tax Devy	THOI TEM		or per cine	Tux minount
County Tax - 2014	974,852	6.0	14,300.00	8.311893	118.86
Medicaid	572,071	-1.1	14,300.00	4.877657	69.75
Town Tax - 2014	470,669	0.5	14,300.00	4.008312	57.32
Famersville Fire TOT.	AL 20,463	15.3	14,300.00	1.016363	14.53
If 65 or over, and this is your primary residence, you may be					
eligible for a Sr. Citizen exemption. You must apply by 3/1.					
For more information, call yo	our assessor at 716/492-0961				

Property description(s): 01 06 04

renaity/interest	Amount	Total Due
0.00	260.46	260.46
2.60	260.46	263.06
5.21	260.46	265.67
	0.00 2.60	0.00 260.46 2.60 260.46

TOTAL TAXES DUE

\$260.46

Apply For Third Party Notification By: 12/15/2014

CHECK BOX [] AND RETURN ENTIRE BILL FOR RECEIPT

Bill No. 001168 2014 TOWN & COUNTY TAXES 044200 22.002-3-11.4 RECEIVER'S STUB Town of: Freedom Pay By: 01/31/2014 **Bank Code** 0.00 260.46 260.46 School: Yorkshire/pioneer 02/28/2014 2.60 260.46 263.06 Property Address: 10032 Maple Grove Rd TOTAL TAXES DUE 03/31/2014 260.46 265.67 5.21 \$260.46

Lukas Properties Lp 1675 Siloam Rd Delevan, NY 14042



* For Fiscal Year 01/01/2014 to 12/31/2014

* Warrant Date 12/11/2013

Bill No. Sequence No.

001169 1036

Page No. 1 of 1

MAKE CHECKS PAYABLE TO:

Freedom Tax Collector 1188 Eagle Street POB 89 Sandusky, NY 14133

716-492-0961 ext 1

TO PAY IN PERSON

1188 Eagle St Mon 9:00AM-1PM

Wed 1-4PM (Jan only)

Thurs 1-4PM (Jan only) & 6-9PM

Fri 9:00AM-1PM Sat 9:00AM - Noon

Stifter Lorenz-Caroline 1675 Siloam Rd Delevan, NY 14042

SWIS S/B/L ADDRESS & LEGAL DESCRIPTION & CK DIGIT

22.002-3-11.1 044200

Address: 1675 Siloam Rd

Town of: Freedom

Yorkshire/pioneer School:

NYS Tax & Finance School District Code:

206,800

100.00

206,800

280 - Res Multiple Roll Sect. 1

Parcel Acreage: Account No.

Bank Code

CNTY 19,991,024 **Estimated State Aid:**

52.00

TOWN 101,000

PROPERTY TAXPAYER'S BILL OF RIGHTS

The Total Assessed Value of this property is:

The Uniform Percentage of Value used to establish assessments in your municipality was:

The assessor estimates the Full Market Value of this property as of July 1, 2012 was:

If you feel your assessment is too high, you have the right to seek a reduction in the future. For further information, please talk to your assessor or go to www.cattco.org/real_property. Please note that the period for filing complaints

on the above assessment has passed.

Value Tax Purpose Full Value Estimate Value Exemption Exemption Tax Purpose Full Value Estimate

PROPERTY TAXE	<u>S</u>		% Change From	Taxable Assessed Value or Units	Rates per \$1000	
Taxing Purpose		Total Tax Levy	Prior Year		or per Unit	Tax Amount
County Tax - 2014		974,852	6.0	206,800.00	8.311893	1,718.90
Medicaid		572,071	-1.1	206,800.00	4.877657	1,008.70
Town Tax - 2014		470,669	0.5	206,800.00	4.008312	828.92
Famersville Fire	TOTAL	20,463	15.3	206,800.00	1.016363	210.18
If 65 or over, and this is your primary residence, you may be						
eligible for a Sr. Citiz	zen exemption.	You must apply by 3/1.				

Property description(s): 01 06 04 2 Trailers

For more information, call your assessor at 716/492-0961

PENALTY SCHEDULE	Penalty/Interest	<u>Amount</u>	Total Due
Due By: 01/31/2014	0.00	3,766.70	3,766.70
02/28/2014	37.67	3,766.70	3,804.37
03/31/2014	75.33	3,766.70	3,842.03

TOTAL TAXES DUE

\$3,766.70

001169

\$3,766.70

044200 22.002-3-11.1

TOTAL TAXES DUE

Bill No.

Bank Code

Apply For Third Party Notification By: 12/15/2014

3,842.03

CHECK BOX [] AND RETURN ENTIRE BILL FOR RECEIPT

2014 TOWN & COUNTY TAXES RECEIVER'S STUB Town of: Freedom Pay By: 01/31/2014 0.00 3,766,70 3,766,70 School: Yorkshire/pioneer 02/28/2014 37.67 3,766.70 3,804.37

Property Address: 1675 Siloam Rd 03/31/2014 75.33 3,766.70

Stifter Lorenz-Caroline 1675 Siloam Rd Delevan, NY 14042

* For Fiscal Year 01/01/2014 to 12/31/2014

* Warrant Date 12/11/2013

Bill No. Sequence No.

001171 1037

Page No.

1 of 1

MAKE CHECKS PAYABLE TO:

Freedom Tax Collector 1188 Eagle Street POB 89 Sandusky, NY 14133

716-492-0961 ext 1

TO PAY IN PERSON

1188 Eagle St Mon 9:00AM-1PM Wed 1-4PM (Jan only)

Thurs 1-4PM (Jan only) & 6-9PM

Fri 9:00AM-1PM Sat 9:00AM - Noon

Stiles Sharon A Esposito Rodney 1384 Eagle St Arcade, NY 14009

SWIS S/B/L ADDRESS & LEGAL DESCRIPTION & CK DIGIT

14.005-1-42 044200 Address: 1380 Eagle St Town of: Freedom

School: Yorkshire/pioneer

NYS Tax & Finance School District Code:

75,000

100.00

75,000

280 - Res Multiple Roll Sect. 1 **Parcel Dimensions:** 165.00 X 90.00

Account No.

Bank Code

Estimated State Aid:

CNTY 19,991,024

TOWN 101,000

PROPERTY TAXPAYER'S BILL OF RIGHTS

The Total Assessed Value of this property is:

The Uniform Percentage of Value used to establish assessments in your municipality was:

The assessor estimates the Full Market Value of this property as of July 1, 2012 was:

If you feel your assessment is too high, you have the right to seek a reduction in the future. For further information, please talk to your assessor or go to www.cattco.org/real_property. Please note that the period for filing complaints

on the above assessment has passed.

eligible for a Sr. Citizen exemption. You must apply by 3/1. For more information, call your assessor at 716/492-0961

Value Tax Purpose Full Value Estimate Value Exemption Exemption Tax Purpose Full Value Estimate Cvet C/t 18,750 COUNTY/TOWN 18,750

PROPERTY TAX Taxing Purpose	<u>ES</u>	Total Tax Levy	% Change From <u>Prior Year</u>	Taxable Assessed Value or Units	Rates per \$1000 or per Unit	Tax Amount	
County Tax - 2014		974,852	6.0	56,250.00	8.311893	467.54	
Medicaid		572,071	-1.1	56,250.00	4.877657	274.37	
Town Tax - 2014		470,669	0.5	56,250.00	4.008312	225.47	
School Relevy						689.58	
Arcade Fire	TOTAL	51,819	8.6	75,000.00	.610259	45.77	
Light	TOTAL	2,500	0.0	75,000.00	.245637	18.42	
If 65 or over, and this is your primary residence, you may be							

Property description(s): 38 06 03

PENALTY SCHEDULE		Penalty/Interest	<u>Amount</u>	Total Due
Due By: (01/31/2014	0.00	1,721.15	1,721.15
(02/28/2014	17.21	1,721.15	1,738.36
(03/31/2014	34.42	1,721.15	1,755.57

TOTAL TAXES DUE

\$1,721.15

Apply For Third Party Notification By: 12/15/2014

CHECK BOX [] AND RETURN ENTIRE BILL FOR RECEIPT

Bill No. 001171 2014 TOWN & COUNTY TAXES 044200 RECEIVER'S STUB 14.005-1-42 Town of: Freedom Pay By: 01/31/2014 **Bank Code** 0.00 1.721.15 1.721.15 School: Yorkshire/pioneer 02/28/2014 17.21 1,721.15 1,738.36 Property Address: 1380 Eagle St TOTAL TAXES DUE 03/31/2014 34.42 1,721.15 1,755.57 \$1,721.15

Stiles Sharon A Esposito Rodney 1384 Eagle St Arcade, NY 14009



* For Fiscal Year 01/01/2014 to 12/31/2014

* Warrant Date 12/11/2013

Bill No. Sequence No.

001172 1038

Page No.

1 of 1

MAKE CHECKS PAYABLE TO:

Freedom Tax Collector 1188 Eagle Street POB 89 Sandusky, NY 14133

716-492-0961 ext 1

TO PAY IN PERSON

1188 Eagle St Mon 9:00AM-1PM Wed 1-4PM (Jan only)

Thurs 1-4PM (Jan only) & 6-9PM

Fri 9:00AM-1PM Sat 9:00AM - Noon

Stone Elizabeth W 255 Parkside Ave Buffalo, NY 14214

SWIS S/B/L ADDRESS & LEGAL DESCRIPTION & CK DIGIT

6.004-1-29 044200

Address: 11700 Scotch Rd

Town of: Freedom

Yorkshire/pioneer School:

NYS Tax & Finance School District Code:

55,000

260 - Seasonal res Roll Sect. 1 200.00 X 390.00

Parcel Dimensions:

Account No.

Bank Code

Estimated State Aid:

CNTY 19,991,024

TOWN 101,000

PROPERTY TAXPAYER'S BILL OF RIGHTS

The Total Assessed Value of this property is:

The Uniform Percentage of Value used to establish assessments in your municipality was:

The assessor estimates the Full Market Value of this property as of July 1, 2012 was:

100.00 55,000

If you feel your assessment is too high, you have the right to seek a reduction in the future. For further information, please talk to your assessor or go to www.cattco.org/real_property. Please note that the period for filing complaints

on the above assessment has passed.

For more information, call your assessor at 716/492-0961

Value Tax Purpose Full Value Estimate Value Exemption Exemption Tax Purpose Full Value Estimate

PROPERTY TAX Taxing Purpose	KES	Total Tax Levy	% Change From <u>Prior Year</u>	Taxable Assessed Value or Units	Rates per \$1000 or per Unit	Tax Amount
County Tax - 2014	1	974,852	6.0	55,000.00	8.311893	457.15
Medicaid		572,071	-1.1	55,000.00	4.877657	268.27
Town Tax - 2014		470,669	0.5	55,000.00	4.008312	220.46
Arcade Fire	TOTAL	51,819	8.6	55,000.00	.610259	33.56
If 65 or over, and this is your primary residence, you may be						
eligible for a Sr. C	itizen exemption.	You must apply by 3/1.				

Property description(s): 07 06 03 Blooming Hill Sd Lot 47

PENALTY SCHEDULE	Penaity/Interest	<u>Amount</u>	Total Due
Due By: 01/31/2014	0.00	979.44	979.44
02/28/2014	9.79	979.44	989.23
03/31/2014	19.59	979.44	999.03

TOTAL TAXES DUE

\$979,44

Apply For Third Party Notification By: 12/15/2014

CHECK BOX [] AND RETURN ENTIRE BILL FOR RECEIPT

Bill No. 001172 2014 TOWN & COUNTY TAXES RECEIVER'S STUB 044200 6.004-1-29 Town of: Freedom Pay By: 01/31/2014 **Bank Code** 0.00 979.44 979.44 School: Yorkshire/pioneer 02/28/2014 9.79 979.44 989.23 Property Address: 11700 Scotch Rd TOTAL TAXES DUE 979.44 03/31/2014 19.59 999.03 \$979.44

Stone Elizabeth W 255 Parkside Ave Buffalo, NY 14214



* For Fiscal Year 01/01/2014 to 12/31/2014

* Warrant Date 12/11/2013

Bill No. Sequence No.

001173 1039 1 of 1

Page No.

MAKE CHECKS PAYABLE TO: TO PAY IN PERSON

Freedom Tax Collector 1188 Eagle Street POB 89 Sandusky, NY 14133

716-492-0961 ext 1

1188 Eagle St Mon 9:00AM-1PM Wed 1-4PM (Jan only)

Thurs 1-4PM (Jan only) & 6-9PM

Fri 9:00AM-1PM Sat 9:00AM - Noon

Storms Gordon A Storms Karen

994 Eagle St

Arcade, NY 14009-9402

SWIS S/B/L ADDRESS & LEGAL DESCRIPTION & CK DIGIT

6.003-5-17.1 044200 Address: 994 Eagle St Town of: Freedom

School: Yorkshire/pioneer

NYS Tax & Finance School District Code:

246,000

100.00

280 - Res Multiple Roll Sect. 1

Parcel Acreage: 149.00 Account No. 0567

Bank Code

Estimated State Aid:

CNTY 19,991,024

TOWN 101,000

PROPERTY TAXPAYER'S BILL OF RIGHTS

The Total Assessed Value of this property is:

The Uniform Percentage of Value used to establish assessments in your municipality was: The assessor estimates the Full Market Value of this property as of July 1, 2012 was:

246,000 If you feel your assessment is too high, you have the right to seek a reduction in the future. For further information, please talk to your assessor or go to www.cattco.org/real_property. Please note that the period for filing complaints

on the above assessment has passed.

For more information, call your assessor at 716/492-0961

Value Tax Purpose Full Value Estimate Value Exemption Exemption Tax Purpose Full Value Estimate

PROPERTY TAXES Taxing Purpose	<u>Total Tax Levy</u>	% Change From <u>Prior Year</u>	Taxable Assessed Value or Units	Rates per \$1000 or per Unit	Tax Amount	
County Tax - 2014	974,852	6.0	246,000.00	8.311893	2,044.73	
Medicaid	572,071	-1.1	246,000.00	4.877657	1,199.90	
Town Tax - 2014	470,669	0.5	246,000.00	4.008312	986.04	
Arcade Fire TOTA	AL 51,819	8.6	246,000.00	.610259	150.12	
If 65 or over, and this is your	primary residence, you may be					
eligible for a Sr. Citizen exemption. You must apply by 3/1.						

Property description(s): 31 06 03

Penaity/Interest	Amount	<u> 1 otai Due</u>
0.00	4,380.79	4,380.79
43.81	4,380.79	4,424.60
87.62	4,380.79	4,468.41
	0.00 43.81	0.00 4,380.79 43.81 4,380.79

TOTAL TAXES DUE

\$4,380.79

Apply For Third Party Notification By: 12/15/2014

994 Eagle St

CHECK BOX [] AND RETURN ENTIRE BILL FOR RECEIPT

2014 TOWN & COUNTY TAXES RECEIVER'S STUB Freedom Town of: Pay By: 01/31/2014 0.00 4,380.79 4.380.79 School: Yorkshire/pioneer

Bank Code 02/28/2014 43.81 4,380.79 4,424.60 TOTAL TAXES DUE 03/31/2014 87.62 4,380.79 4,468.41

\$4,380.79

044200 6.003-5-17.1

001173

Bill No.

Storms Gordon A Storms Karen 994 Eagle St Arcade, NY 14009-9402

Property Address:



* For Fiscal Year 01/01/2014 to 12/31/2014

* Warrant Date 12/11/2013

Bill No. Sequence No.

Page No.

001174

1 of 1

1040

MAKE CHECKS PAYABLE TO:

Freedom Tax Collector 1188 Eagle Street POB 89

Sandusky, NY 14133

716-492-0961 ext 1

TO PAY IN PERSON

1188 Eagle St Mon 9:00AM-1PM

Wed 1-4PM (Jan only)

Thurs 1-4PM (Jan only) & 6-9PM

Fri 9:00AM-1PM Sat 9:00AM - Noon

Stratton Barry Stratton Darlene L 7 Cathedral Ct

West Seneca, NY 14224

SWIS S/B/L ADDRESS & LEGAL DESCRIPTION & CK DIGIT

6.004-1-43.1 044200

Address: 11763 North Rd

Town of: Freedom

Yorkshire/pioneer School:

NYS Tax & Finance School District Code:

91,500

100.00

91,500

270 - Mfg housing Roll Sect. 1

Parcel Acreage:

Account No.

Bank Code

CNTY 19,991,024 **Estimated State Aid:**

46.20

TOWN 101,000

PROPERTY TAXPAYER'S BILL OF RIGHTS

The Total Assessed Value of this property is:

The Uniform Percentage of Value used to establish assessments in your municipality was:

The assessor estimates the Full Market Value of this property as of July 1, 2012 was:

If you feel your assessment is too high, you have the right to seek a reduction in the future. For further information, please talk to your assessor or go to www.cattco.org/real_property. Please note that the period for filing complaints

on the above assessment has passed.

For more information, call your assessor at 716/492-0961

Value Tax Purpose Full Value Estimate Value Exemption Exemption Tax Purpose Full Value Estimate

PROPERTY TAX Taxing Purpose	<u>ES</u>	Total Tax Levy	% Change From <u>Prior Year</u>	Taxable Assessed Value or Units	Rates per \$1000 or per Unit	Tax Amount
County Tax - 2014		974,852	6.0	91,500.00	8.311893	760.54
Medicaid		572,071	-1.1	91,500.00	4.877657	446.31
Town Tax - 2014		470,669	0.5	91,500.00	4.008312	366.76
Arcade Fire	TOTAL	51,819	8.6	91,500.00	.610259	55.84
If 65 or over, and th	nis is your prima	ry residence, you may be				
eligible for a Sr. Cit	tizen exemption.	You must apply by 3/1.				

Property description(s): 15/16 06 03

Penalty/Interest	<u>Amount</u>	Total Due
0.00	1,629.45	1,629.45
16.29	1,629.45	1,645.74
32.59	1,629.45	1,662.04
	0.00 16.29	0.00 1,629.45 16.29 1,629.45

TOTAL TAXES DUE

\$1,629.45

Apply For Third Party Notification By: 12/15/2014

CHECK BOX [] AND RETURN ENTIRE BILL FOR RECEIPT

Bill No. 001174 2014 TOWN & COUNTY TAXES 044200 6.004-1-43.1 RECEIVER'S STUB Town of: Freedom Pay By: 01/31/2014 **Bank Code** 0.00 1.629.45 1,629,45 School: Yorkshire/pioneer 02/28/2014 16.29 1,629.45 1,645.74 Property Address: 11763 North Rd TOTAL TAXES DUE 03/31/2014 32.59 1.629.45 1,662.04 \$1,629.45

Stratton Barry Stratton Darlene L 7 Cathedral Ct West Seneca, NY 14224



* For Fiscal Year 01/01/2014 to 12/31/2014

* Warrant Date 12/11/2013

Bill No. Sequence No.

4.80

001175

Page No.

1041 1 of 1

MAKE CHECKS PAYABLE TO:

Freedom Tax Collector 1188 Eagle Street POB 89 Sandusky, NY 14133

716-492-0961 ext 1

TO PAY IN PERSON

1188 Eagle St Mon 9:00AM-1PM

Wed 1-4PM (Jan only)

Thurs 1-4PM (Jan only) & 6-9PM

Fri 9:00AM-1PM Sat 9:00AM - Noon

Stromecki Daniel Kanner Nichole 1758 Edmunds Rd Freedom, NY 14065

SWIS S/B/L ADDRESS & LEGAL DESCRIPTION & CK DIGIT

14.003-1-38.1 044200

Address: 1758 Edmunds Rd

Town of: Freedom

Yorkshire/pioneer School:

NYS Tax & Finance School District Code:

123,500

100.00

123,500

210 - 1 Family Res Roll Sect. 1

Parcel Acreage:

Account No.

Bank Code

Estimated State Aid:

CNTY 19,991,024

TOWN 101,000

PROPERTY TAXPAYER'S BILL OF RIGHTS

The Total Assessed Value of this property is:

The Uniform Percentage of Value used to establish assessments in your municipality was:

The assessor estimates the Full Market Value of this property as of July 1, 2012 was:

If you feel your assessment is too high, you have the right to seek a reduction in the future. For further information, please talk to your assessor or go to www.cattco.org/real_property. Please note that the period for filing complaints

on the above assessment has passed.

For more information, call your assessor at 716/492-0961

Value Tax Purpose Full Value Estimate Value Exemption Exemption Tax Purpose Full Value Estimate

PROPERTY TAXES Taxing Purpose		Total Tax Levy	% Change From <u>Prior Year</u>	Taxable Assessed Value or Units	Rates per \$1000 or per Unit	Tax Amount
County Tax - 2014		974,852	6.0	123,500.00	8.311893	1,026.52
Medicaid		572,071	-1.1	123,500.00	4.877657	602.39
Town Tax - 2014		470,669	0.5	123,500.00	4.008312	495.03
Arcade Fire	TOTAL	51,819	8.6	123,500.00	.610259	75.37
If 65 or over, and this is	s your primar	y residence, you may be				
eligible for a Sr. Citizen exemption. You must apply by 3/1.						

Property description(s): 04/05 06 04

renaity/interest	Amount	10tai Due
0.00	2,199.31	2,199.31
21.99	2,199.31	2,221.30
43.99	2,199.31	2,243.30
	21.99	0.00 2,199.31 21.99 2,199.31

TOTAL TAXES DUE

\$2,199.31

Apply For Third Party Notification By: 12/15/2014

CHECK BOX [] AND RETURN ENTIRE BILL FOR RECEIPT

Bill No. 2014 TOWN & COUNTY TAXES 001175 044200 14.003-1-38.1 RECEIVER'S STUB Town of: Freedom Pay By: 01/31/2014 **Bank Code** 0.00 2.199.31 2.199.31 School: Yorkshire/pioneer 02/28/2014 21.99 2,199.31 2,221.30 Property Address: 1758 Edmunds Rd TOTAL TAXES DUE 03/31/2014 43.99 2,199.31 2,243.30 \$2,199.31

Stromecki Daniel Kanner Nichole 1758 Edmunds Rd Freedom, NY 14065



* For Fiscal Year 01/01/2014 to 12/31/2014

* Warrant Date 12/11/2013

Bill No. Sequence No.

001176 1043

Page No.

1 of 1

MAKE CHECKS PAYABLE TO:

Freedom Tax Collector 1188 Eagle Street POB 89 Sandusky, NY 14133

716-492-0961 ext 1

TO PAY IN PERSON

1188 Eagle St Mon 9:00AM-1PM Wed 1-4PM (Jan only)

Thurs 1-4PM (Jan only) & 6-9PM

Fri 9:00AM-1PM Sat 9:00AM - Noon

Stromecki Mark, Jr 1591 Green Rd Freedom, NY 14065

SWIS S/B/L ADDRESS & LEGAL DESCRIPTION & CK DIGIT

14.001-1-5.5 044200 Address: 1591 Green Rd Town of: Freedom

Yorkshire/pioneer School:

NYS Tax & Finance School District Code:

99,300

100.00

99,300

210 - 1 Family Res Roll Sect. 1 Parcel Acreage: 5.00

Account No.

Bank Code

Estimated State Aid:

CNTY 19,991,024

TOWN 101,000

PROPERTY TAXPAYER'S BILL OF RIGHTS

The Total Assessed Value of this property is:

The Uniform Percentage of Value used to establish assessments in your municipality was: The assessor estimates the Full Market Value of this property as of July 1, 2012 was:

If you feel your assessment is too high, you have the right to seek a reduction in the future. For further information, please talk to your assessor or go to www.cattco.org/real_property. Please note that the period for filing complaints

on the above assessment has passed.

Exemption	<u>Value</u>	Tax Purpose	Full Value Estimate	<u>Exemption</u>	<u>Value</u>	Tax Purpose	Full Value Estimate

PROPERTY TAX Taxing Purpose	<u>ES</u>	Total Tax Levy	% Change From Prior Year	Taxable Assessed Value or Units	Rates per \$1000 or per Unit	Tax Amount	
County Tax - 2014		974.852	6.0	99.300.00	8.311893	825.37	
•		,		,			
Medicaid		572,071	-1.1	99,300.00	4.877657	484.35	
Town Tax - 2014		470,669	0.5	99,300.00	4.008312	398.03	
Arcade Fire	TOTAL	51,819	8.6	99,300.00	.610259	60.60	
If 65 or over, and this is your primary residence, you may be							
eligible for a Sr. Citizen exemption. You must apply by 3/1.							
For more information	on, call your ass	essor at 716/492-0961					

Property description(s): 06 06 03

ULE <u>Penaity/Interest</u>	Amount	<u> 1 otai Due</u>
0.00	1,768.35	1,768.35
17.68	1,768.35	1,786.03
35.37	1,768.35	1,803.72
	0.00 17.68	0.00 1,768.35 17.68 1,768.35

TOTAL TAXES DUE

\$1,768.35

Apply For Third Party Notification By: 12/15/2014

CHECK BOX [] AND RETURN ENTIRE BILL FOR RECEIPT

Bill No. 001176 2014 TOWN & COUNTY TAXES 044200 14.001-1-5.5 RECEIVER'S STUB Town of: Freedom Pay By: 01/31/2014 **Bank Code** 0.00 1.768.35 1.768.35 School: Yorkshire/pioneer 02/28/2014 17.68 1,768.35 1,786.03 Property Address: 1591 Green Rd TOTAL TAXES DUE 03/31/2014 1,768.35 1,803.72 35.37 \$1,768.35

Stromecki Mark, Jr 1591 Green Rd Freedom, NY 14065



* For Fiscal Year 01/01/2014 to 12/31/2014

* Warrant Date 12/11/2013

Bill No. Sequence No.

001177 1044

Page No.

1 of 1

MAKE CHECKS PAYABLE TO:

Freedom Tax Collector 1188 Eagle Street POB 89 Sandusky, NY 14133

716-492-0961 ext 1

TO PAY IN PERSON

1188 Eagle St Mon 9:00AM-1PM

Wed 1-4PM (Jan only)

Thurs 1-4PM (Jan only) & 6-9PM

Fri 9:00AM-1PM Sat 9:00AM - Noon

Stromecki Robert 10681 E County Line Rd Freedom, NY 14065

SWIS S/B/L ADDRESS & LEGAL DESCRIPTION & CK DIGIT

14.004-1-18.2 044200

Address: Baird & County Line Rd

Town of: Freedom Cuba-Rush Cent School:

NYS Tax & Finance School District Code:

322 - Rural vac>10 Roll Sect. 1

61.50

Parcel Acreage:

Account No.

Estimated State Aid:

Bank Code

CNTY 19,991,024

TOWN 101,000

PROPERTY TAXPAYER'S BILL OF RIGHTS

The Total Assessed Value of this property is:

53,800 The Uniform Percentage of Value used to establish assessments in your municipality was: 100.00 The assessor estimates the Full Market Value of this property as of July 1, 2012 was: 53,800

If you feel your assessment is too high, you have the right to seek a reduction in the future. For further information, please talk to your assessor or go to www.cattco.org/real_property. Please note that the period for filing complaints

on the above assessment has passed.

on the above assessment has passed.								
Exemption	<u>Value</u>	Tax Purpose	Full Value Estimate	Exemption	<u>Value</u>	Tax Purpose	Full Value Estimate	

PROPERTY TAXES Taxing Purpose	Total Tax Levy	% Change From <u>Prior Year</u>	Taxable Assessed Value or Units	Rates per \$1000 or per Unit	Tax Amount			
County Tax - 2014	974,852	6.0	53,800.00	8.311893	447.18			
Medicaid	572,071	-1.1	53,800.00	4.877657	262.42			
Town Tax - 2014	470,669	0.5	53,800.00	4.008312	215.65			
Arcade Fire TOTA	L 51,819	8.6	53,800.00	.610259	32.83			
If 65 or over, and this is your	primary residence, you may be							
eligible for a Sr. Citizen exemption. You must apply by 3/1.								
For more information, call yo	For more information, call your assessor at 716/492-0961							

Property description(s): 03 06 03

Penalty/Interest	<u>Amount</u>	Total Due
0.00	958.08	958.08
9.58	958.08	967.66
19.16	958.08	977.24
	0.00 9.58	0.00 958.08 9.58 958.08

TOTAL TAXES DUE

\$958.08

Apply For Third Party Notification By: 12/15/2014

CHECK BOX [] AND RETURN ENTIRE BILL FOR RECEIPT

Bill No. 001177 2014 TOWN & COUNTY TAXES 044200 14.004-1-18.2 RECEIVER'S STUB Freedom Town of: 958.08 Bank Code Pay By: 01/31/2014 0.00 958.08 School: Cuba-Rush Cent 02/28/2014 9.58 958.08 967.66 Property Address: TOTAL TAXES DUE Baird & County Line Rd 19.16 03/31/2014 958.08 977.24 \$958.08

Stromecki Robert 10681 E County Line Rd Freedom, NY 14065



* For Fiscal Year 01/01/2014 to 12/31/2014

* Warrant Date 12/11/2013

Bill No. Sequence No.

001178

Page No.

1045 1 of 1

MAKE CHECKS PAYABLE TO:

Freedom Tax Collector 1188 Eagle Street POB 89 Sandusky, NY 14133

716-492-0961 ext 1

TO PAY IN PERSON

1188 Eagle St Mon 9:00AM-1PM

Wed 1-4PM (Jan only)

Thurs 1-4PM (Jan only) & 6-9PM Fri 9:00AM-1PM Sat 9:00AM - Noon

Stromecki Robert 10681 E County Line Rd Freedom, NY 14065

SWIS S/B/L ADDRESS & LEGAL DESCRIPTION & CK DIGIT

14.004-1-18.9 044200

Address: 10681 E County Line Rd

Town of: Freedom Cuba-Rush Cent School:

NYS Tax & Finance School District Code:

210 - 1 Family Res Roll Sect. 1

5.35

Parcel Acreage:

Account No.

Bank Code

CNTY 19,991,024 **Estimated State Aid:**

227,300

TOWN 101,000

PROPERTY TAXPAYER'S BILL OF RIGHTS The Total Assessed Value of this property is:

The Uniform Percentage of Value used to establish assessments in your municipality was: 100.00 The assessor estimates the Full Market Value of this property as of July 1, 2012 was: 227,300

If you feel your assessment is too high, you have the right to seek a reduction in the future. For further information, please talk to your assessor or go to www.cattco.org/real_property. Please note that the period for filing complaints

on the above assessment has passed. Value Tax Purnose Exemption

_		bessiiieiie iid	is pusseu.					
	Exemption	<u>Value</u>	Tax Purpose	Full Value Estimate	Exemption	<u>Value</u>	Tax Purpose	Full Value Estimate

PROPERTY TAXI Taxing Purpose	<u>ES</u>	Total Tax Levy	% Change From Prior Year	Taxable Assessed Value or Units	Rates per \$1000 or per Unit	Tax Amount
					<u></u>	
County Tax - 2014		974,852	6.0	227,300.00	8.311893	1,889.29
Medicaid		572,071	-1.1	227,300.00	4.877657	1,108.69
Town Tax - 2014		470,669	0.5	227,300.00	4.008312	911.09
Arcade Fire	TOTAL	51,819	8.6	227,300.00	.610259	138.71
If 65 or over, and th	is is your prima	ry residence, you may be				
eligible for a Sr. Cit	izen exemption.	You must apply by 3/1.				
For more information	n, call your ass	essor at 716/492-0961				

Property description(s): 03 06 03

PENALT	Y SCHEDULE	Penalty/Interest	Amount	Total Due
Due By:	01/31/2014	0.00	4,047.78	4,047.78
	02/28/2014	40.48	4,047.78	4,088.26
	03/31/2014	80.96	4,047.78	4,128.74

TOTAL TAXES DUE

\$4,047.78

001178

Apply For Third Party Notification By: 12/15/2014

CHECK BOX [] AND RETURN ENTIRE BILL FOR RECEIPT

Bill No. 2014 TOWN & COUNTY TAXES 044200 14.004-1-18.9 RECEIVER'S STUB Freedom Town of: 4,047.78 Bank Code Pay By: 01/31/2014 0.00 4.047.78 School: Cuba-Rush Cent

02/28/2014 40.48 4,047.78 4,088.26 Property Address: 10681 E County Line Rd TOTAL TAXES DUE 03/31/2014 80.96 4,047.78 4,128.74 \$4,047.78

Stromecki Robert 10681 E County Line Rd Freedom, NY 14065



* For Fiscal Year 01/01/2014 to 12/31/2014

* Warrant Date 12/11/2013

Bill No. Sequence No.

001180

Page No.

1046 1 of 1

MAKE CHECKS PAYABLE TO:

Freedom Tax Collector 1188 Eagle Street POB 89 Sandusky, NY 14133

716-492-0961 ext 1

TO PAY IN PERSON

1188 Eagle St Mon 9:00AM-1PM

Wed 1-4PM (Jan only)

Thurs 1-4PM (Jan only) & 6-9PM

Fri 9:00AM-1PM Sat 9:00AM - Noon

Stutzman Delrov Stutzman Julia Ě

11239 Marble Springs Rd Delevan, NY 14042

SWIS S/B/L ADDRESS & LEGAL DESCRIPTION & CK DIGIT

13.002-1-23 044200

Address: 11239 Marble Springs Rd

Town of: Freedom

School: Yorkshire/pioneer

NYS Tax & Finance School District Code:

79,000

100.00

79,000

210 - 1 Family Res Roll Sect. 1 2.60

Parcel Acreage:

Account No.

Estimated State Aid:

Bank Code

CNTY 19,991,024

TOWN 101,000

PROPERTY TAXPAYER'S BILL OF RIGHTS

The Total Assessed Value of this property is:

The Uniform Percentage of Value used to establish assessments in your municipality was:

The assessor estimates the Full Market Value of this property as of July 1, 2012 was:

If you feel your assessment is too high, you have the right to seek a reduction in the future. For further information, please talk to your assessor or go to www.cattco.org/real_property. Please note that the period for filing complaints

on the above assessment has passed.

For more information, call your assessor at 716/492-0961

Value Tax Purpose Full Value Estimate Value Exemption Exemption Tax Purpose Full Value Estimate

PROPERTY TAXE <u>Taxing Purpose</u>	E <u>S</u>	Total Tax Levy	% Change From <u>Prior Year</u>	Taxable Assessed Value or Units	Rates per \$1000 or per Unit	Tax Amount	
County Tax - 2014		974,852	6.0	79,000.00	8.311893	656.64	
Medicaid		572,071	-1.1	79,000.00	4.877657	385.33	
Town Tax - 2014		470,669	0.5	79,000.00	4.008312	316.66	
Delevan Fire	TOTAL	9,000	0.0	79,000.00	.386094	30.50	
If 65 or over, and this is your primary residence, you may be							
eligible for a Sr. Citizen exemption. You must apply by 3/1.							

Property description(s): 29 06 04

PENALTY SCHEDULE	renaity/interest	Amount	1 otal Due
Due By: 01/31/2014	0.00	1,389.13	1,389.13
02/28/2014	13.89	1,389.13	1,403.02
03/31/2014	27.78	1,389.13	1,416.91

TOTAL TAXES DUE

\$1,389.13

Apply For Third Party Notification By: 12/15/2014

CHECK BOX [] AND RETURN ENTIRE BILL FOR RECEIPT

Bill No. 001180 2014 TOWN & COUNTY TAXES 044200 RECEIVER'S STUB 13.002-1-23 Freedom Town of: Pay By: 01/31/2014 **Bank Code** 0.00 1.389.13 1,389.13 School: Yorkshire/pioneer 02/28/2014 13.89 1,389.13 1,403.02 Property Address: TOTAL TAXES DUE 11239 Marble Springs Rd 03/31/2014 27.78 1,389.13 1,416.91 \$1,389.13

Stutzman Delroy Stutzman Julia È 11239 Marble Springs Rd Delevan, NY 14042



* For Fiscal Year 01/01/2014 to 12/31/2014

* Warrant Date 12/11/2013

Bill No. Sequence No.

001181

Page No.

1047 1 of 1

MAKE CHECKS PAYABLE TO:

Freedom Tax Collector 1188 Eagle Street POB 89 Sandusky, NY 14133

716-492-0961 ext 1

1188 Eagle St Mon 9:00AM-1PM Wed 1-4PM (Jan only) Thurs 1-4PM (Jan only) & 6-9PM

TO PAY IN PERSON

Fri 9:00AM-1PM Sat 9:00AM - Noon

Stutzman Perry Stutzman Nancy J PO Box 362

Grand Island, NY 14072

SWIS S/B/L ADDRESS & LEGAL DESCRIPTION & CK DIGIT

6.004-1-4.18 044200 Address: 11785 North Rd Town of: Freedom

Yorkshire/pioneer School:

NYS Tax & Finance School District Code:

312 - Vac w/imprv Roll Sect. 1

11.35

Parcel Acreage: Account No.

Bank Code

CNTY 19,991,024 **Estimated State Aid:** 24,100

TOWN 101,000

PROPERTY TAXPAYER'S BILL OF RIGHTS

The Total Assessed Value of this property is:

The Uniform Percentage of Value used to establish assessments in your municipality was: 100.00 The assessor estimates the Full Market Value of this property as of July 1, 2012 was: 24,100

If you feel your assessment is too high, you have the right to seek a reduction in the future. For further information, please talk to your assessor or go to www.cattco.org/real_property. Please note that the period for filing complaints

on the above assessment has passed.

Exemption	<u>Value</u>	Tax Purpose	Full Value Estimate	Exemption	Value	Tax Purpose	Full Value Estimate

PROPERTY TAX Taxing Purpose	ES	Total Tax Levy	% Change From <u>Prior Year</u>	Taxable Assessed Value or Units	Rates per \$1000 or per Unit	Tax Amount		
County Tax - 2014		974,852	6.0	24,100.00	8.311893	200.32		
Medicaid		572,071	-1.1	24,100.00	4.877657	117.55		
Town Tax - 2014		470,669	0.5	24,100.00	4.008312	96.60		
Arcade Fire	TOTAL	51,819	8.6	24,100.00	.610259	14.71		
If 65 or over, and th	is is your prima	ry residence, you may be						
eligible for a Sr. Citizen exemption. You must apply by 3/1.								
For more information	For more information, call your assessor at 716/492-0961							

Property description(s): 16 06 03

PENALTY SCHEDULE	Penaity/Interest	Amount	<u> 1 otal Due</u>	TC
Due By: 01/31/2014	0.00	429.18	429.18	TC
02/28/2014	4.29	429.18	433.47	
03/31/2014	8.58	429.18	437.76	

OTAL TAXES DUE \$429.18

Apply For Third Party Notification By: 12/15/2014

CHECK BOX [] AND RETURN ENTIRE BILL FOR RECEIPT

Bill No. 2014 TOWN & COUNTY TAXES 001181 044200 6.004-1-4.18 RECEIVER'S STUB Town of: Freedom 429.18 Bank Code Pay By: 01/31/2014 0.00 429.18 School: Yorkshire/pioneer 02/28/2014 4.29 429.18 433.47 Property Address: 11785 North Rd TOTAL TAXES DUE 437.76 03/31/2014 429.18 8.58 \$429.18

Stutzman Perry Stutzman Nancy J PO Box 362 Grand Island, NY 14072



* For Fiscal Year 01/01/2014 to 12/31/2014

* Warrant Date 12/11/2013

Bill No. Sequence No.

001182 1048

Page No.

1 of 1

MAKE CHECKS PAYABLE TO:

Freedom Tax Collector 1188 Eagle Street POB 89 Sandusky, NY 14133

716-492-0961 ext 1

TO PAY IN PERSON

1188 Eagle St Mon 9:00AM-1PM

Wed 1-4PM (Jan only)

Thurs 1-4PM (Jan only) & 6-9PM

Fri 9:00AM-1PM Sat 9:00AM - Noon

Sunny Mills Inc 36 N Main St Delevan, NY 14042 SWIS S/B/L ADDRESS & LEGAL DESCRIPTION & CK DIGIT

22.002-1-12.1 044200 Address: Bixby Hill Rd Town of: Freedom

School: Yorkshire/pioneer

NYS Tax & Finance School District Code:

10,700

100.00

10,700

312 - Vac w/imprv Roll Sect. 1 **Parcel Dimensions:** 76.00 X 253.00

Account No.

Estimated State Aid:

Bank Code

CNTY 19,991,024

TOWN 101,000

PROPERTY TAXPAYER'S BILL OF RIGHTS

The Total Assessed Value of this property is:

The Uniform Percentage of Value used to establish assessments in your municipality was:

For more information, call your assessor at 716/492-0961

The assessor estimates the Full Market Value of this property as of July 1, 2012 was:

If you feel your assessment is too high, you have the right to seek a reduction in the future. For further information, please talk to your assessor or go to www.cattco.org/real_property. Please note that the period for filing complaints on the above assessment has passed.

Value Tax Purpose Full Value Estimate Value Exemption Exemption Tax Purpose Full Value Estimate

PROPERTY TAXES		% Change From	Taxable Assessed Value or Units	Rates per \$1000		
Taxing Purpose	Total Tax Levy	Prior Year		or per Unit	Tax Amount	
County Tax - 2014	974,852	6.0	10,700.00	8.311893	88.94	
Medicaid	572,071	-1.1	10,700.00	4.877657	52.19	
Town Tax - 2014	470,669	0.5	10,700.00	4.008312	42.89	
School Relevy					162.30	
Delevan Fire TOTAL	9,000	0.0	10,700.00	.386094	4.13	
If 65 or over, and this is your primary residence, you may be						
eligible for a Sr. Citizen exemption. You must apply by 3/1.						

Property description(s): 18 06 04

Penalty/Interest	Amount	<u> 1 otal Due</u>
0.00	350.45	350.45
3.50	350.45	353.95
7.01	350.45	357.46
	0.00 3.50	0.00 350.45 3.50 350.45

TOTAL TAXES DUE

\$350.45

Apply For Third Party Notification By: 12/15/2014

CHECK BOX [] AND RETURN ENTIRE BILL FOR RECEIPT

Bill No. 2014 TOWN & COUNTY TAXES 001182 044200 22.002-1-12.1 RECEIVER'S STUB Freedom Town of: Pay By: 01/31/2014 **Bank Code** 0.00 350.45 350.45 School: Yorkshire/pioneer 02/28/2014 3.50 350.45 353.95 Property Address: Bixby Hill Rd TOTAL TAXES DUE 03/31/2014 7.01 350.45 357.46 \$350.45

Sunny Mills Inc 36 N Main St Delevan, NY 14042



* For Fiscal Year 01/01/2014 to 12/31/2014

* Warrant Date 12/11/2013

Bill No. Sequence No.

001183

Page No.

1049 1 of 1

MAKE CHECKS PAYABLE TO:

Freedom Tax Collector 1188 Eagle Street POB 89 Sandusky, NY 14133

716-492-0961 ext 1

TO PAY IN PERSON

1188 Eagle St Mon 9:00AM-1PM Wed 1-4PM (Jan only)

Thurs 1-4PM (Jan only) & 6-9PM

Fri 9:00AM-1PM Sat 9:00AM - Noon

Swartzentruber Samuel Swartzentruber Naomi

10232 Blue St Delevan, NY 14042

SWIS S/B/L ADDRESS & LEGAL DESCRIPTION & CK DIGIT

23.001-1-20.6 044200 Address: 10296 Blue St Town of: Freedom

Yorkshire/pioneer School:

NYS Tax & Finance School District Code:

15,700

100.00

15,700

314 - Rural vac<10 Roll Sect. 1 Parcel Acreage: 5.55

Account No.

Bank Code

Estimated State Aid:

CNTY 19,991,024

TOWN 101,000

\$285.97

PROPERTY TAXPAYER'S BILL OF RIGHTS

The Total Assessed Value of this property is:

The Uniform Percentage of Value used to establish assessments in your municipality was: The assessor estimates the Full Market Value of this property as of July 1, 2012 was:

If you feel your assessment is too high, you have the right to seek a reduction in the future. For further information, please talk to your assessor or go to www.cattco.org/real_property. Please note that the period for filing complaints

on the above assessment has passed.

For more information, call your assessor at 716/492-0961

Value Tax Purpose Full Value Estimate Value Exemption Exemption Tax Purpose Full Value Estimate

PROPERTY TAXES Taxing Purpose	<u>Total Tax Levy</u>	% Change From <u>Prior Year</u>	Taxable Assessed Value or Units	Rates per \$1000 or per Unit	Tax Amount	
County Tax - 2014	974,852	6.0	15,700.00	8.311893	130.50	
Medicaid	572,071	-1.1	15,700.00	4.877657	76.58	
Town Tax - 2014	470,669	0.5	15,700.00	4.008312	62.93	
Famersville Fire TOT.	AL 20,463	15.3	15,700.00	1.016363	15.96	
If 65 or over, and this is your primary residence, you may be						
eligible for a Sr. Citizen exemption. You must apply by 3/1.						

PENALTY SCHEDULE	Penalty/Interest	Amount	Total Due	TOTAL TAXES DUE
Due By: 01/31/2014	0.00	285.97	285.97	IUIAL IAXES DUE
02/28/2014	2.86	285.97	288.83	
03/31/2014	5.72	285.97	201.60	

Apply For Third Party Notification By: 12/15/2014

CHECK BOX [] AND RETURN ENTIRE BILL FOR RECEIPT

Bill No. 001183 2014 TOWN & COUNTY TAXES 044200 23.001-1-20.6 RECEIVER'S STUB Town of: Freedom Pay By: 01/31/2014 **Bank Code** 0.00 285.97 285.97 School: Yorkshire/pioneer 02/28/2014 2.86 285.97 288.83 Property Address: 10296 Blue St TOTAL TAXES DUE 03/31/2014 5.72 285.97 291.69 \$285.97

Swartzentruber Samuel Swartzentruber Naomi 10232 Blue St Delevan, NY 14042



* For Fiscal Year 01/01/2014 to 12/31/2014

* Warrant Date 12/11/2013

Bill No. Sequence No.

001184 1050

Page No.

1 of 1

Roll Sect. 1

MAKE CHECKS PAYABLE TO:

Freedom Tax Collector 1188 Eagle Street POB 89 Sandusky, NY 14133

716-492-0961 ext 1

TO PAY IN PERSON

1188 Eagle St Mon 9:00AM-1PM

Wed 1-4PM (Jan only)

Thurs 1-4PM (Jan only) & 6-9PM

Fri 9:00AM-1PM Sat 9:00AM - Noon

Swartzentruber Samuel J Swartzentruber Naomi 10232 Blue St Delevan, NY 14042

SWIS S/B/L ADDRESS & LEGAL DESCRIPTION & CK DIGIT

23.001-1-20.1 044200 Address: 10232 Blue St Town of: Freedom

Yorkshire/pioneer School:

NYS Tax & Finance School District Code:

112 - Dairy farm Parcel Acreage: 107.05

Account No. 0062

Bank Code

CNTY 19,991,024 **Estimated State Aid:**

340,600

TOWN 101,000

PROPERTY TAXPAYER'S BILL OF RIGHTS The Total Assessed Value of this property is:

The Uniform Percentage of Value used to establish assessments in your municipality was:

100.00 The assessor estimates the Full Market Value of this property as of July 1, 2012 was: 340,600

If you feel your assessment is too high, you have the right to seek a reduction in the future. For further information, please talk to your assessor or go to www.cattco.org/real_property. Please note that the period for filing complaints on the above assessment has passed.

Exemption	<u>Value Tax Purpose</u> <u>Full V</u>	Value Estimate	<u>Exemption</u>	Value	Tax Purpose	Full Value Estimate
Ag Bldg	8,100 CO/TOWN/SCH	8,100	Ag Bldg	165,200	CO/TOWN/SCH	165,200
Ag Dist	83,490 CO/TOWN/SCH	83,490				

PROPERTY TAXES Taxing Purpose		Total Tax Levy	% Change From <u>Prior Year</u>	Taxable Assessed Value or Units	Rates per \$1000 or per Unit	Tax Amount
County Tax - 2014		974,852	6.0	83,810.00	8.311893	696.62
Medicaid		572,071	-1.1	83,810.00	4.877657	408.80
Town Tax - 2014		470,669	0.5	83,810.00	4.008312	335.94
Famersville Fire	ΓΟΤΑL	20,463	15.3	340,600.00	1.016363	346.17
If 65 or over, and this is your primary residence, you may be						
eligible for a Sr. Citizen	exemption.	You must apply by 3/1.				

MAY BE SUBJECT TO PAYMENT UNDER RPTL 483 UNTIL 2024

For more information, call your assessor at 716/492-0961

Property description(s): 33/34 06 03

Penaity/Interest	Amount	<u> 1 otai Due</u>	T
0.00	1,787.53	1,787.53	T
17.88	1,787.53	1,805.41	
35.75	1,787.53	1,823.28	
	0.00 17.88	0.00 1,787.53 17.88 1,787.53	0.00 1,787.53 1,787.53 17.88 1,787.53 1,805.41

OTAL TAXES DUE

\$1,787.53

Apply For Third Party Notification By: 12/15/2014

CHECK BOX [] AND RETURN ENTIRE BILL FOR RECEIPT

Bill No. 001184 2014 TOWN & COUNTY TAXES 044200 23.001-1-20.1 RECEIVER'S STUB Town of: Freedom 1,787.53 Bank Code Pay By: 01/31/2014 0.00 1.787.53 School: Yorkshire/pioneer 02/28/2014 17.88 1,787.53 1,805.41 Property Address: 10232 Blue St TOTAL TAXES DUE 03/31/2014 35.75 1,787.53 1,823.28 \$1,787.53

Swartzentruber Samuel J Swartzentruber Naomi 10232 Blue St Delevan, NY 14042



* For Fiscal Year 01/01/2014 to 12/31/2014

* Warrant Date 12/11/2013

Bill No. Sequence No.

001185

Page No.

1051 1 of 1

MAKE CHECKS PAYABLE TO:

Freedom Tax Collector

Sandusky, NY 14133

716-492-0961 ext 1

1188 Eagle Street POB 89

TO PAY IN PERSON

1188 Eagle St Mon 9:00AM-1PM

Thurs 1-4PM (Jan only) & 6-9PM

Wed 1-4PM (Jan only)

Fri 9:00AM-1PM

Sat 9:00AM - Noon

044200 14.001-3-30

Address: 11321 Rte 98 Town of: Freedom

School: Yorkshire/pioneer

NYS Tax & Finance School District Code: 260 - Seasonal res Roll Sect. 1

SWIS S/B/L ADDRESS & LEGAL DESCRIPTION & CK DIGIT

Parcel Acreage: 7.00

Account No.

79,400

Bank Code

Estimated State Aid:

CNTY 19,991,024

TOWN 101,000

PROPERTY TAXPAYER'S BILL OF RIGHTS

Szczepanski Jerome

Szczepanski Sandra 210 Grote St

Buffalo, NY 14224

The Total Assessed Value of this property is:

79,400 The Uniform Percentage of Value used to establish assessments in your municipality was: 100.00

The assessor estimates the Full Market Value of this property as of July 1, 2012 was:

If you feel your assessment is too high, you have the right to seek a reduction in the future. For further information, please talk to your assessor or go to www.cattco.org/real_property. Please note that the period for filing complaints

on the above assessment has passed.

For more information, call your assessor at 716/492-0961

Value Tax Purpose Full Value Estimate Value Exemption Exemption Tax Purpose Full Value Estimate

PROPERTY TAXES			% Change From	Taxable Assessed Value or Units	Rates per \$1000		
Taxing Purpose		Total Tax Levy	Prior Year	14.14.0 12.55.55.0 V 4.14.0 02 01.14.5	or per Unit	Tax Amount	
County Tax - 2014		974,852	6.0	79,400.00	8.311893	659.96	
Medicaid		572,071	-1.1	79,400.00	4.877657	387.29	
Town Tax - 2014		470,669	0.5	79,400.00	4.008312	318.26	
School Relevy						1,204.33	
Arcade Fire	TOTAL	51,819	8.6	79,400.00	.610259	48.45	
If 65 or over, and this is your primary residence, you may be							
eligible for a Sr. Citizen exemption. You must apply by 3/1.							

Property description(s): 37 06 03

PENALTY SCHEDULE	renaity/interest	Amount	Total Due
Due By: 01/31/2014	0.00	2,618.29	2,618.29
02/28/2014	26.18	2,618.29	2,644.47
03/31/2014	52.37	2,618.29	2,670.66

TOTAL TAXES DUE

\$2,618.29

Apply For Third Party Notification By: 12/15/2014

CHECK BOX [] AND RETURN ENTIRE BILL FOR RECEIPT

Bill No. 001185 2014 TOWN & COUNTY TAXES 044200 RECEIVER'S STUB 14.001-3-30 Town of: Freedom Pay By: 01/31/2014 **Bank Code** 0.00 2,618,29 2,618.29 School: Yorkshire/pioneer 02/28/2014 26.18 2,618.29 2,644.47 Property Address: TOTAL TAXES DUE 11321 Rte 98 03/31/2014 52.37 2,618.29 2,670.66 \$2,618.29

Szczepanski Jerome Szczepanski Sandra 210 Grote St Buffalo, NY 14224



* For Fiscal Year 01/01/2014 to 12/31/2014

* Warrant Date 12/11/2013

Bill No. Sequence No.

13.50

001187 1052

Page No.

1 of 1

MAKE CHECKS PAYABLE TO:

Freedom Tax Collector 1188 Eagle Street POB 89 Sandusky, NY 14133

716-492-0961 ext 1

TO PAY IN PERSON

1188 Eagle St Mon 9:00AM-1PM

Wed 1-4PM (Jan only)

Thurs 1-4PM (Jan only) & 6-9PM

Fri 9:00AM-1PM Sat 9:00AM - Noon

Talley James C Talley Beth C 10518 Blue St Delevan, NY 14042

SWIS S/B/L ADDRESS & LEGAL DESCRIPTION & CK DIGIT

14.003-1-27.2 044200 Address: 10518 Blue St Town of: Freedom

School: Yorkshire/pioneer

NYS Tax & Finance School District Code:

240 - Rural res Roll Sect. 1

Parcel Acreage: 1036

Account No.

Bank Code

CNTY 19,991,024 **Estimated State Aid:** 74,000

100.00

74,000

TOWN 101,000

PROPERTY TAXPAYER'S BILL OF RIGHTS

The Total Assessed Value of this property is:

The Uniform Percentage of Value used to establish assessments in your municipality was:

The assessor estimates the Full Market Value of this property as of July 1, 2012 was:

If you feel your assessment is too high, you have the right to seek a reduction in the future. For further information, please talk to your assessor or go to www.cattco.org/real_property. Please note that the period for filing complaints

on the above assessment has passed.

For more information, call your assessor at 716/492-0961

Value Tax Purpose Full Value Estimate Value Exemption Exemption Tax Purpose Full Value Estimate

PROPERTY TAXES Taxing Purpose	<u>S</u>	Total Tax Levy	% Change From <u>Prior Year</u>	Taxable Assessed Value or Units	Rates per \$1000 or per Unit	Tax Amount
County Tax - 2014		974,852	6.0	74,000.00	8.311893	615.08
Medicaid		572,071	-1.1	74,000.00	4.877657	360.95
Town Tax - 2014		470,669	0.5	74,000.00	4.008312	296.62
Famersville Fire	TOTAL	20,463	15.3	74,000.00	1.016363	75.21
If 65 or over, and this is your primary residence, you may be						
eligible for a Sr. Citiz	en exemption.	You must apply by 3/1.				

Property description(s): 35 06 03

PENALTY SCHEDULE	Penalty/Interest	Amount	Total Due	
Due By: 01/31/2014	0.00	1,347.86	1,347.86	
02/28/2014	13.48	1,347.86	1,361.34	
03/31/2014	26.96	1,347.86	1,374.82	

TOTAL TAXES DUE

\$1,347.86

Apply For Third Party Notification By: 12/15/2014

CHECK BOX [] AND RETURN ENTIRE BILL FOR RECEIPT

Bill No. 2014 TOWN & COUNTY TAXES 001187 044200 14.003-1-27.2 RECEIVER'S STUB Town of: Freedom Pay By: 01/31/2014 **Bank Code** 0.00 1.347.86 1,347.86 School: Yorkshire/pioneer 02/28/2014 13.48 1,347.86 1,361.34 Property Address: 10518 Blue St TOTAL TAXES DUE 1,374.82 03/31/2014 26.96 1,347.86 \$1,347.86

Talley James C Talley Beth C 10518 Blue St Delevan, NY 14042



* For Fiscal Year 01/01/2014 to 12/31/2014

* Warrant Date 12/11/2013

Bill No. Sequence No.

001189 1053

nence No. 1053 Page No. 1 of 1

MAKE CHECKS PAYABLE TO:

Freedom Tax Collector 1188 Eagle Street POB 89 Sandusky, NY 14133

716-492-0961 ext 1

TO PAY IN PERSON

1188 Eagle St Mon 9:00AM-1PM

Wed 1-4PM (Jan only)

Thurs 1-4PM (Jan only) & 6-9PM

Fri 9:00AM-1PM Sat 9:00AM - Noon

Taton Lou Taton John 4951 Klawitter Rd Great Valley, NY 14741 SWIS S/B/L ADDRESS & LEGAL DESCRIPTION & CK DIGIT

044200 14.004-1-12.2

Address: 10903 East Co. Line/Tower Rd

Town of: Freedom

School: Yorkshire/pioneer

NYS Tax & Finance School District Code:

93,000

100.00

93,000

260 - Seasonal res Roll Sect. 1

25.00

Parcel Acreage:

Account No. 0974

Bank Code

Estimated State Aid:

CNTY 19,991,024

TOWN 101,000

PROPERTY TAXPAYER'S BILL OF RIGHTS

The Total Assessed Value of this property is:

The **Uniform Percentage of Value** used to establish assessments in your municipality was:

The assessor estimates the **Full Market Value** of this property **as of July 1, 2012 was:**

If you feel your assessment is too high, you have the right to seek a reduction in the future. For further information, please talk to your assessor or go to www.cattco.org/real_property. Please note that the period for filing complaints

on the above assessment has passed.

<u>Exemption</u> <u>Value Tax Purpose</u> <u>Full Value Estimate</u> <u>Exemption</u> <u>Value Tax Purpose</u> <u>Full Value Estimate</u>

PROPERTY TAX Taxing Purpose	<u>ES</u>	Total Tax Levy	% Change From Prior Year	Taxable Assessed Value or Units	Rates per \$1000 or per Unit	Tax Amount
Taxing Turposc		Total Tax Ecvy	11101 Ital		or per cint	1 ax Amount
County Tax - 2014		974,852	6.0	93,000.00	8.311893	773.01
Medicaid		572,071	-1.1	93,000.00	4.877657	453.62
Town Tax - 2014		470,669	0.5	93,000.00	4.008312	372.77
Arcade Fire	TOTAL	51,819	8.6	93,000.00	.610259	56.75
If 65 or over, and th	is is your prima	ry residence, you may be				
eligible for a Sr. Citizen exemption. You must apply by 3/1.						

Property description(s): 04 06 03 Life Use

For more information, call your assessor at 716/492-0961

PENALTY SCHEDULE	Penalty/Interest	<u>Amount</u>	Total Due	
Due By: 01/31/2014	0.00	1,656.15	1,656.15	
02/28/2014	16.56	1,656.15	1,672.71	
03/31/2014	33.12	1,656.15	1,689.27	

TOTAL TAXES DUE

\$1,656.15

Apply For Third Party Notification By: 12/15/2014

Taxes paid by _____CA CH

CHECK BOX [] AND RETURN ENTIRE BILL FOR RECEIPT

Bill No. 001189 2014 TOWN & COUNTY TAXES 044200 14.004-1-12.2 RECEIVER'S STUB Town of: Freedom Pay By: 01/31/2014 **Bank Code** 0.00 1.656.15 1,656.15 School: Yorkshire/pioneer 02/28/2014 16.56 1,656.15 1,672.71 Property Address: 10903 East Co. Line/Tower Rd TOTAL TAXES DUE 03/31/2014 1,656.15 1,689.27 33.12 \$1,656.15

Taton Lou Taton John 4951 Klawitter Rd Great Valley, NY 14741



* For Fiscal Year 01/01/2014 to 12/31/2014

* Warrant Date 12/11/2013

Bill No. Sequence No.

4.86

001190

Page No.

1054 1 of 1

MAKE CHECKS PAYABLE TO:

Freedom Tax Collector 1188 Eagle Street POB 89 Sandusky, NY 14133

716-492-0961 ext 1

TO PAY IN PERSON

1188 Eagle St Mon 9:00AM-1PM Wed 1-4PM (Jan only)

Thurs 1-4PM (Jan only) & 6-9PM

Fri 9:00AM-1PM Sat 9:00AM - Noon

Tedesco Michael Tedesco Marie 10630 Galen Hill Rd Freedom, NY 14065

PROPERTY TAXPAYER'S BILL OF RIGHTS

The Total Assessed Value of this property is:

For more information, call your assessor at 716/492-0961

SWIS S/B/L ADDRESS & LEGAL DESCRIPTION & CK DIGIT

14.003-1-12.5 044200

Address: 10630 Galen Hill Rd

Town of: Freedom

School: Yorkshire/pioneer

NYS Tax & Finance School District Code:

210 - 1 Family Res Roll Sect. 1

Parcel Acreage:

Account No.

Bank Code

CNTY 19,991,024 **Estimated State Aid:**

TOWN 101,000

149,600 100.00

The Uniform Percentage of Value used to establish assessments in your municipality was: The assessor estimates the Full Market Value of this property as of July 1, 2012 was: 149,600

If you feel your assessment is too high, you have the right to seek a reduction in the future. For further information, please talk to your assessor or go to www.cattco.org/real_property. Please note that the period for filing complaints on the above assessment has passed.

Value Tax Purpose Full Value Estimate Value Exemption Exemption Tax Purpose Full Value Estimate

PROPERTY TAXE	<u>S</u>		% Change From	Taxable Assessed Value or Units	Rates per \$1000	
Taxing Purpose		Total Tax Levy	Prior Year	Tunus Tabbesseu Vunue of Chins	or per Unit	Tax Amount
County Tax - 2014		974,852	6.0	149,600.00	8.311893	1,243.46
Medicaid		572,071	-1.1	149,600.00	4.877657	729.70
Town Tax - 2014		470,669	0.5	149,600.00	4.008312	599.64
Famersville Fire	TOTAL	20,463	15.3	149,600.00	1.016363	152.05
If 65 or over, and this is your primary residence, you may be						
eligible for a Sr. Citizen exemption. You must apply by 3/1.						

Property description(s): 27 06 03

PENALTY SCHEDULE	Penalty/Interest	<u>Amount</u>	Total Due
Due By: 01/31/2014	0.00	2,724.85	2,724.85
02/28/2014	27.25	2,724.85	2,752.10
03/31/2014	54.50	2,724.85	2,779.35

TOTAL TAXES DUE

\$2,724.85

Apply For Third Party Notification By: 12/15/2014

CHECK BOX [] AND RETURN ENTIRE BILL FOR RECEIPT

Bill No. 2014 TOWN & COUNTY TAXES 001190 044200 14.003-1-12.5 RECEIVER'S STUB Town of: Freedom Pay By: 01/31/2014 **Bank Code** 0.00 2,724.85 2,724.85 School: Yorkshire/pioneer 02/28/2014 27.25 2,724.85 2,752.10 Property Address: 10630 Galen Hill Rd TOTAL TAXES DUE 2,779.35 03/31/2014 54.50 2,724.85 \$2,724.85

Tedesco Michael Tedesco Marie 10630 Galen Hill Rd Freedom, NY 14065



* For Fiscal Year 01/01/2014 to 12/31/2014

* Warrant Date 12/11/2013

Bill No. Sequence No.

001191

Page No.

1055 1 of 1

MAKE CHECKS PAYABLE TO:

Freedom Tax Collector 1188 Eagle Street POB 89 Sandusky, NY 14133

716-492-0961 ext 1

TO PAY IN PERSON

1188 Eagle St Mon 9:00AM-1PM Wed 1-4PM (Jan only)

Thurs 1-4PM (Jan only) & 6-9PM

Fri 9:00AM-1PM Sat 9:00AM - Noon

Terwilliger Carson Jackson Penny

11486 Mutton Hollow Rd Arcade, NY 14009

SWIS S/B/L ADDRESS & LEGAL DESCRIPTION & CK DIGIT

14.001-2-6.1 044200

Address: 11486 Mutton Hollow Rd

Town of: Freedom

School: Yorkshire/pioneer

NYS Tax & Finance School District Code:

210 - 1 Family Res Roll Sect. 1

Parcel Acreage: Account No.

8.65

Bank Code

Estimated State Aid:

CNTY 19,991,024

TOWN 101,000

PROPERTY TAXPAYER'S BILL OF RIGHTS

The Total Assessed Value of this property is:

For more information, call your assessor at 716/492-0961

79,000 100.00

The Uniform Percentage of Value used to establish assessments in your municipality was: The assessor estimates the Full Market Value of this property as of July 1, 2012 was: 79,000

If you feel your assessment is too high, you have the right to seek a reduction in the future. For further information, please talk to your assessor or go to www.cattco.org/real_property. Please note that the period for filing complaints on the above assessment has passed.

Value Tax Purpose Full Value Estimate Value Exemption Exemption Tax Purpose Full Value Estimate

PROPERTY TAXES Taxing Purpose		Total Tax Levy	% Change From <u>Prior Year</u>	Taxable Assessed Value or Units	Rates per \$1000 or per Unit	Tax Amount
County Tax - 2014		974,852	6.0	79,000.00	8.311893	656.64
Medicaid		572,071	-1.1	79,000.00	4.877657	385.33
Town Tax - 2014		470,669	0.5	79,000.00	4.008312	316.66
Arcade Fire	TOTAL	51,819	8.6	79,000.00	.610259	48.21
If 65 or over, and this is your primary residence, you may be						
eligible for a Sr. Citizen exemption. You must apply by 3/1.						

Property description(s): 38 06 03

Penaity/Interest	Amount	<u> 1 otal Due</u>
0.00	1,406.84	1,406.84
14.07	1,406.84	1,420.91
28.14	1,406.84	1,434.98
	0.00 14.07	0.00 1,406.84 14.07 1,406.84

TOTAL TAXES DUE

\$1,406.84

001191

\$1,406.84

044200 14.001-2-6.1

TOTAL TAXES DUE

Bill No.

Bank Code

Apply For Third Party Notification By: 12/15/2014

Yorkshire/pioneer

11486 Mutton Hollow Rd

CHECK BOX [] AND RETURN ENTIRE BILL FOR RECEIPT

2014 TOWN & COUNTY TAXES RECEIVER'S STUB Town of: Freedom

Pay By: 01/31/2014 0.00 1,406.84

1,406.84 02/28/2014 14.07 1,406.84 1,420.91 03/31/2014 28.14 1,406.84 1,434.98

Terwilliger Carson Jackson Penny 11486 Mutton Hollow Rd Arcade, NY 14009

School:

Property Address:



* For Fiscal Year 01/01/2014 to 12/31/2014

* Warrant Date 12/11/2013

Bill No. Sequence No.

001192

Page No. 1 of 1

1056

MAKE CHECKS PAYABLE TO:

Freedom Tax Collector 1188 Eagle Street POB 89 Sandusky, NY 14133

716-492-0961 ext 1

TO PAY IN PERSON 1188 Eagle St Mon 9:00AM-1PM

Wed 1-4PM (Jan only) Thurs 1-4PM (Jan only) & 6-9PM

Fri 9:00AM-1PM

Sat 9:00AM - Noon

Theriault Joev Theriault Sarina 2152 Delevan-Elton Rd Delevan, NY 14042

SWIS S/B/L ADDRESS & LEGAL DESCRIPTION & CK DIGIT

22.002-2-6 044200

Address: 2152 Delevan-Elton Rd

Town of: Freedom

Yorkshire/pioneer School:

NYS Tax & Finance School District Code:

210 - 1 Family Res Roll Sect. 1

1.00

Parcel Acreage:

Account No.

Bank Code

CNTY 19,991,024

TOWN 101,000

PROPERTY TAXPAYER'S BILL OF RIGHTS

The Total Assessed Value of this property is:

For more information, call your assessor at 716/492-0961

59,000

Estimated State Aid:

The Uniform Percentage of Value used to establish assessments in your municipality was: 100.00 The assessor estimates the Full Market Value of this property as of July 1, 2012 was: 59,000

If you feel your assessment is too high, you have the right to seek a reduction in the future. For further information, please talk to your assessor or go to www.cattco.org/real_property. Please note that the period for filing complaints on the above assessment has passed.

Value Tax Purpose Full Value Estimate Value Exemption Exemption Tax Purpose Full Value Estimate

PROPERTY TAXE Taxing Purpose	<u>ES</u>	Total Tax Levy	% Change From <u>Prior Year</u>	Taxable Assessed Value or Units	Rates per \$1000 or per Unit	Tax Amount
County Tax - 2014		974,852	6.0	59,000.00	8.311893	490.40
Medicaid		572,071	-1.1	59,000.00	4.877657	287.78
Town Tax - 2014		470,669	0.5	59,000.00	4.008312	236.49
Delevan Fire	TOTAL	9,000	0.0	59,000.00	.386094	22.78
If 65 or over, and this is your primary residence, you may be						
eligible for a Sr. Citizen exemption. You must apply by 3/1.						

Property description(s): 09 06 04

Penaity/Interest	Amount	<u> 1 otai Due</u>
0.00	1,037.45	1,037.45
10.37	1,037.45	1,047.82
20.75	1,037.45	1,058.20
	0.00 10.37	0.00 1,037.45 10.37 1,037.45

TOTAL TAXES DUE

\$1,037.45

Apply For Third Party Notification By: 12/15/2014

CHECK BOX [] AND RETURN ENTIRE BILL FOR RECEIPT

Bill No. 2014 TOWN & COUNTY TAXES 001192 044200 RECEIVER'S STUB 22.002-2-6 Town of: Freedom Pay By: 01/31/2014 **Bank Code** 0.00 1.037.45 1.037.45 School: Yorkshire/pioneer 02/28/2014 10.37 1,037.45 1,047.82 Property Address: 2152 Delevan-Elton Rd TOTAL TAXES DUE 03/31/2014 20.75 1.037.45 1,058.20 \$1,037.45

Theriault Joey Theriault Sarina 2152 Delevan-Elton Rd Delevan, NY 14042



* For Fiscal Year 01/01/2014 to 12/31/2014

* Warrant Date 12/11/2013

Bill No. Sequence No.

5.11

001194

Page No.

1057 1 of 1

MAKE CHECKS PAYABLE TO:

Freedom Tax Collector 1188 Eagle Street POB 89 Sandusky, NY 14133

716-492-0961 ext 1

TO PAY IN PERSON 1188 Eagle St Mon 9:00AM-1PM Wed 1-4PM (Jan only)

Thurs 1-4PM (Jan only) & 6-9PM

Fri 9:00AM-1PM Sat 9:00AM - Noon

Tidd Robert F Tidd Catherine A 400 N Main Rd Rm 290 Warsaw, NY 14569

SWIS S/B/L ADDRESS & LEGAL DESCRIPTION & CK DIGIT

5.004-1-20 044200

Address: 11754 Brown School House Rd

Town of: Freedom

School: Yorkshire/pioneer

NYS Tax & Finance School District Code:

210 - 1 Family Res Roll Sect. 1

145,200

100.00

145,200

Parcel Acreage: Account No.

Bank Code

Estimated State Aid:

CNTY 19,991,024

TOWN 101,000

PROPERTY TAXPAYER'S BILL OF RIGHTS

The Total Assessed Value of this property is:

The Uniform Percentage of Value used to establish assessments in your municipality was:

The assessor estimates the Full Market Value of this property as of July 1, 2012 was:

If you feel your assessment is too high, you have the right to seek a reduction in the future. For further information, please talk to your assessor or go to www.cattco.org/real_property. Please note that the period for filing complaints on the above assessment has passed.

Value Tax Purpose Full Value Estimate Value Tax Purpose Exemption Exemption Full Value Estimate Aged C/t/s 72,600 COUNTY 72,600 Aged C/t/s 72.600 TOWN 72,600

PROPERTY TAXES <u>Taxing Purpose</u>	Total Tax Levy	% Change From <u>Prior Year</u>	Taxable Assessed Value or Units	Rates per \$1000 or per Unit	Tax Amount
County Tax - 2014	974,852	6.0	72,600.00	8.311893	603.44
Medicaid	572,071	-1.1	72,600.00	4.877657	354.12
Town Tax - 2014	470,669	0.5	72,600.00	4.008312	291.00
School Relevy					205.18
Arcade Fire TOTAL	51,819	8.6	145,200.00	.610259	88.61
If 65 or over, and this is your prima	ary residence, you may be				

eligible for a Sr. Citizen exemption. You must apply by 3/1. For more information, call your assessor at 716/492-0961 Taxes from one or more prior levies remain due and owing as of 12/10/12. For payment information contact the County Treasurers

Office at 716/701-3296 or 716/938-2290.

CONTINUED FAILURE TO PAY ALL OF THE TAXES LEVIED AGAINST THE

PROPERTY WILL RESULT IN THE LOSS OF YOUR PROPERTY.

Property description(s): 15 06 04

PENALTY SCHEDULE	Penalty/Interest	Amount	Total Due	TOTAL TAX
Due By: 01/31/2014	0.00	1,542.35	1,542.35	TOTAL TAX
02/28/2014	15.42	1,542.35	1,557.77	
03/31/2014	30.85	1,542.35	1,573.20	

ES DUE

\$1,542.35

** Prior Taxes Due **

Apply For Third Party Notification By: 12/15/2014

CHECK BOX [] AND RETURN ENTIRE BILL FOR RECEIPT

Bill No. 001194 2014 TOWN & COUNTY TAXES 044200 RECEIVER'S STUB 5.004-1-20 Freedom Town of: Pay By: 01/31/2014 **Bank Code** 0.00 1.542.35 1,542,35 School: Yorkshire/pioneer 02/28/2014 15.42 1,542.35 1,557.77 Property Address: 11754 Brown School House Rd TOTAL TAXES DUE 03/31/2014 30.85 1,542.35 1,573.20 \$1,542.35

Tidd Robert F Tidd Catherine A 400 N Main Rd Rm 290 Warsaw, NY 14569



* For Fiscal Year 01/01/2014 to 12/31/2014

* Warrant Date 12/11/2013

Bill No. Sequence No.

11.30

001195

Page No.

1058 1 of 1

MAKE CHECKS PAYABLE TO:

Freedom Tax Collector 1188 Eagle Street POB 89 Sandusky, NY 14133

716-492-0961 ext 1

TO PAY IN PERSON

1188 Eagle St Mon 9:00AM-1PM Wed 1-4PM (Jan only)

Thurs 1-4PM (Jan only) & 6-9PM

Fri 9:00AM-1PM Sat 9:00AM - Noon

Tidd Shaun 11871 North Freedom, NY 14065

SWIS S/B/L ADDRESS & LEGAL DESCRIPTION & CK DIGIT

6.004-1-4.17 044200 Address: 11871 North Rd Town of: Freedom

School: Yorkshire/pioneer

NYS Tax & Finance School District Code:

135,100

100.00

135,100

240 - Rural res Roll Sect. 1

Parcel Acreage: 1246

Account No.

Bank Code

Estimated State Aid:

CNTY 19,991,024

TOWN 101,000

PROPERTY TAXPAYER'S BILL OF RIGHTS

The Total Assessed Value of this property is:

The Uniform Percentage of Value used to establish assessments in your municipality was: The assessor estimates the Full Market Value of this property as of July 1, 2012 was:

If you feel your assessment is too high, you have the right to seek a reduction in the future. For further information, please talk to your assessor or go to www.cattco.org/real_property. Please note that the period for filing complaints

on the above assessment has passed.

Exemption	Value	Tax Purpose	Full Value Estimate	Exemption	Value	Tax Purpose	Full Value Estimate
Exchiption	v aruc	Tux Turpose	I dii value Estillate	Excliption	v aruc	Tax Turpose	Tull value Estillate

PROPERTY TAX	<u>ES</u>		% Change From	Taxable Assessed Value or Units	Rates per \$1000	
Taxing Purpose		Total Tax Levy	Prior Year	Tunus Tissessed (und of cinis	or per Unit	Tax Amount
County Tax - 2014		974,852	6.0	135,100.00	8.311893	1,122.94
Medicaid		572,071	-1.1	135,100.00	4.877657	658.97
Town Tax - 2014		470,669	0.5	135,100.00	4.008312	541.52
Arcade Fire	TOTAL	51,819	8.6	135,100.00	.610259	82.45
If 65 or over, and this is your primary residence, you may be						
eligible for a Sr. Citizen exemption. You must apply by 3/1.						
For more information	on, call your ass	essor at 716/492-0961				

Property description(s): 16 06 03

PENALTY SCHEDULE	renaity/interest	Amount	Total Due
Due By: 01/31/2014	0.00	2,405.88	2,405.88
02/28/2014	24.06	2,405.88	2,429.94
03/31/2014	48.12	2,405.88	2,454.00

TOTAL TAXES DUE

48.12

\$2,405.88

001195

\$2,405.88

Apply For Third Party Notification By: 12/15/2014

2,454.00

CHECK BOX [] AND RETURN ENTIRE BILL FOR RECEIPT

Bill No. 2014 TOWN & COUNTY TAXES 044200 6.004-1-4.17 RECEIVER'S STUB Town of: Freedom Pay By: 01/31/2014 **Bank Code** 0.00 2,405.88 2,405.88 School: Yorkshire/pioneer 02/28/2014 24.06 2,405.88 2,429.94 Property Address: 11871 North Rd TOTAL TAXES DUE

03/31/2014

Tidd Shaun 11871 North Freedom, NY 14065

2,405.88

* For Fiscal Year 01/01/2014 to 12/31/2014

* Warrant Date 12/11/2013

Bill No. Sequence No.

001196

Page No.

1059 1 of 1

MAKE CHECKS PAYABLE TO:

Freedom Tax Collector 1188 Eagle Street POB 89 Sandusky, NY 14133

716-492-0961 ext 1

TO PAY IN PERSON

1188 Eagle St Mon 9:00AM-1PM Wed 1-4PM (Jan only)

Thurs 1-4PM (Jan only) & 6-9PM

Fri 9:00AM-1PM Sat 9:00AM - Noon

Tidd Susan M 11679 Rte 98 Freedom, NY 14065

SWIS S/B/L ADDRESS & LEGAL DESCRIPTION & CK DIGIT

6.003-2-9.1 044200 Address: 11679 Rte 98 Town of: Freedom

Yorkshire/pioneer School:

NYS Tax & Finance School District Code:

92,800

100.00

92,800

210 - 1 Family Res Roll Sect. 1 **Parcel Dimensions:** 100.00 X 200.00

Account No.

Bank Code

Estimated State Aid:

CNTY 19,991,024

TOWN 101,000

PROPERTY TAXPAYER'S BILL OF RIGHTS

The Total Assessed Value of this property is:

For more information, call your assessor at 716/492-0961

The Uniform Percentage of Value used to establish assessments in your municipality was:

The assessor estimates the Full Market Value of this property as of July 1, 2012 was:

If you feel your assessment is too high, you have the right to seek a reduction in the future. For further information, please talk to your assessor or go to www.cattco.org/real_property. Please note that the period for filing complaints on the above assessment has passed.

Value Tax Purpose Full Value Estimate Value Exemption Exemption Tax Purpose Full Value Estimate

PROPERTY TAX	KES		% Change From	Taxable Assessed Value or Units	Rates per \$1000	
Taxing Purpose		Total Tax Levy	Prior Year	Tunus Tabbesseu Vunue of China	or per Unit	Tax Amount
County Tax - 2014		974,852	6.0	92,800.00	8.311893	771.34
Medicaid		572,071	-1.1	92,800.00	4.877657	452.65
Town Tax - 2014		470,669	0.5	92,800.00	4.008312	371.97
Arcade Fire	TOTAL	51,819	8.6	92,800.00	.610259	56.63
Light	TOTAL	2,500	0.0	92,800.00	.245637	22.80
If 65 or over, and this is your primary residence, you may be						
eligible for a Sr. Citizen exemption. You must apply by 3/1.						

Property description(s): 07 06 04

PENALTY SCHEDULE	renaity/interest	Amount	Total Due
Due By: 01/31/2014	0.00	1,675.39	1,675.39
02/28/2014	16.75	1,675.39	1,692.14
03/31/2014	33.51	1,675.39	1,708.90

TOTAL TAXES DUE

\$1,675.39

Apply For Third Party Notification By: 12/15/2014

CHECK BOX [] AND RETURN ENTIRE BILL FOR RECEIPT

Bill No. 2014 TOWN & COUNTY TAXES 001196 044200 RECEIVER'S STUB 6.003-2-9.1 Town of: Freedom Pay By: 01/31/2014 **Bank Code** 0.00 1.675.39 1.675.39 School: Yorkshire/pioneer 02/28/2014 16.75 1,675.39 1,692.14 Property Address: 11679 Rte 98 TOTAL TAXES DUE 03/31/2014 1,675.39 1,708.90 33.51 \$1,675.39

Tidd Susan M 11679 Rte 98 Freedom, NY 14065



* For Fiscal Year 01/01/2014 to 12/31/2014

* Warrant Date 12/11/2013

Bill No. Sequence No.

38.00

001197

Page No.

1060 1 of 1

MAKE CHECKS PAYABLE TO:

Freedom Tax Collector 1188 Eagle Street POB 89 Sandusky, NY 14133

716-492-0961 ext 1

TO PAY IN PERSON

1188 Eagle St Mon 9:00AM-1PM

Wed 1-4PM (Jan only)

Thurs 1-4PM (Jan only) & 6-9PM

Fri 9:00AM-1PM Sat 9:00AM - Noon

Tingue Dale Tingue Carol M 2556 Stone Quarry Rd Delevan, NY 14042

SWIS S/B/L ADDRESS & LEGAL DESCRIPTION & CK DIGIT

13.004-1-26.1 044200

Address: 2556 Stone Quarry Rd

Town of: Freedom

School: Yorkshire/pioneer

NYS Tax & Finance School District Code:

280 - Res Multiple Roll Sect. 1

Parcel Acreage: Account No.

Bank Code

CNTY 19,991,024 **Estimated State Aid:**

152,100

100.00

152,100

TOWN 101,000

PROPERTY TAXPAYER'S BILL OF RIGHTS

The Total Assessed Value of this property is:

For more information, call your assessor at 716/492-0961

The Uniform Percentage of Value used to establish assessments in your municipality was:

The assessor estimates the Full Market Value of this property as of July 1, 2012 was:

If you feel your assessment is too high, you have the right to seek a reduction in the future. For further information, please talk to your assessor or go to www.cattco.org/real_property. Please note that the period for filing complaints on the above assessment has passed.

Value Tax Purpose Full Value Estimate Value Exemption Exemption Tax Purpose Full Value Estimate 20,000 COUNTY/TOWN Cvet C/t 20,000

PROPERTY TAXI	<u>ES</u>	Total Tax Levy	% Change From <u>Prior Year</u>	Taxable Assessed Value or Units	Rates per \$1000 or per Unit	Tax Amount
County Tax - 2014		974,852	6.0	132,100.00	8.311893	1,098.00
Medicaid		572,071	-1.1	132,100.00	4.877657	644.34
Town Tax - 2014		470,669	0.5	132,100.00	4.008312	529.50
Delevan Fire	TOTAL	9,000	0.0	152,100.00	.386094	58.72
If 65 or over, and this is your primary residence, you may be						
eligible for a Sr. Cit	izen exemption.	You must apply by 3/1.				

Property description(s): 27 06 04

PENALTY SCHEDULE	Penaity/Interest	<u>Amount</u>	Total Due
Due By: 01/31/2014	0.00	2,330.56	2,330.56
02/28/2014	23.31	2,330.56	2,353.87
03/31/2014	46.61	2,330.56	2,377.17

TOTAL TAXES DUE

\$2,330.56

Apply For Third Party Notification By: 12/15/2014

2556 Stone Quarry Rd

CHECK BOX [] AND RETURN ENTIRE BILL FOR RECEIPT

2014 TOWN & COUNTY TAXES RECEIVER'S STUB Freedom Town of: School: Yorkshire/pioneer

Pay By: 01/31/2014 0.00 2,330,56 2,330.56 02/28/2014 23.31 2,330.56 2,353.87 03/31/2014

Bank Code TOTAL TAXES DUE

044200 13.004-1-26.1

001197

Bill No.

46.61 2,330.56 2,377.17 \$2,330.56

Tingue Dale Tingue Carol M 2556 Stone Quarry Rd Delevan, NY 14042

Property Address:



* For Fiscal Year 01/01/2014 to 12/31/2014

* Warrant Date 12/11/2013

Bill No. Sequence No.

4.00

001198 1061

Page No.

1 of 1

MAKE CHECKS PAYABLE TO:

Freedom Tax Collector 1188 Eagle Street POB 89 Sandusky, NY 14133

716-492-0961 ext 1

TO PAY IN PERSON

1188 Eagle St Mon 9:00AM-1PM

Wed 1-4PM (Jan only)

Thurs 1-4PM (Jan only) & 6-9PM

Fri 9:00AM-1PM Sat 9:00AM - Noon

Tingue David J Tingue Sonya 2554 Stone Quarry Rd Delevan, NY 14042

SWIS S/B/L ADDRESS & LEGAL DESCRIPTION & CK DIGIT

13.004-1-26.3 044200

Address: 2554 Stone Quarry Rd

Town of: Freedom

School: Yorkshire/pioneer

NYS Tax & Finance School District Code:

210 - 1 Family Res Roll Sect. 1

Parcel Acreage:

Account No.

Bank Code

CNTY 19,991,024 **Estimated State Aid:**

180,300

100.00

180,300

TOWN 101,000

PROPERTY TAXPAYER'S BILL OF RIGHTS The Total Assessed Value of this property is:

The Uniform Percentage of Value used to establish assessments in your municipality was:

The assessor estimates the Full Market Value of this property as of July 1, 2012 was: If you feel your assessment is too high, you have the right to seek a reduction in the future. For further information,

please talk to your assessor or go to www.cattco.org/real_property. Please note that the period for filing complaints on the above assessment has passed.

For more information, call your assessor at 716/492-0961

Value Tax Purpose Full Value Estimate Value Exemption Exemption Tax Purpose Full Value Estimate

PROPERTY TAXE <u>Taxing Purpose</u>	<u>S</u>	Total Tax Levy	% Change From <u>Prior Year</u>	Taxable Assessed Value or Units	Rates per \$1000 or per Unit	Tax Amount
County Tax - 2014		974,852	6.0	180,300.00	8.311893	1,498.63
Medicaid		572,071	-1.1	180,300.00	4.877657	879.44
Town Tax - 2014		470,669	0.5	180,300.00	4.008312	722.70
Delevan Fire	TOTAL	9,000	0.0	180,300.00	.386094	69.61
If 65 or over, and this is your primary residence, you may be						
eligible for a Sr. Citizen exemption. You must apply by 3/1.						

Property description(s): 27 06 04

PENALTY SCHEDULE	Penaity/Interest	Amount	<u> 1 otal Due</u>
Due By: 01/31/2014	0.00	3,170.38	3,170.38
02/28/2014	31.70	3,170.38	3,202.08
03/31/2014	63.41	3,170.38	3,233.79

TOTAL TAXES DUE

\$3,170.38

001198

Apply For Third Party Notification By: 12/15/2014

CHECK BOX [] AND RETURN ENTIRE BILL FOR RECEIPT

Bill No. 2014 TOWN & COUNTY TAXES 044200 13.004-1-26.3 RECEIVER'S STUB Freedom Town of: Pay By: 01/31/2014 **Bank Code** 0.00 3.170.38 3.170.38 School: Yorkshire/pioneer

02/28/2014 31.70 3,170.38 3,202.08 Property Address: 2554 Stone Quarry Rd TOTAL TAXES DUE 3,233.79 03/31/2014 3,170.38 63.41 \$3,170.38

Tingue David J Tingue Sonya 2554 Stone Quarry Rd Delevan, NY 14042



* For Fiscal Year 01/01/2014 to 12/31/2014

* Warrant Date 12/11/2013

Bill No. Sequence No.

14.93

001199

Page No.

1062 1 of 1

SWIS S/B/L ADDRESS & LEGAL DESCRIPTION & CK DIGIT

MAKE CHECKS PAYABLE TO:

Freedom Tax Collector 1188 Eagle Street POB 89 Sandusky, NY 14133

716-492-0961 ext 1

TO PAY IN PERSON

1188 Eagle St Mon 9:00AM-1PM

Wed 1-4PM (Jan only)

Thurs 1-4PM (Jan only) & 6-9PM Fri 9:00AM-1PM

Sat 9:00AM - Noon

Tingue Douglas Tingue Susan 11819 Sparks Rd Freedom, NY 14065

6.003-1-7 044200

Address: 11819 Sparks Rd

Town of: Freedom

School: Yorkshire/pioneer

NYS Tax & Finance School District Code:

186.850

100.00

186,850

Tax Purpose

240 - Rural res Roll Sect. 1

Parcel Acreage:

Account No.

Bank Code

Estimated State Aid:

CNTY 19,991,024

Full Value Estimate

TOWN 101,000

PROPERTY TAXPAYER'S BILL OF RIGHTS

The Total Assessed Value of this property is:

The Uniform Percentage of Value used to establish assessments in your municipality was:

The assessor estimates the Full Market Value of this property as of July 1, 2012 was:

If you feel your assessment is too high, you have the right to seek a reduction in the future. For further information,

on the above assessment has passed.

eligible for a Sr. Citizen exemption. You must apply by 3/1. For more information, call your assessor at 716/492-0961

please talk to your assessor or go to www.cattco.org/real_property. Please note that the period for filing complaints Value Exemption

Value Tax Purpose Full Value Estimate Exemption 12,000 COUNTY/TOWN Wvet C/t 12,000

PROPERTY TAXE Taxing Purpose	<u>ES</u>	Total Tax Levy	% Change From <u>Prior Year</u>	Taxable Assessed Value or Units	Rates per \$1000 or per Unit	Tax Amount
County Tax - 2014		974,852	6.0	174,850.00	8.311893	1,453.33
Medicaid		572,071	-1.1	174,850.00	4.877657	852.86
Town Tax - 2014		470,669	0.5	174,850.00	4.008312	700.85
Arcade Fire	TOTAL	51,819	8.6	186,850.00	.610259	114.03
If 65 or over, and this is your primary residence, you may be						

Property description(s): 07 06 04

PENALTY SCHEDULE	Penaity/Interest	<u>Amount</u>	Total Due
Due By: 01/31/2014	0.00	3,121.07	3,121.07
02/28/2014	31.21	3,121.07	3,152.28
03/31/2014	62.42	3,121.07	3,183.49

TOTAL TAXES DUE

\$3,121.07

Apply For Third Party Notification By: 12/15/2014

CHECK BOX [] AND RETURN ENTIRE BILL FOR RECEIPT

Bill No. 2014 TOWN & COUNTY TAXES 001199 RECEIVER'S STUB 044200 6.003-1-7 Town of: Freedom Pay By: 01/31/2014 **Bank Code** 0.00 3.121.07 3.121.07 School: Yorkshire/pioneer 02/28/2014 31.21 3,121.07 3,152.28 Property Address: 11819 Sparks Rd TOTAL TAXES DUE 03/31/2014 62.42 3,183.49 3.121.07 \$3,121.07

Tingue Douglas Tingue Susan 11819 Sparks Rd Freedom, NY 14065



* For Fiscal Year 01/01/2014 to 12/31/2014

* Warrant Date 12/11/2013

Bill No. Sequence No.

Page No.

001200 1063

1 of 1

MAKE CHECKS PAYABLE TO:

Freedom Tax Collector 1188 Eagle Street POB 89 Sandusky, NY 14133

716-492-0961 ext 1

TO PAY IN PERSON

1188 Eagle St Mon 9:00AM-1PM Wed 1-4PM (Jan only)

Thurs 1-4PM (Jan only) & 6-9PM

Fri 9:00AM-1PM Sat 9:00AM - Noon

Tingue Gene 10731 Rte. 16 Delevan, NY 14042

SWIS S/B/L ADDRESS & LEGAL DESCRIPTION & CK DIGIT

14.002-2-7.5 044200 Address: 58 Freedom Rd Town of: Freedom

Yorkshire/pioneer School:

NYS Tax & Finance School District Code:

33.500

100.00

33.500

270 - Mfg housing Roll Sect. 1 17.10

Parcel Acreage: Account No.

Estimated State Aid:

Bank Code

CNTY 19,991,024

TOWN 101,000

PROPERTY TAXPAYER'S BILL OF RIGHTS

The Total Assessed Value of this property is:

For more information, call your assessor at 716/492-0961

The Uniform Percentage of Value used to establish assessments in your municipality was:

The assessor estimates the Full Market Value of this property as of July 1, 2012 was:

If you feel your assessment is too high, you have the right to seek a reduction in the future. For further information, please talk to your assessor or go to www.cattco.org/real_property. Please note that the period for filing complaints on the above assessment has passed.

Value Tax Purpose Full Value Estimate Value Exemption Exemption Tax Purpose Full Value Estimate

PROPERTY TAX Taxing Purpose	<u>ES</u>	Total Tax Levy	% Change From <u>Prior Year</u>	Taxable Assessed Value or Units	Rates per \$1000 or per Unit	Tax Amount
County Tax - 2014		974,852	6.0	33,500.00	8.311893	278.45
Medicaid		572,071	-1.1	33,500.00	4.877657	163.40
Town Tax - 2014		470,669	0.5	33,500.00	4.008312	134.28
Arcade Fire	TOTAL	51,819	8.6	33,500.00	.610259	20.44
If 65 or over, and this is your primary residence, you may be						
eligible for a Sr. Citizen exemption. You must apply by 3/1.						

Property description(s): 05 06 03

PENALTY SCHEDULE	renaity/interest	Amount	Total Due
Due By: 01/31/2014	0.00	596.57	596.57
02/28/2014	5.97	596.57	602.54
03/31/2014	11.93	596.57	608.50

TOTAL TAXES DUE

\$596.57

Apply For Third Party Notification By: 12/15/2014

CHECK BOX [] AND RETURN ENTIRE BILL FOR RECEIPT

Bill No. 2014 TOWN & COUNTY TAXES 001200 044200 14.002-2-7.5 RECEIVER'S STUB Town of: Freedom Pay By: 01/31/2014 **Bank Code** 0.00 596.57 596.57 School: Yorkshire/pioneer 02/28/2014 5.97 596.57 602.54 Property Address: 58 Freedom Rd TOTAL TAXES DUE 03/31/2014 11.93 596.57 608.50 \$596.57

Tingue Gene 10731 Rte. 16 Delevan, NY 14042



* For Fiscal Year 01/01/2014 to 12/31/2014

* Warrant Date 12/11/2013

Bill No. Sequence No.

21.49

001201

Page No.

1064 1 of 1

MAKE CHECKS PAYABLE TO:

Freedom Tax Collector 1188 Eagle Street POB 89 Sandusky, NY 14133

716-492-0961 ext 1

TO PAY IN PERSON

1188 Eagle St Mon 9:00AM-1PM

Wed 1-4PM (Jan only)

Thurs 1-4PM (Jan only) & 6-9PM

Fri 9:00AM-1PM Sat 9:00AM - Noon

Tingue Michael 11644 Worden Rd Delevan, NY 14042

SWIS S/B/L ADDRESS & LEGAL DESCRIPTION & CK DIGIT

044200 14.003-1-6

Address: 10780 Sandbank Rd

Town of: Freedom

School: Yorkshire/pioneer

NYS Tax & Finance School District Code:

312 - Vac w/imprv Roll Sect. 1

Parcel Acreage: Account No.

Bank Code

CNTY 19,991,024 **Estimated State Aid:**

71,400

100.00

71,400

TOWN 101,000

PROPERTY TAXPAYER'S BILL OF RIGHTS

The Total Assessed Value of this property is:

The Uniform Percentage of Value used to establish assessments in your municipality was:

The assessor estimates the Full Market Value of this property as of July 1, 2012 was:

If you feel your assessment is too high, you have the right to seek a reduction in the future. For further information, please talk to your assessor or go to www.cattco.org/real_property. Please note that the period for filing complaints

on the above assessment has passed.

For more information, call your assessor at 716/492-0961

Value Tax Purpose Full Value Estimate Value Exemption Exemption Tax Purpose Full Value Estimate

PROPERTY TAXES Taxing Purpose		Total Tax Levy	% Change From Prior Year	Taxable Assessed Value or Units	Rates per \$1000 or per Unit	Tax Amount
County Tax - 2014		974,852	6.0	71,400.00	8.311893	593.47
Medicaid		572,071	-1.1	71,400.00	4.877657	348.26
Town Tax - 2014		470,669	0.5	71,400.00	4.008312	286.19
Famersville Fire	TOTAL	20,463	15.3	71,400.00	1.016363	72.57
If 65 or over, and this is your primary residence, you may be						
eligible for a Sr. Citizen exemption. You must apply by 3/1.						

Property description(s): 36 06 03

PENALTY SCHEDULE	Penalty/Interest	<u>Amount</u>	Total Due	
Due By: 01/31/2014	0.00	1,300.49	1,300.49	
02/28/2014	13.00	1,300.49	1,313.49	
03/31/2014	26.01	1.300.49	1.326.50	

TOTAL TAXES DUE

\$1,300.49

001201

14.003-1-6

Apply For Third Party Notification By: 12/15/2014

10780 Sandbank Rd

CHECK BOX [] AND RETURN ENTIRE BILL FOR RECEIPT

2014 TOWN & COUNTY TAXES RECEIVER'S STUB Freedom Yorkshire/pioneer

03/31/2014

Pay By: 01/31/2014 0.00 1.300.49 1.300.49 02/28/2014 13.00 1,300.49 1,313.49

26.01

TOTAL TAXES DUE 1,326.50 \$1,300.49

Bill No.

044200

Bank Code

Tingue Michael 11644 Worden Rd Delevan, NY 14042

Town of:

School:

Property Address:



1,300.49

* For Fiscal Year 01/01/2014 to 12/31/2014

* Warrant Date 12/11/2013

Bill No. Sequence No.

001202 1065

Page No.

1 of 1

MAKE CHECKS PAYABLE TO:

Freedom Tax Collector 1188 Eagle Street POB 89 Sandusky, NY 14133

716-492-0961 ext 1

TO PAY IN PERSON

1188 Eagle St Mon 9:00AM-1PM Wed 1-4PM (Jan only)

Thurs 1-4PM (Jan only) & 6-9PM

Fri 9:00AM-1PM Sat 9:00AM - Noon

Tingue Michael J 11644 Worden Rd Delevan, NY 14042

SWIS S/B/L ADDRESS & LEGAL DESCRIPTION & CK DIGIT

6.004-1-4.1 044200 Address: 259 Bray Rd Town of: Freedom

School: Yorkshire/pioneer

NYS Tax & Finance School District Code:

312 - Vac w/imprv

Roll Sect. 1 Parcel Acreage: 5.35

Account No.

Bank Code

Estimated State Aid:

CNTY 19,991,024

TOWN 101,000

PROPERTY TAXPAYER'S BILL OF RIGHTS

The Total Assessed Value of this property is:

The Uniform Percentage of Value used to establish assessments in your municipality was:

The assessor estimates the Full Market Value of this property as of July 1, 2012 was:

If you feel your assessment is too high, you have the right to seek a reduction in the future. For further information,

on the above assessment has passed.

17,400

100.00

17,400

please talk to your assessor or go to www.cattco.org/real_property. Please note that the period for filing complaints

Exemption	Value Tax Purpose Full Value Estimate		Exemption Value		Tax Purpose	Full Value Estimate	

PROPERTY TAXES <u>Taxing Purpose</u>	Total Tax Levy	% Change From <u>Prior Year</u>	Taxable Assessed Value or Units	Rates per \$1000 or per Unit	Tax Amount	
County Tax - 2014	974,852	6.0	17,400.00	8.311893	144.63	
Medicaid	572,071	-1.1	17,400.00	4.877657	84.87	
Town Tax - 2014	470,669	0.5	17,400.00	4.008312	69.74	
Arcade Fire TO	TAL 51,819	8.6	17,400.00	.610259	10.62	
If 65 or over, and this is your primary residence, you may be						
eligible for a Sr. Citizen exemption. You must apply by 3/1.						
For more information, call your assessor at 716/492-0961						

Property description(s): 16 06 03

Penalty/Interest	Amount	<u> 1 otal Due</u>
0.00	309.86	309.86
3.10	309.86	312.96
6.20	309.86	316.06
	0.00 3.10	0.00 309.86 3.10 309.86

TOTAL TAXES DUE

\$309.86

Apply For Third Party Notification By: 12/15/2014

CHECK BOX [] AND RETURN ENTIRE BILL FOR RECEIPT

Bill No. 2014 TOWN & COUNTY TAXES 001202 044200 RECEIVER'S STUB 6.004-1-4.1 Freedom Town of: Pay By: 01/31/2014 **Bank Code** 0.00 309.86 309.86 School: Yorkshire/pioneer 02/28/2014 3.10 309.86 312.96 Property Address: 259 Bray Rd TOTAL TAXES DUE 03/31/2014 309.86 316.06 6.20 \$309.86

Tingue Michael J 11644 Worden Rd Delevan, NY 14042



* For Fiscal Year 01/01/2014 to 12/31/2014

* Warrant Date 12/11/2013

Bill No. Sequence No.

1.29

001203 1067

Page No. 1 of 1

MAKE CHECKS PAYABLE TO:

Freedom Tax Collector 1188 Eagle Street POB 89 Sandusky, NY 14133

716-492-0961 ext 1

TO PAY IN PERSON

1188 Eagle St Mon 9:00AM-1PM Wed 1-4PM (Jan only)

Thurs 1-4PM (Jan only) & 6-9PM

Fri 9:00AM-1PM Sat 9:00AM - Noon

Townsend Elwood D 529 Gilmore

Farmersville, NY 14060

SWIS S/B/L ADDRESS & LEGAL DESCRIPTION & CK DIGIT

23.002-2-13.4 044200 Address: 529 Gilmore Rd Town of: Freedom

Yorkshire/pioneer School:

NYS Tax & Finance School District Code:

72,000

100.00

72,000

210 - 1 Family Res Roll Sect. 1

Parcel Acreage:

Account No.

Bank Code

Estimated State Aid:

CNTY 19,991,024

TOWN 101,000

PROPERTY TAXPAYER'S BILL OF RIGHTS

The Total Assessed Value of this property is:

The Uniform Percentage of Value used to establish assessments in your municipality was: The assessor estimates the Full Market Value of this property as of July 1, 2012 was:

If you feel your assessment is too high, you have the right to seek a reduction in the future. For further information, please talk to your assessor or go to www.cattco.org/real_property. Please note that the period for filing complaints on the above assessment has passed.

Value Tax Purpose Full Value Estimate Value Tax Purpose Exemption Exemption Full Value Estimate Aged C/t 36,000 COUNTY 36,000 Aged C/t 36.000 TOWN 36,000

PROPERTY TAXES Taxing Purpose	,	Fotal Tax Levv	% Change From Prior Year	Taxable Assessed Value or Units	Rates per \$1000 or per Unit	Tax Amount
	-				<u> F</u>	
County Tax - 2014		974,852	6.0	36,000.00	8.311893	299.23
Medicaid		572,071	-1.1	36,000.00	4.877657	175.60
Town Tax - 2014		470,669	0.5	36,000.00	4.008312	144.30
Famersville Fire To	OTAL	20,463	15.3	72,000.00	1.016363	73.18
If 65 or over, and this is your primary residence, you may be						
eligible for a Sr. Citizen exemption. You must apply by 3/1.						
For more information, call your assessor at 716/492-0961						

Property description(s): 17 06 03

Penalty/Interest	Amount	<u> 1 otal Due</u>
0.00	692.31	692.31
6.92	692.31	699.23
13.85	692.31	706.16
	0.00 6.92	0.00 692.31 6.92 692.31

TOTAL TAXES DUE

\$692.31

Apply For Third Party Notification By: 12/15/2014

CHECK BOX [] AND RETURN ENTIRE BILL FOR RECEIPT

Bill No. 2014 TOWN & COUNTY TAXES 001203 044200 23.002-2-13.4 RECEIVER'S STUB Freedom Town of: Pay By: 01/31/2014 **Bank Code** 0.00 692.31 692.31 School: Yorkshire/pioneer 02/28/2014 6.92 692.31 699.23 Property Address: 529 Gilmore Rd TOTAL TAXES DUE 03/31/2014 692.31 706.16 13.85 \$692.31

Townsend Elwood D 529 Gilmore Farmersville, NY 14060



* For Fiscal Year 01/01/2014 to 12/31/2014

* Warrant Date 12/11/2013

Bill No. Sequence No.

001204 1068

Page No.

1 of 1

MAKE CHECKS PAYABLE TO:

Freedom Tax Collector 1188 Eagle Street POB 89 Sandusky, NY 14133

716-492-0961 ext 1

TO PAY IN PERSON

1188 Eagle St Mon 9:00AM-1PM Wed 1-4PM (Jan only)

Thurs 1-4PM (Jan only) & 6-9PM

Fri 9:00AM-1PM Sat 9:00AM - Noon

Trabert Jenny A Trabert Robert L Jr 11540 North Rd Freedom, NY 14065

SWIS S/B/L ADDRESS & LEGAL DESCRIPTION & CK DIGIT

6.004-1-44.8 044200 Address: 11540 North Rd Town of: Freedom

Yorkshire/pioneer School:

NYS Tax & Finance School District Code:

115,600

100.00

115,600

210 - 1 Family Res Roll Sect. 1

Parcel Acreage:

Account No.

Bank Code

CNTY 19,991,024 **Estimated State Aid:**

3.80

TOWN 101,000

PROPERTY TAXPAYER'S BILL OF RIGHTS

The Total Assessed Value of this property is:

The Uniform Percentage of Value used to establish assessments in your municipality was: The assessor estimates the Full Market Value of this property as of July 1, 2012 was:

If you feel your assessment is too high, you have the right to seek a reduction in the future. For further information, please talk to your assessor or go to www.cattco.org/real_property. Please note that the period for filing complaints

on the above assessment has passed.

For more information, call your assessor at 716/492-0961

Value Tax Purpose Full Value Estimate Value Exemption Exemption Tax Purpose Full Value Estimate

PROPERTY TAX	<u>ES</u>		% Change From	Taxable Assessed Value or Units	Rates per \$1000	
Taxing Purpose		Total Tax Levy	Prior Year	Tunuse Tassessed Value of Chilis	or per Unit	Tax Amount
County Tax - 2014		974,852	6.0	115,600.00	8.311893	960.85
Medicaid		572,071	-1.1	115,600.00	4.877657	563.86
Town Tax - 2014		470,669	0.5	115,600.00	4.008312	463.36
School Relevy						1,305.40
Arcade Fire	TOTAL	51,819	8.6	115,600.00	.610259	70.55
If 65 or over, and this is your primary residence, you may be						
eligible for a Sr. Cit	tizen exemption.	You must apply by 3/1.				

Property description(s): 15 06 03

Penaity/Interest	Amount	<u> 1 otai Due</u>
0.00	3,364.02	3,364.02
33.64	3,364.02	3,397.66
67.28	3,364.02	3,431.30
	0.00 33.64	0.00 3,364.02 33.64 3,364.02

TOTAL TAXES DUE

\$3,364.02

Apply For Third Party Notification By: 12/15/2014

CHECK BOX [] AND RETURN ENTIRE BILL FOR RECEIPT

Bill No. 001204 2014 TOWN & COUNTY TAXES 044200 6.004-1-44.8 RECEIVER'S STUB Town of: Freedom Pay By: 01/31/2014 **Bank Code** 0.00 3.364.02 3,364.02 School: Yorkshire/pioneer 02/28/2014 33.64 3,364.02 3,397.66 Property Address: 11540 North Rd TOTAL TAXES DUE 03/31/2014 67.28 3,364.02 3,431.30 \$3,364.02

Trabert Jenny A Trabert Robert L Jr 11540 North Rd Freedom, NY 14065



* For Fiscal Year 01/01/2014 to 12/31/2014

* Warrant Date 12/11/2013

Bill No. Sequence No.

001205

Page No.

1069 1 of 1

MAKE CHECKS PAYABLE TO:

Freedom Tax Collector 1188 Eagle Street POB 89 Sandusky, NY 14133

716-492-0961 ext 1

TO PAY IN PERSON

1188 Eagle St Mon 9:00AM-1PM

Wed 1-4PM (Jan only)

Thurs 1-4PM (Jan only) & 6-9PM

Fri 9:00AM-1PM Sat 9:00AM - Noon

Tucker Daniel L Tucker Wilma J PO Box 51

Sandusky, NY 14133

SWIS S/B/L ADDRESS & LEGAL DESCRIPTION & CK DIGIT

14.005-1-33 044200 Address: 11472 Rte 98 Town of: Freedom

Yorkshire/pioneer School:

NYS Tax & Finance School District Code:

88.500

100.00

88.500

210 - 1 Family Res Roll Sect. 1 **Parcel Dimensions:** 80.00 X 85.00

Account No.

Bank Code

Estimated State Aid:

CNTY 19,991,024

TOWN 101,000

PROPERTY TAXPAYER'S BILL OF RIGHTS

The Total Assessed Value of this property is:

The Uniform Percentage of Value used to establish assessments in your municipality was:

The assessor estimates the Full Market Value of this property as of July 1, 2012 was:

If you feel your assessment is too high, you have the right to seek a reduction in the future. For further information, please talk to your assessor or go to www.cattco.org/real_property. Please note that the period for filing complaints on the above assessment has passed.

eligible for a Sr. Citizen exemption. You must apply by 3/1. For more information, call your assessor at 716/492-0961

Value Tax Purpose Full Value Estimate Value Exemption Exemption Tax Purpose Full Value Estimate

PROPERTY TAX Taxing Purpose	ŒS.	Total Tax Levy	% Change From <u>Prior Year</u>	Taxable Assessed Value or Units	Rates per \$1000 or per Unit	Tax Amount
County Tax - 2014		974,852	6.0	88,500.00	8.311893	735.60
Medicaid		572,071	-1.1	88,500.00	4.877657	431.67
Town Tax - 2014		470,669	0.5	88,500.00	4.008312	354.74
Arcade Fire	TOTAL	51,819	8.6	88,500.00	.610259	54.01
Light	TOTAL	2,500	0.0	88,500.00	.245637	21.74
If 65 or over, and this is your primary residence, you may be						

Property description(s): 38 06 03

Penalty/Interest	<u>Amount</u>	<u> 1 otal Due</u>
0.00	1,597.76	1,597.76
15.98	1,597.76	1,613.74
31.96	1,597.76	1,629.72
	0.00 15.98	0.00 1,597.76 15.98 1,597.76

TOTAL TAXES DUE

\$1,597.76

Apply For Third Party Notification By: 12/15/2014

Freedom

Yorkshire/pioneer

11472 Rte 98

CHECK BOX [] AND RETURN ENTIRE BILL FOR RECEIPT

2014 TOWN & COUNTY TAXES RECEIVER'S STUB

Pay By: 01/31/2014 0.00 1.597.76 1,597.76 02/28/2014 15.98 1,597.76 1,613.74 03/31/2014 31.96 1,597.76 1,629.72

TOTAL TAXES DUE

Bill No.

044200

Bank Code

\$1,597.76

001205

14.005-1-33

Tucker Daniel L Tucker Wilma J PO Box 51 Sandusky, NY 14133

Town of:

School:

Property Address:



* For Fiscal Year 01/01/2014 to 12/31/2014

* Warrant Date 12/11/2013

Bill No. Sequence No.

001206

Page No.

1070 1 of 1

MAKE CHECKS PAYABLE TO:

Freedom Tax Collector 1188 Eagle Street POB 89 Sandusky, NY 14133

716-492-0961 ext 1

TO PAY IN PERSON

1188 Eagle St Mon 9:00AM-1PM Wed 1-4PM (Jan only)

Thurs 1-4PM (Jan only) & 6-9PM

Fri 9:00AM-1PM Sat 9:00AM - Noon

Turk Michael T Turk Donna M 11879 North Rd Freedom, NY 14065

SWIS S/B/L ADDRESS & LEGAL DESCRIPTION & CK DIGIT

6.004-1-4.27 044200 Address: 11879 North Rd Town of: Freedom

Yorkshire/pioneer School:

NYS Tax & Finance School District Code: 270 - Mfg housing Roll Sect. 1

Parcel Acreage: 14.45

63,700

100.00

63,700

Account No.

Bank Code

Estimated State Aid:

CNTY 19,991,024

TOWN 101,000

PROPERTY TAXPAYER'S BILL OF RIGHTS

The Total Assessed Value of this property is:

For more information, call your assessor at 716/492-0961

The Uniform Percentage of Value used to establish assessments in your municipality was: The assessor estimates the Full Market Value of this property as of July 1, 2012 was:

If you feel your assessment is too high, you have the right to seek a reduction in the future. For further information, please talk to your assessor or go to www.cattco.org/real_property. Please note that the period for filing complaints on the above assessment has passed.

Value Tax Purpose Full Value Estimate Value Exemption Exemption Tax Purpose Full Value Estimate

PROPERTY TAX	ŒS.		% Change From	Taxable Assessed Value or Units	Rates per \$1000	
Taxing Purpose		Total Tax Levy	Prior Year		or per Unit	Tax Amount
County Tax - 2014		974,852	6.0	63,700.00	8.311893	529.47
Medicaid		572,071	-1.1	63,700.00	4.877657	310.71
Town Tax - 2014		470,669	0.5	63,700.00	4.008312	255.33
Arcade Fire	TOTAL	51,819	8.6	63,700.00	.610259	38.87
If 65 or over, and this is your primary residence, you may be						
eligible for a Sr. Citizen exemption. You must apply by 3/1.						

Property description(s): 16 06 03

PENALTY SCHEDULE	Penaity/Interest	<u>Amount</u>	Total Due
Due By: 01/31/2014	0.00	1,134.38	1,134.38
02/28/2014	11.34	1,134.38	1,145.72
03/31/2014	22.69	1,134.38	1,157.07

TOTAL TAXES DUE

\$1,134.38

Apply For Third Party Notification By: 12/15/2014

CHECK BOX [] AND RETURN ENTIRE BILL FOR RECEIPT

Bill No. 2014 TOWN & COUNTY TAXES 001206 044200 6.004-1-4.27 RECEIVER'S STUB Town of: Freedom Pay By: 01/31/2014 **Bank Code** 0.00 1.134.38 1.134.38 School: Yorkshire/pioneer 02/28/2014 11.34 1,134.38 1,145.72 Property Address: 11879 North Rd TOTAL TAXES DUE 03/31/2014 22.69 1,134.38 1,157.07 \$1,134.38

Turk Michael T Turk Donna M 11879 North Rd Freedom, NY 14065



* For Fiscal Year 01/01/2014 to 12/31/2014

* Warrant Date 12/11/2013

Bill No. Sequence No.

001207 1071

Page No.

1 of 1

MAKE CHECKS PAYABLE TO:

Freedom Tax Collector 1188 Eagle Street POB 89 Sandusky, NY 14133

716-492-0961 ext 1

TO PAY IN PERSON

1188 Eagle St Mon 9:00AM-1PM Wed 1-4PM (Jan only)

Thurs 1-4PM (Jan only) & 6-9PM

Fri 9:00AM-1PM Sat 9:00AM - Noon

Unger Christopher Unger Nancy L 11500 Nys Řte 98 PO Box 85 Sandusky, NY 14133

SWIS S/B/L ADDRESS & LEGAL DESCRIPTION & CK DIGIT

14.005-1-27 044200 Address: 11500 Rte 98 Town of: Freedom

School: Yorkshire/pioneer

NYS Tax & Finance School District Code: Roll Sect. 1

210 - 1 Family Res Parcel Acreage: 1.55

58,000

100.00

58,000

Account No.

Bank Code

Estimated State Aid:

CNTY 19,991,024

TOWN 101,000

PROPERTY TAXPAYER'S BILL OF RIGHTS

The Total Assessed Value of this property is:

The Uniform Percentage of Value used to establish assessments in your municipality was: The assessor estimates the Full Market Value of this property as of July 1, 2012 was:

If you feel your assessment is too high, you have the right to seek a reduction in the future. For further information, please talk to your assessor or go to www.cattco.org/real_property. Please note that the period for filing complaints

on the above assessment has passed.

Value Tax Purpose Full Value Estimate Value Exemption Exemption Tax Purpose Full Value Estimate 8,700 COUNTY/TOWN Wvet C/t 8,700

PROPERTY TA Taxing Purpose		Total Tax Levy	% Change From <u>Prior Year</u>	Taxable Assessed Value or Units	Rates per \$1000 or per Unit	Tax Amount
County Tax - 201	4	974,852	6.0	49,300.00	8.311893	409.78
Medicaid		572,071	-1.1	49,300.00	4.877657	240.47
Town Tax - 2014		470,669	0.5	49,300.00	4.008312	197.61
School Relevy						431.73
Arcade Fire	TOTAL	51,819	8.6	58,000.00	.610259	35.40
Light	TOTAL	2,500	0.0	58,000.00	.245637	14.25
TC 65						

If 65 or over, and this is your primary residence, you may be eligible for a Sr. Citizen exemption. You must apply by 3/1. For more information, call your assessor at 716/492-0961

Taxes from one or more prior levies remain due and owing as of 12/10/12. For payment information contact the County Treasurers

Office at 716/701-3296 or 716/938-2290.

CONTINUED FAILURE TO PAY ALL OF THE TAXES LEVIED AGAINST THE

Property description(s): 38 06 03

Penaity/Interest	<u>Amount</u>	<u> 1 otai Due</u>
0.00	1,329.24	1,329.24
13.29	1,329.24	1,342.53
26.58	1,329.24	1,355.82
	0.00 13.29	0.00 1,329.24 13.29 1,329.24

TOTAL TAXES DUE

\$1,329.24

** Prior Taxes Due **

Apply For Third Party Notification By: 12/15/2014

CHECK BOX [] AND RETURN ENTIRE BILL FOR RECEIPT

Bill No. 001207 2014 TOWN & COUNTY TAXES 044200 14.005-1-27 RECEIVER'S STUB Town of: Freedom Pay By: 01/31/2014 **Bank Code** 0.00 1,329,24 1,329,24 School: Yorkshire/pioneer 02/28/2014 13.29 1,329.24 1,342.53 Property Address: 11500 Rte 98 TOTAL TAXES DUE 03/31/2014 26.58 1.329.24 1,355.82 \$1,329.24

Unger Christopher Unger Nancy L 11500 Nys Rte 98 PO Box 85 Sandusky, NY 14133



* For Fiscal Year 01/01/2014 to 12/31/2014

* Warrant Date 12/11/2013

Bill No. Sequence No.

001208

1072

Page No.

1 of 1

MAKE CHECKS PAYABLE TO:

Freedom Tax Collector 1188 Eagle Street POB 89 Sandusky, NY 14133

716-492-0961 ext 1

TO PAY IN PERSON

1188 Eagle St Mon 9:00AM-1PM Wed 1-4PM (Jan only)

Thurs 1-4PM (Jan only) & 6-9PM

Fri 9:00AM-1PM Sat 9:00AM - Noon

Uplinger Richard E Gursslin Sandra L(ha 59 Freedom Rd Freedom, NY 14065

SWIS S/B/L ADDRESS & LEGAL DESCRIPTION & CK DIGIT

044200 14.002-2-7.2 Address: 59 Freedom Rd Town of: Freedom

Yorkshire/pioneer School:

NYS Tax & Finance School District Code:

100,200

210 - 1 Family Res Roll Sect. 1 4.40

Parcel Acreage: Account No.

Bank Code

Estimated State Aid:

CNTY 19,991,024

TOWN 101,000

PROPERTY TAXPAYER'S BILL OF RIGHTS

The Total Assessed Value of this property is:

The Uniform Percentage of Value used to establish assessments in your municipality was: 100.00 The assessor estimates the Full Market Value of this property as of July 1, 2012 was: 100,200

If you feel your assessment is too high, you have the right to seek a reduction in the future. For further information, please talk to your assessor or go to www.cattco.org/real property. Please note that the period for filing complaints

on the above assessment has passed.

Exemption	<u>Value</u>	Tax Purpose	Full Value Estimate	Exemption	Value	Tax Purpose	Full Value Estimate
------------------	--------------	-------------	---------------------	------------------	-------	-------------	---------------------

PROPERTY TAX <u>Taxing Purpose</u>	<u>ES</u>	Total Tax Levy	% Change From <u>Prior Year</u>	Taxable Assessed Value or Units	Rates per \$1000 or per Unit	Tax Amount
County Tax - 2014		974,852	6.0	100,200.00	8.311893	832.85
Medicaid		572,071	-1.1	100,200.00	4.877657	488.74
Town Tax - 2014		470,669	0.5	100,200.00	4.008312	401.63
School Relevy						1,071.82
Arcade Fire	TOTAL	51,819	8.6	100,200.00	.610259	61.15
If 65 or over, and the	his is your prima	ary residence, you may be				
1: 11 6 6 6		37 . 1 1 0/1				

eligible for a Sr. Citizen exemption. You must apply by 3/1. For more information, call your assessor at 716/492-0961 Taxes from one or more prior levies remain due and owing as of

12/10/12. For payment information contact the County Treasurers

Office at 716/701-3296 or 716/938-2290.

CONTINUED FAILURE TO PAY ALL OF THE TAXES LEVIED AGAINST THE

PROPERTY WILL RESULT IN THE LOSS OF YOUR PROPERTY.

Property description(s): 05 06 03

PENALTY SCHEDULE	Penalty/Interest	Amount	Total Due	TOTAL TAX
Due By: 01/31/2014	0.00	2,856.19	2,856.19	TOTAL TAX
02/28/2014	28.56	2,856.19	2,884.75	
03/31/2014	57.12	2,856.19	2,913.31	

XES DUE

\$2,856.19

Apply For Third Party Notification By: 12/15/2014

CHECK BOX [] AND RETURN ENTIRE BILL FOR RECEIPT

2014 TOWN & COUNTY TAXES RECEIVER'S STUB Freedom Town of: Pay By: 01/31/2014 **Bank Code** 0.00 2.856.19 2.856.19 School: Yorkshire/pioneer 02/28/2014 28.56 2,856.19 2,884.75 Property Address: 59 Freedom Rd

Uplinger Richard E Gursslin Sandra L(ha 59 Freedom Rd Freedom, NY 14065

03/31/2014 57.12 2,856.19 2,913.31

TOTAL TAXES DUE

044200 14.002-2-7.2

001208

\$2,856.19

** Prior Taxes Due **

Bill No.



* For Fiscal Year 01/01/2014 to 12/31/2014

* Warrant Date 12/11/2013

Bill No. Sequence No.

001209

Page No.

1073 1 of 1

MAKE CHECKS PAYABLE TO:

Freedom Tax Collector 1188 Eagle Street POB 89 Sandusky, NY 14133

716-492-0961 ext 1

TO PAY IN PERSON

1188 Eagle St Mon 9:00AM-1PM Wed 1-4PM (Jan only)

Thurs 1-4PM (Jan only) & 6-9PM

Fri 9:00AM-1PM Sat 9:00AM - Noon

Urbanski John D Urbanski Sandra J 15 Eastwood Dr West Seneca, NY 14224

SWIS S/B/L ADDRESS & LEGAL DESCRIPTION & CK DIGIT

044200 22.002-3-6.4 Address: Blue St Town of: Freedom

Yorkshire/pioneer School:

NYS Tax & Finance School District Code:

52,800

100.00

52,800

312 - Vac w/imprv Roll Sect. 1

Parcel Acreage: 59.60 Account No.

Bank Code

Estimated State Aid:

CNTY 19,991,024

TOWN 101,000

PROPERTY TAXPAYER'S BILL OF RIGHTS

The Total Assessed Value of this property is:

The Uniform Percentage of Value used to establish assessments in your municipality was: The assessor estimates the Full Market Value of this property as of July 1, 2012 was:

If you feel your assessment is too high, you have the right to seek a reduction in the future. For further information, please talk to your assessor or go to www.cattco.org/real_property. Please note that the period for filing complaints

on the above assessment has passed.

Exemption	<u>Value</u>	Tax Purpose	Full Value Estimate	Exemption	Value	Tax Purpose	Full Value Estimate
------------------	--------------	-------------	---------------------	------------------	-------	-------------	---------------------

PROPERTY TAXES		% Change From	Taxable Assessed Value or Units	Rates per \$1000		
Taxing Purpose	Total Tax Levy	Prior Year		or per Unit	Tax Amount	
County Tax - 2014	974,852	6.0	52,800.00	8.311893	438.87	
Medicaid	572,071	-1.1	52,800.00	4.877657	257.54	
Town Tax - 2014	470,669	0.5	52,800.00	4.008312	211.64	
Famersville Fire TOTAL	20,463	15.3	52,800.00	1.016363	53.66	
If 65 or over, and this is your primary residence, you may be						
eligible for a Sr. Citizen exemption. You must apply by 3/1.						
For more information, call your as	sessor at 716/492-0961					

PENALTY SCHEDULE	Penalty/Interest	Amount	Total Due	TOTAL TAVES DIE	\$961.71
Due By: 01/31/2014	0.00	961.71	961.71	TOTAL TAXES DUE	\$901./1
02/28/2014	9.62	961.71	971.33		
03/31/2014	10.23	061.71	080 04		

Apply For Third Party Notification By: 12/15/2014

CHECK BOX [] AND RETURN ENTIRE BILL FOR RECEIPT

Bill No. 001209 2014 TOWN & COUNTY TAXES 044200 22.002-3-6.4 RECEIVER'S STUB Freedom Town of: Pay By: 01/31/2014 **Bank Code** 0.00 961.71 961.71 School: Yorkshire/pioneer 02/28/2014 9.62 961.71 971.33 Property Address: Blue St TOTAL TAXES DUE 980.94 03/31/2014 19.23 961.71 \$961.71

Urbanski John D Urbanski Sandra J 15 Eastwood Dr West Seneca, NY 14224



* For Fiscal Year 01/01/2014 to 12/31/2014

* Warrant Date 12/11/2013

Bill No. Sequence No.

001210 1074

Page No.

1 of 1

MAKE CHECKS PAYABLE TO:

Freedom Tax Collector 1188 Eagle Street POB 89 Sandusky, NY 14133

716-492-0961 ext 1

1188 Eagle St Mon 9:00AM-1PM Wed 1-4PM (Jan only) Thurs 1-4PM (Jan only) & 6-9PM

> Fri 9:00AM-1PM Sat 9:00AM - Noon

TO PAY IN PERSON

Urbanski John D Urbanski Sandra J 15 Eastwood Dr West Seneca, NY 14224

SWIS S/B/L ADDRESS & LEGAL DESCRIPTION & CK DIGIT

23.001-1-1.3 044200 Address: 10183 Blue St Town of: Freedom

School: Yorkshire/pioneer

NYS Tax & Finance School District Code:

240 - Rural res Roll Sect. 1 Parcel Acreage: 47.80

138,900

Account No.

Bank Code

Estimated State Aid:

CNTY 19,991,024

TOWN 101,000

PROPERTY TAXPAYER'S BILL OF RIGHTS

The Total Assessed Value of this property is:

The Uniform Percentage of Value used to establish assessments in your municipality was: 100.00 The assessor estimates the Full Market Value of this property as of July 1, 2012 was: 138,900

If you feel your assessment is too high, you have the right to seek a reduction in the future. For further information, please talk to your assessor or go to www.cattco.org/real_property. Please note that the period for filing complaints on the above assessment has passed.

Value Tax Purpose Exemption

Exemption	Value	Tax Purpose	Full Value Estimate	Exemption	<u>Value</u>	Tax Purpose	Full Value Estimate

PROPERTY TAXES Taxing Purpose	Total Tax Levy	% Change From <u>Prior Year</u>	Taxable Assessed Value or Units	Rates per \$1000 or per Unit	Tax Amount		
County Tax - 2014	974.852	6.0	138.900.00	8.311893	1,154.52		
Medicaid	572,071	-1.1	138,900.00	4.877657	677.51		
Town Tax - 2014	470,669	0.5	138,900.00	4.008312	556.75		
Famersville Fire TOTAL	20,463	15.3	138,900.00	1.016363	141.17		
If 65 or over, and this is your primary residence, you may be							
eligible for a Sr. Citizen exemption. You must apply by 3/1.							
For more information, call your ass	essor at 716/492-0961						

Ff 480.70 Property description(s): 01 06 04

PENALTY SCHEDULE	Penalty/Interest	Amount	Total Due
Due By: 01/31/2014	0.00	2,529.95	2,529.95
02/28/2014	25.30	2,529.95	2,555.25
03/31/2014	50.60	2,529.95	2,580.55

TOTAL TAXES DUE

\$2,529.95

Apply For Third Party Notification By: 12/15/2014

CHECK BOX [] AND RETURN ENTIRE BILL FOR RECEIPT

Bill No. 2014 TOWN & COUNTY TAXES 001210 044200 23.001-1-1.3 RECEIVER'S STUB Town of: Freedom Pay By: 01/31/2014 **Bank Code** 0.00 2,529,95 2,529,95 School: Yorkshire/pioneer 02/28/2014 25.30 2,529.95 2,555.25 Property Address: 10183 Blue St TOTAL TAXES DUE 03/31/2014 50.60 2,529.95 2,580.55 \$2,529.95

Urbanski John D Urbanski Sandra J 15 Eastwood Dr West Seneca, NY 14224



* For Fiscal Year 01/01/2014 to 12/31/2014

* Warrant Date 12/11/2013

Bill No. Sequence No.

001211 1075

Page No.

1 of 1

MAKE CHECKS PAYABLE TO:

Freedom Tax Collector 1188 Eagle Street POB 89 Sandusky, NY 14133

716-492-0961 ext 1

TO PAY IN PERSON

1188 Eagle St Mon 9:00AM-1PM

Wed 1-4PM (Jan only)

Thurs 1-4PM (Jan only) & 6-9PM

Fri 9:00AM-1PM Sat 9:00AM - Noon Town of: School:

044200

Address:

Yorkshire/pioneer

23.001-1-17.2

Blue St

Freedom

NYS Tax & Finance School District Code:

36,500

100.00

36,500

105 - Vac farmland Roll Sect. 1

SWIS S/B/L ADDRESS & LEGAL DESCRIPTION & CK DIGIT

Parcel Acreage: Account No.

30.95

Bank Code

Estimated State Aid:

CNTY 19,991,024

TOWN 101,000

PROPERTY TAXPAYER'S BILL OF RIGHTS

Urbanski John D

Urbanski Sandra J 15 Eastwood Dr

West Seneca, NY 14224

The Total Assessed Value of this property is:

The Uniform Percentage of Value used to establish assessments in your municipality was:

The assessor estimates the Full Market Value of this property as of July 1, 2012 was:

If you feel your assessment is too high, you have the right to seek a reduction in the future. For further information,

please talk to your assessor or go to www.cattco.org/real_property. Please note that the period for filing complaints on the above assessment has passed.

Value Tax Purpose Full Value Estimate Value Exemption Exemption Tax Purpose Full Value Estimate

PROPERTY TAXES Taxing Purpose	Total Tax Levy	% Change From <u>Prior Year</u>	Taxable Assessed Value or Units	Rates per \$1000 or per Unit	Tax Amount	
County Tax - 2014	974,852	6.0	36,500.00	8.311893	303.38	
Medicaid	572,071	-1.1	36,500.00	4.877657	178.03	
Town Tax - 2014	470,669	0.5	36,500.00	4.008312	146.30	
Famersville Fire TOTAL	20,463	15.3	36,500.00	1.016363	37.10	
If 65 or over, and this is your primary residence, you may be						
eligible for a Sr. Citizen exemption.	You must apply by 3/1.					

Ff 444.00 Property description(s): 33 06 03

For more information, call your assessor at 716/492-0961

PENALTY SCHEDULE	renaity/interest	Amount	Total Due
Due By: 01/31/2014	0.00	664.81	664.81
02/28/2014	6.65	664.81	671.46
03/31/2014	13.30	664.81	678.11
			-

TOTAL TAXES DUE

\$664.81

Apply For Third Party Notification By: 12/15/2014

CHECK BOX [] AND RETURN ENTIRE BILL FOR RECEIPT

Bill No. 001211 2014 TOWN & COUNTY TAXES 044200 23.001-1-17.2 RECEIVER'S STUB Town of: Freedom Pay By: 01/31/2014 **Bank Code** 0.00 664.81 664.81 School: Yorkshire/pioneer 02/28/2014 6.65 664.81 671.46 Property Address: TOTAL TAXES DUE Blue St 03/31/2014 13.30 664.81 678.11 \$664.81

Urbanski John D Urbanski Sandra J 15 Eastwood Dr West Seneca, NY 14224



* For Fiscal Year 01/01/2014 to 12/31/2014

* Warrant Date 12/11/2013

Bill No. Sequence No.

001212

Page No.

1076 1 of 1

MAKE CHECKS PAYABLE TO:

Freedom Tax Collector 1188 Eagle Street POB 89 Sandusky, NY 14133

716-492-0961 ext 1

TO PAY IN PERSON

1188 Eagle St Mon 9:00AM-1PM Wed 1-4PM (Jan only)

Thurs 1-4PM (Jan only) & 6-9PM

Fri 9:00AM-1PM Sat 9:00AM - Noon

Uschold Raymond F 10 Rosary Ave Buffalo, NY 14218

SWIS S/B/L ADDRESS & LEGAL DESCRIPTION & CK DIGIT

13.002-1-27.3 044200 Address: 1741 Cheney Rd Town of: Freedom

School: Yorkshire/pioneer

NYS Tax & Finance School District Code:

9,400

9,400

100.00

314 - Rural vac<10 Roll Sect. 1

1.80

Parcel Acreage: Account No.

Bank Code

Estimated State Aid:

CNTY 19,991,024

TOWN 101,000

PROPERTY TAXPAYER'S BILL OF RIGHTS

The Total Assessed Value of this property is:

For more information, call your assessor at 716/492-0961

The Uniform Percentage of Value used to establish assessments in your municipality was:

The assessor estimates the Full Market Value of this property as of July 1, 2012 was: If you feel your assessment is too high, you have the right to seek a reduction in the future. For further information,

please talk to your assessor or go to www.cattco.org/real_property. Please note that the period for filing complaints on the above assessment has passed.

Value Tax Purpose Full Value Estimate Value Exemption Exemption Tax Purpose Full Value Estimate

PROPERTY TAX Taxing Purpose	ŒS	Total Tax Levy	% Change From <u>Prior Year</u>	Taxable Assessed Value or Units	Rates per \$1000 or per Unit	Tax Amount
County Tax - 2014		974,852	6.0	9,400.00	8.311893	78.13
Medicaid		572,071	-1.1	9,400.00	4.877657	45.85
Town Tax - 2014		470,669	0.5	9,400.00	4.008312	37.68
Arcade Fire	TOTAL	51,819	8.6	9,400.00	.610259	5.74
If 65 or over, and the	his is your prima	ry residence, you may be				
eligible for a Sr. Ci	tizen exemption.	You must apply by 3/1.				

Property description(s): 14 06 04

PENALTY SCHEDULE	Penalty/Interest	<u>Amount</u>	Total Due
Due By: 01/31/2014	0.00	167.40	167.40
02/28/2014	1.67	167.40	169.07
03/31/2014	3.35	167.40	170.75

TOTAL TAXES DUE

\$167.40

Apply For Third Party Notification By: 12/15/2014

CHECK BOX [] AND RETURN ENTIRE BILL FOR RECEIPT

Bill No. 001212 2014 TOWN & COUNTY TAXES 044200 13.002-1-27.3 RECEIVER'S STUB Freedom Town of: Pay By: 01/31/2014 **Bank Code** 0.00 167.40 167.40 School: Yorkshire/pioneer 02/28/2014 1.67 167.40 169.07 Property Address: TOTAL TAXES DUE 1741 Cheney Rd 03/31/2014 167.40 170.75 3.35 \$167.40

Uschold Raymond F 10 Rosary Ave Buffalo, NY 14218



* For Fiscal Year 01/01/2014 to 12/31/2014

* Warrant Date 12/11/2013

Bill No. Sequence No.

001215

Page No.

1077 1 of 1

Roll Sect. 1

MAKE CHECKS PAYABLE TO:

Freedom Tax Collector 1188 Eagle Street POB 89 Sandusky, NY 14133

716-492-0961 ext 1

TO PAY IN PERSON

1188 Eagle St Mon 9:00AM-1PM Wed 1-4PM (Jan only)

Thurs 1-4PM (Jan only) & 6-9PM

Fri 9:00AM-1PM Sat 9:00AM - Noon

Vickman Lowell L Vickman Leanne L 11346 Bixby Hill Rd Delevan, NY 14042

SWIS S/B/L ADDRESS & LEGAL DESCRIPTION & CK DIGIT

044200 13.002-1-3.6

Address: 11346 Bixby Hill Rd

Town of: Freedom

Yorkshire/pioneer School:

NYS Tax & Finance School District Code:

270 - Mfg housing 1.10

Parcel Acreage: Account No.

Bank Code

CNTY 19,991,024 **Estimated State Aid:** 40,600

100.00

40,600

TOWN 101,000

PROPERTY TAXPAYER'S BILL OF RIGHTS

The Total Assessed Value of this property is:

The Uniform Percentage of Value used to establish assessments in your municipality was: The assessor estimates the Full Market Value of this property as of July 1, 2012 was:

If you feel your assessment is too high, you have the right to seek a reduction in the future. For further information, please talk to your assessor or go to www.cattco.org/real_property. Please note that the period for filing complaints

on the above assessment has passed.

Exemption	<u>Value</u> <u>Tax Purpose</u> <u>Full Value Estimate</u>	Exemption	<u>Value</u> <u>Tax Purpose</u>	Full Value Estimate
Cvet C/t	10,150 COUNTY/TOWN 10,150	Aged C/t	15,225 COUNTY	15,225
Aged C/t	15,225 TOWN 15,225			

PROPERTY TAXES <u>Taxing Purpose</u>		Total Tax Levy	% Change From <u>Prior Year</u>	Taxable Assessed Value or Units	Rates per \$1000 or per Unit	Tax Amount
County Tax - 2014		974,852	6.0	15,225.00	8.311893	126.55
Medicaid		572,071	-1.1	15,225.00	4.877657	74.26
Town Tax - 2014		470,669	0.5	15,225.00	4.008312	61.03
Delevan Fire	TOTAL	9,000	0.0	40,600.00	.386094	15.68
If 65 on aroun and this is		, manidam an array many ha				

If 65 or over, and this is your primary residence, you may be eligible for a Sr. Citizen exemption. You must apply by 3/1. For more information, call your assessor at 716/492-0961 Taxes from one or more prior levies remain due and owing as of

12/10/12. For payment information contact the County Treasurers

Office at 716/701-3296 or 716/938-2290.

CONTINUED FAILURE TO PAY ALL OF THE TAXES LEVIED AGAINST THE

PROPERTY WILL RESULT IN THE LOSS OF YOUR PROPERTY.

Property description(s): 22 06 04

PENALTY SCHEDULE	Penalty/Interest	Amount	Total Due	TOTAL TAVECDIE
Due By: 01/31/2014	0.00	277.52	277.52	TOTAL TAXES DUE
02/28/2014	2.78	277.52	280.30	
03/31/2014	5.55	277.52	283.07	

\$277.52

Apply For Third Party Notification By: 12/15/2014

CHECK BOX [] AND RETURN ENTIRE BILL FOR RECEIPT

		2014 TOWN &	COUNTY TA	XES		Bill No. 001215
Town of:	Freedom	RECEIVER	'S STUB			044200 13.002-1-3.6
School:	Yorkshire/pioneer	Pay By: 01/31/2014	0.00	277.52	277.52	Bank Code
Property Address:	1	02/28/2014	2.78	277.52	280.30	TOTAL TAXES DUE
Troperty Tradicess.	113 to Bixoy Tim Ru	03/31/2014	5.55	277.52	283.07	\$277.52
Vickman Lowe	ell L					** Prior Taxes Due **

Vickman Lowell L Vickman Leanne L 11346 Bixby Hill Rd Delevan, NY 14042



* For Fiscal Year 01/01/2014 to 12/31/2014

* Warrant Date 12/11/2013

Bill No. Sequence No.

001216 1078

Page No.

1 of 1

MAKE CHECKS PAYABLE TO:

Freedom Tax Collector 1188 Eagle Street POB 89 Sandusky, NY 14133

716-492-0961 ext 1

TO PAY IN PERSON

Wed 1-4PM (Jan only)

Thurs 1-4PM (Jan only) & 6-9PM

1188 Eagle St Mon 9:00AM-1PM

Fri 9:00AM-1PM Sat 9:00AM - Noon

Vieira Lidia C

2227 Middlesmoor Cres

Burlington, Ontario, Canada L7P

SWIS S/B/L ADDRESS & LEGAL DESCRIPTION & CK DIGIT

6.004-1-13 044200 Address: Scotch Rd Town of: Freedom

Yorkshire/pioneer School:

NYS Tax & Finance School District Code:

42,700

100.00

42,700

260 - Seasonal res Roll Sect. 1 **Parcel Dimensions:** 157.60 X 264.80

Account No.

Estimated State Aid:

Bank Code

CNTY 19,991,024

TOWN 101,000

PROPERTY TAXPAYER'S BILL OF RIGHTS

The Total Assessed Value of this property is:

The Uniform Percentage of Value used to establish assessments in your municipality was:

The assessor estimates the Full Market Value of this property as of July 1, 2012 was:

If you feel your assessment is too high, you have the right to seek a reduction in the future. For further information, please talk to your assessor or go to www.cattco.org/real_property. Please note that the period for filing complaints

on the above assessment has passed.

Exemption	Value	Tax Purpose	Full Value Estimate	Exemption	Value	Tax Purpose	Full Value Estimate
Exchiption	v aruc	Tux Turpose	I dii value Estillate	Excliption	v aruc	Tax Turpose	Tull value Estillate

PROPERTY TAX	<u>ES</u>		% Change From	Taxable Assessed Value or Units	Rates per_\$1000	
Taxing Purpose		Total Tax Levy	<u>Prior Year</u>		<u>or per Unit</u>	Tax Amount
County Tax - 2014		974,852	6.0	42,700.00	8.311893	354.92
Medicaid		572,071	-1.1	42,700.00	4.877657	208.28
Town Tax - 2014		470,669	0.5	42,700.00	4.008312	171.15
Arcade Fire	TOTAL	51,819	8.6	42,700.00	.610259	26.06
If 65 or over, and this is your primary residence, you may be						
eligible for a Sr. Ci	tizen exemption.	You must apply by 3/1.				
For more informati	on, call your ass	essor at 716/492-0961				

Property description(s): 07 06 03 Blooming Hill Sd Lot 22

PENALTY SCHEDULE	Penalty/Interest	Amount	Total Due
Due By: 01/31/2014	0.00	760.41	760.41
02/28/2014	7.60	760.41	768.01
03/31/2014	15.21	760.41	775.62

TOTAL TAXES DUE

\$760.41

001216

\$760.41

6.004-1-13

Bill No.

760.41

768.01

775.62

Bank Code

044200

TOTAL TAXES DUE

Apply For Third Party Notification By: 12/15/2014

CHECK BOX [] AND RETURN ENTIRE BILL FOR RECEIPT

2014 TOWN & COUNTY TAXES RECEIVER'S STUB Town of: Freedom School: Yorkshire/pioneer

Pay By: 01/31/2014 0.00 760.41 02/28/2014 7.60 760.41

15.21

03/31/2014

Vieira Lidia C 2227 Middlesmoor Cres Burlington, Ontario, Canada L7P

Scotch Rd

Property Address:

760.41

* For Fiscal Year 01/01/2014 to 12/31/2014

* Warrant Date 12/11/2013

Bill No. Sequence No.

001219 1079

1 of 1

Page No.

MAKE CHECKS PAYABLE TO:

Freedom Tax Collector 1188 Eagle Street POB 89 Sandusky, NY 14133

716-492-0961 ext 1

TO PAY IN PERSON

1188 Eagle St Mon 9:00AM-1PM Wed 1-4PM (Jan only)

Thurs 1-4PM (Jan only) & 6-9PM

Fri 9:00AM-1PM Sat 9:00AM - Noon

Virga David 11505 Nys Rte 98 Freedom, NY 14133

SWIS S/B/L ADDRESS & LEGAL DESCRIPTION & CK DIGIT

14.005-1-11 044200 Address: 11505 Rte 98 Town of: Freedom

School: Yorkshire/pioneer

NYS Tax & Finance School District Code: Roll Sect. 1

64,100

100.00

210 - 1 Family Res **Parcel Dimensions:** 98.00 X 200.00

Account No.

Bank Code

Estimated State Aid:

CNTY 19,991,024

TOWN 101,000

PROPERTY TAXPAYER'S BILL OF RIGHTS

The Total Assessed Value of this property is:

The Uniform Percentage of Value used to establish assessments in your municipality was: The assessor estimates the Full Market Value of this property as of July 1, 2012 was:

64,100 If you feel your assessment is too high, you have the right to seek a reduction in the future. For further information, please talk to your assessor or go to www.cattco.org/real_property. Please note that the period for filing complaints

on the above assessment has passed.

For more information, call your assessor at 716/492-0961

Value Tax Purpose Full Value Estimate Value Exemption Exemption Tax Purpose Full Value Estimate

PROPERTY TAX	<u>ES</u>		% Change From	Taxable Assessed Value or Units	Rates per \$1000		
Taxing Purpose		Total Tax Levy	<u>Prior Year</u>		<u>or per Unit</u>	Tax Amount	
County Tax - 2014		974,852	6.0	64,100.00	8.311893	532.79	
Medicaid		572,071	-1.1	64,100.00	4.877657	312.66	
Town Tax - 2014		470,669	0.5	64,100.00	4.008312	256.93	
Arcade Fire	TOTAL	51,819	8.6	64,100.00	.610259	39.12	
Light	TOTAL	2,500	0.0	64,100.00	.245637	15.75	
If 65 or over, and the	his is your prima	ry residence, you may be					
eligible for a Sr. Ci	eligible for a Sr. Citizen exemption. You must apply by 3/1.						

Property description(s): 38 06 03

PENALTY SCHEDULE	renaity/interest	Amount	<u> 10tai Due</u>
Due By: 01/31/2014	0.00	1,157.25	1,157.25
02/28/2014	11.57	1,157.25	1,168.82
03/31/2014	23.15	1,157.25	1,180.40

TOTAL TAXES DUE

\$1,157.25

Apply For Third Party Notification By: 12/15/2014

CHECK BOX [] AND RETURN ENTIRE BILL FOR RECEIPT

Bill No. 2014 TOWN & COUNTY TAXES 001219 044200 RECEIVER'S STUB 14.005-1-11 Town of: Freedom Pay By: 01/31/2014 **Bank Code** 0.00 1.157.25 1.157.25 School: Yorkshire/pioneer 02/28/2014 11.57 1,157.25 1,168.82 Property Address: 11505 Rte 98 TOTAL TAXES DUE 03/31/2014 1,157.25 1,180.40 23.15 \$1,157.25

Virga David 11505 Nys Rte 98 Freedom, NY 14133



* For Fiscal Year 01/01/2014 to 12/31/2014

* Warrant Date 12/11/2013

Bill No. Sequence No. Page No.

3.55

001222 1080

1 of 1

MAKE CHECKS PAYABLE TO:

Freedom Tax Collector 1188 Eagle Street POB 89 Sandusky, NY 14133

716-492-0961 ext 1

TO PAY IN PERSON

1188 Eagle St Mon 9:00AM-1PM

Wed 1-4PM (Jan only)

Thurs 1-4PM (Jan only) & 6-9PM

Fri 9:00AM-1PM Sat 9:00AM - Noon

Vosburg Gary A Vosburg Sheila F 10587 Marble Springs Rd Delevan, NY 14042

SWIS S/B/L ADDRESS & LEGAL DESCRIPTION & CK DIGIT

13.004-1-17.1 044200

Address: Marble Springs Rd

Town of: Freedom

School: Yorkshire/pioneer

NYS Tax & Finance School District Code:

12,300

314 - Rural vac<10 Roll Sect. 1

Parcel Acreage:

Account No.

Bank Code

Estimated State Aid:

CNTY 19,991,024

TOWN 101,000

PROPERTY TAXPAYER'S BILL OF RIGHTS

The Total Assessed Value of this property is:

The Uniform Percentage of Value used to establish assessments in your municipality was: 100.00 The assessor estimates the Full Market Value of this property as of July 1, 2012 was: 12,300

If you feel your assessment is too high, you have the right to seek a reduction in the future. For further information, please talk to your assessor or go to www.cattco.org/real_property. Please note that the period for filing complaints on the above assessment has passed.

For more information, call your assessor at 716/492-0961

Value Tax Purpose Full Value Estimate Value Exemption Exemption Tax Purpose Full Value Estimate

PROPERTY TAXE Taxing Purpose	<u>S</u>	Total Tax Levy	% Change From Prior Year	Taxable Assessed Value or Units	Rates per \$1000 or per Unit	Tax Amount
Taxing I ui pose		Total Tax Levy	11101 1 Cal		or per cint	1 ax Amount
County Tax - 2014		974,852	6.0	12,300.00	8.311893	102.24
Medicaid		572,071	-1.1	12,300.00	4.877657	60.00
Town Tax - 2014		470,669	0.5	12,300.00	4.008312	49.30
Delevan Fire	TOTAL	9,000	0.0	12,300.00	.386094	4.75
If 65 or over, and this is your primary residence, you may be						
eligible for a Sr. Citizen exemption. You must apply by 3/1.						

Property description(s): 19/27 06 04

Penalty/Interest	<u>Amount</u>	<u> 1 otai Due</u>
0.00	216.29	216.29
2.16	216.29	218.45
4.33	216.29	220.62
	0.00 2.16	0.00 216.29 2.16 216.29

TOTAL TAXES DUE

\$216.29

Apply For Third Party Notification By: 12/15/2014

CHECK BOX [] AND RETURN ENTIRE BILL FOR RECEIPT

Bill No. 2014 TOWN & COUNTY TAXES 001222 044200 13.004-1-17.1 RECEIVER'S STUB Town of: Freedom Pay By: 01/31/2014 **Bank Code** 0.00 216.29 216.29 School: Yorkshire/pioneer 02/28/2014 2.16 216.29 218.45 Property Address: TOTAL TAXES DUE Marble Springs Rd 03/31/2014 216.29 220.62 4.33 \$216.29

Vosburg Gary A Vosburg Sheila F 10587 Marble Springs Rd Delevan, NY 14042



* For Fiscal Year 01/01/2014 to 12/31/2014

* Warrant Date 12/11/2013

Bill No. Sequence No.

2.20

001223

Page No.

1081 1 of 1

MAKE CHECKS PAYABLE TO:

Freedom Tax Collector 1188 Eagle Street POB 89 Sandusky, NY 14133

716-492-0961 ext 1

TO PAY IN PERSON

1188 Eagle St Mon 9:00AM-1PM Wed 1-4PM (Jan only)

Thurs 1-4PM (Jan only) & 6-9PM

Fri 9:00AM-1PM Sat 9:00AM - Noon

Vosburg Gary A Vosburg Sheila F

10587 Marble Springs Rd Delevan, NY 14042

SWIS S/B/L ADDRESS & LEGAL DESCRIPTION & CK DIGIT

13.004-1-17.2 044200

Address: 10587 Marble Springs Rd

Town of: Freedom

School: Yorkshire/pioneer

NYS Tax & Finance School District Code:

210 - 1 Family Res Roll Sect. 1

Parcel Acreage: Account No.

Bank Code

CNTY 19,991,024 **Estimated State Aid:**

135,100

100.00

135,100

TOWN 101,000

PROPERTY TAXPAYER'S BILL OF RIGHTS The Total Assessed Value of this property is:

The Uniform Percentage of Value used to establish assessments in your municipality was:

The assessor estimates the Full Market Value of this property as of July 1, 2012 was:

If you feel your assessment is too high, you have the right to seek a reduction in the future. For further information, please talk to your assessor or go to www.cattco.org/real_property. Please note that the period for filing complaints

on the above assessment has passed. Value Tax Purpose Full Value Estimate Value Exemption Exemption Tax Purpose Full Value Estimate

PROPERTY TAXE Taxing Purpose	<u>s</u>	Total Tax Levy	% Change From <u>Prior Year</u>	Taxable Assessed Value or Units	Rates per \$1000 or per Unit	Tax Amount	
County Tax - 2014		974,852	6.0	135,100.00	8.311893	1,122.94	
Medicaid		572,071	-1.1	135,100.00	4.877657	658.97	
Town Tax - 2014		470,669	0.5	135,100.00	4.008312	541.52	
Delevan Fire	TOTAL	9,000	0.0	135,100.00	.386094	52.16	
If 65 or over, and this is your primary residence, you may be							
eligible for a Sr. Citizen exemption. You must apply by 3/1.							

Property description(s): 19/27 06 04

For more information, call your assessor at 716/492-0961

PENALTY SCHEDULE	Penalty/Interest	<u>Amount</u>	Total Due
Due By: 01/31/2014	0.00	2,375.59	2,375.59
02/28/2014	23.76	2,375.59	2,399.35
03/31/2014	47.51	2,375.59	2,423.10

TOTAL TAXES DUE

\$2,375.59

Apply For Third Party Notification By: 12/15/2014

CHECK BOX [] AND RETURN ENTIRE BILL FOR RECEIPT

Bill No. 2014 TOWN & COUNTY TAXES 001223 044200 13.004-1-17.2 RECEIVER'S STUB Freedom Town of: Pay By: 01/31/2014 **Bank Code** 0.00 2.375.59 2,375.59 School: Yorkshire/pioneer 02/28/2014 23.76 2,375.59 2,399.35 Property Address: 10587 Marble Springs Rd TOTAL TAXES DUE 03/31/2014 47.51 2,375.59 2,423.10 \$2,375.59

Vosburg Gary A Vosburg Sheila F 10587 Marble Springs Rd Delevan, NY 14042



* For Fiscal Year 01/01/2014 to 12/31/2014

* Warrant Date 12/11/2013

Bill No. Sequence No.

001224 1082

Roll Sect. 1

Page No. 1 of 1

MAKE CHECKS PAYABLE TO:

Freedom Tax Collector 1188 Eagle Street POB 89 Sandusky, NY 14133

716-492-0961 ext 1

TO PAY IN PERSON

Wed 1-4PM (Jan only)

Fri 9:00AM-1PM

Sat 9:00AM - Noon

1188 Eagle St Mon 9:00AM-1PM

Thurs 1-4PM (Jan only) & 6-9PM

13.004-1-17.3 044200

Address: 10587 Marble Springs Rd

Town of: Freedom

School: Yorkshire/pioneer

NYS Tax & Finance School District Code:

SWIS S/B/L ADDRESS & LEGAL DESCRIPTION & CK DIGIT

312 - Vac w/imprv Parcel Acreage: 5.25

24,100

100.00

24,100

Account No.

Bank Code

CNTY 19,991,024 **Estimated State Aid:**

TOWN 101,000

Vosburg Gary A Vosburg Sheila F 10587 Marble Springs Rd Delevan, NY 14042

PROPERTY TAXPAYER'S BILL OF RIGHTS

The Total Assessed Value of this property is:

The Uniform Percentage of Value used to establish assessments in your municipality was:

The assessor estimates the Full Market Value of this property as of July 1, 2012 was:

If you feel your assessment is too high, you have the right to seek a reduction in the future. For further information, please talk to your assessor or go to www.cattco.org/real_property. Please note that the period for filing complaints

on the above assessment has passed.

For more information, call your assessor at 716/492-0961

Value Tax Purpose Full Value Estimate Value Exemption Exemption Tax Purpose Full Value Estimate

PROPERTY TAXE <u>Taxing Purpose</u>	ES	Total Tax Levy	% Change From <u>Prior Year</u>	Taxable Assessed Value or Units	Rates per \$1000 or per Unit	Tax Amount	
County Tax - 2014		974,852	6.0	24,100.00	8.311893	200.32	
Medicaid		572,071	-1.1	24,100.00	4.877657	117.55	
Town Tax - 2014		470,669	0.5	24,100.00	4.008312	96.60	
Delevan Fire	TOTAL	9,000	0.0	24,100.00	.386094	9.30	
If 65 or over, and this is your primary residence, you may be							
eligible for a Sr. Citizen exemption. You must apply by 3/1.							

Property description(s): 19/27 06 04

PENALTY SCHEDULE	Penaity/Interest	<u>Amount</u>	Total Due
Due By: 01/31/2014	0.00	423.77	423.77
02/28/2014	4.24	423.77	428.01
03/31/2014	8.48	423.77	432.25

TOTAL TAXES DUE

\$423.77

Apply For Third Party Notification By: 12/15/2014

CHECK BOX [] AND RETURN ENTIRE BILL FOR RECEIPT

Bill No. 2014 TOWN & COUNTY TAXES 001224 044200 13.004-1-17.3 RECEIVER'S STUB Freedom Town of: Pay By: 01/31/2014 **Bank Code** 0.00 423.77 423.77 School: Yorkshire/pioneer 02/28/2014 4.24 423.77 428.01 Property Address: 10587 Marble Springs Rd TOTAL TAXES DUE 03/31/2014 8.48 423.77 432.25 \$423.77

Vosburg Gary A Vosburg Sheila F 10587 Marble Springs Rd Delevan, NY 14042



* For Fiscal Year 01/01/2014 to 12/31/2014

* Warrant Date 12/11/2013

Bill No. Sequence No.

001225

1083

Page No. 1 of 1

MAKE CHECKS PAYABLE TO:

Freedom Tax Collector 1188 Eagle Street POB 89 Sandusky, NY 14133

716-492-0961 ext 1

TO PAY IN PERSON

1188 Eagle St Mon 9:00AM-1PM Wed 1-4PM (Jan only)

Thurs 1-4PM (Jan only) & 6-9PM

Fri 9:00AM-1PM Sat 9:00AM - Noon

Vosburg Julie PO Box 292 Yorkshire, NY 14173

SWIS S/B/L ADDRESS & LEGAL DESCRIPTION & CK DIGIT

044200 14.003-1-9.1 Address: 869 Phillippi Rd Town of: Freedom

School: Yorkshire/pioneer

NYS Tax & Finance School District Code:

66,000

210 - 1 Family Res Roll Sect. 1 Parcel Acreage: 2.50

Account No.

Bank Code

Estimated State Aid:

CNTY 19,991,024

TOWN 101,000

PROPERTY TAXPAYER'S BILL OF RIGHTS

The Total Assessed Value of this property is:

The Uniform Percentage of Value used to establish assessments in your municipality was: 100.00 The assessor estimates the Full Market Value of this property as of July 1, 2012 was: 66,000

If you feel your assessment is too high, you have the right to seek a reduction in the future. For further information, please talk to your assessor or go to www.cattco.org/real_property. Please note that the period for filing complaints on the above assessment has passed.

Exemption	<u>Value</u>	Tax Purpose	Full Value Estimate	Exemption	Value	Tax Purpose	Full Value Estimate
------------------	--------------	-------------	---------------------	------------------	-------	-------------	---------------------

PROPERTY TAXES		% Change From	Taxable Assessed Value or Units	Rates per \$1000	
Taxing Purpose	Total Tax Levy	Prior Year		or per Unit	Tax Amount
County Tax - 2014	974,852	6.0	66,000.00	8.311893	548.58
Medicaid	572,071	-1.1	66,000.00	4.877657	321.93
Town Tax - 2014	470,669	0.5	66,000.00	4.008312	264.55
Famersville Fire TOTAL	20,463	15.3	66,000.00	1.016363	67.08
If 65 or over, and this is your primary residence, you may be					
eligible for a Sr. Citizen exemptio	n. You must apply by 3/1.				
For more information, call your as	ssessor at 716/492-0961				

Property description(s): 28 06 03

renaity/interest	Amount	1 otal Due
0.00	1,202.14	1,202.14
12.02	1,202.14	1,214.16
24.04	1,202.14	1,226.18
	0.00 12.02	0.00 1,202.14 12.02 1,202.14

TOTAL TAXES DUE

24.04

\$1,202.14

001225

\$1,202.14

Apply For Third Party Notification By: 12/15/2014

1,226.18

CHECK BOX [] AND RETURN ENTIRE BILL FOR RECEIPT

Bill No. 2014 TOWN & COUNTY TAXES 044200 14.003-1-9.1 RECEIVER'S STUB Freedom Town of: Pay By: 01/31/2014 **Bank Code** 0.00 1,202,14 1,202,14 School: Yorkshire/pioneer 02/28/2014 12.02 1,202.14 1,214.16 Property Address: 869 Phillippi Rd TOTAL TAXES DUE

03/31/2014

Vosburg Julie PO Box 292 Yorkshire, NY 14173



1,202.14

* For Fiscal Year 01/01/2014 to 12/31/2014

* Warrant Date 12/11/2013

Bill No. Sequence No.

001226 1084

Page No. 1 of 1

MAKE CHECKS PAYABLE TO:

Freedom Tax Collector 1188 Eagle Street POB 89 Sandusky, NY 14133

716-492-0961 ext 1

TO PAY IN PERSON

1188 Eagle St Mon 9:00AM-1PM

Wed 1-4PM (Jan only)

Thurs 1-4PM (Jan only) & 6-9PM

Fri 9:00AM-1PM Sat 9:00AM - Noon

Vullo Joseph C 52 Rebecca Pk Buffalo, NY 14207 SWIS S/B/L ADDRESS & LEGAL DESCRIPTION & CK DIGIT

14.002-1-13 044200

Address: 724 Freedom Rd

Town of: Freedom

School: Yorkshire/pioneer

NYS Tax & Finance School District Code:

61.900

100.00

61.900

210 - 1 Family Res Roll Sect. 1 **Parcel Dimensions:** 70.00 X 145.00

Account No.

Bank Code

Estimated State Aid:

CNTY 19,991,024

TOWN 101,000

PROPERTY TAXPAYER'S BILL OF RIGHTS

The Total Assessed Value of this property is:

The Uniform Percentage of Value used to establish assessments in your municipality was: The assessor estimates the Full Market Value of this property as of July 1, 2012 was:

If you feel your assessment is too high, you have the right to seek a reduction in the future. For further information,

please talk to your assessor or go to www.cattco.org/real_property. Please note that the period for filing complaints on the above assessment has passed.

Exemption	Value	Tax Purpose	Full Value Estimate	Exemption	Value	Tax Purpose	Full Value Estimate
Exchiption	v aruc	Tux Turpose	I dii value Estillate	Excliption	v aruc	Tax Turpose	Tull value Estillate

PROPERTY TAX Taxing Purpose	<u>ES</u>	Total Tax Levy	% Change From <u>Prior Year</u>	Taxable Assessed Value or Units	Rates per \$1000 or per Unit	Tax Amount
County Tax - 2014		974,852	6.0	61,900.00	8.311893	514.51
Medicaid		572,071	-1.1	61,900.00	4.877657	301.93
Town Tax - 2014		470,669	0.5	61,900.00	4.008312	248.11
Arcade Fire	TOTAL	51,819	8.6	61,900.00	.610259	37.78
If 65 or over, and th	nis is your prima	ry residence, you may be				
eligible for a Sr. Citizen exemption. You must apply by 3/1.						
For more information	on, call your ass	essor at 716/492-0961				

Property description(s): 21 06 03

Penaity/Interest	Amount	<u> 1 otai Due</u>
0.00	1,102.33	1,102.33
11.02	1,102.33	1,113.35
22.05	1,102.33	1,124.38
	0.00 11.02	0.00 1,102.33 11.02 1,102.33

TOTAL TAXES DUE

\$1,102.33

Apply For Third Party Notification By: 12/15/2014

CHECK BOX [] AND RETURN ENTIRE BILL FOR RECEIPT

Bill No. 001226 2014 TOWN & COUNTY TAXES 044200 RECEIVER'S STUB 14.002-1-13 Town of: Freedom Pay By: 01/31/2014 **Bank Code** 0.00 1.102.33 1.102.33 School: Yorkshire/pioneer 02/28/2014 11.02 1,102.33 1,113.35 Property Address: 724 Freedom Rd TOTAL TAXES DUE 03/31/2014 22.05 1,102.33 1,124.38 \$1,102.33

Vullo Joseph C 52 Rebecca Pk Buffalo, NY 14207



* For Fiscal Year 01/01/2014 to 12/31/2014

* Warrant Date 12/11/2013

Bill No. Sequence No.

5.60

001227

Page No.

1085 1 of 1

MAKE CHECKS PAYABLE TO:

Freedom Tax Collector 1188 Eagle Street POB 89 Sandusky, NY 14133

716-492-0961 ext 1

TO PAY IN PERSON

1188 Eagle St Mon 9:00AM-1PM

Wed 1-4PM (Jan only)

Thurs 1-4PM (Jan only) & 6-9PM

Fri 9:00AM-1PM Sat 9:00AM - Noon

Wagner Daniel 10203 Hooper Rd Delevan, NY 14042

SWIS S/B/L ADDRESS & LEGAL DESCRIPTION & CK DIGIT

22.002-3-4.32 044200

Address: Cheeseman Hill Rd

Town of: Freedom

Yorkshire/pioneer School:

NYS Tax & Finance School District Code:

19,800

100.00

19,800

314 - Rural vac<10 Roll Sect. 1

Parcel Acreage:

Account No.

Bank Code

Estimated State Aid:

CNTY 19,991,024

TOWN 101,000

PROPERTY TAXPAYER'S BILL OF RIGHTS

The Total Assessed Value of this property is:

The Uniform Percentage of Value used to establish assessments in your municipality was:

The assessor estimates the Full Market Value of this property as of July 1, 2012 was:

If you feel your assessment is too high, you have the right to seek a reduction in the future. For further information, please talk to your assessor or go to www.cattco.org/real_property. Please note that the period for filing complaints on the above assessment has passed.

Value Tax Purpose Full Value Estimate Value Exemption Exemption Tax Purpose Full Value Estimate

PROPERTY TAXI Taxing Purpose	<u>ES</u>	Total Tax Levy	% Change From <u>Prior Year</u>	Taxable Assessed Value or Units	Rates per \$1000 or per Unit	Tax Amount
County Tax - 2014		974,852	6.0	19,800.00	8.311893	164.58
Medicaid		572,071	-1.1	19,800.00	4.877657	96.58
Town Tax - 2014		470,669	0.5	19,800.00	4.008312	79.36
Delevan Fire	TOTAL	9,000	0.0	19,800.00	.386094	7.64
If 65 or over, and the	is is your prima	ry residence, you may be				

eligible for a Sr. Citizen exemption. You must apply by 3/1. For more information, call your assessor at 716/492-0961

Property description(s): 10 06 04

PENALTY SCHEDULE	Penalty/Interest	Amount	Total Due
Due By: 01/31/2014	0.00	348.16	348.16
02/28/2014	3.48	348.16	351.64
03/31/2014	6.96	348.16	355.12

TOTAL TAXES DUE

6.96

\$348.16

001227

\$348.16

TOTAL TAXES DUE

Apply For Third Party Notification By: 12/15/2014

Cheeseman Hill Rd

355.12

CHECK BOX [] AND RETURN ENTIRE BILL FOR RECEIPT

Bill No. 2014 TOWN & COUNTY TAXES 044200 22.002-3-4.32 RECEIVER'S STUB Town of: Freedom Pay By: 01/31/2014 **Bank Code** 0.00 348.16 348.16 School: Yorkshire/pioneer 02/28/2014 3.48 348.16 351.64

03/31/2014

Wagner Daniel 10203 Hooper Rd Delevan, NY 14042

Property Address:



348.16

* For Fiscal Year 01/01/2014 to 12/31/2014

* Warrant Date 12/11/2013

Bill No. Sequence No.

001228 1087

Page No. 1 of 1

MAKE CHECKS PAYABLE TO:

Freedom Tax Collector 1188 Eagle Street POB 89 Sandusky, NY 14133

716-492-0961 ext 1

TO PAY IN PERSON

1188 Eagle St Mon 9:00AM-1PM

Wed 1-4PM (Jan only)

Thurs 1-4PM (Jan only) & 6-9PM

Fri 9:00AM-1PM Sat 9:00AM - Noon

Wainwright David & Angela

11056 Witt Rd Freedom, NY 14065

SWIS S/B/L ADDRESS & LEGAL DESCRIPTION & CK DIGIT

6.003-2-36 044200 Address: 11595 Rte 98 Town of: Freedom

School: Yorkshire/pioneer

NYS Tax & Finance School District Code:

486 - Mini-mart Roll Sect. 1

Parcel Acreage: 1.67 Account No. 0236

Bank Code

CNTY 19,991,024 **Estimated State Aid:**

299,400

100.00

299,400

TOWN 101,000

PROPERTY TAXPAYER'S BILL OF RIGHTS

The Total Assessed Value of this property is:

For more information, call your assessor at 716/492-0961

The Uniform Percentage of Value used to establish assessments in your municipality was: The assessor estimates the Full Market Value of this property as of July 1, 2012 was:

If you feel your assessment is too high, you have the right to seek a reduction in the future. For further information, please talk to your assessor or go to www.cattco.org/real_property. Please note that the period for filing complaints on the above assessment has passed.

Value Tax Purpose Full Value Estimate Value Exemption Exemption Tax Purpose Full Value Estimate

PROPERTY TAX	<u>ES</u>		% Change From	Taxable Assessed Value or Units	Rates per \$1000	
Taxing Purpose		Total Tax Levy	Prior Year	14.14.70 125505504 V 4.140 02 C 12.145	or per Unit	Tax Amount
County Tax - 2014		974,852	6.0	299,400.00	8.311893	2,488.58
Medicaid		572,071	-1.1	299,400.00	4.877657	1,460.37
Town Tax - 2014		470,669	0.5	299,400.00	4.008312	1,200.09
Arcade Fire	TOTAL	51,819	8.6	299,400.00	.610259	182.71
Light	TOTAL	2,500	0.0	299,400.00	.245637	73.54
If 65 or over, and this is your primary residence, you may be						
eligible for a Sr. Citizen exemption. You must apply by 3/1.						

Property description(s): 07 06 04

PENALTY SCHEDULE	Penaity/Interest	<u>Amount</u>	Total Due
Due By: 01/31/2014	0.00	5,405.29	5,405.29
02/28/2014	54.05	5,405.29	5,459.34
03/31/2014	108.11	5,405.29	5,513.40

TOTAL TAXES DUE

\$5,405.29

Apply For Third Party Notification By: 12/15/2014

CHECK BOX [] AND RETURN ENTIRE BILL FOR RECEIPT

Bill No. 001228 2014 TOWN & COUNTY TAXES RECEIVER'S STUB 044200 6.003-2-36 Town of: Freedom Pay By: 01/31/2014 **Bank Code** 0.00 5,405,29 5,405,29 School: Yorkshire/pioneer 02/28/2014 54.05 5,405.29 5,459.34 Property Address: 11595 Rte 98 TOTAL TAXES DUE 03/31/2014 108.11 5,405.29 5,513.40 \$5,405.29

Wainwright David & Angela 11056 Witt Rd Freedom, NY 14065



* For Fiscal Year 01/01/2014 to 12/31/2014

* Warrant Date 12/11/2013

Bill No. Sequence No.

7.55

001229

Page No. 1 of 1

1088

MAKE CHECKS PAYABLE TO:

Freedom Tax Collector 1188 Eagle Street POB 89 Sandusky, NY 14133

716-492-0961 ext 1

TO PAY IN PERSON

1188 Eagle St Mon 9:00AM-1PM Wed 1-4PM (Jan only)

Thurs 1-4PM (Jan only) & 6-9PM

Fri 9:00AM-1PM Sat 9:00AM - Noon

Wainwright Heidi 1202 W Central Ave Coolidge, AZ 85120

SWIS S/B/L ADDRESS & LEGAL DESCRIPTION & CK DIGIT

6.004-1-4.26 044200 Address: 11875 North Rd

Town of: Freedom

Yorkshire/pioneer School:

NYS Tax & Finance School District Code:

94,300

100.00

94,300

210 - 1 Family Res Roll Sect. 1 Parcel Acreage:

Account No.

Estimated State Aid:

Bank Code

CNTY 19,991,024

TOWN 101,000

PROPERTY TAXPAYER'S BILL OF RIGHTS

The Total Assessed Value of this property is:

The Uniform Percentage of Value used to establish assessments in your municipality was:

The assessor estimates the Full Market Value of this property as of July 1, 2012 was:

If you feel your assessment is too high, you have the right to seek a reduction in the future. For further information, please talk to your assessor or go to www.cattco.org/real_property. Please note that the period for filing complaints on the above assessment has passed.

Value Tax Purpose Full Value Estimate Value Exemption Exemption Tax Purpose Full Value Estimate

PROPERTY TAXE Taxing Purpose	E <u>S</u>	Total Tax Levy	% Change From <u>Prior Year</u>	Taxable Assessed Value or Units	Rates per \$1000 or per Unit	Tax Amount
County Tax - 2014		974,852	6.0	94,300.00	8.311893	783.81
Medicaid		572,071	-1.1	94,300.00	4.877657	459.96
Town Tax - 2014		470,669	0.5	94,300.00	4.008312	377.98
School Relevy						982.33
Arcade Fire	TOTAL	51,819	8.6	94,300.00	.610259	57.55
If 65 or over, and this is your primary residence, you may be						
eligible for a Sr. Citizen exemption. You must apply by 3/1.						
For more information, call your assessor at 716/492-0961						

Property description(s): 16 06 03

Ff 226.05

PENALTY SCHEDULE	Penalty/Interest	Amount	Total Due	
Due By: 01/31/2014	0.00	2,661.63	2,661.63	
02/28/2014	26.62	2,661.63	2,688.25	
03/31/2014	53.23	2,661.63	2,714.86	

TOTAL TAXES DUE

\$2,661.63

Apply For Third Party Notification By: 12/15/2014

Freedom

Yorkshire/pioneer

11875 North Rd

CHECK BOX [] AND RETURN ENTIRE BILL FOR RECEIPT

2014 TOWN & COUNTY TAXES RECEIVER'S STUB

Pay By: 01/31/2014 0.00 2,661.63

2,661.63 02/28/2014 26.62 2,661.63 2,688.25 03/31/2014 53.23 2,661.63 2,714.86

Bill No. 001229 044200 6.004-1-4.26

Bank Code

TOTAL TAXES DUE

\$2,661.63

Wainwright Heidi 1202 W Central Ave Coolidge, AZ 85120

Town of:

School:

Property Address:



* For Fiscal Year 01/01/2014 to 12/31/2014

* Warrant Date 12/11/2013

Bill No. Sequence No.

1.85

001232 1089

Page No. 1 of 1

MAKE CHECKS PAYABLE TO:

Freedom Tax Collector 1188 Eagle Street POB 89 Sandusky, NY 14133

716-492-0961 ext 1

TO PAY IN PERSON

1188 Eagle St Mon 9:00AM-1PM Wed 1-4PM (Jan only)

Thurs 1-4PM (Jan only) & 6-9PM

Fri 9:00AM-1PM Sat 9:00AM - Noon

Waldron Ronald M Waldron Virginia 10823 Sandbank Rd Freedom, NY 14065

SWIS S/B/L ADDRESS & LEGAL DESCRIPTION & CK DIGIT

14.003-1-20.2 044200

Address: 10823 Sandbank Rd

Town of: Freedom

School: Yorkshire/pioneer

NYS Tax & Finance School District Code:

182,000

100.00

182,000

210 - 1 Family Res Roll Sect. 1

Parcel Acreage:

Account No.

Bank Code

Estimated State Aid:

CNTY 19,991,024

TOWN 101,000

PROPERTY TAXPAYER'S BILL OF RIGHTS

The Total Assessed Value of this property is:

For more information, call your assessor at 716/492-0961

The Uniform Percentage of Value used to establish assessments in your municipality was:

The assessor estimates the Full Market Value of this property as of July 1, 2012 was:

If you feel your assessment is too high, you have the right to seek a reduction in the future. For further information, please talk to your assessor or go to www.cattco.org/real_property. Please note that the period for filing complaints on the above assessment has passed.

Value Tax Purpose Full Value Estimate Value Exemption Exemption Tax Purpose Full Value Estimate

PROPERTY TAXES			% Change From	Taxable Assessed Value or Units	Rates per \$1000	
Taxing Purpose		Total Tax Levy	Prior Year		or per Unit	Tax Amount
County Tax - 2014		974,852	6.0	182,000.00	8.311893	1,512.76
Medicaid		572,071	-1.1	182,000.00	4.877657	887.73
Town Tax - 2014		470,669	0.5	182,000.00	4.008312	729.51
Famersville Fire	TOTAL	20,463	15.3	182,000.00	1.016363	184.98
If 65 or over, and this is your primary residence, you may be						
eligible for a Sr. Citizen exemption. You must apply by 3/1.						

Property description(s): 36 06 03

PENALTY SCHEDULE	Penaity/Interest	<u>Amount</u>	Total Due
Due By: 01/31/2014	0.00	3,314.98	3,314.98
02/28/2014	33.15	3,314.98	3,348.13
03/31/2014	66.30	3,314.98	3,381.28

TOTAL TAXES DUE

\$3,314.98

Apply For Third Party Notification By: 12/15/2014

CHECK BOX [] AND RETURN ENTIRE BILL FOR RECEIPT

Bill No. 001232 2014 TOWN & COUNTY TAXES 044200 14.003-1-20.2 RECEIVER'S STUB Town of: Freedom Pay By: 01/31/2014 **Bank Code** 0.00 3.314.98 3.314.98 School: Yorkshire/pioneer 02/28/2014 33.15 3,314.98 3,348.13 Property Address: 10823 Sandbank Rd TOTAL TAXES DUE 03/31/2014 66.30 3,314.98 3,381.28 \$3,314.98

Waldron Ronald M Waldron Virginia 10823 Sandbank Rd Freedom, NY 14065



* For Fiscal Year 01/01/2014 to 12/31/2014

* Warrant Date 12/11/2013

Bill No. Sequence No.

001233 1090

Page No.

1 of 1

MAKE CHECKS PAYABLE TO:

Freedom Tax Collector 1188 Eagle Street POB 89 Sandusky, NY 14133

716-492-0961 ext 1

TO PAY IN PERSON

1188 Eagle St Mon 9:00AM-1PM

Wed 1-4PM (Jan only)

Thurs 1-4PM (Jan only) & 6-9PM

Fri 9:00AM-1PM Sat 9:00AM - Noon

Wallmann Vera 1734 Maiden Ln Rochester, NY 14626

SWIS S/B/L ADDRESS & LEGAL DESCRIPTION & CK DIGIT

13.002-1-22.1 044200

Address: Fisher Blake Rd

Town of: Freedom

School: Yorkshire/pioneer

NYS Tax & Finance School District Code:

322 - Rural vac>10 Roll Sect. 1

Parcel Acreage: 223.40 0598

Account No.

Bank Code

CNTY 19,991,024 **Estimated State Aid:** 152,500

100.00

152,500

TOWN 101,000

PROPERTY TAXPAYER'S BILL OF RIGHTS

The Total Assessed Value of this property is:

The Uniform Percentage of Value used to establish assessments in your municipality was:

The assessor estimates the Full Market Value of this property as of July 1, 2012 was:

If you feel your assessment is too high, you have the right to seek a reduction in the future. For further information, please talk to your assessor or go to www.cattco.org/real_property. Please note that the period for filing complaints on the above assessment has passed.

Value Tax Purpose Full Value Estimate Value Exemption Exemption Tax Purpose Full Value Estimate Ag Dist 4,500 CO/TOWN/SCH 4,500

PROPERTY TAXE	<u>S</u>		% Change From	Taxable Assessed Value or Units	Rates per \$1000	
Taxing Purpose		Total Tax Levy	Prior Year	Tunusci i zisesseu Vuitue or einius	or per Unit	Tax Amount
County Tax - 2014		974,852	6.0	148,000.00	8.311893	1,230.16
Medicaid		572,071	-1.1	148,000.00	4.877657	721.89
Town Tax - 2014		470,669	0.5	148,000.00	4.008312	593.23
Delevan Fire	TOTAL	9,000	0.0	152,500.00	.386094	58.88
If 65 or over, and this is your primary residence, you may be						
eligible for a Sr. Citizen exemption. You must apply by 3/1.						

MAY BE SUBJECT TO PAYMENT UNDER AG DIST LAW UNTIL 2017

For more information, call your assessor at 716/492-0961

Property description(s): 21 06 04

Penalty/Interest	<u>Amount</u>	Total Due
0.00	2,604.16	2,604.16
26.04	2,604.16	2,630.20
52.08	2,604.16	2,656.24
	0.00 26.04	0.00 2,604.16 26.04 2,604.16

TOTAL TAXES DUE

\$2,604.16

Apply For Third Party Notification By: 12/15/2014

Freedom

Yorkshire/pioneer

Fisher Blake Rd

CHECK BOX [] AND RETURN ENTIRE BILL FOR RECEIPT

2014 TOWN & COUNTY TAXES RECEIVER'S STUB

Pay By: 01/31/2014 0.00 2.604.16 2,604.16 02/28/2014 26.04 2,604.16 03/31/2014 52.08

2,630.20 2,604.16 2,656.24 Bill No. 001233 044200 13.002-1-22.1

Bank Code

TOTAL TAXES DUE

\$2,604.16

Wallmann Vera 1734 Maiden Ln Rochester, NY 14626

Town of:

School:

Property Address:



* For Fiscal Year 01/01/2014 to 12/31/2014

* Warrant Date 12/11/2013

Bill No. Sequence No.

001234 1091

Page No.

1 of 1

MAKE CHECKS PAYABLE TO:

Freedom Tax Collector 1188 Eagle Street POB 89 Sandusky, NY 14133

716-492-0961 ext 1

TO PAY IN PERSON

1188 Eagle St Mon 9:00AM-1PM Wed 1-4PM (Jan only)

Thurs 1-4PM (Jan only) & 6-9PM

Fri 9:00AM-1PM Sat 9:00AM - Noon

Ward Ronald J Ward Jean N 701 Moore Rd Freedom, NY 14065

SWIS S/B/L ADDRESS & LEGAL DESCRIPTION & CK DIGIT

14.004-1-2 044200 Address: 701 Moore Rd Town of: Freedom

Yorkshire/pioneer School:

NYS Tax & Finance School District Code:

210 - 1 Family Res Roll Sect. 1 1.73

75,500

100.00

75.500

Parcel Acreage:

Account No.

Bank Code

CNTY 19,991,024 **Estimated State Aid:**

TOWN 101,000

PROPERTY TAXPAYER'S BILL OF RIGHTS

The Total Assessed Value of this property is:

The Uniform Percentage of Value used to establish assessments in your municipality was: The assessor estimates the Full Market Value of this property as of July 1, 2012 was:

If you feel your assessment is too high, you have the right to seek a reduction in the future. For further information, please talk to your assessor or go to www.cattco.org/real_property. Please note that the period for filing complaints

on the above assessment has passed.

For more information, call your assessor at 716/492-0961

Exemption	<u>Value</u> <u>Tax Purpose</u> <u>Full Value Estimate</u>	Exemption	<u>Value</u> <u>Tax Purpose</u>	Full Value Estimate
Cvet C/t	18,875 COUNTY/TOWN 18,875	Aged C/t	28,313 COUNTY	28,313
Aged C/t	28.313 TOWN 28.313			

PROPERTY TAX Taxing Purpose	<u>ES</u>	Total Tax Levy	% Change From <u>Prior Year</u>	Taxable Assessed Value or Units	Rates per \$1000 or per Unit	Tax Amount
County Tax - 2014		974,852	6.0	28,312.00	8.311893	235.33
Medicaid		572,071	-1.1	28,312.00	4.877657	138.10
Town Tax - 2014		470,669	0.5	28,312.00	4.008312	113.48
Arcade Fire	TOTAL	51,819	8.6	75,500.00	.610259	46.07
If 65 or over, and this is your primary residence, you may be						
eligible for a Sr. Ci	tizen exemption.	You must apply by 3/1.				

Property description(s): 20 06 03

PENALTY SCHEDULE	Penaity/Interest	Amount	Total Due
Due By: 01/31/2014	0.00	532.98	532.98
02/28/2014	5.33	532.98	538.31
03/31/2014	10.66	532.98	543.64

TOTAL TAXES DUE

\$532.98

Apply For Third Party Notification By: 12/15/2014

CHECK BOX [] AND RETURN ENTIRE BILL FOR RECEIPT

Bill No. 001234 2014 TOWN & COUNTY TAXES 044200 RECEIVER'S STUB 14.004-1-2 Town of: Freedom 532.98 Bank Code Pay By: 01/31/2014 0.00 532.98 School: Yorkshire/pioneer 02/28/2014 5.33 532.98 538.31 TOTAL TAXES DUE Property Address: 701 Moore Rd 03/31/2014 10.66 532.98 543.64 \$532.98

Ward Ronald J Ward Jean N 701 Moore Rd Freedom, NY 14065



* For Fiscal Year 01/01/2014 to 12/31/2014

* Warrant Date 12/11/2013

Bill No. Sequence No.

001235

Page No. 1 of 1

1092

MAKE CHECKS PAYABLE TO:

Freedom Tax Collector 1188 Eagle Street POB 89 Sandusky, NY 14133

716-492-0961 ext 1

TO PAY IN PERSON

1188 Eagle St Mon 9:00AM-1PM Wed 1-4PM (Jan only)

Thurs 1-4PM (Jan only) & 6-9PM

Fri 9:00AM-1PM Sat 9:00AM - Noon

Ward Scott F 803 Eagle St Arcade, NY 14009

SWIS S/B/L ADDRESS & LEGAL DESCRIPTION & CK DIGIT

82,500

100.00

82,500

6.004-1-51.3 044200 Address: 803 Eagle St Town of: Freedom School:

Yorkshire/pioneer NYS Tax & Finance School District Code:

> 210 - 1 Family Res Roll Sect. 1 **Parcel Dimensions:**

180.00 X 160.00

Account No.

Bank Code

Estimated State Aid:

CNTY 19,991,024

TOWN 101,000

PROPERTY TAXPAYER'S BILL OF RIGHTS

The Total Assessed Value of this property is:

The Uniform Percentage of Value used to establish assessments in your municipality was: The assessor estimates the Full Market Value of this property as of July 1, 2012 was:

If you feel your assessment is too high, you have the right to seek a reduction in the future. For further information, please talk to your assessor or go to www.cattco.org/real_property. Please note that the period for filing complaints

on the above assessment has passed.

For more information, call your assessor at 716/492-0961

Value Tax Purpose Full Value Estimate Value Exemption Exemption Tax Purpose Full Value Estimate

PROPERTY TAXE	<u>ES</u>		% Change From	Taxable Assessed Value or Units	Rates per \$1000	
Taxing Purpose		Total Tax Levy	Prior Year		or per Unit	Tax Amount
County Tax - 2014		974,852	6.0	82,500.00	8.311893	685.73
Medicaid		572,071	-1.1	82,500.00	4.877657	402.41
Town Tax - 2014		470,669	0.5	82,500.00	4.008312	330.69
Arcade Fire	TOTAL	51,819	8.6	82,500.00	.610259	50.35
If 65 or over, and this is your primary residence, you may be						
eligible for a Sr. Citi	izen exemption.	You must apply by 3/1.				

Property description(s): 24 06 03

PENALI	Y SCHEDULE	Penaity/Interest	<u>Amount</u>	Total Due
Due By:	01/31/2014	0.00	1,469.18	1,469.18
	02/28/2014	14.69	1,469.18	1,483.87
	03/31/2014	29.38	1,469.18	1,498.56

TOTAL TAXES DUE

29.38

\$1,469.18

001235

\$1,469.18

Apply For Third Party Notification By: 12/15/2014

1,498.56

CHECK BOX [] AND RETURN ENTIRE BILL FOR RECEIPT

Bill No. 2014 TOWN & COUNTY TAXES 044200 6.004-1-51.3 RECEIVER'S STUB Freedom Pay By: 01/31/2014 **Bank Code** 0.00 1,469.18 1,469.18 Yorkshire/pioneer 02/28/2014 14.69 1,469.18 1,483.87 Property Address: TOTAL TAXES DUE 803 Eagle St

03/31/2014

Ward Scott F 803 Eagle St Arcade, NY 14009

Town of:

School:

1,469.18

* For Fiscal Year 01/01/2014 to 12/31/2014

* Warrant Date 12/11/2013

Bill No. Sequence No.

001238

1093

Page No. 1 of 1

MAKE CHECKS PAYABLE TO:

Freedom Tax Collector 1188 Eagle Street POB 89 Sandusky, NY 14133

716-492-0961 ext 1

TO PAY IN PERSON

1188 Eagle St Mon 9:00AM-1PM

Wed 1-4PM (Jan only)

Thurs 1-4PM (Jan only) & 6-9PM

Fri 9:00AM-1PM Sat 9:00AM - Noon

Warner Michael 10231 Maple Grove Rd Delevan, NY 14042

SWIS S/B/L ADDRESS & LEGAL DESCRIPTION & CK DIGIT

044200 22.002-3-4.9

Address: Maple Grove Rd

Town of: Freedom

School: Yorkshire/pioneer

NYS Tax & Finance School District Code:

40,000

100.00

40,000

260 - Seasonal res Roll Sect. 1

Parcel Acreage: 1.00

Account No.

Bank Code

Estimated State Aid:

CNTY 19,991,024

TOWN 101,000

PROPERTY TAXPAYER'S BILL OF RIGHTS

The Total Assessed Value of this property is:

The Uniform Percentage of Value used to establish assessments in your municipality was:

The assessor estimates the Full Market Value of this property as of July 1, 2012 was:

If you feel your assessment is too high, you have the right to seek a reduction in the future. For further information, please talk to your assessor or go to www.cattco.org/real_property. Please note that the period for filing complaints

on the above assessment has passed.

For more information, call your assessor at 716/492-0961

Value Tax Purpose Full Value Estimate Value Exemption Exemption Tax Purpose Full Value Estimate

PROPERTY TAXE	<u>S</u>		% Change From	Taxable Assessed Value or Units	Rates per \$1000	
Taxing Purpose		Total Tax Levy	Prior Year	Tunus Tabbesseu Vunue of Chins	or per Unit	Tax Amount
County Tax - 2014		974,852	6.0	40,000.00	8.311893	332.48
Medicaid		572,071	-1.1	40,000.00	4.877657	195.11
Town Tax - 2014		470,669	0.5	40,000.00	4.008312	160.33
Famersville Fire	TOTAL	20,463	15.3	40,000.00	1.016363	40.65
If 65 or over, and this	s is your prima	ry residence, you may be				
eligible for a Sr. Citiz	zen exemption.	You must apply by 3/1.				

Property description(s): 01/02 06 04

PENALTY SCHEDULE	Penalty/Interest	Amount	<u> 1 otal Due</u>
Due By: 01/31/2014	0.00	728.57	728.57
02/28/2014	7.29	728.57	735.86
03/31/2014	14.57	728.57	743.14

TOTAL TAXES DUE

\$728.57

001238

Apply For Third Party Notification By: 12/15/2014

Maple Grove Rd

CHECK BOX [] AND RETURN ENTIRE BILL FOR RECEIPT

2014 TOWN & COUNTY TAXES RECEIVER'S STUB Freedom Town of: Pay By: 01/31/2014 School: Yorkshire/pioneer

0.00 728.57 728.57 02/28/2014 7.29 728.57 735.86 03/31/2014 14.57 728.57 743.14

TOTAL TAXES DUE \$728.57

044200 22.002-3-4.9

Bill No.

Bank Code

Warner Michael 10231 Maple Grove Rd Delevan, NY 14042

Property Address:



* For Fiscal Year 01/01/2014 to 12/31/2014

* Warrant Date 12/11/2013

Bill No. Sequence No.

001239 1094

Page No. 1 of 1

MAKE CHECKS PAYABLE TO:

Freedom Tax Collector 1188 Eagle Street POB 89 Sandusky, NY 14133

716-492-0961 ext 1

Exemption

TO PAY IN PERSON

1188 Eagle St Mon 9:00AM-1PM

Wed 1-4PM (Jan only)

Thurs 1-4PM (Jan only) & 6-9PM

Fri 9:00AM-1PM Sat 9:00AM - Noon

Warner Michael R 10231 Maple Grove Rd Delevan, NY 14042

SWIS S/B/L ADDRESS & LEGAL DESCRIPTION & CK DIGIT

22.002-3-3.1 044200

Address: Cheeseman Hill Rd

Town of: Freedom

Yorkshire/pioneer School:

NYS Tax & Finance School District Code:

7,100

Tax Purpose

100.00

312 - Vac w/imprv Roll Sect. 1 **Parcel Dimensions:** 74.00 X 350.00

Account No.

Bank Code

Estimated State Aid:

Value

CNTY 19,991,024

Full Value Estimate

TOWN 101,000

PROPERTY TAXPAYER'S BILL OF RIGHTS

The Total Assessed Value of this property is:

For more information, call your assessor at 716/492-0961

The Uniform Percentage of Value used to establish assessments in your municipality was:

Value

Tax Purpose

The assessor estimates the Full Market Value of this property as of July 1, 2012 was: 7,100 If you feel your assessment is too high, you have the right to seek a reduction in the future. For further information,

Full Value Estimate

please talk to your assessor or go to www.cattco.org/real_property. Please note that the period for filing complaints on the above assessment has passed.

PROPERTY TAXE	<u>ES</u>	Total Tax Levy	% Change From Prior Year	Taxable Assessed Value or Units	Rates per \$1000 or per Unit	Tax Amount	
County Tax - 2014		974,852	6.0	7,100.00	8.311893	59.01	
Medicaid		572,071	-1.1	7,100.00	4.877657	34.63	
Town Tax - 2014		470,669	0.5	7,100.00	4.008312	28.46	
Delevan Fire	TOTAL	9,000	0.0	7,100.00	.386094	2.74	
If 65 or over, and thi	is is your prima	ry residence, you may be					
eligible for a Sr. Citi	eligible for a Sr. Citizen exemption. You must apply by 3/1.						

Property description(s): 10 06 04

PENALTY SCHEDULE	Penalty/Interest	<u>Amount</u>	Total Due	r
Due By: 01/31/2014	0.00	124.84	124.84	-
02/28/2014	1.25	124.84	126.09	
03/31/2014	2.50	124.84	127.34	

TOTAL TAXES DUE

Exemption

\$124.84

Apply For Third Party Notification By: 12/15/2014

CHECK BOX [] AND RETURN ENTIRE BILL FOR RECEIPT

Bill No. 001239 2014 TOWN & COUNTY TAXES 044200 22.002-3-3.1 RECEIVER'S STUB Town of: Freedom Pay By: 01/31/2014 **Bank Code** 0.00 124.84 124.84 School: Yorkshire/pioneer 02/28/2014 1.25 124.84 126.09 Property Address: TOTAL TAXES DUE Cheeseman Hill Rd 03/31/2014 2.50 124.84 127.34 \$124.84

Warner Michael R 10231 Maple Grove Rd Delevan, NY 14042



* For Fiscal Year 01/01/2014 to 12/31/2014

* Warrant Date 12/11/2013

Bill No. Sequence No.

001240 1095 1 of 1

Page No.

MAKE CHECKS PAYABLE TO:

Freedom Tax Collector 1188 Eagle Street POB 89 Sandusky, NY 14133

716-492-0961 ext 1

TO PAY IN PERSON

1188 Eagle St Mon 9:00AM-1PM Wed 1-4PM (Jan only)

Thurs 1-4PM (Jan only) & 6-9PM

Fri 9:00AM-1PM Sat 9:00AM - Noon

Warner Michael R 10231 Maple Grove Rd Delevan, NY 14042

SWIS S/B/L ADDRESS & LEGAL DESCRIPTION & CK DIGIT

22.002-3-4.24 044200

Address: Maple Grove Rd

Town of: Freedom

School: Yorkshire/pioneer

NYS Tax & Finance School District Code:

11.800

100.00

314 - Rural vac<10 Roll Sect. 1

Parcel Dimensions: 74.00 X 434.40

Account No.

Estimated State Aid:

Bank Code

CNTY 19,991,024

TOWN 101,000

PROPERTY TAXPAYER'S BILL OF RIGHTS

The Total Assessed Value of this property is:

The Uniform Percentage of Value used to establish assessments in your municipality was:

The assessor estimates the Full Market Value of this property as of July 1, 2012 was:

11.800 If you feel your assessment is too high, you have the right to seek a reduction in the future. For further information, please talk to your assessor or go to www.cattco.org/real_property. Please note that the period for filing complaints

on the above assessment has passed.

For more information, call your assessor at 716/492-0961

Value Tax Purpose Full Value Estimate Value Exemption Exemption Tax Purpose Full Value Estimate

PROPERTY TAXES			% Change From	Taxable Assessed Value or Units	Rates per \$1000	
Taxing Purpose		Total Tax Levy	Prior Year		or per Unit	Tax Amount
County Tax - 2014		974,852	6.0	11,800.00	8.311893	98.08
Medicaid		572,071	-1.1	11,800.00	4.877657	57.56
Town Tax - 2014		470,669	0.5	11,800.00	4.008312	47.30
Famersville Fire	TOTAL	20,463	15.3	11,800.00	1.016363	11.99
If 65 or over, and this i	is your primar	y residence, you may be				
eligible for a Sr. Citize	n exemption.	You must apply by 3/1.				

Property description(s): 01/02 06 04

PENALTY SCHEDULE	Penalty/Interest	Amount	Total Due	T
Due By: 01/31/2014	0.00	214.93	214.93	T(
02/28/2014	2.15	214.93	217.08	
03/31/2014	4.30	214.93	219.23	

OTAL TAXES DUE

\$214.93

Apply For Third Party Notification By: 12/15/2014

CHECK BOX [] AND RETURN ENTIRE BILL FOR RECEIPT

Bill No. 2014 TOWN & COUNTY TAXES 001240 044200 22.002-3-4.24 RECEIVER'S STUB Town of: Freedom Pay By: 01/31/2014 Bank Code 0.00 214.93 214.93 School: Yorkshire/pioneer 02/28/2014 2.15 214.93 217.08 Property Address: TOTAL TAXES DUE Maple Grove Rd 03/31/2014 4.30 214.93 219.23 \$214.93

Warner Michael R 10231 Maple Grove Rd Delevan, NY 14042



* For Fiscal Year 01/01/2014 to 12/31/2014

* Warrant Date 12/11/2013

Bill No. Sequence No.

001241 1096

Page No.

1 of 1

MAKE CHECKS PAYABLE TO:

Freedom Tax Collector 1188 Eagle Street POB 89 Sandusky, NY 14133

716-492-0961 ext 1

TO PAY IN PERSON

1188 Eagle St Mon 9:00AM-1PM Wed 1-4PM (Jan only)

Thurs 1-4PM (Jan only) & 6-9PM

Fri 9:00AM-1PM Sat 9:00AM - Noon

Warner Michael Robert 10231 Maple Grove Rd Delevan, NY 14042

SWIS S/B/L ADDRESS & LEGAL DESCRIPTION & CK DIGIT

22.002-3-4.5 044200

Address: 10231 Maple Grove Rd

Town of: Freedom

School: Yorkshire/pioneer

NYS Tax & Finance School District Code:

155,000

100.00

155,000

240 - Rural res Roll Sect. 1

Parcel Acreage: 58.50

Account No. 1252

Bank Code

Estimated State Aid:

CNTY 19,991,024 TOWN 101,000

PROPERTY TAXPAYER'S BILL OF RIGHTS

The Total Assessed Value of this property is:

For more information, call your assessor at 716/492-0961

The Uniform Percentage of Value used to establish assessments in your municipality was:

The assessor estimates the Full Market Value of this property as of July 1, 2012 was:

If you feel your assessment is too high, you have the right to seek a reduction in the future. For further information, please talk to your assessor or go to www.cattco.org/real_property. Please note that the period for filing complaints on the above assessment has passed.

Value Tax Purpose Full Value Estimate Value Exemption Exemption Tax Purpose Full Value Estimate

PROPERTY TAXE	<u>S</u>		% Change From	Taxable Assessed Value or Units	Rates per \$1000	
Taxing Purpose		Total Tax Levy	Prior Year		or per Unit	Tax Amount
County Tax - 2014		974,852	6.0	155,000.00	8.311893	1,288.34
Medicaid		572,071	-1.1	155,000.00	4.877657	756.04
Town Tax - 2014		470,669	0.5	155,000.00	4.008312	621.29
Delevan Fire	TOTAL	9,000	0.0	155,000.00	.386094	59.84
If 65 or over, and this is your primary residence, you may be						
eligible for a Sr. Citi:	zen exemption.	You must apply by 3/1.				

Property description(s): 02/10 06 04

PENALTY SCHEDULE	Penalty/Interest	Amount	Total Due	TOTAL TAXES DIE
Due By: 01/31/2014	0.00	2,725.51	2,725.51	TOTAL TAXES DUE
02/28/2014	27.26	2,725.51	2,752.77	
03/31/2014	54.51	2,725.51	2,780.02	

\$2,725.51

Apply For Third Party Notification By: 12/15/2014

CHECK BOX [] AND RETURN ENTIRE BILL FOR RECEIPT

Bill No. 001241 2014 TOWN & COUNTY TAXES 044200 22.002-3-4.5 RECEIVER'S STUB Town of: Freedom **Bank Code** Pay By: 01/31/2014 0.00 2,725.51 2,725.51 School: Yorkshire/pioneer 02/28/2014 27.26 2,725.51 2,752.77 Property Address: TOTAL TAXES DUE 10231 Maple Grove Rd 03/31/2014 54.51 2,725.51 2,780.02 \$2,725.51

Warner Michael Robert 10231 Maple Grove Rd Delevan, NY 14042



* For Fiscal Year 01/01/2014 to 12/31/2014

* Warrant Date 12/11/2013

Bill No. Sequence No.

001242

Page No. 1 of 1

1097

MAKE CHECKS PAYABLE TO:

Freedom Tax Collector 1188 Eagle Street POB 89 Sandusky, NY 14133

716-492-0961 ext 1

TO PAY IN PERSON

1188 Eagle St Mon 9:00AM-1PM

Wed 1-4PM (Jan only)

Thurs 1-4PM (Jan only) & 6-9PM

Fri 9:00AM-1PM Sat 9:00AM - Noon

Warner Robert Warner Anastasia 9278 Coachhouse Ln Estero, FL 33928

SWIS S/B/L ADDRESS & LEGAL DESCRIPTION & CK DIGIT

044200 22.002-3-4.1

Address: Maple Grove Rd

Town of: Freedom

School: Yorkshire/pioneer

NYS Tax & Finance School District Code:

322 - Rural vac>10 Roll Sect. 1

Parcel Acreage: Account No.

Estimated State Aid:

23,600

100.00

23,600

Bank Code

CNTY 19,991,024

18.95

TOWN 101,000

PROPERTY TAXPAYER'S BILL OF RIGHTS

The Total Assessed Value of this property is:

The Uniform Percentage of Value used to establish assessments in your municipality was:

The assessor estimates the Full Market Value of this property as of July 1, 2012 was:

If you feel your assessment is too high, you have the right to seek a reduction in the future. For further information, please talk to your assessor or go to www.cattco.org/real_property. Please note that the period for filing complaints

on the above assessment has passed.

Exemption	Value	Tax Purpose	Full Value Estimate	Exemption	Value	Tax Purpose	Full Value Estimate
Exchiption	v aruc	Tux Turpose	I dii value Estillate	Excliption	v aruc	Tax Turpose	Tull value Estillate

PROPERTY TAXES Taxing Purpose	<u> </u>	<u>Total Tax Levy</u>	% Change From <u>Prior Year</u>	Taxable Assessed Value or Units	Rates per \$1000 or per Unit	Tax Amount		
County Tax - 2014		974,852	6.0	23,600.00	8.311893	196.16		
Medicaid		572,071	-1.1	23,600.00	4.877657	115.11		
Town Tax - 2014		470,669	0.5	23,600.00	4.008312	94.60		
Famersville Fire	TOTAL	20,463	15.3	23,600.00	1.016363	23.99		
If 65 or over, and this	If 65 or over, and this is your primary residence, you may be							
eligible for a Sr. Citizen exemption. You must apply by 3/1.								
For more information,	call your asso	essor at 716/492-0961						

Property description(s): 2/10 06 04

PENALTY SCHEDULE	Penalty/Interest	Amount	Total Due	
Due By: 01/31/2014	0.00	429.86	429.86	
02/28/2014	4.30	429.86	434.16	
03/31/2014	8.60	429.86	438.46	

TOTAL TAXES DUE

\$429.86

Apply For Third Party Notification By: 12/15/2014

CHECK BOX [] AND RETURN ENTIRE BILL FOR RECEIPT

Bill No. 001242 2014 TOWN & COUNTY TAXES 044200 22.002-3-4.1 RECEIVER'S STUB Freedom Town of: Pay By: 01/31/2014 **Bank Code** 0.00 429.86 429.86 School: Yorkshire/pioneer 02/28/2014 4.30 429.86 434.16 Property Address: Maple Grove Rd TOTAL TAXES DUE 03/31/2014 8.60 429.86 438.46 \$429.86

Warner Robert Warner Anastasia 9278 Coachhouse Ln Estero, FL 33928



* For Fiscal Year 01/01/2014 to 12/31/2014

* Warrant Date 12/11/2013

Bill No. Sequence No.

001243 1098

Page No. 1 of 1

MAKE CHECKS PAYABLE TO:

Freedom Tax Collector 1188 Eagle Street POB 89 Sandusky, NY 14133

716-492-0961 ext 1

TO PAY IN PERSON

1188 Eagle St Mon 9:00AM-1PM Wed 1-4PM (Jan only)

Thurs 1-4PM (Jan only) & 6-9PM

Fri 9:00AM-1PM Sat 9:00AM - Noon

Washburn Chervl E 11523 Nys Rte 98 Freedom, NY 14065

SWIS S/B/L ADDRESS & LEGAL DESCRIPTION & CK DIGIT

14.005-1-8 044200 Address: 11523 Rte 98 Town of: Freedom

School: Yorkshire/pioneer

NYS Tax & Finance School District Code:

126,900

100.00

126,900

210 - 1 Family Res Roll Sect. 1 **Parcel Dimensions:** 170.00 X 195.00

Account No.

Bank Code

Estimated State Aid:

CNTY 19,991,024

TOWN 101,000

PROPERTY TAXPAYER'S BILL OF RIGHTS

The Total Assessed Value of this property is:

The Uniform Percentage of Value used to establish assessments in your municipality was: The assessor estimates the Full Market Value of this property as of July 1, 2012 was:

If you feel your assessment is too high, you have the right to seek a reduction in the future. For further information, please talk to your assessor or go to www.cattco.org/real_property. Please note that the period for filing complaints

on the above assessment has passed.

For more information, call your assessor at 716/492-0961

Exemption	Value	Tax Purpose	Full Value Estimate	Exemption	Value	Tax Purpose	Full Value Estimate
Exchiption	v aruc	Tux Turpose	I dii value Estillate	Excliption	v aruc	Tax Turpose	Tull value Estillate

PROPERTY TAX Taxing Purpose	KES	Total Tax Levy	% Change From <u>Prior Year</u>	Taxable Assessed Value or Units	Rates per \$1000 or per Unit	Tax Amount
County Tax - 2014	1	974,852	6.0	126,900.00	8.311893	1,054.78
Medicaid		572,071	-1.1	126,900.00	4.877657	618.97
Town Tax - 2014		470,669	0.5	126,900.00	4.008312	508.65
Arcade Fire	TOTAL	51,819	8.6	126,900.00	.610259	77.44
Light	TOTAL	2,500	0.0	126,900.00	.245637	31.17
If 65 or over, and t	his is your prima	ry residence, you may be				
eligible for a Sr. C	itizen exemption.	You must apply by 3/1.				

Property description(s): 38 06 03

TOTA

AL TAXES DUE

\$2,291.01

Apply For Third Party Notification By: 12/15/2014

CHECK BOX [] AND RETURN ENTIRE BILL FOR RECEIPT

Bill No. 001243 2014 TOWN & COUNTY TAXES 044200 RECEIVER'S STUB 14.005-1-8 Town of: Freedom Pay By: 01/31/2014 **Bank Code** 0.00 2,291.01 2,291.01 School: Yorkshire/pioneer 02/28/2014 22.91 2,291.01 2,313.92 Property Address: 11523 Rte 98 TOTAL TAXES DUE 03/31/2014 45.82 2,291.01 2,336.83 \$2,291.01

Washburn Cheryl E 11523 Nys Rte 98 Freedom, NY 14065



* For Fiscal Year 01/01/2014 to 12/31/2014

* Warrant Date 12/11/2013

Bill No. Sequence No.

1.55

001244 1099 1 of 1

Page No.

MAKE CHECKS PAYABLE TO:

Freedom Tax Collector 1188 Eagle Street POB 89 Sandusky, NY 14133

716-492-0961 ext 1

TO PAY IN PERSON

1188 Eagle St Mon 9:00AM-1PM

Wed 1-4PM (Jan only)

Thurs 1-4PM (Jan only) & 6-9PM

Fri 9:00AM-1PM Sat 9:00AM - Noon

Waters Thomas R 2261 Elton Rd Delevan, NY 14042 SWIS S/B/L ADDRESS & LEGAL DESCRIPTION & CK DIGIT

22.002-2-9.2 044200 Address: 2261 Elton Rd Town of: Freedom

Yorkshire/pioneer School:

NYS Tax & Finance School District Code:

78,200

100.00

78,200

210 - 1 Family Res Roll Sect. 1

Parcel Acreage: Account No.

Bank Code

Estimated State Aid:

CNTY 19,991,024

TOWN 101,000

PROPERTY TAXPAYER'S BILL OF RIGHTS

The Total Assessed Value of this property is:

The Uniform Percentage of Value used to establish assessments in your municipality was:

The assessor estimates the Full Market Value of this property as of July 1, 2012 was:

If you feel your assessment is too high, you have the right to seek a reduction in the future. For further information, please talk to your assessor or go to www.cattco.org/real_property. Please note that the period for filing complaints

on the above assessment has passed.

For more information, call your assessor at 716/492-0961

Value Tax Purpose Full Value Estimate Value Exemption Exemption Tax Purpose Full Value Estimate 19,550 COUNTY/TOWN Cvet C/t 19,550

PROPERTY TAXES Taxing Purpose	Total Tax Levy	% Change From <u>Prior Year</u>	Taxable Assessed Value or Units	Rates per \$1000 or per Unit	Tax Amount		
County Tax - 2014	974.852	6.0	58,650.00	8.311893	487.49		
Medicaid	572.071	-1.1	58.650.00	4.877657	286.07		
Town Tax - 2014	470,669	0.5	58.650.00	4.008312	235.09		
Delevan Fire TOTA	,	0.0	78,200.00	.386094	30.19		
If 65 or over, and this is your primary residence, you may be							
eligible for a Sr. Citizen exemption. You must apply by 3/1.							

Property description(s): 17 06 04

PENALTY SCHEDULE		Penalty/Interest	<u>Amount</u>	Total Due
Due By:	01/31/2014	0.00	1,038.84	1,038.84
	02/28/2014	10.39	1,038.84	1,049.23
	03/31/2014	20.78	1,038.84	1,059.62

TOTAL TAXES DUE

\$1,038.84

Apply For Third Party Notification By: 12/15/2014

CHECK BOX [] AND RETURN ENTIRE BILL FOR RECEIPT

Bill No. 2014 TOWN & COUNTY TAXES 001244 044200 22.002-2-9.2 RECEIVER'S STUB Freedom Town of: Pay By: 01/31/2014 **Bank Code** 0.00 1.038.84 1.038.84 School: Yorkshire/pioneer 02/28/2014 10.39 1,038.84 1,049.23 Property Address: 2261 Elton Rd TOTAL TAXES DUE 03/31/2014 20.78 1,038.84 1,059.62 \$1,038.84

Waters Thomas R 2261 Elton Rd Delevan, NY 14042



* For Fiscal Year 01/01/2014 to 12/31/2014

* Warrant Date 12/11/2013

Bill No. Sequence No.

Page No.

001245

1100 1 of 1

MAKE CHECKS PAYABLE TO:

Freedom Tax Collector 1188 Eagle Street POB 89 Sandusky, NY 14133

716-492-0961 ext 1

Watson James Watson Andrea 6711 Maple Hill Rd South Wales, NY 14139

TO PAY IN PERSON

1188 Eagle St Mon 9:00AM-1PM Wed 1-4PM (Jan only)

Thurs 1-4PM (Jan only) & 6-9PM

Fri 9:00AM-1PM Sat 9:00AM - Noon

NYS Tax & Finance School District Code: 322 - Rural vac>10 Roll Sect. 1

Yorkshire/pioneer

SWIS S/B/L ADDRESS & LEGAL DESCRIPTION & CK DIGIT

Parcel Acreage: 38.50

6.004-1-41.1

North Rd

Freedom

Account No. 0137

Bank Code

044200

Address:

Town of:

School:

CNTY 19,991,024 **Estimated State Aid:**

41,000

100.00

41.000

TOWN 101,000

PROPERTY TAXPAYER'S BILL OF RIGHTS

The Total Assessed Value of this property is:

The Uniform Percentage of Value used to establish assessments in your municipality was: The assessor estimates the Full Market Value of this property as of July 1, 2012 was:

If you feel your assessment is too high, you have the right to seek a reduction in the future. For further information, please talk to your assessor or go to www.cattco.org/real_property. Please note that the period for filing complaints on the above assessment has passed.

on the above asses	Sillellt 112	as passeu.					
Exemption	Value	Tax Purpose	Full Value Estimate	Exemption	Value	Tax Purpose	Full Value Estimate

PROPERTY TAX	<u>ES</u>		% Change From	Taxable Assessed Value or Units	Rates per \$1000		
Taxing Purpose		Total Tax Levy	Prior Year		or per Unit	Tax Amount	
County Tax - 2014		974,852	6.0	41,000.00	8.311893	340.79	
Medicaid		572,071	-1.1	41,000.00	4.877657	199.98	
Town Tax - 2014		470,669	0.5	41,000.00	4.008312	164.34	
Arcade Fire	TOTAL	51,819	8.6	41,000.00	.610259	25.02	
If 65 or over, and this is your primary residence, you may be							
eligible for a Sr. Ci	tizen exemption.	You must apply by 3/1.					
For more information	on, call your ass	essor at 716/492-0961					

Property description(s): 15 06 03

Penalty/Interest	<u>Amount</u>	<u> 1 otal Due</u>
0.00	730.13	730.13
7.30	730.13	737.43
14.60	730.13	744.73
	0.00 7.30	0.00 730.13 7.30 730.13

TOTAL TAXES DUE

\$730.13

Apply For Third Party Notification By: 12/15/2014

CHECK BOX [] AND RETURN ENTIRE BILL FOR RECEIPT

Bill No. 2014 TOWN & COUNTY TAXES 001245 044200 6.004-1-41.1 RECEIVER'S STUB Town of: Freedom 730.13 Bank Code Pay By: 01/31/2014 0.00 730.13 School: Yorkshire/pioneer 02/28/2014 7.30 730.13 737.43 Property Address: TOTAL TAXES DUE North Rd 03/31/2014 14.60 730.13 744.73 \$730.13

Watson James Watson Andrea 6711 Maple Hill Rd South Wales, NY 14139



* For Fiscal Year 01/01/2014 to 12/31/2014

* Warrant Date 12/11/2013

Bill No. Sequence No.

001246 1101

Page No.

1 of 1

MAKE CHECKS PAYABLE TO: Freedom Tax Collector

716-492-0961 ext 1

Sandusky, NY 14133

1188 Eagle Street POB 89

TO PAY IN PERSON

1188 Eagle St Mon 9:00AM-1PM

Wed 1-4PM (Jan only)

Thurs 1-4PM (Jan only) & 6-9PM

Fri 9:00AM-1PM Sat 9:00AM - Noon

Weber (L/U) Barbara Weber Michael R 2095 Elton Rd Delevan, NY 14042

SWIS S/B/L ADDRESS & LEGAL DESCRIPTION & CK DIGIT

22.002-2-7.2 044200

Address: 2095 Elton Rd & Swanson Hl

Town of: Freedom

Yorkshire/pioneer School:

NYS Tax & Finance School District Code:

210 - 1 Family Res Roll Sect. 1 **Parcel Dimensions:** 185.00 X 185.00

Account No.

Bank Code

CNTY 19,991,024 **Estimated State Aid:**

100,000

100.00

100,000

TOWN 101,000

PROPERTY TAXPAYER'S BILL OF RIGHTS

The Total Assessed Value of this property is:

The Uniform Percentage of Value used to establish assessments in your municipality was:

The assessor estimates the Full Market Value of this property as of July 1, 2012 was:

If you feel your assessment is too high, you have the right to seek a reduction in the future. For further information, please talk to your assessor or go to www.cattco.org/real_property. Please note that the period for filing complaints

on the above assessment has passed.

For more information, call your assessor at 716/492-0961

Value Tax Purpose Full Value Estimate Value Exemption Exemption Tax Purpose Full Value Estimate

PROPERTY TAXE Taxing Purpose	<u> 28</u>	Total Tax Levy	% Change From <u>Prior Year</u>	Taxable Assessed Value or Units	Rates per \$1000 or per Unit	Tax Amount		
County Tax - 2014		974.852	6.0	100.000.00	8.311893	831.19		
•		, , , , , , ,		,				
Medicaid		572,071	-1.1	100,000.00	4.877657	487.77		
Town Tax - 2014		470,669	0.5	100,000.00	4.008312	400.83		
Delevan Fire	TOTAL	9,000	0.0	100,000.00	.386094	38.61		
If 65 or over, and this is your primary residence, you may be								
eligible for a Sr. Citi	eligible for a Sr. Citizen exemption. You must apply by 3/1.							

Property description(s): 09 06 04

PENALTY SCHEDULE	renaity/interest	Amount	1 otai Due
Due By: 01/31/2014	0.00	1,758.40	1,758.40
02/28/2014	17.58	1,758.40	1,775.98
03/31/2014	35.17	1,758.40	1,793.57

TOTAL TAXES DUE

\$1,758.40

\$1,758.40

Apply For Third Party Notification By: 12/15/2014

CHECK BOX [] AND RETURN ENTIRE BILL FOR RECEIPT

Bill No. 2014 TOWN & COUNTY TAXES 001246 044200 22.002-2-7.2 RECEIVER'S STUB Freedom Town of: Pay By: 01/31/2014 **Bank Code** 0.00 1.758.40 1.758.40 School: Yorkshire/pioneer 02/28/2014 17.58 1,758.40 1,775.98 Property Address: 2095 Elton Rd & Swanson Hl TOTAL TAXES DUE 03/31/2014 35.17 1,758.40 1,793.57

Weber (L/U) Barbara Weber Michael R 2095 Elton Rd Delevan, NY 14042



* For Fiscal Year 01/01/2014 to 12/31/2014

* Warrant Date 12/11/2013

Bill No. Sequence No.

5.53

001247

Page No.

1102 1 of 1

MAKE CHECKS PAYABLE TO:

Freedom Tax Collector 1188 Eagle Street POB 89 Sandusky, NY 14133

716-492-0961 ext 1

Exemption

TO PAY IN PERSON

1188 Eagle St Mon 9:00AM-1PM Wed 1-4PM (Jan only)

Thurs 1-4PM (Jan only) & 6-9PM

Fri 9:00AM-1PM Sat 9:00AM - Noon

Weber Barbara Weber Michael R 2095 Elton Rd Delevan, NY 14042

SWIS S/B/L ADDRESS & LEGAL DESCRIPTION & CK DIGIT

22.002-3-12.3 044200 Address: Swanson Hill Rd

Town of: Freedom

Yorkshire/pioneer School:

NYS Tax & Finance School District Code:

314 - Rural vac<10 Roll Sect. 1

Parcel Acreage:

Account No.

Bank Code

CNTY 19,991,024 **Estimated State Aid:**

15,700

TOWN 101,000

PROPERTY TAXPAYER'S BILL OF RIGHTS

The Total Assessed Value of this property is:

The Uniform Percentage of Value used to establish assessments in your municipality was: The assessor estimates the Full Market Value of this property as of July 1, 2012 was:

Tax Purpose

If you feel your assessment is too high, you have the right to seek a reduction in the future. For further information, please talk to your assessor or go to www.cattco.org/real_property. Please note that the period for filing complaints

Full Value Estimate

on the above assessment has passed.

For more information, call your assessor at 716/492-0961

Value

100.00 15,700

Value Exemption Tax Purpose Full Value Estimate

PROPERTY TAXE	<u>ES</u>		% Change From	Taxable Assessed Value or Units	Rates per \$1000			
Taxing Purpose		Total Tax Levy	Prior Year	Tunusci i zisesseu Vuitue or einius	or per Unit	Tax Amount		
County Tax - 2014		974,852	6.0	15,700.00	8.311893	130.50		
Medicaid		572,071	-1.1	15,700.00	4.877657	76.58		
Town Tax - 2014		470,669	0.5	15,700.00	4.008312	62.93		
Delevan Fire	TOTAL	9,000	0.0	15,700.00	.386094	6.06		
If 65 or over, and this is your primary residence, you may be								
eligible for a Sr. Citizen exemption. You must apply by 3/1.								

Property description(s): 09 06 04

PENALTY SCHEDULE	Penaity/Interest	<u>Amount</u>	Total Due
Due By: 01/31/2014	0.00	276.07	276.07
02/28/2014	2.76	276.07	278.83
03/31/2014	5.52	276.07	281.59

TOTAL TAXES DUE

\$276.07

Apply For Third Party Notification By: 12/15/2014

CHECK BOX [] AND RETURN ENTIRE BILL FOR RECEIPT

Bill No. 2014 TOWN & COUNTY TAXES 001247 044200 22.002-3-12.3 RECEIVER'S STUB Town of: Freedom Pay By: 01/31/2014 **Bank Code** 0.00 276.07 276.07 School: Yorkshire/pioneer 02/28/2014 2.76 276.07 278.83 Property Address: Swanson Hill Rd TOTAL TAXES DUE 03/31/2014 5.52 281.59 276.07 \$276.07

Weber Barbara Weber Michael R 2095 Elton Rd Delevan, NY 14042



* For Fiscal Year 01/01/2014 to 12/31/2014

* Warrant Date 12/11/2013

Bill No. Sequence No.

001250

Page No.

MAKE CHECKS PAYABLE TO:

Freedom Tax Collector 1188 Eagle Street POB 89 Sandusky, NY 14133

716-492-0961 ext 1

TO PAY IN PERSON 1188 Eagle St Mon 9:00AM-1PM Wed 1-4PM (Jan only)

Thurs 1-4PM (Jan only) & 6-9PM

Fri 9:00AM-1PM Sat 9:00AM - Noon

Weichmann Frederick J Weichmann Deborah L 1472 Weichmann Rd Freedom, NY 14065

SWIS S/B/L ADDRESS & LEGAL DESCRIPTION & CK DIGIT

044200 6.003-3-3.3 Address: 1472 Sparks Rd Town of: Freedom

School: Yorkshire/pioneer

NYS Tax & Finance School District Code:

184,400

Roll Sect. 1 280 - Res Multiple

7.07

Parcel Acreage: Account No.

Bank Code

Estimated State Aid:

CNTY 19,991,024

TOWN 101,000

PROPERTY TAXPAYER'S BILL OF RIGHTS

The Total Assessed Value of this property is:

The Uniform Percentage of Value used to establish assessments in your municipality was: 100.00 The assessor estimates the Full Market Value of this property as of July 1, 2012 was: 184,400

If you feel your assessment is too high, you have the right to seek a reduction in the future. For further information, please talk to your assessor or go to www.cattco.org/real_property. Please note that the period for filing complaints

on the above assessment has passed.

Exemption	<u>Value</u>	Tax Purpose	Full Value Estimate	Exemption	Value	Tax Purpose	Full Value Estimate
------------------	--------------	-------------	---------------------	------------------	-------	-------------	---------------------

PROPERTY TAX	ES		% Change From	Taxable Assessed Value or Units	Rates per \$1000				
Taxing Purpose		Total Tax Levy	Prior Year	1	or per Unit	Tax Amount			
County Tax - 2014		974,852	6.0	184,400.00	8.311893	1,532.71			
Medicaid		572,071	-1.1	184,400.00	4.877657	899.44			
Town Tax - 2014		470,669	0.5	184,400.00	4.008312	739.13			
Arcade Fire	TOTAL	51,819	8.6	184,400.00	.610259	112.53			
If 65 or over, and this is your primary residence, you may be									
eligible for a Sr. Citizen exemption. You must apply by 3/1.									
For more information	For more information, call your assessor at 716/492-0961								

Property description(s): 40	06 03	1 Trailer	New Dbl Wide	
PENALTY SCHEDULE	Penalty/In	terest Amount	Total Due	
Due By: 01/31/2014	0.	00 3,283.8	3,283.81	
02/28/2014	32.	84 3,283.8	3,316.65	
03/31/2014	65.	68 3,283.8	3,349.49	

TOTAL TAXES DUE

\$3,283.81

Apply For Third Party Notification By: 12/15/2014

CHECK BOX [] AND RETURN ENTIRE BILL FOR RECEIPT

Bill No. 2014 TOWN & COUNTY TAXES 001250 044200 RECEIVER'S STUB 6.003-3-3.3 Freedom Town of: Pay By: 01/31/2014 **Bank Code** 0.00 3.283.81 3.283.81 School: Yorkshire/pioneer 02/28/2014 32.84 3,283.81 3,316.65 Property Address: TOTAL TAXES DUE 1472 Sparks Rd 03/31/2014 65.68 3,283.81 3,349.49 \$3,283.81

Weichmann Frederick J Weichmann Deborah L 1472 Weichmann Rd Freedom, NY 14065



* For Fiscal Year 01/01/2014 to 12/31/2014

* Warrant Date 12/11/2013

Bill No. Sequence No.

1.33

001253 1104

Page No.

1 of 1

MAKE CHECKS PAYABLE TO:

Freedom Tax Collector 1188 Eagle Street POB 89 Sandusky, NY 14133

716-492-0961 ext 1

TO PAY IN PERSON

1188 Eagle St Mon 9:00AM-1PM Wed 1-4PM (Jan only)

Thurs 1-4PM (Jan only) & 6-9PM

Fri 9:00AM-1PM Sat 9:00AM - Noon

Wentland Marlene A 5357 Abbot Rd Hamburg, NY 14075

SWIS S/B/L ADDRESS & LEGAL DESCRIPTION & CK DIGIT

22.002-3-4.10 044200

Address: Maple Grove Rd

Town of: Freedom

School: Yorkshire/pioneer

NYS Tax & Finance School District Code:

260 - Seasonal res Roll Sect. 1

Account No.

Bank Code

Parcel Acreage:

CNTY 19,991,024 **Estimated State Aid:** 44,200

100.00

44,200

TOWN 101,000

PROPERTY TAXPAYER'S BILL OF RIGHTS

The Total Assessed Value of this property is:

The Uniform Percentage of Value used to establish assessments in your municipality was:

The assessor estimates the Full Market Value of this property as of July 1, 2012 was:

If you feel your assessment is too high, you have the right to seek a reduction in the future. For further information, please talk to your assessor or go to www.cattco.org/real_property. Please note that the period for filing complaints

on the above assessment has passed.

For more information, call your assessor at 716/492-0961

Value Tax Purpose Full Value Estimate Value Exemption Exemption Tax Purpose Full Value Estimate

PROPERTY TAXES <u>Taxing Purpose</u>	Total Tax Levy	% Change From <u>Prior Year</u>	Taxable Assessed Value or Units	Rates per \$1000 or per Unit	Tax Amount		
County Tax - 2014	974,852	6.0	44,200.00	8.311893	367.39		
Medicaid	572,071	-1.1	44,200.00	4.877657	215.59		
Town Tax - 2014	470,669	0.5	44,200.00	4.008312	177.17		
Famersville Fire TOT	AL 20,463	15.3	44,200.00	1.016363	44.92		
If 65 or over, and this is your primary residence, you may be							
eligible for a Sr. Citizen exe	mption. You must apply by 3/1.						

Property description(s): 01/02 06 04

Penalty/Interest	<u>Amount</u>	Total Due
0.00	805.07	805.07
8.05	805.07	813.12
16.10	805.07	821.17
	0.00 8.05	0.00 805.07 8.05 805.07

TOTAL TAXES DUE

\$805.07

Freedom

Yorkshire/pioneer

Maple Grove Rd

CHECK BOX [] AND RETURN ENTIRE BILL FOR RECEIPT

2014 TOWN & COUNTY TAXES RECEIVER'S STUB

03/31/2014

Pay By: 01/31/2014 0.00 02/28/2014 8.05

16.10

805.07 805.07 805.07

Apply For Third Party Notification By: 12/15/2014

805.07

813.12

821.17

001253 044200 22.002-3-4.10

Bank Code

Bill No.

TOTAL TAXES DUE

\$805.07

Wentland Marlene A 5357 Abbot Rd Hamburg, NY 14075

Town of:

School:

Property Address:



* For Fiscal Year 01/01/2014 to 12/31/2014

* Warrant Date 12/11/2013

Bill No. Sequence No.

001254 1105

Page No.

1 of 1

MAKE CHECKS PAYABLE TO:

Freedom Tax Collector 1188 Eagle Street POB 89 Sandusky, NY 14133

716-492-0961 ext 1

TO PAY IN PERSON

1188 Eagle St Mon 9:00AM-1PM Wed 1-4PM (Jan only)

Thurs 1-4PM (Jan only) & 6-9PM

Fri 9:00AM-1PM Sat 9:00AM - Noon

Wentland Marlene A 5357 Abbott Rd Hamburg, NY 14075

SWIS S/B/L ADDRESS & LEGAL DESCRIPTION & CK DIGIT

22.002-3-4.20 044200

Address: Maple Grove Rd

Town of: Freedom

School: Yorkshire/pioneer

NYS Tax & Finance School District Code:

7,700

7,700

100.00

314 - Rural vac<10 Roll Sect. 1 **Parcel Dimensions:** 71.50 X 348.70

Account No.

Bank Code

Estimated State Aid:

CNTY 19,991,024

TOWN 101,000

PROPERTY TAXPAYER'S BILL OF RIGHTS

The Total Assessed Value of this property is:

The Uniform Percentage of Value used to establish assessments in your municipality was:

The assessor estimates the Full Market Value of this property as of July 1, 2012 was:

If you feel your assessment is too high, you have the right to seek a reduction in the future. For further information, please talk to your assessor or go to www.cattco.org/real_property. Please note that the period for filing complaints

on the above assessment has passed.

For more information, call your assessor at 716/492-0961

Value Tax Purpose Full Value Estimate Value Exemption Exemption Tax Purpose Full Value Estimate

PROPERTY TAXES		% Change From	Taxable Assessed Value or Units	Rates per \$1000				
Taxing Purpose	Total Tax Levy	Prior Year		or per Unit	Tax Amount			
County Tax - 2014	974,852	6.0	7,700.00	8.311893	64.00			
Medicaid	572,071	-1.1	7,700.00	4.877657	37.56			
Town Tax - 2014	470,669	0.5	7,700.00	4.008312	30.86			
Famersville Fire TOTAL	20,463	15.3	7,700.00	1.016363	7.83			
If 65 or over, and this is your primary residence, you may be								
eligible for a Sr. Citizen exemption. You must apply by 3/1.								

Property description(s): 01/02 06 04

Penaity/Interest	Amount	<u> 1 otal Due</u>
0.00	140.25	140.25
1.40	140.25	141.65
2.81	140.25	143.06
	0.00 1.40	0.00 140.25 1.40 140.25

TOTAL TAXES DUE

\$140.25

Apply For Third Party Notification By: 12/15/2014

CHECK BOX [] AND RETURN ENTIRE BILL FOR RECEIPT

Bill No. 2014 TOWN & COUNTY TAXES 001254 044200 22.002-3-4.20 RECEIVER'S STUB Freedom Town of: Pay By: 01/31/2014 **Bank Code** 0.00 140.25 140.25 School: Yorkshire/pioneer 02/28/2014 1.40 140.25 141.65 Property Address: TOTAL TAXES DUE Maple Grove Rd 140.25 03/31/2014 2.81 143.06 \$140.25

Wentland Marlene A 5357 Abbott Rd Hamburg, NY 14075



* For Fiscal Year 01/01/2014 to 12/31/2014

* Warrant Date 12/11/2013

Bill No. Sequence No.

001255

Page No.

1106 1 of 1

MAKE CHECKS PAYABLE TO:

Freedom Tax Collector 1188 Eagle Street POB 89 Sandusky, NY 14133

716-492-0961 ext 1

TO PAY IN PERSON

1188 Eagle St Mon 9:00AM-1PM Wed 1-4PM (Jan only)

Thurs 1-4PM (Jan only) & 6-9PM

Fri 9:00AM-1PM Sat 9:00AM - Noon

School:

044200

Address:

Town of:

Yorkshire/pioneer NYS Tax & Finance School District Code:

SWIS S/B/L ADDRESS & LEGAL DESCRIPTION & CK DIGIT

Maple Grove Rd

22.002-3-4.21

Freedom

314 - Rural vac<10 Roll Sect. 1

11,500

100.00

11.500

Parcel Dimensions: 60.60 X 387.70

Account No.

Bank Code

Estimated State Aid:

CNTY 19,991,024

TOWN 101,000

PROPERTY TAXPAYER'S BILL OF RIGHTS

Wentland Richard A

25404 Geddy Dr Land O Lakes, FL 34639

The Total Assessed Value of this property is:

The Uniform Percentage of Value used to establish assessments in your municipality was: The assessor estimates the Full Market Value of this property as of July 1, 2012 was:

If you feel your assessment is too high, you have the right to seek a reduction in the future. For further information, please talk to your assessor or go to www.cattco.org/real_property. Please note that the period for filing complaints

on the above assessment has passed.

Exemption	<u>Value</u>	Tax Purpose	Full Value Estimate	Exemption	<u>Value</u>	Tax Purpose	Full Value Estimate
-----------	--------------	-------------	---------------------	------------------	--------------	-------------	---------------------

PROPERTY TAXES Taxing Purpose	<u>s</u>	Total Tax Levy	% Change From <u>Prior Year</u>	Taxable Assessed Value or Units	Rates per \$1000 or per Unit	Tax Amount		
County Tax - 2014		974,852	6.0	11,500.00	8.311893	95.59		
Medicaid		572,071	-1.1	11,500.00	4.877657	56.09		
Town Tax - 2014		470,669	0.5	11,500.00	4.008312	46.10		
Famersville Fire	TOTAL	20,463	15.3	11,500.00	1.016363	11.69		
If 65 or over, and this is your primary residence, you may be								
eligible for a Sr. Citizen exemption. You must apply by 3/1.								
For more information, call your assessor at 716/492-0961								

Property description(s): 01/02 06 04

PENALTY SCHEDULE	Penaity/Interest	Amount	<u> 1 otal Due</u>	TOTAL TAVES DIE
Due By: 01/31/2014	0.00	209.47	209.47	TOTAL TAXES DUE
02/28/2014	2.09	209.47	211.56	
03/31/2014	4.19	209.47	213.66	

\$209.47

Apply For Third Party Notification By: 12/15/2014

CHECK BOX [] AND RETURN ENTIRE BILL FOR RECEIPT

Bill No. 001255 2014 TOWN & COUNTY TAXES 044200 22.002-3-4.21 RECEIVER'S STUB Freedom Town of: Pay By: 01/31/2014 **Bank Code** 0.00 209.47 209.47 School: Yorkshire/pioneer 02/28/2014 2.09 209.47 211.56 Property Address: Maple Grove Rd TOTAL TAXES DUE 03/31/2014 4.19 209.47 213.66 \$209.47

Wentland Richard A 25404 Geddy Dr Land O Lakes, FL 34639



* For Fiscal Year 01/01/2014 to 12/31/2014

* Warrant Date 12/11/2013

Bill No. Sequence No.

001256 1107

No. 1107 No. 1 of 1

Page No.

MAKE CHECKS PAYABLE TO:

Freedom Tax Collector 1188 Eagle Street POB 89 Sandusky, NY 14133

716-492-0961 ext 1

TO PAY IN PERSON

1188 Eagle St Mon 9:00AM-1PM Wed 1-4PM (Jan only)

Thurs 1-4PM (Jan only) & 6-9PM

Fri 9:00AM-1PM Sat 9:00AM - Noon

West Michael R Jr 3596 Quaker Rd Gasport, NY 14067

SWIS S/B/L ADDRESS & LEGAL DESCRIPTION & CK DIGIT

044200 6.003-4-20.1 Address: Beaver Ln Freedom

School: Yorkshire/pioneer

NYS Tax & Finance School District Code:

260 - Seasonal res Roll Sect. 1
Parcel Acreage: 2.95

33.800

100.00

33.800

Account No. 0182

Account No. 0182

Bank Code

Estimated State Aid:

CNTY 19,991,024

TOWN 101,000

PROPERTY TAXPAYER'S BILL OF RIGHTS

The Total Assessed Value of this property is:

The **Uniform Percentage of Value** used to establish assessments in your municipality was:

The assessor estimates the **Full Market Value** of this property **as of July 1, 2012 was:**

If you feel your assessment is too high, you have the right to seek a reduction in the future. For further information, please talk to your assessor or go to www.cattco.org/real_property. Please note that the period for filing complaints

on the above assessment has passed.

Exemption	Value	Tax Purpose	Full Value Estimate	Exemption	Value	Tax Purpose	Full Value Estimate
Exchiption	v aruc	Tux Turpose	I dii value Estillate	Excliption	v aruc	Tax Turpose	Tull value Estillate

PROPERTY TAX	<u>ES</u>		% Change From	Taxable Assessed Value or Units	Rates per \$1000		
Taxing Purpose		Total Tax Levy	Prior Year		or per Unit	Tax Amount	
County Tax - 2014		974,852	6.0	33,800.00	8.311893	280.94	
Medicaid		572,071	-1.1	33,800.00	4.877657	164.86	
Town Tax - 2014		470,669	0.5	33,800.00	4.008312	135.48	
Arcade Fire	TOTAL	51,819	8.6	33,800.00	.610259	20.63	
If 65 or over, and th	nis is your prima	ry residence, you may be					
eligible for a Sr. Citizen exemption. You must apply by 3/1.							
For more information	For more information, call your assessor at 716/492-0961						

Property description(s): 32 06 03 Roger Abell Sub Div

PENALTY SCHEDULE	Penaity/Interest	<u>Amount</u>	Total Due
Due By: 01/31/2014	0.00	601.91	601.91
02/28/2014	6.02	601.91	607.93
03/31/2014	12.04	601.91	613.95

TOTAL TAXES DUE

\$601.91

Apply For Third Party Notification By: 12/15/2014

Taxes paid by _____CA CH

CHECK BOX [] AND RETURN ENTIRE BILL FOR RECEIPT

Bill No. 001256 2014 TOWN & COUNTY TAXES 044200 6.003-4-20.1 RECEIVER'S STUB Town of: Freedom 601.91 Bank Code Pay By: 01/31/2014 0.00 601.91 School: Yorkshire/pioneer 02/28/2014 6.02 601.91 607.93 Property Address: TOTAL TAXES DUE Beaver Ln 03/31/2014 12.04 601.91 613.95 \$601.91

West Michael R Jr 3596 Quaker Rd Gasport, NY 14067



* For Fiscal Year 01/01/2014 to 12/31/2014

* Warrant Date 12/11/2013

Bill No. Sequence No.

2.00

001257 1109

Page No. 1 of 1

MAKE CHECKS PAYABLE TO:

Freedom Tax Collector 1188 Eagle Street POB 89 Sandusky, NY 14133

716-492-0961 ext 1

TO PAY IN PERSON

1188 Eagle St Mon 9:00AM-1PM

Wed 1-4PM (Jan only)

Thurs 1-4PM (Jan only) & 6-9PM

Fri 9:00AM-1PM Sat 9:00AM - Noon

West Terry & Roxanne 65 South Niagara Street Lockport, NY 14094

SWIS S/B/L ADDRESS & LEGAL DESCRIPTION & CK DIGIT

6.003-4-37 044200 Address: Sunset Ln Town of: Freedom

Yorkshire/pioneer School:

NYS Tax & Finance School District Code:

260 - Seasonal res Roll Sect. 1

37,100

100.00

37,100

Parcel Acreage:

Account No.

Bank Code

CNTY 19,991,024 **Estimated State Aid:**

TOWN 101,000

PROPERTY TAXPAYER'S BILL OF RIGHTS

The Total Assessed Value of this property is:

The Uniform Percentage of Value used to establish assessments in your municipality was:

The assessor estimates the Full Market Value of this property as of July 1, 2012 was:

If you feel your assessment is too high, you have the right to seek a reduction in the future. For further information, please talk to your assessor or go to www.cattco.org/real_property. Please note that the period for filing complaints

on the above assessment has passed.

Value Tax Purpose Full Value Estimate Value Exemption Exemption Tax Purpose Full Value Estimate

PROPERTY TAX Taxing Purpose	KES	Total Tax Levy	% Change From <u>Prior Year</u>	Taxable Assessed Value or Units	Rates per \$1000 or per Unit	Tax Amount
County Tax - 2014	1	974,852	6.0	37,100.00	8.311893	308.37
Medicaid		572,071	-1.1	37,100.00	4.877657	180.96
Town Tax - 2014		470,669	0.5	37,100.00	4.008312	148.71
Arcade Fire	TOTAL	51,819	8.6	37,100.00	.610259	22.64
If 65 or over, and t	his is your prima	ry residence, you may be				
eligible for a Sr. C	itizen exemption.	You must apply by 3/1.				

Roger Abell Sub Div Property description(s): 31 06 03

For more information, call your assessor at 716/492-0961

PENALTY SCHEDULE	Penalty/Interest	<u>Amount</u>	Total Due
Due By: 01/31/2014	0.00	660.68	660.68
02/28/2014	6.61	660.68	667.29
03/31/2014	13.21	660.68	673.89

TOTAL TAXES DUE

\$660.68

Apply For Third Party Notification By: 12/15/2014

CHECK BOX [] AND RETURN ENTIRE BILL FOR RECEIPT

2014 TOWN & COUNTY TAXES RECEIVER'S STUB Town of: Freedom Pay By: 01/31/2014 School: Yorkshire/pioneer

0.00 660.68 02/28/2014 6.61 660.68 03/31/2014 660.68 13.21

660.68 667.29 673.89

Bill No. 001257 044200 6.003-4-37

Bank Code

TOTAL TAXES DUE

\$660.68

West Terry & Roxanne 65 South Niagara Street Lockport, NY 14094

Sunset Ln

Property Address:



* For Fiscal Year 01/01/2014 to 12/31/2014

* Warrant Date 12/11/2013

Bill No. Sequence No.

001258

Page No.

1111 1 of 1

MAKE CHECKS PAYABLE TO:

Freedom Tax Collector 1188 Eagle Street POB 89 Sandusky, NY 14133

716-492-0961 ext 1

TO PAY IN PERSON

1188 Eagle St Mon 9:00AM-1PM Wed 1-4PM (Jan only)

Thurs 1-4PM (Jan only) & 6-9PM

Fri 9:00AM-1PM Sat 9:00AM - Noon

West Terry & Roxanne 65 South Niagara Street Lockport, NY 14094

SWIS S/B/L ADDRESS & LEGAL DESCRIPTION & CK DIGIT

6.003-4-38 044200 Address: Sunset Ln Town of: Freedom

Yorkshire/pioneer School:

NYS Tax & Finance School District Code:

314 - Rural vac<10 Roll Sect. 1 1.01

Parcel Acreage: Account No.

Bank Code

Estimated State Aid:

CNTY 19,991,024

TOWN 101,000

PROPERTY TAXPAYER'S BILL OF RIGHTS

The Total Assessed Value of this property is:

6,000

The Uniform Percentage of Value used to establish assessments in your municipality was: 100.00 The assessor estimates the Full Market Value of this property as of July 1, 2012 was: 6,000

If you feel your assessment is too high, you have the right to seek a reduction in the future. For further information, please talk to your assessor or go to www.cattco.org/real_property. Please note that the period for filing complaints on the above assessment has passed.

Value Tax Purpose Full Value Estimate Value Exemption Exemption Tax Purpose Full Value Estimate

PROPERTY TAX Taxing Purpose	<u>ES</u>	Total Tax Levy	% Change From <u>Prior Year</u>	Taxable Assessed Value or Units	Rates per \$1000 or per Unit	Tax Amount
County Tax - 2014		974,852	6.0	6,000.00	8.311893	49.87
Medicaid		572,071	-1.1	6,000.00	4.877657	29.27
Town Tax - 2014		470,669	0.5	6,000.00	4.008312	24.05
Arcade Fire	TOTAL	51,819	8.6	6,000.00	.610259	3.66
If 65 or over, and the	his is your prima	ry residence, you may be				
eligible for a Sr. Ci	tizen exemption.	You must apply by 3/1.				

Property description(s): 31/32 06 03 Roger Abell Sub Div

For more information, call your assessor at 716/492-0961

PENALTY SCHEDULE	Penaity/Interest	<u>Amount</u>	Total Due
Due By: 01/31/2014	0.00	106.85	106.85
02/28/2014	1.07	106.85	107.92
03/31/2014	2.14	106.85	108.99

TOTAL TAXES DUE

\$106.85

001258

6.003-4-38

Apply For Third Party Notification By: 12/15/2014

CHECK BOX [] AND RETURN ENTIRE BILL FOR RECEIPT

2014 TOWN & COUNTY TAXES RECEIVER'S STUB

Pay By: 01/31/2014 0.00 106.85 106.85 02/28/2014 1.07 106.85 107.92 03/31/2014 106.85 108.99 2.14

Bank Code TOTAL TAXES DUE

044200

Bill No.

\$106.85

West Terry & Roxanne 65 South Niagara Street Lockport, NY 14094

Freedom

Sunset Ln

Yorkshire/pioneer

Town of:

School:

Property Address:



* For Fiscal Year 01/01/2014 to 12/31/2014

* Warrant Date 12/11/2013

Bill No. Sequence No.

001259 1112

1 of 1

Page No.

MAKE CHECKS PAYABLE TO:

Freedom Tax Collector 1188 Eagle Street POB 89 Sandusky, NY 14133

716-492-0961 ext 1

TO PAY IN PERSON

1188 Eagle St Mon 9:00AM-1PM Wed 1-4PM (Jan only)

Thurs 1-4PM (Jan only) & 6-9PM

Fri 9:00AM-1PM Sat 9:00AM - Noon

Westfall Ann Mahiques Bonnie L 1823 Route 78 Java Center, NY 14082

SWIS S/B/L ADDRESS & LEGAL DESCRIPTION & CK DIGIT

22.002-3-4.23 044200

Address: Maple Grove Rd

Town of: Freedom

School: Yorkshire/pioneer

NYS Tax & Finance School District Code:

14.500

100.00

312 - Vac w/imprv Roll Sect. 1 **Parcel Dimensions:**

Account No.

76.70 X 434.40

Bank Code

Estimated State Aid:

CNTY 19,991,024

TOWN 101,000

PROPERTY TAXPAYER'S BILL OF RIGHTS

The Total Assessed Value of this property is:

The Uniform Percentage of Value used to establish assessments in your municipality was:

The assessor estimates the Full Market Value of this property as of July 1, 2012 was:

14,500 If you feel your assessment is too high, you have the right to seek a reduction in the future. For further information, please talk to your assessor or go to www.cattco.org/real_property. Please note that the period for filing complaints

on the above assessment has passed.

For more information, call your assessor at 716/492-0961

Value Tax Purpose Full Value Estimate Value Exemption Exemption Tax Purpose Full Value Estimate

PROPERTY TAXES Taxing Purpose		Total Tax Levy	% Change From Prior Year	Taxable Assessed Value or Units	Rates per \$1000 or per Unit	Tax Amount
County Tax - 2014		974,852	6.0	14,500.00	8.311893	120.52
Medicaid		572,071	-1.1	14,500.00	4.877657	70.73
Town Tax - 2014		470,669	0.5	14,500.00	4.008312	58.12
Famersville Fire	TOTAL	20,463	15.3	14,500.00	1.016363	14.74
If 65 or over, and this is your primary residence, you may be						
eligible for a Sr. Citizen exemption. You must apply by 3/1.						

Property description(s): 01/02 06 04

Penaity/Interest	Amount	<u> 1 otal Due</u>
0.00	264.11	264.11
2.64	264.11	266.75
5.28	264.11	269.39
	0.00 2.64	0.00 264.11 2.64 264.11

TOTAL TAXES DUE

\$264.11

Apply For Third Party Notification By: 12/15/2014

CHECK BOX [] AND RETURN ENTIRE BILL FOR RECEIPT

Bill No. 2014 TOWN & COUNTY TAXES 001259 044200 22.002-3-4.23 RECEIVER'S STUB Town of: Freedom Pay By: 01/31/2014 **Bank Code** 0.00 264.11 264.11 School: Yorkshire/pioneer 02/28/2014 2.64 264.11 266.75 Property Address: TOTAL TAXES DUE Maple Grove Rd 03/31/2014 264.11 269.39 5.28 \$264.11

Westfall Ann Mahiques Bonnie L 1823 Route 78 Java Center, NY 14082



* For Fiscal Year 01/01/2014 to 12/31/2014

* Warrant Date 12/11/2013

Bill No. Sequence No.

3.36

001261 1113

Page No.

1 of 1

MAKE CHECKS PAYABLE TO:

Freedom Tax Collector 1188 Eagle Street POB 89 Sandusky, NY 14133

716-492-0961 ext 1

TO PAY IN PERSON

1188 Eagle St Mon 9:00AM-1PM

Wed 1-4PM (Jan only)

Thurs 1-4PM (Jan only) & 6-9PM

Fri 9:00AM-1PM Sat 9:00AM - Noon

Whitacre Daren James Kosmerl Patricia 10765 Maple Grove Rd Freedom, NY 14065

SWIS S/B/L ADDRESS & LEGAL DESCRIPTION & CK DIGIT

14.003-1-35 044200

Address: 10765 Maple Grove Rd

Town of: Freedom

School: Yorkshire/pioneer

NYS Tax & Finance School District Code:

210 - 1 Family Res Roll Sect. 1

Parcel Acreage: Account No.

Bank Code

CNTY 19,991,024

TOWN 101,000

PROPERTY TAXPAYER'S BILL OF RIGHTS

The Total Assessed Value of this property is:

For more information, call your assessor at 716/492-0961

126,100

Estimated State Aid:

The Uniform Percentage of Value used to establish assessments in your municipality was: 100.00 The assessor estimates the Full Market Value of this property as of July 1, 2012 was: 126,100

If you feel your assessment is too high, you have the right to seek a reduction in the future. For further information, please talk to your assessor or go to www.cattco.org/real_property. Please note that the period for filing complaints on the above assessment has passed.

Value Tax Purpose Full Value Estimate Value Exemption Exemption Tax Purpose Full Value Estimate

PROPERTY TAXE <u>Taxing Purpose</u>	E <u>S</u>	Total Tax Levy	% Change From <u>Prior Year</u>	Taxable Assessed Value or Units	Rates per \$1000 or per Unit	Tax Amount
County Tax - 2014		974,852	6.0	126,100.00	8.311893	1,048.13
Medicaid		572,071	-1.1	126,100.00	4.877657	615.07
Town Tax - 2014		470,669	0.5	126,100.00	4.008312	505.45
Arcade Fire	TOTAL	51,819	8.6	126,100.00	.610259	76.95
If 65 or over, and thi	s is your prima	ry residence, you may be				
eligible for a Sr. Citi	zen exemption.	You must apply by 3/1.				

Property description(s): 35 06 03

PENALTY SCHEDULE	renaity/interest	Amount	<u> 10tai Due</u>	,
Due By: 01/31/2014	0.00	2,245.60	2,245.60	
02/28/2014	22.46	2,245.60	2,268.06	
03/31/2014	44.91	2,245.60	2,290.51	
0-1-01-01		,	,	

TOTAL TAXES DUE

\$2,245.60

Apply For Third Party Notification By: 12/15/2014

Yorkshire/pioneer

10765 Maple Grove Rd

CHECK BOX [] AND RETURN ENTIRE BILL FOR RECEIPT

2014 TOWN & COUNTY TAXES RECEIVER'S STUB Town of: Freedom

Pay By: 01/31/2014 0.00 2,245.60 2,245.60 02/28/2014 22.46 2,245.60 2,268.06 03/31/2014 44.91 2,245.60 2,290.51

TOTAL TAXES DUE

Bill No.

044200

Bank Code

\$2,245.60

001261

14.003-1-35

Whitacre Daren James Kosmerl Patricia 10765 Maple Grove Rd Freedom, NY 14065

School:

Property Address:



* For Fiscal Year 01/01/2014 to 12/31/2014

* Warrant Date 12/11/2013

Bill No. Sequence No.

001262

Page No.

1114 1 of 1

MAKE CHECKS PAYABLE TO:

Freedom Tax Collector 1188 Eagle Street POB 89 Sandusky, NY 14133

716-492-0961 ext 1

TO PAY IN PERSON

1188 Eagle St Mon 9:00AM-1PM

Wed 1-4PM (Jan only)

Thurs 1-4PM (Jan only) & 6-9PM

Fri 9:00AM-1PM Sat 9:00AM - Noon

Whitaker Jeffrey 113 Bray Rd Arcade, NY 14009

SWIS S/B/L ADDRESS & LEGAL DESCRIPTION & CK DIGIT

6.004-1-10.4 044200 Address: 113 Bray Rd Town of: Freedom

School: Yorkshire/pioneer

NYS Tax & Finance School District Code:

210 - 1 Family Res Roll Sect. 1 Parcel Acreage: 1.30

106,100

100.00

106,100

Account No.

Estimated State Aid:

Bank Code

CNTY 19,991,024

TOWN 101,000

PROPERTY TAXPAYER'S BILL OF RIGHTS

The Total Assessed Value of this property is:

The Uniform Percentage of Value used to establish assessments in your municipality was:

The assessor estimates the Full Market Value of this property as of July 1, 2012 was:

If you feel your assessment is too high, you have the right to seek a reduction in the future. For further information, please talk to your assessor or go to www.cattco.org/real_property. Please note that the period for filing complaints

on the above assessment has passed.

For more information, call your assessor at 716/492-0961

Value Tax Purpose Full Value Estimate Value Exemption Exemption Tax Purpose Full Value Estimate

PROPERTY TAX Taxing Purpose	<u>ŒS</u>	Total Tax Levy	% Change From <u>Prior Year</u>	Taxable Assessed Value or Units	Rates per \$1000 or per Unit	Tax Amount
County Tax - 2014		974,852	6.0	106,100.00	8.311893	881.89
Medicaid		572,071	-1.1	106,100.00	4.877657	517.52
Town Tax - 2014		470,669	0.5	106,100.00	4.008312	425.28
Arcade Fire	TOTAL	51,819	8.6	106,100.00	.610259	64.75
If 65 or over, and t	his is your prima	ry residence, you may be				
eligible for a Sr. Ci	itizen exemption.	You must apply by 3/1.				

Property description(s): 08 06 03

Penalty/Interest	<u>Amount</u>	Total Due
0.00	1,889.44	1,889.44
18.89	1,889.44	1,908.33
37.79	1,889.44	1,927.23
	0.00 18.89	0.00 1,889.44 18.89 1,889.44

TOTAL TAXES DUE

\$1,889.44

Apply For Third Party Notification By: 12/15/2014

CHECK BOX [] AND RETURN ENTIRE BILL FOR RECEIPT

Bill No. 001262 2014 TOWN & COUNTY TAXES 044200 6.004-1-10.4 RECEIVER'S STUB Freedom Town of: Pay By: 01/31/2014 **Bank Code** 0.00 1.889.44 1.889.44 School: Yorkshire/pioneer 02/28/2014 18.89 1,889.44 1,908.33 Property Address: 113 Bray Rd TOTAL TAXES DUE 1,889.44 1,927.23 03/31/2014 37.79 \$1,889.44

Whitaker Jeffrey 113 Bray Rd Arcade, NY 14009



* For Fiscal Year 01/01/2014 to 12/31/2014

* Warrant Date 12/11/2013

Bill No. Sequence No.

001263

Page No.

1115 1 of 1

MAKE CHECKS PAYABLE TO:

Freedom Tax Collector 1188 Eagle Street POB 89 Sandusky, NY 14133

716-492-0961 ext 1

TO PAY IN PERSON

1188 Eagle St Mon 9:00AM-1PM

Wed 1-4PM (Jan only)

Thurs 1-4PM (Jan only) & 6-9PM

Fri 9:00AM-1PM Sat 9:00AM - Noon

White Laverne M 29 East St.

Gainsville, NY 14066

SWIS S/B/L ADDRESS & LEGAL DESCRIPTION & CK DIGIT

14.002-2-13.1 044200

Address: 209 Freedom Rd

Town of: Freedom

Yorkshire/pioneer School:

NYS Tax & Finance School District Code:

72,000

100.00

72,000

210 - 1 Family Res Roll Sect. 1

Parcel Dimensions: 240.00 X 300.00

Account No.

Bank Code

Estimated State Aid:

CNTY 19,991,024

TOWN 101,000

PROPERTY TAXPAYER'S BILL OF RIGHTS

The Total Assessed Value of this property is:

The Uniform Percentage of Value used to establish assessments in your municipality was: The assessor estimates the Full Market Value of this property as of July 1, 2012 was:

If you feel your assessment is too high, you have the right to seek a reduction in the future. For further information,

please talk to your assessor or go to www.cattco.org/real_property. Please note that the period for filing complaints on the above assessment has passed.

For more information, call your assessor at 716/492-0961

Value Tax Purpose Full Value Estimate Value Exemption Exemption Tax Purpose Full Value Estimate

PROPERTY TAX Taxing Purpose	<u>ES</u>	Total Tax Levy	% Change From <u>Prior Year</u>	Taxable Assessed Value or Units	Rates per \$1000 or per Unit	Tax Amount
County Tax - 2014		974,852	6.0	72,000.00	8.311893	598.46
Medicaid		572,071	-1.1	72,000.00	4.877657	351.19
Town Tax - 2014		470,669	0.5	72,000.00	4.008312	288.60
Arcade Fire	TOTAL	51,819	8.6	72,000.00	.610259	43.94
If 65 or over, and th	nis is your prima	ry residence, you may be				
eligible for a Sr. Ci	tizen exemption.	You must apply by 3/1.				

Property description(s): 05 06 03

PENALTY SCHEDULE	renaity/interest	Amount	Total Due
Due By: 01/31/2014	0.00	1,282.19	1,282.19
02/28/2014	12.82	1,282.19	1,295.01
03/31/2014	25.64	1,282.19	1,307.83

TOTAL TAXES DUE

\$1,282.19

Apply For Third Party Notification By: 12/15/2014

CHECK BOX [] AND RETURN ENTIRE BILL FOR RECEIPT

Bill No. 2014 TOWN & COUNTY TAXES 001263 044200 14.002-2-13.1 RECEIVER'S STUB Town of: Freedom Pay By: 01/31/2014 **Bank Code** 0.00 1,282,19 1,282,19 School: Yorkshire/pioneer 02/28/2014 12.82 1,282.19 1,295.01 Property Address: 209 Freedom Rd TOTAL TAXES DUE 03/31/2014 25.64 1,282.19 1,307.83 \$1,282.19

White Laverne M 29 East St. Gainsville, NY 14066



* For Fiscal Year 01/01/2014 to 12/31/2014

* Warrant Date 12/11/2013

Bill No. Sequence No.

001264 1116

Page No.

1 of 1

MAKE CHECKS PAYABLE TO:

Freedom Tax Collector 1188 Eagle Street POB 89 Sandusky, NY 14133

716-492-0961 ext 1

TO PAY IN PERSON

1188 Eagle St Mon 9:00AM-1PM Wed 1-4PM (Jan only)

Thurs 1-4PM (Jan only) & 6-9PM

Fri 9:00AM-1PM Sat 9:00AM - Noon

White Patrick J White Terrie P 675 70th St

Niagara Falls, NY 14304

SWIS S/B/L ADDRESS & LEGAL DESCRIPTION & CK DIGIT

6.003-4-15 044200 Address: 1024 Beaver Ln Town of: Freedom

Yorkshire/pioneer School:

NYS Tax & Finance School District Code:

31,200

100.00

31.200

270 - Mfg housing Roll Sect. 1

2.03

Parcel Acreage: Account No.

Estimated State Aid:

Bank Code

CNTY 19,991,024

TOWN 101,000

PROPERTY TAXPAYER'S BILL OF RIGHTS

The Total Assessed Value of this property is:

The Uniform Percentage of Value used to establish assessments in your municipality was: The assessor estimates the Full Market Value of this property as of July 1, 2012 was:

If you feel your assessment is too high, you have the right to seek a reduction in the future. For further information, please talk to your assessor or go to www.cattco.org/real_property. Please note that the period for filing complaints on the above assessment has passed.

Value Tax Purpose Full Value Estimate Value Exemption Exemption Tax Purpose Full Value Estimate

PROPERTY TAX Taxing Purpose	<u>ES</u>	Total Tax Levy	% Change From <u>Prior Year</u>	Taxable Assessed Value or Units	Rates per \$1000 or per Unit	Tax Amount	
County Tax - 2014		974,852	6.0	31,200.00	8.311893	259.33	
Medicaid		572,071	-1.1	31,200.00	4.877657	152.18	
Town Tax - 2014		470,669	0.5	31,200.00	4.008312	125.06	
Arcade Fire	TOTAL	51,819	8.6	31,200.00	.610259	19.04	
If 65 or over, and this is your primary residence, you may be							
eligible for a Sr. Citizen exemption. You must apply by 3/1.							
For more informati	For more information, call your assessor at 716/492-0961						

Property description(s): 32 06 03 Roger Abell Sd Lot 10

555.61
561.17
566.72

TOTAL TAXES DUE

\$555.61

Apply For Third Party Notification By: 12/15/2014

CHECK BOX [] AND RETURN ENTIRE BILL FOR RECEIPT

Bill No. 001264 2014 TOWN & COUNTY TAXES 044200 RECEIVER'S STUB 6.003-4-15 Town of: Freedom Pay By: 01/31/2014 **Bank Code** 0.00 555.61 555.61 School: Yorkshire/pioneer 02/28/2014 5.56 555.61 561.17 Property Address: 1024 Beaver Ln TOTAL TAXES DUE 03/31/2014 555.61 11.11 566.72 \$555.61

White Patrick J White Terrie P 675 70th St Niagara Falls, NY 14304



* For Fiscal Year 01/01/2014 to 12/31/2014

* Warrant Date 12/11/2013

Bill No. Sequence No.

001265

Page No.

1117 1 of 1

MAKE CHECKS PAYABLE TO:

Freedom Tax Collector 1188 Eagle Street POB 89 Sandusky, NY 14133

716-492-0961 ext 1

TO PAY IN PERSON

1188 Eagle St Mon 9:00AM-1PM

Wed 1-4PM (Jan only)

Thurs 1-4PM (Jan only) & 6-9PM

Fri 9:00AM-1PM Sat 9:00AM - Noon

Whitehead Nathan 10220 Sandbank Rd Freedom, NY 14065

SWIS S/B/L ADDRESS & LEGAL DESCRIPTION & CK DIGIT

23.001-1-18 044200

Address: 10220 Sandbank Rd

Town of: Freedom

School: Yorkshire/pioneer

NYS Tax & Finance School District Code:

357,900

100.00

112 - Dairy farm Roll Sect. 1

Parcel Acreage: Account No. 0341

211.72

Bank Code

Estimated State Aid:

CNTY 19,991,024

TOWN 101,000

PROPERTY TAXPAYER'S BILL OF RIGHTS

The Total Assessed Value of this property is:

The Uniform Percentage of Value used to establish assessments in your municipality was:

The assessor estimates the Full Market Value of this property as of July 1, 2012 was:

357,900 If you feel your assessment is too high, you have the right to seek a reduction in the future. For further information, please talk to your assessor or go to www.cattco.org/real_property. Please note that the period for filing complaints

on the above assessment has passed.

Exemption	<u>Value</u> <u>Tax Purpose</u>	Full Value Estimate	<u>Exemption</u>	Value	Tax Purpose	Full Value Estimate
Ag Bldg	60,500 CO/TOWN/SCH	60,500	Ag Distout	123,731	CO/TOWN/SCH	123,731

PROPERTY TAXE Taxing Purpose	<u>S</u>	Total Tax Levy	% Change From <u>Prior Year</u>	Taxable Assessed Value or Units	Rates per \$1000 or per Unit	Tax Amount
County Tax - 2014		974,852	6.0	173,669.00	8.311893	1,443.52
Medicaid		572,071	-1.1	173,669.00	4.877657	847.10
Town Tax - 2014		470,669	0.5	173,669.00	4.008312	696.12
School Relevy						2,186.19
Famersville Fire	TOTAL	20,463	15.3	357,900.00	1.016363	363.76
		ry residence, you may be You must apply by 3/1.				

MAY BE SUBJECT TO PAYMENT UNDER RPTL 483 UNTIL 2022

Property description(s): 33 06 03

Freedom

Yorkshire/pioneer

10220 Sandbank Rd

For more information, call your assessor at 716/492-0961

PENALTY SCHEDULE	Penalty/Interest	Amount	Total Due
Due By: 01/31/2014	0.00	5,536.69	5,536.69
02/28/2014	55.37	5,536.69	5,592.06
03/31/2014	110.73	5,536.69	5,647.42

TOTAL TAXES DUE

\$5,536.69

Apply For Third Party Notification By: 12/15/2014

CHECK BOX [] AND RETURN ENTIRE BILL FOR RECEIPT

2014 TOWN & COUNTY TAXES RECEIVER'S STUB

02/28/2014

03/31/2014

Pay By: 01/31/2014 0.00

5.536.69 55.37 5,536.69 110.73 5.536.69

5,536.69 5,592.06 5,647.42

Bill No. 001265 044200 23.001-1-18

Bank Code

TOTAL TAXES DUE

\$5,536.69

Whitehead Nathan 10220 Sandbank Rd Freedom, NY 14065

Town of:

School:



* For Fiscal Year 01/01/2014 to 12/31/2014

* Warrant Date 12/11/2013

Bill No. Sequence No.

001267 1118

Page No. 1 of 1

MAKE CHECKS PAYABLE TO:

Freedom Tax Collector 1188 Eagle Street POB 89 Sandusky, NY 14133

716-492-0961 ext 1

TO PAY IN PERSON

1188 Eagle St Mon 9:00AM-1PM

Wed 1-4PM (Jan only)

Thurs 1-4PM (Jan only) & 6-9PM

Fri 9:00AM-1PM Sat 9:00AM - Noon

Wicks Douglas 405 Story Rd Lancaster, NY 14086 SWIS S/B/L ADDRESS & LEGAL DESCRIPTION & CK DIGIT

14.004-1-11 044200

Address: 11001 Mcmurry Rd

Town of: Freedom

School: Yorkshire/pioneer

NYS Tax & Finance School District Code:

73,700

100.00

73,700

260 - Seasonal res Roll Sect. 1

Parcel Acreage: Account No.

98.23

Bank Code

Estimated State Aid:

CNTY 19,991,024

TOWN 101,000

PROPERTY TAXPAYER'S BILL OF RIGHTS

The Total Assessed Value of this property is:

The Uniform Percentage of Value used to establish assessments in your municipality was: The assessor estimates the Full Market Value of this property as of July 1, 2012 was:

If you feel your assessment is too high, you have the right to seek a reduction in the future. For further information, please talk to your assessor or go to www.cattco.org/real_property. Please note that the period for filing complaints on the above assessment has passed.

For more information, call your assessor at 716/492-0961

Value Tax Purpose Full Value Estimate Value Exemption Exemption Tax Purpose Full Value Estimate

PROPERTY TAX Taxing Purpose	ŒS.	Total Tax Levy	% Change From <u>Prior Year</u>	Taxable Assessed Value or Units	Rates per \$1000 or per Unit	Tax Amount
County Tax - 2014		974,852	6.0	73,700.00	8.311893	612.59
Medicaid		572,071	-1.1	73,700.00	4.877657	359.48
Town Tax - 2014		470,669	0.5	73,700.00	4.008312	295.41
Arcade Fire	TOTAL	51,819	8.6	73,700.00	.610259	44.98
If 65 or over, and the	his is your prima	ry residence, you may be				
eligible for a Sr. Ci	tizen exemption.	You must apply by 3/1.				

Property description(s): 04 06 03

renaity/interest	Amount	1 otal Due
0.00	1,312.46	1,312.46
13.12	1,312.46	1,325.58
26.25	1,312.46	1,338.71
	0.00 13.12	13.12 1,312.46

TOTAL TAXES DUE

\$1,312.46

Apply For Third Party Notification By: 12/15/2014

CHECK BOX [] AND RETURN ENTIRE BILL FOR RECEIPT

Bill No. 001267 2014 TOWN & COUNTY TAXES 044200 RECEIVER'S STUB 14.004-1-11 Freedom Town of: Pay By: 01/31/2014 **Bank Code** 0.00 1.312.46 1.312.46 School: Yorkshire/pioneer 02/28/2014 13.12 1,312.46 1,325.58 Property Address: 11001 Mcmurry Rd TOTAL TAXES DUE 03/31/2014 26.25 1,312.46 1,338.71 \$1,312.46

Wicks Douglas 405 Story Rd Lancaster, NY 14086

* For Fiscal Year 01/01/2014 to 12/31/2014

* Warrant Date 12/11/2013

Bill No. Sequence No.

001268

Page No.

1119 1 of 1

MAKE CHECKS PAYABLE TO:

Freedom Tax Collector

Sandusky, NY 14133

716-492-0961 ext 1

1188 Eagle Street POB 89

TO PAY IN PERSON 1188 Eagle St Mon 9:00AM-1PM

Wed 1-4PM (Jan only) Thurs 1-4PM (Jan only) & 6-9PM

Fri 9:00AM-1PM

Sat 9:00AM - Noon

Widrig Betty Jo Widrig James L 1014 Hughes Rd PO Box 186 Sandusky, NY 14133 SWIS S/B/L ADDRESS & LEGAL DESCRIPTION & CK DIGIT

6.003-5-13.4 044200

Address: 1014 Hughes Rd

Town of: Freedom School:

Yorkshire/pioneer **NYS Tax & Finance School District Code:**

> 270 - Mfg housing Roll Sect. 1

Parcel Acreage: 2.25

Account No.

Bank Code

Estimated State Aid:

46,200

100.00

CNTY 19,991,024

TOWN 101,000

PROPERTY TAXPAYER'S BILL OF RIGHTS

The Total Assessed Value of this property is:

The Uniform Percentage of Value used to establish assessments in your municipality was: The assessor estimates the Full Market Value of this property as of July 1, 2012 was:

46,200 If you feel your assessment is too high, you have the right to seek a reduction in the future. For further information, please talk to your assessor or go to www.cattco.org/real_property. Please note that the period for filing complaints

on the above assessment has passed.

Exemption	Value Tax Purpose Full Value Estimate	Exemption Value	<u>Tax Purpose</u> <u>Full Value Estimate</u>
Cvet C/t	11,550 COUNTY/TOWN 11,550	Dvet C/t 23,10	00 COUNTY/TOWN 23,100

PROPERTY TAXI Taxing Purpose	ES	Total Tax Levy	% Change From <u>Prior Year</u>	Taxable Assessed Value or Units	Rates per \$1000 or per Unit	Tax Amount	
County Tax - 2014		974,852	6.0	11,550.00	8.311893	96.00	
Medicaid		572,071	-1.1	11,550.00	4.877657	56.34	
Town Tax - 2014		470,669	0.5	11,550.00	4.008312	46.30	
Arcade Fire	TOTAL	51,819	8.6	46,200.00	.610259	28.19	
If 65 or over, and this is your primary residence, you may be							
eligible for a Sr. Citizen exemption. You must apply by 3/1.							
For more information, call your assessor at 716/492-0961							

Property description(s): 31 06 03

Penaity/Interest	Amount	<u> 1 otai Due</u>
0.00	226.83	226.83
2.27	226.83	229.10
4.54	226.83	231.37
	0.00 2.27	0.00 226.83 2.27 226.83

TOTAL TAXES DUE

\$226.83

Apply For Third Party Notification By: 12/15/2014

CHECK BOX [] AND RETURN ENTIRE BILL FOR RECEIPT

Bill No. 001268 2014 TOWN & COUNTY TAXES 044200 6.003-5-13.4 RECEIVER'S STUB Town of: Freedom 226.83 Bank Code Pay By: 01/31/2014 0.00 226.83 School: Yorkshire/pioneer 02/28/2014 2.27 226.83 229.10 Property Address: 1014 Hughes Rd TOTAL TAXES DUE 03/31/2014 4.54 226.83 231.37 \$226.83

Widrig Betty Jo Widrig James L 1014 Hughes Rd PO Box 186 Sandusky, NY 14133



* For Fiscal Year 01/01/2014 to 12/31/2014

* Warrant Date 12/11/2013

Bill No. Sequence No.

001269

Page No.

1120 1 of 1

MAKE CHECKS PAYABLE TO:

Freedom Tax Collector 1188 Eagle Street POB 89 Sandusky, NY 14133

716-492-0961 ext 1

TO PAY IN PERSON

1188 Eagle St Mon 9:00AM-1PM Wed 1-4PM (Jan only)

Thurs 1-4PM (Jan only) & 6-9PM

Fri 9:00AM-1PM Sat 9:00AM - Noon

Wiedemann Wayne Wiedemann Colleen R 899 Eagle St Arcade, NY 14009

SWIS S/B/L ADDRESS & LEGAL DESCRIPTION & CK DIGIT

044200 6.004-1-49.1 Address: 899 Eagle St **Town of:** Freedom

School: Yorkshire/pioneer

NYS Tax & Finance School District Code:

87,300

100.00

87,300

210 - 1 Family Res Roll Sect. 1
Parcel Acreage: 1.85

Parcel Acreage: Account No. 0285

Estimated State Aid:

Bank Code

CNTY 19,991,024

TOWN 101,000

PROPERTY TAXPAYER'S BILL OF RIGHTS

The Total Assessed Value of this property is:

The Uniform Percentage of Value used to establish assessments in your municipality was:

The assessor estimates the Full Market Value of this property as of July 1, 2012 was:

If you feel your assessment is too high, you have the right to seek a reduction in the future. For further information, please talk to your assessor or go to www.cattco.org/real_property. Please note that the period for filing complaints

on the above assessment has passed.

For more information, call your assessor at 716/492-0961

 Exemption
 Value
 Tax Purpose
 Full Value Estimate
 Exemption
 Value
 Tax Purpose
 Full Value Estimate

 Wvet C/t
 12,000 COUNTY/TOWN
 12,000

PROPERTY TAX	ES		% Change From	Taxable Assessed Value or Units	Rates per \$1000		
Taxing Purpose		Total Tax Levy	Prior Year		or per Unit	Tax Amount	
County Tax - 2014		974,852	6.0	75,300.00	8.311893	625.89	
Medicaid		572,071	-1.1	75,300.00	4.877657	367.29	
Town Tax - 2014		470,669	0.5	75,300.00	4.008312	301.83	
Arcade Fire	TOTAL	51,819	8.6	87,300.00	.610259	53.28	
If 65 or over, and this is your primary residence, you may be							
eligible for a Sr. Citizen exemption. You must apply by 3/1.							

Property description(s): 23 06 03

PENALTY SCHEDULE	Penalty/Interest	<u>Amount</u>	Total Due	TOTAL T
Due By: 01/31/2014	0.00	1,348.29	1,348.29	TOTAL T
02/28/2014	13.48	1,348.29	1,361.77	
03/31/2014	26.97	1,348.29	1,375.26	

TOTAL TAXES DUE

\$1,348.29

Apply For Third Party Notification By: 12/15/2014

Taxes paid by _____CA CH

CHECK BOX [] AND RETURN ENTIRE BILL FOR RECEIPT

Bill No. 001269 2014 TOWN & COUNTY TAXES 044200 6.004-1-49.1 RECEIVER'S STUB Freedom Town of: Pay By: 01/31/2014 **Bank Code** 0.00 1.348.29 1,348.29 School: Yorkshire/pioneer 02/28/2014 13.48 1,348.29 1,361.77 Property Address: 899 Eagle St TOTAL TAXES DUE 03/31/2014 26.97 1,348.29 1,375.26 \$1,348.29

Wiedemann Wayne Wiedemann Colleen R 899 Eagle St Arcade, NY 14009



* For Fiscal Year 01/01/2014 to 12/31/2014

* Warrant Date 12/11/2013

Bill No. Sequence No.

001270

1121

Page No.

1 of 1

MAKE CHECKS PAYABLE TO:

Freedom Tax Collector 1188 Eagle Street POB 89 Sandusky, NY 14133

716-492-0961 ext 1

TO PAY IN PERSON

1188 Eagle St Mon 9:00AM-1PM Wed 1-4PM (Jan only)

Thurs 1-4PM (Jan only) & 6-9PM

Fri 9:00AM-1PM Sat 9:00AM - Noon

Wigdorski Bruce Wigdorski Julie 391 Villa Ave Buffalo, NY 14216

SWIS S/B/L ADDRESS & LEGAL DESCRIPTION & CK DIGIT

6.004-1-27 044200 Address: Scotch Rd Town of: Freedom

Yorkshire/pioneer School:

NYS Tax & Finance School District Code:

35,000

100.00

35,000

270 - Mfg housing Roll Sect. 1 **Parcel Dimensions:** 175.00 X 285.30

Account No.

Bank Code

Estimated State Aid:

CNTY 19,991,024

TOWN 101,000

PROPERTY TAXPAYER'S BILL OF RIGHTS

The Total Assessed Value of this property is:

The Uniform Percentage of Value used to establish assessments in your municipality was: The assessor estimates the Full Market Value of this property as of July 1, 2012 was:

If you feel your assessment is too high, you have the right to seek a reduction in the future. For further information, please talk to your assessor or go to www.cattco.org/real_property. Please note that the period for filing complaints on the above assessment has passed.

Value Tax Purpose Full Value Estimate Value Exemption Exemption Tax Purpose Full Value Estimate

PROPERTY TAX	<u>ES</u>		% Change From	Taxable Assessed Value or Units	Rates per_\$1000		
Taxing Purpose		Total Tax Levy	<u>Prior Year</u>		<u>or per Unit</u>	Tax Amount	
County Tax - 2014		974,852	6.0	35,000.00	8.311893	290.92	
Medicaid		572,071	-1.1	35,000.00	4.877657	170.72	
Town Tax - 2014		470,669	0.5	35,000.00	4.008312	140.29	
Arcade Fire	TOTAL	51,819	8.6	35,000.00	.610259	21.36	
If 65 or over, and this is your primary residence, you may be							
eligible for a Sr. Citizen exemption. You must apply by 3/1.							
For more information, call your assessor at 716/492-0961							

Property description(s): 07 06 03 Blooming Hill Sd Lot 45

Penaity/Interest	Amount	<u> 1 otai Due</u>
0.00	623.29	623.29
6.23	623.29	629.52
12.47	623.29	635.76
	0.00 6.23	0.00 623.29 6.23 623.29

TOTAL TAXES DUE

\$623.29

Apply For Third Party Notification By: 12/15/2014

CHECK BOX [] AND RETURN ENTIRE BILL FOR RECEIPT

Bill No. 2014 TOWN & COUNTY TAXES 001270 044200 RECEIVER'S STUB 6.004-1-27 Town of: Freedom Pay By: 01/31/2014 **Bank Code** 0.00 623.29 623.29 School: Yorkshire/pioneer 02/28/2014 6.23 623.29 629.52 Property Address: TOTAL TAXES DUE Scotch Rd 03/31/2014 623.29 635.76 12.47 \$623.29

Wigdorski Bruce Wigdorski Julie 391 Villa Ave Buffalo, NY 14216



* For Fiscal Year 01/01/2014 to 12/31/2014

* Warrant Date 12/11/2013

Bill No. Sequence No.

001271

Page No.

1122 1 of 1

MAKE CHECKS PAYABLE TO:

Freedom Tax Collector 1188 Eagle Street POB 89 Sandusky, NY 14133

716-492-0961 ext 1

TO PAY IN PERSON

1188 Eagle St Mon 9:00AM-1PM

Wed 1-4PM (Jan only)

Thurs 1-4PM (Jan only) & 6-9PM

Fri 9:00AM-1PM Sat 9:00AM - Noon

Wiktorowski Brenda J 1656 Cheney Rd Freedom, NY 14065

SWIS S/B/L ADDRESS & LEGAL DESCRIPTION & CK DIGIT

044200 14.001-1-3.2

Address: 1656 Cheney Rd

Town of: Freedom

School: Yorkshire/pioneer

NYS Tax & Finance School District Code:

240 - Rural res Roll Sect. 1

50.80

Parcel Acreage: 1067

Account No.

Bank Code

CNTY 19,991,024 **Estimated State Aid:**

160,700

100.00

160,700

TOWN 101,000

PROPERTY TAXPAYER'S BILL OF RIGHTS

The Total Assessed Value of this property is:

The Uniform Percentage of Value used to establish assessments in your municipality was: The assessor estimates the Full Market Value of this property as of July 1, 2012 was:

If you feel your assessment is too high, you have the right to seek a reduction in the future. For further information, please talk to your assessor or go to www.cattco.org/real_property. Please note that the period for filing complaints on the above assessment has passed.

For more information, call your assessor at 716/492-0961

Value Tax Purpose Full Value Estimate Value Exemption Exemption Tax Purpose Full Value Estimate 20,000 COUNTY/TOWN Cvet C/t 20,000

PROPERTY TAXI Taxing Purpose	<u>ES</u>	Total Tax Levy	% Change From <u>Prior Year</u>	Taxable Assessed Value or Units	Rates per \$1000 or per Unit	Tax Amount	
County Tax - 2014		974,852	6.0	140,700.00	8.311893	1,169.48	
Medicaid		572,071	-1.1	140,700.00	4.877657	686.29	
Town Tax - 2014		470,669	0.5	140,700.00	4.008312	563.97	
Arcade Fire	TOTAL	51,819	8.6	160,700.00	.610259	98.07	
If 65 or over, and this is your primary residence, you may be							
eligible for a Sr. Citizen exemption. You must apply by 3/1.							

Property description(s): 06 06 04

PENALTY SCHEDULE	Penalty/Interest	Amount	Total Due	
Due By: 01/31/2014	0.00	2,517.81	2,517.81	
02/28/2014	25.18	2,517.81	2,542.99	
03/31/2014	50.36	2,517.81	2,568.17	

TOTAL TAXES DUE

\$2,517.81

Apply For Third Party Notification By: 12/15/2014

CHECK BOX [] AND RETURN ENTIRE BILL FOR RECEIPT

Bill No. 2014 TOWN & COUNTY TAXES 001271 044200 14.001-1-3.2 RECEIVER'S STUB Freedom Town of: Pay By: 01/31/2014 **Bank Code** 0.00 2.517.81 2,517.81 School: Yorkshire/pioneer 02/28/2014 25.18 2,517.81 2,542.99 Property Address: TOTAL TAXES DUE 1656 Cheney Rd 03/31/2014 50.36 2,568.17 2,517.81 \$2,517.81

Wiktorowski Brenda J 1656 Cheney Rd Freedom, NY 14065



* For Fiscal Year 01/01/2014 to 12/31/2014

* Warrant Date 12/11/2013

Bill No. Sequence No.

2.40

001272

Page No.

1123 1 of 1

MAKE CHECKS PAYABLE TO:

Freedom Tax Collector 1188 Eagle Street POB 89 Sandusky, NY 14133

716-492-0961 ext 1

TO PAY IN PERSON

1188 Eagle St Mon 9:00AM-1PM

Wed 1-4PM (Jan only)

Thurs 1-4PM (Jan only) & 6-9PM

Fri 9:00AM-1PM Sat 9:00AM - Noon

Wilber Tony J Wilber Susan

6121 Nys Rt 16 Franklinville, NY 14737

SWIS S/B/L ADDRESS & LEGAL DESCRIPTION & CK DIGIT

14.002-2-12.4 044200

Address: 11043 McMurry Rd

Town of: Freedom

School: Yorkshire/pioneer

NYS Tax & Finance School District Code:

210 - 1 Family Res Roll Sect. 1

Parcel Acreage: Account No.

Bank Code

CNTY 19,991,024 **Estimated State Aid:** 69,100

100.00

69,100

TOWN 101,000

PROPERTY TAXPAYER'S BILL OF RIGHTS

The Total Assessed Value of this property is:

The Uniform Percentage of Value used to establish assessments in your municipality was:

The assessor estimates the Full Market Value of this property as of July 1, 2012 was:

If you feel your assessment is too high, you have the right to seek a reduction in the future. For further information, please talk to your assessor or go to www.cattco.org/real_property. Please note that the period for filing complaints on the above assessment has passed.

For more information, call your assessor at 716/492-0961

Value Tax Purpose Full Value Estimate Value Exemption Exemption Tax Purpose Full Value Estimate

PROPERTY TAX	ES		% Change From	Taxable Assessed Value or Units	Rates per \$1000		
Taxing Purpose		Total Tax Levy	Prior Year		or per Unit	Tax Amount	
County Tax - 2014		974,852	6.0	69,100.00	8.311893	574.35	
Medicaid		572,071	-1.1	69,100.00	4.877657	337.05	
Town Tax - 2014		470,669	0.5	69,100.00	4.008312	276.97	
Arcade Fire	TOTAL	51,819	8.6	69,100.00	.610259	42.17	
If 65 or over, and this is your primary residence, you may be							
eligible for a Sr. Citizen exemption. You must apply by 3/1.							

Property description(s): 05 06 03

Penalty/Interest	<u>Amount</u>	Total Due
0.00	1,230.54	1,230.54
12.31	1,230.54	1,242.85
24.61	1,230.54	1,255.15
	0.00 12.31	0.00 1,230.54 12.31 1,230.54

TOTAL TAXES DUE

\$1,230.54

001272

Apply For Third Party Notification By: 12/15/2014

Yorkshire/pioneer

11043 McMurry Rd

CHECK BOX [] AND RETURN ENTIRE BILL FOR RECEIPT

2014 TOWN & COUNTY TAXES RECEIVER'S STUB Freedom Town of:

Pay By: 01/31/2014 0.00 1.230.54 1,230.54 02/28/2014 12.31 1,230.54 1,242.85 1,230.54 03/31/2014 24.61 1,255.15

TOTAL TAXES DUE \$1,230.54

044200 14.002-2-12.4

Bill No.

Bank Code

Wilber Tony J Wilber Susan 6121 Nvs Rt 16 Franklinville, NY 14737

School:



* For Fiscal Year 01/01/2014 to 12/31/2014

* Warrant Date 12/11/2013

Bill No. Sequence No.

001273 1124

Page No.

1124 1 of 1

MAKE CHECKS PAYABLE TO:

Freedom Tax Collector

Sandusky, NY 14133

716-492-0961 ext 1

1188 Eagle Street POB 89

TO PAY IN PERSON

1188 Eagle St Mon 9:00AM-1PM

Wed 1-4PM (Jan only)

Thurs 1-4PM (Jan only) & 6-9PM

Fri 9:00AM-1PM

Sat 9:00AM - Noon

Wilcox James M Wilcox Bonnie L

11439 Brown School House

Freedom, NY 14065

SWIS S/B/L ADDRESS & LEGAL DESCRIPTION & CK DIGIT

044200 13.002-1-8

Address: 11439 Brown School House Rd

Town of: Freedom

School: Yorkshire/pioneer

NYS Tax & Finance School District Code:

240 - Rural res Roll Sect. 1

24.69

Parcel Acreage:

Account No. 0621

Bank Code

Estimated State Aid: CNTY 19,991,024

147,300

TOWN 101,000

The Total Assessed Value of this property is:

PROPERTY TAXPAYER'S BILL OF RIGHTS

The **Uniform Percentage of Value** used to establish assessments in your municipality was: 100.00

The assessor estimates the **Full Market Value** of this property **as of July 1, 2012 was:** 147,300

If you feel your assessment is too high, you have the right to seek a reduction in the future. For further information, please talk to your assessor or go to www.cattco.org/real_property. Please note that the period for filing complaints

on the above assessment has passed.

Exemption Value Tax Purpose Full Value Estimate **Exemption** Value Tax Purpose Full Value Estimate

PROPERTY TAX Taxing Purpose	ES	Total Tax Levy	% Change From <u>Prior Year</u>	Taxable Assessed Value or Units	Rates per \$1000 or per Unit	<u>Tax Amount</u>
County Tax - 2014		974,852	6.0	147,300.00	8.311893	1,224.34
Medicaid		572,071	-1.1	147,300.00	4.877657	718.48
Town Tax - 2014		470,669	0.5	147,300.00	4.008312	590.42
Arcade Fire	TOTAL	51,819	8.6	147,300.00	.610259	89.89
If 65 or over, and this is your primary residence, you may be						

eligible for a Sr. Citizen exemption. You must apply by 3/1. For more information, call your assessor at 716/492-0961

Property description(s): 14 06 04

PENALTY SCHEDULE	Penalty/Interest	Amount	Total Due	ТОТ
Due By: 01/31/2014	0.00	2,623.13	2,623.13	TOT
02/28/2014	26.23	2,623.13	2,649.36	
03/31/2014	52.46	2.623.13	2.675.59	

TOTAL TAXES DUE

\$2,623.13

\$2,623.13

Apply For Third Party Notification By: 12/15/2014

Taxes paid by _____CA CI

CHECK BOX [] AND RETURN ENTIRE BILL FOR RECEIPT

Bill No. 001273 2014 TOWN & COUNTY TAXES 044200 RECEIVER'S STUB 13.002-1-8 Town of: Freedom Pay By: 01/31/2014 **Bank Code** 0.00 2,623,13 2,623.13 School: Yorkshire/pioneer 02/28/2014 26.23 2,623.13 2,649.36 Property Address: 11439 Brown School House Rd TOTAL TAXES DUE 03/31/2014 52.46 2,623.13 2,675.59

Wilcox James M Wilcox Bonnie L 11439 Brown School House Freedom, NY 14065



* For Fiscal Year 01/01/2014 to 12/31/2014

* Warrant Date 12/11/2013

Bill No. Sequence No.

001274 1125

Page No. 1 of 1

MAKE CHECKS PAYABLE TO:

Freedom Tax Collector 1188 Eagle Street POB 89 Sandusky, NY 14133

716-492-0961 ext 1

TO PAY IN PERSON

1188 Eagle St Mon 9:00AM-1PM Wed 1-4PM (Jan only)

Thurs 1-4PM (Jan only) & 6-9PM

Fri 9:00AM-1PM Sat 9:00AM - Noon

Willard Russell J Willard Mary 11248 Maple Grove Rd Freedom, NY 14065

SWIS S/B/L ADDRESS & LEGAL DESCRIPTION & CK DIGIT

14.001-3-31.1 044200

Address: 11248 Maple Grove Rd

Town of: Freedom

School: Yorkshire/pioneer

NYS Tax & Finance School District Code:

114,900

100.00

114,900

210 - 1 Family Res Roll Sect. 1

Parcel Acreage:

Account No.

Bank Code

CNTY 19,991,024 **Estimated State Aid:**

1.40

TOWN 101,000

PROPERTY TAXPAYER'S BILL OF RIGHTS

The Total Assessed Value of this property is:

The Uniform Percentage of Value used to establish assessments in your municipality was: The assessor estimates the Full Market Value of this property as of July 1, 2012 was:

If you feel your assessment is too high, you have the right to seek a reduction in the future. For further information, please talk to your assessor or go to www.cattco.org/real_property. Please note that the period for filing complaints

on the above assessment has passed.

For more information, call your assessor at 716/492-0961

Value Tax Purpose Full Value Estimate Value Exemption Exemption Tax Purpose Full Value Estimate

PROPERTY TAXES Taxing Purpose	<u> </u>	Total Tax Levy	% Change From Prior Year	Taxable Assessed Value or Units	Rates per \$1000 or per Unit	Tax Amount
County Tax - 2014		974.852	6.0	114.900.00	8.311893	955.04
•		,		y		
Medicaid		572,071	-1.1	114,900.00	4.877657	560.44
Town Tax - 2014		470,669	0.5	114,900.00	4.008312	460.56
Arcade Fire	TOTAL	51,819	8.6	114,900.00	.610259	70.12
If 65 or over, and this	is your prima	ry residence, you may be				
eligible for a Sr. Citize	en exemption.	You must apply by 3/1.				

Property description(s): 37 06 03

PENALT	Y SCHEDULE	Penaity/Interest	<u>Amount</u>	Total Due
Due By:	01/31/2014	0.00	2,046.16	2,046.16
	02/28/2014	20.46	2,046.16	2,066.62
	03/31/2014	40.92	2,046.16	2,087.08

TOTAL TAXES DUE

\$2,046.16

001274

Apply For Third Party Notification By: 12/15/2014

CHECK BOX [] AND RETURN ENTIRE BILL FOR RECEIPT

2014 TOWN & COUNTY TAXES RECEIVER'S STUB

Pay By: 01/31/2014 0.00 2.046.16 2,046.16 02/28/2014 20.46 2,046.16 2,066.62 03/31/2014 40.92 2,046.16 2,087.08

Bank Code

Bill No.

TOTAL TAXES DUE \$2,046.16

044200 14.001-3-31.1

Willard Russell J Willard Mary 11248 Maple Grove Rd Freedom, NY 14065

Freedom

Yorkshire/pioneer

11248 Maple Grove Rd

Town of:

School:



* For Fiscal Year 01/01/2014 to 12/31/2014

* Warrant Date 12/11/2013

Bill No. Sequence No.

001275 1126

Page No. 1 of 1

MAKE CHECKS PAYABLE TO:

Freedom Tax Collector 1188 Eagle Street POB 89 Sandusky, NY 14133

716-492-0961 ext 1

TO PAY IN PERSON

1188 Eagle St Mon 9:00AM-1PM

Wed 1-4PM (Jan only)

Thurs 1-4PM (Jan only) & 6-9PM

Fri 9:00AM-1PM Sat 9:00AM - Noon

Willard Wade A Willard Denise L 11250 Maple Grove Rd Freedom, NY 14065

SWIS S/B/L ADDRESS & LEGAL DESCRIPTION & CK DIGIT

14.001-3-31.4 044200

Address: 11250 Maple Grove Rd

Town of: Freedom

School: Yorkshire/pioneer

NYS Tax & Finance School District Code:

210 - 1 Family Res Roll Sect. 1

Parcel Acreage: 1.90

Account No.

Bank Code

CNTY 19,991,024 **Estimated State Aid:** 144,000

100.00

144,000

TOWN 101,000

PROPERTY TAXPAYER'S BILL OF RIGHTS

The Total Assessed Value of this property is:

The Uniform Percentage of Value used to establish assessments in your municipality was: The assessor estimates the Full Market Value of this property as of July 1, 2012 was:

If you feel your assessment is too high, you have the right to seek a reduction in the future. For further information, please talk to your assessor or go to www.cattco.org/real_property. Please note that the period for filing complaints

on the above assessment has passed.

For more information, call your assessor at 716/492-0961

Exemption	<u>Value</u>	Tax Purpose	Full Value Estimate	Exemption	Value	Tax Purpose	Full Value Estimate
------------------	--------------	-------------	---------------------	------------------	-------	-------------	---------------------

PROPERTY TAXI Taxing Purpose	<u>ES</u>	Total Tax Levy	% Change From <u>Prior Year</u>	Taxable Assessed Value or Units	Rates per \$1000 or per Unit	Tax Amount
County Tax - 2014		974,852	6.0	144,000.00	8.311893	1,196.91
Medicaid		572,071	-1.1	144,000.00	4.877657	702.38
Town Tax - 2014		470,669	0.5	144,000.00	4.008312	577.20
Arcade Fire	TOTAL	51,819	8.6	144,000.00	.610259	87.88
		ry residence, you may be You must apply by 3/1.				

Property description(s): 37 6 3

PENALTY SCHEDULE	renaity/interest	Amount	1 otai Due	r
Due By: 01/31/2014	0.00	2,564.37	2,564.37	-
02/28/2014	25.64	2,564.37	2,590.01	
03/31/2014	51.29	2,564.37	2,615.66	
03/31/2014	31.27	2,304.37	2,013.00	

TOTAL TAXES DUE

\$2,564.37

Apply For Third Party Notification By: 12/15/2014

CHECK BOX [] AND RETURN ENTIRE BILL FOR RECEIPT

Bill No. 2014 TOWN & COUNTY TAXES 001275 044200 14.001-3-31.4 RECEIVER'S STUB Town of: Freedom Pay By: 01/31/2014 **Bank Code** 0.00 2,564.37 2,564.37 School: Yorkshire/pioneer 02/28/2014 25.64 2,564.37 2,590.01 Property Address: 11250 Maple Grove Rd TOTAL TAXES DUE 03/31/2014 51.29 2,564.37 2,615.66 \$2,564.37

Willard Wade A Willard Denise L 11250 Maple Grove Rd Freedom, NY 14065



* For Fiscal Year 01/01/2014 to 12/31/2014

* Warrant Date 12/11/2013

Bill No. Sequence No.

001276 1127

Page No. 1 of 1

MAKE CHECKS PAYABLE TO:

Freedom Tax Collector 1188 Eagle Street POB 89 Sandusky, NY 14133

716-492-0961 ext 1

TO PAY IN PERSON

1188 Eagle St Mon 9:00AM-1PM Wed 1-4PM (Jan only)

Thurs 1-4PM (Jan only) & 6-9PM

Fri 9:00AM-1PM Sat 9:00AM - Noon

Willard Wade A Willard Denise L 11250 Maple Grove Rd Freedom, NY 14065

SWIS S/B/L ADDRESS & LEGAL DESCRIPTION & CK DIGIT

044200 14.001-3-31.5

Address: Maple Grove Rd

Town of: Freedom

School: Yorkshire/pioneer

NYS Tax & Finance School District Code:

1.300

1.300

100.00

314 - Rural vac<10 **Roll Sect.** 1 **Parcel Dimensions:** 79.30 X 428.00

Account No. 5047

Bank Code

Estimated State Aid:

CNTY 19,991,024

TOWN 101,000

PROPERTY TAXPAYER'S BILL OF RIGHTS

The Total Assessed Value of this property is:

The **Uniform Percentage of Value** used to establish assessments in your municipality was:

The assessor estimates the **Full Market Value** of this property **as of July 1, 2012 was:**

If you feel your assessment is too high, you have the right to seek a reduction in the future. For further information, please talk to your assessor or go to www.cattco.org/real_property. Please note that the period for filing complaints

on the above assessment has passed.

Exemption	Value	Tax Purpose	Full Value Estimate	Exemption	<u>Value</u>	Tax Purpose	Full Value Estimate

PROPERTY TAX Taxing Purpose	<u>ES</u>	Total Tax Levy	% Change From Prior Year	Taxable Assessed Value or Units	Rates per \$1000 or per Unit	Tax Amount
Taxing Turpose		Total Tax Devy	THOI TCUI		or per cine	1 ax milount
County Tax - 2014		974,852	6.0	1,300.00	8.311893	10.81
Medicaid		572,071	-1.1	1,300.00	4.877657	6.34
Town Tax - 2014		470,669	0.5	1,300.00	4.008312	5.21
Arcade Fire	TOTAL	51,819	8.6	1,300.00	.610259	0.79
If 65 or over, and th	nis is your prima	ry residence, you may be				
eligible for a Sr. Cit	tizen exemption.	You must apply by 3/1.				
For more information	on, call your ass	essor at 716/492-0961				

Property description(s): 37 06 03

PENALTY SCHEDULE	Penaity/Interest	<u>Amount</u>	<u> 1 otai Due</u>
Due By: 01/31/2014	0.00	23.15	23.15
02/28/2014	0.23	23.15	23.38
03/31/2014	0.46	23.15	23.61

TOTAL TAXES DUE

\$23.15

Apply For Third Party Notification By: 12/15/2014

Taxes paid by _____CA CH

CHECK BOX [] AND RETURN ENTIRE BILL FOR RECEIPT

Bill No. 2014 TOWN & COUNTY TAXES 001276 044200 14.001-3-31.5 RECEIVER'S STUB Town of: Freedom 23.15 Bank Code Pay By: 01/31/2014 0.00 23.15 School: Yorkshire/pioneer 02/28/2014 0.23 23.15 23.38 Property Address: Maple Grove Rd TOTAL TAXES DUE 03/31/2014 23.15 23.61 0.46 \$23.15

Willard Wade A Willard Denise L 11250 Maple Grove Rd Freedom, NY 14065



* For Fiscal Year 01/01/2014 to 12/31/2014

* Warrant Date 12/11/2013

Bill No. Sequence No.

2.30

001277

Page No.

1128 1 of 1

MAKE CHECKS PAYABLE TO:

Freedom Tax Collector 1188 Eagle Street POB 89 Sandusky, NY 14133

716-492-0961 ext 1

TO PAY IN PERSON

1188 Eagle St Mon 9:00AM-1PM Wed 1-4PM (Jan only)

Thurs 1-4PM (Jan only) & 6-9PM

Fri 9:00AM-1PM Sat 9:00AM - Noon

Williams Clair D Williams Frances M 11123 Scotch Rd Freedom, NY 14065

SWIS S/B/L ADDRESS & LEGAL DESCRIPTION & CK DIGIT

14.002-2-18.1 044200

Address: 11123 Scotch Rd

Town of: Freedom

Yorkshire/pioneer School:

NYS Tax & Finance School District Code:

94,600

100.00

94,600

210 - 1 Family Res Roll Sect. 1

Parcel Acreage: Account No.

Estimated State Aid:

Bank Code

CNTY 19,991,024

TOWN 101,000

PROPERTY TAXPAYER'S BILL OF RIGHTS

The Total Assessed Value of this property is:

The Uniform Percentage of Value used to establish assessments in your municipality was:

The assessor estimates the Full Market Value of this property as of July 1, 2012 was:

If you feel your assessment is too high, you have the right to seek a reduction in the future. For further information, please talk to your assessor or go to www.cattco.org/real_property. Please note that the period for filing complaints

on the above assessment has passed.

Exemption	Value	Tax Purpose	Full Value Estimate	Exemption	Value	Tax Purpose	Full Value Estimate
Exchiption	v aruc	Tux Turpose	I dii value Estillate	Excliption	v aruc	Tax Turpose	Tull value Estillate

PROPERTY TAXES Taxing Purpose	<u>s</u>	Total Tax Levy	% Change From Prior Year	Taxable Assessed Value or Units	Rates per \$1000 or per Unit	Tax Amount
County Tax - 2014		974.852	6.0	94.600.00	8.311893	786.31
•		,	0.0	,,,,,,,,,,,,,,,,,,,,,,,,,,,,,,,,,,,,,,,		
Medicaid		572,071	-1.1	94,600.00	4.877657	461.43
Town Tax - 2014		470,669	0.5	94,600.00	4.008312	379.19
Arcade Fire	TOTAL	51,819	8.6	94,600.00	.610259	57.73
If 65 or over, and this	s is your prima	ry residence, you may be				
eligible for a Sr. Citiz	en exemption.	You must apply by 3/1.				
For more information	, call your ass	essor at 716/492-0961				

Property description(s): 05 06 03

PENALTY SCHEDULE	Penaity/Interest	<u>Amount</u>	Total Due
Due By: 01/31/2014	0.00	1,684.66	1,684.66
02/28/2014	16.85	1,684.66	1,701.51
03/31/2014	33.69	1,684.66	1,718.35

TOTAL TAXES DUE

\$1,684.66

Apply For Third Party Notification By: 12/15/2014

Yorkshire/pioneer

11123 Scotch Rd

1,701.51

1,718.35

CHECK BOX [] AND RETURN ENTIRE BILL FOR RECEIPT

2014 TOWN & COUNTY TAXES RECEIVER'S STUB Town of: Freedom

Pay By: 01/31/2014 0.00 02/28/2014

03/31/2014

1.684.66 16.85 1,684.66 1,684.66 33.69

Bill No. 044200 14.002-2-18.1

001277

Bank Code 1.684.66

TOTAL TAXES DUE

\$1,684.66

Williams Clair D Williams Frances M 11123 Scotch Rd Freedom, NY 14065

School:



* For Fiscal Year 01/01/2014 to 12/31/2014

* Warrant Date 12/11/2013

Bill No. Sequence No.

001278 1129

Roll Sect. 1

Page No.

1129 1 of 1

MAKE CHECKS PAYABLE TO:

Freedom Tax Collector 1188 Eagle Street POB 89 Sandusky, NY 14133

716-492-0961 ext 1

TO PAY IN PERSON

1188 Eagle St Mon 9:00AM-1PM Wed 1-4PM (Jan only)

Thurs 1-4PM (Jan only) & 6-9PM

Fri 9:00AM-1PM Sat 9:00AM - Noon

Williams Donald D Gibson Judy L 526 Irving Dr Lewiston, NY 14092

SWIS S/B/L ADDRESS & LEGAL DESCRIPTION & CK DIGIT

044200 6.003-4-26.1 Address: Sunrise Ln **Trown of:** Freedom

School: Yorkshire/pioneer

NYS Tax & Finance School District Code:

34,000

100.00

34,000

260 - Seasonal res **Parcel Acreage:** 1.45

Account No. 0723

Bank Code

Estimated State Aid:

CNTY 19,991,024

TOWN 101,000

PROPERTY TAXPAYER'S BILL OF RIGHTS

The Total Assessed Value of this property is:

The **Uniform Percentage of Value** used to establish assessments in your municipality was:

The assessor estimates the **Full Market Value** of this property **as of July 1, 2012 was:**

If you feel your assessment is too high, you have the right to seek a reduction in the future. For further information, please talk to your assessor or go to www.cattco.org/real_property. Please note that the period for filing complaints

on the above assessment has passed.

For more information, call your assessor at 716/492-0961

<u>Exemption</u> <u>Value Tax Purpose</u> <u>Full Value Estimate</u> <u>Exemption</u> <u>Value Tax Purpose</u> <u>Full Value Estimate</u>

PROPERTY TAX Taxing Purpose	<u>ES</u>	Total Tax Levy	% Change From <u>Prior Year</u>	Taxable Assessed Value or Units	Rates per \$1000 or per Unit	Tax Amount
County Tax - 2014		974,852	6.0	34,000.00	8.311893	282.60
Medicaid		572,071	-1.1	34,000.00	4.877657	165.84
Town Tax - 2014		470,669	0.5	34,000.00	4.008312	136.28
Arcade Fire	TOTAL	51,819	8.6	34,000.00	.610259	20.75
If 65 or over, and the	his is your prima	ry residence, you may be				
eligible for a Sr. Ci	tizen exemption.	You must apply by 3/1.				

Property description(s): 32	06 03 Lots	22 R Abell Sd	Ff 398.70
PENALTY SCHEDULE	Penalty/Interest	Amount	Total Due
Due By: 01/31/2014	0.00	605.47	605.47
02/28/2014	6.05	605.47	611.52
03/31/2014	12.11	605.47	617.58

TOTAL TAXES DUE

\$605.47

Apply For Third Party Notification By: 12/15/2014

Taxes paid by _____CA CH

CHECK BOX [] AND RETURN ENTIRE BILL FOR RECEIPT

Bill No. 001278 2014 TOWN & COUNTY TAXES 044200 6.003-4-26.1 RECEIVER'S STUB Town of: Freedom Pay By: 01/31/2014 **Bank Code** 0.00 605.47 605.47 School: Yorkshire/pioneer 02/28/2014 6.05 605.47 611.52 Property Address: TOTAL TAXES DUE Sunrise Ln 03/31/2014 605.47 617.58 12.11 \$605.47

Williams Donald D Gibson Judy L 526 Irving Dr Lewiston, NY 14092



* For Fiscal Year 01/01/2014 to 12/31/2014

* Warrant Date 12/11/2013

Page No.

Bill No. 001279 Sequence No. 1130

1 of 1

MAKE CHECKS PAYABLE TO:

Freedom Tax Collector 1188 Eagle Street POB 89 Sandusky, NY 14133

716-492-0961 ext 1

TO PAY IN PERSON 1188 Eagle St Mon 9:00AM-1PM Wed 1-4PM (Jan only)

Thurs 1-4PM (Jan only) & 6-9PM

Fri 9:00AM-1PM Sat 9:00AM - Noon

Williams Donald D 1040 85th St

Niagara Falls, NY 14304

SWIS S/B/L ADDRESS & LEGAL DESCRIPTION & CK DIGIT

14.004-1-18.6 044200

Address: 10575 East County Line/Tower Rd

Town of: Freedom Cuba-Rush Cent School:

NYS Tax & Finance School District Code:

312 - Vac w/imprv Roll Sect. 1

Parcel Acreage: 86.50

Account No.

Bank Code

CNTY 19,991,024 **Estimated State Aid:**

76,900

TOWN 101,000

PROPERTY TAXPAYER'S BILL OF RIGHTS The Total Assessed Value of this property is:

The Uniform Percentage of Value used to establish assessments in your municipality was: 100.00 The assessor estimates the Full Market Value of this property as of July 1, 2012 was: 76,900

If you feel your assessment is too high, you have the right to seek a reduction in the future. For further information, please talk to your assessor or go to www.cattco.org/real_property. Please note that the period for filing complaints

on the above assessment has passed.

Exemption	<u>Value</u>	Tax Purpose	Full Value Estimate	Exemption	Value	Tax Purpose	Full Value Estimate
------------------	--------------	-------------	---------------------	------------------	-------	-------------	---------------------

PROPERTY TAXES <u>Taxing Purpose</u>		Total Tax Levy	% Change From <u>Prior Year</u>	Taxable Assessed Value or Units	Rates per \$1000 or per Unit	Tax Amount
County Tax - 2014		974,852	6.0	76,900.00	8.311893	639.18
Medicaid		572,071	-1.1	76,900.00	4.877657	375.09
Town Tax - 2014		470,669	0.5	76,900.00	4.008312	308.24
School Relevy						1,322.59
Arcade Fire	TOTAL	51,819	8.6	76,900.00	.610259	46.93
If 65 or over, and this is	s your primary	residence, you may be				
eligible for a Sr. Citizer	n exemption	You must apply by 3/1.				

For more information, call your assessor at 716/492-0961 Taxes from one or more prior levies remain due and owing as of 12/10/12. For payment information contact the County Treasurers

Office at 716/701-3296 or 716/938-2290.

CONTINUED FAILURE TO PAY ALL OF THE TAXES LEVIED AGAINST THE

PROPERTY WILL RESULT IN THE LOSS OF YOUR PROPERTY.

Property description(s): 03 06 03 Ff 1137.00

PENALTY SCHEDULE	Penalty/Interest	<u>Amount</u>	Total Due
Due By: 01/31/2014	0.00	2,692.03	2,692.03
02/28/2014	26.92	2,692.03	2,718.95
03/31/2014	53.84	2,692.03	2,745.87
		,	,

TOTAL TAXES DUE

\$2,692.03

Apply For Third Party Notification By: 12/15/2014

10575 East County Line/Tower Rd

CHECK BOX [] AND RETURN ENTIRE BILL FOR RECEIPT

2014 TOWN & COUNTY TAXES RECEIVER'S STUB

Pay By: 01/31/2014 0.00 2,692.03 2,692.03 02/28/2014 26.92 2,692.03 2,718.95 2,745.87 03/31/2014 53.84 2,692.03

Bill No. 001279 044200 14.004-1-18.6

Bank Code

TOTAL TAXES DUE \$2,692.03

** Prior Taxes Due **

Williams Donald D 1040 85th St

Town of:

School:

Property Address:

Niagara Falls, NY 14304

Freedom

Cuba-Rush Cent



* For Fiscal Year 01/01/2014 to 12/31/2014

* Warrant Date 12/11/2013

Bill No. Sequence No.

001280

Page No.

1131 1 of 1

MAKE CHECKS PAYABLE TO:

Freedom Tax Collector 1188 Eagle Street POB 89 Sandusky, NY 14133

716-492-0961 ext 1

TO PAY IN PERSON

1188 Eagle St Mon 9:00AM-1PM Wed 1-4PM (Jan only)

Thurs 1-4PM (Jan only) & 6-9PM Fri 9:00AM-1PM

Sat 9:00AM - Noon

Williams Elbert L 1383 Eagle St Sandusky, NY 14133

SWIS S/B/L ADDRESS & LEGAL DESCRIPTION & CK DIGIT

044200 14.005-2-32 Address: 1383 Eagle St Town of: Freedom

School: Yorkshire/pioneer

NYS Tax & Finance School District Code:

82,500

100.00

82,500

220 - 2 Family Res Roll Sect. 1 **Parcel Dimensions:** 75.50 X 173.00

Account No.

Bank Code

Estimated State Aid:

CNTY 19,991,024

TOWN 101,000

PROPERTY TAXPAYER'S BILL OF RIGHTS

The Total Assessed Value of this property is:

The Uniform Percentage of Value used to establish assessments in your municipality was:

The assessor estimates the Full Market Value of this property as of July 1, 2012 was:

If you feel your assessment is too high, you have the right to seek a reduction in the future. For further information, please talk to your assessor or go to www.cattco.org/real_property. Please note that the period for filing complaints on the above assessment has passed.

For more information, call your assessor at 716/492-0961

Exemption	Value	Tax Purpose	Full Value Estimate	Exemption	Value	Tax Purpose	Full Value Estimate
Exchiption	v aruc	Tux Turpose	I dii value Estillate	Excliption	v aruc	Tax Turpose	Tull value Estillate

PROPERTY TA Taxing Purpose		Total Tax Levy	% Change From <u>Prior Year</u>	Taxable Assessed Value or Units	Rates per \$1000 or per Unit	Tax Amount
County Tax - 201	4	974,852	6.0	82,500.00	8.311893	685.73
Medicaid		572,071	-1.1	82,500.00	4.877657	402.41
Town Tax - 2014		470,669	0.5	82,500.00	4.008312	330.69
Arcade Fire	TOTAL	51,819	8.6	82,500.00	.610259	50.35
Light	TOTAL	2,500	0.0	82,500.00	.245637	20.27
If 65 or over, and	this is your prima	ry residence, you may be				
eligible for a Sr. C	Citizen exemption	You must apply by 3/1.				

Property description(s): 38 06 03

PENALTY SCHEDULE	Penalty/Interest	Amount	Total Due
Due By: 01/31/2014	0.00	1,489.45	1,489.45
02/28/2014	14.89	1,489.45	1,504.34
03/31/2014	29.79	1.489.45	1,519.24

TOTAL TAXES DUE

\$1,489.45

Apply For Third Party Notification By: 12/15/2014

CHECK BOX [] AND RETURN ENTIRE BILL FOR RECEIPT

Bill No. 001280 2014 TOWN & COUNTY TAXES 044200 RECEIVER'S STUB 14.005-2-32 Freedom Town of: Pay By: 01/31/2014 **Bank Code** 0.00 1,489,45 1,489,45 School: Yorkshire/pioneer 02/28/2014 14.89 1,489.45 1,504.34 Property Address: 1383 Eagle St TOTAL TAXES DUE 03/31/2014 29.79 1,489.45 1,519.24 \$1,489.45

Williams Elbert L 1383 Eagle St Sandusky, NY 14133



* For Fiscal Year 01/01/2014 to 12/31/2014

* Warrant Date 12/11/2013

Bill No. Sequence No.

2.00

001281

Page No.

1132 1 of 1

MAKE CHECKS PAYABLE TO:

Freedom Tax Collector 1188 Eagle Street POB 89 Sandusky, NY 14133

716-492-0961 ext 1

TO PAY IN PERSON

1188 Eagle St Mon 9:00AM-1PM Wed 1-4PM (Jan only)

Thurs 1-4PM (Jan only) & 6-9PM

Fri 9:00AM-1PM

Sat 9:00AM - Noon

SWIS S/B/L ADDRESS & LEGAL DESCRIPTION & CK DIGIT

6.003-3-1.3 044200

Address: 11954 Sparks Rd

Town of: Freedom

School: Yorkshire/pioneer

NYS Tax & Finance School District Code:

127,700

100.00

127,700

210 - 1 Family Res Roll Sect. 1

Parcel Acreage:

Account No.

Estimated State Aid:

Bank Code

CNTY 19,991,024

TOWN 101,000

PROPERTY TAXPAYER'S BILL OF RIGHTS

The Total Assessed Value of this property is:

The Uniform Percentage of Value used to establish assessments in your municipality was:

Williams William J

Williams Tami A 11954 Sparks Rd

Arcade, NY 14009

The assessor estimates the Full Market Value of this property as of July 1, 2012 was:

If you feel your assessment is too high, you have the right to seek a reduction in the future. For further information, please talk to your assessor or go to www.cattco.org/real_property. Please note that the period for filing complaints

on the above assessment has passed.

For more information, call your assessor at 716/492-0961

Value Tax Purpose Full Value Estimate Value Exemption Exemption Tax Purpose Full Value Estimate

PROPERTY TAXE Taxing Purpose	E <u>S</u>	Total Tax Levy	% Change From <u>Prior Year</u>	Taxable Assessed Value or Units	Rates per \$1000 or per Unit	Tax Amount			
County Tax - 2014		974,852	6.0	127,700.00	8.311893	1,061.43			
Medicaid		572,071	-1.1	127,700.00	4.877657	622.88			
Town Tax - 2014		470,669	0.5	127,700.00	4.008312	511.86			
Arcade Fire	TOTAL	51,819	8.6	127,700.00	.610259	77.93			
If 65 or over, and thi	If 65 or over, and this is your primary residence, you may be								
eligible for a Sr. Citizen exemption. You must apply by 3/1.									

Property description(s): 40 06 03

Ff 260.00

PENALTY SCHEDULE	Penalty/Interest	Amount	Total Due
Due By: 01/31/2014	0.00	2,274.10	2,274.10
02/28/2014	22.74	2,274.10	2,296.84
03/31/2014	45.48	2,274.10	2,319.58

TOTAL TAXES DUE

\$2,274.10

Apply For Third Party Notification By: 12/15/2014

11954 Sparks Rd

CHECK BOX [] AND RETURN ENTIRE BILL FOR RECEIPT

2014 TOWN & COUNTY TAXES RECEIVER'S STUB

Bill No. 044200

001281 6.003-3-1.3

Freedom Pay By: 01/31/2014 **Bank Code** 0.00 2,274.10 2,274.10 Yorkshire/pioneer

02/28/2014 22.74 2,274.10 2,296.84 03/31/2014 45.48 2,274.10 2,319.58

TOTAL TAXES DUE \$2,274.10

Williams William J Williams Tami A

Property Address:

Town of:

School:

11954 Sparks Rd Arcade, NY 14009



* For Fiscal Year 01/01/2014 to 12/31/2014

* Warrant Date 12/11/2013

Bill No. Sequence No.

001282 1133

Page No.

1 of 1

MAKE CHECKS PAYABLE TO:

Freedom Tax Collector 1188 Eagle Street POB 89 Sandusky, NY 14133

716-492-0961 ext 1

TO PAY IN PERSON

1188 Eagle St Mon 9:00AM-1PM

Wed 1-4PM (Jan only)

Thurs 1-4PM (Jan only) & 6-9PM

Fri 9:00AM-1PM Sat 9:00AM - Noon

Willson Howard J Willson Betty J 10978 Sandbank Rd Freedom, NY 14065

SWIS S/B/L ADDRESS & LEGAL DESCRIPTION & CK DIGIT

14.003-1-5.5 044200

Address: 11978 Sandbank Rd

Town of: Freedom

School: Yorkshire/pioneer

NYS Tax & Finance School District Code:

204,000

100.00

204,000

240 - Rural res Roll Sect. 1

Parcel Acreage: 72.25 Account No. 1076

Estimated State Aid:

Bank Code

CNTY 19,991,024

TOWN 101,000

PROPERTY TAXPAYER'S BILL OF RIGHTS

The Total Assessed Value of this property is:

The Uniform Percentage of Value used to establish assessments in your municipality was:

The assessor estimates the Full Market Value of this property as of July 1, 2012 was:

If you feel your assessment is too high, you have the right to seek a reduction in the future. For further information, please talk to your assessor or go to www.cattco.org/real_property. Please note that the period for filing complaints on the above assessment has passed.

Value Tax Purpose Full Value Estimate Value Exemption Exemption Tax Purpose Full Value Estimate Ag Dist 7,241 CO/TOWN/SCH 7,241

PROPERTY TAXES Taxing Purpose	Total Tax Levy	% Change From <u>Prior Year</u>	Taxable Assessed Value or Units	Rates per \$1000 or per Unit	Tax Amount			
County Tax - 2014	974,852	6.0	196,759.00	8.311893	1,635.44			
Medicaid	572,071	-1.1	196,759.00	4.877657	959.72			
Town Tax - 2014	470,669	0.5	196,759.00	4.008312	788.67			
Famersville Fire TOTAL	20,463	15.3	204,000.00	1.016363	207.34			
If 65 or over, and this is your primary residence, you may be								
eligible for a Sr. Citizen exemption.	You must apply by 3/1.							

MAY BE SUBJECT TO PAYMENT UNDER AG DIST LAW UNTIL 2017

For more information, call your assessor at 716/492-0961

Property description(s): 28/36 06 03

PENALTY SCHEDULE	renaity/interest	Amount	1 otal Due	TOTAL
Due By: 01/31/2014	0.00	3,591.17	3,591.17	TOTAL
02/28/2014	35.91	3,591.17	3,627.08	
03/31/2014	71.82	3,591.17	3,662.99	

TAXES DUE

\$3,591.17

Apply For Third Party Notification By: 12/15/2014

11978 Sandbank Rd

CHECK BOX [] AND RETURN ENTIRE BILL FOR RECEIPT

2014 TOWN & COUNTY TAXES RECEIVER'S STUB Town of: Freedom 0.00 School: Yorkshire/pioneer

Pay By: 01/31/2014 02/28/2014 03/31/2014 3.591.17 3,591.17 3,591.17

35.91

71.82

3,591.17 3,627.08 3,662.99

Bill No. 001282 044200 14.003-1-5.5

Bank Code

TOTAL TAXES DUE \$3,591.17

Willson Howard J Willson Betty J 10978 Sandbank Rd Freedom, NY 14065



* For Fiscal Year 01/01/2014 to 12/31/2014

* Warrant Date 12/11/2013

Bill No. Sequence No.

001284 1134

Page No. 1 of 1

MAKE CHECKS PAYABLE TO:

Freedom Tax Collector 1188 Eagle Street POB 89 Sandusky, NY 14133

716-492-0961 ext 1

TO PAY IN PERSON

1188 Eagle St Mon 9:00AM-1PM

Wed 1-4PM (Jan only)

Thurs 1-4PM (Jan only) & 6-9PM

Fri 9:00AM-1PM Sat 9:00AM - Noon

Wilson Pamela

11412 Brown School House Rd

Freedom, NY 14065

SWIS S/B/L ADDRESS & LEGAL DESCRIPTION & CK DIGIT

13.002-1-15.1 044200

Address: 11412 Brown School House Rd

Town of: Freedom

School: Yorkshire/pioneer

NYS Tax & Finance School District Code:

240 - Rural res Roll Sect. 1

Parcel Acreage:

0361

Account No.

Bank Code

CNTY 19,991,024 **Estimated State Aid:**

10.20

TOWN 101,000

PROPERTY TAXPAYER'S BILL OF RIGHTS

The Total Assessed Value of this property is:

102,000 The Uniform Percentage of Value used to establish assessments in your municipality was: 100.00 The assessor estimates the Full Market Value of this property as of July 1, 2012 was: 102,000

If you feel your assessment is too high, you have the right to seek a reduction in the future. For further information, please talk to your assessor or go to www.cattco.org/real_property. Please note that the period for filing complaints

on the above assessment has passed.

Exemption	Value	Tax Purpose	Full Value Estimate	Exemption	Value	Tax Purpose	Full Value Estimate
Exchiption	v aruc	Tux Turpose	I dii value Estillate	Excliption	v aruc	Tax Turpose	Tull value Estillate

PROPERTY TAX	<u>ES</u>	m	% Change From	Taxable Assessed Value or Units	Rates per \$1000	
Taxing Purpose		Total Tax Levy	Prior Year		or per Unit	Tax Amount
County Tax - 2014		974,852	6.0	102,000.00	8.311893	847.81
Medicaid		572,071	-1.1	102,000.00	4.877657	497.52
Town Tax - 2014		470,669	0.5	102,000.00	4.008312	408.85
Arcade Fire	TOTAL	51,819	8.6	102,000.00	.610259	62.25
If 65 or over, and this is your primary residence, you may be						
eligible for a Sr. Citizen exemption. You must apply by 3/1.						
For more information	on, call your ass	essor at 716/492-0961				

Property description(s): 14 03 04

renaity/interest	Amount	Total Due
0.00	1,816.43	1,816.43
18.16	1,816.43	1,834.59
36.33	1,816.43	1,852.76
	0.00 18.16	0.00 1,816.43 18.16 1,816.43

TOTAL TAXES DUE

\$1,816.43

Apply For Third Party Notification By: 12/15/2014

CHECK BOX [] AND RETURN ENTIRE BILL FOR RECEIPT

Bill No. 001284 2014 TOWN & COUNTY TAXES 044200 13.002-1-15.1 RECEIVER'S STUB Town of: Freedom Pay By: 01/31/2014 **Bank Code** 0.00 1.816.43 1.816.43 School: Yorkshire/pioneer 02/28/2014 18.16 1,816.43 1,834.59 Property Address: 11412 Brown School House Rd TOTAL TAXES DUE 03/31/2014 1,852.76 36.33 1,816.43 \$1,816.43

Wilson Pamela 11412 Brown School House Rd Freedom, NY 14065



* For Fiscal Year 01/01/2014 to 12/31/2014

* Warrant Date 12/11/2013

Bill No. Sequence No.

4.70

001285 1135

Page No.

1 of 1

MAKE CHECKS PAYABLE TO:

Freedom Tax Collector 1188 Eagle Street POB 89 Sandusky, NY 14133

716-492-0961 ext 1

TO PAY IN PERSON

1188 Eagle St Mon 9:00AM-1PM Wed 1-4PM (Jan only)

Thurs 1-4PM (Jan only) & 6-9PM

Fri 9:00AM-1PM Sat 9:00AM - Noon

Witt John C Witt Ruth A 1715 Clear Meadow Dr Freedom, NY 14065

SWIS S/B/L ADDRESS & LEGAL DESCRIPTION & CK DIGIT

5.004-1-15.6 044200

Address: 1715 Clear Meadow Dr

Town of: Freedom

Yorkshire/pioneer School:

NYS Tax & Finance School District Code:

178,700

100.00

210 - 1 Family Res Roll Sect. 1

Parcel Acreage: Account No.

Bank Code

Estimated State Aid:

CNTY 19,991,024

TOWN 101,000

PROPERTY TAXPAYER'S BILL OF RIGHTS

The Total Assessed Value of this property is:

The Uniform Percentage of Value used to establish assessments in your municipality was: The assessor estimates the Full Market Value of this property as of July 1, 2012 was:

178,700 If you feel your assessment is too high, you have the right to seek a reduction in the future. For further information, please talk to your assessor or go to www.cattco.org/real_property. Please note that the period for filing complaints

on the above assessment has passed.

For more information, call your assessor at 716/492-0961

Exemption	<u>Value</u> <u>Tax Purpose</u> <u>Full Value Estimate</u>	Exemption	<u>Value</u> <u>Tax Purpose</u>	Full Value Estimate
Wvet C/t	12,000 COUNTY/TOWN 12,000	Aged C/t	50,010 COUNTY	50,010
Aged C/t	50,010 TOWN 50,010			

PROPERTY TAX	<u>ES</u>		% Change From	Taxable Assessed Value or Units	Rates per \$1000	
Taxing Purpose		Total Tax Levy	Prior Year		or per Unit	Tax Amount
County Tax - 2014		974,852	6.0	116,690.00	8.311893	969.91
Medicaid		572,071	-1.1	116,690.00	4.877657	569.17
Town Tax - 2014		470,669	0.5	116,690.00	4.008312	467.73
Arcade Fire	TOTAL	51,819	8.6	178,700.00	.610259	109.05
If 65 or over, and this is your primary residence, you may be						
eligible for a Sr. Cit	tizen exemption.	You must apply by 3/1.				

Property description(s): 15 06 04

PENALTY SCHEDULE	Penaity/Interest	Amount	<u> 1 otal Due</u>	7
Due By: 01/31/2014	0.00	2,115.86	2,115.86	T
02/28/2014	21.16	2,115.86	2,137.02	
03/31/2014	42.32	2,115.86	2,158.18	

FOTAL TAXES DUE

\$2,115.86

Apply For Third Party Notification By: 12/15/2014

CHECK BOX [] AND RETURN ENTIRE BILL FOR RECEIPT

Bill No. 001285 2014 TOWN & COUNTY TAXES 044200 5.004-1-15.6 RECEIVER'S STUB Town of: Freedom 2,115.86 Bank Code Pay By: 01/31/2014 0.00 2.115.86 School: Yorkshire/pioneer 02/28/2014 21.16 2,115.86 2,137.02 Property Address: TOTAL TAXES DUE 1715 Clear Meadow Dr 03/31/2014 42.32 2,115.86 2,158.18 \$2,115.86

Witt John C Witt Ruth A 1715 Clear Meadow Dr Freedom, NY 14065



* For Fiscal Year 01/01/2014 to 12/31/2014

* Warrant Date 12/11/2013

Bill No. Sequence No.

001286 1136

Page No. 1 of 1

MAKE CHECKS PAYABLE TO:

Freedom Tax Collector 1188 Eagle Street POB 89

Sandusky, NY 14133 716-492-0961 ext 1

TO PAY IN PERSON

1188 Eagle St Mon 9:00AM-1PM

Wed 1-4PM (Jan only)

Thurs 1-4PM (Jan only) & 6-9PM

Fri 9:00AM-1PM Sat 9:00AM - Noon

Wittenrich Curtis J PO Box 55

Freedom, NY 14065

SWIS S/B/L ADDRESS & LEGAL DESCRIPTION & CK DIGIT

14.004-1-18.15 044200

Address: 49 Ruff Rd Town of: Freedom Cuba-Rush Cent School:

NYS Tax & Finance School District Code:

76,100

100.00

210 - 1 Family Res Roll Sect. 1

Parcel Acreage: 9.67 Account No.

Bank Code

Estimated State Aid:

CNTY 19,991,024

TOWN 101,000

PROPERTY TAXPAYER'S BILL OF RIGHTS

The Total Assessed Value of this property is:

The Uniform Percentage of Value used to establish assessments in your municipality was:

The assessor estimates the Full Market Value of this property as of July 1, 2012 was:

76,100 If you feel your assessment is too high, you have the right to seek a reduction in the future. For further information, please talk to your assessor or go to www.cattco.org/real_property. Please note that the period for filing complaints

on the above assessment has passed.

Exemption	Value	Tax Purpose	Full Value Estimate	Exemption	Value	Tax Purpose	Full Value Estimate
Exchiption	v aruc	Tux Turpose	I dii value Estillate	Excliption	v aruc	Tax Turpose	Tull value Estillate

PROPERTY TAXES Taxing Purpose	Total Tax Levy	% Change From <u>Prior Year</u>	Taxable Assessed Value or Units	Rates per \$1000 or per Unit	Tax Amount	
County Tax - 2014	974,852	6.0	76,100.00	8.311893	632.54	
Medicaid	572,071	-1.1	76,100.00	4.877657	371.19	
Town Tax - 2014	470,669	0.5	76,100.00	4.008312	305.03	
School Relevy					1,308.85	
Arcade Fire TOTAL	51,819	8.6	76,100.00	.610259	46.44	
If 65 or over, and this is your prin	mary residence, you may be					
eligible for a Sr. Citizen exemption. You must apply by 3/1.						
For more information, call your a	assessor at 716/492-0961					

PENALTY SCHEDULE	Penalty/Interest	Amount	Total Due	TOTAL TAXES DUE	\$2 664 05
Due By: 01/31/2014	0.00	2,664.05	2,664.05	IOIAL IAXES DUE	\$2,664.05
02/28/2014	26.64	2,664.05	2,690.69		
03/31/2014	53.28	2 664 05	2 717 33		

Apply For Third Party Notification By: 12/15/2014

CHECK BOX [] AND RETURN ENTIRE BILL FOR RECEIPT

Bill No. 001286 2014 TOWN & COUNTY TAXES 044200 14.004-1-18.15 RECEIVER'S STUB Freedom Town of: Pay By: 01/31/2014 **Bank Code** 0.00 2,664.05 2,664.05 School: Cuba-Rush Cent 02/28/2014 26.64 2,664.05 2,690.69 Property Address: 49 Ruff Rd TOTAL TAXES DUE 03/31/2014 53.28 2,664.05 2,717.33 \$2,664.05

Wittenrich Curtis J PO Box 55 Freedom, NY 14065



* For Fiscal Year 01/01/2014 to 12/31/2014

Bill No. Sequence No.

4.10

001287 1137

Page No. 1 of 1

* Warrant Date 12/11/2013

MAKE CHECKS PAYABLE TO:

Freedom Tax Collector 1188 Eagle Street POB 89 Sandusky, NY 14133

716-492-0961 ext 1

TO PAY IN PERSON

1188 Eagle St Mon 9:00AM-1PM Wed 1-4PM (Jan only)

Thurs 1-4PM (Jan only) & 6-9PM

Fri 9:00AM-1PM Sat 9:00AM - Noon

Wittenrich Curtis J PO Box 55

Freedom, NY 14065

SWIS S/B/L ADDRESS & LEGAL DESCRIPTION & CK DIGIT

14.004-1-18.17 044200

Address: East County Line Rd

Town of: Freedom Cuba-Rush Cent School:

NYS Tax & Finance School District Code:

9,300

9,300

100.00

314 - Rural vac<10 Roll Sect. 1

Parcel Acreage: Account No.

Bank Code

Estimated State Aid:

CNTY 19,991,024

TOWN 101,000

PROPERTY TAXPAYER'S BILL OF RIGHTS

The Total Assessed Value of this property is:

The Uniform Percentage of Value used to establish assessments in your municipality was:

The assessor estimates the Full Market Value of this property as of July 1, 2012 was:

If you feel your assessment is too high, you have the right to seek a reduction in the future. For further information, please talk to your assessor or go to www.cattco.org/real_property. Please note that the period for filing complaints

on the above assessment has passed.

Exemption	Value	Tax Purpose	Full Value Estimate	Exemption	Value	Tax Purpose	Full Value Estimate
Exchiption	v aruc	Tux Turpose	I dii value Estillate	Excliption	v aruc	Tax Turpose	Tull value Estillate

PROPERTY TAXES		% Change From	Taxable Assessed Value or Units	Rates per \$1000		
Taxing Purpose	Total Tax Levy	Prior Year		or per Unit	Tax Amount	
County Tax - 2014	974,852	6.0	9,300.00	8.311893	77.30	
Medicaid	572,071	-1.1	9,300.00	4.877657	45.36	
Town Tax - 2014	470,669	0.5	9,300.00	4.008312	37.28	
Arcade Fire TOT.	AL 51,819	8.6	9,300.00	.610259	5.68	
If 65 or over, and this is your primary residence, you may be						
eligible for a Sr. Citizen exemption. You must apply by 3/1.						
For more information, call ye	our assessor at 716/492-0961					

Property description(s): 02/0	03 06 03 L/ _I	704-557	Ff 660.00	
PENALTY SCHEDULE	Penalty/Interest	Amount	Total Due	тол
Due By: 01/31/2014	0.00	165.62	165.62	TO
02/28/2014	1.66	165.62	167.28	
03/31/2014	3.31	165.62	168.93	

TAL TAXES DUE

3.31

\$165.62

\$165.62

Apply For Third Party Notification By: 12/15/2014

165.62

CHECK BOX [] AND RETURN ENTIRE BILL FOR RECEIPT

Bill No. 001287 2014 TOWN & COUNTY TAXES 044200 14.004-1-18.17 RECEIVER'S STUB Freedom Town of: Pay By: 01/31/2014 **Bank Code** 0.00 165.62 165.62 School: Cuba-Rush Cent 02/28/2014 1.66 165.62 167.28 Property Address: East County Line Rd TOTAL TAXES DUE 168.93

03/31/2014

Wittenrich Curtis J PO Box 55 Freedom, NY 14065



* For Fiscal Year 01/01/2014 to 12/31/2014

* Warrant Date 12/11/2013

Bill No. Sequence No.

001289

Page No.

1138 1 of 1

MAKE CHECKS PAYABLE TO:

Freedom Tax Collector 1188 Eagle Street POB 89 Sandusky, NY 14133

716-492-0961 ext 1

TO PAY IN PERSON

1188 Eagle St Mon 9:00AM-1PM Wed 1-4PM (Jan only)

Thurs 1-4PM (Jan only) & 6-9PM

Fri 9:00AM-1PM Sat 9:00AM - Noon

Wittenrich John H Wittenrich Diann C

11770 Brown School House Rd

Freedom, NY 14065

SWIS S/B/L ADDRESS & LEGAL DESCRIPTION & CK DIGIT

5.004-1-19.1 044200

Address: Brown School House Rd

Town of: Freedom

School: Yorkshire/pioneer

NYS Tax & Finance School District Code:

433 - Auto body Roll Sect. 1 Parcel Acreage: 9.97

Account No.

Bank Code

Estimated State Aid:

113,700

100.00

113,700

CNTY 19,991,024

TOWN 101,000

PROPERTY TAXPAYER'S BILL OF RIGHTS

The Total Assessed Value of this property is:

The Uniform Percentage of Value used to establish assessments in your municipality was: The assessor estimates the Full Market Value of this property as of July 1, 2012 was:

If you feel your assessment is too high, you have the right to seek a reduction in the future. For further information, please talk to your assessor or go to www.cattco.org/real_property. Please note that the period for filing complaints

on the above assessment has passed.

Value Tax Purpose Full Value Estimate Value Exemption Exemption Tax Purpose Full Value Estimate

PROPERTY TAXES <u>Taxing Purpose</u>	Total Tax Levy	% Change From <u>Prior Year</u>	Taxable Assessed Value or Units	Rates per \$1000 or per Unit	Tax Amount
County Tax - 2014	974,852	6.0	113,700.00	8.311893	945.06
Medicaid	572,071	-1.1	113,700.00	4.877657	554.59
Town Tax - 2014	470,669	0.5	113,700.00	4.008312	455.75
School Relevy					1,724.59
Arcade Fire TOTAL	51,819	8.6	113,700.00	.610259	69.39
If 65 or over, and this is your prima	arv residence, you may be				

eligible for a Sr. Citizen exemption. You must apply by 3/1. For more information, call your assessor at 716/492-0961 Taxes from one or more prior levies remain due and owing as of

12/10/12. For payment information contact the County Treasurers

Office at 716/701-3296 or 716/938-2290.

CONTINUED FAILURE TO PAY ALL OF THE TAXES LEVIED AGAINST THE

PROPERTY WILL RESULT IN THE LOSS OF YOUR PROPERTY.

Property description(s): 07/15 06 04

Penalty/Interest	<u>Amount</u>	Total Due
0.00	3,749.38	3,749.38
37.49	3,749.38	3,786.87
74.99	3,749.38	3,824.37
	0.00 37.49	0.00 3,749.38 37.49 3,749.38

TOTAL TAXES DUE

\$3,749.38

Apply For Third Party Notification By: 12/15/2014

CHECK BOX [] AND RETURN ENTIRE BILL FOR RECEIPT

2014 TOWN & COUNTY TAXES RECEIVER'S STUB

Pay By: 01/31/2014 0.00 3,749.38 02/28/2014 37.49 3,749.38 03/31/2014 74.99 3,749.38

3,749.38 3,786.87 3,824.37

Bill No. 001289 044200 5.004-1-19.1

Bank Code

TOTAL TAXES DUE \$3,749.38

** Prior Taxes Due **

Wittenrich John H Wittenrich Diann C 11770 Brown School House Rd Freedom, NY 14065

Freedom

Yorkshire/pioneer

Brown School House Rd

Town of:

School:



* For Fiscal Year 01/01/2014 to 12/31/2014

* Warrant Date 12/11/2013

Bill No.

001290 1139

Sequence No. Page No. 1 of 1

MAKE CHECKS PAYABLE TO:

Freedom Tax Collector 1188 Eagle Street POB 89 Sandusky, NY 14133

716-492-0961 ext 1

TO PAY IN PERSON

1188 Eagle St Mon 9:00AM-1PM

Wed 1-4PM (Jan only)

Thurs 1-4PM (Jan only) & 6-9PM

Fri 9:00AM-1PM Sat 9:00AM - Noon

Wittenrich John H Wittenrich Diann C

11770 Brown School House Rd

Freedom, NY 14065

SWIS S/B/L ADDRESS & LEGAL DESCRIPTION & CK DIGIT

5.004-1-19.2 044200

11770 Brown School House Rd Address:

Town of: Freedom

School: Yorkshire/pioneer

NYS Tax & Finance School District Code:

210 - 1 Family Res Roll Sect. 1

2.00

Parcel Acreage:

Account No.

Bank Code

CNTY 19,991,024 **Estimated State Aid:**

TOWN 101,000

PROPERTY TAXPAYER'S BILL OF RIGHTS The Total Assessed Value of this property is:

150,800 The Uniform Percentage of Value used to establish assessments in your municipality was: 100.00 The assessor estimates the Full Market Value of this property as of July 1, 2012 was: 150,800

If you feel your assessment is too high, you have the right to seek a reduction in the future. For further information, please talk to your assessor or go to www.cattco.org/real property. Please note that the period for filing complaints

on the above assessment has passed.

Exemption	Value	Tax Purpose	Full Value Estimate	Exemption	Value	Tax Purpose	Full Value Estimate
Exchiption	v aruc	Tux Turpose	I dii value Estillate	Excliption	v aruc	Tax Turpose	Tull value Estillate

PROPERTY TAX Taxing Purpose		Total Tax Levy	% Change From <u>Prior Year</u>	Taxable Assessed Value or Units	Rates per \$1000 or per Unit	Tax Amount
County Tax - 2014	4	974,852	6.0	150,800.00	8.311893	1,253.43
Medicaid		572,071	-1.1	150,800.00	4.877657	735.55
Town Tax - 2014		470,669	0.5	150,800.00	4.008312	604.45
School Relevy						1,391.31
Arcade Fire	TOTAL	51,819	8.6	150,800.00	.610259	92.03
If 65 or over, and t	this is your prima	ary residence, you may be				
aligible for a Sr. C	litican arametica	Von must apply by 2/1				

eligible for a Sr. Citizen exemption. You must apply by 3/1. For more information, call your assessor at 716/492-0961 Taxes from one or more prior levies remain due and owing as of 12/10/12. For payment information contact the County Treasurers

Office at 716/701-3296 or 716/938-2290.

CONTINUED FAILURE TO PAY ALL OF THE TAXES LEVIED AGAINST THE

PROPERTY WILL RESULT IN THE LOSS OF YOUR PROPERTY.

Property description(s): 07/15 06 04

PENALTY SCHEDULE	Penalty/Interest	Amount	Total Due	TOTAL TAVECDIE
Due By: 01/31/2014	0.00	4,076.77	4,076.77	TOTAL TAXES DUE
02/28/2014	40.77	4,076.77	4,117.54	
03/31/2014	81.54	4,076.77	4,158.31	

\$4,076.77

001290

Apply For Third Party Notification By: 12/15/2014

11770 Brown School House Rd

CHECK BOX [] AND RETURN ENTIRE BILL FOR RECEIPT

2014 TOWN & COUNTY TAXES RECEIVER'S STUB Freedom Town of: School: Yorkshire/pioneer

Pay By: 01/31/2014 0.00 4,076,77 4.076.77 02/28/2014 40.77 4,076.77 4,117.54 03/31/2014 81.54 4,158.31 4.076.77

TOTAL TAXES DUE \$4,076,77

044200 5.004-1-19.2

** Prior Taxes Due **

Bill No.

Bank Code

Wittenrich John H Wittenrich Diann C 11770 Brown School House Rd Freedom, NY 14065



* For Fiscal Year 01/01/2014 to 12/31/2014

* Warrant Date 12/11/2013

Bill No. Sequence No.

001291

Page No.

1140 1 of 1

MAKE CHECKS PAYABLE TO:

Freedom Tax Collector 1188 Eagle Street POB 89 Sandusky, NY 14133

716-492-0961 ext 1

TO PAY IN PERSON

1188 Eagle St Mon 9:00AM-1PM Wed 1-4PM (Jan only)

Thurs 1-4PM (Jan only) & 6-9PM

Fri 9:00AM-1PM Sat 9:00AM - Noon

Wixson Michael Relyea Rebecca 10001 Blue Street Rd PO Box 113 Freedom, NY 14065

SWIS S/B/L ADDRESS & LEGAL DESCRIPTION & CK DIGIT

22.002-3-10.1 044200 Address: 10001 Blue St Town of: Freedom

Yorkshire/pioneer School:

NYS Tax & Finance School District Code:

38,400

100.00

38,400

270 - Mfg housing Roll Sect. 1 **Parcel Dimensions:** 100.00 X 175.00

Account No.

Bank Code

Estimated State Aid:

CNTY 19,991,024

TOWN 101,000

PROPERTY TAXPAYER'S BILL OF RIGHTS

The Total Assessed Value of this property is: The Uniform Percentage of Value used to establish assessments in your municipality was:

The assessor estimates the Full Market Value of this property as of July 1, 2012 was:

If you feel your assessment is too high, you have the right to seek a reduction in the future. For further information, please talk to your assessor or go to www.cattco.org/real_property. Please note that the period for filing complaints on the above assessment has passed.

For more information, call your assessor at 716/492-0961

Value Tax Purpose Full Value Estimate Value Exemption Exemption Tax Purpose Full Value Estimate

PROPERTY TAXES Taxing Purpose		Total Tax Levy	% Change From Prior Year	Taxable Assessed Value or Units	Rates per \$1000 or per Unit	Tax Amount	
G . T . 2014		074.052		20, 400,00	0.211002	210.10	
County Tax - 2014		974,852	6.0	38,400.00	8.311893	319.18	
Medicaid		572,071	-1.1	38,400.00	4.877657	187.30	
Town Tax - 2014		470,669	0.5	38,400.00	4.008312	153.92	
Famersville Fire TO	OTAL	20,463	15.3	38,400.00	1.016363	39.03	
If 65 or over, and this is y	our primary i	esidence, you may be					
eligible for a Sr. Citizen exemption. You must apply by 3/1.							

Property description(s): 01 06 04

PENALTY SCHEDULE	Penaity/Interest	<u>Amount</u>	Total Due
Due By: 01/31/2014	0.00	699.43	699.43
02/28/2014	6.99	699.43	706.42
03/31/2014	13.99	699.43	713.42

TOTAL TAXES DUE

\$699,43

Apply For Third Party Notification By: 12/15/2014

CHECK BOX [] AND RETURN ENTIRE BILL FOR RECEIPT

Bill No. 2014 TOWN & COUNTY TAXES 001291 044200 22.002-3-10.1 RECEIVER'S STUB Town of: Freedom Pay By: 01/31/2014 Bank Code 0.00 699.43 699.43 School: Yorkshire/pioneer 02/28/2014 6.99 699.43 706.42 Property Address: 10001 Blue St TOTAL TAXES DUE 699.43 03/31/2014 13.99 713.42 \$699.43

Wixson Michael Relvea Rebecca 10001 Blue Street Rd PO Box 113 Freedom, NY 14065



* For Fiscal Year 01/01/2014 to 12/31/2014

* Warrant Date 12/11/2013

Bill No. Sequence No.

001292

Page No.

1141 1 of 1

MAKE CHECKS PAYABLE TO:

Freedom Tax Collector 1188 Eagle Street POB 89 Sandusky, NY 14133

716-492-0961 ext 1

TO PAY IN PERSON 1188 Eagle St Mon 9:00AM-1PM

Wed 1-4PM (Jan only)

Thurs 1-4PM (Jan only) & 6-9PM

Fri 9:00AM-1PM

Sat 9:00AM - Noon

SWIS S/B/L ADDRESS & LEGAL DESCRIPTION & CK DIGIT

6.003-4-21 044200 Address: Sunset Ln Town of: Freedom

Yorkshire/pioneer School:

NYS Tax & Finance School District Code:

7,500

100.00

314 - Rural vac<10 Roll Sect. 1 1.87

Parcel Acreage: Account No.

Bank Code

Estimated State Aid:

CNTY 19,991,024

TOWN 101,000

PROPERTY TAXPAYER'S BILL OF RIGHTS

Wlodarczyk Holly Ann

9946 Wentworth Ave S Minneapolis, MN 55420

The Total Assessed Value of this property is:

The Uniform Percentage of Value used to establish assessments in your municipality was:

The assessor estimates the Full Market Value of this property as of July 1, 2012 was:

7,500 If you feel your assessment is too high, you have the right to seek a reduction in the future. For further information,

please talk to your assessor or go to www.cattco.org/real_property. Please note that the period for filing complaints on the above assessment has passed.

Value Tax Purpose Full Value Estimate Value Exemption Exemption Tax Purpose Full Value Estimate

PROPERTY TAX	<u>ES</u>		% Change From	Taxable Assessed Value or Units	Rates per \$1000	
Taxing Purpose		Total Tax Levy	Prior Year		or per Unit	Tax Amount
County Tax - 2014		974,852	6.0	7,500.00	8.311893	62.34
Medicaid		572,071	-1.1	7,500.00	4.877657	36.58
Town Tax - 2014		470,669	0.5	7,500.00	4.008312	30.06
Arcade Fire	TOTAL	51,819	8.6	7,500.00	.610259	4.58
If 65 or over, and this is your primary residence, you may be						
eligible for a Sr. Citizen exemption. You must apply by 3/1.						

Roger Abell Sub Div Property description(s): 32 06 03

For more information, call your assessor at 716/492-0961

Penalty/Interest	<u>Amount</u>	Total Due
0.00	133.56	133.56
1.34	133.56	134.90
2.67	133.56	136.23
	0.00 1.34	0.00 133.56 1.34 133.56

TOTAL TAXES DUE

\$133.56

Apply For Third Party Notification By: 12/15/2014

CHECK BOX [] AND RETURN ENTIRE BILL FOR RECEIPT

Bill No. 001292 2014 TOWN & COUNTY TAXES RECEIVER'S STUB 044200 6.003-4-21 Town of: Freedom Pay By: 01/31/2014 **Bank Code** 0.00 133.56 133.56 School: Yorkshire/pioneer 02/28/2014 1.34 133.56 134.90 Property Address: TOTAL TAXES DUE Sunset Ln 2.67 03/31/2014 133.56 136.23 \$133.56

Wlodarczyk Holly Ann 9946 Wentworth Ave S Minneapolis, MN 55420



* For Fiscal Year 01/01/2014 to 12/31/2014

* Warrant Date 12/11/2013

Bill No. Sequence No.

001293

Page No. 1 of 1

1142

MAKE CHECKS PAYABLE TO:

Freedom Tax Collector 1188 Eagle Street POB 89 Sandusky, NY 14133

716-492-0961 ext 1

TO PAY IN PERSON

1188 Eagle St Mon 9:00AM-1PM

Wed 1-4PM (Jan only)

Thurs 1-4PM (Jan only) & 6-9PM

Fri 9:00AM-1PM Sat 9:00AM - Noon

Wlodarczyk Holly Ann 9946 Wentworth Ave S Minneapolis, MN 55420 SWIS S/B/L ADDRESS & LEGAL DESCRIPTION & CK DIGIT

6.003-4-23 044200 Address: 1035 Sunset Ln Town of: Freedom

School: Yorkshire/pioneer

NYS Tax & Finance School District Code:

7,900

314 - Rural vac<10 Roll Sect. 1

2.09

Parcel Acreage: Account No. 0816

Bank Code

Estimated State Aid:

CNTY 19,991,024

TOWN 101,000

PROPERTY TAXPAYER'S BILL OF RIGHTS

The Total Assessed Value of this property is:

7,900 The Uniform Percentage of Value used to establish assessments in your municipality was: 100.00

The assessor estimates the Full Market Value of this property as of July 1, 2012 was:

If you feel your assessment is too high, you have the right to seek a reduction in the future. For further information, please talk to your assessor or go to www.cattco.org/real_property. Please note that the period for filing complaints

on the above assessment has passed.

Exemption	Value	Tax Purpose	Full Value Estimate	Exemption	Value	Tax Purpose	Full Value Estimate
Exchiption	v aruc	Tux Turpose	I dii value Estillate	Excliption	v aruc	Tax Turpose	Tull value Estillate

PROPERTY TAX	<u>ES</u>		% Change From	Taxable Assessed Value or Units	Rates per \$1000	
Taxing Purpose		Total Tax Levy	Prior Year	Tunusci i zisesseu Vuitue or einius	or per Unit	Tax Amount
County Tax - 2014		974,852	6.0	7,900.00	8.311893	65.66
Medicaid		572,071	-1.1	7,900.00	4.877657	38.53
Town Tax - 2014		470,669	0.5	7,900.00	4.008312	31.67
Arcade Fire	TOTAL	51,819	8.6	7,900.00	.610259	4.82
If 65 or over, and th	nis is your prima	ry residence, you may be				
eligible for a Sr. Cit	tizen exemption	You must apply by 3/1.				
For more information	on, call your ass	essor at 716/492-0961				

Property description(s): 32 06 03 Roger Abell Sd Lot 15

PENALTY SCHEDULE	Penaity/Interest	<u>Amount</u>	Total Due
Due By: 01/31/2014	0.00	140.68	140.68
02/28/2014	1.41	140.68	142.09
03/31/2014	2.81	140.68	143.49

TOTAL TAXES DUE

\$140.68

Apply For Third Party Notification By: 12/15/2014

CHECK BOX [] AND RETURN ENTIRE BILL FOR RECEIPT

Bill No. 2014 TOWN & COUNTY TAXES 001293 RECEIVER'S STUB 044200 6.003-4-23 Town of: Freedom Pay By: 01/31/2014 **Bank Code** 0.00 140.68 140.68 School: Yorkshire/pioneer 02/28/2014 1.41 140.68 142.09 Property Address: 1035 Sunset Ln TOTAL TAXES DUE 03/31/2014 2.81 140.68 143.49 \$140.68

Wlodarczyk Holly Ann 9946 Wentworth Ave S Minneapolis, MN 55420



* For Fiscal Year 01/01/2014 to 12/31/2014

* Warrant Date 12/11/2013

Bill No. Sequence No.

001294

Page No. 1 of 1

1143

MAKE CHECKS PAYABLE TO:

Freedom Tax Collector 1188 Eagle Street POB 89 Sandusky, NY 14133

716-492-0961 ext 1

TO PAY IN PERSON

1188 Eagle St Mon 9:00AM-1PM Wed 1-4PM (Jan only)

Thurs 1-4PM (Jan only) & 6-9PM

Fri 9:00AM-1PM Sat 9:00AM - Noon

Woitaszczyk Scott Wojtaszczyk Jennifer 1357 Eagle St Arcade, NY 14009

SWIS S/B/L ADDRESS & LEGAL DESCRIPTION & CK DIGIT

044200 14.005-2-35 Address: 1357 Eagle St Town of: Freedom

School: Yorkshire/pioneer

NYS Tax & Finance School District Code:

77,300

100.00

77,300

280 - Res Multiple Roll Sect. 1 **Parcel Dimensions:** 99.00 X 173.00

Account No.

Bank Code

Estimated State Aid:

CNTY 19,991,024

TOWN 101,000

PROPERTY TAXPAYER'S BILL OF RIGHTS

The Total Assessed Value of this property is:

The Uniform Percentage of Value used to establish assessments in your municipality was: The assessor estimates the Full Market Value of this property as of July 1, 2012 was:

If you feel your assessment is too high, you have the right to seek a reduction in the future. For further information, please talk to your assessor or go to www.cattco.org/real_property. Please note that the period for filing complaints on the above assessment has passed.

For more information, call your assessor at 716/492-0961

Value Tax Purpose Full Value Estimate Value Exemption Exemption Tax Purpose Full Value Estimate 11,595 COUNTY/TOWN Wvet C/t 11,595

PROPERTY TAX	ŒS_		% Change From	Taxable Assessed Value or Units	Rates per \$1000	
Taxing Purpose		Total Tax Levy	Prior Year		or per Unit	Tax Amount
County Tax - 2014		974,852	6.0	65,705.00	8.311893	546.13
Medicaid		572,071	-1.1	65,705.00	4.877657	320.49
Town Tax - 2014		470,669	0.5	65,705.00	4.008312	263.37
School Relevy						724.48
Arcade Fire	TOTAL	51,819	8.6	77,300.00	.610259	47.17
Light	TOTAL	2,500	0.0	77,300.00	.245637	18.99
If 65 or over, and t	his is your prima	ry residence, you may be				
eligible for a Sr. C	itizen exemption.	You must apply by 3/1.				

Property description(s): 38 06 03

PENALTY SCHEDULE	Penalty/Interest	Amount	Total Due
Due By: 01/31/2014	0.00	1,920.63	1,920.63
02/28/2014	19.21	1,920.63	1,939.84
03/31/2014	38.41	1,920.63	1,959.04

TOTAL TAXES DUE

\$1,920.63

Apply For Third Party Notification By: 12/15/2014

CHECK BOX [] AND RETURN ENTIRE BILL FOR RECEIPT

Bill No. 001294 2014 TOWN & COUNTY TAXES 044200 RECEIVER'S STUB 14.005-2-35 Town of: Freedom Pay By: 01/31/2014 **Bank Code** 0.00 1,920.63 1.920.63 School: Yorkshire/pioneer 02/28/2014 19.21 1,920.63 1,939.84 Property Address: 1357 Eagle St TOTAL TAXES DUE 03/31/2014 38.41 1,920.63 1,959.04 \$1,920.63

Wojtaszczyk Scott Wojtaszczyk Jennifer 1357 Eagle St Arcade, NY 14009



* For Fiscal Year 01/01/2014 to 12/31/2014

* Warrant Date 12/11/2013

Bill No. Sequence No.

4.70

001295

Page No.

1144 1 of 1

MAKE CHECKS PAYABLE TO:

Freedom Tax Collector 1188 Eagle Street POB 89 Sandusky, NY 14133

716-492-0961 ext 1

TO PAY IN PERSON

1188 Eagle St Mon 9:00AM-1PM

Wed 1-4PM (Jan only)

Thurs 1-4PM (Jan only) & 6-9PM

Fri 9:00AM-1PM Sat 9:00AM - Noon

Wolf Joseph A Jr 10797 Tower Rd Freedom, NY 14065

SWIS S/B/L ADDRESS & LEGAL DESCRIPTION & CK DIGIT

044200 14.004-1-15.1

Address: 10797 East Co. Line Rd

Town of: Freedom

Yorkshire/pioneer School:

NYS Tax & Finance School District Code:

210 - 1 Family Res Roll Sect. 1

Parcel Acreage:

Account No.

Bank Code

CNTY 19,991,024 **Estimated State Aid:**

87,100

100.00

87,100

TOWN 101,000

** Prior Taxes Due **

PROPERTY TAXPAYER'S BILL OF RIGHTS

The Total Assessed Value of this property is:

The Uniform Percentage of Value used to establish assessments in your municipality was: The assessor estimates the Full Market Value of this property as of July 1, 2012 was:

If you feel your assessment is too high, you have the right to seek a reduction in the future. For further information, please talk to your assessor or go to www.cattco.org/real property. Please note that the period for filing complaints

on the above assessment has passed.

Exemption	Value	Tax Purpose	Full Value Estimate	Exemption	Value	Tax Purpose	Full Value Estimate
Exchiption	v aruc	Tux Turpose	I dii value Estillate	Excliption	v aruc	Tax Turpose	Tull value Estillate

PROPERTY TAXE <u>Taxing Purpose</u>	<u>S</u>	Total Tax Levy	% Change From <u>Prior Year</u>	Taxable Assessed Value or Units	Rates per \$1000 or per Unit	Tax Amount
County Tax - 2014		974,852	6.0	87,100.00	8.311893	723.97
Medicaid		572,071	-1.1	87,100.00	4.877657	424.84
Town Tax - 2014		470,669	0.5	87,100.00	4.008312	349.12
School Relevy						873.12
Arcade Fire	TOTAL	51,819	8.6	87,100.00	.610259	53.15
If 65 or over, and this	s is your primar	y residence, you may be				
eligible for a Sr. Citiz	zen exemption.	You must apply by 3/1.				
E	11	. 716/402 0061				

For more information, call your assessor at 716/492-0961 Taxes from one or more prior levies remain due and owing as of 12/10/12. For payment information contact the County Treasurers

Office at 716/701-3296 or 716/938-2290.

CONTINUED FAILURE TO PAY ALL OF THE TAXES LEVIED AGAINST THE

PROPERTY WILL RESULT IN THE LOSS OF YOUR PROPERTY.

Property description(s): 04 06 03

PENALTY SCHEDULE	Penalty/Interest	Amount	Total Due	TOTAL TAXES DIE	¢2.424.20
Due By: 01/31/2014	0.00	2,424.20	2,424.20	TOTAL TAXES DUE	\$2,424.20
02/28/2014	24.24	2,424.20	2,448.44		
03/31/2014	48.48	2,424.20	2,472.68		

Apply For Third Party Notification By: 12/15/2014

CHECK BOX [] AND RETURN ENTIRE BILL FOR RECEIPT

		2014 TOWN &	COUNTY TA	AXES		Bill No.	001295
Town of:	Freedom	RECEIVER'	S STUB			044200	14.004-1-15.1
School:	Yorkshire/pioneer	Pay By: 01/31/2014	0.00	2,424.20	2,424.20	Bank Co	de
Property Address:	10797 East Co. Line Rd	02/28/2014	24.24	2,424.20	2,448.44	TOTAL	TAXES DUE
	_	03/31/2014	48.48	2,424.20	2,472.68		\$2,424.20

Wolf Joseph A Jr 10797 Tower Rd Freedom, NY 14065



* For Fiscal Year 01/01/2014 to 12/31/2014

* Warrant Date 12/11/2013

Bill No. Sequence No.

001296 1145

Page No. 1 of 1

MAKE CHECKS PAYABLE TO:

Freedom Tax Collector 1188 Eagle Street POB 89 Sandusky, NY 14133

716-492-0961 ext 1

TO PAY IN PERSON

1188 Eagle St Mon 9:00AM-1PM

Wed 1-4PM (Jan only)

Thurs 1-4PM (Jan only) & 6-9PM

Fri 9:00AM-1PM Sat 9:00AM - Noon

Wolfe Rose M Wolfe Stanley D

10301 Delevan-Elton Rd Delevan, NY 14042-9613 SWIS S/B/L ADDRESS & LEGAL DESCRIPTION & CK DIGIT

22.002-1-20.2 044200

Address: 10301 Delevan-Elton Rd

Town of: Freedom

Yorkshire/pioneer School:

NYS Tax & Finance School District Code:

210 - 1 Family Res Roll Sect. 1

Parcel Acreage: 3.95

Account No.

Bank Code

CNTY 19,991,024 **Estimated State Aid:** 90,400

TOWN 101,000

The Total Assessed Value of this property is: The Uniform Percentage of Value used to establish assessments in your municipality was:

100.00 The assessor estimates the Full Market Value of this property as of July 1, 2012 was: 90,400

If you feel your assessment is too high, you have the right to seek a reduction in the future. For further information, please talk to your assessor or go to www.cattco.org/real_property. Please note that the period for filing complaints

on the above assessment has passed.

For more information, call your assessor at 716/492-0961

PROPERTY TAXPAYER'S BILL OF RIGHTS

Value Tax Purpose Full Value Estimate Value Exemption Exemption Tax Purpose Full Value Estimate Cvet C/t 20,000 COUNTY/TOWN 20,000

PROPERTY TAXE	<u>s</u>		% Change From	Taxable Assessed Value or Units	Rates per \$1000				
Taxing Purpose		Total Tax Levy	Prior Year		or per Unit	Tax Amount			
County Tax - 2014		974,852	6.0	70,400.00	8.311893	585.16			
Medicaid		572,071	-1.1	70,400.00	4.877657	343.39			
Town Tax - 2014		470,669	0.5	70,400.00	4.008312	282.19			
Delevan Fire	TOTAL	9,000	0.0	90,400.00	.386094	34.90			
If 65 or over, and this is your primary residence, you may be									
eligible for a Sr. Citiz	eligible for a Sr. Citizen exemption. You must apply by 3/1.								

Property description(s): 18 06 04

Penalty/Interest	<u>Amount</u>	<u> 1 otai Due</u>
0.00	1,245.64	1,245.64
12.46	1,245.64	1,258.10
24.91	1,245.64	1,270.55
	0.00 12.46	0.00 1,245.64 12.46 1,245.64

TOTAL TAXES DUE

\$1,245.64

Apply For Third Party Notification By: 12/15/2014

CHECK BOX [] AND RETURN ENTIRE BILL FOR RECEIPT

Bill No. 001296 2014 TOWN & COUNTY TAXES 044200 22.002-1-20.2 RECEIVER'S STUB Town of: Freedom Pay By: 01/31/2014 **Bank Code** 0.00 1.245.64 1,245,64 School: Yorkshire/pioneer 02/28/2014 12.46 1,245.64 1,258.10 Property Address: 10301 Delevan-Elton Rd TOTAL TAXES DUE 03/31/2014 24.91 1.245.64 1,270.55 \$1,245.64

Wolfe Rose M Wolfe Stanley D 10301 Delevan-Elton Rd Delevan, NY 14042-9613



* For Fiscal Year 01/01/2014 to 12/31/2014

* Warrant Date 12/11/2013

Bill No. Sequence No.

9.19

001297

1146 1 of 1

Page No.

MAKE CHECKS PAYABLE TO:

Freedom Tax Collector 1188 Eagle Street POB 89 Sandusky, NY 14133

716-492-0961 ext 1

TO PAY IN PERSON

1188 Eagle St Mon 9:00AM-1PM

Wed 1-4PM (Jan only)

Thurs 1-4PM (Jan only) & 6-9PM

Fri 9:00AM-1PM Sat 9:00AM - Noon

Wolfer Alice M The Pines Health Center 9822 Rte. 16

Machias, NY 14101

SWIS S/B/L ADDRESS & LEGAL DESCRIPTION & CK DIGIT

14.005-1-29 044200 Address: 11486 Rte 98 Town of: Freedom

Yorkshire/pioneer School:

NYS Tax & Finance School District Code:

210 - 1 Family Res Roll Sect. 1

Parcel Acreage:

Account No.

Bank Code

CNTY 19,991,024 **Estimated State Aid:**

79,500

100.00

TOWN 101,000

PROPERTY TAXPAYER'S BILL OF RIGHTS

The Total Assessed Value of this property is:

The Uniform Percentage of Value used to establish assessments in your municipality was: The assessor estimates the Full Market Value of this property as of July 1, 2012 was:

79,500 If you feel your assessment is too high, you have the right to seek a reduction in the future. For further information, please talk to your assessor or go to www.cattco.org/real_property. Please note that the period for filing complaints

on the above assessment has passed.

Exemption	<u>Value</u> <u>Tax Purpose</u>	Full Value Estimate	Exemption	Value	Tax Purpose	Full Value Estimate
Aged C/t/s	39,750 COUNTY	39,750	Aged C/t/s	39,750) TOWN	39,750

PROPERTY TAXES <u>Taxing Purpose</u>	Total Tax Levy	% Change From <u>Prior Year</u>	Taxable Assessed Value or Units	Rates per \$1000 or per Unit	Tax Amount
County Tax - 2014	974,852	6.0	39,750.00	8.311893	330.40
Medicaid	572,071	-1.1	39,750.00	4.877657	193.89
Town Tax - 2014	470,669	0.5	39,750.00	4.008312	159.33
School Relevy					9.32
Arcade Fire TOTAL	51,819	8.6	79,500.00	.610259	48.52
Light TOTAL	2,500	0.0	79,500.00	.245637	19.53

If 65 or over, and this is your primary residence, you may be eligible for a Sr. Citizen exemption. You must apply by 3/1.

For more information, call your assessor at 716/492-0961

Taxes from one or more prior levies remain due and owing as of 12/10/12. For payment information contact the County Treasurers

Office at 716/701-3296 or 716/938-2290.

CONTINUED FAILURE TO PAY ALL OF THE TAXES LEVIED AGAINST THE

Property description(s): 38 06 03

PENALTY SCHEDULE	Penalty/Interest	<u>Amount</u>	Total Due
Due By: 01/31/2014	0.00	760.99	760.99
02/28/2014	7.61	760.99	768.60
03/31/2014	15.22	760.99	776.21

TOTAL TAXES DUE

\$760.99

Apply For Third Party Notification By: 12/15/2014

11486 Rte 98

CHECK BOX [] AND RETURN ENTIRE BILL FOR RECEIPT

2014 TOWN & COUNTY TAXES RECEIVER'S STUB Freedom Town of: School: Yorkshire/pioneer

Pay By: 01/31/2014 02/28/2014 03/31/2014

0.00 760.99 7.61 760.99 15.22 760.99

760.99 768.60 776.21

Bill No. 001297 044200 14.005-1-29

Bank Code

TOTAL TAXES DUE \$760.99

** Prior Taxes Due **

Wolfer Alice M The Pines Health Center 9822 Rte. 16 Machias, NY 14101



* For Fiscal Year 01/01/2014 to 12/31/2014

* Warrant Date 12/11/2013

Bill No. Sequence No.

001298 1147

Page No. 1 of 1

MAKE CHECKS PAYABLE TO:

Freedom Tax Collector 1188 Eagle Street POB 89 Sandusky, NY 14133

716-492-0961 ext 1

TO PAY IN PERSON

1188 Eagle St Mon 9:00AM-1PM Wed 1-4PM (Jan only)

Thurs 1-4PM (Jan only) & 6-9PM

Fri 9:00AM-1PM Sat 9:00AM - Noon

Wolfer Brian A Wolfer Diane M 1599 Green Rd Freedom, NY 14065

SWIS S/B/L ADDRESS & LEGAL DESCRIPTION & CK DIGIT

14.001-1-5.7 044200 Address: 1599 Green Rd Town of: Freedom

Yorkshire/pioneer School:

NYS Tax & Finance School District Code:

210 - 1 Family Res Roll Sect. 1 Parcel Acreage: 4.88

Account No.

Bank Code

Estimated State Aid:

79,900

100.00

79,900

CNTY 19,991,024

TOWN 101,000

PROPERTY TAXPAYER'S BILL OF RIGHTS

The Total Assessed Value of this property is:

The Uniform Percentage of Value used to establish assessments in your municipality was: The assessor estimates the Full Market Value of this property as of July 1, 2012 was:

If you feel your assessment is too high, you have the right to seek a reduction in the future. For further information, please talk to your assessor or go to www.cattco.org/real_property. Please note that the period for filing complaints

on the above assessment has passed.

For more information, call your assessor at 716/492-0961

Value Tax Purpose Full Value Estimate Value Exemption Exemption Tax Purpose Full Value Estimate

PROPERTY TAXI Taxing Purpose	<u>ES</u>	Total Tax Levy	% Change From <u>Prior Year</u>	Taxable Assessed Value or Units	Rates per \$1000 or per Unit	Tax Amount	
County Tax - 2014		974,852	6.0	79,900.00	8.311893	664.12	
Medicaid		572,071	-1.1	79,900.00	4.877657	389.72	
Town Tax - 2014		470,669	0.5	79,900.00	4.008312	320.26	
Arcade Fire	TOTAL	51,819	8.6	79,900.00	.610259	48.76	
If 65 or over, and this is your primary residence, you may be							
eligible for a Sr. Cit	izen exemption.	You must apply by 3/1.					

Property description(s): 06 06 03

PENALTY SCHEDULE	Penaity/Interest	<u>Amount</u>	Total Due
Due By: 01/31/2014	0.00	1,422.86	1,422.86
02/28/2014	14.23	1,422.86	1,437.09
03/31/2014	28.46	1,422.86	1,451.32

TOTAL TAXES DUE

\$1,422.86

Apply For Third Party Notification By: 12/15/2014

CHECK BOX [] AND RETURN ENTIRE BILL FOR RECEIPT

Bill No. 001298 2014 TOWN & COUNTY TAXES 044200 14.001-1-5.7 RECEIVER'S STUB Town of: Freedom Pay By: 01/31/2014 **Bank Code** 0.00 1,422,86 1,422.86 School: Yorkshire/pioneer 02/28/2014 14.23 1,422.86 1,437.09 Property Address: 1599 Green Rd TOTAL TAXES DUE 03/31/2014 28.46 1,422.86 1,451.32 \$1,422.86

Wolfer Brian A Wolfer Diane M 1599 Green Rd Freedom, NY 14065



* For Fiscal Year 01/01/2014 to 12/31/2014

* Warrant Date 12/11/2013

Bill No. Sequence No.

001299

Roll Sect. 1

Page No.

1148 1 of 1

MAKE CHECKS PAYABLE TO:

Freedom Tax Collector 1188 Eagle Street POB 89 Sandusky, NY 14133

716-492-0961 ext 1

TO PAY IN PERSON

1188 Eagle St Mon 9:00AM-1PM

Wed 1-4PM (Jan only)

Thurs 1-4PM (Jan only) & 6-9PM

Fri 9:00AM-1PM Sat 9:00AM - Noon

Wolfer Brian A Wolfer Diane M 1599 Green Rd Freedom, NY 14065

SWIS S/B/L ADDRESS & LEGAL DESCRIPTION & CK DIGIT

14.004-1-1.3 044200 Address: 839 Phillipi Rd Town of: Freedom

School: Yorkshire/pioneer

NYS Tax & Finance School District Code:

24,400

100.00

24,400

270 - Mfg housing

Parcel Acreage: 2.85

Account No.

Estimated State Aid:

Bank Code

CNTY 19,991,024

TOWN 101,000

PROPERTY TAXPAYER'S BILL OF RIGHTS

The Total Assessed Value of this property is:

The Uniform Percentage of Value used to establish assessments in your municipality was:

The assessor estimates the Full Market Value of this property as of July 1, 2012 was: If you feel your assessment is too high, you have the right to seek a reduction in the future. For further information,

please talk to your assessor or go to www.cattco.org/real_property. Please note that the period for filing complaints on the above assessment has passed.

Exemption	<u>Value</u>	Tax Purpose	Full Value Estimate	Exemption	<u>Value</u>	Tax Purpose	Full Value Estimate
------------------	--------------	-------------	---------------------	------------------	--------------	-------------	---------------------

PROPERTY TAXES Taxing Purpose		<u>Total Tax Levy</u>	% Change From <u>Prior Year</u>	Taxable Assessed Value or Units	Rates per \$1000 or per Unit	Tax Amount
County Tax - 2014		974,852	6.0	24,400.00	8.311893	202.81
Medicaid		572,071	-1.1	24,400.00	4.877657	119.01
Town Tax - 2014		470,669	0.5	24,400.00	4.008312	97.80
Famersville Fire	TOTAL	20,463	15.3	24,400.00	1.016363	24.80
If 65 or over, and this is your primary residence, you may be						
eligible for a Sr. Citizen exemption. You must apply by 3/1.						
For more information, call your assessor at 716/492-0961						

Property description(s): 20 06 03

PENALTY SCHEDULE	Penalty/Interest	Amount	Total Due	TOTAL TAYED DIE
Due By: 01/31/2014	0.00	444.42	444.42	TOTAL TAXES DUE
02/28/2014	4.44	444.42	448.86	
03/31/2014	8.89	444.42	453.31	

\$444,42

Apply For Third Party Notification By: 12/15/2014

CHECK BOX [] AND RETURN ENTIRE BILL FOR RECEIPT

Bill No. 001299 2014 TOWN & COUNTY TAXES 044200 14.004-1-1.3 RECEIVER'S STUB Freedom Town of: 444.42 Bank Code Pay By: 01/31/2014 0.00 444.42 School: Yorkshire/pioneer 02/28/2014 4.44 444.42 448.86 Property Address: 839 Phillipi Rd TOTAL TAXES DUE 444.42 03/31/2014 8.89 453.31 \$444.42

Wolfer Brian A Wolfer Diane M 1599 Green Rd Freedom, NY 14065



* For Fiscal Year 01/01/2014 to 12/31/2014

* Warrant Date 12/11/2013

Bill No. Sequence No.

11.20

001300

Page No.

1149 1 of 1

MAKE CHECKS PAYABLE TO:

Freedom Tax Collector 1188 Eagle Street POB 89 Sandusky, NY 14133

716-492-0961 ext 1

TO PAY IN PERSON

1188 Eagle St Mon 9:00AM-1PM

Wed 1-4PM (Jan only)

Thurs 1-4PM (Jan only) & 6-9PM

Fri 9:00AM-1PM Sat 9:00AM - Noon

Wolfer Lyle A PO Box 25 Sandusky, NY 14133 SWIS S/B/L ADDRESS & LEGAL DESCRIPTION & CK DIGIT

14.001-1-13 044200 Address: 11463 Rte 98 Town of: Freedom

School: Yorkshire/pioneer

NYS Tax & Finance School District Code:

143,900

100.00

143,900

240 - Rural res Roll Sect. 1

Parcel Acreage:

Account No. 0640

Bank Code

Estimated State Aid:

CNTY 19,991,024

TOWN 101,000

PROPERTY TAXPAYER'S BILL OF RIGHTS

The Total Assessed Value of this property is:

The Uniform Percentage of Value used to establish assessments in your municipality was: The assessor estimates the Full Market Value of this property as of July 1, 2012 was:

If you feel your assessment is too high, you have the right to seek a reduction in the future. For further information, please talk to your assessor or go to www.cattco.org/real_property. Please note that the period for filing complaints on the above assessment has passed.

For more information, call your assessor at 716/492-0961

Value Tax Purpose Full Value Estimate Value Exemption Exemption Tax Purpose Full Value Estimate

PROPERTY TAX	<u>ES</u>	m . 1 m . x	% Change From	Taxable Assessed Value or Units	Rates per \$1000	TD
Taxing Purpose		Total Tax Levy	Prior Year		or per Unit	Tax Amount
County Tax - 2014		974,852	6.0	143,900.00	8.311893	1,196.08
Medicaid		572,071	-1.1	143,900.00	4.877657	701.89
Town Tax - 2014		470,669	0.5	143,900.00	4.008312	576.80
Arcade Fire	TOTAL	51,819	8.6	143,900.00	.610259	87.82
Light	TOTAL	2,500	0.0	143,900.00	.245637	35.35
If 65 or over, and this is your primary residence, you may be						
eligible for a Sr. Citizen exemption. You must apply by 3/1.						

Property description(s): 38 06 03

renaity/interest	Amount	1 otal Due
0.00	2,597.94	2,597.94
25.98	2,597.94	2,623.92
51.96	2,597.94	2,649.90
	0.00 25.98	0.00 2,597.94 25.98 2,597.94

TOTAL TAXES DUE

\$2,597.94

Apply For Third Party Notification By: 12/15/2014

CHECK BOX [] AND RETURN ENTIRE BILL FOR RECEIPT

Bill No. 001300 2014 TOWN & COUNTY TAXES 044200 RECEIVER'S STUB 14.001-1-13 Town of: Freedom Pay By: 01/31/2014 **Bank Code** 0.00 2,597,94 2,597,94 School: Yorkshire/pioneer 02/28/2014 25.98 2,597.94 2,623.92 Property Address: 11463 Rte 98 TOTAL TAXES DUE 2,649.90 03/31/2014 51.96 2,597.94 \$2,597.94

Wolfer Lyle A PO Box 25 Sandusky, NY 14133



* For Fiscal Year 01/01/2014 to 12/31/2014

* Warrant Date 12/11/2013

Bill No. Sequence No.

001301

Page No.

1150 1 of 1

MAKE CHECKS PAYABLE TO:

Freedom Tax Collector 1188 Eagle Street POB 89 Sandusky, NY 14133

716-492-0961 ext 1

TO PAY IN PERSON

1188 Eagle St Mon 9:00AM-1PM Wed 1-4PM (Jan only)

Thurs 1-4PM (Jan only) & 6-9PM

Fri 9:00AM-1PM Sat 9:00AM - Noon

Wood Tracev J

11550 Brown Schoolhouse Rd

Freedom, NY 14065

SWIS S/B/L ADDRESS & LEGAL DESCRIPTION & CK DIGIT

044200 13.002-1-27.11

Address: 11550 Brown School House Rd

Town of: Freedom

School: Yorkshire/pioneer

NYS Tax & Finance School District Code:

210 - 1 Family Res Roll Sect. 1

Parcel Acreage: 9.25

Account No. 1168

Bank Code

Estimated State Aid: CNTY 19,991,024

139,000

100.00

139,000

TOWN 101,000

PROPERTY TAXPAYER'S BILL OF RIGHTS

The Total Assessed Value of this property is:

The **Uniform Percentage of Value** used to establish assessments in your municipality was:

The assessor estimates the **Full Market Value** of this property **as of July 1, 2012 was:**

If you feel your assessment is too high, you have the right to seek a reduction in the future. For further information, please talk to your assessor or go to www.cattco.org/real_property. Please note that the period for filing complaints

on the above assessment has passed.

Exemption	Value	Tax Purpose	Full Value Estimate	Exemption	Value	Tax Purpose	Full Value Estimate
Exchiption	v aruc	Tux Turpose	I dii value Estillate	Excliption	v aruc	Tax Turpose	Tull value Estillate

PROPERTY TAX	<u>ES</u>		% Change From	Taxable Assessed Value or Units	Rates per \$1000		
Taxing Purpose		Total Tax Levy	Prior Year		or per Unit	Tax Amount	
County Tax - 2014		974,852	6.0	139,000.00	8.311893	1,155.35	
Medicaid		572,071	-1.1	139,000.00	4.877657	677.99	
Town Tax - 2014		470,669	0.5	139,000.00	4.008312	557.16	
Arcade Fire	TOTAL	51,819	8.6	139,000.00	.610259	84.83	
If 65 or over, and this is your primary residence, you may be							
eligible for a Sr. Citizen exemption. You must apply by 3/1.							
For more information, call your assessor at 716/492-0961							

Property description(s): 14 06 04

PENALTY SCHEDULE	Penalty/Interest	<u>Amount</u>	Total Due
Due By: 01/31/2014	0.00	2,475.33	2,475.33
02/28/2014	24.75	2,475.33	2,500.08
03/31/2014	49.51	2,475.33	2.524.84

TOTAL TAXES DUE

\$2,475.33

Apply For Third Party Notification By: 12/15/2014

Taxes paid by _____CA CF

CHECK BOX [] AND RETURN ENTIRE BILL FOR RECEIPT

Bill No. 001301 2014 TOWN & COUNTY TAXES 044200 13.002-1-27.11 RECEIVER'S STUB Freedom Town of: Pay By: 01/31/2014 **Bank Code** 0.00 2,475.33 2,475.33 School: Yorkshire/pioneer 02/28/2014 24.75 2,475.33 2,500.08 Property Address: 11550 Brown School House Rd TOTAL TAXES DUE 03/31/2014 49.51 2,475.33 2,524.84 \$2,475.33

Wood Tracey J 11550 Brown Schoolhouse Rd Freedom, NY 14065



* For Fiscal Year 01/01/2014 to 12/31/2014

* Warrant Date 12/11/2013

Bill No. Sequence No.

001302

Page No.

1151 1 of 1

MAKE CHECKS PAYABLE TO:

Freedom Tax Collector 1188 Eagle Street POB 89 Sandusky, NY 14133

716-492-0961 ext 1

TO PAY IN PERSON

1188 Eagle St Mon 9:00AM-1PM Wed 1-4PM (Jan only)

Thurs 1-4PM (Jan only) & 6-9PM

Fri 9:00AM-1PM Sat 9:00AM - Noon

Wright Grant Wright Sally 11439 Route 98 Freedom, NY 14065

SWIS S/B/L ADDRESS & LEGAL DESCRIPTION & CK DIGIT

14.005-2-6 044200 Address: 11439 Rte 98 Town of: Freedom

Yorkshire/pioneer School:

NYS Tax & Finance School District Code:

81.900

100.00

81.900

210 - 1 Family Res Roll Sect. 1 **Parcel Dimensions:** 66.00 X 300.00

Account No.

Bank Code

Estimated State Aid:

CNTY 19,991,024

TOWN 101,000

PROPERTY TAXPAYER'S BILL OF RIGHTS

The Total Assessed Value of this property is:

The Uniform Percentage of Value used to establish assessments in your municipality was: The assessor estimates the Full Market Value of this property as of July 1, 2012 was:

If you feel your assessment is too high, you have the right to seek a reduction in the future. For further information, please talk to your assessor or go to www.cattco.org/real_property. Please note that the period for filing complaints

on the above assessment has passed.

For more information, call your assessor at 716/492-0961

Exemption	<u>Value</u>	Tax Purpose	Full Value Estimate	Exemption	Value	Tax Purpose	Full Value Estimate
------------------	--------------	-------------	---------------------	------------------	-------	-------------	---------------------

PROPERTY TA Taxing Purpose		Total Tax Levy	% Change From <u>Prior Year</u>	Taxable Assessed Value or Units	Rates per \$1000 or per Unit	Tax Amount
County Tax - 201	4	974,852	6.0	81,900.00	8.311893	680.74
Medicaid		572,071	-1.1	81,900.00	4.877657	399.48
Town Tax - 2014		470,669	0.5	81,900.00	4.008312	328.28
Arcade Fire	TOTAL	51,819	8.6	81,900.00	.610259	49.98
Light	TOTAL	2,500	0.0	81,900.00	.245637	20.12
If 65 or over, and this is your primary residence, you may be						
eligible for a Sr. C	itizen exemption	You must apply by 3/1				

Property description(s): 38 06 03

PENALTY SCHEDULE	renaity/interest	Amount	Total Due
Due By: 01/31/2014	0.00	1,478.60	1,478.60
02/28/2014	14.79	1,478.60	1,493.39
03/31/2014	29.57	1,478.60	1,508.17

TOTAL TAXES DUE

\$1,478.60

Apply For Third Party Notification By: 12/15/2014

CHECK BOX [] AND RETURN ENTIRE BILL FOR RECEIPT

Bill No. 001302 2014 TOWN & COUNTY TAXES 044200 RECEIVER'S STUB 14.005-2-6 Town of: Freedom Pay By: 01/31/2014 **Bank Code** 0.00 1.478.60 1,478.60 School: Yorkshire/pioneer 02/28/2014 14.79 1,478.60 1,493.39 Property Address: 11439 Rte 98 TOTAL TAXES DUE 03/31/2014 29.57 1,478.60 1,508.17 \$1,478.60

Wright Grant Wright Sally 11439 Route 98 Freedom, NY 14065



* For Fiscal Year 01/01/2014 to 12/31/2014

* Warrant Date 12/11/2013

Bill No. Sequence No.

001303

Page No.

1152 1 of 1

MAKE CHECKS PAYABLE TO:

Freedom Tax Collector 1188 Eagle Street POB 89 Sandusky, NY 14133

716-492-0961 ext 1

TO PAY IN PERSON

1188 Eagle St Mon 9:00AM-1PM

Wed 1-4PM (Jan only)

Thurs 1-4PM (Jan only) & 6-9PM

Fri 9:00AM-1PM Sat 9:00AM - Noon

Wright Joseph A Dobosz Holly 10777 Sandbank Rd Freedom, NY 14065-9757 SWIS S/B/L ADDRESS & LEGAL DESCRIPTION & CK DIGIT

14.003-1-19 044200

Address: 10777 Sandbank Rd

Town of: Freedom

School: Yorkshire/pioneer

NYS Tax & Finance School District Code:

142,000

100.00

142,000

240 - Rural res Roll Sect. 1 Parcel Acreage: 17.40

Account No. 0145

Bank Code

CNTY 19,991,024 **Estimated State Aid:**

TOWN 101,000

PROPERTY TAXPAYER'S BILL OF RIGHTS

The Total Assessed Value of this property is:

The Uniform Percentage of Value used to establish assessments in your municipality was:

The assessor estimates the Full Market Value of this property as of July 1, 2012 was:

If you feel your assessment is too high, you have the right to seek a reduction in the future. For further information, please talk to your assessor or go to www.cattco.org/real_property. Please note that the period for filing complaints on the above assessment has passed.

Value Tax Purpose Full Value Estimate Value Exemption Exemption Tax Purpose Full Value Estimate Cw_15_vet/ 12,000 COUNTY/TOWN 12,000

PROPERTY TAXE Taxing Purpose	<u>SS</u>	Total Tax Levy	% Change From <u>Prior Year</u>	Taxable Assessed Value or Units	Rates per \$1000 or per Unit	Tax Amount
County Tax - 2014		974,852	6.0	130,000.00	8.311893	1,080.55
Medicaid		572,071	-1.1	130,000.00	4.877657	634.10
Town Tax - 2014		470,669	0.5	130,000.00	4.008312	521.08
Famersville Fire	TOTAL	20,463	15.3	142,000.00	1.016363	144.32
If 65 or over, and this is your primary residence, you may be						

eligible for a Sr. Citizen exemption. You must apply by 3/1. For more information, call your assessor at 716/492-0961

Property description(s): 35 06 03

PENALTY SCHEDULE	Penalty/Interest	<u>Amount</u>	Total Due
Due By: 01/31/2014	0.00	2,380.05	2,380.05
02/28/2014	23.80	2,380.05	2,403.85
03/31/2014	47.60	2,380.05	2,427.65

TOTAL TAXES DUE

\$2,380.05

Apply For Third Party Notification By: 12/15/2014

CHECK BOX [] AND RETURN ENTIRE BILL FOR RECEIPT

2014 TOWN & COUNTY TAXES RECEIVER'S STUB

Pay By: 01/31/2014

0.00 2.380.05 02/28/2014 23.80 2,380.05 03/31/2014 47.60

2,380.05 2,403.85 2,380.05 2,427.65

Bill No. 001303 044200 14.003-1-19

Bank Code

TOTAL TAXES DUE

\$2,380.05

Wright Joseph A Dobosz Hollv 10777 Sandbank Rd Freedom, NY 14065-9757

Freedom

Yorkshire/pioneer

10777 Sandbank Rd

Town of:

School:



* For Fiscal Year 01/01/2014 to 12/31/2014

* Warrant Date 12/11/2013

Bill No. Sequence No.

001304

Page No.

1153 1 of 1

MAKE CHECKS PAYABLE TO:

Freedom Tax Collector 1188 Eagle Street POB 89 Sandusky, NY 14133

716-492-0961 ext 1

1188 Eagle St Mon 9:00AM-1PM Wed 1-4PM (Jan only) Thurs 1-4PM (Jan only) & 6-9PM

TO PAY IN PERSON

Fri 9:00AM-1PM Sat 9:00AM - Noon

Wulff Ricky L 6376 Abbott Rd

Franklinville, NY 14737

SWIS S/B/L ADDRESS & LEGAL DESCRIPTION & CK DIGIT

5.004-1-15.24 044200

Address: 11923 Woodbridge Rd

Town of: Freedom

School: Yorkshire/pioneer

NYS Tax & Finance School District Code:

52,500

100.00

433 - Auto body Roll Sect. 1 Parcel Acreage: 2.00

Account No.

Estimated State Aid:

Bank Code

CNTY 19,991,024

TOWN 101,000

PROPERTY TAXPAYER'S BILL OF RIGHTS

The Total Assessed Value of this property is:

The Uniform Percentage of Value used to establish assessments in your municipality was: The assessor estimates the Full Market Value of this property as of July 1, 2012 was:

52,500 If you feel your assessment is too high, you have the right to seek a reduction in the future. For further information, please talk to your assessor or go to www.cattco.org/real_property. Please note that the period for filing complaints

on the above assessment has passed.

Value Tax Purpose Full Value Estimate Value Exemption Exemption Tax Purpose Full Value Estimate

PROPERTY TAX Taxing Purpose	<u>KES</u>	Total Tax Levy	% Change From <u>Prior Year</u>	Taxable Assessed Value or Units	Rates per \$1000 or per Unit	Tax Amount
County Tax - 2014	ļ	974,852	6.0	52,500.00	8.311893	436.37
Medicaid		572,071	-1.1	52,500.00	4.877657	256.08
Town Tax - 2014		470,669	0.5	52,500.00	4.008312	210.44
Arcade Fire	TOTAL	51,819	8.6	52,500.00	.610259	32.04
If 65 or over and t	his is your prima	ry residence, you may be				

eligible for a Sr. Citizen exemption. You must apply by 3/1. For more information, call your assessor at 716/492-0961 Taxes from one or more prior levies remain due and owing as of

12/10/12. For payment information contact the County Treasurers

Office at 716/701-3296 or 716/938-2290.

CONTINUED FAILURE TO PAY ALL OF THE TAXES LEVIED AGAINST THE

PROPERTY WILL RESULT IN THE LOSS OF YOUR PROPERTY.

Property description(s): 16 06 04

Penalty/Interest	<u>Amount</u>	Total Due
0.00	934.93	934.93
9.35	934.93	944.28
18.70	934.93	953.63
	0.00 9.35	0.00 934.93 9.35 934.93

TOTAL TAXES DUE

\$934.93

001304

\$934.93

Apply For Third Party Notification By: 12/15/2014

CHECK BOX [] AND RETURN ENTIRE BILL FOR RECEIPT

2014 TOWN & COUNTY TAXES RECEIVER'S STUB

Pay By: 01/31/2014 0.00 934.93 934.93 02/28/2014 9.35 934.93 944.28 03/31/2014 18.70 934.93 953.63

** Prior Taxes Due **

044200 5.004-1-15.24

TOTAL TAXES DUE

Bill No.

Bank Code

Wulff Ricky L 6376 Abbott Rd Franklinville, NY 14737

Freedom

Yorkshire/pioneer

11923 Woodbridge Rd

Town of:

School:



* For Fiscal Year 01/01/2014 to 12/31/2014

* Warrant Date 12/11/2013

Bill No. Sequence No.

001306

Page No.

1154 1 of 1

MAKE CHECKS PAYABLE TO:

Freedom Tax Collector 1188 Eagle Street POB 89 Sandusky, NY 14133

716-492-0961 ext 1

TO PAY IN PERSON

1188 Eagle St Mon 9:00AM-1PM

Wed 1-4PM (Jan only)

Thurs 1-4PM (Jan only) & 6-9PM

Fri 9:00AM-1PM Sat 9:00AM - Noon

Wypij Michael F Wypij Anthony Patti Wostaszczyk PO Box 68

Yorkshire, NY 14173

SWIS S/B/L ADDRESS & LEGAL DESCRIPTION & CK DIGIT

14.019-1-3 044200

Address: 10664 Crystal Lake Rd

Town of: Freedom

School: Yorkshire/pioneer

NYS Tax & Finance School District Code:

78,800

100.00

78,800

210 - 1 Family Res Roll Sect. 1 **Parcel Dimensions:** 75.00 X 220.00

Account No.

Bank Code

Estimated State Aid:

CNTY 19,991,024

TOWN 101,000

PROPERTY TAXPAYER'S BILL OF RIGHTS

The Total Assessed Value of this property is:

The Uniform Percentage of Value used to establish assessments in your municipality was: The assessor estimates the Full Market Value of this property as of July 1, 2012 was:

If you feel your assessment is too high, you have the right to seek a reduction in the future. For further information, please talk to your assessor or go to www.cattco.org/real_property. Please note that the period for filing complaints

on the above assessment has passed.

For more information, call your assessor at 716/492-0961

Value Tax Purpose Full Value Estimate Value Exemption Exemption Tax Purpose Full Value Estimate

PROPERTY TAXES		% Change From	Taxable Assessed Value or Units	Rates per \$1000	
Taxing Purpose	Total Tax Levy	Prior Year		or per Unit	Tax Amount
County Tax - 2014	974,852	6.0	78,800.00	8.311893	654.98
Medicaid	572,071	-1.1	78,800.00	4.877657	384.36
Town Tax - 2014	470,669	0.5	78,800.00	4.008312	315.85
Famersville Fire TO	ΓAL 20,463	15.3	78,800.00	1.016363	80.09
If 65 or over, and this is your primary residence, you may be					
eligible for a Sr. Citizen exe	emption. You must apply by 3	3/1.			

Property description(s): 19 06 03

PENALTY SCHEDULE	renaity/interest	Amount	Total Due
Due By: 01/31/2014	0.00	1,435.28	1,435.28
02/28/2014	14.35	1,435.28	1,449.63
03/31/2014	28.71	1,435.28	1,463.99

TOTAL TAXES DUE

\$1,435.28

Apply For Third Party Notification By: 12/15/2014

CHECK BOX [] AND RETURN ENTIRE BILL FOR RECEIPT

Bill No. 2014 TOWN & COUNTY TAXES 001306 044200 RECEIVER'S STUB 14.019-1-3 Town of: Freedom Pay By: 01/31/2014 **Bank Code** 0.00 1,435.28 1,435.28 School: Yorkshire/pioneer 02/28/2014 14.35 1,435.28 1,449.63 Property Address: 10664 Crystal Lake Rd TOTAL TAXES DUE 03/31/2014 28.71 1,435.28 1,463.99 \$1,435.28

Wypij Michael F Wypij Anthony Patti Wostaszczyk PO Box 68 Yorkshire, NY 14173



* For Fiscal Year 01/01/2014 to 12/31/2014

* Warrant Date 12/11/2013

Bill No. Sequence No. Page No.

001307 1155

1 of 1

MAKE CHECKS PAYABLE TO:

Freedom Tax Collector 1188 Eagle Street POB 89 Sandusky, NY 14133

716-492-0961 ext 1

TO PAY IN PERSON

1188 Eagle St Mon 9:00AM-1PM Wed 1-4PM (Jan only)

Thurs 1-4PM (Jan only) & 6-9PM

Fri 9:00AM-1PM Sat 9:00AM - Noon

Yakam Denny L

11039 Marble Springs Rd Delevan, NY 14042

SWIS S/B/L ADDRESS & LEGAL DESCRIPTION & CK DIGIT

13.004-1-1.2 044200

Address: 11039 Marble Springs Rd

Town of: Freedom

School: Yorkshire/pioneer

NYS Tax & Finance School District Code:

240 - Rural res Roll Sect. 1

10.00

Parcel Acreage:

Account No.

Bank Code

Estimated State Aid:

CNTY 19,991,024

TOWN 101,000

PROPERTY TAXPAYER'S BILL OF RIGHTS

The Total Assessed Value of this property is:

110,000 The Uniform Percentage of Value used to establish assessments in your municipality was: 100.00 The assessor estimates the Full Market Value of this property as of July 1, 2012 was: 110,000

If you feel your assessment is too high, you have the right to seek a reduction in the future. For further information, please talk to your assessor or go to www.cattco.org/real_property. Please note that the period for filing complaints

on the above assessment has passed.

Exemption	<u>Value</u>	Tax Purpose	Full Value Estimate	Exemption	Value	Tax Purpose	Full Value Estimate
------------------	--------------	-------------	---------------------	------------------	-------	-------------	---------------------

PROPERTY TAX Taxing Purpose	<u>ES</u>	Total Tax Levy	% Change From Prior Year	Taxable Assessed Value or Units	Rates per \$1000 or per Unit	Tax Amount
Taxing Turposc		Total Tax Ecvy	11101 Icai		or per cint	1 ax Amount
County Tax - 2014		974,852	6.0	110,000.00	8.311893	914.31
Medicaid		572,071	-1.1	110,000.00	4.877657	536.54
Town Tax - 2014		470,669	0.5	110,000.00	4.008312	440.91
Delevan Fire	TOTAL	9,000	0.0	110,000.00	.386094	42.47
If 65 or over, and this is your primary residence, you may be						
eligible for a Sr. Cit	izen exemption.	You must apply by 3/1.				
For more information	on, call your ass	essor at 716/492-0961				

Property description(s): 27 07 04

LE <u>renaity/interest</u>	Amount	<u> 1 otai Due</u>
0.00	1,934.23	1,934.23
19.34	1,934.23	1,953.57
38.68	1,934.23	1,972.91
	0.00 19.34	0.00 1,934.23 19.34 1,934.23

TOTAL TAXES DUE

\$1,934.23

Apply For Third Party Notification By: 12/15/2014

CHECK BOX [] AND RETURN ENTIRE BILL FOR RECEIPT

Bill No. 001307 2014 TOWN & COUNTY TAXES 044200 13.004-1-1.2 RECEIVER'S STUB Freedom Town of: Pay By: 01/31/2014 **Bank Code** 0.00 1.934.23 1.934.23 School: Yorkshire/pioneer 02/28/2014 19.34 1,934.23 1,953.57 Property Address: TOTAL TAXES DUE 11039 Marble Springs Rd 03/31/2014 38.68 1,934.23 1,972.91 \$1,934.23

Yakam Denny L 11039 Marble Springs Rd Delevan, NY 14042



* For Fiscal Year 01/01/2014 to 12/31/2014

* Warrant Date 12/11/2013

Bill No. Sequence No.

001308

Page No.

1156 1 of 1

MAKE CHECKS PAYABLE TO:

Freedom Tax Collector 1188 Eagle Street POB 89 Sandusky, NY 14133

716-492-0961 ext 1

TO PAY IN PERSON

1188 Eagle St Mon 9:00AM-1PM Wed 1-4PM (Jan only)

Thurs 1-4PM (Jan only) & 6-9PM

Fri 9:00AM-1PM Sat 9:00AM - Noon

Yocum Lisa 11585 North Rd Freedom, NY 14065

SWIS S/B/L ADDRESS & LEGAL DESCRIPTION & CK DIGIT

14.002-1-2.2 044200 Address: North Rd Town of: Freedom

Yorkshire/pioneer School:

NYS Tax & Finance School District Code:

322 - Rural vac>10 Roll Sect. 1 14.55

Parcel Acreage: Account No. 1034

Bank Code

CNTY 19,991,024 **Estimated State Aid:**

25,000

100.00

25,000

TOWN 101,000

PROPERTY TAXPAYER'S BILL OF RIGHTS

The Total Assessed Value of this property is:

The Uniform Percentage of Value used to establish assessments in your municipality was: The assessor estimates the Full Market Value of this property as of July 1, 2012 was:

If you feel your assessment is too high, you have the right to seek a reduction in the future. For further information, please talk to your assessor or go to www.cattco.org/real_property. Please note that the period for filing complaints on the above assessment has passed.

Exemption	Value	Tax Purpose	Full Value Estimate	Exemption	Value	Tax Purpose	Full Value Estimate
Exchiption	v aruc	Tux Turpose	I dii value Estillate	Excliption	v aruc	Tax Turpose	Tull value Estillate

PROPERTY TAX	ES		% Change From	Taxable Assessed Value or Units	Rates per \$1000		
Taxing Purpose		Total Tax Levy	Prior Year		or per Unit	Tax Amount	
County Tax - 2014		974,852	6.0	25,000.00	8.311893	207.80	
Medicaid		572,071	-1.1	25,000.00	4.877657	121.94	
Town Tax - 2014		470,669	0.5	25,000.00	4.008312	100.21	
Arcade Fire	TOTAL	51,819	8.6	25,000.00	.610259	15.26	
If 65 or over, and th	If 65 or over, and this is your primary residence, you may be						
eligible for a Sr. Cit	tizen exemption	You must apply by 3/1.					
For more information	on, call your ass	essor at 716/492-0961					

Property description(s): 14/15 06 03

Penaity/Interest	<u>Amount</u>	<u> 1 otai Due</u>
0.00	445.21	445.21
4.45	445.21	449.66
8.90	445.21	454.11
	0.00 4.45	0.00 445.21 4.45 445.21

TOTAL TAXES DUE

\$445.21

Apply For Third Party Notification By: 12/15/2014

CHECK BOX [] AND RETURN ENTIRE BILL FOR RECEIPT

Bill No. 001308 2014 TOWN & COUNTY TAXES 044200 14.002-1-2.2 RECEIVER'S STUB Town of: Freedom Pay By: 01/31/2014 **Bank Code** 0.00 445.21 445.21 School: Yorkshire/pioneer 02/28/2014 4.45 445.21 449.66 Property Address: TOTAL TAXES DUE North Rd 03/31/2014 8.90 445.21 454.11 \$445.21

Yocum Lisa 11585 North Rd Freedom, NY 14065



* For Fiscal Year 01/01/2014 to 12/31/2014

* Warrant Date 12/11/2013

Bill No. Sequence No.

001309

Page No. 1 of 1

1157

MAKE CHECKS PAYABLE TO:

Freedom Tax Collector 1188 Eagle Street POB 89 Sandusky, NY 14133

716-492-0961 ext 1

TO PAY IN PERSON

1188 Eagle St Mon 9:00AM-1PM Wed 1-4PM (Jan only)

Thurs 1-4PM (Jan only) & 6-9PM

Fri 9:00AM-1PM Sat 9:00AM - Noon

Yocum Lisa 70 Freedom Rd Freedom, NY 14065

SWIS S/B/L ADDRESS & LEGAL DESCRIPTION & CK DIGIT

14.002-1-2.7 044200 Address: 11585 North Rd Town of: Freedom

Yorkshire/pioneer School:

NYS Tax & Finance School District Code:

89,900

100.00

89,900

270 - Mfg housing Roll Sect. 1 Parcel Acreage: 5.65

Account No.

Bank Code

Estimated State Aid:

CNTY 19,991,024

TOWN 101,000

PROPERTY TAXPAYER'S BILL OF RIGHTS

The Total Assessed Value of this property is:

The Uniform Percentage of Value used to establish assessments in your municipality was: The assessor estimates the Full Market Value of this property as of July 1, 2012 was:

If you feel your assessment is too high, you have the right to seek a reduction in the future. For further information, please talk to your assessor or go to www.cattco.org/real_property. Please note that the period for filing complaints

on the above assessment has passed.

For more information, call your assessor at 716/492-0961

Value Tax Purpose Full Value Estimate Value Exemption Exemption Tax Purpose Full Value Estimate

PROPERTY TAXE Taxing Purpose	<u>ES</u>	Total Tax Levy	% Change From <u>Prior Year</u>	Taxable Assessed Value or Units	Rates per \$1000 or per Unit	Tax Amount	
County Tax - 2014		974,852	6.0	89,900.00	8.311893	747.24	
Medicaid		572,071	-1.1	89,900.00	4.877657	438.50	
Town Tax - 2014		470,669	0.5	89,900.00	4.008312	360.35	
Arcade Fire	TOTAL	51,819	8.6	89,900.00	.610259	54.86	
If 65 or over, and the	If 65 or over, and this is your primary residence, you may be						
eligible for a Sr. Citizen exemption. You must apply by 3/1.							

Property description(s): 14/15 06 03

PENALTY SCHEDULE	Penaity/Interest	<u>Amount</u>	Total Due
Due By: 01/31/2014	0.00	1,600.95	1,600.95
02/28/2014	16.01	1,600.95	1,616.96
03/31/2014	32.02	1,600.95	1,632.97

TOTAL TAXES DUE

\$1,600.95

Apply For Third Party Notification By: 12/15/2014

Yorkshire/pioneer

11585 North Rd

CHECK BOX [] AND RETURN ENTIRE BILL FOR RECEIPT

2014 TOWN & COUNTY TAXES RECEIVER'S STUB Freedom

Pay By: 01/31/2014 0.00 1,600.95

1,600.95 02/28/2014 16.01 1,600.95 1,616.96 32.02 03/31/2014 1,600.95 1,632.97

Bill No. 001309 044200 14.002-1-2.7

Bank Code

TOTAL TAXES DUE

\$1,600.95

Yocum Lisa 70 Freedom Rd Freedom, NY 14065

Town of:

School:



* For Fiscal Year 01/01/2014 to 12/31/2014

* Warrant Date 12/11/2013

Bill No. Sequence No.

5.80

001310

Page No.

1158 1 of 1

MAKE CHECKS PAYABLE TO:

Freedom Tax Collector 1188 Eagle Street POB 89 Sandusky, NY 14133

716-492-0961 ext 1

TO PAY IN PERSON

1188 Eagle St Mon 9:00AM-1PM

Wed 1-4PM (Jan only)

Thurs 1-4PM (Jan only) & 6-9PM

Fri 9:00AM-1PM Sat 9:00AM - Noon

Yoder Andrew D Kossin Debra M 11756 Bixby Hill Rd Arcade, NY 14009

SWIS S/B/L ADDRESS & LEGAL DESCRIPTION & CK DIGIT

5.004-1-11.10 044200

Address: 11756 Bixby Hill Rd

Town of: Freedom

School: Yorkshire/pioneer

NYS Tax & Finance School District Code:

92,800

100.00

92,800

210 - 1 Family Res Roll Sect. 1

Parcel Acreage: Account No.

Bank Code

Estimated State Aid:

CNTY 19,991,024

TOWN 101,000

PROPERTY TAXPAYER'S BILL OF RIGHTS

The Total Assessed Value of this property is:

The Uniform Percentage of Value used to establish assessments in your municipality was:

The assessor estimates the Full Market Value of this property as of July 1, 2012 was:

If you feel your assessment is too high, you have the right to seek a reduction in the future. For further information, please talk to your assessor or go to www.cattco.org/real_property. Please note that the period for filing complaints

on the above assessment has passed.

For more information, call your assessor at 716/492-0961

Value Tax Purpose Full Value Estimate Value Exemption Exemption Tax Purpose Full Value Estimate

PROPERTY TAXES Taxing Purpose	<u>Total Tax Levy</u>	% Change From <u>Prior Year</u>	Taxable Assessed Value or Units	Rates per \$1000 or per Unit	Tax Amount		
County Tax - 2014	974,852	6.0	92,800.00	8.311893	771.34		
Medicaid	572,071	-1.1	92,800.00	4.877657	452.65		
Town Tax - 2014	470,669	0.5	92,800.00	4.008312	371.97		
Arcade Fire TO	OTAL 51,819	8.6	92,800.00	.610259	56.63		
If 65 or over, and this is y	If 65 or over, and this is your primary residence, you may be						
eligible for a Sr. Citizen exemption. You must apply by 3/1.							

Property description(s): 23/24 06 04

PENALTY SCHEDULE	Penalty/Interest	<u>Amount</u>	Total Due
Due By: 01/31/2014	0.00	1,652.59	1,652.59
02/28/2014	16.53	1,652.59	1,669.12
03/31/2014	33.05	1,652.59	1,685.64

TOTAL TAXES DUE

\$1,652.59

Apply For Third Party Notification By: 12/15/2014

11756 Bixby Hill Rd

CHECK BOX [] AND RETURN ENTIRE BILL FOR RECEIPT

2014 TOWN & COUNTY TAXES RECEIVER'S STUB Town of: Freedom Pay By: 01/31/2014 School: Yorkshire/pioneer

0.00 1.652.59 1.652.59 02/28/2014 16.53 1,652.59 1,669.12 03/31/2014 1,652.59 1,685.64 33.05

TOTAL TAXES DUE

044200 5.004-1-11.10

Bill No.

Bank Code

\$1,652.59

001310

Yoder Andrew D Kossin Debra M 11756 Bixby Hill Rd Arcade, NY 14009



* For Fiscal Year 01/01/2014 to 12/31/2014

* Warrant Date 12/11/2013

Bill No. Sequence No.

001311

Page No.

1159 1 of 1

MAKE CHECKS PAYABLE TO:

Freedom Tax Collector 1188 Eagle Street POB 89 Sandusky, NY 14133

716-492-0961 ext 1

TO PAY IN PERSON

1188 Eagle St Mon 9:00AM-1PM

Wed 1-4PM (Jan only)

Thurs 1-4PM (Jan only) & 6-9PM

Fri 9:00AM-1PM Sat 9:00AM - Noon

Young Patricia D PO Box 124 Sandusky, NY 14133

SWIS S/B/L ADDRESS & LEGAL DESCRIPTION & CK DIGIT

14.005-1-7 044200 Address: 1502 Cheney Rd

Town of: Freedom

School: Yorkshire/pioneer

NYS Tax & Finance School District Code:

15,800

100.00

15.800

270 - Mfg housing Roll Sect. 1 **Parcel Dimensions:** 75.00 X 120.80

Account No.

Bank Code

Estimated State Aid:

CNTY 19,991,024

TOWN 101,000

PROPERTY TAXPAYER'S BILL OF RIGHTS

The Total Assessed Value of this property is:

The Uniform Percentage of Value used to establish assessments in your municipality was:

The assessor estimates the Full Market Value of this property as of July 1, 2012 was:

If you feel your assessment is too high, you have the right to seek a reduction in the future. For further information, please talk to your assessor or go to www.cattco.org/real_property. Please note that the period for filing complaints

on the above assessment has passed.

For more information, call your assessor at 716/492-0961

Exemption	<u>Value</u> <u>Tax Purpose</u>	Full Value Estimate	<u>Exemption</u>	<u>Value</u> <u>Tax Purpose</u>	Full Value Estimate
Aged C/t	7,900 COUNTY	7,900	Aged C/t	7,900 TOWN	7,900

PROPERTY TA Taxing Purpose		Total Tax Levy	% Change From <u>Prior Year</u>	Taxable Assessed Value or Units	Rates per \$1000 or per Unit	Tax Amount
County Tax - 201	4	974,852	6.0	7,900.00	8.311893	65.66
Medicaid		572,071	-1.1	7,900.00	4.877657	38.53
Town Tax - 2014		470,669	0.5	7,900.00	4.008312	31.67
Arcade Fire	TOTAL	51,819	8.6	15,800.00	.610259	9.64
Light	TOTAL	2,500	0.0	15,800.00	.245637	3.88
If 65 or over, and	this is your prima	ry residence, you may be				
eligible for a Sr. (itizen exemption	You must apply by 3/1				

Property description(s): 38 06 03

PENALTY SCHEDULE	Penaity/Interest	<u>Amount</u>	Total Due
Due By: 01/31/2014	0.00	149.38	149.38
02/28/2014	1.49	149.38	150.87
03/31/2014	2.99	149.38	152.37

TOTAL TAXES DUE

\$149.38

Apply For Third Party Notification By: 12/15/2014

CHECK BOX [] AND RETURN ENTIRE BILL FOR RECEIPT

Bill No. 001311 2014 TOWN & COUNTY TAXES 044200 14.005-1-7 RECEIVER'S STUB Freedom Town of: Pay By: 01/31/2014 **Bank Code** 0.00 149.38 149.38 School: Yorkshire/pioneer 02/28/2014 1.49 149.38 150.87 Property Address: 1502 Cheney Rd TOTAL TAXES DUE 03/31/2014 2.99 149.38 152.37 \$149.38

Young Patricia D PO Box 124 Sandusky, NY 14133



* For Fiscal Year 01/01/2014 to 12/31/2014

* Warrant Date 12/11/2013

Bill No. Sequence No.

001312 1160

Page No.

1 of 1

MAKE CHECKS PAYABLE TO:

Freedom Tax Collector 1188 Eagle Street POB 89 Sandusky, NY 14133

716-492-0961 ext 1

TO PAY IN PERSON

1188 Eagle St Mon 9:00AM-1PM Wed 1-4PM (Jan only)

Thurs 1-4PM (Jan only) & 6-9PM

Fri 9:00AM-1PM Sat 9:00AM - Noon

Zdrojewski Frank Zdrojewski Judith 1812 Edmunds Rd Freedom, NY 14065

SWIS S/B/L ADDRESS & LEGAL DESCRIPTION & CK DIGIT

13.004-1-6.8 044200

Address: 1812 Edmunds Rd

Town of: Freedom

Yorkshire/pioneer School:

NYS Tax & Finance School District Code:

19,200

100.00

19,200

270 - Mfg housing Roll Sect. 1 **Parcel Dimensions:** 100.00 X 425.00

Account No.

Estimated State Aid:

Bank Code

CNTY 19,991,024

TOWN 101,000

PROPERTY TAXPAYER'S BILL OF RIGHTS

The Total Assessed Value of this property is:

For more information, call your assessor at 716/492-0961

The Uniform Percentage of Value used to establish assessments in your municipality was:

The assessor estimates the Full Market Value of this property as of July 1, 2012 was: If you feel your assessment is too high, you have the right to seek a reduction in the future. For further information,

please talk to your assessor or go to www.cattco.org/real_property. Please note that the period for filing complaints on the above assessment has passed.

Value Tax Purpose Full Value Estimate Value Exemption Exemption Tax Purpose Full Value Estimate

PROPERTY TAXI	ES		% Change From	Taxable Assessed Value or Units	Rates per \$1000	
Taxing Purpose		Total Tax Levy	Prior Year	Tunusci i zisesseu Vuitue or einius	or per Unit	Tax Amount
County Tax - 2014		974,852	6.0	19,200.00	8.311893	159.59
Medicaid		572,071	-1.1	19,200.00	4.877657	93.65
Town Tax - 2014		470,669	0.5	19,200.00	4.008312	76.96
Arcade Fire	TOTAL	51,819	8.6	19,200.00	.610259	11.72
If 65 or over, and this is your primary residence, you may be						
eligible for a Sr. Citizen exemption. You must apply by 3/1.						

Property description(s): 12 06 04

Penalty/Interest	<u>Amount</u>	Total Due
0.00	341.92	341.92
3.42	341.92	345.34
6.84	341.92	348.76
	0.00 3.42	0.00 341.92 3.42 341.92

TOTAL TAXES DUE

\$341.92

Apply For Third Party Notification By: 12/15/2014

CHECK BOX [] AND RETURN ENTIRE BILL FOR RECEIPT

Bill No. 2014 TOWN & COUNTY TAXES 001312 044200 13.004-1-6.8 RECEIVER'S STUB Town of: Freedom 341.92 Bank Code Pay By: 01/31/2014 0.00 341.92 School: Yorkshire/pioneer 02/28/2014 3.42 341.92 345.34 Property Address: 1812 Edmunds Rd TOTAL TAXES DUE 348.76 03/31/2014 341.92 6.84 \$341.92

Zdrojewski Frank Zdrojewski Judith 1812 Edmunds Rd Freedom, NY 14065



* For Fiscal Year 01/01/2014 to 12/31/2014

* Warrant Date 12/11/2013

Bill No. Sequence No.

001313

Page No.

1161 1 of 1

MAKE CHECKS PAYABLE TO:

Freedom Tax Collector 1188 Eagle Street POB 89 Sandusky, NY 14133

716-492-0961 ext 1

TO PAY IN PERSON

1188 Eagle St Mon 9:00AM-1PM

Wed 1-4PM (Jan only)

Thurs 1-4PM (Jan only) & 6-9PM

Fri 9:00AM-1PM Sat 9:00AM - Noon

Zdrojewski Henrietta F

PO Box 104

Sandusky, NY 14133

SWIS S/B/L ADDRESS & LEGAL DESCRIPTION & CK DIGIT

14.005-1-45.2 044200

Address: 1358 Eagle St Town of: Freedom

School: Yorkshire/pioneer

NYS Tax & Finance School District Code:

210 - 1 Family Res Roll Sect. 1 112.00 X 142.00

Parcel Dimensions:

61,500

100.00

61.500

Account No.

Bank Code

Estimated State Aid:

CNTY 19,991,024

TOWN 101,000

PROPERTY TAXPAYER'S BILL OF RIGHTS

The Total Assessed Value of this property is:

The Uniform Percentage of Value used to establish assessments in your municipality was: The assessor estimates the Full Market Value of this property as of July 1, 2012 was:

If you feel your assessment is too high, you have the right to seek a reduction in the future. For further information,

please talk to your assessor or go to www.cattco.org/real_property. Please note that the period for filing complaints on the above assessment has passed.

For more information, call your assessor at 716/492-0961

Exemption	<u>Value</u> <u>Tax Purpose</u>	Full Value Estimate	<u>Exemption</u>	<u>Value</u> <u>Tax Purpose</u>	Full Value Estimate
Aged C/t	30,750 COUNTY	30,750	Aged C/t	30,750 TOWN	30,750

PROPERTY TAX Taxing Purpose	KES	Total Tax Levy	% Change From <u>Prior Year</u>	Taxable Assessed Value or Units	Rates per \$1000 or per Unit	Tax Amount
County Tax - 2014	1	974,852	6.0	30,750.00	8.311893	255.59
Medicaid		572,071	-1.1	30,750.00	4.877657	149.99
Town Tax - 2014		470,669	0.5	30,750.00	4.008312	123.26
Arcade Fire	TOTAL	51,819	8.6	61,500.00	.610259	37.53
Light	TOTAL	2,500	0.0	61,500.00	.245637	15.11
If 65 or over, and this is your primary residence, you may be						
eligible for a Sr. Citizen exemption. You must apply by 3/1.						

Property description(s): 38 06 03

PENALTY SCHEDULE	Penalty/Interest	Amount	Total Due	
Due By: 01/31/2014	0.00	581.48	581.48	
02/28/2014	5.81	581.48	587.29	
03/31/2014	11.63	581.48	593.11	

TOTAL TAXES DUE

\$581.48

Apply For Third Party Notification By: 12/15/2014

CHECK BOX [] AND RETURN ENTIRE BILL FOR RECEIPT

Bill No. 001313 2014 TOWN & COUNTY TAXES 044200 14.005-1-45.2 RECEIVER'S STUB Freedom Town of: Pay By: 01/31/2014 **Bank Code** 0.00 581.48 581.48 School: Yorkshire/pioneer 02/28/2014 5.81 581.48 587.29 Property Address: TOTAL TAXES DUE 1358 Eagle St 03/31/2014 581.48 593.11 11.63 \$581.48

Zdrojewski Henrietta F PO Box 104 Sandusky, NY 14133



* For Fiscal Year 01/01/2014 to 12/31/2014

* Warrant Date 12/11/2013

Bill No. Sequence No.

001314 1162

Page No. 1 of 1

MAKE CHECKS PAYABLE TO:

Freedom Tax Collector 1188 Eagle Street POB 89 Sandusky, NY 14133

716-492-0961 ext 1

TO PAY IN PERSON

1188 Eagle St Mon 9:00AM-1PM

Wed 1-4PM (Jan only)

Thurs 1-4PM (Jan only) & 6-9PM

Fri 9:00AM-1PM Sat 9:00AM - Noon

Ziegler Florence M 614 W Main St Rr 1 Arcade, NY 14009

SWIS S/B/L ADDRESS & LEGAL DESCRIPTION & CK DIGIT

044200 5.004-1-1

Address: Bixby Hill Rd Town of: Freedom

School: Yorkshire/pioneer

NYS Tax & Finance School District Code:

48,000

100.00

48,000

105 - Vac farmland Roll Sect. 1

Parcel Acreage:

50.62

Account No.

Bank Code

Estimated State Aid:

CNTY 19,991,024

TOWN 101,000

PROPERTY TAXPAYER'S BILL OF RIGHTS

The Total Assessed Value of this property is:

The Uniform Percentage of Value used to establish assessments in your municipality was:

The assessor estimates the Full Market Value of this property as of July 1, 2012 was:

If you feel your assessment is too high, you have the right to seek a reduction in the future. For further information, please talk to your assessor or go to www.cattco.org/real_property. Please note that the period for filing complaints

on the above assessment has passed.

For more information, call your assessor at 716/492-0961

Value Tax Purpose Full Value Estimate Value Exemption Exemption Tax Purpose Full Value Estimate

PROPERTY TAX	ŒS.		% Change From	Taxable Assessed Value or Units	Rates per \$1000	
Taxing Purpose		Total Tax Levy	Prior Year		or per Unit	Tax Amount
County Tax - 2014		974,852	6.0	48,000.00	8.311893	398.97
Medicaid		572,071	-1.1	48,000.00	4.877657	234.13
Town Tax - 2014		470,669	0.5	48,000.00	4.008312	192.40
Arcade Fire	TOTAL	51,819	8.6	48,000.00	.610259	29.29
If 65 or over, and this is your primary residence, you may be						
eligible for a Sr. Citizen exemption. You must apply by 3/1.						

Property description(s): 30 06 04

Penalty/Interest	<u>Amount</u>	<u> 1 otai Due</u>
0.00	854.79	854.79
8.55	854.79	863.34
17.10	854.79	871.89
	0.00 8.55	0.00 854.79 8.55 854.79

TOTAL TAXES DUE

\$854.79

Apply For Third Party Notification By: 12/15/2014

CHECK BOX [] AND RETURN ENTIRE BILL FOR RECEIPT

Bill No. 2014 TOWN & COUNTY TAXES 001314 RECEIVER'S STUB 044200 5.004-1-1 Freedom Town of: Pay By: 01/31/2014 **Bank Code** 0.00 854.79 854.79 School: Yorkshire/pioneer 02/28/2014 8.55 854.79 863.34 Property Address: Bixby Hill Rd TOTAL TAXES DUE 03/31/2014 17.10 854.79 871.89 \$854.79

Ziegler Florence M 614 W Main St Rr 1 Arcade, NY 14009



* For Fiscal Year 01/01/2014 to 12/31/2014

* Warrant Date 12/11/2013

Bill No. Sequence No.

28.75

001315 1163

Page No.

1 of 1

MAKE CHECKS PAYABLE TO:

Freedom Tax Collector 1188 Eagle Street POB 89 Sandusky, NY 14133

716-492-0961 ext 1

TO PAY IN PERSON

1188 Eagle St Mon 9:00AM-1PM

Wed 1-4PM (Jan only)

Thurs 1-4PM (Jan only) & 6-9PM

Fri 9:00AM-1PM Sat 9:00AM - Noon

Zielenieski Farms, Inc. 7722 Hiram Rd Arcade, NY 14009

SWIS S/B/L ADDRESS & LEGAL DESCRIPTION & CK DIGIT

6.003-5-16.1 044200

Address: Eagle St Town of: Freedom

School: Yorkshire/pioneer

NYS Tax & Finance School District Code:

62,800

100.00

260 - Seasonal res Roll Sect. 1

Parcel Acreage: Account No. 0125

Estimated State Aid:

Bank Code

CNTY 19,991,024

TOWN 101,000

PROPERTY TAXPAYER'S BILL OF RIGHTS

The Total Assessed Value of this property is:

The Uniform Percentage of Value used to establish assessments in your municipality was:

The assessor estimates the Full Market Value of this property as of July 1, 2012 was: 62,800 If you feel your assessment is too high, you have the right to seek a reduction in the future. For further information, please talk to your assessor or go to www.cattco.org/real_property. Please note that the period for filing complaints

on the above assessment has passed.

	I					
Exemption	<u>Value</u> <u>Tax Purpose</u> <u>I</u>	Full Value Estimate	Exemption	Value	Tax Purpose	Full Value Estimate
Ag Distout	5,190 CO/TOWN/SCH	5,190				

PROPERTY TAXE Taxing Purpose	<u>ΕS</u>	Total Tax Levy	% Change From <u>Prior Year</u>	Taxable Assessed Value or Units	Rates per \$1000 or per Unit	Tax Amount
County Tax - 2014		974,852	6.0	57,610.00	8.311893	478.85
Medicaid		572,071	-1.1	57,610.00	4.877657	281.00
Town Tax - 2014		470,669	0.5	57,610.00	4.008312	230.92
Arcade Fire	TOTAL	51,819	8.6	62,800.00	.610259	38.32
If 65 or over, and this is your primary residence, you may be						
eligible for a Sr. Citizen exemption. You must apply by 3/1.						

MAY BE SUBJECT TO PAYMENT UNDER AG DIST LAW UNTIL 2020

For more information, call your assessor at 716/492-0961

Property description(s): 31 06 03

PENALTY SCHEDULE	Penaity/Interest	Amount	Total Due
Due By: 01/31/2014	0.00	1,029.09	1,029.09
02/28/2014	10.29	1,029.09	1,039.38
03/31/2014	20.58	1,029.09	1,049.67

TOTAL TAXES DUE

\$1,029.09

001315

Apply For Third Party Notification By: 12/15/2014

CHECK BOX [] AND RETURN ENTIRE BILL FOR RECEIPT

2014 TOWN & COUNTY TAXES RECEIVER'S STUB Town of: Freedom School: Yorkshire/pioneer

Pay By: 01/31/2014 0.00 1.029.09 1.029.09 02/28/2014 10.29 1,029.09 1,039.38 03/31/2014 20.58 1,029.09 1,049.67

TOTAL TAXES DUE \$1,029.09

044200 6.003-5-16.1

Bill No.

Bank Code

Zielenieski Farms, Inc. 7722 Hiram Rd Arcade, NY 14009

Eagle St



* For Fiscal Year 01/01/2014 to 12/31/2014

* Warrant Date 12/11/2013

Bill No. Sequence No.

001316 1164

Page No.

1 of 1

MAKE CHECKS PAYABLE TO:

Freedom Tax Collector 1188 Eagle Street POB 89 Sandusky, NY 14133

716-492-0961 ext 1

TO PAY IN PERSON

1188 Eagle St Mon 9:00AM-1PM

Wed 1-4PM (Jan only)

Thurs 1-4PM (Jan only) & 6-9PM

Fri 9:00AM-1PM Sat 9:00AM - Noon

Zientek Anthony Zientek Deborah

11822 Brown School House

Freedom, NY 14065

SWIS S/B/L ADDRESS & LEGAL DESCRIPTION & CK DIGIT

5.004-1-17 044200

11822 Brown School House Rd Address:

Town of: Freedom

School: Yorkshire/pioneer

NYS Tax & Finance School District Code:

314 - Rural vac<10 Roll Sect. 1

Parcel Acreage: 3.57

Account No.

Bank Code

CNTY 19,991,024 **Estimated State Aid:** 12,400

100.00

12,400

TOWN 101,000

PROPERTY TAXPAYER'S BILL OF RIGHTS

The Total Assessed Value of this property is:

The Uniform Percentage of Value used to establish assessments in your municipality was: The assessor estimates the Full Market Value of this property as of July 1, 2012 was:

If you feel your assessment is too high, you have the right to seek a reduction in the future. For further information, please talk to your assessor or go to www.cattco.org/real_property. Please note that the period for filing complaints

on the above assessment has passed.

For more information, call your assessor at 716/492-0961

Value Tax Purpose Full Value Estimate Value Exemption Exemption Tax Purpose Full Value Estimate

PROPERTY TAX Taxing Purpose	<u>ES</u>	Total Tax Levy	% Change From <u>Prior Year</u>	Taxable Assessed Value or Units	Rates per \$1000 or per Unit	Tax Amount
County Tax - 2014		974,852	6.0	12,400.00	8.311893	103.07
Medicaid		572,071	-1.1	12,400.00	4.877657	60.48
Town Tax - 2014		470,669	0.5	12,400.00	4.008312	49.70
Arcade Fire	TOTAL	51,819	8.6	12,400.00	.610259	7.57
If 65 or over, and this is your primary residence, you may be						
eligible for a Sr. Cit	tizen exemption.	You must apply by 3/1.				

Property description(s): 07/15 06 04

PENALTY SCHEDULE	Penalty/Interest	Amount	Total Due	
Due By: 01/31/2014	0.00	220.82	220.82	
02/28/2014	2.21	220.82	223.03	
03/31/2014	4.42	220.82	225.24	

TOTAL TAXES DUE

\$220.82

Apply For Third Party Notification By: 12/15/2014

CHECK BOX [] AND RETURN ENTIRE BILL FOR RECEIPT

Bill No. 2014 TOWN & COUNTY TAXES 001316 044200 RECEIVER'S STUB 5.004-1-17 Freedom Town of: Pay By: 01/31/2014 **Bank Code** 0.00 220.82 220.82 School: Yorkshire/pioneer 02/28/2014 2.21 220.82 223.03 Property Address: 11822 Brown School House Rd TOTAL TAXES DUE 03/31/2014 4.42 220.82 225.24 \$220.82

Zientek Anthony Zientek Deborah 11822 Brown School House Freedom, NY 14065



* For Fiscal Year 01/01/2014 to 12/31/2014

* Warrant Date 12/11/2013

Bill No. Sequence No.

001317 1165

Page No.

1 of 1

MAKE CHECKS PAYABLE TO:

Freedom Tax Collector 1188 Eagle Street POB 89 Sandusky, NY 14133

716-492-0961 ext 1

TO PAY IN PERSON

1188 Eagle St Mon 9:00AM-1PM Wed 1-4PM (Jan only)

Thurs 1-4PM (Jan only) & 6-9PM

Fri 9:00AM-1PM Sat 9:00AM - Noon

Zientek Anthony Zientek Deborah

11822 Brown School House Freedom, NY 14065

SWIS S/B/L ADDRESS & LEGAL DESCRIPTION & CK DIGIT

6.003-1-32 044200

11822 Brown School House Rd Address:

Town of: Freedom

Yorkshire/pioneer School:

NYS Tax & Finance School District Code:

182,400

100.00

210 - 1 Family Res Roll Sect. 1

Parcel Acreage: 7.60

Account No.

Bank Code

Estimated State Aid:

CNTY 19,991,024

TOWN 101,000

PROPERTY TAXPAYER'S BILL OF RIGHTS

The Total Assessed Value of this property is:

For more information, call your assessor at 716/492-0961

The Uniform Percentage of Value used to establish assessments in your municipality was:

The assessor estimates the Full Market Value of this property as of July 1, 2012 was: 182,400 If you feel your assessment is too high, you have the right to seek a reduction in the future. For further information,

please talk to your assessor or go to www.cattco.org/real_property. Please note that the period for filing complaints on the above assessment has passed.

Value Tax Purpose Full Value Estimate Value Exemption Exemption Tax Purpose Full Value Estimate

PROPERTY TAXES <u>Taxing Purpose</u>		Total Tax Levy	% Change From <u>Prior Year</u>	Taxable Assessed Value or Units	Rates per \$1000 or per Unit	Tax Amount
County Tax - 2014		974,852	6.0	182,400.00	8.311893	1,516.09
Medicaid		572,071	-1.1	182,400.00	4.877657	889.68
Town Tax - 2014		470,669	0.5	182,400.00	4.008312	731.12
Arcade Fire	TOTAL	51,819	8.6	182,400.00	.610259	111.31
If 65 or over, and this i	is your prima	ry residence, you may be				
eligible for a Sr. Citize	n exemption.	You must apply by 3/1.				

Property description(s): 07 06 04

, TO
3
5
3

TAL TAXES DUE

\$3,248.20

Apply For Third Party Notification By: 12/15/2014

CHECK BOX [] AND RETURN ENTIRE BILL FOR RECEIPT

Bill No. 001317 2014 TOWN & COUNTY TAXES 044200 RECEIVER'S STUB 6.003-1-32 Town of: Freedom Pay By: 01/31/2014 **Bank Code** 0.00 3,248,20 3,248.20 School: Yorkshire/pioneer 02/28/2014 32.48 3,248.20 3,280.68 Property Address: 11822 Brown School House Rd TOTAL TAXES DUE 03/31/2014 64.96 3,248.20 3,313.16 \$3,248.20

Zientek Anthony Zientek Deborah 11822 Brown School House Freedom, NY 14065



* For Fiscal Year 01/01/2014 to 12/31/2014

* Warrant Date 12/11/2013

Bill No. Sequence No.

001318 1166

Page No.

1 of 1

MAKE CHECKS PAYABLE TO:

Freedom Tax Collector 1188 Eagle Street POB 89 Sandusky, NY 14133

716-492-0961 ext 1

TO PAY IN PERSON

1188 Eagle St Mon 9:00AM-1PM Wed 1-4PM (Jan only)

Thurs 1-4PM (Jan only) & 6-9PM

Fri 9:00AM-1PM Sat 9:00AM - Noon

Zientek Anthony H Zientek Deborah

11822 Brown Schoolhouse Freedom, NY 14065

SWIS S/B/L ADDRESS & LEGAL DESCRIPTION & CK DIGIT

13.002-1-25.2 044200

Address: Co Rd 73 (California Rd)

Town of: Freedom

School: Yorkshire/pioneer

NYS Tax & Finance School District Code:

322 - Rural vac>10 Roll Sect. 1

Parcel Acreage: 35.60

Account No.

Value

Bank Code

CNTY 19,991,024 **Estimated State Aid:** 39,300

Tax Purpose

TOWN 101,000

Full Value Estimate

The Total Assessed Value of this property is:

The Uniform Percentage of Value used to establish assessments in your municipality was: 100.00 The assessor estimates the Full Market Value of this property as of July 1, 2012 was: 39,300

Full Value Estimate

If you feel your assessment is too high, you have the right to seek a reduction in the future. For further information, please talk to your assessor or go to www.cattco.org/real_property. Please note that the period for filing complaints on the above assessment has passed.

Value Tax Purpose Exemption

For more information, call your assessor at 716/492-0961

PROPERTY TAXPAYER'S BILL OF RIGHTS

PROPERTY TAX Taxing Purpose	<u>ES</u>	Total Tax Levy	% Change From <u>Prior Year</u>	Taxable Assessed Value or Units	Rates per \$1000 or per Unit	Tax Amount
County Tax - 2014		974,852	6.0	39,300.00	8.311893	326.66
Medicaid		572,071	-1.1	39,300.00	4.877657	191.69
Town Tax - 2014		470,669	0.5	39,300.00	4.008312	157.53
Delevan Fire	TOTAL	9,000	0.0	39,300.00	.386094	15.17
If 65 or over, and this is your primary residence, you may be						
eligible for a Sr. Cit	tizen exemption.	You must apply by 3/1.				

Property description(s): 29 6 4

PENALTY SCHEDUI	E Penaity/Interest	<u>Amount</u>	Total Due
Due By: 01/31/2014	0.00	691.05	691.05
02/28/2014	6.91	691.05	697.96
03/31/2014	13.82	691.05	704.87

TOTAL TAXES DUE

Exemption

\$691.05

Apply For Third Party Notification By: 12/15/2014

CHECK BOX [] AND RETURN ENTIRE BILL FOR RECEIPT

Bill No. 001318 2014 TOWN & COUNTY TAXES 044200 13.002-1-25.2 RECEIVER'S STUB Town of: Freedom 691.05 Bank Code Pay By: 01/31/2014 0.00 691.05 School: Yorkshire/pioneer 02/28/2014 6.91 691.05 697.96 Property Address: Co Rd 73 (California Rd) TOTAL TAXES DUE 03/31/2014 13.82 691.05 704.87 \$691.05

Zientek Anthony H Zientek Deborah 11822 Brown Schoolhouse Freedom, NY 14065



* For Fiscal Year 01/01/2014 to 12/31/2014

* Warrant Date 12/11/2013

Bill No. Sequence No.

1.63

001320

Page No.

1167 1 of 1

MAKE CHECKS PAYABLE TO:

Freedom Tax Collector 1188 Eagle Street POB 89 Sandusky, NY 14133

716-492-0961 ext 1

TO PAY IN PERSON

1188 Eagle St Mon 9:00AM-1PM

Wed 1-4PM (Jan only)

Thurs 1-4PM (Jan only) & 6-9PM

Fri 9:00AM-1PM Sat 9:00AM - Noon

Zimmer Philip W 10626 Maple Grove Rd Freedom, NY 14065

SWIS S/B/L ADDRESS & LEGAL DESCRIPTION & CK DIGIT

14.003-1-23 044200

Address: 10626 Maple Grove Rd

Town of: Freedom

School: Yorkshire/pioneer

NYS Tax & Finance School District Code:

158,000

100.00

210 - 1 Family Res Roll Sect. 1

Parcel Acreage: Account No.

Estimated State Aid:

Bank Code

CNTY 19,991,024

TOWN 101,000

PROPERTY TAXPAYER'S BILL OF RIGHTS

The Total Assessed Value of this property is:

The Uniform Percentage of Value used to establish assessments in your municipality was:

The assessor estimates the Full Market Value of this property as of July 1, 2012 was: 158,000 If you feel your assessment is too high, you have the right to seek a reduction in the future. For further information, please talk to your assessor or go to www.cattco.org/real_property. Please note that the period for filing complaints

on the above assessment has passed.

For more information, call your assessor at 716/492-0961

Value Tax Purpose Full Value Estimate Value Exemption Exemption Tax Purpose Full Value Estimate

PROPERTY TAX Taxing Purpose	<u>ES</u>	Total Tax Levy	% Change From <u>Prior Year</u>	Taxable Assessed Value or Units	Rates per \$1000 or per Unit	Tax Amount		
County Tax - 2014		974,852	6.0	158,000.00	8.311893	1,313.28		
Medicaid		572,071	-1.1	158,000.00	4.877657	770.67		
Town Tax - 2014		470,669	0.5	158,000.00	4.008312	633.31		
Arcade Fire	TOTAL	51,819	8.6	158,000.00	.610259	96.42		
If 65 or over, and this is your primary residence, you may be								
eligible for a Sr. Cit	eligible for a Sr. Citizen exemption. You must apply by 3/1.							

Property description(s): 35 06 03

Penalty/Interest	Amount	<u> 1 otal Due</u>
0.00	2,813.68	2,813.68
28.14	2,813.68	2,841.82
56.27	2,813.68	2,869.95
	0.00 28.14	0.00 2,813.68 28.14 2,813.68

TOTAL TAXES DUE

\$2,813.68

Apply For Third Party Notification By: 12/15/2014

CHECK BOX [] AND RETURN ENTIRE BILL FOR RECEIPT

Bill No. 2014 TOWN & COUNTY TAXES 001320 044200 RECEIVER'S STUB 14.003-1-23 Town of: Freedom Pay By: 01/31/2014 **Bank Code** 0.00 2.813.68 2.813.68 School: Yorkshire/pioneer 02/28/2014 28.14 2,813.68 2,841.82 Property Address: TOTAL TAXES DUE 10626 Maple Grove Rd 03/31/2014 2,813.68 2,869.95 56.27 \$2,813.68

Zimmer Philip W 10626 Maple Grove Rd Freedom, NY 14065



* For Fiscal Year 01/01/2014 to 12/31/2014

* Warrant Date 12/11/2013

Bill No. Sequence No.

001321

Page No.

1168

1 of 1

MAKE CHECKS PAYABLE TO:

Freedom Tax Collector 1188 Eagle Street POB 89 Sandusky, NY 14133

716-492-0961 ext 1

TO PAY IN PERSON

1188 Eagle St Mon 9:00AM-1PM Wed 1-4PM (Jan only)

Thurs 1-4PM (Jan only) & 6-9PM

Fri 9:00AM-1PM

Sat 9:00AM - Noon

Zimpfer Elmer E Zimpfer Gail J

10815 E County Line Rd Freedom, NY 14065-9754 SWIS S/B/L ADDRESS & LEGAL DESCRIPTION & CK DIGIT

14.004-1-15.2 044200

Address: 10815 Tower / East Co. Line Rd

Town of: Freedom

School: Yorkshire/pioneer

NYS Tax & Finance School District Code:

21,900

100.00

270 - Mfg housing Roll Sect. 1

Parcel Acreage: 4.85

Account No.

Bank Code

CNTY 19,991,024 **Estimated State Aid:**

TOWN 101,000

PROPERTY TAXPAYER'S BILL OF RIGHTS

The Total Assessed Value of this property is:

The Uniform Percentage of Value used to establish assessments in your municipality was:

The assessor estimates the Full Market Value of this property as of July 1, 2012 was:

21,900 If you feel your assessment is too high, you have the right to seek a reduction in the future. For further information, please talk to your assessor or go to www.cattco.org/real_property. Please note that the period for filing complaints

on the above assessment has passed.

Exemption	Value Tax Purpose	Full Value Estimate	<u>Exemption</u>	<u>Value</u> <u>Tax Purpose</u>	Full Value Estimate
Aged C/t	5,475 COUNTY	5,475	Aged C/t	5,475 TOWN	5,475

PROPERTY TAX	<u>ES</u>	Т-4-1 Т I	% Change From	Taxable Assessed Value or Units	Rates per \$1000	T A4
Taxing Purpose		Total Tax Levy	<u>Prior Year</u>		<u>or per Unit</u>	Tax Amount
County Tax - 2014		974,852	6.0	16,425.00	8.311893	136.52
Medicaid		572,071	-1.1	16,425.00	4.877657	80.12
Town Tax - 2014		470,669	0.5	16,425.00	4.008312	65.84
Arcade Fire	TOTAL	51,819	8.6	21,900.00	.610259	13.36
If 65 or over, and this is your primary residence, you may be						
eligible for a Sr. Ci	tizen exemption.	You must apply by 3/1.				
For more informati	on, call your ass	essor at 716/492-0961				

Property description(s): 04 06 03

PENALTY SCHEDULE	Penalty/Interest	Amount	Total Due	
Due By: 01/31/2014	0.00	295.84	295.84	
02/28/2014	2.96	295.84	298.80	
03/31/2014	5.92	295.84	301.76	

TOTAL TAXES DUE

\$295.84

Apply For Third Party Notification By: 12/15/2014

CHECK BOX [] AND RETURN ENTIRE BILL FOR RECEIPT

Bill No. 001321 2014 TOWN & COUNTY TAXES 044200 14.004-1-15.2 RECEIVER'S STUB Town of: Freedom Pay By: 01/31/2014 **Bank Code** 0.00 295.84 295.84 School: Yorkshire/pioneer 02/28/2014 2.96 295.84 298.80 Property Address: 10815 Tower / East Co. Line Rd TOTAL TAXES DUE 03/31/2014 5.92 295.84 301.76 \$295.84

Zimpfer Elmer E Zimpfer Gail J 10815 E County Line Rd Freedom, NY 14065-9754



* For Fiscal Year 01/01/2014 to 12/31/2014

* Warrant Date 12/11/2013

Bill No. Sequence No.

1.75

001322

Page No.

1169 1 of 1

MAKE CHECKS PAYABLE TO:

Freedom Tax Collector 1188 Eagle Street POB 89 Sandusky, NY 14133

716-492-0961 ext 1

TO PAY IN PERSON

1188 Eagle St Mon 9:00AM-1PM

Wed 1-4PM (Jan only)

Thurs 1-4PM (Jan only) & 6-9PM

Fri 9:00AM-1PM Sat 9:00AM - Noon

Zink Daniel R Zink Karen L 10258 Galen Hill Rd Freedom, NY 14065

SWIS S/B/L ADDRESS & LEGAL DESCRIPTION & CK DIGIT

23.001-1-9.2 044200

Address: 10258 Galen Hill Rd

Town of: Freedom

School: Yorkshire/pioneer

NYS Tax & Finance School District Code:

16,000

100.00

16,000

210 - 1 Family Res Roll Sect. 1

Parcel Acreage: Account No.

Bank Code

Estimated State Aid:

CNTY 19,991,024

TOWN 101,000

PROPERTY TAXPAYER'S BILL OF RIGHTS

The Total Assessed Value of this property is:

The Uniform Percentage of Value used to establish assessments in your municipality was:

The assessor estimates the Full Market Value of this property as of July 1, 2012 was:

If you feel your assessment is too high, you have the right to seek a reduction in the future. For further information, please talk to your assessor or go to www.cattco.org/real_property. Please note that the period for filing complaints on the above assessment has passed.

Value Tax Purpose Full Value Estimate Value Exemption Exemption Tax Purpose Full Value Estimate

PROPERTY TAXES Taxing Purpose	Total Ta		% Change From Prior Year	Taxable Assessed Value or Units	Rates per \$1000 or per Unit	Tax Amount
Turing Turpose	1011111	an Bery	THOI ICUI		or per cine	Tux mount
County Tax - 2014		974,852	6.0	16,000.00	8.311893	132.99
Medicaid		572,071	-1.1	16,000.00	4.877657	78.04
Town Tax - 2014		470,669	0.5	16,000.00	4.008312	64.13
Famersville Fire TO	OTAL	20,463	15.3	16,000.00	1.016363	16.26
If 65 or over, and this is your primary residence, you may be						
eligible for a Sr. Citizen e	xemption. You must a	apply by 3/1.				

MAY BE SUBJECT TO PAYMENT UNDER AG DIST LAW UNTIL 2015

For more information, call your assessor at 716/492-0961

Property description(s): 26 06 03

PENALTY SCHEDULE	Penaity/Interest	<u>Amount</u>	Total Due	T
Due By: 01/31/2014	0.00	291.42	291.42	T
02/28/2014	2.91	291.42	294.33	
03/31/2014	5.83	291.42	297.25	

OTAL TAXES DUE


\$291.42

Apply For Third Party Notification By: 12/15/2014

CHECK BOX [] AND RETURN ENTIRE BILL FOR RECEIPT

Bill No. 2014 TOWN & COUNTY TAXES 001322 044200 23.001-1-9.2 RECEIVER'S STUB Town of: Freedom 291.42 Bank Code Pay By: 01/31/2014 0.00 291.42 School: Yorkshire/pioneer 02/28/2014 2.91 291.42 294.33 Property Address: 10258 Galen Hill Rd TOTAL TAXES DUE 297.25 03/31/2014 5.83 291.42 \$291.42

Zink Daniel R Zink Karen L 10258 Galen Hill Rd Freedom, NY 14065



* For Fiscal Year 01/01/2014 to 12/31/2014

* Warrant Date 12/11/2013

Bill No. Sequence No.

53.25

001323

Page No.

1170 1 of 1

MAKE CHECKS PAYABLE TO:

Freedom Tax Collector 1188 Eagle Street POB 89 Sandusky, NY 14133

716-492-0961 ext 1

TO PAY IN PERSON

1188 Eagle St Mon 9:00AM-1PM Wed 1-4PM (Jan only)

Thurs 1-4PM (Jan only) & 6-9PM

Fri 9:00AM-1PM Sat 9:00AM - Noon

Zink George & Mary Zink Daniel & Karen 10309 Galen Hill Rd Freedom, NY 14065

SWIS S/B/L ADDRESS & LEGAL DESCRIPTION & CK DIGIT

23.001-1-8.3 044200 Address: Galen Hill Rd Town of: Freedom

Yorkshire/pioneer School:

NYS Tax & Finance School District Code:

105 - Vac farmland Roll Sect. 1

Parcel Acreage: Account No.

Bank Code

CNTY 19,991,024 **Estimated State Aid:** 49,600

100.00

49,600

TOWN 101,000

PROPERTY TAXPAYER'S BILL OF RIGHTS

The Total Assessed Value of this property is:

The Uniform Percentage of Value used to establish assessments in your municipality was: The assessor estimates the Full Market Value of this property as of July 1, 2012 was:

If you feel your assessment is too high, you have the right to seek a reduction in the future. For further information, please talk to your assessor or go to www.cattco.org/real_property. Please note that the period for filing complaints

on the above assessment has passed.

Value Tax Purpose Full Value Estimate Value Exemption Exemption Tax Purpose Full Value Estimate Ag Dist 30,227 CO/TOWN/SCH 30,227

PROPERTY TAXES			% Change From	Taxable Assessed Value or Units	Rates per \$1000	
Taxing Purpose		Total Tax Levy	Prior Year		or per Unit	Tax Amount
County Tax - 2014		974,852	6.0	19,373.00	8.311893	161.03
Medicaid		572,071	-1.1	19,373.00	4.877657	94.49
Town Tax - 2014		470,669	0.5	19,373.00	4.008312	77.65
Famersville Fire T	ΓΟΤΑL	20,463	15.3	49,600.00	1.016363	50.41
If 65 or over, and this is your primary residence, you may be						
eligible for a Sr. Citizen	exemption.	You must apply by 3/1.				

MAY BE SUBJECT TO PAYMENT UNDER AG DIST LAW UNTIL 2017

For more information, call your assessor at 716/492-0961

Property description(s): 26 06 03

PENALTY SCHEDULE	Penalty/Interest	Amount	Total Due	
Due By: 01/31/2014	0.00	383.58	383.58	T
02/28/2014	3.84	383.58	387.42	
03/31/2014	7.67	383.58	391.25	

TOTAL TAXES DUE

\$383.58

Apply For Third Party Notification By: 12/15/2014

CHECK BOX [] AND RETURN ENTIRE BILL FOR RECEIPT

Bill No. 2014 TOWN & COUNTY TAXES 001323 044200 23.001-1-8.3 RECEIVER'S STUB Town of: Freedom Pay By: 01/31/2014 **Bank Code** 0.00 383.58 383.58 School: Yorkshire/pioneer 02/28/2014 3.84 383.58 387.42 Property Address: Galen Hill Rd TOTAL TAXES DUE 03/31/2014 7.67 383.58 391.25 \$383.58

Zink George & Mary Zink Daniel & Karen 10309 Galen Hill Rd Freedom, NY 14065



* For Fiscal Year 01/01/2014 to 12/31/2014

* Warrant Date 12/11/2013

Bill No. Sequence No.

001324 1171 1 of 1

Page No.

MAKE CHECKS PAYABLE TO:

Freedom Tax Collector 1188 Eagle Street POB 89

716-492-0961 ext 1

Sandusky, NY 14133

TO PAY IN PERSON

1188 Eagle St Mon 9:00AM-1PM

Wed 1-4PM (Jan only)

Thurs 1-4PM (Jan only) & 6-9PM

Fri 9:00AM-1PM Sat 9:00AM - Noon

Zink George E Zink Mary D 10309 Galen Hill Freedom, NY 14065 SWIS S/B/L ADDRESS & LEGAL DESCRIPTION & CK DIGIT

23.001-1-8.2 044200 Address: Galen Hill Rd Town of: Freedom

Yorkshire/pioneer School:

NYS Tax & Finance School District Code:

48,600

100.00

105 - Vac farmland Roll Sect. 1 Parcel Acreage: 36.15

Account No.

Bank Code

Estimated State Aid:

CNTY 19,991,024

TOWN 101,000

PROPERTY TAXPAYER'S BILL OF RIGHTS

The Total Assessed Value of this property is:

The Uniform Percentage of Value used to establish assessments in your municipality was:

The assessor estimates the Full Market Value of this property as of July 1, 2012 was:

48,600 If you feel your assessment is too high, you have the right to seek a reduction in the future. For further information, please talk to your assessor or go to www.cattco.org/real_property. Please note that the period for filing complaints

on the above assessment has passed.

Value Tax Purpose Full Value Estimate Value Exemption Exemption Tax Purpose Full Value Estimate Ag Dist 35,444 CO/TOWN/SCH 35,444

PROPERTY TAXE	<u>S</u>		% Change From	Taxable Assessed Value or Units	Rates per \$1000	
Taxing Purpose		Total Tax Levy	Prior Year	Tunus Tabbesseu Vuide 62 Cinus	or per Unit	Tax Amount
County Tax - 2014		974,852	6.0	13,156.00	8.311893	109.35
Medicaid		572,071	-1.1	13,156.00	4.877657	64.17
Town Tax - 2014		470,669	0.5	13,156.00	4.008312	52.73
Famersville Fire	TOTAL	20,463	15.3	48,600.00	1.016363	49.40
If 65 or over, and this is your primary residence, you may be						
eligible for a Sr. Citizen exemption. You must apply by 3/1.						

MAY BE SUBJECT TO PAYMENT UNDER AG DIST LAW UNTIL 2017

For more information, call your assessor at 716/492-0961

Property description(s): 26 06 03

PENALTY SCHEDULE	Penaity/Interest	<u>Amount</u>	Total Due
Due By: 01/31/2014	0.00	275.65	275.65
02/28/2014	2.76	275.65	278.41
03/31/2014	5.51	275.65	281.16

TOTAL TAXES DUE

\$275.65

Apply For Third Party Notification By: 12/15/2014

Freedom

Yorkshire/pioneer

Galen Hill Rd

CHECK BOX [] AND RETURN ENTIRE BILL FOR RECEIPT

2014 TOWN & COUNTY TAXES RECEIVER'S STUB

Pay By: 01/31/2014

02/28/2014

03/31/2014

0.00 275.65 275.65 2.76 275.65 278.41 275.65 281.16 5.51

Bill No. 001324 044200 23.001-1-8.2

Bank Code

TOTAL TAXES DUE \$275.65

Zink George E Zink Mary D 10309 Galen Hill Freedom, NY 14065

Town of:

School:



* For Fiscal Year 01/01/2014 to 12/31/2014

* Warrant Date 12/11/2013

Bill No. Sequence No.

001325

Page No.

1172 1 of 1

MAKE CHECKS PAYABLE TO:

Freedom Tax Collector 1188 Eagle Street POB 89 Sandusky, NY 14133

716-492-0961 ext 1

Ag Dist

Famersville Fire

TO PAY IN PERSON

1188 Eagle St Mon 9:00AM-1PM Wed 1-4PM (Jan only)

Thurs 1-4PM (Jan only) & 6-9PM

Fri 9:00AM-1PM Sat 9:00AM - Noon

Zink George E Zink Mary D 10309 Galen Hill Rd Freedom, NY 14065

SWIS S/B/L ADDRESS & LEGAL DESCRIPTION & CK DIGIT

23.001-1-9.1 044200

Address: 10309 Galen Hill Rd

Town of: Freedom

School: Yorkshire/pioneer

NYS Tax & Finance School District Code:

112 - Dairy farm Roll Sect. 1

Parcel Acreage: 221.65

Account No.

Bank Code

CNTY 19,991,024 **Estimated State Aid:**

331.700

100.00

331.700

1.016363

TOWN 101,000

PROPERTY TAXPAYER'S BILL OF RIGHTS

The Total Assessed Value of this property is:

The Uniform Percentage of Value used to establish assessments in your municipality was: The assessor estimates the Full Market Value of this property as of July 1, 2012 was:

20,463

132,594 CO/TOWN/SCH

If you feel your assessment is too high, you have the right to seek a reduction in the future. For further information,

132,594

please talk to your assessor or go to www.cattco.org/real_property. Please note that the period for filing complaints on the above assessment has passed. Full Value Estimate Value Exemption Value Tax Purpose Exemption Tax Purpose Full Value Estimate

15.3

PROPERTY TAXES Taxing Purpose	Total Tax Levy	% Change From Prior Year	Taxable Assessed Value or Units	Rates per \$1000 or per Unit	Tax Amount
Taxing Furpose	Total Tax Levy	rrior rear		or per Unit	1 ax Amount
County Tax - 2014	974,852	6.0	199,106.00	8.311893	1,654.95
Medicaid	572,071	-1.1	199,106.00	4.877657	971.17
Town Tax - 2014	470,669	0.5	199,106.00	4.008312	798.08

If 65 or over, and this is your primary residence, you may be eligible for a Sr. Citizen exemption. You must apply by 3/1. For more information, call your assessor at 716/492-0961

TOTAL

MAY BE SUBJECT TO PAYMENT UNDER AG DIST LAW UNTIL 2017

Property description(s): 26 06 03

0.00 3,761.3	3,761.33
2014 37.61 3,761.3	3,798.94
75.23 3,761.3	3,836.56
72014 37.61 3,761.3	3,798

TOTAL TAXES DUE

331,700.00

\$3,761.33

337.13

Apply For Third Party Notification By: 12/15/2014

Freedom

Yorkshire/pioneer

10309 Galen Hill Rd

CHECK BOX [] AND RETURN ENTIRE BILL FOR RECEIPT

2014 TOWN & COUNTY TAXES RECEIVER'S STUB

Pay By: 01/31/2014 0.00 3,761.33 3.761.33 02/28/2014 37.61 3,761.33 03/31/2014 75.23 3.761.33

3,798.94 3,836.56

Bill No.

Bank Code TOTAL TAXES DUE

044200 23.001-1-9.1

\$3,761.33

001325

Zink George E Zink Mary D 10309 Galen Hill Rd Freedom, NY 14065

Town of:

School:



* For Fiscal Year 01/01/2014 to 12/31/2014

* Warrant Date 12/11/2013

Bill No. Sequence No.

001326

Page No.

1173 1 of 1

MAKE CHECKS PAYABLE TO:

Freedom Tax Collector 1188 Eagle Street POB 89 Sandusky, NY 14133

716-492-0961 ext 1

TO PAY IN PERSON 1188 Eagle St Mon 9:00AM-1PM

Wed 1-4PM (Jan only) Thurs 1-4PM (Jan only) & 6-9PM

Fri 9:00AM-1PM

Sat 9:00AM - Noon

Zink George E & Mary D Zink Daniel R & Karen L 10309 Galen Hill Rd Freedom, NY 14065

SWIS S/B/L ADDRESS & LEGAL DESCRIPTION & CK DIGIT

14.001-3-25.1 044200

Address: 11170 Sandbank Rd

Town of: Freedom

School: Yorkshire/pioneer

NYS Tax & Finance School District Code:

70,100

100.00

70,100

270 - Mfg housing Roll Sect. 1

Parcel Acreage:

Account No.

Bank Code

CNTY 19,991,024 **Estimated State Aid:**

49.15

TOWN 101,000

PROPERTY TAXPAYER'S BILL OF RIGHTS The Total Assessed Value of this property is:

The Uniform Percentage of Value used to establish assessments in your municipality was: The assessor estimates the Full Market Value of this property as of July 1, 2012 was:

If you feel your assessment is too high, you have the right to seek a reduction in the future. For further information, please talk to your assessor or go to www.cattco.org/real_property. Please note that the period for filing complaints

on the above assessment has passed.

Value Tax Purpose Full Value Estimate Value Exemption Exemption Tax Purpose Full Value Estimate Ag Dist 20,453 CO/TOWN/SCH 20,453

PROPERTY TAXES		% Change From	Taxable Assessed Value or Units	Rates per \$1000		
Taxing Purpose	Total Tax Levy	Prior Year		or per Unit	Tax Amount	
County Tax - 2014	974,852	6.0	49,647.00	8.311893	412.66	
Medicaid	572,071	-1.1	49,647.00	4.877657	242.16	
Town Tax - 2014	470,669	0.5	49,647.00	4.008312	199.00	
Famersville Fire TOTAL	20,463	15.3	70,100.00	1.016363	71.25	
If 65 or over, and this is your primary residence, you may be						
eligible for a Sr. Citizen exemption. You must apply by 3/1.						

MAY BE SUBJECT TO PAYMENT UNDER AG DIST LAW UNTIL 2017

Property description(s): 29/37 06 03 1 Trailer

For more information, call your assessor at 716/492-0961

Penalty/Interest	<u>Amount</u>	Total Due
0.00	925.07	925.07
9.25	925.07	934.32
18.50	925.07	943.57
	0.00 9.25	0.00 925.07 9.25 925.07

TOTAL TAXES DUE

\$925.07

Apply For Third Party Notification By: 12/15/2014

CHECK BOX [] AND RETURN ENTIRE BILL FOR RECEIPT

Bill No. 2014 TOWN & COUNTY TAXES 001326 044200 14.001-3-25.1 RECEIVER'S STUB Freedom Town of: Pay By: 01/31/2014 **Bank Code** 0.00 925.07 925.07 School: Yorkshire/pioneer 02/28/2014 9.25 925.07 934.32 Property Address: 11170 Sandbank Rd TOTAL TAXES DUE 03/31/2014 18.50 925.07 943.57 \$925.07

Zink George E & Mary D Zink Daniel R & Karen L 10309 Galen Hill Rd Freedom, NY 14065



* For Fiscal Year 01/01/2014 to 12/31/2014

* Warrant Date 12/11/2013

Bill No. Sequence No.

22.75

001328

Page No.

1174 1 of 1

MAKE CHECKS PAYABLE TO:

Freedom Tax Collector 1188 Eagle Street POB 89 Sandusky, NY 14133

716-492-0961 ext 1

TO PAY IN PERSON

1188 Eagle St Mon 9:00AM-1PM

Wed 1-4PM (Jan only) Thurs 1-4PM (Jan only) & 6-9PM

Fri 9:00AM-1PM

Sat 9:00AM - Noon

Zupanchich Mary 169 Woodwand Ave Buffalo, NY 14214

SWIS S/B/L ADDRESS & LEGAL DESCRIPTION & CK DIGIT

23.002-2-4 044200 Address: Osmun Rd Town of: Freedom

Yorkshire/pioneer School:

NYS Tax & Finance School District Code:

30,700

100.00

30,700

322 - Rural vac>10 Roll Sect. 1

Parcel Acreage: Account No. 0656

Estimated State Aid:

Bank Code

CNTY 19,991,024

TOWN 101,000

PROPERTY TAXPAYER'S BILL OF RIGHTS

The Total Assessed Value of this property is:

The Uniform Percentage of Value used to establish assessments in your municipality was:

The assessor estimates the Full Market Value of this property as of July 1, 2012 was:

If you feel your assessment is too high, you have the right to seek a reduction in the future. For further information, please talk to your assessor or go to www.cattco.org/real_property. Please note that the period for filing complaints on the above assessment has passed.

Value Tax Purpose Full Value Estimate Value Exemption Exemption Tax Purpose Full Value Estimate

PROPERTY TAXES Taxing Purpose	<u> </u>	Total Tax Levy	% Change From <u>Prior Year</u>	Taxable Assessed Value or Units	Rates per \$1000 or per Unit	Tax Amount
County Tax - 2014		974,852	6.0	30,700.00	8.311893	255.18
Medicaid		572,071	-1.1	30,700.00	4.877657	149.74
Town Tax - 2014		470,669	0.5	30,700.00	4.008312	123.06
Famersville Fire	TOTAL	20,463	15.3	30,700.00	1.016363	31.20
If 65 or over, and this is your primary residence, you may be						
eligible for a Sr. Citizen exemption. You must apply by 3/1.						
For more information, call your assessor at 716/492-0961						

Property description(s): 09/17 06 03

PENALTY SCHEDULE	Penaity/Interest	<u>Amount</u>	Total Due
Due By: 01/31/2014	0.00	559.18	559.18
02/28/2014	5.59	559.18	564.77
03/31/2014	11.18	559.18	570.36

TOTAL TAXES DUE

\$559.18

Apply For Third Party Notification By: 12/15/2014

CHECK BOX [] AND RETURN ENTIRE BILL FOR RECEIPT

Bill No. 2014 TOWN & COUNTY TAXES 001328 044200 RECEIVER'S STUB 23.002-2-4 Town of: Freedom Pay By: 01/31/2014 **Bank Code** 0.00 559.18 559.18 School: Yorkshire/pioneer 02/28/2014 5.59 559.18 564.77 Property Address: TOTAL TAXES DUE Osmun Rd 03/31/2014 11.18 559.18 570.36 \$559.18

Zupanchich Mary 169 Woodwand Ave Buffalo, NY 14214



* For Fiscal Year 01/01/2014 to 12/31/2014

* Warrant Date 12/11/2013

Bill No. Sequence No.

001329 1175

Page No. 1 of 1

MAKE CHECKS PAYABLE TO:

Freedom Tax Collector 1188 Eagle Street POB 89 Sandusky, NY 14133

716-492-0961 ext 1

TO PAY IN PERSON

1188 Eagle St Mon 9:00AM-1PM Wed 1-4PM (Jan only)

Thurs 1-4PM (Jan only) & 6-9PM

Fri 9:00AM-1PM Sat 9:00AM - Noon

Zupanchich Mary 169 Woodwand Ave Buffalo, NY 14214

SWIS S/B/L ADDRESS & LEGAL DESCRIPTION & CK DIGIT

23.002-2-6 044200

Address: Rte 98 & B&S Rd

Town of: Freedom

School: Yorkshire/pioneer

NYS Tax & Finance School District Code:

48,400

100.00

48,400

322 - Rural vac>10 Roll Sect. 1

50.87

Parcel Acreage:

Account No.

Bank Code

Estimated State Aid:

CNTY 19,991,024

TOWN 101,000

PROPERTY TAXPAYER'S BILL OF RIGHTS

The Total Assessed Value of this property is:

The Uniform Percentage of Value used to establish assessments in your municipality was:

The assessor estimates the Full Market Value of this property as of July 1, 2012 was:

If you feel your assessment is too high, you have the right to seek a reduction in the future. For further information, please talk to your assessor or go to www.cattco.org/real_property. Please note that the period for filing complaints on the above assessment has passed.

Value Tax Purpose Full Value Estimate Value Exemption Exemption Tax Purpose Full Value Estimate

PROPERTY TAXES Taxing Purpose		Total Tax Levy	% Change From Prior Year	Taxable Assessed Value or Units	Rates per \$1000 or per Unit	Tax Amount
		074050		40,400,00	0.244002	402.20
County Tax - 2014		974,852	6.0	48,400.00	8.311893	402.30
Medicaid		572,071	-1.1	48,400.00	4.877657	236.08
Town Tax - 2014		470,669	0.5	48,400.00	4.008312	194.00
Famersville Fire	TOTAL	20,463	15.3	48,400.00	1.016363	49.19
If 65 or over, and this is your primary residence, you may be						
eligible for a Sr. Citizen exemption. You must apply by 3/1.						
For more information, call your assessor at 716/492-0961						

Property description(s): 09 06 03

renaity/interest	Amount	1 otal Due
0.00	881.57	881.57
8.82	881.57	890.39
17.63	881.57	899.20
	0.00 8.82	0.00 881.57 8.82 881.57

TOTAL TAXES DUE

\$881.57

001329

\$881.57

23.002-2-6

Apply For Third Party Notification By: 12/15/2014

Rte 98 & B&S Rd

Bill No.

Bank Code

044200

TOTAL TAXES DUE

CHECK BOX [] AND RETURN ENTIRE BILL FOR RECEIPT

2014 TOWN & COUNTY TAXES RECEIVER'S STUB Town of: Freedom Pay By: 01/31/2014 0.00 881.57 School: Yorkshire/pioneer

881.57 02/28/2014 8.82 881.57 890.39 03/31/2014 881.57 899.20 17.63

Zupanchich Mary 169 Woodwand Ave Buffalo, NY 14214



* For Fiscal Year 01/01/2014 to 12/31/2014

* Warrant Date 12/11/2013

Bill No. Sequence No.

000148

Page No.

1176 1 of 1

SWIS S/B/L ADDRESS & LEGAL DESCRIPTION & CK DIGIT

MAKE CHECKS PAYABLE TO:

Freedom Tax Collector 1188 Eagle Street POB 89 Sandusky, NY 14133

716-492-0961 ext 1

TO PAY IN PERSON

1188 Eagle St Mon 9:00AM-1PM

Wed 1-4PM (Jan only)

Thurs 1-4PM (Jan only) & 6-9PM

Fri 9:00AM-1PM Sat 9:00AM - Noon

Brown David M Brown Michelle A 453 Freedom Rd Freedom, NY 14065

14.002-3-4 044200

> Address: 453 Freedom Rd

Town of: Freedom

Yorkshire/pioneer School:

NYS Tax & Finance School District Code:

77,800

100.00

77,800

210 - 1 Family Res Roll Sect. 1 **Parcel Dimensions:** 132.00 X 140.00

Account No. 0269 **Bank Code** 005

Estimated State Aid:

CNTY 19,991,024

TOWN 101,000

PROPERTY TAXPAYER'S BILL OF RIGHTS

The Total Assessed Value of this property is:

The Uniform Percentage of Value used to establish assessments in your municipality was:

The assessor estimates the Full Market Value of this property as of July 1, 2012 was:

If you feel your assessment is too high, you have the right to seek a reduction in the future. For further information, please talk to your assessor or go to www.cattco.org/real_property. Please note that the period for filing complaints on the above assessment has passed.

For more information, call your assessor at 716/492-0961

Value Tax Purpose Full Value Estimate Value Exemption Exemption Tax Purpose Full Value Estimate

PROPERTY TAXES Taxing Purpose	Total Tax Levy	% Change From <u>Prior Year</u>	Taxable Assessed Value or Units	Rates per \$1000 or per Unit	Tax Amount
County Tax - 2014	974,852	6.0	77,800.00	8.311893	646.67
Medicaid	572,071	-1.1	77,800.00	4.877657	379.48
Town Tax - 2014	470,669	0.5	77,800.00	4.008312	311.85
Arcade Fire TOTAL	51,819	8.6	77,800.00	.610259	47.48
If 65 or over, and this is your primary residence, you may be					
eligible for a Sr. Citizen exemption. You must apply by 3/1.					

Property description(s): 13 06 03

Penalty/Interest	<u>Amount</u>	Total Due
0.00	1,385.48	1,385.48
13.85	1,385.48	1,399.33
27.71	1,385.48	1,413.19
	0.00 13.85	0.00 1,385.48 13.85 1,385.48

TOTAL TAXES DUE

\$1,385.48

Apply For Third Party Notification By: 12/15/2014

CHECK BOX [] AND RETURN ENTIRE BILL FOR RECEIPT

Bill No. 000148 2014 TOWN & COUNTY TAXES 044200 RECEIVER'S STUB 14.002-3-4 Town of: Freedom Pay By: 01/31/2014 Bank Code 005 0.00 1.385.48 1,385,48 School: Yorkshire/pioneer 02/28/2014 13.85 1,385.48 1,399.33 Property Address: TOTAL TAXES DUE 453 Freedom Rd 03/31/2014 27.71 1,385.48 1,413.19 \$1,385.48

Brown David M Brown Michelle A 453 Freedom Rd Freedom, NY 14065



* For Fiscal Year 01/01/2014 to 12/31/2014

* Warrant Date 12/11/2013

Bill No. Sequence No.

000415 1177

Page No. 1 of 1

MAKE CHECKS PAYABLE TO:

Freedom Tax Collector 1188 Eagle Street POB 89 Sandusky, NY 14133

716-492-0961 ext 1

TO PAY IN PERSON

1188 Eagle St Mon 9:00AM-1PM Wed 1-4PM (Jan only)

Thurs 1-4PM (Jan only) & 6-9PM

Fri 9:00AM-1PM Sat 9:00AM - Noon

Freeman Susan A 297 Bray Rd Arcade, NY 14009

SWIS S/B/L ADDRESS & LEGAL DESCRIPTION & CK DIGIT

6.004-1-4.29 044200 Address: 297 Bray Rd Town of: Freedom

School: Yorkshire/pioneer

NYS Tax & Finance School District Code:

90,900

100.00

90,900

210 - 1 Family Res Roll Sect. 1 2.20

Parcel Acreage: Account No. 1319 **Bank Code** 005

Estimated State Aid:

CNTY 19,991,024

TOWN 101,000

PROPERTY TAXPAYER'S BILL OF RIGHTS

The Total Assessed Value of this property is:

For more information, call your assessor at 716/492-0961

The Uniform Percentage of Value used to establish assessments in your municipality was: The assessor estimates the Full Market Value of this property as of July 1, 2012 was:

If you feel your assessment is too high, you have the right to seek a reduction in the future. For further information, please talk to your assessor or go to www.cattco.org/real_property. Please note that the period for filing complaints on the above assessment has passed.

Value Tax Purpose Full Value Estimate Value Exemption Exemption Tax Purpose Full Value Estimate

PROPERTY TAX	<u>ES</u>		% Change From	Taxable Assessed Value or Units	Rates per \$1000	
Taxing Purpose		Total Tax Levy	Prior Year		or per Unit	Tax Amount
County Tax - 2014		974,852	6.0	90,900.00	8.311893	755.55
Medicaid		572,071	-1.1	90,900.00	4.877657	443.38
Town Tax - 2014		470,669	0.5	90,900.00	4.008312	364.36
Arcade Fire	TOTAL	51,819	8.6	90,900.00	.610259	55.47
If 65 or over, and this is your primary residence, you may be						
eligible for a Sr. Cit	izen exemption.	You must apply by 3/1.				

Property description(s): 16 06 03

PENALTY SCHEDULE	renaity/interest	Amount	1 otai Due
Due By: 01/31/2014	0.00	1,618.76	1,618.76
02/28/2014	16.19	1,618.76	1,634.95
03/31/2014	32.38	1,618.76	1,651.14

TOTAL TAXES DUE

\$1,618.76

Apply For Third Party Notification By: 12/15/2014

CHECK BOX [] AND RETURN ENTIRE BILL FOR RECEIPT

Bill No. 000415 2014 TOWN & COUNTY TAXES 044200 6.004-1-4.29 RECEIVER'S STUB Freedom Town of: Pay By: 01/31/2014 Bank Code 005 0.00 1.618.76 1.618.76 School: Yorkshire/pioneer 02/28/2014 16.19 1,618.76 1,634.95 Property Address: 297 Bray Rd TOTAL TAXES DUE 03/31/2014 32.38 1,618.76 1,651.14 \$1,618.76

Freeman Susan A 297 Bray Rd Arcade, NY 14009



* For Fiscal Year 01/01/2014 to 12/31/2014

* Warrant Date 12/11/2013

Bill No. Sequence No.

000564 1178

Page No.

1 of 1

MAKE CHECKS PAYABLE TO:

Freedom Tax Collector 1188 Eagle Street POB 89

716-492-0961 ext 1

Sandusky, NY 14133

TO PAY IN PERSON

1188 Eagle St Mon 9:00AM-1PM

Wed 1-4PM (Jan only)

Thurs 1-4PM (Jan only) & 6-9PM

Fri 9:00AM-1PM Sat 9:00AM - Noon

Houck Mark A PO Box 203 Sandusky, NY 14133 SWIS S/B/L ADDRESS & LEGAL DESCRIPTION & CK DIGIT

14.005-1-54 044200 Address: 1278 Eagle St Town of: Freedom

School: Yorkshire/pioneer

NYS Tax & Finance School District Code:

100,700

100.00

100,700

220 - 2 Family Res Roll Sect. 1 **Parcel Dimensions:** 125.00 X 270.00

Account No. 0354 **Bank Code** 005

Estimated State Aid:

CNTY 19,991,024

TOWN 101,000

PROPERTY TAXPAYER'S BILL OF RIGHTS

The Total Assessed Value of this property is:

The Uniform Percentage of Value used to establish assessments in your municipality was: The assessor estimates the Full Market Value of this property as of July 1, 2012 was:

If you feel your assessment is too high, you have the right to seek a reduction in the future. For further information, please talk to your assessor or go to www.cattco.org/real_property. Please note that the period for filing complaints on the above assessment has passed.

For more information, call your assessor at 716/492-0961

Value Tax Purpose Full Value Estimate Value Exemption Exemption Tax Purpose Full Value Estimate

PROPERTY TAX	<u>ES</u>	Total Tay Lavy	% Change From	Taxable Assessed Value or Units	Rates per \$1000	Tor Amount
Taxing Purpose		Total Tax Levy	Prior Year		<u>or per Unit</u>	Tax Amount
County Tax - 2014		974,852	6.0	100,700.00	8.311893	837.01
Medicaid		572,071	-1.1	100,700.00	4.877657	491.18
Town Tax - 2014		470,669	0.5	100,700.00	4.008312	403.64
Arcade Fire	TOTAL	51,819	8.6	100,700.00	.610259	61.45
Light	TOTAL	2,500	0.0	100,700.00	.245637	24.74
If 65 or over, and the	nis is your prima	ry residence, you may be				
eligible for a Sr. Citizen exemption. You must apply by 3/1.						

Property description(s): 38 06 03

Penanty/Interest	Amount	<u> 1 otal Due</u>
0.00	1,818.02	1,818.02
18.18	1,818.02	1,836.20
36.36	1,818.02	1,854.38
	0.00 18.18	0.00 1,818.02 18.18 1,818.02

TOTAL TAXES DUE

\$1,818.02

Apply For Third Party Notification By: 12/15/2014

CHECK BOX [] AND RETURN ENTIRE BILL FOR RECEIPT

Bill No. 000564 2014 TOWN & COUNTY TAXES 044200 RECEIVER'S STUB 14.005-1-54 Freedom Town of: Pay By: 01/31/2014 Bank Code 005 0.00 1.818.02 1.818.02 School: Yorkshire/pioneer 02/28/2014 18.18 1,818.02 1,836.20 Property Address: TOTAL TAXES DUE 1278 Eagle St 03/31/2014 1,818.02 1,854.38 36.36 \$1,818.02

Houck Mark A PO Box 203 Sandusky, NY 14133



* For Fiscal Year 01/01/2014 to 12/31/2014

* Warrant Date 12/11/2013

Bill No. Sequence No.

000731

Page No.

1179 1 of 1

MAKE CHECKS PAYABLE TO:

Freedom Tax Collector 1188 Eagle Street POB 89 Sandusky, NY 14133

716-492-0961 ext 1

TO PAY IN PERSON

1188 Eagle St Mon 9:00AM-1PM

Wed 1-4PM (Jan only)

Thurs 1-4PM (Jan only) & 6-9PM

Fri 9:00AM-1PM Sat 9:00AM - Noon

Lingenfelter Millie 11300 Maple Grove Rd Freedom, NY 14065

SWIS S/B/L ADDRESS & LEGAL DESCRIPTION & CK DIGIT

14.001-3-31.2 044200

Address: 11300 Maple Grove Rd

Town of: Freedom

School: Yorkshire/pioneer

NYS Tax & Finance School District Code:

99,800

100.00

99,800

210 - 1 Family Res Roll Sect. 1 **Parcel Dimensions:** 170.00 X 200.00

Account No. 0762 **Bank Code** 005

Estimated State Aid:

CNTY 19,991,024

TOWN 101,000

PROPERTY TAXPAYER'S BILL OF RIGHTS

The Total Assessed Value of this property is:

The Uniform Percentage of Value used to establish assessments in your municipality was:

The assessor estimates the Full Market Value of this property as of July 1, 2012 was:

If you feel your assessment is too high, you have the right to seek a reduction in the future. For further information, please talk to your assessor or go to www.cattco.org/real_property. Please note that the period for filing complaints

on the above assessment has passed.

Exemption	Value	Tax Purpose	Full Value Estimate	Exemption	Value	Tax Purpose	Full Value Estimate
Exchiption	v aruc	Tux Turpose	I dii value Estillate	Excliption	v aruc	Tax Turpose	Tull value Estillate

PROPERTY TAX	E <u>S</u>		% Change From	Taxable Assessed Value or Units	Rates per \$1000	
Taxing Purpose		Total Tax Levy	Prior Year		or per Unit	Tax Amount
County Tax - 2014		974,852	6.0	99,800.00	8.311893	829.53
Medicaid		572,071	-1.1	99,800.00	4.877657	486.79
Town Tax - 2014		470,669	0.5	99,800.00	4.008312	400.03
Arcade Fire	TOTAL	51,819	8.6	99,800.00	.610259	60.90
If 65 or over, and this is your primary residence, you may be						
eligible for a Sr. Citizen exemption. You must apply by 3/1.						
For more information	on, call your asso	essor at 716/492-0961				

Property description(s): 37 06 03

PENALTY SCHEDULE	renaity/interest	Amount	Total Due
Due By: 01/31/2014	0.00	1,777.25	1,777.25
02/28/2014	17.77	1,777.25	1,795.02
03/31/2014	35.55	1,777.25	1,812.80

TOTAL TAXES DUE

35.55

\$1,777.25

\$1,777.25

Apply For Third Party Notification By: 12/15/2014

1,812.80

CHECK BOX [] AND RETURN ENTIRE BILL FOR RECEIPT

Bill No. 000731 2014 TOWN & COUNTY TAXES 044200 14.001-3-31.2 RECEIVER'S STUB Freedom Town of: Pay By: 01/31/2014 Bank Code 005 0.00 1,777.25 1,777.25 School: Yorkshire/pioneer 02/28/2014 17.77 1,777.25 1,795.02 Property Address: 11300 Maple Grove Rd TOTAL TAXES DUE

03/31/2014

Lingenfelter Millie 11300 Maple Grove Rd Freedom, NY 14065



1.777.25

* For Fiscal Year 01/01/2014 to 12/31/2014

* Warrant Date 12/11/2013

Bill No. Sequence No.

000818 1180

nence No. 1180 Page No. 1 of 1

MAKE CHECKS PAYABLE TO:
Freedom Tax Collector
1188 Eagle Street POB 89

716-492-0961 ext 1

Sandusky, NY 14133

TO PAY IN PERSON

1188 Eagle St Mon 9:00AM-1PM

Wed 1-4PM (Jan only)

Thurs 1-4PM (Jan only) & 6-9PM

Fri 9:00AM-1PM Sat 9:00AM - Noon

Milks Geoffrey G Milks Stephanie L 1715 Green Rd Freedom, NY 14065 SWIS S/B/L ADDRESS & LEGAL DESCRIPTION & CK DIGIT

044200 13.002-1-27.10 Address: 1715 Green Rd

Town of: Freedom

School: Yorkshire/pioneer

NYS Tax & Finance School District Code:

101.900

100.00

101.900

210 - 1 Family Res Roll Sect. 1

Parcel Acreage: 9.75 Account No. 1146 Bank Code 005

Estimated State Aid:

CNTY 19,991,024

TOWN 101,000

PROPERTY TAXPAYER'S BILL OF RIGHTS

The Total Assessed Value of this property is:

For more information, call your assessor at 716/492-0961

The Uniform Percentage of Value used to establish assessments in your municipality was:

The assessor estimates the Full Market Value of this property as of July 1, 2012 was:

If you feel your assessment is too high, you have the right to seek a reduction in the future. For further information, please talk to your assessor or go to www.cattco.org/real_property. Please note that the period for filing complaints on the above assessment has passed.

Exemption Value Tax Purpose Full Value Estimate Exemption Value Tax Purpose Full Value Estimate

PROPERTY TAX Taxing Purpose	<u>ES</u>	Total Tax Levy	% Change From <u>Prior Year</u>	Taxable Assessed Value or Units	Rates per \$1000 or per Unit	Tax Amount
County Tax - 2014		974,852	6.0	101,900.00	8.311893	846.98
Medicaid		572,071	-1.1	101,900.00	4.877657	497.03
Town Tax - 2014		470,669	0.5	101,900.00	4.008312	408.45
Arcade Fire	TOTAL	51,819	8.6	101,900.00	.610259	62.19
If 65 or over, and this is your primary residence, you may be						
eligible for a Sr. Citizen exemption. You must apply by 3/1.						

Property description(s): 06/14 06 04

PENALTY SCHEDULE	renaity/interest	Amount	1 otal Due
Due By: 01/31/2014	0.00	1,814.65	1,814.65
02/28/2014	18.15	1,814.65	1,832.80
03/31/2014	36.29	1,814.65	1,850.94

TOTAL TAXES DUE

\$1,814.65

Apply For Third Party Notification By: 12/15/2014

Taxes paid by _____CA CH

CHECK BOX [] AND RETURN ENTIRE BILL FOR RECEIPT

Bill No. 000818 2014 TOWN & COUNTY TAXES 044200 13.002-1-27.10 RECEIVER'S STUB Town of: Freedom Pay By: 01/31/2014 Bank Code 005 0.00 1.814.65 1.814.65 School: Yorkshire/pioneer 02/28/2014 18.15 1,814.65 1,832.80 Property Address: 1715 Green Rd TOTAL TAXES DUE 03/31/2014 1,814.65 1,850.94 36.29 \$1,814.65

Milks Geoffrey G Milks Stephanie L 1715 Green Rd Freedom, NY 14065



* For Fiscal Year 01/01/2014 to 12/31/2014

* Warrant Date 12/11/2013

Bill No. Sequence No.

Page No.

000051 1181

1 of 1

MAKE CHECKS PAYABLE TO:

Freedom Tax Collector 1188 Eagle Street POB 89 Sandusky, NY 14133

716-492-0961 ext 1

TO PAY IN PERSON

1188 Eagle St Mon 9:00AM-1PM Wed 1-4PM (Jan only)

Thurs 1-4PM (Jan only) & 6-9PM

Fri 9:00AM-1PM Sat 9:00AM - Noon

Baldwin Daniel S 11770 Rte. 98 Freedom, NY 14065

SWIS S/B/L ADDRESS & LEGAL DESCRIPTION & CK DIGIT

6.003-1-18 044200 Address: 11770 Rte 98 Town of: Freedom

School: Yorkshire/pioneer

NYS Tax & Finance School District Code:

137,300

100.00

137,300

210 - 1 Family Res Roll Sect. 1 **Parcel Dimensions:** 132.00 X 305.00

Account No. 0230 **Bank Code** 012

Estimated State Aid:

CNTY 19,991,024

TOWN 101,000

PROPERTY TAXPAYER'S BILL OF RIGHTS

The Total Assessed Value of this property is:

The Uniform Percentage of Value used to establish assessments in your municipality was: The assessor estimates the Full Market Value of this property as of July 1, 2012 was:

If you feel your assessment is too high, you have the right to seek a reduction in the future. For further information, please talk to your assessor or go to www.cattco.org/real_property. Please note that the period for filing complaints

on the above assessment has passed.

Exemption	Value Tax Purpose	Full Value Estimate	Exemption	Value	Tax Purpose	Full Value Estimate
-----------	-------------------	---------------------	-----------	-------	-------------	---------------------

PROPERTY TAXI Taxing Purpose	ES	Total Tax Levy	% Change From <u>Prior Year</u>	Taxable Assessed Value or Units	Rates per \$1000 or per Unit	Tax Amount			
County Tax - 2014		974,852	6.0	137,300.00	8.311893	1,141.22			
Medicaid		572,071	-1.1	137,300.00	4.877657	669.70			
Town Tax - 2014		470,669	0.5	137,300.00	4.008312	550.34			
Arcade Fire	TOTAL	51,819	8.6	137,300.00	.610259	83.79			
If 65 or over, and th	If 65 or over, and this is your primary residence, you may be								
eligible for a Sr. Cit	eligible for a Sr. Citizen exemption. You must apply by 3/1.								
For more information	on, call your ass	essor at 716/492-0961							

Property description(s): 07 06 04

Penaity/Interest	Amount	<u> 1 otal Due</u>
0.00	2,445.05	2,445.05
24.45	2,445.05	2,469.50
48.90	2,445.05	2,493.95
	0.00 24.45	0.00 2,445.05 24.45 2,445.05

TOTAL TAXES DUE

\$2,445.05

Apply For Third Party Notification By: 12/15/2014

CHECK BOX [] AND RETURN ENTIRE BILL FOR RECEIPT

Bill No. 000051 2014 TOWN & COUNTY TAXES 044200 RECEIVER'S STUB 6.003-1-18 Town of: Freedom Pay By: 01/31/2014 Bank Code 012 0.00 2,445.05 2,445.05 School: Yorkshire/pioneer 02/28/2014 24.45 2,445.05 2,469.50 Property Address: 11770 Rte 98 TOTAL TAXES DUE 03/31/2014 48.90 2,445.05 2,493.95 \$2,445.05

Baldwin Daniel S 11770 Rte. 98 Freedom, NY 14065



* For Fiscal Year 01/01/2014 to 12/31/2014

* Warrant Date 12/11/2013

Bill No. Sequence No.

000375 1182

Page No.

1 of 1

Roll Sect. 1

Full Value Estimate

MAKE CHECKS PAYABLE TO:

Freedom Tax Collector 1188 Eagle Street POB 89 Sandusky, NY 14133

716-492-0961 ext 1

TO PAY IN PERSON

1188 Eagle St Mon 9:00AM-1PM Wed 1-4PM (Jan only)

Thurs 1-4PM (Jan only) & 6-9PM

Fri 9:00AM-1PM Sat 9:00AM - Noon

Fahy John R Fahy Molly P 1521 Cheney Rd Freedom, NY 14065

SWIS S/B/L ADDRESS & LEGAL DESCRIPTION & CK DIGIT

044200 14.001-1-11.3 Address: 1521 Cheney Rd Town of: Freedom

School: Yorkshire/pioneer

NYS Tax & Finance School District Code:

152,500

100.00

152,500

210 - 1 Family Res Parcel Acreage: 8.60 1119 Account No. **Bank Code** 012

Estimated State Aid:

CNTY 19,991,024

TOWN 101,000

PROPERTY TAXPAYER'S BILL OF RIGHTS

The Total Assessed Value of this property is:

For more information, call your assessor at 716/492-0961

The Uniform Percentage of Value used to establish assessments in your municipality was: The assessor estimates the Full Market Value of this property as of July 1, 2012 was:

If you feel your assessment is too high, you have the right to seek a reduction in the future. For further information, please talk to your assessor or go to www.cattco.org/real_property. Please note that the period for filing complaints

on the above assessment has passed. Value Tax Purpose Full Value Estimate Value Exemption Exemption Tax Purpose

PROPERTY TAXES	<u>S</u>		% Change From	Taxable Assessed Value or Units	Rates per \$1000		
Taxing Purpose		Total Tax Levy	Prior Year		or per Unit	Tax Amount	
County Tax - 2014		974,852	6.0	152,500.00	8.311893	1,267.56	
Medicaid		572,071	-1.1	152,500.00	4.877657	743.84	
Town Tax - 2014		470,669	0.5	152,500.00	4.008312	611.27	
Arcade Fire	TOTAL	51,819	8.6	152,500.00	.610259	93.06	
If 65 or over, and this is your primary residence, you may be							
eligible for a Sr. Citiz	en exemption.	You must apply by 3/1.					

Property description(s): 06 06 04

PENALTY SCHEDULE	Penalty/Interest	<u>Amount</u>	Total Due	TOTAL TAYES DIE
Due By: 01/31/2014	0.00	2,715.73	2,715.73	TOTAL TAXES DUE
02/28/2014	27.16	2,715.73	2,742.89	
03/31/2014	54.31	2.715.73	2,770.04	

\$2,715.73

Apply For Third Party Notification By: 12/15/2014

CHECK BOX [] AND RETURN ENTIRE BILL FOR RECEIPT

Bill No. 000375 2014 TOWN & COUNTY TAXES 044200 14.001-1-11.3 RECEIVER'S STUB Freedom Town of: Pay By: 01/31/2014 Bank Code 012 0.00 2,715.73 2,715.73 School: Yorkshire/pioneer 02/28/2014 27.16 2,715.73 2,742.89 Property Address: 1521 Cheney Rd TOTAL TAXES DUE 03/31/2014 54.31 2,715.73 2,770.04 \$2,715.73

Fahy John R Fahy Molly P 1521 Cheney Rd Freedom, NY 14065



* For Fiscal Year 01/01/2014 to 12/31/2014

* Warrant Date 12/11/2013

Bill No. Sequence No.

000589

Page No.

1183 1 of 1

MAKE CHECKS PAYABLE TO:

Freedom Tax Collector 1188 Eagle Street POB 89 Sandusky, NY 14133

716-492-0961 ext 1

TO PAY IN PERSON

1188 Eagle St Mon 9:00AM-1PM

Wed 1-4PM (Jan only)

Thurs 1-4PM (Jan only) & 6-9PM

Fri 9:00AM-1PM Sat 9:00AM - Noon

Huntz Michael Huntz Jeanette

11672 Brown School House Rd

Freedom, NY 14065

SWIS S/B/L ADDRESS & LEGAL DESCRIPTION & CK DIGIT

5.004-1-22.2 044200

Address: 11672 Brown School House Rd

Town of: Freedom

School: Yorkshire/pioneer

NYS Tax & Finance School District Code:

240 - Rural res Roll Sect. 1

Parcel Acreage: 20.32

Account No. 1407 **Bank Code** 012

Estimated State Aid:

CNTY 19,991,024

TOWN 101,000

PROPERTY TAXPAYER'S BILL OF RIGHTS

The Total Assessed Value of this property is:

165,200 The Uniform Percentage of Value used to establish assessments in your municipality was: 100.00 The assessor estimates the Full Market Value of this property as of July 1, 2012 was: 165,200

If you feel your assessment is too high, you have the right to seek a reduction in the future. For further information, please talk to your assessor or go to www.cattco.org/real_property. Please note that the period for filing complaints

on the above assessment has passed.

Exemption	Value	Tax Purpose	Full Value Estimate	Exemption	Value	Tax Purpose	Full Value Estimate
Exchiption	v aruc	Tux Turpose	I dii value Estillate	Excliption	v aruc	Tax Turpose	Tull value Estillate

PROPERTY TAXE Taxing Purpose	<u>es</u>	Total Tax Levy	% Change From <u>Prior Year</u>	Taxable Assessed Value or Units	Rates per \$1000 or per Unit	Tax Amount			
County Tax - 2014		974,852	6.0	165,200.00	8.311893	1,373.12			
Medicaid		572,071	-1.1	165,200.00	4.877657	805.79			
Town Tax - 2014		470,669	0.5	165,200.00	4.008312	662.17			
Arcade Fire	TOTAL	51,819	8.6	165,200.00	.610259	100.81			
If 65 or over, and thi	If 65 or over, and this is your primary residence, you may be								
eligible for a Sr. Citi	eligible for a Sr. Citizen exemption. You must apply by 3/1.								
For more information	n, call your asso	essor at 716/492-0961							

Property description(s): 07 And 15 06 04

PENALTY SCHEDULE	Penaity/Interest	<u>Amount</u>	Total Due
Due By: 01/31/2014	0.00	2,941.89	2,941.89
02/28/2014	29.42	2,941.89	2,971.31
03/31/2014	58.84	2,941.89	3,000.73

TOTAL TAXES DUE

\$2,941.89

Apply For Third Party Notification By: 12/15/2014

CHECK BOX [] AND RETURN ENTIRE BILL FOR RECEIPT

Bill No. 000589 2014 TOWN & COUNTY TAXES 044200 5.004-1-22.2 RECEIVER'S STUB Freedom Town of: Pay By: 01/31/2014 Bank Code 012 0.00 2,941.89 2,941.89 School: Yorkshire/pioneer 02/28/2014 29.42 2,941.89 2,971.31 Property Address: 11672 Brown School House Rd TOTAL TAXES DUE 03/31/2014 58.84 2,941.89 3,000.73 \$2,941.89

Huntz Michael Huntz Jeanette 11672 Brown School House Rd Freedom, NY 14065



* For Fiscal Year 01/01/2014 to 12/31/2014

* Warrant Date 12/11/2013

Bill No. Sequence No.

000606

Page No.

1184 1 of 1

MAKE CHECKS PAYABLE TO:

Freedom Tax Collector 1188 Eagle Street POB 89 Sandusky, NY 14133

716-492-0961 ext 1

TO PAY IN PERSON

1188 Eagle St Mon 9:00AM-1PM Wed 1-4PM (Jan only)

Thurs 1-4PM (Jan only) & 6-9PM

Fri 9:00AM-1PM Sat 9:00AM - Noon

Jednat Mark 1461 Pratt Rd Freedom, NY 14065

SWIS S/B/L ADDRESS & LEGAL DESCRIPTION & CK DIGIT

14.005-2-48 044200 Address: 1461 Pratt Rd Town of: Freedom

Yorkshire/pioneer School:

NYS Tax & Finance School District Code:

97,600

100.00

97,600

210 - 1 Family Res Roll Sect. 1 **Parcel Dimensions:** 115.00 X 161.71

Account No. 0575 **Bank Code** 012

Estimated State Aid:

CNTY 19,991,024

TOWN 101,000

PROPERTY TAXPAYER'S BILL OF RIGHTS

The Total Assessed Value of this property is:

For more information, call your assessor at 716/492-0961

The Uniform Percentage of Value used to establish assessments in your municipality was: The assessor estimates the Full Market Value of this property as of July 1, 2012 was:

If you feel your assessment is too high, you have the right to seek a reduction in the future. For further information, please talk to your assessor or go to www.cattco.org/real_property. Please note that the period for filing complaints on the above assessment has passed.

Value Tax Purpose Full Value Estimate Value Exemption Exemption Tax Purpose Full Value Estimate

PROPERTY TAX	<u>ES</u>	T-4-1 T I	% Change From	Taxable Assessed Value or Units	Rates per \$1000	T A4
Taxing Purpose		Total Tax Levy	<u>Prior Year</u>		<u>or per Unit</u>	Tax Amount
County Tax - 2014		974,852	6.0	97,600.00	8.311893	811.24
Medicaid		572,071	-1.1	97,600.00	4.877657	476.06
Town Tax - 2014		470,669	0.5	97,600.00	4.008312	391.21
Arcade Fire	TOTAL	51,819	8.6	97,600.00	.610259	59.56
Light	TOTAL	2,500	0.0	97,600.00	.245637	23.97
If 65 or over, and the	nis is your prima	ry residence, you may be				
eligible for a Sr. Ci	tizen exemption.	You must apply by 3/1.				

Property description(s): 38 06 03

Penaity/Interest	Amount	<u> 1 otai Due</u>
0.00	1,762.04	1,762.04
17.62	1,762.04	1,779.66
35.24	1,762.04	1,797.28
	0.00 17.62	0.00 1,762.04 17.62 1,762.04

TOTAL TAXES DUE

\$1,762.04

Apply For Third Party Notification By: 12/15/2014

CHECK BOX [] AND RETURN ENTIRE BILL FOR RECEIPT

Bill No. 000606 2014 TOWN & COUNTY TAXES 044200 14.005-2-48 RECEIVER'S STUB Town of: Freedom Pay By: 01/31/2014 Bank Code 012 0.00 1.762.04 1.762.04 School: Yorkshire/pioneer 02/28/2014 17.62 1,762.04 1,779.66 Property Address: 1461 Pratt Rd TOTAL TAXES DUE 03/31/2014 35.24 1,762.04 1,797.28 \$1,762.04

Jednat Mark 1461 Pratt Rd Freedom, NY 14065



* For Fiscal Year 01/01/2014 to 12/31/2014

* Warrant Date 12/11/2013

Bill No. Sequence No.

000612

Page No. 1 of 1

1185

MAKE CHECKS PAYABLE TO:

Freedom Tax Collector 1188 Eagle Street POB 89 Sandusky, NY 14133

716-492-0961 ext 1

TO PAY IN PERSON

1188 Eagle St Mon 9:00AM-1PM Wed 1-4PM (Jan only)

Thurs 1-4PM (Jan only) & 6-9PM

Fri 9:00AM-1PM Sat 9:00AM - Noon

Jones Christopher J Jones Christie A

11892 Brown School House Rd

Freedom, NY 14065

SWIS S/B/L ADDRESS & LEGAL DESCRIPTION & CK DIGIT

6.003-1-34.2 044200

Address: 11892 Brown School House Rd

Town of: Freedom

Yorkshire/pioneer School:

NYS Tax & Finance School District Code:

210 - 1 Family Res Roll Sect. 1

Parcel Acreage: 2.55

136,100

Account No. 1069 **Bank Code** 012

Estimated State Aid:

CNTY 19,991,024

TOWN 101,000

PROPERTY TAXPAYER'S BILL OF RIGHTS

The Total Assessed Value of this property is:

The Uniform Percentage of Value used to establish assessments in your municipality was: 100.00 The assessor estimates the Full Market Value of this property as of July 1, 2012 was: 136,100

If you feel your assessment is too high, you have the right to seek a reduction in the future. For further information, please talk to your assessor or go to www.cattco.org/real_property. Please note that the period for filing complaints

on the above assessment has passed.

Exemption	<u>Value</u>	Tax Purpose	Full Value Estimate	Exemption	<u>Value</u>	Tax Purpose	Full Value Estimate
-----------	--------------	-------------	---------------------	------------------	--------------	-------------	---------------------

PROPERTY TAXE	<u>S</u>		% Change From	Taxable Assessed Value or Units	Rates per \$1000				
Taxing Purpose		Total Tax Levy	Prior Year		or per Unit	Tax Amount			
County Tax - 2014		974,852	6.0	136,100.00	8.311893	1,131.25			
Medicaid		572,071	-1.1	136,100.00	4.877657	663.85			
Town Tax - 2014		470,669	0.5	136,100.00	4.008312	545.53			
Arcade Fire	TOTAL	51,819	8.6	136,100.00	.610259	83.06			
If 65 or over, and thi	If 65 or over, and this is your primary residence, you may be								
eligible for a Sr. Citizen exemption. You must apply by 3/1.									
For more information	n, call your ass	essor at 716/492-0961							

Property description(s): 08 06 04

renaity/interest	Amount	10tai Due	T
0.00	2,423.69	2,423.69	TO
24.24	2,423.69	2,447.93	
48.47	2,423.69	2,472.16	
	0.00 24.24	0.00 2,423.69 24.24 2,423.69	0.00 2,423.69 2,423.69 24.24 2,423.69 2,447.93

OTAL TAXES DUE

\$2,423.69

Apply For Third Party Notification By: 12/15/2014

CHECK BOX [] AND RETURN ENTIRE BILL FOR RECEIPT

Bill No. 000612 2014 TOWN & COUNTY TAXES 044200 6.003-1-34.2 RECEIVER'S STUB Town of: Freedom Pay By: 01/31/2014 Bank Code 012 0.00 2,423.69 2,423.69 School: Yorkshire/pioneer 02/28/2014 24.24 2,423.69 2,447.93 Property Address: 11892 Brown School House Rd TOTAL TAXES DUE 03/31/2014 48.47 2,423.69 2,472.16 \$2,423.69

Jones Christopher J Jones Christie A 11892 Brown School House Rd Freedom, NY 14065



* For Fiscal Year 01/01/2014 to 12/31/2014

* Warrant Date 12/11/2013

Bill No. Sequence No.

000628

Page No.

1186 1 of 1

MAKE CHECKS PAYABLE TO:

Freedom Tax Collector 1188 Eagle Street POB 89 Sandusky, NY 14133

716-492-0961 ext 1

TO PAY IN PERSON

1188 Eagle St Mon 9:00AM-1PM Wed 1-4PM (Jan only)

Thurs 1-4PM (Jan only) & 6-9PM

Fri 9:00AM-1PM Sat 9:00AM - Noon

Kemp Edgar G 11608 Nys Rte 98 Freedom, NY 14065

SWIS S/B/L ADDRESS & LEGAL DESCRIPTION & CK DIGIT

044200 6.003-2-33 Address: 11608 Rte 98 Town of: Freedom

Yorkshire/pioneer School:

NYS Tax & Finance School District Code:

43,400

43,400

270 - Mfg housing Roll Sect. 1 **Parcel Dimensions:** 102.00 X 210.00

Account No. 0469 **Bank Code** 012

Estimated State Aid:

CNTY 19,991,024

TOWN 101,000

PROPERTY TAXPAYER'S BILL OF RIGHTS

The Total Assessed Value of this property is:

The Uniform Percentage of Value used to establish assessments in your municipality was: 100.00 The assessor estimates the Full Market Value of this property as of July 1, 2012 was:

If you feel your assessment is too high, you have the right to seek a reduction in the future. For further information, please talk to your assessor or go to www.cattco.org/real_property. Please note that the period for filing complaints on the above assessment has passed.

For more information, call your assessor at 716/492-0961

Exemption	<u>Value</u>	Tax Purpose	Full Value Estimate	Exemption	Value	Tax Purpose	Full Value Estimate
------------------	--------------	-------------	---------------------	------------------	-------	-------------	---------------------

PROPERTY TAX	KES		% Change From	Taxable Assessed Value or Units	Rates per \$1000	
Taxing Purpose		Total Tax Levy	Prior Year		or per Unit	Tax Amount
County Tax - 2014	ļ	974,852	6.0	43,400.00	8.311893	360.74
Medicaid		572,071	-1.1	43,400.00	4.877657	211.69
Town Tax - 2014		470,669	0.5	43,400.00	4.008312	173.96
Arcade Fire	TOTAL	51,819	8.6	43,400.00	.610259	26.49
Light	TOTAL	2,500	0.0	43,400.00	.245637	10.66
If 65 or over, and t	his is your prima	ry residence, you may be				
eligible for a Sr. C	itizen exemption.	You must apply by 3/1.				

Property description(s): 07 06 04

Penalty/Interest	Amount	<u> 1 otal Due</u>
0.00	783.54	783.54
7.84	783.54	791.38
15.67	783.54	799.21
	0.00 7.84	0.00 783.54 7.84 783.54

TOTAL TAXES DUE

\$783.54

Apply For Third Party Notification By: 12/15/2014

CHECK BOX [] AND RETURN ENTIRE BILL FOR RECEIPT

		2014 TOWN & (COUNTY TA	XES		Bill No.	000628
Town of:	Freedom	RECEIVER'S	S STUB			044200	6.003-2-33
School:	Yorkshire/pioneer	Pay By: 01/31/2014	0.00	783.54	783.54	Bank Code	012
Property Address:	11608 Rte 98	02/28/2014	7.84	783.54	791.38	TOTAL T	AXES DUE
	11000 1110 70	03/31/2014	15.67	783.54	799.21		\$783.54

Kemp Edgar G 11608 Nys Rte 98 Freedom, NY 14065



* For Fiscal Year 01/01/2014 to 12/31/2014

* Warrant Date 12/11/2013

Bill No. Sequence No.

 $\begin{array}{c} 000860 \\ 1187 \end{array}$

Page No. 1187

MAKE CHECKS PAYABLE TO:

Freedom Tax Collector 1188 Eagle Street POB 89 Sandusky, NY 14133

716-492-0961 ext 1

TO PAY IN PERSON

1188 Eagle St Mon 9:00AM-1PM

Wed 1-4PM (Jan only)

Thurs 1-4PM (Jan only) & 6-9PM

Fri 9:00AM-1PM Sat 9:00AM - Noon

Morgan Richard T Morgan Beatrice 14023 Sandbank Freedom, NY 14065

SWIS S/B/L ADDRESS & LEGAL DESCRIPTION & CK DIGIT

044200 23.001-1-4.8

Address: 10423 Sandbank Rd

Town of: Freedom

School: Yorkshire/pioneer

NYS Tax & Finance School District Code:

117,500

100.00

117,500

210 - 1 Family Res **Roll Sect.** 1

Parcel Acreage: 1.90 Account No. 1389 Bank Code 012

Estimated State Aid:

CNTY 19,991,024

TOWN 101,000

PROPERTY TAXPAYER'S BILL OF RIGHTS

The Total Assessed Value of this property is:

The **Uniform Percentage of Value** used to establish assessments in your municipality was: The assessor estimates the **Full Market Value** of this property **as of July 1, 2012 was:**

If you feel your assessment is too high, you have the right to seek a reduction in the future. For further information, please talk to your assessor or go to www.cattco.org/real_property. Please note that the period for filing complaints

on the above assessment has passed.

For more information, call your assessor at 716/492-0961

Exemption Value Tax Purpose Full Value Estimate Exemption Value Tax Purpose Full Value Estimate

PROPERTY TAXES Taxing Purpose		Total Tax Levy	% Change From <u>Prior Year</u>	Taxable Assessed Value or Units	Rates per \$1000 or per Unit	Tax Amount		
County Tax - 2014		974,852	6.0	117,500.00	8.311893	976.65		
Medicaid		572,071	-1.1	117,500.00	4.877657	573.12		
Town Tax - 2014		470,669	0.5	117,500.00	4.008312	470.98		
Famersville Fire T	TOTAL	20,463	15.3	117,500.00	1.016363	119.42		
If 65 or over, and this is your primary residence, you may be								
eligible for a Sr. Citizen	eligible for a Sr. Citizen exemption. You must apply by 3/1.							

Property description(s): 34 06 03

Ff 178.80

PENALTY SCHEDULE	Penalty/Interest	<u>Amount</u>	Total Due
Due By: 01/31/2014	0.00	2,140.17	2,140.17
02/28/2014	21.40	2,140.17	2,161.57
03/31/2014	42.80	2,140.17	2,182.97

TOTAL TAXES DUE

\$2,140.17

000860

\$2,140.17

044200 23.001-1-4.8

TOTAL TAXES DUE

Bank Code 012

Bill No.

Apply For Third Party Notification By: 12/15/2014

Freedom

Yorkshire/pioneer

10423 Sandbank Rd

Taxes paid by _____CA CH

CHECK BOX [] AND RETURN ENTIRE BILL FOR RECEIPT

2014 TOWN & COUNTY TAXES RECEIVER'S STUB

 Pay By:
 01/31/2014
 0.00
 2,140.17
 2,140.17

 02/28/2014
 21.40
 2,140.17
 2,161.57

 03/31/2014
 42.80
 2,140.17
 2,182.97

Morgan Richard T Morgan Beatrice 14023 Sandbank Freedom, NY 14065

Town of:

School:

Property Address:



* For Fiscal Year 01/01/2014 to 12/31/2014

* Warrant Date 12/11/2013

Bill No. Sequence No. Page No.

000934 1188

1 of 1

MAKE CHECKS PAYABLE TO:

Freedom Tax Collector 1188 Eagle Street POB 89 Sandusky, NY 14133

716-492-0961 ext 1

TO PAY IN PERSON

1188 Eagle St Mon 9:00AM-1PM Wed 1-4PM (Jan only)

Thurs 1-4PM (Jan only) & 6-9PM

Fri 9:00AM-1PM Sat 9:00AM - Noon

Pataye Timothy M Pataye Crystal L 851 Phillipi Rd Freedom, NY 14065

SWIS S/B/L ADDRESS & LEGAL DESCRIPTION & CK DIGIT

14.004-1-1.2 044200 Address: 851 Phillipi Rd Town of: Freedom

School: Yorkshire/pioneer

NYS Tax & Finance School District Code:

210 - 1 Family Res Roll Sect. 1 Parcel Acreage: 3.35

165,000

100.00

165,000

Account No. 1265 **Bank Code** 012

Estimated State Aid:

CNTY 19,991,024

TOWN 101,000

PROPERTY TAXPAYER'S BILL OF RIGHTS

The Total Assessed Value of this property is:

The Uniform Percentage of Value used to establish assessments in your municipality was: The assessor estimates the Full Market Value of this property as of July 1, 2012 was:

If you feel your assessment is too high, you have the right to seek a reduction in the future. For further information, please talk to your assessor or go to www.cattco.org/real_property. Please note that the period for filing complaints

on the above assessment has passed.

For more information, call your assessor at 716/492-0961

Value Tax Purpose Full Value Estimate Value Exemption Exemption Tax Purpose Full Value Estimate

PROPERTY TAXES Taxing Purpose	<u>Total Tax Levy</u>	% Change From <u>Prior Year</u>	Taxable Assessed Value or Units	Rates per \$1000 or per Unit	Tax Amount		
County Tax - 2014	974,852	6.0	165,000.00	8.311893	1,371.46		
Medicaid	572,071	-1.1	165,000.00	4.877657	804.81		
Town Tax - 2014	470,669	0.5	165,000.00	4.008312	661.37		
Famersville Fire TOT	AL 20,463	15.3	165,000.00	1.016363	167.70		
If 65 or over, and this is your primary residence, you may be							
eligible for a Sr. Citizen exe	eligible for a Sr. Citizen exemption. You must apply by 3/1.						

Property description(s): 20 06 03

PENALTY SCHEDULE	Penalty/Interest	<u>Amount</u>	Total Due
Due By: 01/31/2014	0.00	3,005.34	3,005.34
02/28/2014	30.05	3,005.34	3,035.39
03/31/2014	60.11	3,005.34	3,065.45

TOTAL TAXES DUE

\$3,005.34

Apply For Third Party Notification By: 12/15/2014

CHECK BOX [] AND RETURN ENTIRE BILL FOR RECEIPT

Bill No. 000934 2014 TOWN & COUNTY TAXES 044200 14.004-1-1.2 RECEIVER'S STUB Town of: Freedom Pay By: 01/31/2014 Bank Code 012 0.00 3.005.34 3.005.34 School: Yorkshire/pioneer 02/28/2014 30.05 3,005.34 3,035.39 Property Address: 851 Phillipi Rd TOTAL TAXES DUE 03/31/2014 60.11 3,005.34 3,065.45 \$3,005.34

Pataye Timothy M Pataye Crystal L 851 Phillipi Rd Freedom, NY 14065



* For Fiscal Year 01/01/2014 to 12/31/2014

* Warrant Date 12/11/2013

Bill No. Sequence No.

001045 1189

Roll Sect. 1

Page No.

1189 1 of 1

MAKE CHECKS PAYABLE TO:

Freedom Tax Collector 1188 Eagle Street POB 89 Sandusky, NY 14133

716-492-0961 ext 1

TO PAY IN PERSON

1188 Eagle St Mon 9:00AM-1PM Wed 1-4PM (Jan only)

Thurs 1-4PM (Jan only) & 6-9PM

Fri 9:00AM-1PM Sat 9:00AM - Noon

Russell Thomas A Russell Judith 11691 North Rd Freedom, NY 14065

SWIS S/B/L ADDRESS & LEGAL DESCRIPTION & CK DIGIT

044200 6.004-1-43.5 Address: 11691 North Rd **Town of:** Freedom

School: Yorkshire/pioneer

NYS Tax & Finance School District Code:

210 - 1 Family Res **Parcel Acreage:** 7.87 **Account No.** 0810

Bank Code 012

116,800

Sank Code 012

Estimated State Aid:

CNTY 19,991,024

TOWN 101,000

PROPERTY TAXPAYER'S BILL OF RIGHTS

The Uniform Percentage of Volume used to se

The **Uniform Percentage of Value** used to establish assessments in your municipality was: 100.00

The assessor estimates the **Full Market Value** of this property **as of July 1, 2012 was:** 116,800

If you feel your assessment is too high, you have the right to seek a reduction in the future. For further information, please talk to your assessor or go to www.cattco.org/real_property. Please note that the period for filing complaints

on the above assessment has passed.

For more information, call your assessor at 716/492-0961

<u>Exemption</u> <u>Value Tax Purpose Full Value Estimate</u> <u>Exemption</u> <u>Value Tax Purpose Full Value Estimate</u>

Weet C/t 12,000 COUNTY/TOWN 12,000

PROPERTY TAXI	ES		% Change From	Taxable Assessed Value or Units	Rates per \$1000		
Taxing Purpose		Total Tax Levy	Prior Year		or per Unit	Tax Amount	
County Tax - 2014		974,852	6.0	104,800.00	8.311893	871.09	
Medicaid		572,071	-1.1	104,800.00	4.877657	511.18	
Town Tax - 2014		470,669	0.5	104,800.00	4.008312	420.07	
Arcade Fire	TOTAL	51,819	8.6	116,800.00	.610259	71.28	
If 65 or over, and this is your primary residence, you may be							
eligible for a Sr. Cit	eligible for a Sr. Citizen exemption. You must apply by 3/1.						

Property description(s): 15 06 03

PENALTY SCHEDULE	renaity/interest	Amount	Total Due
Due By: 01/31/2014	0.00	1,873.62	1,873.62
02/28/2014	18.74	1,873.62	1,892.36
03/31/2014	37.47	1,873.62	1,911.09

TOTAL TAXES DUE

\$1,873.62

Apply For Third Party Notification By: 12/15/2014

Taxes paid by _____CA CH

CHECK BOX [] AND RETURN ENTIRE BILL FOR RECEIPT

Bill No. 001045 2014 TOWN & COUNTY TAXES 044200 6.004-1-43.5 RECEIVER'S STUB Town of: Freedom Pay By: 01/31/2014 Bank Code 012 0.00 1.873.62 1.873.62 School: Yorkshire/pioneer 02/28/2014 18.74 1,873.62 1,892.36 Property Address: 11691 North Rd TOTAL TAXES DUE 03/31/2014 37.47 1,873.62 1,911.09 \$1,873.62

Russell Thomas A Russell Judith 11691 North Rd Freedom, NY 14065



* For Fiscal Year 01/01/2014 to 12/31/2014

* Warrant Date 12/11/2013

Bill No. Sequence No.

001084 1190

Roll Sect. 1

Page No.

1 of 1

MAKE CHECKS PAYABLE TO:

Freedom Tax Collector 1188 Eagle Street POB 89 Sandusky, NY 14133

716-492-0961 ext 1

TO PAY IN PERSON

1188 Eagle St Mon 9:00AM-1PM Wed 1-4PM (Jan only)

Thurs 1-4PM (Jan only) & 6-9PM

Fri 9:00AM-1PM Sat 9:00AM - Noon

Semrau James R Sr Semrau Anne L 263 Bray Rd Arcade, NY 14009

SWIS S/B/L ADDRESS & LEGAL DESCRIPTION & CK DIGIT

6.004-1-4.31 044200 Address: 263 Bray Rd Town of: Freedom

School: Yorkshire/pioneer

NYS Tax & Finance School District Code:

210 - 1 Family Res Parcel Acreage: 5.15

107,200

100.00

Account No. 1414 **Bank Code** 012

Estimated State Aid:

CNTY 19,991,024

TOWN 101,000

PROPERTY TAXPAYER'S BILL OF RIGHTS

The Total Assessed Value of this property is:

For more information, call your assessor at 716/492-0961

The Uniform Percentage of Value used to establish assessments in your municipality was:

The assessor estimates the Full Market Value of this property as of July 1, 2012 was: 107,200 If you feel your assessment is too high, you have the right to seek a reduction in the future. For further information,

please talk to your assessor or go to www.cattco.org/real_property. Please note that the period for filing complaints on the above assessment has passed.

Value Tax Purpose Full Value Estimate Value Exemption Exemption Tax Purpose Full Value Estimate Cw_15_vet/ 12,000 COUNTY 12,000

PROPERTY TAX Taxing Purpose	<u>ES</u>	Total Tax Levy	% Change From <u>Prior Year</u>	Taxable Assessed Value or Units	Rates per \$1000 or per Unit	Tax Amount
County Tax - 2014		974,852	6.0	95,200.00	8.311893	791.29
Medicaid		572,071	-1.1	95,200.00	4.877657	464.35
Town Tax - 2014		470,669	0.5	107,200.00	4.008312	429.69
Arcade Fire	TOTAL	51,819	8.6	107,200.00	.610259	65.42
If 65 or over, and th	is is your prima	ry residence, you may be				
eligible for a Sr. Cit	izen exemption.	You must apply by 3/1.				

Property description(s): 16 6 3

PENALTY SCHEDULE	Penaity/Interest	Amount	Total Due
Due By: 01/31/2014	0.00	1,750.75	1,750.75
02/28/2014	17.51	1,750.75	1,768.26
03/31/2014	35.02	1,750.75	1,785.77

TOTAL TAXES DUE

\$1,750.75

Apply For Third Party Notification By: 12/15/2014

CHECK BOX [] AND RETURN ENTIRE BILL FOR RECEIPT

Bill No. 001084 2014 TOWN & COUNTY TAXES 044200 6.004-1-4.31 RECEIVER'S STUB Freedom Town of: Pay By: 01/31/2014 Bank Code 012 0.00 1,750,75 1.750.75 School: Yorkshire/pioneer 02/28/2014 17.51 1,750.75 1,768.26 Property Address: 263 Bray Rd TOTAL TAXES DUE 03/31/2014 35.02 1,750.75 1,785.77 \$1,750.75

Semrau James R Sr Semrau Anne L 263 Bray Rd Arcade, NY 14009



* For Fiscal Year 01/01/2014 to 12/31/2014

* Warrant Date 12/11/2013

Bill No. Sequence No.

001085

1191

Page No. 1 of 1

MAKE CHECKS PAYABLE TO:

Freedom Tax Collector 1188 Eagle Street POB 89 Sandusky, NY 14133

716-492-0961 ext 1

TO PAY IN PERSON

1188 Eagle St Mon 9:00AM-1PM Wed 1-4PM (Jan only)

Thurs 1-4PM (Jan only) & 6-9PM

Fri 9:00AM-1PM Sat 9:00AM - Noon

Setlock William J Setlock Jean M 219 Freedom Rd Freedom, NY 14065

SWIS S/B/L ADDRESS & LEGAL DESCRIPTION & CK DIGIT

14.002-2-13.4 044200 Address: 219 Freedom Rd

Town of: Freedom

Yorkshire/pioneer School:

NYS Tax & Finance School District Code:

27,100

100.00

27,100

270 - Mfg housing Roll Sect. 1 **Parcel Dimensions:** 150.00 X 300.00

Account No. 0868 **Bank Code** 012

Estimated State Aid:

CNTY 19,991,024

TOWN 101,000

PROPERTY TAXPAYER'S BILL OF RIGHTS

The Total Assessed Value of this property is:

For more information, call your assessor at 716/492-0961

The Uniform Percentage of Value used to establish assessments in your municipality was: The assessor estimates the Full Market Value of this property as of July 1, 2012 was:

If you feel your assessment is too high, you have the right to seek a reduction in the future. For further information, please talk to your assessor or go to www.cattco.org/real_property. Please note that the period for filing complaints on the above assessment has passed.

Exemption	<u>Value</u> <u>Tax Purpose</u>	Full Value Estimate	<u>Exemption</u>	Value	Tax Purpose	Full Value Estimate
Wvet C/t	4,065 COUNTY/TOW	N 4,065				

PROPERTY TAXE	E <u>S</u>		% Change From	Taxable Assessed Value or Units	Rates per \$1000		
Taxing Purpose		Total Tax Levy	Prior Year		or per Unit	Tax Amount	
County Tax - 2014		974,852	6.0	23,035.00	8.311893	191.46	
Medicaid		572,071	-1.1	23,035.00	4.877657	112.36	
Town Tax - 2014		470,669	0.5	23,035.00	4.008312	92.33	
Arcade Fire	TOTAL	51,819	8.6	27,100.00	.610259	16.54	
If 65 or over, and this is your primary residence, you may be							
eligible for a Sr. Citi	eligible for a Sr. Citizen exemption. You must apply by 3/1.						

Property description(s): 05 06 03

Penaity/Interest	<u>Amount</u>	<u> 1 otai Due</u>
0.00	412.69	412.69
4.13	412.69	416.82
8.25	412.69	420.94
	0.00 4.13	0.00 412.69 4.13 412.69

TOTAL TAXES DUE

\$412.69

Apply For Third Party Notification By: 12/15/2014

CHECK BOX [] AND RETURN ENTIRE BILL FOR RECEIPT

Bill No. 001085 2014 TOWN & COUNTY TAXES 044200 14.002-2-13.4 RECEIVER'S STUB Town of: Freedom Pay By: 01/31/2014 Bank Code 012 0.00 412.69 412.69 School: Yorkshire/pioneer 02/28/2014 4.13 412.69 416.82 Property Address: 219 Freedom Rd TOTAL TAXES DUE 03/31/2014 412.69 420.94 8.25 \$412.69

Setlock William J Setlock Jean M 219 Freedom Rd Freedom, NY 14065



* For Fiscal Year 01/01/2014 to 12/31/2014

* Warrant Date 12/11/2013

Bill No. Sequence No.

001105

Page No.

1192 1 of 1

MAKE CHECKS PAYABLE TO:

Freedom Tax Collector 1188 Eagle Street POB 89 Sandusky, NY 14133

716-492-0961 ext 1

TO PAY IN PERSON

1188 Eagle St Mon 9:00AM-1PM Wed 1-4PM (Jan only)

Thurs 1-4PM (Jan only) & 6-9PM

Fri 9:00AM-1PM Sat 9:00AM - Noon

Simmons Judith 1676 Green Rd Freedom, NY 14065

SWIS S/B/L ADDRESS & LEGAL DESCRIPTION & CK DIGIT

6.003-2-42.2 044200 Address: 1676 Green Rd Town of: Freedom

School: Yorkshire/pioneer

NYS Tax & Finance School District Code:

100,000

100.00

100,000

411 - Apartment Roll Sect. 1

Parcel Acreage: 5.25 Account No. 1070 **Bank Code** 012

Estimated State Aid:

CNTY 19,991,024

TOWN 101,000

PROPERTY TAXPAYER'S BILL OF RIGHTS

The Total Assessed Value of this property is:

The Uniform Percentage of Value used to establish assessments in your municipality was: The assessor estimates the Full Market Value of this property as of July 1, 2012 was:

If you feel your assessment is too high, you have the right to seek a reduction in the future. For further information, please talk to your assessor or go to www.cattco.org/real_property. Please note that the period for filing complaints

on the above assessment has passed.

For more information, call your assessor at 716/492-0961

Value Tax Purpose Full Value Estimate Value Exemption Exemption Tax Purpose Full Value Estimate

PROPERTY TAX	<u>ES</u>		% Change From	Taxable Assessed Value or Units	Rates per \$1000	
Taxing Purpose		Total Tax Levy	Prior Year		or per Unit	Tax Amount
County Tax - 2014		974,852	6.0	100,000.00	8.311893	831.19
Medicaid		572,071	-1.1	100,000.00	4.877657	487.77
Town Tax - 2014		470,669	0.5	100,000.00	4.008312	400.83
Arcade Fire	TOTAL	51,819	8.6	100,000.00	.610259	61.03
If 65 or over, and this is your primary residence, you may be						
eligible for a Sr. Citizen exemption. You must apply by 3/1.						

Property description(s): 07 06 04

Penaity/Interest	<u>Amount</u>	<u> 1 otai Due</u>
0.00	1,780.82	1,780.82
17.81	1,780.82	1,798.63
35.62	1,780.82	1,816.44
	0.00 17.81	0.00 1,780.82 17.81 1,780.82

TOTAL TAXES DUE

\$1,780.82

Apply For Third Party Notification By: 12/15/2014

CHECK BOX [] AND RETURN ENTIRE BILL FOR RECEIPT

Bill No. 001105 2014 TOWN & COUNTY TAXES 044200 6.003-2-42.2 RECEIVER'S STUB Town of: Freedom Pay By: 01/31/2014 Bank Code 012 0.00 1,780.82 1.780.82 School: Yorkshire/pioneer 02/28/2014 17.81 1,780.82 1,798.63 Property Address: 1676 Green Rd TOTAL TAXES DUE 03/31/2014 1,780.82 1,816.44 35.62 \$1,780.82

Simmons Judith 1676 Green Rd Freedom, NY 14065



* For Fiscal Year 01/01/2014 to 12/31/2014

* Warrant Date 12/11/2013

Bill No. Sequence No.

001161 1193

Page No.

1 of 1

MAKE CHECKS PAYABLE TO:

Freedom Tax Collector 1188 Eagle Street POB 89 Sandusky, NY 14133

716-492-0961 ext 1

TO PAY IN PERSON

1188 Eagle St Mon 9:00AM-1PM

Wed 1-4PM (Jan only)

Thurs 1-4PM (Jan only) & 6-9PM

Fri 9:00AM-1PM Sat 9:00AM - Noon

Steckmeyer Berth A 11114 Galen Hill Rd Freedom, NY 14065

SWIS S/B/L ADDRESS & LEGAL DESCRIPTION & CK DIGIT

14.001-3-19 044200

Address: 11114 Galen Hill Rd

Town of: Freedom

School: Yorkshire/pioneer

NYS Tax & Finance School District Code:

77,200

100.00

77,200

210 - 1 Family Res Roll Sect. 1

Parcel Acreage: 1.80 Account No. 0225 **Bank Code** 012

Estimated State Aid:

CNTY 19,991,024

TOWN 101,000

PROPERTY TAXPAYER'S BILL OF RIGHTS

The Total Assessed Value of this property is:

For more information, call your assessor at 716/492-0961

The Uniform Percentage of Value used to establish assessments in your municipality was: The assessor estimates the Full Market Value of this property as of July 1, 2012 was:

If you feel your assessment is too high, you have the right to seek a reduction in the future. For further information, please talk to your assessor or go to www.cattco.org/real_property. Please note that the period for filing complaints on the above assessment has passed.

Value Tax Purpose Full Value Estimate Value Exemption Exemption Tax Purpose Full Value Estimate

PROPERTY TAXES Taxing Purpose	Total Tax Levy	% Change From <u>Prior Year</u>	Taxable Assessed Value or Units	Rates per \$1000 or per Unit	Tax Amount			
County Tax - 2014	974,852	6.0	77,200.00	8.311893	641.68			
Medicaid	572,071	-1.1	77,200.00	4.877657	376.56			
Town Tax - 2014	470,669	0.5	77,200.00	4.008312	309.44			
Famersville Fire TOT	AL 20,463	15.3	77,200.00	1.016363	78.46			
If 65 or over, and this is your primary residence, you may be								
eligible for a Sr. Citizen exe	eligible for a Sr. Citizen exemption. You must apply by 3/1.							

Property description(s): 29 06 03

renaity/interest	Amount	<u> 1 otai Due</u>
0.00	1,406.14	1,406.14
14.06	1,406.14	1,420.20
28.12	1,406.14	1,434.26
	0.00 14.06	0.00 1,406.14 14.06 1,406.14

TOTAL TAXES DUE

\$1,406.14

Apply For Third Party Notification By: 12/15/2014

CHECK BOX [] AND RETURN ENTIRE BILL FOR RECEIPT

Bill No. 001161 2014 TOWN & COUNTY TAXES 044200 14.001-3-19 RECEIVER'S STUB Town of: Freedom Pay By: 01/31/2014 Bank Code 012 0.00 1,406.14 1.406.14 School: Yorkshire/pioneer 02/28/2014 14.06 1,406.14 1,420.20 Property Address: 11114 Galen Hill Rd TOTAL TAXES DUE 03/31/2014 28.12 1,406.14 1,434.26 \$1,406.14

Steckmeyer Berth A 11114 Galen Hill Rd Freedom, NY 14065



* For Fiscal Year 01/01/2014 to 12/31/2014

Bill No. Sequence No.

001231 1194

Page No. 1 of 1

MAKE CHECKS PAYABLE TO:

* Warrant Date 12/11/2013

Freedom Tax Collector 1188 Eagle Street POB 89 Sandusky, NY 14133

716-492-0961 ext 1

TO PAY IN PERSON

1188 Eagle St Mon 9:00AM-1PM Wed 1-4PM (Jan only)

Thurs 1-4PM (Jan only) & 6-9PM

Fri 9:00AM-1PM Sat 9:00AM - Noon

Waldron Douglas G Waldron Catherine A 1393 Eagle St PO Box 152 Sandusky, NY 14133

SWIS S/B/L ADDRESS & LEGAL DESCRIPTION & CK DIGIT

044200 14.005-2-31 Address: 1393 Eagle St Town of: Freedom

School: Yorkshire/pioneer

NYS Tax & Finance School District Code:

57,000

100.00

57,000

210 - 1 Family Res Roll Sect. 1 **Parcel Dimensions:** 99.00 X 173.00

Account No. 0071 **Bank Code** 012

Estimated State Aid:

CNTY 19,991,024

TOWN 101,000

PROPERTY TAXPAYER'S BILL OF RIGHTS

The Total Assessed Value of this property is:

The Uniform Percentage of Value used to establish assessments in your municipality was: The assessor estimates the Full Market Value of this property as of July 1, 2012 was:

If you feel your assessment is too high, you have the right to seek a reduction in the future. For further information, please talk to your assessor or go to www.cattco.org/real_property. Please note that the period for filing complaints

on the above assessment has passed.

For more information, call your assessor at 716/492-0961

Exemption	Value Tax Purpose	Full Value Estimate	<u>Exemption</u>	<u>Value</u> <u>Tax Purpose</u>	Full Value Estimate
Aged C/t	28,500 COUNTY	28,500	Aged C/t	28,500 TOWN	28,500

PROPERTY TAXI Taxing Purpose	ES	Total Tax Levy	% Change From <u>Prior Year</u>	Taxable Assessed Value or Units	Rates per \$1000 or per Unit	Tax Amount
County Tax - 2014		974,852	6.0	28,500.00	8.311893	236.89
Medicaid		572,071	-1.1	28,500.00	4.877657	139.01
Town Tax - 2014		470,669	0.5	28,500.00	4.008312	114.24
Arcade Fire	TOTAL	51,819	8.6	57,000.00	.610259	34.78
Light	TOTAL	2,500	0.0	57,000.00	.245637	14.00
If 65 or over, and this is your primary residence, you may be						
eligible for a Sr. Citizen exemption. You must apply by 3/1.						

Property description(s): 38 06 03

PENALTY SCHEDULE	renaity/interest	Amount	1 otal Due
Due By: 01/31/2014	0.00	538.92	538.92
02/28/2014	5.39	538.92	544.31
03/31/2014	10.78	538.92	549.70

TOTAL TAXES DUE

\$538.92

Apply For Third Party Notification By: 12/15/2014

CHECK BOX [] AND RETURN ENTIRE BILL FOR RECEIPT

Bill No. 001231 2014 TOWN & COUNTY TAXES 044200 14.005-2-31 RECEIVER'S STUB Town of: Freedom 538.92 Bank Code 012 Pay By: 01/31/2014 0.00 538.92 School: Yorkshire/pioneer 02/28/2014 5.39 538.92 544.31 Property Address: 1393 Eagle St TOTAL TAXES DUE 03/31/2014 10.78 538.92 549.70 \$538.92

Waldron Douglas G Waldron Catherine A 1393 Eagle St PO Box 152 Sandusky, NY 14133



* For Fiscal Year 01/01/2014 to 12/31/2014

* Warrant Date 12/11/2013

Bill No. Sequence No.

001236

Page No.

1195 1 of 1

MAKE CHECKS PAYABLE TO:

Freedom Tax Collector 1188 Eagle Street POB 89 Sandusky, NY 14133

716-492-0961 ext 1

TO PAY IN PERSON

1188 Eagle St Mon 9:00AM-1PM

Wed 1-4PM (Jan only)

Thurs 1-4PM (Jan only) & 6-9PM

Fri 9:00AM-1PM Sat 9:00AM - Noon

Wargula Carolyn 0

10840 Brown School House Rd

Freedom, NY 14065

SWIS S/B/L ADDRESS & LEGAL DESCRIPTION & CK DIGIT

13.004-1-4.13 044200

Address: 10840 Brown School House Rd

Town of: Freedom

School: Yorkshire/pioneer

NYS Tax & Finance School District Code:

210 - 1 Family Res Roll Sect. 1

Parcel Acreage: 4.45

Account No. 1451 **Bank Code** 012

Estimated State Aid:

CNTY 19,991,024

TOWN 101,000

PROPERTY TAXPAYER'S BILL OF RIGHTS

The Total Assessed Value of this property is:

For more information, call your assessor at 716/492-0961

143,000

The Uniform Percentage of Value used to establish assessments in your municipality was: 100.00 The assessor estimates the Full Market Value of this property as of July 1, 2012 was: 143,000

If you feel your assessment is too high, you have the right to seek a reduction in the future. For further information, please talk to your assessor or go to www.cattco.org/real_property. Please note that the period for filing complaints on the above assessment has passed.

Value Tax Purpose Full Value Estimate Value Exemption Exemption Tax Purpose Full Value Estimate

PROPERTY TAX Taxing Purpose	<u>ES</u>	Total Tax Levy	% Change From <u>Prior Year</u>	Taxable Assessed Value or Units	Rates per \$1000 or per Unit	Tax Amount		
County Tax - 2014		974,852	6.0	143,000.00	8.311893	1,188.60		
Medicaid		572,071	-1.1	143,000.00	4.877657	697.50		
Town Tax - 2014		470,669	0.5	143,000.00	4.008312	573.19		
Arcade Fire	TOTAL	51,819	8.6	143,000.00	.610259	87.27		
If 65 or over, and this is your primary residence, you may be								
eligible for a Sr. Cit	eligible for a Sr. Citizen exemption. You must apply by 3/1.							

Property description(s): 12 06 04 Ff 1055.00

Penaity/Interest	Amount	<u> 1 otal Due</u>
0.00	2,546.56	2,546.56
25.47	2,546.56	2,572.03
50.93	2,546.56	2,597.49
	0.00 25.47	0.00 2,546.56 25.47 2,546.56

TOTAL TAXES DUE

\$2,546.56

\$2,546.56

Apply For Third Party Notification By: 12/15/2014

CHECK BOX [] AND RETURN ENTIRE BILL FOR RECEIPT

Bill No. 001236 2014 TOWN & COUNTY TAXES 044200 13.004-1-4.13 RECEIVER'S STUB Town of: Freedom Pay By: 01/31/2014 Bank Code 012 0.00 2,546.56 2,546.56 School: Yorkshire/pioneer 02/28/2014 25.47 2,546.56 2,572.03 Property Address: 10840 Brown School House Rd TOTAL TAXES DUE 03/31/2014 50.93 2,546.56 2,597.49

Wargula Carolyn 0 10840 Brown School House Rd Freedom, NY 14065



* For Fiscal Year 01/01/2014 to 12/31/2014

* Warrant Date 12/11/2013

Bill No. Sequence No.

Page No.

000685

1 of 1

1196

MAKE CHECKS PAYABLE TO:

Freedom Tax Collector 1188 Eagle Street POB 89 Sandusky, NY 14133

716-492-0961 ext 1

TO PAY IN PERSON

1188 Eagle St Mon 9:00AM-1PM

Wed 1-4PM (Jan only)

Thurs 1-4PM (Jan only) & 6-9PM

Fri 9:00AM-1PM Sat 9:00AM - Noon

Kuczynski Robert P Kuczynski Linda PO Box 53 Sandusky, NY 14133

SWIS S/B/L ADDRESS & LEGAL DESCRIPTION & CK DIGIT

23.002-2-3.1 044200 Address: 10310 Rte 98 Town of: Freedom

School: Yorkshire/pioneer

NYS Tax & Finance School District Code:

88,000

100.00

88,000

210 - 1 Family Res Roll Sect. 1

Parcel Acreage: 8.35 Account No. 0310 **Bank Code** 014

Estimated State Aid:

CNTY 19,991,024

TOWN 101,000

PROPERTY TAXPAYER'S BILL OF RIGHTS

The Total Assessed Value of this property is:

The Uniform Percentage of Value used to establish assessments in your municipality was:

The assessor estimates the Full Market Value of this property as of July 1, 2012 was:

If you feel your assessment is too high, you have the right to seek a reduction in the future. For further information, please talk to your assessor or go to www.cattco.org/real_property. Please note that the period for filing complaints on the above assessment has passed.

Exemption	Value	Tax Purpose	Full Value Estimate	Exemption	Value	Tax Purpose	Full Value Estimate
Exchiption	v aruc	Tux Turpose	I dii value Estillate	Excliption	v aruc	Tax Turpose	Tull value Estillate

PROPERTY TAXE	<u>S</u>		% Change From	Taxable Assessed Value or Units	Rates per \$1000	
Taxing Purpose		Total Tax Levy	Prior Year	1	or per Unit	Tax Amount
County Tax - 2014		974,852	6.0	88,000.00	8.311893	731.45
Medicaid		572,071	-1.1	88,000.00	4.877657	429.23
Town Tax - 2014		470,669	0.5	88,000.00	4.008312	352.73
Famersville Fire	TOTAL	20,463	15.3	88,000.00	1.016363	89.44
If 65 or over, and this is your primary residence, you may be						
eligible for a Sr. Citiz	zen exemption	. You must apply by 3/1.				
For more information, call your assessor at 716/492-0961						

Property description(s): 17/18 06 03

Penaity/Interest	Amount	<u> 1 otal Due</u>	
0.00	1,602.85	1,602.85	T
16.03	1,602.85	1,618.88	
32.06	1,602.85	1,634.91	
	0.00 16.03	0.00 1,602.85 16.03 1,602.85	0.00 1,602.85 1,602.85 16.03 1,602.85 1,618.88

OTAL TAXES DUE

\$1,602.85

Apply For Third Party Notification By: 12/15/2014

CHECK BOX [] AND RETURN ENTIRE BILL FOR RECEIPT

Bill No. 000685 2014 TOWN & COUNTY TAXES 044200 23.002-2-3.1 RECEIVER'S STUB Town of: Freedom Pay By: 01/31/2014 Bank Code 014 0.00 1,602.85 1,602.85 School: Yorkshire/pioneer 02/28/2014 16.03 1,602.85 1,618.88 Property Address: 10310 Rte 98 TOTAL TAXES DUE 03/31/2014 1,602.85 1,634.91 32.06 \$1,602.85

Kuczynski Robert P Kuczynski Linda PO Box 53 Sandusky, NY 14133



* For Fiscal Year 01/01/2014 to 12/31/2014

* Warrant Date 12/11/2013

Bill No. Sequence No.

000755

Page No.

1197 1 of 1

MAKE CHECKS PAYABLE TO:

Freedom Tax Collector 1188 Eagle Street POB 89 Sandusky, NY 14133

716-492-0961 ext 1

TO PAY IN PERSON

1188 Eagle St Mon 9:00AM-1PM Wed 1-4PM (Jan only)

Thurs 1-4PM (Jan only) & 6-9PM

Fri 9:00AM-1PM Sat 9:00AM - Noon

Makowski David J Makowski Nancy A 708 Eagle St Arcade, NY 14009

SWIS S/B/L ADDRESS & LEGAL DESCRIPTION & CK DIGIT

6.004-1-1.2 044200 Address: 708 Eagle St Town of: Freedom

School: Yorkshire/pioneer

NYS Tax & Finance School District Code:

210 - 1 Family Res Roll Sect. 1 Parcel Acreage: 2.10

145,000

Account No. 1216 **Bank Code** 014

Estimated State Aid:

CNTY 19,991,024

TOWN 101,000

PROPERTY TAXPAYER'S BILL OF RIGHTS

The Total Assessed Value of this property is:

The Uniform Percentage of Value used to establish assessments in your municipality was: 100.00 The assessor estimates the Full Market Value of this property as of July 1, 2012 was: 145,000

If you feel your assessment is too high, you have the right to seek a reduction in the future. For further information, please talk to your assessor or go to www.cattco.org/real_property. Please note that the period for filing complaints on the above assessment has passed.

Exemption	<u>Value</u>	Tax Purpose	Full Value Estimate	Exemption	Value	Tax Purpose	Full Value Estimate
------------------	--------------	-------------	---------------------	------------------	-------	-------------	---------------------

PROPERTY TAXES Taxing Purpose	Total Tax Levy	% Change From <u>Prior Year</u>	Taxable Assessed Value or Units	Rates per \$1000 or per Unit	Tax Amount	
County Tax - 2014	974,852	6.0	145,000.00	8.311893	1,205.22	
Medicaid	572,071	-1.1	145,000.00	4.877657	707.26	
Town Tax - 2014	470,669	0.5	145,000.00	4.008312	581.21	
Arcade Fire TOTA	L 51,819	8.6	145,000.00	.610259	88.49	
If 65 or over, and this is your primary residence, you may be						
eligible for a Sr. Citizen exemption. You must apply by 3/1.						
For more information, call your assessor at 716/492-0961						

Property description(s): 24 06 03

PENALTY SCHEDULE	renaity/interest	Amount	Total Due
Due By: 01/31/2014	0.00	2,582.18	2,582.18
02/28/2014	25.82	2,582.18	2,608.00
03/31/2014	51.64	2,582.18	2,633.82

TOTAL TAXES DUE

\$2,582.18

Apply For Third Party Notification By: 12/15/2014

CHECK BOX [] AND RETURN ENTIRE BILL FOR RECEIPT

Bill No. 000755 2014 TOWN & COUNTY TAXES 044200 RECEIVER'S STUB 6.004-1-1.2 Freedom Town of: Pay By: 01/31/2014 Bank Code 014 0.00 2,582,18 2,582,18 School: Yorkshire/pioneer 02/28/2014 25.82 2,582.18 2,608.00 Property Address: 708 Eagle St TOTAL TAXES DUE 2,633.82 03/31/2014 51.64 2,582.18 \$2,582.18

Makowski David J Makowski Nancy A 708 Eagle St Arcade, NY 14009



* For Fiscal Year 01/01/2014 to 12/31/2014

* Warrant Date 12/11/2013

Bill No. Sequence No.

001103

Page No.

1198 1 of 1

MAKE CHECKS PAYABLE TO:

Freedom Tax Collector

1188 Eagle Street POB 89 Sandusky, NY 14133

716-492-0961 ext 1

TO PAY IN PERSON

1188 Eagle St Mon 9:00AM-1PM

Wed 1-4PM (Jan only)

Thurs 1-4PM (Jan only) & 6-9PM

Fri 9:00AM-1PM Sat 9:00AM - Noon

Siddle Shawn K Siddle Julie A 10571 Osmun Rd

Farmersville Sta. NY 14060

SWIS S/B/L ADDRESS & LEGAL DESCRIPTION & CK DIGIT

14.004-1-27.2 044200

Address: 10571 Osmun Rd

Town of: Freedom

School: Yorkshire/pioneer

NYS Tax & Finance School District Code:

42,500

100.00

42,500

312 - Vac w/imprv Roll Sect. 1

Parcel Acreage: 27.00 Account No. 0265 **Bank Code** 014

Estimated State Aid:

CNTY 19,991,024

TOWN 101,000

PROPERTY TAXPAYER'S BILL OF RIGHTS

The Total Assessed Value of this property is:

The Uniform Percentage of Value used to establish assessments in your municipality was: The assessor estimates the Full Market Value of this property as of July 1, 2012 was:

If you feel your assessment is too high, you have the right to seek a reduction in the future. For further information, please talk to your assessor or go to www.cattco.org/real_property. Please note that the period for filing complaints on the above assessment has passed.

Value Tax Purpose Full Value Estimate Value Exemption Exemption Tax Purpose Full Value Estimate

PROPERTY TAXES			% Change From	Taxable Assessed Value or Units	Rates per \$1000		
Taxing Purpose		Total Tax Levy	Prior Year		or per Unit	Tax Amount	
County Tax - 2014		974,852	6.0	42,500.00	8.311893	353.26	
Medicaid		572,071	-1.1	42,500.00	4.877657	207.30	
Town Tax - 2014		470,669	0.5	42,500.00	4.008312	170.35	
Famersville Fire	TOTAL	20,463	15.3	42,500.00	1.016363	43.20	
If 65 or over, and this is your primary residence, you may be							
eligible for a Sr. Citizen exemption. You must apply by 3/1.							

Property description(s): 19 06 03 L/p 937-231

For more information, call your assessor at 716/492-0961

PENALTY SCHEDULE	renaity/interest	Amount	10tai Due
Due By: 01/31/2014	0.00	774.11	774.11
02/28/2014	7.74	774.11	781.85
03/31/2014	15.48	774.11	789.59

TOTAL TAXES DUE

\$774.11

Apply For Third Party Notification By: 12/15/2014

CHECK BOX [] AND RETURN ENTIRE BILL FOR RECEIPT

Bill No. 001103 2014 TOWN & COUNTY TAXES 044200 14.004-1-27.2 RECEIVER'S STUB Town of: Freedom Pay By: 01/31/2014 Bank Code 014 0.00 774.11 774.11 School: Yorkshire/pioneer 02/28/2014 7.74 774.11 781.85 Property Address: 10571 Osmun Rd TOTAL TAXES DUE 03/31/2014 15.48 774.11 789.59 \$774.11

Siddle Shawn K Siddle Julie A 10571 Osmun Rd Farmersville Sta, NY 14060



* For Fiscal Year 01/01/2014 to 12/31/2014

* Warrant Date 12/11/2013

Bill No. Sequence No.

000019

Page No.

1199 1 of 1

MAKE CHECKS PAYABLE TO:

Freedom Tax Collector 1188 Eagle Street POB 89 Sandusky, NY 14133

716-492-0961 ext 1

TO PAY IN PERSON

1188 Eagle St Mon 9:00AM-1PM

Wed 1-4PM (Jan only)

Thurs 1-4PM (Jan only) & 6-9PM

Fri 9:00AM-1PM Sat 9:00AM - Noon

Arnold Brian W Arnold Angela F 11775 Rte 98 Freedom, NY 14065 SWIS S/B/L ADDRESS & LEGAL DESCRIPTION & CK DIGIT

6.003-1-27 044200 Address: 11775 Rte 98 Town of: Freedom

School: Yorkshire/pioneer

NYS Tax & Finance School District Code:

210 - 1 Family Res Roll Sect. 1 Parcel Acreage: 6.55

131.600

100.00

131,600

Account No. 0395 **Bank Code** 017

Estimated State Aid:

CNTY 19,991,024

TOWN 101,000

PROPERTY TAXPAYER'S BILL OF RIGHTS

The Total Assessed Value of this property is:

For more information, call your assessor at 716/492-0961

The Uniform Percentage of Value used to establish assessments in your municipality was: The assessor estimates the Full Market Value of this property as of July 1, 2012 was:

If you feel your assessment is too high, you have the right to seek a reduction in the future. For further information, please talk to your assessor or go to www.cattco.org/real_property. Please note that the period for filing complaints on the above assessment has passed.

Value Tax Purpose Full Value Estimate Value Exemption Exemption Tax Purpose Full Value Estimate

PROPERTY TAXE	<u>ES</u>		% Change From	Taxable Assessed Value or Units	Rates per \$1000		
Taxing Purpose		Total Tax Levy	Prior Year		or per Unit	Tax Amount	
County Tax - 2014		974,852	6.0	131,600.00	8.311893	1,093.85	
Medicaid		572,071	-1.1	131,600.00	4.877657	641.90	
Town Tax - 2014		470,669	0.5	131,600.00	4.008312	527.49	
Arcade Fire	TOTAL	51,819	8.6	131,600.00	.610259	80.31	
If 65 or over, and this is your primary residence, you may be							
eligible for a Sr. Citizen exemption. You must apply by 3/1.							

Property description(s): 07 06 04

PENALTY SCHEDULI	<u>Penaity/Interest</u>	<u>Amount</u>	Total Due
Due By: 01/31/2014	0.00	2,343.55	2,343.55
02/28/2014	23.44	2,343.55	2,366.99
03/31/2014	46.87	2,343.55	2,390.42

TOTAL TAXES DUE

\$2,343.55

Apply For Third Party Notification By: 12/15/2014

CHECK BOX [] AND RETURN ENTIRE BILL FOR RECEIPT

Bill No. 000019 2014 TOWN & COUNTY TAXES 044200 RECEIVER'S STUB 6.003-1-27 Town of: Freedom Pay By: 01/31/2014 Bank Code 017 0.00 2.343.55 2.343.55 School: Yorkshire/pioneer 02/28/2014 23.44 2,343.55 2,366.99 Property Address: TOTAL TAXES DUE 11775 Rte 98 03/31/2014 46.87 2,343.55 2,390.42 \$2,343.55

Arnold Brian W Arnold Angela F 11775 Rte 98 Freedom, NY 14065



* For Fiscal Year 01/01/2014 to 12/31/2014

* Warrant Date 12/11/2013

Bill No. Sequence No.

000023

Page No.

1200 1 of 1

MAKE CHECKS PAYABLE TO:

Freedom Tax Collector 1188 Eagle Street POB 89 Sandusky, NY 14133

716-492-0961 ext 1

TO PAY IN PERSON

1188 Eagle St Mon 9:00AM-1PM

Wed 1-4PM (Jan only) Thurs 1-4PM (Jan only) & 6-9PM

Fri 9:00AM-1PM Sat 9:00AM - Noon

Ashcroft Jeffery Ashcroft Kathleen 11891 Sunrise Ln Arcade, NY 14009

SWIS S/B/L ADDRESS & LEGAL DESCRIPTION & CK DIGIT

6.003-4-22.1 044200

Address: 11891 Sunrise Ln

Town of: Freedom

Yorkshire/pioneer School:

NYS Tax & Finance School District Code:

146,200

100.00

146,200

210 - 1 Family Res Roll Sect. 1

Parcel Acreage: 2.20 Account No. 0011

Bank Code 017

Estimated State Aid:

CNTY 19,991,024

TOWN 101,000

PROPERTY TAXPAYER'S BILL OF RIGHTS

The Total Assessed Value of this property is:

The Uniform Percentage of Value used to establish assessments in your municipality was: The assessor estimates the Full Market Value of this property as of July 1, 2012 was:

If you feel your assessment is too high, you have the right to seek a reduction in the future. For further information, please talk to your assessor or go to www.cattco.org/real_property. Please note that the period for filing complaints on the above assessment has passed.

Value Tax Purpose Full Value Estimate Value Exemption Exemption Tax Purpose Full Value Estimate

PROPERTY TAX	<u>ES</u>		% Change From	Taxable Assessed Value or Units	Rates per \$1000			
Taxing Purpose		Total Tax Levy	Prior Year		or per Unit	Tax Amount		
County Tax - 2014		974,852	6.0	146,200.00	8.311893	1,215.20		
Medicaid		572,071	-1.1	146,200.00	4.877657	713.11		
Town Tax - 2014		470,669	0.5	146,200.00	4.008312	586.02		
Arcade Fire	TOTAL	51,819	8.6	146,200.00	.610259	89.22		
If 65 or over, and th	nis is your prima	ry residence, you may be						
eligible for a Sr. Cit	eligible for a Sr. Citizen exemption. You must apply by 3/1.							

Property description(s): 32 06 03 Roger Abell Sub Div

For more information, call your assessor at 716/492-0961

Penaity/Interest	Amount	<u> 1 otai Due</u>
0.00	2,603.55	2,603.55
26.04	2,603.55	2,629.59
52.07	2,603.55	2,655.62
	0.00 26.04	0.00 2,603.55 26.04 2,603.55

TOTAL TAXES DUE

\$2,603.55

Apply For Third Party Notification By: 12/15/2014

CHECK BOX [] AND RETURN ENTIRE BILL FOR RECEIPT

Bill No. 000023 2014 TOWN & COUNTY TAXES 044200 6.003-4-22.1 RECEIVER'S STUB Town of: Freedom Pay By: 01/31/2014 Bank Code 017 0.00 2,603.55 2,603.55 School: Yorkshire/pioneer 02/28/2014 26.04 2,603.55 2,629.59 Property Address: TOTAL TAXES DUE 11891 Sunrise Ln 03/31/2014 52.07 2,603.55 2,655.62 \$2,603.55

Ashcroft Jeffery Ashcroft Kathleen 11891 Sunrise Ln Arcade, NY 14009



* For Fiscal Year 01/01/2014 to 12/31/2014

* Warrant Date 12/11/2013

Bill No. Sequence No.

000077

Page No.

1201 1 of 1

MAKE CHECKS PAYABLE TO:

Freedom Tax Collector 1188 Eagle Street POB 89 Sandusky, NY 14133

716-492-0961 ext 1

TO PAY IN PERSON

1188 Eagle St Mon 9:00AM-1PM

Wed 1-4PM (Jan only)

Thurs 1-4PM (Jan only) & 6-9PM Fri 9:00AM-1PM Sat 9:00AM - Noon

Becker Kathleen M 11441 Nys Rte 98 Freedom, NY 14065

SWIS S/B/L ADDRESS & LEGAL DESCRIPTION & CK DIGIT

14.005-2-5 044200 Address: 11441 Rte 98 Town of: Freedom

School: Yorkshire/pioneer

NYS Tax & Finance School District Code:

85,000

100.00

85,000

210 - 1 Family Res Roll Sect. 1 **Parcel Dimensions:** 86.00 X 295.00

Account No. 0429 **Bank Code** 017

Estimated State Aid:

CNTY 19,991,024

TOWN 101,000

PROPERTY TAXPAYER'S BILL OF RIGHTS

The Total Assessed Value of this property is:

The Uniform Percentage of Value used to establish assessments in your municipality was: The assessor estimates the Full Market Value of this property as of July 1, 2012 was:

If you feel your assessment is too high, you have the right to seek a reduction in the future. For further information, please talk to your assessor or go to www.cattco.org/real_property. Please note that the period for filing complaints

on the above assessment has passed.

For more information, call your assessor at 716/492-0961

Exemption	Value	Tax Purpose	Full Value Estimate	Exemption	Value	Tax Purpose	Full Value Estimate
Exchiption	v aruc	Tux Turpose	I dii value Estillate	Excliption	v aruc	Tax Turpose	Tull value Estillate

PROPERTY TAX	KES		% Change From	Taxable Assessed Value or Units	Rates per \$1000	
Taxing Purpose		Total Tax Levy	Prior Year		<u>or per Unit</u>	Tax Amount
County Tax - 2014	1	974,852	6.0	85,000.00	8.311893	706.51
Medicaid		572,071	-1.1	85,000.00	4.877657	414.60
Town Tax - 2014		470,669	0.5	85,000.00	4.008312	340.71
Arcade Fire	TOTAL	51,819	8.6	85,000.00	.610259	51.87
Light	TOTAL	2,500	0.0	85,000.00	.245637	20.88
If 65 or over, and t	his is your prima	ry residence, you may be				
eligible for a Sr. C	itizen exemption.	You must apply by 3/1.				

Property description(s): 38 06 03

PENALTY SCHEDULE	renaity/interest	Amount	Total Due
Due By: 01/31/2014	0.00	1,534.57	1,534.57
02/28/2014	15.35	1,534.57	1,549.92
03/31/2014	30.69	1,534.57	1,565.26

TOTAL TAXES DUE

\$1,534.57

Apply For Third Party Notification By: 12/15/2014

CHECK BOX [] AND RETURN ENTIRE BILL FOR RECEIPT

Bill No. 000077 2014 TOWN & COUNTY TAXES 044200 RECEIVER'S STUB 14.005-2-5 Town of: Freedom Pay By: 01/31/2014 Bank Code 017 0.00 1.534.57 1.534.57 School: Yorkshire/pioneer 02/28/2014 15.35 1,534.57 1,549.92 11441 Rte 98 Property Address: TOTAL TAXES DUE 03/31/2014 30.69 1,534.57 1,565.26 \$1,534.57

Becker Kathleen M 11441 Nys Rte 98 Freedom, NY 14065



* For Fiscal Year 01/01/2014 to 12/31/2014

* Warrant Date 12/11/2013

Bill No. Sequence No. Page No.

000084

1202 1 of 1

MAKE CHECKS PAYABLE TO:

Freedom Tax Collector 1188 Eagle Street POB 89 Sandusky, NY 14133

716-492-0961 ext 1

TO PAY IN PERSON

1188 Eagle St Mon 9:00AM-1PM Wed 1-4PM (Jan only)

Thurs 1-4PM (Jan only) & 6-9PM

Fri 9:00AM-1PM Sat 9:00AM - Noon

Belscher Mark J Belscher Tammy L 11076 Sandbank Rd Freedom, NY 14065

SWIS S/B/L ADDRESS & LEGAL DESCRIPTION & CK DIGIT

14.003-1-5.3 044200

Address: 11076 Sandbank Rd

Town of: Freedom

School: Yorkshire/pioneer

NYS Tax & Finance School District Code:

52,800

100.00

52,800

270 - Mfg housing Roll Sect. 1

Parcel Acreage: 4.87 Account No. 1060 **Bank Code** 017

Estimated State Aid:

CNTY 19,991,024

TOWN 101,000

PROPERTY TAXPAYER'S BILL OF RIGHTS

The Total Assessed Value of this property is:

For more information, call your assessor at 716/492-0961

The Uniform Percentage of Value used to establish assessments in your municipality was: The assessor estimates the Full Market Value of this property as of July 1, 2012 was:

If you feel your assessment is too high, you have the right to seek a reduction in the future. For further information, please talk to your assessor or go to www.cattco.org/real_property. Please note that the period for filing complaints on the above assessment has passed.

Value Tax Purpose Full Value Estimate Value Exemption Exemption Tax Purpose Full Value Estimate

PROPERTY TAXES	<u>S</u>		% Change From	Taxable Assessed Value or Units	Rates per \$1000	
Taxing Purpose		Total Tax Levy	Prior Year		or per Unit	Tax Amount
County Tax - 2014		974,852	6.0	52,800.00	8.311893	438.87
Medicaid		572,071	-1.1	52,800.00	4.877657	257.54
Town Tax - 2014		470,669	0.5	52,800.00	4.008312	211.64
Famersville Fire	TOTAL	20,463	15.3	52,800.00	1.016363	53.66
If 65 or over, and this	is your primar	y residence, you may be				
eligible for a Sr. Citiz	en exemption.	You must apply by 3/1.				

Property description(s): 37 06 03

renaity/interest	Amount	<u> 10tai Due</u>	
0.00	961.71	961.71	T
9.62	961.71	971.33	
19.23	961.71	980.94	
	0.00 9.62	0.00 961.71 9.62 961.71	0.00 961.71 961.71 9.62 961.71 971.33

TOTAL TAXES DUE

\$961.71

Apply For Third Party Notification By: 12/15/2014



CHECK BOX [] AND RETURN ENTIRE BILL FOR RECEIPT

Bill No. 000084 2014 TOWN & COUNTY TAXES 044200 14.003-1-5.3 RECEIVER'S STUB Town of: Freedom Pay By: 01/31/2014 Bank Code 017 0.00 961.71 961.71 School: Yorkshire/pioneer 02/28/2014 9.62 961.71 971.33 Property Address: TOTAL TAXES DUE 11076 Sandbank Rd 980.94 03/31/2014 19.23 961.71 \$961.71

Belscher Mark J Belscher Tammy L 11076 Sandbank Rd Freedom, NY 14065



* For Fiscal Year 01/01/2014 to 12/31/2014

* Warrant Date 12/11/2013

Bill No. Sequence No.

000086 1203

Page No.

1 of 1

Roll Sect. 1

MAKE CHECKS PAYABLE TO:

Freedom Tax Collector 1188 Eagle Street POB 89 Sandusky, NY 14133

716-492-0961 ext 1

TO PAY IN PERSON

1188 Eagle St Mon 9:00AM-1PM Wed 1-4PM (Jan only)

Thurs 1-4PM (Jan only) & 6-9PM

Fri 9:00AM-1PM Sat 9:00AM - Noon

Bennett Robert P Bennett Pamela H 820 Hughes Rd Arcade, NY 14009

SWIS S/B/L ADDRESS & LEGAL DESCRIPTION & CK DIGIT

6.004-1-48.1 044200 Address: 820 Hughes Rd Town of: Freedom

School: Yorkshire/pioneer

NYS Tax & Finance School District Code:

89,800

100.00

89,800

210 - 1 Family Res Parcel Acreage: 3.60 Account No. 0847 **Bank Code** 017

Estimated State Aid:

CNTY 19,991,024

TOWN 101,000

PROPERTY TAXPAYER'S BILL OF RIGHTS

The Total Assessed Value of this property is:

The Uniform Percentage of Value used to establish assessments in your municipality was: The assessor estimates the Full Market Value of this property as of July 1, 2012 was:

If you feel your assessment is too high, you have the right to seek a reduction in the future. For further information, please talk to your assessor or go to www.cattco.org/real_property. Please note that the period for filing complaints

on the above assessment has passed.

Exemption	Value	Tax Purpose	Full Value Estimate	Exemption	Value	Tax Purpose	Full Value Estimate
Exchiption	v aruc	Tux Turpose	I dii value Estillate	Excliption	v aruc	Tax Turpose	Tull value Estillate

PROPERTY TAX	<u>ES</u>		% Change From	Taxable Assessed Value or Units	Rates per \$1000	
Taxing Purpose		Total Tax Levy	Prior Year	Tunusci i zisesseu Vuitue or einius	or per Unit	Tax Amount
County Tax - 2014		974,852	6.0	89,800.00	8.311893	746.41
Medicaid		572,071	-1.1	89,800.00	4.877657	438.01
Town Tax - 2014		470,669	0.5	89,800.00	4.008312	359.95
Arcade Fire	TOTAL	51,819	8.6	89,800.00	.610259	54.80
If 65 or over, and this is your primary residence, you may be						
eligible for a Sr. Cit	izen exemption	. You must apply by 3/1.				
For more information, call your assessor at 716/492-0961						

Property description(s): 23 06 03

PENALTY SCHEDULE	renaity/interest	Amount	10tai Due
Due By: 01/31/2014	0.00	1,599.17	1,599.17
02/28/2014	15.99	1,599.17	1,615.16
03/31/2014	31.98	1,599.17	1,631.15

TOTAL TAXES DUE

\$1,599.17

Apply For Third Party Notification By: 12/15/2014

CHECK BOX [] AND RETURN ENTIRE BILL FOR RECEIPT

Bill No. 000086 2014 TOWN & COUNTY TAXES 044200 6.004-1-48.1 RECEIVER'S STUB Town of: Freedom Pay By: 01/31/2014 Bank Code 017 0.00 1.599.17 1,599.17 School: Yorkshire/pioneer 02/28/2014 15.99 1,599.17 1,615.16 Property Address: 820 Hughes Rd TOTAL TAXES DUE 03/31/2014 31.98 1,599.17 1,631.15 \$1,599.17

Bennett Robert P Bennett Pamela H 820 Hughes Rd Arcade, NY 14009



* For Fiscal Year 01/01/2014 to 12/31/2014

* Warrant Date 12/11/2013

Bill No. Sequence No.

000096

Page No.

1204 1 of 1

MAKE CHECKS PAYABLE TO:

Freedom Tax Collector 1188 Eagle Street POB 89 Sandusky, NY 14133

716-492-0961 ext 1

TO PAY IN PERSON

1188 Eagle St Mon 9:00AM-1PM Wed 1-4PM (Jan only)

Thurs 1-4PM (Jan only) & 6-9PM

Fri 9:00AM-1PM Sat 9:00AM - Noon

Bigelow Thomas W Bigelow Lori A 999 Bray Rd Arcade, NY 14009

SWIS S/B/L ADDRESS & LEGAL DESCRIPTION & CK DIGIT

6.003-4-3.1 044200 Address: 999 Bray Rd Town of: Freedom

School: Yorkshire/pioneer

NYS Tax & Finance School District Code:

110,200

100.00

110,200

210 - 1 Family Res Roll Sect. 1 **Parcel Dimensions:** 95.00 X 435.00

Account No. 0782 **Bank Code** 017

Estimated State Aid:

CNTY 19,991,024

TOWN 101,000

PROPERTY TAXPAYER'S BILL OF RIGHTS

The Total Assessed Value of this property is:

The Uniform Percentage of Value used to establish assessments in your municipality was: The assessor estimates the Full Market Value of this property as of July 1, 2012 was:

If you feel your assessment is too high, you have the right to seek a reduction in the future. For further information, please talk to your assessor or go to www.cattco.org/real_property. Please note that the period for filing complaints on the above assessment has passed.

Value Tax Purpose Full Value Estimate Value Exemption Exemption Tax Purpose Full Value Estimate

PROPERTY TAXE <u>Taxing Purpose</u>	<u>S</u>	Total Tax Levy	% Change From <u>Prior Year</u>	Taxable Assessed Value or Units	Rates per \$1000 or per Unit	Tax Amount
County Tax - 2014		974,852	6.0	110,200.00	8.311893	915.97
Medicaid		572,071	-1.1	110,200.00	4.877657	537.52
Town Tax - 2014		470,669	0.5	110,200.00	4.008312	441.72
Arcade Fire	TOTAL	51,819	8.6	110,200.00	.610259	67.25
If 65 or over, and this	s is your prima	ry residence, you may be				
eligible for a Sr. Citiz	zen exemption.	You must apply by 3/1.				

Roger Abell Sub Div Property description(s): 32 06 03

For more information, call your assessor at 716/492-0961

PENALTY SCHEDULE	Penalty/Interest	<u>Amount</u>	Total Due
Due By: 01/31/2014	0.00	1,962.46	1,962.46
02/28/2014	19.62	1,962.46	1,982.08
03/31/2014	39.25	1,962.46	2,001.71

TOTAL TAXES DUE

\$1,962.46

Apply For Third Party Notification By: 12/15/2014

CHECK BOX [] AND RETURN ENTIRE BILL FOR RECEIPT

Bill No. 000096 2014 TOWN & COUNTY TAXES 044200 RECEIVER'S STUB 6.003-4-3.1 Town of: Freedom Pay By: 01/31/2014 Bank Code 017 0.00 1.962.46 1.962.46 School: Yorkshire/pioneer 02/28/2014 19.62 1,962.46 1,982.08 Property Address: 999 Bray Rd TOTAL TAXES DUE 03/31/2014 39.25 1,962.46 2,001.71 \$1,962.46

Bigelow Thomas W Bigelow Lori A 999 Bray Rd Arcade, NY 14009



* For Fiscal Year 01/01/2014 to 12/31/2014

* Warrant Date 12/11/2013

Bill No. Sequence No.

000101

Roll Sect. 1

Page No.

1205 1 of 1

MAKE CHECKS PAYABLE TO:

Freedom Tax Collector 1188 Eagle Street POB 89 Sandusky, NY 14133

716-492-0961 ext 1

TO PAY IN PERSON

1188 Eagle St Mon 9:00AM-1PM Wed 1-4PM (Jan only)

Thurs 1-4PM (Jan only) & 6-9PM

Fri 9:00AM-1PM Sat 9:00AM - Noon

Blakeslee Shane L Blakeslee Elizabeth M 409 Bray Rd Arcade, NY 14009

SWIS S/B/L ADDRESS & LEGAL DESCRIPTION & CK DIGIT

6.004-1-4.10 044200 Address: 409 Bray Rd Town of: Freedom

210 - 1 Family Res

School: Yorkshire/pioneer

NYS Tax & Finance School District Code:

106,900

100.00

106,900

Parcel Acreage: 4.10 Account No. 1239 **Bank Code** 017

Estimated State Aid:

CNTY 19,991,024

TOWN 101,000

PROPERTY TAXPAYER'S BILL OF RIGHTS

The Total Assessed Value of this property is:

The Uniform Percentage of Value used to establish assessments in your municipality was: The assessor estimates the Full Market Value of this property as of July 1, 2012 was:

If you feel your assessment is too high, you have the right to seek a reduction in the future. For further information, please talk to your assessor or go to www.cattco.org/real_property. Please note that the period for filing complaints on the above assessment has passed.

For more information, call your assessor at 716/492-0961

Value Tax Purpose Full Value Estimate Value Exemption Exemption Tax Purpose Full Value Estimate

PROPERTY TAX Taxing Purpose	<u>KES</u>	Total Tax Levy	% Change From <u>Prior Year</u>	Taxable Assessed Value or Units	Rates per \$1000 or per Unit	Tax Amount
County Tax - 2014	ļ	974,852	6.0	106,900.00	8.311893	888.54
Medicaid		572,071	-1.1	106,900.00	4.877657	521.42
Town Tax - 2014		470,669	0.5	106,900.00	4.008312	428.49
Arcade Fire	TOTAL	51,819	8.6	106,900.00	.610259	65.24
If 65 or over, and t	his is your prima	ry residence, you may be				
eligible for a Sr. C	itizen exemption	You must apply by 3/1.				

Property description(s): 16 06 03

Penalty/Interest	Amount	<u> 1 otal Due</u>
0.00	1,903.69	1,903.69
19.04	1,903.69	1,922.73
38.07	1,903.69	1,941.76
	0.00 19.04	0.00 1,903.69 19.04 1,903.69

TOTAL TAXES DUE

\$1,903.69

Apply For Third Party Notification By: 12/15/2014

CHECK BOX [] AND RETURN ENTIRE BILL FOR RECEIPT

Bill No. 000101 2014 TOWN & COUNTY TAXES 044200 6.004-1-4.10 RECEIVER'S STUB Town of: Freedom Pay By: 01/31/2014 Bank Code 017 0.00 1,903.69 1,903.69 School: Yorkshire/pioneer 02/28/2014 19.04 1,903.69 1,922.73 Property Address: TOTAL TAXES DUE 409 Bray Rd 03/31/2014 38.07 1,903.69 1,941.76 \$1,903.69

Blakeslee Shane L Blakeslee Elizabeth M 409 Brav Rd Arcade, NY 14009



* For Fiscal Year 01/01/2014 to 12/31/2014

* Warrant Date 12/11/2013

Bill No. Sequence No.

Page No.

000105

1 of 1

1206

MAKE CHECKS PAYABLE TO:

Freedom Tax Collector 1188 Eagle Street POB 89 Sandusky, NY 14133

716-492-0961 ext 1

TO PAY IN PERSON

1188 Eagle St Mon 9:00AM-1PM Wed 1-4PM (Jan only)

Thurs 1-4PM (Jan only) & 6-9PM

Fri 9:00AM-1PM Sat 9:00AM - Noon

Bliss Bradlev M Bliss Jaclyn A 1354 Eagle St Arcade, NY 14009

SWIS S/B/L ADDRESS & LEGAL DESCRIPTION & CK DIGIT

14.005-1-45.1 044200 Address: 1354 Eagle St Town of: Freedom

School: Yorkshire/pioneer

NYS Tax & Finance School District Code:

210 - 1 Family Res Roll Sect. 1 Parcel Acreage: 7.08

75,900

100.00

75,900

Account No. 0366 **Bank Code** 017

Estimated State Aid:

CNTY 19,991,024

TOWN 101,000

PROPERTY TAXPAYER'S BILL OF RIGHTS

The Total Assessed Value of this property is:

The Uniform Percentage of Value used to establish assessments in your municipality was: The assessor estimates the Full Market Value of this property as of July 1, 2012 was:

If you feel your assessment is too high, you have the right to seek a reduction in the future. For further information, please talk to your assessor or go to www.cattco.org/real_property. Please note that the period for filing complaints

on the above assessment has passed.

For more information, call your assessor at 716/492-0961

Value Tax Purpose Full Value Estimate Value Exemption Exemption Tax Purpose Full Value Estimate

PROPERTY TAX	<u>ES</u>		% Change From	Taxable Assessed Value or Units	Rates per \$1000	
Taxing Purpose		Total Tax Levy	Prior Year	Tunus Tabbesseu Vunue of China	or per Unit	Tax Amount
County Tax - 2014		974,852	6.0	75,900.00	8.311893	630.87
Medicaid		572,071	-1.1	75,900.00	4.877657	370.21
Town Tax - 2014		470,669	0.5	75,900.00	4.008312	304.23
Arcade Fire	TOTAL	51,819	8.6	75,900.00	.610259	46.32
Light	TOTAL	2,500	0.0	75,900.00	.245637	18.64
If 65 or over, and the	nis is your prima	ry residence, you may be				
eligible for a Sr. Ci	tizen exemption.	You must apply by 3/1.				

Property description(s): 38 06 03

PENALTY SCHEDULE	Penalty/Interest	Amount	Total Due	ТОТ
Due By: 01/31/2014	0.00	1,370.27	1,370.27	TOT
02/28/2014	13.70	1,370.27	1,383.97	
03/31/2014	27.41	1.370.27	1.397.68	

TAL TAXES DUE

\$1,370.27

Apply For Third Party Notification By: 12/15/2014

CHECK BOX [] AND RETURN ENTIRE BILL FOR RECEIPT

Bill No. 000105 2014 TOWN & COUNTY TAXES 044200 14.005-1-45.1 RECEIVER'S STUB Freedom Town of: Pay By: 01/31/2014 Bank Code 017 0.00 1.370.27 1,370.27 School: Yorkshire/pioneer 02/28/2014 13.70 1,370.27 1,383.97 Property Address: TOTAL TAXES DUE 1354 Eagle St 03/31/2014 27.41 1,370.27 1,397.68 \$1,370.27

Bliss Bradley M Bliss Jaclyn A 1354 Eagle St Arcade, NY 14009



* For Fiscal Year 01/01/2014 to 12/31/2014

* Warrant Date 12/11/2013

Bill No. Sequence No.

000109

1207 1 of 1

Page No.

MAKE CHECKS PAYABLE TO:

Freedom Tax Collector 1188 Eagle Street POB 89 Sandusky, NY 14133

716-492-0961 ext 1

TO PAY IN PERSON

1188 Eagle St Mon 9:00AM-1PM Wed 1-4PM (Jan only)

Thurs 1-4PM (Jan only) & 6-9PM

Fri 9:00AM-1PM Sat 9:00AM - Noon

Bliss Mark D Bliss Dawn M 757 Eagle St Arcade, NY 14009

SWIS S/B/L ADDRESS & LEGAL DESCRIPTION & CK DIGIT

6.004-1-51.2 044200 Address: 757 Eagle St Town of: Freedom

School: Yorkshire/pioneer

NYS Tax & Finance School District Code:

116,800

210 - 1 Family Res Roll Sect. 1 **Parcel Dimensions:** 120.00 X 220.41

Account No. 1132 **Bank Code** 017

Estimated State Aid:

CNTY 19,991,024

TOWN 101,000

PROPERTY TAXPAYER'S BILL OF RIGHTS

The Total Assessed Value of this property is:

The Uniform Percentage of Value used to establish assessments in your municipality was: 100.00 The assessor estimates the Full Market Value of this property as of July 1, 2012 was: 116,800

If you feel your assessment is too high, you have the right to seek a reduction in the future. For further information, please talk to your assessor or go to www.cattco.org/real_property. Please note that the period for filing complaints on the above assessment has passed.

Exemption	<u>Value</u>	Tax Purpose	Full Value Estimate	Exemption	Value	Tax Purpose	Full Value Estimate
------------------	--------------	-------------	---------------------	------------------	-------	-------------	---------------------

PROPERTY TAX Taxing Purpose	<u>XES</u>	Total Tax Levy	% Change From Prior Year	Taxable Assessed Value or Units	Rates per \$1000 or per Unit	Tax Amount
County Tax - 2014	1	974.852	6.0	116,800.00	8.311893	970.83
Medicaid	•	572,071	-1.1	116,800.00	4.877657	569.71
Town Tax - 2014		470,669	0.5	116,800.00	4.008312	468.17
Arcade Fire	TOTAL	51,819	8.6	116,800.00	.610259	71.28
If 65 or over, and t	this is your prima	ry residence, you may be				
eligible for a Sr. C	itizen exemption	You must apply by 3/1.				
For more informat	ion, call your ass	essor at 716/492-0961				

Property description(s): 24 06 03

PENALTY SCHEDULE	renaity/interest	Amount	1 otai Due
Due By: 01/31/2014	0.00	2,079.99	2,079.99
02/28/2014	20.80	2,079.99	2,100.79
03/31/2014	41.60	2,079.99	2,121.59

TOTAL TAXES DUE

\$2,079.99

Apply For Third Party Notification By: 12/15/2014

CHECK BOX [] AND RETURN ENTIRE BILL FOR RECEIPT

Bill No. 000109 2014 TOWN & COUNTY TAXES 044200 6.004-1-51.2 RECEIVER'S STUB Freedom Town of: Pay By: 01/31/2014 Bank Code 017 0.00 2,079,99 2.079.99 School: Yorkshire/pioneer 02/28/2014 20.80 2,079.99 2,100.79 Property Address: 757 Eagle St TOTAL TAXES DUE 2,079.99 03/31/2014 41.60 2,121.59 \$2,079.99

Bliss Mark D Bliss Dawn M 757 Eagle St Arcade, NY 14009



* For Fiscal Year 01/01/2014 to 12/31/2014

* Warrant Date 12/11/2013

Bill No. Sequence No.

000113

Page No.

1208 1 of 1

MAKE CHECKS PAYABLE TO:

Freedom Tax Collector 1188 Eagle Street POB 89 Sandusky, NY 14133

716-492-0961 ext 1

TO PAY IN PERSON

1188 Eagle St Mon 9:00AM-1PM

Wed 1-4PM (Jan only)

Thurs 1-4PM (Jan only) & 6-9PM

Fri 9:00AM-1PM Sat 9:00AM - Noon

Blom Eric Blom Virginia 10613 Fairview Rd

Farmersville Station.NY 14060

SWIS S/B/L ADDRESS & LEGAL DESCRIPTION & CK DIGIT

14.001-2-1.5 044200 Address: 11536 Rte 98 Town of: Freedom

School: Yorkshire/pioneer

NYS Tax & Finance School District Code:

433 - Auto body Roll Sect. 1 **Parcel Dimensions:** 118.60 X 183.00

Account No. 1400 **Bank Code** 017

Estimated State Aid:

CNTY 19,991,024

TOWN 101,000

PROPERTY TAXPAYER'S BILL OF RIGHTS

The Total Assessed Value of this property is: 212,500 The Uniform Percentage of Value used to establish assessments in your municipality was: 100.00 The assessor estimates the Full Market Value of this property as of July 1, 2012 was: 212,500

If you feel your assessment is too high, you have the right to seek a reduction in the future. For further information, please talk to your assessor or go to www.cattco.org/real_property. Please note that the period for filing complaints

on the above assessment has passed.

eligible for a Sr. Citizen exemption. You must apply by 3/1. For more information, call your assessor at 716/492-0961

Value Tax Purpose Full Value Estimate Value Exemption Exemption Tax Purpose Full Value Estimate

PROPERTY TAX Taxing Purpose	<u>KES</u>	Total Tax Levy	% Change From Prior Year	Taxable Assessed Value or Units	Rates per \$1000 or per Unit	Tax Amount
Ct T 2014		074.953		212 500 00	0.211002	1.766.20
County Tax - 2014	•	974,852	6.0	212,500.00	8.311893	1,766.28
Medicaid		572,071	-1.1	212,500.00	4.877657	1,036.50
Town Tax - 2014		470,669	0.5	212,500.00	4.008312	851.77
Arcade Fire	TOTAL	51,819	8.6	212,500.00	.610259	129.68
Light	TOTAL	2,500	0.0	212,500.00	.245637	52.20
If 65 or over, and t	his is your prima	ry residence, you may be				

Property description(s): 38 06 03

Penaity/Interest	<u>Amount</u>	1 otal Due
0.00	3,836.43	3,836.43
38.36	3,836.43	3,874.79
76.73	3,836.43	3,913.16
	0.00 38.36	0.00 3,836.43 38.36 3,836.43

TOTAL TAXES DUE

\$3,836.43

Apply For Third Party Notification By: 12/15/2014

CHECK BOX [] AND RETURN ENTIRE BILL FOR RECEIPT

Bill No. 000113 2014 TOWN & COUNTY TAXES 044200 14.001-2-1.5 RECEIVER'S STUB Town of: Freedom Pay By: 01/31/2014 Bank Code 017 0.00 3.836.43 3.836.43 School: Yorkshire/pioneer 02/28/2014 38.36 3,836.43 3,874.79 Property Address: TOTAL TAXES DUE 11536 Rte 98 03/31/2014 3,913.16 76.73 3.836.43 \$3,836.43

Blom Eric Blom Virginia 10613 Fairview Rd Farmersville Station, NY 14060



* For Fiscal Year 01/01/2014 to 12/31/2014

* Warrant Date 12/11/2013

Bill No. Sequence No.

000114

Page No.

1209 1 of 1

MAKE CHECKS PAYABLE TO:

Freedom Tax Collector 1188 Eagle Street POB 89 Sandusky, NY 14133

716-492-0961 ext 1

TO PAY IN PERSON

1188 Eagle St Mon 9:00AM-1PM Wed 1-4PM (Jan only)

Thurs 1-4PM (Jan only) & 6-9PM

Fri 9:00AM-1PM Sat 9:00AM - Noon

Blom Eric

10613 Fairview Rd

Farmersville Sta., NY 14060

SWIS S/B/L ADDRESS & LEGAL DESCRIPTION & CK DIGIT

044200 14.001-2-1.7 Address: 11546 Rte 98 Town of: Freedom

Yorkshire/pioneer School:

NYS Tax & Finance School District Code:

17,300

Roll Sect. 1 330 - Vacant comm

Parcel Acreage: 1.35 Account No. **Bank Code** 017

Estimated State Aid:

CNTY 19,991,024

TOWN 101,000

PROPERTY TAXPAYER'S BILL OF RIGHTS

The Total Assessed Value of this property is:

The Uniform Percentage of Value used to establish assessments in your municipality was: 100.00 The assessor estimates the Full Market Value of this property as of July 1, 2012 was: 17,300

If you feel your assessment is too high, you have the right to seek a reduction in the future. For further information, please talk to your assessor or go to www.cattco.org/real_property. Please note that the period for filing complaints on the above assessment has passed.

For more information, call your assessor at 716/492-0961

on the above asses	Siliciit iia	is passeu.					
Exemption	<u>Value</u>	Tax Purpose	Full Value Estimate	Exemption	<u>Value</u>	Tax Purpose	Full Value Estimate

PROPERTY TAX	KES		% Change From	Taxable Assessed Value or Units	Rates per \$1000	
Taxing Purpose		Total Tax Levy	Prior Year		or per Unit	Tax Amount
County Tax - 2014	ļ	974,852	6.0	17,300.00	8.311893	143.80
Medicaid		572,071	-1.1	17,300.00	4.877657	84.38
Town Tax - 2014		470,669	0.5	17,300.00	4.008312	69.34
Arcade Fire	TOTAL	51,819	8.6	17,300.00	.610259	10.56
Light	TOTAL	2,500	0.0	17,300.00	.245637	4.25
If 65 or over, and t	his is your prima	ry residence, you may be				
eligible for a Sr. C	itizen exemption.	You must apply by 3/1.				

Property description(s): 38 06 03

PENALTY SCHEDULE	renaity/interest	Amount	1 otal Due	Т
Due By: 01/31/2014	0.00	312.33	312.33	T
02/28/2014	3.12	312.33	315.45	
03/31/2014	6.25	312.33	318.58	

TOTAL TAXES DUE

\$312.33

000114

Apply For Third Party Notification By: 12/15/2014

Bill No

CHECK BOX [] AND RETURN ENTIRE BILL FOR RECEIPT

		2014 TOWN & C	JUUNII IA	ALS		DIII 110. 000114	
Town of:	Freedom	RECEIVER'S	STUB			044200 14.001-2-1.7	
School:	Yorkshire/pioneer	Pay By: 01/31/2014	0.00	312.33	312.33	Bank Code 017	
Property Address:	11546 Rte 98	02/28/2014	3.12	312.33	315.45	TOTAL TAXES DUE	
1 7		03/31/2014	6.25	312.33	318.58	\$312.33	

2014 TOWN & COUNTY TAVES

Blom Eric 10613 Fairview Rd Farmersville Sta., NY 14060



* For Fiscal Year 01/01/2014 to 12/31/2014

* Warrant Date 12/11/2013

Bill No. Sequence No. Page No.

000147 1210

1 of 1

MAKE CHECKS PAYABLE TO:

Freedom Tax Collector 1188 Eagle Street POB 89 Sandusky, NY 14133

716-492-0961 ext 1

TO PAY IN PERSON

1188 Eagle St Mon 9:00AM-1PM Wed 1-4PM (Jan only)

Thurs 1-4PM (Jan only) & 6-9PM

Fri 9:00AM-1PM Sat 9:00AM - Noon

Brown Billy L 433 Freedom Rd Freedom, NY 14065

SWIS S/B/L ADDRESS & LEGAL DESCRIPTION & CK DIGIT

14.002-3-6.5 044200 Address: 433 Freedom Rd

Town of: Freedom

School: Yorkshire/pioneer

NYS Tax & Finance School District Code:

108,100

100.00

108,100

210 - 1 Family Res Roll Sect. 1 **Parcel Dimensions:** 120.00 X 305.00

Account No. 1199 **Bank Code** 017

Estimated State Aid:

CNTY 19,991,024

TOWN 101,000

PROPERTY TAXPAYER'S BILL OF RIGHTS

The Total Assessed Value of this property is:

For more information, call your assessor at 716/492-0961

The Uniform Percentage of Value used to establish assessments in your municipality was:

The assessor estimates the Full Market Value of this property as of July 1, 2012 was: If you feel your assessment is too high, you have the right to seek a reduction in the future. For further information,

please talk to your assessor or go to www.cattco.org/real_property. Please note that the period for filing complaints on the above assessment has passed.

Value Tax Purpose Full Value Estimate Value Exemption Exemption Tax Purpose Full Value Estimate

PROPERTY TAXE	<u>ES</u>		% Change From	Taxable Assessed Value or Units	Rates per \$1000	
Taxing Purpose		Total Tax Levy	Prior Year	Tunus Tabbesseu Vunue of Chins	or per Unit	Tax Amount
County Tax - 2014		974,852	6.0	108,100.00	8.311893	898.52
Medicaid		572,071	-1.1	108,100.00	4.877657	527.27
Town Tax - 2014		470,669	0.5	108,100.00	4.008312	433.30
Arcade Fire	TOTAL	51,819	8.6	108,100.00	.610259	65.97
If 65 or over, and thi	is is your prima	ry residence, you may be				
eligible for a Sr. Citi	zen exemption.	You must apply by 3/1.				

Property description(s): 13 06 03

PENALTY SCHEDULE	renaity/interest	Amount	Total Due
Due By: 01/31/2014	0.00	1,925.06	1,925.06
02/28/2014	19.25	1,925.06	1,944.31
03/31/2014	38.50	1,925.06	1,963.56

TOTAL TAXES DUE

\$1,925.06

Apply For Third Party Notification By: 12/15/2014

CHECK BOX [] AND RETURN ENTIRE BILL FOR RECEIPT

Bill No. 000147 2014 TOWN & COUNTY TAXES 044200 14.002-3-6.5 RECEIVER'S STUB Town of: Freedom Pay By: 01/31/2014 Bank Code 017 0.00 1.925.06 1.925.06 School: Yorkshire/pioneer 02/28/2014 19.25 1,925.06 1,944.31 Property Address: TOTAL TAXES DUE 433 Freedom Rd 03/31/2014 38.50 1,925.06 1,963.56 \$1,925.06

Brown Billy L 433 Freedom Rd Freedom, NY 14065



* For Fiscal Year 01/01/2014 to 12/31/2014

* Warrant Date 12/11/2013

Bill No. Sequence No.

000157 1211

Page No.

1211 1 of 1

MAKE CHECKS PAYABLE TO:

Freedom Tax Collector 1188 Eagle Street POB 89 Sandusky, NY 14133

716-492-0961 ext 1

TO PAY IN PERSON

1188 Eagle St Mon 9:00AM-1PM

Wed 1-4PM (Jan only)

Thurs 1-4PM (Jan only) & 6-9PM

Fri 9:00AM-1PM Sat 9:00AM - Noon

Brunner Robert A 1396 Eagle St Sandusky, NY 14133 SWIS S/B/L ADDRESS & LEGAL DESCRIPTION & CK DIGIT

044200 14.005-1-40 Address: 1396 Eagle St **Town of:** Freedom

School: Yorkshire/pioneer

NYS Tax & Finance School District Code:

99,500

100.00

99,500

210 - 1 Family Res **Roll Sect.** 1 **Parcel Dimensions:** 113.00 X 259.00

Account No. 0210 **Bank Code** 017

Estimated State Aid:

CNTY 19,991,024

TOWN 101,000

PROPERTY TAXPAYER'S BILL OF RIGHTS

The Total Assessed Value of this property is:

The **Uniform Percentage of Value** used to establish assessments in your municipality was: The assessor estimates the **Full Market Value** of this property **as of July 1, 2012 was:**

If you feel your assessment is too high, you have the right to seek a reduction in the future. For further information, please talk to your assessor or go to www.cattco.org/real_property. Please note that the period for filing complaints

on the above assessment has passed.

eligible for a Sr. Citizen exemption. You must apply by 3/1. For more information, call your assessor at 716/492-0961

Exemption Value Tax Purpose Full Value Estimate **Exemption** Value Tax Purpose Full Value Estimate

PROPERTY TAX	<u>ES</u>		% Change From	Taxable Assessed Value or Units	Rates per \$1000		
Taxing Purpose		Total Tax Levy	Prior Year	Tunus Tabbesseu Vunue of Chins	or per Unit	Tax Amount	
County Tax - 2014		974,852	6.0	99,500.00	8.311893	827.03	
Medicaid		572,071	-1.1	99,500.00	4.877657	485.33	
Town Tax - 2014		470,669	0.5	99,500.00	4.008312	398.83	
Arcade Fire	TOTAL	51,819	8.6	99,500.00	.610259	60.72	
Light	TOTAL	2,500	0.0	99,500.00	.245637	24.44	
If 65 or over, and this is your primary residence, you may be							

Property description(s): 38 06 03

PENALTY SCHEDULE	Penaity/Interest	<u>Amount</u>	Total Due
Due By: 01/31/2014	0.00	1,796.35	1,796.35
02/28/2014	17.96	1,796.35	1,814.31
03/31/2014	35.93	1,796.35	1,832.28

TOTAL TAXES DUE

\$1,796.35

Apply For Third Party Notification By: 12/15/2014

Taxes paid by _____CA CH

CHECK BOX [] AND RETURN ENTIRE BILL FOR RECEIPT

Bill No. 000157 2014 TOWN & COUNTY TAXES 044200 14.005-1-40 RECEIVER'S STUB Freedom Town of: Pay By: 01/31/2014 Bank Code 017 0.00 1.796.35 1.796.35 School: Yorkshire/pioneer 02/28/2014 17.96 1,796.35 1,814.31 Property Address: TOTAL TAXES DUE 1396 Eagle St 03/31/2014 35.93 1,796.35 1,832.28 \$1,796.35

Brunner Robert A 1396 Eagle St Sandusky, NY 14133



* For Fiscal Year 01/01/2014 to 12/31/2014

* Warrant Date 12/11/2013

Bill No. Sequence No.

000163 1212

Page No.

1 of 1

MAKE CHECKS PAYABLE TO:

Freedom Tax Collector 1188 Eagle Street POB 89 Sandusky, NY 14133

716-492-0961 ext 1

TO PAY IN PERSON

1188 Eagle St Mon 9:00AM-1PM

Wed 1-4PM (Jan only)

Thurs 1-4PM (Jan only) & 6-9PM

Fri 9:00AM-1PM Sat 9:00AM - Noon

Buczak Ronald S Buczak Linda

10780 Marble Springs Rd Delevan, NY 14042

SWIS S/B/L ADDRESS & LEGAL DESCRIPTION & CK DIGIT

13.004-1-14.1 044200

Address: 10780 Marble Springs Rd

Town of: Freedom

School: Yorkshire/pioneer

NYS Tax & Finance School District Code:

175,400

100.00

210 - 1 Family Res Roll Sect. 1

Parcel Acreage: 7.80 0459 Account No. **Bank Code** 017

Estimated State Aid:

CNTY 19,991,024

TOWN 101,000

PROPERTY TAXPAYER'S BILL OF RIGHTS

The Total Assessed Value of this property is:

The Uniform Percentage of Value used to establish assessments in your municipality was: The assessor estimates the Full Market Value of this property as of July 1, 2012 was:

175,400 If you feel your assessment is too high, you have the right to seek a reduction in the future. For further information, please talk to your assessor or go to www.cattco.org/real_property. Please note that the period for filing complaints

on the above assessment has passed.

For more information, call your assessor at 716/492-0961

Value Tax Purpose Full Value Estimate Value Exemption Exemption Tax Purpose Full Value Estimate Wvet C/t 12,000 COUNTY/TOWN 12,000

PROPERTY TAXE	<u>ES</u>		% Change From	Taxable Assessed Value or Units	Rates per \$1000		
Taxing Purpose		Total Tax Levy	Prior Year		or per Unit	Tax Amount	
County Tax - 2014		974,852	6.0	163,400.00	8.311893	1,358.16	
Medicaid		572,071	-1.1	163,400.00	4.877657	797.01	
Town Tax - 2014		470,669	0.5	163,400.00	4.008312	654.96	
Delevan Fire	TOTAL	9,000	0.0	175,400.00	.386094	67.72	
If 65 or over, and this is your primary residence, you may be							
eligible for a Sr. Citizen exemption. You must apply by 3/1.							

Property description(s): 20 06 04

Penalty/Interest	<u>Amount</u>	Total Due
0.00	2,877.85	2,877.85
28.78	2,877.85	2,906.63
57.56	2,877.85	2,935.41
	0.00 28.78	0.00 2,877.85 28.78 2,877.85

TOTAL TAXES DUE

\$2,877.85

Apply For Third Party Notification By: 12/15/2014

CHECK BOX [] AND RETURN ENTIRE BILL FOR RECEIPT

Bill No. 000163 2014 TOWN & COUNTY TAXES 044200 13.004-1-14.1 RECEIVER'S STUB Freedom Town of: Pay By: 01/31/2014 Bank Code 017 0.00 2,877.85 2,877.85 School: Yorkshire/pioneer 02/28/2014 28.78 2,877.85 2,906.63 Property Address: TOTAL TAXES DUE 10780 Marble Springs Rd 03/31/2014 57.56 2,877.85 2,935.41 \$2,877.85

Buczak Ronald S Buczak Linda 10780 Marble Springs Rd Delevan, NY 14042



* For Fiscal Year 01/01/2014 to 12/31/2014

* Warrant Date 12/11/2013

Bill No. Sequence No.

000190 1213

Page No.

1 of 1

MAKE CHECKS PAYABLE TO:

Freedom Tax Collector 1188 Eagle Street POB 89 Sandusky, NY 14133

716-492-0961 ext 1

TO PAY IN PERSON

1188 Eagle St Mon 9:00AM-1PM

Wed 1-4PM (Jan only)

Thurs 1-4PM (Jan only) & 6-9PM

Fri 9:00AM-1PM Sat 9:00AM - Noon

Carnahan Richard

Carnahan Cynthia 11388 Brown Schoolhouse Rd

Freedom, NY 14065

SWIS S/B/L ADDRESS & LEGAL DESCRIPTION & CK DIGIT

13.002-1-15.2 044200

Address: 11388 Brown School House Rd

Town of: Freedom

School: Yorkshire/pioneer

NYS Tax & Finance School District Code:

107,200

100.00

107,200

210 - 1 Family Res Roll Sect. 1

Parcel Acreage: 4.65 Account No. 0998 **Bank Code** 017

Estimated State Aid:

CNTY 19,991,024

TOWN 101,000

PROPERTY TAXPAYER'S BILL OF RIGHTS

The Total Assessed Value of this property is:

For more information, call your assessor at 716/492-0961

The Uniform Percentage of Value used to establish assessments in your municipality was: The assessor estimates the Full Market Value of this property as of July 1, 2012 was:

If you feel your assessment is too high, you have the right to seek a reduction in the future. For further information, please talk to your assessor or go to www.cattco.org/real_property. Please note that the period for filing complaints on the above assessment has passed.

Value Tax Purpose Full Value Estimate Value Exemption Exemption Tax Purpose Full Value Estimate

PROPERTY TAX Taxing Purpose	ŒS.	Total Tax Levy	% Change From <u>Prior Year</u>	Taxable Assessed Value or Units	Rates per \$1000 or per Unit	Tax Amount
County Tax - 2014		974,852	6.0	107,200.00	8.311893	891.03
Medicaid		572,071	-1.1	107,200.00	4.877657	522.88
Town Tax - 2014		470,669	0.5	107,200.00	4.008312	429.69
Arcade Fire	TOTAL	51,819	8.6	107,200.00	.610259	65.42
If 65 or over, and the	his is your prima	ry residence, you may be				
eligible for a Sr. Ci	tizen exemption.	You must apply by 3/1.				

Property description(s): 14 03 06

Penaity/Interest	Amount	<u> 1 otal Due</u>
0.00	1,909.02	1,909.02
19.09	1,909.02	1,928.11
38.18	1,909.02	1,947.20
	0.00 19.09	0.00 1,909.02 19.09 1,909.02

TOTAL TAXES DUE

\$1,909.02

Apply For Third Party Notification By: 12/15/2014

CHECK BOX [] AND RETURN ENTIRE BILL FOR RECEIPT

Bill No. 000190 2014 TOWN & COUNTY TAXES 044200 13.002-1-15.2 RECEIVER'S STUB Town of: Freedom 1.909.02 Bank Code 017 Pay By: 01/31/2014 0.00 1,909.02 School: Yorkshire/pioneer 02/28/2014 19.09 1,909.02 1,928.11 Property Address: 11388 Brown School House Rd TOTAL TAXES DUE 03/31/2014 38.18 1,909.02 1,947.20 \$1,909.02

Carnahan Richard Carnahan Cynthia 11388 Brown Schoolhouse Rd Freedom, NY 14065



* For Fiscal Year 01/01/2014 to 12/31/2014

* Warrant Date 12/11/2013

Bill No. Sequence No.

Page No.

000196

1214 1 of 1

Roll Sect. 1

MAKE CHECKS PAYABLE TO:

Freedom Tax Collector 1188 Eagle Street POB 89 Sandusky, NY 14133

716-492-0961 ext 1

TO PAY IN PERSON

1188 Eagle St Mon 9:00AM-1PM Wed 1-4PM (Jan only)

Thurs 1-4PM (Jan only) & 6-9PM

Fri 9:00AM-1PM Sat 9:00AM - Noon

Casillo Jeffrey M Casillo Lynn M 797 W Hughes Rd Arcade, NY 14009

SWIS S/B/L ADDRESS & LEGAL DESCRIPTION & CK DIGIT

6.004-1-46.2 044200 Address: 797 Hughes Rd Town of: Freedom

School: Yorkshire/pioneer

NYS Tax & Finance School District Code:

89,500

210 - 1 Family Res Parcel Acreage: 3.64 Account No. 0748

Bank Code 017

Estimated State Aid:

CNTY 19,991,024

TOWN 101,000

PROPERTY TAXPAYER'S BILL OF RIGHTS

The Total Assessed Value of this property is:

The Uniform Percentage of Value used to establish assessments in your municipality was: 100.00 The assessor estimates the Full Market Value of this property as of July 1, 2012 was: 89,500

If you feel your assessment is too high, you have the right to seek a reduction in the future. For further information, please talk to your assessor or go to www.cattco.org/real_property. Please note that the period for filing complaints on the above assessment has passed.

Exemption	<u>Value</u>	Tax Purpose	Full Value Estimate	Exemption	Value	Tax Purpose	Full Value Estimate
------------------	--------------	-------------	---------------------	------------------	-------	-------------	---------------------

PROPERTY TAX Taxing Purpose	<u>ES</u>	Total Tax Levy	% Change From <u>Prior Year</u>	Taxable Assessed Value or Units	Rates per \$1000 or per Unit	Tax Amount	
County Tax - 2014		974,852	6.0	89,500.00	8.311893	743.91	
Medicaid		572,071	-1.1	89,500.00	4.877657	436.55	
Town Tax - 2014		470,669	0.5	89,500.00	4.008312	358.74	
Arcade Fire	TOTAL	51,819	8.6	89,500.00	.610259	54.62	
If 65 or over, and this is your primary residence, you may be							
eligible for a Sr. Citizen exemption. You must apply by 3/1.							
For more information, call your assessor at 716/492-0961							

Property description(s): 22 06 03

PENALTY SCHEDULE	renaity/interest	Amount	1 otal Due
Due By: 01/31/2014	0.00	1,593.82	1,593.82
02/28/2014	15.94	1,593.82	1,609.76
03/31/2014	31.88	1,593.82	1,625.70

TOTAL TAXES DUE

\$1,593.82

Apply For Third Party Notification By: 12/15/2014

CHECK BOX [] AND RETURN ENTIRE BILL FOR RECEIPT

Bill No. 000196 2014 TOWN & COUNTY TAXES 044200 6.004-1-46.2 RECEIVER'S STUB Town of: Freedom Pay By: 01/31/2014 Bank Code 017 0.00 1,593.82 1.593.82 School: Yorkshire/pioneer 02/28/2014 15.94 1,593.82 1,609.76 Property Address: 797 Hughes Rd TOTAL TAXES DUE 03/31/2014 31.88 1,593.82 1,625.70 \$1,593.82

Casillo Jeffrey M Casillo Lynn M 797 W Hughes Rd Arcade, NY 14009



* For Fiscal Year 01/01/2014 to 12/31/2014

* Warrant Date 12/11/2013

Bill No. Sequence No.

000202

Page No.

1215 1 of 1

MAKE CHECKS PAYABLE TO:

Freedom Tax Collector 1188 Eagle Street POB 89 Sandusky, NY 14133

716-492-0961 ext 1

TO PAY IN PERSON

1188 Eagle St Mon 9:00AM-1PM Wed 1-4PM (Jan only)

Thurs 1-4PM (Jan only) & 6-9PM

Fri 9:00AM-1PM Sat 9:00AM - Noon

Chanthanousone Bounkeuth Chanthanousone Viengkham 11848 Brown School House Rd Freedom, NY 14065

SWIS S/B/L ADDRESS & LEGAL DESCRIPTION & CK DIGIT

6.003-1-33 044200

11848 Brown School House Rd Address:

Town of: Freedom

School: Yorkshire/pioneer

NYS Tax & Finance School District Code:

183,000

100.00

183,000

210 - 1 Family Res Roll Sect. 1

Parcel Acreage: 6.41 Account No. 0146 **Bank Code** 017

Estimated State Aid:

CNTY 19,991,024

TOWN 101,000

PROPERTY TAXPAYER'S BILL OF RIGHTS

The Total Assessed Value of this property is:

The Uniform Percentage of Value used to establish assessments in your municipality was: The assessor estimates the Full Market Value of this property as of July 1, 2012 was:

If you feel your assessment is too high, you have the right to seek a reduction in the future. For further information, please talk to your assessor or go to www.cattco.org/real_property. Please note that the period for filing complaints on the above assessment has passed.

on the above asses	Siliciit iia	is passeu.					
Exemption	<u>Value</u>	Tax Purpose	Full Value Estimate	Exemption	<u>Value</u>	Tax Purpose	Full Value Estimate

PROPERTY TAX Taxing Purpose	<u>ES</u>	Total Tax Levy	% Change From Prior Year	Taxable Assessed Value or Units	Rates per \$1000 or per Unit	Tax Amount	
1 axing r ui pose		Total Tax Levy	riidi ieai		or per cint	1 ax Amount	
County Tax - 2014		974,852	6.0	183,000.00	8.311893	1,521.08	
Medicaid		572,071	-1.1	183,000.00	4.877657	892.61	
Town Tax - 2014		470,669	0.5	183,000.00	4.008312	733.52	
Arcade Fire	TOTAL	51,819	8.6	183,000.00	.610259	111.68	
If 65 or over, and this is your primary residence, you may be							
eligible for a Sr. Citizen exemption. You must apply by 3/1.							
For more information, call your assessor at 716/492-0961							

Property description(s): 08 06 04

PENALTY SCHEDULE	renaity/interest	Amount	Total Due
Due By: 01/31/2014	0.00	3,258.89	3,258.89
02/28/2014	32.59	3,258.89	3,291.48
03/31/2014	65.18	3,258.89	3,324.07

TOTAL TAXES DUE

\$3,258.89

Apply For Third Party Notification By: 12/15/2014

CHECK BOX [] AND RETURN ENTIRE BILL FOR RECEIPT

Bill No. 2014 TOWN & COUNTY TAXES 000202 044200 RECEIVER'S STUB 6.003-1-33 Town of: Freedom Pay By: 01/31/2014 Bank Code 017 0.00 3,258.89 3.258.89 School: Yorkshire/pioneer 02/28/2014 32.59 3,258.89 3,291.48 Property Address: 11848 Brown School House Rd TOTAL TAXES DUE 03/31/2014 65.18 3,258.89 3,324.07 \$3,258.89

Chanthanousone Bounkeuth Chanthanousone Viengkham 11848 Brown School House Rd Freedom, NY 14065



* For Fiscal Year 01/01/2014 to 12/31/2014

* Warrant Date 12/11/2013

Bill No. Sequence No.

000204 1216

ience No. Page No.

1216 1 of 1

MAKE CHECKS PAYABLE TO:

Freedom Tax Collector 1188 Eagle Street POB 89 Sandusky, NY 14133

716-492-0961 ext 1

TO PAY IN PERSON

1188 Eagle St Mon 9:00AM-1PM Wed 1-4PM (Jan only)

Thurs 1-4PM (Jan only) & 6-9PM

Fri 9:00AM-1PM Sat 9:00AM - Noon

Chassin John N 11381 Nys Rte 98 Freedom, NY 14065

SWIS S/B/L ADDRESS & LEGAL DESCRIPTION & CK DIGIT

044200 14.005-2-13 Address: 11381 Rte 98 **Freedom**

School: Yorkshire/pioneer

NYS Tax & Finance School District Code:

94,800

100.00

94,800

210 - 1 Family Res **Roll Sect.** 1 **Parcel Dimensions:** 175.55 X 179.80

Account No. 0213 **Bank Code** 017

Estimated State Aid:

CNTY 19,991,024

TOWN 101,000

PROPERTY TAXPAYER'S BILL OF RIGHTS

The Total Assessed Value of this property is:

For more information, call your assessor at 716/492-0961

The **Uniform Percentage of Value** used to establish assessments in your municipality was:

The assessor estimates the **Full Market Value** of this property **as of July 1, 2012 was:**

If you feel your assessment is too high, you have the right to seek a reduction in the future. For further information, please talk to your assessor or go to www.cattco.org/real_property. Please note that the period for filing complaints on the above assessment has passed.

Exemption Value Tax Purpose Full Value Estimate Exemption Value Tax Purpose Full Value Estimate

PROPERTY TAX Taxing Purpose	<u>KES</u>	Total Tax Levy	% Change From <u>Prior Year</u>	Taxable Assessed Value or Units	Rates per \$1000 or per Unit	Tax Amount
County Tax - 2014	1	974,852	6.0	94,800.00	8.311893	787.97
Medicaid		572,071	-1.1	94,800.00	4.877657	462.40
Town Tax - 2014		470,669	0.5	94,800.00	4.008312	379.99
Arcade Fire	TOTAL	51,819	8.6	94,800.00	.610259	57.85
Light	TOTAL	2,500	0.0	94,800.00	.245637	23.29
If 65 or over, and this is your primary residence, you may be						
eligible for a Sr. C	itizen exemption.	You must apply by 3/1.				

Property description(s): 38 06 03

Penaity/Interest	Amount	<u> 1 otal Due</u>
0.00	1,711.50	1,711.50
17.12	1,711.50	1,728.62
34.23	1,711.50	1,745.73
	0.00 17.12	0.00 1,711.50 17.12 1,711.50

TOTAL TAXES DUE

\$1,711.50

Apply For Third Party Notification By: 12/15/2014

Taxes paid by _____CA CH

CHECK BOX [] AND RETURN ENTIRE BILL FOR RECEIPT

Bill No. 000204 2014 TOWN & COUNTY TAXES 044200 14.005-2-13 RECEIVER'S STUB Town of: Freedom Pay By: 01/31/2014 Bank Code 017 0.00 1.711.50 1.711.50 School: Yorkshire/pioneer 02/28/2014 17.12 1,711.50 1,728.62 Property Address: 11381 Rte 98 TOTAL TAXES DUE 1,711.50 03/31/2014 34.23 1,745.73 \$1,711.50

Chassin John N 11381 Nys Rte 98 Freedom, NY 14065



* For Fiscal Year 01/01/2014 to 12/31/2014

* Warrant Date 12/11/2013

Bill No. Sequence No.

Page No.

000207

1217 1 of 1

MAKE CHECKS PAYABLE TO:

Freedom Tax Collector 1188 Eagle Street POB 89 Sandusky, NY 14133

716-492-0961 ext 1

TO PAY IN PERSON

1188 Eagle St Mon 9:00AM-1PM Wed 1-4PM (Jan only)

Thurs 1-4PM (Jan only) & 6-9PM

Fri 9:00AM-1PM Sat 9:00AM - Noon

Chmiel Robert A Chmiel Lorrie C 152 Hagerdon Rd Freedom, NY 14065

SWIS S/B/L ADDRESS & LEGAL DESCRIPTION & CK DIGIT

6.004-1-37.11 044200

Address: 152 Hagerdon Rd

Town of: Freedom

School: Yorkshire/pioneer

NYS Tax & Finance School District Code:

118,300

100.00

118,300

210 - 1 Family Res Roll Sect. 1

Parcel Acreage: 5.70 Account No. 1363 **Bank Code** 017

Estimated State Aid:

CNTY 19,991,024

TOWN 101,000

PROPERTY TAXPAYER'S BILL OF RIGHTS

The Total Assessed Value of this property is:

The Uniform Percentage of Value used to establish assessments in your municipality was:

The assessor estimates the Full Market Value of this property as of July 1, 2012 was:

If you feel your assessment is too high, you have the right to seek a reduction in the future. For further information, please talk to your assessor or go to www.cattco.org/real_property. Please note that the period for filing complaints on the above assessment has passed.

Value Tax Purpose Full Value Estimate Value Exemption Exemption Tax Purpose Full Value Estimate

PROPERTY TAX Taxing Purpose	<u>ES</u>	Total Tax Levy	% Change From Prior Year	Taxable Assessed Value or Units	Rates per \$1000 or per Unit	Tax Amount
					<u> </u>	
County Tax - 2014		974,852	6.0	118,300.00	8.311893	983.30
Medicaid		572,071	-1.1	118,300.00	4.877657	577.03
Town Tax - 2014		470,669	0.5	118,300.00	4.008312	474.18
Arcade Fire	TOTAL	51,819	8.6	118,300.00	.610259	72.19
If 65 or over, and this is your primary residence, you may be						
eligible for a Sr. Cit	tizen exemption.	You must apply by 3/1.				
For more information	on, call your ass	essor at 716/492-0961				

Property description(s): 06 06 03

Penaity/Interest	Amount	<u> 1 otai Due</u>
0.00	2,106.70	2,106.70
21.07	2,106.70	2,127.77
42.13	2,106.70	2,148.83
	0.00 21.07	0.00 2,106.70 21.07 2,106.70

TOTAL TAXES DUE

0.00

21.07

42.13

\$2,106.70

Apply For Third Party Notification By: 12/15/2014

152 Hagerdon Rd

CHECK BOX [] AND RETURN ENTIRE BILL FOR RECEIPT

2014 TOWN & COUNTY TAXES RECEIVER'S STUB Town of: Freedom Pay By: 01/31/2014 School: Yorkshire/pioneer

02/28/2014 03/31/2014 2.106.70 2,106.70 2,106.70 2,106,70 2,127.77 2,148.83

Bill No. 000207 044200 6.004-1-37.11 Bank Code 017

TOTAL TAXES DUE

\$2,106.70

Chmiel Robert A Chmiel Lorrie C 152 Hagerdon Rd Freedom, NY 14065

Property Address:



* For Fiscal Year 01/01/2014 to 12/31/2014

* Warrant Date 12/11/2013

Bill No. Sequence No.

000219 1218

Page No.

1 of 1

MAKE CHECKS PAYABLE TO:

Freedom Tax Collector 1188 Eagle Street POB 89 Sandusky, NY 14133

716-492-0961 ext 1

TO PAY IN PERSON

1188 Eagle St Mon 9:00AM-1PM Wed 1-4PM (Jan only)

Thurs 1-4PM (Jan only) & 6-9PM

Fri 9:00AM-1PM Sat 9:00AM - Noon

Clark James 11437 Nys Rte 98 Freedom, NY 14065

SWIS S/B/L ADDRESS & LEGAL DESCRIPTION & CK DIGIT

14.001-1-14 044200 Address: 11437 Rte 98 Town of: Freedom

School: Yorkshire/pioneer

NYS Tax & Finance School District Code:

143,100

100.00

143,100

240 - Rural res Roll Sect. 1

Parcel Acreage: 40.63 Account No. 0439 **Bank Code** 017

Estimated State Aid:

CNTY 19,991,024

TOWN 101,000

PROPERTY TAXPAYER'S BILL OF RIGHTS

The Total Assessed Value of this property is:

For more information, call your assessor at 716/492-0961

The Uniform Percentage of Value used to establish assessments in your municipality was: The assessor estimates the Full Market Value of this property as of July 1, 2012 was:

If you feel your assessment is too high, you have the right to seek a reduction in the future. For further information, please talk to your assessor or go to www.cattco.org/real_property. Please note that the period for filing complaints on the above assessment has passed.

Value Tax Purpose Full Value Estimate Value Exemption Exemption Tax Purpose Full Value Estimate

PROPERTY TAX	<u>ES</u>		% Change From	Taxable Assessed Value or Units	Rates per \$1000	
Taxing Purpose		Total Tax Levy	Prior Year	Tunus Tabbesseu Vunue of China	or per Unit	Tax Amount
County Tax - 2014		974,852	6.0	143,100.00	8.311893	1,189.43
Medicaid		572,071	-1.1	143,100.00	4.877657	697.99
Town Tax - 2014		470,669	0.5	143,100.00	4.008312	573.59
Arcade Fire	TOTAL	51,819	8.6	143,100.00	.610259	87.33
Light	TOTAL	2,500	0.0	143,100.00	.245637	35.15
If 65 or over, and the	nis is your prima	ry residence, you may be				
eligible for a Sr. Ci	tizen exemption.	You must apply by 3/1.				

Property description(s): 06/38 06 03

Penalty/Interest	<u>Amount</u>	<u> 1 otai Due</u>
0.00	2,583.49	2,583.49
25.83	2,583.49	2,609.32
51.67	2,583.49	2,635.16
	0.00 25.83	0.00 2,583.49 25.83 2,583.49

TOTAL TAXES DUE

\$2,583.49

Apply For Third Party Notification By: 12/15/2014

CHECK BOX [] AND RETURN ENTIRE BILL FOR RECEIPT

Bill No. 000219 2014 TOWN & COUNTY TAXES 044200 14.001-1-14 RECEIVER'S STUB Town of: Freedom Pay By: 01/31/2014 Bank Code 017 0.00 2,583,49 2,583,49 School: Yorkshire/pioneer 02/28/2014 25.83 2,583.49 2,609.32 Property Address: 11437 Rte 98 TOTAL TAXES DUE 03/31/2014 51.67 2,583.49 2,635.16 \$2,583.49

Clark James 11437 Nys Rte 98 Freedom, NY 14065



* For Fiscal Year 01/01/2014 to 12/31/2014

* Warrant Date 12/11/2013

Bill No. Sequence No.

000227 1219

Page No. 1 of 1

MAKE CHECKS PAYABLE TO:

Freedom Tax Collector 1188 Eagle Street POB 89 Sandusky, NY 14133

716-492-0961 ext 1

TO PAY IN PERSON

1188 Eagle St Mon 9:00AM-1PM

Wed 1-4PM (Jan only)

Thurs 1-4PM (Jan only) & 6-9PM

Fri 9:00AM-1PM Sat 9:00AM - Noon

Close Diane M 10396 Osmun Rd

Farmersville Station, NY 14060

SWIS S/B/L ADDRESS & LEGAL DESCRIPTION & CK DIGIT

23.002-1-2 044200

Address: 10396 Osmun Rd

Town of: Freedom

School: Yorkshire/pioneer

NYS Tax & Finance School District Code:

77,200

100.00

77,200

210 - 1 Family Res Roll Sect. 1

Parcel Acreage: 4.85 Account No. 0448 **Bank Code** 017

Estimated State Aid:

CNTY 19,991,024

TOWN 101,000

PROPERTY TAXPAYER'S BILL OF RIGHTS

The Total Assessed Value of this property is:

The Uniform Percentage of Value used to establish assessments in your municipality was:

The assessor estimates the Full Market Value of this property as of July 1, 2012 was:

If you feel your assessment is too high, you have the right to seek a reduction in the future. For further information, please talk to your assessor or go to www.cattco.org/real_property. Please note that the period for filing complaints

on the above assessment has passed.

Exemption	Value	Tax Purpose	Full Value Estimate	Exemption	Value	Tax Purpose	Full Value Estimate
Exchiption	v aruc	Tux Turpose	I dii value Estillate	Excliption	v aruc	Tax Turpose	Tull value Estillate

PROPERTY TAXES			% Change From	Taxable Assessed Value or Units	Rates per \$1000		
Taxing Purpose		Total Tax Levy	Prior Year		or per Unit	Tax Amount	
County Tax - 2014		974,852	6.0	77,200.00	8.311893	641.68	
Medicaid		572,071	-1.1	77,200.00	4.877657	376.56	
Town Tax - 2014		470,669	0.5	77,200.00	4.008312	309.44	
Famersville Fire	TOTAL	20,463	15.3	77,200.00	1.016363	78.46	
If 65 or over, and this is your primary residence, you may be							
eligible for a Sr. Citizer	n exemption.	You must apply by 3/1.					
For more information, call your assessor at 716/492-0961							

Property description(s): 10 06 03

Penalty/Interest	Amount	<u> 1 otal Due</u>
0.00	1,406.14	1,406.14
14.06	1,406.14	1,420.20
28.12	1,406.14	1,434.26
	0.00 14.06	0.00 1,406.14 14.06 1,406.14

TOTAL TAXES DUE

\$1,406.14

\$1,406.14

Apply For Third Party Notification By: 12/15/2014

CHECK BOX [] AND RETURN ENTIRE BILL FOR RECEIPT

Bill No. 000227 2014 TOWN & COUNTY TAXES 044200 RECEIVER'S STUB 23.002-1-2 Town of: Freedom Pay By: 01/31/2014 Bank Code 017 0.00 1,406.14 1,406.14 School: Yorkshire/pioneer 02/28/2014 14.06 1,406.14 1,420.20 Property Address: 10396 Osmun Rd TOTAL TAXES DUE 03/31/2014 28.12 1,406.14 1,434.26

Close Diane M 10396 Osmun Rd

Farmersville Station.NY 14060



* For Fiscal Year 01/01/2014 to 12/31/2014

* Warrant Date 12/11/2013

Bill No. Sequence No.

000232

1220

Page No. 1 of 1

MAKE CHECKS PAYABLE TO:

Freedom Tax Collector 1188 Eagle Street POB 89 Sandusky, NY 14133

716-492-0961 ext 1

TO PAY IN PERSON

1188 Eagle St Mon 9:00AM-1PM Wed 1-4PM (Jan only)

Thurs 1-4PM (Jan only) & 6-9PM

Fri 9:00AM-1PM Sat 9:00AM - Noon

Comisarek Keith E Comisarek Mandy J 11125 Nys Rte 98

Freedom, NY 14065

SWIS S/B/L ADDRESS & LEGAL DESCRIPTION & CK DIGIT

14.001-3-12 044200 Address: 11125 Rte 98 Town of: Freedom

School: Yorkshire/pioneer

NYS Tax & Finance School District Code:

210 - 1 Family Res Roll Sect. 1

Parcel Acreage: 3.40 Account No. 0421 **Bank Code** 017

CNTY 19,991,024 **Estimated State Aid:**

142,600

100.00

TOWN 101,000

PROPERTY TAXPAYER'S BILL OF RIGHTS

The Total Assessed Value of this property is:

The Uniform Percentage of Value used to establish assessments in your municipality was: The assessor estimates the Full Market Value of this property as of July 1, 2012 was:

142,600 If you feel your assessment is too high, you have the right to seek a reduction in the future. For further information, please talk to your assessor or go to www.cattco.org/real_property. Please note that the period for filing complaints

on the above assessment has passed.

For more information, call your assessor at 716/492-0961

Value Tax Purpose Full Value Estimate Value Exemption Exemption Tax Purpose Full Value Estimate

PROPERTY TAX Taxing Purpose	<u>ES</u>	Total Tax Levy	% Change From <u>Prior Year</u>	Taxable Assessed Value or Units	Rates per \$1000 or per Unit	Tax Amount
County Tax - 2014		974,852	6.0	142,600.00	8.311893	1,185.28
Medicaid		572,071	-1.1	142,600.00	4.877657	695.55
Town Tax - 2014		470,669	0.5	142,600.00	4.008312	571.59
Arcade Fire	TOTAL	51,819	8.6	142,600.00	.610259	87.02
If 65 or over, and the	his is your prima	ry residence, you may be				
eligible for a Sr. Ci	tizen exemption.	You must apply by 3/1.				

Property description(s): 29 06 03

PENALTY SCHEDULE	Penalty/Interest	<u>Amount</u>	Total Due
Due By: 01/31/2014	0.00	2,539.44	2,539.44
02/28/2014	25.39	2,539.44	2,564.83
03/31/2014	50.79	2,539.44	2,590.23
		,	,

TOTAL TAXES DUE

\$2,539.44

Apply For Third Party Notification By: 12/15/2014

CHECK BOX [] AND RETURN ENTIRE BILL FOR RECEIPT

Bill No. 000232 2014 TOWN & COUNTY TAXES 044200 14.001-3-12 RECEIVER'S STUB Town of: Freedom Pay By: 01/31/2014 Bank Code 017 0.00 2,539,44 2,539,44 School: Yorkshire/pioneer 02/28/2014 25.39 2,539.44 2,564.83 Property Address: TOTAL TAXES DUE 11125 Rte 98 03/31/2014 50.79 2,539.44 2,590.23 \$2,539.44

Comisarek Keith E Comisarek Mandy J 11125 Nvs Rte 98 Freedom, NY 14065



* For Fiscal Year 01/01/2014 to 12/31/2014

* Warrant Date 12/11/2013

Bill No. Sequence No.

000235 1221

Page No. 1 of 1

MAKE CHECKS PAYABLE TO:

Freedom Tax Collector 1188 Eagle Street POB 89 Sandusky, NY 14133

716-492-0961 ext 1

TO PAY IN PERSON

1188 Eagle St Mon 9:00AM-1PM

Wed 1-4PM (Jan only)

Thurs 1-4PM (Jan only) & 6-9PM Fri 9:00AM-1PM

Sat 9:00AM - Noon

SWIS S/B/L ADDRESS & LEGAL DESCRIPTION & CK DIGIT

6.003-1-26.2 044200 Address: 11763 Rte 98 Town of: Freedom

Yorkshire/pioneer School:

NYS Tax & Finance School District Code:

11,200

100.00

11,200

314 - Rural vac<10 Roll Sect. 1

Parcel Acreage: 2.87 Account No. 0864 **Bank Code** 017

Estimated State Aid:

CNTY 19,991,024

TOWN 101,000

PROPERTY TAXPAYER'S BILL OF RIGHTS

Conner L. Rickey

Conner Carol Ann 11751 Route 98

Freedom, NY 14065

The Total Assessed Value of this property is:

The Uniform Percentage of Value used to establish assessments in your municipality was: The assessor estimates the Full Market Value of this property as of July 1, 2012 was:

If you feel your assessment is too high, you have the right to seek a reduction in the future. For further information, please talk to your assessor or go to www.cattco.org/real_property. Please note that the period for filing complaints

on the above assessment has passed.

For more information, call your assessor at 716/492-0961

Value Tax Purpose Full Value Estimate Value Exemption Exemption Tax Purpose Full Value Estimate

PROPERTY TAX	ES		% Change From	Taxable Assessed Value or Units	Rates per \$1000	
Taxing Purpose		Total Tax Levy	Prior Year		or per Unit	Tax Amount
County Tax - 2014		974,852	6.0	11,200.00	8.311893	93.09
Medicaid		572,071	-1.1	11,200.00	4.877657	54.63
Town Tax - 2014		470,669	0.5	11,200.00	4.008312	44.89
Arcade Fire	TOTAL	51,819	8.6	11,200.00	.610259	6.83
If 65 or over, and th	is is your prima	ry residence, you may be				
eligible for a Sr. Cit	izen exemption.	You must apply by 3/1.				

Property description(s): 07 06 04

PENALTY SCHEDULE	Penaity/Interest	<u>Amount</u>	Total Due
Due By: 01/31/2014	0.00	199.44	199.44
02/28/2014	1.99	199.44	201.43
03/31/2014	3.99	199.44	203.43

TOTAL TAXES DUE

\$199,44

Apply For Third Party Notification By: 12/15/2014

CHECK BOX [] AND RETURN ENTIRE BILL FOR RECEIPT

Bill No. 000235 2014 TOWN & COUNTY TAXES 044200 6.003-1-26.2 RECEIVER'S STUB Town of: Freedom Pay By: 01/31/2014 Bank Code 017 0.00 199.44 199.44 School: Yorkshire/pioneer 02/28/2014 1.99 199.44 201.43 Property Address: 11763 Rte 98 TOTAL TAXES DUE 199.44 203.43 03/31/2014 3.99 \$199.44

Conner L. Rickey Conner Carol Ann 11751 Route 98 Freedom, NY 14065



* For Fiscal Year 01/01/2014 to 12/31/2014

* Warrant Date 12/11/2013

Bill No. Sequence No.

2.19

Page No.

000236

1222 1 of 1

SWIS S/B/L ADDRESS & LEGAL DESCRIPTION & CK DIGIT

MAKE CHECKS PAYABLE TO: Freedom Tax Collector 1188 Eagle Street POB 89

Sandusky, NY 14133

716-492-0961 ext 1

1188 Eagle St Mon 9:00AM-1PM Wed 1-4PM (Jan only)

TO PAY IN PERSON

Thurs 1-4PM (Jan only) & 6-9PM

Fri 9:00AM-1PM Sat 9:00AM - Noon

Conner L. Rickey Conner Carol Ann 11751 Route 98

6.003-1-26.3 044200 Address: 11751 Rte 98 Town of: Freedom

School: Yorkshire/pioneer

NYS Tax & Finance School District Code:

161,600

100.00

283 - Res w/Comuse

Roll Sect. 1

Parcel Acreage:

Account No. 0863 **Bank Code** 017

Estimated State Aid:

CNTY 19,991,024

TOWN 101,000

PROPERTY TAXPAYER'S BILL OF RIGHTS

Freedom, NY 14065

The Total Assessed Value of this property is:

The Uniform Percentage of Value used to establish assessments in your municipality was:

The assessor estimates the Full Market Value of this property as of July 1, 2012 was: 161,600 If you feel your assessment is too high, you have the right to seek a reduction in the future. For further information, please talk to your assessor or go to www.cattco.org/real_property. Please note that the period for filing complaints

on the above assessment has passed.

For more information, call your assessor at 716/492-0961

Value Tax Purpose Full Value Estimate Value Exemption Exemption Tax Purpose Full Value Estimate

PROPERTY TAXE	<u>ES</u>		% Change From	Taxable Assessed Value or Units	Rates per \$1000			
Taxing Purpose		Total Tax Levy	Prior Year		or per Unit	Tax Amount		
County Tax - 2014		974,852	6.0	161,600.00	8.311893	1,343.20		
Medicaid		572,071	-1.1	161,600.00	4.877657	788.23		
Town Tax - 2014		470,669	0.5	161,600.00	4.008312	647.74		
Arcade Fire	TOTAL	51,819	8.6	161,600.00	.610259	98.62		
If 65 or over, and this is your primary residence, you may be								
eligible for a Sr. Citizen exemption. You must apply by 3/1.								

Property description(s): 07 06 04

PENALTY SCHEDULI	Penalty/Interest	<u>Amount</u>	Total Due
Due By: 01/31/2014	0.00	2,877.79	2,877.79
02/28/2014	28.78	2,877.79	2,906.57
03/31/2014	57.56	2,877.79	2,935.35

TOTAL TAXES DUE

\$2,877.79

000236

Apply For Third Party Notification By: 12/15/2014

Freedom

Yorkshire/pioneer

11751 Rte 98

CHECK BOX [] AND RETURN ENTIRE BILL FOR RECEIPT

2014 TOWN & COUNTY TAXES RECEIVER'S STUB

Pay By: 01/31/2014 0.00 2,877.79 2,877.79 02/28/2014 28.78 2,877.79 2,906.57 03/31/2014

Bank Code 017 TOTAL TAXES DUE

044200 6.003-1-26.3

Bill No.

2,877.79 57.56 2,935.35 \$2,877.79

Conner L. Rickey Conner Carol Ann 11751 Route 98 Freedom, NY 14065

Town of:

School:

Property Address:



* For Fiscal Year 01/01/2014 to 12/31/2014

* Warrant Date 12/11/2013

Bill No. Sequence No.

000276 1223

Roll Sect. 1

Page No. 1 of 1

MAKE CHECKS PAYABLE TO:

Freedom Tax Collector 1188 Eagle Street POB 89 Sandusky, NY 14133

716-492-0961 ext 1

TO PAY IN PERSON

1188 Eagle St Mon 9:00AM-1PM Wed 1-4PM (Jan only)

Thurs 1-4PM (Jan only) & 6-9PM

Fri 9:00AM-1PM Sat 9:00AM - Noon

Davies Donald L Davies Robin D 616 Moore Rd Freedom, NY 14065

SWIS S/B/L ADDRESS & LEGAL DESCRIPTION & CK DIGIT

14.002-3-10.2 044200 Address: 616 Moore Rd Town of: Freedom

Yorkshire/pioneer School:

NYS Tax & Finance School District Code:

123,700

100.00

123,700

210 - 1 Family Res Parcel Acreage: 5.10 1074

Account No. **Bank Code** 017

Estimated State Aid:

CNTY 19,991,024

TOWN 101,000

PROPERTY TAXPAYER'S BILL OF RIGHTS

The Total Assessed Value of this property is:

The Uniform Percentage of Value used to establish assessments in your municipality was: The assessor estimates the Full Market Value of this property as of July 1, 2012 was:

If you feel your assessment is too high, you have the right to seek a reduction in the future. For further information, please talk to your assessor or go to www.cattco.org/real_property. Please note that the period for filing complaints

on the above assessment has passed.

For more information, call your assessor at 716/492-0961

Value Tax Purpose Full Value Estimate Value Exemption Exemption Tax Purpose Full Value Estimate

PROPERTY TAX Taxing Purpose	<u>ES</u>	Total Tax Levy	% Change From <u>Prior Year</u>	Taxable Assessed Value or Units	Rates per \$1000 or per Unit	Tax Amount		
County Tax - 2014		974,852	6.0	123,700.00	8.311893	1,028.18		
Medicaid		572,071	-1.1	123,700.00	4.877657	603.37		
Town Tax - 2014		470,669	0.5	123,700.00	4.008312	495.83		
Arcade Fire	TOTAL	51,819	8.6	123,700.00	.610259	75.49		
If 65 or over, and this is your primary residence, you may be								
eligible for a Sr. Citizen exemption. You must apply by 3/1.								

Property description(s): 21 06 03 Ff 206.00

1 charty/interest	Amount	Total Due
0.00	2,202.87	2,202.87
22.03	2,202.87	2,224.90
44.06	2,202.87	2,246.93
	0.00 22.03	22.03 2,202.87

TOTAL TAXES DUE

\$2,202.87

Apply For Third Party Notification By: 12/15/2014

CHECK BOX [] AND RETURN ENTIRE BILL FOR RECEIPT

Bill No. 000276 2014 TOWN & COUNTY TAXES 044200 14.002-3-10.2 RECEIVER'S STUB Town of: Freedom Pay By: 01/31/2014 Bank Code 017 0.00 2,202,87 2,202.87 School: Yorkshire/pioneer 02/28/2014 22.03 2,202.87 2,224.90 Property Address: TOTAL TAXES DUE 616 Moore Rd 03/31/2014 44.06 2,246.93 2,202.87 \$2,202.87

Davies Donald L Davies Robin D 616 Moore Rd Freedom, NY 14065



* For Fiscal Year 01/01/2014 to 12/31/2014

* Warrant Date 12/11/2013

Bill No. Sequence No.

000280

Page No. 1 of 1

1224

MAKE CHECKS PAYABLE TO:

Freedom Tax Collector 1188 Eagle Street POB 89 Sandusky, NY 14133

716-492-0961 ext 1

TO PAY IN PERSON

1188 Eagle St Mon 9:00AM-1PM

Wed 1-4PM (Jan only)

Thurs 1-4PM (Jan only) & 6-9PM

Fri 9:00AM-1PM Sat 9:00AM - Noon

Davis Rachel L 1175 Cross Rd Freedom, NY 14065

SWIS S/B/L ADDRESS & LEGAL DESCRIPTION & CK DIGIT

23.001-1-4.3 044200 Address: 1175 Cross Rd Town of: Freedom

Yorkshire/pioneer School:

NYS Tax & Finance School District Code:

100,000

100.00

100,000

210 - 1 Family Res Roll Sect. 1 **Parcel Dimensions:** 190.00 X 237.00

Account No. 0954 **Bank Code** 017

Estimated State Aid:

CNTY 19,991,024

TOWN 101,000

PROPERTY TAXPAYER'S BILL OF RIGHTS

The Total Assessed Value of this property is:

The Uniform Percentage of Value used to establish assessments in your municipality was: The assessor estimates the Full Market Value of this property as of July 1, 2012 was:

If you feel your assessment is too high, you have the right to seek a reduction in the future. For further information, please talk to your assessor or go to www.cattco.org/real_property. Please note that the period for filing complaints

on the above assessment has passed.

For more information, call your assessor at 716/492-0961

Value Tax Purpose Full Value Estimate Value Exemption Exemption Tax Purpose Full Value Estimate

PROPERTY TAXES Taxing Purpose	Total Tax Levy	% Change From <u>Prior Year</u>	Taxable Assessed Value or Units	Rates per \$1000 or per Unit	Tax Amount				
County Tax - 2014	974,852	6.0	100,000.00	8.311893	831.19				
Medicaid	572,071	-1.1	100,000.00	4.877657	487.77				
Town Tax - 2014	470,669	0.5	100,000.00	4.008312	400.83				
Famersville Fire TOTAL	20,463	15.3	100,000.00	1.016363	101.64				
If 65 or over, and this is your primary residence, you may be									
eligible for a Sr. Citizen exemption. You must apply by 3/1.									

Property description(s): 34 06 03

are y/ rincer ese	Millount	Total Due	
0.00	1,821.43	1,821.43	
18.21	1,821.43	1,839.64	
36.43	1,821.43	1,857.86	
	0.00 18.21	18.21 1,821.43	

TOTAL TAXES DUE

\$1,821.43

Apply For Third Party Notification By: 12/15/2014

CHECK BOX [] AND RETURN ENTIRE BILL FOR RECEIPT

Bill No. 000280 2014 TOWN & COUNTY TAXES 044200 23.001-1-4.3 RECEIVER'S STUB Town of: Freedom Pay By: 01/31/2014 Bank Code 017 0.00 1.821.43 1.821.43 School: Yorkshire/pioneer 02/28/2014 18.21 1,821.43 1,839.64 Property Address: 1175 Cross Rd TOTAL TAXES DUE 03/31/2014 1,821.43 1,857.86 36.43 \$1,821.43

Davis Rachel L 1175 Cross Rd Freedom, NY 14065



* For Fiscal Year 01/01/2014 to 12/31/2014

* Warrant Date 12/11/2013

Bill No. Sequence No.

000283 1225

Page No. 1 of 1

MAKE CHECKS PAYABLE TO:

Freedom Tax Collector 1188 Eagle Street POB 89 Sandusky, NY 14133

716-492-0961 ext 1

TO PAY IN PERSON

1188 Eagle St Mon 9:00AM-1PM Wed 1-4PM (Jan only)

Thurs 1-4PM (Jan only) & 6-9PM

Fri 9:00AM-1PM Sat 9:00AM - Noon

Deptula Paul T

10309 Marble Spring Rd Delevan, NY 14042

SWIS S/B/L ADDRESS & LEGAL DESCRIPTION & CK DIGIT

22.002-1-10 044200

Address: 10309 Marble Springs Rd

Town of: Freedom

School: Yorkshire/pioneer

NYS Tax & Finance School District Code:

61.900

210 - 1 Family Res Roll Sect. 1

Parcel Acreage: 1.04 Account No. 0119

Bank Code 017

Estimated State Aid:

CNTY 19,991,024

TOWN 101,000

PROPERTY TAXPAYER'S BILL OF RIGHTS

The Total Assessed Value of this property is:

The Uniform Percentage of Value used to establish assessments in your municipality was: 100.00 The assessor estimates the Full Market Value of this property as of July 1, 2012 was: 61.900

If you feel your assessment is too high, you have the right to seek a reduction in the future. For further information, please talk to your assessor or go to www.cattco.org/real_property. Please note that the period for filing complaints

on the above assessment has passed.

For more information, call your assessor at 716/492-0961

Value Tax Purpose Full Value Estimate Value Exemption Exemption Tax Purpose Full Value Estimate

PROPERTY TAXE Taxing Purpose	E <u>S</u>	Total Tax Levy	% Change From <u>Prior Year</u>	Taxable Assessed Value or Units	Rates per \$1000 or per Unit	Tax Amount		
County Tax - 2014		974,852	6.0	61,900.00	8.311893	514.51		
Medicaid		572,071	-1.1	61,900.00	4.877657	301.93		
Town Tax - 2014		470,669	0.5	61,900.00	4.008312	248.11		
Delevan Fire	TOTAL	9,000	0.0	61,900.00	.386094	23.90		
If 65 or over, and this is your primary residence, you may be								
eligible for a Sr. Citizen exemption. You must apply by 3/1.								

Property description(s): 18 06 04

PENALTY SCHEDULE <u>Penalty/Interest</u> <u>Amount</u>	Total Due
Due By: 01/31/2014 0.00 1,088.45	1,088.45
02/28/2014 10.88 1,088.45	1,099.33
03/31/2014 21.77 1,088.45	1,110.22

TOTAL TAXES DUE

\$1,088.45

Apply For Third Party Notification By: 12/15/2014

CHECK BOX [] AND RETURN ENTIRE BILL FOR RECEIPT

Bill No. 000283 2014 TOWN & COUNTY TAXES 044200 22.002-1-10 RECEIVER'S STUB Freedom Town of: Pay By: 01/31/2014 Bank Code 017 0.00 1.088.45 1.088.45 School: Yorkshire/pioneer 02/28/2014 10.88 1,088.45 1,099.33 Property Address: TOTAL TAXES DUE 10309 Marble Springs Rd 03/31/2014 21.77 1,088.45 1,110.22 \$1,088.45

Deptula Paul T 10309 Marble Spring Rd Delevan, NY 14042



* For Fiscal Year 01/01/2014 to 12/31/2014

* Warrant Date 12/11/2013

Bill No. Sequence No.

000290

Page No.

1226 1 of 1

MAKE CHECKS PAYABLE TO:

Freedom Tax Collector 1188 Eagle Street POB 89 Sandusky, NY 14133

716-492-0961 ext 1

TO PAY IN PERSON

1188 Eagle St Mon 9:00AM-1PM Wed 1-4PM (Jan only)

Thurs 1-4PM (Jan only) & 6-9PM

Fri 9:00AM-1PM Sat 9:00AM - Noon

Dixon John W 777 Hughes Rd Arcade, NY 14009

SWIS S/B/L ADDRESS & LEGAL DESCRIPTION & CK DIGIT

044200 6.004-1-46.1 Address: 777 Hughes Rd Town of: Freedom

Yorkshire/pioneer School:

NYS Tax & Finance School District Code:

120,400

Roll Sect. 1 210 - 1 Family Res 2.40

Parcel Acreage: Account No. 0589 **Bank Code** 017

Estimated State Aid:

CNTY 19,991,024

TOWN 101,000

PROPERTY TAXPAYER'S BILL OF RIGHTS

The Total Assessed Value of this property is:

The Uniform Percentage of Value used to establish assessments in your municipality was: 100.00 The assessor estimates the Full Market Value of this property as of July 1, 2012 was: 120,400

If you feel your assessment is too high, you have the right to seek a reduction in the future. For further information, please talk to your assessor or go to www.cattco.org/real_property. Please note that the period for filing complaints

on the above assessment has passed.

Exemption	<u>Value</u>	Tax Purpose	Full Value Estimate	Exemption	Value	Tax Purpose	Full Value Estimate
------------------	--------------	-------------	---------------------	------------------	-------	-------------	---------------------

PROPERTY TAXES <u>Taxing Purpose</u>	Total Tax Levy	% Change From <u>Prior Year</u>	Taxable Assessed Value or Units	Rates per \$1000 or per Unit	Tax Amount			
County Tax - 2014	974,852	6.0	120,400.00	8.311893	1,000.75			
Medicaid	572,071	-1.1	120,400.00	4.877657	587.27			
Town Tax - 2014	470,669	0.5	120,400.00	4.008312	482.60			
Arcade Fire TOTA	L 51,819	8.6	120,400.00	.610259	73.48			
If 65 or over, and this is your primary residence, you may be								
eligible for a Sr. Citizen exemption. You must apply by 3/1.								
For more information, call you	For more information, call your assessor at 716/492-0961							

Property description(s): 22 06 03

PENALTY SCHEDULE	Penalty/Interest	Amount	Total Due	TOTAL TAVECDUE	đ
Due By: 01/31/2014	0.00	2,144.10	2,144.10	TOTAL TAXES DUE	4
02/28/2014	21.44	2,144.10	2,165.54		
03/31/2014	42.88	2,144.10	2,186.98		

\$2,144.10

Apply For Third Party Notification By: 12/15/2014

CHECK BOX [] AND RETURN ENTIRE BILL FOR RECEIPT

		2014 TOWN &	COUNTY TA	AXES		Bill No.	000290
Town of:	Freedom	RECEIVER'	S STUB			044200	6.004-1-46.1
School:	Yorkshire/pioneer	Pay By: 01/31/2014	0.00	2,144.10	2,144.10	Bank Code	e 017
Property Address:	777 Hughes Rd	02/28/2014	21.44	2,144.10	2,165.54	TOTAL.	TAXES DUE
Troperty Madress.	, , , IIugios ita	03/31/2014	42.88	2,144.10	2,186.98	TOTAL	\$2 144 10

Dixon John W 777 Hughes Rd Arcade, NY 14009



* For Fiscal Year 01/01/2014 to 12/31/2014

* Warrant Date 12/11/2013

Bill No. Sequence No.

000299 1227

1 of 1

Page No.

MAKE CHECKS PAYABLE TO:

Freedom Tax Collector 1188 Eagle Street POB 89 Sandusky, NY 14133

716-492-0961 ext 1

TO PAY IN PERSON

1188 Eagle St Mon 9:00AM-1PM Wed 1-4PM (Jan only)

Thurs 1-4PM (Jan only) & 6-9PM

Fri 9:00AM-1PM Sat 9:00AM - Noon

Dovle James P Sandusky, NY 14133

Bence Colleen PO Box 81

SWIS S/B/L ADDRESS & LEGAL DESCRIPTION & CK DIGIT

14.005-1-39 044200 Address: 1404 Eagle St Town of: Freedom

School: Yorkshire/pioneer

NYS Tax & Finance School District Code: 210 - 1 Family Res Roll Sect. 1

78,100

100.00

78,100

Parcel Dimensions: 137.80 X 260.00

Account No. 0172 **Bank Code** 017

Estimated State Aid:

CNTY 19,991,024

TOWN 101,000

PROPERTY TAXPAYER'S BILL OF RIGHTS

The Total Assessed Value of this property is:

The Uniform Percentage of Value used to establish assessments in your municipality was: The assessor estimates the Full Market Value of this property as of July 1, 2012 was:

If you feel your assessment is too high, you have the right to seek a reduction in the future. For further information, please talk to your assessor or go to www.cattco.org/real_property. Please note that the period for filing complaints

on the above assessment has passed.

eligible for a Sr. Citizen exemption. You must apply by 3/1. For more information, call your assessor at 716/492-0961

Value Tax Purpose Full Value Estimate Value Exemption Exemption Tax Purpose Full Value Estimate 19,525 COUNTY/TOWN Cvet C/t 19,525

PROPERTY TAX Taxing Purpose		Total Tax Levy	% Change From <u>Prior Year</u>	Taxable Assessed Value or Units	Rates per \$1000 or per Unit	Tax Amount
County Tax - 2014	4	974,852	6.0	58,575.00	8.311893	486.87
Medicaid		572,071	-1.1	58,575.00	4.877657	285.71
Town Tax - 2014		470,669	0.5	58,575.00	4.008312	234.79
Arcade Fire	TOTAL	51,819	8.6	78,100.00	.610259	47.66
Light	TOTAL	2,500	0.0	78,100.00	.245637	19.18
If 65 or over, and t	this is your prima	ry residence, you may be				

Property description(s): 38 06 03

renaity/interest	Amount	10tai Due
0.00	1,074.21	1,074.21
10.74	1,074.21	1,084.95
21.48	1,074.21	1,095.69
	0.00 10.74	0.00 1,074.21 10.74 1,074.21

TOTAL TAXES DUE

\$1,074.21

Apply For Third Party Notification By: 12/15/2014

CHECK BOX [] AND RETURN ENTIRE BILL FOR RECEIPT

Bill No. 000299 2014 TOWN & COUNTY TAXES 044200 14.005-1-39 RECEIVER'S STUB Freedom Town of: Pay By: 01/31/2014 Bank Code 017 0.00 1.074.21 1.074.21 School: Yorkshire/pioneer 02/28/2014 10.74 1,074.21 1,084.95 Property Address: 1404 Eagle St TOTAL TAXES DUE 1,074.21 03/31/2014 21.48 1,095.69 \$1,074.21

Doyle James P Bence Colleen PO Box 81 Sandusky, NY 14133



* For Fiscal Year 01/01/2014 to 12/31/2014

* Warrant Date 12/11/2013

Bill No. Sequence No.

000303 1228

1 of 1

Page No.

MAKE CHECKS PAYABLE TO: Freedom Tax Collector

Sandusky, NY 14133 716-492-0961 ext 1

1188 Eagle Street POB 89

TO PAY IN PERSON

1188 Eagle St Mon 9:00AM-1PM

Wed 1-4PM (Jan only)

Thurs 1-4PM (Jan only) & 6-9PM

Fri 9:00AM-1PM Sat 9:00AM - Noon

Dreier David A Dreier Susan M 11489 North Rd Freedom, NY 14065 SWIS S/B/L ADDRESS & LEGAL DESCRIPTION & CK DIGIT

14.002-1-2.5 044200 Address: 11489 North Rd

Town of: Freedom

School: Yorkshire/pioneer

NYS Tax & Finance School District Code:

81.700

100.00

240 - Rural res Roll Sect. 1 12.70

Parcel Acreage: Account No. 1068 **Bank Code** 017

Estimated State Aid:

CNTY 19,991,024

TOWN 101,000

PROPERTY TAXPAYER'S BILL OF RIGHTS

The Total Assessed Value of this property is:

The Uniform Percentage of Value used to establish assessments in your municipality was:

The assessor estimates the Full Market Value of this property as of July 1, 2012 was:

81.700 If you feel your assessment is too high, you have the right to seek a reduction in the future. For further information, please talk to your assessor or go to www.cattco.org/real_property. Please note that the period for filing complaints

on the above assessment has passed.

For more information, call your assessor at 716/492-0961

Value Tax Purpose Full Value Estimate Value Exemption Exemption Tax Purpose Full Value Estimate

PROPERTY TAX Taxing Purpose	<u>ES</u>	Total Tax Levy	% Change From <u>Prior Year</u>	Taxable Assessed Value or Units	Rates per \$1000 or per Unit	Tax Amount	
County Tax - 2014		974,852	6.0	81,700.00	8.311893	679.08	
Medicaid		572,071	-1.1	81,700.00	4.877657	398.50	
Town Tax - 2014		470,669	0.5	81,700.00	4.008312	327.48	
Arcade Fire	TOTAL	51,819	8.6	81,700.00	.610259	49.86	
If 65 or over, and the	his is your prima	ry residence, you may be					
eligible for a Sr. Ci	eligible for a Sr. Citizen exemption. You must apply by 3/1.						

Property description(s): 14 06 03

PENALTY SCHEDULE	Penaity/Interest	<u>Amount</u>	Total Due
Due By: 01/31/2014	0.00	1,454.92	1,454.92
02/28/2014	14.55	1,454.92	1,469.47
03/31/2014	29.10	1,454.92	1,484.02

TOTAL TAXES DUE

\$1,454.92

Apply For Third Party Notification By: 12/15/2014

CHECK BOX [] AND RETURN ENTIRE BILL FOR RECEIPT

Bill No. 000303 2014 TOWN & COUNTY TAXES 044200 14.002-1-2.5 RECEIVER'S STUB Town of: Freedom Pay By: 01/31/2014 Bank Code 017 0.00 1.454.92 1,454,92 School: Yorkshire/pioneer 02/28/2014 14.55 1,454.92 1,469.47 Property Address: 11489 North Rd TOTAL TAXES DUE 1,454.92 03/31/2014 29.10 1,484.02 \$1,454.92

Dreier David A Dreier Susan M 11489 North Rd Freedom, NY 14065



* For Fiscal Year 01/01/2014 to 12/31/2014

* Warrant Date 12/11/2013

Bill No. Sequence No.

000361 1229

Page No.

1229 1 of 1

MAKE CHECKS PAYABLE TO:

Freedom Tax Collector 1188 Eagle Street POB 89 Sandusky, NY 14133

716-492-0961 ext 1

TO PAY IN PERSON

1188 Eagle St Mon 9:00AM-1PM Wed 1-4PM (Jan only)

Thurs 1-4PM (Jan only) & 6-9PM

Fri 9:00AM-1PM Sat 9:00AM - Noon

Ely Jeffrey S Ely Joanne M 10368 Elton Rd Delevan, NY 14042

SWIS S/B/L ADDRESS & LEGAL DESCRIPTION & CK DIGIT

044200 22.002-1-3.3

Address: 10452 Delevan-Elton Rd

Town of: Freedom

School: Yorkshire/pioneer

NYS Tax & Finance School District Code:

129,500

100.00

129,500

210 - 1 Family Res Roll Sect. 1

Parcel Acreage: 1.80 Account No. 0971 Bank Code 017

Estimated State Aid:

CNTY 19,991,024

TOWN 101,000

PROPERTY TAXPAYER'S BILL OF RIGHTS

The Total Assessed Value of this property is:

For more information, call your assessor at 716/492-0961

The Uniform Percentage of Value used to establish assessments in your municipality was:

The assessor estimates the Full Market Value of this property as of July 1, 2012 was:

If you feel your assessment is too high, you have the right to seek a reduction in the future. For further information, please talk to your assessor or go to www.cattco.org/real_property. Please note that the period for filing complaints on the above assessment has passed.

Exemption Value Tax Purpose Full Value Estimate Exemption Value Tax Purpose Full Value Estimate

PROPERTY TAXE	<u>'S</u>		% Change From	Taxable Assessed Value or Units	Rates per \$1000		
Taxing Purpose		Total Tax Levy	Prior Year	Tunus Tabbesseu Vunue of Chins	or per Unit	Tax Amount	
County Tax - 2014		974,852	6.0	129,500.00	8.311893	1,076.39	
Medicaid		572,071	-1.1	129,500.00	4.877657	631.66	
Town Tax - 2014		470,669	0.5	129,500.00	4.008312	519.08	
Delevan Fire	TOTAL	9,000	0.0	129,500.00	.386094	50.00	
If 65 or over, and this is your primary residence, you may be							
eligible for a Sr. Citi	eligible for a Sr. Citizen exemption. You must apply by 3/1.						

Property description(s): 26 06 04

Penaity/Interest	Amount	<u> 1 otal Due</u>
0.00	2,277.13	2,277.13
22.77	2,277.13	2,299.90
45.54	2,277.13	2,322.67
	0.00 22.77	0.00 2,277.13 22.77 2,277.13

TOTAL TAXES DUE

\$2,277.13

Apply For Third Party Notification By: 12/15/2014

Taxes paid by _____CA CI

CHECK BOX [] AND RETURN ENTIRE BILL FOR RECEIPT

Bill No. 000361 2014 TOWN & COUNTY TAXES 044200 22.002-1-3.3 RECEIVER'S STUB Town of: Freedom Pay By: 01/31/2014 Bank Code 017 0.00 2,277.13 2,277.13 School: Yorkshire/pioneer 02/28/2014 22.77 2,277.13 2,299.90 Property Address: 10452 Delevan-Elton Rd TOTAL TAXES DUE 03/31/2014 45.54 2,322.67 2.277.13 \$2,277.13

Ely Jeffrey S Ely Joanne M 10368 Elton Rd Delevan, NY 14042



* For Fiscal Year 01/01/2014 to 12/31/2014

* Warrant Date 12/11/2013

Bill No. Sequence No.

000366 1230

Page No. 1 of 1

MAKE CHECKS PAYABLE TO:

Freedom Tax Collector 1188 Eagle Street POB 89 Sandusky, NY 14133

716-492-0961 ext 1

TO PAY IN PERSON

1188 Eagle St Mon 9:00AM-1PM

Wed 1-4PM (Jan only)

Thurs 1-4PM (Jan only) & 6-9PM

Fri 9:00AM-1PM Sat 9:00AM - Noon

Erick Thomas W 1726 Cheney Rd Freedom, NY 14065 SWIS S/B/L ADDRESS & LEGAL DESCRIPTION & CK DIGIT

13.002-1-27.2 044200

Address: 1726 Cheney Rd

Town of: Freedom School:

Yorkshire/pioneer NYS Tax & Finance School District Code:

75,000

100.00

210 - 1 Family Res Roll Sect. 1 1.75

Parcel Acreage: Account No. 1071 **Bank Code** 017

Estimated State Aid:

CNTY 19,991,024

TOWN 101,000

PROPERTY TAXPAYER'S BILL OF RIGHTS

The Total Assessed Value of this property is:

The Uniform Percentage of Value used to establish assessments in your municipality was: The assessor estimates the Full Market Value of this property as of July 1, 2012 was:

75,000 If you feel your assessment is too high, you have the right to seek a reduction in the future. For further information, please talk to your assessor or go to www.cattco.org/real_property. Please note that the period for filing complaints

on the above assessment has passed.

Value Tax Purpose Full Value Estimate Value Exemption Exemption Tax Purpose Full Value Estimate

PROPERTY TAX Taxing Purpose	<u>ES</u>	Total Tax Levy	% Change From <u>Prior Year</u>	Taxable Assessed Value or Units	Rates per \$1000 or per Unit	Tax Amount	
County Tax - 2014		974,852	6.0	75,000.00	8.311893	623.39	
Medicaid		572,071	-1.1	75,000.00	4.877657	365.82	
Town Tax - 2014		470,669	0.5	75,000.00	4.008312	300.62	
Arcade Fire	TOTAL	51,819	8.6	75,000.00	.610259	45.77	
If 65 or over, and this is your primary residence, you may be							
eligible for a Sr. Ci	eligible for a Sr. Citizen exemption. You must apply by 3/1.						

Garage/small Bldg Property description(s): 14 06 04 PE

Freedom

Yorkshire/pioneer

1726 Cheney Rd

For more information, call your assessor at 716/492-0961

tal Due
1,335.60
1,348.96
1,362.31

TOTAL TAXES DUE

\$1,335.60

000366

044200 13.002-1-27.2

Bank Code 017

Bill No.

Apply For Third Party Notification By: 12/15/2014

CHECK BOX [] AND RETURN ENTIRE BILL FOR RECEIPT

2014 TOWN & COUNTY TAXES RECEIVER'S STUB

Pay By: 01/31/2014 0.00 1.335.60 1,335.60 02/28/2014 13.36 1,335.60 1,348.96

TOTAL TAXES DUE 03/31/2014 1,335.60 1,362.31 26.71 \$1,335.60

Erick Thomas W 1726 Cheney Rd Freedom, NY 14065

Town of:

School:

Property Address:



* For Fiscal Year 01/01/2014 to 12/31/2014

* Warrant Date 12/11/2013

Bill No. Sequence No.

000373

1231 Page No. 1 of 1

MAKE CHECKS PAYABLE TO:

Freedom Tax Collector 1188 Eagle Street POB 89 Sandusky, NY 14133

716-492-0961 ext 1

TO PAY IN PERSON

1188 Eagle St Mon 9:00AM-1PM Wed 1-4PM (Jan only)

Thurs 1-4PM (Jan only) & 6-9PM

Fri 9:00AM-1PM Sat 9:00AM - Noon

Fafara Michael J Fafara Deborah 11821 Bixby Hill Rd Arcade, NY 14009

SWIS S/B/L ADDRESS & LEGAL DESCRIPTION & CK DIGIT

5.004-1-7 044200

Address: 11821 Bixby Hill Rd

Town of: Freedom

School: Yorkshire/pioneer

NYS Tax & Finance School District Code:

213,000

100.00

210 - 1 Family Res Roll Sect. 1

Parcel Acreage: 7.74 Account No. 0498 **Bank Code** 017

Estimated State Aid:

CNTY 19,991,024

TOWN 101,000

PROPERTY TAXPAYER'S BILL OF RIGHTS

The Total Assessed Value of this property is:

The Uniform Percentage of Value used to establish assessments in your municipality was:

The assessor estimates the Full Market Value of this property as of July 1, 2012 was:

213,000 If you feel your assessment is too high, you have the right to seek a reduction in the future. For further information, please talk to your assessor or go to www.cattco.org/real_property. Please note that the period for filing complaints

on the above assessment has passed.

For more information, call your assessor at 716/492-0961

Value Tax Purpose Full Value Estimate Value Exemption Exemption Tax Purpose Full Value Estimate Cw_15_vet/ 12,000 COUNTY 12,000

PROPERTY TAXI	ES		% Change From	Taxable Assessed Value or Units	Rates per \$1000		
Taxing Purpose		Total Tax Levy	Prior Year	Tunusci i zispesseu Vuitue or einius	or per Unit	Tax Amount	
County Tax - 2014		974,852	6.0	201,000.00	8.311893	1,670.69	
Medicaid		572,071	-1.1	201,000.00	4.877657	980.41	
Town Tax - 2014		470,669	0.5	213,000.00	4.008312	853.77	
Arcade Fire	TOTAL	51,819	8.6	213,000.00	.610259	129.99	
If 65 or over, and th	is is your prima	ry residence, you may be					
eligible for a Sr. Cit	eligible for a Sr. Citizen exemption. You must apply by 3/1.						

Property description(s): 32 06 04

PENALTY SCHEDULE	Penalty/Interest	<u>Amount</u>	Total Due
Due By: 01/31/2014	0.00	3,634.86	3,634.86
02/28/2014	36.35	3,634.86	3,671.21
03/31/2014	72.70	3,634.86	3,707.56

TOTAL TAXES DUE

\$3,634.86

Apply For Third Party Notification By: 12/15/2014

CHECK BOX [] AND RETURN ENTIRE BILL FOR RECEIPT

Bill No. 000373 2014 TOWN & COUNTY TAXES RECEIVER'S STUB 044200 5.004-1-7 Town of: Freedom Pay By: 01/31/2014 Bank Code 017 0.00 3,634.86 3,634.86 School: Yorkshire/pioneer 02/28/2014 36.35 3,634.86 3,671.21 Property Address: 11821 Bixby Hill Rd TOTAL TAXES DUE 03/31/2014 72.70 3,634.86 3,707.56 \$3,634.86

Fafara Michael J Fafara Deborah 11821 Bixby Hill Rd Arcade, NY 14009



* For Fiscal Year 01/01/2014 to 12/31/2014

* Warrant Date 12/11/2013

Bill No. Sequence No.

Page No.

000395

1232 1 of 1

MAKE CHECKS PAYABLE TO:

Freedom Tax Collector 1188 Eagle Street POB 89 Sandusky, NY 14133

716-492-0961 ext 1

TO PAY IN PERSON

1188 Eagle St Mon 9:00AM-1PM

Wed 1-4PM (Jan only)

Thurs 1-4PM (Jan only) & 6-9PM

Fri 9:00AM-1PM Sat 9:00AM - Noon

Filarecki Richard Filarecki Debra A 651 Bolivar Dr Bradford, PA 16701

SWIS S/B/L ADDRESS & LEGAL DESCRIPTION & CK DIGIT

14.001-3-29.3 044200 Address: 11325 Rte 98 Town of: Freedom

Yorkshire/pioneer School:

NYS Tax & Finance School District Code:

65,000

100.00

65,000

210 - 1 Family Res Roll Sect. 1 **Parcel Dimensions:** 190.00 X 169.00

Account No. 1022 **Bank Code** 017

Estimated State Aid:

CNTY 19,991,024

TOWN 101,000

PROPERTY TAXPAYER'S BILL OF RIGHTS

The Total Assessed Value of this property is:

The Uniform Percentage of Value used to establish assessments in your municipality was:

The assessor estimates the Full Market Value of this property as of July 1, 2012 was:

If you feel your assessment is too high, you have the right to seek a reduction in the future. For further information, please talk to your assessor or go to www.cattco.org/real_property. Please note that the period for filing complaints

on the above assessment has passed.

For more information, call your assessor at 716/492-0961

Value Tax Purpose Full Value Estimate Value Exemption Exemption Tax Purpose Full Value Estimate

PROPERTY TAX	<u>ES</u>		% Change From	Taxable Assessed Value or Units	Rates per \$1000		
Taxing Purpose		Total Tax Levy	Prior Year	Tunuse Tablessed Value of Chills	or per Unit	Tax Amount	
County Tax - 2014		974,852	6.0	65,000.00	8.311893	540.27	
Medicaid		572,071	-1.1	65,000.00	4.877657	317.05	
Town Tax - 2014		470,669	0.5	65,000.00	4.008312	260.54	
Arcade Fire	TOTAL	51,819	8.6	65,000.00	.610259	39.67	
If 65 or over, and the	his is your prima	ry residence, you may be					
eligible for a Sr. Ci	eligible for a Sr. Citizen exemption. You must apply by 3/1.						

Property description(s): 37 06 03

PENALTY SCHEDULE	Penaity/Interest	<u>Amount</u>	Total Due
Due By: 01/31/2014	0.00	1,157.53	1,157.53
02/28/2014	11.58	1,157.53	1,169.11
03/31/2014	23.15	1,157.53	1,180.68

TOTAL TAXES DUE

\$1,157.53

Apply For Third Party Notification By: 12/15/2014

CHECK BOX [] AND RETURN ENTIRE BILL FOR RECEIPT

Bill No. 000395 2014 TOWN & COUNTY TAXES 044200 14.001-3-29.3 RECEIVER'S STUB Town of: Freedom Pay By: 01/31/2014 Bank Code 017 0.00 1.157.53 1.157.53 School: Yorkshire/pioneer 02/28/2014 11.58 1,157.53 1,169.11 Property Address: 11325 Rte 98 TOTAL TAXES DUE 03/31/2014 1,157.53 1,180.68 23.15 \$1,157.53

Filarecki Richard Filarecki Debra A 651 Bolivar Dr Bradford, PA 16701



* For Fiscal Year 01/01/2014 to 12/31/2014

* Warrant Date 12/11/2013

Bill No. Sequence No.

1.25

000401 1233

Page No. 1233

MAKE CHECKS PAYABLE TO:

Freedom Tax Collector 1188 Eagle Street POB 89 Sandusky, NY 14133

716-492-0961 ext 1

TO PAY IN PERSON

1188 Eagle St Mon 9:00AM-1PM

Wed 1-4PM (Jan only)

Thurs 1-4PM (Jan only) & 6-9PM

Fri 9:00AM-1PM Sat 9:00AM - Noon

Fitzpatrick David 864 Hughes Rd Arcade, NY 14009

SWIS S/B/L ADDRESS & LEGAL DESCRIPTION & CK DIGIT

044200 6.003-5-9.2 Address: 864 Hughes Rd

Town of: Freedom

School: Yorkshire/pioneer

NYS Tax & Finance School District Code:

210 - 1 Family Res **Roll Sect.** 1

72,200

100.00

72,200

Parcel Acreage:
Account No. 1173
Bank Code 017

Estimated State Aid:

CNTY 19,991,024

TOWN 101,000

PROPERTY TAXPAYER'S BILL OF RIGHTS

The Total Assessed Value of this property is:

The **Uniform Percentage of Value** used to establish assessments in your municipality was: The assessor estimates the **Full Market Value** of this property **as of July 1, 2012 was:**

If you feel your assessment is too high, you have the right to seek a reduction in the future. For further information, please talk to your assessor or go to www.cattco.org/real_property. Please note that the period for filing complaints

on the above assessment has passed.

For more information, call your assessor at 716/492-0961

Exemption Value Tax Purpose Full Value Estimate Exemption Value Tax Purpose Full Value Estimate

PROPERTY TAXES <u>Taxing Purpose</u>	Total Tax Levy	% Change From <u>Prior Year</u>	Taxable Assessed Value or Units	Rates per \$1000 or per Unit	Tax Amount	
County Tax - 2014	974,852	6.0	72,200.00	8.311893	600.12	
Medicaid	572,071	-1.1	72,200.00	4.877657	352.17	
Town Tax - 2014	470,669	0.5	72,200.00	4.008312	289.40	
Arcade Fire TOTAL	51,819	8.6	72,200.00	.610259	44.06	
If 65 or over, and this is your primary residence, you may be						
eligible for a Sr. Citizen exemption. You must apply by 3/1.						

Property description(s): 31 06 03

PENALTY SCHEDULE	Penaity/Interest	<u>Amount</u>	Total Due
Due By: 01/31/2014	0.00	1,285.75	1,285.75
02/28/2014	12.86	1,285.75	1,298.61
03/31/2014	25.72	1,285.75	1,311.47

TOTAL TAXES DUE

\$1,285.75

Apply For Third Party Notification By: 12/15/2014

Taxes paid by _____CA CH

CHECK BOX [] AND RETURN ENTIRE BILL FOR RECEIPT

Bill No. 000401 2014 TOWN & COUNTY TAXES 044200 RECEIVER'S STUB 6.003-5-9.2 Town of: Freedom Pay By: 01/31/2014 Bank Code 017 0.00 1.285.75 1.285.75 School: Yorkshire/pioneer 02/28/2014 12.86 1,285.75 1,298.61 Property Address: 864 Hughes Rd TOTAL TAXES DUE 03/31/2014 25.72 1,285.75 1,311.47 \$1,285.75

Fitzpatrick David 864 Hughes Rd Arcade, NY 14009



* For Fiscal Year 01/01/2014 to 12/31/2014

* Warrant Date 12/11/2013

Bill No. Sequence No.

000403

Page No.

1234 1 of 1

MAKE CHECKS PAYABLE TO:

Freedom Tax Collector 1188 Eagle Street POB 89 Sandusky, NY 14133

716-492-0961 ext 1

TO PAY IN PERSON

1188 Eagle St Mon 9:00AM-1PM Wed 1-4PM (Jan only)

Thurs 1-4PM (Jan only) & 6-9PM

Fri 9:00AM-1PM Sat 9:00AM - Noon

Fortungbare Rudy Fortungbare Susan 1571 Edmunds Rd Freedom, NY 14065

SWIS S/B/L ADDRESS & LEGAL DESCRIPTION & CK DIGIT

14.003-1-3.8 044200

Address: 1571 Edmunds Rd

Town of: Freedom

School: Yorkshire/pioneer

NYS Tax & Finance School District Code:

270 - Mfg housing Roll Sect. 1

60,000

100.00

Parcel Acreage: 3.10 Account No. 1311

Bank Code 017

Estimated State Aid:

CNTY 19,991,024

TOWN 101,000

PROPERTY TAXPAYER'S BILL OF RIGHTS

The Total Assessed Value of this property is:

The Uniform Percentage of Value used to establish assessments in your municipality was: The assessor estimates the Full Market Value of this property as of July 1, 2012 was:

60,000 If you feel your assessment is too high, you have the right to seek a reduction in the future. For further information, please talk to your assessor or go to www.cattco.org/real_property. Please note that the period for filing complaints

on the above assessment has passed.

For more information, call your assessor at 716/492-0961

Value Tax Purpose Full Value Estimate Value Exemption Exemption Tax Purpose Full Value Estimate

PROPERTY TAXE	E <u>S</u>		% Change From	Taxable Assessed Value or Units	Rates per \$1000	
Taxing Purpose		Total Tax Levy	Prior Year		or per Unit	Tax Amount
County Tax - 2014		974,852	6.0	60,000.00	8.311893	498.71
Medicaid		572,071	-1.1	60,000.00	4.877657	292.66
Town Tax - 2014		470,669	0.5	60,000.00	4.008312	240.50
Arcade Fire	TOTAL	51,819	8.6	60,000.00	.610259	36.62
If 65 or over, and this is your primary residence, you may be						
eligible for a Sr. Citizen exemption. You must apply by 3/1.						

Property description(s): 04 06 04

Ff 600.00

Penalty/Interest	Amount	Total Due
0.00	1,068.49	1,068.49
10.68	1,068.49	1,079.17
21.37	1,068.49	1,089.86
	10.68	0.00 1,068.49 10.68 1,068.49

TOTAL TAXES DUE

\$1,068.49

Apply For Third Party Notification By: 12/15/2014

CHECK BOX [] AND RETURN ENTIRE BILL FOR RECEIPT

Bill No. 000403 2014 TOWN & COUNTY TAXES 044200 14.003-1-3.8 RECEIVER'S STUB Town of: Freedom Pay By: 01/31/2014 Bank Code 017 0.00 1.068.49 1.068.49 School: Yorkshire/pioneer 02/28/2014 10.68 1,068.49 1,079.17 Property Address: 1571 Edmunds Rd TOTAL TAXES DUE 03/31/2014 21.37 1,068.49 1,089.86 \$1,068.49

Fortungbare Rudy Fortungbare Susan 1571 Edmunds Rd Freedom, NY 14065



* For Fiscal Year 01/01/2014 to 12/31/2014

* Warrant Date 12/11/2013

Bill No. Sequence No.

000406 1235

Page No. 1 of 1

MAKE CHECKS PAYABLE TO:

Freedom Tax Collector 1188 Eagle Street POB 89 Sandusky, NY 14133

716-492-0961 ext 1

TO PAY IN PERSON

1188 Eagle St Mon 9:00AM-1PM Wed 1-4PM (Jan only)

Thurs 1-4PM (Jan only) & 6-9PM

Fri 9:00AM-1PM Sat 9:00AM - Noon

Fox Rachael M Fox Timothy G 11920 Sparks Rd Arcade, NY 14009

SWIS S/B/L ADDRESS & LEGAL DESCRIPTION & CK DIGIT

6.003-3-2 044200

Address: 11920 Sparks Rd

Town of: Freedom

School: Yorkshire/pioneer

NYS Tax & Finance School District Code:

130,000

100.00

130,000

210 - 1 Family Res Roll Sect. 1

Parcel Acreage: 5.28 Account No. 0626 **Bank Code** 017

Estimated State Aid:

CNTY 19,991,024

TOWN 101,000

PROPERTY TAXPAYER'S BILL OF RIGHTS

The Total Assessed Value of this property is:

The Uniform Percentage of Value used to establish assessments in your municipality was: The assessor estimates the Full Market Value of this property as of July 1, 2012 was:

If you feel your assessment is too high, you have the right to seek a reduction in the future. For further information, please talk to your assessor or go to www.cattco.org/real_property. Please note that the period for filing complaints

on the above assessment has passed.

Exemption	Value	Tax Purpose	Full Value Estimate	Exemption	Value	Tax Purpose	Full Value Estimate
Exchiption	v aruc	Tux Turpose	I dii value Estillate	Excliption	v aruc	Tax Turpose	Tull value Estillate

PROPERTY TAX Taxing Purpose	KES	<u>Total Tax Levy</u>	% Change From <u>Prior Year</u>	Taxable Assessed Value or Units	Rates per \$1000 or per Unit	Tax Amount
County Tax - 2014	ļ	974,852	6.0	130,000.00	8.311893	1,080.55
Medicaid		572,071	-1.1	130,000.00	4.877657	634.10
Town Tax - 2014		470,669	0.5	130,000.00	4.008312	521.08
Arcade Fire	TOTAL	51,819	8.6	130,000.00	.610259	79.33
If 65 or over, and this is your primary residence, you may be						
eligible for a Sr. C	itizen exemption.	You must apply by 3/1.				
For more informat	ion call your asse	essor at 716/492-0961				

Property description(s): 40 06 03

PENALTY SCHEDULE	Penaity/Interest	Amount	<u> 1 otal Due</u>	TC
Due By: 01/31/2014	0.00	2,315.06	2,315.06	TC
02/28/2014	23.15	2,315.06	2,338.21	
03/31/2014	46.30	2,315.06	2,361.36	

OTAL TAXES DUE

\$2,315.06

Apply For Third Party Notification By: 12/15/2014

CHECK BOX [] AND RETURN ENTIRE BILL FOR RECEIPT

Bill No. 000406 2014 TOWN & COUNTY TAXES 044200 RECEIVER'S STUB 6.003-3-2 Town of: Freedom Pay By: 01/31/2014 Bank Code 017 0.00 2,315.06 2,315.06 School: Yorkshire/pioneer 02/28/2014 23.15 2,315.06 2,338.21 Property Address: TOTAL TAXES DUE 11920 Sparks Rd 03/31/2014 2,361.36 46.30 2.315.06 \$2,315.06

Fox Rachael M Fox Timothy G 11920 Sparks Rd Arcade, NY 14009



* For Fiscal Year 01/01/2014 to 12/31/2014

* Warrant Date 12/11/2013

Bill No. Sequence No.

000416

Page No.

1236 1 of 1

MAKE CHECKS PAYABLE TO:

Freedom Tax Collector 1188 Eagle Street POB 89 Sandusky, NY 14133

716-492-0961 ext 1

TO PAY IN PERSON

1188 Eagle St Mon 9:00AM-1PM

Wed 1-4PM (Jan only)

Thurs 1-4PM (Jan only) & 6-9PM

Fri 9:00AM-1PM Sat 9:00AM - Noon

French Megan M 10468 Selevan-Elton Rd Delevan, NY 14042

SWIS S/B/L ADDRESS & LEGAL DESCRIPTION & CK DIGIT

22.002-1-2 044200

Address: 10468 Delevan-Elton Rd

Town of: Freedom

School: Yorkshire/pioneer

NYS Tax & Finance School District Code:

210 - 1 Family Res Roll Sect. 1 208.70 X 184.00

Parcel Dimensions: Account No. 0433

Bank Code 017

Estimated State Aid:

CNTY 19,991,024

TOWN 101,000

PROPERTY TAXPAYER'S BILL OF RIGHTS

The Total Assessed Value of this property is:

72,000 The Uniform Percentage of Value used to establish assessments in your municipality was: 100.00 The assessor estimates the Full Market Value of this property as of July 1, 2012 was: 72,000

If you feel your assessment is too high, you have the right to seek a reduction in the future. For further information, please talk to your assessor or go to www.cattco.org/real_property. Please note that the period for filing complaints

on the above assessment has passed.

Exemption	Value	Tax Purpose	Full Value Estimate	Exemption	Value	Tax Purpose	Full Value Estimate
Exchiption	v aruc	Tux Turpose	I dii value Estillate	Excliption	v aruc	Tax Turpose	Tull value Estillate

PROPERTY TAX Taxing Purpose	<u>ES</u>	Total Tax Levy	% Change From <u>Prior Year</u>	Taxable Assessed Value or Units	Rates per \$1000 or per Unit	Tax Amount
County Tax - 2014		974,852	6.0	72,000.00	8.311893	598.46
Medicaid		572,071	-1.1	72,000.00	4.877657	351.19
Town Tax - 2014		470,669	0.5	72,000.00	4.008312	288.60
Delevan Fire	TOTAL	9,000	0.0	72,000.00	.386094	27.80
If 65 or over, and this is your primary residence, you may be						
eligible for a Sr. Cit	izen exemption.	You must apply by 3/1.				
For more information	on call your asse	essor at 716/492-0961				

Property description(s): 26 06

PENALTY SCHEDULE	Penaity/Interest	<u>Amount</u>	Total Due
Due By: 01/31/2014	0.00	1,266.05	1,266.05
02/28/2014	12.66	1,266.05	1,278.71
03/31/2014	25.32	1,266.05	1,291.37

TOTAL TAXES DUE

\$1,266.05

Apply For Third Party Notification By: 12/15/2014

CHECK BOX [] AND RETURN ENTIRE BILL FOR RECEIPT

Bill No. 000416 2014 TOWN & COUNTY TAXES 044200 RECEIVER'S STUB 22.002-1-2 Town of: Freedom Pay By: 01/31/2014 Bank Code 017 0.00 1.266.05 1.266.05 School: Yorkshire/pioneer 02/28/2014 12.66 1,266.05 1,278.71 Property Address: 10468 Delevan-Elton Rd TOTAL TAXES DUE 03/31/2014 25.32 1,266.05 1,291.37 \$1,266.05

French Megan M 10468 Selevan-Elton Rd Delevan, NY 14042



* For Fiscal Year 01/01/2014 to 12/31/2014

* Warrant Date 12/11/2013

Bill No. Sequence No.

000424 1237

Page No. 1 of 1

Roll Sect. 1

MAKE CHECKS PAYABLE TO:

Freedom Tax Collector 1188 Eagle Street POB 89 Sandusky, NY 14133

716-492-0961 ext 1

TO PAY IN PERSON

1188 Eagle St Mon 9:00AM-1PM Wed 1-4PM (Jan only)

Thurs 1-4PM (Jan only) & 6-9PM

Fri 9:00AM-1PM Sat 9:00AM - Noon

Gardon Donna J Gardon Ronald J. PO Box 14 Arcade, NY 14009

SWIS S/B/L ADDRESS & LEGAL DESCRIPTION & CK DIGIT

6.004-1-2.2 044200 Address: 475 Bray Rd Town of: Freedom

School: Yorkshire/pioneer

NYS Tax & Finance School District Code:

91,700

91,700

210 - 1 Family Res Parcel Acreage: 1.90 1129

Account No. **Bank Code** 017

Estimated State Aid:

CNTY 19,991,024

TOWN 101,000

PROPERTY TAXPAYER'S BILL OF RIGHTS

For more information, call your assessor at 716/492-0961

The Total Assessed Value of this property is:

The Uniform Percentage of Value used to establish assessments in your municipality was: 100.00 The assessor estimates the Full Market Value of this property as of July 1, 2012 was:

If you feel your assessment is too high, you have the right to seek a reduction in the future. For further information, please talk to your assessor or go to www.cattco.org/real_property. Please note that the period for filing complaints on the above assessment has passed.

Value Tax Purpose Full Value Estimate Value Exemption Exemption Tax Purpose Full Value Estimate

PROPERTY TAX	ŒS.		% Change From	Taxable Assessed Value or Units	Rates per \$1000		
Taxing Purpose		Total Tax Levy	Prior Year		or per Unit	Tax Amount	
County Tax - 2014		974,852	6.0	91,700.00	8.311893	762.20	
Medicaid		572,071	-1.1	91,700.00	4.877657	447.28	
Town Tax - 2014		470,669	0.5	91,700.00	4.008312	367.56	
Arcade Fire	TOTAL	51,819	8.6	91,700.00	.610259	55.96	
If 65 or over, and this is your primary residence, you may be							
eligible for a Sr. Citizen exemption. You must apply by 3/1.							

Property description(s): 16 06 03

Penaity/Interest	<u>Amount</u>	<u> 1 otai Due</u>
0.00	1,633.00	1,633.00
16.33	1,633.00	1,649.33
32.66	1,633.00	1,665.66
	0.00 16.33	16.33 1,633.00

TOTAL TAXES DUE

\$1,633.00

Apply For Third Party Notification By: 12/15/2014

CHECK BOX [] AND RETURN ENTIRE BILL FOR RECEIPT

Bill No. 000424 2014 TOWN & COUNTY TAXES 044200 RECEIVER'S STUB 6.004-1-2.2 Freedom Town of: Pay By: 01/31/2014 Bank Code 017 0.00 1,633.00 1,633.00 School: Yorkshire/pioneer 02/28/2014 16.33 1,633.00 1,649.33 Property Address: TOTAL TAXES DUE 475 Bray Rd 03/31/2014 1,633.00 1,665.66 32.66 \$1,633.00

Gardon Donna J Gardon Ronald J. PO Box 14 Arcade, NY 14009



* For Fiscal Year 01/01/2014 to 12/31/2014

* Warrant Date 12/11/2013

Bill No. Sequence No.

000446

Page No.

1238 1 of 1

MAKE CHECKS PAYABLE TO:

Freedom Tax Collector 1188 Eagle Street POB 89 Sandusky, NY 14133

716-492-0961 ext 1

TO PAY IN PERSON

1188 Eagle St Mon 9:00AM-1PM Wed 1-4PM (Jan only)

Thurs 1-4PM (Jan only) & 6-9PM

Fri 9:00AM-1PM Sat 9:00AM - Noon

Giambrone Nino Giambrone Jeannette 10361 Marble Springs Rd Delevan, NY 14042

SWIS S/B/L ADDRESS & LEGAL DESCRIPTION & CK DIGIT

22.002-1-8 044200

Address: 10361 Marble Springs Rd

Town of: Freedom

School: Yorkshire/pioneer

NYS Tax & Finance School District Code:

136,900

210 - 1 Family Res Roll Sect. 1

Parcel Acreage: 3.60 Account No. 0041 **Bank Code** 017

Estimated State Aid:

CNTY 19,991,024

TOWN 101,000

PROPERTY TAXPAYER'S BILL OF RIGHTS

The Total Assessed Value of this property is:

136,900 The Uniform Percentage of Value used to establish assessments in your municipality was: 100.00 The assessor estimates the Full Market Value of this property as of July 1, 2012 was:

If you feel your assessment is too high, you have the right to seek a reduction in the future. For further information, please talk to your assessor or go to www.cattco.org/real_property. Please note that the period for filing complaints

on the above assessment has passed.

Exemption	<u>Value</u>	Tax Purpose	Full Value Estimate	Exemption	Value	Tax Purpose	Full Value Estimate
------------------	--------------	-------------	---------------------	------------------	-------	-------------	---------------------

PROPERTY TAX	ES		% Change From	Taxable Assessed Value or Units	Rates per \$1000	
Taxing Purpose		Total Tax Levy	Prior Year	Tunusci i zispesseu Vuitue or einius	or per Unit	Tax Amount
County Tax - 2014		974,852	6.0	136,900.00	8.311893	1,137.90
Medicaid		572,071	-1.1	136,900.00	4.877657	667.75
Town Tax - 2014		470,669	0.5	136,900.00	4.008312	548.74
Delevan Fire	TOTAL	9,000	0.0	136,900.00	.386094	52.86
If 65 or over, and th	is is your prima	ry residence, you may be				
eligible for a Sr. Cit	izen exemption	You must apply by 3/1.				
For more information	on, call your ass	essor at 716/492-0961				

Property description(s): 18 06 04

PENALTY SCHEDULE	renaity/interest	Amount	1 otal Due
Due By: 01/31/2014	0.00	2,407.25	2,407.25
02/28/2014	24.07	2,407.25	2,431.32
03/31/2014	48.15	2,407.25	2,455.40

TOTAL TAXES DUE

\$2,407.25

Apply For Third Party Notification By: 12/15/2014

CHECK BOX [] AND RETURN ENTIRE BILL FOR RECEIPT

Bill No. 000446 2014 TOWN & COUNTY TAXES 044200 RECEIVER'S STUB 22.002-1-8 Freedom Town of: Pay By: 01/31/2014 Bank Code 017 0.00 2,407.25 2,407.25 School: Yorkshire/pioneer 02/28/2014 24.07 2,407.25 2,431.32 Property Address: TOTAL TAXES DUE 10361 Marble Springs Rd 03/31/2014 48.15 2,407.25 2,455.40 \$2,407.25

Giambrone Nino Giambrone Jeannette 10361 Marble Springs Rd Delevan, NY 14042



* For Fiscal Year 01/01/2014 to 12/31/2014

* Warrant Date 12/11/2013

Bill No. Sequence No.

000448

Page No.

1239 1 of 1

Roll Sect. 1

MAKE CHECKS PAYABLE TO:

Freedom Tax Collector 1188 Eagle Street POB 89 Sandusky, NY 14133

716-492-0961 ext 1

TO PAY IN PERSON

1188 Eagle St Mon 9:00AM-1PM

Wed 1-4PM (Jan only)

Thurs 1-4PM (Jan only) & 6-9PM

Fri 9:00AM-1PM Sat 9:00AM - Noon

Gilbert Darrell R Gilbert Janet R 356 Main Rd Freedom, NY 14065

SWIS S/B/L ADDRESS & LEGAL DESCRIPTION & CK DIGIT

044200 14.002-2-33.4 Address: 11060 Depot St Town of: Freedom

School: Yorkshire/pioneer

NYS Tax & Finance School District Code:

121,100

100.00

121,100

210 - 1 Family Res Parcel Acreage: 1.50 Account No. 1258

Bank Code 017

Estimated State Aid:

CNTY 19,991,024

TOWN 101,000

PROPERTY TAXPAYER'S BILL OF RIGHTS

The Total Assessed Value of this property is:

For more information, call your assessor at 716/492-0961

The Uniform Percentage of Value used to establish assessments in your municipality was: The assessor estimates the Full Market Value of this property as of July 1, 2012 was:

If you feel your assessment is too high, you have the right to seek a reduction in the future. For further information, please talk to your assessor or go to www.cattco.org/real_property. Please note that the period for filing complaints on the above assessment has passed.

Value Tax Purpose Full Value Estimate Value Tax Purpose Full Value Estimate Exemption Exemption

PROPERTY TAXE	<u>S</u>		% Change From	Taxable Assessed Value or Units	Rates per \$1000	
Taxing Purpose		Total Tax Levy	Prior Year	Tunus Tabbesseu Vunue of Chins	or per Unit	Tax Amount
County Tax - 2014		974,852	6.0	121,100.00	8.311893	1,006.57
Medicaid		572,071	-1.1	121,100.00	4.877657	590.68
Town Tax - 2014		470,669	0.5	121,100.00	4.008312	485.41
Arcade Fire	TOTAL	51,819	8.6	121,100.00	.610259	73.90
If 65 or over, and thi	s is your prima	ry residence, you may be				
eligible for a Sr. Citi	zen exemption.	You must apply by 3/1.				

Property description(s): 13 06 03

PENALTY SCHEDULE	Penalty/Interest	Amount	Total Due	TOTAL TAYED DIE
Due By: 01/31/2014	0.00	2,156.56	2,156.56	TOTAL TAXES DUE
02/28/2014	21.57	2,156.56	2,178.13	
03/31/2014	43.13	2.156.56	2,199.69	

\$2,156.56

Apply For Third Party Notification By: 12/15/2014

CHECK BOX [] AND RETURN ENTIRE BILL FOR RECEIPT

		2014 TOWN &	COUNTY TA	AXES		Bill No.	000448
Town of:	Freedom	RECEIVER'	S STUB			044200	14.002-2-33.4
School:	Yorkshire/pioneer	Pay By: 01/31/2014	0.00	2,156.56	2,156.56	Bank Cod	le 017
Property Address:	11060 Depot St	02/28/2014	21.57	2,156.56	2,178.13	TOTAL	TAXES DUE
. r . J	11000 Depot St	03/31/2014	43.13	2,156.56	2,199.69	101111	\$2 156 56

Gilbert Darrell R Gilbert Janet R 356 Main Rd Freedom, NY 14065



* For Fiscal Year 01/01/2014 to 12/31/2014

* Warrant Date 12/11/2013

Bill No. Sequence No.

000460 1240

Page No.

1240 1 of 1

MAKE CHECKS PAYABLE TO:

Freedom Tax Collector 1188 Eagle Street POB 89 Sandusky, NY 14133

716-492-0961 ext 1

TO PAY IN PERSON

1188 Eagle St Mon 9:00AM-1PM

Wed 1-4PM (Jan only)

Thurs 1-4PM (Jan only) & 6-9PM

Fri 9:00AM-1PM Sat 9:00AM - Noon

Green Edwin 1496 Cheney Rd Freedom, NY 14065

SWIS S/B/L ADDRESS & LEGAL DESCRIPTION & CK DIGIT

044200 14.005-1-6 Address: 1496 Cheney Rd

Town of: Freedom

School: Yorkshire/pioneer

NYS Tax & Finance School District Code:

106,000

100.00

106,000

210 - 1 Family Res **Roll Sect.** 1

Parcel Acreage: 1.72 Account No. 0037 Bank Code 017

Estimated State Aid:

CNTY 19,991,024

TOWN 101,000

PROPERTY TAXPAYER'S BILL OF RIGHTS

The Total Assessed Value of this property is:

The **Uniform Percentage of Value** used to establish assessments in your municipality was:

The assessor estimates the **Full Market Value** of this property **as of July 1, 2012 was:**

If you feel your assessment is too high, you have the right to seek a reduction in the future. For further information, please talk to your assessor or go to www.cattco.org/real_property. Please note that the period for filing complaints

on the above assessment has passed.

Exemption	Value	Tax Purpose	Full Value Estimate	Exemption	Value	Tax Purpose	Full Value Estimate
Exchiption	v aruc	Tux Turpose	I dii value Estillate	Excliption	v aruc	Tax Turpose	Tull value Estillate

PROPERTY TAX	<u>ES</u>		% Change From	Taxable Assessed Value or Units	Rates per \$1000	
Taxing Purpose		Total Tax Levy	Prior Year	Tunusci i zispesseu Vuitue or einius	or per Unit	Tax Amount
County Tax - 2014		974,852	6.0	106,000.00	8.311893	881.06
Medicaid		572,071	-1.1	106,000.00	4.877657	517.03
Town Tax - 2014		470,669	0.5	106,000.00	4.008312	424.88
Arcade Fire	TOTAL	51,819	8.6	106,000.00	.610259	64.69
If 65 or over, and th	nis is your prima	ry residence, you may be				
eligible for a Sr. Cit	tizen exemption.	You must apply by 3/1.				
For more information	on, call your ass	essor at 716/492-0961				

Property description(s): 38 06 03

renaity/interest	Amount	Total Due
0.00	1,887.66	1,887.66
18.88	1,887.66	1,906.54
37.75	1,887.66	1,925.41
	0.00 18.88	18.88 1,887.66

TOTAL TAXES DUE

\$1,887.66

Apply For Third Party Notification By: 12/15/2014

Taxes paid by _____CA CH

CHECK BOX [] AND RETURN ENTIRE BILL FOR RECEIPT

Bill No. 000460 2014 TOWN & COUNTY TAXES 044200 RECEIVER'S STUB 14.005-1-6 Freedom Town of: Pay By: 01/31/2014 Bank Code 017 0.00 1.887.66 1.887.66 School: Yorkshire/pioneer 02/28/2014 18.88 1,887.66 1,906.54 Property Address: 1496 Cheney Rd TOTAL TAXES DUE 03/31/2014 37.75 1,887.66 1,925.41 \$1,887.66

Green Edwin 1496 Cheney Rd Freedom, NY 14065



* For Fiscal Year 01/01/2014 to 12/31/2014

* Warrant Date 12/11/2013

Bill No. Sequence No.

000490

Page No. 1 of 1

1241

MAKE CHECKS PAYABLE TO:

Freedom Tax Collector 1188 Eagle Street POB 89 Sandusky, NY 14133

716-492-0961 ext 1

TO PAY IN PERSON 1188 Eagle St Mon 9:00AM-1PM

Wed 1-4PM (Jan only)

Thurs 1-4PM (Jan only) & 6-9PM

Fri 9:00AM-1PM Sat 9:00AM - Noon

Hallock Karen F 11172 Maple Grove Rd Freedom, NY 14065

SWIS S/B/L ADDRESS & LEGAL DESCRIPTION & CK DIGIT

14.001-3-33 044200

Address: 11172 Maple Grove Rd

Town of: Freedom

School: Yorkshire/pioneer

NYS Tax & Finance School District Code:

210 - 1 Family Res Roll Sect. 1

Parcel Acreage: 9.45 Account No. 0281 **Bank Code** 017

Estimated State Aid:

CNTY 19,991,024

TOWN 101,000

PROPERTY TAXPAYER'S BILL OF RIGHTS

The Total Assessed Value of this property is:

75,000 The Uniform Percentage of Value used to establish assessments in your municipality was: 100.00 The assessor estimates the Full Market Value of this property as of July 1, 2012 was: 75,000

If you feel your assessment is too high, you have the right to seek a reduction in the future. For further information, please talk to your assessor or go to www.cattco.org/real_property. Please note that the period for filing complaints

on the above assessment has passed.

Exemption	<u>Value</u>	Tax Purpose	Full Value Estimate	Exemption	Value	Tax Purpose	Full Value Estimate
------------------	--------------	-------------	---------------------	------------------	-------	-------------	---------------------

PROPERTY TAXES Taxing Purpose		Total Tax Levy	% Change From Prior Year	Taxable Assessed Value or Units	Rates per \$1000 or per Unit	Tax Amount
County Tax - 2014		974.852	6.0	75.000.00	8.311893	623.39
•		974,632	0.0	73,000.00	6.511695	
Medicaid		572,071	-1.1	75,000.00	4.877657	365.82
Town Tax - 2014		470,669	0.5	75,000.00	4.008312	300.62
Arcade Fire	TOTAL	51,819	8.6	75,000.00	.610259	45.77
If 65 or over, and this	is your primar	y residence, you may be				
eligible for a Sr. Citize	en exemption.	You must apply by 3/1.				
For more information,	call your asses	ssor at 716/492-0961				

Property description(s): 37 06 03

PENALTY SCHEDULE	Penalty/Interest	Amount	Total Due
Due By: 01/31/2014	0.00	1,335.60	1,335.60
02/28/2014	13.36	1,335.60	1,348.96
03/31/2014	26.71	1,335.60	1,362.31

TOTAL TAXES DUE

\$1,335.60

Apply For Third Party Notification By: 12/15/2014

CHECK BOX [] AND RETURN ENTIRE BILL FOR RECEIPT

Bill No. 000490 2014 TOWN & COUNTY TAXES 044200 14.001-3-33 RECEIVER'S STUB Freedom Town of: Pay By: 01/31/2014 Bank Code 017 0.00 1.335.60 1,335.60 School: Yorkshire/pioneer 02/28/2014 13.36 1,335.60 1,348.96 Property Address: TOTAL TAXES DUE 11172 Maple Grove Rd 03/31/2014 26.71 1,335.60 1,362.31 \$1,335.60

Hallock Karen F 11172 Maple Grove Rd Freedom, NY 14065



* For Fiscal Year 01/01/2014 to 12/31/2014

* Warrant Date 12/11/2013

Bill No. Sequence No. Page No.

000491 1242

1 of 1

MAKE CHECKS PAYABLE TO:

Freedom Tax Collector 1188 Eagle Street POB 89 Sandusky, NY 14133

716-492-0961 ext 1

TO PAY IN PERSON

1188 Eagle St Mon 9:00AM-1PM

Wed 1-4PM (Jan only)

Thurs 1-4PM (Jan only) & 6-9PM

Fri 9:00AM-1PM Sat 9:00AM - Noon

Hamilton Garv L Hamilton Deanne C

11759 Brown School House Rd

Freedom, NY 14065

SWIS S/B/L ADDRESS & LEGAL DESCRIPTION & CK DIGIT

5.004-1-15.8 044200

Address: 11759 Brown School House Rd

Town of: Freedom

School: Yorkshire/pioneer

NYS Tax & Finance School District Code:

210 - 1 Family Res Roll Sect. 1

Parcel Acreage: 4.70

143,500

Account No. 1176 **Bank Code** 017

Estimated State Aid:

CNTY 19,991,024

TOWN 101,000

PROPERTY TAXPAYER'S BILL OF RIGHTS

The Total Assessed Value of this property is:

The Uniform Percentage of Value used to establish assessments in your municipality was: 100.00 The assessor estimates the Full Market Value of this property as of July 1, 2012 was: 143,500

If you feel your assessment is too high, you have the right to seek a reduction in the future. For further information, please talk to your assessor or go to www.cattco.org/real_property. Please note that the period for filing complaints

on the above assessment has passed.

For more information, call your assessor at 716/492-0961

Value Tax Purpose Full Value Estimate Value Exemption Exemption Tax Purpose Full Value Estimate

PROPERTY TAX Taxing Purpose	<u>ES</u>	Total Tax Levy	% Change From <u>Prior Year</u>	Taxable Assessed Value or Units	Rates per \$1000 or per Unit	Tax Amount
County Tax - 2014		974,852	6.0	143,500.00	8.311893	1,192.76
Medicaid		572,071	-1.1	143,500.00	4.877657	699.94
Town Tax - 2014		470,669	0.5	143,500.00	4.008312	575.19
Arcade Fire	TOTAL	51,819	8.6	143,500.00	.610259	87.57
If 65 or over, and th	is is your prima	ry residence, you may be				
eligible for a Sr. Cit	izen exemption.	You must apply by 3/1.				

Property description(s): 07/15 06 04

PENALTY SCHEDULE	Penalty/Interest	Amount	Total Due
Due By: 01/31/2014	0.00	2,555.46	2,555.46
02/28/2014	25.55	2,555.46	2,581.01
03/31/2014	51.11	2,555.46	2,606.57

TOTAL TAXES DUE

\$2,555.46

Apply For Third Party Notification By: 12/15/2014

CHECK BOX [] AND RETURN ENTIRE BILL FOR RECEIPT

Bill No. 000491 2014 TOWN & COUNTY TAXES 044200 5.004-1-15.8 RECEIVER'S STUB Town of: Freedom Pay By: 01/31/2014 Bank Code 017 0.00 2,555,46 2,555.46 School: Yorkshire/pioneer 02/28/2014 25.55 2,555.46 2,581.01 Property Address: 11759 Brown School House Rd TOTAL TAXES DUE 03/31/2014 51.11 2,555.46 2,606.57 \$2,555.46

Hamilton Gary L Hamilton Deanne C 11759 Brown School House Rd Freedom, NY 14065



* For Fiscal Year 01/01/2014 to 12/31/2014

* Warrant Date 12/11/2013

Bill No. Sequence No.

000494

Page No.

1243 1 of 1

MAKE CHECKS PAYABLE TO:

Freedom Tax Collector 1188 Eagle Street POB 89 Sandusky, NY 14133

716-492-0961 ext 1

TO PAY IN PERSON

1188 Eagle St Mon 9:00AM-1PM Wed 1-4PM (Jan only)

Thurs 1-4PM (Jan only) & 6-9PM

Fri 9:00AM-1PM Sat 9:00AM - Noon

Harrington Barbara L 1388 Eagle St Arcade, NY 14009

SWIS S/B/L ADDRESS & LEGAL DESCRIPTION & CK DIGIT

14.005-1-41 044200 Address: 1388 Eagle St Town of: Freedom

School: Yorkshire/pioneer

NYS Tax & Finance School District Code:

93,200

210 - 1 Family Res Roll Sect. 1

Parcel Acreage: 1.19 Account No. 0328 **Bank Code** 017

Estimated State Aid:

CNTY 19,991,024

TOWN 101,000

PROPERTY TAXPAYER'S BILL OF RIGHTS

The Total Assessed Value of this property is:

The Uniform Percentage of Value used to establish assessments in your municipality was: 100.00 The assessor estimates the Full Market Value of this property as of July 1, 2012 was: 93,200

If you feel your assessment is too high, you have the right to seek a reduction in the future. For further information, please talk to your assessor or go to www.cattco.org/real_property. Please note that the period for filing complaints on the above assessment has passed.

For more information, call your assessor at 716/492-0961

Exemption	Value	Tax Purpose	Full Value Estimate	<u>Exemption</u>	Value	Tax Purpose	Full Value Estimate
-----------	-------	-------------	---------------------	------------------	-------	-------------	---------------------

PROPERTY TA Taxing Purpose		<u>Total Tax Levy</u>	% Change From <u>Prior Year</u>	Taxable Assessed Value or Units	Rates per \$1000 or per Unit	Tax Amount
County Tax - 201	4	974,852	6.0	93,200.00	8.311893	774.67
Medicaid		572,071	-1.1	93,200.00	4.877657	454.60
Town Tax - 2014		470,669	0.5	93,200.00	4.008312	373.57
Arcade Fire	TOTAL	51,819	8.6	93,200.00	.610259	56.88
Light	TOTAL	2,500	0.0	93,200.00	.245637	22.89
If 65 or over, and	this is your prima	ry residence, you may be				
eligible for a Sr. (itizen exemption	You must apply by 3/1.				

Property description(s): 38 06 03

PENALTY SCHEDULE	renaity/interest	Amount	Total Due
Due By: 01/31/2014	0.00	1,682.61	1,682.61
02/28/2014	16.83	1,682.61	1,699.44
03/31/2014	33.65	1,682.61	1,716.26

TOTAL TAXES DUE

\$1,682.61

Apply For Third Party Notification By: 12/15/2014

CHECK BOX [] AND RETURN ENTIRE BILL FOR RECEIPT

Bill No. 000494 2014 TOWN & COUNTY TAXES 044200 14.005-1-41 RECEIVER'S STUB Freedom Town of: Pay By: 01/31/2014 Bank Code 017 0.00 1,682,61 1.682.61 School: Yorkshire/pioneer 02/28/2014 16.83 1,682.61 1,699.44 TOTAL TAXES DUE Property Address: 1388 Eagle St 03/31/2014 1,682.61 1,716.26 33.65 \$1,682.61

Harrington Barbara L 1388 Eagle St Arcade, NY 14009



* For Fiscal Year 01/01/2014 to 12/31/2014

* Warrant Date 12/11/2013

Bill No. Sequence No.

000499

1244 Page No. 1 of 1

MAKE CHECKS PAYABLE TO:

Freedom Tax Collector 1188 Eagle Street POB 89 Sandusky, NY 14133

716-492-0961 ext 1

TO PAY IN PERSON

1188 Eagle St Mon 9:00AM-1PM

Wed 1-4PM (Jan only)

Thurs 1-4PM (Jan only) & 6-9PM

Fri 9:00AM-1PM Sat 9:00AM - Noon

Hartmann James A

Hartmann Marjorie 11711 Brown Schoolhouse R

Freedom, NY 14065

SWIS S/B/L ADDRESS & LEGAL DESCRIPTION & CK DIGIT

5.004-1-23 044200

Address: 11711 Brown School House Rd

Town of: Freedom

School: Yorkshire/pioneer

NYS Tax & Finance School District Code:

35,300

100.00

35,300

270 - Mfg housing Roll Sect. 1

Parcel Acreage: 1.40 0185

Account No. **Bank Code** 017

Estimated State Aid:

CNTY 19,991,024

TOWN 101,000

PROPERTY TAXPAYER'S BILL OF RIGHTS

The Total Assessed Value of this property is:

The Uniform Percentage of Value used to establish assessments in your municipality was: The assessor estimates the Full Market Value of this property as of July 1, 2012 was:

If you feel your assessment is too high, you have the right to seek a reduction in the future. For further information, please talk to your assessor or go to www.cattco.org/real_property. Please note that the period for filing complaints

on the above assessment has passed.

Exemption	Value	Tax Purpose	Full Value Estimate	Exemption	Value	Tax Purpose	Full Value Estimate
Exchiption	v aruc	Tux Turpose	I dii value Estillate	Excliption	v aruc	Tax Turpose	Tull value Estillate

PROPERTY TAXE	E <u>S</u>		% Change From	Taxable Assessed Value or Units	Rates per \$1000	
Taxing Purpose		Total Tax Levy	Prior Year		or per Unit	Tax Amount
County Tax - 2014		974,852	6.0	35,300.00	8.311893	293.41
Medicaid		572,071	-1.1	35,300.00	4.877657	172.18
Town Tax - 2014		470,669	0.5	35,300.00	4.008312	141.49
Arcade Fire	TOTAL	51,819	8.6	35,300.00	.610259	21.54
If 65 or over, and the	is is your prima	ry residence, you may be				
eligible for a Sr. Citi	izen exemption.	You must apply by 3/1.				
For more informatio	n, call your ass	essor at 716/492-0961				

Property description(s): 15 06 04

renaity/interest	Amount	1 otal Due	T
0.00	628.62	628.62	T
6.29	628.62	634.91	
12.57	628.62	641.19	
	0.00 6.29	0.00 628.62 6.29 628.62	0.00 628.62 628.62 6.29 628.62 634.91

OTAL TAXES DUE

\$628.62

Apply For Third Party Notification By: 12/15/2014

CHECK BOX [] AND RETURN ENTIRE BILL FOR RECEIPT

Bill No. 000499 2014 TOWN & COUNTY TAXES 044200 5.004-1-23 RECEIVER'S STUB Town of: Freedom Pay By: 01/31/2014 Bank Code 017 0.00 628.62 628.62 School: Yorkshire/pioneer 02/28/2014 6.29 628.62 634.91 Property Address: 11711 Brown School House Rd TOTAL TAXES DUE 03/31/2014 12.57 628.62 641.19 \$628.62

Hartmann James A Hartmann Mariorie 11711 Brown Schoolhouse R Freedom, NY 14065



* For Fiscal Year 01/01/2014 to 12/31/2014

* Warrant Date 12/11/2013

Bill No. Sequence No.

000521 1245

nence No. 1245 Page No. 1 of 1

MAKE CHECKS PAYABLE TO:

Freedom Tax Collector 1188 Eagle Street POB 89 Sandusky, NY 14133

716-492-0961 ext 1

TO PAY IN PERSON

1188 Eagle St Mon 9:00AM-1PM Wed 1-4PM (Jan only)

Thurs 1-4PM (Jan only) & 6-9PM

Fri 9:00AM-1PM Sat 9:00AM - Noon

Hill Susan L 1306 Eagle St Arcade, NY 14009

SWIS S/B/L ADDRESS & LEGAL DESCRIPTION & CK DIGIT

044200 14.005-1-51 Address: 1306 Eagle St **Town of:** Freedom

School: Yorkshire/pioneer

NYS Tax & Finance School District Code:

72,200

100.00

72,200

210 - 1 Family Res **Roll Sect.** 1 **Parcel Dimensions:** 100.00 X 125.00

Account No. 0112 **Bank Code** 017

Estimated State Aid:

CNTY 19,991,024

TOWN 101,000

PROPERTY TAXPAYER'S BILL OF RIGHTS

The Total Assessed Value of this property is:

The **Uniform Percentage of Value** used to establish assessments in your municipality was:

The assessor estimates the **Full Market Value** of this property **as of July 1, 2012 was:**

If you feel your assessment is too high, you have the right to seek a reduction in the future. For further information, please talk to your assessor or go to www.cattco.org/real_property. Please note that the period for filing complaints

on the above assessment has passed.

For more information, call your assessor at 716/492-0961

Exemption	Value	Tax Purpose	Full Value Estimate	Exemption	Value	Tax Purpose	Full Value Estimate
Exchiption	v aruc	Tux Turpose	I dii value Estillate	Excliption	v aruc	Tax Turpose	Tull value Estillate

PROPERTY TAX Taxing Purpose	ŒS	Total Tax Levy	% Change From <u>Prior Year</u>	Taxable Assessed Value or Units	Rates per \$1000 or per Unit	Tax Amount
County Tax - 2014		974,852	6.0	72,200.00	8.311893	600.12
Medicaid		572,071	-1.1	72,200.00	4.877657	352.17
Town Tax - 2014		470,669	0.5	72,200.00	4.008312	289.40
Arcade Fire	TOTAL	51,819	8.6	72,200.00	.610259	44.06
Light	TOTAL	2,500	0.0	72,200.00	.245637	17.73
If 65 or over, and t	his is your prima	ry residence, you may be				
eligible for a Sr. C	itizen exemption.	You must apply by 3/1.				

Property description(s): 38 06 03

PENALTY SCHEDULE	Penaity/Interest	<u>Amount</u>	Total Due
Due By: 01/31/2014	0.00	1,303.48	1,303.48
02/28/2014	13.03	1,303.48	1,316.51
03/31/2014	26.07	1,303.48	1,329.55

TOTAL TAXES DUE

\$1,303.48

Apply For Third Party Notification By: 12/15/2014

Taxes paid by _____CA CF

CHECK BOX [] AND RETURN ENTIRE BILL FOR RECEIPT

Bill No. 000521 2014 TOWN & COUNTY TAXES 044200 14.005-1-51 RECEIVER'S STUB Freedom Town of: Pay By: 01/31/2014 Bank Code 017 0.00 1.303.48 1,303,48 School: Yorkshire/pioneer 02/28/2014 13.03 1,303.48 1,316.51 Property Address: 1306 Eagle St TOTAL TAXES DUE 03/31/2014 26.07 1,303.48 1,329.55 \$1,303.48

Hill Susan L 1306 Eagle St Arcade, NY 14009



* For Fiscal Year 01/01/2014 to 12/31/2014

* Warrant Date 12/11/2013

Bill No. Sequence No.

000525

1246

Page No. 1 of 1

MAKE CHECKS PAYABLE TO:

Freedom Tax Collector 1188 Eagle Street POB 89 Sandusky, NY 14133

716-492-0961 ext 1

Exemption

TO PAY IN PERSON

1188 Eagle St Mon 9:00AM-1PM

Wed 1-4PM (Jan only)

Thurs 1-4PM (Jan only) & 6-9PM

Fri 9:00AM-1PM Sat 9:00AM - Noon

Hillman Michael Hillman Margaret 1940 Edmunds Rd Freedom, NY 14065

Value

SWIS S/B/L ADDRESS & LEGAL DESCRIPTION & CK DIGIT

13.004-1-6.2 044200

Address: 1940 Edmunds Rd

Town of: Freedom

School: Yorkshire/pioneer

NYS Tax & Finance School District Code:

240 - Rural res Roll Sect. 1

Parcel Acreage: 25.65 Account No. 1121 **Bank Code** 017

Value

Estimated State Aid:

CNTY 19,991,024

Full Value Estimate

TOWN 101,000

PROPERTY TAXPAYER'S BILL OF RIGHTS

The Total Assessed Value of this property is:

The Uniform Percentage of Value used to establish assessments in your municipality was: The assessor estimates the Full Market Value of this property as of July 1, 2012 was:

Tax Purpose

If you feel your assessment is too high, you have the right to seek a reduction in the future. For further information, please talk to your assessor or go to www.cattco.org/real_property. Please note that the period for filing complaints

Full Value Estimate

on the above assessment has passed.

For more information, call your assessor at 716/492-0961

174,400

Tax Purpose

100.00

174,400

PROPERTY TAXI Taxing Purpose	ES	Total Tax Levy	% Change From <u>Prior Year</u>	Taxable Assessed Value or Units	Rates per \$1000 or per Unit	Tax Amount
County Tax - 2014		974,852	6.0	174,400.00	8.311893	1,449.59
Medicaid		572,071	-1.1	174,400.00	4.877657	850.66
Town Tax - 2014		470,669	0.5	174,400.00	4.008312	699.05
Arcade Fire	TOTAL	51,819	8.6	174,400.00	.610259	106.43
If 65 or over, and th	is is your prima	ry residence, you may be				
eligible for a Sr. Cit	izen exemption.	You must apply by 3/1.				

Property description(s): 12/13 06 04

Penalty/Interest	<u>Amount</u>	Total Due
0.00	3,105.73	3,105.73
31.06	3,105.73	3,136.79
62.11	3,105.73	3,167.84
	0.00 31.06	0.00 3,105.73 31.06 3,105.73

TOTAL TAXES DUE

Exemption

\$3,105.73

Apply For Third Party Notification By: 12/15/2014

CHECK BOX [] AND RETURN ENTIRE BILL FOR RECEIPT

Bill No. 000525 2014 TOWN & COUNTY TAXES 044200 13.004-1-6.2 RECEIVER'S STUB Town of: Freedom Pay By: 01/31/2014 Bank Code 017 0.00 3.105.73 3.105.73 School: Yorkshire/pioneer 02/28/2014 31.06 3,105.73 3,136.79 Property Address: 1940 Edmunds Rd TOTAL TAXES DUE 03/31/2014 3,105.73 3,167.84 62.11 \$3,105.73

Hillman Michael Hillman Margaret 1940 Edmunds Rd Freedom, NY 14065



* For Fiscal Year 01/01/2014 to 12/31/2014

* Warrant Date 12/11/2013

Bill No. Sequence No.

000526 1247

Page No. 1 of 1

MAKE CHECKS PAYABLE TO:

Freedom Tax Collector 1188 Eagle Street POB 89 Sandusky, NY 14133

716-492-0961 ext 1

TO PAY IN PERSON

1188 Eagle St Mon 9:00AM-1PM Wed 1-4PM (Jan only)

Thurs 1-4PM (Jan only) & 6-9PM

Fri 9:00AM-1PM Sat 9:00AM - Noon

Hinckley Arthur Hinckley Catherine 11654 Řte 98 Freedom, NY 14065

SWIS S/B/L ADDRESS & LEGAL DESCRIPTION & CK DIGIT

6.003-2-16 044200 Address: 11654 Rte 98 Town of: Freedom

School: Yorkshire/pioneer

NYS Tax & Finance School District Code:

140,400

100.00

140,400

210 - 1 Family Res Roll Sect. 1 **Parcel Dimensions:** 80.00 X 150.00

Account No. 0222 017 **Bank Code**

Estimated State Aid:

CNTY 19,991,024

TOWN 101,000

PROPERTY TAXPAYER'S BILL OF RIGHTS

The Total Assessed Value of this property is:

The Uniform Percentage of Value used to establish assessments in your municipality was: The assessor estimates the Full Market Value of this property as of July 1, 2012 was:

If you feel your assessment is too high, you have the right to seek a reduction in the future. For further information, please talk to your assessor or go to www.cattco.org/real_property. Please note that the period for filing complaints

on the above assessment has passed.

eligible for a Sr. Citizen exemption. You must apply by 3/1. For more information, call your assessor at 716/492-0961

Value Tax Purpose Full Value Estimate Value Exemption Exemption Tax Purpose Full Value Estimate Wvet C/t 12,000 COUNTY/TOWN 12,000

PROPERTY TAX Taxing Purpose		Total Tax Levy	% Change From <u>Prior Year</u>	Taxable Assessed Value or Units	Rates per \$1000 or per Unit	Tax Amount
County Tax - 2014	1	974,852	6.0	128,400.00	8.311893	1,067.25
Medicaid		572,071	-1.1	128,400.00	4.877657	626.29
Town Tax - 2014		470,669	0.5	128,400.00	4.008312	514.67
Arcade Fire	TOTAL	51,819	8.6	140,400.00	.610259	85.68
Light	TOTAL	2,500	0.0	140,400.00	.245637	34.49
If 65 or over, and t	this is your prima	ry residence, you may be				

Property description(s): 07 06 04

PENALTY SCHEDULE	Penaity/Interest	Amount	Total Due
Due By: 01/31/2014	0.00	2,328.38	2,328.38
02/28/2014	23.28	2,328.38	2,351.66
03/31/2014	46.57	2,328.38	2,374.95

TOTAL TAXES DUE

\$2,328.38

Apply For Third Party Notification By: 12/15/2014

CHECK BOX [] AND RETURN ENTIRE BILL FOR RECEIPT

Bill No. 000526 2014 TOWN & COUNTY TAXES 044200 RECEIVER'S STUB 6.003-2-16 Town of: Freedom Pay By: 01/31/2014 Bank Code 017 0.00 2,328,38 2,328,38 School: Yorkshire/pioneer 02/28/2014 23.28 2,328.38 2,351.66 Property Address: 11654 Rte 98 TOTAL TAXES DUE 03/31/2014 2,374.95 46.57 2.328.38 \$2,328.38

Hinckley Arthur Hinckley Catherine 11654 Rte 98 Freedom, NY 14065



* For Fiscal Year 01/01/2014 to 12/31/2014

* Warrant Date 12/11/2013

Bill No. Sequence No.

000544 1248

1 of 1

Roll Sect. 1

Page No.

MAKE CHECKS PAYABLE TO:

Freedom Tax Collector 1188 Eagle Street POB 89 Sandusky, NY 14133

716-492-0961 ext 1

TO PAY IN PERSON

1188 Eagle St Mon 9:00AM-1PM

Wed 1-4PM (Jan only)

Thurs 1-4PM (Jan only) & 6-9PM

Fri 9:00AM-1PM Sat 9:00AM - Noon

Hobin Theodore R Jr. Hobin Michele A 11056 Witt Rd Freedom, NY 14065

SWIS S/B/L ADDRESS & LEGAL DESCRIPTION & CK DIGIT

14.002-2-12.7 044200 Address: 11056 Witt Rd Town of: Freedom

School: Yorkshire/pioneer

NYS Tax & Finance School District Code:

154,900

100.00

154,900

210 - 1 Family Res Parcel Acreage: 1.05 Account No. 0704 **Bank Code** 017

Estimated State Aid:

CNTY 19,991,024

TOWN 101,000

PROPERTY TAXPAYER'S BILL OF RIGHTS

The Total Assessed Value of this property is:

The Uniform Percentage of Value used to establish assessments in your municipality was: The assessor estimates the Full Market Value of this property as of July 1, 2012 was:

If you feel your assessment is too high, you have the right to seek a reduction in the future. For further information, please talk to your assessor or go to www.cattco.org/real_property. Please note that the period for filing complaints

on the above assessment has passed.

For more information, call your assessor at 716/492-0961

Value Tax Purpose Full Value Estimate Value Exemption Exemption Tax Purpose Full Value Estimate

PROPERTY TAX <u>Taxing Purpose</u>	<u>ES</u>	Total Tax Levy	% Change From <u>Prior Year</u>	Taxable Assessed Value or Units	Rates per \$1000 or per Unit	Tax Amount
County Tax - 2014		974,852	6.0	154,900.00	8.311893	1,287.51
Medicaid		572,071	-1.1	154,900.00	4.877657	755.55
Town Tax - 2014		470,669	0.5	154,900.00	4.008312	620.89
Arcade Fire	TOTAL	51,819	8.6	154,900.00	.610259	94.53
If 65 or over, and the	nis is your prima	ry residence, you may be				
eligible for a Sr. Ci	tizen exemption.	You must apply by 3/1.				

Property description(s): 05 06 03

Penaity/Interest	Amount	<u> 1 otal Due</u>
0.00	2,758.48	2,758.48
27.58	2,758.48	2,786.06
55.17	2,758.48	2,813.65
	0.00 27.58	0.00 2,758.48 27.58 2,758.48

TOTAL TAXES DUE

\$2,758.48

Apply For Third Party Notification By: 12/15/2014

CHECK BOX [] AND RETURN ENTIRE BILL FOR RECEIPT

Bill No. 2014 TOWN & COUNTY TAXES 000544 044200 14.002-2-12.7 RECEIVER'S STUB Town of: Freedom Pay By: 01/31/2014 Bank Code 017 0.00 2,758,48 2,758,48 School: Yorkshire/pioneer 02/28/2014 27.58 2,758.48 2,786.06 Property Address: 11056 Witt Rd TOTAL TAXES DUE 03/31/2014 55.17 2,758.48 2.813.65 \$2,758.48

Hobin Theodore R Jr. Hobin Michele A 11056 Witt Rd Freedom, NY 14065



* For Fiscal Year 01/01/2014 to 12/31/2014

* Warrant Date 12/11/2013

Bill No. Sequence No.

000555 1249

Page No. 1 of 1

MAKE CHECKS PAYABLE TO:

Freedom Tax Collector 1188 Eagle Street POB 89 Sandusky, NY 14133

716-492-0961 ext 1

TO PAY IN PERSON

1188 Eagle St Mon 9:00AM-1PM Wed 1-4PM (Jan only)

Thurs 1-4PM (Jan only) & 6-9PM

Fri 9:00AM-1PM Sat 9:00AM - Noon

Holmes Scott A Holmes Louisa M 2 50b Edmunds Rd Freedom, NY 14065

SWIS S/B/L ADDRESS & LEGAL DESCRIPTION & CK DIGIT

14.003-1-38.2 044200 Address: Edmunds Rd Town of: Freedom

Yorkshire/pioneer School:

NYS Tax & Finance School District Code: 322 - Rural vac>10 Roll Sect. 1

27,400

100.00

27,400

Parcel Acreage: 17.20 Account No. 1162 **Bank Code** 017

Estimated State Aid:

CNTY 19,991,024

TOWN 101,000

PROPERTY TAXPAYER'S BILL OF RIGHTS

For more information, call your assessor at 716/492-0961

The Total Assessed Value of this property is: The Uniform Percentage of Value used to establish assessments in your municipality was:

The assessor estimates the Full Market Value of this property as of July 1, 2012 was:

If you feel your assessment is too high, you have the right to seek a reduction in the future. For further information, please talk to your assessor or go to www.cattco.org/real_property. Please note that the period for filing complaints on the above assessment has passed.

Value Tax Purpose Full Value Estimate Value Exemption Exemption Tax Purpose Full Value Estimate

PROPERTY TAXI	E <u>S</u>		% Change From	Taxable Assessed Value or Units	Rates per \$1000	
Taxing Purpose		Total Tax Levy	Prior Year	1	or per Unit	Tax Amount
County Tax - 2014		974,852	6.0	27,400.00	8.311893	227.75
Medicaid		572,071	-1.1	27,400.00	4.877657	133.65
Town Tax - 2014		470,669	0.5	27,400.00	4.008312	109.83
Arcade Fire	TOTAL	51,819	8.6	27,400.00	.610259	16.72
If 65 or over, and the	is is your prima	ry residence, you may be				
eligible for a Sr. Citizen exemption. You must apply by 3/1.						

Property description(s): 04/05 06 04

Penalty/Interest	<u>Amount</u>	Total Due
0.00	487.95	487.95
4.88	487.95	492.83
9.76	487.95	497.71
	0.00 4.88	0.00 487.95 4.88 487.95

TOTAL TAXES DUE

\$487.95

Apply For Third Party Notification By: 12/15/2014

CHECK BOX [] AND RETURN ENTIRE BILL FOR RECEIPT

Bill No. 000555 2014 TOWN & COUNTY TAXES 044200 14.003-1-38.2 RECEIVER'S STUB Town of: Freedom Pay By: 01/31/2014 Bank Code 017 0.00 487.95 487.95 School: Yorkshire/pioneer 02/28/2014 4.88 487.95 492.83 Property Address: Edmunds Rd TOTAL TAXES DUE 497.71 03/31/2014 9.76 487.95 \$487.95

Holmes Scott A Holmes Louisa M 2 50b Edmunds Rd Freedom, NY 14065



* For Fiscal Year 01/01/2014 to 12/31/2014

* Warrant Date 12/11/2013

Bill No. Sequence No.

000556 1250

Page No. 1 of 1

MAKE CHECKS PAYABLE TO:

Freedom Tax Collector 1188 Eagle Street POB 89 Sandusky, NY 14133

716-492-0961 ext 1

Exemption

TO PAY IN PERSON

Wed 1-4PM (Jan only)

Thurs 1-4PM (Jan only) & 6-9PM

1188 Eagle St Mon 9:00AM-1PM

Fri 9:00AM-1PM Sat 9:00AM - Noon

Holmes Scott A Holmes Louisa M 1796 Edmunds Rd 250B Freedom, NY 14065

SWIS S/B/L ADDRESS & LEGAL DESCRIPTION & CK DIGIT

14.003-1-39 044200

Address: 1796 Edmunds Rd

Town of: Freedom

School: Yorkshire/pioneer

NYS Tax & Finance School District Code:

240 - Rural res Roll Sect. 1

Parcel Acreage: 22.00 Account No. 1094 **Bank Code** 017

Estimated State Aid:

CNTY 19,991,024

TOWN 101,000

PROPERTY TAXPAYER'S BILL OF RIGHTS

The Total Assessed Value of this property is:

For more information, call your assessor at 716/492-0961

Value

The Uniform Percentage of Value used to establish assessments in your municipality was:

The assessor estimates the Full Market Value of this property as of July 1, 2012 was: 185,000 If you feel your assessment is too high, you have the right to seek a reduction in the future. For further information,

Full Value Estimate

please talk to your assessor or go to www.cattco.org/real_property. Please note that the period for filing complaints on the above assessment has passed. Tax Purpose

Value Exemption Tax Purpose Full Value Estimate

185,000

100.00

PROPERTY TAX	<u>ES</u>	Total Tax Levy	% Change From <u>Prior Year</u>	Taxable Assessed Value or Units	Rates per \$1000 or per Unit	Tax Amount
County Tax - 2014		974,852	6.0	185,000.00	8.311893	1,537.70
Medicaid		572,071	-1.1	185,000.00	4.877657	902.37
Town Tax - 2014		470,669	0.5	185,000.00	4.008312	741.54
Arcade Fire	TOTAL	51,819	8.6	185,000.00	.610259	112.90
If 65 or over, and this is your primary residence, you may be						
eligible for a Sr. Citizen exemption. You must apply by 3/1.						

Property description(s): 04/05 06 04

renaity/interest	Amount	Total Due
0.00	3,294.51	3,294.51
32.95	3,294.51	3,327.46
65.89	3,294.51	3,360.40
	0.00 32.95	0.00 3,294.51 32.95 3,294.51

TOTAL TAXES DUE

\$3,294.51

Apply For Third Party Notification By: 12/15/2014

CHECK BOX [] AND RETURN ENTIRE BILL FOR RECEIPT

Bill No. 2014 TOWN & COUNTY TAXES 000556 044200 14.003-1-39 RECEIVER'S STUB Town of: Freedom Pay By: 01/31/2014 Bank Code 017 0.00 3.294.51 3.294.51 School: Yorkshire/pioneer 02/28/2014 32.95 3,294.51 3,327.46 Property Address: 1796 Edmunds Rd TOTAL TAXES DUE 03/31/2014 65.89 3,294.51 3,360.40 \$3,294.51

Holmes Scott A Holmes Louisa M 1796 Edmunds Rd 250B Freedom, NY 14065



* For Fiscal Year 01/01/2014 to 12/31/2014

* Warrant Date 12/11/2013

Bill No. Sequence No.

000557

Page No.

1251 1 of 1

MAKE CHECKS PAYABLE TO:

Freedom Tax Collector 1188 Eagle Street POB 89 Sandusky, NY 14133

716-492-0961 ext 1

TO PAY IN PERSON

1188 Eagle St Mon 9:00AM-1PM

Wed 1-4PM (Jan only)

Thurs 1-4PM (Jan only) & 6-9PM Fri 9:00AM-1PM

Sat 9:00AM - Noon

Holmes Wade

10336 Marble Springs Rd Delevan, NY 14042

SWIS S/B/L ADDRESS & LEGAL DESCRIPTION & CK DIGIT

22.002-2-22 044200

Address: 10336 Marble Springs Rd

Town of: Freedom

School: Yorkshire/pioneer

NYS Tax & Finance School District Code:

98,500

210 - 1 Family Res Roll Sect. 1

Parcel Dimensions: 160.00 X 264.00

Account No. 0327 **Bank Code** 017

Estimated State Aid:

CNTY 19,991,024

TOWN 101,000

PROPERTY TAXPAYER'S BILL OF RIGHTS

The Total Assessed Value of this property is:

The Uniform Percentage of Value used to establish assessments in your municipality was: 100.00 The assessor estimates the Full Market Value of this property as of July 1, 2012 was: 98,500

If you feel your assessment is too high, you have the right to seek a reduction in the future. For further information, please talk to your assessor or go to www.cattco.org/real_property. Please note that the period for filing complaints

on the above assessment has passed.

For more information, call your assessor at 716/492-0961

Value Tax Purpose Full Value Estimate Value Exemption Exemption Tax Purpose Full Value Estimate

PROPERTY TAXE Taxing Purpose	E <u>S</u>	Total Tax Levy	% Change From <u>Prior Year</u>	Taxable Assessed Value or Units	Rates per \$1000 or per Unit	Tax Amount
County Tax - 2014		974.852	6.0	98.500.00	8.311893	818.72
Medicaid		572,071	-1.1	98.500.00	4.877657	480.45
Town Tax - 2014		470.669	0.5	98,500.00	4.008312	394.82
Delevan Fire	TOTAL	9.000	0.0	98,500.00	.386094	38.03
.,,,,,,,,,,,,,,,,,,,,,,,,,,,,,,,,,,,,,,					36.03	
If 65 or over, and this is your primary residence, you may be eligible for a Sr. Citizen exemption. You must apply by 3/1.						
eligible for a Sr. Citi	zen exemption.	You must apply by 3/1.				

Property description(s): 18 06 04

Penaity/Interest	<u>Amount</u>	<u> 1 otai Due</u>
0.00	1,732.02	1,732.02
17.32	1,732.02	1,749.34
34.64	1,732.02	1,766.66
	17.32	0.00 1,732.02 17.32 1,732.02

TOTAL TAXES DUE

\$1,732.02

Apply For Third Party Notification By: 12/15/2014

CHECK BOX [] AND RETURN ENTIRE BILL FOR RECEIPT

Bill No. 2014 TOWN & COUNTY TAXES 000557 044200 22.002-2-22 RECEIVER'S STUB Freedom Town of: Pay By: 01/31/2014 Bank Code 017 0.00 1.732.02 1,732.02 School: Yorkshire/pioneer 02/28/2014 17.32 1,732.02 1,749.34 Property Address: TOTAL TAXES DUE 10336 Marble Springs Rd 03/31/2014 34.64 1,732.02 1,766.66 \$1,732.02

Holmes Wade 10336 Marble Springs Rd Delevan, NY 14042



* For Fiscal Year 01/01/2014 to 12/31/2014

* Warrant Date 12/11/2013

Bill No. Sequence No.

000561 1252

Page No.

1252 1 of 1

MAKE CHECKS PAYABLE TO:

Freedom Tax Collector 1188 Eagle Street POB 89 Sandusky, NY 14133

716-492-0961 ext 1

TO PAY IN PERSON

1188 Eagle St Mon 9:00AM-1PM Wed 1-4PM (Jan only)

Thurs 1-4PM (Jan only) & 6-9PM

Fri 9:00AM-1PM Sat 9:00AM - Noon

Hope Damon D Hope Amy L 10920 Witt Rd Freedom, NY 14065

SWIS S/B/L ADDRESS & LEGAL DESCRIPTION & CK DIGIT

044200 14.004-1-9.2

Address: 10920 Witt Rd (Off)

Town of: Freedom

School: Yorkshire/pioneer

NYS Tax & Finance School District Code:

168,400

100.00

168,400

210 - 1 Family Res Roll Sect. 1

Parcel Acreage: 5.15 Account No. 1200 Bank Code 017

Estimated State Aid:

CNTY 19,991,024

TOWN 101,000

PROPERTY TAXPAYER'S BILL OF RIGHTS

The Total Assessed Value of this property is:

For more information, call your assessor at 716/492-0961

The Uniform Percentage of Value used to establish assessments in your municipality was:

The assessor estimates the Full Market Value of this property as of July 1, 2012 was:

If you feel your assessment is too high, you have the right to seek a reduction in the future. For further information, please talk to your assessor or go to www.cattco.org/real_property. Please note that the period for filing complaints on the above assessment has passed.

Exemption Value Tax Purpose Full Value Estimate Exemption Value Tax Purpose Full Value Estimate

PROPERTY TAX Taxing Purpose	<u>ES</u>	Total Tax Levy	% Change From <u>Prior Year</u>	Taxable Assessed Value or Units	Rates per \$1000 or per Unit	Tax Amount
County Tax - 2014		974,852	6.0	168,400.00	8.311893	1,399.72
Medicaid		572,071	-1.1	168,400.00	4.877657	821.40
Town Tax - 2014		470,669	0.5	168,400.00	4.008312	675.00
Arcade Fire	TOTAL	51,819	8.6	168,400.00	.610259	102.77
If 65 or over, and th	nis is your prima	ry residence, you may be				
eligible for a Sr. Ci	tizen exemption.	You must apply by 3/1.				

Property description(s): 04 06 03

PENALTY SCHEDULE	renaity/interest	Amount	1 otai Due
Due By: 01/31/2014	0.00	2,998.89	2,998.89
02/28/2014	29.99	2,998.89	3,028.88
03/31/2014	59.98	2,998.89	3,058.87

TOTAL TAXES DUE

\$2,998.89

Apply For Third Party Notification By: 12/15/2014

Taxes paid by _____CA CI

CHECK BOX [] AND RETURN ENTIRE BILL FOR RECEIPT

Bill No. 000561 2014 TOWN & COUNTY TAXES 044200 14.004-1-9.2 RECEIVER'S STUB Town of: Freedom Pay By: 01/31/2014 Bank Code 017 0.00 2,998.89 2,998.89 School: Yorkshire/pioneer 02/28/2014 29.99 2,998.89 3,028.88 Property Address: 10920 Witt Rd (Off) TOTAL TAXES DUE 03/31/2014 59.98 2,998.89 3,058.87 \$2,998.89

Hope Damon D Hope Amy L 10920 Witt Rd Freedom, NY 14065



* For Fiscal Year 01/01/2014 to 12/31/2014

* Warrant Date 12/11/2013

Bill No. Sequence No.

000567 1253

Page No.

1253 1 of 1

MAKE CHECKS PAYABLE TO:

Freedom Tax Collector 1188 Eagle Street POB 89 Sandusky, NY 14133

716-492-0961 ext 1

TO PAY IN PERSON

1188 Eagle St Mon 9:00AM-1PM Wed 1-4PM (Jan only)

Thurs 1-4PM (Jan only) & 6-9PM

Fri 9:00AM-1PM Sat 9:00AM - Noon

Howard James L 6530 Java Lake Rd Arcade, NY 14009

SWIS S/B/L ADDRESS & LEGAL DESCRIPTION & CK DIGIT

044200 6.003-1-12 Address: 11810 Rte 98 Freedom

School: Yorkshire/pioneer

NYS Tax & Finance School District Code:

66,800

100.00

66,800

210 - 1 Family Res **Roll Sect.** 1 **Parcel Dimensions:** 77.00 X 135.00

Account No. 0612 **Bank Code** 017

Estimated State Aid:

CNTY 19,991,024

TOWN 101,000

PROPERTY TAXPAYER'S BILL OF RIGHTS

The Total Assessed Value of this property is:

The Uniform Percentage of Value used to establish assessments in your municipality was:
The assessor estimates the Full Market Value of this property as of July 1, 2012 was:

If you feel your assessment is too high, you have the right to seek a reduction in the future. For further information, please talk to your assessor or go to www.cattco.org/real_property. Please note that the period for filing complaints

on the above assessment has passed.

For more information, call your assessor at 716/492-0961

Exemption Value Tax Purpose Full Value Estimate Exemption Value Tax Purpose Full Value Estimate

PROPERTY TAX Taxing Purpose	<u>ES</u>	Total Tax Levy	% Change From <u>Prior Year</u>	Taxable Assessed Value or Units	Rates per \$1000 or per Unit	Tax Amount
County Tax - 2014		974,852	6.0	66,800.00	8.311893	555.23
Medicaid		572,071	-1.1	66,800.00	4.877657	325.83
Town Tax - 2014		470,669	0.5	66,800.00	4.008312	267.76
Arcade Fire	TOTAL	51,819	8.6	66,800.00	.610259	40.77
If 65 or over, and the	his is your prima	ry residence, you may be				
eligible for a Sr. Ci	tizen exemption.	You must apply by 3/1.				

Property description(s): 07 06 04

PENALTY SCHEDULE	Penaity/Interest	<u>Amount</u>	Total Due
Due By: 01/31/2014	0.00	1,189.59	1,189.59
02/28/2014	11.90	1,189.59	1,201.49
03/31/2014	23.79	1,189.59	1,213.38

TOTAL TAXES DUE

\$1,189.59

Apply For Third Party Notification By: 12/15/2014

Taxes paid by _____CA CH

CHECK BOX [] AND RETURN ENTIRE BILL FOR RECEIPT

Bill No. 000567 2014 TOWN & COUNTY TAXES 044200 RECEIVER'S STUB 6.003-1-12 Town of: Freedom Pay By: 01/31/2014 Bank Code 017 0.00 1.189.59 1.189.59 School: Yorkshire/pioneer 02/28/2014 11.90 1,189.59 1,201.49 Property Address: 11810 Rte 98 TOTAL TAXES DUE 23.79 1,189.59 03/31/2014 1,213.38 \$1,189.59

Howard James L 6530 Java Lake Rd Arcade, NY 14009



* For Fiscal Year 01/01/2014 to 12/31/2014

* Warrant Date 12/11/2013

Bill No. Sequence No.

000577

Page No. 1 of 1

1254

MAKE CHECKS PAYABLE TO:

Freedom Tax Collector 1188 Eagle Street POB 89 Sandusky, NY 14133

716-492-0961 ext 1

TO PAY IN PERSON

1188 Eagle St Mon 9:00AM-1PM Wed 1-4PM (Jan only)

Thurs 1-4PM (Jan only) & 6-9PM

Fri 9:00AM-1PM Sat 9:00AM - Noon

Hubbard John Jr **Hubbard Lizabeth**

11543 Brown School House Freedom, NY 14065

SWIS S/B/L ADDRESS & LEGAL DESCRIPTION & CK DIGIT

13.002-1-12 044200

Address: 11543 Brown School House Rd

Town of: Freedom

School: Yorkshire/pioneer

NYS Tax & Finance School District Code:

210 - 1 Family Res Roll Sect. 1

Parcel Dimensions: Account No. 0240 **Bank Code** 017

CNTY 19,991,024

63,600

100.00

63,600

TOWN 101,000

165.00 X 125.00

Estimated State Aid:

PROPERTY TAXPAYER'S BILL OF RIGHTS

The Total Assessed Value of this property is:

For more information, call your assessor at 716/492-0961

The Uniform Percentage of Value used to establish assessments in your municipality was: The assessor estimates the Full Market Value of this property as of July 1, 2012 was:

If you feel your assessment is too high, you have the right to seek a reduction in the future. For further information,

please talk to your assessor or go to www.cattco.org/real_property. Please note that the period for filing complaints on the above assessment has passed.

Value Tax Purpose Full Value Estimate Value Exemption Exemption Tax Purpose Full Value Estimate

PROPERTY TAX Taxing Purpose	KES	Total Tax Levy	% Change From <u>Prior Year</u>	Taxable Assessed Value or Units	Rates per \$1000 or per Unit	Tax Amount
County Tax - 2014	ļ	974,852	6.0	63,600.00	8.311893	528.64
Medicaid		572,071	-1.1	63,600.00	4.877657	310.22
Town Tax - 2014		470,669	0.5	63,600.00	4.008312	254.93
Arcade Fire	TOTAL	51,819	8.6	63,600.00	.610259	38.81
If 65 or over, and t	his is your prima	ry residence, you may be				
eligible for a Sr. C	itizen exemption.	You must apply by 3/1.				

Property description(s): 14 06 04

PENALTY SCHEDULE	Penaity/Interest	<u>Amount</u>	Total Due
Due By: 01/31/2014	0.00	1,132.60	1,132.60
02/28/2014	11.33	1,132.60	1,143.93
03/31/2014	22.65	1,132.60	1,155.25

TOTAL TAXES DUE

\$1,132.60

Apply For Third Party Notification By: 12/15/2014

CHECK BOX [] AND RETURN ENTIRE BILL FOR RECEIPT

Bill No. 000577 2014 TOWN & COUNTY TAXES 044200 13.002-1-12 RECEIVER'S STUB Town of: Freedom Pay By: 01/31/2014 Bank Code 017 0.00 1.132.60 1.132.60 School: Yorkshire/pioneer 02/28/2014 11.33 1,132.60 1,143.93 Property Address: 11543 Brown School House Rd TOTAL TAXES DUE 03/31/2014 1,132.60 1,155.25 22.65 \$1,132.60

Hubbard John Jr Hubbard Lizabeth 11543 Brown School House Freedom, NY 14065



* For Fiscal Year 01/01/2014 to 12/31/2014

* Warrant Date 12/11/2013

Bill No. Sequence No.

000584

Page No.

1255 1 of 1

MAKE CHECKS PAYABLE TO:

Freedom Tax Collector 1188 Eagle Street POB 89 Sandusky, NY 14133

716-492-0961 ext 1

TO PAY IN PERSON

1188 Eagle St Mon 9:00AM-1PM Wed 1-4PM (Jan only)

Thurs 1-4PM (Jan only) & 6-9PM

Fri 9:00AM-1PM Sat 9:00AM - Noon

Hughes Judy 11757 Bixby Hill Rd Arcade, NY 14009

SWIS S/B/L ADDRESS & LEGAL DESCRIPTION & CK DIGIT

5.004-1-6.2 044200

Address: 11757 Bixby Hill Rd

Town of: Freedom

School: Yorkshire/pioneer

NYS Tax & Finance School District Code:

74,200

100.00

74,200

210 - 1 Family Res Roll Sect. 1

Parcel Acreage: 1.10 1149 Account No. **Bank Code** 017

Estimated State Aid:

CNTY 19,991,024

TOWN 101,000

PROPERTY TAXPAYER'S BILL OF RIGHTS

The Total Assessed Value of this property is:

The Uniform Percentage of Value used to establish assessments in your municipality was:

The assessor estimates the Full Market Value of this property as of July 1, 2012 was:

If you feel your assessment is too high, you have the right to seek a reduction in the future. For further information, please talk to your assessor or go to www.cattco.org/real_property. Please note that the period for filing complaints on the above assessment has passed.

Exemption	Value Tax Purpose	Full Value Estimate	<u>Exemption</u>	<u>Value</u> <u>Tax Purpose</u>	Full Value Estimate
Aged C/t/s	37,100 COUNTY	37,100	Aged C/t/s	37,100 TOWN	37,100

PROPERTY TAX Taxing Purpose	<u>ES</u>	Total Tax Levy	% Change From Prior Year	Taxable Assessed Value or Units	Rates per \$1000 or per Unit	Tax Amount	
					<u> </u>		
County Tax - 2014		974,852	6.0	37,100.00	8.311893	308.37	
Medicaid		572,071	-1.1	37,100.00	4.877657	180.96	
Town Tax - 2014		470,669	0.5	37,100.00	4.008312	148.71	
Arcade Fire	TOTAL	51,819	8.6	74,200.00	.610259	45.28	
If 65 or over, and this is your primary residence, you may be							
eligible for a Sr. Ci	tizen exemption.	You must apply by 3/1.					
For more information	on, call your ass	essor at 716/492-0961					

Property description(s): 32 06 04

PENALTY SCHEDULE	renaity/interest	Amount	<u> 1 otai Due</u>
Due By: 01/31/2014	0.00	683.32	683.32
02/28/2014	6.83	683.32	690.15
03/31/2014	13.67	683.32	696.99

TOTAL TAXES DUE

\$683.32

Apply For Third Party Notification By: 12/15/2014

CHECK BOX [] AND RETURN ENTIRE BILL FOR RECEIPT

Bill No. 000584 2014 TOWN & COUNTY TAXES 044200 5.004-1-6.2 RECEIVER'S STUB Town of: Freedom Pay By: 01/31/2014 Bank Code 017 0.00 683.32 683.32 School: Yorkshire/pioneer 02/28/2014 6.83 683.32 690.15 Property Address: 11757 Bixby Hill Rd TOTAL TAXES DUE 03/31/2014 683.32 696.99 13.67 \$683.32

Hughes Judy 11757 Bixby Hill Rd Arcade, NY 14009



* For Fiscal Year 01/01/2014 to 12/31/2014

* Warrant Date 12/11/2013

Bill No. Sequence No.

000596

Page No.

1256 1 of 1

MAKE CHECKS PAYABLE TO:

Freedom Tax Collector 1188 Eagle Street POB 89 Sandusky, NY 14133

716-492-0961 ext 1

1188 Eagle St Mon 9:00AM-1PM

Wed 1-4PM (Jan only)

TO PAY IN PERSON

Thurs 1-4PM (Jan only) & 6-9PM

Fri 9:00AM-1PM Sat 9:00AM - Noon

Iglesias Angelo Iglesias Carole

10453 Delevan Elton Rd Delevan, NY 14042

SWIS S/B/L ADDRESS & LEGAL DESCRIPTION & CK DIGIT

22.002-1-29.2 044200

Address: 10453 Elton-Delevan Rd

Town of: Freedom

School: Yorkshire/pioneer

NYS Tax & Finance School District Code:

210 - 1 Family Res Roll Sect. 1

Parcel Acreage: 2.70 0852

133.000

100.00

133.000

Account No. **Bank Code** 017

Estimated State Aid:

CNTY 19,991,024

TOWN 101,000

PROPERTY TAXPAYER'S BILL OF RIGHTS

The Total Assessed Value of this property is:

The Uniform Percentage of Value used to establish assessments in your municipality was: The assessor estimates the Full Market Value of this property as of July 1, 2012 was:

If you feel your assessment is too high, you have the right to seek a reduction in the future. For further information, please talk to your assessor or go to www.cattco.org/real_property. Please note that the period for filing complaints

on the above assessment has passed.

Exemption	Value	Tax Purpose	Full Value Estimate	Exemption	Value	Tax Purpose	Full Value Estimate
Exchiption	v aruc	Tux Turpose	I dii value Estillate	Excliption	v aruc	Tax Turpose	Tull value Estillate

PROPERTY TAXI	E <u>S</u>		% Change From	Taxable Assessed Value or Units	Rates per \$1000	
Taxing Purpose		Total Tax Levy	Prior Year	1	or per Unit	Tax Amount
County Tax - 2014		974,852	6.0	133,000.00	8.311893	1,105.48
Medicaid		572,071	-1.1	133,000.00	4.877657	648.73
Town Tax - 2014		470,669	0.5	133,000.00	4.008312	533.11
Delevan Fire	TOTAL	9,000	0.0	133,000.00	.386094	51.35
If 65 or over, and this is your primary residence, you may be						
eligible for a Sr. Cit	izen exemption	. You must apply by 3/1.				
For more information	n, call your ass	essor at 716/492-0961				

Property description(s): 26 06 04

PENALTY SCHEDULE	Penalty/Interest	Amount	Total Due	TOTAL TAVECDIE
Due By: 01/31/2014	0.00	2,338.67	2,338.67	TOTAL TAXES DUE
02/28/2014	23.39	2,338.67	2,362.06	
03/31/2014	46.77	2,338.67	2,385.44	

\$2,338.67

Apply For Third Party Notification By: 12/15/2014

CHECK BOX [] AND RETURN ENTIRE BILL FOR RECEIPT

Bill No. 000596 2014 TOWN & COUNTY TAXES 044200 22.002-1-29.2 RECEIVER'S STUB Town of: Freedom Pay By: 01/31/2014 Bank Code 017 0.00 2,338,67 2,338.67 School: Yorkshire/pioneer 02/28/2014 23.39 2,338.67 2,362.06 Property Address: 10453 Elton-Delevan Rd TOTAL TAXES DUE 03/31/2014 46.77 2,385.44 2,338.67 \$2,338.67

Iglesias Angelo Iglesias Carole 10453 Delevan Elton Rd Delevan, NY 14042



* For Fiscal Year 01/01/2014 to 12/31/2014

* Warrant Date 12/11/2013

Bill No. Sequence No.

000598

Page No. 1 of 1

1257

MAKE CHECKS PAYABLE TO:

Freedom Tax Collector 1188 Eagle Street POB 89 Sandusky, NY 14133

716-492-0961 ext 1

TO PAY IN PERSON

1188 Eagle St Mon 9:00AM-1PM Wed 1-4PM (Jan only)

Thurs 1-4PM (Jan only) & 6-9PM Fri 9:00AM-1PM

Sat 9:00AM - Noon

Isaacs Bradley D Isaacs Tika R

10326 Marble Springs Rd Delevan, NY 14042

SWIS S/B/L ADDRESS & LEGAL DESCRIPTION & CK DIGIT

22.002-2-20 044200

Address: 10326 Marble Springs Rd

Town of: Freedom

School: Yorkshire/pioneer

NYS Tax & Finance School District Code:

61.700

100.00

61.700

210 - 1 Family Res Roll Sect. 1

Parcel Dimensions: 60.00 X 70.00

Account No. 0357 **Bank Code** 017

Estimated State Aid:

CNTY 19,991,024

TOWN 101,000

PROPERTY TAXPAYER'S BILL OF RIGHTS

The Total Assessed Value of this property is:

The Uniform Percentage of Value used to establish assessments in your municipality was: The assessor estimates the Full Market Value of this property as of July 1, 2012 was:

If you feel your assessment is too high, you have the right to seek a reduction in the future. For further information, please talk to your assessor or go to www.cattco.org/real_property. Please note that the period for filing complaints

on the above assessment has passed.

For more information, call your assessor at 716/492-0961

Value Tax Purpose Full Value Estimate Value Exemption Exemption Tax Purpose Full Value Estimate

PROPERTY TAXES Taxing Purpose		Total Tax Levy	% Change From Prior Year	Taxable Assessed Value or Units	Rates per \$1000 or per Unit	Tax Amount	
							
County Tax - 2014		974,852	6.0	61,700.00	8.311893	512.84	
Medicaid		572,071	-1.1	61,700.00	4.877657	300.95	
Town Tax - 2014		470,669	0.5	61,700.00	4.008312	247.31	
Delevan Fire	TOTAL	9,000	0.0	61,700.00	.386094	23.82	
If 65 or over, and this is your primary residence, you may be							
eligible for a Sr. Citizen exemption. You must apply by 3/1.							

Property description(s): 18 06 04

Penalty/Interest	<u>Amount</u>	Total Due
0.00	1,084.92	1,084.92
10.85	1,084.92	1,095.77
21.70	1,084.92	1,106.62
	0.00 10.85	10.85 1,084.92

TOTAL TAXES DUE

\$1,084.92

Apply For Third Party Notification By: 12/15/2014

CHECK BOX [] AND RETURN ENTIRE BILL FOR RECEIPT

Bill No. 000598 2014 TOWN & COUNTY TAXES 044200 RECEIVER'S STUB 22.002-2-20 Town of: Freedom Pay By: 01/31/2014 Bank Code 017 0.00 1.084.92 1.084.92 School: Yorkshire/pioneer 02/28/2014 10.85 1,084.92 1,095.77 Property Address: TOTAL TAXES DUE 10326 Marble Springs Rd 1,084.92 03/31/2014 21.70 1,106.62 \$1,084.92

Isaacs Bradley D Isaacs Tika R 10326 Marble Springs Rd Delevan, NY 14042



* For Fiscal Year 01/01/2014 to 12/31/2014

* Warrant Date 12/11/2013

Bill No. Sequence No.

000602

Page No.

1258 1 of 1

MAKE CHECKS PAYABLE TO:

Freedom Tax Collector 1188 Eagle Street POB 89 Sandusky, NY 14133

716-492-0961 ext 1

TO PAY IN PERSON

1188 Eagle St Mon 9:00AM-1PM Wed 1-4PM (Jan only)

Thurs 1-4PM (Jan only) & 6-9PM

Fri 9:00AM-1PM Sat 9:00AM - Noon

Jaquish Daniel R Jaquish Sue A 389 Bray Rd Arcade, NY 14009

SWIS S/B/L ADDRESS & LEGAL DESCRIPTION & CK DIGIT

6.004-1-4.9 044200 Address: 389 Bray Rd Town of: Freedom

School: Yorkshire/pioneer

NYS Tax & Finance School District Code:

115,500

100.00

115,500

210 - 1 Family Res Roll Sect. 1 4.35

Parcel Acreage: Account No. 1238 **Bank Code** 017

Estimated State Aid:

CNTY 19,991,024

TOWN 101,000

PROPERTY TAXPAYER'S BILL OF RIGHTS

The Total Assessed Value of this property is:

For more information, call your assessor at 716/492-0961

The Uniform Percentage of Value used to establish assessments in your municipality was: The assessor estimates the Full Market Value of this property as of July 1, 2012 was:

If you feel your assessment is too high, you have the right to seek a reduction in the future. For further information, please talk to your assessor or go to www.cattco.org/real_property. Please note that the period for filing complaints on the above assessment has passed.

Value Tax Purpose Full Value Estimate Value Exemption Exemption Tax Purpose Full Value Estimate

PROPERTY TAX Taxing Purpose	ŒS	Total Tax Levy	% Change From <u>Prior Year</u>	Taxable Assessed Value or Units	Rates per \$1000 or per Unit	Tax Amount
County Tax - 2014		974,852	6.0	115,500.00	8.311893	960.02
Medicaid		572,071	-1.1	115,500.00	4.877657	563.37
Town Tax - 2014		470,669	0.5	115,500.00	4.008312	462.96
Arcade Fire	TOTAL	51,819	8.6	115,500.00	.610259	70.48
If 65 or over, and this is your primary residence, you may be						
eligible for a Sr. Ci	tizen exemption.	You must apply by 3/1.				

Property description(s): 16 06 03

renaity/interest	Amount	10tal Due
0.00	2,056.83	2,056.83
20.57	2,056.83	2,077.40
41.14	2,056.83	2,097.97
	0.00 20.57	0.00 2,056.83 20.57 2,056.83

TOTAL TAXES DUE

\$2,056.83

Apply For Third Party Notification By: 12/15/2014

CHECK BOX [] AND RETURN ENTIRE BILL FOR RECEIPT

Bill No. 000602 2014 TOWN & COUNTY TAXES 044200 RECEIVER'S STUB 6.004-1-4.9 Town of: Freedom Pay By: 01/31/2014 Bank Code 017 0.00 2.056.83 2.056.83 School: Yorkshire/pioneer 02/28/2014 20.57 2,056.83 2,077.40 Property Address: TOTAL TAXES DUE 389 Bray Rd 03/31/2014 41.14 2,056.83 2,097.97 \$2,056.83

Jaquish Daniel R Jaquish Sue A 389 Brav Rd Arcade, NY 14009



* For Fiscal Year 01/01/2014 to 12/31/2014

* Warrant Date 12/11/2013

Bill No. Sequence No.

Page No.

000609 1259

1 of 1

Roll Sect. 1

MAKE CHECKS PAYABLE TO:

Freedom Tax Collector 1188 Eagle Street POB 89 Sandusky, NY 14133

716-492-0961 ext 1

TO PAY IN PERSON

1188 Eagle St Mon 9:00AM-1PM Wed 1-4PM (Jan only)

Thurs 1-4PM (Jan only) & 6-9PM

Fri 9:00AM-1PM Sat 9:00AM - Noon

Johnson Michael 844 Hughes Rd Arcade, NY 14009

SWIS S/B/L ADDRESS & LEGAL DESCRIPTION & CK DIGIT

6.003-5-9.1 044200 Address: 844 Hughes Rd Town of: Freedom

School: Yorkshire/pioneer

NYS Tax & Finance School District Code:

85,200

100.00

85,200

210 - 1 Family Res Parcel Acreage: 1.25 0276

Account No. **Bank Code** 017

Estimated State Aid:

CNTY 19,991,024

TOWN 101,000

PROPERTY TAXPAYER'S BILL OF RIGHTS

The Total Assessed Value of this property is:

The Uniform Percentage of Value used to establish assessments in your municipality was: The assessor estimates the Full Market Value of this property as of July 1, 2012 was:

If you feel your assessment is too high, you have the right to seek a reduction in the future. For further information, please talk to your assessor or go to www.cattco.org/real_property. Please note that the period for filing complaints on the above assessment has passed.

For more information, call your assessor at 716/492-0961

Value Tax Purpose Full Value Estimate Value Exemption Exemption Tax Purpose Full Value Estimate

PROPERTY TAX Taxing Purpose	<u>ES</u>	Total Tax Levy	% Change From <u>Prior Year</u>	Taxable Assessed Value or Units	Rates per \$1000 or per Unit	Tax Amount		
County Tax - 2014		974,852	6.0	85,200.00	8.311893	708.17		
Medicaid		572,071	-1.1	85,200.00	4.877657	415.58		
Town Tax - 2014		470,669	0.5	85,200.00	4.008312	341.51		
Arcade Fire	TOTAL	51,819	8.6	85,200.00	.610259	51.99		
If 65 or over, and the	his is your prima	ry residence, you may be						
eligible for a Sr. Ci	eligible for a Sr. Citizen exemption. You must apply by 3/1.							

Property description(s): 31 06 03

Penaity/Interest	Amount	<u> 1 otal Due</u>
0.00	1,517.25	1,517.25
15.17	1,517.25	1,532.42
30.35	1,517.25	1,547.60
	0.00 15.17	0.00 1,517.25 15.17 1,517.25

TOTAL TAXES DUE

\$1,517.25

Apply For Third Party Notification By: 12/15/2014

CHECK BOX [] AND RETURN ENTIRE BILL FOR RECEIPT

Bill No. 2014 TOWN & COUNTY TAXES 000609 044200 RECEIVER'S STUB 6.003-5-9.1 Town of: Freedom Pay By: 01/31/2014 Bank Code 017 0.00 1.517.25 1.517.25 School: Yorkshire/pioneer 02/28/2014 15.17 1,517.25 1,532.42 Property Address: 844 Hughes Rd TOTAL TAXES DUE 03/31/2014 30.35 1,517.25 1,547.60 \$1,517.25

Johnson Michael 844 Hughes Rd Arcade, NY 14009



* For Fiscal Year 01/01/2014 to 12/31/2014

* Warrant Date 12/11/2013

Bill No. Sequence No.

000623

1260

Page No. 1 of 1

MAKE CHECKS PAYABLE TO:

Freedom Tax Collector 1188 Eagle Street POB 89 Sandusky, NY 14133

716-492-0961 ext 1

TO PAY IN PERSON

1188 Eagle St Mon 9:00AM-1PM

Wed 1-4PM (Jan only)

Thurs 1-4PM (Jan only) & 6-9PM

Fri 9:00AM-1PM Sat 9:00AM - Noon

Karpinski Christopher S Hopkins Michelle 11732 Sparks Rd Freedom, NY 14065

SWIS S/B/L ADDRESS & LEGAL DESCRIPTION & CK DIGIT

6.003-3-14 044200

Address: 11732 Sparks Rd

Town of: Freedom

School: Yorkshire/pioneer

NYS Tax & Finance School District Code:

210 - 1 Family Res Roll Sect. 1

Parcel Acreage: 6.46 Account No. 0846

Bank Code 017

Estimated State Aid:

CNTY 19,991,024

TOWN 101,000

PROPERTY TAXPAYER'S BILL OF RIGHTS

The Total Assessed Value of this property is:

119,100 The Uniform Percentage of Value used to establish assessments in your municipality was: 100.00 The assessor estimates the Full Market Value of this property as of July 1, 2012 was: 119,100

If you feel your assessment is too high, you have the right to seek a reduction in the future. For further information, please talk to your assessor or go to www.cattco.org/real_property. Please note that the period for filing complaints

on the above assessment has passed.

Exemption	<u>Value</u>	Tax Purpose	Full Value Estimate	Exemption	Value	Tax Purpose	Full Value Estimate
------------------	--------------	-------------	---------------------	------------------	-------	-------------	---------------------

PROPERTY TAX Taxing Purpose	<u>ES</u>	Total Tax Levy	% Change From <u>Prior Year</u>	Taxable Assessed Value or Units	Rates per \$1000 or per Unit	Tax Amount	
County Tax - 2014		974,852	6.0	119,100.00	8.311893	989.95	
Medicaid		572,071	-1.1	119,100.00	4.877657	580.93	
Town Tax - 2014		470,669	0.5	119,100.00	4.008312	477.39	
Arcade Fire	TOTAL	51,819	8.6	119,100.00	.610259	72.68	
If 65 or over, and this is your primary residence, you may be							
eligible for a Sr. Citizen exemption. You must apply by 3/1.							
For more information	on, call your asso	essor at 716/492-0961					

Property description(s): 39 06 03

PENALTY SCHEDULE	Penalty/Interest	Amount	Total Due	TOTAL TAXECDIE
Due By: 01/31/2014	0.00	2,120.95	2,120.95	TOTAL TAXES DUE
02/28/2014	21.21	2,120.95	2,142.16	
03/31/2014	42.42	2,120.95	2,163.37	

\$2,120.95

Apply For Third Party Notification By: 12/15/2014

CHECK BOX [] AND RETURN ENTIRE BILL FOR RECEIPT

Bill No. 000623 2014 TOWN & COUNTY TAXES 044200 RECEIVER'S STUB 6.003-3-14 Town of: Freedom Pay By: 01/31/2014 Bank Code 017 0.00 2.120.95 2.120.95 School: Yorkshire/pioneer 02/28/2014 21.21 2,120.95 2,142.16 Property Address: TOTAL TAXES DUE 11732 Sparks Rd 03/31/2014 2,120.95 2,163.37 42.42 \$2,120.95

Karpinski Christopher S Hopkins Michelle 11732 Sparks Rd Freedom, NY 14065



* For Fiscal Year 01/01/2014 to 12/31/2014

* Warrant Date 12/11/2013

Bill No. Sequence No.

5.21

000642

1261

Page No. 1 of 1

MAKE CHECKS PAYABLE TO:

Freedom Tax Collector 1188 Eagle Street POB 89 Sandusky, NY 14133

716-492-0961 ext 1

TO PAY IN PERSON

1188 Eagle St Mon 9:00AM-1PM Wed 1-4PM (Jan only)

Thurs 1-4PM (Jan only) & 6-9PM

Fri 9:00AM-1PM Sat 9:00AM - Noon

King Eldon Jr. 2035 Clear Meadow Dr Freedom, NY 14065

SWIS S/B/L ADDRESS & LEGAL DESCRIPTION & CK DIGIT

5.004-1-15.19 044200

Address: Clear Meadow Dr

Town of: Freedom

Yorkshire/pioneer School:

NYS Tax & Finance School District Code:

63,000

100.00

63,000

312 - Vac w/imprv Roll Sect. 1

Parcel Acreage: Account No. 1250 **Bank Code** 017

Estimated State Aid:

CNTY 19,991,024

TOWN 101,000

PROPERTY TAXPAYER'S BILL OF RIGHTS

The Total Assessed Value of this property is:

The Uniform Percentage of Value used to establish assessments in your municipality was: The assessor estimates the Full Market Value of this property as of July 1, 2012 was:

If you feel your assessment is too high, you have the right to seek a reduction in the future. For further information, please talk to your assessor or go to www.cattco.org/real_property. Please note that the period for filing complaints

on the above assessment has passed.

Exemption	Value	Tax Purpose	Full Value Estimate	Exemption	Value	Tax Purpose	Full Value Estimate
Exchiption	v aruc	Tux Turpose	I dii value Estillate	Excliption	v aruc	Tax Turpose	Tull value Estillate

PROPERTY TAX Taxing Purpose	ES	<u>Total Tax Levy</u>	% Change From <u>Prior Year</u>	Taxable Assessed Value or Units	Rates per \$1000 or per Unit	Tax Amount	
County Tax - 2014		974,852	6.0	63,000.00	8.311893	523.65	
Medicaid		572,071	-1.1	63,000.00	4.877657	307.29	
Town Tax - 2014		470,669	0.5	63,000.00	4.008312	252.52	
Arcade Fire	TOTAL	51,819	8.6	63,000.00	.610259	38.45	
If 65 or over, and this is your primary residence, you may be							
eligible for a Sr. Citizen exemption. You must apply by 3/1.							
For more information	on, call your asse	essor at 716/492-0961					

Property description(s): 23 06 04

PENALTY SCHEDULE	Penaity/Interest	<u>Amount</u>	Total Due	,	
Due By: 01/31/2014	0.00	1,121.91	1,121.91		
02/28/2014	11.22	1,121.91	1,133.13		
03/31/2014	22.44	1,121.91	1,144.35		

TOTAL TAXES DUE

\$1,121.91

Apply For Third Party Notification By: 12/15/2014

CHECK BOX [] AND RETURN ENTIRE BILL FOR RECEIPT

Bill No. 000642 2014 TOWN & COUNTY TAXES 044200 5.004-1-15.19 RECEIVER'S STUB Town of: Freedom Pay By: 01/31/2014 Bank Code 017 0.00 1.121.91 1.121.91 School: Yorkshire/pioneer 02/28/2014 11.22 1,121.91 1,133.13 Property Address: TOTAL TAXES DUE Clear Meadow Dr 03/31/2014 22.44 1,121.91 1,144.35 \$1,121.91

King Eldon Jr. 2035 Clear Meadow Dr Freedom, NY 14065



* For Fiscal Year 01/01/2014 to 12/31/2014

* Warrant Date 12/11/2013

Bill No. Sequence No. Page No.

000682

1262 1 of 1

SWIS S/B/L ADDRESS & LEGAL DESCRIPTION & CK DIGIT TO PAY IN PERSON

Freedom Tax Collector 1188 Eagle Street POB 89 Sandusky, NY 14133

MAKE CHECKS PAYABLE TO:

716-492-0961 ext 1

1188 Eagle St Mon 9:00AM-1PM Wed 1-4PM (Jan only)

Thurs 1-4PM (Jan only) & 6-9PM

Fri 9:00AM-1PM Sat 9:00AM - Noon

Kropczynski Michael 11406 Bixby Hill Rd Delevan, NÝ 14042

13.002-1-2.1 044200

Address: 11406 Bixby Hill Rd

Town of: Freedom

School: Yorkshire/pioneer

NYS Tax & Finance School District Code:

139,000

100.00

139,000

240 - Rural res Roll Sect. 1 Parcel Acreage: 14.00

Account No. 0021 **Bank Code** 017

Estimated State Aid:

CNTY 19,991,024

TOWN 101,000

PROPERTY TAXPAYER'S BILL OF RIGHTS

The Total Assessed Value of this property is:

The Uniform Percentage of Value used to establish assessments in your municipality was:

The assessor estimates the Full Market Value of this property as of July 1, 2012 was:

If you feel your assessment is too high, you have the right to seek a reduction in the future. For further information, please talk to your assessor or go to www.cattco.org/real_property. Please note that the period for filing complaints on the above assessment has passed.

Value Tax Purpose Full Value Estimate Value Exemption Exemption Tax Purpose Full Value Estimate

PROPERTY TAX Taxing Purpose	<u>ES</u>	Total Tax Levy	% Change From Prior Year	Taxable Assessed Value or Units	Rates per \$1000 or per Unit	Tax Amount
		<u></u>			<u></u>	
County Tax - 2014		974,852	6.0	139,000.00	8.311893	1,155.35
Medicaid		572,071	-1.1	139,000.00	4.877657	677.99
Town Tax - 2014		470,669	0.5	139,000.00	4.008312	557.16
Delevan Fire	TOTAL	9,000	0.0	139,000.00	.386094	53.67
If 65 or over, and this is your primary residence, you may be						
eligible for a Sr. Citizen exemption. You must apply by 3/1.						
For more information	on, call your ass	essor at 716/492-0961				

Property description(s): 22/30 06 04

Penaity/Interest	<u>Amount</u>	<u> 1 otai Due</u>
0.00	2,444.17	2,444.17
24.44	2,444.17	2,468.61
48.88	2,444.17	2,493.05
	0.00 24.44	0.00 2,444.17 24.44 2,444.17

TOTAL TAXES DUE

\$2,444.17

Apply For Third Party Notification By: 12/15/2014

CHECK BOX [] AND RETURN ENTIRE BILL FOR RECEIPT

Bill No. 000682 2014 TOWN & COUNTY TAXES 044200 13.002-1-2.1 RECEIVER'S STUB Freedom Town of: Pay By: 01/31/2014 Bank Code 017 0.00 2,444.17 2,444.17 School: Yorkshire/pioneer 02/28/2014 24.44 2,444.17 2,468.61 Property Address: 11406 Bixby Hill Rd TOTAL TAXES DUE 03/31/2014 48.88 2,444.17 2,493.05 \$2,444.17

Kropczynski Michael 11406 Šixby Hill Rd Delevan, NY 14042



* For Fiscal Year 01/01/2014 to 12/31/2014

* Warrant Date 12/11/2013

Bill No. Sequence No.

Page No.

000704 1263

1 of 1

MAKE CHECKS PAYABLE TO:

Freedom Tax Collector 1188 Eagle Street POB 89 Sandusky, NY 14133

716-492-0961 ext 1

TO PAY IN PERSON

1188 Eagle St Mon 9:00AM-1PM

Wed 1-4PM (Jan only)

Thurs 1-4PM (Jan only) & 6-9PM

Fri 9:00AM-1PM Sat 9:00AM - Noon

Langley Thomas L Jr 1379 Eagle St Arcade, NY 14009

SWIS S/B/L ADDRESS & LEGAL DESCRIPTION & CK DIGIT

044200 14.005-2-33 Address: 1379 Eagle St Town of: Freedom

School: Yorkshire/pioneer

NYS Tax & Finance School District Code:

88,900

100.00

88,900

220 - 2 Family Res Roll Sect. 1 **Parcel Dimensions:** 71.50 X 173.00

Account No. 0249 **Bank Code** 017

Estimated State Aid:

CNTY 19,991,024

TOWN 101,000

PROPERTY TAXPAYER'S BILL OF RIGHTS

The Total Assessed Value of this property is:

The Uniform Percentage of Value used to establish assessments in your municipality was: The assessor estimates the Full Market Value of this property as of July 1, 2012 was:

If you feel your assessment is too high, you have the right to seek a reduction in the future. For further information, please talk to your assessor or go to www.cattco.org/real_property. Please note that the period for filing complaints

on the above assessment has passed.

For more information, call your assessor at 716/492-0961

Exemption	Value	Tax Purpose	Full Value Estimate	Exemption	Value	Tax Purpose	Full Value Estimate
Exchiption	v aruc	Tux Turpose	I dii value Estillate	Excliption	v aruc	Tax Turpose	Tull value Estillate

PROPERTY TAX Taxing Purpose		Total Tax Levy	% Change From <u>Prior Year</u>	Taxable Assessed Value or Units	Rates per \$1000 or per Unit	Tax Amount
County Tax - 201	4	974,852	6.0	88,900.00	8.311893	738.93
Medicaid		572,071	-1.1	88,900.00	4.877657	433.62
Town Tax - 2014		470,669	0.5	88,900.00	4.008312	356.34
Arcade Fire	TOTAL	51,819	8.6	88,900.00	.610259	54.25
Light	TOTAL	2,500	0.0	88,900.00	.245637	21.84
If 65 or over, and	this is your prima	ry residence, you may be				
eligible for a Sr. C	Citizen exemption	You must apply by 3/1.				

Property description(s): 38 06 03

PENALTY SCHEDULE	Penalty/Interest	Amount	Total Due	TOTAL TAXES DIE
Due By: 01/31/2014	0.00	1,604.98	1,604.98	TOTAL TAXES DUE
02/28/2014	16.05	1,604.98	1,621.03	
03/31/2014	32.10	1,604.98	1,637.08	

\$1,604.98

Apply For Third Party Notification By: 12/15/2014

CHECK BOX [] AND RETURN ENTIRE BILL FOR RECEIPT

Bill No. 000704 2014 TOWN & COUNTY TAXES 044200 14.005-2-33 RECEIVER'S STUB Freedom Town of: Pay By: 01/31/2014 Bank Code 017 0.00 1,604.98 1,604.98 School: Yorkshire/pioneer 02/28/2014 16.05 1,604.98 1,621.03 Property Address: TOTAL TAXES DUE 1379 Eagle St 1,604.98 03/31/2014 32.10 1,637.08 \$1,604.98

Langley Thomas L Jr 1379 Eagle St Arcade, NY 14009



* For Fiscal Year 01/01/2014 to 12/31/2014

* Warrant Date 12/11/2013

Bill No. Sequence No.

000709

Page No.

1264 1 of 1

MAKE CHECKS PAYABLE TO:

Freedom Tax Collector 1188 Eagle Street POB 89 Sandusky, NY 14133

716-492-0961 ext 1

TO PAY IN PERSON

1188 Eagle St Mon 9:00AM-1PM

Wed 1-4PM (Jan only)

Thurs 1-4PM (Jan only) & 6-9PM

Fri 9:00AM-1PM Sat 9:00AM - Noon

Lavelle Joseph M Lavelle Kristina A 1993 Clear Meadow Dr Freedom, NY 14065

SWIS S/B/L ADDRESS & LEGAL DESCRIPTION & CK DIGIT

5.004-1-15.15 044200

Address: 1993 Clear Meadow Dr

Town of: Freedom

School: Yorkshire/pioneer

NYS Tax & Finance School District Code:

130,600

100.00

130,600

210 - 1 Family Res Roll Sect. 1

Parcel Acreage: 5.01 Account No. 1215 **Bank Code** 017

Estimated State Aid:

CNTY 19,991,024

TOWN 101,000

PROPERTY TAXPAYER'S BILL OF RIGHTS

The Total Assessed Value of this property is:

The Uniform Percentage of Value used to establish assessments in your municipality was:

The assessor estimates the Full Market Value of this property as of July 1, 2012 was:

If you feel your assessment is too high, you have the right to seek a reduction in the future. For further information,

please talk to your assessor or go to www.cattco.org/real_property. Please note that the period for filing complaints on the above assessment has passed.

Value Tax Purpose Full Value Estimate Value Exemption Exemption Tax Purpose Full Value Estimate

PROPERTY TAXES <u>Taxing Purpose</u>	Total Tax Levy	% Change From <u>Prior Year</u>	Taxable Assessed Value or Units	Rates per \$1000 or per Unit	Tax Amount	
County Tax - 2014	974,852	6.0	130,600.00	8.311893	1,085.53	
Medicaid	572,071	-1.1	130,600.00	4.877657	637.02	
Town Tax - 2014	470,669	0.5	130,600.00	4.008312	523.49	
Arcade Fire TO	TAL 51,819	8.6	130,600.00	.610259	79.70	
If 65 or over, and this is yo	ur primary residence, you may be					
eligible for a Sr. Citizen exemption. You must apply by 3/1.						
For more information, call	your assessor at 716/492-0961					

Property description(s): 15 06 04

Penalty/Interest	Amount	<u> 1 otal Due</u>
0.00	2,325.74	2,325.74
23.26	2,325.74	2,349.00
46.51	2,325.74	2,372.25
	0.00 23.26	0.00 2,325.74 23.26 2,325.74

TOTAL TAXES DUE

\$2,325.74

Apply For Third Party Notification By: 12/15/2014

CHECK BOX [] AND RETURN ENTIRE BILL FOR RECEIPT

Bill No. 000709 2014 TOWN & COUNTY TAXES 044200 5.004-1-15.15 RECEIVER'S STUB Town of: Freedom Pay By: 01/31/2014 Bank Code 017 0.00 2,325,74 2,325,74 School: Yorkshire/pioneer 02/28/2014 23.26 2,325.74 2,349.00 Property Address: 1993 Clear Meadow Dr TOTAL TAXES DUE 03/31/2014 46.51 2,325.74 2,372.25 \$2,325.74

Lavelle Joseph M Lavelle Kristina A 1993 Clear Meadow Dr Freedom, NY 14065



* For Fiscal Year 01/01/2014 to 12/31/2014

* Warrant Date 12/11/2013

Bill No. Sequence No.

000714 1265

Page No.

1 of 1

MAKE CHECKS PAYABLE TO:

Freedom Tax Collector 1188 Eagle Street POB 89 Sandusky, NY 14133

716-492-0961 ext 1

TO PAY IN PERSON

1188 Eagle St Mon 9:00AM-1PM Wed 1-4PM (Jan only)

Thurs 1-4PM (Jan only) & 6-9PM

Fri 9:00AM-1PM Sat 9:00AM - Noon

Lawrence Steven Lawrence Doreen 11240 Rte 98 Freedom, NY 14065

SWIS S/B/L ADDRESS & LEGAL DESCRIPTION & CK DIGIT

14.001-3-5.3 044200 Address: 11240 Rte 98 Town of: Freedom

School: Yorkshire/pioneer

NYS Tax & Finance School District Code:

175,000

280 - Res Multiple Roll Sect. 1 Parcel Acreage: 4.85

Account No. 0905 **Bank Code** 017

Estimated State Aid:

CNTY 19,991,024

TOWN 101,000

PROPERTY TAXPAYER'S BILL OF RIGHTS

The Total Assessed Value of this property is:

The Uniform Percentage of Value used to establish assessments in your municipality was: 100.00 The assessor estimates the Full Market Value of this property as of July 1, 2012 was: 175,000

If you feel your assessment is too high, you have the right to seek a reduction in the future. For further information, please talk to your assessor or go to www.cattco.org/real_property. Please note that the period for filing complaints

on the above assessment has passed.

For more information, call your assessor at 716/492-0961

Exemption	Value <u>Tax Purpose</u>	Full Value Estimate	/alue	Tax Purpose	Full Value Estimate
Cw_15_vet/	12,000 COUNTY	12,000			

PROPERTY TAXE	<u>ES</u>		% Change From	Taxable Assessed Value or Units	Rates per \$1000			
Taxing Purpose		Total Tax Levy	Prior Year		or per Unit	Tax Amount		
County Tax - 2014		974,852	6.0	163,000.00	8.311893	1,354.84		
Medicaid		572,071	-1.1	163,000.00	4.877657	795.06		
Town Tax - 2014		470,669	0.5	175,000.00	4.008312	701.45		
Arcade Fire	TOTAL	51,819	8.6	175,000.00	.610259	106.80		
If 65 or over, and thi	If 65 or over, and this is your primary residence, you may be							
eligible for a Sr. Citi	izen exemption.	You must apply by 3/1.						

Property description(s): 37	06 03 3 7	Γrailers	L/p 899-272
PENALTY SCHEDULE	Penalty/Interest	Amount	Total Due
Due By: 01/31/2014	0.00	2,958.15	2,958.15
02/28/2014	29.58	2,958.15	2,987.73
03/31/2014	59.16	2,958.15	3,017.31

TOTAL TAXES DUE

\$2,958.15

Apply For Third Party Notification By: 12/15/2014

CHECK BOX [] AND RETURN ENTIRE BILL FOR RECEIPT

Bill No. 000714 2014 TOWN & COUNTY TAXES 044200 14.001-3-5.3 RECEIVER'S STUB Town of: Freedom Pay By: 01/31/2014 Bank Code 017 0.00 2.958.15 2.958.15 School: Yorkshire/pioneer 02/28/2014 29.58 2,958.15 2,987.73 Property Address: 11240 Rte 98 TOTAL TAXES DUE 03/31/2014 59.16 2,958.15 3,017.31 \$2,958.15

Lawrence Steven Lawrence Doreen 11240 Rte 98 Freedom, NY 14065



* For Fiscal Year 01/01/2014 to 12/31/2014

* Warrant Date 12/11/2013

Bill No. Sequence No. Page No.

000717

1266 1 of 1

SWIS S/B/L ADDRESS & LEGAL DESCRIPTION & CK DIGIT

MAKE CHECKS PAYABLE TO:

Freedom Tax Collector 1188 Eagle Street POB 89 Sandusky, NY 14133

716-492-0961 ext 1

TO PAY IN PERSON 1188 Eagle St Mon 9:00AM-1PM

Wed 1-4PM (Jan only)

Thurs 1-4PM (Jan only) & 6-9PM

Fri 9:00AM-1PM Sat 9:00AM - Noon

Leatherbarrow Joseph Jr. Leatherbarrow Rachael J.

56 CR 953

Mountain Home, AZ 72653

13.004-1-23 044200

Address: 2539 Stone Quarry Rd

Town of: Freedom

School: Yorkshire/pioneer

NYS Tax & Finance School District Code:

84,600

100.00

210 - 1 Family Res Roll Sect. 1

Parcel Dimensions: 90.00 X 420.00

Account No. 0588 **Bank Code** 017

Estimated State Aid:

CNTY 19,991,024

TOWN 101,000

PROPERTY TAXPAYER'S BILL OF RIGHTS

The Total Assessed Value of this property is:

For more information, call your assessor at 716/492-0961

The Uniform Percentage of Value used to establish assessments in your municipality was:

The assessor estimates the Full Market Value of this property as of July 1, 2012 was: 84,600 If you feel your assessment is too high, you have the right to seek a reduction in the future. For further information,

please talk to your assessor or go to www.cattco.org/real_property. Please note that the period for filing complaints on the above assessment has passed.

Value Tax Purpose Full Value Estimate Value Exemption Exemption Tax Purpose Full Value Estimate

PROPERTY TAXE Taxing Purpose	<u>S</u>	Total Tax Levy	% Change From Prior Year	Taxable Assessed Value or Units	Rates per \$1000 or per Unit	Tax Amount			
									
County Tax - 2014		974,852	6.0	84,600.00	8.311893	703.19			
Medicaid		572,071	-1.1	84,600.00	4.877657	412.65			
Town Tax - 2014		470,669	0.5	84,600.00	4.008312	339.10			
Delevan Fire	TOTAL	9,000	0.0	84,600.00	.386094	32.66			
If 65 or over, and this is your primary residence, you may be									
eligible for a Sr. Citiz	eligible for a Sr. Citizen exemption. You must apply by 3/1.								

Property description(s): 27 06 07

PENALTY SCHEDULE	Penaity/Interest	<u>Amount</u>	Total Due
Due By: 01/31/2014	0.00	1,487.60	1,487.60
02/28/2014	14.88	1,487.60	1,502.48
03/31/2014	29.75	1,487.60	1,517.35

TOTAL TAXES DUE

\$1,487.60

Apply For Third Party Notification By: 12/15/2014

CHECK BOX [] AND RETURN ENTIRE BILL FOR RECEIPT

Bill No. 000717 2014 TOWN & COUNTY TAXES 044200 13.004-1-23 RECEIVER'S STUB Freedom Town of: Pay By: 01/31/2014 Bank Code 017 0.00 1,487.60 1,487.60 School: Yorkshire/pioneer 02/28/2014 14.88 1,487.60 1,502.48 Property Address: 2539 Stone Quarry Rd TOTAL TAXES DUE 03/31/2014 29.75 1.487.60 1,517.35 \$1,487.60

Leatherbarrow Joseph Jr. Leatherbarrow Rachael J. 56 CR 953 Mountain Home, AZ 72653



* For Fiscal Year 01/01/2014 to 12/31/2014

* Warrant Date 12/11/2013

Bill No. Sequence No.

000719 1267

Page No. 1 of 1

MAKE CHECKS PAYABLE TO:

Freedom Tax Collector 1188 Eagle Street POB 89 Sandusky, NY 14133

716-492-0961 ext 1

TO PAY IN PERSON

1188 Eagle St Mon 9:00AM-1PM Wed 1-4PM (Jan only)

Thurs 1-4PM (Jan only) & 6-9PM

Fri 9:00AM-1PM Sat 9:00AM - Noon

Lefort Donald J Lefort Deborah 11776 Sparks Rd Freedom, NY 14065

SWIS S/B/L ADDRESS & LEGAL DESCRIPTION & CK DIGIT

6.003-3-15 044200

Address: 11776 Sparks Rd

Town of: Freedom

School: Yorkshire/pioneer

NYS Tax & Finance School District Code:

138.500

100.00

138.500

240 - Rural res Roll Sect. 1

Parcel Acreage: 12.28 Account No. 0693 **Bank Code** 017

Estimated State Aid:

CNTY 19,991,024

TOWN 101,000

PROPERTY TAXPAYER'S BILL OF RIGHTS

The Total Assessed Value of this property is:

The Uniform Percentage of Value used to establish assessments in your municipality was:

The assessor estimates the Full Market Value of this property as of July 1, 2012 was:

If you feel your assessment is too high, you have the right to seek a reduction in the future. For further information, please talk to your assessor or go to www.cattco.org/real_property. Please note that the period for filing complaints

on the above assessment has passed.

For more information, call your assessor at 716/492-0961

Exemption	Value	Tax Purpose	Full Value Estimate	Exemption	Value	Tax Purpose	Full Value Estimate
Exchiption	v aruc	Tux Turpose	I dii value Estillate	Excliption	v aruc	Tax Turpose	Tull value Estillate

PROPERTY TAXES	<u>S</u>		% Change From	Taxable Assessed Value or Units	Rates per \$1000	
Taxing Purpose		Total Tax Levy	Prior Year		or per Unit	Tax Amount
County Tax - 2014		974,852	6.0	138,500.00	8.311893	1,151.20
Medicaid		572,071	-1.1	138,500.00	4.877657	675.56
Town Tax - 2014		470,669	0.5	138,500.00	4.008312	555.15
Arcade Fire	TOTAL	51,819	8.6	138,500.00	.610259	84.52
If 65 or over, and this is your primary residence, you may be						
eligible for a Sr. Citiz	en exemption.	You must apply by 3/1.				

Property description(s): 39 06 03

renaity/interest	Amount	1 otal Due
0.00	2,466.43	2,466.43
24.66	2,466.43	2,491.09
49.33	2,466.43	2,515.76
	0.00 24.66	0.00 2,466.43 24.66 2,466.43

TOTAL TAXES DUE

\$2,466.43

Apply For Third Party Notification By: 12/15/2014

CHECK BOX [] AND RETURN ENTIRE BILL FOR RECEIPT

Bill No. 000719 2014 TOWN & COUNTY TAXES 044200 RECEIVER'S STUB 6.003-3-15 Town of: Freedom Pay By: 01/31/2014 Bank Code 017 0.00 2,466,43 2,466,43 School: Yorkshire/pioneer 02/28/2014 24.66 2,466.43 2,491.09 Property Address: TOTAL TAXES DUE 11776 Sparks Rd 03/31/2014 49.33 2,466.43 2,515.76 \$2,466.43

Lefort Donald J Lefort Deborah 11776 Sparks Rd Freedom, NY 14065



* For Fiscal Year 01/01/2014 to 12/31/2014

* Warrant Date 12/11/2013

Bill No. Sequence No.

000723

Roll Sect. 1

Page No.

1268 1 of 1

MAKE CHECKS PAYABLE TO:

Freedom Tax Collector 1188 Eagle Street POB 89 Sandusky, NY 14133

716-492-0961 ext 1

TO PAY IN PERSON

1188 Eagle St Mon 9:00AM-1PM

Wed 1-4PM (Jan only)

Thurs 1-4PM (Jan only) & 6-9PM

Fri 9:00AM-1PM Sat 9:00AM - Noon

Leonard Robert 7026 187th Ave SW Rochester, WA 98579

SWIS S/B/L ADDRESS & LEGAL DESCRIPTION & CK DIGIT

6.004-1-48.4 044200 Address: 832 Hughes Rd

Town of: Freedom

School: Yorkshire/pioneer

NYS Tax & Finance School District Code:

134.000

100.00

134.000

210 - 1 Family Res

Parcel Acreage: 4.15 Account No. 0988 **Bank Code** 017

Estimated State Aid:

CNTY 19,991,024

TOWN 101,000

PROPERTY TAXPAYER'S BILL OF RIGHTS

The Total Assessed Value of this property is:

The Uniform Percentage of Value used to establish assessments in your municipality was:

The assessor estimates the Full Market Value of this property as of July 1, 2012 was:

If you feel your assessment is too high, you have the right to seek a reduction in the future. For further information, please talk to your assessor or go to www.cattco.org/real_property. Please note that the period for filing complaints

on the above assessment has passed.

Exemption	Value Tax Purpose	Full Value Estimate	Exemption	Value	Tax Purpose	Full Value Estimate

PROPERTY TAXES			% Change From	Taxable Assessed Value or Units	Rates per \$1000	
Taxing Purpose		Total Tax Levy	Prior Year		or per Unit	Tax Amount
County Tax - 2014		974,852	6.0	134,000.00	8.311893	1,113.79
Medicaid		572,071	-1.1	134,000.00	4.877657	653.61
Town Tax - 2014		470,669	0.5	134,000.00	4.008312	537.11
Arcade Fire	TOTAL	51,819	8.6	134,000.00	.610259	81.77
If 65 or over, and this is your primary residence, you may be						
eligible for a Sr. Citizen exemption. You must apply by 3/1.						
For more information, call your assessor at 716/492-0961						

Property description(s): 23 06 03

Freedom

Yorkshire/pioneer

832 Hughes Rd

Ff 255.00

PENALTY SCHEDULE	Penalty/Interest	Amount	Total Due
Due By: 01/31/2014	0.00	2,386.28	2,386.28
02/28/2014	23.86	2,386.28	2,410.14
03/31/2014	47.73	2,386.28	2,434.01

TOTAL TAXES DUE

\$2,386.28

000723

Apply For Third Party Notification By: 12/15/2014

CHECK BOX [] AND RETURN ENTIRE BILL FOR RECEIPT

2014 TOWN & COUNTY TAXES RECEIVER'S STUB

Pay By: 01/31/2014 0.00 2,386,28 2,386,28 02/28/2014 23.86 2,386.28 2,410.14 03/31/2014 47.73 2,386.28 2,434.01

044200 6.004-1-48.4 Bank Code 017

Bill No.

TOTAL TAXES DUE \$2,386.28

Leonard Robert 7026 187th Ave SW Rochester, WA 98579

Town of:

School:

Property Address:



* For Fiscal Year 01/01/2014 to 12/31/2014

* Warrant Date 12/11/2013

Bill No. Sequence No.

000745 1269

Page No.

1 of 1

MAKE CHECKS PAYABLE TO:

Freedom Tax Collector 1188 Eagle Street POB 89 Sandusky, NY 14133

716-492-0961 ext 1

TO PAY IN PERSON

1188 Eagle St Mon 9:00AM-1PM

Wed 1-4PM (Jan only)

Thurs 1-4PM (Jan only) & 6-9PM

Fri 9:00AM-1PM Sat 9:00AM - Noon

Lund Clifford D Lund Stacey R PO Box 162 Sandusky, NY 14133 SWIS S/B/L ADDRESS & LEGAL DESCRIPTION & CK DIGIT

14.005-1-55 044200

Address: 11461 Mutton Hollow Rd

Town of: Freedom

School: Yorkshire/pioneer

NYS Tax & Finance School District Code:

103,100

100.00

103,100

210 - 1 Family Res Roll Sect. 1 **Parcel Dimensions:** 155.00 X 270.00

Account No. 0355 **Bank Code** 017

Estimated State Aid:

CNTY 19,991,024

TOWN 101,000

PROPERTY TAXPAYER'S BILL OF RIGHTS

The Total Assessed Value of this property is:

The Uniform Percentage of Value used to establish assessments in your municipality was: The assessor estimates the Full Market Value of this property as of July 1, 2012 was:

If you feel your assessment is too high, you have the right to seek a reduction in the future. For further information, please talk to your assessor or go to www.cattco.org/real_property. Please note that the period for filing complaints

on the above assessment has passed.

For more information, call your assessor at 716/492-0961

Value Tax Purpose Full Value Estimate Value Exemption Exemption Tax Purpose Full Value Estimate

PROPERTY TAXES Taxing Purpose		Total Tax Levy	% Change From <u>Prior Year</u>	Taxable Assessed Value or Units	Rates per \$1000 or per Unit	Tax Amount
County Tax - 2014		974,852	6.0	103,100.00	8.311893	856.96
Medicaid		572,071	-1.1	103,100.00	4.877657	502.89
Town Tax - 2014		470,669	0.5	103,100.00	4.008312	413.26
Arcade Fire T	TOTAL	51,819	8.6	103,100.00	.610259	62.92
If 65 or over, and this is your primary residence, you may be						
eligible for a Sr. Citizen	exemption. Y	ou must apply by 3/1.				

Property description(s): 38 06 03

PENALTY SCHEDULE	Penaity/Interest	<u>Amount</u>	Total Due
Due By: 01/31/2014	0.00	1,836.03	1,836.03
02/28/2014	18.36	1,836.03	1,854.39
03/31/2014	36.72	1,836.03	1,872.75

TOTAL TAXES DUE

\$1,836.03

\$1,836.03

Apply For Third Party Notification By: 12/15/2014

CHECK BOX [] AND RETURN ENTIRE BILL FOR RECEIPT

Bill No. 000745 2014 TOWN & COUNTY TAXES 044200 14.005-1-55 RECEIVER'S STUB Town of: Freedom Pay By: 01/31/2014 Bank Code 017 0.00 1.836.03 1.836.03 School: Yorkshire/pioneer 02/28/2014 18.36 1,836.03 1,854.39 Property Address: TOTAL TAXES DUE 11461 Mutton Hollow Rd 03/31/2014 1,836.03 1,872.75 36.72

Lund Clifford D Lund Stacey R PO Box 162 Sandusky, NY 14133



* For Fiscal Year 01/01/2014 to 12/31/2014

* Warrant Date 12/11/2013

Bill No. Sequence No.

000764 1270

Page No. 1 of 1

MAKE CHECKS PAYABLE TO:

Freedom Tax Collector 1188 Eagle Street POB 89 Sandusky, NY 14133

716-492-0961 ext 1

Exemption

TO PAY IN PERSON

1188 Eagle St Mon 9:00AM-1PM Wed 1-4PM (Jan only)

Thurs 1-4PM (Jan only) & 6-9PM

Fri 9:00AM-1PM Sat 9:00AM - Noon Town of: School:

044200

Address:

Yorkshire/pioneer

6.003-3-3.2

Freedom

NYS Tax & Finance School District Code:

11826 Sparks Rd

SWIS S/B/L ADDRESS & LEGAL DESCRIPTION & CK DIGIT

210 - 1 Family Res Roll Sect. 1

Parcel Acreage: 4.88 Account No. 0755 017

Bank Code

Estimated State Aid:

CNTY 19,991,024

TOWN 101,000

Martin Robert A Martin Donna J

11826 Sparks Rd Bx 173 Freedom, NY 14065

PROPERTY TAXPAYER'S BILL OF RIGHTS

The Total Assessed Value of this property is:

The Uniform Percentage of Value used to establish assessments in your municipality was: The assessor estimates the Full Market Value of this property as of July 1, 2012 was:

If you feel your assessment is too high, you have the right to seek a reduction in the future. For further information, please talk to your assessor or go to www.cattco.org/real_property. Please note that the period for filing complaints

Full Value Estimate

on the above assessment has passed.

For more information, call your assessor at 716/492-0961

Value

Tax Purpose

Exemption

Value Tax Purpose

130,000

100.00

130,000

Full Value Estimate

PROPERTY TAX Taxing Purpose	ŒS.	Total Tax Levy	% Change From <u>Prior Year</u>	Taxable Assessed Value or Units	Rates per \$1000 or per Unit	Tax Amount
County Tax - 2014		974,852	6.0	130,000.00	8.311893	1,080.55
Medicaid		572,071	-1.1	130,000.00	4.877657	634.10
Town Tax - 2014		470,669	0.5	130,000.00	4.008312	521.08
Arcade Fire	TOTAL	51,819	8.6	130,000.00	.610259	79.33
If 65 or over, and the	his is your prima	ry residence, you may be				
eligible for a Sr. Ci	tizen exemption.	You must apply by 3/1.				

Property description(s): 40 06 03

Penaity/Interest	Amount	<u> 1 otai Due</u>
0.00	2,315.06	2,315.06
23.15	2,315.06	2,338.21
46.30	2,315.06	2,361.36
	0.00 23.15	0.00 2,315.06 23.15 2,315.06

TOTAL TAXES DUE

\$2,315.06

Apply For Third Party Notification By: 12/15/2014

CHECK BOX [] AND RETURN ENTIRE BILL FOR RECEIPT

Bill No. 000764 2014 TOWN & COUNTY TAXES 044200 RECEIVER'S STUB 6.003-3-3.2 Town of: Freedom Pay By: 01/31/2014 Bank Code 017 0.00 2,315.06 2,315.06 School: Yorkshire/pioneer 02/28/2014 23.15 2,315.06 2,338.21 Property Address: TOTAL TAXES DUE 11826 Sparks Rd 03/31/2014 46.30 2,361.36 2.315.06 \$2,315.06

Martin Robert A Martin Donna J 11826 Sparks Rd Bx 173 Freedom, NY 14065



* For Fiscal Year 01/01/2014 to 12/31/2014

* Warrant Date 12/11/2013

Bill No. Sequence No.

000765 1271

Page No.

1 of 1

MAKE CHECKS PAYABLE TO:

Freedom Tax Collector

Sandusky, NY 14133

716-492-0961 ext 1

1188 Eagle Street POB 89

TO PAY IN PERSON 1188 Eagle St Mon 9:00AM-1PM

Wed 1-4PM (Jan only)

Thurs 1-4PM (Jan only) & 6-9PM

Fri 9:00AM-1PM Sat 9:00AM - Noon

Martin Robert A Martin Donna J 173 Sparks Rd

Freedom, NY 14065

SWIS S/B/L ADDRESS & LEGAL DESCRIPTION & CK DIGIT

6.003-3-3.6 044200

Address: Sparks Rd (Off)

Town of: Freedom

School: Yorkshire/pioneer

NYS Tax & Finance School District Code:

314 - Rural vac<10 Roll Sect. 1

Parcel Acreage: 6.44 Account No. 1112 **Bank Code** 017

Estimated State Aid:

CNTY 19,991,024

TOWN 101,000

PROPERTY TAXPAYER'S BILL OF RIGHTS

The Total Assessed Value of this property is:

10,700 The Uniform Percentage of Value used to establish assessments in your municipality was: 100.00 The assessor estimates the Full Market Value of this property as of July 1, 2012 was: 10,700

If you feel your assessment is too high, you have the right to seek a reduction in the future. For further information, please talk to your assessor or go to www.cattco.org/real_property. Please note that the period for filing complaints

on the above assessment has passed.

For more information, call your assessor at 716/492-0961

Value Tax Purpose Full Value Estimate Value Exemption Exemption Tax Purpose Full Value Estimate

PROPERTY TAXES <u>Taxing Purpose</u>	<u>S</u>	Total Tax Levy	% Change From <u>Prior Year</u>	Taxable Assessed Value or Units	Rates per \$1000 or per Unit	Tax Amount
County Tax - 2014		974,852	6.0	10,700.00	8.311893	88.94
Medicaid		572,071	-1.1	10,700.00	4.877657	52.19
Town Tax - 2014		470,669	0.5	10,700.00	4.008312	42.89
Arcade Fire	TOTAL	51,819	8.6	10,700.00	.610259	6.53
If 65 or over, and this	is your prima	ry residence, you may be				
eligible for a Sr. Citiz	en exemption.	You must apply by 3/1.				

Property description(s): 40 06 03

PENALTY SCHEDULE	renaity/interest	Amount	10tal Due
Due By: 01/31/2014	0.00	190.55	190.55
02/28/2014	1.91	190.55	192.46
03/31/2014	3.81	190.55	194.36

TOTAL TAXES DUE

\$190.55

Apply For Third Party Notification By: 12/15/2014

CHECK BOX [] AND RETURN ENTIRE BILL FOR RECEIPT

Bill No. 000765 2014 TOWN & COUNTY TAXES 044200 RECEIVER'S STUB 6.003-3-3.6 Town of: Freedom Pay By: 01/31/2014 Bank Code 017 0.00 190.55 190.55 School: Yorkshire/pioneer 02/28/2014 1.91 190.55 192.46 Property Address: Sparks Rd (Off) TOTAL TAXES DUE 03/31/2014 3.81 190.55 194.36 \$190.55

Martin Robert A Martin Donna J 173 Sparks Rd Freedom, NY 14065



* For Fiscal Year 01/01/2014 to 12/31/2014

* Warrant Date 12/11/2013

Bill No. Sequence No.

000768

Page No.

1272 1 of 1

MAKE CHECKS PAYABLE TO:

Freedom Tax Collector 1188 Eagle Street POB 89 Sandusky, NY 14133

716-492-0961 ext 1

TO PAY IN PERSON

1188 Eagle St Mon 9:00AM-1PM Wed 1-4PM (Jan only)

Thurs 1-4PM (Jan only) & 6-9PM

Fri 9:00AM-1PM Sat 9:00AM - Noon

Mason Daniel 1824 Edmunds Rd Freedom, NY 14065

SWIS S/B/L ADDRESS & LEGAL DESCRIPTION & CK DIGIT

13.004-1-6.5 044200

Address: 1824 Edmunds Rd

Town of: Freedom

School: Yorkshire/pioneer

NYS Tax & Finance School District Code:

210 - 1 Family Res Roll Sect. 1

Parcel Acreage: 9.10

200,800

100.00

200,800

1189 Account No. **Bank Code** 017

Estimated State Aid:

CNTY 19,991,024

TOWN 101,000

PROPERTY TAXPAYER'S BILL OF RIGHTS

The Total Assessed Value of this property is:

For more information, call your assessor at 716/492-0961

The Uniform Percentage of Value used to establish assessments in your municipality was:

The assessor estimates the Full Market Value of this property as of July 1, 2012 was:

If you feel your assessment is too high, you have the right to seek a reduction in the future. For further information, please talk to your assessor or go to www.cattco.org/real_property. Please note that the period for filing complaints on the above assessment has passed.

Value Tax Purpose Full Value Estimate Value Exemption Exemption Tax Purpose Full Value Estimate

PROPERTY TAXE	<u>ES</u>		% Change From	Taxable Assessed Value or Units	Rates per \$1000	
Taxing Purpose		Total Tax Levy	Prior Year		or per Unit	Tax Amount
County Tax - 2014		974,852	6.0	200,800.00	8.311893	1,669.03
Medicaid		572,071	-1.1	200,800.00	4.877657	979.43
Town Tax - 2014		470,669	0.5	200,800.00	4.008312	804.87
Arcade Fire	TOTAL	51,819	8.6	200,800.00	.610259	122.54
If 65 or over, and this is your primary residence, you may be						
eligible for a Sr. Citi	zen exemption.	You must apply by 3/1.				

Property description(s): 12/13 06 04

Penalty/Interest	Amount	<u> 1 otai Due</u>
0.00	3,575.87	3,575.87
35.76	3,575.87	3,611.63
71.52	3,575.87	3,647.39
	0.00 35.76	0.00 3,575.87 35.76 3,575.87

TOTAL TAXES DUE

\$3,575.87

Apply For Third Party Notification By: 12/15/2014

CHECK BOX [] AND RETURN ENTIRE BILL FOR RECEIPT

Bill No. 000768 2014 TOWN & COUNTY TAXES 044200 13.004-1-6.5 RECEIVER'S STUB Town of: Freedom Pay By: 01/31/2014 Bank Code 017 0.00 3,575.87 3,575.87 School: Yorkshire/pioneer 02/28/2014 35.76 3,575.87 3,611.63 Property Address: 1824 Edmunds Rd TOTAL TAXES DUE 03/31/2014 71.52 3,575.87 3,647.39 \$3,575.87

Mason Daniel 1824 Edmunds Rd Freedom, NY 14065



* For Fiscal Year 01/01/2014 to 12/31/2014

* Warrant Date 12/11/2013

Bill No. Sequence No.

000785

1273

Page No. 1 of 1 SWIS S/B/L ADDRESS & LEGAL DESCRIPTION & CK DIGIT

MAKE CHECKS PAYABLE TO:

Freedom Tax Collector 1188 Eagle Street POB 89 Sandusky, NY 14133

716-492-0961 ext 1

TO PAY IN PERSON

1188 Eagle St Mon 9:00AM-1PM Wed 1-4PM (Jan only)

Thurs 1-4PM (Jan only) & 6-9PM

Fri 9:00AM-1PM Sat 9:00AM - Noon Address: 11668 Rte 98 Town of: Freedom

044200

School: Yorkshire/pioneer

6.003-2-20

NYS Tax & Finance School District Code:

120,300

100.00

120,300

210 - 1 Family Res Roll Sect. 1 **Parcel Dimensions:** 200.00 X 320.00

Account No. 0557 **Bank Code** 017

Estimated State Aid:

CNTY 19,991,024

TOWN 101,000

PROPERTY TAXPAYER'S BILL OF RIGHTS

McElhenv Michael J

Freedom, NY 14065

Elizabeth Bigelow 11668 Rt 98

The Total Assessed Value of this property is:

For more information, call your assessor at 716/492-0961

The Uniform Percentage of Value used to establish assessments in your municipality was:

The assessor estimates the Full Market Value of this property as of July 1, 2012 was:

If you feel your assessment is too high, you have the right to seek a reduction in the future. For further information, please talk to your assessor or go to www.cattco.org/real_property. Please note that the period for filing complaints on the above assessment has passed.

Value Tax Purpose Full Value Estimate Value Exemption Exemption Tax Purpose Full Value Estimate

PROPERTY TAX	KES		% Change From	Taxable Assessed Value or Units	Rates per \$1000		
Taxing Purpose		Total Tax Levy	Prior Year	Tunus Tabbesseu Vunue of China	or per Unit	Tax Amount	
County Tax - 2014	ļ	974,852	6.0	120,300.00	8.311893	999.92	
Medicaid		572,071	-1.1	120,300.00	4.877657	586.78	
Town Tax - 2014		470,669	0.5	120,300.00	4.008312	482.20	
Arcade Fire	TOTAL	51,819	8.6	120,300.00	.610259	73.41	
Light	TOTAL	2,500	0.0	120,300.00	.245637	29.55	
If 65 or over, and this is your primary residence, you may be							
eligible for a Sr. Citizen exemption. You must apply by 3/1.							

Property description(s): 07 06 04

PENALTY SCHEDULE	Penaity/Interest	<u>Amount</u>	Total Due
Due By: 01/31/2014	0.00	2,171.86	2,171.86
02/28/2014	21.72	2,171.86	2,193.58
03/31/2014	43.44	2,171.86	2,215.30

TOTAL TAXES DUE

\$2,171.86

Apply For Third Party Notification By: 12/15/2014

CHECK BOX [] AND RETURN ENTIRE BILL FOR RECEIPT

Bill No. 000785 2014 TOWN & COUNTY TAXES 044200 RECEIVER'S STUB 6.003-2-20 Town of: Freedom Pay By: 01/31/2014 Bank Code 017 0.00 2.171.86 2.171.86 School: Yorkshire/pioneer 02/28/2014 21.72 2,171.86 2,193.58 Property Address: 11668 Rte 98 TOTAL TAXES DUE 03/31/2014 2,215.30 43.44 2.171.86 \$2,171.86

McElheny Michael J Elizabeth Bigelow 11668 Rt 98 Freedom, NY 14065



* For Fiscal Year 01/01/2014 to 12/31/2014

* Warrant Date 12/11/2013

Bill No. Sequence No.

000786

Page No.

1274

1 of 1

MAKE CHECKS PAYABLE TO:

Freedom Tax Collector 1188 Eagle Street POB 89 Sandusky, NY 14133

716-492-0961 ext 1

TO PAY IN PERSON

1188 Eagle St Mon 9:00AM-1PM Wed 1-4PM (Jan only)

Thurs 1-4PM (Jan only) & 6-9PM

Fri 9:00AM-1PM

Sat 9:00AM - Noon

Mcfarland Robert M 11535 Hughes Rd Arcade, NY 14009

SWIS S/B/L ADDRESS & LEGAL DESCRIPTION & CK DIGIT

6.004-1-46.3 044200

Address: 11535 Hughes Rd

Town of: Freedom

School: Yorkshire/pioneer

NYS Tax & Finance School District Code:

142,000

100.00

142,000

210 - 1 Family Res Roll Sect. 1 2.60

Parcel Acreage: Account No. 0963 **Bank Code** 017

Estimated State Aid:

CNTY 19,991,024

TOWN 101,000

PROPERTY TAXPAYER'S BILL OF RIGHTS

The Total Assessed Value of this property is:

The Uniform Percentage of Value used to establish assessments in your municipality was:

The assessor estimates the Full Market Value of this property as of July 1, 2012 was:

If you feel your assessment is too high, you have the right to seek a reduction in the future. For further information, please talk to your assessor or go to www.cattco.org/real_property. Please note that the period for filing complaints on the above assessment has passed.

For more information, call your assessor at 716/492-0961

Value Tax Purpose Full Value Estimate Value Exemption Exemption Tax Purpose Full Value Estimate 20,000 COUNTY/TOWN Cvet C/t 20,000

PROPERTY TAX	ES		% Change From	Taxable Assessed Value or Units	Rates per \$1000		
Taxing Purpose		Total Tax Levy	Prior Year		or per Unit	Tax Amount	
County Tax - 2014		974,852	6.0	122,000.00	8.311893	1,014.05	
Medicaid		572,071	-1.1	122,000.00	4.877657	595.07	
Town Tax - 2014		470,669	0.5	122,000.00	4.008312	489.01	
Arcade Fire	TOTAL	51,819	8.6	142,000.00	.610259	86.66	
If 65 or over, and this is your primary residence, you may be							
eligible for a Sr. Citizen exemption. You must apply by 3/1.							

Property description(s): 22 06 03

Penaity/Interest	Amount	<u> 1 otai Due</u>
0.00	2,184.79	2,184.79
21.85	2,184.79	2,206.64
43.70	2,184.79	2,228.49
	21.85	0.00 2,184.79 21.85 2,184.79

TOTAL TAXES DUE

\$2,184.79

Apply For Third Party Notification By: 12/15/2014

CHECK BOX [] AND RETURN ENTIRE BILL FOR RECEIPT

Bill No. 000786 2014 TOWN & COUNTY TAXES 044200 6.004-1-46.3 RECEIVER'S STUB Freedom Town of: Pay By: 01/31/2014 Bank Code 017 0.00 2.184.79 2.184.79 School: Yorkshire/pioneer 02/28/2014 21.85 2,184.79 2,206.64 Property Address: TOTAL TAXES DUE 11535 Hughes Rd 03/31/2014 43.70 2,184.79 2.228.49 \$2,184.79

Mcfarland Robert M 11535 Hughes Rd Arcade, NY 14009



* For Fiscal Year 01/01/2014 to 12/31/2014

* Warrant Date 12/11/2013

Bill No. Sequence No.

000809

Page No.

1275 1 of 1

MAKE CHECKS PAYABLE TO:

Freedom Tax Collector 1188 Eagle Street POB 89 Sandusky, NY 14133

716-492-0961 ext 1

TO PAY IN PERSON

1188 Eagle St Mon 9:00AM-1PM Wed 1-4PM (Jan only)

Thurs 1-4PM (Jan only) & 6-9PM

Fri 9:00AM-1PM Sat 9:00AM - Noon

Metz Charles L Jr Metz Dawn M 29 Dow Rd Freedom, NY 14065

SWIS S/B/L ADDRESS & LEGAL DESCRIPTION & CK DIGIT

14.002-2-5 044200 Address: 29 Dow Rd Town of: Freedom

Yorkshire/pioneer School:

NYS Tax & Finance School District Code:

108,800

100.00

108,800

210 - 1 Family Res Roll Sect. 1 **Parcel Dimensions:** 210.00 X 185.00

Account No. 0233 **Bank Code** 017

Estimated State Aid:

CNTY 19,991,024

TOWN 101,000

PROPERTY TAXPAYER'S BILL OF RIGHTS

The Total Assessed Value of this property is:

The Uniform Percentage of Value used to establish assessments in your municipality was: The assessor estimates the Full Market Value of this property as of July 1, 2012 was:

If you feel your assessment is too high, you have the right to seek a reduction in the future. For further information, please talk to your assessor or go to www.cattco.org/real_property. Please note that the period for filing complaints

on the above assessment has passed.

Exemption	Value	Tax Purpose	Full Value Estimate	Exemption	Value	Tax Purpose	Full Value Estimate
Exchiption	v aruc	Tux Turpose	I dii value Estillate	Excliption	v aruc	Tax Turpose	Tull value Estillate

PROPERTY TAXES	<u>S</u>		% Change From	Taxable Assessed Value or Units	Rates per \$1000		
Taxing Purpose		Total Tax Levy	Prior Year		or per Unit	Tax Amount	
County Tax - 2014		974,852	6.0	108,800.00	8.311893	904.33	
Medicaid		572,071	-1.1	108,800.00	4.877657	530.69	
Town Tax - 2014		470,669	0.5	108,800.00	4.008312	436.10	
Arcade Fire	TOTAL	51,819	8.6	108,800.00	.610259	66.40	
If 65 or over, and this is your primary residence, you may be							
eligible for a Sr. Citizen exemption. You must apply by 3/1.							
For more information, call your assessor at 716/492-0961							

Property description(s): 05 06 03

renaity/interest	Amount	Total Due
0.00	1,937.52	1,937.52
19.38	1,937.52	1,956.90
38.75	1,937.52	1,976.27
	0.00 19.38	0.00 1,937.52 19.38 1,937.52

TOTAL TAXES DUE

\$1,937.52

Apply For Third Party Notification By: 12/15/2014

CHECK BOX [] AND RETURN ENTIRE BILL FOR RECEIPT

Bill No. 000809 2014 TOWN & COUNTY TAXES 044200 RECEIVER'S STUB 14.002-2-5 Town of: Freedom Pay By: 01/31/2014 Bank Code 017 0.00 1.937.52 1.937.52 School: Yorkshire/pioneer 02/28/2014 19.38 1,937.52 1,956.90 Property Address: 29 Dow Rd TOTAL TAXES DUE 03/31/2014 38.75 1,937.52 1,976.27 \$1,937.52

Metz Charles L Jr Metz Dawn M 29 Dow Rd Freedom, NY 14065



* For Fiscal Year 01/01/2014 to 12/31/2014

* Warrant Date 12/11/2013

Bill No. Sequence No.

000811 1276

Page No.

1276 1 of 1

MAKE CHECKS PAYABLE TO:

Freedom Tax Collector 1188 Eagle Street POB 89 Sandusky, NY 14133

716-492-0961 ext 1

TO PAY IN PERSON

1188 Eagle St Mon 9:00AM-1PM Wed 1-4PM (Jan only)

Thurs 1-4PM (Jan only) & 6-9PM

Fri 9:00AM-1PM Sat 9:00AM - Noon

Meyers Daniel J 2343 Fisher Blake Rd Freedom, NY 14065

SWIS S/B/L ADDRESS & LEGAL DESCRIPTION & CK DIGIT

044200 13.004-1-28

Address: 2343 Fisher Blake Rd

Town of: Freedom

School: Yorkshire/pioneer

NYS Tax & Finance School District Code:

99,900

100.00

99,900

210 - 1 Family Res Roll Sect. 1

Parcel Acreage: 1.89 Account No. 0731 Bank Code 017

Estimated State Aid:

CNTY 19,991,024

TOWN 101,000

PROPERTY TAXPAYER'S BILL OF RIGHTS

The Total Assessed Value of this property is:

The **Uniform Percentage of Value** used to establish assessments in your municipality was:

The assessor estimates the **Full Market Value** of this property **as of July 1, 2012 was:**

If you feel your assessment is too high, you have the right to seek a reduction in the future. For further information, please talk to your assessor or go to www.cattco.org/real_property. Please note that the period for filing complaints

on the above assessment has passed.

Exemption	Value	Tax Purpose	Full Value Estimate	Exemption	Value	Tax Purpose	Full Value Estimate
Exchiption	v aruc	Tux Turpose	I dii value Estillate	Excliption	v aruc	Tax Turpose	Tull value Estillate

PROPERTY TAXES Taxing Purpose		Total Tax Levy	% Change From <u>Prior Year</u>	Taxable Assessed Value or Units	Rates per \$1000 or per Unit	Tax Amount	
County Tax - 2014		974,852	6.0	99,900.00	8.311893	830.36	
Medicaid		572,071	-1.1	99,900.00	4.877657	487.28	
Town Tax - 2014		470,669	0.5	99,900.00	4.008312	400.43	
Delevan Fire	TOTAL	9,000	0.0	99,900.00	.386094	38.57	
If 65 or over, and this is your primary residence, you may be							
eligible for a Sr. Citizen exemption. You must apply by 3/1.							
For more information, call your assessor at 716/492-0961							

Property description(s): 20 06 04

renaity/interest	Amount	1 otai Due
0.00	1,756.64	1,756.64
17.57	1,756.64	1,774.21
35.13	1,756.64	1,791.77
	0.00 17.57	0.00 1,756.64 17.57 1,756.64

TOTAL TAXES DUE

\$1,756.64

Apply For Third Party Notification By: 12/15/2014

Taxes paid by _____CA CH

CHECK BOX [] AND RETURN ENTIRE BILL FOR RECEIPT

Bill No. 000811 2014 TOWN & COUNTY TAXES 044200 13.004-1-28 RECEIVER'S STUB Town of: Freedom Pay By: 01/31/2014 Bank Code 017 0.00 1.756.64 1.756.64 School: Yorkshire/pioneer 02/28/2014 17.57 1,756.64 1,774.21 Property Address: 2343 Fisher Blake Rd TOTAL TAXES DUE 03/31/2014 35.13 1,756.64 1,791.77 \$1,756.64

Meyers Daniel J 2343 Fisher Blake Rd Freedom, NY 14065



* For Fiscal Year 01/01/2014 to 12/31/2014

* Warrant Date 12/11/2013

Bill No. Sequence No.

000814 1277

Page No. 1 of 1

MAKE CHECKS PAYABLE TO:

Freedom Tax Collector 1188 Eagle Street POB 89 Sandusky, NY 14133

716-492-0961 ext 1

TO PAY IN PERSON

Thurs 1-4PM (Jan only) & 6-9PM

Wed 1-4PM (Jan only)

Fri 9:00AM-1PM

Sat 9:00AM - Noon

1188 Eagle St Mon 9:00AM-1PM

13.004-1-12 044200

Address:

10728 Marble Springs Rd

Town of: Freedom

School: Yorkshire/pioneer

NYS Tax & Finance School District Code:

210,000

SWIS S/B/L ADDRESS & LEGAL DESCRIPTION & CK DIGIT

240 - Rural res

Roll Sect. 1

Parcel Acreage:

10.00

Account No. 0480

Bank Code 017

Estimated State Aid:

CNTY 19,991,024

TOWN 101,000

PROPERTY TAXPAYER'S BILL OF RIGHTS

Miles Michael E

10728 Marble Springs Rd Delevan, NY 14042

The Total Assessed Value of this property is:

210,000 The Uniform Percentage of Value used to establish assessments in your municipality was: 100.00 The assessor estimates the Full Market Value of this property as of July 1, 2012 was:

If you feel your assessment is too high, you have the right to seek a reduction in the future. For further information, please talk to your assessor or go to www.cattco.org/real_property. Please note that the period for filing complaints

on the above assessment has passed.

For more information, call your assessor at 716/492-0961

Value Tax Purpose Full Value Estimate Value Exemption Exemption Tax Purpose Full Value Estimate

PROPERTY TAXES Taxing Purpose		Total Tax Levy	% Change From <u>Prior Year</u>	Taxable Assessed Value or Units	Rates per \$1000 or per Unit	Tax Amount	
County Tax - 2014		974,852	6.0	210,000.00	8.311893	1,745.50	
Medicaid		572,071	-1.1	210,000.00	4.877657	1,024.31	
Town Tax - 2014		470,669	0.5	210,000.00	4.008312	841.75	
Delevan Fire	TOTAL	9,000	0.0	210,000.00	.386094	81.08	
If 65 or over, and this is your primary residence, you may be							
eligible for a Sr. Citizen exemption. You must apply by 3/1.							

Property description(s): 19 06 03

PENALTY SCHEDULE	Penaity/Interest	<u>Amount</u>	Total Due
Due By: 01/31/2014	0.00	3,692.64	3,692.64
02/28/2014	36.93	3,692.64	3,729.57
03/31/2014	73.85	3,692.64	3,766.49

TOTAL TAXES DUE

\$3,692.64

000814

\$3,692.64

Apply For Third Party Notification By: 12/15/2014

10728 Marble Springs Rd

3,766.49

CHECK BOX [] AND RETURN ENTIRE BILL FOR RECEIPT

Bill No. 2014 TOWN & COUNTY TAXES 044200 13.004-1-12 RECEIVER'S STUB Freedom Pay By: 01/31/2014 Bank Code 017 0.00 3,692,64 3,692,64 Yorkshire/pioneer 02/28/2014 36.93 3,692.64 3,729.57 TOTAL TAXES DUE

73.85

03/31/2014

Miles Michael E 10728 Marble Springs Rd Delevan, NY 14042

Town of:

School:

Property Address:



3,692.64

* For Fiscal Year 01/01/2014 to 12/31/2014

* Warrant Date 12/11/2013

Bill No. Sequence No.

000825

Page No.

1278 1 of 1

MAKE CHECKS PAYABLE TO:

Freedom Tax Collector 1188 Eagle Street POB 89 Sandusky, NY 14133

716-492-0961 ext 1

TO PAY IN PERSON

1188 Eagle St Mon 9:00AM-1PM Wed 1-4PM (Jan only)

Thurs 1-4PM (Jan only) & 6-9PM

Fri 9:00AM-1PM Sat 9:00AM - Noon

Miller Samuel J Jr Miller Bonnie 11457 Nys Rte 98 Freedom, NY 14065

SWIS S/B/L ADDRESS & LEGAL DESCRIPTION & CK DIGIT

14.005-2-1 044200 Address: 11457 Rte 98 Town of: Freedom

School: Yorkshire/pioneer

NYS Tax & Finance School District Code:

74,200

100.00

74,200

210 - 1 Family Res Roll Sect. 1 **Parcel Dimensions:** 119.00 X 202.00

Account No. 0490 **Bank Code** 017

Estimated State Aid:

CNTY 19,991,024

TOWN 101,000

PROPERTY TAXPAYER'S BILL OF RIGHTS

The Total Assessed Value of this property is: The Uniform Percentage of Value used to establish assessments in your municipality was:

The assessor estimates the Full Market Value of this property as of July 1, 2012 was:

If you feel your assessment is too high, you have the right to seek a reduction in the future. For further information, please talk to your assessor or go to www.cattco.org/real_property. Please note that the period for filing complaints

on the above assessment has passed.

For more information, call your assessor at 716/492-0961

Exemption	Value	Tax Purpose	Full Value Estimate	Exemption	Value	Tax Purpose	Full Value Estimate
Exchiption	v aruc	Tux Turpose	I dii value Estillate	Excliption	v aruc	Tax Turpose	Tull value Estillate

PROPERTY TAX	KES		% Change From	Taxable Assessed Value or Units	Rates per \$1000	
Taxing Purpose		Total Tax Levy	Prior Year		or per Unit	Tax Amount
County Tax - 2014	ļ	974,852	6.0	74,200.00	8.311893	616.74
Medicaid		572,071	-1.1	74,200.00	4.877657	361.92
Town Tax - 2014		470,669	0.5	74,200.00	4.008312	297.42
Arcade Fire	TOTAL	51,819	8.6	74,200.00	.610259	45.28
Light	TOTAL	2,500	0.0	74,200.00	.245637	18.23
If 65 or over, and t	his is your prima	ry residence, you may be				
eligible for a Sr. C	itizen exemption.	You must apply by 3/1.				

Property description(s): 38 06 03

PENALTY SCHEDULE	renaity/interest	Amount	1 otal Due
Due By: 01/31/2014	0.00	1,339.59	1,339.59
02/28/2014	13.40	1,339.59	1,352.99
03/31/2014	26.79	1,339.59	1,366.38

TOTAL TAXES DUE

\$1,339.59

Apply For Third Party Notification By: 12/15/2014

CHECK BOX [] AND RETURN ENTIRE BILL FOR RECEIPT

Bill No. 000825 2014 TOWN & COUNTY TAXES 044200 RECEIVER'S STUB 14.005-2-1 Town of: Freedom Pay By: 01/31/2014 Bank Code 017 0.00 1.339.59 1.339.59 School: Yorkshire/pioneer 02/28/2014 13.40 1,339.59 1,352.99 Property Address: 11457 Rte 98 TOTAL TAXES DUE 03/31/2014 26.79 1,339.59 1,366.38 \$1,339.59

Miller Samuel J Jr Miller Bonnie 11457 Nvs Rte 98 Freedom, NY 14065



* For Fiscal Year 01/01/2014 to 12/31/2014

* Warrant Date 12/11/2013

Bill No. Sequence No.

000863 1279

Page No. 1 of 1

MAKE CHECKS PAYABLE TO:

Freedom Tax Collector 1188 Eagle Street POB 89 Sandusky, NY 14133

716-492-0961 ext 1

TO PAY IN PERSON 1188 Eagle St Mon 9:00AM-1PM

Wed 1-4PM (Jan only)

Thurs 1-4PM (Jan only) & 6-9PM

Fri 9:00AM-1PM Sat 9:00AM - Noon

Morgan Robert

1200 Mutton Hollow Rd Arcade, NY 14009

SWIS S/B/L ADDRESS & LEGAL DESCRIPTION & CK DIGIT

6.003-3-4.8 044200

Address: 12000 Mutton Hollow Rd (Off)

Town of: Freedom

School: Yorkshire/pioneer

NYS Tax & Finance School District Code:

137.500

100.00

137.500

240 - Rural res Roll Sect. 1

Parcel Acreage: 30.50

Account No. 0925 **Bank Code** 017

Estimated State Aid:

CNTY 19,991,024

TOWN 101,000

PROPERTY TAXPAYER'S BILL OF RIGHTS

The Total Assessed Value of this property is:

The Uniform Percentage of Value used to establish assessments in your municipality was: The assessor estimates the Full Market Value of this property as of July 1, 2012 was:

If you feel your assessment is too high, you have the right to seek a reduction in the future. For further information, please talk to your assessor or go to www.cattco.org/real_property. Please note that the period for filing complaints

on the above assessment has passed.

Exemption	Value	Tax Purpose	Full Value Estimate	Exemption	Value	Tax Purpose	Full Value Estimate
Exchiption	v aruc	Tux Turpose	I dii value Estillate	Excliption	v aruc	Tax Turpose	Tull value Estillate

PROPERTY TAXES	<u>S</u>		% Change From	Taxable Assessed Value or Units	Rates per \$1000	
Taxing Purpose		Total Tax Levy	Prior Year	Tunus Tabbesseu Vuide 62 Cinus	or per Unit	Tax Amount
County Tax - 2014		974,852	6.0	137,500.00	8.311893	1,142.89
Medicaid		572,071	-1.1	137,500.00	4.877657	670.68
Town Tax - 2014		470,669	0.5	137,500.00	4.008312	551.14
Arcade Fire	TOTAL	51,819	8.6	137,500.00	.610259	83.91
If 65 or over, and this is your primary residence, you may be						
eligible for a Sr. Citizen exemption. You must apply by 3/1.						
For more information.	, call your asse	essor at 716/492-0961				

Property description(s): 39 06 03

Penaity/Interest	<u>Amount</u>	<u> 1 otai Due</u>
0.00	2,448.62	2,448.62
24.49	2,448.62	2,473.11
48.97	2,448.62	2,497.59
	0.00 24.49	0.00 2,448.62 24.49 2,448.62

TOTAL TAXES DUE

\$2,448.62

Apply For Third Party Notification By: 12/15/2014

CHECK BOX [] AND RETURN ENTIRE BILL FOR RECEIPT

Bill No. 000863 2014 TOWN & COUNTY TAXES 044200 RECEIVER'S STUB 6.003-3-4.8 Town of: Freedom Pay By: 01/31/2014 Bank Code 017 0.00 2,448.62 2,448.62 School: Yorkshire/pioneer 02/28/2014 24.49 2,448.62 2,473.11 Property Address: 12000 Mutton Hollow Rd (Off) TOTAL TAXES DUE 2,497.59 03/31/2014 48.97 2,448.62 \$2,448.62

Morgan Robert 1200 Mutton Hollow Rd Arcade, NY 14009



* For Fiscal Year 01/01/2014 to 12/31/2014

* Warrant Date 12/11/2013

Bill No. Sequence No.

000871 1280

Page No.

1280 1 of 1

MAKE CHECKS PAYABLE TO:

Freedom Tax Collector 1188 Eagle Street POB 89 Sandusky, NY 14133

716-492-0961 ext 1

TO PAY IN PERSON

1188 Eagle St Mon 9:00AM-1PM Wed 1-4PM (Jan only)

Thurs 1-4PM (Jan only) & 6-9PM

Fri 9:00AM-1PM Sat 9:00AM - Noon

Morse Thomas J Morse Laurie A 210 Freedom Rd Freedom, NY 14065

SWIS S/B/L ADDRESS & LEGAL DESCRIPTION & CK DIGIT

044200 14.002-2-15 Address: 210 Freedom Rd

Town of: Freedom

School: Yorkshire/pioneer

NYS Tax & Finance School District Code:

94,500

100.00

94,500

210 - 1 Family Res **Roll Sect.** 1 **Parcel Dimensions:** 200.00 X 160.00

Account No. 0086 **Bank Code** 017

Estimated State Aid:

CNTY 19,991,024

TOWN 101,000

PROPERTY TAXPAYER'S BILL OF RIGHTS

The Uniform Percentage of Volume used to establish

The Uniform Percentage of Value used to establish assessments in your municipality was:
The assessor estimates the Full Market Value of this property as of July 1, 2012 was:

If you feel your assessment is too high, you have the right to seek a reduction in the future. For further information, please talk to your assessor or go to www.cattco.org/real_property. Please note that the period for filing complaints

on the above assessment has passed.

For more information, call your assessor at 716/492-0961

<u>Exemption</u> <u>Value Tax Purpose</u> <u>Full Value Estimate</u> <u>Exemption</u> <u>Value Tax Purpose</u> <u>Full Value Estimate</u>

PROPERTY TAXE	E <u>S</u>		% Change From	Taxable Assessed Value or Units	Rates per \$1000	
Taxing Purpose		Total Tax Levy	Prior Year		or per Unit	Tax Amount
County Tax - 2014		974,852	6.0	94,500.00	8.311893	785.47
Medicaid		572,071	-1.1	94,500.00	4.877657	460.94
Town Tax - 2014		470,669	0.5	94,500.00	4.008312	378.79
Arcade Fire	TOTAL	51,819	8.6	94,500.00	.610259	57.67
If 65 or over, and this is your primary residence, you may be						
eligible for a Sr. Citi	izen exemption.	You must apply by 3/1.				

Property description(s): 05 06 03

Penaity/Interest	Amount	<u> 1 otai Due</u>
0.00	1,682.87	1,682.87
16.83	1,682.87	1,699.70
33.66	1,682.87	1,716.53
	0.00 16.83	0.00 1,682.87 16.83 1,682.87

TOTAL TAXES DUE

\$1,682.87

Apply For Third Party Notification By: 12/15/2014

Taxes paid by _____CA CF

CHECK BOX [] AND RETURN ENTIRE BILL FOR RECEIPT

Bill No. 000871 2014 TOWN & COUNTY TAXES 044200 14.002-2-15 RECEIVER'S STUB Town of: Freedom Pay By: 01/31/2014 Bank Code 017 0.00 1.682.87 1.682.87 School: Yorkshire/pioneer 02/28/2014 16.83 1,682.87 1,699.70 Property Address: 210 Freedom Rd TOTAL TAXES DUE 03/31/2014 1,682.87 1,716.53 33.66 \$1,682.87

Morse Thomas J Morse Laurie A 210 Freedom Rd Freedom, NY 14065



* For Fiscal Year 01/01/2014 to 12/31/2014

* Warrant Date 12/11/2013

Bill No. Sequence No.

000875

Page No. 1 of 1

1281

MAKE CHECKS PAYABLE TO:

Freedom Tax Collector 1188 Eagle Street POB 89 Sandusky, NY 14133

716-492-0961 ext 1

TO PAY IN PERSON 1188 Eagle St Mon 9:00AM-1PM Wed 1-4PM (Jan only)

Thurs 1-4PM (Jan only) & 6-9PM

Fri 9:00AM-1PM Sat 9:00AM - Noon

Muraco David L PO Box 214

Delevan, NY 14042-0214

SWIS S/B/L ADDRESS & LEGAL DESCRIPTION & CK DIGIT

14.003-1-27.7 044200 Address: 1418 Cross Rd Town of: Freedom

Yorkshire/pioneer School:

NYS Tax & Finance School District Code:

121,800

100.00

121,800

210 - 1 Family Res Roll Sect. 1 Parcel Acreage: 4.70

Account No. 1379 **Bank Code** 017

Estimated State Aid:

CNTY 19,991,024

TOWN 101,000

PROPERTY TAXPAYER'S BILL OF RIGHTS

The Total Assessed Value of this property is:

The Uniform Percentage of Value used to establish assessments in your municipality was: The assessor estimates the Full Market Value of this property as of July 1, 2012 was:

If you feel your assessment is too high, you have the right to seek a reduction in the future. For further information, please talk to your assessor or go to www.cattco.org/real_property. Please note that the period for filing complaints

on the above assessment has passed.

Exemption	Value	Tax Purpose	Full Value Estimate	Exemption	Value	Tax Purpose	Full Value Estimate
Exchiption	v aruc	Tux Turpose	I dii value Estillate	Excliption	v aruc	Tax Turpose	Tull value Estillate

PROPERTY TAXES Taxing Purpose	<u> </u>	Total Tax Levy	% Change From <u>Prior Year</u>	Taxable Assessed Value or Units	Rates per \$1000 or per Unit	Tax Amount	
County Tax - 2014		974,852	6.0	121,800.00	8.311893	1,012.39	
Medicaid		572,071	-1.1	121,800.00	4.877657	594.10	
Town Tax - 2014		470,669	0.5	121,800.00	4.008312	488.21	
Famersville Fire	TOTAL	20,463	15.3	121,800.00	1.016363	123.79	
If 65 or over, and this	If 65 or over, and this is your primary residence, you may be						
eligible for a Sr. Citizen exemption. You must apply by 3/1.							
For more information,	call your ass	essor at 716/492-0961					

Property description(s): 35 06 03

Ff 265.00

PENALTY SCHEDULE	Penaity/Interest	<u>Amount</u>	Total Due
Due By: 01/31/2014	0.00	2,218.49	2,218.49
02/28/2014	22.18	2,218.49	2,240.67
03/31/2014	44.37	2,218.49	2,262.86

TOTAL TAXES DUE

\$2,218.49

Apply For Third Party Notification By: 12/15/2014

CHECK BOX [] AND RETURN ENTIRE BILL FOR RECEIPT

Bill No. 000875 2014 TOWN & COUNTY TAXES 044200 14.003-1-27.7 RECEIVER'S STUB Freedom Town of: Pay By: 01/31/2014 Bank Code 017 0.00 2,218,49 2,218,49 School: Yorkshire/pioneer 02/28/2014 22.18 2,218.49 2,240.67 Property Address: 1418 Cross Rd TOTAL TAXES DUE 03/31/2014 44.37 2,218.49 2,262.86 \$2,218.49

Muraco David L PO Box 214

Delevan, NY 14042-0214



* For Fiscal Year 01/01/2014 to 12/31/2014

* Warrant Date 12/11/2013

Bill No. Sequence No.

000881

1282 1 of 1

Page No. SWIS S/B/L ADDRESS & LEGAL DESCRIPTION & CK DIGIT

MAKE CHECKS PAYABLE TO:

Freedom Tax Collector 1188 Eagle Street POB 89 Sandusky, NY 14133

716-492-0961 ext 1

TO PAY IN PERSON 1188 Eagle St Mon 9:00AM-1PM

Wed 1-4PM (Jan only)

Thurs 1-4PM (Jan only) & 6-9PM

Fri 9:00AM-1PM Sat 9:00AM - Noon

Mvers Scott R

Hermann-Myers Jennifer M

332 B & S Řd

Farmersville, NY 14060

23.002-2-7.2 044200 Address: 332 B & S Rd Town of: Freedom Cuba-Rush Cent School:

NYS Tax & Finance School District Code:

240 - Rural res Roll Sect. 1

Parcel Acreage: 15.50 Account No. 1449 **Bank Code** 017

109,300

100.00

109,300

Estimated State Aid:

CNTY 19,991,024

TOWN 101,000

PROPERTY TAXPAYER'S BILL OF RIGHTS

The Total Assessed Value of this property is: The Uniform Percentage of Value used to establish assessments in your municipality was: The assessor estimates the Full Market Value of this property as of July 1, 2012 was:

If you feel your assessment is too high, you have the right to seek a reduction in the future. For further information, please talk to your assessor or go to www.cattco.org/real_property. Please note that the period for filing complaints

on the above assessment has passed.

For more information, call your assessor at 716/492-0961

Value Tax Purpose Full Value Estimate Value Exemption Exemption Tax Purpose Full Value Estimate

PROPERTY TAXES Taxing Purpose	Total Tax Levy	% Change From <u>Prior Year</u>	Taxable Assessed Value or Units	Rates per \$1000 or per Unit	Tax Amount
County Tax - 2014	974,852	6.0	109,300.00	8.311893	908.49
Medicaid	572,071	-1.1	109,300.00	4.877657	533.13
Town Tax - 2014	470,669	0.5	109,300.00	4.008312	438.11
Famersville Fire TOTAL	20,463	15.3	109,300.00	1.016363	111.09
If 65 or over, and this is your primary	y residence, you may be				
eligible for a Sr. Citizen exemption.	You must apply by 3/1.				

Property description(s): 09 06 03

PENALTY SCHEDULE	renaity/interest	Amount	<u> 1 otai Due</u>
Due By: 01/31/2014	0.00	1,990.82	1,990.82
02/28/2014	19.91	1,990.82	2,010.73
03/31/2014	39.82	1,990.82	2,030.64

TOTAL TAXES DUE

\$1,990.82

Apply For Third Party Notification By: 12/15/2014

CHECK BOX [] AND RETURN ENTIRE BILL FOR RECEIPT

Bill No. 000881 2014 TOWN & COUNTY TAXES 044200 23.002-2-7.2 RECEIVER'S STUB Freedom Town of: Pay By: 01/31/2014 Bank Code 017 0.00 1,990.82 1,990.82 School: Cuba-Rush Cent 02/28/2014 19.91 1,990.82 2,010.73 Property Address: 332 B & S Rd TOTAL TAXES DUE 03/31/2014 39.82 1,990.82 2,030.64 \$1,990.82

Myers Scott R Hermann-Myers Jennifer M 332 B & S Rd Farmersville, NY 14060



* For Fiscal Year 01/01/2014 to 12/31/2014

* Warrant Date 12/11/2013

Bill No. Sequence No.

000887 1283

Page No.

1 of 1

MAKE CHECKS PAYABLE TO:

Freedom Tax Collector 1188 Eagle Street POB 89 Sandusky, NY 14133

716-492-0961 ext 1

TO PAY IN PERSON

1188 Eagle St Mon 9:00AM-1PM

Wed 1-4PM (Jan only)

Thurs 1-4PM (Jan only) & 6-9PM

Fri 9:00AM-1PM Sat 9:00AM - Noon

Neamon Allen L Neamon Brandy S 243 Freedom Rd Freedom, NY 14065

SWIS S/B/L ADDRESS & LEGAL DESCRIPTION & CK DIGIT

14.002-2-13.5 044200

Address: 243 Freedom Rd

Town of: Freedom

Yorkshire/pioneer School:

NYS Tax & Finance School District Code:

115.500

100.00

115,500

210 - 1 Family Res Roll Sect. 1 **Parcel Dimensions:** 150.00 X 144.00

Account No. 0942 **Bank Code** 017

Estimated State Aid:

CNTY 19,991,024

TOWN 101,000

PROPERTY TAXPAYER'S BILL OF RIGHTS

The Total Assessed Value of this property is:

For more information, call your assessor at 716/492-0961

The Uniform Percentage of Value used to establish assessments in your municipality was:

The assessor estimates the Full Market Value of this property as of July 1, 2012 was:

If you feel your assessment is too high, you have the right to seek a reduction in the future. For further information,

please talk to your assessor or go to www.cattco.org/real_property. Please note that the period for filing complaints on the above assessment has passed.

Value Tax Purpose Full Value Estimate Value Exemption Exemption Tax Purpose Full Value Estimate

PROPERTY TAX Taxing Purpose	<u>ES</u>	Total Tax Levy	% Change From <u>Prior Year</u>	Taxable Assessed Value or Units	Rates per \$1000 or per Unit	Tax Amount
County Tax - 2014		974,852	6.0	115,500.00	8.311893	960.02
Medicaid		572,071	-1.1	115,500.00	4.877657	563.37
Town Tax - 2014		470,669	0.5	115,500.00	4.008312	462.96
Arcade Fire	TOTAL	51,819	8.6	115,500.00	.610259	70.48
If 65 or over, and this is your primary residence, you may be						
eligible for a Sr. Ci	tizen exemption.	You must apply by 3/1.				

Property description(s): 05 06 03

renaity/interest	Amount	10tal Due
0.00	2,056.83	2,056.83
20.57	2,056.83	2,077.40
41.14	2,056.83	2,097.97
	0.00 20.57	0.00 2,056.83 20.57 2,056.83

TOTAL TAXES DUE

\$2,056.83

Apply For Third Party Notification By: 12/15/2014

CHECK BOX [] AND RETURN ENTIRE BILL FOR RECEIPT

Bill No. 000887 2014 TOWN & COUNTY TAXES 044200 14.002-2-13.5 RECEIVER'S STUB Town of: Freedom Pay By: 01/31/2014 Bank Code 017 0.00 2.056.83 2.056.83 School: Yorkshire/pioneer 02/28/2014 20.57 2,056.83 2,077.40 Property Address: 243 Freedom Rd TOTAL TAXES DUE 03/31/2014 41.14 2,056.83 2,097.97 \$2,056.83

Neamon Allen L Neamon Brandy S 243 Freedom Rd Freedom, NY 14065



* For Fiscal Year 01/01/2014 to 12/31/2014

* Warrant Date 12/11/2013

Bill No. Sequence No.

000890

Page No.

1284 1 of 1

MAKE CHECKS PAYABLE TO:

Freedom Tax Collector 1188 Eagle Street POB 89 Sandusky, NY 14133

716-492-0961 ext 1

TO PAY IN PERSON

1188 Eagle St Mon 9:00AM-1PM

Wed 1-4PM (Jan only)

Thurs 1-4PM (Jan only) & 6-9PM

Fri 9:00AM-1PM Sat 9:00AM - Noon

Nelson James M 608 Flagler Ave Edgewater, FL 32132 SWIS S/B/L ADDRESS & LEGAL DESCRIPTION & CK DIGIT

23.002-2-13.5 044200 Address: 260 Rte 98 Town of: Freedom

School: Yorkshire/pioneer

NYS Tax & Finance School District Code:

78,800

100.00

78,800

210 - 1 Family Res Roll Sect. 1 **Parcel Dimensions:** 89.10 X 229.20

Account No. 0947 **Bank Code** 017

Estimated State Aid:

CNTY 19,991,024

TOWN 101,000

PROPERTY TAXPAYER'S BILL OF RIGHTS

The Total Assessed Value of this property is:

The Uniform Percentage of Value used to establish assessments in your municipality was: The assessor estimates the Full Market Value of this property as of July 1, 2012 was:

If you feel your assessment is too high, you have the right to seek a reduction in the future. For further information, please talk to your assessor or go to www.cattco.org/real_property. Please note that the period for filing complaints

on the above assessment has passed.

Value Tax Purpose Full Value Estimate Value Exemption Exemption Tax Purpose Full Value Estimate

PROPERTY TAXES	<u>s</u>		% Change From	Taxable Assessed Value or Units	Rates per_\$1000	
Taxing Purpose		Total Tax Levy	<u>Prior Year</u>		<u>or per Unit</u>	Tax Amount
County Tax - 2014		974,852	6.0	78,800.00	8.311893	654.98
Medicaid		572,071	-1.1	78,800.00	4.877657	384.36
Town Tax - 2014		470,669	0.5	78,800.00	4.008312	315.85
Famersville Fire	TOTAL	20,463	15.3	78,800.00	1.016363	80.09
If 65 or over, and this is your primary residence, you may be						
eligible for a Sr. Citizen exemption. You must apply by 3/1.						
For more information	, call your asse	essor at 716/492-0961				

Property description(s): 17 06 03

Penaity/Interest	Amount	<u> 1 otai Due</u>
0.00	1,435.28	1,435.28
14.35	1,435.28	1,449.63
28.71	1,435.28	1,463.99
	0.00 14.35	0.00 1,435.28 14.35 1,435.28

TOTAL TAXES DUE

\$1,435.28

Apply For Third Party Notification By: 12/15/2014

CHECK BOX [] AND RETURN ENTIRE BILL FOR RECEIPT

Bill No. 000890 2014 TOWN & COUNTY TAXES 044200 23.002-2-13.5 RECEIVER'S STUB Town of: Freedom Pay By: 01/31/2014 Bank Code 017 0.00 1.435.28 1,435.28 School: Yorkshire/pioneer 02/28/2014 14.35 1,435.28 1,449.63 Property Address: 260 Rte 98 TOTAL TAXES DUE 03/31/2014 28.71 1,435.28 1,463.99 \$1,435.28

Nelson James M 608 Flagler Ave Edgewater, FL 32132



* For Fiscal Year 01/01/2014 to 12/31/2014

* Warrant Date 12/11/2013

Bill No. Sequence No.

000908

Page No.

1285 1 of 1

MAKE CHECKS PAYABLE TO:

Freedom Tax Collector 1188 Eagle Street POB 89 Sandusky, NY 14133

716-492-0961 ext 1

TO PAY IN PERSON

1188 Eagle St Mon 9:00AM-1PM Wed 1-4PM (Jan only)

Thurs 1-4PM (Jan only) & 6-9PM

Fri 9:00AM-1PM Sat 9:00AM - Noon

Niclo Victor J Niclo Debra J 11449 Nys Rte 98 Freedom, NY 14065

SWIS S/B/L ADDRESS & LEGAL DESCRIPTION & CK DIGIT

14.005-2-3 044200 Address: 11449 Rte 98 Town of: Freedom

School: Yorkshire/pioneer

NYS Tax & Finance School District Code:

89,200

100.00

89,200

210 - 1 Family Res Roll Sect. 1 **Parcel Dimensions:** 93.90 X 160.30

Account No. 0547 **Bank Code** 017

Estimated State Aid:

CNTY 19,991,024

TOWN 101,000

PROPERTY TAXPAYER'S BILL OF RIGHTS

The Total Assessed Value of this property is:

The Uniform Percentage of Value used to establish assessments in your municipality was: The assessor estimates the Full Market Value of this property as of July 1, 2012 was:

If you feel your assessment is too high, you have the right to seek a reduction in the future. For further information, please talk to your assessor or go to www.cattco.org/real_property. Please note that the period for filing complaints

on the above assessment has passed.

For more information, call your assessor at 716/492-0961

Value Tax Purpose Full Value Estimate Value Exemption Exemption Tax Purpose Full Value Estimate

PROPERTY TAX	<u>ES</u>		% Change From	Taxable Assessed Value or Units	Rates per \$1000	
Taxing Purpose		Total Tax Levy	Prior Year	1 4114 0 1 2 5 1 1 1 1 1 1 1 1 1 1 1 1 1 1 1 1 1	or per Unit	Tax Amount
County Tax - 2014		974,852	6.0	89,200.00	8.311893	741.42
Medicaid		572,071	-1.1	89,200.00	4.877657	435.09
Town Tax - 2014		470,669	0.5	89,200.00	4.008312	357.54
Arcade Fire	TOTAL	51,819	8.6	89,200.00	.610259	54.44
Light	TOTAL	2,500	0.0	89,200.00	.245637	21.91
If 65 or over, and the	nis is your prima	ry residence, you may be				
eligible for a Sr. Ci	tizen exemption.	You must apply by 3/1.				

Property description(s): 38 06 03

renaity/interest	Amount	Total Due
0.00	1,610.40	1,610.40
16.10	1,610.40	1,626.50
32.21	1,610.40	1,642.61
	0.00 16.10	16.10 1,610.40

TOTAL TAXES DUE

\$1,610.40

Apply For Third Party Notification By: 12/15/2014

CHECK BOX [] AND RETURN ENTIRE BILL FOR RECEIPT

Bill No. 000908 2014 TOWN & COUNTY TAXES 044200 RECEIVER'S STUB 14.005-2-3 Town of: Freedom Pay By: 01/31/2014 Bank Code 017 0.00 1.610.40 1,610,40 School: Yorkshire/pioneer 02/28/2014 16.10 1,610.40 1,626.50 Property Address: 11449 Rte 98 TOTAL TAXES DUE 03/31/2014 32.21 1,610.40 1,642.61 \$1,610.40

Niclo Victor J Niclo Debra J 11449 Nys Rte 98 Freedom, NY 14065



* For Fiscal Year 01/01/2014 to 12/31/2014

* Warrant Date 12/11/2013

Bill No. Sequence No.

000910 1286

Page No.

1286 1 of 1

MAKE CHECKS PAYABLE TO:

Freedom Tax Collector 1188 Eagle Street POB 89 Sandusky, NY 14133

716-492-0961 ext 1

TO PAY IN PERSON

1188 Eagle St Mon 9:00AM-1PM Wed 1-4PM (Jan only)

Thurs 1-4PM (Jan only) & 6-9PM

Fri 9:00AM-1PM Sat 9:00AM - Noon

Noeson Paul E Noeson Rolinda L 11675 Rte 98 Freedom, NY 14065

SWIS S/B/L ADDRESS & LEGAL DESCRIPTION & CK DIGIT

044200 6.003-2-9.2 Address: 11675 Rte 98 **Town of:** Freedom

School: Yorkshire/pioneer

NYS Tax & Finance School District Code:

110,100

100.00

110,100

210 - 1 Family Res **Roll Sect.** 1 **Parcel Dimensions:** 100.00 X 200.00

Account No. 0758 **Bank Code** 017

Estimated State Aid:

CNTY 19,991,024

TOWN 101,000

PROPERTY TAXPAYER'S BILL OF RIGHTS

The Total Assessed Value of this property is:

The **Uniform Percentage of Value** used to establish assessments in your municipality was:

The assessor estimates the **Full Market Value** of this property **as of July 1, 2012 was:**

If you feel your assessment is too high, you have the right to seek a reduction in the future. For further information, please talk to your assessor or go to www.cattco.org/real_property. Please note that the period for filing complaints

on the above assessment has passed.

For more information, call your assessor at 716/492-0961

Exemption Value Tax Purpose Full Value Estimate Exemption Value Tax Purpose Full Value Estimate

PROPERTY TAX Taxing Purpose	<u>ŒS</u>	Total Tax Levy	% Change From Prior Year	Taxable Assessed Value or Units	Rates per \$1000 or per Unit	Tax Amount
1 axing 1 ui pose		Total Tax Levy	11101 Ital		or per Cint	1 ax Amount
County Tax - 2014		974,852	6.0	110,100.00	8.311893	915.14
Medicaid		572,071	-1.1	110,100.00	4.877657	537.03
Town Tax - 2014		470,669	0.5	110,100.00	4.008312	441.32
Arcade Fire	TOTAL	51,819	8.6	110,100.00	.610259	67.19
Light	TOTAL	2,500	0.0	110,100.00	.245637	27.04
If 65 or over, and the	his is your prima	ry residence, you may be				
eligible for a Sr. Ci	itizen exemption.	You must apply by 3/1.				

Property description(s): 07 06 04

renaity/interest	Amount	<u> 1 otai Due</u>
0.00	1,987.72	1,987.72
19.88	1,987.72	2,007.60
39.75	1,987.72	2,027.47
	0.00 19.88	0.00 1,987.72 19.88 1,987.72

TOTAL TAXES DUE

\$1,987.72

Apply For Third Party Notification By: 12/15/2014

Taxes paid by _____CA CI

CHECK BOX [] AND RETURN ENTIRE BILL FOR RECEIPT

Bill No. 000910 2014 TOWN & COUNTY TAXES 044200 RECEIVER'S STUB 6.003-2-9.2 Town of: Freedom Pay By: 01/31/2014 Bank Code 017 0.00 1.987.72 1.987.72 School: Yorkshire/pioneer 02/28/2014 19.88 1,987.72 2,007.60 Property Address: 11675 Rte 98 TOTAL TAXES DUE 03/31/2014 39.75 1,987.72 2,027.47 \$1,987.72

Noeson Paul E Noeson Rolinda L 11675 Rte 98 Freedom, NY 14065



* For Fiscal Year 01/01/2014 to 12/31/2014

* Warrant Date 12/11/2013

Bill No. Sequence No.

000929 1287

Page No. 1287 Page No. 1 of 1

MAKE CHECKS PAYABLE TO:

Freedom Tax Collector 1188 Eagle Street POB 89 Sandusky, NY 14133

716-492-0961 ext 1

TO PAY IN PERSON

1188 Eagle St Mon 9:00AM-1PM

Wed 1-4PM (Jan only)

Thurs 1-4PM (Jan only) & 6-9PM

Fri 9:00AM-1PM Sat 9:00AM - Noon

Paprocki James PO Box 44 Freedom, NY 14065

SWIS S/B/L ADDRESS & LEGAL DESCRIPTION & CK DIGIT

044200 6.003-2-42.3 Address: 1666 Green Rd **Town of:** Freedom

School: Yorkshire/pioneer

NYS Tax & Finance School District Code:

128,100

100.00

128,100

210 - 1 Family Res **Roll Sect.** 1

Parcel Acreage: 2.20 Account No. 1144 Bank Code 017

Estimated State Aid:

CNTY 19,991,024

TOWN 101,000

PROPERTY TAXPAYER'S BILL OF RIGHTS

The Total Assessed Value of this property is:

The **Uniform Percentage of Value** used to establish assessments in your municipality was:

The assessor estimates the **Full Market Value** of this property **as of July 1, 2012 was:**

If you feel your assessment is too high, you have the right to seek a reduction in the future. For further information, please talk to your assessor or go to www.cattco.org/real_property. Please note that the period for filing complaints

on the above assessment has passed.

For more information, call your assessor at 716/492-0961

Exemption Value Tax Purpose Full Value Estimate **Exemption** Value Tax Purpose Full Value Estimate

PROPERTY TAXI	<u>ES</u>		% Change From	Taxable Assessed Value or Units	Rates per \$1000	
Taxing Purpose		Total Tax Levy	Prior Year		or per Unit	Tax Amount
County Tax - 2014		974,852	6.0	128,100.00	8.311893	1,064.75
Medicaid		572,071	-1.1	128,100.00	4.877657	624.83
Town Tax - 2014		470,669	0.5	128,100.00	4.008312	513.46
Arcade Fire	TOTAL	51,819	8.6	128,100.00	.610259	78.17
If 65 or over, and this is your primary residence, you may be						
eligible for a Sr. Cit	izen exemption.	You must apply by 3/1.				

Property description(s): 07 06 04

2,281.21	2,281.21
2,281.21	2,304.02
2,281.21	2,326.83
	2,281.21

TOTAL TAXES DUE

\$2,281.21

Apply For Third Party Notification By: 12/15/2014

Taxes paid by _____CA CH

CHECK BOX [] AND RETURN ENTIRE BILL FOR RECEIPT

Bill No. 000929 2014 TOWN & COUNTY TAXES 044200 6.003-2-42.3 RECEIVER'S STUB Town of: Freedom Pay By: 01/31/2014 Bank Code 017 0.00 2,281,21 2,281,21 School: Yorkshire/pioneer 02/28/2014 22.81 2,281.21 2,304.02 Property Address: 1666 Green Rd TOTAL TAXES DUE 03/31/2014 45.62 2,281.21 2,326.83 \$2,281.21

Paprocki James PO Box 44 Freedom, NY 14065



* For Fiscal Year 01/01/2014 to 12/31/2014

* Warrant Date 12/11/2013

Bill No. Sequence No.

Page No.

000938

1 of 1

Roll Sect. 1

1288

MAKE CHECKS PAYABLE TO:

Freedom Tax Collector 1188 Eagle Street POB 89 Sandusky, NY 14133

716-492-0961 ext 1

TO PAY IN PERSON

1188 Eagle St Mon 9:00AM-1PM Wed 1-4PM (Jan only)

Thurs 1-4PM (Jan only) & 6-9PM

Fri 9:00AM-1PM Sat 9:00AM - Noon

Pavne Michael H Payne Angela L 756 Eagle St Arcade, NY 14009

SWIS S/B/L ADDRESS & LEGAL DESCRIPTION & CK DIGIT

6.004-1-1.3 044200 Address: 756 Eagle St Town of: Freedom

School: Yorkshire/pioneer

NYS Tax & Finance School District Code:

61.900

100.00

61.900

210 - 1 Family Res Parcel Acreage: 1.85 Account No. 1514

Bank Code 017

Estimated State Aid:

CNTY 19,991,024

TOWN 101,000

PROPERTY TAXPAYER'S BILL OF RIGHTS

The Total Assessed Value of this property is:

The Uniform Percentage of Value used to establish assessments in your municipality was: The assessor estimates the Full Market Value of this property as of July 1, 2012 was:

If you feel your assessment is too high, you have the right to seek a reduction in the future. For further information, please talk to your assessor or go to www.cattco.org/real_property. Please note that the period for filing complaints

on the above assessment has passed.

Exemption	Value	Tax Purpose	Full Value Estimate	Exemption	Value	Tax Purpose	Full Value Estimate
Exchiption	v aruc	Tux Turpose	I dii value Estillate	Excliption	v aruc	Tax Turpose	Tull value Estillate

PROPERTY TAXES Taxing Purpose	<u> </u>	Total Tax Levy	% Change From <u>Prior Year</u>	Taxable Assessed Value or Units	Rates per \$1000 or per Unit	Tax Amount	
County Tax - 2014		974,852	6.0	61,900.00	8.311893	514.51	
Medicaid		572,071	-1.1	61,900.00	4.877657	301.93	
Town Tax - 2014		470,669	0.5	61,900.00	4.008312	248.11	
Arcade Fire	TOTAL	51,819	8.6	61,900.00	.610259	37.78	
If 65 or over, and this is your primary residence, you may be							
eligible for a Sr. Citizen exemption. You must apply by 3/1.							
For more information,	call your asse	essor at 716/492-0961					

PENALTY SCHEDULE	Penalty/Interest	Amount	Total Due	TOTAL TAXES DUE	\$1,102.33
Due By: 01/31/2014	0.00	1,102.33	1,102.33	IOIAL TAXES DUE	\$1,102.33
02/28/2014	11.02	1,102.33	1,113.35		
03/31/2014	22.05	1 102 33	1 124 38		

Apply For Third Party Notification By: 12/15/2014

CHECK BOX [] AND RETURN ENTIRE BILL FOR RECEIPT

Bill No. 000938 2014 TOWN & COUNTY TAXES 044200 RECEIVER'S STUB 6.004-1-1.3 Town of: Freedom Pay By: 01/31/2014 Bank Code 017 0.00 1.102.33 1.102.33 School: Yorkshire/pioneer 02/28/2014 11.02 1,102.33 1,113.35 Property Address: TOTAL TAXES DUE 756 Eagle St 03/31/2014 22.05 1,102.33 1,124.38 \$1,102.33

Payne Michael H Payne Angela L 756 Eagle St Arcade, NY 14009



* For Fiscal Year 01/01/2014 to 12/31/2014

* Warrant Date 12/11/2013

Bill No. Sequence No.

000940 1289

Page No.

1289 1 of 1

MAKE CHECKS PAYABLE TO:

Freedom Tax Collector 1188 Eagle Street POB 89 Sandusky, NY 14133

716-492-0961 ext 1

TO PAY IN PERSON

1188 Eagle St Mon 9:00AM-1PM Wed 1-4PM (Jan only)

Thurs 1-4PM (Jan only) & 6-9PM

Fri 9:00AM-1PM Sat 9:00AM - Noon

Pemberton Roy T Pemberton Lynette R 1043 Eagle St Freedom, NY 14065

SWIS S/B/L ADDRESS & LEGAL DESCRIPTION & CK DIGIT

044200 6.003-5-13.7 Address: 1043 Eagle St **Town of:** Freedom

School: Yorkshire/pioneer

NYS Tax & Finance School District Code:

110,300

100.00

110,300

210 - 1 Family Res **Roll Sect.** 1 **Parcel Dimensions:** 140.00 X 247.25

Account No. 1179 Bank Code 017

Estimated State Aid:

CNTY 19,991,024

TOWN 101,000

PROPERTY TAXPAYER'S BILL OF RIGHTS

The Total Assessed Value of this property is:

The **Uniform Percentage of Value** used to establish assessments in your municipality was:

The assessor estimates the **Full Market Value** of this property **as of July 1, 2012 was:**

If you feel your assessment is too high, you have the right to seek a reduction in the future. For further information, please talk to your assessor or go to www.cattco.org/real_property. Please note that the period for filing complaints

on the above assessment has passed.

For more information, call your assessor at 716/492-0961

<u>Exemption</u> <u>Value Tax Purpose Full Value Estimate</u> <u>Exemption</u> <u>Value Tax Purpose Full Value Estimate</u>

Cvet C/t 20,000 COUNTY/TOWN 20,000

PROPERTY TAXE	E <u>S</u>		% Change From	Taxable Assessed Value or Units	Rates per \$1000			
Taxing Purpose		Total Tax Levy	Prior Year	Tunus Tabbesseu Vunue of China	or per Unit	Tax Amount		
County Tax - 2014		974,852	6.0	90,300.00	8.311893	750.56		
Medicaid		572,071	-1.1	90,300.00	4.877657	440.45		
Town Tax - 2014		470,669	0.5	90,300.00	4.008312	361.95		
Arcade Fire	TOTAL	51,819	8.6	110,300.00	.610259	67.31		
If 65 or over, and this is your primary residence, you may be								
eligible for a Sr. Citi	eligible for a Sr. Citizen exemption. You must apply by 3/1.							

Property description(s): 31 06 03

PENALTY SCHEDULE	Penalty/Interest	<u>Amount</u>	Total Due
Due By: 01/31/2014	0.00	1,620.27	1,620.27
02/28/2014	16.20	1,620.27	1,636.47
03/31/2014	32.41	1,620.27	1,652.68

TOTAL TAXES DUE

\$1,620.27

Apply For Third Party Notification By: 12/15/2014

Taxes paid by _____CA CI

CHECK BOX [] AND RETURN ENTIRE BILL FOR RECEIPT

Bill No. 000940 2014 TOWN & COUNTY TAXES 044200 6.003-5-13.7 RECEIVER'S STUB Town of: Freedom Pay By: 01/31/2014 Bank Code 017 0.00 1,620,27 1,620,27 School: Yorkshire/pioneer 02/28/2014 16.20 1,620.27 1,636.47 Property Address: TOTAL TAXES DUE 1043 Eagle St 03/31/2014 32.41 1,620.27 1,652.68 \$1,620.27

Pemberton Roy T Pemberton Lynette R 1043 Eagle St Freedom, NY 14065



* For Fiscal Year 01/01/2014 to 12/31/2014

* Warrant Date 12/11/2013

Bill No. Sequence No. Page No.

000951 1290

1 of 1

MAKE CHECKS PAYABLE TO:

Freedom Tax Collector 1188 Eagle Street POB 89 Sandusky, NY 14133

716-492-0961 ext 1

TO PAY IN PERSON

1188 Eagle St Mon 9:00AM-1PM

Wed 1-4PM (Jan only) Thurs 1-4PM (Jan only) & 6-9PM

Fri 9:00AM-1PM

Sat 9:00AM - Noon

SWIS S/B/L ADDRESS & LEGAL DESCRIPTION & CK DIGIT

14.005-2-9 044200 Address: 1469 Pratt Rd Town of: Freedom

Yorkshire/pioneer School:

NYS Tax & Finance School District Code:

66,000

100.00

66,000

210 - 1 Family Res Roll Sect. 1 **Parcel Dimensions:** 60.00 X 153.76

Account No. 0412 **Bank Code** 017

Estimated State Aid:

CNTY 19,991,024

TOWN 101,000

PROPERTY TAXPAYER'S BILL OF RIGHTS

Pfetsch John

1469 Pratt Rd Freedom, NY 14065

The Total Assessed Value of this property is:

The Uniform Percentage of Value used to establish assessments in your municipality was: The assessor estimates the Full Market Value of this property as of July 1, 2012 was:

If you feel your assessment is too high, you have the right to seek a reduction in the future. For further information, please talk to your assessor or go to www.cattco.org/real_property. Please note that the period for filing complaints

on the above assessment has passed.

For more information, call your assessor at 716/492-0961

Value Tax Purpose Full Value Estimate Value Exemption Exemption Tax Purpose Full Value Estimate

PROPERTY TAX	<u>ES</u>		% Change From	Taxable Assessed Value or Units	Rates per \$1000		
Taxing Purpose		Total Tax Levy	Prior Year	Tunus Tabbesseu Vunue of China	or per Unit	Tax Amount	
County Tax - 2014		974,852	6.0	66,000.00	8.311893	548.58	
Medicaid		572,071	-1.1	66,000.00	4.877657	321.93	
Town Tax - 2014		470,669	0.5	66,000.00	4.008312	264.55	
Arcade Fire	TOTAL	51,819	8.6	66,000.00	.610259	40.28	
Light	TOTAL	2,500	0.0	66,000.00	.245637	16.21	
If 65 or over, and the	nis is your prima	ry residence, you may be					
eligible for a Sr. Citizen exemption. You must apply by 3/1.							

Property description(s): 38 06 03

Penaity/Interest	Amount	<u> 1 otai Due</u>
0.00	1,191.55	1,191.55
11.92	1,191.55	1,203.47
23.83	1,191.55	1,215.38
	0.00 11.92	0.00 1,191.55 11.92 1,191.55

TOTAL TAXES DUE


\$1,191.55

Apply For Third Party Notification By: 12/15/2014

CHECK BOX [] AND RETURN ENTIRE BILL FOR RECEIPT

Bill No. 000951 2014 TOWN & COUNTY TAXES 044200 RECEIVER'S STUB 14.005-2-9 Town of: Freedom Pay By: 01/31/2014 Bank Code 017 0.00 1.191.55 1.191.55 School: Yorkshire/pioneer 02/28/2014 11.92 1,191.55 1,203.47 1469 Pratt Rd Property Address: TOTAL TAXES DUE 03/31/2014 1,191.55 1,215.38 23.83 \$1,191.55

Pfetsch John 1469 Pratt Rd Freedom, NY 14065



* For Fiscal Year 01/01/2014 to 12/31/2014

* Warrant Date 12/11/2013

Bill No. Sequence No.

000964 1291

Page No. 1 of 1

MAKE CHECKS PAYABLE TO:

Freedom Tax Collector 1188 Eagle Street POB 89

716-492-0961 ext 1

Sandusky, NY 14133

TO PAY IN PERSON

1188 Eagle St Mon 9:00AM-1PM

Wed 1-4PM (Jan only)

Thurs 1-4PM (Jan only) & 6-9PM

Fri 9:00AM-1PM Sat 9:00AM - Noon

Pleace John R Pleace Milissa J 11597 Sparks Rd Freedom, NY 14065 SWIS S/B/L ADDRESS & LEGAL DESCRIPTION & CK DIGIT

6.003-3-9.1 044200

Address: 11597 Sparks Rd

Town of: Freedom

School: Yorkshire/pioneer

NYS Tax & Finance School District Code:

92,900

100.00

92,900

210 - 1 Family Res Roll Sect. 1

Parcel Dimensions: 180.00 X 170.00

Account No. 0308 **Bank Code** 017

Estimated State Aid:

CNTY 19,991,024

TOWN 101,000

PROPERTY TAXPAYER'S BILL OF RIGHTS

The Total Assessed Value of this property is:

For more information, call your assessor at 716/492-0961

The Uniform Percentage of Value used to establish assessments in your municipality was: The assessor estimates the Full Market Value of this property as of July 1, 2012 was:

If you feel your assessment is too high, you have the right to seek a reduction in the future. For further information, please talk to your assessor or go to www.cattco.org/real_property. Please note that the period for filing complaints on the above assessment has passed.

Value Tax Purpose Full Value Estimate Value Exemption Exemption Tax Purpose Full Value Estimate

PROPERTY TAX	<u>ES</u>		% Change From	Taxable Assessed Value or Units	Rates per \$1000			
Taxing Purpose		Total Tax Levy	<u>Prior Year</u>		<u>or per Unit</u>	Tax Amount		
County Tax - 2014		974,852	6.0	92,900.00	8.311893	772.17		
Medicaid		572,071	-1.1	92,900.00	4.877657	453.13		
Town Tax - 2014		470,669	0.5	92,900.00	4.008312	372.37		
Arcade Fire	TOTAL	51,819	8.6	92,900.00	.610259	56.69		
Light	TOTAL	2,500	0.0	92,900.00	.245637	22.82		
If 65 or over, and the	nis is your prima	ry residence, you may be						
eligible for a Sr. Ci	eligible for a Sr. Citizen exemption. You must apply by 3/1.							

Property description(s): 07 06 04

Penaity/Interest	Amount	<u> 1 otai Due</u>
0.00	1,677.18	1,677.18
16.77	1,677.18	1,693.95
33.54	1,677.18	1,710.72
	0.00 16.77	0.00 1,677.18 16.77 1,677.18

TOTAL TAXES DUE

\$1,677.18

Apply For Third Party Notification By: 12/15/2014

CHECK BOX [] AND RETURN ENTIRE BILL FOR RECEIPT

Bill No. 000964 2014 TOWN & COUNTY TAXES 044200 RECEIVER'S STUB 6.003-3-9.1 Town of: Freedom Pay By: 01/31/2014 Bank Code 017 0.00 1.677.18 1.677.18 School: Yorkshire/pioneer 02/28/2014 16.77 1,677.18 1,693.95 Property Address: TOTAL TAXES DUE 11597 Sparks Rd 03/31/2014 33.54 1.677.18 1,710.72 \$1,677.18

Pleace John R Pleace Milissa J 11597 Sparks Rd Freedom, NY 14065



* For Fiscal Year 01/01/2014 to 12/31/2014

* Warrant Date 12/11/2013

Bill No. Sequence No.

000982

1292

Page No. 1 of 1

MAKE CHECKS PAYABLE TO:

Freedom Tax Collector 1188 Eagle Street POB 89 Sandusky, NY 14133

716-492-0961 ext 1

TO PAY IN PERSON

1188 Eagle St Mon 9:00AM-1PM Wed 1-4PM (Jan only)

Thurs 1-4PM (Jan only) & 6-9PM

Fri 9:00AM-1PM Sat 9:00AM - Noon

Previty Jason J 11156 Rte 98 Freedom, NY 14065

SWIS S/B/L ADDRESS & LEGAL DESCRIPTION & CK DIGIT

14.001-3-8.1 044200 Address: 11156 Rte 98 Town of: Freedom School: Yorkshire/pioneer

NYS Tax & Finance School District Code:

106,400

100.00

106,400

210 - 1 Family Res Roll Sect. 1

Parcel Acreage: 2.50 0679 Account No. **Bank Code** 017

Estimated State Aid:

CNTY 19,991,024

TOWN 101,000

PROPERTY TAXPAYER'S BILL OF RIGHTS

The Total Assessed Value of this property is:

The Uniform Percentage of Value used to establish assessments in your municipality was: The assessor estimates the Full Market Value of this property as of July 1, 2012 was:

If you feel your assessment is too high, you have the right to seek a reduction in the future. For further information, please talk to your assessor or go to www.cattco.org/real_property. Please note that the period for filing complaints

on the above assessment has passed.

For more information, call your assessor at 716/492-0961

Value Tax Purpose Full Value Estimate Value Exemption Exemption Tax Purpose Full Value Estimate

PROPERTY TAXE Taxing Purpose	<u>ES</u>	Total Tax Levy	% Change From <u>Prior Year</u>	Taxable Assessed Value or Units	Rates per \$1000 or per Unit	Tax Amount	
County Tax - 2014		974,852	6.0	106,400.00	8.311893	884.39	
Medicaid		572,071	-1.1	106,400.00	4.877657	518.98	
Town Tax - 2014		470,669	0.5	106,400.00	4.008312	426.48	
Arcade Fire	TOTAL	51,819	8.6	106,400.00	.610259	64.93	
If 65 or over, and this is your primary residence, you may be							
eligible for a Sr. Citizen exemption. You must apply by 3/1.							

Property description(s): 29 06 03

PENALTY SCHEDULE		Penaity/Interest	<u>Amount</u>	Total Due
Due By:	01/31/2014	0.00	1,894.78	1,894.78
	02/28/2014	18.95	1,894.78	1,913.73
	03/31/2014	37.90	1,894.78	1,932.68

TOTAL TAXES DUE

\$1,894.78

Apply For Third Party Notification By: 12/15/2014

CHECK BOX [] AND RETURN ENTIRE BILL FOR RECEIPT

Bill No. 000982 2014 TOWN & COUNTY TAXES 044200 14.001-3-8.1 RECEIVER'S STUB Town of: Freedom Pay By: 01/31/2014 Bank Code 017 0.00 1.894.78 1.894.78 School: Yorkshire/pioneer 02/28/2014 18.95 1,894.78 1,913.73 Property Address: 11156 Rte 98 TOTAL TAXES DUE 1,894.78 03/31/2014 37.90 1,932.68 \$1,894.78

Previty Jason J 11156 Rte 98 Freedom, NY 14065



* For Fiscal Year 01/01/2014 to 12/31/2014

* Warrant Date 12/11/2013

Bill No. Sequence No.

000996 1293

Page No.

1 of 1

MAKE CHECKS PAYABLE TO:

Freedom Tax Collector 1188 Eagle Street POB 89 Sandusky, NY 14133

716-492-0961 ext 1

TO PAY IN PERSON

1188 Eagle St Mon 9:00AM-1PM

Wed 1-4PM (Jan only)

Thurs 1-4PM (Jan only) & 6-9PM

Fri 9:00AM-1PM Sat 9:00AM - Noon

Rasmusson Dorothy A **HSBC**

1253 Eagle St Sandusky, NY 14133

SWIS S/B/L ADDRESS & LEGAL DESCRIPTION & CK DIGIT

14.005-2-41 044200

Address: 1253 Eagle St Town of: Freedom

School: Yorkshire/pioneer

NYS Tax & Finance School District Code:

86,600

100.00

86,600

210 - 1 Family Res Roll Sect. 1 **Parcel Dimensions:** 230.00 X 150.00

Account No. 0286 **Bank Code** 017

Estimated State Aid:

CNTY 19,991,024

TOWN 101,000

PROPERTY TAXPAYER'S BILL OF RIGHTS

The Total Assessed Value of this property is:

The Uniform Percentage of Value used to establish assessments in your municipality was: The assessor estimates the Full Market Value of this property as of July 1, 2012 was:

If you feel your assessment is too high, you have the right to seek a reduction in the future. For further information, please talk to your assessor or go to www.cattco.org/real_property. Please note that the period for filing complaints on the above assessment has passed.

For more information, call your assessor at 716/492-0961

Exemption	Value	Tax Purpose	Full Value Estimate	Exemption	Value	Tax Purpose	Full Value Estimate
Exchiption	v aruc	Tux Turpose	I dii value Estillate	Excliption	v aruc	Tax Turpose	Tull value Estillate

PROPERTY TAX Taxing Purpose	<u>ES</u>	Total Tax Levy	% Change From <u>Prior Year</u>	Taxable Assessed Value or Units	Rates per \$1000 or per Unit	Tax Amount
County Tax - 2014		974,852	6.0	86,600.00	8.311893	719.81
Medicaid		572,071	-1.1	86,600.00	4.877657	422.41
Town Tax - 2014		470,669	0.5	86,600.00	4.008312	347.12
Arcade Fire	TOTAL	51,819	8.6	86,600.00	.610259	52.85
If 65 or over, and this is your primary residence, you may be						
eligible for a Sr. Cit	tizen exemption.	You must apply by 3/1.				

Property description(s): 38 06 03

PENALTY SCHEDULE	renaity/interest	Amount	1 otal Due
Due By: 01/31/2014	0.00	1,542.19	1,542.19
02/28/2014	15.42	1,542.19	1,557.61
03/31/2014	30.84	1,542.19	1,573.03

TOTAL TAXES DUE

\$1,542.19

Apply For Third Party Notification By: 12/15/2014

CHECK BOX [] AND RETURN ENTIRE BILL FOR RECEIPT

Bill No. 000996 2014 TOWN & COUNTY TAXES 044200 14.005-2-41 RECEIVER'S STUB Freedom Town of: Pay By: 01/31/2014 Bank Code 017 0.00 1.542.19 1,542.19 School: Yorkshire/pioneer 02/28/2014 15.42 1,542.19 1,557.61 Property Address: TOTAL TAXES DUE 1253 Eagle St 03/31/2014 30.84 1,542.19 1,573.03 \$1,542.19

Rasmusson Dorothy A **HSBC** 1253 Eagle St

Sandusky, NY 14133



* For Fiscal Year 01/01/2014 to 12/31/2014

* Warrant Date 12/11/2013

Bill No. Sequence No.

001015 1294

Page No. 1294

MAKE CHECKS PAYABLE TO:

Freedom Tax Collector 1188 Eagle Street POB 89 Sandusky, NY 14133

716-492-0961 ext 1

TO PAY IN PERSON

1188 Eagle St Mon 9:00AM-1PM

Wed 1-4PM (Jan only)

Thurs 1-4PM (Jan only) & 6-9PM

Fri 9:00AM-1PM Sat 9:00AM - Noon

Ritter Marvin Jr Ritter Lorraine 11611 Ritter Ln Freedom, NY 14065

SWIS S/B/L ADDRESS & LEGAL DESCRIPTION & CK DIGIT

044200 6.003-2-40.7 Address: 11611 Ritter Ln Freedom

School: Yorkshire/pioneer

NYS Tax & Finance School District Code:

78,900

100.00

78,900

210 - 1 Family Res Roll Sect. 1

Parcel Acreage: 1.48 Account No. 1041 Bank Code 017

Estimated State Aid:

CNTY 19,991,024

TOWN 101,000

PROPERTY TAXPAYER'S BILL OF RIGHTS

The Total Assessed Value of this property is:

The **Uniform Percentage of Value** used to establish assessments in your municipality was:

The assessor estimates the **Full Market Value** of this property **as of July 1, 2012 was:**

If you feel your assessment is too high, you have the right to seek a reduction in the future. For further information, please talk to your assessor or go to www.cattco.org/real_property. Please note that the period for filing complaints

on the above assessment has passed.

For more information, call your assessor at 716/492-0961

<u>Exemption</u> <u>Value Tax Purpose</u> <u>Full Value Estimate</u> <u>Exemption</u> <u>Value Tax Purpose</u> <u>Full Value Estimate</u>

PROPERTY TAXI	ES		% Change From	Taxable Assessed Value or Units	Rates per \$1000		
Taxing Purpose		Total Tax Levy	Prior Year	Tunuse Tablessed Value of Chills	or per Unit	Tax Amount	
County Tax - 2014		974,852	6.0	78,900.00	8.311893	655.81	
Medicaid		572,071	-1.1	78,900.00	4.877657	384.85	
Town Tax - 2014		470,669	0.5	78,900.00	4.008312	316.26	
Arcade Fire	TOTAL	51,819	8.6	78,900.00	.610259	48.15	
If 65 or over, and this is your primary residence, you may be							
eligible for a Sr. Citizen exemption. You must apply by 3/1.							

Property description(s): 07 06 04

PENALTY SCHEDULE	Penaity/Interest	<u>Amount</u>	Total Due
Due By: 01/31/2014	0.00	1,405.07	1,405.07
02/28/2014	14.05	1,405.07	1,419.12
03/31/2014	28.10	1,405.07	1,433.17

TOTAL TAXES DUE

\$1,405.07

Apply For Third Party Notification By: 12/15/2014

Taxes paid by _____CA CH

CHECK BOX [] AND RETURN ENTIRE BILL FOR RECEIPT

Bill No. 001015 2014 TOWN & COUNTY TAXES 044200 6.003-2-40.7 RECEIVER'S STUB Town of: Freedom Pay By: 01/31/2014 Bank Code 017 0.00 1,405.07 1,405.07 School: Yorkshire/pioneer 02/28/2014 14.05 1,405.07 1,419.12 Property Address: 11611 Ritter Ln TOTAL TAXES DUE 03/31/2014 28.10 1,405.07 1,433.17 \$1,405.07

Ritter Marvin Jr Ritter Lorraine 11611 Ritter Ln Freedom, NY 14065



* For Fiscal Year 01/01/2014 to 12/31/2014

* Warrant Date 12/11/2013

Bill No. Sequence No. Page No.

001019 1295

1 of 1

MAKE CHECKS PAYABLE TO:

Freedom Tax Collector 1188 Eagle Street POB 89 Sandusky, NY 14133

716-492-0961 ext 1

TO PAY IN PERSON

1188 Eagle St Mon 9:00AM-1PM

Wed 1-4PM (Jan only)

Thurs 1-4PM (Jan only) & 6-9PM

Fri 9:00AM-1PM Sat 9:00AM - Noon

Roblee Dale R Roblee Kimberly A 10485 Sandbank Rd Freedom, NY 14065 SWIS S/B/L ADDRESS & LEGAL DESCRIPTION & CK DIGIT

23.001-1-5.2 044200

Address: 10485 Sandbank Rd

Town of: Freedom

School: Yorkshire/pioneer

NYS Tax & Finance School District Code:

153,600

100.00

210 - 1 Family Res Roll Sect. 1

Parcel Acreage: 4.55 Account No. 1205 **Bank Code** 017

Estimated State Aid:

CNTY 19,991,024

TOWN 101,000

PROPERTY TAXPAYER'S BILL OF RIGHTS

The Total Assessed Value of this property is:

The Uniform Percentage of Value used to establish assessments in your municipality was: The assessor estimates the Full Market Value of this property as of July 1, 2012 was:

153,600 If you feel your assessment is too high, you have the right to seek a reduction in the future. For further information, please talk to your assessor or go to www.cattco.org/real_property. Please note that the period for filing complaints

on the above assessment has passed.

For more information, call your assessor at 716/492-0961

Value Tax Purpose Full Value Estimate Value Exemption Exemption Tax Purpose Full Value Estimate

PROPERTY TAXES	<u>S</u>		% Change From	Taxable Assessed Value or Units	Rates per \$1000			
Taxing Purpose		Total Tax Levy	Prior Year		<u>or per Unit</u>	Tax Amount		
County Tax - 2014		974,852	6.0	153,600.00	8.311893	1,276.71		
Medicaid		572,071	-1.1	153,600.00	4.877657	749.21		
Town Tax - 2014		470,669	0.5	153,600.00	4.008312	615.68		
Famersville Fire	TOTAL	20,463	15.3	153,600.00	1.016363	156.11		
If 65 or over, and this is your primary residence, you may be								
eligible for a Sr. Citizen exemption. You must apply by 3/1.								

Property description(s): 34 06 03

PENALTY SCHEDULE	renaity/interest	Amount	1 otal Due
Due By: 01/31/2014	0.00	2,797.71	2,797.71
02/28/2014	27.98	2,797.71	2,825.69
03/31/2014	55.95	2,797.71	2,853.66

TOTAL TAXES DUE

\$2,797.71

Apply For Third Party Notification By: 12/15/2014

CHECK BOX [] AND RETURN ENTIRE BILL FOR RECEIPT

Bill No. 001019 2014 TOWN & COUNTY TAXES 044200 23.001-1-5.2 RECEIVER'S STUB Town of: Freedom Pay By: 01/31/2014 Bank Code 017 0.00 2,797,71 2,797,71 School: Yorkshire/pioneer 02/28/2014 27.98 2,797.71 2,825.69 Property Address: 10485 Sandbank Rd TOTAL TAXES DUE 2,853.66 03/31/2014 55.95 2,797.71 \$2,797.71

Roblee Dale R Roblee Kimberly A 10485 Sandbank Rd Freedom, NY 14065



* For Fiscal Year 01/01/2014 to 12/31/2014

* Warrant Date 12/11/2013

Bill No. Sequence No.

001024

1296

Page No. 1 of 1

MAKE CHECKS PAYABLE TO:

Freedom Tax Collector 1188 Eagle Street POB 89 Sandusky, NY 14133

716-492-0961 ext 1

TO PAY IN PERSON

1188 Eagle St Mon 9:00AM-1PM Wed 1-4PM (Jan only)

Thurs 1-4PM (Jan only) & 6-9PM

Fri 9:00AM-1PM Sat 9:00AM - Noon

Rogers Jeff D PO Box 152 Freedom, NY 14065

SWIS S/B/L ADDRESS & LEGAL DESCRIPTION & CK DIGIT

6.003-5-3 044200 Address: 899 Bray Rd Town of: Freedom

School: Yorkshire/pioneer

NYS Tax & Finance School District Code:

102,500

100.00

210 - 1 Family Res Roll Sect. 1

Parcel Acreage: 2.75 Account No. 0705 **Bank Code** 017

Estimated State Aid:

CNTY 19,991,024

TOWN 101,000

PROPERTY TAXPAYER'S BILL OF RIGHTS

The Total Assessed Value of this property is:

The Uniform Percentage of Value used to establish assessments in your municipality was: The assessor estimates the Full Market Value of this property as of July 1, 2012 was:

102,500 If you feel your assessment is too high, you have the right to seek a reduction in the future. For further information, please talk to your assessor or go to www.cattco.org/real_property. Please note that the period for filing complaints

on the above assessment has passed.

For more information, call your assessor at 716/492-0961

Value Tax Purpose Full Value Estimate Value Exemption Exemption Tax Purpose Full Value Estimate

PROPERTY TAX Taxing Purpose	<u>ES</u>	Total Tax Levy	% Change From <u>Prior Year</u>	Taxable Assessed Value or Units	Rates per \$1000 or per Unit	Tax Amount
County Tax - 2014		974,852	6.0	102,500.00	8.311893	851.97
Medicaid		572,071	-1.1	102,500.00	4.877657	499.96
Town Tax - 2014		470,669	0.5	102,500.00	4.008312	410.85
Arcade Fire	TOTAL	51,819	8.6	102,500.00	.610259	62.55
If 65 or over, and this is your primary residence, you may be						
eligible for a Sr. Ci	tizen exemption.	You must apply by 3/1.				

Property description(s): 31 06 03

renaity/interest	Amount	1 otal Due
0.00	1,825.33	1,825.33
18.25	1,825.33	1,843.58
36.51	1,825.33	1,861.84
	0.00 18.25	0.00 1,825.33 18.25 1,825.33

TOTAL TAXES DUE

\$1,825.33

Apply For Third Party Notification By: 12/15/2014

CHECK BOX [] AND RETURN ENTIRE BILL FOR RECEIPT

Bill No. 2014 TOWN & COUNTY TAXES 001024 044200 RECEIVER'S STUB 6.003-5-3 Freedom Town of: Pay By: 01/31/2014 Bank Code 017 0.00 1.825.33 1.825.33 School: Yorkshire/pioneer 02/28/2014 18.25 1,825.33 1,843.58 Property Address: 899 Bray Rd TOTAL TAXES DUE 03/31/2014 1,825.33 1,861.84 36.51 \$1,825.33

Rogers Jeff D PO Box 152 Freedom, NY 14065



* For Fiscal Year 01/01/2014 to 12/31/2014

* Warrant Date 12/11/2013

Bill No. Sequence No.

001034 1297

Page No. 1 of 1

MAKE CHECKS PAYABLE TO:

Freedom Tax Collector 1188 Eagle Street POB 89 Sandusky, NY 14133

716-492-0961 ext 1

TO PAY IN PERSON

1188 Eagle St Mon 9:00AM-1PM

Wed 1-4PM (Jan only)

Thurs 1-4PM (Jan only) & 6-9PM

Fri 9:00AM-1PM Sat 9:00AM - Noon

Rosier Timothy G Rosier Beth M

10251 Maple Grove Rd Delevan, NY 14042

SWIS S/B/L ADDRESS & LEGAL DESCRIPTION & CK DIGIT

22.002-3-4.35 044200

Address: 10251 Maple Grove Rd

Town of: Freedom

School: Yorkshire/pioneer

NYS Tax & Finance School District Code:

193,700

240 - Rural res Roll Sect. 1

Parcel Acreage: 15.35 Account No. 1532

Bank Code 017

Estimated State Aid:

CNTY 19,991,024

TOWN 101,000

PROPERTY TAXPAYER'S BILL OF RIGHTS

The Total Assessed Value of this property is:

The Uniform Percentage of Value used to establish assessments in your municipality was: 100.00 The assessor estimates the Full Market Value of this property as of July 1, 2012 was: 193,700

If you feel your assessment is too high, you have the right to seek a reduction in the future. For further information, please talk to your assessor or go to www.cattco.org/real_property. Please note that the period for filing complaints on the above assessment has passed.

For more information, call your assessor at 716/492-0961

Value Tax Purpose Full Value Estimate Value Exemption Exemption Tax Purpose Full Value Estimate

PROPERTY TAXE <u>Taxing Purpose</u>	<u> </u>	Total Tax Levy	% Change From <u>Prior Year</u>	Taxable Assessed Value or Units	Rates per \$1000 or per Unit	Tax Amount	
County Tax - 2014		974,852	6.0	193,700.00	8.311893	1,610.01	
Medicaid		572,071	-1.1	193,700.00	4.877657	944.80	
Town Tax - 2014		470,669	0.5	193,700.00	4.008312	776.41	
Delevan Fire	TOTAL	9,000	0.0	193,700.00	.386094	74.79	
If 65 or over, and this is your primary residence, you may be							
eligible for a Sr. Citizen exemption. You must apply by 3/1.							

Property description(s): 2/10 06 04

Penalty/Interest	<u>Amount</u>	Total Due
0.00	3,406.01	3,406.01
34.06	3,406.01	3,440.07
68.12	3,406.01	3,474.13
	34.06	0.00 3,406.01 34.06 3,406.01

TOTAL TAXES DUE

\$3,406.01

Apply For Third Party Notification By: 12/15/2014

CHECK BOX [] AND RETURN ENTIRE BILL FOR RECEIPT

Bill No. 001034 2014 TOWN & COUNTY TAXES 044200 22.002-3-4.35 RECEIVER'S STUB Town of: Freedom Pay By: 01/31/2014 Bank Code 017 0.00 3,406.01 3,406.01 School: Yorkshire/pioneer 02/28/2014 34.06 3,406.01 3,440.07 Property Address: 10251 Maple Grove Rd TOTAL TAXES DUE 03/31/2014 68.12 3,406.01 3,474.13 \$3,406.01

Rosier Timothy G Rosier Beth M 10251 Maple Grove Rd Delevan, ÑY 14042



* For Fiscal Year 01/01/2014 to 12/31/2014

* Warrant Date 12/11/2013

Bill No. Sequence No.

001063

1298

Page No. 1 of 1

MAKE CHECKS PAYABLE TO:

Freedom Tax Collector 1188 Eagle Street POB 89 Sandusky, NY 14133

716-492-0961 ext 1

TO PAY IN PERSON

1188 Eagle St Mon 9:00AM-1PM

Wed 1-4PM (Jan only)

Thurs 1-4PM (Jan only) & 6-9PM

Fri 9:00AM-1PM Sat 9:00AM - Noon

Sawyer Frank G Sawyer Patti A

11248 Brown School House

Freedom, NY 14065

SWIS S/B/L ADDRESS & LEGAL DESCRIPTION & CK DIGIT

13.002-1-20.2 044200

Address: 11248 Brown School House Rd

Town of: Freedom

School: Yorkshire/pioneer

NYS Tax & Finance School District Code:

98,900

100.00

210 - 1 Family Res Roll Sect. 1 **Parcel Dimensions:** 220.00 X 120.00

Account No. 1197 **Bank Code** 017

Estimated State Aid:

CNTY 19,991,024

TOWN 101,000

PROPERTY TAXPAYER'S BILL OF RIGHTS

The Total Assessed Value of this property is:

The Uniform Percentage of Value used to establish assessments in your municipality was:

The assessor estimates the Full Market Value of this property as of July 1, 2012 was:

98,900 If you feel your assessment is too high, you have the right to seek a reduction in the future. For further information, please talk to your assessor or go to www.cattco.org/real_property. Please note that the period for filing complaints

on the above assessment has passed.

For more information, call your assessor at 716/492-0961

Value Tax Purpose Full Value Estimate Value Exemption Exemption Tax Purpose Full Value Estimate Cw_15_vet/ 12,000 COUNTY 12,000

PROPERTY TAXI	E <u>S</u>		% Change From	Taxable Assessed Value or Units	Rates per \$1000	
Taxing Purpose		Total Tax Levy	Prior Year		or per Unit	Tax Amount
County Tax - 2014		974,852	6.0	86,900.00	8.311893	722.30
Medicaid		572,071	-1.1	86,900.00	4.877657	423.87
Town Tax - 2014		470,669	0.5	98,900.00	4.008312	396.42
Arcade Fire	TOTAL	51,819	8.6	98,900.00	.610259	60.35
If 65 or over, and the	is is your prima	ry residence, you may be				
eligible for a Sr. Cit	izen exemption.	You must apply by 3/1.				

Property description(s): 13 06 04

Penalty/Interest	Amount	<u> 1 otal Due</u>
0.00	1,602.94	1,602.94
16.03	1,602.94	1,618.97
32.06	1,602.94	1,635.00
	0.00 16.03	0.00 1,602.94 16.03 1,602.94

TOTAL TAXES DUE

\$1,602.94

Apply For Third Party Notification By: 12/15/2014

CHECK BOX [] AND RETURN ENTIRE BILL FOR RECEIPT

Bill No. 001063 2014 TOWN & COUNTY TAXES 044200 13.002-1-20.2 RECEIVER'S STUB Town of: Freedom Pay By: 01/31/2014 Bank Code 017 0.00 1,602,94 1,602,94 School: Yorkshire/pioneer 02/28/2014 16.03 1,602.94 1,618.97 Property Address: 11248 Brown School House Rd TOTAL TAXES DUE 03/31/2014 1,602.94 1,635.00 32.06 \$1,602.94

Sawyer Frank G Sawyer Patti A 11248 Brown School House Freedom, NY 14065



* For Fiscal Year 01/01/2014 to 12/31/2014

* Warrant Date 12/11/2013

Bill No. Sequence No.

001066 1299

Page No.

1299 1 of 1

MAKE CHECKS PAYABLE TO:

Freedom Tax Collector 1188 Eagle Street POB 89 Sandusky, NY 14133

716-492-0961 ext 1

TO PAY IN PERSON

1188 Eagle St Mon 9:00AM-1PM Wed 1-4PM (Jan only)

Thurs 1-4PM (Jan only) & 6-9PM

Fri 9:00AM-1PM

Sat 9:00AM - Noon

Schmidt Alicia M 782 Hughes St. Arcade, NY 14009

SWIS S/B/L ADDRESS & LEGAL DESCRIPTION & CK DIGIT

044200 6.004-1-48.3 Address: 782 Hughes Rd **Town of:** Freedom

School: Yorkshire/pioneer

NYS Tax & Finance School District Code:

108,400

100.00

108,400

210 - 1 Family Res Roll Sect. 1
Parcel Acreage: 3.75

Parcel Acreage: 3. Account No. 0966 Bank Code 017

Estimated State Aid:

CNTY 19,991,024

TOWN 101,000

PROPERTY TAXPAYER'S BILL OF RIGHTS

The Total Assessed Value of this property is:

The **Uniform Percentage of Value** used to establish assessments in your municipality was:

The assessor estimates the **Full Market Value** of this property **as of July 1, 2012 was:**

If you feel your assessment is too high, you have the right to seek a reduction in the future. For further information, please talk to your assessor or go to www.cattco.org/real_property. Please note that the period for filing complaints

on the above assessment has passed.

Exemption	Value	Tax Purpose	Full Value Estimate	Exemption	Value	Tax Purpose	Full Value Estimate
Exchiption	v aruc	Tux Turpose	I dii value Estillate	Excliption	v aruc	Tax Turpose	Tull value Estillate

PROPERTY TAX	ES		% Change From	Taxable Assessed Value or Units	Rates per \$1000		
Taxing Purpose		Total Tax Levy	Prior Year		or per Unit	Tax Amount	
County Tax - 2014		974,852	6.0	108,400.00	8.311893	901.01	
Medicaid		572,071	-1.1	108,400.00	4.877657	528.74	
Town Tax - 2014		470,669	0.5	108,400.00	4.008312	434.50	
Arcade Fire	TOTAL	51,819	8.6	108,400.00	.610259	66.15	
If 65 or over, and this is your primary residence, you may be							
eligible for a Sr. Citizen exemption. You must apply by 3/1.							
For more information, call your assessor at 716/492-0961							

Property description(s): 23 06 03

PENALTY SCHEDULE	renaity/interest	Amount	1 otal Due
Due By: 01/31/2014	0.00	1,930.40	1,930.40
02/28/2014	19.30	1,930.40	1,949.70
03/31/2014	38.61	1,930.40	1,969.01

TOTAL TAXES DUE

\$1,930.40

Apply For Third Party Notification By: 12/15/2014

Taxes paid by _____CA CH

CHECK BOX [] AND RETURN ENTIRE BILL FOR RECEIPT

Bill No. 001066 2014 TOWN & COUNTY TAXES 044200 6.004-1-48.3 RECEIVER'S STUB Town of: Freedom Pay By: 01/31/2014 Bank Code 017 0.00 1,930,40 1.930.40 School: Yorkshire/pioneer 02/28/2014 19.30 1,930.40 1,949.70 Property Address: 782 Hughes Rd TOTAL TAXES DUE 03/31/2014 38.61 1,930.40 1,969.01 \$1,930.40

Schmidt Alicia M 782 Hughes St. Arcade, NY 14009



* For Fiscal Year 01/01/2014 to 12/31/2014

* Warrant Date 12/11/2013

Bill No. Sequence No.

Page No.

001069

1 of 1

1300

MAKE CHECKS PAYABLE TO:

Freedom Tax Collector 1188 Eagle Street POB 89 Sandusky, NY 14133

716-492-0961 ext 1

TO PAY IN PERSON

1188 Eagle St Mon 9:00AM-1PM

Wed 1-4PM (Jan only) Thurs 1-4PM (Jan only) & 6-9PM

Fri 9:00AM-1PM

Sat 9:00AM - Noon

SWIS S/B/L ADDRESS & LEGAL DESCRIPTION & CK DIGIT

14.005-1-61 044200 Address: 1244 Eagle St Town of: Freedom

School: Yorkshire/pioneer

NYS Tax & Finance School District Code:

92,800

100.00

210 - 1 Family Res Roll Sect. 1 **Parcel Dimensions:** 120.00 X 230.00

Account No. 0218 **Bank Code** 017

Estimated State Aid:

CNTY 19,991,024

TOWN 101,000

PROPERTY TAXPAYER'S BILL OF RIGHTS

Schmidt Warren G

Schmidt Brenda R 1244 Eagle St

Arcade, NY 14009

The Total Assessed Value of this property is:

The Uniform Percentage of Value used to establish assessments in your municipality was:

The assessor estimates the Full Market Value of this property as of July 1, 2012 was:

92,800 If you feel your assessment is too high, you have the right to seek a reduction in the future. For further information, please talk to your assessor or go to www.cattco.org/real_property. Please note that the period for filing complaints

on the above assessment has passed.

For more information, call your assessor at 716/492-0961

Value Tax Purpose Full Value Estimate Value Exemption Exemption Tax Purpose Full Value Estimate

PROPERTY TAXI Taxing Purpose	<u>ES</u>	Total Tax Levy	% Change From <u>Prior Year</u>	Taxable Assessed Value or Units	Rates per \$1000 or per Unit	Tax Amount
County Tax - 2014		974,852	6.0	92,800.00	8.311893	771.34
Medicaid		572,071	-1.1	92,800.00	4.877657	452.65
Town Tax - 2014		470,669	0.5	92,800.00	4.008312	371.97
Arcade Fire	TOTAL	51,819	8.6	92,800.00	.610259	56.63
If 65 or over, and this is your primary residence, you may be						
eligible for a Sr. Citizen exemption. You must apply by 3/1.						

Property description(s): 38 06 03

Penaity/Interest	<u>Amount</u>	<u> 1 otai Due</u>
0.00	1,652.59	1,652.59
16.53	1,652.59	1,669.12
33.05	1,652.59	1,685.64
	16.53	0.00 1,652.59 16.53 1,652.59

TOTAL TAXES DUE

\$1,652.59

Apply For Third Party Notification By: 12/15/2014

CHECK BOX [] AND RETURN ENTIRE BILL FOR RECEIPT

Bill No. 2014 TOWN & COUNTY TAXES 001069 044200 14.005-1-61 RECEIVER'S STUB Town of: Freedom Pay By: 01/31/2014 Bank Code 017 0.00 1.652.59 1.652.59 School: Yorkshire/pioneer 02/28/2014 16.53 1,652.59 1,669.12 Property Address: TOTAL TAXES DUE 1244 Eagle St 03/31/2014 1,652.59 1,685.64 33.05 \$1,652.59

Schmidt Warren G Schmidt Brenda R 1244 Eagle St Arcade, NY 14009



* For Fiscal Year 01/01/2014 to 12/31/2014

* Warrant Date 12/11/2013

Bill No. Sequence No.

001070 1301

Page No.

1 of 1

MAKE CHECKS PAYABLE TO:

Freedom Tax Collector 1188 Eagle Street POB 89 Sandusky, NY 14133

716-492-0961 ext 1

TO PAY IN PERSON

1188 Eagle St Mon 9:00AM-1PM Wed 1-4PM (Jan only)

Thurs 1-4PM (Jan only) & 6-9PM

Fri 9:00AM-1PM Sat 9:00AM - Noon

Schuster Roberta 11611 Nys Rte 98 Freedom, NY 14065

SWIS S/B/L ADDRESS & LEGAL DESCRIPTION & CK DIGIT

6.003-2-37.2 044200 Address: 11611 Rte 98 Town of: Freedom

School: Yorkshire/pioneer

NYS Tax & Finance School District Code:

210 - 1 Family Res

Roll Sect. 1

Parcel Acreage: 1.10 Account No. 0743 **Bank Code** 017

Estimated State Aid:

CNTY 19,991,024 TOWN 101,000

88,700

100.00

88,700

PROPERTY TAXPAYER'S BILL OF RIGHTS

The Total Assessed Value of this property is:

The Uniform Percentage of Value used to establish assessments in your municipality was:

The assessor estimates the Full Market Value of this property as of July 1, 2012 was:

If you feel your assessment is too high, you have the right to seek a reduction in the future. For further information, please talk to your assessor or go to www.cattco.org/real_property. Please note that the period for filing complaints

on the above assessment has passed.

For more information, call your assessor at 716/492-0961

Value Tax Purpose Full Value Estimate Value Exemption Exemption Tax Purpose Full Value Estimate

PROPERTY TAX Taxing Purpose	<u>ES</u>	Total Tax Levy	% Change From Prior Year	Taxable Assessed Value or Units	Rates per \$1000 or per Unit	Tax Amount
Taxing I ui posc		Total Tax Levy	11101 1 Cal		or per cint	1 ax Amount
County Tax - 2014		974,852	6.0	88,700.00	8.311893	737.26
Medicaid		572,071	-1.1	88,700.00	4.877657	432.65
Town Tax - 2014		470,669	0.5	88,700.00	4.008312	355.54
Arcade Fire	TOTAL	51,819	8.6	88,700.00	.610259	54.13
Light	TOTAL	2,500	0.0	88,700.00	.245637	21.79
If 65 or over, and this is your primary residence, you may be						
eligible for a Sr. Citizen exemption. You must apply by 3/1.						

Property description(s): 07 06 04

Penalty/Interest	Amount	<u> 1 otal Due</u>
0.00	1,601.37	1,601.37
16.01	1,601.37	1,617.38
32.03	1,601.37	1,633.40
	0.00 16.01	0.00 1,601.37 16.01 1,601.37

TOTAL TAXES DUE

\$1,601.37

Apply For Third Party Notification By: 12/15/2014

CHECK BOX [] AND RETURN ENTIRE BILL FOR RECEIPT

Bill No. 001070 2014 TOWN & COUNTY TAXES 044200 6.003-2-37.2 RECEIVER'S STUB Town of: Freedom Pay By: 01/31/2014 Bank Code 017 0.00 1.601.37 1,601.37 School: Yorkshire/pioneer 02/28/2014 16.01 1,601.37 1,617.38 Property Address: 11611 Rte 98 TOTAL TAXES DUE 03/31/2014 1,601.37 1,633.40 32.03 \$1,601.37

Schuster Roberta 11611 Nys Rte 98 Freedom, NY 14065



* For Fiscal Year 01/01/2014 to 12/31/2014

* Warrant Date 12/11/2013

Bill No. Sequence No.

001071

Page No.

1302 1 of 1

MAKE CHECKS PAYABLE TO:

Freedom Tax Collector 1188 Eagle Street POB 89 Sandusky, NY 14133

716-492-0961 ext 1

TO PAY IN PERSON

1188 Eagle St Mon 9:00AM-1PM

Wed 1-4PM (Jan only)

Thurs 1-4PM (Jan only) & 6-9PM

Fri 9:00AM-1PM Sat 9:00AM - Noon

Schwab Charles N Schwab Barbara 1559 Green Rd Freedom, NY 14065

SWIS S/B/L ADDRESS & LEGAL DESCRIPTION & CK DIGIT

14.001-1-5.2 044200 Address: 1559 Green Rd Town of: Freedom

Yorkshire/pioneer School:

NYS Tax & Finance School District Code:

131.900

100.00

131.900

210 - 1 Family Res Roll Sect. 1

Parcel Acreage: 4.98 Account No. 0888 **Bank Code** 017

Estimated State Aid:

CNTY 19,991,024

TOWN 101,000

PROPERTY TAXPAYER'S BILL OF RIGHTS

The Total Assessed Value of this property is:

The Uniform Percentage of Value used to establish assessments in your municipality was:

The assessor estimates the Full Market Value of this property as of July 1, 2012 was: If you feel your assessment is too high, you have the right to seek a reduction in the future. For further information,

please talk to your assessor or go to www.cattco.org/real_property. Please note that the period for filing complaints on the above assessment has passed.

For more information, call your assessor at 716/492-0961

Value Tax Purpose Full Value Estimate Value Exemption Exemption Tax Purpose Full Value Estimate

PROPERTY TAXE Taxing Purpose	<u>S</u>	<u>Total Tax Levy</u>	% Change From <u>Prior Year</u>	Taxable Assessed Value or Units	Rates per \$1000 or per Unit	Tax Amount
County Tax - 2014		974,852	6.0	131,900.00	8.311893	1,096.34
Medicaid		572,071	-1.1	131,900.00	4.877657	643.36
Town Tax - 2014		470,669	0.5	131,900.00	4.008312	528.70
Arcade Fire	TOTAL	51,819	8.6	131,900.00	.610259	80.49
If 65 or over, and this is your primary residence, you may be						
eligible for a Sr. Citizen exemption. You must apply by 3/1.						

Property description(s): 06 06 03

PENALTY SCHEDULE	Penaity/Interest	Amount	Total Due	T
Due By: 01/31/2014	0.00	2,348.89	2,348.89	TO
02/28/2014	23.49	2,348.89	2,372.38	
03/31/2014	46.98	2,348.89	2,395.87	

OTAL TAXES DUE

\$2,348.89

Apply For Third Party Notification By: 12/15/2014

CHECK BOX [] AND RETURN ENTIRE BILL FOR RECEIPT

Bill No. 001071 2014 TOWN & COUNTY TAXES 044200 14.001-1-5.2 RECEIVER'S STUB Town of: Freedom Pay By: 01/31/2014 Bank Code 017 0.00 2,348.89 2,348.89 School: Yorkshire/pioneer 02/28/2014 23.49 2,348.89 2,372.38 Property Address: 1559 Green Rd TOTAL TAXES DUE 03/31/2014 46.98 2,348.89 2,395.87 \$2,348.89

Schwab Charles N Schwab Barbara 1559 Green Rd Freedom, NY 14065



* For Fiscal Year 01/01/2014 to 12/31/2014

MAKE CHECKS PAYABLE TO:

Freedom Tax Collector

Sandusky, NY 14133

716-492-0961 ext 1

1188 Eagle Street POB 89

* Warrant Date 12/11/2013

1188 Eagle St Mon 9:00AM-1PM

Thurs 1-4PM (Jan only) & 6-9PM

Wed 1-4PM (Jan only)

Fri 9:00AM-1PM

Sat 9:00AM - Noon

Bill No. Sequence No.

Page No.

CNTY 19,991,024

TOWN 101,000

001089

1 of 1

1303

SWIS S/B/L ADDRESS & LEGAL DESCRIPTION & CK DIGIT TO PAY IN PERSON

6.003-2-12 044200 Address: 11647 Rte 98 Town of: Freedom

> School: Yorkshire/pioneer

NYS Tax & Finance School District Code:

Parcel Acreage: 1.10 0181

017

210 - 1 Family Res Roll Sect. 1

108,900

100.00

108,900

Account No. **Bank Code**

Estimated State Aid:

PROPERTY TAXPAYER'S BILL OF RIGHTS

Shanley Colleen V

11657 Rte 98 Freedom, NY 14065

The Total Assessed Value of this property is:

For more information, call your assessor at 716/492-0961

The Uniform Percentage of Value used to establish assessments in your municipality was: The assessor estimates the Full Market Value of this property as of July 1, 2012 was:

If you feel your assessment is too high, you have the right to seek a reduction in the future. For further information, please talk to your assessor or go to www.cattco.org/real_property. Please note that the period for filing complaints on the above assessment has passed.

Value Tax Purpose Full Value Estimate Value Exemption Exemption Tax Purpose Full Value Estimate

PROPERTY TAX	<u>ES</u>		% Change From	Taxable Assessed Value or Units	Rates per \$1000	
Taxing Purpose		Total Tax Levy	Prior Year	1 4114 0 1 2 5 1 1 1 1 1 1 1 1 1 1 1 1 1 1 1 1 1	or per Unit	Tax Amount
County Tax - 2014		974,852	6.0	108,900.00	8.311893	905.17
Medicaid		572,071	-1.1	108,900.00	4.877657	531.18
Town Tax - 2014		470,669	0.5	108,900.00	4.008312	436.51
Arcade Fire	TOTAL	51,819	8.6	108,900.00	.610259	66.46
Light	TOTAL	2,500	0.0	108,900.00	.245637	26.75
If 65 or over, and this is your primary residence, you may be						
eligible for a Sr. Citizen exemption. You must apply by 3/1.						

Property description(s): 07 06 04

PENALTY SCHEDULE	Penalty/Interest	Amount	Total Due	TO
Due By: 01/31/2014	0.00	1,966.07	1,966.07	TO
02/28/2014	19.66	1,966.07	1,985.73	
03/31/2014	39.32	1,966.07	2,005.39	

DTAL TAXES DUE

\$1,966.07

Apply For Third Party Notification By: 12/15/2014

CHECK BOX [] AND RETURN ENTIRE BILL FOR RECEIPT

Bill No. 001089 2014 TOWN & COUNTY TAXES 044200 RECEIVER'S STUB 6.003-2-12 Town of: Freedom Pay By: 01/31/2014 Bank Code 017 0.00 1.966.07 1.966.07 School: Yorkshire/pioneer 02/28/2014 19.66 1,966.07 1,985.73 Property Address: 11647 Rte 98 TOTAL TAXES DUE 03/31/2014 39.32 1,966.07 2,005.39 \$1,966.07

Shanley Colleen V 11657 Rte 98 Freedom, NY 14065



* For Fiscal Year 01/01/2014 to 12/31/2014

* Warrant Date 12/11/2013

Bill No. Sequence No.

001095 1304

Page No.

1304 1 of 1

MAKE CHECKS PAYABLE TO:

Freedom Tax Collector 1188 Eagle Street POB 89 Sandusky, NY 14133

716-492-0961 ext 1

TO PAY IN PERSON

1188 Eagle St Mon 9:00AM-1PM

Wed 1-4PM (Jan only)

Thurs 1-4PM (Jan only) & 6-9PM

Fri 9:00AM-1PM Sat 9:00AM - Noon

Sherwood Mark A 11385 Nys Rte 98 Freedom, NY 14065 SWIS S/B/L ADDRESS & LEGAL DESCRIPTION & CK DIGIT

 044200
 14.005-2-12

 Address:
 11385 Rte 98

 Town of:
 Freedom

School: Yorkshire/pioneer

NYS Tax & Finance School District Code:

70,300

100.00

70,300

210 - 1 Family Res **Roll Sect.** 1 **Parcel Dimensions:** 70.00 X 90.00

Account No. 0290 Bank Code 017

Estimated State Aid:

CNTY 19,991,024

TOWN 101,000

PROPERTY TAXPAYER'S BILL OF RIGHTS

The Total Assessed Value of this property is:

The **Uniform Percentage of Value** used to establish assessments in your municipality was: The assessor estimates the **Full Market Value** of this property **as of July 1, 2012 was:**

If you feel your assessment is too high, you have the right to seek a reduction in the future. For further information, please talk to your assessor or go to www.cattco.org/real_property. Please note that the period for filing complaints

on the above assessment has passed.

eligible for a Sr. Citizen exemption. You must apply by 3/1. For more information, call your assessor at 716/492-0961

<u>Exemption</u> <u>Value Tax Purpose</u> <u>Full Value Estimate</u> <u>Exemption</u> <u>Value Tax Purpose</u> <u>Full Value Estimate</u>

PROPERTY TAX Taxing Purpose	<u>ES</u>	Total Tax Levy	% Change From <u>Prior Year</u>	Taxable Assessed Value or Units	Rates per \$1000 or per Unit	Tax Amount
County Tax - 2014		974,852	6.0	70,300.00	8.311893	584.33
Medicaid		572,071	-1.1	70,300.00	4.877657	342.90
Town Tax - 2014		470,669	0.5	70,300.00	4.008312	281.78
Arcade Fire	TOTAL	51,819	8.6	70,300.00	.610259	42.90
Light	TOTAL	2,500	0.0	70,300.00	.245637	17.27
If 65 or over, and this is your primary residence, you may be						

Property description(s): 38 06 03

PENALTY SCHEDULE	Penaity/Interest	<u>Amount</u>	Total Due
Due By: 01/31/2014	0.00	1,269.18	1,269.18
02/28/2014	12.69	1,269.18	1,281.87
03/31/2014	25.38	1,269.18	1,294.56

TOTAL TAXES DUE

\$1,269.18

Apply For Third Party Notification By: 12/15/2014

Taxes paid by _____CA CH

CHECK BOX [] AND RETURN ENTIRE BILL FOR RECEIPT

Bill No. 001095 2014 TOWN & COUNTY TAXES 044200 14.005-2-12 RECEIVER'S STUB Town of: Freedom Pay By: 01/31/2014 Bank Code 017 0.00 1.269.18 1,269.18 School: Yorkshire/pioneer 02/28/2014 12.69 1,269.18 1,281.87 Property Address: 11385 Rte 98 TOTAL TAXES DUE 03/31/2014 25.38 1,269.18 1,294.56 \$1,269.18

Sherwood Mark A 11385 Nys Rte 98 Freedom, NY 14065



* For Fiscal Year 01/01/2014 to 12/31/2014

* Warrant Date 12/11/2013

Bill No. Sequence No.

001116

Page No.

1305 1 of 1

MAKE CHECKS PAYABLE TO:

Freedom Tax Collector 1188 Eagle Street POB 89 Sandusky, NY 14133

716-492-0961 ext 1

TO PAY IN PERSON

1188 Eagle St Mon 9:00AM-1PM Wed 1-4PM (Jan only)

Thurs 1-4PM (Jan only) & 6-9PM

Fri 9:00AM-1PM Sat 9:00AM - Noon

Smith Colby D 11686 North Rd Freedom, NY 14065

SWIS S/B/L ADDRESS & LEGAL DESCRIPTION & CK DIGIT

6.004-1-40.2 044200 Address: 11686 North Rd Town of: Freedom

School: Yorkshire/pioneer

NYS Tax & Finance School District Code:

82,500

240 - Rural res Roll Sect. 1

Parcel Acreage: 13.85 Account No. 0990 **Bank Code** 017

Estimated State Aid:

CNTY 19,991,024

TOWN 101,000

PROPERTY TAXPAYER'S BILL OF RIGHTS

The Total Assessed Value of this property is:

The Uniform Percentage of Value used to establish assessments in your municipality was: 100.00 The assessor estimates the Full Market Value of this property as of July 1, 2012 was: 82,500

If you feel your assessment is too high, you have the right to seek a reduction in the future. For further information, please talk to your assessor or go to www.cattco.org/real_property. Please note that the period for filing complaints on the above assessment has passed.

For more information, call your assessor at 716/492-0961

Value Tax Purpose Full Value Estimate Value Exemption Exemption Tax Purpose Full Value Estimate

PROPERTY TAX Taxing Purpose	<u>ES</u>	Total Tax Levy	% Change From <u>Prior Year</u>	Taxable Assessed Value or Units	Rates per \$1000 or per Unit	Tax Amount
County Tax - 2014		974,852	6.0	82,500.00	8.311893	685.73
Medicaid		572,071	-1.1	82,500.00	4.877657	402.41
Town Tax - 2014		470,669	0.5	82,500.00	4.008312	330.69
Arcade Fire	TOTAL	51,819	8.6	82,500.00	.610259	50.35
If 65 or over, and this is your primary residence, you may be						
eligible for a Sr. Ci	tizen exemption.	You must apply by 3/1.				

Property description(s): 15 06 03

Penaity/Interest	Amount	<u> 1 otai Due</u>
0.00	1,469.18	1,469.18
14.69	1,469.18	1,483.87
29.38	1,469.18	1,498.56
	0.00 14.69	14.69 1,469.18

TOTAL TAXES DUE

\$1,469.18

Apply For Third Party Notification By: 12/15/2014

CHECK BOX [] AND RETURN ENTIRE BILL FOR RECEIPT

Bill No. 001116 2014 TOWN & COUNTY TAXES 044200 6.004-1-40.2 RECEIVER'S STUB Town of: Freedom Pay By: 01/31/2014 Bank Code 017 0.00 1,469.18 1,469.18 School: Yorkshire/pioneer 02/28/2014 14.69 1,469.18 1,483.87 Property Address: 11686 North Rd TOTAL TAXES DUE 03/31/2014 29.38 1,469.18 1,498.56 \$1,469.18

Smith Colby D 11686 North Rd Freedom, NY 14065



* For Fiscal Year 01/01/2014 to 12/31/2014

* Warrant Date 12/11/2013

Bill No. Sequence No.

001146

Page No.

1306 1 of 1

MAKE CHECKS PAYABLE TO:

Freedom Tax Collector 1188 Eagle Street POB 89 Sandusky, NY 14133

716-492-0961 ext 1

TO PAY IN PERSON

1188 Eagle St Mon 9:00AM-1PM

Wed 1-4PM (Jan only)

Thurs 1-4PM (Jan only) & 6-9PM

Fri 9:00AM-1PM Sat 9:00AM - Noon

Souder Matthew T 10368 Sandbank Rd Freedom, NY 14065

SWIS S/B/L ADDRESS & LEGAL DESCRIPTION & CK DIGIT

23.001-1-6 044200

Address: 10368 Sandbank Rd

Town of: Freedom

School: Yorkshire/pioneer

NYS Tax & Finance School District Code:

72,800

100.00

72,800

210 - 1 Family Res Roll Sect. 1 **Parcel Dimensions:** 153.00 X 260.00

Account No. 0389 **Bank Code** 017

Estimated State Aid:

CNTY 19,991,024

TOWN 101,000

PROPERTY TAXPAYER'S BILL OF RIGHTS

The Total Assessed Value of this property is:

The Uniform Percentage of Value used to establish assessments in your municipality was:

The assessor estimates the Full Market Value of this property as of July 1, 2012 was:

If you feel your assessment is too high, you have the right to seek a reduction in the future. For further information, please talk to your assessor or go to www.cattco.org/real_property. Please note that the period for filing complaints

on the above assessment has passed.

For more information, call your assessor at 716/492-0961

Exemption	Value	Tax Purpose	Full Value Estimate	Exemption	Value	Tax Purpose	Full Value Estimate
Exchiption	v aruc	Tux Turpose	I dii value Estillate	Excliption	v aruc	Tax Turpose	Tull value Estillate

PROPERTY TAXES Taxing Purpose	<u>Total</u>	Tax Levy	% Change From <u>Prior Year</u>	Taxable Assessed Value or Units	Rates per \$1000 or per Unit	Tax Amount	
County Tax - 2014		974,852	6.0	72,800.00	8.311893	605.11	
Medicaid		572,071	-1.1	72,800.00	4.877657	355.09	
Town Tax - 2014		470,669	0.5	72,800.00	4.008312	291.81	
Famersville Fire TC	OTAL	20,463	15.3	72,800.00	1.016363	73.99	
If 65 or over, and this is your primary residence, you may be eligible for a Sr. Citizen exemption. You must apply by 3/1.							

Property description(s): 34 06 03

Penaity/Interest	<u>Amount</u>	<u> 1 otai Due</u>
0.00	1,326.00	1,326.00
13.26	1,326.00	1,339.26
26.52	1,326.00	1,352.52
	0.00 13.26	0.00 1,326.00 13.26 1,326.00

TOTAL TAXES DUE

\$1,326.00

Apply For Third Party Notification By: 12/15/2014

CHECK BOX [] AND RETURN ENTIRE BILL FOR RECEIPT

Bill No. 001146 2014 TOWN & COUNTY TAXES 044200 RECEIVER'S STUB 23.001-1-6 Town of: Freedom Pay By: 01/31/2014 Bank Code 017 0.00 1.326.00 1,326.00 School: Yorkshire/pioneer 02/28/2014 13.26 1,326.00 1,339.26 Property Address: 10368 Sandbank Rd TOTAL TAXES DUE 03/31/2014 26.52 1,326.00 1,352.52 \$1,326.00

Souder Matthew T 10368 Sandbank Rd Freedom, NY 14065



* For Fiscal Year 01/01/2014 to 12/31/2014

* Warrant Date 12/11/2013

Bill No. Sequence No.

001154 1307

Page No. 1 of 1

MAKE CHECKS PAYABLE TO:

Freedom Tax Collector 1188 Eagle Street POB 89 Sandusky, NY 14133

716-492-0961 ext 1

TO PAY IN PERSON

1188 Eagle St Mon 9:00AM-1PM Wed 1-4PM (Jan only)

Thurs 1-4PM (Jan only) & 6-9PM

Fri 9:00AM-1PM Sat 9:00AM - Noon

Sprague Diana 11778 Rte 98 Freedom, NY 14065

SWIS S/B/L ADDRESS & LEGAL DESCRIPTION & CK DIGIT

6.003-1-17 044200 Address: 11778 Rte 98 Town of: Freedom

School: Yorkshire/pioneer

NYS Tax & Finance School District Code:

69,100

100.00

69,100

210 - 1 Family Res Roll Sect. 1 1.14

Parcel Acreage: Account No. 0551 **Bank Code** 017

Estimated State Aid:

CNTY 19,991,024

TOWN 101,000

PROPERTY TAXPAYER'S BILL OF RIGHTS

The Total Assessed Value of this property is:

The Uniform Percentage of Value used to establish assessments in your municipality was: The assessor estimates the Full Market Value of this property as of July 1, 2012 was:

If you feel your assessment is too high, you have the right to seek a reduction in the future. For further information, please talk to your assessor or go to www.cattco.org/real_property. Please note that the period for filing complaints

on the above assessment has passed.

Exemption	Value	Tax Purpose	Full Value Estimate	Exemption	Value	Tax Purpose	Full Value Estimate
Exchiption	v aruc	Tux Turpose	I dii value Estillate	Excliption	v aruc	Tax Turpose	Tull value Estillate

PROPERTY TAX Taxing Purpose	<u>ES</u>	Total Tax Levy	% Change From Prior Year	Taxable Assessed Value or Units	Rates per \$1000 or per Unit	Tax Amount
					<u></u>	
County Tax - 2014		974,852	6.0	69,100.00	8.311893	574.35
Medicaid		572,071	-1.1	69,100.00	4.877657	337.05
Town Tax - 2014		470,669	0.5	69,100.00	4.008312	276.97
Arcade Fire	TOTAL	51,819	8.6	69,100.00	.610259	42.17
If 65 or over, and this is your primary residence, you may be						
eligible for a Sr. Citizen exemption. You must apply by 3/1.						
For more information	on, call your ass	essor at 716/492-0961				

Property description(s): 07 06 04

Penaity/Interest	Amount	<u> 1 otal Due</u>
0.00	1,230.54	1,230.54
12.31	1,230.54	1,242.85
24.61	1,230.54	1,255.15
	0.00 12.31	0.00 1,230.54 12.31 1,230.54

TOTAL TAXES DUE

\$1,230.54

Apply For Third Party Notification By: 12/15/2014

CHECK BOX [] AND RETURN ENTIRE BILL FOR RECEIPT

Bill No. 2014 TOWN & COUNTY TAXES 001154 044200 RECEIVER'S STUB 6.003-1-17 Town of: Freedom Pay By: 01/31/2014 Bank Code 017 0.00 1.230.54 1,230.54 School: Yorkshire/pioneer 02/28/2014 12.31 1,230.54 1,242.85 Property Address: 11778 Rte 98 TOTAL TAXES DUE 03/31/2014 24.61 1,230.54 1,255.15 \$1,230.54

Sprague Diana 11778 Rte 98 Freedom, NY 14065



* For Fiscal Year 01/01/2014 to 12/31/2014

* Warrant Date 12/11/2013

Bill No. Sequence No.

001165

Page No.

1308 1 of 1

MAKE CHECKS PAYABLE TO:

Freedom Tax Collector 1188 Eagle Street POB 89 Sandusky, NY 14133

716-492-0961 ext 1

TO PAY IN PERSON

1188 Eagle St Mon 9:00AM-1PM Wed 1-4PM (Jan only)

Thurs 1-4PM (Jan only) & 6-9PM

Fri 9:00AM-1PM Sat 9:00AM - Noon

Stief Janet 1316 Eagle St Arcade, NY 14009

SWIS S/B/L ADDRESS & LEGAL DESCRIPTION & CK DIGIT

14.005-1-49 044200 Address: 1316 Eagle St Town of: Freedom

School: Yorkshire/pioneer

NYS Tax & Finance School District Code: 210 - 1 Family Res Roll Sect. 1

Parcel Dimensions: 202.70 X 126.00

55.500

100.00

55.500

Account No. 0093 **Bank Code** 017

Estimated State Aid:

CNTY 19,991,024

TOWN 101,000

PROPERTY TAXPAYER'S BILL OF RIGHTS

The Total Assessed Value of this property is:

For more information, call your assessor at 716/492-0961

The Uniform Percentage of Value used to establish assessments in your municipality was: The assessor estimates the Full Market Value of this property as of July 1, 2012 was:

If you feel your assessment is too high, you have the right to seek a reduction in the future. For further information, please talk to your assessor or go to www.cattco.org/real_property. Please note that the period for filing complaints on the above assessment has passed.

Value Tax Purpose Full Value Estimate Value Exemption Exemption Tax Purpose Full Value Estimate

PROPERTY TAX Taxing Purpose	<u>ŒS</u>	Total Tax Levy	% Change From <u>Prior Year</u>	Taxable Assessed Value or Units	Rates per \$1000 or per Unit	Tax Amount		
County Tax - 2014		974,852	6.0	55,500.00	8.311893	461.31		
Medicaid		572,071	-1.1	55,500.00	4.877657	270.71		
Town Tax - 2014		470,669	0.5	55,500.00	4.008312	222.46		
Arcade Fire	TOTAL	51,819	8.6	55,500.00	.610259	33.87		
Light	TOTAL	2,500	0.0	55,500.00	.245637	13.63		
If 65 or over, and this is your primary residence, you may be								
eligible for a Sr. Ci	eligible for a Sr. Citizen exemption. You must apply by 3/1.							

Property description(s): 38 06 03

SCHEDULE	renaity/interest	Amount	Total Due
1/31/2014	0.00	1,001.98	1,001.98
2/28/2014	10.02	1,001.98	1,012.00
3/31/2014	20.04	1,001.98	1,022.02
	1/31/2014 2/28/2014	1/31/2014 0.00 2/28/2014 10.02	1/31/2014 0.00 1,001.98 2/28/2014 10.02 1,001.98

TOTAL TAXES DUE

\$1,001.98

Apply For Third Party Notification By: 12/15/2014

CHECK BOX [] AND RETURN ENTIRE BILL FOR RECEIPT

Bill No. 001165 2014 TOWN & COUNTY TAXES 044200 14.005-1-49 RECEIVER'S STUB Freedom Town of: Pay By: 01/31/2014 Bank Code 017 0.00 1.001.98 1.001.98 School: Yorkshire/pioneer 02/28/2014 10.02 1,001.98 1,012.00 Property Address: TOTAL TAXES DUE 1316 Eagle St 03/31/2014 20.04 1,001.98 1,022.02 \$1,001.98

Stief Janet 1316 Eagle St Arcade, NY 14009



* For Fiscal Year 01/01/2014 to 12/31/2014

* Warrant Date 12/11/2013

Bill No. Sequence No.

001170

Roll Sect. 1

Page No.

1309 1 of 1

MAKE CHECKS PAYABLE TO:

Freedom Tax Collector 1188 Eagle Street POB 89 Sandusky, NY 14133

716-492-0961 ext 1

TO PAY IN PERSON

1188 Eagle St Mon 9:00AM-1PM Wed 1-4PM (Jan only)

Thurs 1-4PM (Jan only) & 6-9PM

Fri 9:00AM-1PM Sat 9:00AM - Noon

Stiles Christopher D Stiles Bridget N 11906 North Rd Freedom, NY 14065

SWIS S/B/L ADDRESS & LEGAL DESCRIPTION & CK DIGIT

6.004-1-4.25 044200 Address: 11906 North Rd Town of: Freedom

School:

Yorkshire/pioneer

NYS Tax & Finance School District Code:

210 - 1 Family Res Parcel Acreage: 4.90

134,700

100.00

134,700

Account No. 1276 **Bank Code** 017

Estimated State Aid:

CNTY 19,991,024

TOWN 101,000

PROPERTY TAXPAYER'S BILL OF RIGHTS

The Total Assessed Value of this property is:

The Uniform Percentage of Value used to establish assessments in your municipality was: The assessor estimates the Full Market Value of this property as of July 1, 2012 was:

If you feel your assessment is too high, you have the right to seek a reduction in the future. For further information, please talk to your assessor or go to www.cattco.org/real_property. Please note that the period for filing complaints

on the above assessment has passed.

For more information, call your assessor at 716/492-0961

Value Tax Purpose Full Value Estimate Value Exemption Exemption Tax Purpose Full Value Estimate

PROPERTY TAX Taxing Purpose	<u>ES</u>	Total Tax Levy	% Change From <u>Prior Year</u>	Taxable Assessed Value or Units	Rates per \$1000 or per Unit	Tax Amount		
County Tax - 2014		974,852	6.0	134,700.00	8.311893	1,119.61		
Medicaid		572,071	-1.1	134,700.00	4.877657	657.02		
Town Tax - 2014		470,669	0.5	134,700.00	4.008312	539.92		
Arcade Fire	TOTAL	51,819	8.6	134,700.00	.610259	82.20		
If 65 or over, and this is your primary residence, you may be								
eligible for a Sr. Ci	eligible for a Sr. Citizen exemption. You must apply by 3/1.							

Property description(s): 16 06 03

Ff 174.00

PENALTY SCHEDULE	Penalty/Interest	<u>Amount</u>	Total Due	
Due By: 01/31/2014	0.00	2,398.75	2,398.75	
02/28/2014	23.99	2,398.75	2,422.74	
03/31/2014	47.98	2,398.75	2,446.73	

TOTAL TAXES DUE

47.98

\$2,398.75

001170

\$2,398.75

Apply For Third Party Notification By: 12/15/2014

2,446.73

CHECK BOX [] AND RETURN ENTIRE BILL FOR RECEIPT

Bill No. 2014 TOWN & COUNTY TAXES 044200 6.004-1-4.25 RECEIVER'S STUB Town of: Freedom Pay By: 01/31/2014 Bank Code 017 0.00 2.398.75 2,398,75 School: Yorkshire/pioneer 02/28/2014 23.99 2,398.75 2,422.74 Property Address: 11906 North Rd TOTAL TAXES DUE

03/31/2014

Stiles Christopher D Stiles Bridget N 11906 North Rd Freedom, NY 14065

2,398.75

* For Fiscal Year 01/01/2014 to 12/31/2014

* Warrant Date 12/11/2013

Bill No. Sequence No.

Page No.

001179

1310 1 of 1

MAKE CHECKS PAYABLE TO:

Freedom Tax Collector 1188 Eagle Street POB 89 Sandusky, NY 14133

716-492-0961 ext 1

TO PAY IN PERSON

1188 Eagle St Mon 9:00AM-1PM

Wed 1-4PM (Jan only) Thurs 1-4PM (Jan only) & 6-9PM

Fri 9:00AM-1PM Sat 9:00AM - Noon

Stumpf Kerry A 11150 Galen Hill Rd Freedom, NY 14065

SWIS S/B/L ADDRESS & LEGAL DESCRIPTION & CK DIGIT

14.001-3-16 044200

Address: 11150 Galen Hill Rd

Town of: Freedom

School: Yorkshire/pioneer

NYS Tax & Finance School District Code:

67,300

100.00

67,300

210 - 1 Family Res Roll Sect. 1

Parcel Acreage: 1.34 Account No. 0574

Bank Code 017

Estimated State Aid:

CNTY 19,991,024

TOWN 101,000

PROPERTY TAXPAYER'S BILL OF RIGHTS

The Total Assessed Value of this property is:

The Uniform Percentage of Value used to establish assessments in your municipality was: The assessor estimates the Full Market Value of this property as of July 1, 2012 was:

If you feel your assessment is too high, you have the right to seek a reduction in the future. For further information, please talk to your assessor or go to www.cattco.org/real_property. Please note that the period for filing complaints

on the above assessment has passed.

For more information, call your assessor at 716/492-0961

Value Tax Purpose Full Value Estimate Value Exemption Exemption Tax Purpose Full Value Estimate

PROPERTY TAXES			% Change From	Taxable Assessed Value or Units	Rates per \$1000				
Taxing Purpose		Total Tax Levy	Prior Year		or per Unit	Tax Amount			
County Tax - 2014		974,852	6.0	67,300.00	8.311893	559.39			
Medicaid		572,071	-1.1	67,300.00	4.877657	328.27			
Town Tax - 2014		470,669	0.5	67,300.00	4.008312	269.76			
Famersville Fire	TOTAL	20,463	15.3	67,300.00	1.016363	68.40			
If 65 or over, and this is your primary residence, you may be									
eligible for a Sr. Citize	eligible for a Sr. Citizen exemption. You must apply by 3/1.								

Property description(s): 29 06 03

PENALTY SCHEDULE	renaity/interest	Amount	1 otal Due
Due By: 01/31/2014	0.00	1,225.82	1,225.82
02/28/2014	12.26	1,225.82	1,238.08
03/31/2014	24.52	1,225.82	1,250.34

TOTAL TAXES DUE

\$1,225.82

Apply For Third Party Notification By: 12/15/2014

CHECK BOX [] AND RETURN ENTIRE BILL FOR RECEIPT

Bill No. 001179 2014 TOWN & COUNTY TAXES 044200 14.001-3-16 RECEIVER'S STUB Town of: Freedom Pay By: 01/31/2014 Bank Code 017 0.00 1.225.82 1,225.82 School: Yorkshire/pioneer 02/28/2014 12.26 1,225.82 1,238.08 Property Address: 11150 Galen Hill Rd TOTAL TAXES DUE 03/31/2014 24.52 1,225.82 1,250.34 \$1,225.82

Stumpf Kerry A 11150 Galen Hill Rd Freedom, NY 14065



* For Fiscal Year 01/01/2014 to 12/31/2014

* Warrant Date 12/11/2013

Bill No. Sequence No.

001186

Roll Sect. 1

Page No.

1311 1 of 1

MAKE CHECKS PAYABLE TO:

Freedom Tax Collector 1188 Eagle Street POB 89 Sandusky, NY 14133

716-492-0961 ext 1

TO PAY IN PERSON

1188 Eagle St Mon 9:00AM-1PM

Wed 1-4PM (Jan only)

Thurs 1-4PM (Jan only) & 6-9PM

Fri 9:00AM-1PM Sat 9:00AM - Noon

Szpara Gregory R Szpara Donna 1560 Green Rd Freedom, NY 14065

SWIS S/B/L ADDRESS & LEGAL DESCRIPTION & CK DIGIT

6.003-2-40.9 044200 Address: 1560 Green Rd

Town of: Freedom

Yorkshire/pioneer School:

NYS Tax & Finance School District Code:

210 - 1 Family Res 4.35

163,000

100.00

163,000

Parcel Acreage: Account No. 1177 **Bank Code** 017

Estimated State Aid:

CNTY 19,991,024

TOWN 101,000

PROPERTY TAXPAYER'S BILL OF RIGHTS

The Total Assessed Value of this property is:

The Uniform Percentage of Value used to establish assessments in your municipality was:

The assessor estimates the Full Market Value of this property as of July 1, 2012 was: If you feel your assessment is too high, you have the right to seek a reduction in the future. For further information,

please talk to your assessor or go to www.cattco.org/real_property. Please note that the period for filing complaints on the above assessment has passed.

For more information, call your assessor at 716/492-0961

Value Tax Purpose Full Value Estimate Value Exemption Exemption Tax Purpose Full Value Estimate

PROPERTY TAX	<u>ES</u>		% Change From	Taxable Assessed Value or Units	Rates per \$1000	
Taxing Purpose		Total Tax Levy	Prior Year		or per Unit	Tax Amount
County Tax - 2014		974,852	6.0	163,000.00	8.311893	1,354.84
Medicaid		572,071	-1.1	163,000.00	4.877657	795.06
Town Tax - 2014		470,669	0.5	163,000.00	4.008312	653.35
Arcade Fire	TOTAL	51,819	8.6	163,000.00	.610259	99.47
If 65 or over, and this is your primary residence, you may be						
eligible for a Sr. Citizen exemption. You must apply by 3/1.						

Property description(s): 07 06 04

Penaity/Interest	Amount	<u> 1 otai Due</u>
0.00	2,902.72	2,902.72
29.03	2,902.72	2,931.75
58.05	2,902.72	2,960.77
	0.00 29.03	0.00 2,902.72 29.03 2,902.72

TOTAL TAXES DUE

\$2,902.72

Apply For Third Party Notification By: 12/15/2014

CHECK BOX [] AND RETURN ENTIRE BILL FOR RECEIPT

Bill No. 2014 TOWN & COUNTY TAXES 001186 044200 6.003-2-40.9 RECEIVER'S STUB Town of: Freedom Pay By: 01/31/2014 Bank Code 017 0.00 2,902,72 2,902,72 School: Yorkshire/pioneer 02/28/2014 29.03 2,902.72 2,931.75 Property Address: 1560 Green Rd TOTAL TAXES DUE 03/31/2014 58.05 2,902.72 2,960.77 \$2,902.72

Szpara Gregory R Szpara Donna 1560 Green Rd Freedom, NY 14065



* For Fiscal Year 01/01/2014 to 12/31/2014

* Warrant Date 12/11/2013

Bill No. Sequence No.

001188

Roll Sect. 1

1312

Page No. 1 of 1

MAKE CHECKS PAYABLE TO:

Freedom Tax Collector 1188 Eagle Street POB 89 Sandusky, NY 14133

716-492-0961 ext 1

TO PAY IN PERSON

1188 Eagle St Mon 9:00AM-1PM Wed 1-4PM (Jan only)

Thurs 1-4PM (Jan only) & 6-9PM

Fri 9:00AM-1PM Sat 9:00AM - Noon

Tatko Lawrence Tatko Yvonne 11605 Nys Rte 98 Freedom, NY 14065

SWIS S/B/L ADDRESS & LEGAL DESCRIPTION & CK DIGIT

6.003-2-37.1 044200 Address: 11605 Rte 98 Town of: Freedom

School: Yorkshire/pioneer

NYS Tax & Finance School District Code:

86,900

100.00

86,900

210 - 1 Family Res Parcel Acreage: 1.00 Account No. 0238 **Bank Code** 017

Estimated State Aid:

CNTY 19,991,024

TOWN 101,000

PROPERTY TAXPAYER'S BILL OF RIGHTS

The Total Assessed Value of this property is:

The Uniform Percentage of Value used to establish assessments in your municipality was: The assessor estimates the Full Market Value of this property as of July 1, 2012 was:

If you feel your assessment is too high, you have the right to seek a reduction in the future. For further information, please talk to your assessor or go to www.cattco.org/real_property. Please note that the period for filing complaints

on the above assessment has passed.

Value Tax Purpose Full Value Estimate Value Exemption Exemption Tax Purpose Full Value Estimate

PROPERTY TAX	<u>ES</u>	m. A. I. m T	% Change From	Taxable Assessed Value or Units	Rates per \$1000	T
Taxing Purpose		Total Tax Levy	Prior Year		<u>or per Unit</u>	Tax Amount
County Tax - 2014		974,852	6.0	86,900.00	8.311893	722.30
Medicaid		572,071	-1.1	86,900.00	4.877657	423.87
Town Tax - 2014		470,669	0.5	86,900.00	4.008312	348.32
Arcade Fire	TOTAL	51,819	8.6	86,900.00	.610259	53.03
Light	TOTAL	2,500	0.0	86,900.00	.245637	21.35
If 65 or over, and this is your primary residence, you may be						
eligible for a Sr. Citizen exemption. You must apply by 3/1.						

Property description(s): 07 06 04

For more information, call your assessor at 716/492-0961

PENALTY SCHEDULE	Penalty/Interest	Amount	Total Due	
Due By: 01/31/2014	0.00	1,568.87	1,568.87	
02/28/2014	15.69	1,568.87	1,584.56	
03/31/2014	31.38	1,568.87	1,600.25	

TOTAL TAXES DUE

\$1,568.87

Apply For Third Party Notification By: 12/15/2014

CHECK BOX [] AND RETURN ENTIRE BILL FOR RECEIPT

Bill No. 001188 2014 TOWN & COUNTY TAXES 044200 6.003-2-37.1 RECEIVER'S STUB Town of: Freedom Pay By: 01/31/2014 Bank Code 017 0.00 1.568.87 1,568.87 School: Yorkshire/pioneer 02/28/2014 15.69 1,568.87 1,584.56 Property Address: 11605 Rte 98 TOTAL TAXES DUE 03/31/2014 31.38 1,568.87 1,600.25 \$1,568.87

Tatko Lawrence Tatko Yvonne 11605 Nvs Rte 98 Freedom, NY 14065



* For Fiscal Year 01/01/2014 to 12/31/2014

* Warrant Date 12/11/2013

Bill No. Sequence No.

001193 1313

Page No. 1 of 1

MAKE CHECKS PAYABLE TO:

Freedom Tax Collector 1188 Eagle Street POB 89 Sandusky, NY 14133

716-492-0961 ext 1

TO PAY IN PERSON

1188 Eagle St Mon 9:00AM-1PM

Wed 1-4PM (Jan only)

Thurs 1-4PM (Jan only) & 6-9PM

Fri 9:00AM-1PM Sat 9:00AM - Noon

Thomas Jarrod Thomas Wendy 11034 Rte 98 Freedom, NY 14065 SWIS S/B/L ADDRESS & LEGAL DESCRIPTION & CK DIGIT

14.002-3-18.7 044200 Address: 11034 Rte 98 Town of: Freedom

Yorkshire/pioneer School:

NYS Tax & Finance School District Code:

124,900

100.00

124,900

210 - 1 Family Res Roll Sect. 1

Parcel Acreage: 1.22 Account No. 1441 **Bank Code** 017

Estimated State Aid:

CNTY 19,991,024

TOWN 101,000

PROPERTY TAXPAYER'S BILL OF RIGHTS

The Total Assessed Value of this property is:

The Uniform Percentage of Value used to establish assessments in your municipality was:

The assessor estimates the Full Market Value of this property as of July 1, 2012 was:

If you feel your assessment is too high, you have the right to seek a reduction in the future. For further information, please talk to your assessor or go to www.cattco.org/real_property. Please note that the period for filing complaints on the above assessment has passed.

For more information, call your assessor at 716/492-0961

Value Tax Purpose Full Value Estimate Value Exemption Exemption Tax Purpose Full Value Estimate

PROPERTY TAXES	<u>S</u>		% Change From	Taxable Assessed Value or Units	Rates per \$1000	
Taxing Purpose		Total Tax Levy	Prior Year		or per Unit	Tax Amount
County Tax - 2014		974,852	6.0	124,900.00	8.311893	1,038.16
Medicaid		572,071	-1.1	124,900.00	4.877657	609.22
Town Tax - 2014		470,669	0.5	124,900.00	4.008312	500.64
Arcade Fire	TOTAL	51,819	8.6	124,900.00	.610259	76.22
If 65 or over, and this is your primary residence, you may be						
eligible for a Sr. Citizen exemption. You must apply by 3/1.						

Property description(s): 21 6 3

PENALTY SCHEDULE	Penaity/Interest	<u>Amount</u>	Total Due
Due By: 01/31/2014	0.00	2,224.24	2,224.24
02/28/2014	22.24	2,224.24	2,246.48
03/31/2014	44.48	2,224.24	2,268.72

TOTAL TAXES DUE

\$2,224.24

Apply For Third Party Notification By: 12/15/2014

CHECK BOX [] AND RETURN ENTIRE BILL FOR RECEIPT

Bill No. 2014 TOWN & COUNTY TAXES 001193 044200 14.002-3-18.7 RECEIVER'S STUB Town of: Freedom Pay By: 01/31/2014 Bank Code 017 0.00 2,224,24 2,224,24 School: Yorkshire/pioneer 02/28/2014 22.24 2,224.24 2,246.48 Property Address: 11034 Rte 98 TOTAL TAXES DUE 03/31/2014 44.48 2.224.24 2,268.72 \$2,224.24

Thomas Jarrod Thomas Wendy 11034 Rte 98 Freedom, NY 14065



* For Fiscal Year 01/01/2014 to 12/31/2014

* Warrant Date 12/11/2013

Bill No. Sequence No.

001230 1314

Page No. 1 of 1

MAKE CHECKS PAYABLE TO:

Freedom Tax Collector 1188 Eagle Street POB 89 Sandusky, NY 14133

716-492-0961 ext 1

TO PAY IN PERSON

1188 Eagle St Mon 9:00AM-1PM

Wed 1-4PM (Jan only)

Thurs 1-4PM (Jan only) & 6-9PM

Fri 9:00AM-1PM Sat 9:00AM - Noon

Walden Michael D Dellapenta Louise 11487 Scotch Rd Freedom, NY 14065

SWIS S/B/L ADDRESS & LEGAL DESCRIPTION & CK DIGIT

6.004-1-37.2 044200

Address: 11487 Scotch Rd

Town of: Freedom

Yorkshire/pioneer School:

NYS Tax & Finance School District Code:

102,600

100.00

102,600

210 - 1 Family Res Roll Sect. 1

Parcel Acreage: 1.35 Account No. 0901 **Bank Code** 017

Estimated State Aid:

CNTY 19,991,024

TOWN 101,000

PROPERTY TAXPAYER'S BILL OF RIGHTS

The Total Assessed Value of this property is:

The Uniform Percentage of Value used to establish assessments in your municipality was:

The assessor estimates the Full Market Value of this property as of July 1, 2012 was:

If you feel your assessment is too high, you have the right to seek a reduction in the future. For further information, please talk to your assessor or go to www.cattco.org/real_property. Please note that the period for filing complaints on the above assessment has passed.

For more information, call your assessor at 716/492-0961

Value Tax Purpose Full Value Estimate Value Exemption Exemption Tax Purpose Full Value Estimate

PROPERTY TAXE	<u>ES</u>		% Change From	Taxable Assessed Value or Units	Rates per \$1000	
Taxing Purpose		Total Tax Levy	<u>Prior Year</u>		or per Unit	Tax Amount
County Tax - 2014		974,852	6.0	102,600.00	8.311893	852.80
Medicaid		572,071	-1.1	102,600.00	4.877657	500.45
Town Tax - 2014		470,669	0.5	102,600.00	4.008312	411.25
Arcade Fire	TOTAL	51,819	8.6	102,600.00	.610259	62.61
If 65 or over, and this is your primary residence, you may be						
eligible for a Sr. Citizen exemption. You must apply by 3/1.						

Property description(s): 06 06 03

PENALTY SCHEDULE	renaity/interest	Amount	<u> 1 otai Due</u>	
Due By: 01/31/2014	0.00	1,827.11	1,827.11	
02/28/2014	18.27	1,827.11	1,845.38	
03/31/2014	36.54	1,827.11	1,863.65	

TOTAL TAXES DUE

\$1,827.11

Apply For Third Party Notification By: 12/15/2014

CHECK BOX [] AND RETURN ENTIRE BILL FOR RECEIPT

Bill No. 2014 TOWN & COUNTY TAXES 001230 044200 6.004-1-37.2 RECEIVER'S STUB Town of: Freedom Pay By: 01/31/2014 Bank Code 017 0.00 1.827.11 1.827.11 School: Yorkshire/pioneer 02/28/2014 18.27 1,827.11 1,845.38 Property Address: 11487 Scotch Rd TOTAL TAXES DUE 03/31/2014 1,827.11 1,863.65 36.54 \$1,827.11

Walden Michael D Dellapenta Louise 11487 Scotch Rd Freedom, NY 14065



* For Fiscal Year 01/01/2014 to 12/31/2014

* Warrant Date 12/11/2013

Bill No. Sequence No.

001248

Page No.

1315 1 of 1

MAKE CHECKS PAYABLE TO:

Freedom Tax Collector 1188 Eagle Street POB 89 Sandusky, NY 14133

716-492-0961 ext 1

TO PAY IN PERSON

1188 Eagle St Mon 9:00AM-1PM Wed 1-4PM (Jan only)

Thurs 1-4PM (Jan only) & 6-9PM

Fri 9:00AM-1PM Sat 9:00AM - Noon

Weber Lois J PO Box 83

Sandusky, NY 14133

SWIS S/B/L ADDRESS & LEGAL DESCRIPTION & CK DIGIT

14.005-2-29 044200 Address: 1403 Eagle St Town of: Freedom

School: Yorkshire/pioneer

NYS Tax & Finance School District Code:

65,400

100.00

65,400

210 - 1 Family Res Roll Sect. 1 **Parcel Dimensions:** 66.00 X 142.00

Account No. 0171 **Bank Code** 017

Estimated State Aid:

CNTY 19,991,024

TOWN 101,000

PROPERTY TAXPAYER'S BILL OF RIGHTS

The Total Assessed Value of this property is:

The Uniform Percentage of Value used to establish assessments in your municipality was: The assessor estimates the Full Market Value of this property as of July 1, 2012 was:

If you feel your assessment is too high, you have the right to seek a reduction in the future. For further information, please talk to your assessor or go to www.cattco.org/real_property. Please note that the period for filing complaints

on the above assessment has passed.

For more information, call your assessor at 716/492-0961

Value Tax Purpose Full Value Estimate Value Exemption Exemption Tax Purpose Full Value Estimate

PROPERTY TAX	<u>ES</u>		% Change From	Taxable Assessed Value or Units	Rates per \$1000	
Taxing Purpose		Total Tax Levy	<u>Prior Year</u>		<u>or per Unit</u>	Tax Amount
County Tax - 2014		974,852	6.0	65,400.00	8.311893	543.60
Medicaid		572,071	-1.1	65,400.00	4.877657	319.00
Town Tax - 2014		470,669	0.5	65,400.00	4.008312	262.14
Arcade Fire	TOTAL	51,819	8.6	65,400.00	.610259	39.91
Light	TOTAL	2,500	0.0	65,400.00	.245637	16.06
If 65 or over, and this is your primary residence, you may be						
eligible for a Sr. Citizen exemption. You must apply by 3/1.						

Property description(s): 38 06 03

Penaity/Interest	Amount	<u> 1 otai Due</u>
0.00	1,180.71	1,180.71
11.81	1,180.71	1,192.52
23.61	1,180.71	1,204.32
	0.00 11.81	0.00 1,180.71 11.81 1,180.71

TOTAL TAXES DUE

\$1,180.71

Apply For Third Party Notification By: 12/15/2014

CHECK BOX [] AND RETURN ENTIRE BILL FOR RECEIPT

Bill No. 2014 TOWN & COUNTY TAXES 001248 044200 14.005-2-29 RECEIVER'S STUB Freedom Town of: Pay By: 01/31/2014 Bank Code 017 0.00 1.180.71 1.180.71 School: Yorkshire/pioneer 02/28/2014 11.81 1,180.71 1,192.52 Property Address: 1403 Eagle St TOTAL TAXES DUE 03/31/2014 1,180.71 1,204.32 23.61 \$1,180.71

Weber Lois J PO Box 83 Sandusky, NY 14133



* For Fiscal Year 01/01/2014 to 12/31/2014

* Warrant Date 12/11/2013

Bill No. Sequence No. Page No.

001249

1316

1 of 1

MAKE CHECKS PAYABLE TO:

Freedom Tax Collector 1188 Eagle Street POB 89 Sandusky, NY 14133

716-492-0961 ext 1

TO PAY IN PERSON

1188 Eagle St Mon 9:00AM-1PM Wed 1-4PM (Jan only)

Thurs 1-4PM (Jan only) & 6-9PM

Fri 9:00AM-1PM Sat 9:00AM - Noon

Weichmann Edwin J Weichmann Ruth A 1281 Eagle St Arcade, NY 14009

SWIS S/B/L ADDRESS & LEGAL DESCRIPTION & CK DIGIT

14.005-2-39 044200 Address: 1281 Eagle St Town of: Freedom

School: Yorkshire/pioneer

NYS Tax & Finance School District Code: 210 - 1 Family Res Roll Sect. 1

56,000

Parcel Dimensions: 99.00 X 173.00

Account No. 0157 **Bank Code** 017

Estimated State Aid:

CNTY 19,991,024

TOWN 101,000

PROPERTY TAXPAYER'S BILL OF RIGHTS

The Total Assessed Value of this property is:

For more information, call your assessor at 716/492-0961

The Uniform Percentage of Value used to establish assessments in your municipality was: 100.00 The assessor estimates the Full Market Value of this property as of July 1, 2012 was: 56,000

If you feel your assessment is too high, you have the right to seek a reduction in the future. For further information, please talk to your assessor or go to www.cattco.org/real_property. Please note that the period for filing complaints on the above assessment has passed.

Value Tax Purpose Full Value Estimate Value Exemption Exemption Tax Purpose Full Value Estimate

PROPERTY TAX	<u>ES</u>		% Change From	Taxable Assessed Value or Units	Rates per \$1000	
Taxing Purpose		Total Tax Levy	Prior Year	Tunuse Tassessed Value of Chilis	or per Unit	Tax Amount
County Tax - 2014		974,852	6.0	56,000.00	8.311893	465.47
Medicaid		572,071	-1.1	56,000.00	4.877657	273.15
Town Tax - 2014		470,669	0.5	56,000.00	4.008312	224.47
Arcade Fire	TOTAL	51,819	8.6	56,000.00	.610259	34.17
Light	TOTAL	2,500	0.0	56,000.00	.245637	13.76
If 65 or over, and this is your primary residence, you may be						
eligible for a Sr. Citizen exemption. You must apply by 3/1.						

Property description(s): 38 06 03

Penaity/Interest	Amount	<u> 1 otai Due</u>	T
0.00	1,011.02	1,011.02	T
10.11	1,011.02	1,021.13	
20.22	1,011.02	1,031.24	
	0.00 10.11	0.00 1,011.02 10.11 1,011.02	0.00 1,011.02 1,011.02 10.11 1,011.02 1,021.13

OTAL TAXES DUE

\$1,011.02

Apply For Third Party Notification By: 12/15/2014

CHECK BOX [] AND RETURN ENTIRE BILL FOR RECEIPT

Bill No. 001249 2014 TOWN & COUNTY TAXES 044200 14.005-2-39 RECEIVER'S STUB Town of: Freedom 1,011.02 Bank Code 017 Pay By: 01/31/2014 0.00 1.011.02 School: Yorkshire/pioneer 02/28/2014 10.11 1,011.02 1,021.13 Property Address: TOTAL TAXES DUE 1281 Eagle St 20.22 03/31/2014 1,011.02 1,031.24 \$1,011.02

Weichmann Edwin J Weichmann Ruth A 1281 Eagle St Arcade, NY 14009



* For Fiscal Year 01/01/2014 to 12/31/2014

* Warrant Date 12/11/2013

Bill No. Sequence No.

001251

Page No. 1 of 1

1317

MAKE CHECKS PAYABLE TO:

Freedom Tax Collector 1188 Eagle Street POB 89 Sandusky, NY 14133

716-492-0961 ext 1

TO PAY IN PERSON

1188 Eagle St Mon 9:00AM-1PM

Wed 1-4PM (Jan only)

Thurs 1-4PM (Jan only) & 6-9PM

Fri 9:00AM-1PM Sat 9:00AM - Noon

Yorkshire/pioneer School:

044200

Address:

Town of:

6.003-2-25

Freedom

11706 Rte 98

NYS Tax & Finance School District Code:

210 - 1 Family Res Roll Sect. 1

SWIS S/B/L ADDRESS & LEGAL DESCRIPTION & CK DIGIT

Parcel Acreage: 1.20

Account No. 0840 **Bank Code** 017

Weishmann Frederick D 11706 Rte 98

Freedom, NY 14065

Estimated State Aid:

CNTY 19,991,024

TOWN 101,000

PROPERTY TAXPAYER'S BILL OF RIGHTS

The Total Assessed Value of this property is:

64,700 The Uniform Percentage of Value used to establish assessments in your municipality was: 100.00 The assessor estimates the Full Market Value of this property as of July 1, 2012 was: 64,700

If you feel your assessment is too high, you have the right to seek a reduction in the future. For further information, please talk to your assessor or go to www.cattco.org/real_property. Please note that the period for filing complaints

on the above assessment has passed.

Value Tax Purpose Full Value Estimate Value Exemption Exemption Tax Purpose Full Value Estimate

PROPERTY TAXES Taxing Purpose	Total Tax Levy	% Change From <u>Prior Year</u>	Taxable Assessed Value or Units	Rates per \$1000 or per Unit	Tax Amount	
County Tax - 2014	974,852	6.0	64,700.00	8.311893	537.78	
Medicaid	572,071	-1.1	64,700.00	4.877657	315.58	
Town Tax - 2014	470,669	0.5	64,700.00	4.008312	259.34	
Arcade Fire TOTAL	51,819	8.6	64,700.00	.610259	39.48	
If 65 or over, and this is your primary residence, you may be						
eligible for a Sr. Citizen exemption. You must apply by 3/1.						

Property description(s): 07 06 04

For more information, call your assessor at 716/492-0961

Penalty/Interest	<u>Amount</u>	Total Due
0.00	1,152.18	1,152.18
11.52	1,152.18	1,163.70
23.04	1,152.18	1,175.22
	0.00 11.52	0.00 1,152.18 11.52 1,152.18

TOTAL TAXES DUE

\$1,152.18

Apply For Third Party Notification By: 12/15/2014

CHECK BOX [] AND RETURN ENTIRE BILL FOR RECEIPT

Bill No. 2014 TOWN & COUNTY TAXES 001251 044200 RECEIVER'S STUB 6.003-2-25 Town of: Freedom Pay By: 01/31/2014 Bank Code 017 0.00 1.152.18 1.152.18 School: Yorkshire/pioneer 02/28/2014 11.52 1,152.18 1,163.70 Property Address: 11706 Rte 98 TOTAL TAXES DUE 03/31/2014 23.04 1,152.18 1,175.22 \$1,152.18

Weishmann Frederick D 11706 Rte 98 Freedom, NY 14065



* For Fiscal Year 01/01/2014 to 12/31/2014

* Warrant Date 12/11/2013

Bill No. Sequence No.

001260

Page No.

1318 1 of 1

MAKE CHECKS PAYABLE TO:

Freedom Tax Collector 1188 Eagle Street POB 89 Sandusky, NY 14133

716-492-0961 ext 1

TO PAY IN PERSON

1188 Eagle St Mon 9:00AM-1PM

Wed 1-4PM (Jan only)

Thurs 1-4PM (Jan only) & 6-9PM

Fri 9:00AM-1PM

Sat 9:00AM - Noon

Wheeler William J 10023 Blue St Box 2275A Delevan, NY 14042

SWIS S/B/L ADDRESS & LEGAL DESCRIPTION & CK DIGIT

22.002-3-9.1 044200 Address: 10023 Blue St Town of: Freedom

Yorkshire/pioneer School:

NYS Tax & Finance School District Code:

73.500

100.00

73.500

210 - 1 Family Res Roll Sect. 1

Parcel Acreage: 2.90 Account No. 0074 **Bank Code** 017

Estimated State Aid:

CNTY 19,991,024

TOWN 101,000

PROPERTY TAXPAYER'S BILL OF RIGHTS

The Total Assessed Value of this property is:

The Uniform Percentage of Value used to establish assessments in your municipality was: The assessor estimates the Full Market Value of this property as of July 1, 2012 was:

If you feel your assessment is too high, you have the right to seek a reduction in the future. For further information, please talk to your assessor or go to www.cattco.org/real_property. Please note that the period for filing complaints

on the above assessment has passed.

Exemption	Value	Tax Purpose	Full Value Estimate	Exemption	<u>Value</u>	Tax Purpose	Full Value Estimate

PROPERTY TAXES Taxing Purpose	Total Tax Levy	% Change From <u>Prior Year</u>	Taxable Assessed Value or Units	Rates per \$1000 or per Unit	Tax Amount	
County Tax - 2014	974,852	6.0	73,500.00	8.311893	610.92	
Medicaid	572,071	-1.1	73,500.00	4.877657	358.51	
Town Tax - 2014	470,669	0.5	73,500.00	4.008312	294.61	
Famersville Fire TOTAL	20,463	15.3	73,500.00	1.016363	74.70	
If 65 or over, and this is your primary residence, you may be						
eligible for a Sr. Citizen exemption. You must apply by 3/1.						
For more information, call your assessor at 716/492-0961						

Property description(s): 01 06 04

renaity/interest	Amount	Total Due
0.00	1,338.74	1,338.74
13.39	1,338.74	1,352.13
26.77	1,338.74	1,365.51
	0.00 13.39	0.00 1,338.74 13.39 1,338.74

TOTAL TAXES DUE

\$1,338.74

Apply For Third Party Notification By: 12/15/2014

CHECK BOX [] AND RETURN ENTIRE BILL FOR RECEIPT

Bill No. 001260 2014 TOWN & COUNTY TAXES 044200 22.002-3-9.1 RECEIVER'S STUB Town of: Freedom Pay By: 01/31/2014 Bank Code 017 0.00 1.338.74 1,338,74 School: Yorkshire/pioneer 02/28/2014 13.39 1,338.74 1,352.13 Property Address: 10023 Blue St TOTAL TAXES DUE 03/31/2014 1,338.74 1,365.51 26.77 \$1,338.74

Wheeler William J 10023 Blue St Box 2275A Delevan, NY 14042



* For Fiscal Year 01/01/2014 to 12/31/2014

* Warrant Date 12/11/2013

Bill No. Sequence No.

001266

Page No.

1319 1 of 1

MAKE CHECKS PAYABLE TO:

Freedom Tax Collector 1188 Eagle Street POB 89 Sandusky, NY 14133

716-492-0961 ext 1

TO PAY IN PERSON

1188 Eagle St Mon 9:00AM-1PM

Wed 1-4PM (Jan only)

Thurs 1-4PM (Jan only) & 6-9PM

Fri 9:00AM-1PM Sat 9:00AM - Noon

Whitmer Martin Toepfer Donna 223 Bray Rd Arcade, NY 14009 SWIS S/B/L ADDRESS & LEGAL DESCRIPTION & CK DIGIT

6.004-1-4.3 044200

Address: 223 Bray Rd Town of: Freedom

School: Yorkshire/pioneer

NYS Tax & Finance School District Code:

141.500

100.00

141.500

241 - Rural res&ag Roll Sect. 1

Parcel Acreage: 35.80 Account No. 1230 **Bank Code** 017

Estimated State Aid:

CNTY 19,991,024

TOWN 101,000

PROPERTY TAXPAYER'S BILL OF RIGHTS

The Total Assessed Value of this property is:

The Uniform Percentage of Value used to establish assessments in your municipality was:

The assessor estimates the Full Market Value of this property as of July 1, 2012 was:

If you feel your assessment is too high, you have the right to seek a reduction in the future. For further information, please talk to your assessor or go to www.cattco.org/real_property. Please note that the period for filing complaints

on the above assessment has passed.

For more information, call your assessor at 716/492-0961

Value Tax Purpose Full Value Estimate Value Exemption Exemption Tax Purpose Full Value Estimate

PROPERTY TAXES Taxing Purpose	Total Tax Levy	% Change From <u>Prior Year</u>	Taxable Assessed Value or Units	Rates per \$1000 or per Unit	Tax Amount	
County Tax - 2014	974,852	6.0	141,500.00	8.311893	1,176.13	
Medicaid	572,071	-1.1	141,500.00	4.877657	690.19	
Town Tax - 2014	470,669	0.5	141,500.00	4.008312	567.18	
Arcade Fire TOTAL	51,819	8.6	141,500.00	.610259	86.35	
If 65 or over, and this is your primary residence, you may be						
eligible for a Sr. Citizen exemption. You must apply by 3/1.						

Property description(s): 08/16 06 03

PENALTY SCHEDULE	Penaity/Interest	<u>Amount</u>	Total Due
Due By: 01/31/2014	0.00	2,519.85	2,519.85
02/28/2014	25.20	2,519.85	2,545.05
03/31/2014	50.40	2,519.85	2,570.25

TOTAL TAXES DUE

\$2,519.85

Apply For Third Party Notification By: 12/15/2014

CHECK BOX [] AND RETURN ENTIRE BILL FOR RECEIPT

Bill No. 2014 TOWN & COUNTY TAXES 001266 044200 RECEIVER'S STUB 6.004-1-4.3 Freedom Town of: Pay By: 01/31/2014 Bank Code 017 0.00 2.519.85 2,519.85 School: Yorkshire/pioneer 02/28/2014 25.20 2,519.85 2,545.05 Property Address: TOTAL TAXES DUE 223 Bray Rd 03/31/2014 50.40 2,519.85 2,570.25 \$2,519.85

Whitmer Martin Toepfer Donna 223 Bray Rd Arcade, NY 14009



* For Fiscal Year 01/01/2014 to 12/31/2014

MAKE CHECKS PAYABLE TO:

Freedom Tax Collector

Sandusky, NY 14133

716-492-0961 ext 1

1188 Eagle Street POB 89

* Warrant Date 12/11/2013

Bill No. Sequence No.

Page No.

001283

1320 1 of 1

SWIS S/B/L ADDRESS & LEGAL DESCRIPTION & CK DIGIT

14.005-2-11.2 044200 Address: 11389 Rte 98

Town of: Freedom

School: Yorkshire/pioneer

NYS Tax & Finance School District Code:

210 - 1 Family Res **Parcel Dimensions:**

Roll Sect. 1 27.00 X 185.00

Account No. 1433 017 **Bank Code**

CNTY 19,991,024 TOWN 101,000

Estimated State Aid:

PROPERTY TAXPAYER'S BILL OF RIGHTS

PO Box 102 Freedom, NY 14065

Wilmot Denise M

The Total Assessed Value of this property is:

For more information, call your assessor at 716/492-0961

68,200

The Uniform Percentage of Value used to establish assessments in your municipality was: 100.00 The assessor estimates the Full Market Value of this property as of July 1, 2012 was: 68,200

TO PAY IN PERSON

Wed 1-4PM (Jan only)

Fri 9:00AM-1PM

Sat 9:00AM - Noon

1188 Eagle St Mon 9:00AM-1PM

Thurs 1-4PM (Jan only) & 6-9PM

If you feel your assessment is too high, you have the right to seek a reduction in the future. For further information, please talk to your assessor or go to www.cattco.org/real_property. Please note that the period for filing complaints on the above assessment has passed.

Value Tax Purpose Full Value Estimate Value Exemption Exemption Tax Purpose Full Value Estimate

PROPERTY TAXES Taxing Purpose	<u>S</u>	Total Tax Levy	% Change From <u>Prior Year</u>	Taxable Assessed Value or Units	Rates per \$1000 or per Unit	Tax Amount
County Tax - 2014		974,852	6.0	68,200.00	8.311893	566.87
Medicaid		572,071	-1.1	68,200.00	4.877657	332.66
Town Tax - 2014		470,669	0.5	68,200.00	4.008312	273.37
Arcade Fire	TOTAL	51,819	8.6	68,200.00	.610259	41.62
Light	TOTAL	2,500	0.0	68,200.00	.245637	16.75
If 65 or over, and this is your primary residence, you may be						
eligible for a Sr. Citizen exemption. You must apply by 3/1.						

Property description(s): 38 6 3

PENALTY SCHEDULE	Penalty/Interest	Amount	Total Due	TOTAL TAXES
Due By: 01/31/2014	0.00	1,231.27	1,231.27	TOTAL TAXES
02/28/2014	12.31	1,231.27	1,243.58	
03/31/2014	24.63	1.231.27	1.255.90	

\$1,231.27

Apply For Third Party Notification By: 12/15/2014

DUE

CHECK BOX [] AND RETURN ENTIRE BILL FOR RECEIPT

Bill No. 001283 2014 TOWN & COUNTY TAXES 044200 14.005-2-11.2 RECEIVER'S STUB Town of: Freedom Pay By: 01/31/2014 Bank Code 017 0.00 1.231.27 1,231,27 School: Yorkshire/pioneer 02/28/2014 12.31 1,231.27 1,243.58 Property Address: 11389 Rte 98 TOTAL TAXES DUE 03/31/2014 24.63 1,231.27 1,255.90 \$1,231.27

Wilmot Denise M PO Box 102 Freedom, NY 14065



* For Fiscal Year 01/01/2014 to 12/31/2014

* Warrant Date 12/11/2013

Bill No. Sequence No.

001288

Page No.

1321 1 of 1

MAKE CHECKS PAYABLE TO:

Freedom Tax Collector 1188 Eagle Street POB 89 Sandusky, NY 14133

716-492-0961 ext 1

TO PAY IN PERSON

1188 Eagle St Mon 9:00AM-1PM Wed 1-4PM (Jan only)

Thurs 1-4PM (Jan only) & 6-9PM

Fri 9:00AM-1PM Sat 9:00AM - Noon

Wittenrich John H Wittenrich Diann C

11770 Brown Shool House Rd

Freedom, NY 14065

SWIS S/B/L ADDRESS & LEGAL DESCRIPTION & CK DIGIT

5.004-1-18 044200

Address: Brown School House Rd

Town of: Freedom

School: Yorkshire/pioneer

NYS Tax & Finance School District Code:

7,000

314 - Rural vac<10 Roll Sect. 1

Parcel Acreage: 3.94 0638

Account No. **Bank Code** 017

Estimated State Aid:

CNTY 19,991,024

TOWN 101,000

PROPERTY TAXPAYER'S BILL OF RIGHTS The Total Assessed Value of this property is:

The Uniform Percentage of Value used to establish assessments in your municipality was:

100.00 The assessor estimates the Full Market Value of this property as of July 1, 2012 was: 7,000

If you feel your assessment is too high, you have the right to seek a reduction in the future. For further information, please talk to your assessor or go to www.cattco.org/real_property. Please note that the period for filing complaints on the above assessment has passed.

Value Tax Purpose Full Value Estimate Value Exemption Exemption Tax Purpose Full Value Estimate

PROPERTY TAX Taxing Purpose	ŒS	Total Tax Levy	% Change From <u>Prior Year</u>	Taxable Assessed Value or Units	Rates per \$1000 or per Unit	Tax Amount
County Tax - 2014		974,852	6.0	7,000.00	8.311893	58.18
Medicaid		572,071	-1.1	7,000.00	4.877657	34.14
Town Tax - 2014		470,669	0.5	7,000.00	4.008312	28.06
School Relevy						106.18
Arcade Fire	TOTAL	51,819	8.6	7,000.00	.610259	4.27
If 65 or over, and t	If 65 or over, and this is your primary residence, you may be					

eligible for a Sr. Citizen exemption. You must apply by 3/1. For more information, call your assessor at 716/492-0961 Taxes from one or more prior levies remain due and owing as of

12/10/12. For payment information contact the County Treasurers

Office at 716/701-3296 or 716/938-2290.

CONTINUED FAILURE TO PAY ALL OF THE TAXES LEVIED AGAINST THE

PROPERTY WILL RESULT IN THE LOSS OF YOUR PROPERTY.

Property description(s): 07/15 06 04

PENALT	Y SCHEDULE	Penaity/Interest	<u>Amount</u>	Total Due
Due By:	01/31/2014	0.00	230.83	230.83
	02/28/2014	2.31	230.83	233.14
	03/31/2014	4.62	230.83	235.45

TOTAL TAXES DUE

\$230.83

** Prior Taxes Due **

Apply For Third Party Notification By: 12/15/2014

CHECK BOX [] AND RETURN ENTIRE BILL FOR RECEIPT

Bill No. 001288 2014 TOWN & COUNTY TAXES 044200 5.004-1-18 RECEIVER'S STUB Town of: Freedom Pay By: 01/31/2014 Bank Code 017 0.00 230.83 230.83 School: Yorkshire/pioneer 02/28/2014 2.31 230.83 233.14 Property Address: Brown School House Rd TOTAL TAXES DUE 03/31/2014 230.83 235.45 4.62 \$230.83

Wittenrich John H Wittenrich Diann C 11770 Brown Shool House Rd Freedom, NY 14065



* For Fiscal Year 01/01/2014 to 12/31/2014

* Warrant Date 12/11/2013

Bill No. Sequence No.

2.25

Page No.

001305

1322 1 of 1

MAKE CHECKS PAYABLE TO:

Freedom Tax Collector 1188 Eagle Street POB 89 Sandusky, NY 14133

716-492-0961 ext 1

TO PAY IN PERSON

1188 Eagle St Mon 9:00AM-1PM Wed 1-4PM (Jan only)

Thurs 1-4PM (Jan only) & 6-9PM

Fri 9:00AM-1PM Sat 9:00AM - Noon

Wylie Raymond C Scott Christina M 10297 Maple Grove Rd Delevan, NY 14042

SWIS S/B/L ADDRESS & LEGAL DESCRIPTION & CK DIGIT

22.002-3-4.36 044200

Address: 10297 Maple Grove Rd

Town of: Freedom

School: Yorkshire/pioneer

NYS Tax & Finance School District Code:

147,300

100.00

147,300

210 - 1 Family Res Roll Sect. 1

Parcel Acreage: Account No. 1548 **Bank Code** 017

Estimated State Aid:

CNTY 19,991,024

TOWN 101,000

PROPERTY TAXPAYER'S BILL OF RIGHTS

The Total Assessed Value of this property is:

The Uniform Percentage of Value used to establish assessments in your municipality was: The assessor estimates the Full Market Value of this property as of July 1, 2012 was:

If you feel your assessment is too high, you have the right to seek a reduction in the future. For further information, please talk to your assessor or go to www.cattco.org/real_property. Please note that the period for filing complaints

on the above assessment has passed.

For more information, call your assessor at 716/492-0961

Value Tax Purpose Full Value Estimate Value Exemption Exemption Tax Purpose Full Value Estimate

PROPERTY TAXE Taxing Purpose	E <u>S</u>	Total Tax Levy	% Change From <u>Prior Year</u>	Taxable Assessed Value or Units	Rates per \$1000 or per Unit	Tax Amount	
County Tax - 2014		974,852	6.0	147,300.00	8.311893	1,224.34	
Medicaid		572,071	-1.1	147,300.00	4.877657	718.48	
Town Tax - 2014		470,669	0.5	147,300.00	4.008312	590.42	
Delevan Fire	TOTAL	9,000	0.0	147,300.00	.386094	56.87	
If 65 or over, and this is your primary residence, you may be							
eligible for a Sr. Citi	zen exemption.	You must apply by 3/1.					

Property description(s): 2/10 06 04

PENALTY SCHEDULE	Penalty/Interest	Amount	Total Due	
Due By: 01/31/2014	0.00	2,590.11	2,590.11	
02/28/2014	25.90	2,590.11	2,616.01	
03/31/2014	51.80	2,590.11	2,641.91	

TOTAL TAXES DUE

\$2,590.11

Apply For Third Party Notification By: 12/15/2014

CHECK BOX [] AND RETURN ENTIRE BILL FOR RECEIPT

Bill No. 001305 2014 TOWN & COUNTY TAXES 044200 22.002-3-4.36 RECEIVER'S STUB Town of: Freedom Pay By: 01/31/2014 Bank Code 017 0.00 2.590.11 2,590.11 School: Yorkshire/pioneer 02/28/2014 25.90 2,590.11 2,616.01 Property Address: 10297 Maple Grove Rd TOTAL TAXES DUE 03/31/2014 51.80 2,590.11 2,641.91 \$2,590.11

Wylie Raymond C Scott Christina M 10297 Maple Grove Rd Delevan, ÑY 14042



* For Fiscal Year 01/01/2014 to 12/31/2014

* Warrant Date 12/11/2013

Bill No. Sequence No.

001319 1323

Page No. 1 of 1

MAKE CHECKS PAYABLE TO:

Freedom Tax Collector 1188 Eagle Street POB 89 Sandusky, NY 14133

716-492-0961 ext 1

TO PAY IN PERSON

1188 Eagle St Mon 9:00AM-1PM Wed 1-4PM (Jan only)

Thurs 1-4PM (Jan only) & 6-9PM

Fri 9:00AM-1PM Sat 9:00AM - Noon

Zimmer Martin E Kelly Christine M 11942 Sparks Rd Arcade, NY 14009

SWIS S/B/L ADDRESS & LEGAL DESCRIPTION & CK DIGIT

6.003-3-1.2 044200

Address: 11942 Sparks Rd

Town of: Freedom

School: Yorkshire/pioneer

NYS Tax & Finance School District Code:

139,600

100.00

139,600

210 - 1 Family Res Roll Sect. 1

Parcel Acreage: 1.90 Account No. 0902 **Bank Code** 017

Estimated State Aid:

CNTY 19,991,024

TOWN 101,000

PROPERTY TAXPAYER'S BILL OF RIGHTS

The Total Assessed Value of this property is:

For more information, call your assessor at 716/492-0961

The Uniform Percentage of Value used to establish assessments in your municipality was:

The assessor estimates the Full Market Value of this property as of July 1, 2012 was:

If you feel your assessment is too high, you have the right to seek a reduction in the future. For further information, please talk to your assessor or go to www.cattco.org/real_property. Please note that the period for filing complaints on the above assessment has passed.

Value Tax Purpose Full Value Estimate Value Exemption Exemption Tax Purpose Full Value Estimate

PROPERTY TAX Taxing Purpose	<u>ES</u>	Total Tax Levy	% Change From <u>Prior Year</u>	Taxable Assessed Value or Units	Rates per \$1000 or per Unit	Tax Amount
County Tax - 2014		974,852	6.0	139,600.00	8.311893	1,160.34
Medicaid		572,071	-1.1	139,600.00	4.877657	680.92
Town Tax - 2014		470,669	0.5	139,600.00	4.008312	559.56
Arcade Fire	TOTAL	51,819	8.6	139,600.00	.610259	85.19
If 65 or over, and the	his is your prima	ry residence, you may be				
eligible for a Sr. Ci	tizen exemption.	You must apply by 3/1.				

Property description(s): 40 06 03

Penalty/Interest	Amount	<u> 1 otal Due</u>
0.00	2,486.01	2,486.01
24.86	2,486.01	2,510.87
49.72	2,486.01	2,535.73
	24.86	0.00 2,486.01 24.86 2,486.01

TOTAL TAXES DUE

\$2,486.01

Apply For Third Party Notification By: 12/15/2014

CHECK BOX [] AND RETURN ENTIRE BILL FOR RECEIPT

Bill No. 001319 2014 TOWN & COUNTY TAXES 044200 RECEIVER'S STUB 6.003-3-1.2 Town of: Freedom Pay By: 01/31/2014 Bank Code 017 0.00 2,486.01 2,486.01 School: Yorkshire/pioneer 02/28/2014 24.86 2,486.01 2,510.87 Property Address: TOTAL TAXES DUE 11942 Sparks Rd 03/31/2014 49.72 2,486.01 2,535.73 \$2,486.01

Zimmer Martin E Kelly Christine M 11942 Sparks Rd Arcade, NY 14009



* For Fiscal Year 01/01/2014 to 12/31/2014

* Warrant Date 12/11/2013

Bill No. Sequence No.

Page No.

001327

1324 1 of 1

MAKE CHECKS PAYABLE TO:

Freedom Tax Collector 1188 Eagle Street POB 89 Sandusky, NY 14133

716-492-0961 ext 1

TO PAY IN PERSON 1188 Eagle St Mon 9:00AM-1PM

Wed 1-4PM (Jan only)

Thurs 1-4PM (Jan only) & 6-9PM

Fri 9:00AM-1PM

Sat 9:00AM - Noon

SWIS S/B/L ADDRESS & LEGAL DESCRIPTION & CK DIGIT

6.003-2-22 044200 Address: 11690 Rte 98 Town of: Freedom

School: Yorkshire/pioneer

NYS Tax & Finance School District Code:

210 - 1 Family Res Roll Sect. 1 2.05

Parcel Acreage: Account No. 0838 **Bank Code** 017

Estimated State Aid:

CNTY 19,991,024

TOWN 101,000

PROPERTY TAXPAYER'S BILL OF RIGHTS

11690 Rte 98

Ziolkowski Gerald J

Freedom, NY 14065

Ziolkowski Kathleen M

The Total Assessed Value of this property is:

81.300 The Uniform Percentage of Value used to establish assessments in your municipality was: 100.00 The assessor estimates the Full Market Value of this property as of July 1, 2012 was: 81.300

If you feel your assessment is too high, you have the right to seek a reduction in the future. For further information, please talk to your assessor or go to www.cattco.org/real_property. Please note that the period for filing complaints

on the above assessment has passed.

For more information, call your assessor at 716/492-0961

Value Tax Purpose Full Value Estimate Exemption Exemption Value Tax Purpose Full Value Estimate 20,000 COUNTY/TOWN Cvet C/t 20,000 Dvet C/t 40.000 COUNTY/TOWN 40,000

PROPERTY TAX Taxing Purpose	<u>ES</u>	Total Tax Levy	% Change From <u>Prior Year</u>	Taxable Assessed Value or Units	Rates per \$1000 or per Unit	Tax Amount
County Tax - 2014		974,852	6.0	21,300.00	8.311893	177.04
Medicaid		572,071	-1.1	21,300.00	4.877657	103.89
Town Tax - 2014		470,669	0.5	21,300.00	4.008312	85.38
Arcade Fire	TOTAL	51,819	8.6	81,300.00	.610259	49.61
If 65 or over, and th	nis is your prima	ry residence, you may be				
eligible for a Sr. Cit	tizen exemption.	You must apply by 3/1.				

Property description(s): 07 06 04

PENALTY SCHEDULE	Penalty/Interest	<u>Amount</u>	Total Due	7
Due By: 01/31/2014	0.00	415.92	415.92	T
02/28/2014	4.16	415.92	420.08	
03/31/2014	8.32	415.92	424.24	

TOTAL TAXES DUE

\$415.92

Apply For Third Party Notification By: 12/15/2014

CHECK BOX [] AND RETURN ENTIRE BILL FOR RECEIPT

Bill No. 2014 TOWN & COUNTY TAXES 001327 044200 RECEIVER'S STUB 6.003-2-22 Town of: Freedom Pay By: 01/31/2014 Bank Code 017 0.00 415.92 415.92 School: Yorkshire/pioneer 02/28/2014 4.16 415.92 420.08 Property Address: 11690 Rte 98 TOTAL TAXES DUE 03/31/2014 415.92 424.24 8.32 \$415.92

Ziolkowski Gerald J Ziolkowski Kathleen M 11690 Rte 98 Freedom, NY 14065



* For Fiscal Year 01/01/2014 to 12/31/2014

* Warrant Date 12/11/2013

Bill No. Sequence No.

001104 1325

Page No. 1 of 1

MAKE CHECKS PAYABLE TO:

Freedom Tax Collector 1188 Eagle Street POB 89 Sandusky, NY 14133

716-492-0961 ext 1

TO PAY IN PERSON

1188 Eagle St Mon 9:00AM-1PM Wed 1-4PM (Jan only)

Thurs 1-4PM (Jan only) & 6-9PM

Fri 9:00AM-1PM Sat 9:00AM - Noon

Siddle Shawn K Siddle Julie A 10571 Osmun Rd Farmersville, NY 14060

SWIS S/B/L ADDRESS & LEGAL DESCRIPTION & CK DIGIT

14.004-1-27.3 044200 Address: 10571 Osmun Rd

Town of: Freedom

School: Yorkshire/pioneer

NYS Tax & Finance School District Code:

121,900

100.00

121,900

210 - 1 Family Res Roll Sect. 1 Parcel Dimensions: 211.46 X 181.00

Account No. 1113 **Bank Code** 023

Estimated State Aid:

CNTY 19,991,024

TOWN 101,000

PROPERTY TAXPAYER'S BILL OF RIGHTS

The Total Assessed Value of this property is:

The Uniform Percentage of Value used to establish assessments in your municipality was: The assessor estimates the Full Market Value of this property as of July 1, 2012 was:

If you feel your assessment is too high, you have the right to seek a reduction in the future. For further information, please talk to your assessor or go to www.cattco.org/real_property. Please note that the period for filing complaints

on the above assessment has passed.

Exemption	Value	Tax Purpose	Full Value Estimate	Exemption	Value	Tax Purpose	Full Value Estimate
Exchiption	v aruc	Tux Turpose	I dii value Estillate	Excliption	v aruc	Tax Turpose	Tull value Estillate

PROPERTY TAXES		% Change From	Taxable Assessed Value or Units	Rates per \$1000			
Taxing Purpose	Total Tax Levy	Prior Year	14.14.0 12.55.55.0 V 4.14.0 02 01.14.5	or per Unit	Tax Amount		
County Tax - 2014	974,852	6.0	121,900.00	8.311893	1,013.22		
Medicaid	572,071	-1.1	121,900.00	4.877657	594.59		
Town Tax - 2014	470,669	0.5	121,900.00	4.008312	488.61		
Famersville Fire TOTA	L 20,463	15.3	121,900.00	1.016363	123.89		
If 65 or over, and this is your primary residence, you may be							
eligible for a Sr. Citizen exem	otion. You must apply by 3/1.						
For more information, call you	r assessor at 716/492-0961						

Property description(s): 19 06 03

renaity/interest	Amount	1 otal Due
0.00	2,220.31	2,220.31
22.20	2,220.31	2,242.51
44.41	2,220.31	2,264.72
	0.00 22.20	0.00 2,220.31 22.20 2,220.31

TOTAL TAXES DUE

\$2,220.31

Apply For Third Party Notification By: 12/15/2014

CHECK BOX [] AND RETURN ENTIRE BILL FOR RECEIPT

Bill No. 001104 2014 TOWN & COUNTY TAXES 044200 14.004-1-27.3 RECEIVER'S STUB Town of: Freedom Pay By: 01/31/2014 Bank Code 023 0.00 2,220,31 2,220.31 School: Yorkshire/pioneer 02/28/2014 22.20 2,220.31 2,242.51 Property Address: 10571 Osmun Rd TOTAL TAXES DUE 03/31/2014 44.41 2,264.72 2,220.31 \$2,220.31

Siddle Shawn K Siddle Julie A 10571 Osmun Rd Farmersville, NY 14060



* For Fiscal Year 01/01/2014 to 12/31/2014

* Warrant Date 12/11/2013

Bill No. Sequence No.

001252 1326

Roll Sect. 1

Page No. 1 of 1

MAKE CHECKS PAYABLE TO:

Freedom Tax Collector 1188 Eagle Street POB 89 Sandusky, NY 14133

716-492-0961 ext 1

TO PAY IN PERSON

1188 Eagle St Mon 9:00AM-1PM Wed 1-4PM (Jan only)

Thurs 1-4PM (Jan only) & 6-9PM

Fri 9:00AM-1PM Sat 9:00AM - Noon

Welch Paul D Welch Deborah 1111 Eagle St Arcade, NY 14009

SWIS S/B/L ADDRESS & LEGAL DESCRIPTION & CK DIGIT

14.001-2-12.4 044200 Address: 1111 Eagle St Town of: Freedom

School: Yorkshire/pioneer

NYS Tax & Finance School District Code:

133.000

210 - 1 Family Res Parcel Acreage: 6.60

Account No. 1268 **Bank Code** 023

Estimated State Aid:

CNTY 19,991,024

TOWN 101,000

PROPERTY TAXPAYER'S BILL OF RIGHTS

The Total Assessed Value of this property is:

The Uniform Percentage of Value used to establish assessments in your municipality was: 100.00 The assessor estimates the Full Market Value of this property as of July 1, 2012 was: 133.000

If you feel your assessment is too high, you have the right to seek a reduction in the future. For further information, please talk to your assessor or go to www.cattco.org/real_property. Please note that the period for filing complaints on the above assessment has passed.

For more information, call your assessor at 716/492-0961

Value Tax Purpose Full Value Estimate Value Exemption Exemption Tax Purpose Full Value Estimate

PROPERTY TAX Taxing Purpose	<u>ES</u>	Total Tax Levy	% Change From <u>Prior Year</u>	Taxable Assessed Value or Units	Rates per \$1000 or per Unit	Tax Amount
County Tax - 2014		974,852	6.0	133,000.00	8.311893	1,105.48
Medicaid		572,071	-1.1	133,000.00	4.877657	648.73
Town Tax - 2014		470,669	0.5	133,000.00	4.008312	533.11
Arcade Fire	TOTAL	51,819	8.6	133,000.00	.610259	81.16
If 65 or over, and the	his is your prima	ry residence, you may be				
eligible for a Sr. Ci	tizen exemption.	You must apply by 3/1.				

Property description(s): 30 06 03

PENALTY SCHEDULE	Penalty/Interest	Amount	Total Due	TO
Due By: 01/31/2014	0.00	2,368.48	2,368.48	TO
02/28/2014	23.68	2,368.48	2,392.16	
03/31/2014	47.37	2,368.48	2,415.85	

TAL TAXES DUE

\$2,368.48

Apply For Third Party Notification By: 12/15/2014

CHECK BOX [] AND RETURN ENTIRE BILL FOR RECEIPT

Bill No. 001252 2014 TOWN & COUNTY TAXES 044200 14.001-2-12.4 RECEIVER'S STUB Town of: Freedom Pay By: 01/31/2014 Bank Code 023 0.00 2,368,48 2,368,48 School: Yorkshire/pioneer 02/28/2014 23.68 2,368.48 2,392.16 Property Address: TOTAL TAXES DUE 1111 Eagle St 03/31/2014 47.37 2,368.48 2,415.85 \$2,368.48

Welch Paul D Welch Deborah 1111 Eagle St Arcade, NY 14009



* For Fiscal Year 01/01/2014 to 12/31/2014

* Warrant Date 12/11/2013

Bill No. Sequence No.

Page No.

001113 1327

1 of 1

MAKE CHECKS PAYABLE TO:

Freedom Tax Collector 1188 Eagle Street POB 89 Sandusky, NY 14133

716-492-0961 ext 1

TO PAY IN PERSON

1188 Eagle St Mon 9:00AM-1PM Wed 1-4PM (Jan only)

Thurs 1-4PM (Jan only) & 6-9PM

Fri 9:00AM-1PM Sat 9:00AM - Noon

Skinner Evan A Steffenhagen Laura L 1047 Hughes Rd Arcade, NY 14009

SWIS S/B/L ADDRESS & LEGAL DESCRIPTION & CK DIGIT

14.001-2-10 044200

Address: 1047 Hughes Rd

Town of: Freedom

School: Yorkshire/pioneer

NYS Tax & Finance School District Code:

110,400

210 - 1 Family Res Roll Sect. 1

Parcel Acreage: 3.32 Account No. 0680 **Bank Code** 024

Estimated State Aid:

CNTY 19,991,024

TOWN 101,000

PROPERTY TAXPAYER'S BILL OF RIGHTS

The Total Assessed Value of this property is:

The Uniform Percentage of Value used to establish assessments in your municipality was: 100.00 The assessor estimates the Full Market Value of this property as of July 1, 2012 was: 110,400

If you feel your assessment is too high, you have the right to seek a reduction in the future. For further information, please talk to your assessor or go to www.cattco.org/real_property. Please note that the period for filing complaints

on the above assessment has passed.

Exemption	<u>Value</u>	Tax Purpose	Full Value Estimate	Exemption	Value	Tax Purpose	Full Value Estimate
------------------	--------------	-------------	---------------------	------------------	-------	-------------	---------------------

PROPERTY TAXES Taxing Purpose		Total Tax Levy	% Change From <u>Prior Year</u>	Taxable Assessed Value or Units	Rates per \$1000 or per Unit	Tax Amount
County Tax - 2014		974,852	6.0	110,400.00	8.311893	917.63
Medicaid		572,071	-1.1	110,400.00	4.877657	538.49
Town Tax - 2014		470,669	0.5	110,400.00	4.008312	442.52
Arcade Fire	TOTAL	51,819	8.6	110,400.00	.610259	67.37
If 65 or over, and this is your primary residence, you may be						
eligible for a Sr. Citizen exemption. You must apply by 3/1.						
For more information, call your assessor at 716/492-0961						

Property description(s): 30 06 03

Penaity/Interest	<u>Amount</u>	<u> 1 otai Due</u>
0.00	1,966.01	1,966.01
19.66	1,966.01	1,985.67
39.32	1,966.01	2,005.33
	0.00 19.66	0.00 1,966.01 19.66 1,966.01

TOTAL TAXES DUE

\$1,966.01

Apply For Third Party Notification By: 12/15/2014

CHECK BOX [] AND RETURN ENTIRE BILL FOR RECEIPT

Bill No. 001113 2014 TOWN & COUNTY TAXES 044200 14.001-2-10 RECEIVER'S STUB Town of: Freedom Pay By: 01/31/2014 Bank Code 024 0.00 1.966.01 1.966.01 School: Yorkshire/pioneer 02/28/2014 19.66 1,966.01 1,985.67 Property Address: TOTAL TAXES DUE 1047 Hughes Rd 03/31/2014 39.32 1,966.01 2,005.33 \$1,966.01

Skinner Evan A Steffenhagen Laura L 1047 Hughes Rd Arcade, NY 14009



* For Fiscal Year 01/01/2014 to 12/31/2014

* Warrant Date 12/11/2013

Bill No. Sequence No.

Page No.

000587

1328 1 of 1

SWIS S/B/L ADDRESS & LEGAL DESCRIPTION & CK DIGIT

MAKE CHECKS PAYABLE TO:

Freedom Tax Collector 1188 Eagle Street POB 89 Sandusky, NY 14133

716-492-0961 ext 1

TO PAY IN PERSON

1188 Eagle St Mon 9:00AM-1PM Wed 1-4PM (Jan only)

Thurs 1-4PM (Jan only) & 6-9PM

Fri 9:00AM-1PM

Sat 9:00AM - Noon

Hunt Richard D Powers Mary 11046 Sandbank Rd Freedom, NY 14065

14.003-1-5.6 044200

Address: 11046 Sandbank Rd

Town of: Freedom

School: Yorkshire/pioneer

NYS Tax & Finance School District Code:

104,600

100.00

104,600

210 - 1 Family Res Roll Sect. 1

Parcel Acreage: 4.90 Account No. 1086 **Bank Code** 029

Estimated State Aid:

CNTY 19,991,024

TOWN 101,000

PROPERTY TAXPAYER'S BILL OF RIGHTS

The Total Assessed Value of this property is:

The Uniform Percentage of Value used to establish assessments in your municipality was:

The assessor estimates the Full Market Value of this property as of July 1, 2012 was:

If you feel your assessment is too high, you have the right to seek a reduction in the future. For further information, please talk to your assessor or go to www.cattco.org/real_property. Please note that the period for filing complaints

on the above assessment has passed.

For more information, call your assessor at 716/492-0961

Value Tax Purpose Full Value Estimate Value Exemption Exemption Tax Purpose Full Value Estimate

PROPERTY TAXES		% Change From	Taxable Assessed Value or Units	Rates per \$1000		
Taxing Purpose	Total Tax Levy	Prior Year		or per Unit	Tax Amount	
County Tax - 2014	974,852	6.0	104,600.00	8.311893	869.42	
Medicaid	572,071	-1.1	104,600.00	4.877657	510.20	
Town Tax - 2014	470,669	0.5	104,600.00	4.008312	419.27	
Famersville Fire TOTAL	20,463	15.3	104,600.00	1.016363	106.31	
If 65 or over, and this is your primary residence, you may be						
eligible for a Sr. Citizen exemption. You must apply by 3/1.						

Property description(s): 36/37 06 03

Penaity/Interest	<u>Amount</u>	<u> 1 otai Due</u>
0.00	1,905.20	1,905.20
19.05	1,905.20	1,924.25
38.10	1,905.20	1,943.30
	0.00 19.05	0.00 1,905.20 19.05 1,905.20

TOTAL TAXES DUE

\$1,905.20

Apply For Third Party Notification By: 12/15/2014

CHECK BOX [] AND RETURN ENTIRE BILL FOR RECEIPT

Bill No. 2014 TOWN & COUNTY TAXES 000587 044200 14.003-1-5.6 RECEIVER'S STUB Town of: Freedom Pay By: 01/31/2014 Bank Code 029 0.00 1,905.20 1,905.20 School: Yorkshire/pioneer 02/28/2014 19.05 1,905.20 1,924.25 Property Address: TOTAL TAXES DUE 11046 Sandbank Rd 03/31/2014 38.10 1,905.20 1,943.30 \$1,905.20

Hunt Richard D Powers Mary 11046 Sandbank Rd Freedom, NY 14065



* For Fiscal Year 01/01/2014 to 12/31/2014

* Warrant Date 12/11/2013

Bill No. Sequence No.

000093

Page No.

1329 1 of 1

MAKE CHECKS PAYABLE TO:

Freedom Tax Collector 1188 Eagle Street POB 89 Sandusky, NY 14133

716-492-0961 ext 1

TO PAY IN PERSON

1188 Eagle St Mon 9:00AM-1PM Wed 1-4PM (Jan only)

Thurs 1-4PM (Jan only) & 6-9PM

Fri 9:00AM-1PM Sat 9:00AM - Noon

Bialy Terry M Bialy Marie E 11124 Galen Hill Rd Freedom, NY 14065

SWIS S/B/L ADDRESS & LEGAL DESCRIPTION & CK DIGIT

14.001-3-17 044200 Address: Galen Hill Rd Town of: Freedom

School: Yorkshire/pioneer

NYS Tax & Finance School District Code:

4,800

4,800

100.00

314 - Rural vac<10 Roll Sect. 1 1.47

Parcel Acreage: Account No. 0877 **Bank Code** 032

Estimated State Aid:

CNTY 19,991,024

TOWN 101,000

PROPERTY TAXPAYER'S BILL OF RIGHTS

The Total Assessed Value of this property is:

For more information, call your assessor at 716/492-0961

The Uniform Percentage of Value used to establish assessments in your municipality was: The assessor estimates the Full Market Value of this property as of July 1, 2012 was:

If you feel your assessment is too high, you have the right to seek a reduction in the future. For further information,

please talk to your assessor or go to www.cattco.org/real_property. Please note that the period for filing complaints on the above assessment has passed.

Value Tax Purpose Full Value Estimate Value Exemption Exemption Tax Purpose Full Value Estimate

PROPERTY TAXES <u>Taxing Purpose</u>	Total Tax Levy	% Change From <u>Prior Year</u>	Taxable Assessed Value or Units	Rates per \$1000 or per Unit	Tax Amount
County Tax - 2014	974,852	6.0	4,800.00	8.311893	39.90
Medicaid	572,071	-1.1	4,800.00	4.877657	23.41
Town Tax - 2014	470,669	0.5	4,800.00	4.008312	19.24
Famersville Fire TOTAL	20,463	15.3	4,800.00	1.016363	4.88
If 65 or over, and this is your primary residence, you may be					
eligible for a Sr. Citizen exemption. You must apply by 3/1.					

Property description(s): 29 06 03

Penaity/Interest	Amount	<u> 1 otal Due</u>
0.00	87.43	87.43
0.87	87.43	88.30
1.75	87.43	89.18
	0.00 0.87	0.00 87.43 0.87 87.43

TOTAL TAXES DUE

\$87.43

Apply For Third Party Notification By: 12/15/2014

CHECK BOX [] AND RETURN ENTIRE BILL FOR RECEIPT

Bill No. 000093 2014 TOWN & COUNTY TAXES 044200 14.001-3-17 RECEIVER'S STUB Town of: Freedom Pay By: 01/31/2014 Bank Code 032 0.00 87.43 87.43 School: Yorkshire/pioneer 02/28/2014 0.87 87.43 88.30 Property Address: Galen Hill Rd TOTAL TAXES DUE 03/31/2014 1.75 87.43 89.18 \$87.43

Bialy Terry M Bialy Marie E 11124 Galen Hill Rd Freedom, NY 14065



* For Fiscal Year 01/01/2014 to 12/31/2014

* Warrant Date 12/11/2013

Bill No. Sequence No.

000094

1330

Page No. 1 of 1

MAKE CHECKS PAYABLE TO:

Freedom Tax Collector 1188 Eagle Street POB 89 Sandusky, NY 14133

716-492-0961 ext 1

TO PAY IN PERSON

1188 Eagle St Mon 9:00AM-1PM Wed 1-4PM (Jan only)

Thurs 1-4PM (Jan only) & 6-9PM

Fri 9:00AM-1PM Sat 9:00AM - Noon

Bialy Terry M Bialy Marie E 11124 Galen Hill Rd Freedom, NY 14065

SWIS S/B/L ADDRESS & LEGAL DESCRIPTION & CK DIGIT

14.001-3-18 044200

Address: 11124 Galen Hill Rd

Town of: Freedom

School: Yorkshire/pioneer

NYS Tax & Finance School District Code:

99,600

100.00

99,600

210 - 1 Family Res Roll Sect. 1

Parcel Acreage: 8.86 Account No. 0384 **Bank Code** 032

Estimated State Aid:

CNTY 19,991,024

TOWN 101,000

PROPERTY TAXPAYER'S BILL OF RIGHTS

The Total Assessed Value of this property is:

The Uniform Percentage of Value used to establish assessments in your municipality was:

The assessor estimates the Full Market Value of this property as of July 1, 2012 was:

If you feel your assessment is too high, you have the right to seek a reduction in the future. For further information, please talk to your assessor or go to www.cattco.org/real_property. Please note that the period for filing complaints on the above assessment has passed.

For more information, call your assessor at 716/492-0961

Value Tax Purpose Full Value Estimate Value Exemption Exemption Tax Purpose Full Value Estimate Wvet C/t 12,000 COUNTY/TOWN 12,000

PROPERTY TAXES		% Change From	Taxable Assessed Value or Units	Rates per \$1000			
Taxing Purpose	Total Tax Levy	Prior Year		or per Unit	Tax Amount		
County Tax - 2014	974,852	6.0	87,600.00	8.311893	728.12		
Medicaid	572,071	-1.1	87,600.00	4.877657	427.28		
Town Tax - 2014	470,669	0.5	87,600.00	4.008312	351.13		
Famersville Fire TOTAL	20,463	15.3	99,600.00	1.016363	101.23		
If 65 or over, and this is your primary residence, you may be							
eligible for a Sr. Citizen exemp	tion. You must apply by 3/1.						

Property description(s): 29 06 03

Penaity/Interest	Amount	<u> 1 otal Due</u>
0.00	1,607.76	1,607.76
16.08	1,607.76	1,623.84
32.16	1,607.76	1,639.92
	0.00 16.08	0.00 1,607.76 16.08 1,607.76

TOTAL TAXES DUE

\$1,607.76

Apply For Third Party Notification By: 12/15/2014

CHECK BOX [] AND RETURN ENTIRE BILL FOR RECEIPT

Bill No. 000094 2014 TOWN & COUNTY TAXES 044200 RECEIVER'S STUB 14.001-3-18 Town of: Freedom Pay By: 01/31/2014 Bank Code 032 0.00 1.607.76 1,607.76 School: Yorkshire/pioneer 02/28/2014 16.08 1,607.76 1,623.84 Property Address: 11124 Galen Hill Rd TOTAL TAXES DUE 03/31/2014 32.16 1,607.76 1,639.92 \$1,607.76

Bialy Terry M Bialy Marie E 11124 Galen Hill Rd Freedom, NY 14065



* For Fiscal Year 01/01/2014 to 12/31/2014

* Warrant Date 12/11/2013

Bill No. Sequence No.

000175

Page No.

1331 1 of 1

Roll Sect. 1

MAKE CHECKS PAYABLE TO:

Freedom Tax Collector 1188 Eagle Street POB 89 Sandusky, NY 14133

716-492-0961 ext 1

TO PAY IN PERSON

1188 Eagle St Mon 9:00AM-1PM Wed 1-4PM (Jan only)

Thurs 1-4PM (Jan only) & 6-9PM

Fri 9:00AM-1PM Sat 9:00AM - Noon

Burton Russell L 10338 Blue St Delevan, NY 14042

SWIS S/B/L ADDRESS & LEGAL DESCRIPTION & CK DIGIT

23.001-1-20.3 044200 Address: 10338 Blue St Town of: Freedom

Yorkshire/pioneer School:

NYS Tax & Finance School District Code:

162,100

100.00

162,100

210 - 1 Family Res Parcel Acreage: 4.90 1387

Account No. **Bank Code** 032

Estimated State Aid:

CNTY 19,991,024

TOWN 101,000

PROPERTY TAXPAYER'S BILL OF RIGHTS

The Total Assessed Value of this property is:

The Uniform Percentage of Value used to establish assessments in your municipality was: The assessor estimates the Full Market Value of this property as of July 1, 2012 was:

If you feel your assessment is too high, you have the right to seek a reduction in the future. For further information, please talk to your assessor or go to www.cattco.org/real_property. Please note that the period for filing complaints on the above assessment has passed.

Value Tax Purpose Full Value Estimate Value Exemption Exemption Tax Purpose Full Value Estimate

PROPERTY TAXES Taxing Purpose	Total Tax Levy	% Change From <u>Prior Year</u>	Taxable Assessed Value or Units	Rates per \$1000 or per Unit	Tax Amount
County Tax - 2014	974,852	6.0	162,100.00	8.311893	1,347.36
Medicaid	572,071	-1.1	162,100.00	4.877657	790.67
Town Tax - 2014	470,669	0.5	162,100.00	4.008312	649.75
Famersville Fire TOTAL	20,463	15.3	162,100.00	1.016363	164.75
If 65 or over, and this is your primar	y residence, you may be				
eligible for a Sr. Citizen exemption.	You must apply by 3/1.				

Property description(s): 34 06 03 Ff 658.50

For more information, call your assessor at 716/492-0961

PENALTY SCHEDULE	Penalty/Interest	Amount	Total Due
Due By: 01/31/2014	0.00	2,952.53	2,952.53
02/28/2014	29.53	2,952.53	2,982.06
03/31/2014	59.05	2,952.53	3,011.58

TOTAL TAXES DUE

\$2,952.53

Apply For Third Party Notification By: 12/15/2014

CHECK BOX [] AND RETURN ENTIRE BILL FOR RECEIPT

Bill No. 000175 2014 TOWN & COUNTY TAXES 044200 23.001-1-20.3 RECEIVER'S STUB Town of: Freedom Pay By: 01/31/2014 Bank Code 032 0.00 2,952,53 2,952.53 School: Yorkshire/pioneer 02/28/2014 29.53 2,952.53 2,982.06 Property Address: 10338 Blue St TOTAL TAXES DUE 03/31/2014 59.05 2,952.53 3,011.58 \$2,952.53

Burton Russell L 10338 Blue St Delevan, NY 14042



* For Fiscal Year 01/01/2014 to 12/31/2014

* Warrant Date 12/11/2013

Bill No. Sequence No.

000282

Page No.

1332 1 of 1

MAKE CHECKS PAYABLE TO:

Freedom Tax Collector 1188 Eagle Street POB 89 Sandusky, NY 14133

716-492-0961 ext 1

TO PAY IN PERSON

1188 Eagle St Mon 9:00AM-1PM Wed 1-4PM (Jan only)

Thurs 1-4PM (Jan only) & 6-9PM

Fri 9:00AM-1PM

Sat 9:00AM - Noon

Demmin Christopher 10549 Marble Springs Rd Delevan, NY 14042

SWIS S/B/L ADDRESS & LEGAL DESCRIPTION & CK DIGIT

044200 22.002-1-5

Address: 10549 Marble Springs Rd

Town of: Freedom

School: Yorkshire/pioneer

NYS Tax & Finance School District Code:

102,100

100.00

102,100

210 - 1 Family Res Roll Sect. 1

Parcel Acreage: 1.94 Account No. 0316 Bank Code 032

Estimated State Aid:

CNTY 19,991,024

TOWN 101,000

PROPERTY TAXPAYER'S BILL OF RIGHTS

The Total Assessed Value of this property is:

The **Uniform Percentage of Value** used to establish assessments in your municipality was:

The assessor estimates the Full Market Value of this property as of July 1, 2012 was:

If you feel your assessment is too high, you have the right to seek a reduction in the future. For further information, please talk to your assessor or go to www.cattco.org/real_property. Please note that the period for filing complaints

on the above assessment has passed.

For more information, call your assessor at 716/492-0961

Exemption	<u>Value</u>	Tax Purpose	Full Value Estimate	<u>Exemption</u>	<u>Value</u>	Tax Purpose	Full Value Estimate

PROPERTY TAXE	<u>S</u>		% Change From	Taxable Assessed Value or Units	Rates per \$1000				
Taxing Purpose		Total Tax Levy	Prior Year	Tunus Tabbesseu Vunue of Chins	or per Unit	Tax Amount			
County Tax - 2014		974,852	6.0	102,100.00	8.311893	848.64			
Medicaid		572,071	-1.1	102,100.00	4.877657	498.01			
Town Tax - 2014		470,669	0.5	102,100.00	4.008312	409.25			
Delevan Fire	TOTAL	9,000	0.0	102,100.00	.386094	39.42			
If 65 or over, and this	If 65 or over, and this is your primary residence, you may be								
eligible for a Sr. Citi:	zen exemption.	You must apply by 3/1.							

Property description(s): 19 06 04

PENALTY SCHEDULE	Penaity/Interest	Amount	Total Due
Due By: 01/31/2014	0.00	1,795.32	1,795.32
02/28/2014	17.95	1,795.32	1,813.27
03/31/2014	35.91	1,795.32	1,831.23

TOTAL TAXES DUE

\$1,795.32

Apply For Third Party Notification By: 12/15/2014

Taxes paid by _____CA CH

CHECK BOX [] AND RETURN ENTIRE BILL FOR RECEIPT

Bill No. 000282 2014 TOWN & COUNTY TAXES 044200 RECEIVER'S STUB 22.002-1-5 Freedom Town of: Pay By: 01/31/2014 Bank Code 032 0.00 1.795.32 1.795.32 School: Yorkshire/pioneer 02/28/2014 17.95 1,795.32 1,813.27 Property Address: TOTAL TAXES DUE 10549 Marble Springs Rd 03/31/2014 35.91 1,795.32 1,831.23 \$1,795.32

Demmin Christopher 10549 Marble Springs Rd Delevan, NY 14042



* For Fiscal Year 01/01/2014 to 12/31/2014

* Warrant Date 12/11/2013

Sequence No.

Bill No.

000392

Page No.

1333 1 of 1

MAKE CHECKS PAYABLE TO:

Freedom Tax Collector 1188 Eagle Street POB 89 Sandusky, NY 14133

716-492-0961 ext 1

TO PAY IN PERSON

1188 Eagle St Mon 9:00AM-1PM

Wed 1-4PM (Jan only)

Thurs 1-4PM (Jan only) & 6-9PM

Fri 9:00AM-1PM Sat 9:00AM - Noon

Feness Angela

11258 Brown Schoolhouse Rd

Freedom, NY 14065

SWIS S/B/L ADDRESS & LEGAL DESCRIPTION & CK DIGIT

13.002-1-20.1 044200

Address: 11258 Brown School House Rd

Town of: Freedom

School: Yorkshire/pioneer

NYS Tax & Finance School District Code:

240 - Rural res Roll Sect. 1

Parcel Acreage: 37.70

126,000

100.00

126,000

Account No. 0248 **Bank Code** 032

Estimated State Aid:

CNTY 19,991,024

TOWN 101,000

PROPERTY TAXPAYER'S BILL OF RIGHTS

The Total Assessed Value of this property is:

The Uniform Percentage of Value used to establish assessments in your municipality was: The assessor estimates the Full Market Value of this property as of July 1, 2012 was:

If you feel your assessment is too high, you have the right to seek a reduction in the future. For further information, please talk to your assessor or go to www.cattco.org/real_property. Please note that the period for filing complaints

on the above assessment has passed.

Exemption	<u>Value</u>	Tax Purpose	Full Value Estimate	Exemption	Value	Tax Purpose	Full Value Estimate
------------------	--------------	-------------	---------------------	------------------	-------	-------------	---------------------

PROPERTY TAX	<u>ES</u>		% Change From	Taxable Assessed Value or Units	Rates per \$1000		
Taxing Purpose		Total Tax Levy	Prior Year	Tunuse Tablessed Value of Chills	or per Unit	Tax Amount	
County Tax - 2014		974,852	6.0	126,000.00	8.311893	1,047.30	
Medicaid		572,071	-1.1	126,000.00	4.877657	614.58	
Town Tax - 2014		470,669	0.5	126,000.00	4.008312	505.05	
Arcade Fire	TOTAL	51,819	8.6	126,000.00	.610259	76.89	
If 65 or over, and th	nis is your prima	ry residence, you may be					
eligible for a Sr. Citizen exemption. You must apply by 3/1.							
For more information	on, call your ass	essor at 716/492-0961					

Property description(s): 13/14 06 04

Ff 1085.00

PENALTY SCHEDULE	Penalty/Interest	<u>Amount</u>	Total Due
Due By: 01/31/2014	0.00	2,243.82	2,243.82
02/28/2014	22.44	2,243.82	2,266.26
03/31/2014	44.88	2,243.82	2,288.70

TOTAL TAXES DUE

\$2,243.82

000392

\$2,243.82

044200 13.002-1-20.1

Bill No.

Apply For Third Party Notification By: 12/15/2014

11258 Brown School House Rd

CHECK BOX [] AND RETURN ENTIRE BILL FOR RECEIPT

2014 TOWN & COUNTY TAXES RECEIVER'S STUB

Pay By: 01/31/2014 Bank Code 032 0.00 2,243,82 2,243,82 02/28/2014 22.44 2,243.82 2,266.26 TOTAL TAXES DUE 03/31/2014 44.88 2,243.82 2,288.70

Feness Angela 11258 Brown Schoolhouse Rd Freedom, NY 14065

Freedom

Yorkshire/pioneer

Town of:

School:

Property Address:



* For Fiscal Year 01/01/2014 to 12/31/2014

* Warrant Date 12/11/2013

Bill No. Sequence No.

000402

Page No.

1334 1 of 1

MAKE CHECKS PAYABLE TO:

Freedom Tax Collector 1188 Eagle Street POB 89 Sandusky, NY 14133

716-492-0961 ext 1

TO PAY IN PERSON

1188 Eagle St Mon 9:00AM-1PM Wed 1-4PM (Jan only)

Thurs 1-4PM (Jan only) & 6-9PM

Fri 9:00AM-1PM Sat 9:00AM - Noon

Ford Darlene M Lang Danny A Sr 1519 Edmunds Rd Freedom, NY 14065

SWIS S/B/L ADDRESS & LEGAL DESCRIPTION & CK DIGIT

14.003-1-3.4 044200

Address: 1519 Edmunds Rd

Town of: Freedom

School: Yorkshire/pioneer

NYS Tax & Finance School District Code:

73,400

100.00

73,400

210 - 1 Family Res Roll Sect. 1 3.10

Parcel Acreage: Account No. 1122 **Bank Code** 032

Estimated State Aid:

CNTY 19,991,024

TOWN 101,000

PROPERTY TAXPAYER'S BILL OF RIGHTS

The Total Assessed Value of this property is:

The Uniform Percentage of Value used to establish assessments in your municipality was: The assessor estimates the Full Market Value of this property as of July 1, 2012 was:

If you feel your assessment is too high, you have the right to seek a reduction in the future. For further information, please talk to your assessor or go to www.cattco.org/real_property. Please note that the period for filing complaints

on the above assessment has passed.

Exemption	Value	Tax Purpose	Full Value Estimate	Exemption	Value	Tax Purpose	Full Value Estimate
Exchiption	v aruc	Tux Turpose	I dii value Estillate	Excliption	v aruc	Tax Turpose	Tull value Estillate

PROPERTY TAXES Taxing Purpose	<u>S</u>	Total Tax Levy	% Change From <u>Prior Year</u>	Taxable Assessed Value or Units	Rates per \$1000 or per Unit	Tax Amount
County Tax - 2014		974,852	6.0	73,400.00	8.311893	610.09
Medicaid		572,071	-1.1	73,400.00	4.877657	358.02
Town Tax - 2014		470,669	0.5	73,400.00	4.008312	294.21
School Relevy						665.32
Arcade Fire	TOTAL	51,819	8.6	73,400.00	.610259	44.79
If 65 or over, and this	is your primar	y residence, you may be				
eligible for a Sr. Citize	en exemption.	You must apply by 3/1.				
For more information,	, call your asse	ssor at 716/492-0961				

Ff 400.00 Property description(s): 04 06 04

renaity/interest	Amount	Total Due
0.00	1,972.43	1,972.43
19.72	1,972.43	1,992.15
39.45	1,972.43	2,011.88
	0.00 19.72	0.00 1,972.43 19.72 1,972.43

TOTAL TAXES DUE

\$1,972.43

Apply For Third Party Notification By: 12/15/2014

CHECK BOX [] AND RETURN ENTIRE BILL FOR RECEIPT

Bill No. 000402 2014 TOWN & COUNTY TAXES 044200 14.003-1-3.4 RECEIVER'S STUB Town of: Freedom Pay By: 01/31/2014 Bank Code 032 0.00 1.972.43 1.972.43 School: Yorkshire/pioneer 02/28/2014 19.72 1,972.43 1,992.15 Property Address: 1519 Edmunds Rd TOTAL TAXES DUE 03/31/2014 39.45 1,972.43 2,011.88 \$1,972.43

Ford Darlene M Lang Danny A Sr 1519 Edmunds Rd Freedom, NY 14065



* For Fiscal Year 01/01/2014 to 12/31/2014

* Warrant Date 12/11/2013

Bill No. Sequence No.

000421

Page No. 1 of 1

1335

MAKE CHECKS PAYABLE TO:

Freedom Tax Collector 1188 Eagle Street POB 89 Sandusky, NY 14133

716-492-0961 ext 1

TO PAY IN PERSON

1188 Eagle St Mon 9:00AM-1PM Wed 1-4PM (Jan only)

Thurs 1-4PM (Jan only) & 6-9PM

Fri 9:00AM-1PM Sat 9:00AM - Noon

Gaines Virginia 19 Dickens Ln Sumrall, MS 39482

SWIS S/B/L ADDRESS & LEGAL DESCRIPTION & CK DIGIT

044200 14.005-1-36 Address: 1422 Eagle St Town of: Freedom

School: Yorkshire/pioneer

NYS Tax & Finance School District Code:

55,700

100.00

55,700

210 - 1 Family Res Roll Sect. 1 **Parcel Dimensions:** 100.00 X 270.00

Account No. 0098 **Bank Code** 032

Estimated State Aid:

CNTY 19,991,024

TOWN 101,000

PROPERTY TAXPAYER'S BILL OF RIGHTS

The Total Assessed Value of this property is:

The Uniform Percentage of Value used to establish assessments in your municipality was: The assessor estimates the Full Market Value of this property as of July 1, 2012 was:

If you feel your assessment is too high, you have the right to seek a reduction in the future. For further information, please talk to your assessor or go to www.cattco.org/real_property. Please note that the period for filing complaints

on the above assessment has passed.

For more information, call your assessor at 716/492-0961

Exemption	<u>Value</u>	Tax Purpose	Full Value Estimate	Exemption	Value	Tax Purpose	Full Value Estimate
------------------	--------------	-------------	---------------------	------------------	-------	-------------	---------------------

PROPERTY TAX Taxing Purpose	KES	Total Tax Levy	% Change From <u>Prior Year</u>	Taxable Assessed Value or Units	Rates per \$1000 or per Unit	Tax Amount
County Tax - 2014	1	974,852	6.0	55,700.00	8.311893	462.97
Medicaid		572,071	-1.1	55,700.00	4.877657	271.69
Town Tax - 2014		470,669	0.5	55,700.00	4.008312	223.26
Arcade Fire	TOTAL	51,819	8.6	55,700.00	.610259	33.99
Light	TOTAL	2,500	0.0	55,700.00	.245637	13.68
If 65 or over, and t	his is your prima	ry residence, you may be				
eligible for a Sr. C	itizen exemption.	You must apply by 3/1.				

Property description(s): 38 06 03

PENALTY SCHEDULE	Penalty/Interest	<u>Amount</u>	Total Due
Due By: 01/31/2014	0.00	1,005.59	1,005.59
02/28/2014	10.06	1,005.59	1,015.65
03/31/2014	20.11	1.005.59	1.025.70

TOTAL TAXES DUE

\$1,005.59

Apply For Third Party Notification By: 12/15/2014

CHECK BOX [] AND RETURN ENTIRE BILL FOR RECEIPT

Bill No. 000421 2014 TOWN & COUNTY TAXES 044200 14.005-1-36 RECEIVER'S STUB Freedom Town of: Pay By: 01/31/2014 Bank Code 032 0.00 1.005.59 1.005.59 School: Yorkshire/pioneer 02/28/2014 10.06 1,005.59 1,015.65 Property Address: 1422 Eagle St TOTAL TAXES DUE 03/31/2014 20.11 1,005.59 1,025.70 \$1,005.59

Gaines Virginia 19 Dickens Ln Sumrall, MS 39482



* For Fiscal Year 01/01/2014 to 12/31/2014

* Warrant Date 12/11/2013

Bill No. Sequence No.

Page No.

000450 1336

1 of 1

MAKE CHECKS PAYABLE TO:

Freedom Tax Collector 1188 Eagle Street POB 89 Sandusky, NY 14133

716-492-0961 ext 1

Thurs 1-4PM (Jan only) & 6-9PM Fri 9:00AM-1PM

Gilleland Ladeena 990 Hughes Rd Arcade, NY 14009

SWIS S/B/L ADDRESS & LEGAL DESCRIPTION & CK DIGIT

6.003-5-12 044200 Address: 990 Hughes Rd Town of: Freedom

School: Yorkshire/pioneer

NYS Tax & Finance School District Code:

210 - 1 Family Res Roll Sect. 1 Parcel Acreage: 1.83

Account No. 0121 **Bank Code** 032

Estimated State Aid:

CNTY 19,991,024

TOWN 101,000

PROPERTY TAXPAYER'S BILL OF RIGHTS The Total Assessed Value of this property is:

103,100 The Uniform Percentage of Value used to establish assessments in your municipality was: 100.00 The assessor estimates the Full Market Value of this property as of July 1, 2012 was: 103,100

TO PAY IN PERSON

Wed 1-4PM (Jan only)

Sat 9:00AM - Noon

1188 Eagle St Mon 9:00AM-1PM

If you feel your assessment is too high, you have the right to seek a reduction in the future. For further information, please talk to your assessor or go to www.cattco.org/real_property. Please note that the period for filing complaints on the above assessment has passed.

For more information, call your assessor at 716/492-0961

Value Tax Purpose Full Value Estimate Value Exemption Exemption Tax Purpose Full Value Estimate

PROPERTY TAXI Taxing Purpose	E <u>S</u>	Total Tax Levy	% Change From <u>Prior Year</u>	Taxable Assessed Value or Units	Rates per \$1000 or per Unit	Tax Amount
County Tax - 2014		974,852	6.0	103,100.00	8.311893	856.96
Medicaid		572,071	-1.1	103,100.00	4.877657	502.89
Town Tax - 2014		470,669	0.5	103,100.00	4.008312	413.26
Arcade Fire	TOTAL	51,819	8.6	103,100.00	.610259	62.92
If 65 or over, and this is your primary residence, you may be eligible for a Sr. Citizen exemption. You must apply by 3/1.						

Property description(s): 31 06 03

PENALTY SCHEDULE	Penaity/Interest	<u>Amount</u>	Total Due
Due By: 01/31/2014	0.00	1,836.03	1,836.03
02/28/2014	18.36	1,836.03	1,854.39
03/31/2014	36.72	1,836.03	1,872.75

TOTAL TAXES DUE

\$1,836.03

Apply For Third Party Notification By: 12/15/2014

CHECK BOX [] AND RETURN ENTIRE BILL FOR RECEIPT

Bill No. 2014 TOWN & COUNTY TAXES 000450 044200 RECEIVER'S STUB 6.003-5-12 Town of: Freedom Pay By: 01/31/2014 Bank Code 032 0.00 1.836.03 1.836.03 School: Yorkshire/pioneer 02/28/2014 18.36 1,836.03 1,854.39 Property Address: 990 Hughes Rd TOTAL TAXES DUE 03/31/2014 36.72 1,836.03 1,872.75 \$1,836.03

Gilleland Ladeena 990 Hughes Rd Arcade, NY 14009



* For Fiscal Year 01/01/2014 to 12/31/2014

* Warrant Date 12/11/2013

Bill No. Sequence No.

000541 1337

1 of 1

Page No.

MAKE CHECKS PAYABLE TO:

Freedom Tax Collector 1188 Eagle Street POB 89 Sandusky, NY 14133

716-492-0961 ext 1

TO PAY IN PERSON

1188 Eagle St Mon 9:00AM-1PM Wed 1-4PM (Jan only)

Thurs 1-4PM (Jan only) & 6-9PM

Fri 9:00AM-1PM Sat 9:00AM - Noon

Hitchcock Michelle M 11687 Sparks Rd Freedom, NY 14065

SWIS S/B/L ADDRESS & LEGAL DESCRIPTION & CK DIGIT

6.004-1-37.14 044200

Address: 11412 Scotch Rd

Town of: Freedom

Yorkshire/pioneer School:

NYS Tax & Finance School District Code:

74,000

100.00

74,000

210 - 1 Family Res Roll Sect. 1

Parcel Acreage: 3.00 Account No. 1394 **Bank Code** 032

Estimated State Aid:

CNTY 19,991,024

TOWN 101,000

PROPERTY TAXPAYER'S BILL OF RIGHTS

The Total Assessed Value of this property is:

The Uniform Percentage of Value used to establish assessments in your municipality was:

The assessor estimates the Full Market Value of this property as of July 1, 2012 was:

If you feel your assessment is too high, you have the right to seek a reduction in the future. For further information, please talk to your assessor or go to www.cattco.org/real_property. Please note that the period for filing complaints on the above assessment has passed.

For more information, call your assessor at 716/492-0961

Value Tax Purpose Full Value Estimate Value Exemption Exemption Tax Purpose Full Value Estimate

PROPERTY TAX Taxing Purpose		Total Tax Levy	% Change From <u>Prior Year</u>	Taxable Assessed Value or Units	Rates per \$1000 or per Unit	Tax Amount
County Tax - 2014	4	974,852	6.0	74,000.00	8.311893	615.08
Medicaid		572,071	-1.1	74,000.00	4.877657	360.95
Town Tax - 2014		470,669	0.5	74,000.00	4.008312	296.62
Arcade Fire	TOTAL	51,819	8.6	74,000.00	.610259	45.16
If 65 or over, and	this is your prima	ry residence, you may be				
eligible for a Sr. C	itizen exemption.	You must apply by 3/1.				

Property description(s): 06 06 03

Ff 300.00

PENALTY SCHEDULE	Penalty/Interest	Amount	Total Due
Due By: 01/31/2014	0.00	1,317.81	1,317.81
02/28/2014	13.18	1,317.81	1,330.99
03/31/2014	26.36	1,317.81	1,344.17

TOTAL TAXES DUE

\$1,317.81

\$1,317.81

Bill No.

Apply For Third Party Notification By: 12/15/2014

CHECK BOX [] AND RETURN ENTIRE BILL FOR RECEIPT

000541 2014 TOWN & COUNTY TAXES 044200 6.004-1-37.14 RECEIVER'S STUB Freedom Pay By: 01/31/2014 Bank Code 032 0.00 1.317.81 1.317.81 Yorkshire/pioneer 02/28/2014 13.18 1,317.81 1,330.99 TOTAL TAXES DUE 11412 Scotch Rd 03/31/2014 26.36 1,317.81 1,344.17

Hitchcock Michelle M 11687 Sparks Rd Freedom, NY 14065

Town of:

School:

Property Address:



* For Fiscal Year 01/01/2014 to 12/31/2014

* Warrant Date 12/11/2013

Bill No. Sequence No.

000597 1338

Page No.

1 of 1

MAKE CHECKS PAYABLE TO:

Freedom Tax Collector 1188 Eagle Street POB 89 Sandusky, NY 14133

716-492-0961 ext 1

TO PAY IN PERSON

1188 Eagle St Mon 9:00AM-1PM

Wed 1-4PM (Jan only)

Thurs 1-4PM (Jan only) & 6-9PM

Fri 9:00AM-1PM Sat 9:00AM - Noon

Illerbrun Jeffrey 65 West St Arcade, NY 14009 SWIS S/B/L ADDRESS & LEGAL DESCRIPTION & CK DIGIT

6.004-1-7 044200

Address: 11816 North Rd

Town of: Freedom

School: Yorkshire/pioneer

NYS Tax & Finance School District Code:

125,000

100.00

125,000

260 - Seasonal res Roll Sect. 1

Parcel Acreage: 17.32

Account No. 0122 **Bank Code** 032

Estimated State Aid:

CNTY 19,991,024

TOWN 101,000

PROPERTY TAXPAYER'S BILL OF RIGHTS

The Total Assessed Value of this property is:

The Uniform Percentage of Value used to establish assessments in your municipality was:

The assessor estimates the Full Market Value of this property as of July 1, 2012 was:

If you feel your assessment is too high, you have the right to seek a reduction in the future. For further information, please talk to your assessor or go to www.cattco.org/real_property. Please note that the period for filing complaints on the above assessment has passed.

For more information, call your assessor at 716/492-0961

Value Tax Purpose Full Value Estimate Value Exemption Exemption Tax Purpose Full Value Estimate

PROPERTY TAXE Taxing Purpose	<u>es</u>	Total Tax Levy	% Change From <u>Prior Year</u>	Taxable Assessed Value or Units	Rates per \$1000 or per Unit	Tax Amount
County Tax - 2014		974,852	6.0	125,000.00	8.311893	1,038.99
Medicaid		572,071	-1.1	125,000.00	4.877657	609.71
Town Tax - 2014		470,669	0.5	125,000.00	4.008312	501.04
Arcade Fire	TOTAL	51,819	8.6	125,000.00	.610259	76.28
If 65 or over, and this is your primary residence, you may be						
eligible for a Sr. Citizen exemption. You must apply by 3/1.						

Property description(s): 08/16 06 03

Penalty/Interest	<u>Amount</u>	Total Due
0.00	2,226.02	2,226.02
22.26	2,226.02	2,248.28
44.52	2,226.02	2,270.54
	0.00 22.26	0.00 2,226.02 22.26 2,226.02

TOTAL TAXES DUE

\$2,226.02

Apply For Third Party Notification By: 12/15/2014

CHECK BOX [] AND RETURN ENTIRE BILL FOR RECEIPT

Bill No. 000597 2014 TOWN & COUNTY TAXES 044200 RECEIVER'S STUB 6.004-1-7 Town of: Freedom Pay By: 01/31/2014 Bank Code 032 0.00 2,226.02 2,226.02 School: Yorkshire/pioneer 02/28/2014 22.26 2,226.02 2,248.28 Property Address: 11816 North Rd TOTAL TAXES DUE 03/31/2014 44.52 2,270.54 2.226.02 \$2,226.02

Illerbrun Jeffrey 65 West St Arcade, NY 14009



* For Fiscal Year 01/01/2014 to 12/31/2014

* Warrant Date 12/11/2013

Bill No. Sequence No.

000684 1339

Page No.

1 of 1

MAKE CHECKS PAYABLE TO:

Freedom Tax Collector 1188 Eagle Street POB 89 Sandusky, NY 14133

716-492-0961 ext 1

TO PAY IN PERSON

1188 Eagle St Mon 9:00AM-1PM

Wed 1-4PM (Jan only)

Thurs 1-4PM (Jan only) & 6-9PM

Fri 9:00AM-1PM Sat 9:00AM - Noon

Kubala Barbara 150 Freedom Rd Freedom, NY 14065

SWIS S/B/L ADDRESS & LEGAL DESCRIPTION & CK DIGIT

14.002-2-9 044200

Address: 150 Freedom Rd

Town of: Freedom

Yorkshire/pioneer School:

NYS Tax & Finance School District Code:

91,500

100.00

91,500

210 - 1 Family Res Roll Sect. 1 **Parcel Dimensions:** 180.00 X 190.00

Account No. 0301 **Bank Code** 032

Estimated State Aid:

CNTY 19,991,024

TOWN 101,000

PROPERTY TAXPAYER'S BILL OF RIGHTS

The Total Assessed Value of this property is:

The Uniform Percentage of Value used to establish assessments in your municipality was: The assessor estimates the Full Market Value of this property as of July 1, 2012 was:

If you feel your assessment is too high, you have the right to seek a reduction in the future. For further information, please talk to your assessor or go to www.cattco.org/real_property. Please note that the period for filing complaints

on the above assessment has passed.

Exemption	Value	Tax Purpose	Full Value Estimate	Exemption	Value	Tax Purpose	Full Value Estimate
Exchiption	v aruc	Tux Turpose	I dii value Estillate	Excliption	v aruc	Tax Turpose	Tull value Estillate

PROPERTY TAX	<u>ES</u>		% Change From	Taxable Assessed Value or Units	Rates per_\$1000		
Taxing Purpose		Total Tax Levy	Prior Year		<u>or per Unit</u>	Tax Amount	
County Tax - 2014		974,852	6.0	91,500.00	8.311893	760.54	
Medicaid		572,071	-1.1	91,500.00	4.877657	446.31	
Town Tax - 2014		470,669	0.5	91,500.00	4.008312	366.76	
Arcade Fire	TOTAL	51,819	8.6	91,500.00	.610259	55.84	
If 65 or over, and this is your primary residence, you may be							
eligible for a Sr. Ci	tizen exemption.	You must apply by 3/1.					
For more information, call your assessor at 716/492-0961							

Property description(s): 05 06 03

Penaity/Interest	Amount	<u> 1 otal Due</u>
0.00	1,629.45	1,629.45
16.29	1,629.45	1,645.74
32.59	1,629.45	1,662.04
	0.00 16.29	0.00 1,629.45 16.29 1,629.45

TOTAL TAXES DUE

\$1,629.45

Apply For Third Party Notification By: 12/15/2014

CHECK BOX [] AND RETURN ENTIRE BILL FOR RECEIPT

Bill No. 000684 2014 TOWN & COUNTY TAXES 044200 RECEIVER'S STUB 14.002-2-9 Town of: Freedom Pay By: 01/31/2014 Bank Code 032 0.00 1.629.45 1,629,45 School: Yorkshire/pioneer 02/28/2014 16.29 1,629.45 1,645.74 Property Address: 150 Freedom Rd TOTAL TAXES DUE 03/31/2014 32.59 1,629.45 1,662.04 \$1,629.45

Kubala Barbara 150 Freedom Rd Freedom, NY 14065



* For Fiscal Year 01/01/2014 to 12/31/2014

* Warrant Date 12/11/2013

Bill No. Sequence No.

Page No.

000702

1340 1 of 1

MAKE CHECKS PAYABLE TO:

Freedom Tax Collector 1188 Eagle Street POB 89 Sandusky, NY 14133

716-492-0961 ext 1

TO PAY IN PERSON

1188 Eagle St Mon 9:00AM-1PM

Wed 1-4PM (Jan only)

Thurs 1-4PM (Jan only) & 6-9PM

Fri 9:00AM-1PM Sat 9:00AM - Noon

Langer James J Langer Candy H PO Box 176 Delevan, NY 14042

SWIS S/B/L ADDRESS & LEGAL DESCRIPTION & CK DIGIT

13.002-1-24.15 044200

Address: 11221 Marble Springs Rd

Town of: Freedom

School: Yorkshire/pioneer

NYS Tax & Finance School District Code:

74,500

100.00

74,500

210 - 1 Family Res Roll Sect. 1

Parcel Acreage: 4.80 Account No. 1106 **Bank Code** 032

Estimated State Aid:

CNTY 19,991,024

TOWN 101,000

PROPERTY TAXPAYER'S BILL OF RIGHTS

The Total Assessed Value of this property is:

The Uniform Percentage of Value used to establish assessments in your municipality was:

The assessor estimates the Full Market Value of this property as of July 1, 2012 was:

If you feel your assessment is too high, you have the right to seek a reduction in the future. For further information, please talk to your assessor or go to www.cattco.org/real_property. Please note that the period for filing complaints

on the above assessment has passed.

For more information, call your assessor at 716/492-0961

Value Tax Purpose Full Value Estimate Value Exemption Exemption Tax Purpose Full Value Estimate

PROPERTY TAXE	E <u>S</u>		% Change From	Taxable Assessed Value or Units	Rates per \$1000				
Taxing Purpose		Total Tax Levy	Prior Year	1	or per Unit	Tax Amount			
County Tax - 2014		974,852	6.0	74,500.00	8.311893	619.24			
Medicaid		572,071	-1.1	74,500.00	4.877657	363.39			
Town Tax - 2014		470,669	0.5	74,500.00	4.008312	298.62			
Delevan Fire	TOTAL	9,000	0.0	74,500.00	.386094	28.76			
If 65 or over, and thi	s is your prima	ry residence, you may be							
eligible for a Sr. Citi	eligible for a Sr. Citizen exemption. You must apply by 3/1.								

Property description(s): 29 06 04

PENALTY SCHEDULE	Penalty/Interest	Amount	Total Due	TOTAL
Due By: 01/31/2014	0.00	1,310.01	1,310.01	TOTAL T
02/28/2014	13.10	1,310.01	1,323.11	
03/31/2014	26.20	1,310.01	1,336.21	

TAXES DUE

\$1,310.01

Apply For Third Party Notification By: 12/15/2014

CHECK BOX [] AND RETURN ENTIRE BILL FOR RECEIPT

Bill No. 000702 2014 TOWN & COUNTY TAXES 044200 13.002-1-24.15 RECEIVER'S STUB Freedom Town of: Pay By: 01/31/2014 Bank Code 032 0.00 1.310.01 1.310.01 School: Yorkshire/pioneer 02/28/2014 13.10 1,310.01 1,323.11 Property Address: TOTAL TAXES DUE 11221 Marble Springs Rd 03/31/2014 26.20 1,310.01 1,336.21 \$1,310.01

Langer James J Langer Candy H PO Box 176 Delevan, NY 14042



* For Fiscal Year 01/01/2014 to 12/31/2014

* Warrant Date 12/11/2013

Bill No. Sequence No.

000715 1341

nence No. 1341 Page No. 1 of 1

MAKE CHECKS PAYABLE TO:

Freedom Tax Collector 1188 Eagle Street POB 89 Sandusky, NY 14133

716-492-0961 ext 1

TO PAY IN PERSON

1188 Eagle St Mon 9:00AM-1PM

Wed 1-4PM (Jan only)

Thurs 1-4PM (Jan only) & 6-9PM

Fri 9:00AM-1PM Sat 9:00AM - Noon

Layman Christopher M Layman Rececca L 11664 North RD Freedom, NY 14065

SWIS S/B/L ADDRESS & LEGAL DESCRIPTION & CK DIGIT

044200 6.004-1-44.4 Address: 11664 North Rd **Town of:** Freedom

School: Yorkshire/pioneer

NYS Tax & Finance School District Code:

210 - 1 Family Res Roll Sect. 1

72,200

100.00

72,200

Parcel Acreage: 2.00 Account No. 1262 Bank Code 032

Estimated State Aid:

CNTY 19,991,024

TOWN 101,000

PROPERTY TAXPAYER'S BILL OF RIGHTS

The Total Assessed Value of this property is:

The **Uniform Percentage of Value** used to establish assessments in your municipality was:

The assessor estimates the **Full Market Value** of this property **as of July 1, 2012 was:**

If you feel your assessment is too high, you have the right to seek a reduction in the future. For further information, please talk to your assessor or go to www.cattco.org/real_property. Please note that the period for filing complaints

on the above assessment has passed.

Exemption	Value	Tax Purpose	Full Value Estimate	Exemption	Value	Tax Purpose	Full Value Estimate
Exchiption	v aruc	Tux Turpose	I dii value Estillate	Excliption	v aruc	Tax Turpose	Tull value Estillate

PROPERTY TAX Taxing Purpose	ES	<u>Total Tax Levy</u>	% Change From <u>Prior Year</u>	Taxable Assessed Value or Units	Rates per \$1000 or per Unit	Tax Amount	
County Tax - 2014		974,852	6.0	72,200.00	8.311893	600.12	
Medicaid		572,071	-1.1	72,200.00	4.877657	352.17	
Town Tax - 2014		470,669	0.5	72,200.00	4.008312	289.40	
Arcade Fire	TOTAL	51,819	8.6	72,200.00	.610259	44.06	
If 65 or over, and this is your primary residence, you may be							
eligible for a Sr. Citizen exemption. You must apply by 3/1.							
For more information	on, call your asso	essor at 716/492-0961					

Property description(s): 15 06 03

renaity/interest	Amount	1 otal Due
0.00	1,285.75	1,285.75
12.86	1,285.75	1,298.61
25.72	1,285.75	1,311.47
	0.00 12.86	12.86 1,285.75

TOTAL TAXES DUE

\$1,285.75

Apply For Third Party Notification By: 12/15/2014

Taxes paid by _____CA CI

CHECK BOX [] AND RETURN ENTIRE BILL FOR RECEIPT

Bill No. 000715 2014 TOWN & COUNTY TAXES 044200 6.004-1-44.4 RECEIVER'S STUB Town of: Freedom Pay By: 01/31/2014 Bank Code 032 0.00 1.285.75 1.285.75 School: Yorkshire/pioneer 02/28/2014 12.86 1,285.75 1,298.61 Property Address: 11664 North Rd TOTAL TAXES DUE 03/31/2014 25.72 1,285.75 1,311.47 \$1,285.75

Layman Christopher M Layman Rececca L 11664 North RD Freedom, NY 14065



* For Fiscal Year 01/01/2014 to 12/31/2014

* Warrant Date 12/11/2013

Bill No. Sequence No.

000760 1342

1342 1 of 1

Page No. 1 of 1

MAKE CHECKS PAYABLE TO:

Freedom Tax Collector 1188 Eagle Street POB 89 Sandusky, NY 14133

716-492-0961 ext 1

TO PAY IN PERSON

1188 Eagle St Mon 9:00AM-1PM Wed 1-4PM (Jan only)

Thurs 1-4PM (Jan only) & 6-9PM

Fri 9:00AM-1PM Sat 9:00AM - Noon

Marble David M Marble Bonnie A 1245 Cross Rd Freedom, NY 14065

SWIS S/B/L ADDRESS & LEGAL DESCRIPTION & CK DIGIT

044200 23.001-1-4.6 Address: 1245 Cross Rd **Town of:** Freedom

School: Yorkshire/pioneer

NYS Tax & Finance School District Code: 210 - 1 Family Res Roll Sect. 1

111.600

100.00

111,600

Parcel Acreage: 2.15 Account No. 1298 Bank Code 032

Estimated State Aid:

CNTY 19,991,024 TOWN 101,000

032

PROPERTY TAXPAYER'S BILL OF RIGHTS

The Total Assessed Value of this property is:

The **Uniform Percentage of Value** used to establish assessments in your municipality was: The assessor estimates the **Full Market Value** of this property **as of July 1, 2012 was:**

If you feel your assessment is too high, you have the right to seek a reduction in the future. For further information, please talk to your assessor or go to www.cattco.org/real_property. Please note that the period for filing complaints

on the above assessment has passed.

For more information, call your assessor at 716/492-0961

Exemption Value Tax Purpose Full Value Estimate Exemption Value Tax Purpose Full Value Estimate

PROPERTY TAXES <u>Taxing Purpose</u>		Total Tax Levy	% Change From <u>Prior Year</u>	Taxable Assessed Value or Units	Rates per \$1000 or per Unit	Tax Amount		
County Tax - 2014		974,852	6.0	111,600.00	8.311893	927.61		
Medicaid		572,071	-1.1	111,600.00	4.877657	544.35		
Town Tax - 2014		470,669	0.5	111,600.00	4.008312	447.33		
Famersville Fire	TOTAL	20,463	15.3	111,600.00	1.016363	113.43		
If 65 or over, and this is your primary residence, you may be								
eligible for a Sr. Citizen exemption. You must apply by 3/1.								

Property description(s): 34 06 03

Ff 325 Ft

PENALTY SCHEDULE	Penalty/Interest	<u>Amount</u>	Total Due
Due By: 01/31/2014	0.00	2,032.72	2,032.72
02/28/2014	20.33	2,032.72	2,053.05
03/31/2014	40.65	2,032.72	2,073.37

TOTAL TAXES DUE

\$2,032.72

Apply For Third Party Notification By: 12/15/2014

Taxes paid by _____CA CH

CHECK BOX [] AND RETURN ENTIRE BILL FOR RECEIPT

Bill No. 000760 2014 TOWN & COUNTY TAXES 044200 23.001-1-4.6 RECEIVER'S STUB Town of: Freedom Pay By: 01/31/2014 Bank Code 032 0.00 2,032,72 2,032,72 School: Yorkshire/pioneer 02/28/2014 20.33 2,032.72 2,053.05 Property Address: 1245 Cross Rd TOTAL TAXES DUE 03/31/2014 40.65 2,032.72 2,073.37 \$2,032.72

Marble David M Marble Bonnie A 1245 Cross Rd Freedom, NY 14065



* For Fiscal Year 01/01/2014 to 12/31/2014

* Warrant Date 12/11/2013

Bill No. Sequence No.

000784

Page No.

1343 1 of 1

MAKE CHECKS PAYABLE TO:

Freedom Tax Collector 1188 Eagle Street POB 89 Sandusky, NY 14133

716-492-0961 ext 1

TO PAY IN PERSON

1188 Eagle St Mon 9:00AM-1PM Wed 1-4PM (Jan only)

Thurs 1-4PM (Jan only) & 6-9PM

Fri 9:00AM-1PM Sat 9:00AM - Noon

McCubbin Michelle L 11911 North St Freedom, NY 14065

SWIS S/B/L ADDRESS & LEGAL DESCRIPTION & CK DIGIT

6.004-1-4.13 044200 Address: 11911 North Rd

Town of: Freedom

School: Yorkshire/pioneer

NYS Tax & Finance School District Code:

142,400

210 - 1 Family Res Roll Sect. 1

Parcel Acreage: 5.65 1242 Account No. **Bank Code** 032

Estimated State Aid:

CNTY 19,991,024

TOWN 101,000

PROPERTY TAXPAYER'S BILL OF RIGHTS

The Total Assessed Value of this property is:

The Uniform Percentage of Value used to establish assessments in your municipality was: 100.00 The assessor estimates the Full Market Value of this property as of July 1, 2012 was: 142,400

If you feel your assessment is too high, you have the right to seek a reduction in the future. For further information, please talk to your assessor or go to www.cattco.org/real_property. Please note that the period for filing complaints

on the above assessment has passed.

For more information, call your assessor at 716/492-0961

Value Tax Purpose Full Value Estimate Value Exemption Exemption Tax Purpose Full Value Estimate

PROPERTY TAX	<u>ES</u>		% Change From	Taxable Assessed Value or Units	Rates per \$1000			
Taxing Purpose		Total Tax Levy	Prior Year		or per Unit	Tax Amount		
County Tax - 2014		974,852	6.0	142,400.00	8.311893	1,183.61		
Medicaid		572,071	-1.1	142,400.00	4.877657	694.58		
Town Tax - 2014		470,669	0.5	142,400.00	4.008312	570.78		
School Relevy						1,711.90		
Arcade Fire	TOTAL	51,819	8.6	142,400.00	.610259	86.90		
If 65 or over, and this is your primary residence, you may be								
eligible for a Sr. Citizen exemption. You must apply by 3/1.								

Property description(s): 16 06 03

PENALTY SCHEDULE	Penaity/Interest	<u>Amount</u>	Total Due
Due By: 01/31/2014	0.00	4,247.77	4,247.77
02/28/2014	42.48	4,247.77	4,290.25
03/31/2014	84.96	4,247.77	4,332.73

TOTAL TAXES DUE

\$4,247.77

Apply For Third Party Notification By: 12/15/2014

CHECK BOX [] AND RETURN ENTIRE BILL FOR RECEIPT

Bill No. 000784 2014 TOWN & COUNTY TAXES 044200 6.004-1-4.13 RECEIVER'S STUB Town of: Freedom Pay By: 01/31/2014 Bank Code 032 0.00 4,247,77 4,247,77 School: Yorkshire/pioneer 02/28/2014 42.48 4,247.77 4,290.25 Property Address: TOTAL TAXES DUE 11911 North Rd 03/31/2014 84.96 4,247.77 4,332.73 \$4,247.77

McCubbin Michelle L 11911 North St Freedom, NY 14065



* For Fiscal Year 01/01/2014 to 12/31/2014

* Warrant Date 12/11/2013

Bill No. Sequence No.

000946 1344

Page No.

1344 1 of 1

MAKE CHECKS PAYABLE TO:

Freedom Tax Collector 1188 Eagle Street POB 89 Sandusky, NY 14133

716-492-0961 ext 1

TO PAY IN PERSON

1188 Eagle St Mon 9:00AM-1PM Wed 1-4PM (Jan only)

Thurs 1-4PM (Jan only) & 6-9PM

Fri 9:00AM-1PM Sat 9:00AM - Noon

Peterson Anthony M Peterson Kimberly M 11440 Scotch Rd Freedom, NY 14065

SWIS S/B/L ADDRESS & LEGAL DESCRIPTION & CK DIGIT

044200 6.004-1-37.15

Address: 11440 Scotch / Hagerdon Rd

Town of: Freedom

School: Yorkshire/pioneer

NYS Tax & Finance School District Code:

210 - 1 Family Res Roll Sect. 1
Parcel Acreage: 4.45

131.200

100.00

131,200

Parcel Acreage: Account No. 1415 Bank Code 032

Estimated State Aid:

CNTY 19,991,024

TOWN 101,000

PROPERTY TAXPAYER'S BILL OF RIGHTS

The Total Assessed Value of this property is:

The **Uniform Percentage of Value** used to establish assessments in your municipality was:

The assessor estimates the **Full Market Value** of this property **as of July 1, 2012 was:**

If you feel your assessment is too high, you have the right to seek a reduction in the future. For further information, please talk to your assessor or go to www.cattco.org/real_property. Please note that the period for filing complaints

on the above assessment has passed.

Exemption	<u>Value</u>	Tax Purpose	Full Value Estimate	Exemption	Value	Tax Purpose	Full Value Estimate
------------------	--------------	-------------	---------------------	------------------	-------	-------------	---------------------

PROPERTY TAX	<u>ES</u>		% Change From	Taxable Assessed Value or Units	Rates per \$1000	
Taxing Purpose		Total Tax Levy	Prior Year	Tunuse Tablessed Value of Chills	or per Unit	Tax Amount
County Tax - 2014		974,852	6.0	131,200.00	8.311893	1,090.52
Medicaid		572,071	-1.1	131,200.00	4.877657	639.95
Town Tax - 2014		470,669	0.5	131,200.00	4.008312	525.89
Arcade Fire	TOTAL	51,819	8.6	131,200.00	.610259	80.07
If 65 or over, and this is your primary residence, you may be						
eligible for a Sr. Cit	tizen exemption	You must apply by 3/1.				
For more information	on, call your ass	essor at 716/492-0961				

Property description(s): 6 6 3

PENALTY SCHEDULE	Penaity/Interest	Amount	<u> 1 otai Due</u>	$T \cap T$
Due By: 01/31/2014	0.00	2,336.43	2,336.43	TOT
02/28/2014	23.36	2,336.43	2,359.79	
03/31/2014	46.73	2,336.43	2,383.16	

TOTAL TAXES DUE

\$2,336.43

Apply For Third Party Notification By: 12/15/2014

Taxes paid by _____CA CI

CHECK BOX [] AND RETURN ENTIRE BILL FOR RECEIPT

Bill No. 000946 2014 TOWN & COUNTY TAXES 044200 6.004-1-37.15 RECEIVER'S STUB Town of: Freedom Pay By: 01/31/2014 Bank Code 032 0.00 2,336,43 2,336,43 School: Yorkshire/pioneer 02/28/2014 23.36 2,336.43 2,359.79 Property Address: TOTAL TAXES DUE 11440 Scotch / Hagerdon Rd 03/31/2014 46.73 2,383.16 2.336.43 \$2,336.43

Peterson Anthony M Peterson Kimberly M 11440 Scotch Rd Freedom, NY 14065



* For Fiscal Year 01/01/2014 to 12/31/2014

* Warrant Date 12/11/2013

Bill No. Sequence No.

000999 1345

1345 1 of 1

Page No. 1 of 1

SWIS S/B/L ADDRESS & LEGAL DESCRIPTION & CK DIGIT

MAKE CHECKS PAYABLE TO:

Freedom Tax Collector 1188 Eagle Street POB 89 Sandusky, NY 14133

716-492-0961 ext 1

TO PAY IN PERSON
1188 Eagle St Mon 9:00AM-1PM

Wed 1-4PM (Jan only)

Thurs 1-4PM (Jan only) & 6-9PM

Fri 9:00AM-1PM Sat 9:00AM - Noon

Rebman Jeffrey T Rebman Kimberly 10030 Blue St Delevan, NY 14042 044200 23.001-1-15

Address: 10030 Blue St
Town of: Freedom
School: Yorkshire/pioneer

NYS Tax & Finance School District Code:

162,200

100.00

162,200

240 - Rural res Roll Sect. 1

Parcel Acreage: 66.28 Account No. 0446 Bank Code 032

Estimated State Aid:

CNTY 19,991,024

TOWN 101,000

PROPERTY TAXPAYER'S BILL OF RIGHTS

The Total Assessed Value of this property is:

The **Uniform Percentage of Value** used to establish assessments in your municipality was:

The assessor estimates the **Full Market Value** of this property **as of July 1, 2012 was:**

If you feel your assessment is too high, you have the right to seek a reduction in the future. For further information, please talk to your assessor or go to www.cattco.org/real_property. Please note that the period for filing complaints

on the above assessment has passed.

Exemption	Value <u>Tax Purpose</u>	Full Value Estimate	<u>Exemption</u>	Value	Tax Purpose	Full Value Estimate
Wvet C/t	12,000 COUNTY/TOWN	N 12,000	Ag Dist	15,460) CO/TOWN/SCH	I 15,460

PROPERTY TAXES	<u> </u>		% Change From	Taxable Assessed Value or Units	Rates per \$1000	
Taxing Purpose		Total Tax Levy	Prior Year	Tulium 12 125505500 Vulue 02 Claus	or per Unit	Tax Amount
County Tax - 2014		974,852	6.0	134,740.00	8.311893	1,119.94
Medicaid		572,071	-1.1	134,740.00	4.877657	657.22
Town Tax - 2014		470,669	0.5	134,740.00	4.008312	540.08
Famersville Fire	TOTAL	20,463	15.3	162,200.00	1.016363	164.85
If 65 or over, and this	is your primar	ry residence, you may be				
eligible for a Sr. Citize	en exemption.	You must apply by 3/1.				

MAY BE SUBJECT TO PAYMENT UNDER AG DIST LAW UNTIL 2017

For more information, call your assessor at 716/492-0961

Property description(s): 33 06 03

PENALTY SCHEDULE	Penalty/Interest	Amount	Total Due	TOTAL TAXES DIE
Due By: 01/31/2014	0.00	2,482.09	2,482.09	TOTAL TAXES DUE
02/28/2014	24.82	2,482.09	2,506.91	
03/31/2014	49.64	2,482.09	2,531.73	

\$2,482.09

Apply For Third Party Notification By: 12/15/2014

Taxes paid by _____CA CH

CHECK BOX [] AND RETURN ENTIRE BILL FOR RECEIPT

Bill No. 000999 2014 TOWN & COUNTY TAXES 044200 RECEIVER'S STUB 23.001-1-15 Town of: Freedom Pay By: 01/31/2014 Bank Code 032 0.00 2,482.09 2,482.09 School: Yorkshire/pioneer 02/28/2014 24.82 2,482.09 2,506.91 Property Address: 10030 Blue St TOTAL TAXES DUE 03/31/2014 49.64 2,482.09 2,531.73 \$2,482.09

Rebman Jeffrey T Rebman Kimberly 10030 Blue St Delevan, NY 14042



* For Fiscal Year 01/01/2014 to 12/31/2014

* Warrant Date 12/11/2013

Bill No. Sequence No.

001001 1346

Page No. 1 of 1

MAKE CHECKS PAYABLE TO:

Freedom Tax Collector 1188 Eagle Street POB 89 Sandusky, NY 14133

716-492-0961 ext 1

TO PAY IN PERSON

1188 Eagle St Mon 9:00AM-1PM Wed 1-4PM (Jan only)

Thurs 1-4PM (Jan only) & 6-9PM

Fri 9:00AM-1PM Sat 9:00AM - Noon

Redden Richard Redden Amy 2314 Elton Řd Delevan, NY 14042

SWIS S/B/L ADDRESS & LEGAL DESCRIPTION & CK DIGIT

044200 22.002-2-14 Address: 2314 Elton Rd Town of: Freedom

Yorkshire/pioneer School:

NYS Tax & Finance School District Code:

133,300

100.00

133,300

210 - 1 Family Res Roll Sect. 1 **Parcel Dimensions:** 140.00 X 195.00

Account No. 0107 **Bank Code** 032

Estimated State Aid:

CNTY 19,991,024

TOWN 101,000

PROPERTY TAXPAYER'S BILL OF RIGHTS

The Total Assessed Value of this property is:

For more information, call your assessor at 716/492-0961

The Uniform Percentage of Value used to establish assessments in your municipality was: The assessor estimates the Full Market Value of this property as of July 1, 2012 was:

If you feel your assessment is too high, you have the right to seek a reduction in the future. For further information, please talk to your assessor or go to www.cattco.org/real_property. Please note that the period for filing complaints on the above assessment has passed.

Full Value Estimate Examption Value Tay Purpose Value Tay Purpose

Exemption	v alue	1 ax Fulpose	run value Estimate	Exemption	value	Tax ruipose	run value Estimate
Wvet C/t	12,000	COUNTY/TOW					

PROPERTY TAXES Taxing Purpose	<u>S</u>	Total Tax Levy	% Change From <u>Prior Year</u>	Taxable Assessed Value or Units	Rates per \$1000 or per Unit	Tax Amount
County Tax - 2014		974,852	6.0	121,300.00	8.311893	1,008.23
Medicaid		572,071	-1.1	121,300.00	4.877657	591.66
Town Tax - 2014		470,669	0.5	121,300.00	4.008312	486.21
Delevan Fire	TOTAL	9,000	0.0	133,300.00	.386094	51.47
If 65 or over, and this	is your primar	ry residence, you may be				
eligible for a Sr. Citiz	en exemption.	You must apply by 3/1.				

Property description(s): 17 06 04

PENALTY SCHEDULE	Penaity/Interest	<u>Amount</u>	Total Due
Due By: 01/31/2014	0.00	2,137.57	2,137.57
02/28/2014	21.38	2,137.57	2,158.95
03/31/2014	42.75	2,137.57	2,180.32

TOTAL TAXES DUE

\$2,137.57

Apply For Third Party Notification By: 12/15/2014

CHECK BOX [] AND RETURN ENTIRE BILL FOR RECEIPT

Bill No. 001001 2014 TOWN & COUNTY TAXES 044200 22.002-2-14 RECEIVER'S STUB Town of: Freedom Pay By: 01/31/2014 Bank Code 032 0.00 2.137.57 2.137.57 School: Yorkshire/pioneer 02/28/2014 21.38 2,137.57 2,158.95 TOTAL TAXES DUE Property Address: 2314 Elton Rd 03/31/2014 42.75 2,180.32 2.137.57 \$2,137.57

Redden Richard Redden Amv 2314 Elton Rd Delevan, NY 14042



* For Fiscal Year 01/01/2014 to 12/31/2014

* Warrant Date 12/11/2013

Bill No. Sequence No. Page No.

001044 1347

1 of 1

Roll Sect. 1

MAKE CHECKS PAYABLE TO:

Freedom Tax Collector 1188 Eagle Street POB 89 Sandusky, NY 14133

716-492-0961 ext 1

TO PAY IN PERSON

1188 Eagle St Mon 9:00AM-1PM Wed 1-4PM (Jan only)

Thurs 1-4PM (Jan only) & 6-9PM

Fri 9:00AM-1PM Sat 9:00AM - Noon

Rung James A Jr Rung Victoria 1642 Green Rd Freedom, NY 14065

SWIS S/B/L ADDRESS & LEGAL DESCRIPTION & CK DIGIT

6.003-2-41.2 044200 Address: 1642 Green Rd Town of: Freedom

Yorkshire/pioneer School:

NYS Tax & Finance School District Code:

69,100

69,100

210 - 1 Family Res Parcel Acreage: 1.95 1440

Account No. **Bank Code** 032

Estimated State Aid:

CNTY 19,991,024

TOWN 101,000

PROPERTY TAXPAYER'S BILL OF RIGHTS

The Total Assessed Value of this property is:

For more information, call your assessor at 716/492-0961

The Uniform Percentage of Value used to establish assessments in your municipality was: 100.00 The assessor estimates the Full Market Value of this property as of July 1, 2012 was:

If you feel your assessment is too high, you have the right to seek a reduction in the future. For further information, please talk to your assessor or go to www.cattco.org/real_property. Please note that the period for filing complaints on the above assessment has passed.

Value Tax Purpose Full Value Estimate Value Exemption Exemption Tax Purpose Full Value Estimate

PROPERTY TAX	ŒS.		% Change From	Taxable Assessed Value or Units	Rates per \$1000	
Taxing Purpose		Total Tax Levy	Prior Year		or per Unit	Tax Amount
County Tax - 2014		974,852	6.0	69,100.00	8.311893	574.35
Medicaid		572,071	-1.1	69,100.00	4.877657	337.05
Town Tax - 2014		470,669	0.5	69,100.00	4.008312	276.97
Arcade Fire	TOTAL	51,819	8.6	69,100.00	.610259	42.17
If 65 or over, and the	his is your prima	ry residence, you may be				
eligible for a Sr. Ci	tizen exemption.	You must apply by 3/1.				

Property description(s): 7 6 4

PENALTY SCHEDULE	Penaity/Interest	<u>Amount</u>	Total Due
Due By: 01/31/2014	0.00	1,230.54	1,230.54
02/28/2014	12.31	1,230.54	1,242.85
03/31/2014	24.61	1,230.54	1,255.15

TOTAL TAXES DUE

\$1,230.54

Apply For Third Party Notification By: 12/15/2014

CHECK BOX [] AND RETURN ENTIRE BILL FOR RECEIPT

Bill No. 001044 2014 TOWN & COUNTY TAXES 044200 6.003-2-41.2 RECEIVER'S STUB Town of: Freedom Pay By: 01/31/2014 Bank Code 032 0.00 1.230.54 1,230.54 School: Yorkshire/pioneer 02/28/2014 12.31 1,230.54 1,242.85 Property Address: 1642 Green Rd TOTAL TAXES DUE 1,230.54 03/31/2014 24.61 1,255.15 \$1,230.54

Rung James A Jr Rung Victoria 1642 Green Rd Freedom, NY 14065



* For Fiscal Year 01/01/2014 to 12/31/2014

* Warrant Date 12/11/2013

Bill No. Sequence No.

001130

Page No.

1348 1 of 1

MAKE CHECKS PAYABLE TO:

Freedom Tax Collector 1188 Eagle Street POB 89 Sandusky, NY 14133

716-492-0961 ext 1

TO PAY IN PERSON

1188 Eagle St Mon 9:00AM-1PM Wed 1-4PM (Jan only)

Thurs 1-4PM (Jan only) & 6-9PM

Fri 9:00AM-1PM Sat 9:00AM - Noon

Smith Marolvn 10380 Osmun Rd Freedom, NY 14065

SWIS S/B/L ADDRESS & LEGAL DESCRIPTION & CK DIGIT

23.002-1-1.3 044200 Address: 10380 Osmun Rd

Town of: Freedom

School: Yorkshire/pioneer

NYS Tax & Finance School District Code:

85,000

100.00

85,000

210 - 1 Family Res Roll Sect. 1 4.85

Parcel Acreage: Account No. 1436 **Bank Code** 032

Estimated State Aid:

CNTY 19,991,024

TOWN 101,000

PROPERTY TAXPAYER'S BILL OF RIGHTS

The Total Assessed Value of this property is:

The Uniform Percentage of Value used to establish assessments in your municipality was: The assessor estimates the Full Market Value of this property as of July 1, 2012 was:

If you feel your assessment is too high, you have the right to seek a reduction in the future. For further information, please talk to your assessor or go to www.cattco.org/real_property. Please note that the period for filing complaints

on the above assessment has passed.

For more information, call your assessor at 716/492-0961

Value Tax Purpose Full Value Estimate Value Exemption Exemption Tax Purpose Full Value Estimate 20,000 COUNTY/TOWN Cvet C/t 20,000

PROPERTY TAXE	<u>S</u>		% Change From	Taxable Assessed Value or Units	Rates per \$1000			
Taxing Purpose		Total Tax Levy	Prior Year		or per Unit	Tax Amount		
County Tax - 2014		974,852	6.0	65,000.00	8.311893	540.27		
Medicaid		572,071	-1.1	65,000.00	4.877657	317.05		
Town Tax - 2014		470,669	0.5	65,000.00	4.008312	260.54		
Famersville Fire	TOTAL	20,463	15.3	85,000.00	1.016363	86.39		
If 65 or over, and this	s is your primai	ry residence, you may be						
eligible for a Sr. Citiz	eligible for a Sr. Citizen exemption. You must apply by 3/1.							

Property description(s): 10 6 3

Penalty/Interest	<u>Amount</u>	Total Due
0.00	1,204.25	1,204.25
12.04	1,204.25	1,216.29
24.09	1,204.25	1,228.34
	0.00 12.04	0.00 1,204.25 12.04 1,204.25

TOTAL TAXES DUE

\$1,204.25

Apply For Third Party Notification By: 12/15/2014

CHECK BOX [] AND RETURN ENTIRE BILL FOR RECEIPT

Bill No. 2014 TOWN & COUNTY TAXES 001130 044200 23.002-1-1.3 RECEIVER'S STUB Town of: Freedom Pay By: 01/31/2014 Bank Code 032 0.00 1,204,25 1,204,25 School: Yorkshire/pioneer 02/28/2014 12.04 1,204.25 1,216.29 Property Address: 10380 Osmun Rd TOTAL TAXES DUE 1,204.25 03/31/2014 24.09 1,228.34 \$1,204.25

Smith Marolyn 10380 Osmun Rd Freedom, NY 14065



* For Fiscal Year 01/01/2014 to 12/31/2014

* Warrant Date 12/11/2013

Bill No. Sequence No.

001237 1349

Page No.

1349 1 of 1

MAKE CHECKS PAYABLE TO:

Freedom Tax Collector 1188 Eagle Street POB 89 Sandusky, NY 14133

716-492-0961 ext 1

TO PAY IN PERSON

1188 Eagle St Mon 9:00AM-1PM

Wed 1-4PM (Jan only)

Thurs 1-4PM (Jan only) & 6-9PM

Fri 9:00AM-1PM

Sat 9:00AM - Noon

Warmus William

Warmus Elizabeth 46B Francine Ln

Cheektowaga, NY 14227

SWIS S/B/L ADDRESS & LEGAL DESCRIPTION & CK DIGIT

044200 6.003-3-8

Address: 11584 Sparks Rd

Town of: Freedom

School: Yorkshire/pioneer

NYS Tax & Finance School District Code:

96,400

100.00

96,400

210 - 1 Family Res Roll Sect. 1

Parcel Acreage: 1.39 **Account No.** 0154

Account No. 0154 Bank Code 032

Estimated State Aid:

CNTY 19,991,024

TOWN 101,000

PROPERTY TAXPAYER'S BILL OF RIGHTS

The Total Assessed Value of this property is:

The Uniform Percentage of Value used to establish assessments in your municipality was:

The assessor estimates the Full Market Value of this property as of July 1, 2012 was:

If you feel your assessment is too high, you have the right to seek a reduction in the future. For further information, please talk to your assessor or go to www.cattco.org/real_property. Please note that the period for filing complaints

on the above assessment has passed.

eligible for a Sr. Citizen exemption. You must apply by 3/1. For more information, call your assessor at 716/492-0961

 Exemption
 Value
 Tax Purpose
 Full Value Estimate
 Exemption
 Value
 Tax Purpose
 Full Value Estimate

 Wvet C/t
 12,000 COUNTY/TOWN
 12,000
 12,000
 12,000
 12,000
 12,000
 12,000
 12,000
 12,000
 12,000
 12,000
 12,000
 12,000
 12,000
 12,000
 12,000
 12,000
 12,000
 12,000
 12,000
 12,000
 12,000
 12,000
 12,000
 12,000
 12,000
 12,000
 12,000
 12,000
 12,000
 12,000
 12,000
 12,000
 12,000
 12,000
 12,000
 12,000
 12,000
 12,000
 12,000
 12,000
 12,000
 12,000
 12,000
 12,000
 12,000
 12,000
 12,000
 12,000
 12,000
 12,000
 12,000
 12,000
 12,000
 12,000
 12,000
 12,000
 12,000
 12,000
 12,000
 12,000
 12,000
 12,000
 12,000
 12,000
 12,000
 12,000
 12,000
 12,000
 12,000
 12,000
 12,000
 12,000

PROPERTY TAXE Taxing Purpose	<u>ES</u>	Total Tax Levy	% Change From Prior Year	Taxable Assessed Value or Units	Rates per \$1000 or per Unit	Tax Amount
Tuxing Turpose		Total Tax Devy	THOI Tear		or per cine	Tux Amount
County Tax - 2014		974,852	6.0	84,400.00	8.311893	701.52
Medicaid		572,071	-1.1	84,400.00	4.877657	411.67
Town Tax - 2014		470,669	0.5	84,400.00	4.008312	338.30
Arcade Fire	TOTAL	51,819	8.6	96,400.00	.610259	58.83
Light	TOTAL	2,500	0.0	96,400.00	.245637	23.68
If 65 or over, and this is your primary residence, you may be						

Property description(s): 39 06 04

PENALTY SCHEDULE	Penalty/Interest	Amount	Total Due	T
Due By: 01/31/2014	0.00	1,534.00	1,534.00	1
02/28/2014	15.34	1,534.00	1,549.34	
03/31/2014	30.68	1,534.00	1,564.68	

FOTAL TAXES DUE

\$1,534.00

Apply For Third Party Notification By: 12/15/2014

Taxes paid by _____CA CH

CHECK BOX [] AND RETURN ENTIRE BILL FOR RECEIPT

Bill No. 2014 TOWN & COUNTY TAXES 001237 044200 RECEIVER'S STUB 6.003-3-8 Town of: Freedom Pay By: 01/31/2014 Bank Code 032 0.00 1.534.00 1,534.00 School: Yorkshire/pioneer 02/28/2014 15.34 1,534.00 1,549.34 Property Address: TOTAL TAXES DUE 11584 Sparks Rd 03/31/2014 30.68 1,534.00 1,564.68 \$1,534.00

Warmus William Warmus Elizabeth 46B Francine Ln Cheektowaga, NY 14227



* For Fiscal Year 01/01/2014 to 12/31/2014

* Warrant Date 12/11/2013

Bill No. Sequence No.

001213 1350

1 of 1

Page No.

MAKE CHECKS PAYABLE TO:

Freedom Tax Collector 1188 Eagle Street POB 89 Sandusky, NY 14133

716-492-0961 ext 1

TO PAY IN PERSON

1188 Eagle St Mon 9:00AM-1PM Wed 1-4PM (Jan only)

Thurs 1-4PM (Jan only) & 6-9PM

Fri 9:00AM-1PM Sat 9:00AM - Noon

Vacinek Kelly Vacinek Kristy 2074 Edmunds Rd Freedom, NY 14065

SWIS S/B/L ADDRESS & LEGAL DESCRIPTION & CK DIGIT

13.004-1-4.14 044200

Address: 2074 Edmunds Rd

Town of: Freedom

Yorkshire/pioneer School:

NYS Tax & Finance School District Code:

146,100

100.00

210 - 1 Family Res Roll Sect. 1

Parcel Acreage: 4.85 Account No. 1494 **Bank Code** 041

Estimated State Aid:

CNTY 19,991,024

TOWN 101,000

PROPERTY TAXPAYER'S BILL OF RIGHTS

The Total Assessed Value of this property is:

The Uniform Percentage of Value used to establish assessments in your municipality was:

The assessor estimates the Full Market Value of this property as of July 1, 2012 was:

146,100 If you feel your assessment is too high, you have the right to seek a reduction in the future. For further information, please talk to your assessor or go to www.cattco.org/real_property. Please note that the period for filing complaints

on the above assessment has passed.

Exemption	Value	Tax Purpose	Full Value Estimate	Exemption	Value	Tax Purpose	Full Value Estimate
Exchiption	v aruc	Tux Turpose	I dii value Estillate	Excliption	v aruc	Tax Turpose	Tull value Estillate

PROPERTY TAXES Taxing Purpose		Total Tax Levy	% Change From Prior Year	Taxable Assessed Value or Units	Rates per \$1000 or per Unit	Tax Amount	
G + T 2014		074.052		146 100 00	0.211002	1 214 27	
County Tax - 2014		974,852	6.0	146,100.00	8.311893	1,214.37	
Medicaid		572,071	-1.1	146,100.00	4.877657	712.63	
Town Tax - 2014		470,669	0.5	146,100.00	4.008312	585.61	
Delevan Fire T	ΓΟΤΑL	9,000	0.0	146,100.00	.386094	56.41	
If 65 or over, and this is your primary residence, you may be							
eligible for a Sr. Citizen exemption. You must apply by 3/1.							
For more information, ca	For more information, call your assessor at 716/492-0961						

PENALTY SCHEDULE	Penalty/Interest	Amount	Total Due	TOTAL TAXES DUE	\$2,569.02
Due By: 01/31/2014	0.00	2,569.02	2,569.02	IUIAL IAXES DUE	\$2,509.02
02/28/2014	25.69	2,569.02	2,594.71		
03/31/2014	51.38	2,569.02	2,620.40		

Apply For Third Party Notification By: 12/15/2014

CHECK BOX [] AND RETURN ENTIRE BILL FOR RECEIPT

Bill No. 001213 2014 TOWN & COUNTY TAXES 044200 13.004-1-4.14 RECEIVER'S STUB Town of: Freedom Pay By: 01/31/2014 Bank Code 041 0.00 2,569.02 2,569.02 School: Yorkshire/pioneer 02/28/2014 25.69 2,569.02 2,594.71 Property Address: 2074 Edmunds Rd TOTAL TAXES DUE 03/31/2014 51.38 2,569.02 2,620.40 \$2,569.02

Vacinek Kelly Vacinek Kristv 2074 Edmunds Rd Freedom, NY 14065



* For Fiscal Year 01/01/2014 to 12/31/2014

* Warrant Date 12/11/2013

Bill No. Sequence No.

001217 1351

Page No. 1

1351 1 of 1

MAKE CHECKS PAYABLE TO:

Freedom Tax Collector 1188 Eagle Street POB 89 Sandusky, NY 14133

716-492-0961 ext 1

TO PAY IN PERSON

1188 Eagle St Mon 9:00AM-1PM

Wed 1-4PM (Jan only)

Thurs 1-4PM (Jan only) & 6-9PM

Fri 9:00AM-1PM Sat 9:00AM - Noon

Vince Charles Vince Bonnie 11277 Hughes Rd Freedom, NY 14065

SWIS S/B/L ADDRESS & LEGAL DESCRIPTION & CK DIGIT

044200 14.002-1-18

Address: 11277 Hughes Rd

Town of: Freedom

School: Yorkshire/pioneer

NYS Tax & Finance School District Code:

148,900

100.00

148,900

240 - Rural res Roll Sect. 1

Parcel Acreage: 13.69 **Account No.** 0467

Account No. 0467 **Bank Code** 041

Estimated State Aid:

CNTY 19,991,024

TOWN 101,000

PROPERTY TAXPAYER'S BILL OF RIGHTS

The Total Assessed Value of this property is:

The **Uniform Percentage of Value** used to establish assessments in your municipality was: The assessor estimates the **Full Market Value** of this property **as of July 1, 2012 was:**

If you feel your assessment is too high, you have the right to seek a reduction in the future. For further information, please talk to your assessor or go to www.cattco.org/real_property. Please note that the period for filing complaints

on the above assessment has passed.

For more information, call your assessor at 716/492-0961

Exemption Value Tax Purpose Full Value Estimate Exemption Value Tax Purpose Full Value Estimate

PROPERTY TAX Taxing Purpose	ŒS	Total Tax Levy	% Change From Prior Year	Taxable Assessed Value or Units	Rates per \$1000 or per Unit	Tax Amount
County Tax - 2014		974,852	6.0	148,900.00	8.311893	1,237.64
Medicaid		572,071	-1.1	148,900.00	4.877657	726.28
Town Tax - 2014		470,669	0.5	148,900.00	4.008312	596.84
Arcade Fire	TOTAL	51,819	8.6	148,900.00	.610259	90.87
If 65 or over, and the	his is your prima	ry residence, you may be				
eligible for a Sr. Ci	itizen exemption.	You must apply by 3/1.				

Property description(s): 21/22 06 03

PENALTY SCHEDULE	renaity/interest	Amount	Total Due
Due By: 01/31/2014	0.00	2,651.63	2,651.63
02/28/2014	26.52	2,651.63	2,678.15
03/31/2014	53.03	2,651.63	2,704.66

TOTAL TAXES DUE

\$2,651.63

Apply For Third Party Notification By: 12/15/2014

Taxes paid by _____CA CH

CHECK BOX [] AND RETURN ENTIRE BILL FOR RECEIPT

Bill No. 001217 2014 TOWN & COUNTY TAXES 044200 14.002-1-18 RECEIVER'S STUB Town of: Freedom Pay By: 01/31/2014 Bank Code 041 0.00 2,651.63 2,651.63 School: Yorkshire/pioneer 02/28/2014 26.52 2,651.63 2,678.15 Property Address: TOTAL TAXES DUE 11277 Hughes Rd 03/31/2014 53.03 2,651.63 2,704.66 \$2,651.63

Vince Charles Vince Bonnie 11277 Hughes Rd Freedom, NY 14065



* For Fiscal Year 01/01/2014 to 12/31/2014

* Warrant Date 12/11/2013

Bill No. Sequence No.

001218 1352

Page No. 1 of 1

Roll Sect. 1

MAKE CHECKS PAYABLE TO:

Freedom Tax Collector 1188 Eagle Street POB 89 Sandusky, NY 14133

716-492-0961 ext 1

TO PAY IN PERSON

1188 Eagle St Mon 9:00AM-1PM Wed 1-4PM (Jan only)

Thurs 1-4PM (Jan only) & 6-9PM

Fri 9:00AM-1PM Sat 9:00AM - Noon

Vince Charles Vince Bonnie 11277 Hughes Rd Freedom, NY 14065

SWIS S/B/L ADDRESS & LEGAL DESCRIPTION & CK DIGIT

044200 14.002-1-19 Address: Hughes Rd Town of: Freedom

School: Yorkshire/pioneer

NYS Tax & Finance School District Code:

314 - Rural vac<10 Parcel Acreage: 6.60

17,200

100.00

17,200

Account No. 0683 **Bank Code** 041

Estimated State Aid:

CNTY 19,991,024

TOWN 101,000

PROPERTY TAXPAYER'S BILL OF RIGHTS

The Total Assessed Value of this property is:

The Uniform Percentage of Value used to establish assessments in your municipality was: The assessor estimates the Full Market Value of this property as of July 1, 2012 was:

If you feel your assessment is too high, you have the right to seek a reduction in the future. For further information, please talk to your assessor or go to www.cattco.org/real_property. Please note that the period for filing complaints

on the above assessment has passed.

Exemption	Value	Tax Purpose	Full Value Estimate	Exemption	Value	Tax Purpose	Full Value Estimate
Exchiption	v aruc	Tux Turpose	I dii value Estillate	Excliption	v aruc	Tax Turpose	Tull value Estillate

PROPERTY TAX Taxing Purpose	<u>ES</u>	Total Tax Levy	% Change From <u>Prior Year</u>	Taxable Assessed Value or Units	Rates per \$1000 or per Unit	Tax Amount	
County Tax - 2014		974,852	6.0	17,200.00	8.311893	142.96	
Medicaid		572,071	-1.1	17,200.00	4.877657	83.90	
Town Tax - 2014		470,669	0.5	17,200.00	4.008312	68.94	
Arcade Fire	TOTAL	51,819	8.6	17,200.00	.610259	10.50	
If 65 or over, and th	nis is your prima	ry residence, you may be					
eligible for a Sr. Cit	tizen exemption.	You must apply by 3/1.					
For more information	For more information, call your assessor at 716/492-0961						

Property description(s): 22 06 03

Penaity/Interest	<u>Amount</u>	<u> 1 otai Due</u>
0.00	306.30	306.30
3.06	306.30	309.36
6.13	306.30	312.43
	0.00 3.06	0.00 306.30 3.06 306.30

TOTAL TAXES DUE

\$306.30

Apply For Third Party Notification By: 12/15/2014

CHECK BOX [] AND RETURN ENTIRE BILL FOR RECEIPT

Bill No. 001218 2014 TOWN & COUNTY TAXES 044200 14.002-1-19 RECEIVER'S STUB Town of: Freedom Pay By: 01/31/2014 Bank Code 041 0.00 306.30 306.30 School: Yorkshire/pioneer 02/28/2014 3.06 306.30 309.36 Property Address: TOTAL TAXES DUE Hughes Rd 03/31/2014 306.30 312.43 6.13 \$306.30

Vince Charles Vince Bonnie 11277 Hughes Rd Freedom, NY 14065



* For Fiscal Year 01/01/2014 to 12/31/2014

* Warrant Date 12/11/2013

Bill No. Sequence No.

000896

1353

Page No. 1 of 1

MAKE CHECKS PAYABLE TO:

Freedom Tax Collector 1188 Eagle Street POB 89 Sandusky, NY 14133

716-492-0961 ext 1

TO PAY IN PERSON

1188 Eagle St Mon 9:00AM-1PM

Wed 1-4PM (Jan only)

Thurs 1-4PM (Jan only) & 6-9PM

Fri 9:00AM-1PM Sat 9:00AM - Noon

Neudeck Jeffrev A 10238 Sandbank Rd Freedom, NY 14065

SWIS S/B/L ADDRESS & LEGAL DESCRIPTION & CK DIGIT

23.001-1-19.3 044200

Address: 10238 Sandbank Rd

Town of: Freedom

School: Yorkshire/pioneer

NYS Tax & Finance School District Code:

215,000

100.00

215,000

210 - 1 Family Res Roll Sect. 1

Parcel Acreage: 7.75 1062

Account No. **Bank Code** 044

Estimated State Aid:

CNTY 19,991,024

TOWN 101,000

PROPERTY TAXPAYER'S BILL OF RIGHTS

The Total Assessed Value of this property is:

For more information, call your assessor at 716/492-0961

The Uniform Percentage of Value used to establish assessments in your municipality was: The assessor estimates the Full Market Value of this property as of July 1, 2012 was:

If you feel your assessment is too high, you have the right to seek a reduction in the future. For further information, please talk to your assessor or go to www.cattco.org/real_property. Please note that the period for filing complaints on the above assessment has passed.

Value Tax Purpose Full Value Estimate Value Exemption Exemption Tax Purpose Full Value Estimate

PROPERTY TAXES Taxing Purpose	Total Tax Levy	% Change From <u>Prior Year</u>	Taxable Assessed Value or Units	Rates per \$1000 or per Unit	Tax Amount		
County Tax - 2014	974,852	6.0	215,000.00	8.311893	1,787.06		
Medicaid	572,071	-1.1	215,000.00	4.877657	1,048.70		
Town Tax - 2014	470,669	0.5	215,000.00	4.008312	861.79		
Famersville Fire TOTAL	20,463	15.3	215,000.00	1.016363	218.52		
If 65 or over, and this is your prima	If 65 or over, and this is your primary residence, you may be						
eligible for a Sr. Citizen exemption. You must apply by 3/1.							

Property description(s): 34 06 03

Penaity/Interest	Amount	<u> 1 otai Due</u>
0.00	3,916.07	3,916.07
39.16	3,916.07	3,955.23
78.32	3,916.07	3,994.39
	0.00 39.16	0.00 3,916.07 39.16 3,916.07

TOTAL TAXES DUE

\$3,916.07

Apply For Third Party Notification By: 12/15/2014

CHECK BOX [] AND RETURN ENTIRE BILL FOR RECEIPT

Bill No. 000896 2014 TOWN & COUNTY TAXES 044200 23.001-1-19.3 RECEIVER'S STUB Town of: Freedom Pay By: 01/31/2014 Bank Code 044 0.00 3.916.07 3.916.07 School: Yorkshire/pioneer 02/28/2014 39.16 3,916.07 3,955.23 Property Address: TOTAL TAXES DUE 10238 Sandbank Rd 03/31/2014 78.32 3,916.07 3,994.39 \$3,916.07

Neudeck Jeffrey A 10238 Sandbank Rd Freedom, NY 14065



* For Fiscal Year 01/01/2014 to 12/31/2014

* Warrant Date 12/11/2013

Bill No. Sequence No.

000011

Page No.

1354 1 of 1

MAKE CHECKS PAYABLE TO:

Freedom Tax Collector

Sandusky, NY 14133

716-492-0961 ext 1

1188 Eagle Street POB 89

TO PAY IN PERSON

1188 Eagle St Mon 9:00AM-1PM

Wed 1-4PM (Jan only)

Thurs 1-4PM (Jan only) & 6-9PM

Fri 9:00AM-1PM Sat 9:00AM - Noon

Andres Dale P Andres Wendy L 471 Freedom Rd

Freedom, NY 14065

SWIS S/B/L ADDRESS & LEGAL DESCRIPTION & CK DIGIT

14.002-3-6.1 044200

Address: 471 Freedom Rd

Town of: Freedom

Yorkshire/pioneer School:

NYS Tax & Finance School District Code:

103,600

100.00

103,600

210 - 1 Family Res Roll Sect. 1 **Parcel Dimensions:** 125.00 X 294.80

Account No. 0293 **Bank Code** 045

Estimated State Aid:

CNTY 19,991,024

TOWN 101,000

PROPERTY TAXPAYER'S BILL OF RIGHTS

The Total Assessed Value of this property is:

The Uniform Percentage of Value used to establish assessments in your municipality was: The assessor estimates the Full Market Value of this property as of July 1, 2012 was:

If you feel your assessment is too high, you have the right to seek a reduction in the future. For further information, please talk to your assessor or go to www.cattco.org/real_property. Please note that the period for filing complaints

on the above assessment has passed.

For more information, call your assessor at 716/492-0961

Value Tax Purpose Full Value Estimate Value Exemption Exemption Tax Purpose Full Value Estimate

PROPERTY TAXES <u>Taxing Purpose</u>		Total Tax Levy	% Change From <u>Prior Year</u>	Taxable Assessed Value or Units	Rates per \$1000 or per Unit	Tax Amount
County Tax - 2014		974,852	6.0	103,600.00	8.311893	861.11
Medicaid		572,071	-1.1	103,600.00	4.877657	505.33
Town Tax - 2014		470,669	0.5	103,600.00	4.008312	415.26
Arcade Fire	TOTAL	51,819	8.6	103,600.00	.610259	63.22
If 65 or over, and this is your primary residence, you may be						
eligible for a Sr. Citizen exemption. You must apply by 3/1.						

Property description(s): 13 06 03

PENALTY SCHEDULE	Penalty/Interest Amount		Total Due	
Due By: 01/31/2014	0.00	1,844.92	1,844.92	
02/28/2014	18.45	1,844.92	1,863.37	
03/31/2014	36.90	1,844.92	1,881.82	

TOTAL TAXES DUE

\$1,844.92

Apply For Third Party Notification By: 12/15/2014

CHECK BOX [] AND RETURN ENTIRE BILL FOR RECEIPT

Bill No. 000011 2014 TOWN & COUNTY TAXES 044200 14.002-3-6.1 RECEIVER'S STUB Town of: Freedom Pay By: 01/31/2014 Bank Code 045 0.00 1.844.92 1.844.92 School: Yorkshire/pioneer 02/28/2014 18.45 1,844.92 1,863.37 Property Address: 471 Freedom Rd TOTAL TAXES DUE 1,844.92 03/31/2014 36.90 1,881.82 \$1,844.92

Andres Dale P Andres Wendy L 471 Freedom Rd Freedom, NY 14065



* For Fiscal Year 01/01/2014 to 12/31/2014

* Warrant Date 12/11/2013

Bill No. Sequence No.

000244 1355

Page No. 1 of 1

MAKE CHECKS PAYABLE TO:

Freedom Tax Collector 1188 Eagle Street POB 89 Sandusky, NY 14133

716-492-0961 ext 1

TO PAY IN PERSON

1188 Eagle St Mon 9:00AM-1PM

Wed 1-4PM (Jan only)

Thurs 1-4PM (Jan only) & 6-9PM

Fri 9:00AM-1PM Sat 9:00AM - Noon

Corbett Sonva L PO Box 912 Arcade, NY 14009

SWIS S/B/L ADDRESS & LEGAL DESCRIPTION & CK DIGIT

22.002-3-4.6 044200

Address: 1766 Cheeseman Hill Rd

Town of: Freedom

School: Yorkshire/pioneer

NYS Tax & Finance School District Code:

200,300

100.00

200,300

240 - Rural res Roll Sect. 1

Parcel Acreage: 10.45 Account No. 1253

Bank Code 045

Estimated State Aid:

CNTY 19,991,024

TOWN 101,000

PROPERTY TAXPAYER'S BILL OF RIGHTS

The Total Assessed Value of this property is: The Uniform Percentage of Value used to establish assessments in your municipality was:

The assessor estimates the Full Market Value of this property as of July 1, 2012 was:

If you feel your assessment is too high, you have the right to seek a reduction in the future. For further information, please talk to your assessor or go to www.cattco.org/real_property. Please note that the period for filing complaints

on the above assessment has passed.

For more information, call your assessor at 716/492-0961

Value Tax Purpose Full Value Estimate Value Exemption Exemption Tax Purpose Full Value Estimate

PROPERTY TAXE	<u>S</u>		% Change From	Taxable Assessed Value or Units	Rates per \$1000	
Taxing Purpose		Total Tax Levy	Prior Year	Tulium 12 125505500 Vulue 02 Claus	or per Unit	Tax Amount
County Tax - 2014		974,852	6.0	200,300.00	8.311893	1,664.87
Medicaid		572,071	-1.1	200,300.00	4.877657	976.99
Town Tax - 2014		470,669	0.5	200,300.00	4.008312	802.86
Delevan Fire	TOTAL	9,000	0.0	200,300.00	.386094	77.33
If 65 or over, and this is your primary residence, you may be						
eligible for a Sr. Citizen exemption. You must apply by 3/1.						

Property description(s): 10 06 04

Penaity/Interest	Amount	<u> 1 otai Due</u>
0.00	3,522.05	3,522.05
35.22	3,522.05	3,557.27
70.44	3,522.05	3,592.49
	0.00 35.22	0.00 3,522.05 35.22 3,522.05

TOTAL TAXES DUE

\$3,522.05

Apply For Third Party Notification By: 12/15/2014

CHECK BOX [] AND RETURN ENTIRE BILL FOR RECEIPT

Bill No. 000244 2014 TOWN & COUNTY TAXES 044200 22.002-3-4.6 RECEIVER'S STUB Town of: Freedom Pay By: 01/31/2014 Bank Code 045 0.00 3,522.05 3,522.05 School: Yorkshire/pioneer 02/28/2014 35.22 3,522.05 3,557.27 Property Address: 1766 Cheeseman Hill Rd TOTAL TAXES DUE 03/31/2014 70.44 3,522.05 3,592.49 \$3,522.05

Corbett Sonya L PO Box 912 Arcade, NY 14009



* For Fiscal Year 01/01/2014 to 12/31/2014

* Warrant Date 12/11/2013

Bill No. Sequence No. Page No.

000950

1356 1 of 1

MAKE CHECKS PAYABLE TO:

Freedom Tax Collector 1188 Eagle Street POB 89 Sandusky, NY 14133

716-492-0961 ext 1

TO PAY IN PERSON

Wed 1-4PM (Jan only)

Fri 9:00AM-1PM

Sat 9:00AM - Noon

1188 Eagle St Mon 9:00AM-1PM

Thurs 1-4PM (Jan only) & 6-9PM

13.002-1-7 044200

Address: 11411 Brown School House Rd

SWIS S/B/L ADDRESS & LEGAL DESCRIPTION & CK DIGIT

Town of: Freedom

School: Yorkshire/pioneer

NYS Tax & Finance School District Code:

210,000

100.00

210,000

240 - Rural res Roll Sect. 1

Parcel Acreage: 29.20 Account No. 0539 **Bank Code** 045

Estimated State Aid:

CNTY 19,991,024

TOWN 101,000

Pfeffer James W Pfeffer Linda S

11411 Brown School House Freedom, NY 14065

PROPERTY TAXPAYER'S BILL OF RIGHTS

The Total Assessed Value of this property is:

The Uniform Percentage of Value used to establish assessments in your municipality was:

For more information, call your assessor at 716/492-0961

The assessor estimates the Full Market Value of this property as of July 1, 2012 was:

If you feel your assessment is too high, you have the right to seek a reduction in the future. For further information, please talk to your assessor or go to www.cattco.org/real_property. Please note that the period for filing complaints on the above assessment has passed.

Value Tax Purpose Full Value Estimate Value Exemption Exemption Tax Purpose Full Value Estimate

PROPERTY TAX Taxing Purpose	ŒS.	Total Tax Levy	% Change From <u>Prior Year</u>	Taxable Assessed Value or Units	Rates per \$1000 or per Unit	Tax Amount
County Tax - 2014		974,852	6.0	210,000.00	8.311893	1,745.50
Medicaid		572,071	-1.1	210,000.00	4.877657	1,024.31
Town Tax - 2014		470,669	0.5	210,000.00	4.008312	841.75
Arcade Fire	TOTAL	51,819	8.6	210,000.00	.610259	128.15
If 65 or over, and this is your primary residence, you may be						
eligible for a Sr. Ci	tizen exemption.	You must apply by 3/1.				

Property description(s): 14 06 04

PENALTY SCHEDULE	renaity/interest	Amount	Total Due
Due By: 01/31/2014	0.00	3,739.71	3,739.71
02/28/2014	37.40	3,739.71	3,777.11
03/31/2014	74.79	3,739.71	3,814.50

TOTAL TAXES DUE

\$3,739.71

Apply For Third Party Notification By: 12/15/2014

CHECK BOX [] AND RETURN ENTIRE BILL FOR RECEIPT

Bill No. 000950 2014 TOWN & COUNTY TAXES 044200 RECEIVER'S STUB 13.002-1-7 Town of: Freedom Pay By: 01/31/2014 Bank Code 045 0.00 3,739,71 3,739,71 School: Yorkshire/pioneer 02/28/2014 37.40 3,739.71 3,777.11 Property Address: 11411 Brown School House Rd TOTAL TAXES DUE 03/31/2014 74.79 3,814.50 3,739.71 \$3,739.71

Pfeffer James W Pfeffer Linda S 11411 Brown School House Freedom, NY 14065



* For Fiscal Year 01/01/2014 to 12/31/2014

* Warrant Date 12/11/2013

Bill No. Sequence No.

001033 1357

Page No. 1 of 1

MAKE CHECKS PAYABLE TO:

Freedom Tax Collector 1188 Eagle Street POB 89 Sandusky, NY 14133

716-492-0961 ext 1

TO PAY IN PERSON

1188 Eagle St Mon 9:00AM-1PM

Wed 1-4PM (Jan only)

Thurs 1-4PM (Jan only) & 6-9PM

Fri 9:00AM-1PM Sat 9:00AM - Noon

Rosier Matthew C Rosier Melissa J 1829 Clear Meadow Dr Freedom, NY 14065

SWIS S/B/L ADDRESS & LEGAL DESCRIPTION & CK DIGIT

5.004-1-15.32 044200

Address: 1829 Clear Meadow Dr

Town of: Freedom

Yorkshire/pioneer School:

NYS Tax & Finance School District Code:

168,600

210 - 1 Family Res Roll Sect. 1

Parcel Acreage: 5.10 1545 Account No. **Bank Code** 045

Estimated State Aid:

CNTY 19,991,024

\$3,002.45

TOWN 101,000

PROPERTY TAXPAYER'S BILL OF RIGHTS

The Total Assessed Value of this property is:

The Uniform Percentage of Value used to establish assessments in your municipality was: 100.00 The assessor estimates the Full Market Value of this property as of July 1, 2012 was: 168,600

If you feel your assessment is too high, you have the right to seek a reduction in the future. For further information, please talk to your assessor or go to www.cattco.org/real_property. Please note that the period for filing complaints

on the above assessment has passed.

Exemption	<u>Value</u>	Tax Purpose	Full Value Estimate	Exemption	Value	Tax Purpose	Full Value Estimate
------------------	--------------	-------------	---------------------	------------------	-------	-------------	---------------------

PROPERTY TAX <u>Taxing Purpose</u>	<u>ES</u>	Total Tax Levy	% Change From <u>Prior Year</u>	Taxable Assessed Value or Units	Rates per \$1000 or per Unit	Tax Amount
County Tax - 2014		974,852	6.0	168,600.00	8.311893	1,401.39
Medicaid		572,071	-1.1	168,600.00	4.877657	822.37
Town Tax - 2014		470,669	0.5	168,600.00	4.008312	675.80
Arcade Fire	TOTAL	51,819	8.6	168,600.00	.610259	102.89
If 65 or over, and this is your primary residence, you may be						
eligible for a Sr. Citizen exemption. You must apply by 3/1.						
For more information, call your assessor at 716/492-0961						

PENALTY SCHEDULE Due By: 01/31/2014	Penalty/Interest 0.00	Amount 3.002.45	Total Due 3,002.45	TOTAL TAXES DUE
02/28/2014	30.02	3,002.45	3,032.47	
03/31/2014	60.05	3 002 45	3.062.50	

Apply For Third Party Notification By: 12/15/2014

CHECK BOX [] AND RETURN ENTIRE BILL FOR RECEIPT

Bill No. 001033 2014 TOWN & COUNTY TAXES 044200 5.004-1-15.32 RECEIVER'S STUB Town of: Freedom Pay By: 01/31/2014 Bank Code 045 0.00 3.002.45 3.002.45 School: Yorkshire/pioneer 02/28/2014 30.02 3,002.45 3,032.47 Property Address: 1829 Clear Meadow Dr TOTAL TAXES DUE 03/31/2014 60.05 3,002.45 3,062.50 \$3,002.45

Rosier Matthew C Rosier Melissa I 1829 Clear Meadow Dr Freedom, NY 14065



* For Fiscal Year 01/01/2014 to 12/31/2014

* Warrant Date 12/11/2013

Bill No. Sequence No.

Page No.

001088

1 of 1

1358

MAKE CHECKS PAYABLE TO:

Freedom Tax Collector 1188 Eagle Street POB 89 Sandusky, NY 14133

716-492-0961 ext 1

TO PAY IN PERSON

1188 Eagle St Mon 9:00AM-1PM

Wed 1-4PM (Jan only)

Thurs 1-4PM (Jan only) & 6-9PM

Fri 9:00AM-1PM Sat 9:00AM - Noon

Shanley Coleen V 11657 Rte 98 Freedom, NY 14065

SWIS S/B/L ADDRESS & LEGAL DESCRIPTION & CK DIGIT

6.003-2-11 044200 Address: 11657 Rte 98 Town of: Freedom

School: Yorkshire/pioneer

NYS Tax & Finance School District Code:

210 - 1 Family Res Roll Sect. 1 Parcel Acreage: 1.05

137,300

100.00

137,300

Account No. 0445 **Bank Code** 045

Estimated State Aid:

CNTY 19,991,024

TOWN 101,000

PROPERTY TAXPAYER'S BILL OF RIGHTS

The Total Assessed Value of this property is:

The Uniform Percentage of Value used to establish assessments in your municipality was: The assessor estimates the Full Market Value of this property as of July 1, 2012 was:

If you feel your assessment is too high, you have the right to seek a reduction in the future. For further information, please talk to your assessor or go to www.cattco.org/real_property. Please note that the period for filing complaints

on the above assessment has passed.

For more information, call your assessor at 716/492-0961

Value Tax Purpose Full Value Estimate Value Exemption Exemption Tax Purpose Full Value Estimate

PROPERTY TAX Taxing Purpose	<u>XES</u>	Total Tax Levy	% Change From <u>Prior Year</u>	Taxable Assessed Value or Units	Rates per \$1000 or per Unit	Tax Amount
County Tax - 2014	1	974,852	6.0	137,300.00	8.311893	1,141.22
Medicaid		572,071	-1.1	137,300.00	4.877657	669.70
Town Tax - 2014		470,669	0.5	137,300.00	4.008312	550.34
Arcade Fire	TOTAL	51,819	8.6	137,300.00	.610259	83.79
Light	TOTAL	2,500	0.0	137,300.00	.245637	33.73
If 65 or over, and this is your primary residence, you may be						
eligible for a Sr. Citizen exemption. You must apply by 3/1.						

Property description(s): 07 06 04

PENALTY SCHEDULE	Penalty/Interest	<u>Amount</u>	Total Due
Due By: 01/31/2014	0.00	2,478.78	2,478.78
02/28/2014	24.79	2,478.78	2,503.57
03/31/2014	49.58	2,478.78	2,528.36

TOTAL TAXES DUE

\$2,478.78

Apply For Third Party Notification By: 12/15/2014

CHECK BOX [] AND RETURN ENTIRE BILL FOR RECEIPT

Bill No. 001088 2014 TOWN & COUNTY TAXES 044200 RECEIVER'S STUB 6.003-2-11 Town of: Freedom Pay By: 01/31/2014 Bank Code 045 0.00 2,478,78 2,478,78 School: Yorkshire/pioneer 02/28/2014 24.79 2,478.78 2,503.57 Property Address: 11657 Rte 98 TOTAL TAXES DUE 03/31/2014 49.58 2,478.78 2,528.36 \$2,478.78

Shanley Coleen V 11657 Rte 98 Freedom, NY 14065



* For Fiscal Year 01/01/2014 to 12/31/2014

* Warrant Date 12/11/2013

Bill No. Sequence No.

001221 1359

Page No. 1 of 1 SWIS S/B/L ADDRESS & LEGAL DESCRIPTION & CK DIGIT

MAKE CHECKS PAYABLE TO:

Freedom Tax Collector 1188 Eagle Street POB 89 Sandusky, NY 14133

716-492-0961 ext 1

TO PAY IN PERSON

1188 Eagle St Mon 9:00AM-1PM Wed 1-4PM (Jan only)

Thurs 1-4PM (Jan only) & 6-9PM

Fri 9:00AM-1PM Sat 9:00AM - Noon

Vongkhamchanh Sing Vongkhamchanh Kingkeo 11664 Rte 98 S Freedom, NY 14065

Freedom School: Yorkshire/pioneer

6.003-2-18

11664 Rte 98

044200

Address:

Town of:

NYS Tax & Finance School District Code:

210 - 1 Family Res Roll Sect. 1

Parcel Dimensions: 106.00 X 175.00

Account No. 0379 **Bank Code** 045

Estimated State Aid:

CNTY 19,991,024

TOWN 101,000

PROPERTY TAXPAYER'S BILL OF RIGHTS

The Total Assessed Value of this property is:

89,300 The Uniform Percentage of Value used to establish assessments in your municipality was: 100.00 The assessor estimates the Full Market Value of this property as of July 1, 2012 was: 89,300

If you feel your assessment is too high, you have the right to seek a reduction in the future. For further information, please talk to your assessor or go to www.cattco.org/real_property. Please note that the period for filing complaints

on the above assessment has passed.

eligible for a Sr. Citizen exemption. You must apply by 3/1. For more information, call your assessor at 716/492-0961

Value Tax Purpose Full Value Estimate Value Exemption Exemption Tax Purpose Full Value Estimate

PROPERTY TAX Taxing Purpose	<u>KES</u>	Total Tax Levy	% Change From <u>Prior Year</u>	Taxable Assessed Value or Units	Rates per \$1000 or per Unit	Tax Amount
County Tax - 2014		974,852	6.0	89,300.00	8.311893	742.25
Medicaid		572,071	-1.1	89,300.00	4.877657	435.57
Town Tax - 2014		470,669	0.5	89,300.00	4.008312	357.94
Arcade Fire	TOTAL	51,819	8.6	89,300.00	.610259	54.50
Light	TOTAL	2,500	0.0	89,300.00	.245637	21.94
If 65 or over, and t	his is your prima	ry residence, you may be				

Property description(s): 07 06 04

PENALTY SCHEDULE	Penalty/Interest	<u>Amount</u>	Total Due
Due By: 01/31/2014	0.00	1,612.20	1,612.20
02/28/2014	16.12	1,612.20	1,628.32
03/31/2014	32.24	1.612.20	1.644.44

TOTAL TAXES DUE


\$1,612.20

Apply For Third Party Notification By: 12/15/2014

CHECK BOX [] AND RETURN ENTIRE BILL FOR RECEIPT

Bill No. 001221 2014 TOWN & COUNTY TAXES 044200 RECEIVER'S STUB 6.003-2-18 Town of: Freedom Pay By: 01/31/2014 Bank Code 045 0.00 1.612.20 1,612.20 School: Yorkshire/pioneer 02/28/2014 16.12 1,612.20 1,628.32 Property Address: 11664 Rte 98 TOTAL TAXES DUE 03/31/2014 32.24 1,612.20 1,644.44 \$1,612.20

Vongkhamchanh Sing Vongkhamchanh Kingkeo 11664 Rte 98 S Freedom, NY 14065



* For Fiscal Year 01/01/2014 to 12/31/2014

* Warrant Date 12/11/2013

Bill No. Sequence No.

001214 1360

Page No. 1360 1 of 1

MAKE CHECKS PAYABLE TO:

Freedom Tax Collector
1188 Eagle Street POB 89

716-492-0961 ext 1

Sandusky, NY 14133

TO PAY IN PERSON

1188 Eagle St Mon 9:00AM-1PM

Wed 1-4PM (Jan only)

Thurs 1-4PM (Jan only) & 6-9PM

Fri 9:00AM-1PM Sat 9:00AM - Noon

Valvo Anthony J 10474 Blue St Delevan, NY 14042 SWIS S/B/L ADDRESS & LEGAL DESCRIPTION & CK DIGIT

044200 23.001-1-2 Address: 10474 Blue St **Town of:** Freedom

School: Yorkshire/pioneer

NYS Tax & Finance School District Code:

79,300

100.00

79,300

210 - 1 Family Res Roll Sect. 1

Parcel Acreage: 4.45

Account No. 0048 **Bank Code** 065

Estimated State Aid:

CNTY 19,991,024

TOWN 101,000

PROPERTY TAXPAYER'S BILL OF RIGHTS

The Total Assessed Value of this property is:

The **Uniform Percentage of Value** used to establish assessments in your municipality was:

The assessor estimates the **Full Market Value** of this property **as of July 1, 2012 was:**

If you feel your assessment is too high, you have the right to seek a reduction in the future. For further information, please talk to your assessor or go to www.cattco.org/real_property. Please note that the period for filing complaints

on the above assessment has passed.

For more information, call your assessor at 716/492-0961

<u>Exemption</u> <u>Value Tax Purpose</u> <u>Full Value Estimate</u> <u>Exemption</u> <u>Value Tax Purpose</u> <u>Full Value Estimate</u>

PROPERTY TAXES <u>Taxing Purpose</u>	Total Tax Levy	% Change From <u>Prior Year</u>	Taxable Assessed Value or Units	Rates per \$1000 or per Unit	Tax Amount
County Tax - 2014	974,852	6.0	79,300.00	8.311893	659.13
Medicaid	572,071	-1.1	79,300.00	4.877657	386.80
Town Tax - 2014	470,669	0.5	79,300.00	4.008312	317.86
Famersville Fire TOTAL	20,463	15.3	79,300.00	1.016363	80.60
If 65 or over, and this is your primary residence, you may be					
eligible for a Sr. Citizen exempti	on. You must apply by 3/1.				

Property description(s): 34 06 03

PENALTY SCHEDULE	Penaity/Interest	<u>Amount</u>	Total Due
Due By: 01/31/2014	0.00	1,444.39	1,444.39
02/28/2014	14.44	1,444.39	1,458.83
03/31/2014	28.89	1,444.39	1,473.28

TOTAL TAXES DUE

\$1,444.39

Apply For Third Party Notification By: 12/15/2014

Taxes paid by _____CA CF

CHECK BOX [] AND RETURN ENTIRE BILL FOR RECEIPT

Bill No. 2014 TOWN & COUNTY TAXES 001214 044200 RECEIVER'S STUB 23.001-1-2 Town of: Freedom Pay By: 01/31/2014 Bank Code 065 0.00 1,444.39 1,444.39 School: Yorkshire/pioneer 02/28/2014 14.44 1,444.39 1,458.83 Property Address: 10474 Blue St TOTAL TAXES DUE 1,444.39 03/31/2014 28.89 1,473.28 \$1,444.39

Valvo Anthony J 10474 Blue St Delevan, NY 14042



* For Fiscal Year 01/01/2014 to 12/31/2014

* Warrant Date 12/11/2013

Bill No. Sequence No.

001220

1 of 1

1361

Page No. SWIS S/B/L ADDRESS & LEGAL DESCRIPTION & CK DIGIT

MAKE CHECKS PAYABLE TO:

Freedom Tax Collector 1188 Eagle Street POB 89 Sandusky, NY 14133

716-492-0961 ext 1

1188 Eagle St Mon 9:00AM-1PM Wed 1-4PM (Jan only) Thurs 1-4PM (Jan only) & 6-9PM

TO PAY IN PERSON

Fri 9:00AM-1PM Sat 9:00AM - Noon

Virga David Virga Joelle 1484 Pratt Rd Freedom, NY 14065

14.005-2-45 044200 Address: 1484 Pratt Rd Town of: Freedom

Yorkshire/pioneer School:

NYS Tax & Finance School District Code:

100,700

100.00

100,700

210 - 1 Family Res Roll Sect. 1 9.90

Parcel Acreage: Account No. 0746 **Bank Code** 065

Estimated State Aid:

CNTY 19,991,024

TOWN 101,000

PROPERTY TAXPAYER'S BILL OF RIGHTS

The Total Assessed Value of this property is:

The Uniform Percentage of Value used to establish assessments in your municipality was: The assessor estimates the Full Market Value of this property as of July 1, 2012 was:

If you feel your assessment is too high, you have the right to seek a reduction in the future. For further information, please talk to your assessor or go to www.cattco.org/real_property. Please note that the period for filing complaints on the above assessment has passed.

For more information, call your assessor at 716/492-0961

Value Tax Purpose Full Value Estimate Value Exemption Exemption Tax Purpose Full Value Estimate

PROPERTY TAXE Taxing Purpose	<u>ES</u>	Total Tax Levy	% Change From Prior Year	Taxable Assessed Value or Units	Rates per \$1000 or per Unit	Tax Amount
Tuning Tun pose		10001 1011 2201,	<u> </u>		or per come	
County Tax - 2014		974,852	6.0	100,700.00	8.311893	837.01
Medicaid		572,071	-1.1	100,700.00	4.877657	491.18
Town Tax - 2014		470,669	0.5	100,700.00	4.008312	403.64
Arcade Fire	TOTAL	51,819	8.6	100,700.00	.610259	61.45
Light	TOTAL	2,500	0.0	100,700.00	.245637	24.74
If 65 or over, and this is your primary residence, you may be						
eligible for a Sr. Citizen exemption. You must apply by 3/1.						

Property description(s): 38 06 03

PENALTY SCHEDULE	Penaity/Interest	Amount	Total Due
Due By: 01/31/2014	0.00	1,818.02	1,818.02
02/28/2014	18.18	1,818.02	1,836.20
03/31/2014	36.36	1,818.02	1,854.38

TOTAL TAXES DUE

\$1,818.02

Apply For Third Party Notification By: 12/15/2014

CHECK BOX [] AND RETURN ENTIRE BILL FOR RECEIPT

Bill No. 001220 2014 TOWN & COUNTY TAXES 044200 RECEIVER'S STUB 14.005-2-45 Town of: Freedom Pay By: 01/31/2014 Bank Code 065 0.00 1.818.02 1.818.02 School: Yorkshire/pioneer 02/28/2014 18.18 1,818.02 1,836.20 1484 Pratt Rd Property Address: TOTAL TAXES DUE 03/31/2014 1,818.02 1,854.38 36.36 \$1,818.02

Virga David Virga Joelle 1484 Pratt Rd Freedom, NY 14065



* For Fiscal Year 01/01/2014 to 12/31/2014

* Warrant Date 12/11/2013

Bill No. Sequence No.

000419 1362

Roll Sect. 1

Page No. 1 of 1

MAKE CHECKS PAYABLE TO:

Freedom Tax Collector 1188 Eagle Street POB 89 Sandusky, NY 14133

716-492-0961 ext 1

TO PAY IN PERSON

1188 Eagle St Mon 9:00AM-1PM Wed 1-4PM (Jan only)

Thurs 1-4PM (Jan only) & 6-9PM

Fri 9:00AM-1PM Sat 9:00AM - Noon

Fuller Charles L Fuller Shelby J 11032 Rte 98 Freedom, NY 14065

SWIS S/B/L ADDRESS & LEGAL DESCRIPTION & CK DIGIT

14.002-3-18.6 044200 Address: 11032 Rte 98 Town of: Freedom

School: Yorkshire/pioneer

NYS Tax & Finance School District Code:

128,100

100.00

128,100

283 - Res w/Comuse Parcel Acreage: 1.00 Account No. 1280 **Bank Code** 081

Estimated State Aid:

CNTY 19,991,024

TOWN 101,000

PROPERTY TAXPAYER'S BILL OF RIGHTS

The Total Assessed Value of this property is:

The Uniform Percentage of Value used to establish assessments in your municipality was: The assessor estimates the Full Market Value of this property as of July 1, 2012 was:

If you feel your assessment is too high, you have the right to seek a reduction in the future. For further information, please talk to your assessor or go to www.cattco.org/real_property. Please note that the period for filing complaints

on the above assessment has passed.

Exemption	<u>Value</u> <u>Tax Purpose</u>	Full Value Estimate	<u>Exemption</u>	<u>Value</u> <u>Tax Purpose</u>	Full Value Estimate
Cvet Co	20,000 COUNTY	20,000	Dvet Co	40,000 COUNTY	40,000

PROPERTY TAX Taxing Purpose	ES	<u>Total Tax Levy</u>	% Change From <u>Prior Year</u>	Taxable Assessed Value or Units	Rates per \$1000 or per Unit	Tax Amount
County Tax - 2014		974,852	6.0	68,100.00	8.311893	566.04
Medicaid		572,071	-1.1	68,100.00	4.877657	332.17
Town Tax - 2014		470,669	0.5	128,100.00	4.008312	513.46
Arcade Fire	TOTAL	51,819	8.6	128,100.00	.610259	78.17
If 65 or over, and this is your primary residence, you may be						
eligible for a Sr. Citizen exemption. You must apply by 3/1.						
For more information, call your assessor at 716/492-0961						

Property description(s): 21 06 03

PENALTY SCHEDULE	Penaity/Interest	Amount	<u> 1 otal Due</u>
Due By: 01/31/2014	0.00	1,489.84	1,489.84
02/28/2014	14.90	1,489.84	1,504.74
03/31/2014	29.80	1,489.84	1,519.64

TOTAL TAXES DUE

\$1,489.84

Apply For Third Party Notification By: 12/15/2014

CHECK BOX [] AND RETURN ENTIRE BILL FOR RECEIPT

Bill No. 000419 2014 TOWN & COUNTY TAXES 044200 14.002-3-18.6 RECEIVER'S STUB Town of: Freedom Pay By: 01/31/2014 Bank Code 081 0.00 1,489,84 1.489.84 School: Yorkshire/pioneer 02/28/2014 14.90 1,489.84 1,504.74 Property Address: 11032 Rte 98 TOTAL TAXES DUE 03/31/2014 29.80 1,489.84 1,519.64 \$1,489.84

Fuller Charles L Fuller Shelby J 11032 Rte 98 Freedom, NY 14065



* For Fiscal Year 01/01/2014 to 12/31/2014

* Warrant Date 12/11/2013

Bill No. Sequence No.

001002

Page No.

1363 1 of 1

MAKE CHECKS PAYABLE TO:

Freedom Tax Collector 1188 Eagle Street POB 89 Sandusky, NY 14133

716-492-0961 ext 1

TO PAY IN PERSON

1188 Eagle St Mon 9:00AM-1PM Wed 1-4PM (Jan only)

Thurs 1-4PM (Jan only) & 6-9PM

Fri 9:00AM-1PM Sat 9:00AM - Noon

Reese Chad A Reese Aryn R 10551 Blue St Delevan, NY 14042

SWIS S/B/L ADDRESS & LEGAL DESCRIPTION & CK DIGIT

14.003-1-28 044200 Address: 10551 Blue St Town of: Freedom

Yorkshire/pioneer School:

NYS Tax & Finance School District Code:

210 - 1 Family Res Roll Sect. 1 **Parcel Dimensions:** 200.00 X 217.80

Account No. 0443 **Bank Code** 081

Estimated State Aid:

CNTY 19,991,024

TOWN 101,000

PROPERTY TAXPAYER'S BILL OF RIGHTS

The Total Assessed Value of this property is:

149,900 The Uniform Percentage of Value used to establish assessments in your municipality was: 100.00 The assessor estimates the Full Market Value of this property as of July 1, 2012 was: 149,900

If you feel your assessment is too high, you have the right to seek a reduction in the future. For further information, please talk to your assessor or go to www.cattco.org/real_property. Please note that the period for filing complaints on the above assessment has passed.

For more information, call your assessor at 716/492-0961

Value Tax Purpose Full Value Estimate Value Exemption Exemption Tax Purpose Full Value Estimate

PROPERTY TAXES Taxing Purpose		Total Tax Levy	% Change From <u>Prior Year</u>	Taxable Assessed Value or Units	Rates per \$1000 or per Unit	Tax Amount
County Tax - 2014		974,852	6.0	149,900.00	8.311893	1,245.95
Medicaid		572,071	-1.1	149,900.00	4.877657	731.16
Town Tax - 2014		470,669	0.5	149,900.00	4.008312	600.85
Famersville Fire T	ΓΟΤΑL	20,463	15.3	149,900.00	1.016363	152.35
If 65 or over, and this is your primary residence, you may be						
eligible for a Sr. Citizen exemption. You must apply by 3/1.						

Property description(s): 03 06 04

renaity/interest	Amount	10tai Due
0.00	2,730.31	2,730.31
27.30	2,730.31	2,757.61
54.61	2,730.31	2,784.92
	0.00 27.30	0.00 2,730.31 27.30 2,730.31

TOTAL TAXES DUE

\$2,730.31

Apply For Third Party Notification By: 12/15/2014

CHECK BOX [] AND RETURN ENTIRE BILL FOR RECEIPT

Bill No. 001002 2014 TOWN & COUNTY TAXES 044200 RECEIVER'S STUB 14.003-1-28 Town of: Freedom Pay By: 01/31/2014 Bank Code 081 0.00 2,730.31 2,730,31 School: Yorkshire/pioneer 02/28/2014 27.30 2,730.31 2,757.61 Property Address: 10551 Blue St TOTAL TAXES DUE 03/31/2014 2,784.92 54.61 2,730.31 \$2,730.31

Reese Chad A Reese Arvn R 10551 Blue St Delevan, NY 14042



* For Fiscal Year 01/01/2014 to 12/31/2014

* Warrant Date 12/11/2013

Bill No. Sequence No.

001330

1 of 1

Page No.

1364

MAKE CHECKS PAYABLE TO:

Freedom Tax Collector 1188 Eagle Street POB 89 Sandusky, NY 14133

716-492-0961 ext 1

TO PAY IN PERSON

1188 Eagle St Mon 9:00AM-1PM

Wed 1-4PM (Jan only)

Thurs 1-4PM (Jan only) & 6-9PM

Fri 9:00AM-1PM Sat 9:00AM - Noon

A J Lease Account 652 Derrick Rd Bradford, PA 16701

PROPERTY TAXPAYER'S BILL OF RIGHTS

For more information, call your assessor at 716/492-0961

SWIS S/B/L ADDRESS & LEGAL DESCRIPTION & CK DIGIT

5.004-1-3./1 044200

Address: 19293 Drake Inc Et Al #1

Town of: Freedom

School: Yorkshire/pioneer

NYS Tax & Finance School District Code:

733 - Gas well Roll Sect. 1

0.01

Parcel Acreage: Account No. 1006

Bank Code

CNTY 19,991,024 **Estimated State Aid:**

TOWN 101,000 0

The Total Assessed Value of this property is: The Uniform Percentage of Value used to establish assessments in your municipality was:

100.00 The assessor estimates the Full Market Value of this property as of July 1, 2012 was:

If you feel your assessment is too high, you have the right to seek a reduction in the future. For further information, please talk to your assessor or go to www.cattco.org/real_property. Please note that the period for filing complaints on the above assessment has passed.

Value Tax Purpose Full Value Estimate Value Tax Purpose Exemption Exemption Full Value Estimate

PROPERTY TAX	<u>ES</u>		% Change From	Taxable Assessed Value or Units	Rates per \$1000	
Taxing Purpose		Total Tax Levy	Prior Year		or per Unit	Tax Amount
County Tax - 2014		974,852	6.0	0.00	8.311893	0.00
Medicaid		572,071	-1.1	0.00	4.877657	0.00
Town Tax - 2014		470,669	0.5	0.00	4.008312	0.00
Arcade Fire	TOTAL	51,819	8.6	0.00	.610259	0.00
If 65 or over, and this is your primary residence, you may be						
eligible for a Sr. Citizen exemption. You must apply by 3/1.						

Property description(s): Mcf 755

PENALTY SCHEDULE Penalty/Interest Due By:

Amount

Total Due

TOTAL TAXES DUE

\$0.00

Apply For Third Party Notification By: 12/15/2014

CHECK BOX [] AND RETURN ENTIRE BILL FOR RECEIPT

2014 TOWN & COUNTY TAXES RECEIVER'S STUB

Town of:

Freedom

School: Yorkshire/pioneer

Property Address: 19293 Drake Inc Et Al #1 Pay By:

Bill No. 001330 044200 5.004-1-3./1

Bank Code

TOTAL TAXES DUE

\$0.00

A J Lease Account 652 Derrick Rd Bradford, PA 16701



* For Fiscal Year 01/01/2014 to 12/31/2014

* Warrant Date 12/11/2013

Bill No. Sequence No.

001331

Page No.

1365 1 of 1

MAKE CHECKS PAYABLE TO:

Freedom Tax Collector 1188 Eagle Street POB 89 Sandusky, NY 14133

716-492-0961 ext 1

TO PAY IN PERSON

1188 Eagle St Mon 9:00AM-1PM

Wed 1-4PM (Jan only)

Thurs 1-4PM (Jan only) & 6-9PM

Fri 9:00AM-1PM Sat 9:00AM - Noon

A J Lease Account 652 Derrick Rd Bradford, PA 16701 SWIS S/B/L ADDRESS & LEGAL DESCRIPTION & CK DIGIT

5.004-1-34.1/2 044200

Address: 22657 K C Powell Et Al #1

Town of: Freedom

School: Yorkshire/pioneer

NYS Tax & Finance School District Code:

54.844

100.00

54.844

731 - Oil-natural Roll Sect. 1

Parcel Acreage:

Account No.

Bank Code

CNTY 19,991,024 **Estimated State Aid:**

0.00

TOWN 101,000

PROPERTY TAXPAYER'S BILL OF RIGHTS

The Total Assessed Value of this property is:

For more information, call your assessor at 716/492-0961

The Uniform Percentage of Value used to establish assessments in your municipality was:

The assessor estimates the Full Market Value of this property as of July 1, 2012 was:

If you feel your assessment is too high, you have the right to seek a reduction in the future. For further information, please talk to your assessor or go to www.cattco.org/real_property. Please note that the period for filing complaints on the above assessment has passed.

Value Tax Purpose Full Value Estimate Value Exemption Exemption Tax Purpose Full Value Estimate

PROPERTY TAX <u>Taxing Purpose</u>	<u>ES</u>	Total Tax Levy	% Change From <u>Prior Year</u>	Taxable Assessed Value or Units	Rates per \$1000 or per Unit	Tax Amount
County Tax - 2014		974,852	6.0	54,844.00	8.311893	455.86
Medicaid		572,071	-1.1	54,844.00	4.877657	267.51
Town Tax - 2014		470,669	0.5	54,844.00	4.008312	219.83
Arcade Fire	TOTAL	51,819	8.6	54,844.00	.610259	33.47
If 65 or over, and this is your primary residence, you may be eligible for a Sr. Citizen exemption. You must apply by 3/1.						

Property description(s): 31-	009-22657	2470 MCF gas	668 oil
PENALTY SCHEDULE	Penalty/Interest	Amount	Total Due
Due By: 01/31/2014	0.00	976.67	976.67
02/28/2014	9.77	976.67	986.44
03/31/2014	19.53	976.67	996.20

TOTAL TAXES DUE

\$976.67

Apply For Third Party Notification By: 12/15/2014

CHECK BOX [] AND RETURN ENTIRE BILL FOR RECEIPT

Bill No. 2014 TOWN & COUNTY TAXES 001331 044200 5.004-1-34.1/2 RECEIVER'S STUB Freedom Town of: Pay By: 01/31/2014 **Bank Code** 0.00 976.67 976.67 School: Yorkshire/pioneer 02/28/2014 9.77 976.67 986.44 Property Address: 22657 K C Powell Et Al #1 TOTAL TAXES DUE 976.67 03/31/2014 19.53 996.20 \$976.67

A J Lease Account 652 Derrick Rd Bradford, PA 16701



* For Fiscal Year 01/01/2014 to 12/31/2014

* Warrant Date 12/11/2013

Bill No. Sequence No.

001332

Page No.

1366 1 of 1

MAKE CHECKS PAYABLE TO:

Freedom Tax Collector 1188 Eagle Street POB 89 Sandusky, NY 14133

716-492-0961 ext 1

TO PAY IN PERSON

1188 Eagle St Mon 9:00AM-1PM Wed 1-4PM (Jan only)

Thurs 1-4PM (Jan only) & 6-9PM

Fri 9:00AM-1PM Sat 9:00AM - Noon

Boberg Frederick Boberg Agnes 2298 Edmunds Rd Delevan, NY 14042 SWIS S/B/L ADDRESS & LEGAL DESCRIPTION & CK DIGIT

13.004-1-2./1 044200

Address: 11478 Rj Edmund #1

Town of: Freedom

School: Yorkshire/pioneer

NYS Tax & Finance School District Code:

733 - Gas well Roll Sect. 1 Parcel Acreage: 0.01

0

100.00

Account No.

Bank Code

Estimated State Aid:

CNTY 19,991,024

TOWN 101,000

PROPERTY TAXPAYER'S BILL OF RIGHTS

The Total Assessed Value of this property is:

eligible for a Sr. Citizen exemption. You must apply by 3/1. For more information, call your assessor at 716/492-0961

The Uniform Percentage of Value used to establish assessments in your municipality was:

The assessor estimates the Full Market Value of this property as of July 1, 2012 was:

If you feel your assessment is too high, you have the right to seek a reduction in the future. For further information, please talk to your assessor or go to www.cattco.org/real_property. Please note that the period for filing complaints on the above assessment has passed.

Value Tax Purpose Full Value Estimate Value Tax Purpose Exemption Exemption Full Value Estimate

PROPERTY TAX Taxing Purpose	<u>ES</u>	Total Tax Levy	% Change From <u>Prior Year</u>	Taxable Assessed Value or Units	Rates per \$1000 or per Unit	Tax Amount
County Tax - 2014		974,852	6.0	0.00	8.311893	0.00
Medicaid		572,071	-1.1	0.00	4.877657	0.00
Town Tax - 2014		470,669	0.5	0.00	4.008312	0.00
Arcade Fire	TOTAL	51,819	8.6	0.00	.610259	0.00
Delevan Fire	TOTAL	9,000	0.0	0.00	.386094	0.00
If 65 or over, and th	nis is your prima	ry residence, you may be				

Property description(s): 0 Mcf

PENALTY SCHEDULE Penalty/Interest Due By:

Amount

Total Due

TOTAL TAXES DUE

\$0.00

Apply For Third Party Notification By: 12/15/2014

Freedom

Yorkshire/pioneer

11478 Rj Edmund #1

CHECK BOX [] AND RETURN ENTIRE BILL FOR RECEIPT

2014 TOWN & COUNTY TAXES RECEIVER'S STUB

Pay By:

Bill No. 001332 044200 13.004-1-2./1

Bank Code

TOTAL TAXES DUE

\$0.00

Boberg Frederick Boberg Agnes 2298 Edmunds Rd Delevan, NY 14042

Town of:

School:



* For Fiscal Year 01/01/2014 to 12/31/2014

* Warrant Date 12/11/2013

Bill No. Sequence No.

001333

1367

1 of 1

Page No.

MAKE CHECKS PAYABLE TO:

Freedom Tax Collector 1188 Eagle Street POB 89 Sandusky, NY 14133

716-492-0961 ext 1

TO PAY IN PERSON

Wed 1-4PM (Jan only)

Thurs 1-4PM (Jan only) & 6-9PM

1188 Eagle St Mon 9:00AM-1PM

Fri 9:00AM-1PM Sat 9:00AM - Noon

Fault Line Oil Corp 652 Derrick Rd Bradford, PA 16701 SWIS S/B/L ADDRESS & LEGAL DESCRIPTION & CK DIGIT

5.004-1-2./1 044200

Address: 18278 Magdane-Elliott

Town of: Freedom

School: Yorkshire/pioneer

NYS Tax & Finance School District Code:

733 - Gas well Roll Sect. 1

0.01

Parcel Acreage: Account No.

Bank Code

Estimated State Aid:

100.00

CNTY 19,991,024

TOWN 101,000

PROPERTY TAXPAYER'S BILL OF RIGHTS

The Total Assessed Value of this property is:

For more information, call your assessor at 716/492-0961

The Uniform Percentage of Value used to establish assessments in your municipality was:

The assessor estimates the Full Market Value of this property as of July 1, 2012 was:

If you feel your assessment is too high, you have the right to seek a reduction in the future. For further information, please talk to your assessor or go to www.cattco.org/real_property. Please note that the period for filing complaints on the above assessment has passed.

Value Tax Purpose Full Value Estimate Value Tax Purpose Exemption Exemption Full Value Estimate

PROPERTY TAX Taxing Purpose	<u>ES</u>	Total Tax Levy	% Change From <u>Prior Year</u>	Taxable Assessed Value or Units	Rates per \$1000 or per Unit	Tax Amount
County Tax - 2014		974,852	6.0	0.00	8.311893	0.00
Medicaid		572,071	-1.1	0.00	4.877657	0.00
Town Tax - 2014		470,669	0.5	0.00	4.008312	0.00
Arcade Fire	TOTAL	51,819	8.6	0.00	.610259	0.00
If 65 or over, and th	nis is your prima	ry residence, you may be				
eligible for a Sr. Ci	tizen exemption.	You must apply by 3/1.				

Property description(s): 0 Mcf

PENALTY SCHEDULE Penalty/Interest Due By:

Amount

Total Due

TOTAL TAXES DUE

\$0.00

Apply For Third Party Notification By: 12/15/2014

CHECK BOX [] AND RETURN ENTIRE BILL FOR RECEIPT

2014 TOWN & COUNTY TAXES RECEIVER'S STUB

Town of: Freedom School: Yorkshire/pioneer

Property Address: 18278 Magdane-Elliott Pay By:

Bill No. 001333

044200 5.004-1-2./1

Bank Code

TOTAL TAXES DUE

\$0.00

Fault Line Oil Corp 652 Derrick Rd Bradford, PA 16701



* For Fiscal Year 01/01/2014 to 12/31/2014

* Warrant Date 12/11/2013

Bill No. Sequence No.

001334

1368 1 of 1

Page No.

MAKE CHECKS PAYABLE TO:

Freedom Tax Collector 1188 Eagle Street POB 89 Sandusky, NY 14133

716-492-0961 ext 1

TO PAY IN PERSON

1188 Eagle St Mon 9:00AM-1PM

Wed 1-4PM (Jan only)

Thurs 1-4PM (Jan only) & 6-9PM

Fri 9:00AM-1PM Sat 9:00AM - Noon

Fault Line Oil Corp 652 Derrick Rd Bradford, PA 16701

SWIS S/B/L ADDRESS & LEGAL DESCRIPTION & CK DIGIT

5.004-1-9./1 044200

Address: 20361 Mayer # 1

Town of: Freedom

School: Yorkshire/pioneer

NYS Tax & Finance School District Code:

733 - Gas well Roll Sect. 1 Parcel Acreage: 0.01

Account No.

Bank Code

CNTY 19,991,024 **Estimated State Aid:** 0

100.00

TOWN 101,000

PROPERTY TAXPAYER'S BILL OF RIGHTS

The Total Assessed Value of this property is:

For more information, call your assessor at 716/492-0961

The Uniform Percentage of Value used to establish assessments in your municipality was:

The assessor estimates the Full Market Value of this property as of July 1, 2012 was:

If you feel your assessment is too high, you have the right to seek a reduction in the future. For further information, please talk to your assessor or go to www.cattco.org/real_property. Please note that the period for filing complaints on the above assessment has passed.

Value Tax Purpose Full Value Estimate Value Tax Purpose Exemption Exemption Full Value Estimate

PROPERTY TAXE	<u>ES</u>		% Change From	Taxable Assessed Value or Units	Rates per \$1000	
Taxing Purpose		Total Tax Levy	Prior Year		or per Unit	Tax Amount
County Tax - 2014		974,852	6.0	0.00	8.311893	0.00
Medicaid		572,071	-1.1	0.00	4.877657	0.00
Town Tax - 2014		470,669	0.5	0.00	4.008312	0.00
Arcade Fire	TOTAL	51,819	8.6	0.00	.610259	0.00
If 65 or over, and thi	is is your prima	ry residence, you may be				
eligible for a Sr. Citi	izen exemption.	You must apply by 3/1.				

Property description(s): 0 Mcf

PENALTY SCHEDULE Penalty/Interest Due By:

Amount

Total Due

TOTAL TAXES DUE

\$0.00

Apply For Third Party Notification By: 12/15/2014

CHECK BOX [] AND RETURN ENTIRE BILL FOR RECEIPT

2014 TOWN & COUNTY TAXES RECEIVER'S STUB

Freedom Town of: School:

Yorkshire/pioneer 20361 Mayer # 1

Pay By:

001334 044200 5.004-1-9./1

Bank Code

Bill No.

TOTAL TAXES DUE

\$0.00

Fault Line Oil Corp 652 Derrick Rd Bradford, PA 16701



* For Fiscal Year 01/01/2014 to 12/31/2014

Bill No. Sequence No.

001335 1369

Page No. 1 of 1

* Warrant Date 12/11/2013

MAKE CHECKS PAYABLE TO:

Freedom Tax Collector 1188 Eagle Street POB 89 Sandusky, NY 14133

716-492-0961 ext 1

TO PAY IN PERSON

1188 Eagle St Mon 9:00AM-1PM Wed 1-4PM (Jan only)

Thurs 1-4PM (Jan only) & 6-9PM

Fri 9:00AM-1PM Sat 9:00AM - Noon

Fault Line Oil Corp 652 Derrick Rd Bradford, PA 16701

SWIS S/B/L ADDRESS & LEGAL DESCRIPTION & CK DIGIT

5.004-1-33./1 044200

Address: 19730 M C Drake #1

Town of: Freedom

School: Yorkshire/pioneer

NYS Tax & Finance School District Code:

5.198

5.198

100.00

733 - Gas well Roll Sect. 1

Parcel Acreage: Account No.

Bank Code

CNTY 19,991,024 **Estimated State Aid:**

0.01

TOWN 101,000

PROPERTY TAXPAYER'S BILL OF RIGHTS

The Total Assessed Value of this property is:

The Uniform Percentage of Value used to establish assessments in your municipality was:

The assessor estimates the Full Market Value of this property as of July 1, 2012 was:

If you feel your assessment is too high, you have the right to seek a reduction in the future. For further information, please talk to your assessor or go to www.cattco.org/real_property. Please note that the period for filing complaints on the above assessment has passed.

Value Tax Purpose Full Value Estimate Value Exemption Exemption Tax Purpose Full Value Estimate

PROPERTY TAXE	<u>'S</u>		% Change From	Taxable Assessed Value or Units	Rates per \$1000	
Taxing Purpose		Total Tax Levy	Prior Year	Tunus Tabbesseu Vunue of Chins	or per Unit	Tax Amount
County Tax - 2014		974,852	6.0	5,198.00	8.311893	43.21
Medicaid		572,071	-1.1	5,198.00	4.877657	25.35
Town Tax - 2014		470,669	0.5	5,198.00	4.008312	20.84
Delevan Fire	TOTAL	9,000	0.0	5,198.00	.386094	2.01
If 65 or over, and thi	s is your prima	ry residence, you may be				
eligible for a Sr. Citi	zen exemption.	You must apply by 3/1.				

Property description(s): 570 Mcf 31-009-19730

For more information, call your assessor at 716/492-0961

Penalty/Interest	<u>Amount</u>	Total Due
0.00	91.41	91.41
0.91	91.41	92.32
1.83	91.41	93.24
	0.00 0.91	0.00 91.41 0.91 91.41

TOTAL TAXES DUE

\$91.41

Apply For Third Party Notification By: 12/15/2014

CHECK BOX [] AND RETURN ENTIRE BILL FOR RECEIPT

Bill No. 2014 TOWN & COUNTY TAXES 001335 044200 5.004-1-33./1 RECEIVER'S STUB Freedom Town of: 91.41 Bank Code Pay By: 01/31/2014 0.00 91.41 School: Yorkshire/pioneer 02/28/2014 0.91 91.41 92.32 Property Address: 19730 M C Drake #1 TOTAL TAXES DUE 91.41 93.24 03/31/2014 1.83 \$91.41

Fault Line Oil Corp 652 Derrick Rd Bradford, PA 16701



* For Fiscal Year 01/01/2014 to 12/31/2014

* Warrant Date 12/11/2013

Bill No. Sequence No.

0.01

001336 1370

Page No. 13/0

MAKE CHECKS PAYABLE TO:

Freedom Tax Collector 1188 Eagle Street POB 89 Sandusky, NY 14133

716-492-0961 ext 1

TO PAY IN PERSON

1188 Eagle St Mon 9:00AM-1PM

Wed 1-4PM (Jan only)

Thurs 1-4PM (Jan only) & 6-9PM

Fri 9:00AM-1PM Sat 9:00AM - Noon

Fault Line Oil Corp 652 Derrick Rd Bradford, PA 16701 SWIS S/B/L ADDRESS & LEGAL DESCRIPTION & CK DIGIT

044200 5.004-1-33./2

Address: 20282 Drake Inc #2

Town of: Freedom

School: Yorkshire/pioneer

NYS Tax & Finance School District Code:

733 - Gas well **Roll Sect.** 1

7,688

7,688

100.00

Parcel Acreage: Account No. 1032

Bank Code

Estimated State Aid: CN

CNTY 19,991,024

TOWN 101,000

PROPERTY TAXPAYER'S BILL OF RIGHTS

The Total Assessed Value of this property is:

The **Uniform Percentage of Value** used to establish assessments in your municipality was:

The assessor estimates the **Full Market Value** of this property as of July 1, 2012 was:

The assessor estimates the Full Market Value of this property as of July 1, 2012 was:

If you feel your assessment is too high, you have the right to seek a reduction in the future. For further information, please talk to your assessor or go to www.cattco.org/real_property. Please note that the period for filing complaints on the above assessment has passed.

Exemption Value Tax Purpose Full Value Estimate Exemption Value Tax Purpose Full Value Estimate

PROPERTY TAXI	E <u>S</u>	m. A. I. m T	% Change From	Taxable Assessed Value or Units	Rates per \$1000	T
Taxing Purpose		Total Tax Levy	Prior Year		<u>or per Unit</u>	Tax Amount
County Tax - 2014		974,852	6.0	7,688.00	8.311893	63.90
Medicaid		572,071	-1.1	7,688.00	4.877657	37.50
Town Tax - 2014		470,669	0.5	7,688.00	4.008312	30.82
Delevan Fire	TOTAL	9,000	0.0	7,688.00	.386094	2.97
If 65 or over, and th	is is your prima	ry residence, you may be				
eligible for a Sr. Citizen exemption. You must apply by 3/1.						
For more information	n, call your ass	essor at 716/492-0961				

Property description(s): 843 MCF Gas 31-009-20282

PENALTY SCHEDULE	Penalty/Interest	Amount	Total Due
Due By: 01/31/2014	0.00	135.19	135.19
02/28/2014	1.35	135.19	136.54
03/31/2014	2.70	135.19	137.89

TOTAL TAXES DUE

\$135.19

Apply For Third Party Notification By: 12/15/2014

Taxes paid by _____CA CH

CHECK BOX [] AND RETURN ENTIRE BILL FOR RECEIPT

Bill No. 2014 TOWN & COUNTY TAXES 001336 044200 5.004-1-33./2 RECEIVER'S STUB Freedom Town of: Pay By: 01/31/2014 **Bank Code** 0.00 135.19 135.19 School: Yorkshire/pioneer 02/28/2014 1.35 135.19 136.54 Property Address: 20282 Drake Inc #2 TOTAL TAXES DUE 03/31/2014 2.70 135.19 137.89 \$135.19

Fault Line Oil Corp 652 Derrick Rd Bradford, PA 16701



* For Fiscal Year 01/01/2014 to 12/31/2014

* Warrant Date 12/11/2013

Bill No. Sequence No. Page No.

001337 1371

1 of 1

MAKE CHECKS PAYABLE TO: TO PAY IN PERSON

Freedom Tax Collector 1188 Eagle Street POB 89 Sandusky, NY 14133

716-492-0961 ext 1

Exemption

1188 Eagle St Mon 9:00AM-1PM

Wed 1-4PM (Jan only)

Full Value Estimate

Thurs 1-4PM (Jan only) & 6-9PM

Fri 9:00AM-1PM Sat 9:00AM - Noon

Fault Line Oil Corp 652 Derrick Rd Bradford, PA 16701 SWIS S/B/L ADDRESS & LEGAL DESCRIPTION & CK DIGIT

5.004-1-34.1/1 044200

Address: 19936 Powell-Kester #1

Town of: Freedom

School: Yorkshire/pioneer

NYS Tax & Finance School District Code:

733 - Gas well Roll Sect. 1

Parcel Acreage: Account No. 1010

Bank Code

Estimated State Aid:

CNTY 19,991,024

TOWN 101,000

PROPERTY TAXPAYER'S BILL OF RIGHTS

The Total Assessed Value of this property is:

For more information, call your assessor at 716/492-0961

The Uniform Percentage of Value used to establish assessments in your municipality was:

Value

The assessor estimates the Full Market Value of this property as of July 1, 2012 was:

If you feel your assessment is too high, you have the right to seek a reduction in the future. For further information,

please talk to your assessor or go to www.cattco.org/real_property. Please note that the period for filing complaints on the above assessment has passed.

Tax Purpose

5,700 100.00

5,700

0.01

Value Exemption Tax Purpose Full Value Estimate

PROPERTY TAX	<u>ES</u>		% Change From	Taxable Assessed Value or Units	Rates per \$1000	
Taxing Purpose		Total Tax Levy	Prior Year		or per Unit	Tax Amount
County Tax - 2014		974,852	6.0	5,700.00	8.311893	47.38
Medicaid		572,071	-1.1	5,700.00	4.877657	27.80
Town Tax - 2014		470,669	0.5	5,700.00	4.008312	22.85
Arcade Fire	TOTAL	51,819	8.6	5,700.00	.610259	3.48
If 65 or over, and th	nis is your prima	ry residence, you may be				
eligible for a Sr. Cit	tizen exemption.	You must apply by 3/1.				

Property description(s): 619 Mcf

31-009-19936

PENALTY SCHEDULE	Penalty/Interest	<u>Amount</u>	Total Due
Due By: 01/31/2014	0.00	101.51	101.51
02/28/2014	1.02	101.51	102.53
03/31/2014	2.03	101.51	103.54

TOTAL TAXES DUE

\$101.51

001337

Apply For Third Party Notification By: 12/15/2014

19936 Powell-Kester #1

CHECK BOX [] AND RETURN ENTIRE BILL FOR RECEIPT

2014 TOWN & COUNTY TAXES RECEIVER'S STUB Freedom Yorkshire/pioneer

Pay By: 01/31/2014 0.00 101.51 02/28/2014 1.02 101.51 102.53 03/31/2014 2.03 101.51 103.54

101.51 Bank Code TOTAL TAXES DUE \$101.51

044200 5.004-1-34.1/1

Bill No.

Fault Line Oil Corp 652 Derrick Rd Bradford, PA 16701

Town of:

School:



* For Fiscal Year 01/01/2014 to 12/31/2014

* Warrant Date 12/11/2013

Bill No. Sequence No.

0.01

001338 1372

Page No. 1 of 1

MAKE CHECKS PAYABLE TO:

Freedom Tax Collector 1188 Eagle Street POB 89 Sandusky, NY 14133

716-492-0961 ext 1

TO PAY IN PERSON

Wed 1-4PM (Jan only)

Thurs 1-4PM (Jan only) & 6-9PM

1188 Eagle St Mon 9:00AM-1PM

Fri 9:00AM-1PM Sat 9:00AM - Noon

Oxford Exploration Co 1000 Denver Club Bldg Denver, CO 80202

SWIS S/B/L ADDRESS & LEGAL DESCRIPTION & CK DIGIT

13.002-1-21.1/1 044200

Address: 15603 Boberg #1

Town of: Freedom

School: Yorkshire/pioneer

NYS Tax & Finance School District Code:

733 - Gas well Roll Sect. 1

Parcel Acreage: Account No. 1012

Bank Code

CNTY 19,991,024 **Estimated State Aid:**

TOWN 101,000

PROPERTY TAXPAYER'S BILL OF RIGHTS

The Total Assessed Value of this property is:

For more information, call your assessor at 716/492-0961

The Uniform Percentage of Value used to establish assessments in your municipality was:

100.00 The assessor estimates the Full Market Value of this property as of July 1, 2012 was:

If you feel your assessment is too high, you have the right to seek a reduction in the future. For further information, please talk to your assessor or go to www.cattco.org/real_property. Please note that the period for filing complaints on the above assessment has passed.

Value Tax Purpose Full Value Estimate Value Exemption Exemption Tax Purpose Full Value Estimate

PROPERTY TAX Taxing Purpose	<u>ES</u>	Total Tax Levy	% Change From <u>Prior Year</u>	Taxable Assessed Value or Units	Rates per \$1000 or per Unit	Tax Amount
County Tax - 2014		974,852	6.0	0.00	8.311893	0.00
Medicaid		572,071	-1.1	0.00	4.877657	0.00
Town Tax - 2014		470,669	0.5	0.00	4.008312	0.00
Arcade Fire	TOTAL	51,819	8.6	0.00	.610259	0.00
If 65 or over, and the	nis is your prima	ry residence, you may be				
eligible for a Sr. Cit	tizen exemption.	You must apply by 3/1.				

Property description(s): 0 Mcf

PENALTY SCHEDULE Penalty/Interest Due By:

Amount

Total Due

TOTAL TAXES DUE

\$0.00

Apply For Third Party Notification By: 12/15/2014

CHECK BOX [] AND RETURN ENTIRE BILL FOR RECEIPT

2014 TOWN & COUNTY TAXES RECEIVER'S STUB

Town of: School:

Property Address:

Freedom

Yorkshire/pioneer 15603 Boberg #1

Pay By:

Bill No. 001338 044200 13.002-1-21.1/1

Bank Code

TOTAL TAXES DUE

\$0.00

Oxford Exploration Co 1000 Denver Club Bldg Denver, CO 80202



* For Fiscal Year 01/01/2014 to 12/31/2014

* Warrant Date 12/11/2013

Bill No. Sequence No.

001339 1373

Page No. 1 of 1

MAKE CHECKS PAYABLE TO:

Freedom Tax Collector 1188 Eagle Street POB 89 Sandusky, NY 14133

716-492-0961 ext 1

Oxford Exploration Co 1000 Denver Club Bldg Denver, CO 80202

TO PAY IN PERSON

1188 Eagle St Mon 9:00AM-1PM

Wed 1-4PM (Jan only)

Thurs 1-4PM (Jan only) & 6-9PM

Fri 9:00AM-1PM Sat 9:00AM - Noon

SWIS S/B/L ADDRESS & LEGAL DESCRIPTION & CK DIGIT

13.004-1-7./1 044200 Address: 15761 Sitek #1 Town of: Freedom

School: Yorkshire/pioneer

NYS Tax & Finance School District Code:

733 - Gas well Roll Sect. 1 Parcel Acreage: 0.00

Account No.

Bank Code

CNTY 19,991,024 **Estimated State Aid:**

100.00

TOWN 101,000 0

PROPERTY TAXPAYER'S BILL OF RIGHTS The Total Assessed Value of this property is:

For more information, call your assessor at 716/492-0961

The Uniform Percentage of Value used to establish assessments in your municipality was:

The assessor estimates the Full Market Value of this property as of July 1, 2012 was:

If you feel your assessment is too high, you have the right to seek a reduction in the future. For further information, please talk to your assessor or go to www.cattco.org/real_property. Please note that the period for filing complaints on the above assessment has passed.

Value Tax Purpose Full Value Estimate Value Exemption Exemption Tax Purpose Full Value Estimate

PROPERTY TAX Taxing Purpose	<u>ES</u>	Total Tax Levy	% Change From <u>Prior Year</u>	Taxable Assessed Value or Units	Rates per \$1000 or per Unit	Tax Amount
County Tax - 2014		974,852	6.0	0.00	8.311893	0.00
Medicaid		572,071	-1.1	0.00	4.877657	0.00
Town Tax - 2014		470,669	0.5	0.00	4.008312	0.00
Arcade Fire	TOTAL	51,819	8.6	0.00	.610259	0.00
If 65 or over, and th	nis is your prima	ry residence, you may be				
eligible for a Sr. Ci	tizen exemption.	You must apply by 3/1.				

Property description(s): 0 Mcf

PENALTY SCHEDULE Penalty/Interest Due By:

Amount

Total Due

TOTAL TAXES DUE

\$0.00

Apply For Third Party Notification By: 12/15/2014

CHECK BOX [] AND RETURN ENTIRE BILL FOR RECEIPT

2014 TOWN & COUNTY TAXES RECEIVER'S STUB

Town of: School:

Property Address:

Freedom Yorkshire/pioneer 15761 Sitek #1

Pay By:

044200 13.004-1-7./1

Bank Code

Bill No.

TOTAL TAXES DUE

\$0.00

001339

Oxford Exploration Co 1000 Denver Club Bldg Denver, CO 80202



* For Fiscal Year 01/01/2014 to 12/31/2014

* Warrant Date 12/11/2013

Bill No. Sequence No.

0.00

001340 1374

Page No. 1 of 1

MAKE CHECKS PAYABLE TO:

Freedom Tax Collector 1188 Eagle Street POB 89 Sandusky, NY 14133

716-492-0961 ext 1

TO PAY IN PERSON 1188 Eagle St Mon 9:00AM-1PM

Wed 1-4PM (Jan only)

Thurs 1-4PM (Jan only) & 6-9PM

Fri 9:00AM-1PM Sat 9:00AM - Noon

Oxford Exploration Co 1000 Denver Club Bldg Denver, CO 80202

SWIS S/B/L ADDRESS & LEGAL DESCRIPTION & CK DIGIT

14.001-1-20.1/1 044200

Address: 15669 Newland #1

Town of: Freedom

School: Yorkshire/pioneer

NYS Tax & Finance School District Code:

733 - Gas well Roll Sect. 1

Parcel Acreage:

Account No. 1016

Bank Code

CNTY 19,991,024 **Estimated State Aid:**

TOWN 101,000

PROPERTY TAXPAYER'S BILL OF RIGHTS

The Total Assessed Value of this property is:

0

The Uniform Percentage of Value used to establish assessments in your municipality was: 100.00 The assessor estimates the Full Market Value of this property as of July 1, 2012 was:

If you feel your assessment is too high, you have the right to seek a reduction in the future. For further information, please talk to your assessor or go to www.cattco.org/real_property. Please note that the period for filing complaints on the above assessment has passed.

Value Tax Purpose Full Value Estimate Value Exemption Exemption Tax Purpose Full Value Estimate

PROPERTY TAX Taxing Purpose	<u>ES</u>	Total Tax Levy	% Change From Prior Year	Taxable Assessed Value or Units	Rates per \$1000 or per Unit	Tax Amount
Taxing Turpose		Total Tax Devy	THOI TCUI		or per eme	<u> 1 da minount</u>
County Tax - 2014		974,852	6.0	0.00	8.311893	0.00
Medicaid		572,071	-1.1	0.00	4.877657	0.00
Town Tax - 2014		470,669	0.5	0.00	4.008312	0.00
Arcade Fire	TOTAL	51,819	8.6	0.00	.610259	0.00
If 65 or over, and the	nis is your prima	ry residence, you may be				
eligible for a Sr. Citizen exemption. You must apply by 3/1.						
For more information	on, call your asso	essor at 716/492-0961				

Property description(s): 0 Mcf

Amount

PENALTY SCHEDULE Penalty/Interest Due By:

Total Due

TOTAL TAXES DUE

\$0.00

Apply For Third Party Notification By: 12/15/2014

CHECK BOX [] AND RETURN ENTIRE BILL FOR RECEIPT

2014 TOWN & COUNTY TAXES RECEIVER'S STUB

Town of: Freedom School:

Yorkshire/pioneer 15669 Newland #1

Pay By:

Bill No. 001340 044200 14.001-1-20.1/1

Bank Code

TOTAL TAXES DUE

\$0.00

Oxford Exploration Co 1000 Denver Club Bldg Denver, CO 80202



* For Fiscal Year 01/01/2014 to 12/31/2014

* Warrant Date 12/11/2013

Bill No. Sequence No.

001341

Page No.

1375 1 of 1

MAKE CHECKS PAYABLE TO:

Freedom Tax Collector 1188 Eagle Street POB 89 Sandusky, NY 14133

716-492-0961 ext 1

TO PAY IN PERSON

1188 Eagle St Mon 9:00AM-1PM Wed 1-4PM (Jan only)

Thurs 1-4PM (Jan only) & 6-9PM

Fri 9:00AM-1PM Sat 9:00AM - Noon

Oxford Exploration Co 1000 Denver Club Bldg Denver, CO 80202

SWIS S/B/L ADDRESS & LEGAL DESCRIPTION & CK DIGIT

14.003-1-3./1 044200

Address: 15668 Meides #1

Town of: Freedom

School: Yorkshire/pioneer

NYS Tax & Finance School District Code:

733 - Gas well Roll Sect. 1

Parcel Acreage: 0.01

Account No.

Bank Code

CNTY 19,991,024 **Estimated State Aid:**

100.00

TOWN 101,000

PROPERTY TAXPAYER'S BILL OF RIGHTS

The Total Assessed Value of this property is:

For more information, call your assessor at 716/492-0961

The Uniform Percentage of Value used to establish assessments in your municipality was:

The assessor estimates the Full Market Value of this property as of July 1, 2012 was:

If you feel your assessment is too high, you have the right to seek a reduction in the future. For further information, please talk to your assessor or go to www.cattco.org/real_property. Please note that the period for filing complaints on the above assessment has passed.

Value Tax Purpose Full Value Estimate Value Exemption Exemption Tax Purpose Full Value Estimate

PROPERTY TAX	<u>ES</u>		% Change From	Taxable Assessed Value or Units	Rates per \$1000	
Taxing Purpose		Total Tax Levy	Prior Year		or per Unit	Tax Amount
County Tax - 2014		974,852	6.0	0.00	8.311893	0.00
Medicaid		572,071	-1.1	0.00	4.877657	0.00
Town Tax - 2014		470,669	0.5	0.00	4.008312	0.00
Arcade Fire	TOTAL	51,819	8.6	0.00	.610259	0.00
If 65 or over, and the	nis is your prima	ry residence, you may be				
eligible for a Sr. Ci	tizen exemption.	You must apply by 3/1.				

Property description(s): 0 Mcf

Amount

PENALTY SCHEDULE Penalty/Interest Due By:

Total Due

TOTAL TAXES DUE

\$0.00

Apply For Third Party Notification By: 12/15/2014

CHECK BOX [] AND RETURN ENTIRE BILL FOR RECEIPT

2014 TOWN & COUNTY TAXES RECEIVER'S STUB

Town of: Freedom School:

Yorkshire/pioneer Property Address: 15668 Meides #1

Pay By:

Bill No. 001341 044200 14.003-1-3./1

Bank Code

TOTAL TAXES DUE

\$0.00

Oxford Exploration Co 1000 Denver Club Bldg Denver, CO 80202



* For Fiscal Year 01/01/2014 to 12/31/2014

* Warrant Date 12/11/2013

Bill No. Sequence No.

001342

Page No.

1376 1 of 1

MAKE CHECKS PAYABLE TO:

Freedom Tax Collector 1188 Eagle Street POB 89 Sandusky, NY 14133

716-492-0961 ext 1

TO PAY IN PERSON

1188 Eagle St Mon 9:00AM-1PM Wed 1-4PM (Jan only)

Thurs 1-4PM (Jan only) & 6-9PM

Fri 9:00AM-1PM

Sat 9:00AM - Noon

Oxford Exploration Co 1000 Denver Club Bldg Denver, CO 80202

SWIS S/B/L ADDRESS & LEGAL DESCRIPTION & CK DIGIT

14.003-1-4./1 044200 Address: 15602 Jones #1 Town of: Freedom

School: Yorkshire/pioneer

NYS Tax & Finance School District Code:

733 - Gas well Roll Sect. 1 0.00

Parcel Acreage: Account No.

Bank Code

CNTY 19,991,024 **Estimated State Aid:** 0

100.00

TOWN 101,000

PROPERTY TAXPAYER'S BILL OF RIGHTS

The Total Assessed Value of this property is:

The Uniform Percentage of Value used to establish assessments in your municipality was: The assessor estimates the Full Market Value of this property as of July 1, 2012 was:

If you feel your assessment is too high, you have the right to seek a reduction in the future. For further information, please talk to your assessor or go to www.cattco.org/real_property. Please note that the period for filing complaints on the above assessment has passed.

Value Tax Purpose Full Value Estimate Value Exemption Exemption Tax Purpose Full Value Estimate

PROPERTY TAX	<u>ES</u>		% Change From	Taxable Assessed Value or Units	Rates per \$1000	
Taxing Purpose		Total Tax Levy	Prior Year	Tunuse Tablessed Value of Chills	or per Unit	Tax Amount
County Tax - 2014		974,852	6.0	0.00	8.311893	0.00
Medicaid		572,071	-1.1	0.00	4.877657	0.00
Town Tax - 2014		470,669	0.5	0.00	4.008312	0.00
Arcade Fire	TOTAL	51,819	8.6	0.00	.610259	0.00
If 65 or over, and the	nis is your prima	ry residence, you may be				
eligible for a Sr. Ci	tizen exemption.	You must apply by 3/1.				
For more information	on, call your ass	essor at 716/492-0961				

Property description(s): 0 Mcf

PENALTY SCHEDULE Penalty/Interest Due By:

Amount

Total Due

TOTAL TAXES DUE

\$0.00

Apply For Third Party Notification By: 12/15/2014

CHECK BOX [] AND RETURN ENTIRE BILL FOR RECEIPT

2014 TOWN & COUNTY TAXES RECEIVER'S STUB

Town of:

School:

Freedom

Yorkshire/pioneer Property Address: 15602 Jones #1

Pay By:

044200 14.003-1-4./1

Bank Code

Bill No.

TOTAL TAXES DUE

\$0.00

001342

Oxford Exploration Co 1000 Denver Club Bldg Denver, CO 80202



* For Fiscal Year 01/01/2014 to 12/31/2014

* Warrant Date 12/11/2013

Bill No. Sequence No.

001343 1377

Page No. 1 of 1

MAKE CHECKS PAYABLE TO:

Freedom Tax Collector 1188 Eagle Street POB 89 Sandusky, NY 14133

716-492-0961 ext 1

TO PAY IN PERSON 1188 Eagle St Mon 9:00AM-1PM

Wed 1-4PM (Jan only)

Thurs 1-4PM (Jan only) & 6-9PM

Fri 9:00AM-1PM Sat 9:00AM - Noon

Stedman Energy Inc. PO Box 1006

Chautaqua, NY 14722

SWIS S/B/L ADDRESS & LEGAL DESCRIPTION & CK DIGIT

5.004-1-29./2 044200 Address: Bixby Hill Rd Town of: Freedom

School: Yorkshire/pioneer

NYS Tax & Finance School District Code:

733 - Gas well Roll Sect. 1 Parcel Acreage: 0.01

0

Tax Purpose

Account No.

Bank Code

CNTY 19,991,024 **Estimated State Aid:**

Value

TOWN 101,000

Full Value Estimate

PROPERTY TAXPAYER'S BILL OF RIGHTS

The Total Assessed Value of this property is:

The Uniform Percentage of Value used to establish assessments in your municipality was: 100.00 The assessor estimates the Full Market Value of this property as of July 1, 2012 was:

Full Value Estimate

If you feel your assessment is too high, you have the right to seek a reduction in the future. For further information, please talk to your assessor or go to www.cattco.org/real_property. Please note that the period for filing complaints

on the above assessment has passed. Value Tax Purpose Exemption

For more information, call your assessor at 716/492-0961

PROPERTY TAXES		% Change From	Taxable Assessed Value or Units	Rates per \$1000	
Taxing Purpose	Total Tax Levy	Prior Year		or per Unit	Tax Amount
County Tax - 2014	974,852	6.0	0.00	8.311893	0.00
Medicaid	572,071	-1.1	0.00	4.877657	0.00
Town Tax - 2014	470,669	0.5	0.00	4.008312	0.00
If 65 or over, and this is your pri	mary residence, you may be				
eligible for a Sr. Citizen exempti	ion. You must apply by 3/1.				

Property description(s): 1823 MCF -2009

31-009-23534

PENALTY SCHEDULE Penalty/Interest Due By:

Amount

Total Due

TOTAL TAXES DUE

Exemption

\$0.00

Apply For Third Party Notification By: 12/15/2014

CHECK BOX [] AND RETURN ENTIRE BILL FOR RECEIPT

2014 TOWN & COUNTY TAXES RECEIVER'S STUB

Freedom School:

Property Address:

Town of:

Yorkshire/pioneer Bixby Hill Rd

Pay By:

044200 5.004-1-29./2

Bank Code

Bill No.

TOTAL TAXES DUE

\$0.00

001343

Stedman Energy Inc. PO Box 1006 Chautaqua, NY 14722



* For Fiscal Year 01/01/2014 to 12/31/2014

* Warrant Date 12/11/2013

Bill No. Sequence No. Page No.

15.50

001344 1378

1 of 1

MAKE CHECKS PAYABLE TO:

Freedom Tax Collector 1188 Eagle Street POB 89 Sandusky, NY 14133

716-492-0961 ext 1

Robinson Melvin J

TO PAY IN PERSON

1188 Eagle St Mon 9:00AM-1PM Wed 1-4PM (Jan only)

Thurs 1-4PM (Jan only) & 6-9PM

Fri 9:00AM-1PM Sat 9:00AM - Noon

6204 Sm 307 Midland, TX 79706 SWIS S/B/L ADDRESS & LEGAL DESCRIPTION & CK DIGIT

044200 6.003-4-41 Address: Bray Rd Town of: Freedom

School: Yorkshire/pioneer

NYS Tax & Finance School District Code:

6,200

6,200

100.00

322 - Rural vac>10 Roll Sect. 1

Parcel Acreage:

Account No.

Bank Code

Estimated State Aid:

CNTY 19,991,024

TOWN 101,000

PROPERTY TAXPAYER'S BILL OF RIGHTS

The Total Assessed Value of this property is:

The Uniform Percentage of Value used to establish assessments in your municipality was: The assessor estimates the Full Market Value of this property as of July 1, 2012 was:

If you feel your assessment is too high, you have the right to seek a reduction in the future. For further information, please talk to your assessor or go to www.cattco.org/real_property. Please note that the period for filing complaints on the above assessment has passed.

For more information, call your assessor at 716/492-0961

Value Tax Purpose Full Value Estimate Value Exemption Exemption Tax Purpose Full Value Estimate 6,200 CO/TOWN/SCH Withdrawal 6,200

PROPERTY TAX	<u>ES</u>		% Change From	Taxable Assessed Value or Units	Rates per \$1000	
Taxing Purpose		Total Tax Levy	Prior Year		or per Unit	Tax Amount
County Tax - 2014		974,852	6.0	0.00	8.311893	0.00
Medicaid		572,071	-1.1	0.00	4.877657	0.00
Town Tax - 2014		470,669	0.5	0.00	4.008312	0.00
Arcade Fire	TOTAL	51,819	8.6	0.00	.610259	0.00
If 65 or over, and the	nis is your prima	ry residence, you may be				
eligible for a Sr. Ci	tizen exemption.	You must apply by 3/1.				

Property description(s): 31/32 06 03

Roadways

Roger Abell Sub Div

PENALTY SCHEDULE Penalty/Interest Due By:

Amount **Total Due**

TOTAL TAXES DUE

\$0.00

Apply For Third Party Notification By: 12/15/2014

CHECK BOX [] AND RETURN ENTIRE BILL FOR RECEIPT

2014 TOWN & COUNTY TAXES RECEIVER'S STUB

Freedom Town of: School:

Yorkshire/pioneer Bray Rd

Pay By:

Bill No. 001344

044200 6.003-4-41

Bank Code

TOTAL TAXES DUE

\$0.00

Robinson Melvin J 6204 Sm 307 Midland, TX 79706



* For Fiscal Year 01/01/2014 to 12/31/2014

* Warrant Date 12/11/2013

Bill No. Sequence No.

0.01

001345 1379

Page No. 1 of 1

MAKE CHECKS PAYABLE TO:

Freedom Tax Collector 1188 Eagle Street POB 89 Sandusky, NY 14133

716-492-0961 ext 1

TO PAY IN PERSON

Wed 1-4PM (Jan only)

Thurs 1-4PM (Jan only) & 6-9PM

1188 Eagle St Mon 9:00AM-1PM

Fri 9:00AM-1PM Sat 9:00AM - Noon

National Fuel

Attn: Real Property Tax Servic

6363 Main St

Williamsville, NY 14221-5887

SWIS S/B/L ADDRESS & LEGAL DESCRIPTION & CK DIGIT

542.000-9914-123.700/288 044200

Address: Special Franchise

Town of: Freedom

School: Yorkshire/pioneer

NYS Tax & Finance School District Code:

200,207

100.00

200,207

861 - Elec & gas Roll Sect. 5

Parcel Acreage:

Account No.

Bank Code

CNTY 19,991,024 **Estimated State Aid:**

TOWN 101,000

PROPERTY TAXPAYER'S BILL OF RIGHTS The Total Assessed Value of this property is:

The Uniform Percentage of Value used to establish assessments in your municipality was: The assessor estimates the Full Market Value of this property as of July 1, 2012 was:

If you feel your assessment is too high, you have the right to seek a reduction in the future. For further information, please talk to your assessor or go to www.cattco.org/real_property. Please note that the period for filing complaints

Total Due

3.565.31

3,600.96

3,636.62

on the above assessment has passed.

Value Tax Purpose Full Value Estimate Value Exemption Exemption Tax Purpose Full Value Estimate

PROPERTY TAXE	E <u>S</u>		% Change From	Taxable Assessed Value or Units	Rates per \$1000	
Taxing Purpose		Total Tax Levy	Prior Year		or per Unit	Tax Amount
County Tax - 2014		974,852	6.0	200,207.00	8.311893	1,664.10
Medicaid		572,071	-1.1	200,207.00	4.877657	976.54
Town Tax - 2014		470,669	0.5	200,207.00	4.008312	802.49
Arcade Fire	TOTAL	51,819	8.6	200,207.00	.610259	122.18
If 65 or over, and thi	is is your prima	ry residence, you may be				
eligible for a Sr. Citi	zen exemption.	You must apply by 3/1.				

Property description(s): Town Of Freedom 1.0000 Pioneer

For more information, call your assessor at 716/492-0961

PENALTY SCHEDULE Penalty/Interest Amount Due By: 01/31/2014 0.00 3,565.31

02/28/2014 3,565.31 35.65 03/31/2014 71.31 3,565.31 TOTAL TAXES DUE

\$3,565.31

001345

\$3,565.31

Bill No.

542.000-9914-123.700/288

TOTAL TAXES DUE

Apply For Third Party Notification By: 12/15/2014

CHECK BOX [] AND RETURN ENTIRE BILL FOR RECEIPT

2014 TOWN & COUNTY TAXES

RECEIVER'S STUB 044200 Pay By: 01/31/2014 0.00 3.565.31 3,565.31

Bank Code 02/28/2014 35.65 3,565.31 3,600.96 03/31/2014 71.31 3,565.31 3,636.62

National Fuel Attn: Real Property Tax Servic 6363 Main St

Town of:

School:

Property Address:

Williamsville, NY 14221-5887

Freedom

Yorkshire/pioneer

Special Franchise



* For Fiscal Year 01/01/2014 to 12/31/2014

* Warrant Date 12/11/2013

Bill No. Sequence No.

0.01

001346 1380

Page No. 1 of 1

MAKE CHECKS PAYABLE TO:

Freedom Tax Collector 1188 Eagle Street POB 89 Sandusky, NY 14133

716-492-0961 ext 1

TO PAY IN PERSON

1188 Eagle St Mon 9:00AM-1PM

Wed 1-4PM (Jan only)

Thurs 1-4PM (Jan only) & 6-9PM

Fri 9:00AM-1PM

Sat 9:00AM - Noon

Niagara Mohawk Power Corp

Real Estate Tax Dept 300 Erie Blvd West Syracuse, NY 13202

SWIS S/B/L ADDRESS & LEGAL DESCRIPTION & CK DIGIT

542.000-9914-132.350/188 044200

Address: Special Franchise

Town of: Freedom

School: Yorkshire/pioneer

NYS Tax & Finance School District Code:

861 - Elec & gas Roll Sect. 5

Parcel Acreage:

Account No.

Bank Code

CNTY 19,991,024 **Estimated State Aid:** 355,739

TOWN 101,000

PROPERTY TAXPAYER'S BILL OF RIGHTS

The Total Assessed Value of this property is:

The Uniform Percentage of Value used to establish assessments in your municipality was: 100.00 The assessor estimates the Full Market Value of this property as of July 1, 2012 was: 355,739

If you feel your assessment is too high, you have the right to seek a reduction in the future. For further information, please talk to your assessor or go to www.cattco.org/real_property. Please note that the period for filing complaints

on the above assessment has passed.

Value Tax Purpose Full Value Estimate Value Exemption Exemption Tax Purpose Full Value Estimate

PROPERTY TAXES			% Change From	Taxable Assessed Value or Units	Rates per \$1000	
Taxing Purpose		Total Tax Levy	Prior Year		or per Unit	Tax Amount
County Tax - 2014		974,852	6.0	355,739.00	8.311893	2,956.86
Medicaid		572,071	-1.1	355,739.00	4.877657	1,735.17
Town Tax - 2014		470,669	0.5	355,739.00	4.008312	1,425.91
Arcade Fire	TOTAL	51,819	8.6	177,870.00	.610259	108.55
Delevan Fire	TOTAL	9,000	0.0	9,669.00	.386094	3.73
If 65 or over, and t	his is your prima	ry residence, you may be				

Property description(s): Town Of Freedom

eligible for a Sr. Citizen exemption. You must apply by 3/1. For more information, call your assessor at 716/492-0961

PENALTY SCHEDULE Penalty/Interest Amount **Total Due** Due By: 01/31/2014 0.00 6,230,22 6,230.22 02/28/2014 62.30 6,230.22 6,292.52 03/31/2014 124.60 6,230.22 6,354.82

1.0000 Pioneer

TOTAL TAXES DUE

124.60

\$6,230.22

\$6,230.22

Apply For Third Party Notification By: 12/15/2014

6,354.82

CHECK BOX [] AND RETURN ENTIRE BILL FOR RECEIPT

Bill No. 001346 2014 TOWN & COUNTY TAXES 542.000-9914-132.350/188 RECEIVER'S STUB 044200 Town of: Freedom **Bank Code** Pay By: 01/31/2014 0.00 6,230,22 6,230,22 School: Yorkshire/pioneer 02/28/2014 62.30 6,230.22 6,292.52 Property Address: TOTAL TAXES DUE Special Franchise

03/31/2014

Niagara Mohawk Power Corp Real Estate Tax Dept 300 Erie Blvd West Syracuse, NY 13202



6,230.22

* For Fiscal Year 01/01/2014 to 12/31/2014

* Warrant Date 12/11/2013

Bill No. Sequence No.

001347

ience No. 1381 Page No. 1 of 1

MAKE CHECKS PAYABLE TO:

Freedom Tax Collector 1188 Eagle Street POB 89 Sandusky, NY 14133 TO PAY IN PERSON

1188 Eagle St Mon 9:00AM-1PM

Wed 1-4PM (Jan only)

Thurs 1-4PM (Jan only) & 6-9PM Fri 9:00AM-1PM

Sat 9:00AM - Noon

716-492-0961 ext 1

Time Warner Tax Dept PO Box 7467

Charlotte, NC 28241-7467

SWIS S/B/L ADDRESS & LEGAL DESCRIPTION & CK DIGIT

044200 542.000-9914-999.984/188

Address: Special Franchise

Town of: Freedom

School: Yorkshire/pioneer

NYS Tax & Finance School District Code:

869 - Television Roll Sect. 5

Parcel Acreage: 0.01

Account No. 0959

Bank Code

Estimated State Aid: CNTY 19,991,024

45,577

100.00

45.577

TOWN 101,000

PROPERTY TAXPAYER'S BILL OF RIGHTS

The Total Assessed Value of this property is:

The **Uniform Percentage of Value** used to establish assessments in your municipality was:

The assessor estimates the **Full Market Value** of this property **as of July 1, 2012 was:**

If you feel your assessment is too high, you have the right to seek a reduction in the future. For further information, please talk to your assessor or go to www.cattco.org/real_property. Please note that the period for filing complaints

on the above assessment has passed.

Exemption Value Tax Purpose Full Value Estimate **Exemption** Value Tax Purpose Full Value Estimate

PROPERTY TAXI	<u>ES</u>	Total Tax Levy	% Change From <u>Prior Year</u>	Taxable Assessed Value or Units	Rates per \$1000 or per Unit	Tax Amount
County Tax - 2014		974,852	6.0	45,577.00	8.311893	378.83
Medicaid		572,071	-1.1	45,577.00	4.877657	222.31
Town Tax - 2014		470,669	0.5	45,577.00	4.008312	182.69
Arcade Fire	TOTAL	51,819	8.6	45,577.00	.610259	27.81
If 65 or over, and th	is is your prima	ry residence, you may be				
eligible for a Sr. Cit	izen exemption.	You must apply by 3/1.				

Property description(s): Town Of Freedom 1.0000 Pioneer

For more information, call your assessor at 716/492-0961

PENALTY SCHEDULE	Penalty/Interest	<u>Amount</u>	Total Due
Due By: 01/31/2014	0.00	811.64	811.64
02/28/2014	8.12	811.64	819.76
03/31/2014	16.23	811.64	827.87

TOTAL TAXES DUE

\$811.64

Apply For Third Party Notification By: 12/15/2014

Taxes paid by _____CA CH

CHECK BOX [] AND RETURN ENTIRE BILL FOR RECEIPT

Bill No. 2014 TOWN & COUNTY TAXES 001347 542.000-9914-999.984/188 RECEIVER'S STUB 044200 Freedom Town of: 811.64 Bank Code Pay By: 01/31/2014 0.00 811.64 School: Yorkshire/pioneer 02/28/2014 8.12 811.64 819.76 Property Address: TOTAL TAXES DUE Special Franchise 827.87 03/31/2014 16.23 811.64 \$811.64

Time Warner Tax Dept PO Box 7467

Charlotte, NC 28241-7467



* For Fiscal Year 01/01/2014 to 12/31/2014

* Warrant Date 12/11/2013

Bill No. Sequence No.

001348 1382

Page No. 1 of 1

MAKE CHECKS PAYABLE TO:

Freedom Tax Collector 1188 Eagle Street POB 89 Sandusky, NY 14133

716-492-0961 ext 1

TO PAY IN PERSON

1188 Eagle St Mon 9:00AM-1PM Wed 1-4PM (Jan only)

Thurs 1-4PM (Jan only) & 6-9PM

Fri 9:00AM-1PM Sat 9:00AM - Noon

Verizon New York Inc PO Box 152206 Irving, TX 75015-2206

SWIS S/B/L ADDRESS & LEGAL DESCRIPTION & CK DIGIT

542.000-9901-631.900/188 044200

Address: Special Franchise

Town of: Freedom School: Cuba-Rush Cent

NYS Tax & Finance School District Code:

2,217

100.00

866 - Telephone Roll Sect. 5

Parcel Acreage: 0.01

Account No.

Bank Code

Estimated State Aid:

CNTY 19,991,024

TOWN 101,000

PROPERTY TAXPAYER'S BILL OF RIGHTS

The Total Assessed Value of this property is:

The Uniform Percentage of Value used to establish assessments in your municipality was:

The assessor estimates the Full Market Value of this property as of July 1, 2012 was: 2,217 If you feel your assessment is too high, you have the right to seek a reduction in the future. For further information, please talk to your assessor or go to www.cattco.org/real_property. Please note that the period for filing complaints

on the above assessment has passed.

Value Tax Purpose Full Value Estimate Value Exemption Exemption Tax Purpose Full Value Estimate

PROPERTY TAXI Taxing Purpose	<u>ES</u>	<u>Total Tax Levy</u>	% Change From <u>Prior Year</u>	Taxable Assessed Value or Units	Rates per \$1000 or per Unit	Tax Amount
County Tax - 2014		974,852	6.0	2,217.00	8.311893	18.43
Medicaid		572,071	-1.1	2,217.00	4.877657	10.81
Town Tax - 2014		470,669	0.5	2,217.00	4.008312	8.89
Arcade Fire	TOTAL	51,819	8.6	1,109.00	.610259	0.68
Delevan Fire	TOTAL	9,000	0.0	998.00	.386094	0.39
Famersville Fire	TOTAL	20,463	15.3	1.00	1.016363	0.00
If 65 or over, and th	is is your prima	ry residence, you may be				
eligible for a Sr. Cit	izen exemption	You must apply by 3/1.				

Property description(s): Town Of Freedom 0.0100 Cuba/rushford

For more information, call your assessor at 716/492-0961

		Total Due	
/2014 0.00 39.20	39.20		
/2014 0.39 39.20	39.59		
/2014 0.78 39.20	39.98		
7/2014 0.39 39.20	39.	59	

TOTAL TAXES DUE

\$39.20

\$39.20

Apply For Third Party Notification By: 12/15/2014

CHECK BOX [] AND RETURN ENTIRE BILL FOR RECEIPT

Bill No. 001348 2014 TOWN & COUNTY TAXES 542.000-9901-631.900/188 RECEIVER'S STUB 044200 Freedom Town of: Pay By: 01/31/2014 Bank Code 0.00 39.20 39.20 School: Cuba-Rush Cent 02/28/2014 0.39 39.20 39.59 Property Address: TOTAL TAXES DUE Special Franchise 03/31/2014 0.78 39.20 39.98

Verizon New York Inc PO Box 152206 Irving, TX 75015-2206



* For Fiscal Year 01/01/2014 to 12/31/2014

* Warrant Date 12/11/2013

Bill No. Sequence No. Page No.

001349

1383 1 of 1

MAKE CHECKS PAYABLE TO:

Freedom Tax Collector 1188 Eagle Street POB 89 Sandusky, NY 14133

716-492-0961 ext 1

TO PAY IN PERSON

1188 Eagle St Mon 9:00AM-1PM Wed 1-4PM (Jan only)

Thurs 1-4PM (Jan only) & 6-9PM

Fri 9:00AM-1PM Sat 9:00AM - Noon

Verizon New York Inc PO Box 152206 Irving, TX 75015-2206

SWIS S/B/L ADDRESS & LEGAL DESCRIPTION & CK DIGIT

542.000-9914-631.900/188 044200

Address: Special Franchise

Town of: Freedom

School: Yorkshire/pioneer

NYS Tax & Finance School District Code:

866 - Telephone Roll Sect. 5

0.01

Parcel Acreage: Account No.

Bank Code

CNTY 19,991,024 **Estimated State Aid:** 219,500

100.00

219,500

TOWN 101,000

PROPERTY TAXPAYER'S BILL OF RIGHTS The Total Assessed Value of this property is:

The Uniform Percentage of Value used to establish assessments in your municipality was: The assessor estimates the Full Market Value of this property as of July 1, 2012 was:

If you feel your assessment is too high, you have the right to seek a reduction in the future. For further information, please talk to your assessor or go to www.cattco.org/real_property. Please note that the period for filing complaints

on the above assessment has passed.

Exemption	Value	Tax Purpose	Full Value Estimate	Exemption	Value	Tax Purpose	Full Value Estimate
Exchiption	v aruc	Tux Turpose	I dii value Estillate	Excliption	v aruc	Tax Turpose	Tull value Estillate

PROPERTY TAX Taxing Purpose	<u>ES</u>	Total Tax Levy	% Change From <u>Prior Year</u>	Taxable Assessed Value or Units	Rates per \$1000 or per Unit	Tax Amount
County Tax - 2014		974,852	6.0	219,500.00	8.311893	1,824.46
Medicaid		572,071	-1.1	219,500.00	4.877657	1,070.65
Town Tax - 2014		470,669	0.5	219,500.00	4.008312	879.82
Arcade Fire	TOTAL	51,819	8.6	109,750.00	.610259	66.98
Delevan Fire	TOTAL	9,000	0.0	98,775.00	.386094	38.14
Famersville Fire	TOTAL	20,463	15.3	110.00	1.016363	0.11
If 65 or over, and th	nis is your prima	ry residence, you may be				
eligible for a Sr. Cit	tizen exemption.	You must apply by 3/1.				

Property description(s): Town Of Freedom 0.9900 Pioneer

For more information, call your assessor at 716/492-0961

Penalty/Interest	<u>Amount</u>	Total Due
0.00	3,880.16	3,880.16
38.80	3,880.16	3,918.96
77.60	3,880.16	3,957.76
	0.00 38.80	0.00 3,880.16 38.80 3,880.16

TOTAL TAXES DUE

\$3,880.16

\$3,880.16

Apply For Third Party Notification By: 12/15/2014

CHECK BOX [] AND RETURN ENTIRE BILL FOR RECEIPT

Bill No. 001349 2014 TOWN & COUNTY TAXES 542.000-9914-631.900/188 RECEIVER'S STUB 044200 Freedom Town of: 3,880.16 Bank Code Pay By: 01/31/2014 0.00 3.880.16 School: Yorkshire/pioneer 02/28/2014 38.80 3,880.16 3,918.96 Property Address: TOTAL TAXES DUE Special Franchise 03/31/2014 77.60 3,880.16 3,957.76

Verizon New York Inc PO Box 152206 Irving, TX 75015-2206



* For Fiscal Year 01/01/2014 to 12/31/2014

* Warrant Date 12/11/2013

Bill No. Sequence No.

001350 1384

Page No. 1 of 1

MAKE CHECKS PAYABLE TO:

Freedom Tax Collector 1188 Eagle Street POB 89 Sandusky, NY 14133

716-492-0961 ext 1

TO PAY IN PERSON

1188 Eagle St Mon 9:00AM-1PM

Wed 1-4PM (Jan only)

Thurs 1-4PM (Jan only) & 6-9PM

Fri 9:00AM-1PM Sat 9:00AM - Noon

National Fuel

Attn: Real Property Tax Servic

6363 Main St

Williamsville, NY 14221-5887

SWIS S/B/L ADDRESS & LEGAL DESCRIPTION & CK DIGIT

5.004-1-31 044200

Address: Bixby Hill Rd Town of: Freedom

School: Yorkshire/pioneer

NYS Tax & Finance School District Code:

2,200

2,200

100.00

380 - Pub Util Vac Roll Sect. 6 50.00 X 75.00

Parcel Dimensions:

Account No.

Bank Code

CNTY 19,991,024 **Estimated State Aid:**

TOWN 101,000

PROPERTY TAXPAYER'S BILL OF RIGHTS

The Total Assessed Value of this property is:

For more information, call your assessor at 716/492-0961

The Uniform Percentage of Value used to establish assessments in your municipality was:

The assessor estimates the Full Market Value of this property as of July 1, 2012 was:

If you feel your assessment is too high, you have the right to seek a reduction in the future. For further information, please talk to your assessor or go to www.cattco.org/real_property. Please note that the period for filing complaints on the above assessment has passed.

Value Tax Purpose Full Value Estimate Value Exemption Exemption Tax Purpose Full Value Estimate

PROPERTY TAXE Taxing Purpose	<u>ES</u>	Total Tax Levy	% Change From <u>Prior Year</u>	Taxable Assessed Value or Units	Rates per \$1000 or per Unit	Tax Amount
County Tax - 2014		974,852	6.0	2,200.00	8.311893	18.29
Medicaid		572,071	-1.1	2,200.00	4.877657	10.73
Town Tax - 2014		470,669	0.5	2,200.00	4.008312	8.82
Delevan Fire	TOTAL	9,000	0.0	2,200.00	.386094	0.85
If 65 or over, and thi	is is your prima	ry residence, you may be				
eligible for a Sr. Citi	izen exemption.	You must apply by 3/1.				

Property description(s): Land Only 1.0000 Pioneer								
PENALTY SCHEDULE	Penalty/Interest	Amount	Total Due	7				
Due By: 01/31/2014	0.00	38.69	38.69	\mathbf{I}				
02/28/2014	0.39	38.69	39.08					
03/31/2014	0.77	38.69	39.46					

TOTAL TAXES DUE

\$38.69

001350

\$38.69

5.004-1-31

Apply For Third Party Notification By: 12/15/2014

Bill No.

Bank Code

044200

TOTAL TAXES DUE

CHECK BOX [] AND RETURN ENTIRE BILL FOR RECEIPT

2014 TOWN & COUNTY TAXES RECEIVER'S STUB Freedom Town of: Pay By: 01/31/2014 0.00 38.69 School: Yorkshire/pioneer

38.69 02/28/2014 0.39 38.69 39.08 03/31/2014 0.77 38.69

39.46 National Fuel Attn: Real Property Tax Servic

Property Address:

6363 Main St

Bixby Hill Rd

Williamsville, NY 14221-5887

* For Fiscal Year 01/01/2014 to 12/31/2014

* Warrant Date 12/11/2013

Bill No. Sequence No.

Page No.

001351

1385 1 of 1

MAKE CHECKS PAYABLE TO:

Freedom Tax Collector 1188 Eagle Street POB 89 Sandusky, NY 14133

716-492-0961 ext 1

TO PAY IN PERSON

Wed 1-4PM (Jan only)

Thurs 1-4PM (Jan only) & 6-9PM

1188 Eagle St Mon 9:00AM-1PM

Fri 9:00AM-1PM Sat 9:00AM - Noon

National Fuel Gas Supply Corp

Attn: Real Property Tax Servic

6363 Main St

Williamsville, NY 14221-5887

SWIS S/B/L ADDRESS & LEGAL DESCRIPTION & CK DIGIT

642.000-9914-123.710/288 044200

Address: Outside Plant Town of: Freedom

Yorkshire/pioneer School:

NYS Tax & Finance School District Code:

120,128

100.00

120,128

883 - Gas Trans Im Roll Sect. 6

0.01

Parcel Acreage: 0660

Account No.

Estimated State Aid:

Bank Code

CNTY 19,991,024

TOWN 101,000

PROPERTY TAXPAYER'S BILL OF RIGHTS

The Total Assessed Value of this property is:

The Uniform Percentage of Value used to establish assessments in your municipality was:

The assessor estimates the Full Market Value of this property as of July 1, 2012 was:

If you feel your assessment is too high, you have the right to seek a reduction in the future. For further information, please talk to your assessor or go to www.cattco.org/real_property. Please note that the period for filing complaints

on the above assessment has passed.

Exemption	Value	Tax Purpose	Full Value Estimate	Exemption	Value	Tax Purpose	Full Value Estimate
Exchiption	v aruc	Tux Turpose	I dii value Estillate	Excliption	v aruc	Tax Turpose	Tull value Estillate

PROPERTY TAXES	<u>S</u>		% Change From	Taxable Assessed Value or Units	Rates per \$1000	
Taxing Purpose		Total Tax Levy	Prior Year		or per Unit	Tax Amount
County Tax - 2014		974,852	6.0	120,128.00	8.311893	998.49
Medicaid		572,071	-1.1	120,128.00	4.877657	585.94
Town Tax - 2014		470,669	0.5	120,128.00	4.008312	481.51
Arcade Fire	TOTAL	51,819	8.6	120,128.00	.610259	73.31
If 65 or over, and this	is your prima	ry residence, you may be				
eligible for a Sr. Citiz	en exemption.	You must apply by 3/1.				
For more information	, call your asse	essor at 716/492-0961				

Property of	description(s): Loc	#88888	1.0000 Pioneer	Gas Trans
PENALT	Y SCHEDULE	Penalty/Interest	Amount	Total Due
Due By:	01/31/2014	0.00	2,139.25	2,139.25
	02/28/2014	21.39	2,139.25	2,160.64
	03/31/2014	42.79	2,139.25	2,182.04

TOTAL TAXES DUE

\$2,139.25

Apply For Third Party Notification By: 12/15/2014

CHECK BOX [] AND RETURN ENTIRE BILL FOR RECEIPT

Bill No. 001351 2014 TOWN & COUNTY TAXES 642.000-9914-123.710/288 RECEIVER'S STUB 044200 Town of: Freedom **Bank Code** Pay By: 01/31/2014 0.00 2.139.25 2.139.25 School: Yorkshire/pioneer 02/28/2014 21.39 2,139.25 2,160.64 Property Address: TOTAL TAXES DUE Outside Plant 03/31/2014 42.79 2,139.25 2,182.04 \$2,139.25

National Fuel Gas Supply Corp Attn: Real Property Tax Servic 6363 Main St Williamsville, NY 14221-5887



* For Fiscal Year 01/01/2014 to 12/31/2014

* Warrant Date 12/11/2013

Bill No. Sequence No.

0.01

001352

Page No.

1386 1 of 1

MAKE CHECKS PAYABLE TO:

Freedom Tax Collector 1188 Eagle Street POB 89 Sandusky, NY 14133

716-492-0961 ext 1

TO PAY IN PERSON

1188 Eagle St Mon 9:00AM-1PM

Wed 1-4PM (Jan only) Thurs 1-4PM (Jan only) & 6-9PM

Fri 9:00AM-1PM

Sat 9:00AM - Noon

Natonal Fuel Gas Dist. Corp. Real Property Tax Dept.

6363 Main St

Williamsville, NY 14221-5887

SWIS S/B/L ADDRESS & LEGAL DESCRIPTION & CK DIGIT

642.000-9914-123.700/288 044200

Address: Outside Plant Town of: Freedom

Yorkshire/pioneer School:

NYS Tax & Finance School District Code:

875 - Elec-fossil Roll Sect. 6

Parcel Acreage: Account No.

Bank Code

CNTY 19,991,024 **Estimated State Aid:**

53,566

TOWN 101,000

PROPERTY TAXPAYER'S BILL OF RIGHTS

The Total Assessed Value of this property is:

The Uniform Percentage of Value used to establish assessments in your municipality was: 100.00 The assessor estimates the Full Market Value of this property as of July 1, 2012 was: 53,566

If you feel your assessment is too high, you have the right to seek a reduction in the future. For further information, please talk to your assessor or go to www.cattco.org/real_property. Please note that the period for filing complaints

on the above assessment has passed.

Exemption	Value	Tax Purpose	Full Value Estimate	<u>Exemption</u>	Value	Tax Purpose	Full Value Estimate
-----------	-------	-------------	---------------------	------------------	-------	-------------	---------------------

PROPERTY TAX	<u>ES</u>		% Change From	Taxable Assessed Value or Units	Rates per \$1000	
Taxing Purpose		Total Tax Levy	Prior Year		or per Unit	Tax Amount
County Tax - 2014		974,852	6.0	53,566.00	8.311893	445.23
Medicaid		572,071	-1.1	53,566.00	4.877657	261.28
Town Tax - 2014		470,669	0.5	53,566.00	4.008312	214.71
Arcade Fire	TOTAL	51,819	8.6	53,566.00	.610259	32.69
If 65 or over, and th	nis is your prima	ry residence, you may be				
eligible for a Sr. Cit	tizen exemption	You must apply by 3/1.				
For more information	on, call your ass	essor at 716/492-0961				

Property description(s): Loc	1.0000 Pioneer	Gas Dist	
PENALTY SCHEDULE	Penalty/Interest	Amount	Total Due
Due By: 01/31/2014	0.00	953.91	953.91
02/28/2014	9.54	953.91	963.45
03/31/2014	19.08	953.91	972.99

TOTAL TAXES DUE

\$953.91

\$953.91

Apply For Third Party Notification By: 12/15/2014

CHECK BOX [] AND RETURN ENTIRE BILL FOR RECEIPT

Bill No. 001352 2014 TOWN & COUNTY TAXES 642.000-9914-123.700/288 RECEIVER'S STUB 044200 Town of: Freedom **Bank Code** Pay By: 01/31/2014 0.00 953.91 953.91 School: Yorkshire/pioneer 02/28/2014 9.54 953.91 963.45 Property Address: Outside Plant TOTAL TAXES DUE 03/31/2014 19.08 953.91 972.99

Natonal Fuel Gas Dist. Corp. Real Property Tax Dept. 6363 Main St Williamsville, NY 14221-5887



* For Fiscal Year 01/01/2014 to 12/31/2014

* Warrant Date 12/11/2013

Bill No. Sequence No.

001353 1387

Page No. 1 of 1

MAKE CHECKS PAYABLE TO:

Freedom Tax Collector 1188 Eagle Street POB 89 Sandusky, NY 14133

716-492-0961 ext 1

TO PAY IN PERSON

1188 Eagle St Mon 9:00AM-1PM

Wed 1-4PM (Jan only)

Thurs 1-4PM (Jan only) & 6-9PM

Fri 9:00AM-1PM Sat 9:00AM - Noon

Niagara Mohawk Power Corp

Real Estate Tax Dept 300 Erie Blvd West Syracuse, NY 13202

SWIS S/B/L ADDRESS & LEGAL DESCRIPTION & CK DIGIT

642.000-9901-132.350/101 044200

Address: Elec Trans Line Town of: Freedom

Cuba-Rush Cent School:

NYS Tax & Finance School District Code:

882 - Elec Trans I Roll Sect. 6

0.01

Parcel Acreage:

Account No.

Estimated State Aid:

Bank Code

CNTY 19,991,024

TOWN 101,000

PROPERTY TAXPAYER'S BILL OF RIGHTS

The Total Assessed Value of this property is:

32.856 The Uniform Percentage of Value used to establish assessments in your municipality was: 100.00 The assessor estimates the Full Market Value of this property as of July 1, 2012 was: 32.856

If you feel your assessment is too high, you have the right to seek a reduction in the future. For further information, please talk to your assessor or go to www.cattco.org/real_property. Please note that the period for filing complaints

on the above assessment has passed.

Exemption	Value	Tax Purpose	Full Value Estimate	Exemption	<u>Value</u>	Tax Purpose	Full Value Estimate

PROPERTY TAXE	<u>S</u>		% Change From	Taxable Assessed Value or Units	Rates per \$1000	
Taxing Purpose		Total Tax Levy	Prior Year	1	or per Unit	Tax Amount
County Tax - 2014		974,852	6.0	32,856.00	8.311893	273.10
Medicaid		572,071	-1.1	32,856.00	4.877657	160.26
Town Tax - 2014		470,669	0.5	32,856.00	4.008312	131.70
Famersville Fire	TOTAL	20,463	15.3	32,856.00	1.016363	33.39
If 65 or over, and this	s is your prima	ry residence, you may be				
eligible for a Sr. Citiz	zen exemption.	. You must apply by 3/1.				
For more information	n, call your ass	essor at 716/492-0961				

Property description(s): Loc #712401 1.0000 Cuba/rushford Rsville Tap #801

PENALTY SCHEDULE	Penalty/Interest	Amount	Total Due	TOTAL TAVES DIE
Due By: 01/31/2014	0.00	598.45	598.45	TOTAL TAXES DUE
02/28/2014	5.98	598.45	604.43	
03/31/2014	11.97	598.45	610.42	

\$598.45

Apply For Third Party Notification By: 12/15/2014

CHECK BOX [] AND RETURN ENTIRE BILL FOR RECEIPT

Bill No. 001353 2014 TOWN & COUNTY TAXES 642.000-9901-132.350/101 RECEIVER'S STUB 044200 Freedom Town of: Pay By: 01/31/2014 Bank Code 0.00 598.45 598.45 School: Cuba-Rush Cent 02/28/2014 5.98 598.45 604.43 Property Address: Elec Trans Line TOTAL TAXES DUE 03/31/2014 11.97 598.45 610.42 \$598.45

Niagara Mohawk Power Corp Real Estate Tax Dept 300 Erie Blvd West Syracuse, NY 13202



* For Fiscal Year 01/01/2014 to 12/31/2014

* Warrant Date 12/11/2013

Bill No. Sequence No.

001354 1388

Page No.

1 of 1

MAKE CHECKS PAYABLE TO:

Freedom Tax Collector 1188 Eagle Street POB 89 Sandusky, NY 14133

716-492-0961 ext 1

TO PAY IN PERSON

1188 Eagle St Mon 9:00AM-1PM

Wed 1-4PM (Jan only)

Thurs 1-4PM (Jan only) & 6-9PM

Fri 9:00AM-1PM Sat 9:00AM - Noon

Niagara Mohawk Power Corp Real Estate Tax Dept

300 Erie Blvd West Syracuse, NY 13202

SWIS S/B/L ADDRESS & LEGAL DESCRIPTION & CK DIGIT

642.000-9901-132.350/188 044200

Address: Outside Plant Town of: Freedom Cuba-Rush Cent School:

NYS Tax & Finance School District Code:

882 - Elec Trans I Roll Sect. 6

0.01

Parcel Acreage: Account No.

Bank Code

CNTY 19,991,024 **Estimated State Aid:**

15.148

TOWN 101,000

PROPERTY TAXPAYER'S BILL OF RIGHTS The Total Assessed Value of this property is:

The Uniform Percentage of Value used to establish assessments in your municipality was:

100.00 The assessor estimates the Full Market Value of this property as of July 1, 2012 was: 15.148

If you feel your assessment is too high, you have the right to seek a reduction in the future. For further information, please talk to your assessor or go to www.cattco.org/real_property. Please note that the period for filing complaints

on the above assessment has passed. Value Tax Purnose

on the above ass	cosment nas passeu.					
Exemption	Value Tax Purpose	Full Value Estimate	Exemption	<u>Value</u>	Tax Purpose	Full Value Estimate

PROPERTY TAXES		% Change From	Taxable Assessed Value or Units	Rates per \$1000	
Taxing Purpose	Total Tax Levy	Prior Year	Tunus Tassessed Value of Chills	or per Unit	Tax Amount
County Tax - 2014	974,852	6.0	15,148.00	8.311893	125.91
Medicaid	572,071	-1.1	15,148.00	4.877657	73.89
Town Tax - 2014	470,669	0.5	15,148.00	4.008312	60.72
Famersville Fire TOTAL	20,463	15.3	15,148.00	1.016363	15.40
If 65 or over, and this is your prima	ary residence, you may be				
eligible for a Sr. Citizen exemption	1. You must apply by 3/1.				
For more information, call your ass	sessor at 716/492-0961				

Property descr	ription(s): Loc	0.0329 Cuba/rushford	Elec Dist	
PENALTY SO	CHEDULE	Penalty/Interest	Amount	Total Due
Due By: 01/3	1/2014	0.00	275.92	275.92
02/2	8/2014	2.76	275.92	278.68
03/3	1/2014	5 52	275 92	281 44

TOTAL TAXES DUE

\$275.92

\$275.92

Apply For Third Party Notification By: 12/15/2014

CHECK BOX [] AND RETURN ENTIRE BILL FOR RECEIPT

Bill No. 2014 TOWN & COUNTY TAXES 001354 642.000-9901-132.350/188 RECEIVER'S STUB 044200 Freedom Town of: 275.92 Bank Code Pay By: 01/31/2014 0.00 275.92 School: Cuba-Rush Cent 02/28/2014 2.76 275.92 278.68 Property Address: Outside Plant TOTAL TAXES DUE 03/31/2014 275.92 281.44 5.52

Niagara Mohawk Power Corp Real Estate Tax Dept 300 Erie Blvd West Syracuse, NY 13202



* For Fiscal Year 01/01/2014 to 12/31/2014

* Warrant Date 12/11/2013

Bill No. Sequence No.

001355

Page No.

1389 1 of 1

MAKE CHECKS PAYABLE TO:

Freedom Tax Collector 1188 Eagle Street POB 89 Sandusky, NY 14133

716-492-0961 ext 1

TO PAY IN PERSON

1188 Eagle St Mon 9:00AM-1PM

Wed 1-4PM (Jan only)

Thurs 1-4PM (Jan only) & 6-9PM

Fri 9:00AM-1PM

Sat 9:00AM - Noon

Niagara Mohawk Power Corp Real Estate Tax Dept

300 Erie Blvd West Syracuse, NY 13202

SWIS S/B/L ADDRESS & LEGAL DESCRIPTION & CK DIGIT

044200 642.000-9914-132.350/100

Address: Elec Trans Line

Town of: Freedom

School: Yorkshire/pioneer

NYS Tax & Finance School District Code:

874 - Elec-hydro Roll Sect. 6

Parcel Acreage: 0.01

Account No. 0664

Bank Code

Estimated State Aid: CNTY 19,991,024

198.354

100.00

198.354

TOWN 101,000

PROPERTY TAXPAYER'S BILL OF RIGHTS

The Total Assessed Value of this property is:

The Uniform Percentage of Value used to establish assessments in your municipality was:

The assessor estimates the Full Market Value of this property as of July 1, 2012 was:

If you feel your assessment is too high, you have the right to seek a reduction in the future. For further information, please talk to your assessor or go to www.cattco.org/real_property. Please note that the period for filing complaints

on the above assessment has passed.

eligible for a Sr. Citizen exemption. You must apply by 3/1. For more information, call your assessor at 716/492-0961

<u>Exemption</u> <u>Value Tax Purpose</u> <u>Full Value Estimate</u> <u>Exemption</u> <u>Value Tax Purpose</u> <u>Full Value Estimate</u>

PROPERTY TAXE Taxing Purpose	<u>S</u>	Total Tax Levy	% Change From <u>Prior Year</u>	Taxable Assessed Value or Units	Rates per \$1000 or per Unit	Tax Amount
County Tax - 2014		974,852	6.0	198,354.00	8.311893	1,648.70
Medicaid		572,071	-1.1	198,354.00	4.877657	967.50
Town Tax - 2014		470,669	0.5	198,354.00	4.008312	795.06
Delevan Fire	TOTAL	9,000	0.0	198,354.00	.386094	76.58
If 65 or over, and this	s is your prima	ry residence, you may be				

Property description(s): Loc #712390 1.0000 Pioneer Delevan-Machias #801

PENALTY SCHEDULE	Penalty/Interest	Amount	Total Due	TOTAL TAXES DIE
Due By: 01/31/2014	0.00	3,487.84	3,487.84	TOTAL TAXES DUE
02/28/2014	34.88	3,487.84	3,522.72	
03/31/2014	69.76	3,487.84	3,557.60	

\$3,487.84

Apply For Third Party Notification By: 12/15/2014

Taxes paid by _____CA CH

CHECK BOX [] AND RETURN ENTIRE BILL FOR RECEIPT

Bill No. 001355 2014 TOWN & COUNTY TAXES 642.000-9914-132.350/100 RECEIVER'S STUB 044200 Town of: Freedom Pay By: 01/31/2014 Bank Code 0.00 3,487.84 3,487.84 School: Yorkshire/pioneer 02/28/2014 34.88 3,487.84 3,522.72 Property Address: Elec Trans Line TOTAL TAXES DUE 03/31/2014 69.76 3,487.84 3,557.60 \$3,487.84

Niagara Mohawk Power Corp Real Estate Tax Dept 300 Erie Blvd West Syracuse, NY 13202



* For Fiscal Year 01/01/2014 to 12/31/2014

* Warrant Date 12/11/2013

Bill No. Sequence No.

001356 1390

Page No.

1 of 1

MAKE CHECKS PAYABLE TO:

Freedom Tax Collector 1188 Eagle Street POB 89 Sandusky, NY 14133

716-492-0961 ext 1

TO PAY IN PERSON

1188 Eagle St Mon 9:00AM-1PM

Wed 1-4PM (Jan only)

Thurs 1-4PM (Jan only) & 6-9PM

Fri 9:00AM-1PM Sat 9:00AM - Noon

Niagara Mohawk Power Corp

Real Estate Tax Dept 300 Erie Blvd West Syracuse, NY 13202

SWIS S/B/L ADDRESS & LEGAL DESCRIPTION & CK DIGIT

642.000-9914-132.350/188 044200

Address: Op & Transformers

Town of: Freedom

School: Yorkshire/pioneer

NYS Tax & Finance School District Code:

882 - Elec Trans I Roll Sect. 6

Parcel Acreage: Account No.

0.01

Bank Code

445,272

100.00

Estimated State Aid:

CNTY 19,991,024

TOWN 101,000

PROPERTY TAXPAYER'S BILL OF RIGHTS

The Total Assessed Value of this property is:

The Uniform Percentage of Value used to establish assessments in your municipality was:

The assessor estimates the Full Market Value of this property as of July 1, 2012 was:

445,272

If you feel your assessment is too high, you have the right to seek a reduction in the future. For further information, please talk to your assessor or go to www.cattco.org/real_property. Please note that the period for filing complaints

on the above assessment has passed.

Value Tax Purpose Full Value Estimate Value Exemption Exemption Tax Purpose Full Value Estimate

PROPERTY TAX	ES		% Change From	Taxable Assessed Value or Units	Rates per \$1000	
Taxing Purpose		Total Tax Levy	Prior Year	Turusie Tissesseu Vulue of Cliffs	or per Unit	Tax Amount
County Tax - 2014		974,852	6.0	445,272.00	8.311893	3,701.05
Medicaid		572,071	-1.1	445,272.00	4.877657	2,171.88
Town Tax - 2014		470,669	0.5	445,272.00	4.008312	1,784.79
Arcade Fire	TOTAL	51,819	8.6	59,266.00	.610259	36.17
Delevan Fire	TOTAL	9,000	0.0	337,249.00	.386094	130.21
Famersville Fire	TOTAL	20,463	15.3	48,757.00	1.016363	49.55
If 65 or over, and th	is is your prima	ry residence, you may be				

Property description(s): Loc #888888 & 714276

eligible for a Sr. Citizen exemption. You must apply by 3/1. For more information, call your assessor at 716/492-0961

0.9671 Pioneer

Elec Dist & Spen-Hal Subs

PENALTY SCHEDULE Penalty/Interest Due By: 01/31/2014 0.00 02/28/2014 78.74 03/31/2014 157.47

Amount 7,873.65 7,873.65 7,873.65 **Total Due** TOTAL TAXES DUE 7.873.65 7,952.39 8,031.12

\$7,873.65

Apply For Third Party Notification By: 12/15/2014

Yorkshire/pioneer

Op & Transformers

CHECK BOX [] AND RETURN ENTIRE BILL FOR RECEIPT

2014 TOWN & COUNTY TAXES RECEIVER'S STUB Freedom

Pay By: 01/31/2014 0.00 7.873.65 02/28/2014 78.74 7,873.65 03/31/2014 157.47 7,873.65

7.873.65 7,952.39 8,031.12

044200

642.000-9914-132.350/188

001356

Bank Code

Bill No.

TOTAL TAXES DUE \$7,873.65

Niagara Mohawk Power Corp Real Estate Tax Dept 300 Erie Blvd West Syracuse, NY 13202

Town of:

School:



* For Fiscal Year 01/01/2014 to 12/31/2014

* Warrant Date 12/11/2013

Bill No. Sequence No.

001357

Page No.

1391 1 of 1

MAKE CHECKS PAYABLE TO:

Freedom Tax Collector 1188 Eagle Street POB 89 Sandusky, NY 14133

716-492-0961 ext 1

TO PAY IN PERSON

1188 Eagle St Mon 9:00AM-1PM Wed 1-4PM (Jan only)

Thurs 1-4PM (Jan only) & 6-9PM

Fri 9:00AM-1PM Sat 9:00AM - Noon

Rochester & Southern Rr Genesee & Wyoming, Inc. 200 Meridian Center Ste 3 Rochester, NY 14618

SWIS S/B/L ADDRESS & LEGAL DESCRIPTION & CK DIGIT

044200 14.004-1-32

Address: Rte 98 Town of: Freedom

Yorkshire/pioneer School:

NYS Tax & Finance School District Code:

46,400

100.00

46,400

843 - Non-ceil. rr Roll Sect. 6

Parcel Acreage:

Account No. 0665

Bank Code

CNTY 19,991,024 **Estimated State Aid:**

61.77

TOWN 101,000

PROPERTY TAXPAYER'S BILL OF RIGHTS

The Total Assessed Value of this property is:

The Uniform Percentage of Value used to establish assessments in your municipality was: The assessor estimates the Full Market Value of this property as of July 1, 2012 was:

If you feel your assessment is too high, you have the right to seek a reduction in the future. For further information, please talk to your assessor or go to www.cattco.org/real_property. Please note that the period for filing complaints

on the above assessment has passed.

Exemption	Value	Tax Purpose	Full Value Estimate	Exemption	Value	Tax Purpose	Full Value Estimate
Exchiption	v aruc	Tux Turpose	I dii value Estillate	Excliption	v aruc	Tax Turpose	Tull value Estillate

PROPERTY TAXI Taxing Purpose	<u>ES</u>	Total Tax Levy	% Change From Prior Year	Taxable Assessed Value or Units	Rates per \$1000 or per Unit	Tax Amount
				45 400 00	· · · · · · · · · · · · · · · · · · ·	
County Tax - 2014		974,852	6.0	46,400.00	8.311893	385.67
Medicaid		572,071	-1.1	46,400.00	4.877657	226.32
Town Tax - 2014		470,669	0.5	46,400.00	4.008312	185.99
Arcade Fire	TOTAL	51,819	8.6	15,312.00	.610259	9.34
Delevan Fire	TOTAL	9,000	0.0	15,312.00	.386094	5.91
Famersville Fire	TOTAL	20,463	15.3	15,776.00	1.016363	16.03
If 65 or over, and the	is is your prima	ary residence, you may be				
eligible for a Sr. Citi	izen exemption	. You must apply by 3/1.				
For more informatio	n, call your ass	sessor at 716/492-0961				

Property description(s): Lan	nd Only 1.00	000 Pioneer	Eiling Railroad	
PENALTY SCHEDULE	Penalty/Interest	Amount	Total Due	
Due By: 01/31/2014	0.00	829.26	829.26	
02/28/2014	8.29	829.26	837.55	
03/31/2014	16.59	829.26	845.85	

TOTAL TAXES DUE

\$829.26

Apply For Third Party Notification By: 12/15/2014

CHECK BOX [] AND RETURN ENTIRE BILL FOR RECEIPT

Bill No. 001357 2014 TOWN & COUNTY TAXES 044200 14.004-1-32 RECEIVER'S STUB Town of: Freedom Pay By: 01/31/2014 **Bank Code** 0.00 829.26 829.26 School: Yorkshire/pioneer 02/28/2014 8.29 829.26 837.55 Property Address: Rte 98 TOTAL TAXES DUE 03/31/2014 829.26 845.85 16.59 \$829.26

Rochester & Southern Rr Genesee & Wyoming, Inc. 200 Meridian Center Ste 3 Rochester, NY 14618



* For Fiscal Year 01/01/2014 to 12/31/2014

* Warrant Date 12/11/2013

Bill No. Sequence No.

001358

Page No.

1392 1 of 1

MAKE CHECKS PAYABLE TO:

Freedom Tax Collector 1188 Eagle Street POB 89 Sandusky, NY 14133

716-492-0961 ext 1

TO PAY IN PERSON

1188 Eagle St Mon 9:00AM-1PM Wed 1-4PM (Jan only)

Thurs 1-4PM (Jan only) & 6-9PM

Fri 9:00AM-1PM Sat 9:00AM - Noon

Rochester & Southern Rr Genesee & Wyoming, Inc. 200 Meridian Ctr Ste 3 Rochester, NY 14618

SWIS S/B/L ADDRESS & LEGAL DESCRIPTION & CK DIGIT

22.002-2-25 044200 Address: Rte 98 Town of: Freedom

School: Yorkshire/pioneer

NYS Tax & Finance School District Code:

842 - Ceiling rr Roll Sect. 6

Parcel Acreage: 20.20

Account No.

Bank Code

CNTY 19,991,024 **Estimated State Aid:**

21,600

TOWN 101,000

The Total Assessed Value of this property is:

The Uniform Percentage of Value used to establish assessments in your municipality was: 100.00 The assessor estimates the Full Market Value of this property as of July 1, 2012 was: 21,600

If you feel your assessment is too high, you have the right to seek a reduction in the future. For further information, please talk to your assessor or go to www.cattco.org/real_property. Please note that the period for filing complaints on the above assessment has passed.

For more information, call your assessor at 716/492-0961

PROPERTY TAXPAYER'S BILL OF RIGHTS

Value Tax Purpose Full Value Estimate Value Exemption Exemption Tax Purpose Full Value Estimate

PROPERTY TAXE Taxing Purpose	<u>ES</u>	Total Tax Levy	% Change From <u>Prior Year</u>	Taxable Assessed Value or Units	Rates per \$1000 or per Unit	Tax Amount
County Tax - 2014		974,852	6.0	21,600.00	8.311893	179.54
Medicaid		572,071	-1.1	21,600.00	4.877657	105.36
Town Tax - 2014		470,669	0.5	21,600.00	4.008312	86.58
Delevan Fire	TOTAL	9,000	0.0	21,600.00	.386094	8.34
If 65 or over, and the	is is your prima	ry residence, you may be				
eligible for a Sr. Citi	izen exemption.	You must apply by 3/1.				

Property description(s): Lan	d Only 1.0	000 Pioneer	Non-Ceiling Rail	road	
PENALTY SCHEDULE	Penalty/Interest	Amount	Total Due	TOTAL TAVECDUE	¢270.02
Due By: 01/31/2014	0.00	379.82	379.82	TOTAL TAXES DUE	\$379.82
02/28/2014	3.80	379.82	383.62		
03/31/2014	7.60	379.82	387.42		

Apply For Third Party Notification By: 12/15/2014

CHECK BOX [] AND RETURN ENTIRE BILL FOR RECEIPT

Bill No. 001358 2014 TOWN & COUNTY TAXES 044200 RECEIVER'S STUB 22.002-2-25 Town of: Freedom Pay By: 01/31/2014 Bank Code 0.00 379.82 379.82 School: Yorkshire/pioneer 02/28/2014 3.80 379.82 383.62 Property Address: TOTAL TAXES DUE Rte 98 03/31/2014 7.60 379.82 387.42 \$379.82

Rochester & Southern Rr Genesee & Wyoming, Inc. 200 Meridian Ctr Ste 3 Rochester, NY 14618



* For Fiscal Year 01/01/2014 to 12/31/2014

* Warrant Date 12/11/2013

Bill No. Sequence No.

001359

Page No.

1393 1 of 1

MAKE CHECKS PAYABLE TO:

Freedom Tax Collector 1188 Eagle Street POB 89 Sandusky, NY 14133

716-492-0961 ext 1

TO PAY IN PERSON

1188 Eagle St Mon 9:00AM-1PM Wed 1-4PM (Jan only)

Thurs 1-4PM (Jan only) & 6-9PM

Fri 9:00AM-1PM Sat 9:00AM - Noon

Verizon New York Inc PO Box 152206 Irving, TX 75015-2206

SWIS S/B/L ADDRESS & LEGAL DESCRIPTION & CK DIGIT

642.000-9914-631.900/188 044200

Address: 11642 Bixby Hill Rd

Town of: Freedom

Yorkshire/pioneer School:

NYS Tax & Finance School District Code:

155.079

100.00

155,079

836 - Telecom. eq. Roll Sect. 6

Parcel Acreage: Account No.

0.01

Bank Code

CNTY 19,991,024 **Estimated State Aid:**

TOWN 101,000

PROPERTY TAXPAYER'S BILL OF RIGHTS

The Total Assessed Value of this property is:

For more information, call your assessor at 716/492-0961

The Uniform Percentage of Value used to establish assessments in your municipality was: The assessor estimates the Full Market Value of this property as of July 1, 2012 was:

If you feel your assessment is too high, you have the right to seek a reduction in the future. For further information, please talk to your assessor or go to www.cattco.org/real_property. Please note that the period for filing complaints on the above assessment has passed.

Value Tax Purpose Full Value Estimate Value Full Value Estimate Exemption Exemption Tax Purpose

PROPERTY TAX	<u>ES</u>		% Change From	Taxable Assessed Value or Units	Rates per \$1000	
Taxing Purpose		Total Tax Levy	Prior Year		or per Unit	Tax Amount
County Tax - 2014		974,852	6.0	155,079.00	8.311893	1,289.00
Medicaid		572,071	-1.1	155,079.00	4.877657	756.42
Town Tax - 2014		470,669	0.5	155,079.00	4.008312	621.61
Arcade Fire	TOTAL	51,819	8.6	77,540.00	.610259	47.32
Delevan Fire	TOTAL	9,000	0.0	77,540.00	.386094	29.94
If 65 or over, and the	nis is your prima	ry residence, you may be				
eligible for a Sr. Ci	tizen exemption.	You must apply by 3/1.				

Property description(s): Loc #888888 1.0000 Pioneer Poles, Wire, Cable, Etc

PENALTY SCHEDULE	Penalty/Interest	<u>Amount</u>	Total Due	TOTAL TAVEC DIE
Due By: 01/31/2014	0.00	2,744.29	2,744.29	TOTAL TAXES DUE
02/28/2014	27.44	2,744.29	2,771.73	
03/31/2014	54.89	2,744.29	2,799.18	

\$2,744.29

001250

Bill No

Apply For Third Party Notification By: 12/15/2014

CHECK BOX [] AND RETURN ENTIRE BILL FOR RECEIPT

		2014 TOWN &	COUNTY IA	AALS		DIII 140. 001339
Town of:	Freedom	RECEIVER'	S STUB		044200	642.000-9914-631.900/188
School:	Yorkshire/pioneer	Pay By: 01/31/2014	0.00	2,744.29	2,744.29	Bank Code
Property Address:	11642 Bixby Hill Rd	02/28/2014	27.44	2,744.29	2,771.73	TOTAL TAXES DUE
1 7	,	03/31/2014	54.89	2,744.29	2,799.18	\$2.744.29

2014 TOWN & COUNTY TAVES

Verizon New York Inc PO Box 152206 Irving, TX 75015-2206



* For Fiscal Year 01/01/2014 to 12/31/2014

* Warrant Date 12/11/2013

Bill No. Sequence No.

0.10

001360

Page No.

1394 1 of 1

MAKE CHECKS PAYABLE TO:

Freedom Tax Collector 1188 Eagle Street POB 89 Sandusky, NY 14133

716-492-0961 ext 1

TO PAY IN PERSON

1188 Eagle St Mon 9:00AM-1PM Wed 1-4PM (Jan only)

Thurs 1-4PM (Jan only) & 6-9PM

Fri 9:00AM-1PM Sat 9:00AM - Noon

Verizon Wireless Phillippi Keith PO Box 2549 Addison, TX 75001

SWIS S/B/L ADDRESS & LEGAL DESCRIPTION & CK DIGIT

14.003-1-8.1/1 044200

Address: 10966 Galen Hill Rd

Town of: Freedom

School: Yorkshire/pioneer

NYS Tax & Finance School District Code:

342,000

100.00

342,000

837 - Cell Tower Roll Sect. 6

Parcel Acreage: Account No.

Bank Code

Estimated State Aid:

CNTY 19,991,024

TOWN 101,000

PROPERTY TAXPAYER'S BILL OF RIGHTS

The Total Assessed Value of this property is:

The Uniform Percentage of Value used to establish assessments in your municipality was:

The assessor estimates the Full Market Value of this property as of July 1, 2012 was:

If you feel your assessment is too high, you have the right to seek a reduction in the future. For further information, please talk to your assessor or go to www.cattco.org/real_property. Please note that the period for filing complaints

on the above assessment has passed.

For more information, call your assessor at 716/492-0961

Value Tax Purpose Full Value Estimate Value Exemption Exemption Tax Purpose Full Value Estimate

PROPERTY TAXES Taxing Purpose	Total Tax Levy	% Change From <u>Prior Year</u>	Taxable Assessed Value or Units	Rates per \$1000 or per Unit	Tax Amount
County Tax - 2014	974,852	6.0	342,000.00	8.311893	2,842.67
Medicaid	572,071	-1.1	342,000.00	4.877657	1,668.16
Town Tax - 2014	470,669	0.5	342,000.00	4.008312	1,370.84
Famersville Fire TOTAL	20,463	15.3	342,000.00	1.016363	347.60
If 65 or over, and this is your prim	ary residence, you may be				
eligible for a Sr. Citizen exemption	n. You must apply by 3/1.				

PENALTY SCHEDULE	Penalty/Interest	Amount	Total Due	TOTAL TAXES DUE
Due By: 01/31/2014	0.00	6,229.27	6,229.27	TOTAL TAXES DUE
02/28/2014	62.29	6,229.27	6,291.56	
03/31/2014	124 59	6 229 27	6 353 86	

\$6,229.27

Apply For Third Party Notification By: 12/15/2014

Freedom

Yorkshire/pioneer

10966 Galen Hill Rd

CHECK BOX [] AND RETURN ENTIRE BILL FOR RECEIPT

2014 TOWN & COUNTY TAXES RECEIVER'S STUB

Pay By: 01/31/2014 02/28/2014 03/31/2014

0.00 6,229,27 62.29 6,229.27 124.59 6,229.27

6,229,27 6,291.56 6,353.86

Bill No. 001360 044200 14.003-1-8.1/1

Bank Code

TOTAL TAXES DUE

\$6,229.27

Verizon Wireless Phillippi Keith PO Box 2549 Addison, TX 75001

Town of:

School:



* For Fiscal Year 01/01/2014 to 12/31/2014

* Warrant Date 12/11/2013

Bill No. Sequence No. Page No.

001361 1395

1 of 1

MAKE CHECKS PAYABLE TO:

Freedom Tax Collector 1188 Eagle Street POB 89 Sandusky, NY 14133

716-492-0961 ext 1

TO PAY IN PERSON

1188 Eagle St Mon 9:00AM-1PM Wed 1-4PM (Jan only)

Thurs 1-4PM (Jan only) & 6-9PM

Fri 9:00AM-1PM Sat 9:00AM - Noon

Village Of Arcade 17 Church St Arcade, NY 14009

SWIS S/B/L ADDRESS & LEGAL DESCRIPTION & CK DIGIT

044200 5.004-1-12

Address: Bixby Hill Rd (Off)

Town of: Freedom

School: Yorkshire/pioneer

NYS Tax & Finance School District Code:

117,350

100.00

822 - Water supply Roll Sect. 6

1.62

Parcel Acreage: Account No.

Bank Code

Estimated State Aid:

CNTY 19,991,024

TOWN 101,000

PROPERTY TAXPAYER'S BILL OF RIGHTS

The Total Assessed Value of this property is:

The Uniform Percentage of Value used to establish assessments in your municipality was: The assessor estimates the Full Market Value of this property as of July 1, 2012 was:

117,350 If you feel your assessment is too high, you have the right to seek a reduction in the future. For further information, please talk to your assessor or go to www.cattco.org/real_property. Please note that the period for filing complaints

on the above assessment has passed.

For more information, call your assessor at 716/492-0961

Value Tax Purpose Full Value Estimate Value Exemption Exemption Tax Purpose Full Value Estimate

PROPERTY TAXES <u>Taxing Purpose</u>	Total Tax Levy	% Change From <u>Prior Year</u>	Taxable Assessed Value or Units	Rates per \$1000 or per Unit	Tax Amount
County Tax - 2014	974,852	6.0	117,350.00	8.311893	975.40
Medicaid	572,071	-1.1	117,350.00	4.877657	572.39
Town Tax - 2014	470,669	0.5	117,350.00	4.008312	470.38
Arcade Fire TOTA	L 51,819	8.6	117,350.00	.610259	71.61
If 65 or over, and this is your	primary residence, you may be				
eligible for a Sr. Citizen exem	ption. You must apply by 3/1.				

Property description(s): Loc #Unknown			1.0000 Pioneer	Water Tower	
PENALT	Y SCHEDULE	Penalty/Interest	Amount	Total Due	
Due By:	01/31/2014	0.00	2,089.78	2,089.78	
	02/28/2014	20.90	2,089.78	2,110.68	
	03/31/2014	41.80	2,089.78	2,131.58	

TOTAL TAXES DUE

\$2,089.78

001361

\$2,089.78

5.004-1-12

Bill No.

Bank Code

044200

TOTAL TAXES DUE

Apply For Third Party Notification By: 12/15/2014

Bixby Hill Rd (Off)

CHECK BOX [] AND RETURN ENTIRE BILL FOR RECEIPT

2014 TOWN & COUNTY TAXES RECEIVER'S STUB Freedom Town of: Pay By: 01/31/2014 0.00 2,089,78 School: Yorkshire/pioneer

2.089.78 02/28/2014 20.90 2,089.78 2,110.68 03/31/2014 41.80 2,089.78 2,131.58

Village Of Arcade 17 Church St Arcade, NY 14009



* For Fiscal Year 01/01/2014 to 12/31/2014

* Warrant Date 12/11/2013

Bill No. Sequence No.

001362 1396

Page No.

1 of 1

MAKE CHECKS PAYABLE TO:

Freedom Tax Collector 1188 Eagle Street POB 89 Sandusky, NY 14133

716-492-0961 ext 1

TO PAY IN PERSON

1188 Eagle St Mon 9:00AM-1PM

Wed 1-4PM (Jan only)

Thurs 1-4PM (Jan only) & 6-9PM

Fri 9:00AM-1PM Sat 9:00AM - Noon

Village Of Arcade 17 Church St Arcade, NY 14009 SWIS S/B/L ADDRESS & LEGAL DESCRIPTION & CK DIGIT

044200 6.003-5-6

Address:

Town of: Freedom

School: Yorkshire/pioneer

NYS Tax & Finance School District Code:

822 - Water supply Roll Sect. 6 Parcel Acreage: 2.95

30,400

100.00

30,400

Account No.

Estimated State Aid:

Bank Code

CNTY 19,991,024

TOWN 101,000

PROPERTY TAXPAYER'S BILL OF RIGHTS

The Total Assessed Value of this property is:

For more information, call your assessor at 716/492-0961

The Uniform Percentage of Value used to establish assessments in your municipality was:

The assessor estimates the Full Market Value of this property as of July 1, 2012 was:

If you feel your assessment is too high, you have the right to seek a reduction in the future. For further information,

please talk to your assessor or go to www.cattco.org/real_property. Please note that the period for filing complaints on the above assessment has passed.

Value Tax Purpose Full Value Estimate Value Exemption Exemption Tax Purpose Full Value Estimate

PROPERTY TAX	<u>ES</u>		% Change From	Taxable Assessed Value or Units	Rates per \$1000	
Taxing Purpose		Total Tax Levy	Prior Year		or per Unit	Tax Amount
County Tax - 2014		974,852	6.0	30,400.00	8.311893	252.68
Medicaid		572,071	-1.1	30,400.00	4.877657	148.28
Town Tax - 2014		470,669	0.5	30,400.00	4.008312	121.85
Arcade Fire	TOTAL	51,819	8.6	30,400.00	.610259	18.55
If 65 or over, and th	nis is your prima	ry residence, you may be				
eligible for a Sr. Cit	tizen exemption	You must apply by 3/1.				

Property description(s): Loc	#Unknown	1.0000 Pioneer	Elec Sub & W	ater Dist Pl	
PENALTY SCHEDULE	Penalty/Interest	Amount	Total Due	TOTAL TAYES DIE	¢5/11/2/
Due By: 01/31/2014	0.00	541.36	541.36	TOTAL TAXES DUE	\$541.36
02/28/2014	5.41	541.36	546.77		
03/31/2014	10.83	541.36	552.19		

Apply For Third Party Notification By: 12/15/2014

CHECK BOX [] AND RETURN ENTIRE BILL FOR RECEIPT

Bill No. 001362 2014 TOWN & COUNTY TAXES RECEIVER'S STUB 044200 6.003-5-6 Town of: Freedom Pay By: 01/31/2014 **Bank Code** 0.00 541.36 541.36 School: Yorkshire/pioneer 02/28/2014 5.41 541.36 546.77 Property Address: TOTAL TAXES DUE 03/31/2014 10.83 541.36 552.19 \$541.36

Village Of Arcade 17 Church St Arcade, NY 14009



* For Fiscal Year 01/01/2014 to 12/31/2014

* Warrant Date 12/11/2013

Bill No. Sequence No.

001363 1397

ience No. 1397 Page No. 1 of 1

MAKE CHECKS PAYABLE TO:

Freedom Tax Collector 1188 Eagle Street POB 89 Sandusky, NY 14133

716-492-0961 ext 1

TO PAY IN PERSON

1188 Eagle St Mon 9:00AM-1PM

Wed 1-4PM (Jan only)

Thurs 1-4PM (Jan only) & 6-9PM

Fri 9:00AM-1PM Sat 9:00AM - Noon

Village Of Arcade 17 Church St Arcade, NY 14009

SWIS S/B/L ADDRESS & LEGAL DESCRIPTION & CK DIGIT

044200 14.001-2-5

Address: 11504 Mutton Hollow Rd

Town of: Freedom

School: Yorkshire/pioneer

NYS Tax & Finance School District Code:

302,600

100.00

822 - Water supply Roll Sect. 6

Parcel Acreage:

20.75

Account No. 1002

Bank Code

Estimated State Aid:

CNTY 19,991,024

TOWN 101,000

PROPERTY TAXPAYER'S BILL OF RIGHTS

The Total Assessed Value of this property is:

The **Uniform Percentage of Value** used to establish assessments in your municipality was: The assessor estimates the **Full Market Value** of this property **as of July 1, 2012 was:**

The assessor estimates the **Full Market Value** of this property **as of July 1, 2012 was:**302,600

If you feel your assessment is too high, you have the right to seek a reduction in the future. For further information, please talk to your assessor or go to www.cattco.org/real_property. Please note that the period for filing complaints

on the above assessment has passed.

For more information, call your assessor at 716/492-0961

Exemption Value Tax Purpose Full Value Estimate Exemption Value Tax Purpose Full Value Estimate

PROPERTY TAXE	<u> </u>		% Change From	Taxable Assessed Value or Units	Rates per \$1000	
Taxing Purpose		Total Tax Levy	Prior Year		<u>or per Unit</u>	Tax Amount
County Tax - 2014		974,852	6.0	302,600.00	8.311893	2,515.18
Medicaid		572,071	-1.1	302,600.00	4.877657	1,475.98
Town Tax - 2014		470,669	0.5	302,600.00	4.008312	1,212.92
Arcade Fire	TOTAL	51,819	8.6	302,600.00	.610259	184.66
If 65 or over, and thi	s is your prima	ry residence, you may be				
eligible for a Sr. Citi	zen exemption.	You must apply by 3/1.				

Property description(s): Loc #Unknown 1.0000 Pioneer Power Plant & Water Dist PENALTY SCHEDULE Penalty/Interest Amount Total Due By: 01/31/2014 0.00 5,388.74 TOT

5,388.74

5,388.74

TOTAL TAXES DUE

\$5,388.74

Apply For Third Party Notification By: 12/15/2014

Freedom

Yorkshire/pioneer

11504 Mutton Hollow Rd

53.89

107.77

Taxes paid by _____CA CH

CHECK BOX [] AND RETURN ENTIRE BILL FOR RECEIPT

2014 TOWN & COUNTY TAXES RECEIVER'S STUB

03/31/2014

5,442.63

5,496.51

RECEIVER'S STUB

Pay By: 01/31/2014 0.00 5,388.74
02/28/2014 53.89 5.388.74

107.77

5,388.74 5,442.63 5,496.51

Bill No. 001363 044200 14.001-2-5

Bank Code

TOTAL TAXES DUE

\$5,388.74

Village Of Arcade 17 Church St Arcade, NY 14009

Property Address:

Town of:

School:

02/28/2014

03/31/2014



5,388.74

* For Fiscal Year 01/01/2014 to 12/31/2014

* Warrant Date 12/11/2013

Bill No. Sequence No.

15.65

001364 1398

1 of 1

Page No.

MAKE CHECKS PAYABLE TO:

Freedom Tax Collector 1188 Eagle Street POB 89 Sandusky, NY 14133

716-492-0961 ext 1

TO PAY IN PERSON

1188 Eagle St Mon 9:00AM-1PM

Wed 1-4PM (Jan only)

Thurs 1-4PM (Jan only) & 6-9PM

Fri 9:00AM-1PM Sat 9:00AM - Noon

Village Of Arcade 17 Church St Arcade, NY 14009 SWIS S/B/L ADDRESS & LEGAL DESCRIPTION & CK DIGIT

14.001-2-9 044200 Address: Eagle St (Off)

Town of: Freedom

School: Yorkshire/pioneer

NYS Tax & Finance School District Code:

95.500

100.00

822 - Water supply Roll Sect. 6

Parcel Acreage:

Account No.

Bank Code

Estimated State Aid:

CNTY 19,991,024

TOWN 101,000

PROPERTY TAXPAYER'S BILL OF RIGHTS

The Total Assessed Value of this property is:

The Uniform Percentage of Value used to establish assessments in your municipality was:

The assessor estimates the Full Market Value of this property as of July 1, 2012 was:

95.500 If you feel your assessment is too high, you have the right to seek a reduction in the future. For further information, please talk to your assessor or go to www.cattco.org/real_property. Please note that the period for filing complaints

on the above assessment has passed.

For more information, call your assessor at 716/492-0961

Value Tax Purpose Full Value Estimate Value Exemption Exemption Tax Purpose Full Value Estimate

PROPERTY TAX	<u>ES</u>		% Change From	Taxable Assessed Value or Units	Rates per \$1000	
Taxing Purpose		Total Tax Levy	Prior Year	Tunuse Tablessed Value of Chills	or per Unit	Tax Amount
County Tax - 2014		974,852	6.0	95,500.00	8.311893	793.79
Medicaid		572,071	-1.1	95,500.00	4.877657	465.82
Town Tax - 2014		470,669	0.5	95,500.00	4.008312	382.79
Arcade Fire	TOTAL	51,819	8.6	95,500.00	.610259	58.28
If 65 or over, and the	his is your prima	ry residence, you may be				
eligible for a Sr. Ci	tizen exemption.	You must apply by 3/1.				

Property description(s): Loc #Unknown

1.0000 Pioneer

Filter Bed For Water Dept

PENALTY SCHEDULE Penalty/Interest Due By: 01/31/2014 02/28/2014 03/31/2014

Amount 0.00 1,700.68 17.01 1,700.68 34.01 1,700.68 **Total Due** 1,700.68 1,717.69 1,734.69

TOTAL TAXES DUE

\$1,700.68

Apply For Third Party Notification By: 12/15/2014

CHECK BOX [] AND RETURN ENTIRE BILL FOR RECEIPT

2014 TOWN & COUNTY TAXES RECEIVER'S STUB

03/31/2014

Bill No.

001364 14.001-2-9

School: Property Address:

Town of:

Freedom Yorkshire/pioneer

Eagle St (Off)

Pay By: 01/31/2014 02/28/2014

0.00 1,700.68 17.01 1,700.68

34.01

1,700.68 1,717.69 1,734.69

Bank Code TOTAL TAXES DUE

044200

\$1,700.68

Village Of Arcade 17 Church St Arcade, NY 14009



1,700.68

* For Fiscal Year 01/01/2014 to 12/31/2014

* Warrant Date 12/11/2013

Bill No. Sequence No.

001365

Page No. 1 of 1

1399

MAKE CHECKS PAYABLE TO:

Freedom Tax Collector 1188 Eagle Street POB 89 Sandusky, NY 14133

716-492-0961 ext 1

TO PAY IN PERSON

1188 Eagle St Mon 9:00AM-1PM

Wed 1-4PM (Jan only)

Thurs 1-4PM (Jan only) & 6-9PM

Fri 9:00AM-1PM Sat 9:00AM - Noon

Village of Arcade Electric

Rt. 98

Freedom, NY

SWIS S/B/L ADDRESS & LEGAL DESCRIPTION & CK DIGIT

642.000-9914-101.000/188 044200

Address: Rt. 98 Town of: Freedom

School: Yorkshire/pioneer

NYS Tax & Finance School District Code:

884 - Elec Dist Ou Roll Sect. 6

0.01

Parcel Acreage:

Account No. 5040

Bank Code

CNTY 19,991,024 **Estimated State Aid:** 1.984,306

100.00

1,984,306

TOWN 101,000

PROPERTY TAXPAYER'S BILL OF RIGHTS

The Total Assessed Value of this property is:

The Uniform Percentage of Value used to establish assessments in your municipality was:

The assessor estimates the Full Market Value of this property as of July 1, 2012 was:

If you feel your assessment is too high, you have the right to seek a reduction in the future. For further information, please talk to your assessor or go to www.cattco.org/real_property. Please note that the period for filing complaints

on the above assessment has passed.

For more information, call your assessor at 716/492-0961

Exemption	Value	Tax Purpose	Full Value Estimate	Exemption	Value	Tax Purpose	Full Value Estimate
Exchiption	v aruc	Tux Turpose	I dii value Estillate	Excliption	v aruc	Tax Turpose	Tull value Estillate

PROPERTY TAXI Taxing Purpose	<u>ES</u>	Total Tax Levy	% Change From <u>Prior Year</u>	Taxable Assessed Value or Units	Rates per \$1000 or per Unit	Tax Amount
County Tax - 2014		974,852	6.0	1984,306.00	8.311893	16,493.34
Medicaid		572,071	-1.1	1984,306.00	4.877657	9,678.76
Town Tax - 2014		470,669	0.5	1984,306.00	4.008312	7,953.72
Arcade Fire	TOTAL	51,819	8.6	1984,306.00	.610259	1,210.94
		ry residence, you may be You must apply by 3/1.				

Property description(s): Location888888

Penaity/Interest	<u>Amount</u>	<u> 1 otai Due</u>	
0.00	35,336.76	35,336.76	
353.37	35,336.76	35,690.13	
706.74	35,336.76	36,043.50	
	0.00 353.37	0.00 35,336.76 353.37 35,336.76	

TOTAL TAXES DUE

\$35,336.76

Apply For Third Party Notification By: 12/15/2014

CHECK BOX [] AND RETURN ENTIRE BILL FOR RECEIPT

2014 TOWN & COUNTY TAXES RECEIVER'S STUB

Pay By: 01/31/2014 0.00 02/28/2014 353.37 03/31/2014 706.74

35,336,76 35,336.76 35,336.76 044200 35,336,76 35,690.13

36,043.50

642.000-9914-101.000/188

Bank Code

Bill No.

TOTAL TAXES DUE

\$35,336.76

001365

Village of Arcade Electric

Freedom

Yorkshire/pioneer

Rt. 98

Town of:

School:

Freedom, NY



* For Fiscal Year 01/01/2014 to 12/31/2014

* Warrant Date 12/11/2013

Bill No. Sequence No.

001366

Page No.

1400

1 of 1

MAKE CHECKS PAYABLE TO:

Freedom Tax Collector 1188 Eagle Street POB 89 Sandusky, NY 14133

716-492-0961 ext 1

Parsonage

County Tax - 2014

Medicaid

TO PAY IN PERSON

1188 Eagle St Mon 9:00AM-1PM Wed 1-4PM (Jan only)

Thurs 1-4PM (Jan only) & 6-9PM

Fri 9:00AM-1PM Sat 9:00AM - Noon

Elton Baptist Church 10327 Marble Springs Rd Delevan, NY 14042

SWIS S/B/L ADDRESS & LEGAL DESCRIPTION & CK DIGIT

22.002-1-11./1 044200

Address: 10327 Marble Springs Rd

Town of: Freedom

School: Yorkshire/pioneer

NYS Tax & Finance School District Code:

210 - 1 Family Res Roll Sect. 8

Tax Purpose

0.80

Parcel Acreage:

Account No.

Bank Code

CNTY 19,991,024

Full Value Estimate

TOWN 101,000

PROPERTY TAXPAYER'S BILL OF RIGHTS

The Total Assessed Value of this property is:

110,200

Value

Estimated State Aid:

The Uniform Percentage of Value used to establish assessments in your municipality was: 100.00 The assessor estimates the Full Market Value of this property as of July 1, 2012 was: 110,200

110,200

If you feel your assessment is too high, you have the right to seek a reduction in the future. For further information, please talk to your assessor or go to www.cattco.org/real_property. Please note that the period for filing complaints on the above assessment has passed.

Value Tax Purpose Full Value Estimate Exemption

110,200 CO/TOWN/SCH

974,852

572,071

PROPERTY TAXES Taxing Purpose	Total Tax Levy	% Change From <u>Prior Year</u>	Taxable Assessed Value or Units	Rates per \$1000 or per Unit	Tax Amount

Town Tax - 2014 470,669 Delevan Fire TOTAL 9,000 If 65 or over, and this is your primary residence, you may be eligible for a Sr. Citizen exemption. You must apply by 3/1. For more information, call your assessor at 716/492-0961

% Change From <u>Prior Year</u>	Taxable Assessed Value or Units	Rates per \$1000 or per Unit	Tax Amount
6.0	0.00	8.311893	0.00
-1.1	0.00	4.877657	0.00
0.5	0.00	4.008312	0.00
0.0	110,200.00	.386094	42.55

Property description(s): Parsonage

.55
.98
.40

TOTAL TAXES DUE

Exemption

\$42.55

Apply For Third Party Notification By: 12/15/2014

Yorkshire/pioneer

10327 Marble Springs Rd

CHECK BOX [] AND RETURN ENTIRE BILL FOR RECEIPT

2014 TOWN & COUNTY TAXES RECEIVER'S STUB Freedom

03/31/2014

Pay By: 01/31/2014 0.00 42.55 42.55 02/28/2014 0.43 42.55 42.98

0.85

Bank Code 43.40

Bill No.

TOTAL TAXES DUE

044200 22.002-1-11./1

\$42.55

001366

Elton Baptist Church 10327 Marble Springs Rd Delevan, NY 14042

Town of:

School:

Property Address:



42.55

* For Fiscal Year 01/01/2014 to 12/31/2014

* Warrant Date 12/11/2013

Bill No. Sequence No.

001367 1401

Page No. 1 of 1

MAKE CHECKS PAYABLE TO:

Freedom Tax Collector 1188 Eagle Street POB 89 Sandusky, NY 14133

716-492-0961 ext 1

TO PAY IN PERSON

Wed 1-4PM (Jan only)

Thurs 1-4PM (Jan only) & 6-9PM

1188 Eagle St Mon 9:00AM-1PM

Fri 9:00AM-1PM Sat 9:00AM - Noon

Freedom Baptist Church

438 Freedom Rd Freedom, NY 14065

SWIS S/B/L ADDRESS & LEGAL DESCRIPTION & CK DIGIT

044200 14.002-2-39

Address: 375 Freedom Rd

Town of: Freedom

Yorkshire/pioneer School:

NYS Tax & Finance School District Code:

210 - 1 Family Res Roll Sect. 8 **Parcel Dimensions:**

Account No.

82.50 X 239.00

Bank Code

96,200

100.00

96,200

Estimated State Aid:

CNTY 19,991,024

TOWN 101,000

PROPERTY TAXPAYER'S BILL OF RIGHTS

The Total Assessed Value of this property is:

For more information, call your assessor at 716/492-0961

The Uniform Percentage of Value used to establish assessments in your municipality was:

The assessor estimates the Full Market Value of this property as of July 1, 2012 was:

If you feel your assessment is too high, you have the right to seek a reduction in the future. For further information, please talk to your assessor or go to www.cattco.org/real_property. Please note that the period for filing complaints on the above assessment has passed.

Value Tax Purpose Full Value Estimate Value Tax Purpose Full Value Estimate Exemption Exemption 96,200 CO/TOWN/SCH 96,200 Parsonage

PROPERTY TAX Taxing Purpose	ŒS.	Total Tax Levy	% Change From <u>Prior Year</u>	Taxable Assessed Value or Units	Rates per \$1000 or per Unit	Tax Amount
County Tax - 2014		974,852	6.0	0.00	8.311893	0.00
Medicaid		572,071	-1.1	0.00	4.877657	0.00
Town Tax - 2014		470,669	0.5	0.00	4.008312	0.00
Arcade Fire	TOTAL	51,819	8.6	96,200.00	.610259	58.71
If 65 or over, and the	his is your prima	ry residence, you may be				
eligible for a Sr. Ci	tizen exemption.	You must apply by 3/1.				

Property description(s): 13	06 03 Pars	onage			
PENALTY SCHEDULE	Penalty/Interest	Amount	Total Due	TOTAL TAXES DIE	¢50 71
Due By: 01/31/2014	0.00	58.71	58.71	TOTAL TAXES DUE	\$58.71
02/28/2014	0.59	58.71	59.30		
03/31/2014	1.17	58.71	59.88		

Apply For Third Party Notification By: 12/15/2014

CHECK BOX [] AND RETURN ENTIRE BILL FOR RECEIPT

		20)14 TOWN & (COUNTY TAX	KES		Bill No.	001367
Town of:	Freedom		RECEIVER'S	S STUB			044200	14.002-2-39
School:	Yorkshire/pioneer	Pay By:	01/31/2014	0.00	58.71	58.71	Bank Code	
Property Address:	375 Freedom Rd		02/28/2014	0.59	58.71	59.30	TOTAL T	AXES DUE
1 ,			03/31/2014	1.17	58.71	59.88	1011121	\$58.71

Freedom Baptist Church 438 Freedom Rd Freedom, NY 14065

